

IMPORTANT NOTICE

The Government Printing Works will not be held responsible for faxed documents not received due to errors on the fax machine or faxes received which are unclear or incomplete. Please be advised that an "OK" slip, received from a fax machine, will not be accepted as proof that documents were received by the GPW for printing. If documents are faxed to the GPW it will be the sender's responsibility to phone and confirm that the documents were received in good order.

Furthermore the Government Printing Works will also not be held responsible for cancellations and amendments which have not been done on original documents received from clients.

CONTENTS		INHOUD		
No.	Page No.	Gazette No.	No.	Bladsy Koerant No. No.
Transport, Department of			Vervoer, Departement van	
Cross Border Road Transport Agency Applications for permits:	:		Oorgrenspadvervoeragents permitte:	<pre>cap aansoek-</pre>
Menlyn	3	37634	Menlyn	
Applications concerning Operating Licences:			Aansoeke aangaande Bed	yfslisensies:
Goodwood Johannesburg			Goodwood Johannesburg	

CROSS-BORDER ROAD TRANSPORT AGENCY

APPLICATIONS FOR PERMITS

Particulars in respect of applications for permits as submitted to the Cross-Border Road Transport Agency, indicating, firstly, the reference number, and then-

- (i) the name of the applicant and the name of the applicant's representative, if applicable;
- (ii) the country of departure, destination and, where applicable, transit;
- (iii) the applicant's postal address or, in the case of a representative applying on behalf of the applicant, the representative's postal address;
- (iv) the number and type of vehicles, including the carrying capacity of each vehicle; and
- (v) a full route description

Particulars concerning any existing authorization of the applicant must be available for scrutiny at the offices of the Agency.

In terms of the regulation 3 of the Cross-Border Road Transport Regulations, 1998, if any interested party wants to object to an application being granted, he or she has to do so by putting the reasons therefor in writing and handing over five copies thereof personally, or by posting them by registered post, to the Regulatory Committee, and so handing over or posting one copy thereof to the applicant or his or her representative, within 21 days of the publication in the Gazette.

MENLYN

Address to which representations must be submitted:

The Chief Executive Officer, PO Box 560, Menlyn, 0063 and the respective applicant.

Full particulars in respect of each applicant are open to inspection at the Regulatory Committee, Glen Manor Office Block, Building No 3, Frikkie de Beer Street, Menlyn, Pretoria, 0063.

O.P. 686609(2) NDLOVU F I.N. 5704235220185(3) Regions: Republic of South Africa/Zimbabwe (4) C/O ZIMBABWE INTERNATIONAL LONG DISTANCE TAXI ASSOCIAT PO BOX 1152 CROWN MINES 2025(5) New Permit(6) 1 x 23 passenger Midi-Bus(7) Taxi passengers and their personal effects from Belle Ombre Taxi Rank next to Viva Super Save in Tshwane, into 7th Street, into Boom Street, into Paul Kruger Street, onto the R101 pass Hammanskraal, Pienaarsrivier, Bela-Bela, Nylstroom, Naboomspruit, Mokopane and Polokwane, onto the N1 that becomes Grobler Street, into Market Street, onto the N1 pass Makhado and Musina to the RSA/Zimbabwe border at Beit Bridge border post, onto the A4 to Masvingo Taxi Rank. Return via the same route in reverse. Subject to the condition that on the forward journey passengers may only be picked up from Belle Ombre Taxi Rank in Zimbabwe and set down at Belle Ombre Taxi Rank in Zimbabwe and set down at Belle Ombre Taxi Rank. No intermediate passengers may be conveyed on the route.

O.P. 686697(2) INDGRO INVESTMENTS I.N. 198700345007 (3) Regions: Republic of South Africa - Tourism (4) POSEUS 12251 LAMIER 1905(5) **New Permit**(6) 1 x 16 passenger Micro bus(7) Tourists and their personal effects BOTSWANA: Tourists and their personal effects from: SOUTH AFRICA-SWAZILAND Tourists and their personal effects from points within South Africa to points within Swaziland through the RSA/Swaziland border at (see list below); and/or tourists from points within Swaziland to points within South Africa through the Swaziland/RSA border at (see border post list below): South Africa/Swaziland: Mananga Border Gate/Mananga Border Gate Jeppe's Reef/Matsamo Josefsdal/Bulembu Oshoek/Ngwenya Waverley/Lunatsi Nerston/Sandlane Bothashoop/Gege Onverwacht/Salitje Mahamba/Mahamba Houtkop Emahlathini/Sicunusa Golela/Lavumisa SWAZILAND - MOZAMBIQUE Tourists and their personal effects from points within Swaziland to points within Mozambique through the Swaziland/Mozambique border at border post (see list below); and/or tourists and their personal effects from points within Mozambique to points within Swaziland through the Mozambique/Swaziland border at (see border post list below): Swaziland/Mozambique: Lomahasha/Namaacha Mhlumeni/Goba Fronteira MOZAMBIQUE-MALAWI Tourists and their personal effects from points within Mozambique to points within Malawi through the Mozambique/Malawi border at (see border post list below); and/or tourists and their personal effects from points within Malawi to points within Mozambique through the Malawi/Mozambique border at (see border post list below); Mozambique/Malawi: Ulongwe/Dedza Zobue/Mwanza Milange/Mulanje Mandimba/Chiponde MOZAMBIQUE-ZIMBABWE Tourists and their personal effects from points within Mozambique to points within Zimbabwe through the Mozambique/Zimbabwe border at (see border post list below); and/or tourists and their personal effects from points within Zimbabwe to points within Mozambique through the Mozambique/Zimbabwe border at (see border post list below):Mozambique/Zimbabwe Chicualacuala/Sango Espungabera/Mount Selinda Machipanda/Forbes-Mutare Rotanda/Cashel Cochemane/Nyamapanda Mukumbura/Mukumbura Zomba/Kanyemba SOUTH AFRICA-MOZAMBIQUE Tourists and their personal effects from points within South Africa to points within Mozambique through the RSA/Mozambique border at (see border post list below); and/or tourists and their personal effects from points within Mozambique to points within South Africa through the Mozambique/RSA border at (see border post list below): South Africa/Mozambique Lebombo/Ressano Garcia Kosi Bay (Tourist use only) Giriyondo (Tourist use only) Pafuri (Tourist use only) SOUTH AFRICA-ZIMBABWE Tourists and their personal effects from points within South Africa to points within Zimbabwe through the RSA/Zimbabwe border at (see border post list below); and/or tourists and their personal effects from points within Zimbabwe to points within South Africa through the Zimbabwe/RSA border at (see border post list below): South Africa/Zimbabwe Beit Bridge/Beit Bridge ZIMBABWE-ZAMBIA Tourists and their personal effects from points within Zimbabwe to points within Zambia through the Zimbabwe/Zambia border at (see border post list below); and/or tourists and their personal effects from points within Zambia to points within Zimbabwe through the Zambia/Zimbabwe border at (see border post list below): Zimbabwe/Zambia Victoria Falls/Livingstone Kariba/Kariba Chirundu/Chirundu ZAMBIA-MALAWI Tourists and their personal effects from points within Zambia to points within Malawi through the Zambia/Malawi border at (see border post list below); and/or tourists and their personal effects from points within Malawi to points within Zambia through the Malawi/Zambia border at (see border post list below): Zambia/Malawi Chipata/Mchinga Chitipa;/Nyika Plateau ZIMBABWE-BOTSWANA Tourists and their personal effects from points within Zimbabwe to points within Botswana through the Zimbabwe/Botswana border at (see border post list below); and/or tourists and their personal effects from points within Botswana to points within Zimbabwe through the Botswana/ Zimbabwe border at (see border post list below): Zimbabwe/Botswana: Kazungula/Kazungula Road Pandamatenga/Pandamatenga Plumtree/Ramokgwebana SOUTH AFRICA-BOTSWANA Tourists and their personal effects from points within South Africa to points within Botswana through the RSA/Botswana border at (see border post list below); and/or tourists and their personal effects from points within Botswana to points within South Africa through the Botswana/RSA border at (see border post list below): South Africa/Botswana: Boshoek Bray Derdepoort/Sikwane Gemsbok Groblersbrug/Martin's Drift Kopfontein/Tlokweng Makgobistad McCarthysrust Middelputs Makopong Platjan/Baine's Drift Pontdrift/Mashatu Ramatlabama/Ramatlabama Skilpadshek/Pioneer Gate Stockpoort/Parr's Halt Swartkoppiesfontein/Ramotswa Zanzibar BOTSWANA-ZAMBIA Tourists and their personal effects from points within Botswana to points within Zambia through the Botswana/Zambia border at (see border post list below); and/or tourists and their personal effects from points within Zambia to points within Botswana through the Mozambique/RSA border at (see border post list below): Botswana/Zambia: Kazungula Ferry/Kazungula Ferry BOTSWANA-NAMIBIA Tourists and their personal effects from points within Botswana to points within Namibia through the Botswana/Namibia border at (see border post list below); and/or tourists and their personal effects from points within Namibia to points within Botswana through the

Namibia/Botswana border at (see border post list below): Botswana/Namibia: Ngoma Bridge/Ngoma Shakawe/Muhembo Buitepos/Mamuno NAMIBIA-ZAMBIA Tourists and their personal effects from points within Namibia to points within Zambia through the Namibia/Zambia border at (see border post list below); and/or tourists and their personal effects from points within Zambia to points within Namibia through the Zambia/Namibia border at (see border post list below): Namibia/Zambia: Katima Mulilo/Sesheke **SOUTH AFRICA-NAMIBIA** Tourists and their personal effects from points within South Africa to points within Namibia through the RSA/Namibia border at (see border post list below); and/or tourists and their personal effects from points within Namibia to points within South Africa through the Namibia/RSA border at (see border post list below): South Africa/Namibia Klein Menasse/Rietfontein Nakop/Ariamsvlei Noenieput Onseepkans/Velloorsdrift Vioolsdrift/Noordoewer Mata-Mata (Tourist use only)/Welverdiend Sendelingsdrif (Tourist use only)/Sendelingsdrif **SOUTH AFRICA-LESOTHO** Tourists and their personal effects from points within South Africa to points within Lesotho through the RSA/Lesotho border at (see border post list below); and/or Tourists and their personal effects from points within Lesotho to points within South Africa through the Lesotho/RSA border at (see border post list below): South Africa/Lesotho: Caledonspoort/Caledonspoort Ficksburg Bridge/Maputsoe Makhaleen Bridge/Makhaleen Bridge Maseru Bridge/Maseru Bridge Monantsa's Pass/Monantsa's Pass Ongeluksnek/Ongeluksnek Peka Bridge/Peka Bridge Qacha's Nek/Qacha's Nek Ramatseliso's Gate/Ramatseliso's Gate Sani Pass Sepapu's Gate/Sepapu's Gate Bushman's Nek/Nkonkoana Tele Bridge/Tele Bridge Van Rooyen's Gate/Mafeteng General Conditions: Any tour conducted in terms of this permit and route description must start and/or end within the Republic of South Africa.

O.P. 686826(2) MATSEDU T L I.N. 7610315369081 (3) Regions: Republic of South Africa/Zimbabwe (4) C/O NANCEFIELD TAXI ASSOCIATION P O BOX 499 MUSINA 0900(5) **New Permit**(6) 1 x 16 passenger Micro bus(7) Taxi passengers and their personal effects from Musina Taxi Rank, onto the N1, onto the R10, into Nancefield Location, into Ralph Small Street, into Elias Ramuthivheli Street, and turn right into Pontdrift Road, onto the R572 to the RSA/Zimbabwe border at Beit Bridge border post pass Makhado, West Nicholson and Gwanda to the Entumbane District Commercial Centre Bus Terminus in Bulawayo Zimbabwe. Return via the same route in reverse. Subject to the condition that on the forward journey passengers may only be picked up from Musina Taxi Rank and set down at Entumbane District Commercial Centre Bus Terminus in Bulawayo Zimbabwe and that on the return journey passengers may only be picked up from Entumbane District Commercial Centre Bus Terminus in Bulawayo Zimbabwe and set down at the Musina Taxi Rank. No intermediate passengers may be conveyed on the route.

O.P. 686838(2) ABC SONS TOURS I.N. 200920079823(3) Regions: Republic of South Africa - Tourism (4) 15 BAINSKLOOF AVE CARTERS GLEN KIMBERLY 8301(5) New Permit(6) 1 x 23 passenger Midi-Bus(7) Tourists and their personal effects from: SOUTH AFRICA-SWAZILAND Tourists and their personal effects from points within South Africa to points within Swaziland through the RSA/Swaziland border at (see list below); and/or tourists from points within Swaziland to points within South Africa through the Swaziland/RSA border at (see border post list below): South Africa/Swaziland: Mananga Border Gate/Mananga Border Gate Jeppe's Reef/Matsamo Josefsdal/Bulembu Oshoek/Ngwenya Waverley/Lunatsi Nerston/Sandlane Houtkop Bothashoop/Gege Onverwacht/Salitje Mahamba/Mahamba Emahlathini/Sicunusa Golela/Lavumisa SWAZILAND **MOZAMBIQUE** Tourists and their personal effects from points within Swaziland to points within Mozambique through the Swaziland/Mozambique border at border post (see list below); and/or tourists and their personal effects from points within Mozambique to points within Swaziland through the Mozambique/Swaziland border at (see border post list below): Swaziland/Mozambique: Lomahasha/Namaacha Mhlumeni/Goba Fronteira **MOZAMBIQUE-MALAWI** Tourists and their personal effects from points within Mozambique to points within Malawi through the Mozambique/Malawi border at (see border post list below); and/or tourists and their personal effects from points within Malawi to points within Mozambique through the Malawi/Mozambique border at (see border list below); Mozambique/Malawi: Ulongwe/Dedza Zobue/Mwanza Milange/Mulanje post Mandimba/Chiponde MOZAMBIQUE-ZIMBABWE Tourists and their personal effects from points within Mozambique to points within Zimbabwe through the Mozambique/Zimbabwe border at (see border post list below); and/or tourists and their personal effects from points within Zimbabwe to points within Mozambique through the Mozambique/Zimbabwe border at (see border post list below):Mozambique/Zimbabwe Chicualacuala/Sango Espungabera/Mount Selinda Machipanda/Forbes-Mutare Rotanda/Cashel Cochemane/Nyamapanda Mukumbura/Mukumbura Zomba/Kanyemba SOUTH AFRICA-MOZAMBIQUE Tourists and their personal effects from points within South Africa to points within Mozambique through the RSA/Mozambique border at (see border post list below); and/or tourists and their personal effects from points within Mozambique to points within South Africa through the Mozambique/RSA border at (see border post list below): South Africa/Mozambique Lebombo/Ressano Garcia Kosi Bay (Tourist use only) Giriyondo (Tourist use only) Pafuri (Tourist use only) SOUTH AFRICA-ZIMBABWE Tourists and their personal effects from points within South Africa to points within Zimbabwe through the RSA/Zimbabwe border at (see border post list below); and/or tourists and their personal effects from points within Zimbabwe to points within South Africa through the Zimbabwe/RSA border at (see border post list below): South Africa/Zimbabwe Beit Bridge/Beit Bridge ZIMBABWE-ZAMBIA Tourists and their personal effects from points within Zimbabwe to points within Zambia through the Zimbabwe/Zambia border at (see border post list below); and/or tourists and their personal effects from points within Zambia to points within Zimbabwe through the Zambia/Zimbabwe border at (see border post list below): Zimbabwe/Zambia Victoria Falls/Livingstone Kariba/Kariba Chirundu/Chirundu ZAMBIA-MALAWI Tourists and their personal

effects from points within Zambia to points within Malawi through the Zambia/Malawi border at (see border post list below); and/or tourists and their personal effects from points within Malawi to points within Zambia through the Malawi/Zambia border at (see border post list below): Zambia/Malawi Chipata/Mchinga Chitipa;/Nyika Plateau ZIMBABWE-BOTSWANA Tourists and their personal effects from points within Zimbabwe to points within Botswana through the Zimbabwe/Botswana border at (see border post list below); and/or tourists and their personal effects from points within Botswana to points within Zimbabwe through the Botswana/ Zimbabwe border at (see border post list below): Zimbabwe/Botswana: Kazungula/Kazungula Road Pandamatenga/Pandamatenga Plumtree/Ramokgwebana SOUTH AFRICA-BOTSWANA Tourists and their personal effects from points within South Africa to points within Botswana through the RSA/Botswana border at (see border post list below); and/or tourists and their personal effects from points within Botswana to points within South Africa through the Botswana/RSA border at (see border post list below): South Africa/Botswana: Boshoek Bray Derdepoort/Sikwane Gemsbok Groblersbrug/Martin's Drift Kopfontein/Tlokweng Makgobistad McCarthysrust Middelputs Makopong Platjan/Baine's Drift Pontdrift/Mashatu Ramatlabama/Ramatlabama Skilpadshek/Pioneer Gate Stockpoort/Parr's Halt Swartkoppiesfontein/Ramotswa Zanzibar **BOTSWANA-ZAMBIA** Tourists and their personal effects from points within Botswana to points within Zambia through the Botswana/Zambia border at (see border post list below); and/or tourists and their personal effects from points within Zambia to points within Botswana through the Mozambique/RSA border at (see border post list below): Botswana/Zambia: Kazungula Ferry/Kazungula Ferry BOTSWANA-NAMIBIA Tourists and their personal effects from points within Botswana to points within Namibia through the Botswana/Namibia border at (see border post list below); and/or tourists and their personal effects from points within Namibia to points within Botswana through the Namibia/Botswana border at (see border post list below): Botswana/Namibia: Ngoma Bridge/Ngoma Shakawe/Muhembo Buitepos/Mamuno NAMIBIA-ZAMBIA Tourists and their personal effects from points within Namibia to points within Zambia through the Namibia/Zambia border at (see border post list below); and/or tourists and their personal effects from points within Zambia to points within Namibia through the Zambia/Namibia border at (see border post list below): Namibia/Zambia: Katima Mulilo/Sesheke **SOUTH AFRICA-NAMIBIA** Tourists and their personal effects from points within South Africa to points within Namibia through the RSA/Namibia border at (see border post list below); and/or tourists and their personal effects from points within Namibia to points within South Africa through the Namibia/RSA border at (see border post list below): South Africa/Namibia Klein Menasse/Rietfontein Nakop/Ariamsvlei Noenieput Onseepkans/Velloorsdrift Vioolsdrift/Noordoewer Mata-Mata (Tourist use only)/Welverdiend Sendelingsdrif (Tourist use only)/Sendelingsdrif **SOUTH AFRICA-LESOTHO** Tourists and their personal effects from points within South Africa to points within Lesotho through the RSA/Lesotho border at (see border post list below); and/or Tourists and their personal effects from points within Lesotho to points within South Africa through the Lesotho/RSA border at (see border post list below): South Africa/Lesotho: Caledonspoort/Caledonspoort Ficksburg Bridge/Maputsoe Makhaleen Bridge/Makhaleen Bridge Maseru Bridge/Maseru Bridge Monantsa's Pass/Monantsa's Pass Ongeluksnek/Ongeluksnek Peka Bridge/Peka Bridge Qacha's Nek/Qacha's Nek Ramatseliso's Gate/Ramatseliso's Gate Sani Pass Sepapu's Gate/Sepapu's Gate Bushman's Nek/Nkonkoana Tele Bridge/Tele Bridge Van Rooyen's Gate/Mafeteng General Conditions: Any tour conducted in terms of this permit and route description must start and/or end within the Republic of South Africa.

O.P. 686958(2) MASILELA S M I.N. 7007145684088(3) Regions: Republic of South Africa/Swaziland (4) C/O MBOMBELA CROSS-BORDER ASSOCIATION PO BOX 5763 NELSPRUIT 1200(5) New Permit (6) 1 x 16 passenger Micro bus (7) Taxi Passengers and their personal effect from Nelspruit Plaza Taxi Rank. Onto the R40 pass Barberton and Badplaas through the RSA/Swaziland border at Oshoek/Ngwenya border post pass Mbabane to Manzini Taxi Rank in Swaziland. Return via the same route in reverse. Subject to the condition that on the forward journey passengers will be picked up from Nelspruit Plaza Taxi Rank and set down at Manzini taxi Rank in Swaziland and that on the return journey passengers may be picked up from Manzini Taxi Rank in Swaziland and set down at Nelspruit Plaza Taxi Rank. No intermediate passengers may be conveyed on the route.

O.P. 687098(2) TSHABALALA R I.N. 6809215486083(3) Regions: Republic of South Africa/Zimbabwe (4) C/O BOKSBURG CROSS BORDER TAXI ASSOCIATION KIMAX BUILDING 69 MARKET STREET 1ST FLOOR 2 BOKSBURG 1460(5) **New Permit**(6) 1 x 15 passenger Micro bus(7) Taxi Passengers and their personal effects from Market Street Taxi Rank in Boksburg, onto the R21, onto the N1 pass Pretoria, Hammanskraal, Modimolle, Mookgophong and Polokwane, onto the N1 pass Makhado and Musina through the RSA/Zimbabwe Border at Beit Bridge border post pass West Nicholson, Bawu, Gwanda, Esigodini to Renkini Country Bus Terminus in Zimbabwe. Return via the same route. Subject to the condition that on the forward journey passengers will only be picked up from Market Street Taxi Rank in Boksburg and set down at Renkini Country Bus Terminus in Zimbabwe and that on the return journey passengers will only be picked up from Renkini Country Bus Terminus in Zimbabwe and set down at Market Street Taxi Rank in Boksburg. No intermediate passengers may be conveyed on route.

O.P. 687099(2) MASUKU M P I.N. 7105025686080 (3) Regions: Republic of South Africa/Zimbabwe (4) C/O BOKSBURG CROSS BORDER TAXI ASSOCIATION KIMAX BUILDING 69 MARKET STREET 1ST FLOOR 2 BOKSBURG 1460(5) New Permit(6) 1 x 16 passenger Micro bus(7) Taxi Passengers and their personal effects from Market Street Taxi Rank in Boksburg, onto the R21, onto the N1 pass Pretoria, Hammanskraal, Modimolle, Mookgophong and Polokwane, onto the N1 pass Makhado and Musina through the RSA/Zimbabwe Border at Beit Bridge border post pass West Nicholson, Bawu,

Gwanda, Esigodini to Renkini Country Bus Terminus in Zimbabwe. Return via the same route. Subject to the condition that on the forward journey passengers will only be picked up from Market Street Taxi Rank in Boksburg and set down at Renkini Country Bus Terminus in Zimbabwe and that on the return journey passengers will only be picked up from Renkini Country Bus Terminus in Zimbabwe and set down at Market Street Taxi Rank in Boksburg. No intermediate passengers may be conveyed on route.

O.P. 687144(2) MASEKO M M I.N. 6710250438080(3) Regions: Republic of South Africa/Swaziland (4) C/O KANGWANE SWAZI TAXI ASSOCIATION PO BOX 1696 JOHANNESBURG 2000(5) **New Permit**(6) 1 x 23 passenger Midi-Bus(7) Taxi Passengers and their personal effects from Wanderers Street Taxi Rank, into Wolmarans Street, into Saratoga Avenue, into Betrams Road, into Bezuidenhout Street, into Kitchener Avenue, into Broadway, into Allum Extension, onto the N12, onto the R50, onto the R574, onto the R545 pass Bethal, onto the N17 pass Ermelo, onto the N2 pass Panbult to Piet Retief, onto the R543 through the RSA/Swaziland border at Mahamba to Nhlangano Taxi Rank in Swaziland. **ALTERNATIVE ROUTE:** Taxi Passengers and their personal effects from Wanderers Street, into Kitchener Avenue, into Broadway, into Allum Extension, onto the N12, onto the N4, onto the R33, into Voortrekker Street pass Carolina, onto the R39 through the RSA/Swaziland border at Oshoek/Ngwenya border post to Manzini Taxi Rank Swaziland.

O.P. 687285(2) HLABANE L M I.N. 7203035610081(3) Regions: Republic of South Africa/Mozambique (4) C/O SIZWE INTERNATIONAL TRANSPORT ASSOCIATION P O BOX 3440 BRITS 0250(5) **New Permit**(6) 1 x 16 passenger Micro bus(7) Taxi Passengers and their personal effects from Brits Taxi Rank, onto the N1, onto the N4 pass Bronkhorstspruit, Witbank, Middelburg, Belfast, Machadodorp, Watervalboven, Ngodwana, Nelspruit, Malelane, Kaapmuiden, Hectorspruit and Komatipoort to the RSA/Mozambique border at Lebombo/Ressano Garcia border post onto the EN4, onto the EN1 pass Marraquene, Manhica, Palmeira, Macia, Chibuto, Chokwe, Xai-Xai, Nhamavilla, Madendere, Zandameli, Sebhuka, Mavhila, Zavala, Inharrime, Nhaokovonko, Inhambane, Maxixe and Morrumbene to Massinga Taxi Rank in Mozambique. Return via the same route in reverse. Subject to the condition that on the forward journey passengers may be picked up from Brits Taxi Rank and set down at Brits Taxi Rank. No intermediate passengers may be conveyed on the route.

O.P. 687310(2) NKUNA V E I.N. 7002075701085 T/A V E N TRANSPORT(3) Regions: Republic of South Africa/Mozambique (4) C/O EKURHULENI CROSS BORDER TAXI ASSOCIATION 159 MEYER STREET MELODY CENTER ROOM 505 GERMISTON 1401(5) **New Permit**(6) 1 x 14 passenger Micro bus(7) Taxi Passengers and their personal effects from Simmer Street Taxi Rank in Germiston, into Meyer Street, into Man Road, into Pretoria Road, onto the N4 pass Boksburg and Benoni, onto the N12 pass Delmas, Ogies and Witbank, onto the N4 Highway pass Middelburg, Wonderfontein, Belfast, Machadodorp, Watervalboven, Ngodwana, Nelspruit, Kaapmuiden, Malelane and Komatipoort to the RSA/Mozambique Border at Lebombo/Ressano Garcia border post, onto the EN4 pass Maputo, Palmeira, Xinavane, Macia and Xai-Xai to Chokwe Taxi Rank. Return via the same route in reverse. Subject to the condition that on the forward journey passengers may be picked up from Simmer Street Taxi Rank in Mozambique and that on the return journey passengers may be picked up from Simmer Street Taxi Rank in Mozambique and set down at the Simmer Street Taxi Rank in Mozambique and set down at the Simmer Street Taxi Rank in Mozambique and set down at the Simmer Street Taxi Rank in Mozambique and set down at the Simmer Street Taxi Rank in Germiston No intermediate passengers may be conveyed on the route.

O.P. 687315(2) CHIBI J T I.N. 6808085596088(3) Regions: Republic of South Africa/Mozambique (4) C/O EKURHULENI CROSS BORDER TAXI ASSOCIATION 159 MEYER STREET MELODY CENTER ROOM 505 GERMISTON 1401(5) **New Permit**(6) 1 x 14 passenger Micro bus(7) Taxi Passengers and their personal effects from Simmer Street Taxi Rank in Germiston, into Meyer Street, into Man Road, into Pretoria Road, onto the N4 pass Boksburg and Benoni, onto the N12 pass Delmas, Ogies and Witbank, onto the N4 Highway pass Middelburg, Wonderfontein, Belfast, Machadodorp, Watervalboven, Ngodwana, Nelspruit, Kaapmuiden, Malelane and Komatipoort to the RSA/Mozambique Border at Lebombo/Ressano Garcia border post, onto the EN4 pass Maputo, Palmeira, Xinavane, Macia and Xai-Xai to Chokwe Taxi Rank. Return via the same route in reverse. Subject to the condition that on the forward journey passengers may be picked up from Simmer Street Taxi Rank in Germiston and set down at Chokwe Taxi Rank in Mozambique and that on the return journey passengers may be picked up from Chokwe Taxi Rank in Mozambique and set down at the Simmer Street Taxi Rank in Germiston No intermediate passengers may be conveyed on the route.

O.P. 687534(2) SIBIYA L S I.N. 7208180445084(3) Regions: Republic of South Africa/Mozambique (4) C/O IVORY PARK TAXI ASSOCIATION P O BOX 4693 HALFWAY HOUSE 1685(5) New Permit(6) 2 x 15 and 1 x 16 passenger Micro bus(7) Taxi Passengers and their personal effects from Kopanong Taxi Rank Market Road in Ivory Park, into Kilomero Street, into Semo Molelo Drive, onto the R25 pass Babsfontein, onto the R50, onto the N12, onto the N4 at Witbank pass Middelburg, Belfast, Machadodorp, Waterval Boven, Ngodwana, Nelspruit, Kaapmuiden, Malelane and Komatipoort through the RSA/Mozambique border at Lebombo/Ressano Garcia border post, onto the EN4 pass Ressano Garcia, Mvamba, Matola, Xai Xai to Massinga Taxi Rank in Mozambique. Return via the same route in reverse. Subject to the condition that on the forward journey passengers may only be picked up from Kopanong Taxi Rank Market Road in Ivory Park and set down at Massinga Taxi Rank in Mozambique and that on the return journey passengers may be picked up only from Massinga Taxi Rank in Mozambique and set down at Kopanong Taxi Rank Market Road in Ivory Park. No intermediate passengers may be conveyed on the route.

O.P. 687574(2) MATHENJWA E J I.N. 6706015233089(3) Regions: Republic of South Africa/Mozambique (4) C/O MBOMBELA CROSS-BORDER ASSOCIATION PO BOX 5763 NELSPRUIT 1200(5) **New Permit**(6) 1 x 16 passenger Micro bus(7) Taxi Passengers and their personal effects from Nelspruit Plaza Taxi Rank pass Kaapmuiden, Malelane and Komatipoort through the RSA/Mozambique border at Lebombo/Ressano Garcia border post, onto the EN4 pass Maputo, onto the EN1 North pass Manhica, Xinavane, Macia, Chokwe, Chibuto to Xai-Xai Taxi Rank. Return via the same route in reverse. Subject to condition that on the forward journey passengers may be picked up only from Nelspruit Plaza Taxi Rank and set down at Xai-Xai Taxi Rank and that on the return journey passengers may be picked up from Xai-Xai Taxi Rank and set down at Nelspruit Plaza Taxi Rank No intermediate passengers may be conveyed on the route.

O.P. 687579(2) CHAUQUE A L I.N. 6309255169087(3) Regions: Republic of South Africa/Mozambique (4) C/O HLANGANANI SOWETO- MOZAMBIQUE TAXI ASSOCIATION 216 2ND FLOOR CITY CENTRE BLDG LUTTING STREET ROODEPOORT 1725(5) New Permit(6) 1 x 16 passenger Micro bus(7) Taxi Passengers and their personal effects from Ebareni Rank in Eben Cuyler Drive Diepkloof, into Immink Drive, onto the Soweto Highway, onto the N12, onto the N4 pass Witbank, Nelspruit, Malelane to the RSA/Mozambique border at the Lebombo/Ressano Garcia Border Post pass Ressano Garcia, Matola, onto the EN2 proceed to Brigada Montada, onto the EN1 Marraquene, into Manhica pass Macia, Xai-Xai, Chidenguele, Zavala and Inharrime and Maxixe to Massinga Taxi Rank. Return via the same route in reverse. Subject to the condition that on the forward journey passengers may be picked up only from Ebareni Taxi Rank and set down at Massinga Taxi Rank in Mozambique and that on the return journey passengers may be picked up only from Massinga Taxi Rank and set down at Ebareni Taxi Rank. No intermediate passengers may be conveyed on route.

O.P. 687608(2) SANI PASS TOURS CC I.N. 200310846323(3)Regions: Republic of South Africa/Lesotho - Tourism (4) PO BOX 548 UNDERBERG KZN 3257(5) **New Permit**(6) 1 x 7 passenger Motorcar(7) Tourists and their personal effects from: SOUTH AFRICA-LESOTHO Tourists and their personal effects from points within South Africa to points within Lesotho through the RSA/Lesotho border at (see border post list below); and/or Tourists and their personal effects from points within Lesotho to points within South Africa through the Lesotho/RSA border at (see border post list below); and/or Tourists and their personal effects from points within Lesotho to points within South Africa through the Lesotho/RSA border at (see border post list below): South Africa/Lesotho: Caledonspoort/Caledonspoort Ficksburg Bridge/Maputsoe Makhaleen Bridge/Makhaleen Bridge Maseru Bridge/Maseru Bridge Monantsa's Pass Ongeluksnek/Ongeluksnek Peka Bridge/Peka Bridge Qacha's Nek/Qacha's Nek Ramatseliso's Gate/Ramatseliso's Gate Sani Pass Sepapu's Gate/Sepapu's Gate Bushman's Nek/Nkonkoana Tele Bridge/Tele Bridge Van Rooyen's Gate/Mafeteng General Conditions: Any tour conducted in terms of this permit and route description must start and/or end within the Republic of South Africa.

APPLICATIONS CONCERNING OPERATING LICENCES

Particulars in respect of applications concerning operating licences and permits (as submitted to the respective Provincial Regulatory Entities/Operating Licensing Boards or the National Public Transport Regulator) indicating, firstly, the reference number, and then—

- (a) the name of the applicant;
- (b) the place where the applicant conducts his/her/its business or wishes to conduct such business, as well as his/her/its postal address;
- (c) the nature of the application, that is whether it is an application for-
 - (i) the granting of an operating licence;
 - (ii) the granting of additional authority;
 - (iii) the amendment of a route;
 - (iv) the amendment of a time-table;
 - (v) the amendment of tariffs;
 - (vi) the transfer of an operating licence or permit;
 - (vii) the change of the name of the undertaking concerned;
 - (viii) an additional vehicle with existing authorisation; or,
 - (ix) the conversion of a permit to an operating licence (conversion from radius/area based permit to route specific operating licence in case of a minibus taxi-type or scheduled service);

as well as, in the case of an application contemplated in (ii) to (ix)-

- (x) the number of the operating licence or permit concerned.
- (d) the number and type of the vehicle or vehicles, including the passenger carrying capacity of the vehicle or vehicles involved in the application;
- (e) the nature of the public transport or proposed public transport; and
- (f) the points between or the route or routes along or the area or areas within which the public transport is conducted or the proposed public transport is to be conducted,

where any of (a) to (f) above are applicable, are published below in terms of section 59 of the National Land Transport Act, 2009 (Act No. 5 of 2009).

In terms of regulation 17 (4) of the National Land Transport Regulations, 2009, written representations supporting or opposing these applications must be lodged by hand with, or sent by registered post, electronic mail (e-mail) or fax to, the Provincial Regulatory Entity/Operating Licensing Board concerned/Public Transport Regulatory Entity, in quadruplicate and lodged by hand with, or sent by registered post, e-mail or fax to, the applicant at his/her/its advertised address [see (b) above], in single copy, within 21 (twenty-one) days from the date of this publication.

AANSOEKE AANGAANDE BEDRYFSLISENSIES

Besonderhede ten opsigte van aansoeke om bedryfslisensies en permitte (soos by die onderskeie Provinsiale Reguleringsentiteite/Bedryfslisensierade of die Nasionale Openbare Vervoerreguleerder), met aanduiding van, eerstens die verwysingsnommer, en dan—

- (a) die naam van die aansoeker;
- (b) die plek waar die aansoeker sy/haar besigheid dryf of wil dryf, asook sy/haar posadres;
- (c) die aard van die aansoek, dit wil sê of dit 'n aansoek is om-
 - (i) die toestaan van 'n bedryfslisensie;
 - (ii) die toestaan van bykomende magtiging;
 - (iii) die wysiging van 'n roete;

- (iv) die wysiging van 'n tydtafel;
- (v) die wysiging van tariewe;
- (vi) die oordrag van 'n bedryfslisensie of permit;
- (vii) die verandering van die naam van die betrokke onderneming;
- (viii) 'n bykomende voertuig met bestaande magtiging; of
- (ix) die omskakeling van 'n permit in 'n bedryfslisensie (omskakeling van radius/gebiedgebaseerde permit na roetespesifieke bedryfslisensie in die geval van 'n minibus taxitipe of geskeduleerde diens);

asook in die geval van 'n aansoek in (ii) tot (ix) bedoel-

- (x) die nommer van die betrokke bedryfslisensie of permit;
- (d) die getal en tipe voertuig of voertuie, met inbegrip van die passasierdravermoë van die voertuig of voertuie wat by die aansoek betrokke is;
- (e) die aard van die openbare vervoer of voorgenome openbare vervoer; en,
- (f) die punte waartussen, die roete of roetes waaroor, of die gebied of geiede waarbinne die openbare vervoer of voorgestelde openbare vervoer onderneem word of staan te word,

waar enige van (a) tot (f) hierbo van toepassing is, word ingevolge artikel 59 van die Wet op Nasionale Landvervoer, 2009 (Wet No. 5 van 2009), hieronder gepubliseer.

Ingevolge regulasie 17 (4) van die Nasionale Landvervoerregulasies, 2009, moet skriftelike vertoë ter ondersteuning of bestryding van hierdie aansoeke, binne 21 (een-en-twintig) dae vanaf die datum van hierdie publikasie, in viervoud, óf per hand ingedien word by, óf per geregistreerde pos gestuur word aan, die betrokke Provinsiale Reguleringsentiteit/Bedryfslisensieraad of die Nasionale Openbare Vervoerreguleerder en in enkelvoud óf per hand ingedien word óf per geregistreerde pos gestuur word aan die aansoeker by sy gepubliseerde adres [kyk (b) hierbo].

JOHANNESBURG

Address to which representations must be submitted: The Secretary, Local Road Transportation Board, Private Bag X12, Johannesburg, 2000, and the respective applicant.

Adres waarheen vertoë gerig moet word: Die Sekretaris, Plaaslike Padvervoerraad, Privaat Sak X12, Johannesburg, 2000, en die betrokke applikant.

Full particulars in respect of each application are open to inspection at the Local Road Transportation Board's office.

Volle besonderhede ten opsigte van elke aansoek lê ter insae by die Plaaslike Padvervoerraad se kantoor.

from/van		2014/01/14	to/tot :	2014/01/14
from/van	8 9	G572	to/tot :	G572

OP.8397457. (2) TJ BUSINESS CHAUFFEUR SERVICES ID NO 201112552407. (3 DISTRICT: PRETORIA. POSTAL ADDRESS: NORTHERN LOFTS, SILVER OAKS CROSSING, HANS STRIJDOM DR SILVER LAKES, 0054. (4) NEW APPLICATION. (5) 10 X 9 PASSENGERS. (6) THE CONVEYANCE OF OTHER. (7) AUTHORITY: THE CONVEYANCE OF: TOURIST SERVICE AND CHARTER TYPE SERVICE: NATIONAL ROUTE CODE: BOARD ROUTE CODE: 8957566 DESTINATION. TO ALL TOURIST ATTRACTIONS WITHIN THE DEDUBLIC OF COUTY (3) DESTINATION: TO ALL TOURIST ATTRACTIONS WITHIN THE REPUBLIC OF SOUTH AFRICA. ORIGIN: FROM POINTS WITHIN GAUTENG DESCRIPTION: TOURISTS AND THEIR PERSONAL EFFECTS FROM POINTS WITHIN GAUTENG DESCRIPTION: TOURISTS AND THEIR PERSONAL EFFECTS FROM POINTS WITHIN GAUTENG TO TOURIST ATTRACTIONS WITHIN THE REPUBLIC OF SOUTH AFRICA AND RETURN. TABLES: ON PRE-ARRANGED TRIPS SERVICE CONDITIONS IMPOSED BY THE GAUTENG PROVINCIAL REGULATORY ENTITY: 1. THIS OPERATING LICENSE IS SUBJECT TO ALL RELEVANT PROVISIONS OF THE NATIONAL LAND TRANSPORT ACT 05 OF 2009, THE NATIONAL LAND TRANSPORT TRANSPORT REGULATIONS OF 2009, THE REGULATIONS OF GAUTENG PUBLIC TRANSPORT ENTITY OF 2011, NATIONAL ROAD TRAFFIC ACT 93 OF 1996, REGULATIONS IN TERMS OF THE NATIONAL ROAD TRAFFIC ACT, 1996 AND ALL THE BY-LAWS RELEVANT TO THE LOCAL AUTHORITIES WHERE THE OPERATOR OPERATES. 2. A VALID CERTIFICATE OF FITNESS (COF) MUST BE SUBMITTED TO THE GAUTENG PROVINCIAL REGULATORY ENTITY ON AN ANNUAL BASIS, THAT IS, ONE YEAR FROM THE DATE OF ISSUE. DATE OF ISSUE DATE OF ISSUE. 3. THE DISTINGUISHING MARK ISSUED WITH THE OPERATING LICENCE MUST BE DISPLAYED ON THE VEHICLE AT ALL TIMES IN THE MANNER PRESCRIBED. 4. NO DAILY SCHEDULED SERVICES OPERATING IN ACCORDANCE WITH A TIMETABLE WILL BE UNDERTAKEN BY THE HOLDER OF THIS OPERATING LICENSE IN TERMS OF THIS AUTHORITY FROM ANY POINT REFERRED TO IN THE SAID AUTHORITY TO ANY OTHER POINT REFERRED TO HEREIN. 5. THE SAME TOURIST SHALL EMBARK AND DISEMBARK AT THE SAME POINT OF EMBAPKING NOT WITHERADING THAT THE DOINT OF EMBAPKING MAY DIFFED FROM THE EMBARKING NOT WITHSTANDING THAT THE POINT OF EMBARKING MAY DIFFER FROM THE POINT OF DISEMBARKING. 6. TOURISTS TRAVEL AS A GROUP AND THE TOURISTS. THE COMPRISING SUCH A GROUP SHALL EMBARK AND DISEMBARK AS A GROUP AT THE SAME POINT OF EMBARKING NOT WITHSTANDING THAT THE POINT OF EMBARKING MAY DIFFER FROM THE POINT OF DISEMBARKING DISEMBARKING. 7. WHEN TOURISTS ARE CONVEYED THE DRIVER OF THE VEHICLE TO WHICH THIS OPERATING LICENSE RELATES OR ANY OTHER PERSON ACCOMPANYING THE TOURISTS, FURNISHES SUCH TOURISTS WITH INFORMATION OR COMMENTS WITH REGARD TO ANY MATTER, SUCH A DRIVER OR ANY OTHER PERSON MUST BE REGISTERED AS A TOURIST GUIDE FOR THE RELEVANT GEOGRAPHICAL AREA IN WHICH THE CONVEYANCE TAKES PLACE OR BE REGISTERED AS A SPECIALIST TOUR GUIDE (SECTION 21 OF THE TOURISM ACT) TOUR GUIDE APPROPRIATE TO THAT AREA OR RELEVANT MATTER. 8. IN THE CASE OF A VEHICLE TRANSPORTING LESS THAN NINE PASSENGERS THE DRIVER CAN ALSO ACT AS THE TOUR GUIDE PROVIDED THAT HE/SHE IS QUALIFIED TO DO SO DO SO. 9. THE VEHICLE THAT WAS APPROVED FOR THE OPERATIONS SHALL NOT BE ALTERED WITHOUT THE THE GAUTENG PROVINCIAL REGULATORY ENTITY APPROVAL 10. THE AUTHORITY AND CONDITIONS CONTAINED HEREIN MAY BE REVIEWED AT ANY TTME THESE CONDITIONS MUST BE DISPLAYED WITHIN THE VEHICLE AT ALL TIMES. NOTE: THE CONVEYANCE : CH NATIONAL ROUTE CODE: CHARTER TYPE SERVICE. BOARD ROUTE CODE: ORIGIN: FROM POINTS SITUATED WITHIN THE PROVINCE OF GAUTENG. DESCRIPTION: TRIPS MUST BE BETWEEN POINTS SITUATED WITHIN THE PROVINCE OF GAUTENG TO POINTS WITH A COMMON DESTINATION WITHIN THE BOUNDARIES OF THE REPUBLIC OF SOUTH AFRICA AND TRANSPORTING THE SAME GROUP BACK TO THE STARTING POINTS WITHIN THE PROVINCE OF GAUTENG. TIME TABLES: PRE-ARRANGED TRIPS. TIME TABLES: PRE-ARRANGED TRIPS. SERVICE CONDITIONS IMPOSED BY THE GAUTENG PROVINCILA REGULATORY ENTITY: 1. THIS OPERATING LICENSE IS SUBJECT TO ALL RELEVANT PROVISIONS OF THE NATIONAL LAND TRANSPORT ACT 05 OF 2009, THE NATIONAL LAND TRANSPORT REGULATIONS OF 2009, THE REGULATIONS OF GAUTENG PUBLIC TRANSPORT REGULATORY ENTITY OF 2011, NATIONAL ROAD TRAFFIC ACT 93 OF 1996, REGULATIONS IN TERMS OF THE NATIONAL ROAD TRAFFIC ACT, 1996 AND ALL THE BY-LAWS RELEVANT TO THE LOCAL WITHIN THE APPLICANTES AREA OF OPERATION. 2. A VALID CERTIFICATE OF FITNESS (COF) MUST BE SUBMITTED TO THE GAUTENG PROVINCIAL REGULATORY ENTITY ON AN ANNUAL BASIS, THAT IS, ONE YEAR FROM THE THE DATE OF TSSUE. THE DATE OF ISSUE. THE DATE OF ISSUE. 3.THE VEHICLE THAT WAS APPROVED FOR THE OPERATIONS SHALL NOT BE ALTERED WITHOUT THE APPROVAL OF THE GAUTENG PROVINCIAL REGULATORY ENTITY. 4. THE DISTINGUISHING MARK ISSUED WITH THE OPERATING LICENCE MUST BE DISPLAYED ON THE VEHICLE AT ALL TIMES IN THE MANNER PRESCRIBED. 5. THIS SERVICE IS FOR THE CONVEYANCE OF GROUPS OF PASSENGERS ON PRE-ARRANGED TRIPS INCLUDING SPECIAL EVENTS WITH A CHAUFFER DRIVEN VEHICLE. 6. A SPECIAL EVENT MEANS A CULTURAL, MARRIAGE, FUNERALS, RELIGIOUS,

SPORTING (SUPPORTERS OR PARTICIPANTS), RECREATIONAL EVENT, OR ANY ENTERTAINMENT, CONFERENCE, EXHIBITION OR SHOW, WHICH IS TO OCCUR OR BE HELD ON A SPECIFIC DAY OR A NUMBER OF SPECIFIC CONSECUTIVE DAYS AT A PREDETERMINED VENUE OR VENUES 7. THE VEHICLE MUST BE MARKED IN THE PRESCRIBED MANNER. 8. IN THE CASE OF A LONG DISTANCE SERVICE THE HOLDER MUST KEEP IN THE VEHICLE A COMPLETE PASSENGER LIST AS PRESCRIBED, NAMELY, NAME OF PASSENGER, CONTACT PERSON, CONTACT NUMBER AND ADDRESS. 9. THE AUTHORITY AND CONDITIONS CONTAINED HEREIN MAY BE REVIEWED AT ANY THE AUTHORITY AND CONDITIONS CONTAINED HEREIN MAY BE REVIEWED AT ANY 9. TIME. NOTE: THESE CONDITIONS MUST BE DISPLAYED WITHIN THE VEHICLE AT ALL TIMES. OP.8398384. (2) DIPHOFA JK ID NO 8110045589081. (3) DISTRICT: PRETORIA. POSTAL ADDRESS: 155 15TH AVENUE, ALEXANDRA, ALEXANDRA, 2090. (4) NEW APPLICATION. (5) 2 X 28 PASSENGERS. (6) THE CONVEYANCE OF ORGANISED PARTIES. (7) AUTHORITY: THE CONVEYANCE OF: CHARTER TYPE SERVICE: NATIONAL ROUTE CODE: BOARD ROUTE CODE: 8958383 DESTINATION: TO POINTS WITH A COMMON DESTINATION WITHIN THE BOUNDARIES OF THE REPUBLIC OF SOUTH AFRICA AND BACK TO POINTS WITHIN THE PROVINCE OF GAUTENG. ORIGIN: FROM POINTS SITUATED WITHIN THE PROVINCE OF GAUTENG DESCRIPTION: TRIPS MUST BE BETWEEN POINTS SITUATED WITHIN THE PROVINCE OF GAUTENG TO POINTS WITH A COMMON DESTINATION WITHIN THE BOUNDARIES OF THE REPUBLIC OF SOUTH AFRICA AND THE SAME GROUP BACK TO THE STARTING POINTS WITHIN THE PROVINCE OF GAUTENG WITHIN THE PROVINCE OF GAUTENG TIME-TABLES: PRE-ARRANGED TRIPS SERVICE CONDITIONS IMPOSED BY THE GAUTENG PROVINCIAL REGULATORY ENTITY: 1. THIS OPERATING LICENSE IS SUBJECT TO ALL RELEVANT PROVISIONS OF THE NATIONAL LAND TRANSPORT ACT 05 OF 2009, THE NATIONAL LAND TRANSPORT REGULATIONS OF 2009, THE REGULATIONS OF GAUTENG PUBLIC TRANSPORT REGULATORY ENTITY OF 2011, NATIONAL ROAD TRAFFIC ACT 93 OF 1996, REGULATIONS IN TERMS OF THE NATIONAL ROAD TRAFFIC ACT, 1996 AND ALL THE BY-LAWS RELEVANT TO THE LOCAL WITHIN THE APPLICANTES AREA OF OPERATION. 2. A VALID CERTIFICATE OF FITNESS (COF) MUST BE SUBMITTED TO THE GAUTENG PROVINCIAL REGULATORY ENTITY ON AN ANNUAL BASIS, THAT IS, ONE YEAR FROM THE DATE OF ISSUE. DATE OF ISSUE. 3. THE VEHICLE THAT WAS APPROVED FOR THE OPERATIONS SHALL NOT BE ALTERED WITHOUT THE APPROVAL OF THE GAUTENG PROVINCIAL REGULATORY ENTITY. WITHOUT THE APPROVAL OF THE GAUTENG PROVINCIAL REGULATORY ENTITY. 4. THE DISTINGUISHING MARK ISSUED WITH THE OPERATING LICENCE MUST BE DISPLAYED ON THE VEHICLE AT ALL TIMES IN THE MANNER PRESCRIBED. 5. THIS SERVICE IS FOR THE CONVEYANCE OF GROUPS OF PASSENGERS ON PRE-ARRANGED TRIPS INCLUDING SPECIAL EVENTS WITH A CHAUFFER DRIVEN VEHICLE. 6. A SPECIAL EVENT MEANS A CULTURAL, MARRIAGE, FUNERALS, RELIGIOUS, SPORTING (SUPPORTERS OR PARTICIPANTS), RECREATIONAL EVENT, OR ANY ENTERTAINMENT, CONFERENCE, EXHIBITION OR SHOW, WHICH IS TO OCCUR OR BE HELD ON A SPECIFIC DAY OR A NUMBER OF SPECIFIC CONSECUTIVE DAYS AT A PREDETERMINED VENUE OR VENUES. 7. THE VEHICLE MUST BE MARKED IN THE PRESCRIBED MANNER. 8. IN THE CASE OF A LONG DISTANCE SERVICE THE HOLDER MUST KEEP IN THE VEHICLE A COMPLETE PASSENGER LIST AS PRESCRIBED, NAMELY, NAME OF PASSENGER, CONTACT PERSON, CONTACT NUMBER AND ADDRESS. 9. THE AUTHORITY AND CONDITIONS CONTAINED HEREIN MAY BE REVIEWED AT ANY THE AUTHORITY AND CONDITIONS CONTAINED HEREIN MAY BE REVIEWED AT ANY . TIME. NOTE: THESE CONDITIONS MUST BE DISPLAYED WITHIN THE VEHICLE AT ALL TIMES. OP.8398385. (2) MAUBANE SJ ID NO 5911116171086. (3) DISTRICT POSTAL ADDRESS: 4294 EXTENTION 4, SOSHANGUVE, PRETORIA, 0152. (4 APPLICATION. (5) 2 X 4 PASSENGERS. (6) THE CONVEYANCE OF OTHER. (3) DISTRICT: PRETORIA. (4) NEW AUTHORITY: THE CONVEYANCE: METERED TAXI SERVICE. NATIONAL ROUTE CODE: NATIONAL ROUTE CODE: BOARD ROUTE CODE: 8958378 AREA OF OPERATION: MUNICIPAL BOUNDARY OF THE CITY OF TSHWANE. DESTINATION: TO ANY WHERE IN THE REPUBLIC OF SOUTH AFRICA. ORIGIN: THE OPERATOR SHALL BE ENTITLED TO COMMENCE HIS/HER JOURNEY FROM THE HOLDING AREA AT SUNNYPARK IN SUNNYSIDE (CNR.JEPPE AND ESSELEN STREETS). DESCRIPTION: MAY STAND FOR HIRE AT A RANK AS DEFINED ABOVE AND IS AVAILABLE FOR HIRE BY HAILING, BY TELEPHONE OR BY ANY OTHER COMMUNICATION IN THE TSHWANE AREA. TIME-TABLE: NOT APPLICABLE SERVICE CONDITIONS IMPOSED BY THE GAUTENG PROVINCIAL REGULATORY ENTITY: 1. THIS OPERATING LICENSE IS SUBJECT TO ALL RELEVANT PROVISIONS OF THE NATIONAL LAND TRANSPORT ACT 05 OF 2009, THE NATIONAL LAND TRANSPORT REGULATIONS OF 2009, THE REGULATIONS OF GAUTENG PUBLIC TRANSPORT REGULATORY ENTITY OF 2011, NATIONAL ROAD TRAFFIC ACT 93 OF 1996, REGULATIONS IN TERMS OF THE NATIONAL ROAD TRAFFIC ACT, 1996 AND ALL THE BY-LAWS RELEVANT TO THE

LOCAL AUTHORITIES WHERE THE OPERATOR OPERATES. 2. A VALID CERTIFICATE OF FITNESS (COF) MUST BE SUBMITTED TO THE GAUTENG PROVINCIAL REGULATORY ENTITY, ON AN ANNUAL BASIS, THAT IS, ONE YEAR FROM THE DATE OF ISSUE. THE DATE OF ISSUE. 3. THE DISTINGUISHING MARK ISSUED WITH THE OPERATING LICENCE MUST BE DISPLAYED ON THE VEHICLE AT ALL TIMES IN THE MANNER PRESCRIBED. 4. THE OPERATOR IS ALLOWED TO OPERATE A PUBLIC TRANSPORT SERVICE BY MEANS OF A MOTOR VEHICLE WHICH IS DESIGNED, OR LAWFULLY ADAPTED, IN COMPLIANCE WITH THE NATIONAL ROAD TRAFFIC ACT, (ACT NO. 93 OF 1996), TO CARRY FEWER THAN FIVE SEATED PERSONS, INCLUDING THE DRIVER, WHERE THAT VEHICLE: (A) IS AVAILABLE FOR HIRE BY HAILING, BY TELEPHONE OR OTHERWISE; (B) MAY STAND FOR HIRE AT A RANK AS DEFINED ABOVE; AND (C) IS EQUIPPED WITH A SEALED METER CALIBRATED TO THE SPECIFIC VEHICLE IN USE, IN GOOD WORKING ORDER, FOR THE PURPOSE OF DETERMINING THE FARE PAYABLE. PAYABLE 5. METERED TAXIS MAY LEAVE THEIR DEFINED AREAS OF OPERATION IF:VEHICLE: THEY CARRY THE SAME PASSENGERS TO AND FROM THEIR DESTINATIONS OR IF THE TAXI RETURNS EMPTY . THE TAXI RETURNS EMPTY 6. THE VEHICLE MUST BE MARKED IN THE PRESCRIBED MANNER. 7. THE VEHICLE THAT WAS APPROVED FOR THE OPERATIONS SHALL NOT BE ALTERED WITHOUT THE GAUTENG PROVINCIAL REGULATORY ENTITYES APPROVAL. 8. A METERED TAXI MAY BE OPERATED AT A FARE NOT DETERMINED BY THE METER IF THE FARE FOR THE PARTICULAR JOURNEY IS AGREED BEFORE THE JOURNEY BEGINS. 9. THE AUTHORITY AND CONDITIONS CONTAINED HEREIN MAY BE REVIEWED AT ANY TIME. THESE CONDITIONS MUST BE DISPLAYED WITHIN THE VEHICLE AT ALL TIMES. NOTE: OP.8398399. (2) MCHLAULI P ID NO 5902155149083. (3) DISTRICT: PRETORIA. POSTAL ADDRESS: 377 WILFREDROODT STREET, EERSTERUST, PRETORIA, 0022. (4) NEW APPLICATION. (5) 1 X 9 PASSENGERS. (6) THE CONVEYANCE OF OTHER. (7) AUTHORITY: THE CONVEYANCE OF: STAFF TRANSPORT SERVICE AND CHARTER-TYPE SERVICE: NATIONAL ROUTE CODE: BOARD ROUTE CODE: 8958384 DESTINATION: PLATINUM RISK SOLUTION IN PRETORIA UNDER TSHWANE METRO DESTINATION: PLATINUM RISK SOLUTION IN PRETORIA UNDER TSHWANE METRO ORIGIN: EESTERUS. DESCRIPTION: STAFF SERVICE MEANS A PUBLIC TRANSPORT SERVICE BY ROAD PROVIDED BY MEANS OF A VEHICLE OWNED BY AN EMPLOYER OR A VEHICLE PROVIDED BY A PUBLIC TRANSPORT OPERATOR IN TERMS OF A CONTRACT WITH THE EMPLOYER, WHEN USED EXCLUSIVELY FOR THE CONVEYANCE OF THE EMPLOYERES EMPLOYEES; TIME TABLES: THE SCHEDULES FOR THIS SERVICE ARE AS FOLLOWS: DEPARTURES: 06H35 AM TO 07H50 AM RETURN TIMES: 16H30 PM TO 17H30 PM DEATALED ROUTE DESCRIPTION STARTING POINT HOUSE NO: 8 MINJONET STREET AT 06H55 AND COLLECT TEACHER NO 1 AT HOUSE NO: 6 AT 06H57, TURN LEFT AND COLLECT TEACHER NO.2 AT HOUSE NO:23 AT 06H00 AND COLLECT TEACHER NO.3 AT HOUSE NO:27 AT 06H05 FROM THERE NO:23 AT 06H00 AND COLLECT TEACHER NO.3 AT HOUSE NO:27 AT 06H05 FROM THERE NO:23 AT 06H00 AND COLLECT TEACHER NO.4 AND 5, AT 06H08 DRIVE DWWMARDS AND COLLECT TEACHER NO.6 AT 06H10 THEN TURN LEFT AT R104 (CHURCH STREET), TURN RIGHT AT R513 ROAD TO EKANDUSTRIA AND TURN LEFT A R104 (CHURCH STREET), TURN RIGHT AT R513 ROAD TO EKANDUSTRIA AND TURN LEFT AR R104 (CHURCH STREET), TURN RIGHT AT R513 ROAD TO EKANDUSTRIA AND TURN LEFT AND 100 (K573) DO OFF LAOD 1 TEACHER NO.7 AT 06H20 AND TURN BACK AGAIN TO R568, TURN RIGHT AGAIN THEN R568 AND DRIVE STRAIGHT TO KWA-MHLANGA, CROSS MOLOTO ROAD (K573) TO OFF LAOD 1 TEACHER AND TURN BACK TO MOLOTO ROAD DRIVE DUNTI VEZUBUHLE, THEN TURN LEFT TO OFF LOAD ANOTHER AT VEZEBUHLE SENIOR PHASE SCHOOL AT 07H00 AND TURN BACK TO SIPHIWE SCHOOL WITH 3 TEACHERS TO DROP OFF. AFTER SCHOOL PICK UP AT 14H45 FOLLOW THE SAME ROUTE BACK TO BRONKHORSTPRUIT AND THE LAST STAFF IS DROPPED AT 16H30 SERVICE CONDITIONS IMPOSED BY THE GAUTEN PROVINCIAL REGULATORY ENTITY: 1. THIS OPERATING LICENSE IS SUBJECT TO ALL RLEVANT PROVISIONS OF THE NATIONAL LAND TRANSPORT ACT 05 OF 2009, THE NATIONAL LAND TRANSPORT ORIGIN: EESTERUS. SERVICE CONDITIONS IMPOSED BY THE GAUTEN PROVINCIAL REGULATORY ENTITY: 1. THIS OPERATING LICENSE IS SUBJECT TO ALL RELEVANT PROVISIONS OF THE NATIONAL LAND TRANSPORT ACT 05 OF 2009, THE NATIONAL LAND TRANSPORT REGULATIONS OF 2009, THE REGULATIONS OF GAUTENG PUBLIC TRANSPORT REGULATORY ENTITY OF 2011, NATIONAL ROAD TRAFFIC ACT 93 OF 1996, REGULATIONS IN TERMS OF THE NATIONAL ROAD TRAFFIC ACT, 1996 AND ALL THE BY-LAWS RELEVANT TO THE LOCAL AUTHORITIES WHERE THE OPERATOR OPERATES. 2. A VALID CERTIFICATE OF FITNESS (COF) MUST BE SUBMITTED TO THE BOARD ON ANNULL BASIS THAT IS ONE YEAD FROM THE DATE OF ISSUE 2. A VALID CERTIFICATE OF FITNESS (COF) MUST BE SUBMITTED TO THE BOARD ANNUAL BASIS, THAT IS, ONE YEAR FROM THE DATE OF ISSUE. 3. THE DISTINGUISHING MARK ISSUED WITH THE OPERATING LICENCE MUST BE DISPLAYED ON THE VEHICLE AT ALL TIMES IN THE MANNER PRESCRIBED. 4. THE OPERATOR IS ALSO ALLOWED TO TRANSPORT INDIVIDUALS OR GROUPS OF PASSENGERS (LEARNERS AND EDUCATORS) TO AND FROM THEIR EDUCATIONAL INSTITUTION ON UNSCHEDULED TRIPS THAT ARE CONCERNED EXCLUSIVELY WITH EDUCATION-RELATED ACTIVITIES. 5. THE HOLDER OF THIS OPERATING LICENCE MUST HAVE IN THEIR VEHICLE, AT TIMES, A COMPLETED PASSENGER LIST REFLECTING THE NAME, CONTACT PERSON, CONTACT NUMBER AND ADDRESS OF EACH PASSENGER. AT ALL

6. THE VEHICLE THAT WAS APPROVED FOR THE OPERATIONS SHALL NOT BE ALTERED WITHOUT THE THE GAUTENG PROVINCIAL REGULATORY ENTITY APPROVAL. 7. THE AUTHORITY AND CONDITIONS CONTAINED HEREIN MAY BE REVIEWED AT ANY TIME. THESE CONDITIONS MUST BE DISPLAYED WITHIN THE VEHICLE AT ALL TIMES. NOTE: CONVEYANCE OF CHARTER SERVICES: NATIONAL ROUTE CODE: BOARD ROUTE CODE: 8951815 DESTINATION: TO POINTS WITH A COMMON DESTINATION WITHIN THE BOUNDARIES OF THE REPUBLIC OF SOUTH AFRICA AND BACK TO POINTS WITHIN THE PROVINCE OF GAUTENG. GAUTENG. ORIGIN: FROM POINTS SITUATED WITHIN THE PROVINCE OF GAUTENG. DESCRIPTION: TRIPS MUST BE BETWEEN POINTS SITUATED WITHIN THE PROVINCE OF GAUTENG TO POINTS WITH A COMMON DESTINATION WITHIN THE BOUNDARIES OF THE REPUBLIC OF SOUTH AFRICA AND TRANSPORTING THE SAME GROUP BACK TO THE STARTING POINTS WITHIN THE PROVINCE OF GAUTENG. STARTING POINTS WITHIN THE PROVINCE OF GAUTENG. TIME TABLES: PRE-ARRANGED TRIPS. SERVICE CONDITIONS IMPOSED BY THE GAUTENG PRIVINCIAL REGULATORY ENTITY: 1. THIS OPERATING LICENSE IS SUBJECT TO ALL RELEVANT PROVISIONS OF THE NATIONAL LAND TRANSPORT ACT 05 OF 2009, THE NATIONAL LAND TRANSPORT REGULATIONS OF 2009, THE REGULATIONS OF GAUTENG PUBLIC TRANSPORT REGULATORY ENTITY OF 2011, NATIONAL ROAD TRAFFIC ACT 93 OF 1996, REGULATIONS IN TERMS OF THE NATIONAL ROAD TRAFFIC ACT, 1996 AND ALL THE BY-LAWS RELEVANT TO THE LOCAL WITHIN THE APPLICANTES AREA OF OPERATION. 2. A VALID CERTIFICATE OF FITNESS (COF) MUST BE SUBMITTED TO THE GAUTENG PROVINCIAL REGULATORY ENTITY ON AN ANNUAL BASIS, THAT IS, ONE YEAR FROM THE DATE OF ISSUE. ISSUE DATE OF THE VEHICLE THAT WAS APPROVED FOR THE OPERATIONS SHALL NOT BE ALTERED THOUT THE APPROVAL OF THE GAUTENG PROVINCIAL REGULATORY ENTITY. THE DISTINGUISHING MARK ISSUED WITH THE OPERATING LICENCE MUST BE WITHOUT 4. THE DISTINGUISHING MARK ISSUED WITH THE OPERATING LICENCE MUST BE DISPLAYED ON THE VEHICLE AT ALL TIMES IN THE MANNER PRESCRIBED. 5. THIS SERVICE IS FOR THE CONVEYANCE OF GROUPS OF PASSENGERS ON PRE-ARRANGED TRIPS INCLUDING SPECIAL EVENTS WITH A CHAUFFER DRIVEN VEHICLE. 6. A ##SPECIAL EVENT## MEANS A CULTURAL, MARRIAGE, FUNERALS, RELIGIOUS, SPORTING (SUPPORTERS OR PARTICIPANTS), RECREATIONAL EVENT, OR ANY ENTERTAINMENT, CONFERENCE, EXHIBITION OR SHOW, WHICH IS TO OCCUR OR BE HELD ON A SPECIFIC DAY OR A NUMBER OF SPECIFIC CONSECUTIVE DAYS AT A PREDETERMINED VENUE OR VENUESPS INCLUDING SPECIAL EVENTS WITH A CHAUFFER DEDUCT VENUE OF 4. DRIVEN VEHICLE. 7. THE VEHICLE MUST BE MARKED IN THE PRESCRIBED MANNER. 8. IN THE CASE OF A LONG DISTANCE SERVICE THE HOLDER MUST KEEP IN THE VEHICLE A COMPLETE PASSENGER LIST AS PRESCRIBED, NAMELY, NAME OF PASSENGER, CONTACT PERSON, CONTACT NUMBER AND ADDRESS. 9. THE AUTHORITY AND CONDITIONS CONTAINED HEREIN MAY BE REVIEWED AT ANY TIME. THESE CONDITIONS MUST BE DISPLAYED WITHIN THE VEHICLE AT ALL TIMES. NOTE: OP.8398401. (2) MASENGE A ID NO 6510245763083. (3) DISTRICT: PR POSTAL ADDRESS: 1213 12TH FLOOR SALU BUILDING, 255 SCHOEMAN STREET, PRETORIA, 0001. (4) ADDITIONAL VEHICLE. (5) 1 X 4 PASSENGERS. (6) T CONVEYANCE OF OTHER. (7) AUTHORITY: (3) DISTRICT: PRETORIA. THE CONVEYANCE: METERED TAXI SERVICE. NATIONAL ROUTE CODE: NATIONAL ROUTE CODE: BOARD ROUTE CODE: 8958387 AREA OF OPERATION: MUNICIPAL BOUNDARY OF THE CITY OF TSHWANE. DESTINATION: TO ANY WHERE IN THE REPUBLIC OF SOUTH AFRICA. ORIGIN: THE OPERATOR SHALL BE ENTITLED TO COMMENCE HIS/HER JOURNEY FROM THE HOLDING AREA AT SUNNYPARK IN SUNNYSIDE (CNR.JEPPE AND ESSELEN STREETS). DESCRIPTION: MAY STAND FOR HIRE AT A RANK AS DEFINED ABOVE AND IS AVAILABLE FOR HIRE BY HAILING, BY TELEPHONE OR BY ANY OTHER COMMUNICATION IN THE TSHWANE AREA TSHWANE AREA. TIME-TABLE: NOT APPLICABLE SERVICE CONDITIONS IMPOSED BY THE GAUTENG PROVINCIAL REGULATORY ENTITY: 1. THIS OPERATING LICENSE IS SUBJECT TO ALL RELEVANT PROVISIONS OF THE NATIONAL LAND TRANSPORT ACT 05 OF 2009, THE NATIONAL LAND TRANSPORT REGULATIONS OF 2009, THE REGULATIONS OF GAUTENG PUBLIC TRANSPORT REGULATORY ENTITY OF 2011, NATIONAL ROAD TRAFFIC ACT 93 OF 1996, REGULATIONS IN TERMS OF THE NATIONAL ROAD TRAFFIC ACT, 1996 AND ALL THE BY-LAWS RELEVANT TO THE LOCAL AUTHORITIES WHERE THE OPERATOR OPERATES. 2. A VALID CERTIFICATE OF FITNESS (COF) MUST BE SUBMITTED TO THE GAUTENG PROVINCIAL REGULATORY ENTITY, ON AN ANNUAL BASIS, THAT IS, ONE YEAR FROM THE DATE OF ISSUE. THE DATE OF ISSUE. 3. THE DATE OF ISSOE. 3. THE DISTINGUISHING MARK ISSUED WITH THE OPERATING LICENCE MUST BE DISPLAYED ON THE VEHICLE AT ALL TIMES IN THE MANNER PRESCRIBED. 4. THE OPERATOR IS ALLOWED TO OPERATE A PUBLIC TRANSPORT SERVICE BY MEANS OF A MOTOR VEHICLE WHICH IS DESIGNED, OR LAWFULLY ADAPTED, IN COMPLIANCE WITH THE NATIONAL ROAD TRAFFIC ACT, (ACT NO. 93 OF 1996), TO CARRY FEWER THAN FIVE SEATED PERSONS, INCLUDING THE DRIVER, WHERE THAT VEHICLE:

(A) IS AVAILABLE FOR HIRE BY HAILING, BY TELEPHONE OR OTHERWISE; (B) MAY STAND FOR HIRE AT A RANK AS DEFINED ABOVE; AND (C) IS EQUIPPED WITH A SEALED METER CALIBRATED TO THE SPECIFIC VEHICLE IN USE, IN GOOD WORKING ORDER, FOR THE PURPOSE OF DETERMINING THE FARE USE, PAYABLE 5. METERED TAXIS MAY LEAVE THEIR DEFINED AREAS OF OPERATION IF:VEHICLE: . THEY CARRY THE SAME PASSENGERS TO AND FROM THEIR DESTINATIONS OR IF THE TAXI RETURNS EMPTY . THE TAXI RETURNS EMPTY 6. THE VEHICLE MUST BE MARKED IN THE PRESCRIBED MANNER. 7. THE VEHICLE THAT WAS APPROVED FOR THE OPERATIONS SHALL NOT BE ALTERED WITHOUT THE GAUTENG PROVINCIAL REGULATORY ENTITY'S APPROVAL. 8. A METERED TAXI MAY BE OPERATED AT A FARE NOT DETERMINED BY THE METER IF THE FARE FOR THE PARTICULAR JOURNEY IS AGREED BEFORE THE JOURNEY BEGINS. 9. THE AUTHORITY AND CONDITIONS CONTAINED HEREIN MAY BE REVIEWED AT ANY 9. TIME. THESE CONDITIONS MUST BE DISPLAYED WITHIN THE VEHICLE AT ALL TIMES. NOTE: OP.8398409. (2) LEKHOANA TA ID NO 6607115548089. (3) DISTRICT: PRETORIA. POSTAL ADDRESS: 7343 EXT 3A, SOSHANGUVE, 0152. (4) NEW APPLICATION. (5) 1 X 5 PASSENGERS. (6) THE CONVEYANCE OF OTHER. (7) AUTHORITY: AUTHORITY: THE CONVEYANCE: METERED TAXI SERVICE. NATIONAL ROUTE CODE: BOARD ROUTE CODE: 8958386 AREA OF OPERATION: MUNICIPAL BOUNDARY OF THE CITY OF TSHWANE DESTINATION: TO ANY WHERE IN THE REPUBLIC OF SOUTH AFRICA. (THIS MUST BE IN ACCORDANCE WITH THE APPLICATION MADE BEFORE THE GAUTENG PROVINCIAL REGULATORY ENTITY). OPICIN. THE OPERATOR SHALL BE ENTITLED TO COMMENCE HIS/HER JOURNEY FROM THE ORIGIN: THE OPERATOR SHALL BE ENTITLED TO COMMENCE HIS/HER JOURNEY FROM THE HOLDING AREA AT PRETORIA STATION (CNR.PAUL KRUGER AND SCHEIDING STREETS). DESCRIPTION: MAY STAND FOR HIRE AT A RANK AS DEFINED ABOVE AND IS AVAILABLE FOR HIRE BY HAILING, BY TELEPHONE OR BY ANY OTHER COMMUNICATION IN THE TSHWANE AREA. TIME-TABLE: NOT APPLICABLE TIME-TABLE: NOT APPLICABLE SERVICE CONDITIONS IMPOSED BY THE GAUTENG PROVINCIAL REGULATORY ENTITY: 1. THIS OPERATING LICENSE IS SUBJECT TO ALL RELEVANT PROVISIONS OF THE NATIONAL LAND TRANSPORT ACT 05 OF 2009, THE NATIONAL LAND TRANSPORT REGULATIONS OF 2009, THE REGULATIONS OF GAUTENG PUBLIC TRANSPORT REGULATORY ENTITY OF 2011, NATIONAL ROAD TRAFFIC ACT 93 OF 1996, REGULATIONS IN TERMS OF THE NATIONAL ROAD TRAFFIC ACT, 1996 AND ALL THE BY-LAWS RELEVANT TO THE LOCAL AUTHORITIES WHERE THE OPERATOR OPERATES. 2. A VALID CERTIFICATE OF FITNESS (COF) MUST BE SUBMITTED TO THE GAUTENG PROVINCIAL REGULATORY ENTITY., ON AN ANNUAL BASIS, THAT IS, ONE YEAR FROM THE DATE OF JESUE THE DATE OF ISSUE. 3. THE DISTINGUISHING MARK ISSUED WITH THE OPERATING LICENCE MUST BE DISPLAYED ON THE VEHICLE AT ALL TIMES IN THE MANNER PRESCRIBED. 4.THE OPERATOR IS ALLOWED TO OPERATE A PUBLIC TRANSPORT SERVICE BY MEANS OF A MOTOR VEHICLE WHICH IS DESIGNED, OR LAWFULLY ADAPTED, IN COMPLIANCE WITH THE NATIONAL ROAD TRAFFIC ACT, (ACT NO. 93 OF 1996), TO CARRY FEWER THAN FIVE SEATED PERSONS, INCLUDING THE DRIVER, WHERE THAT VEHICLE: (A) IS AVAILABLE FOR HIRE BY HAILING, BY TELEPHONE OR OTHERWISE; (B) MAY STAND FOR HIRE AT A RANK AS DEFINED ABOVE; AND (C) IS EQUIPPED WITH A SEALED METER CALIBRATED TO THE SPECIFIC VEHICLE IN USE, IN GOOD WORKING ORDER, FOR THE PURPOSE OF DETERMINING THE FARE PAYABLE. THE DATE OF ISSUE PAYÁBLE 5. METERED TAXIS MAY LEAVE THEIR DEFINED AREAS OF OPERATION IF: . THEY CARRY THE SAME PASSENGERS TO AND FROM THEIR DESTINATIONS OR IF THE TAXI RETURNS EMPTY. . THE TAXI RETURNS EMPTY. 6. THE VEHICLE MUST BE MARKED IN THE PRESCRIBED MANNER. 7. THE VEHICLE THAT WAS APPROVED FOR THE OPERATIONS SHALL NOT BE ALTERED WITHOUT THE GAUTENG PROVINCIAL REGULATORY ENTITY'S APPROVAL. 8. A METERED TAXI MAY BE OPERATED AT A FARE NOT DETERMINED BY THE METER IF THE FARE FOR THE PARTICULAR JOURNEY IS AGREED BEFORE THE JOURNEY BEGINS. 9. THE AUTHORITY AND CONDITIONS CONTAINED HEREIN MAY BE REVIEWED AT ANY TIME. THESE CONDITIONS MUST BE DISPLAYED WITHIN THE VEHICLE AT ALL TIMES. NOTE: OP.8398410. (2) LEKHOANA TA ID NO 6607115548089. (3) DISTRICT: PRETORIA. POSTAL ADDRESS: 7343 EXT 3A, SOSHANGUVE, 0152. (4) NEW APPLICATION. (5) 1 X 5 PASSENGERS. (6) THE CONVEYANCE OF OTHER. (7) **AUTHORITY:** THE CONVEYANCE: METERED TAXI SERVICE. NATIONAL ROUTE CODE: BOARD ROUTE CODE: 8958385 AREA OF OPERATION: MUNICIPAL BOUNDARY OF THE CITY OF TSHWANE DESTINATION: TO ANY WHERE IN THE REPUBLIC OF SOUTH AFRICA. (THIS MU ACCORDANCE WITH THE APPLICATION MADE BEFORE THE GAUTENG PROVINCIAL REGULATORY ENTITY). (THIS MUST BE IN

ORIGIN: THE OPERATOR SHALL BE ENTITLED TO COMMENCE HIS/HER JOURNEY FROM THE HOLDING AREA AT PRETORIA STATION (CNR.PAUL KRUGER AND SCHEIDING STREETS). DESCRIPTION: MAY STAND FOR HIRE AT A RANK AS DEFINED ABOVE AND IS AVAILABLE FOR HIRE BY HAILING, BY TELEPHONE OR BY ANY OTHER COMMUNICATION IN THE TSHWANE AREA.

TSHWANE AREA. TIME-TABLE: NOT APPLICABLE SERVICE CONDITIONS IMPOSED BY THE GAUTENG PROVINCIAL REGULATORY ENTITY: 1. THIS OPERATING LICENSE IS SUBJECT TO ALL RELEVANT PROVISIONS OF THE NATIONAL LAND TRANSPORT ACT 05 OF 2009, THE NATIONAL LAND TRANSPORT REGULATIONS OF 2009, THE REGULATIONS OF GAUTENG PUBLIC TRANSPORT REGULATORY ENTITY OF 2011, NATIONAL ROAD TRAFFIC ACT 93 OF 1996, REGULATIONS IN TERMS OF THE NATIONAL ROAD TRAFFIC ACT, 1996 AND ALL THE BY-LAWS RELEVANT TO THE LOCAL AUTHORITIES WHERE THE OPERATOR OPERATES. 2. A VALID CERTIFICATE OF FITNESS (COF) MUST BE SUBMITTED TO THE GAUTENG PROVINCIAL REGULATORY ENTITY., ON AN ANNUAL BASIS, THAT IS, ONE YEAR FROM THE DATE OF ISSUE.

THE DATE OF ISSUE.

THE DATE OF ISSUE. 3. THE DISTINGUISHING MARK ISSUED WITH THE OPERATING LICENCE MUST BE DISPLAYED ON THE VEHICLE AT ALL TIMES IN THE MANNER PRESCRIBED. 4.THE OPERATOR IS ALLOWED TO OPERATE A PUBLIC TRANSPORT SERVICE BY MEANS OF A MOTOR VEHICLE WHICH IS DESIGNED, OR LAWFULLY ADAPTED, IN COMPLIANCE WITH THE NATIONAL ROAD TRAFFIC ACT, (ACT NO. 93 OF 1996), TO CARRY FEWER THAN FIVE SEATED PERSONS, INCLUDING THE DRIVER, WHERE THAT VEHICLE: (A) IS AVAILABLE FOR HIRE BY HAILING, BY TELEPHONE OR OTHERWISE; (B) MAY STAND FOR HIRE AT A RANK AS DEFINED ABOVE; AND (C) IS EQUIPPED WITH A SEALED METER CALIBRATED TO THE SPECIFIC VEHICLE IN USE, IN GOOD WORKING ORDER, FOR THE PURPOSE OF DETERMINING THE FARE PAYABLE.

PAYABLE

5. METERED TAXIS MAY LEAVE THEIR DEFINED AREAS OF OPERATION IF: . THEY CARRY THE SAME PASSENGERS TO AND FROM THEIR DESTINATIONS OR IF THE TAXI RETURNS EMPTY.

6. THE TAAL RELOKNS EMPILE 6. THE VEHICLE MUST BE MARKED IN THE PRESCRIBED MANNER. 7. THE VEHICLE THAT WAS APPROVED FOR THE OPERATIONS SHALL NOT BE ALTERED WITHOUT THE GAUTENG PROVINCIAL REGULATORY ENTITY'S APPROVAL. 8. A METERED TAXI MAY BE OPERATED AT A FARE NOT DETERMINED BY THE METER IF THE FARE FOR THE PARTICULAR JOURNEY IS AGREED BEFORE THE JOURNEY BEGINS. 9. THE AUTHORITY AND CONDITIONS CONTAINED HEREIN MAY BE REVIEWED AT ANY TIME.

THESE CONDITIONS MUST BE DISPLAYED WITHIN THE VEHICLE AT ALL TIMES. NOTE:

OP.8398411. (2) NGOBENE SR ID NO 8303145691085. (3) DISTRICT: PRETORIA. POSTAL ADDRESS: 672 MOYHIBE DRIVE, ZITHIBENI, BRONKHORSTPRUIT, 1024. (4) NEW APPLICATION. (5) 1 X 22 PASSENGERS. (6) THE CONVEYANCE OF ORGANISED PARTIES. (7) AUTHORITY: THE CONVEYANCE OF: CHARTER TYPE SERVICE: NATIONAL ROUTE CODE: DODD DOUTE CODE: BOARD ROUTE CODE: 8958397 DESTINATION:TO POINTS WITH A COMMON DESTINATION WITHIN THE BOUNDARIES OF THE REPUBLIC OF SOUTH AFRICA AND BACK TO POINTS WITHIN THE PROVINCE OF GAUTENG. ORIGIN: FROM POINTS SITUATED WITHIN THE PROVINCE OF GAUTENG DESCRIPTION: TRIPS MUST BE BETWEEN POINTS SITUATED WITHIN THE PROVINCE OF GAUTENG TO POINTS WITH A COMMON DESTINATION WITHIN THE BOUNDARIES OF THE REPUBLIC OF SOUTH AFRICA AND THE SAME GROUP BACK TO THE STARTING POINTS WITHIN THE PROVINCE OF GAUTENG WITHIN THE PROVINCE OF GAUTENG TIME-TABLES: PRE-ARRANGED TRIPS SERVICE CONDITIONS IMPOSED BY THE GAUTENG PROVINCIAL REGULATORY ENTITY: 1. THIS OPERATING LICENSE IS SUBJECT TO ALL RELEVANT PROVISIONS OF THE NATIONAL LAND TRANSPORT ACT 05 OF 2009, THE NATIONAL LAND TRANSPORT REGULATIONS OF 2009, THE REGULATIONS OF GAUTENG PUBLIC TRANSPORT REGULATORY ENTITY OF 2011, NATIONAL ROAD TRAFFIC ACT 93 OF 1996, REGULATIONS IN TERMS OF THE NATIONAL ROAD TRAFFIC ACT, 1996 AND ALL THE BY-LAWS RELEVANT TO THE LOCAL WITHIN THE APPLICANTES AREA OF OPERATION. 2. A VALID CERTIFICATE OF FITNESS (COF) MUST BE SUBMITTED TO THE GAUTENG PROVINCIAL REGULATORY ENTITY ON AN ANNUAL BASIS, THAT IS, ONE YEAR FROM THE DATE OF ISSUE. 3. THE VEHICLE THAT WAS APPROVED FOR THE OPERATIONS SHALL NOT BE ALTERED 3. THE VEHICLE THAT WAS APPROVED FOR THE OPERATIONS SHALL NOT BE ALTERED WITHOUT THE APPROVAL OF THE GAUTENG PROVINCIAL REGULATORY ENTITY. 4. THE DISTINGUISHING MARK ISSUED WITH THE OPERATING LICENCE MUST BE 4. THE DISTINGUISHING MARK ISSUED WITH THE OPERATING LICENCE MUST BE DISPLAYED ON THE VEHICLE AT ALL TIMES IN THE MANNER PRESCRIBED. 5. THIS SERVICE IS FOR THE CONVEYANCE OF GROUPS OF PASSENGERS ON PRE-ARRANGED TRIPS INCLUDING SPECIAL EVENTS WITH A CHAUFFER DRIVEN VEHICLE. 6. A SPECIAL EVENT MEANS A CULTURAL, MARRIAGE, FUNERALS, RELIGIOUS, SPORTING (SUPPORTERS OR PARTICIPANTS), RECREATIONAL EVENT, OR ANY ENTERTAINMENT, CONFERENCE, EXHIBITION OR SHOW, WHICH IS TO OCCUR OR BE HELD ON A SPECIFIC DAY OR A NUMBER OF SPECIFIC CONSECUTIVE DAYS AT A PREDETERMINED VENUE OR VENUES. 7. THE VEHICLE MUST BE MARKED IN THE PRESCRIBED MANNER. 8. IN THE CASE OF A LONG DISTANCE SERVICE THE HOLDER MUST KEEP IN THE VEHICLE A COMPLETE PASSENGER LIST AS PRESCRIBED, NAMELY, NAME OF PASSENGER, CONTACT PERSON, CONTACT NUMBER AND ADDRESS. 9. THE AUTHORITY AND CONDITIONS CONTAINED HEREIN MAY BE REVIEWED AT ANY TIME. THESE CONDITIONS MUST BE DISPLAYED WITHIN THE VEHICLE AT ALL TIMES. NOTE: OP.8398412. (2) ASHTONS SELF DRIVE CC ID NO 9230810230048. (3) DISTRICT: PRETORIA. POSTAL ADDRESS: 10 VLEILOERIE, WILKINSON STREET, KILNERPARK, 0186. (4) ADDITIONAL VEHICLE. (5) 2 X 22 PASSENGERS. (6) THE CONVEYANCE OF TOURISTS. (7) AUTHORITY: THE CONVEYANCE OF: TOURIST SERVICE: NATIONAL ROUTE CODE: BOARD ROUTE CODE: 8958388 DESTINATION: TO ALL TOURIST ATTRACTIONS WITHIN THE REPUBLIC OF SOUTH AFRICA. FROM POINTS WITHIN GAUTENG ORIGIN: DESCRIPTION: TOURIST AND THEIR PERSONAL EFFECTS FROM POINTS WITHIN GAUTENG TO TOURIST ATTRACTIONS WITHIN THE REPUBLIC OF SOUTH AFRICA AND RETURN. TIME TABLES: ON PRE-ARRANGED TRIPS TIME TABLES: ON PRE-ARRANGED TRIPS SERVICE CONDITIONS IMPOSED BY THE GAUTENG PROVINCIAL REGULATORY ENTITY: 1. THIS OPERATING LICENSE IS SUBJECT TO ALL RELEVANT PROVISIONS OF THE NATIONAL LAND TRANSPORT ACT 05 OF 2009, THE NATIONAL LAND TRANSPORT REGULATIONS OF 2009, THE REGULATIONS OF GAUTENG PUBLIC TRANSPORT REGULATORY ENTITY OF 2011, NATIONAL ROAD TRAFFIC ACT 93 OF 1996, REGULATIONS IN TERMS OF THE NATIONAL ROAD TRAFFIC ACT, 1996 AND ALL THE BY-LAWS RELEVANT TO THE LOCAL AUTHORITIES WHERE THE OPERATOR OPERATES. 2. A VALID CERTIFICATE OF FITNESS (COF) MUST BE SUBMITTED TO THE GAUTENG PROVINCIAL REGULATORY ENTITY ON AN ANNUAL BASIS, THAT IS, ONE YEAR FROM THE DATE OF ISSUE. DATE OF ISSUE. 3. THE DISTINGUISHING MARK ISSUED WITH THE OPERATING LICENCE MUST BE DISPLAYED ON THE VEHICLE AT ALL TIMES IN THE MANNER PRESCRIBED. 4. NO DAILY SCHEDULED SERVICES OPERATING IN ACCORDANCE WITH A TIMETABLE WILL BE UNDERTAKEN BY THE HOLDER OF THIS OPERATING LICENSE IN TERMS OF THIS AUTHORITY FROM ANY POINT REFERRED TO IN THE SAID AUTHORITY TO ANY OTHER POINT REFERRED TO HEREIN. 5. THE SAME TOURIST SHALL EMBARK AND DISEMBARK AT THE SAME POINT OF EMBARKING MAY DIFFER FROM THE POINT OF DISEMBARKING. 6. TOURISTS TRAVEL AS A GROUP AND THE TOURISTS. THE COMPRISING SUCH A GROUP SHALL EMBARK AND DISEMBARK AS A GROUP AT THE SAME POINT OF EMBARKING NOT WITHSTANDING THAT THE POINT OF EMBARKING MAY DIFFER FROM THE POINT OF DISEMBARKING DISEMBARKING. 7. WHEN TOURISTS ARE CONVEYED THE DRIVER OF THE VEHICLE TO WHICH THIS OPERATING LICENSE RELATES OR ANY OTHER PERSON ACCOMPANYING THE TOURISTS, FURNISHES SUCH TOURISTS WITH INFORMATION OR COMMENTS WITH REGARD TO ANY MATTER, SUCH A DRIVER OR ANY OTHER PERSON MUST BE REGISTERED AS A TOURIST GUIDE FOR THE RELEVANT GEOGRAPHICAL AREA IN WHICH THE CONVEYANCE TAKES PLACE OR BE REGISTERED AS A SPECIALIST TOUR GUIDE (SECTION 21 OF THE TOURISM ACT) TOUR GUIDE APPROPRIATE TO THAT AREA OR RELEVANT MATTER. 8. IN THE CASE OF A VEHICLE TRANSPORTING LESS THAN NINE PASSENGERS THE DRIVER CAN ALSO ACT AS THE TOUR GUIDE PROVIDED THAT HE/SHE IS QUALIFIED TO DO SO. DO SO. 9. THE VEHICLE THAT WAS APPROVED FOR THE OPERATIONS SHALL NOT BE ALTERED WITHOUT THE THE GAUTENG PROVINCIAL REGULATORY ENTITY APPROVAL 10. THE AUTHORITY AND CONDITIONS CONTAINED HEREIN MAY BE REVIEWED AT ANY 9. TIME. THESE CONDITIONS MUST BE DISPLAYED WITHIN THE VEHICLE AT ALL TIMES. NOTE: OP.8398413. (2) ASHTONS SELF DRIVE CC ID NO 9230810230048. (3) DISTRICT: PRETORIA. POSTAL ADDRESS: 10 VLEILOERIE, WILKINSON STREET, KILNERPARK, 0186. (4) ADDITIONAL VEHICLE. (5) 1 X 14 PASSENGERS. (6) THE CONVEYANCE OF TOURISTS. (7) AUTHORITY: THE CONVEYANCE OF: TOURIST SERVICE: NATIONAL ROUTE CODE: BOARD ROUTE CODE: 8958381 DESTINATION: TO ALL TOURIST ATTRACTIONS WITHIN THE REPUBLIC OF SOUTH AFRICA. ORIGIN: FROM POINTS WITHIN GAUTENG ORIGIN: FROM POINTS WITHIN GAUTENG DESCRIPTION: TOURIST AND THEIR PERSONAL EFFECTS FROM POINTS WITHIN GAUTENG TO TOURIST ATTRACTIONS WITHIN THE REPUBLIC OF SOUTH AFRICA AND RETURN. TIME TABLES: ON PRE-ARRANGED TRIPS SERVICE CONDITIONS IMPOSED BY THE GAUTENG PROVINCIAL REGULATORY ENTITY: 1. THIS OPERATING LICENSE IS SUBJECT TO ALL RELEVANT PROVISIONS OF THE NATIONAL LAND TRANSPORT ACT 05 OF 2009, THE NATIONAL LAND TRANSPORT REGULATIONS OF 2009, THE REGULATIONS OF GAUTENG PUBLIC TRANSPORT REGULATORY ENTITY OF 2011, NATIONAL ROAD TRAFFIC ACT 93 OF 1996, REGULATIONS IN TERMS OF THE NATIONAL ROAD TRAFFIC ACT, 1996 AND ALL THE BY-LAWS RELEVANT TO THE LOCAL AUTHORITIES WHERE THE OPERATOR OPERATES. 2. A VALID CERTIFICATE OF FITNESS (COF) MUST BE SUBMITTED TO THE GAUTENG 2. A VALID CERTIFICATE OF FITNESS (COF) MUST BE SUBMITTED TO THE GAUTENG

No. 37634 19

PROVINCIAL REGULATORY ENTITY ON AN ANNUAL BASIS, THAT IS, ONE YEAR FROM THE DATE OF ISSUE. DATE OF ISSUE. 3. THE DISTINGUISHING MARK ISSUED WITH THE OPERATING LICENCE MUST BE DISPLAYED ON THE VEHICLE AT ALL TIMES IN THE MANNER PRESCRIBED. 4. NO DAILY SCHEDULED SERVICES OPERATING IN ACCORDANCE WITH A TIMETABLE WILL BE UNDERTAKEN BY THE HOLDER OF THIS OPERATING LICENSE IN TERMS OF THIS AUTHORITY FROM ANY POINT REFERRED TO IN THE SAID AUTHORITY TO ANY OTHER POINT REFERRED TO HEREIN. POINT REFERRED TO HEREIN.
5. THE SAME TOURIST SHALL EMBARK AND DISEMBARK AT THE SAME POINT OF EMBARKING MAY DIFFER FROM THE POINT OF DISEMBARKING.
6. TOURISTS TRAVEL AS A GROUP AND THE TOURISTS. THE COMPRISING SUCH A GROUP SHALL EMBARK AND DISEMBARK AS A GROUP AT THE SAME POINT OF EMBARKING NOT WITHSTANDING THAT THE POINT OF EMBARKING MAY DIFFER FROM THE POINT OF DISEMBARKING DISEMBARKING. 7. WHEN TOURISTS ARE CONVEYED THE DRIVER OF THE VEHICLE TO WHICH THIS OPERATING LICENSE RELATES OR ANY OTHER PERSON ACCOMPANYING THE TOURISTS, FURNISHES SUCH TOURISTS WITH INFORMATION OR COMMENTS WITH REGARD TO ANY MATTER, SUCH A DRIVER OR ANY OTHER PERSON MUST BE REGISTERED AS A TOURIST GUIDE FOR THE RELEVANT GEOGRAPHICAL AREA IN WHICH THE CONVEYANCE TAKES PLACE OR BE REGISTERED AS A SPECIALIST TOUR GUIDE (SECTION 21 OF THE TOURISM ACT) TOUR GUIDE APPROPRIATE TO THAT AREA OR RELEVANT MATTER. 8. IN THE CASE OF A VEHICLE TRANSPORTING LESS THAN NINE PASSENGERS THE DRIVER CAN ALSO ACT AS THE TOUR GUIDE PROVIDED THAT HE/SHE IS QUALIFIED TO DO SO. DO SO. 9. THE VEHICLE THAT WAS APPROVED FOR THE OPERATIONS SHALL NOT BE ALTERED WITHOUT THE THE GAUTENG PROVINCIAL REGULATORY ENTITY APPROVAL 10. THE AUTHORITY AND CONDITIONS CONTAINED HEREIN MAY BE REVIEWED AT ANY TIME. NOTE: THESE CONDITIONS MUST BE DISPLAYED WITHIN THE VEHICLE AT ALL TIMES. OP.8398453. (2) SA MASANGO TRADING ENTERPRISE(PTY)LTD ID NO 201219889307. (3) DISTRICT: PRETORIA. POSTAL ADDRESS: 835 SECTION F, EKANGALA, EKANGALA, 1021. (4) NEW APPLICATION. (5) 1 X 15 PASSENGERS. (6) THE CONVEYANCE OF ORGANISED PARTIES. (7) AUTHORITY: THE CONVEYANCE OF: CHARTER TYPE SERVICE: NATIONAL ROUTE CODE: PONDE ROUTE CODE: BOARD ROUTE CODE: 8958400 DESTINATION:TO POINTS WITH A COMMON DESTINATION WITHIN THE BOUNDARIES OF THE REPUBLIC OF SOUTH AFRICA AND BACK TO POINTS WITHIN THE PROVINCE OF GAUTENG. ORIGIN: FROM POINTS SITUATED WITHIN THE PROVINCE OF GAUTENG DESCRIPTION: TRIPS MUST BE BETWEEN POINTS SITUATED WITHIN THE PROVINCE OF GAUTENG TO POINTS WITH A COMMON DESTINATION WITHIN THE BOUNDARIES OF THE REPUBLIC OF SOUTH AFRICA AND THE SAME GROUP BACK TO THE STARTING POINTS WITHIN THE PROVINCE OF GAUTENG TIME-TABLES: PRE-ARRANGED TRIPS TIME-TABLES: PRE-ARRANGED TRIPS SERVICE CONDITIONS IMPOSED BY THE GAUTENG PROVINCIAL REGULATORY ENTITY: 1. THIS OPERATING LICENSE IS SUBJECT TO ALL RELEVANT PROVISIONS OF THE NATIONAL LAND TRANSPORT ACT 05 OF 2009, THE NATIONAL LAND TRANSPORT REGULATIONS OF 2009, THE REGULATIONS OF GAUTENG PUBLIC TRANSPORT REGULATORY ENTITY OF 2011, NATIONAL ROAD TRAFFIC ACT 93 OF 1996, REGULATIONS IN TERMS OF THE NATIONAL ROAD TRAFFIC ACT, 1996 AND ALL THE BY-LAWS RELEVANT TO THE LOCAL WITHIN THE APPLICANTES AREA OF OPERATION. 2. A VALID CERTIFICATE OF FITNESS (COF) MUST BE SUBMITTED TO THE GAUTENG PROVINCIAL REGULATORY ENTITY ON AN ANNUAL BASIS, THAT IS, ONE YEAR FROM THE DATE OF JSSUE DATE OF ISSUE. 3. THE VEHICLE THAT WAS APPROVED FOR THE OPERATIONS SHALL NOT BE ALTERED WITHOUT THE APPROVAL OF THE GAUTENG PROVINCIAL REGULATORY ENTITY. 4. THE DISTINGUISHING MARK ISSUED WITH THE OPERATING LICENCE MUST BE DISPLAYED ON THE VEHICLE AT ALL TIMES IN THE MANNER PRESCRIBED. 5. THIS SERVICE IS FOR THE CONVEYANCE OF GROUPS OF PASSENGERS ON PRE-ARRANGED TRIPS INCLUDING SPECIAL EVENTS WITH A CHAUFFER DRIVEN VEHICLE. 6. A SPECIAL EVENT MEANS A CULTURAL, MARRIAGE, FUNERALS, RELIGIOUS, SPORTING (SUPPORTERS OR PARTICIPANTS), RECREATIONAL EVENT, OR ANY ENTERTAINMENT, CONFERENCE, EXHIBITION OR SHOW, WHICH IS TO OCCUR OR BE HELD ON A SPECIFIC DAY OR A NUMBER OF SPECIFIC CONSECUTIVE DAYS AT A PREDETERMINED VENUE OR VENUES. 7. THE VEHICLE MUST BE MARKED IN THE PRESCRIBED MANNER. 8. IN THE CASE OF A LONG DISTANCE SERVICE THE HOLDER MUST KEEP IN THE VEHICLE A COMPLETE PASSENGER LIST AS PRESCRIBED, NAMELY, NAME OF PASSENGER, CONTACT PERSON, CONTACT NUMBER AND ADDRESS. 9. THE AUTHORITY AND CONDITIONS CONTAINED HEREIN MAY BE REVIEWED AT ANY TIME. DATE OF ISSUE. TIME. THESE CONDITIONS MUST BE DISPLAYED WITHIN THE VEHICLE AT ALL TIMES. NOTE: OP.8398454. (2) NQAGU TRADING ENTERPRISE ID NO 201011646423. (3) DISTRICT: PRETORIA. POSTAL ADDRESS: PO BOX 194, BRONKHORSTSPRUIT, BRONKHORSTSPRUIT, 1020. (4) NEW APPLICATION. (5) 1 X 22 PASSENGERS. (6)

THE CONVEYANCE OF ORGANISED PARTIES. (7) THE CONVEYANCE OF: CHARTER TYPE SERVICE: NATIONAL ROUTE CODE: (7) AUTHORITY: BOARD ROUTE CODE: 8958399 DESTINATION:TO POINTS WITH A COMMON DESTINATION WITHIN THE BOUNDARIES OF THE REPUBLIC OF SOUTH AFRICA AND BACK TO POINTS WITHIN THE PROVINCE OF GAUTENG. ORIGIN: FROM POINTS SITUATED WITHIN THE PROVINCE OF GAUTENG DESCRIPTION: TRIPS MUST BE BETWEEN POINTS SITUATED WITHIN THE PROVINCE OF GAUTENG TO POINTS WITH A COMMON DESTINATION WITHIN THE BOUNDARIES OF THE REPUBLIC OF SOUTH AFRICA AND THE SAME GROUP BACK TO THE STARTING POINTS WITHIN THE PROVINCE OF GAUTENG WITHIN THE PROVINCE OF GAUTENG TIME-TABLES: PRE-ARRANGED TRIPS SERVICE CONDITIONS IMPOSED BY THE GAUTENG PROVINCIAL REGULATORY ENTITY: 1. THIS OPERATING LICENSE IS SUBJECT TO ALL RELEVANT PROVISIONS OF THE NATIONAL LAND TRANSPORT ACT 05 OF 2009, THE NATIONAL LAND TRANSPORT REGULATIONS OF 2009, THE REGULATIONS OF GAUTENG PUBLIC TRANSPORT REGULATORY ENTITY OF 2011, NATIONAL ROAD TRAFFIC ACT 93 OF 1996, REGULATIONS IN TERMS OF THE NATIONAL ROAD TRAFFIC ACT, 1996 AND ALL THE BY-LAWS RELEVANT TO THE LOCAL WITHIN THE APPLICANTES AREA OF OPERATION. 2. A VALID CERTIFICATE OF FITNESS (COF) MUST BE SUBMITTED TO THE GAUTENG PROVINCIAL REGULATORY ENTITY ON AN ANNUAL BASIS, THAT IS, ONE YEAR FROM THE DATE OF ISSUE. DATE OF ISSUE. 3. THE VEHICLE THAT WAS APPROVED FOR THE OPERATIONS SHALL NOT BE ALTERED WITHOUT THE APPROVAL OF THE GAUTENG PROVINCIAL REGULATORY ENTITY. 4. THE DISTINGUISHING MARK ISSUED WITH THE OPERATING LICENCE MUST BE DISPLAYED ON THE VEHICLE AT ALL TIMES IN THE MANNER PRESCRIBED. 5. THIS SERVICE IS FOR THE CONVEYANCE OF GROUPS OF PASSENGERS ON PRE-ARRANGED TRIPS INCLUDING SPECIAL EVENTS WITH A CHAUFFER DRIVEN VEHICLE. 6. A SPECIAL EVENT MEANS A CULTURAL, MARRIAGE, FUNERALS, RELIGIOUS, SPORTING (SUPPORTERS OR PARTICIPANTS), RECREATIONAL EVENT, OR ANY ENTERTAINMENT, CONFERENCE, EXHIBITION OR SHOW, WHICH IS TO OCCUR OR BE HELD ON A SPECIFIC DAY OR A NUMBER OF SPECIFIC CONSECUTIVE DAYS AT A PREDETERMINED VENUE OR VENUES. 7. THE VEHICLE MUST BE MARKED IN THE PRESCRIBED MANNER. 8. IN THE CASE OF A LONG DISTANCE SERVICE THE HOLDER MUST KEEP IN THE VEHICLE A COMPLETE PASSENGER LIST AS PRESCRIBED, NAMELY, NAME OF PASSENGER, CONTACT PERSON, CONTACT NUMBER AND ADDRESS. 9. THE AUTHORITY AND CONDITIONS CONTAINED HEREIN MAY BE REVIEWED AT ANY TIME. ISSUE. DATE OF TIME. THESE CONDITIONS MUST BE DISPLAYED WITHIN THE VEHICLE AT ALL TIMES. NOTE: OP.8398462. (2) CHABALALA PS ID NO 8204305616088. POSTAL ADDRESS: 3146 STINKWATER, NEWSTAND, HAMMANSKRAAL, 0400. (4) TRANSFER OF PERMIT, PERMIT NO. 7070112/0 FROM TSHABALALA HJ (15 X PASSENGERS, DISTRICT: PRETORIA). (7) AUTHORITY AS IN LAST MENTIONED PERMIT(S). OP.8398476. (2) MOLOBELA JP ID NO 6903195525083. (3) DISTRICT: PRETORIA. POSTAL ADDRESS: 9 PERITIAM STR, PHILIPNEL PARK, PRETORIA WEST, 0186. (4) NEW APPLICATION. (5) 1 X 7 PASSENGERS. (6) THE CONVEYANCE OF OTHER. (7) AUTHORITY: THE CONVEYANCE OF: TOURIST SERVICE AND CHARTER TYPE SERVICE: NATIONAL ROUTE CODE: BOARD ROUTE CODE:8958401 DESTINATION: TO ALL TOURIST ATTRACTIONS WITHIN THE REPUBLIC OF SOUTH AFRICA. ORIGIN: FROM POINTS WITHIN GAUTENG DESCRIPTION: TOURISTS AND THEIR PERSONAL EFFECTS FROM POINTS WITHIN GAUTENG TO TOURIST ATTRACTIONS WITHIN THE REPUBLIC OF SOUTH AFRICA AND RETURN. TABLES: ON PRE-ARRANGED TRIPS SERVICE CONDITIONS IMPOSED BY THE GAUTENG PROVINCIAL REGULATORY ENTITY: 1. THIS OPERATING LICENSE IS SUBJECT TO ALL RELEVANT PROVISIONS OF THE NATIONAL LAND TRANSPORT ACT 05 OF 2009, THE NATIONAL LAND TRANSPORT TRANSPORT REGULATIONS OF 2009, THE REGULATIONS OF GAUTENG PUBLIC TRANSPORT ENTITY OF 2011, NATIONAL ROAD TRAFFIC ACT 93 OF 1996, REGULATIONS IN TERMS OF THE NATIONAL ROAD TRAFFIC ACT, 1996 AND ALL THE BY-LAWS RELEVANT TO THE LOCAL AUTHORITIES WHERE THE OPERATOR OPERATES. 2. A VALID CERTIFICATE OF FITNESS (COF) MUST BE SUBMITTED TO THE GAUTENG PROVINCIAL REGULATORY ENTITY ON AN ANNUAL BASIS, THAT IS, ONE YEAR FROM THE DATE OF ISSUE. AFRICA. DATE OF ISSUE DATE OF ISSUE. 3. THE DISTINGUISHING MARK ISSUED WITH THE OPERATING LICENCE MUST BE DISPLAYED ON THE VEHICLE AT ALL TIMES IN THE MANNER PRESCRIBED. 4. NO DAILY SCHEDULED SERVICES OPERATING IN ACCORDANCE WITH A TIMETABLE WILL BE UNDERTAKEN BY THE HOLDER OF THIS OPERATING LICENSE IN TERMS OF THIS AUTHORITY FROM ANY POINT REFERRED TO IN THE SAID AUTHORITY TO ANY OTHER POINT REFERRED TO HEREIN. 5. THE SAME TOURIST SHALL EMBARK AND DISEMBARK AT THE SAME POINT OF EMBARKING NOT WITHSTANDING THAT THE POINT OF EMBARKING MAY DIFFER FROM THE

POINT OF DISEMBARKING. 6. TOURISTS TRAVEL AS A GROUP AND THE TOURISTS. THE COMPRISING SUCH A GROUP SHALL EMBARK AND DISEMBARK AS A GROUP AT THE SAME POINT OF EMBARKING NOT WITHSTANDING THAT THE POINT OF EMBARKING MAY DIFFER FROM THE POINT OF THE COMPRISING SUCH A GROUP DISEMBARKING 7. WHEN TOURISTS ARE CONVEYED THE DRIVER OF THE VEHICLE TO WHICH THIS OPERATING LICENSE RELATES OR ANY OTHER PERSON ACCOMPANYING THE TOURISTS, OPERATING LICENSE RELATES OR ANY OTHER PERSON ACCOMPANYING THE TOURISTS, FURNISHES SUCH TOURISTS WITH INFORMATION OR COMMENTS WITH REGARD TO ANY MATTER, SUCH A DRIVER OR ANY OTHER PERSON MUST BE REGISTERED AS A TOURIST GUIDE FOR THE RELEVANT GEOGRAPHICAL AREA IN WHICH THE CONVEYANCE TAKES PLACE OR BE REGISTERED AS A SPECIALIST TOUR GUIDE (SECTION 21 OF THE TOURISM ACT) TOUR GUIDE APPROPRIATE TO THAT AREA OR RELEVANT MATTER. 8. IN THE CASE OF A VEHICLE TRANSPORTING LESS THAN NINE PASSENGERS THE DRIVER CAN ALSO ACT AS THE TOUR GUIDE PROVIDED THAT HE/SHE IS QUALIFIED TO DO SO DO SO. 9. THE VEHICLE THAT WAS APPROVED FOR THE OPERATIONS SHALL NOT BE ALTERED WITHOUT THE THE GAUTENG PROVINCIAL REGULATORY ENTITY APPROVAL 10. THE AUTHORITY AND CONDITIONS CONTAINED HEREIN MAY BE REVIEWED AT ANY TIME. THESE CONDITIONS MUST BE DISPLAYED WITHIN THE VEHICLE AT ALL TIMES. NOTE: THE CONVEYANCE : CH NATIONAL ROUTE CODE: CHARTER TYPE SERVICE. BOARD ROUTE CODE: ORIGIN: FROM POINTS SITUATED WITHIN THE PROVINCE OF GAUTENG. DESCRIPTION: TRIPS MUST BE BETWEEN POINTS SITUATED WITHIN THE PROVINCE OF GAUTENG TO POINTS WITH A COMMON DESTINATION WITHIN THE BOUNDARIES OF THE REPUBLIC OF SOUTH AFRICA AND TRANSPORTING THE SAME GROUP BACK TO THE STARTING POINTS WITHIN THE PROVINCE OF GAUTENG. TIME TABLES: PRE-ARRANGED TRIPS. SERVICE CONDITIONS IMPOSED BY THE GAUTENG PROVINCILA REGULATORY ENTITY: 1. THIS OPERATING LICENSE IS SUBJECT TO ALL RELEVANT PROVISIONS OF THE NATIONAL LAND TRANSPORT ACT 05 OF 2009, THE NATIONAL LAND TRANSPORT REGULATIONS OF 2009, THE REGULATIONS OF GAUTENG PUBLIC TRANSPORT REGULATORY ENTITY OF 2011, NATIONAL ROAD TRAFFIC ACT 93 OF 1996, REGULATIONS IN TERMS OF THE NATIONAL ROAD TRAFFIC ACT, 1996 AND ALL THE BY-LAWS RELEVANT TO THE LOCAL WITHIN THE APPLICANTES AREA OF OPERATION. 2. A VALID CERTIFICATE OF FITNESS (COF) MUST BE SUBMITTED TO THE GAUTENG PROVINCIAL REGULATORY ENTITY ON AN ANNUAL BASIS, THAT IS, ONE YEAR FROM THE THE DATE OF ISSUE. 3. THE VEHICLE THAT WAS APPROVED FOR THE OPERATIONS SHALL NOT BE ALTERED ORIGIN: FROM POINTS SITUATED WITHIN THE PROVINCE OF GAUTENG THE DATE OF ISSUE. 3. THE VEHICLE THAT WAS APPROVED FOR THE OPERATIONS SHALL NOT BE ALTERED WITHOUT THE APPROVAL OF THE GAUTENG PROVINCIAL REGULATORY ENTITY. 4. THE DISTINGUISHING MARK ISSUED WITH THE OPERATING LICENCE MUST BE DISPLAYED ON THE VEHICLE AT ALL TIMES IN THE MANNER PRESCRIBED. 5. THIS SERVICE IS FOR THE CONVEYANCE OF GROUPS OF PASSENGERS ON PRE-ARRANGED TRIPS INCLUDING SPECIAL EVENTS WITH A CHAUFFER DRIVEN VEHICLE. 6. A SPECIAL EVENT MEANS A CULTURAL, MARRIAGE, FUNERALS, RELIGIOUS, SPORTING (SUPPORTERS OR PARTICIPANTS), RECREATIONAL EVENT, OR ANY ENTERTAINMENT, CONFERENCE, EXHIBITION OR SHOW, WHICH IS TO OCCUR OR BE HELD ON A SPECIFIC DAY OR A NUMBER OF SPECIFIC CONSECUTIVE DAYS AT A PREDETERMINED VENUE OR VENUES 7. THE VEHICLE MUST BE MARKED IN THE PRESCRIBED MANNER. 8. IN THE CASE OF A LONG DISTANCE SERVICE THE HOLDER MUST KEEP IN THE VEHICLE A COMPLETE PASSENGER LIST AS PRESCRIBED, NAMELY, NAME OF PASSENGER, CONTACT PERSON, CONTACT NUMBER AND ADDRESS. 9. THE AUTHORITY AND CONDITIONS CONTAINED HEREIN MAY BE REVIEWED AT ANY TIME. TIME. NOTE: THESE CONDITIONS MUST BE DISPLAYED WITHIN THE VEHICLE AT ALL TIMES. OP.8398477. (2) MANNE PG ID NO 4903155774087. (3) DISTRICT: PRETORIA. POSTAL ADDRESS: 18560 MALAZA STR, MAMELODI EAST, MAMELODI, 0122. (4) NEW APPLICATION. (5) 1 X 22 PASSENGERS. (6) THE CONVEYANCE OF OTHER. (7) AUTHORITY: THE CONVEYANCE OF: EDUCATION NATIONAL ROUTE CODE: NATIONAL ROUTE CODE: BOARD ROUTE CODE: 8958402 DESTINATION:TO NORRIDGE PARK PRIMARY SCHOOL IN PRETORIA UNDER TSHWANE METRO ORIGIN: FROM MAMELODI EAST. DESCRIPTION: THE EDUCATION SERVICE IS SPECIFICALLY FOR THE CONVEYANCE OF DESCRIPTION: THE EDUCATION SERVICE IS SPECIFICALLY FOR THE CONVEYANCE OF LEARNERS, STUDENTS, PRE-SCHOOL CHILDREN, AND SUPERVISORS BETWEEN PLACES OF RESIDENCE (THEIR) AND EDUCATION, INSTITUTIONS. TIME TABLES: THE SCHEDULES FOR THIS SERVICE IS AS FOLLOWS: DEPARTURE TIMES: 05H45 AM AND 07H15 AM. RETURN TIMES: 14H00 PM AND 15H45 PM. DETAILED ROUTE DESCRIPTION. DRIVE FROM MALAZA STREET PROCEED UNTIL BUTHELEZI STREET TURN RIGHT AND RIGHT INTO HINTERLAND STREET AND LEFT INTO NGOBENI STREET PICK UP ANATHI SIMBINI AT HOUSE NO: 16901 AT 06H00, PROCEED AND TURN LEFT INTO MOTIMA LENYORA STREET PICK UP ANDILE SHISANE AT HOUSE NO: 16925 AT 06H05 PROCEED

AND FICK UP ZWIARALO AND MASINDI NDOU AT HOUSE NO: 17418 AT 06H10. PROCEED AND PICK UP THAPELO AND AMUKELANI MATHEWS MUKHARI AT HOUSE NO: 17078 AT 06H13 PROCEED AND PICK UP MASECHABA MOYO AT HOUSE NO: 17460 AT 06H15, AND TURN RIGHT INTO NTHABI STREET AND PICK UP KOPANO MATHIDI AT HOUSE NO: 21155 AT 06H20 PROCEED AND PICK UP KAHISO NTULI AT HOUSE NO: 20904 AT 06H25 AND DRIVE TO MOLOKOLOKO STREET AND PICK UP THATO MALLE AT HOUSE NO: 21458 AT 06H30, AND TURN RIGHT AND LEFT INTO MOLOKO STREET AND PICK UP THE LAST CHILD LEBO CHEWE AT HOUE NO: 22378 AT 06H35 AND TURN LEFT INTO HINTERLAND STREET UNTIL JOIN TSAMAYA AND JOIN STORMVOEL TURN RIGHT INTO HANSCOVERDALE LEFT INTO PS FOURIE AND DROP OFF LEARNERS AT NORRIDGE PARK PRIMARY SCHOOL AT 07H15. AFTER SCHOOL USE SAME ROUTES BACK TO LEARNER'S DESTINATION. SERVICE CONDITIONS IMPOSED BY THE GAUTENG PROVINCIAL REGULATORY ENTITY: 1. THIS OPERATING LICENSE IS SUBJECT TO ALL RELEVANT PROVISIONS OF THE NATIONAL LAND TRANSPORT ACT 05 OF 2009, THE NATIONAL LAND TRANSPORT REGULATIONS OF 2009, THE REGULATIONS OF GAUTENG PUBLIC TRANSPORT REGULATORY ENTITY OF 2011, NATIONAL ROAD TRAFFIC ACT 93 OF 1996, REGULATIONS IN TERMS OF THE NATIONAL ROAD TRAFFIC ACT, 1996 AND ALL THE BY-LAWS RELEVANT TO THE LOCAL AUTHORITIES WHERE THE OPERATOR OPERATES. 2. A VALID CERTIFICATE OF FITNESS (COF) MUST BE SUBMITTED TO THE BOARD ON AN ANNUAL BASIS, THAT IS, ONE YEAR FROM THE DATE OF ISSUE. 3. THE DISTINGUISHING MARK ISSUED WITH THE OPERATING LICENCE MUST BE DISPLAYED ON THE VEHICLE AT ALL TIMES IN THE MANNER PRESCRIBED. 4. THE OPERATOR IS ALSO ALLOWED TO TRANSPORT INDIVIDUALS OR GROUPS OF PASSENGERS (LEARNERS AND EDUCATORS) TO AND FROM THEIR EDUCATIONAL INSTITUTION ON UNSCHEDULED TRIPS THAT ARE CONCERNED EXCLUSIVELY WITH EDUCATION-RELATED ACTIVITIES. INSTITUTION ON UNSCHEDULED TRIPS THAT ARE CONCERNED EXCLUSIVELY WITH EDUCATION-RELATED ACTIVITIES. EDUCATION-RELATED ACTIVITIES. 5. THE HOLDER OF THIS OPERATING LICENCE MUST HAVE IN THEIR VEHICLE, AT AN TIMES, A COMPLETED PASSENGER LIST REFLECTING THE NAME, CONTACT PERSON, CONTACT NUMBER AND ADDRESS OF EACH PASSENGER. 6. THE VEHICLE THAT WAS APPROVED FOR THE OPERATIONS SHALL NOT BE ALTERED WITHOUT THE THE GAUTENG PROVINCIAL REGULATORY ENTITY APPROVAL. 7. THE AUTHORITY AND CONDITIONS CONTAINED HEREIN MAY BE REVIEWED AT ANY AT ALL TIME. THESE CONDITIONS MUST BE DISPLAYED WITHIN THE VEHICLE AT ALL TIMES. NOTE: OP.8398486. (2) PHUTHAMPHO TOURS CC ID NO 200618920523. (3) DISTRICT: PRETORIA. POSTAL ADDRESS: PO BOX 131, MODDERFONTEIN, MODDERFONTEIN, 1645. (4) NEW APPLICATION. (5) 1 X 65 PASSENGERS. (6) THE CONVEYANCE OF ORGANISED PARTIES. (7) AUTHORITY: ORGANISED PARTIES. (7) AUTHORITY: THE CONVEYANCE OF: CHARTER TYPE SERVICE: NATIONAL ROUTE CODE: BOARD ROUTE CODE: 8958429 DESTINATION:TO POINTS WITH A COMMON DESTINATION WITHIN THE BOUNDARIES OF THE REPUBLIC OF SOUTH AFRICA AND BACK TO POINTS WITHIN THE PROVINCE OF GAUTENG. ORIGIN: FROM POINTS SITUATED WITHIN THE PROVINCE OF GAUTENG DESCRIPTION: TRIPS MUST BE BETWEEN POINTS SITUATED WITHIN THE PROVINCE OF GAUTENG TO POINTS WITH A COMMON DESTINATION WITHIN THE BOUNDARIES OF THE REPUBLIC OF SOUTH AFRICA AND THE SAME GROUP BACK TO THE STARTING POINTS WITHIN THE PROVINCE OF GAUTENG TIME-TABLES: PRE-ARRANGED TRIPS TIME-TABLES: PRE-ARRANGED TRIPS SERVICE CONDITIONS IMPOSED BY THE GAUTENG PROVINCIAL REGULATORY ENTITY: 1. THIS OPERATING LICENSE IS SUBJECT TO ALL RELEVANT PROVISIONS OF THE NATIONAL LAND TRANSPORT ACT 05 OF 2009, THE NATIONAL LAND TRANSPORT REGULATIONS OF 2009, THE REGULATIONS OF GAUTENG PUBLIC TRANSPORT REGULATORY ENTITY OF 2011, NATIONAL ROAD TRAFFIC ACT 93 OF 1996, REGULATIONS IN TERMS OF THE NATIONAL ROAD TRAFFIC ACT, 1996 AND ALL THE BY-LAWS RELEVANT TO THE LOCAL WITHIN THE APPLICANTES AREA OF OPERATION. 2. A VALID CERTIFICATE OF FITNESS (COF) MUST BE SUBMITTED TO THE GAUTENG PROVINCIAL REGULATORY ENTITY ON AN ANNUAL BASIS, THAT IS, ONE YEAR FROM THE DATE OF ISSUE DATE OF ISSUE. 3. THE VEHICLE THAT WAS APPROVED FOR THE OPERATIONS SHALL NOT BE ALTERED WITHOUT THE APPROVAL OF THE GAUTENG PROVINCIAL REGULATORY ENTITY. WITHOUT THE APPROVAL OF THE GAUTENG PROVINCIAL REGULATORY ENTITY. 4. THE DISTINGUISHING MARK ISSUED WITH THE OPERATING LICENCE MUST BE DISPLAYED ON THE VEHICLE AT ALL TIMES IN THE MANNER PRESCRIBED. 5. THIS SERVICE IS FOR THE CONVEYANCE OF GROUPS OF PASSENGERS ON PRE-ARRANGED TRIPS INCLUDING SPECIAL EVENTS WITH A CHAUFFER DRIVEN VEHICLE. 6. A SPECIAL EVENT MEANS A CULTURAL, MARRIAGE, FUNERALS, RELIGIOUS, SPORTING (SUPPORTERS OR PARTICIPANTS), RECREATIONAL EVENT, OR ANY ENTERTAINMENT, CONFERENCE, EXHIBITION OR SHOW, WHICH IS TO OCCUR OR BE HELD ON A SPECIFIC DAY OR A NUMBER OF SPECIFIC CONSECUTIVE DAYS AT A PREDETERMINED VENUE OR VENUES. 7. THE VEHICLE MUST BE MARKED IN THE PRESCRIBED MANNER. 8. IN THE CASE OF A LONG DISTANCE SERVICE THE HOLDER MUST KEEP IN THE VEHICLE A COMPLETE PASSENGER LIST AS PRESCRIBED, NAMELY, NAME OF PASSENGER, CONTACT PERSON, CONTACT NUMBER AND ADDRESS. 9. THE AUTHORITY AND CONDITIONS CONTAINED HEREIN MAY BE REVIEWED AT ANY 9. THE AUTHORITY AND CONDITIONS CONTAINED HEREIN MAY BE REVIEWED AT ANY TIME.

THESE CONDITIONS MUST BE DISPLAYED WITHIN THE VEHICLE AT ALL TIMES. NOTE: (2) TLHALEFO SHUTTLE SERVICES (PTY) LTD ID NO 201318116407. OP.8398502. (3) DISTRICT: PRETORIA. POSTAL ADDRESS: 182 RADIUM STREET, PROCLAMATION HILL, PRETORIA WEST, 0183. (4) NEW APPLICATION. (5) 3 X 7 PASSENGERS. (6) THE CONVEYANCE OF OTHER. (7) AUTHORITY: THE CONVEYANCE OF: TOURIST SERVICE AND CHARTER TYPE SERVICE: NATIONAL ROUTE CODE: DODD DOUTE CODE: BOARD ROUTE CODE:8958426 DESTINATION: TO ALL TOURIST ATTRACTIONS WITHIN THE REPUBLIC OF SOUTH AFRICA ORIGIN: FROM POINTS WITHIN GAUTENG DESCRIPTION: TOURISTS AND THEIR PERSONAL EFFECTS FROM POINTS WITHIN GAUTENG TO TOURIST ATTRACTIONS WITHIN THE REPUBLIC OF SOUTH AFRICA AND RETURN. TABLES: ON PRE-ARRANGED TRIPS SERVICE CONDITIONS IMPOSED BY THE GAUTENG PROVINCIAL REGULATORY ENTITY: 1. THIS OPERATING LICENSE IS SUBJECT TO ALL RELEVANT PROVISIONS OF THE NATIONAL LAND TRANSPORT ACT 05 OF 2009, THE NATIONAL LAND TRANSPORT TRANSPORT REGULATIONS OF 2009, THE REGULATIONS OF GAUTENG PUBLIC TRANSPORT ENTITY OF 2011, NATIONAL ROAD TRAFFIC ACT 93 OF 1996, REGULATIONS IN TERMS OF THE NATIONAL ROAD TRAFFIC ACT, 1996 AND ALL THE BY-LAWS RELEVANT TO THE LOCAL AUTHORITIES WHERE THE OPERATOR OPERATES. 2. A VALID CERTIFICATE OF FITNESS (COF) MUST BE SUBMITTED TO THE GAUTENG PROVINCIAL REGULATORY ENTITY ON AN ANNUAL BASIS, THAT IS, ONE YEAR FROM THE DATE OF ISSUE. 3. THE DISTINGUISHING MADE TRAFFIC WITH OPERATOR 3. THE DISTINGUISHING MARK ISSUED WITH THE OPERATING LICENCE MUST BE DISPLAYED ON THE VEHICLE AT ALL TIMES IN THE MANNER PRESCRIBED. 4. NO DAILY SCHEDULED SERVICES OPERATING IN ACCORDANCE WITH A TIMETABLE WILL BE UNDERTAKEN BY THE HOLDER OF THIS OPERATING LICENSE IN TERMS OF THIS AUTHORITY FROM ANY POINT REFERRED TO IN THE SAID AUTHORITY TO ANY OTHER POINT REFERRED TO HEREIN. FOINT REFERRED TO HEREIN. 5. THE SAME TOURIST SHALL EMBARK AND DISEMBARK AT THE SAME POINT OF EMBARKING NOT WITHSTANDING THAT THE POINT OF EMBARKING MAY DIFFER FROM THE POINT OF DISEMBARKING. 6. TOURISTS TRAVEL AS A GROUP AND THE TOURISTS. THE COMPRISING SUCH A GROUP SHALL EMBARK AND DISEMBARK AS A GROUP AT THE SAME POINT OF EMBARKING NOT WITHSTANDING THAT THE POINT OF EMBARKING MAY DIFFER FROM THE POINT OF DISEMBARKING WHEN TOURISTS ARE CONVEYED THE DRIVER OF THE VEHICLE TO WHICH THIS OPERATING LICENSE RELATES OR ANY OTHER PERSON ACCOMPANYING THE TOURISTS, FURNISHES SUCH TOURISTS WITH INFORMATION OR COMMENTS WITH REGARD TO ANY FURNISHES SUCH TOURISTS WITH INFORMATION OR COMMENTS WITH REGARD TO ANY MATTER, SUCH A DRIVER OR ANY OTHER PERSON MUST BE REGISTERED AS A TOURIST GUIDE FOR THE RELEVANT GEOGRAPHICAL AREA IN WHICH THE CONVEYANCE TAKES PLACE OR BE REGISTERED AS A SPECIALIST TOUR GUIDE (SECTION 21 OF THE TOURISM ACT) TOUR GUIDE APPROPRIATE TO THAT AREA OR RELEVANT MATTER. 8. IN THE CASE OF A VEHICLE TRANSPORTING LESS THAN NINE PASSENGERS THE DRIVER CAN ALSO ACT AS THE TOUR GUIDE PROVIDED THAT HE/SHE IS QUALIFIED TO DO SO. 9. THE VEHICLE THAT WAS APPROVED FOR THE OPERATIONS SHALL NOT BE ALTERED WITHOUT THE THE GAUTENG PROVINCIAL REGULATORY ENTITY APPROVAL 10. THE AUTHORITY AND CONDITIONS CONTAINED HEREIN MAY BE REVIEWED AT ANY 9. TIME. NOTE: THESE CONDITIONS MUST BE DISPLAYED WITHIN THE VEHICLE AT ALL TIMES. THE CONVEYANCE : CH NATIONAL ROUTE CODE: CHARTER TYPE SERVICE. BOARD ROUTE CODE: ORIGIN: FROM POINTS SITUATED WITHIN THE PROVINCE OF GAUTENG DESCRIPTION: TRIPS MUST BE BETWEEN POINTS SITUATED WITHIN THE PROVINCE OF GAUTENG TO POINTS WITH A COMMON DESTINATION WITHIN THE BOUNDARIES OF THE REPUBLIC OF SOUTH AFRICA AND TRANSPORTING THE SAME GROUP BACK TO THE STARTING POINTS WITHIN THE PROVINCE OF GAUTENG. TIME TABLES: PRE-ARRANGED TRIPS. TIME TABLES: PRE-ARRANGED TRIPS. SERVICE CONDITIONS IMPOSED BY THE GAUTENG PROVINCILA REGULATORY ENTITY: 1. THIS OPERATING LICENSE IS SUBJECT TO ALL RELEVANT PROVISIONS OF THE NATIONAL LAND TRANSPORT ACT 05 OF 2009, THE NATIONAL LAND TRANSPORT REGULATIONS OF 2009, THE REGULATIONS OF GAUTENG PUBLIC TRANSPORT REGULATORY ENTITY OF 2011, NATIONAL ROAD TRAFFIC ACT 93 OF 1996, REGULATIONS IN TERMS OF THE NATIONAL ROAD TRAFFIC ACT, 1996 AND ALL THE BY-LAWS RELEVANT TO THE LOCAL WITHIN THE APPLICANTES AREA OF OPERATION. 2. A VALID CERTIFICATE OF FITNESS (COF) MUST BE SUBMITTED TO THE GAUTENG PROVINCIAL REGULATORY ENTITY ON AN ANNUAL BASIS, THAT IS, ONE YEAR FROM THE THE DATE OF JSUE THE DATE OF ISSUE 3. THE DATE OF ISSUE. 3. THE VEHICLE THAT WAS APPROVED FOR THE OPERATIONS SHALL NOT BE ALTERED WITHOUT THE APPROVAL OF THE GAUTENG PROVINCIAL REGULATORY ENTITY. 4. THE DISTINGUISHING MARK ISSUED WITH THE OPERATING LICENCE MUST BE DISPLAYED ON THE VEHICLE AT ALL TIMES IN THE MANNER PRESCRIBED. 5. THIS SERVICE IS FOR THE CONVEYANCE OF GROUPS OF PASSENGERS ON PRE-ARRANGED TRIPS INCLUDING SPECIAL EVENTS WITH A CHAUFFER DRIVEN VEHICLE.

6. A SPECIAL EVENT MEANS A CULTURAL, MARRIAGE, FUNERALS, RELIGIOUS, SPORTING (SUPPORTERS OR PARTICIPANTS), RECREATIONAL EVENT, OR ANY ENTERTAINMENT, CONFERENCE, EXHIBITION OR SHOW, WHICH IS TO OCCUR OR BE HELD ON A SPECIFIC DAY OR A NUMBER OF SPECIFIC CONSECUTIVE DAYS AT A PREDETERMINED VENUE OR VENUES 7. THE VEHICLE MUST BE MARKED IN THE PRESCRIBED MANNER. 8. IN THE CASE OF A LONG DISTANCE SERVICE THE HOLDER MUST KEEP IN THE VEHICLE A COMPLETE PASSENGER LIST AS PRESCRIBED. NAMELY. NAME OF PASSENGEP VEHICLE A COMPLETE PASSENGER LIST AS PRESCRIBED, NAMELY, NAME OF PASSENGER, CONTACT PERSON, CONTACT NUMBER AND ADDRESS. THE AUTHORITY AND CONDITIONS CONTAINED HEREIN MAY BE REVIEWED AT ANY 9. TIME. THESE CONDITIONS MUST BE DISPLAYED WITHIN THE VEHICLE AT ALL TIMES. NOTE: OP.8398503. (2) MAKROTI TRANSPORT ID NO 200518456923. (3) DISTRICT: PRETORIA. POSTAL ADDRESS: POSTNET SUITE 103, PRIVATE BAG X27, KEMPTON PARK, 1620. (4) NEW APPLICATION. (5) 1 X 10 PASSENGERS. (6) THE CONVEYANCE OF OTHER. (7) AUTHORITY: THE CONVEYANCE OF: TOURIST SERVICE AND NATIONAL ROUTE CODE: CHARTER TYPE SERVICE: BOARD ROUTE CODE:8958427 DESTINATION: TO ALL TOURIST ATTRACTIONS WITHIN THE REPUBLIC OF SOUTH AFRICA ORIGIN: FROM POINTS WITHIN GAUTENG DESCRIPTION: TOURISTS AND THEIR PERSONAL EFFECTS FROM POINTS WITHIN GAUTENG TO TOURIST ATTRACTIONS WITHIN THE REPUBLIC OF SOUTH AFRICA AND RETURN. TABLES: ON PRE-ARRANGED TRIPS TABLES: ON PRE-ARRANGED TRIPS SERVICE CONDITIONS IMPOSED BY THE GAUTENG PROVINCIAL REGULATORY ENTITY: 1. THIS OPERATING LICENSE IS SUBJECT TO ALL RELEVANT PROVISIONS OF THE NATIONAL LAND TRANSPORT ACT 05 OF 2009, THE NATIONAL LAND TRANSPORT TRANSPORT REGULATIONS OF 2009, THE REGULATIONS OF GAUTENG PUBLIC TRANSPORT ENTITY OF 2011, NATIONAL ROAD TRAFFIC ACT 93 OF 1996, REGULATIONS IN TERMS OF THE NATIONAL ROAD TRAFFIC ACT, 1996 AND ALL THE BY-LAWS RELEVANT TO THE LOCAL AUTHORITIES WHERE THE OPERATOR OPERATES. 2. A VALID CERTIFICATE OF FITNESS (COF) MUST BE SUBMITTED TO THE GAUTENG PROVINCIAL REGULATORY ENTITY ON AN ANNUAL BASIS, THAT IS, ONE YEAR FROM THE DATE OF ISSUE. 3. THE DISTINGUISHING MARK ISSUED WITH THE OPERATING LICENCE MUST BE DISPLAYED ON THE VEHICLE AT ALL TIMES IN THE MANNER PRESCRIBED. 4. NO DAILY SCHEDULED SERVICES OPERATING IN ACCORDANCE WITH A TIMETABLE WILL BE UNDERTAKEN BY THE HOLDER OF THIS OPERATING LICENSE IN TERMS OF THIS AUTHORITY FROM ANY POINT REFERRED TO IN THE SAID AUTHORITY TO ANY OTHER POINT REFERRED TO HEREIN. 5. THE SAME TOURIST SHALL EMBARK AND DISEMBARK AT THE SAME POINT OF EMBARKING NOT WITHSTANDING THAT THE POINT OF EMBARKING MAY DIFFER FROM THE POINT OF DISEMBARKING. 6. TOURISTS TRAVEL AS A GROUP AND THE TOURISTS. THE COMPLEXING CHER A COMPLEXING DATE OF ISSUE 6. TOURISTS TRAVEL AS A GROUP AND THE TOURISTS. THE COMPRISING SUCH A GROUP SHALL EMBARK AND DISEMBARK AS A GROUP AT THE SAME POINT OF EMBARKING NOT WITHSTANDING THAT THE POINT OF EMBARKING MAY DIFFER FROM THE POINT OF DISEMBARKING DISEMBARKING. 7. WHEN TOURISTS ARE CONVEYED THE DRIVER OF THE VEHICLE TO WHICH THIS OPERATING LICENSE RELATES OR ANY OTHER PERSON ACCOMPANYING THE TOURISTS, FURNISHES SUCH TOURISTS WITH INFORMATION OR COMMENTS WITH REGARD TO ANY MATTER, SUCH A DRIVER OR ANY OTHER PERSON MUST BE REGISTERED AS A TOURIST GUIDE FOR THE RELEVANT GEOGRAPHICAL AREA IN WHICH THE CONVEYANCE TAKES PLACE OR BE REGISTERED AS A SPECIALIST TOUR GUIDE (SECTION 21 OF THE TOURISM ACT) TOUR GUIDE APPROPRIATE TO THAT AREA OR RELEVANT MATTER. 8. IN THE CASE OF A VEHICLE TRANSPORTING LESS THAN NINE PASSENGERS THE DRIVER CAN ALSO ACT AS THE TOUR GUIDE PROVIDED THAT HE/SHE IS QUALIFIED TO DO SO. DO SO. 9. THE VEHICLE THAT WAS APPROVED FOR THE OPERATIONS SHALL NOT BE ALTERED WITHOUT THE THE GAUTENG PROVINCIAL REGULATORY ENTITY APPROVAL 10. THE AUTHORITY AND CONDITIONS CONTAINED HEREIN MAY BE REVIEWED AT ANY TIME. THESE CONDITIONS MUST BE DISPLAYED WITHIN THE VEHICLE AT ALL TIMES. NOTE: THE CONVEYANCE : CHARTER TYPE SERVICE. NATIONAL ROUTE CODE: BOARD ROUTE CODE: ORIGIN: FROM POINTS SITUATED WITHIN THE PROVINCE OF GAUTENG. DESCRIPTION: TRIPS MUST BE BETWEEN POINTS SITUATED WITHIN THE PROVINCE OF GAUTENG TO POINTS WITH A COMMON DESTINATION WITHIN THE BOUNDARIES OF THE REPUBLIC OF SOUTH AFRICA AND TRANSPORTING THE SAME GROUP BACK TO THE STARTING POINTS WITHIN THE PROVINCE OF GAUTENG. TIME TABLES: PRE-ARRANGED TRIPS. SERVICE CONDITIONS IMPOSED BY THE GAUTENG PROVINCILA REGULATORY ENTITY: 1. THIS OPERATING LICENSE IS SUBJECT TO ALL RELEVANT PROVISIONS OF THE NATIONAL LAND TRANSPORT ACT 05 OF 2009, THE NATIONAL LAND TRANSPORT REGULATIONS OF 2009, THE REGULATIONS OF GAUTENG PUBLIC TRANSPORT REGULATORY ENTITY OF 2011, NATIONAL ROAD TRAFFIC ACT 93 OF 1996, REGULATIONS IN TERMS

OF THE NATIONAL ROAD TRAFFIC ACT, 1996 AND ALL THE BY-LAWS RELEVANT TO THE LOCAL WITHIN THE APPLICANTES AREA OF OPERATION. 2. A VALID CERTIFICATE OF FITNESS (COF) MUST BE SUBMITTED TO THE GAUTENG PROVINCIAL REGULATORY ENTITY ON AN ANNUAL BASIS, THAT IS, ONE YEAR FROM THE THE DATE OF ISSUE. 3.THE VEHICLE THAT WAS APPROVED FOR THE OPERATIONS SHALL NOT BE ALTERED WITHOUT THE APPROVAL OF THE GAUTENG PROVINCIAL REGULATORY ENTITY. 4. THE DISTINGUISHING MARK ISSUED WITH THE OPERATING LICENCE MUST BE DISPLAYED ON THE VEHICLE AT ALL TIMES IN THE MANNER PRESCRIBED. 5. THIS SERVICE IS FOR THE CONVEYANCE OF GROUPS OF PASSENGERS ON PRE-ARRANGED TRIPS INCLUDING SPECIAL EVENTS WITH A CHAUFFER DRIVEN VEHICLE. 6. A SPECIAL EVENT MEANS A CULTURAL, MARRIAGE, FUNERALS, RELIGIOUS, SPORTING (SUPPORTERS OR PARTICIPANTS), RECREATIONAL EVENT, OR ANY ENTERTAINMENT, CONFERENCE, EXHIBITION OR SHOW, WHICH IS TO OCCUR OR BE HELD ON A SPECIFIC DAY OR A NUMBER OF SPECIFIC CONSECUTIVE DAYS AT A PREDETERMINED VENUE OR VENUES 7. THE VEHICLE MUST BE MARKED IN THE PRESCRIBED MANNER. 8. IN THE CASE OF A LONG DISTANCE SERVICE THE HOLDER MUST KEEP IN THE VEHICLE A COMPLETE PASSENGER LIST AS PRESCRIBED, NAMELY, NAME OF PASSENGER, CONTACT PERSON, CONTACT NUMBER AND ADDRESS. 9. THE AUTHORITY AND CONDITIONS CONTAINED HEREIN MAY BE REVIEWED AT ANY THE AUTHORITY AND CONDITIONS CONTAINED HEREIN MAY BE REVIEWED AT ANY TIME. NOTE: THESE CONDITIONS MUST BE DISPLAYED WITHIN THE VEHICLE AT ALL TIMES. OP.8398504. (2) MAVUNDLA PQ ID NO 6905250316084. (3) DISTRICT PRETORIA. POSTAL ADDRESS: 1890 EXTENSION 1, SOSHANGUVE, SOSHANGUVI (4) NEW APPLICATION. (5) 1 X 14 PASSENGERS. (6) THE CONVEYANCE OF ORGANISED PARTIES. (7) AUTHORITY: THE CONVEYANCE OF: CHARTER TYPE SERVICE: NATIONAL ROUTE CODE: BOARD ROUTE CODE: (3) DISTRICT: VE, SOSHANGUVE, 0152. BOARD ROUTE CODE: 8958428 DESTINATION:TO POINTS WITH A COMMON DESTINATION WITHIN THE BOUNDARIES OF THE REPUBLIC OF SOUTH AFRICA AND BACK TO POINTS WITHIN THE PROVINCE OF GAUTENG. ORIGIN: FROM POINTS SITUATED WITHIN THE PROVINCE OF GAUTENG DESCRIPTION: TRIPS MUST BE BETWEEN POINTS SITUATED WITHIN THE PROVINCE OF GAUTENG TO POINTS WITH A COMMON DESTINATION WITHIN THE BOUNDARIES OF THE REPUBLIC OF SOUTH AFRICA AND THE SAME GROUP BACK TO THE STARTING POINTS WITHIN THE PROVINCE OF GAUTENG TIME-TABLES: PRE-ARRANGED TRIPS SERVICE CONDITIONS INDOGED BUT WILL CANTEND DECUMATORY ENTITY. TIME-TABLES: PRE-ARRANGED TRIPS SERVICE CONDITIONS IMPOSED BY THE GAUTENG PROVINCIAL REGULATORY ENTITY: 1. THIS OPERATING LICENSE IS SUBJECT TO ALL RELEVANT PROVISIONS OF THE NATIONAL LAND TRANSPORT ACT 05 OF 2009, THE NATIONAL LAND TRANSPORT REGULATIONS OF 2009, THE REGULATIONS OF GAUTENG PUBLIC TRANSPORT REGULATORY ENTITY OF 2011, NATIONAL ROAD TRAFFIC ACT 93 OF 1996, REGULATIONS IN TERMS OF THE NATIONAL ROAD TRAFFIC ACT, 1996 AND ALL THE BY-LAWS RELEVANT TO THE LOCAL WITHIN THE APPLICANTES AREA OF OPERATION. 2. A VALID CERTIFICATE OF FITNESS (COF) MUST BE SUBMITTED TO THE GAUTENG PROVINCIAL REGULATORY ENTITY ON AN ANNUAL BASIS, THAT IS, ONE YEAR FROM THE DATE OF ISSUE DATE OF ISSUE. DATE OF ISSUE. 3. THE VEHICLE THAT WAS APPROVED FOR THE OPERATIONS SHALL NOT BE ALTERED WITHOUT THE APPROVAL OF THE GAUTENG PROVINCIAL REGULATORY ENTITY. 4. THE DISTINGUISHING MARK ISSUED WITH THE OPERATING LICENCE MUST BE DISPLAYED ON THE VEHICLE AT ALL TIMES IN THE MANNER PRESCRIBED. 5. THIS SERVICE IS FOR THE CONVEYANCE OF GROUPS OF PASSENGERS ON PRE-ARRANGED TRIPS INCLUDING SPECIAL EVENTS WITH A CHAUFFER DRIVEN VEHICLE. 6. A SPECIAL EVENT MEANS A CULTURAL, MARRIAGE, FUNERALS, RELIGIOUS, SEDETING (SUDDOTTEDE OF DADITICIDANTS) PEOPEATIONAL EVENT OF ANY PRE-ARRANGED TRIPS INCLUDING SPECIAL EVENTS WITH A CHAUFFER DRIVEN VEHICLE. 6. A SPECIAL EVENT MEANS A CULTURAL, MARRIAGE, FUNERALS, RELIGIOUS, SPORTING (SUPPORTERS OR PARTICIPANTS), RECREATIONAL EVENT, OR ANY ENTERTAINMENT, CONFERENCE, EXHIBITION OR SHOW, WHICH IS TO OCCUR OR BE HELD ON A SPECIFIC DAY OR A NUMBER OF SPECIFIC CONSECUTIVE DAYS AT A PREDETERMINED VENUE OR VENUES. 7. THE VEHICLE MUST BE MARKED IN THE PRESCRIBED MANNER. 8. IN THE CASE OF A LONG DISTANCE SERVICE THE HOLDER MUST KEEP IN THE VEHICLE A COMPLETE PASSENGER LIST AS PRESCRIBED, NAMELY, NAME OF PASSENGER, CONTACT PERSON, CONTACT NUMBER AND ADDRESS. 9. THE AUTHORITY AND CONDITIONS CONTAINED HEREIN MAY BE REVIEWED AT ANY TIME. TIME.

NOTE: THESE CONDITIONS MUST BE DISPLAYED WITHIN THE VEHICLE AT ALL TIMES.

to/tot : from/van : 2014/04/29 2014/04/29 from/van : G576 to/tot : G576 OP.8378056. (2) BEREKANG TRANSPORT SERVICES CC ID NO 201014561723. (3) DISTRICT: PRETORIA. POSTAL ADDRESS: DUNKELD SHOPPING CENTRE, 281 JAN SMUTS AVENUE, DUNKELD WEST, 2196. (4) NEW APPLICATION. (5) 25 X 3 PASSENGERS. (6) THE CONVEYANCE OF OTHER. (7) AUTHORITY: THE CONVEYANCE OF: TUK TUK SERVICE: NATIONAL ROUTE CODE: BOARD POUTE CODE: BOARD ROUTE CODE: 8936666 DESTINATION: TSHWANE METROPOLITAN (AREA 1; AREA 2) AS DESCRIBED. ORIGIN: THE OPERATOR SHALL COMMENCE HIS/HER JOURNEY FROM TSHWANE METROPOLITAN AREA. METROPOLITAN AREA. DESCRIPTION:TUK-TUK SERVICE MEANS A PUBLIC PASSENGER ROAD TRANSPORT SERVICE PROVIDED IN AN URBAN AREA DESCRIBING THE DESTINATIONS. 1. THE OPERATOR SHALL BE ENTITLED TO OPERATE AS A FEEDER SERVICE ONLY WITHIN THE BOUNDRIES OF TSHWANE TO WITHIN THE AREA OF FERRIE GLEN MORELETEPARK, MEYERSPARK, GARSFONTEIN, SILVERLAKES, KOEDOESPOORT, WONDERBOOM AND HATFIELD CARRYING NOT MORE THAN TWO PASSENGERS, ALTERNATIVELY, ANY SUCH DESCRIPTION AS THE REGULATOR MAY DEEM FIT. (AREA 1) AND ROSEBANK CARRYING NOT MORE THAN TWO PASSENGERS, ALTERNATIVELY, ANY SUCH DESCRIPTION AS THE REGULATOR MAY DEEM FIT. TIME TABLES: THIS IS AN UNSCHEDULED ON DEMAND, AS REFERRED TO IN SECTION 17 OF THE GPPRTA - (GAUTENG PUBLIC PASSENGER ROAD TRANSPORT ACT, 07 OF 2001) 2001) SERVICE CONDITIONS IMPOSED BY THE BOARD: 1. THIS OPERATING LICENCE IS SUBJECT TO ALL THE RELEVANT PROVISIONS OF THE GAUTENG PUBLIC PASSENGER ROAD TRANSPORT ACT 7 OF 2001, THE GAUTENG PUBLIC PASSENGER ROAD TRANSPORT REGULATIONS OF 2002, THE NATIONAL LAND TRANSPORT TRANSITION ACT 22 OF 2000, NATIONAL ROAD TRAFFIC ACT 93 OF 1996, REGULATIONS IN TERMS OF NATIONAL ROAD TRAFFIC ACT, 1996 AND ALL BY-LAWS RELEVANT TO THE LOCAL AUTHORITIES WHERE THE OPERATOR OPERATES. A CERTIFICATE SHALL BE RE-EVALUATED ANNUALLY. 3. THE PERMIT HOLDER SHALL HAVE PUBLIC PASSENGER LIABILITY INSURANCE IN SUCH AMOUNTS AS DETERMINED BY THE BOARD, WHICH SHALL BE VALID FOR THE DURATION OF THE PERIOD OF THE OPERATING LICENCE AND WHICH SHALL BE AVAILABLE IN THE VEHICLE FOR INSPECTION AT ALL TIMES. 4. THE DISTINGUISHING MARK ISSUED WITH THE OPERATING LICENCE MUST BE DISPLAYED ON THE VEHICLE AT ALL TIMES IN THE MANNER PRESCRIBED. 5. THE DRIVER OF THE VEHICLE MUST BE IN POSSESSION OF A VALID PROFESSIONAL DRIVING PERMIT (PRDP). 6. A PREDETERMINED TARIFF PER DISTANCE & WAITING TIME PER ROUTE WHICH IS ADVERTISED AT TSHWANE TOLAB AS APPROVED BY THE BOARD WILL BE CHARGED. THE TARIFF SHALL ALSO BE DISPLAYED IN THE VEHICLE. 8. THE VEHICLE THAT WAS APPROVED FOR THE OPERATIONS MAY NOT BE ALTERED WITHOUT BOARDES APPROVAL. 9. THE AUTHORITY AND CONDITIONS CONTAINED HEREIN MAY BE REVIEWED AT ANY SERVICE CONDITIONS IMPOSED BY THE BOARD: THE AUTHORITY AND CONDITIONS CONTAINED HEREIN MAY BE REVIEWED AT ANY TIME. OP.8397373. (2) MAKITLA ML ID NO 4708265498083. (3) DISTRICT: PRETORIA. POSTAL ADDRESS: 37825 STANZA BOPAPE, MAMELODI EAST, PRETORIA, 0122. (4) NEW APPLICATION. (5) 1 X 36 PASSENGERS. (6) THE CONVEYANCE OF OTHER. (7) **AUTHORITY:** THE CONVEYANCE OF: EDUCATION AND CHARTER SERVICE: NATIONAL ROUTE CODE: NATIONAL ROUTE CODE: BOARD ROUTE CODE: 8960121 DESTINATION:TO LEGORA PRIMARY SCHOOL UNDER TSHWANE METRO. ORIGIN: FROM LUSAKA IN MAMELODI. DESCRIPTION: EDUCATION SERVICES IS SPECIFICALLY FOR THE CONVEYANCE OF LEARNERS, STUDENTS, PRE-SCHOOL CHILDREN, AND SUPERVISORS BETWEEN PLACES OF RESIDENCE (THEIR) AND EDUCATION, INSTITUTIONS. TIME-TABLES: THE SCHEDULES FOR THIS SERVICE IS AS FOLLOWS: DEPARTURE TIMES: 06H30 AM AND 07H45 AM. RETURN TIMES: 14H00 PM AND 15H15 PM. DETATLED ROUTE DESCRIPTION: DETAILED ROUTE DESCRIPTION: FROM HOUSE NUMBER 3 RAMELLO STREET PROCEED WITH RAMELLO STREET TO MOGASHOA STREET TURN RIGHT AT MOGASHOA STREET AND PICK UP 5 LEARNERS AT THE SECOND HOUSE THEN MAKE A U-TURN AND PROCEED WITH MOGASHOA STREET UP TO KONYANA STREET, TURN RIGHT AT KONYANA AND PICK 4 LEARNERS AT TGHE FIRST HOUSE. TURN LEFT INTO MILENYANE TSELE STREET THEN AFTER TRAFFIC CIRCLE THERE IS A SUPERMARKET ON THE RIGHT SIDE OF THE ROAD WHERE I PICK UP 7 LEARNERS. PROCEED WITH MILENYANE TSELE STREET THEN TURN LEFT INTO RAMOKOKA CRESCENT AND PICK UP 4 LEARNERS AT THE FOURTH HOUSE, THEN BACK TO MILENYANE TSELE STREET AND TURN LEFT INTO DITSHEGO STREET AND PICK UP 5 LEARNERS AT THE 6TH HOUSE. TURN BACK TO MILENYANE TSELE STREET PROCEED TOWARDS FOURWAY STOP AND PICK UP 6 LEARNERS IN FRONT OF MK SHOPPING CENTRE PROCEED WITH MILENYANE TSELE STREET AND TURN LEFT INTO VICTORY STREET AND PICK UP 9 LEARNERS AT VICTORY SHOP, THEN PROCEED WITH VICTORY STREET UNTIL LEGORA PRIMARY SCHOOL WHERE ALL LEARNERS ARE OFFLOADED. RETURN ROUTE: DETAILED ROUTE DESCRIPTION: **RETURN ROUTE:**

USE THE SAME ROUTE BACK HOME IN THE AFTERNOON. SERVICE CONDITIONS IMPOSED BY THE GAUTENG PROVINCIAL REGULATORY ENTITY: 1. THIS OPERATING LICENSE IS SUBJECT TO ALL RELEVANT PROVISIONS OF THE NATIONAL LAND TRANSPORT ACT 05 OF 2009, THE NATIONAL LAND TRANSPORT REGULATIONS OF 2009, THE REGULATIONS OF GAUTENG PUBLIC TRANSPORT REGULATORY ENTITY OF 2011, NATIONAL ROAD TRAFFIC ACT 93 OF 1996, REGULATIONS IN TERMS OF THE NATIONAL ROAD TRAFFIC ACT, 1996 AND ALL THE BY-LAWS RELEVANT TO THE LOCAL AUTHORITIES WHERE THE OPERATOR OPERATES. 2. A VALID CERTIFICATE OF FITNESS (COF) MUST BE SUBMITTED TO THE BOARD ON AN ANNUAL BASIS, THAT IS, ONE YEAR FROM THE DATE OF ISSUE. 3. THE DISTINGUISHING MARK ISSUED WITH THE OPERATING LICENCE MUST BE DISPLAYED ON THE VEHICLE AT ALL TIMES IN THE MANNER PRESCRIBED. 4. THE OPERATOR IS ALSO ALLOWED TO TRANSPORT INDIVIDUALS OR GROUPS OF PASSENGERS (LEARNERS AND EDUCATORS) TO AND FROM THEIR EDUCATIONAL INSTITUTION ON UNSCHEDULED TRIPS THAT ARE CONCERNED EXCLUSIVELY WITH EDUCATION-RELATED ACTIVITIES. EDUCATION-RELATED ACTIVITIES 5. THE HOLDER OF THIS OPERATING LICENCE MUST HAVE IN THEIR VEHICLE, AT TIMES, A COMPLETED PASSENGER LIST REFLECTING THE NAME, CONTACT PERSON, CONTACT NUMBER AND ADDRESS OF EACH PASSENGER. AT ALL 6. THE VEHICLE THAT WAS APPROVED FOR THE OPERATIONS SHALL NOT BE ALTERED WITHOUT THE THE GAUTENG PROVINCIAL REGULATORY ENTITY APPROVAL. 7. THE AUTHORITY AND CONDITIONS CONTAINED HEREIN MAY BE REVIEWED AT ANY TTME THE CONVEYANCE OF CHARTER TYPE SERVICE: NATIONAL ROUTE CODE: BOARD ROUTE CODE: 8960121 DESTINATION: TO POINTS WITH A COMMON DESTINATION WITHIN THE BOUNDARIES OF THE REPUBLIC OF SOUTH AFRICA AND BACK TO POINTS WITHIN THE PROVINCE OF GAUTENG. ORIGIN: FROM POINTS SITUATED WITHIN THE PROVINCE OF GAUTENG DESCRIPTION: TRIPS MUST BE BETWEEN POINTS SITUATED WITHIN THE PROVINCE OF GAUTENG TO POINTS WITH A COMMON DESTINATION WITHIN THE BOUNDARIES OF THE REPUBLIC OF SOUTH AFRICA AND THE SAME GROUP BACK TO THE STARTING POINTS WITHIN THE PROVINCE OF GAUTENG. TIME TABLES: PRE-ARRANGED TRIPS SERVICE CONDITION IMPOSED BY THE GAUTENG PROVINCIAL REGULATORY ENTITY: 1. THIS OPERATING LICENSE IS SUBJECT TO ALL RELEVANT PROVISIONS OF THE NATIONAL LAND TRANSPORT ACT 05 OF 2009, THE NATIONAL LAND TRANSPORT REGULATIONS OF 2009, THE REGULATIONS OF GAUTENG PUBLIC TRANSPORT REGULATORY ENTITY OF 2011, NATIONAL ROAD TRAFFIC ACT 93 OF 1996, REGULATIONS IN TERMS OF THE NATIONAL ROAD TRAFFIC ACT, 1996 AND ALL THE BY-LAWS RELEVANT TO THE LOCAL WITHIN THE APPLICANTES AREA OF OPERATION. 2. A VALID CERTIFICATE OF FITNESS (COF) MUST BE SUBMITTED TO THE GAUTENG PROVINCIAL REGULATORY ENTITY ON AN ANNUAL BASIS, THAT IS, ONE YEAR FROM THE DATE OF ISSUE. WITHIN THE PROVINCE OF GAUTENG. DATE OF ISSUE. 3. THE VEHICLE THAT WAS APPROVED FOR THE OPERATIONS SHALL NOT BE ALTERED WITHOUT THE APPROVAL OF THE GAUTENG PROVINCIAL REGULATORY ENTITY. 4. THE DISTINGUISHING MARK ISSUED WITH THE OPERATING LICENCE MUST BE DISPLAYED ON THE VEHICLE AT ALL TIMES IN THE MANNER PRESCRIBED. 5. THIS SERVICE IS FOR THE CONVEYANCE OF GROUPS OF PASSENGERS ON PRE-ARRANGED TRIPS INCLUDING SPECIAL EVENTS WITH A CHAUFFER DRIVEN VEHICLE. 6. A SPECIAL EVENT MEANS A CULTURAL, MARRIAGE, FUNERALS, RELIGIOUS, SPORTING (SUPPORTERS OR PARTICIPANTS), RECREATIONAL EVENT, OR ANY ENTERTAINMENT, CONFERENCE, EXHIBITION OR SHOW, WHICH IS TO OCCUR OR BE HELD ON A SPECIFIC DAY OR A NUMBER OF SPECIFIC CONSECUTIVE DAYS AT A PREDETERMINED VENUE OR VENUES. 7. THE VEHICLE MUST BE MARKED IN THE PRESCRIBED MANNER. 8. IN THE CASE OF A LONG DISTANCE SERVICE THE HOLDER MUST KEEP IN THE VEHICLE A COMPLETE PASSENGER LIST AS PRESCRIBED, NAMELY, NAME OF PASSENGER, CONTACT PERSON, CONTACT NUMBER AND ADDRESS. 9. THE AUTHORITY AND CONDITIONS CONTAINED HEREIN MAY BE REVIEWED AT ANY TIME. DATE OF ISSUE. TIME. NOTE: THESE CONDITIONS MUST BE DISPLAYED WITHIN THE VEHICLE AT ALL TIMES. OP.8398615. (2) SITHOLE WL ID NO 8110105812084. (3) DISTRICT: PRETORIA. POSTAL ADDRESS: 137 TUMUGA STREET, ATTERIDGEVILLE, ATTERIDGEVILLE, 0008. (4) NEW APPLICATION. (5) 1 X 16 PASSENGERS. (6) THE CONVEYANCE OF ORGANISED PARTIES. (7) AUTHORITY: THE CONVEYANCE OF: CHARTER TYPE SERVICE: NATIONAL ROUTE CODE: POADD BOUTE CODE: BOARD ROUTE CODE: 8960094 DESTINATION:TO POINTS WITH A COMMON DESTINATION WITHIN THE BOUNDARIES OF THE REPUBLIC OF SOUTH AFRICA AND BACK TO POINTS WITHIN THE PROVINCE OF GAUTENG. ORIGIN: FROM POINTS SITUATED WITHIN THE PROVINCE OF GAUTENG DESCRIPTION: TRIPS MUST BE BETWEEN POINTS SITUATED WITHIN THE PROVINCE OF GAUTENG TO POINTS WITH A COMMON DESTINATION WITHIN THE BOUNDARIES OF THE REPUBLIC OF SOUTH AFRICA AND THE SAME GROUP BACK TO THE STARTING POINTS

WITHIN THE PROVINCE OF GAUTENG WITHIN THE PROVINCE OF GAUTENG TIME-TABLES: PRE-ARRANGED TRIPS SERVICE CONDITIONS IMPOSED BY THE GAUTENG PROVINCIAL REGULATORY ENTITY: 1. THIS OPERATING LICENSE IS SUBJECT TO ALL RELEVANT PROVISIONS OF THE NATIONAL LAND TRANSPORT ACT 05 OF 2009, THE NATIONAL LAND TRANSPORT REGULATIONS OF 2009, THE REGULATIONS OF GAUTENG PUBLIC TRANSPORT REGULATORY ENTITY OF 2011, NATIONAL ROAD TRAFFIC ACT 93 OF 1996, REGULATIONS IN TERMS OF THE NATIONAL ROAD TRAFFIC ACT, 1996 AND ALL THE BY-LAWS RELEVANT TO THE LOCAL WITHIN THE APPLICANTES AREA OF OPERATION. 2. A VALID CERTIFICATE OF FITNESS (COF) MUST BE SUBMITTED TO THE GAUTENG PROVINCIAL REGULATORY ENTITY ON AN ANNUAL BASIS, THAT IS, ONE YEAR FROM THE DATE OF ISSUE. DATE OF ISSUE. 3. THE VEHICLE THAT WAS APPROVED FOR THE OPERATIONS SHALL NOT BE ALTERED WITHOUT THE APPROVAL OF THE GAUTENG PROVINCIAL REGULATORY ENTITY. 4. THE DISTINGUISHING MARK ISSUED WITH THE OPERATING LICENCE MUST BE 4. THE DISTINGUISHING MARK ISSUED WITH THE OPERATING LICENCE MUST BE DISPLAYED ON THE VEHICLE AT ALL TIMES IN THE MANNER PRESCRIBED. 5. THIS SERVICE IS FOR THE CONVEYANCE OF GROUPS OF PASSENGERS ON PRE-ARRANGED TRIPS INCLUDING SPECIAL EVENTS WITH A CHAUFFER DRIVEN VEHICLE. 6. A SPECIAL EVENT MEANS A CULTURAL, MARRIAGE, FUNERALS, RELIGIOUS, PRE-ARRANGED TRIPS INCLUDING SPECIAL EVENTS WITH A CHAUFFER DRIVEN VEHICLE.
6. A SPECIAL EVENT MEANS A CULTURAL, MARRIAGE, FUNERALS, RELIGIOUS, SPORTING (SUPPORTERS OR PARTICIPANTS), RECREATIONAL EVENT, OR ANY ENTERTAINMENT, CONFERENCE, EXHIBITION OR SHOW, WHICH IS TO OCCUR OR BE HELD ON A SPECIFIC DAY OR A NUMBER OF SPECIFIC CONSECUTIVE DAYS AT A PREDETERMINED VENUE OR VENUES.
7. THE VEHICLE MUST BE MARKED IN THE PRESCRIBED MANNER.
8. IN THE CASE OF A LONG DISTANCE SERVICE THE HOLDER MUST KEEP IN THE VEHICLE A COMPLETE DASSENGED LIST AS DESCRIBED MANNELY NAME OF DASSENGED VEHICLE A COMPLETE PASSENGER LIST AS PRESCRIBED, NAMELY, NAME OF PASSENGER, CONTACT PERSON, CONTACT NUMBER AND ADDRESS. THE AUTHORITY AND CONDITIONS CONTAINED HEREIN MAY BE REVIEWED AT ANY TIME. THESE CONDITIONS MUST BE DISPLAYED WITHIN THE VEHICLE AT ALL TIMES. NOTE: OP.8399153. (2) GOVENDER PD ID NO 6708085093088. (3) DISTRICT: PRETORIA. POSTAL ADDRESS: 293 CRAWFORD AVE, PRETORIA, 0022. (4) NEW APPLICATION. (5) 1 X 15 PASSENGERS. (6) THE CONVEYANCE OF ORGANISED PARTIES. (7) AUTHORITY: THE CONVEYANCE OF: CHARTER TYPE SERVICE: NATIONAL ROUTE CODE: BOARD ROUTE CODE: 8954248 DESTINATION:TO POINTS WITH A COMMON DESTINATION WITHIN THE BOUNDARIES OF THE REPUBLIC OF SOUTH AFRICA AND BACK TO POINTS WITHIN THE PROVINCE OF GAUTENG. ORIGIN: FROM POINTS SITUATED WITHIN THE PROVINCE OF GAUTENG DESCRIPTION: TRIPS MUST BE BETWEEN POINTS SITUATED WITHIN THE PROVINCE OF GAUTENG TO POINTS WITH A COMMON DESTINATION WITHIN THE BOUNDARIES OF THE REPUBLIC OF SOUTH AFRICA AND THE SAME GROUP BACK TO THE STARTING POINTS WITHIN THE PROVINCE OF GAUTENG TIME-TABLES: PRE-ARRANGED TRIPS TIME-TABLES: PRE-ARRANGED TRIPS SERVICE CONDITIONS IMPOSED BY THE GAUTENG PROVINCIAL REGULATORY ENTITY: 1. THIS OPERATING LICENSE IS SUBJECT TO ALL RELEVANT PROVISIONS OF THE NATIONAL LAND TRANSPORT ACT 05 OF 2009, THE NATIONAL LAND TRANSPORT REGULATIONS OF 2009, THE REGULATIONS OF GAUTENG PUBLIC TRANSPORT REGULATORY ENTITY OF 2011, NATIONAL ROAD TRAFFIC ACT 93 OF 1996, REGULATIONS IN TERMS OF THE NATIONAL ROAD TRAFFIC ACT, 1996 AND ALL THE BY-LAWS RELEVANT TO THE LOCAL WITHIN THE APPLICANTES AREA OF OPERATION. 2. A VALID CERTIFICATE OF FITNESS (COF) MUST BE SUBMITTED TO THE GAUTENG PROVINCIAL REGULATORY ENTITY ON AN ANNUAL BASIS, THAT IS, ONE YEAR FROM THE DATE OF JESUE DATE OF ISSUE. 3. THE VEHICLE THAT WAS APPROVED FOR THE OPERATIONS SHALL NOT BE ALTERED WITHOUT THE APPROVAL OF THE GAUTENG PROVINCIAL REGULATORY ENTITY. 4. THE DISTINGUISHING MARK ISSUED WITH THE OPERATING LICENCE MUST BE DISPLAYED ON THE VEHICLE AT ALL TIMES IN THE MANNER PRESCRIBED. 5. THIS SERVICE IS FOR THE CONVEYANCE OF GROUPS OF PASSENGERS ON PRE-ARRANGED TRIPS INCLUDING SPECIAL EVENTS WITH A CHAUFFER DRIVEN VEHICLE. 6. A SPECIAL EVENT MEANS A CULTURAL, MARRIAGE, FUNERALS, RELIGIOUS, SPORTING (SUPPORTERS OR PARTICIPANTS), RECREATIONAL EVENT, OR ANY ENTERTAINMENT, CONFERENCE, EXHIBITION OR SHOW, WHICH IS TO OCCUR OR BE HELD ON A SPECIFIC DAY OR A NUMBER OF SPECIFIC CONSECUTIVE DAYS AT A PREDETERMINED VENUE OR VENUES. 7. THE VEHICLE MUST BE MARKED IN THE PRESCRIBED MANNER. 8. IN THE CASE OF A LONG DISTANCE SERVICE THE HOLDER MUST KEEP IN THE VEHICLE A COMPLETE PASSENGER LIST AS PRESCRIBED, NAMELY, NAME OF PASSENGER, CONTACT PERSON, CONTACT NUMBER AND ADDRESS. 9. THE AUTHORITY AND CONDITIONS CONTAINED HEREIN MAY BE REVIEWED AT ANY ISSUE. DATE OF THE AUTHORITY AND CONDITIONS CONTAINED HEREIN MAY BE REVIEWED AT ANY 9. TIME. THESE CONDITIONS MUST BE DISPLAYED WITHIN THE VEHICLE AT ALL TIMES. NOTE:

OP.8399235. (2) MOHALE ES ID NO 7105145641080. (3) DISTRICT: PRETORIA. POSTAL ADDRESS: 18616 EXT 9C, SOSHANGUVE, SOSHANGUVE, 0152. (4) NEW

APPLICATION. (5) 1 X 13 PASSENGERS. (6) THE CONVEYANCE OF OTHER. (7) **AUTHORITY**: HJGYFVGHDGGFFGFFHJGGGF OP.8399260. (2) CHAUKE TT ID NO 8307205754089. (3) DISTRICT: PRETORIA. POSTAL ADDRESS: 1 GRENS STREET, WESTPARK, WESTPARK, 0183. (4) NEW APPLICATION. (5) 1 X 13 PASSENGERS. (6) THE CONVEYANCE OF OTHER. (7) **AUTHORITY:** THE CONVEYANCE OF: STAFF TRANSPORT SERVICE AND CHARTER-TYPE SERVICE: NATIONAL ROUTE CODE: BOARD ROUTE CODE: 8960120 DESTINATION: FNB BANKCITY JOHANNESBURG UNDER JOHANNESBURG METRO. ORIGIN: WESTPARK PRETORIA WEST. ORIGIN: WESTPARK PRETORIA WEST. DESCRIPTION: STAFF SERVICE MEANS A PUBLIC TRANSPORT SERVICE BY ROAD PROVIDED BY MEANS OF A VEHICLE OWNED BY AN EMPLOYER OR A VEHICLE PROVIDED BY A PUBLIC TRANSPORT OPERATOR IN TERMS OF A CONTRACT WITH THE EMPLOYER, WHEN USED EXCLUSIVELY FOR THE CONVEYANCE OF THE EMPLOYERÆS EMPLOYEES; TIME TABLES: THE SCHEDULES FOR THIS SERVICE ARE AS FOLLOWS: DEPARTURE TIMES: 06H00 AM TO 07H00 AM RETURN TIMES: 16H00 PM TO 18H00 PM RETURN TIMES: 16H00 PM TO 18H00 PM DETAILED ROUTE DESCRIPTION STARTING POINT HOUSE NO: 1 GRENS STREET, TURN LEFT AND JOIN TRANSORANJE ROAD TOWARDS QUAGGA ROAD AND PICK UP FOUR EMPLOYEES AT TOTAL GARAGE AT CORNER TRANSORAJE AND QUAGGA ROAD PRETORIA WEST. JOIN CHURCH STREET AND DRIVE TO TOWN VIA CHURCH STREET PICK UP FIVE EMPLOYEES AT CHURCH SQUARE PRETORIA CBD. DRIVE OUT OF CHURCH SQUARE AND JOIN PAUL KRUGER STREET, TURN RIGHT INTO PRETORIUS STREET AND LEFT INTO SCHUBART STREET THAT LEADS TO N1, DRIVE TO CENTURION AND PICK UP FOUR EMPLOYEES AT MOMENTUM BUILDING IN CENTURION AT 07:00 AM. JOIN N1 AGAIN AND FOLLOW THE COURSE OF THE ROAD UNTIL IT JOINS SIMMONS STREET IN JOHANNESBURG. OFFLOAD ALL EMPLOYEES AT CORNER SIMMONS AND KERK. RETURN ROUTE: SAME ROUTE BACK TO PRETORIA WEST. RETURN ROUTE: SAME ROUTE BACK TO PRETORIA WEST. SERVICE CONDITIONS IMPOSED BY THE GAUTEN PROVINCIAL REGULATORY ENTITY: 1. THIS OPERATING LICENSE IS SUBJECT TO ALL RELEVANT PROVISIONS OF THE NATIONAL LAND TRANSPORT ACT 05 OF 2009, THE NATIONAL LAND TRANSPORT REGULATIONS OF 2009, THE REGULATIONS OF GAUTENG PUBLIC TRANSPORT REGULATORY ENTITY OF 2011, NATIONAL ROAD TRAFFIC ACT 93 OF 1996, REGULATIONS IN TERMS OF THE NATIONAL ROAD TRAFFIC ACT, 1996 AND ALL THE BY-LAWS RELEVANT TO THE LOCAL AUTHORITIES WHERE THE OPERATOR OPERATES. 2. A VALID CERTIFICATE OF FITNESS (COF) MUST BE SUBMITTED TO THE BOARD ON ANNUAL BASIS, THAT IS, ONE YEAR FROM THE DATE OF ISSUE. 3. THE DISTINGUISHING MARK ISSUED WITH THE OPERATING LICENCE MUST BE DISPLAYED ON THE VEHICLE AT ALL TIMES IN THE MANNER PRESCRIBED. 4. THE OPERATOR IS ALSO ALLOWED TO TRANSPORT INDIVIDUALS OR GROUPS OF PASSENGERS (LEARNERS AND EDUCATORS) TO AND FROM THEIR EDUCATIONAL INSTITUTION ON UNSCHEDULED TRIPS THAT ARE CONCERNED EXCLUSIVELY WITH EDUCATION-RELATED ACTIVITIES. EDUCATION-RELATED ACTIVITIES. EDUCATION-RELATED ACTIVITIES. 5. THE HOLDER OF THIS OPERATING LICENCE MUST HAVE IN THEIR VEHICLE, AT AI TIMES, A COMPLETED PASSENGER LIST REFLECTING THE NAME, CONTACT PERSON, CONTACT NUMBER AND ADDRESS OF EACH PASSENGER. 6. THE VEHICLE THAT WAS APPROVED FOR THE OPERATIONS SHALL NOT BE ALTERED WITHOUT THE THE GAUTENG PROVINCIAL REGULATORY ENTITY APPROVAL. 7. THE AUTHORITY AND CONDITIONS CONTAINED HEREIN MAY BE REVIEWED AT ANY AT ALL TIME. THESE CONDITIONS MUST BE DISPLAYED WITHIN THE VEHICLE AT ALL TIMES. NOTE: CONVEYANCE OF CHARTER SERVICES: NATIONAL ROUTE CODE: BOARD ROUTE CODE: 8960120 BOARD ROUTE CODE: 8960120 DESTINATION: TO POINTS WITH A COMMON DESTINATION WITHIN THE BOUNDARIES OF THE REPUBLIC OF SOUTH AFRICA AND BACK TO POINTS WITHIN THE PROVINCE OF GAUTENG. ORIGIN: FROM POINTS SITUATED WITHIN THE PROVINCE OF GAUTENG. DESCRIPTION: TRIPS MUST BE BETWEEN POINTS SITUATED WITHIN THE PROVINCE OF GAUTENG TO POINTS WITH A COMMON DESTINATION WITHIN THE BOUNDARIES OF THE REPUBLIC OF SOUTH AFRICA AND TRANSPORTING THE SAME GROUP BACK TO THE STARTING POINTS WITHIN THE PROVINCE OF GAUTENG. TIME TABLES: PRE-ARRANGED TRIPS. SERVICE CONDITIONS IMPOSED BY THE GAUTENG PRIVINCIAL REGULATORY ENTITY: 1. THIS OPERATING LICENSE IS SUBJECT TO ALL RELEVANT PROVISIONS OF THE NATIONAL LAND TRANSPORT ACT 05 OF 2009, THE NATIONAL LAND TRANSPORT REGULATIONS OF 2009, THE REGULATIONS OF GAUTENG PUBLIC TRANSPORT REGULATORY ENTITY OF 2011, NATIONAL ROAD TRAFFIC ACT 93 OF 1996, REGULATIONS IN TERMS OF THE NATIONAL ROAD TRAFFIC ACT, 1996 AND ALL THE BY-LAWS RELEVANT TO THE LOCAL WITHIN THE APPLICANTES AREA OF OPERATION. 2. A VALID CERTIFICATE OF FITNESS (COF) MUST BE SUBMITTED TO THE GAUTENG PROVINCIAL REGULATORY ENTITY ON AN ANNUAL BASIS, THAT IS, ONE YEAR FROM THE DATE OF ISSUE. ORIGIN: FROM POINTS SITUATED WITHIN THE PROVINCE OF GAUTENG. DATE OF ISSUE.

3. THE VEHICLE THAT WAS APPROVED FOR THE OPERATIONS SHALL NOT BE ALTERED WITHOUT THE APPROVAL OF THE GAUTENG PROVINCIAL REGULATORY ENTITY. 4. THE DISTINGUISHING MARK ISSUED WITH THE OPERATING LICENCE MUST BE DISPLAYED ON THE VEHICLE AT ALL TIMES IN THE MANNER PRESCRIBED. 5. THIS SERVICE IS FOR THE CONVEYANCE OF GROUPS OF PASSENGERS ON PRE-ARRANGED TRIPS INCLUDING SPECIAL EVENTS WITH A CHAUFFER DRIVEN VEHICLE. 6. A SPECIAL EVENT MEANS A CULTURAL, MARRIAGE, FUNERALS, RELIGIOUS, SPORTING (SUPPORTERS OR PARTICIPANTS), RECREATIONAL EVENT, OR ANY ENTERTAINMENT, CONFERENCE, EXHIBITION OR SHOW, WHICH IS TO OCCUR OR BE HELD ON A SPECIFIC DAY OR A NUMBER OF SPECIFIC CONSECUTIVE DAYS AT A PREDETERMINED VENUE OR VENUESPS INCLUDING SPECIAL EVENTS WITH A CHAUFFER DRIVEN VEHICLE.

DRIVEN VEHICLE. 7. THE VEHICLE MUST BE MARKED IN THE PRESCRIBED MANNER. 8. IN THE CASE OF A LONG DISTANCE SERVICE THE HOLDER MUST KEEP IN THE VEHICLE A COMPLETE PASSENGER LIST AS PRESCRIBED, NAMELY, NAME OF PASSENGER, CONTACT PERSON, CONTACT NUMBER AND ADDRESS. THE AUTHORITY AND CONDITIONS CONTAINED HEREIN MAY BE REVIEWED AT ANY TIME.

THESE CONDITIONS MUST BE DISPLAYED WITHIN THE VEHICLE AT ALL TIMES. NOTE:

(2) TJ BUSINESS CHAUFFEUR SERVICES ID NO 201112552407. OP.8399384. (3) DISTRICT: PRETORIA. POSTAL ADDRESS CHAOFFEOR SERVICES ID NO 201112552407. (3 DISTRICT: PRETORIA. POSTAL ADDRESS: NORTHERN LOFTS, SILVER OAKS CROSSING, HANS STRIJDOM DR SILVER LAKES, 0054. (4) NEW APPLICATION. (5) 1 X 16 PASSENGERS. (6) THE CONVEYANCE OF ORGANISED PARTIES. (7) AUTHORITY: THE CONVEYANCE OF: CHARTER TYPE SERVICE: NATIONAL ROUTE CODE: POADD BOUTE CODE: BOARD ROUTE CODE: 8960105 DESTINATION:TO POINTS WITH A COMMON DESTINATION WITHIN THE BOUNDARIES OF THE REPUBLIC OF SOUTH AFRICA AND BACK TO POINTS WITHIN THE PROVINCE OF GAUTENG. ORIGIN: FROM POINTS SITUATED WITHIN THE PROVINCE OF GAUTENG DESCRIPTION: TRIPS MUST BE BETWEEN POINTS SITUATED WITHIN THE PROVINCE OF GAUTENG TO POINTS WITH A COMMON DESTINATION WITHIN THE BOUNDARIES OF THE REPUBLIC OF SOUTH AFRICA AND THE SAME GROUP BACK TO THE STARTING POINTS WITHIN THE PROVINCE OF GAUTENG TIME-TABLES: PRE-ARRANGED TRIPS TIME-TABLES: PRE-ARRANGED TRIPS SERVICE CONDITIONS IMPOSED BY THE GAUTENG PROVINCIAL REGULATORY ENTITY: 1. THIS OPERATING LICENSE IS SUBJECT TO ALL RELEVANT PROVISIONS OF THE NATIONAL LAND TRANSPORT ACT 05 OF 2009, THE NATIONAL LAND TRANSPORT REGULATIONS OF 2009, THE REGULATIONS OF GAUTENG PUBLIC TRANSPORT REGULATORY ENTITY OF 2011, NATIONAL ROAD TRAFFIC ACT 93 OF 1996, REGULATIONS IN TERMS OF THE NATIONAL ROAD TRAFFIC ACT, 1996 AND ALL THE BY-LAWS RELEVANT TO THE LOCAL WITHIN THE APPLICANTES AREA OF OPERATION. 2. A VALID CERTIFICATE OF FITNESS (COF) MUST BE SUBMITTED TO THE GAUTENG PROVINCIAL REGULATORY ENTITY ON AN ANNUAL BASIS, THAT IS, ONE YEAR FROM THE DATE OF ISSUE DATE OF ISSUE. 3. THE VEHICLE THAT WAS APPROVED FOR THE OPERATIONS SHALL NOT BE ALTERED WITHOUT THE APPROVAL OF THE GAUTENG PROVINCIAL REGULATORY ENTITY. 4. THE DISTINGUISHING MARK ISSUED WITH THE OPERATING LICENCE MUST BE DISPLAYED ON THE VEHICLE AT ALL TIMES IN THE MANNER PRESCRIBED. 5. THIS SERVICE IS FOR THE CONVEYANCE OF GROUPS OF PASSENGERS ON PRE-ARRANGED TRIPS INCLUDING SPECIAL EVENTS WITH A CHAUFFER DRIVEN VEHICLE. 6. A SPECIAL EVENT MEANS A CULTURAL, MARRIAGE, FUNERALS, RELIGIOUS, SPORTING (SUPPORTERS OR PARTICIPANTS), RECREATIONAL EVENT, OR ANY ENTERTAINMENT, CONFERENCE, EXHIBITION OR SHOW, WHICH IS TO OCCUR OR BE HELD ON A SPECIFIC DAY OR A NUMBER OF SPECIFIC CONSECUTIVE DAYS AT A PREDETERMINED VENUE OR VENUES. 7. THE VEHICLE MUST BE MARKED IN THE PRESCRIBED MANNER. 8. IN THE CASE OF A LONG DISTANCE SERVICE THE HOLDER MUST KEEP IN THE ISSUE. DATE OF

9. THE AUTHORITY AND CONDITIONS CONTAINED HEREIN MAY BE REVIEWED AT ANY TIME. THESE CONDITIONS MUST BE DISPLAYED WITHIN THE VEHICLE AT ALL TIMES.

OP.8399385. (2) TJ BUSINESS CHAUFFEUR SERVICES ID NO 201112552407. (3 DISTRICT: PRETORIA. POSTAL ADDRESS: NORTHERN LOFTS, SILVER OAKS CROSSING, HANS STRIJDOM DR SILVER LAKES, 0054. (4) NEW APPLICATION. (5) 1 X 16 PASSENGERS. (6) THE CONVEYANCE OF ORGANISED PARTIES. (7) AUTHORITY: THE CONVEYANCE OF: CHARTER TYPE SERVICE: NATIONAL ROUTE CODE: BOARD ROUTE CODE: 8000000 (3)BOARD ROUTE CODE: 8960106 DESTINATION: TO POINTS WITH A COMMON DESTINATION WITHIN THE BOUNDARIES OF THE REPUBLIC OF SOUTH AFRICA AND BACK TO POINTS WITHIN THE PROVINCE OF GAUTENG. ORIGIN: FROM POINTS SITUATED WITHIN THE PROVINCE OF GAUTENG DESCRIPTION: TRIPS MUST BE BETWEEN POINTS SITUATED WITHIN THE PROVINCE OF GAUTENG TO POINTS WITH A COMMON DESTINATION WITHIN THE BOUNDARIES OF THE

REPUBLIC OF SOUTH AFRICA AND THE SAME GROUP BACK TO THE STARTING POINTS WITHIN THE PROVINCE OF GAUTENG TIME-TABLES: PRE-ARRANGED TRIPS TIME-TABLES: PRE-ARRANGED TRIPS SERVICE CONDITIONS IMPOSED BY THE GAUTENG PROVINCIAL REGULATORY ENTITY: 1. THIS OPERATING LICENSE IS SUBJECT TO ALL RELEVANT PROVISIONS OF THE NATIONAL LAND TRANSPORT ACT 05 OF 2009, THE NATIONAL LAND TRANSPORT REGULATIONS OF 2009, THE REGULATIONS OF GAUTENG PUBLIC TRANSPORT REGULATORY ENTITY OF 2011, NATIONAL ROAD TRAFFIC ACT 93 OF 1996, REGULATIONS IN TERMS OF THE NATIONAL ROAD TRAFFIC ACT, 1996 AND ALL THE BY-LAWS RELEVANT TO THE LOCAL WITHIN THE APPLICANTES AREA OF OPERATION. 2. A VALID CERTIFICATE OF FITNESS (COF) MUST BE SUBMITTED TO THE GAUTENG PROVINCIAL REGULATORY ENTITY ON AN ANNUAL BASIS, THAT IS, ONE YEAR FROM THE DATE OF ISSUE DATE OF ISSUE. 3. THE VEHICLE THAT WAS APPROVED FOR THE OPERATIONS SHALL NOT BE ALTERED WITHOUT THE APPROVAL OF THE GAUTENG PROVINCIAL REGULATORY ENTITY. 4. THE DISTINGUISHING MARK ISSUED WITH THE OPERATING LICENCE MUST BE DISPLAYED ON THE VEHICLE AT ALL TIMES IN THE MANNER PRESCRIBED. 5. THIS SERVICE IS FOR THE CONVEYANCE OF GROUPS OF PASSENGERS ON PRE-ARRANGED TRIPS INCLUDING SPECIAL EVENTS WITH A CHAUFFER DRIVEN VEHICLE. 6. A SPECIAL EVENT MEANS A CULTURAL, MARRIAGE, FUNERALS, RELIGIOUS, SPORTING (SUPPORTERS OR PARTICIPANTS), RECREATIONAL EVENT, OR ANY ENTERTAINMENT, CONFERENCE, EXHIBITION OR SHOW, WHICH IS TO OCCUR OR BE HELD ON A SPECIFIC DAY OR A NUMBER OF SPECIFIC CONSECUTIVE DAYS AT A PREDETERMINED VENUE OR VENUES. 7. THE VEHICLE MUST BE MARKED IN THE PRESCRIBED MANNER. 8. IN THE CASE OF A LONG DISTANCE SERVICE THE HOLDER MUST KEEP IN THE VEHICLE A COMPLETE PASSENGER LIST AS PRESCRIBED, NAMELY, NAME OF PASSENGER, CONTACT PERSON, CONTACT NUMBER AND ADDRESS. 9. THE AUTHORITY AND CONDITIONS CONTAINED HEREIN MAY BE REVIEWED AT ANY TIME. DATE OF ISSUE. TIME. NOTE: THESE CONDITIONS MUST BE DISPLAYED WITHIN THE VEHICLE AT ALL TIMES. (2) MABUSHE MP TRANSPORT (PTY) LTD ID NO 201401481807. (3) OP.8399386. DISTRICT: PRETORIA. POSTAL ADDRESS: 53 MOGOLODI STREET, SAULSVILLE, PRETORIA, 0125. (4) NEW APPLICATION. (5) 1 X 15 PASSENGERS. (6) THE CONVEYANCE OF ORGANISED PARTIES. (7) AUTHORITY: THE CONVEYANCE OF: CHARTER TYPE SERVICE: NATIONAL ROUTE CODE: DOADD ROUTE CODE: BOARD ROUTE CODE: 8960107 DESTINATION: TO POINTS WITH A COMMON DESTINATION WITHIN THE BOUNDARIES OF THE REPUBLIC OF SOUTH AFRICA AND BACK TO POINTS WITHIN THE PROVINCE OF GAUTENG. ORIGIN: FROM POINTS SITUATED WITHIN THE PROVINCE OF GAUTENG DESCRIPTION: TRIPS MUST BE BETWEEN POINTS SITUATED WITHIN THE PROVINCE OF GAUTENG TO POINTS WITH A COMMON DESTINATION WITHIN THE BOUNDARIES OF THE REPUBLIC OF SOUTH AFRICA AND THE SAME GROUP BACK TO THE STARTING POINTS WITHIN THE PROVINCE OF GAUTENG TIME-TABLES: PRE-ARRANGED TRIPS SERVICE CONDITIONS IMPOSED BY THE GAUTENG PROVINCIAL REGULATORY ENTITY: 1. THIS OPERATING LICENSE IS SUBJECT TO ALL RELEVANT PROVISIONS OF THE NATIONAL LAND TRANSPORT ACT 05 OF 2009, THE NATIONAL LAND TRANSPORT REGULATIONS OF 2009, THE REGULATIONS OF GAUTENG PUBLIC TRANSPORT REGULATORY ENTITY OF 2011, NATIONAL ROAD TRAFFIC ACT 93 OF 1996, REGULATIONS IN TERMS OF THE NATIONAL ROAD TRAFFIC ACT, 1996 AND ALL THE BY-LAWS RELEVANT TO THE LOCAL WITHIN THE APPLICANTES AREA OF OPERATION. 2. A VALID CERTIFICATE OF FITNESS (COF) MUST BE SUBMITTED TO THE GAUTENG PROVINCIAL REGULATORY ENTITY ON AN ANNUAL BASIS, THAT IS, ONE YEAR FROM THE TIME-TABLES: PRE-ARRANGED TRIPS DATE OF ISSUE.
THE VEHICLE THAT WAS APPROVED FOR THE OPERATIONS SHALL NOT BE ALTERED WITHOUT THE APPROVAL OF THE GAUTENG PROVINCIAL REGULATORY ENTITY.
THE DISTINGUISHING MARK ISSUED WITH THE OPERATING LICENCE MUST BE DISPLAYED ON THE VEHICLE AT ALL TIMES IN THE MANNER PRESCRIBED.
THIS SERVICE IS FOR THE CONVEYANCE OF GROUPS OF PASSENGERS ON PRE-ARRANGED TRIPS INCLUDING SPECIAL EVENTS WITH A CHAUFFER DRIVEN VEHICLE.
A SPECIAL EVENT MEANS A CULTURAL, MARRIAGE, FUNERALS, RELIGIOUS, SPORTING (SUPPORTERS OR PARTICIPANTS), RECREATIONAL EVENT, OR ANY ENTERTAINMENT, CONFERENCE, EXHIBITION OR SHOW, WHICH IS TO OCCUR OR BE HELD ON A SPECIFIC DAY OR A NUMBER OF SPECIFIC CONSECUTIVE DAYS AT A PREDETERMINED VENUE OR VENUES.
THE VEHICLE MUST BE MARKED IN THE PRESCRIBED MANNER.
IN THE CASE OF A LONG DISTANCE SERVICE THE HOLDER MUST KEEP IN THE VEHICLE A COMPLETE PASSENGER LIST AS PRESCRIBED, NAMELY, NAME OF PASSENGER, CONTACT PERSON, CONTACT NUMBER AND ADDRESS.
THE AUTHORITY AND CONDITIONS CONTAINED HEREIN MAY BE REVIEWED AT ANY TIME. DATE OF ISSUE. TIME. THESE CONDITIONS MUST BE DISPLAYED WITHIN THE VEHICLE AT ALL TIMES. NOTE: OP.8399388. (2) MOLEKOA MJ ID NO 8201235378086. (3) DISTRICT: PRETORIA.

POSTAL ADDRESS: 931 SCHOEMAN STREET, HATFIELD, PRETORIA, 0083. (4) APPLICATION. (5) 1 X 5 PASSENGERS. (6) THE CONVEYANCE OF OTHER. (7) NEW AUTHORITY: THE CONVEYANCE OF A METERED TAXI SERVICE: NATIONAL ROUTE CODE: NATIONAL ROUTE CODE: BOARD ROUTE CODE: 8960109 DESTINATION: TO ANY WHERE IN THE REPUBLIC OF SOUTH AFRICA. ORIGIN: THE OPERATOR IS ALLOWED TO PICK UP FROM ANYWHERE IN TSHWANE METRO AND SHALL USE BURNET AND CORNER HILDA STREET IN PRETORIA, TSHWANE METROPOLITAN GAUTENGPROVINCE AS THE RANKING/PARKING/HOLDING FACILITY. DESCRIPTION: MAY STAND FOR HIRE AT A RANK AS DEFINED ABOVE AND IS AVAILABLE FOR HIRE BY HAILING BY TELEPHONE OR OTHER COMMUNICATION IN TSHWANE AREA. FOR HIRE BY HAILING BY TELEPHONE OR OTHER COMMUNICATION IN TSHWANE AREA. TIME-TABLES: NOT APPLICABLE. SERVICE CONDITIONS IMPOSED BY THE BGAUTENG PROVINCIAL REGULATORY ENTITY: 1. THIS OPERATING LICENSE IS SUBJECT TO ALL RELEVANT PROVISIONS OF THE NATIONAL LAND TRANSPORT ACT 05 OF 2009, THE NATIONAL LAND TRANSPORT REGULATIONS OF 2009, THE REGULATIONS OF GAUTENG PUBLIC TRANSPORT REGULATORY ENTITY OF 2011, NATIONAL ROAD TRAFFIC ACT 93 OF 1996, REGULATIONS IN TERMS OF THE NATIONAL ROAD TRAFFIC ACT, 1996 AND ALL THE BY-LAWS RELEVANT TO THE LOCAL AUTHORITIES WHERE THE OPERATOR OPERATES. 2. A VALID CERTIFICATE OF FITNESS (COF) MUST BE SUBMITTED TO THE GAUTENG PROVINCIAL REGULATORY ENTITY., ON AN ANNUAL BASIS, THAT IS, ONE YEAR FROM THE DATE OF ISSUE. THE DATE OF ISSUE. 3. THE DISTINGUISHING MARK ISSUED WITH THE OPERATING LICENCE MUST BE DISPLAYED ON THE VEHICLE AT ALL TIMES IN THE MANNER PRESCRIBED. 4. THE OPERATOR IS ALLOWED TO OPERATE A PUBLIC TRANSPORT SERVICE BY MEANS OF A MOTOR VEHICLE WHICH IS DESIGNED, OR LAWFULLY ADAPTED, IN COMPLIANCE WITH THE NATIONAL ROAD TRAFFIC ACT, (ACT NO. 93 OF 1996), TO CARRY FEWER THAN FIVE SEATED PERSONS, INCLUDING THE DRIVER, WHERE THAT VEHICLE: (A) IS AVAILABLE FOR HIRE BY HAILING, BY TELEPHONE OR OTHERWISE; (B) MAY STAND FOR HIRE AT A RANK AS DEFINED ABOVE; AND (C) IS EQUIPPED WITH A SEALED METER CALIBRATED TO THE SPECIFIC VEHICLE IN USE, IN GOOD WORKING ORDER, FOR THE PURPOSE OF DETERMINING THE FARE PAYABLE. THE DATE OF ISSUE PAYABLE 5. METERED TAXIS MAY LEAVE THEIR DEFINED AREAS OF OPERATION IF:; 5. METERED TAXIS MAY LEAVE THEIR DEFINED AREAS OF OPERATION IF:, . THEY CARRY THE SAME PASSENGERS TO AND FROM THEIR DESTINATIONS OR IF . THE TAXI RETURNS EMPTY. 6. THE VEHICLE MUST BE MARKED IN THE PRESCRIBED MANNER. 7. THE VEHICLE THAT WAS APPROVED FOR THE OPERATIONS SHALL NOT BE ALTERED WITHOUT THE GAUTENG PROVINCIAL REGULATORY ENTITY'S APPROVAL. 8. A METERED TAXI MAY BE OPERATED AT A FARE NOT DETERMINED BY THE METER IF THE FARE FOR THE PARTICULAR JOURNEY IS AGREED BEFORE THE JOURNEY BEGINS. 9. THE AUTHORITY AND CONDITIONS CONTAINED HEREIN MAY BE REVIEWED AT ANY TIME. NOTE: THESE CONDITIONS MUST BE DISPLAYED WITHIN THE VEHICLE AT ALL TIMES. OP.8399389. (2) MOLOKO S ID NO 4702175262085. (3) DISTRICT: PRETORIA. POSTAL ADDRESS: 11723 MAMELODI EAST, P.O. RETHABILE, 0122. (4) NEW APPLICATION. (5) 1 X 22 PASSENGERS. (6) THE CONVEYANCE OF ORGANISED PARTIES. (7) AUTHORITY: THE CONVEYANCE OF: CHARTER TYPE SERVICE: NATIONAL ROUTE CODE: BOARD ROUTE CODE: 8960108 DESTINATION: TO POINTS WITH A COMMON DESTINATION WITHIN THE BOUNDARIES OF THE REPUBLIC OF SOUTH AFRICA AND BACK TO POINTS WITHIN THE PROVINCE OF GAUTENG. ORIGIN: FROM POINTS SITUATED WITHIN THE PROVINCE OF GAUTENG DESCRIPTION: TRIPS MUST BE BETWEEN POINTS SITUATED WITHIN THE PROVINCE OF GAUTENG TO POINTS WITH A COMMON DESTINATION WITHIN THE BOUNDARIES OF THE REPUBLIC OF SOUTH AFRICA AND THE SAME GROUP BACK TO THE STARTING POINTS WITHIN THE PROVINCE OF GAUTENG TIME-TABLES: PRE-ARRANGED TRIPS TIME-TABLES: PRE-ARRANGED TRIPS SERVICE CONDITIONS IMPOSED BY THE GAUTENG PROVINCIAL REGULATORY ENTITY: 1. THIS OPERATING LICENSE IS SUBJECT TO ALL RELEVANT PROVISIONS OF THE NATIONAL LAND TRANSPORT ACT 05 OF 2009, THE NATIONAL LAND TRANSPORT REGULATIONS OF 2009, THE REGULATIONS OF GAUTENG PUBLIC TRANSPORT REGULATORY ENTITY OF 2011, NATIONAL ROAD TRAFFIC ACT 93 OF 1996, REGULATIONS IN TERMS OF THE NATIONAL ROAD TRAFFIC ACT, 1996 AND ALL THE BY-LAWS RELEVANT TO THE LOCAL WITHIN THE APPLICANTES AREA OF OPERATION. 2. A VALID CERTIFICATE OF FITNESS (COF) MUST BE SUBMITTED TO THE GAUTENG PROVINCIAL REGULATORY ENTITY ON AN ANNUAL BASIS, THAT IS, ONE YEAR FROM THE DATE OF ISSUE. DATE OF ISSUE 3. THE VEHICLE THAT WAS APPROVED FOR THE OPERATIONS SHALL NOT BE ALTERED WITHOUT THE APPROVAL OF THE GAUTENG PROVINCIAL REGULATORY ENTITY. 4. THE DISTINGUISHING MARK ISSUED WITH THE OPERATING LICENCE MUST BE DISPLAYED ON THE VEHICLE AT ALL TIMES IN THE MANNER PRESCRIBED. 5. THIS SERVICE IS FOR THE CONVEYANCE OF GROUPS OF PASSENGERS ON PRE-ARRANGED TRIPS INCLUDING SPECIAL EVENTS WITH A CHAUFFER DRIVEN VEHICLE.

6. A SPECIAL EVENT MEANS A CULTURAL, MARRIAGE, FUNERALS, RELIGIOUS, SPORTING (SUPPORTERS OR PARTICIPANTS), RECREATIONAL EVENT, OR ANY ENTERTAINMENT, CONFERENCE, EXHIBITION OR SHOW, WHICH IS TO OCCUR OR BE HELD ON A SPECIFIC DAY OR A NUMBER OF SPECIFIC CONSECUTIVE DAYS AT A PREDETERMINED VENUE OR VENUES. 7. THE VEHICLE MUST BE MARKED IN THE PRESCRIBED MANNER. 8. IN THE CASE OF A LONG DISTANCE SERVICE THE HOLDER MUST KEEP IN THE VEHICLE A COMPLETE PASSENGER LIST AS PRESCRIBED, NAMELY, NAME OF PASSENGER, CONTACT PERSON, CONTACT NUMBER AND ADDRESS. 9. THE AUTHORITY AND CONDUCTORS CONTACT FOR A STATE OF THE STATE OF THE SERVICE SERVICE SERVICE SERVICE A CONTACT NUMBER AND ADDRESS. TACT PERSON, CONTACT NUMBER AND ADDRESS. THE AUTHORITY AND CONDITIONS CONTAINED HEREIN MAY BE REVIEWED AT ANY 9. TIME. THESE CONDITIONS MUST BE DISPLAYED WITHIN THE VEHICLE AT ALL TIMES. NOTE: OP.8399418. (2) RAMPYAPEDI ME ID NO 6701010843081. (3) DISTRICT: PRETORIA. POSTAL ADDRESS: 9861 MODJADJI STREET, EXT 7, ATTERIDGEVILLE, 0008. (4) NEW APPLICATION. (5) 1 X 14 PASSENGERS. (6) THE CONVEYANCE OF PRETORIA. POSTAL ADDRESS: 9881 MODIADJ1 0008. (4) NEW APPLICATION. (5) 1 X 14 PA ORGANISED PARTIES. (7) AUTHORITY: THE CONVEYANCE OF: CHARTER TYPE SERVICE: NATIONAL ROUTE CODE: BOARD ROUTE CODE: 8960101 DESTINATION:TO POINTS WITH A COMMON DESTINATION WITHIN THE BOUNDARIES OF THE REPUBLIC OF SOUTH AFRICA AND BACK TO POINTS WITHIN THE PROVINCE OF GAUTENG. ORIGIN: FROM POINTS SITUATED WITHIN THE PROVINCE OF GAUTENG DESCRIPTION: TRIPS MUST BE BETWEEN POINTS SITUATED WITHIN THE PROVINCE OF GAUTENG TO POINTS WITH A COMMON DESTINATION WITHIN THE BOUNDARIES OF THE REPUBLIC OF SOUTH AFRICA AND THE SAME GROUP BACK TO THE STARTING POINTS WITHIN THE PROVINCE OF GAUTENG TIME-TABLES: PRE-ARRANGED TRIPS SERVICE CONDITIONS IMPOSED BY THE GAUTENG PROVINCIAL REGULATORY ENTITY: 1. THIS OPERATING LICENSE IS SUBJECT TO ALL RELEVANT PROVISIONS OF THE NATIONAL LAND TRANSPORT ACT 05 OF 2009, THE NATIONAL LAND TRANSPORT REGULATIONS OF 2009, THE REGULATIONS OF GAUTENG PUBLIC TRANSPORT REGULATORY ENTITY OF 2011, NATIONAL ROAD TRAFFIC ACT 93 OF 1996, REGULATIONS IN TERMS OF THE NATIONAL ROAD TRAFFIC ACT, 1996 AND ALL THE BY-LAWS RELEVANT TO THE LOCAL WITHIN THE APPLICANTES AREA OF OPERATION. 2. A VALID CERTIFICATE OF FITNESS (COF) MUST BE SUBMITTED TO THE GAUTENG PROVINCIAL REGULATORY ENTITY ON AN ANNUAL BASIS, THAT IS, ONE YEAR FROM THE DATE OF ISSUE. ORIGIN: FROM POINTS SITUATED WITHIN THE PROVINCE OF GAUTENG PROVINCIAL REGULATORY ENTITY ON AN ANNUAL BASIS, THAT IS, ONE YEAR FROM THE DATE OF ISSUE. 3. THE VEHICLE THAT WAS APPROVED FOR THE OPERATIONS SHALL NOT BE ALTERED WITHOUT THE APPROVAL OF THE GAUTENG PROVINCIAL REGULATORY ENTITY. 4. THE DISTINGUISHING MARK ISSUED WITH THE OPERATING LICENCE MUST BE DISPLAYED ON THE VEHICLE AT ALL TIMES IN THE MANNER PRESCRIBED. 5. THIS SERVICE IS FOR THE CONVEYANCE OF GROUPS OF PASSENGERS ON PRE-ARRANGED TRIPS INCLUDING SPECIAL EVENTS WITH A CHAUFFER DRIVEN VEHICLE. 6. A SPECIAL EVENT MEANS A CULTURAL, MARRIAGE, FUNERALS, RELIGIOUS, SPORTING (SUPPORTERS OR PARTICIPANTS), RECREATIONAL EVENT, OR ANY ENTERTAINMENT, CONFERENCE, EXHIBITION OR SHOW, WHICH IS TO OCCUR OR BE HELD ON A SPECIFIC DAY OR A NUMBER OF SPECIFIC CONSECUTIVE DAYS AT A PREDETERMINED VENUE OR VENUES. 7. THE VEHICLE MUST BE MARKED IN THE PRESCRIBED MANNER. 8. IN THE CASE OF A LONG DISTANCE SERVICE THE HOLDER MUST KEEP IN THE VEHICLE A COMPLETE PASSENGER LIST AS PRESCRIBED, NAMELY, NAME OF PASSENGER, CONTACT PERSON, CONTACT NUMBER AND ADDRESS. 9. THE AUTHORITY AND CONDITIONS CONTAINED HEREIN MAY BE REVIEWED AT ANY TIME. TIME. THESE CONDITIONS MUST BE DISPLAYED WITHIN THE VEHICLE AT ALL TIMES. NOTE: OP.8399419. (2) HUMAN DJ ID NO 5201115047085. (3) DISTRICT: PRETORIA. POSTAL ADDRESS: P.O. BOX 262, MONTANA PARK, MONTANA PARK, 0159. (4) NEW APPLICATION. (5) 1 X 7 PASSENGERS. (6) THE CONVEYANCE OF OTHER. (7) AUTHORITY: THE CONVEYANCE OF: TOURIST SERVICE AND CHARTER TYPE SERVICE: NATIONAL ROUTE CODE: BOARD ROUTE CODE: 8960111 DESTINATION: TO ALL TOURIST ATTRACTIONS WITHIN THE REPUBLIC OF SOUTH AFRICA. ORIGIN: FROM POINTS WITHIN GAUTENG DESCRIPTION: TOURISTS AND THEIR PERSONAL EFFECTS FROM POINTS WITHIN GAUTENG TO TOURIST ATTRACTIONS WITHIN THE REPUBLIC OF SOUTH AFRICA AND RETURN. TABLES: ON PRE-ARRANGED TRIPS TABLES: ON PRE-ARRANGED TRIPS SERVICE CONDITIONS IMPOSED BY THE GAUTENG PROVINCIAL REGULATORY ENTITY: 1. THIS OPERATING LICENSE IS SUBJECT TO ALL RELEVANT PROVISIONS OF THE NATIONAL LAND TRANSPORT ACT 05 OF 2009, THE NATIONAL LAND TRANSPORT TRANSPORT REGULATIONS OF 2009, THE REGULATIONS OF GAUTENG PUBLIC TRANSPORT ENTITY OF 2011, NATIONAL ROAD TRAFFIC ACT 93 OF 1996, REGULATIONS IN TERMS OF THE NATIONAL ROAD TRAFFIC ACT, 1996 AND ALL THE BY-LAWS RELEVANT TO THE LOCAL AUTHORITIES WHERE THE OPERATOR OPERATES.

2. A VALID CERTIFICATE OF FITNESS (COF) MUST BE SUBMITTED TO THE GAUTENG PROVINCIAL REGULATORY ENTITY ON AN ANNUAL BASIS, THAT IS, ONE YEAR FROM THE DATE OF ISSUE DATE OF ISSUE. 3. THE DISTINGUISHING MARK ISSUED WITH THE OPERATING LICENCE MUST BE DISPLAYED ON THE VEHICLE AT ALL TIMES IN THE MANNER PRESCRIBED. 4. NO DAILY SCHEDULED SERVICES OPERATING IN ACCORDANCE WITH A TIMETABLE WILL BE UNDERTAKEN BY THE HOLDER OF THIS OPERATING LICENSE IN TERMS OF THIS AUTHORITY FROM ANY POINT REFERRED TO IN THE SAID AUTHORITY TO ANY OTHER POINT REFERRED TO HEREIN. 5. THE SAME TOURIST SHALL EMBARK AND DISEMBARK AT THE SAME POINT OF EMBARKING NOT WITHSTANDING THAT THE POINT OF EMBARKING MAY DIFFER FROM THE POINT OF DISEMBARKING. 6. TOURISTS TRAVEL AS A GROUP AND THE TOURISTS. THE COMPRISING SUCH A GROUP SHALL EMBARK AND DISEMBARK AS A GROUP AT THE SAME POINT OF EMBARKING NOT WITHSTANDING THAT THE POINT OF EMBARKING MAY DIFFER FROM THE POINT OF DISEMBARKING DISEMBARKING. 7. WHEN TOURISTS ARE CONVEYED THE DRIVER OF THE VEHICLE TO WHICH THIS OPERATING LICENSE RELATES OR ANY OTHER PERSON ACCOMPANYING THE TOURISTS, FURNISHES SUCH TOURISTS WITH INFORMATION OR COMMENTS WITH REGARD TO ANY MATTER, SUCH A DRIVER OR ANY OTHER PERSON MUST BE REGISTERED AS A TOURIST GUIDE FOR THE RELEVANT GEOGRAPHICAL AREA IN WHICH THE CONVEYANCE TAKES PLACE OR BE REGISTERED AS A SPECIALIST TOUR GUIDE (SECTION 21 OF THE TOURISM ACT) TOUR GUIDE APPROPRIATE TO THAT AREA OR RELEVANT MATTER. 8. IN THE CASE OF A VEHICLE TRANSPORTING LESS THAN NINE PASSENGERS THE DRIVER CAN ALSO ACT AS THE TOUR GUIDE PROVIDED THAT HE/SHE IS QUALIFIED TO DO SO DO SO. 9. THE VEHICLE THAT WAS APPROVED FOR THE OPERATIONS SHALL NOT BE ALTERED WITHOUT THE THE GAUTENG PROVINCIAL REGULATORY ENTITY APPROVAL 10. THE AUTHORITY AND CONDITIONS CONTAINED HEREIN MAY BE REVIEWED AT ANY TIME. THESE CONDITIONS MUST BE DISPLAYED WITHIN THE VEHICLE AT ALL TIMES. NOTE: THE CONVEYANCE : CHARTER TYPE SERVICE. NATIONAL ROUTE CODE: BOARD ROUTE CODE: ORIGIN: FROM POINTS SITUATED WITHIN THE PROVINCE OF GAUTENG. DESCRIPTION: TRIPS MUST BE BETWEEN POINTS SITUATED WITHIN THE PROVINCE OF GAUTENG TO POINTS WITH A COMMON DESTINATION WITHIN THE BOUNDARIES OF THE REPUBLIC OF SOUTH AFRICA AND TRANSPORTING THE SAME GROUP BACK TO THE STARTING POINTS WITHIN THE PROVINCE OF GAUTENG. TIME TABLES: PRE-ARRANGED TRIPS. SERVICE CONDITIONS IMPOSED BY THE GAUTENG PROVINCILA REGULATORY ENTITY: 1. THIS OPERATING LICENSE IS SUBJECT TO ALL RELEVANT PROVISIONS OF THE NATIONAL LAND TRANSPORT ACT 05 OF 2009, THE NATIONAL LAND TRANSPORT REGULATIONS OF 2009, THE REGULATIONS OF GAUTENG PUBLIC TRANSPORT REGULATORY ENTITY OF 2011, NATIONAL ROAD TRAFFIC ACT 93 OF 1996, REGULATIONS IN TERMS OF THE NATIONAL ROAD TRAFFIC ACT, 1996 AND ALL THE BY-LAWS RELEVANT TO THE LOCAL WITHIN THE APPLICANTES AREA OF OPERATION. 2. A VALID CERTIFICATE OF FITNESS (COF) MUST BE SUBMITTED TO THE GAUTENG PROVINCIAL REGULATORY ENTITY ON AN ANNUAL BASIS, THAT IS, ONE YEAR FROM THE THE DATE OF ISSUE. BOARD ROUTE CODE: THE DATE OF ISSUE. 3. THE DATE OF ISSUE. 3. THE VEHICLE THAT WAS APPROVED FOR THE OPERATIONS SHALL NOT BE ALTERED WITHOUT THE APPROVAL OF THE GAUTENG PROVINCIAL REGULATORY ENTITY. 4. THE DISTINGUISHING MARK ISSUED WITH THE OPERATING LICENCE MUST BE DISPLAYED ON THE VEHICLE AT ALL TIMES IN THE MANNER PRESCRIBED. 5. THIS SERVICE IS FOR THE CONVEYANCE OF GROUPS OF PASSENGERS ON PRE-ARRANGED TRIPS INCLUDING SPECIAL EVENTS WITH A CHAUFFER DRIVEN VEHICLE. 6. A SPECIAL EVENT MEANS A CULTURAL, MARRIAGE, FUNERALS, RELIGIOUS, SPORTING (SUPPOPTERS OF DAPTICIPANTS) PEOPERTIONAL EVENT OF ANY PRE-ARRANGED TRIPS INCLUDING SPECIAL EVENTS WITH A CHAUFFER DRIVEN VEHICLE. 6. A SPECIAL EVENT MEANS A CULTURAL, MARRIAGE, FUNERALS, RELIGIOUS, SPORTING (SUPPORTERS OR PARTICIPANTS), RECREATIONAL EVENT, OR ANY ENTERTAINMENT, CONFERENCE, EXHIBITION OR SHOW, WHICH IS TO OCCUR OR BE HELD ON A SPECIFIC DAY OR A NUMBER OF SPECIFIC CONSECUTIVE DAYS AT A PREDETERMINED VENUE OR VENUES 7. THE VEHICLE MUST BE MARKED IN THE PRESCRIBED MANNER. 8. IN THE CASE OF A LONG DISTANCE SERVICE THE HOLDER MUST KEEP IN THE VEHICLE A COMPLETE PASSENGER LIST AS PRESCRIBED, NAMELY, NAME OF PASSENGER, CONTACT PERSON, CONTACT NUMBER AND ADDRESS. 9. THE AUTHORITY AND CONDITIONS CONTAINED HEREIN MAY BE DEVIEWED AT ANY THE AUTHORITY AND CONDITIONS CONTAINED HEREIN MAY BE REVIEWED AT ANY TIME. THESE CONDITIONS MUST BE DISPLAYED WITHIN THE VEHICLE AT ALL TIMES. NOTE: OP.8399422. (2) MABUSHE MP TRANSPORT (PTY) LTD ID NO 201401481807. (3) DISTRICT: PRETORIA. POSTAL ADDRESS: 53 MOGOLODI STREET, SAULSVILLE, PRETORIA, 0125. (4) NEW APPLICATION. (5) 1 X 10 PASSENGERS. (6) THE CONVEYANCE OF ORGANISED PARTIES. (7) AUTHORITY: THE CONVEYANCE OF: CHARTER TYPE SERVICE: NATIONAL ROUTE CODE: PONDE DOUTE CODE: BOARD ROUTE CODE: 8960102 DESTINATION:TO POINTS WITH A COMMON DESTINATION WITHIN THE BOUNDARIES OF THE REPUBLIC OF SOUTH AFRICA AND BACK TO POINTS WITHIN THE PROVINCE OF

No. 37634 **35**

GAUTENG. GAUTENG. ORIGIN: FROM POINTS SITUATED WITHIN THE PROVINCE OF GAUTENG DESCRIPTION: TRIPS MUST BE BETWEEN POINTS SITUATED WITHIN THE PROVINCE OF GAUTENG TO POINTS WITH A COMMON DESTINATION WITHIN THE BOUNDARIES OF THE REPUBLIC OF SOUTH AFRICA AND THE SAME GROUP BACK TO THE STARTING POINTS WITHIN THE PROVINCE OF GAUTENG WITHIN THE PROVINCE OF GAUTENG TIME-TABLES: PRE-ARRANGED TRIPS SERVICE CONDITIONS IMPOSED BY THE GAUTENG PROVINCIAL REGULATORY ENTITY: 1. THIS OPERATING LICENSE IS SUBJECT TO ALL RELEVANT PROVISIONS OF THE NATIONAL LAND TRANSPORT ACT 05 OF 2009, THE NATIONAL LAND TRANSPORT REGULATIONS OF 2009, THE REGULATIONS OF GAUTENG PUBLIC TRANSPORT REGULATORY ENTITY OF 2011, NATIONAL ROAD TRAFFIC ACT 93 OF 1996, REGULATIONS IN TERMS OF THE NATIONAL ROAD TRAFFIC ACT, 1996 AND ALL THE BY-LAWS RELEVANT TO THE LOCAL WITHIN THE APPLICANTES AREA OF OPERATION. 2. A VALID CERTIFICATE OF FITNESS (COF) MUST BE SUBMITTED TO THE GAUTENG PROVINCIAL REGULATORY ENTITY ON AN ANNUAL BASIS, THAT IS, ONE YEAR FROM THE DATE OF ISSUE. DATE OF ISSUE. 3. THE VEHICLE THAT WAS APPROVED FOR THE OPERATIONS SHALL NOT BE ALTERED WITHOUT THE APPROVAL OF THE GAUTENG PROVINCIAL REGULATORY ENTITY. 4. THE DISTINGUISHING MARK ISSUED WITH THE OPERATING LICENCE MUST BE DISPLAYED ON THE VEHICLE AT ALL TIMES IN THE MANNER PRESCRIBED. 5. THIS SERVICE IS FOR THE CONVEYANCE OF GROUPS OF PASSENGERS ON PRE-ARRANGED TRIPS INCLUDING SPECIAL EVENTS WITH A CHAUFFER DRIVEN VEHICLE. 6. A SPECIAL EVENT MEANS A CULTURAL, MARRIAGE, FUNERALS, RELIGIOUS, SPORTING (SUPPORTERS OR PARTICIPANTS), RECREATIONAL EVENT, OR ANY ENTERTAINMENT, CONFERENCE, EXHIBITION OR SHOW, WHICH IS TO OCCUR OR BE HELD ON A SPECIFIC DAY OR A NUMBER OF SPECIFIC CONSECUTIVE DAYS AT A PREDETERMINED VENUE OR VENUES. 7. THE VEHICLE MUST BE MARKED IN THE PRESCRIBED MANNER. 8. IN THE CASE OF A LONG DISTANCE SERVICE THE HOLDER MUST KEEP IN THE VEHICLE A COMPLETE PASSENGER LIST AS PRESCRIBED, NAMELY, NAME OF PASSENGER, CONTACT PERSON, CONTACT NUMBER AND ADDRESS. 9. THE AUTHORITY AND CONDITIONS CONTAINED HEREIN MAY BE REVIEWED AT ANY DATE OF ISSUE. THE AUTHORITY AND CONDITIONS CONTAINED HEREIN MAY BE REVIEWED AT ANY TIME. THESE CONDITIONS MUST BE DISPLAYED WITHIN THE VEHICLE AT ALL TIMES. NOTE: OP.8399424. (2) MABUSHE MP TRANSPORT (PTY) LTD ID NO 201401481807. (3) DISTRICT: PRETORIA. POSTAL ADDRESS: 53 MOGOLODI STREET, SAULSVILLE, PRETORIA, 0125. (4) NEW APPLICATION. (5) 1 X 7 PASSENGERS. (6) THE CONVEYANCE OF ORGANISED PARTIES. (7) AUTHORITY: THE CONVEYANCE OF: CHARTER TYPE SERVICE: NATIONAL ROUTE CODE: PONDE DOUTE CODE: BOARD ROUTE CODE: 8960103 DESTINATION: TO POINTS WITH A COMMON DESTINATION WITHIN THE BOUNDARIES OF THE REPUBLIC OF SOUTH AFRICA AND BACK TO POINTS WITHIN THE PROVINCE OF GAUTENG. ORIGIN: FROM POINTS SITUATED WITHIN THE PROVINCE OF GAUTENG DESCRIPTION: TRIPS MUST BE BETWEEN POINTS SITUATED WITHIN THE PROVINCE OF GAUTENG TO POINTS WITH A COMMON DESTINATION WITHIN THE BOUNDARIES OF THE REPUBLIC OF SOUTH AFRICA AND THE SAME GROUP BACK TO THE STARTING POINTS WITHIN THE PROVINCE OF GAUTENG WITHIN THE PROVINCE OF GAUTENG TIME-TABLES: PRE-ARRANGED TRIPS SERVICE CONDITIONS IMPOSED BY THE GAUTENG PROVINCIAL REGULATORY ENTITY: 1. THIS OPERATING LICENSE IS SUBJECT TO ALL RELEVANT PROVISIONS OF THE NATIONAL LAND TRANSPORT ACT 05 OF 2009, THE NATIONAL LAND TRANSPORT REGULATIONS OF 2009, THE REGULATIONS OF GAUTENG PUBLIC TRANSPORT REGULATORY ENTITY OF 2011, NATIONAL ROAD TRAFFIC ACT 93 OF 1996, REGULATIONS IN TERMS OF THE NATIONAL ROAD TRAFFIC ACT, 1996 AND ALL THE BY-LAWS RELEVANT TO THE LOCAL WITHIN THE APPLICANTES AREA OF OPERATION. 2. A VALID CERTIFICATE OF FITNESS (COF) MUST BE SUBMITTED TO THE GAUTENG PROVINCIAL REGULATORY ENTITY ON AN ANNUAL BASIS, THAT IS, ONE YEAR FROM THE DATE OF ISSUE. DATE OF ISSUE. 3. THE VEHICLE THAT WAS APPROVED FOR THE OPERATIONS SHALL NOT BE ALTERED WITHOUT THE APPROVAL OF THE GAUTENG PROVINCIAL REGULATORY ENTITY. 4. THE DISTINGUISHING MARK ISSUED WITH THE OPERATING LICENCE MUST BE DISPLAYED ON THE VEHICLE AT ALL TIMES IN THE MANNER PRESCRIBED. 5. THIS SERVICE IS FOR THE CONVEYANCE OF GROUPS OF PASSENGERS ON PRE-ARRANGED TRIPS INCLUDING SPECIAL EVENTS WITH A CHAUFFER DRIVEN VEHICLE. 6. A SPECIAL EVENT MEANS A CULTURAL, MARRIAGE, FUNERALS, RELIGIOUS, SPORTING (SUPPORTERS OR PARTICIPANTS), RECREATIONAL EVENT, OR ANY ENTERTAINMENT, CONFERENCE, EXHIBITION OR SHOW, WHICH IS TO OCCUR OR BE HELD ON A SPECIFIC DAY OR A NUMBER OF SPECIFIC CONSECUTIVE DAYS AT A PREDETERMINED VENUE OR VENUES. 7. THE VEHICLE MUST BE MARKED IN THE PRESCRIBED MANNER. 8. IN THE CASE OF A LONG DISTANCE SERVICE THE HOLDER MUST KEEP IN THE VEHICLE A COMPLETE PASSENGER LIST AS PRESCRIBED, NAMELY, NAME OF PASSENGER, CONTACT PERSON, CONTACT NUMBER AND ADDRESS. 9. THE AUTHORITY AND CONDITIONS CONTAINED HEREIN MAY BE REVIEWED AT ANY ISSUE DATE OF 9. THE AUTHORITY AND CONDITIONS CONTAINED HEREIN MAY BE REVIEWED AT ANY

TIME. THESE CONDITIONS MUST BE DISPLAYED WITHIN THE VEHICLE AT ALL TIMES. NOTE: OP.8399446. (2) MO-BOY TRADING CC ID NO 200505635123. (3) DIS PRETORIA. POSTAL ADDRESS: P.O.BOX 5558, PRETORIA, PRETORIA, 0001 APPLICATION. (5) 2 X 22 PASSENGERS. (6) THE CONVEYANCE OF OTHER. DISTRICT: 0001. (4) NEW THER. (7) AUTHORITY: THE CONVEYANCE OF: TOURIST SERVICE AND CHARTER TYPE SERVICE: NATIONAL ROUTE CODE: BOARD ROUTE CODE:8960113 DESTINATION: TO ALL TOURIST ATTRACTIONS WITHIN THE REPUBLIC OF SOUTH AFRICA. ORIGIN: FROM POINTS WITHIN GAUTENG DESCRIPTION: TOURISTS AND THEIR PERSONAL EFFECTS FROM POINTS WITHIN GAUTENG TO TOURIST ATTRACTIONS WITHIN THE REPUBLIC OF SOUTH AFRICA AND RETURN. TABLES: ON PRE-ARRANGED TRIPS TABLES: ON PRE-ARRANGED TRIPS SERVICE CONDITIONS IMPOSED BY THE GAUTENG PROVINCIAL REGULATORY ENTITY: 1. THIS OPERATING LICENSE IS SUBJECT TO ALL RELEVANT PROVISIONS OF THE NATIONAL LAND TRANSPORT ACT 05 OF 2009, THE NATIONAL LAND TRANSPORT TRANSPORT REGULATIONS OF 2009, THE REGULATIONS OF GAUTENG PUBLIC TRANSPORT ENTITY OF 2011, NATIONAL ROAD TRAFFIC ACT 93 OF 1996, REGULATIONS IN TERMS OF THE NATIONAL ROAD TRAFFIC ACT, 1996 AND ALL THE BY-LAWS RELEVANT TO THE LOCAL AUTHORITIES WHERE THE OPERATOR OPERATES. 2. A VALID CERTIFICATE OF FITNESS (COF) MUST BE SUBMITTED TO THE GAUTENG PROVINCIAL REGULATORY ENTITY ON AN ANNUAL BASIS, THAT IS, ONE YEAR FROM THE DATE OF ISSUE DATE OF ISSUE. THE DISTINGUISHING MARK ISSUED WITH THE OPERATING LICENCE MUST BE 5. THE DISTINGUISHING MARK ISSUED WITH THE OPERATING LICENCE MUST BE DISPLAYED ON THE VEHICLE AT ALL TIMES IN THE MANNER PRESCRIBED. 4. NO DAILY SCHEDULED SERVICES OPERATING IN ACCORDANCE WITH A TIMETABLE WILL BE UNDERTAKEN BY THE HOLDER OF THIS OPERATING LICENSE IN TERMS OF THIS AUTHORITY FROM ANY POINT REFERRED TO IN THE SAID AUTHORITY TO ANY OTHER POINT REFERRED TO HEREIN. 5. THE SAME TOURIST SHALL EMBARK AND DISEMBARK AT THE SAME POINT OF EMBARKING NOT WITHSTANDING THAT THE POINT OF EMBARKING MAY DIFFER FROM THE POINT OF DISEMBARKING. 6. TOURISTS TRAVEL AS A GROUP AND THE TOURISTS. THE COMPRISING SUCH A GROUP SHALL EMBARK AND DISEMBARK AS A GROUP AT THE SAME POINT OF EMBARKING NOT WITHSTANDING THAT THE POINT OF EMBARKING MAY DIFFER FROM THE POINT OF DISEMBARKING DISEMBARKING. 7. WHEN TOURISTS ARE CONVEYED THE DRIVER OF THE VEHICLE TO WHICH THIS OPERATING LICENSE RELATES OR ANY OTHER PERSON ACCOMPANYING THE TOURISTS, FURNISHES SUCH TOURISTS WITH INFORMATION OR COMMENTS WITH REGARD TO ANY MATTER, SUCH A DRIVER OR ANY OTHER PERSON MUST BE REGISTERED AS A TOURIST GUIDE FOR THE RELEVANT GEOGRAPHICAL AREA IN WHICH THE CONVEYANCE TAKES PLACE OR BE REGISTERED AS A SPECIALIST TOUR GUIDE (SECTION 21 OF THE TOURISM ACT) TOUR GUIDE APPROPRIATE TO THAT AREA OR RELEVANT MATTER. 8. IN THE CASE OF A VEHICLE TRANSPORTING LESS THAN NINE PASSENGERS THE DRIVER CAN ALSO ACT AS THE TOUR GUIDE PROVIDED THAT HE/SHE IS QUALIFIED TO DO SO DO SO. 9. THE VEHICLE THAT WAS APPROVED FOR THE OPERATIONS SHALL NOT BE ALTERED WITHOUT THE THE GAUTENG PROVINCIAL REGULATORY ENTITY APPROVAL 10. THE AUTHORITY AND CONDITIONS CONTAINED HEREIN MAY BE REVIEWED AT ANY TIME. NOTE: THESE CONDITIONS MUST BE DISPLAYED WITHIN THE VEHICLE AT ALL TIMES. THE CONVEYANCE : CHARTER TYPE SERVICE. NATIONAL ROUTE CODE: BOARD ROUTE CODE: ORIGIN: FROM POINTS SITUATED WITHIN THE PROVINCE OF GAUTENG. DESCRIPTION: TRIPS MUST BE BETWEEN POINTS SITUATED WITHIN THE PROVINCE OF GAUTENG TO POINTS WITH A COMMON DESTINATION WITHIN THE BOUNDARIES OF THE REPUBLIC OF SOUTH AFRICA AND TRANSPORTING THE SAME GROUP BACK TO THE STARTING POINTS WITHIN THE PROVINCE OF GAUTENG. TIME TABLES: PRE-ARRANGED TRIPS. TIME TABLES: PRE-ARRANGED TRIPS. SERVICE CONDITIONS IMPOSED BY THE GAUTENG PROVINCILA REGULATORY ENTITY: 1. THIS OPERATING LICENSE IS SUBJECT TO ALL RELEVANT PROVISIONS OF THE NATIONAL LAND TRANSPORT ACT 05 OF 2009, THE NATIONAL LAND TRANSPORT REGULATIONS OF 2009, THE REGULATIONS OF GAUTENG PUBLIC TRANSPORT REGULATORY ENTITY OF 2011, NATIONAL ROAD TRAFFIC ACT 93 OF 1996, REGULATIONS IN TERMS OF THE NATIONAL ROAD TRAFFIC ACT, 1996 AND ALL THE BY-LAWS RELEVANT TO THE LOCAL WITHIN THE APPLICANTES AREA OF OPERATION. 2. A VALID CERTIFICATE OF FITNESS (COF) MUST BE SUBMITTED TO THE GAUTENG PROVINCIAL REGULATORY ENTITY ON AN ANNUAL BASIS, THAT IS, ONE YEAR FROM THE THE DATE OF ISSUE. 3.THE VEHICLE THAT WAS APPROVED FOR THE OPERATIONS SHALL NOT BE ALTERED WITHOUT THE APPROVAL OF THE GAUTENG PROVINCIAL REGULATORY ENTITY. 4. THE DISTINGUISHING MARK ISSUED WITH THE OPERATING LICENCE MUST BE DISPLAYED ON THE VEHICLE AT ALL TIMES IN THE MANNER PRESCRIBED. 5. THIS SERVICE IS FOR THE CONVEYANCE OF GROUPS OF PASSENGERS ON

PRE-ARRANGED TRIPS INCLUDING SPECIAL EVENTS WITH A CHAUFFER DRIVEN VEHICLE. 6. A SPECIAL EVENT MEANS A CULTURAL, MARRIAGE, FUNERALS, RELIGIOUS, SPORTING (SUPPORTERS OR PARTICIPANTS), RECREATIONAL EVENT, OR ANY ENTERTAINMENT, CONFERENCE, EXHIBITION OR SHOW, WHICH IS TO OCCUR OR BE HELD ON A SPECIFIC DAY OR A NUMBER OF SPECIFIC CONSECUTIVE DAYS AT A PREDETERMINED VENUE OR VENUES 7. THE VEHICLE MUST BE MARKED IN THE PRESCRIBED MANNER. 8. IN THE CASE OF A LONG DISTANCE SERVICE THE HOLDER MUST KEEP IN THE VEHICLE A COMPLETE PASSENGER LIST AS PRESCRIBED, NAMELY, NAME OF PASSENGER, CONTACT PERSON, CONTACT NUMBER AND ADDRESS. 9. THE AUTHORITY AND CONDITIONS CONTAINED HEREIN MAY BE REVIEWED AT ANY TIME. TIME. THESE CONDITIONS MUST BE DISPLAYED WITHIN THE VEHICLE AT ALL TIMES. NOTE OP.8399447. (2) MO-BOY TRADING CC ID NO 200505635123. (3) DISTRICT: PRETORIA. POSTAL ADDRESS: P.O.BOX 5558, PRETORIA, PRETORIA, 0001. (4) N APPLICATION. (5) 3 X 5 PASSENGERS. (6) THE CONVEYANCE OF OTHER. (7) (4) NEW AUTHORITY: THE CONVEYANCE OF: TOURIST SERVICE AND CHARTER TYPE SERVICE: NATIONAL ROUTE CODE: BOARD ROUTE CODE: 8960114 DESTINATION: TO ALL TOURIST ATTRACTIONS WITHIN THE REPUBLIC OF SOUTH AFRICA. FROM POINTS WITHIN GAUTENG ORIGIN: DESCRIPTION: TOURISTS AND THEIR PERSONAL EFFECTS FROM POINTS WITHIN GAUTENG TO TOURIST ATTRACTIONS WITHIN THE REPUBLIC OF SOUTH AFRICA AND RETURN. TABLES: ON PRE-ARRANGED TRIPS TABLES: ON PRE-ARRANGED TRIPS SERVICE CONDITIONS IMPOSED BY THE GAUTENG PROVINCIAL REGULATORY ENTITY: 1. THIS OPERATING LICENSE IS SUBJECT TO ALL RELEVANT PROVISIONS OF THE NATIONAL LAND TRANSPORT ACT 05 OF 2009, THE NATIONAL LAND TRANSPORT TRANSPORT REGULATIONS OF 2009, THE REGULATIONS OF GAUTENG PUBLIC TRANSPORT ENTITY OF 2011, NATIONAL ROAD TRAFFIC ACT 93 OF 1996, REGULATIONS IN TERMS OF THE NATIONAL ROAD TRAFFIC ACT, 1996 AND ALL THE BY-LAWS RELEVANT TO THE LOCAL AUTHORITIES WHERE THE OPERATOR OPERATES. 2. A VALID CERTIFICATE OF FITNESS (COF) MUST BE SUBMITTED TO THE GAUTENG PROVINCIAL REGULATORY ENTITY ON AN ANNUAL BASIS, THAT IS, ONE YEAR FROM THE DATE OF ISSUE. DATE OF ISSUE DATE OF ISSUE. 3. THE DISTINGUISHING MARK ISSUED WITH THE OPERATING LICENCE MUST BE DISPLAYED ON THE VEHICLE AT ALL TIMES IN THE MANNER PRESCRIBED. 4. NO DAILY SCHEDULED SERVICES OPERATING IN ACCORDANCE WITH A TIMETABLE WILL BE UNDERTAKEN BY THE HOLDER OF THIS OPERATING LICENSE IN TERMS OF THIS AUTHORITY FROM ANY POINT REFERRED TO IN THE SAID AUTHORITY TO ANY OTHER POINT REFERRED TO HEREIN. 5. THE SAME TOURIST SHALL EMBARY AND DISEMBARY AT THE SAME DOINT OF 5. THE SAME TOURIST SHALL EMBARK AND DISEMBARK AT THE SAME POINT OF EMBARKING NOT WITHSTANDING THAT THE POINT OF EMBARKING MAY DIFFER FROM THE POINT OF DISEMBARKING. 6. TOURISTS TRAVEL AS A GROUP AND THE TOURISTS. THE COMPRISING SUCH A GR SHALL EMBARK AND DISEMBARK AS A GROUP AT THE SAME POINT OF EMBARKING NOT WITHSTANDING THAT THE POINT OF EMBARKING MAY DIFFER FROM THE POINT OF THE COMPRISING SUCH A GROUP DISEMBARKING DISEMBARKING. 7. WHEN TOURISTS ARE CONVEYED THE DRIVER OF THE VEHICLE TO WHICH THIS OPERATING LICENSE RELATES OR ANY OTHER PERSON ACCOMPANYING THE TOURISTS, FURNISHES SUCH TOURISTS WITH INFORMATION OR COMMENTS WITH REGARD TO ANY MATTER, SUCH A DRIVER OR ANY OTHER PERSON MUST BE REGISTERED AS A TOURIST GUIDE FOR THE RELEVANT GEOGRAPHICAL AREA IN WHICH THE CONVEYANCE TAKES PLACE OR BE REGISTERED AS A SPECIALIST TOUR GUIDE (SECTION 21 OF THE TOURISM ACT) TOUR GUIDE APPROPRIATE TO THAT AREA OR RELEVANT MATTER. 8. IN THE CASE OF A VEHICLE TRANSPORTING LESS THAN NINE PASSENGERS THE DRIVER CAN ALSO ACT AS THE TOUR GUIDE PROVIDED THAT HE/SHE IS QUALIFIED TO DO SO. 9. THE VEHICLE THAT WAS APPROVED FOR THE OPERATIONS SHALL NOT BE ALTERED WITHOUT THE THE GAUTENG PROVINCIAL REGULATORY ENTITY APPROVAL 10. THE AUTHORITY AND CONDITIONS CONTAINED HEREIN MAY BE REVIEWED AT ANY TIME. NOTE: THESE CONDITIONS MUST BE DISPLAYED WITHIN THE VEHICLE AT ALL TIMES. THE CONVEYANCE : CH NATIONAL ROUTE CODE: CHARTER TYPE SERVICE. BOARD ROUTE CODE: BOARD ROUTE CODE: ORIGIN: FROM POINTS SITUATED WITHIN THE PROVINCE OF GAUTENG. DESCRIPTION: TRIPS MUST BE BETWEEN POINTS SITUATED WITHIN THE PROVINCE OF GAUTENG TO POINTS WITH A COMMON DESTINATION WITHIN THE BOUNDARIES OF THE REPUBLIC OF SOUTH AFRICA AND TRANSPORTING THE SAME GROUP BACK TO THE STARTING POINTS WITHIN THE PROVINCE OF GAUTENG. TIME TABLES: PRE-ARRANGED TRIPS. SERVICE CONDITIONS IMPOSED BY THE GAUTENG PROVINCILA REGULATORY ENTITY: 1. THIS OPERATING LICENSE IS SUBJECT TO ALL RELEVANT PROVISIONS OF THE NATIONAL LAND TRANSPORT ACT 05 OF 2009, THE NATIONAL LAND TRANSPORT REGULATIONS OF 2009, THE REGULATIONS OF GAUTENG PUBLIC TRANSPORT REGULATORY

ENTITY OF 2011, NATIONAL ROAD TRAFFIC ACT 93 OF 1996, REGULATIONS IN TERMS OF THE NATIONAL ROAD TRAFFIC ACT, 1996 AND ALL THE BY-LAWS RELEVANT TO THE LOCAL WITHIN THE APPLICANTES AREA OF OPERATION. 2. A VALID CERTIFICATE OF FITNESS (COF) MUST BE SUBMITTED TO THE GAUTENG PROVINCIAL REGULATORY ENTITY ON AN ANNUAL BASIS, THAT IS, ONE YEAR FROM THE THE DATE OF ISSUE. 3. THE VEHICLE THAT WAS APPROVED FOR THE OPERATIONS SHALL NOT BE ALTERED WITHOUT THE APPROVAL OF THE GAUTENG PROVINCIAL REGULATORY ENTITY. 4. THE DISTINGUISHING MARK ISSUED WITH THE OPERATING LICENCE MUST BE DISPLAYED ON THE VEHICLE AT ALL TIMES IN THE MANNER PRESCRIBED. 5. THIS SERVICE IS FOR THE CONVEYANCE OF GROUPS OF PASSENGERS ON PRE-ARRANGED TRIPS INCLUDING SPECIAL EVENTS WITH A CHAUFFER DRIVEN VEHICLE. 6. A SPECIAL EVENT MEANS A CULTURAL, MARRIAGE, FUNERALS, RELIGIOUS, SPORTING (SUPPORTERS OR PARTICIPANTS), RECREATIONAL EVENT, OR ANY ENTERTAINMENT, CONFERENCE, EXHIBITION OR SHOW, WHICH IS TO OCCUR OR BE HELD ON A SPECIFIC DAY OR A NUMBER OF SPECIFIC CONSECUTIVE DAYS AT A PREDETERMINED VENUE OR VENUES 7. THE VEHICLE MUST BE MARKED IN THE PRESCRIBED MANNER. 8. IN THE CASE OF A LONG DISTANCE SERVICE THE HOLDER MUST KEEP IN THE VEHICLE A COMPLETE PASSENGER LIST AS PRESCRIBED, NAMELY, NAME OF PASSENGER, CONTACT PERSON, CONTACT NUMBER AND ADDRESS. 9. THE AUTHORITY AND CONDITIONS CONTAINED HEREIN MAY BE REVIEWED AT ANY THE DATE OF ISSUE. THE AUTHORITY AND CONDITIONS CONTAINED HEREIN MAY BE REVIEWED AT ANY 9. TIME. THESE CONDITIONS MUST BE DISPLAYED WITHIN THE VEHICLE AT ALL TIMES. NOTE: OP.8399448. (2) MO-BOY TRADING CC ID NO 200505635123. (3) DISTRICT: PRETORIA. POSTAL ADDRESS: P.O.BOX 5558, PRETORIA, PRETORIA, 0001. (4) N APPLICATION. (5) 3 X 5 PASSENGERS. (6) THE CONVEYANCE OF OTHER. (7) (4) NEW AUTHORITY: THE CONVEYANCE OF: TOURIST SERVICE AND CHARTER TYPE SERVICE: NATIONAL ROUTE CODE: BOARD ROUTE CODE:8960115 DESTINATION: TO ALL TOURIST ATTRACTIONS WITHIN THE REPUBLIC OF SOUTH AFRICA. ORIGIN: FROM POINTS WITHIN GAUTENG DESCRIPTION: TOURISTS AND THEIR PERSONAL EFFECTS FROM POINTS WITHIN GAUTENG TO TOURIST ATTRACTIONS WITHIN THE REPUBLIC OF SOUTH AFRICA AND RETURN. TABLES: ON PRE-ARRANGED TRIPS SERVICE CONDITIONS IMPOSED BY THE GAUTENG PROVINCIAL REGULATORY ENTITY: SERVICE CONDITIONS IMPOSED BY THE GAUTENG PROVINCIAL REGULATORY ENTITY: 1. THIS OPERATING LICENSE IS SUBJECT TO ALL RELEVANT PROVISIONS OF THE NATIONAL LAND TRANSPORT ACT 05 OF 2009, THE NATIONAL LAND TRANSPORT TRANSPORT REGULATIONS OF 2009, THE REGULATIONS OF GAUTENG PUBLIC TRANSPORT ENTITY OF 2011, NATIONAL ROAD TRAFFIC ACT 93 OF 1996, REGULATIONS IN TERMS OF THE NATIONAL ROAD TRAFFIC ACT, 1996 AND ALL THE BY-LAWS RELEVANT TO THE LOCAL AUTHORITIES WHERE THE OPERATOR OPERATES. 2. A VALID CERTIFICATE OF FITNESS (COF) MUST BE SUBMITTED TO THE GAUTENG PROVINCIAL REGULATORY ENTITY ON AN ANNUAL BASIS, THAT IS, ONE YEAR FROM THE DATE OF ISSUE DATE OF ISSUE THE DISTINGUISHING MARK ISSUED WITH THE OPERATING LICENCE MUST BE 3. THE DISTINGUISHING MARK ISSUED WITH THE OPERATING LICENCE MUST BE DISPLAYED ON THE VEHICLE AT ALL TIMES IN THE MANNER PRESCRIBED. 4. NO DAILY SCHEDULED SERVICES OPERATING IN ACCORDANCE WITH A TIMETABLE WILL BE UNDERTAKEN BY THE HOLDER OF THIS OPERATING LICENSE IN TERMS OF THIS AUTHORITY FROM ANY POINT REFERRED TO IN THE SAID AUTHORITY TO ANY OTHER POINT REFERRED TO HEREIN. 5. THE SAME TOURIST SHALL EMBARK AND DISEMBARK AT THE SAME POINT OF ENDING NOR NOT THE DOLMER OF ENDING AND DISEMBARK AT THE SAME POINT OF EMBARKING NOT WITHSTANDING THAT THE POINT OF EMBARKING MAY DIFFER FROM THE POINT OF DISEMBARKING. 6. TOURISTS TRAVEL AS A GROUP AND THE TOURISTS. THE COMPRISING SUCH A GROUP SHALL EMBARK AND DISEMBARK AS A GROUP AT THE SAME POINT OF EMBARKING NOT WITHSTANDING THAT THE POINT OF EMBARKING MAY DIFFER FROM THE POINT OF DISEMBARKING WHEN TOURISTS ARE CONVEYED THE DRIVER OF THE VEHICLE TO WHICH THIS 7. WHEN TOURISTS ARE CONVEYED THE DRIVER OF THE VEHICLE TO WHICH THIS OPERATING LICENSE RELATES OR ANY OTHER PERSON ACCOMPANYING THE TOURISTS, FURNISHES SUCH TOURISTS WITH INFORMATION OR COMMENTS WITH REGARD TO ANY MATTER, SUCH A DRIVER OR ANY OTHER PERSON MUST BE REGISTERED AS A TOURIST GUIDE FOR THE RELEVANT GEOGRAPHICAL AREA IN WHICH THE CONVEYANCE TAKES PLACE OR BE REGISTERED AS A SPECIALIST TOUR GUIDE (SECTION 21 OF THE TOURISM ACT) TOUR GUIDE APPROPRIATE TO THAT AREA OR RELEVANT MATTER. 8. IN THE CASE OF A VEHICLE TRANSPORTING LESS THAN NINE PASSENGERS THE DRIVER CAN ALSO ACT AS THE TOUR GUIDE PROVIDED THAT HE/SHE IS QUALIFIED TO DO SO DO SO. 9. THE VEHICLE THAT WAS APPROVED FOR THE OPERATIONS SHALL NOT BE ALTERED WITHOUT THE THE GAUTENG PROVINCIAL REGULATORY ENTITY APPROVAL 10. THE AUTHORITY AND CONDITIONS CONTAINED HEREIN MAY BE REVIEWED AT ANY TIME. NOTE: THESE CONDITIONS MUST BE DISPLAYED WITHIN THE VEHICLE AT ALL TIMES. THE CONVEYANCE : CHARTER TYPE SERVICE. NATIONAL ROUTE CODE:

BOARD ROUTE CODE: BOARD ROUTE CODE: ORIGIN: FROM POINTS SITUATED WITHIN THE PROVINCE OF GAUTENG. DESCRIPTION: TRIPS MUST BE BETWEEN POINTS SITUATED WITHIN THE PROVINCE OF GAUTENG TO POINTS WITH A COMMON DESTINATION WITHIN THE BOUNDARIES OF THE REPUBLIC OF SOUTH AFRICA AND TRANSPORTING THE SAME GROUP BACK TO THE STARTING POINTS WITHIN THE PROVINCE OF GAUTENG. TIME TABLES: PRE-ARRANGED TRIPS. TIME TABLES: PRE-ARRANGED TRIPS. SERVICE CONDITIONS IMPOSED BY THE GAUTENG PROVINCILA REGULATORY ENTITY: 1. THIS OPERATING LICENSE IS SUBJECT TO ALL RELEVANT PROVISIONS OF THE NATIONAL LAND TRANSPORT ACT 05 OF 2009, THE NATIONAL LAND TRANSPORT REGULATIONS OF 2009, THE REGULATIONS OF GAUTENG PUBLIC TRANSPORT REGULATORY ENTITY OF 2011, NATIONAL ROAD TRAFFIC ACT 93 OF 1996, REGULATIONS IN TERMS OF THE NATIONAL ROAD TRAFFIC ACT, 1996 AND ALL THE BY-LAWS RELEVANT TO THE LOCAL WITHIN THE APPLICANTES AREA OF OPERATION. 2. A VALID CERTIFICATE OF FITNESS (COF) MUST BE SUBMITTED TO THE GAUTENG PROVINCIAL REGULATORY ENTITY ON AN ANNUAL BASIS, THAT IS, ONE YEAR FROM THE THE DATE OF ISSUE. 3. THE VEHICLE THAT WAS APPROVED FOR THE OPERATIONS SHALL NOT BE ALTERED WITHOUT THE APPROVAL OF THE GAUTENG PROVINCIAL REGULATORY ENTITY. 4. THE DISTINGUISHING MARK ISSUED WITH THE OPERATING LICENCE MUST BE DISPLAYED ON THE VEHICLE AT ALL TIMES IN THE MANNER PRESCRIBED. 5. THIS SERVICE IS FOR THE CONVEYANCE OF GROUPS OF PASSENGERS ON PRE-ARRANGED TRIPS INCLUDING SPECIAL EVENTS WITH A CHAUFFER DRIVEN VEHICLE. 6. A SPECIAL EVENT MEANS A CULTURAL, MARRIAGE, FUNERALS, RELIGIOUS, SPORTING (SUPPORTERS OR PARTICIPANTS), RECREATIONAL EVENT, OR ANY ENTERTAINMENT, CONFERENCE, EXHIBITION OR SHOW, WHICH IS TO OCCUR OR BE HELD ON A SPECIFIC DAY OR A NUMBER OF SPECIFIC CONSECUTIVE DAYS AT A PREDETERMINED VENUE OR VENUES 7. THE VEHICLE MUST BE MARKED IN THE PRESCRIBED MANNER. 8. IN THE CASE OF A LONG DISTANCE SERVICE THE HOLDER MUST KEEP IN THE VEHICLE A COMPLETE PASSENGER LIST AS PRESCRIBED, NAMELY, NAME OF PASSENGER, CONTACT PERSON, CONTACT NUMBER AND ADDRESS. 9. THE AUTHORITY AND CONDITIONS CONTAINED HEREIN MAY BE REVIEWED AT ANY TIME. THE DATE OF ISSUE TIME. NOTE: THESE CONDITIONS MUST BE DISPLAYED WITHIN THE VEHICLE AT ALL TIMES. OP.8399449. (2) MO-BOY TRADING CC ID NO 200505635123. (3) DISTRICT: PRETORIA. POSTAL ADDRESS: P.O.BOX 5558, PRETORIA, PRETORIA, 0001. (4) NEW APPLICATION. (5) 4 X 5 PASSENGERS. (6) THE CONVEYANCE OF OTHER. (7) AUTHORITY: THE CONVEYANCE OF: TOURIST SERVICE AND CHARTER TYPE SERVICE: NATIONAL ROUTE CODE: BOARD ROUTE CODE:8960116 DESTINATION: TO ALL TOURIST ATTRACTIONS WITHIN THE REPUBLIC OF SOUTH AFRICA. ORIGIN: FROM POINTS WITHIN GAUTENG DESCRIPTION: TOURISTS AND THEIR PERSONAL EFFECTS FROM POINTS WITHIN GAUTENG TO TOURIST ATTRACTIONS WITHIN THE REPUBLIC OF SOUTH AFRICA AND RETURN. TABLES: ON PRE-ARRANGED TRIPS TABLES: ON PRE-ARRANGED TRIPS SERVICE CONDITIONS IMPOSED BY THE GAUTENG PROVINCIAL REGULATORY ENTITY: 1. THIS OPERATING LICENSE IS SUBJECT TO ALL RELEVANT PROVISIONS OF THE NATIONAL LAND TRANSPORT ACT 05 OF 2009, THE NATIONAL LAND TRANSPORT TRANSPORT REGULATIONS OF 2009, THE REGULATIONS OF GAUTENG PUBLIC TRANSPORT ENTITY OF 2011, NATIONAL ROAD TRAFFIC ACT 93 OF 1996, REGULATIONS IN TERMS OF THE NATIONAL ROAD TRAFFIC ACT, 1996 AND ALL THE BY-LAWS RELEVANT TO THE LOCAL AUTHORITIES WHERE THE OPERATOR OPERATES. 2. A VALID CERTIFICATE OF FITNESS (COF) MUST BE SUBMITTED TO THE GAUTENG PROVINCIAL REGULATORY ENTITY ON AN ANNUAL BASIS, THAT IS, ONE YEAR FROM THE DATE OF JSSUE DATE OF ISSUE 3. THE DISTINGUISHING MARK ISSUED WITH THE OPERATING LICENCE MUST BE DISPLAYED ON THE VEHICLE AT ALL TIMES IN THE MANNER PRESCRIBED. 4. NO DAILY SCHEDULED SERVICES OPERATING IN ACCORDANCE WITH A TIMETABLE WILL BE UNDERTAKEN BY THE HOLDER OF THIS OPERATING LICENSE IN TERMS OF THIS AUTHORITY FROM ANY POINT REFERRED TO IN THE SAID AUTHORITY TO ANY OTHER POINT REFERRED TO HEREIN. 5. THE SAME TOURIST SHALL EMBARK AND DISEMBARK AT THE SAME POINT OF EMBARKING NOT WITHSTANDING THAT THE POINT OF EMBARKING MAY DIFFER FROM THE POINT OF DISEMBARKING. 6. TOURISTS TRAVEL AS A GROUP AND THE TOURISTS. THE COMPRISING SUCH A GROUP SHALL EMBARK AND DISEMBARK AS A GROUP AT THE SAME POINT OF EMBARKING NOT WITHSTANDING THAT THE POINT OF EMBARKING MAY DIFFER FROM THE POINT OF DISEMBARKING 7. WHEN TOURISTS ARE CONVEYED THE DRIVER OF THE VEHICLE TO WHICH THIS OPERATING LICENSE RELATES OR ANY OTHER PERSON ACCOMPANYING THE TOURISTS, FURNISHES SUCH TOURISTS WITH INFORMATION OR COMMENTS WITH REGARD TO ANY MATTER, SUCH A DRIVER OR ANY OTHER PERSON MUST BE REGISTERED AS A TOURIST GUIDE FOR THE RELEVANT GEOGRAPHICAL AREA IN WHICH THE CONVEYANCE TAKES PLACE OR BE REGISTERED AS A SPECIALIST TOUR GUIDE (SECTION 21 OF THE

TOURISM ACT) TOUR GUIDE APPROPRIATE TO THAT AREA OR RELEVANT MATTER. 8. IN THE CASE OF A VEHICLE TRANSPORTING LESS THAN NINE PASSENGERS THE DRIVER CAN ALSO ACT AS THE TOUR GUIDE PROVIDED THAT HE/SHE IS QUALIFIED TO DO SO. 9. THE VEHICLE THAT WAS APPROVED FOR THE OPERATIONS SHALL NOT BE ALTERED WITHOUT THE THE GAUTENG PROVINCIAL REGULATORY ENTITY APPROVAL 10. THE AUTHORITY AND CONDITIONS CONTAINED HEREIN MAY BE REVIEWED AT ANY NOTE: THESE CONDITIONS MUST BE DISPLAYED WITHIN THE VEHICLE AT ALL TIMES. THE CONVEYANCE : CHARTER TYPE SERVICE. NATIONAL ROUTE CODE: BOARD ROUTE CODE: ORIGIN: FROM POINTS SITUATED WITHIN THE PROVINCE OF GAUTENG. DESCRIPTION: TRIPS MUST BE BETWEEN POINTS SITUATED WITHIN THE PROVINCE OF GAUTENG TO POINTS WITH A COMMON DESTINATION WITHIN THE BOUNDARIES OF THE REPUBLIC OF SOUTH AFRICA AND TRANSPORTING THE SAME GROUP BACK TO THE STARTING POINTS WITHIN THE PROVINCE OF GAUTENG. TIME TABLES: PRE-ARRANGED TRIPS. SERVICE CONDITIONS IMPOSED BY THE GAUTENG PROVINCILA REGULATORY ENTITY: 1. THIS OPERATING LICENSE IS SUBJECT TO ALL RELEVANT PROVISIONS OF THE NATIONAL LAND TRANSPORT ACT 05 OF 2009, THE NATIONAL LAND TRANSPORT REGULATIONS OF 2009, THE REGULATIONS OF GAUTENG PUBLIC TRANSPORT REGULATORY ENTITY OF 2011, NATIONAL ROAD TRAFFIC ACT 93 OF 1996, REGULATIONS IN TERMS OF THE NATIONAL ROAD TRAFFIC ACT, 1996 AND ALL THE BY-LAWS RELEVANT TO THE LOCAL WITHIN THE APPLICANTES AREA OF OPERATION. 2. A VALID CERTIFICATE OF FITNESS (COF) MUST BE SUBMITTED TO THE GAUTENG PROVINCIAL REGULATORY ENTITY ON AN ANNUAL BASIS, THAT IS, ONE YEAR FROM THE THE DATE OF ISSUE. BOARD ROUTE CODE: THE DATE OF ISSUE. 3. THE VEHICLE THAT WAS APPROVED FOR THE OPERATIONS SHALL NOT BE ALTERED WITHOUT THE APPROVAL OF THE GAUTENG PROVINCIAL REGULATORY ENTITY. 4. THE DISTINGUISHING MARK ISSUED WITH THE OPERATING LICENCE MUST BE 4. THE DISTINGUISHING MARK ISSUED WITH THE OPERATING LICENCE MUST BE DISPLAYED ON THE VEHICLE AT ALL TIMES IN THE MANNER PRESCRIBED. 5. THIS SERVICE IS FOR THE CONVEYANCE OF GROUPS OF PASSENGERS ON PRE-ARRANGED TRIPS INCLUDING SPECIAL EVENTS WITH A CHAUFFER DRIVEN VEHICLE. 6. A SPECIAL EVENT MEANS A CULTURAL, MARRIAGE, FUNERALS, RELIGIOUS, SPORTING (SUPPORTERS OR PARTICIPANTS), RECREATIONAL EVENT, OR ANY ENTERTAINMENT, CONFERENCE, EXHIBITION OR SHOW, WHICH IS TO OCCUR OR BE HELD ON A SPECIFIC DAY OR A NUMBER OF SPECIFIC CONSECUTIVE DAYS AT A PREDETERMINED VENUE OR VENUES 7. THE VEHICLE MUST BE MARKED IN THE PRESCRIBED MANNER. 8. IN THE CASE OF A LONG DISTANCE SERVICE THE HOLDER MUST KEEP IN THE VEHICLE A COMPLETE PASSENGER LIST AS PRESCRIBED, NAMELY, NAME OF PASSENGER, CONTACT PERSON, CONTACT NUMBER AND ADDRESS. 9. THE AUTHORITY AND CONDITIONS CONTAINED HEREIN MAY BE REVIEWED AT ANY THE AUTHORITY AND CONDITIONS CONTAINED HEREIN MAY BE REVIEWED AT ANY TIME. THESE CONDITIONS MUST BE DISPLAYED WITHIN THE VEHICLE AT ALL TIMES. NOTE: OP.8399464. (2) VUMA G ID NO 6309295624083. (3) DISTRICT: PRETORIA POSTAL ADDRESS: 4337 MAHWELERENG SECTION, MAJANENG, MAJANENG, 0402. (4 NEW APPLICATION. (5) 1 X 15 PASSENGERS. (6) THE CONVEYANCE OF OTHER. (0402. (4) (7) AUTHORITY: THE CONVEYANCE OF: EDUCATION AND CHARTER SERVICE: NATIONAL ROUTE CODE: NATIONAL ROUTE CODE: BOARD ROUTE CODE: BOARD ROUTE CODE: 8960123 DESTINATION:TO KEKANA PRIMARY SCHOOL IN RETORIA UNDER TSHWANE METRO. ORIGIN: FROM MAHWELERENG SECTION MAJANENG. DESCRIPTION: EDUCATION SERVICES IS SPECIFICALLY FOR THE CONVEYANCE OF LEARNERS, STUDENTS, PRE-SCHOOL CHILDREN, AND SUPERVISORS BETWEEN PLACES OF RESIDENCE (THEIR) AND EDUCATION, INSTITUTIONS. TIME-TABLES: THE SCHEDULES FOR THIS SERVICE IS AS FOLLOWS: DEPARTURE TIMES: 06H00 AM AND 07H45 AM. RETURN TIMES: 14H30 PM AND 16H25 PM. DETAILED ROUTE DESCRIPTION: FROM 4337 MAHWELERENG SECTION MAJANENG JOIN LEPHENGVILLE RAOD FACING WEST AT HANS KEKANA HIGH SCHOOL, TURN LEFT INTO HANS KAKANA VIEW ROAD, TURN LEFT ON 3RD STREET TO PICK UP 1 LEARNER AT HOUSE NO 942 AT 06:15 AND MAKE A U-TURN JOINING AGAIN HANS KEKANA VIEW ROAD, TURN LEFT ON 4TH ROAD TO PICK UP 1 LEARNER AT HOUSE NO 621 AT 06:18, MAKE A U-TURN BACK TO HANS KEKANA VIEW ROAD AND TURN RIGHT AT THE 6TH STREET AT LEFIKA TOMBSTONE TO PICK UP 1 LEARNER AT HOUSE NO 621 AT 06:25, TURN LEFT TO JOIN HANS KEKANA VIEW ROAD SOUTH TOWARDS UNIT FIVE. AT UNIT FIVE GENERAL DEALER TURN RIGHT FACING WEST AT HOUSE NO 5059 TO PICK UP 1 LEARNER AT 06:27, TURN LEFT DRIVE PASS LETONA NEXT TO UNIT FIVE SOCCER GROUND TO PICK UP 1 LEARNER AT HOUSE NO 451 AT 06:25, TURN LEFT TO JOIN HANS KEKANA VIEW ROAD SOUTH TOWARDS UNIT FIVE. AT UNIT FIVE GENERAL DEALER TURN RIGHT FACING WEST AT HOUSE NO 5059 TO PICK UP 1 LEARNER AT 06:27, TURN LEFT DRIVE PASS LETONA NEXT TO UNIT FIVE SOCCER GROUND TO PICK UP 1 LEARNER AT HOUSE NO 451 AT 06:40, TURN LEFT TO PICK UP 1 LEARNER AT HOUSE NO 451 AT 06:40, TURN LEFT TO PICK UP 1 LEARNER AT HOUSE NO 195 LEPHENGVILLE PASSING SAMATSA TUCK SHOP, PICK UP 1 LEARNER AT HOUSE NO 195 LEPHENGVILLE BOARD ROUTE CODE: 8960123

06:35. MAKE A U-TURN AND TURN LEFT TO PICK UP 1 LEARNER AT HOSUE NO 226 THEN PROCEED STRAIGHT TO HOUSE NO 567 TO PICK UP 1 LEARNER AT 06:59. TURN LEFT AT VEZA UBUHLE HOSPICE AND PICK UP 2 LEARNERS AT HOUSE 219 AT 07:04 THEN TURN RIGHT FACING LEPHENGVILLE MAJANENG ROAD AND PICK UP 1 LEARNER AT HOUSE NO 189 AT 07:15, JOIN LEPHENGVILLE ROAD AND PICK 1 LEARNER AT HOUSE NO 2155 NEXT TO YAMAMPELA BUTCHERY AT 07:25 ROM THERE DRIVE STRAIGHT TO KEKANA PRIMARY SCHOOL TO OFFLOAD ALL LEARNERS AT 07:45. AFTERNOON COLLECT LEARNERS AT 1430, AND FOLLOW THE SAME ROUTE BACK TO 4337 MAHWELERENG SECTION MAJANENG OFFLOADING LEARNERS UNTIL 16:10. SERVICE CONDITIONS IMPOSED BY THE GAUTENG PROVINCIAL REGULATORY ENTITY: MAHWELERENG SECTION MAJANENG OFFLOADING LEARNERS UNTIL 16:10. SERVICE CONDITIONS IMPOSED BY THE GAUTENG PROVINCIAL REGULATORY ENTITY: 1. THIS OPERATING LICENSE IS SUBJECT TO ALL RELEVANT PROVISIONS OF THE NATIONAL LAND TRANSPORT ACT 05 OF 2009, THE NATIONAL LAND TRANSPORT REGULATIONS OF 2009, THE REGULATIONS OF GAUTENG PUBLIC TRANSPORT REGULATORY ENTITY OF 2011, NATIONAL ROAD TRAFFIC ACT 93 OF 1996, REGULATIONS IN TERMS OF THE NATIONAL ROAD TRAFFIC ACT, 1996 AND ALL THE BY-LAWS RELEVANT TO THE LOCAL AUTHORITIES WHERE THE OPERATOR OPERATES. LOCAL AUTHORITIES WHERE THE OPERATOR OPERATES. 2. A VALID CERTIFICATE OF FITNESS (COF) MUST BE SUBMITTED TO THE BOARD ON AN ANNUAL BASIS, THAT IS, ONE YEAR FROM THE DATE OF ISSUE. 3. THE DISTINGUISHING MARK ISSUED WITH THE OPERATING LICENCE MUST BE DISPLAYED ON THE VEHICLE AT ALL TIMES IN THE MANNER PRESCRIBED. 4. THE OPERATOR IS ALSO ALLOWED TO TRANSPORT INDIVIDUALS OR GROUPS OF PASSENGERS (LEARNERS AND EDUCATORS) TO AND FROM THEIR EDUCATIONAL INSTITUTION ON UNSCHEDULED TRIPS THAT ARE CONCERNED EXCLUSIVELY WITH EDUCATION-PELATED ACTIVITIES INSTITUTION ON UNSCHEDULED TRIPS THAT ARE CONCERNED EXCLUSIVELY WITH EDUCATION-RELATED ACTIVITIES. 5. THE HOLDER OF THIS OPERATING LICENCE MUST HAVE IN THEIR VEHICLE, AT AN TIMES, A COMPLETED PASSENGER LIST REFLECTING THE NAME, CONTACT PERSON, CONTACT NUMBER AND ADDRESS OF EACH PASSENGER. 6. THE VEHICLE THAT WAS APPROVED FOR THE OPERATIONS SHALL NOT BE ALTERED WITHOUT THE THE GAUTENG PROVINCIAL REGULATORY ENTITY APPROVAL. 7. THE AUTHORITY AND CONDITIONS CONTAINED HEREIN MAY BE REVIEWED AT ANY AT ALL TIME THE CONVEYANCE OF CHARTER TYPE SERVICE: NATIONAL ROUTE CODE: BOARD ROUTE CODE: 8960123 DESTINATION: TO POINTS WITH A COMMON DESTINATION WITHIN THE BOUNDARIES OF THE REPUBLIC OF SOUTH AFRICA AND BACK TO POINTS WITHIN THE PROVINCE OF GAUTENG. ORIGIN: FROM POINTS SITUATED WITHIN THE PROVINCE OF GAUTENG DESCRIPTION: TRIPS MUST BE BETWEEN POINTS SITUATED WITHIN THE PROVINCE OF GAUTENG TO POINTS WITH A COMMON DESTINATION WITHIN THE BOUNDARIES OF THE REPUBLIC OF SOUTH AFRICA AND THE SAME GROUP BACK TO THE STARTING POINTS WITHIN THE PROVINCE OF GAUTENG. WITHIN THE PROVINCE OF GAUTENG. TIME TABLES: PRE-ARRANGED TRIPS SERVICE CONDITION IMPOSED BY THE GAUTENG PROVINCIAL REGULATORY ENTITY: 1. THIS OPERATING LICENSE IS SUBJECT TO ALL RELEVANT PROVISIONS OF THE NATIONAL LAND TRANSPORT ACT 05 OF 2009, THE NATIONAL LAND TRANSPORT REGULATIONS OF 2009, THE REGULATIONS OF GAUTENG PUBLIC TRANSPORT REGULATORY ENTITY OF 2011, NATIONAL ROAD TRAFFIC ACT 93 OF 1996, REGULATIONS IN TERMS OF THE NATIONAL ROAD TRAFFIC ACT, 1996 AND ALL THE BY-LAWS RELEVANT TO THE LOCAL WITHIN THE APPLICANTES AREA OF OPERATION. 2. A VALID CERTIFICATE OF FITNESS (COF) MUST BE SUBMITTED TO THE GAUTENG PROVINCIAL REGULATORY ENTITY ON AN ANNUAL BASIS, THAT IS, ONE YEAR FROM THE DATE OF ISSUE. DATE OF ISSUE. 3. THE VEHICLE THAT WAS APPROVED FOR THE OPERATIONS SHALL NOT BE ALTERED WITHOUT THE APPROVAL OF THE GAUTENG PROVINCIAL REGULATORY ENTITY. 4. THE DISTINGUISHING MARK ISSUED WITH THE OPERATING LICENCE MUST BE DISPLAYED ON THE VEHICLE AT ALL TIMES IN THE MANNER PRESCRIBED. 5. THIS SERVICE IS FOR THE CONVEYANCE OF GROUPS OF PASSENGERS ON PRE-ARRANGED TRIPS INCLUDING SPECIAL EVENTS WITH A CHAUFFER DRIVEN VEHICLE. 6. A SPECIAL EVENT MEANS A CULTURAL, MARRIAGE, FUNERALS, RELIGIOUS, SPORTING (SUPPORTERS OR PARTICIPANTS), RECREATIONAL EVENT, OR ANY ENTERTAINMENT, CONFERENCE, EXHIBITION OR SHOW, WHICH IS TO OCCUR OR BE HELD ON A SPECIFIC DAY OR A NUMBER OF SPECIFIC CONSECUTIVE DAYS AT A PREDETERMINED VENUE OR VENUES. 7. THE VEHICLE MUST BE MARKED IN THE PRESCRIBED MANNER. 8. IN THE CASE OF A LONG DISTANCE SERVICE THE HOLDER MUST KEEP IN THE DATE OF ISSUE 8. IN THE CASE OF A LONG DISTANCE SERVICE THE HOLDER MUST KEEP IN THE VEHICLE A COMPLETE PASSENGER LIST AS PRESCRIBED, NAMELY, NAME OF PASSENGER, CONTACT PERSON, CONTACT NUMBER AND ADDRESS. TACT PERSON, CONTACT NUMBER AND ADDRESS. THE AUTHORITY AND CONDITIONS CONTAINED HEREIN MAY BE REVIEWED AT ANY 9. TIME. NOTE: THESE CONDITIONS MUST BE DISPLAYED WITHIN THE VEHICLE AT ALL TIMES. OP.8399465. (2) SEBESEBE GD ID NO 7706255734084. (3) DISTRICT: PRETORIA. POSTAL ADDRESS: 8311 SECTION, MAMELODI WEST, PRETORIA, 0122. (4) NEW APPLICATION. (5) 1 X 5 PASSENGERS. (6) THE CONVEYANCE OF OTHER. (7) AUTHORITY:

THE CONVEYANCE: METERED TAXI SERVICE. NATIONAL ROUTE CODE:

BOARD ROUTE CODE: 8960110 BOARD ROUTE CODE: 8960110 AREA OF OPERATION: MUNICIPAL BOUNDARY OF THE CITY OF TSHWANE. DESTINATION: TO ANY WHERE IN THE REPUBLIC OF SOUTH AFRICA. ORIGIN: THE OPERATOR SHALL BE ENTITLED TO COMMENCE HIS/HER JOURNEY FROM THE HOLDING AREA AT SUNNYPARK IN SUNNYSIDE (CNR.JEPPE AND ESSELEN STREETS). DESCRIPTION: MAY STAND FOR HIRE AT A RANK AS DEFINED ABOVE AND IS AVAILABLE FOR HIRE BY HAILING, BY TELEPHONE OR BY ANY OTHER COMMUNICATION IN THE TSHWANE AREA. TIME-TABLE: NOT APPLICABLE TIME-TABLE: NOT APPLICABLE SERVICE CONDITIONS IMPOSED BY THE GAUTENG PROVINCIAL REGULATORY ENTITY: 1. THIS OPERATING LICENSE IS SUBJECT TO ALL RELEVANT PROVISIONS OF THE NATIONAL LAND TRANSPORT ACT 05 OF 2009, THE NATIONAL LAND TRANSPORT REGULATIONS OF 2009, THE REGULATIONS OF GAUTENG PUBLIC TRANSPORT REGULATORY ENTITY OF 2011, NATIONAL ROAD TRAFFIC ACT 93 OF 1996, REGULATIONS IN TERMS OF THE NATIONAL ROAD TRAFFIC ACT, 1996 AND ALL THE BY-LAWS RELEVANT TO THE LOCAL AUTHORITIES WHERE THE OPERATOR OPERATES. 2. A VALID CERTIFICATE OF FITNESS (COF) MUST BE SUBMITTED TO THE GAUTENG PROVINCIAL REGULATORY ENTITY, ON AN ANNUAL BASIS, THAT IS, ONE YEAR FROM THE DATE OF JESUE THE DATE OF ISSUE THE DATE OF ISSUE. 3. THE DISTINGUISHING MARK ISSUED WITH THE OPERATING LICENCE MUST BE DISPLAYED ON THE VEHICLE AT ALL TIMES IN THE MANNER PRESCRIBED. 4. THE OPERATOR IS ALLOWED TO OPERATE A PUBLIC TRANSPORT SERVICE BY MEANS OF A MOTOR VEHICLE WHICH IS DESIGNED, OR LAWFULLY ADAPTED, IN COMPLIANCE WITH THE NATIONAL ROAD TRAFFIC ACT, (ACT NO. 93 OF 1996), TO CARRY FEWER THAN FIVE SEATED PERSONS, INCLUDING THE DRIVER, WHERE THAT VEHICLE: (A) IS AVAILABLE FOR HIRE BY HAILING, BY TELEPHONE OR OTHERWISE; (B) MAY STAND FOR HIRE AT A RANK AS DEFINED ABOVE; AND (C) IS EQUIPPED WITH A SEALED METER CALIBRATED TO THE SPECIFIC VEHICLE IN USE, IN GOOD WORKING ORDER, FOR THE PURPOSE OF DETERMINING THE FARE PAYABLE. PAYABLE 5. METERED TAXIS MAY LEAVE THEIR DEFINED AREAS OF OPERATION IF:VEHICLE: . THEY CARRY THE SAME PASSENGERS TO AND FROM THEIR DESTINATIONS OR IF . THE TAXI RETURNS EMPTY 6. THE VEHICLE MUST BE MARKED IN THE PRESCRIBED MANNER. 7. THE VEHICLE THAT WAS APPROVED FOR THE OPERATIONS SHALL NOT BE ALTERED WITHOUT THE GAUTENG PROVINCIAL REGULATORY ENTITYES APPROVAL. 8. A METERED TAXI MAY BE OPERATED AT A FARE NOT DETERMINED BY THE METER IF THE FARE FOR THE PARTICULAR JOURNEY IS AGREED BEFORE THE JOURNEY BEGINS. 9. THE AUTHORITY AND CONDITIONS CONTAINED HEREIN MAY BE REVIEWED AT ANY TIME. THESE CONDITIONS MUST BE DISPLAYED WITHIN THE VEHICLE AT ALL TIMES. NOTE: OP.8399466. (2) MAHLANGU NM ID NO 6305305594084. (3) DISTRICT: PRETORIA. POSTAL ADDRESS: 703 SECTION W, SOSHANGUVE, PRETORIA, 0152. (4) NEW APPLICATION. (5) 1 X 15 PASSENGERS. (6) THE CONVEYANCE OF ORGANISED PARTIES. (7) AUTHORITY: (4)THE CONVEYANCE OF: CHARTER TYPE SERVICE: NATIONAL ROUTE CODE: BOARD ROUTE CODE: 8960100 DESTINATION: TO POINTS WITH A COMMON DESTINATION WITHIN THE BOUNDARIES OF THE REPUBLIC OF SOUTH AFRICA AND BACK TO POINTS WITHIN THE PROVINCE OF GAUTENG. ORIGIN: FROM POINTS SITUATED WITHIN THE PROVINCE OF GAUTENG DESCRIPTION: TRIPS MUST BE BETWEEN POINTS SITUATED WITHIN THE PROVINCE OF GAUTENG TO POINTS WITH A COMMON DESTINATION WITHIN THE BOUNDARIES OF THE REPUBLIC OF SOUTH AFRICA AND THE SAME GROUP BACK TO THE STARTING POINTS WITHIN THE PROVINCE OF GAUTENG WITHIN THE PROVINCE OF GAUTENG TIME-TABLES: PRE-ARRANGED TRIPS SERVICE CONDITIONS IMPOSED BY THE GAUTENG PROVINCIAL REGULATORY ENTITY: 1. THIS OPERATING LICENSE IS SUBJECT TO ALL RELEVANT PROVISIONS OF THE NATIONAL LAND TRANSPORT ACT 05 OF 2009, THE NATIONAL LAND TRANSPORT REGULATIONS OF 2009, THE REGULATIONS OF GAUTENG PUBLIC TRANSPORT REGULATORY ENTITY OF 2011, NATIONAL ROAD TRAFFIC ACT 93 OF 1996, REGULATIONS IN TERMS OF THE NATIONAL ROAD TRAFFIC ACT, 1996 AND ALL THE BY-LAWS RELEVANT TO THE LOCAL WITHIN THE APPLICANTES AREA OF OPERATION. 2. A VALID CERTIFICATE OF FITNESS (COF) MUST BE SUBMITTED TO THE GAUTENG PROVINCIAL REGULATORY ENTITY ON AN ANNUAL BASIS, THAT IS, ONE YEAR FROM THE DATE OF ISSUE. ISSUE. DATE OF ISSUE. 3. THE VEHICLE THAT WAS APPROVED FOR THE OPERATIONS SHALL NOT BE ALTERED WITHOUT THE APPROVAL OF THE GAUTENG PROVINCIAL REGULATORY ENTITY. 4. THE DISTINGUISHING MARK ISSUED WITH THE OPERATING LICENCE MUST BE DISPLAYED ON THE VEHICLE AT ALL TIMES IN THE MANNER PRESCRIBED. 5. THIS SERVICE IS FOR THE CONVEYANCE OF GROUPS OF PASSENGERS ON PRE-ARRANGED TRIPS INCLUDING SPECIAL EVENTS WITH A CHAUFFER DRIVEN VEHICLE. 6. A SPECIAL EVENT MEANS A CULTURAL, MARRIAGE, FUNERALS, RELIGIOUS, SPORTING (SUPPORTERS OR PARTICIPANTS), RECREATIONAL EVENT, OR ANY ENTERTAINMENT, CONFERENCE, EXHIBITION OR SHOW, WHICH IS TO OCCUR OR BE HELD ON A SPECIFIC DAY OR A NUMBER OF SPECIFIC CONSECUTIVE DAYS AT A DATE OF

PREDETERMINED VENUE OR VENUES. 7. THE VEHICLE MUST BE MARKED IN THE PRESCRIBED MANNER. 8. IN THE CASE OF A LONG DISTANCE SERVICE THE HOLDER MUST KEEP IN THE VEHICLE A COMPLETE PASSENGER LIST AS PRESCRIBED, NAMELY, NAME OF PASSENGER, CONTACT PERSON, CONTACT NUMBER AND ADDRESS. 9. THE AUTHORITY AND CONDITIONS CONTAINED HEREIN MAY BE REVIEWED AT ANY TIME. THESE CONDITIONS MUST BE DISPLAYED WITHIN THE VEHICLE AT ALL TIMES. NOTE: OP.8399474. (2) MATAVHA TRANSPORT SERVICES ID NO 201107319323. (3) DISTRICT: PRETORIA. POSTAL ADDRESS: PO BOX 30117, SUNNYSIDE, PRETORIA, 0132. (4) NEW APPLICATION. (5) 1 X 78 PASSENGERS. (6) THE CONVEYANCE OF ORGANISED PARTIES. (7) AUTHORITY: THE CONVEYANCE OF: CHARTER TYPE SERVICE: NATIONAL ROUTE CODE: BOARD ROUTE CODE: 8960003 BOARD ROUTE CODE: 8960093 DESTINATION:TO POINTS WITH A COMMON DESTINATION WITHIN THE BOUNDARIES OF THE REPUBLIC OF SOUTH AFRICA AND BACK TO POINTS WITHIN THE PROVINCE OF GAUTENG. ORIGIN: FROM POINTS SITUATED WITHIN THE PROVINCE OF GAUTENG DESCRIPTION: TRIPS MUST BE BETWEEN POINTS SITUATED WITHIN THE PROVINCE OF GAUTENG TO POINTS WITH A COMMON DESTINATION WITHIN THE BOUNDARIES OF THE REPUBLIC OF SOUTH AFRICA AND THE SAME GROUP BACK TO THE STARTING POINTS WITHIN THE PROVINCE OF GAUTENG TIME-TABLES: PRE-ARRANGED TRIPS TIME-TABLES: PRE-ARRANGED TRIPS SERVICE CONDITIONS IMPOSED BY THE GAUTENG PROVINCIAL REGULATORY ENTITY: 1. THIS OPERATING LICENSE IS SUBJECT TO ALL RELEVANT PROVISIONS OF THE NATIONAL LAND TRANSPORT ACT 05 OF 2009, THE NATIONAL LAND TRANSPORT REGULATIONS OF 2009, THE REGULATIONS OF GAUTENG PUBLIC TRANSPORT REGULATORY ENTITY OF 2011, NATIONAL ROAD TRAFFIC ACT 93 OF 1996, REGULATIONS IN TERMS OF THE NATIONAL ROAD TRAFFIC ACT, 1996 AND ALL THE BY-LAWS RELEVANT TO THE LOCAL WITHIN THE APPLICANTES AREA OF OPERATION. 2. A VALID CERTIFICATE OF FITNESS (COF) MUST BE SUBMITTED TO THE GAUTENG PROVINCIAL REGULATORY ENTITY ON AN ANNUAL BASIS, THAT IS, ONE YEAR FROM THE DATE OF ISSUE. DATE OF ISSUE. 3. THE VEHICLE THAT WAS APPROVED FOR THE OPERATIONS SHALL NOT BE ALTERED WITHOUT THE APPROVAL OF THE GAUTENG PROVINCIAL REGULATORY ENTITY. 4. THE DISTINGUISHING MARK ISSUED WITH THE OPERATING LICENCE MUST BE DISPLAYED ON THE VEHICLE AT ALL TIMES IN THE MANNER PRESCRIBED. 5. THIS SERVICE IS FOR THE CONVEYANCE OF GROUPS OF PASSENGERS ON PRE-ARRANGED TRIPS INCLUDING SPECIAL EVENTS WITH A CHAUFFER DRIVEN VEHICLE. 6. A SPECIAL EVENT MEANS A CULTURAL, MARRIAGE, FUNERALS, RELIGIOUS, SPORTING (SUPPORTERS OR PARTICIPANTS), RECREATIONAL EVENT, OR ANY ENTERTAINMENT, CONFERENCE, EXHIBITION OR SHOW, WHICH IS TO OCCUR OR BE HELD ON A SPECIFIC DAY OR A NUMBER OF SPECIFIC CONSECUTIVE DAYS AT A PREDETERMINED VENUE OR VENUES. 7. THE VEHICLE MUST BE MARKED IN THE PRESCRIBED MANNER. 8. IN THE CASE OF A LONG DISTANCE SERVICE THE HOLDER MUST KEEP IN THE VEHICLE A COMPLETE PASSENGER LIST AS PRESCRIBED, NAMELY, NAME OF PASSENGER, CONTACT PERSON, CONTACT NUMBER AND ADDRESS. 9. THE AUTHORITY AND CONDITIONS CONTAINED HEREIN MAY BE REVIEWED AT ANY TIME. DATE OF ISSUE. TIME. OP.8399475. (2) MATAVHA TRANSPORT SERVICES ID NO 201107319323. (3) DISTRICT: PRETORIA. POSTAL ADDRESS: PO BOX 30117, SUNNYSIDE, PRETORIA, 0132. (4) NEW APPLICATION. (5) 1 X 78 PASSENGERS. (6) THE CONVEYANCE OF ORGANISED PARTIES. (7) AUTHORITY: THE CONVEYANCE OF: CHARTER TYPE SERVICE: NATIONAL ROUTE CODE: BOARD ROUTE CODE: NOTE: THESE CONDITIONS MUST BE DISPLAYED WITHIN THE VEHICLE AT ALL TIMES. BOARD ROUTE CODE: 8960095 DESTINATION:TO POINTS WITH A COMMON DESTINATION WITHIN THE BOUNDARIES OF THE REPUBLIC OF SOUTH AFRICA AND BACK TO POINTS WITHIN THE PROVINCE OF GAUTENG. ORIGIN: FROM POINTS SITUATED WITHIN THE PROVINCE OF GAUTENG DESCRIPTION: TRIPS MUST BE BETWEEN POINTS SITUATED WITHIN THE PROVINCE OF GAUTENG TO POINTS WITH A COMMON DESTINATION WITHIN THE BOUNDARIES OF THE REPUBLIC OF SOUTH AFRICA AND THE SAME GROUP BACK TO THE STARTING POINTS WITHIN THE PROVINCE OF GAUTENG TIME-TABLES: PRE-ARRANGED TRIPS TIME-TABLES: PRE-ARRANGED TRIPS SERVICE CONDITIONS IMPOSED BY THE GAUTENG PROVINCIAL REGULATORY ENTITY: 1. THIS OPERATING LICENSE IS SUBJECT TO ALL RELEVANT PROVISIONS OF THE NATIONAL LAND TRANSPORT ACT 05 OF 2009, THE NATIONAL LAND TRANSPORT REGULATIONS OF 2009, THE REGULATIONS OF GAUTENG PUBLIC TRANSPORT REGULATORY ENTITY OF 2011, NATIONAL ROAD TRAFFIC ACT 93 OF 1996, REGULATIONS IN TERMS OF THE NATIONAL ROAD TRAFFIC ACT, 1996 AND ALL THE BY-LAWS RELEVANT TO THE LOCAL WITHIN THE APPLICANTES AREA OF OPERATION. 2. A VALID CERTIFICATE OF FITNESS (COF) MUST BE SUBMITTED TO THE GAUTENG

PROVINCIAL REGULATORY ENTITY ON AN ANNUAL BASIS, THAT IS, ONE YEAR FROM THE DATE OF ISSUE. DATE OF ISSUE. 3. THE VEHICLE THAT WAS APPROVED FOR THE OPERATIONS SHALL NOT BE ALTERED WITHOUT THE APPROVAL OF THE GAUTENG PROVINCIAL REGULATORY ENTITY. 4. THE DISTINGUISHING MARK ISSUED WITH THE OPERATING LICENCE MUST BE DISPLAYED ON THE VEHICLE AT ALL TIMES IN THE MANNER PRESCRIBED. 5. THIS SERVICE IS FOR THE CONVEYANCE OF GROUPS OF PASSENGERS ON PRE-ARRANGED TRIPS INCLUDING SPECIAL EVENTS WITH A CHAUFFER DRIVEN VEHICLE. 6. A SPECIAL EVENT MEANS A CULTURAL, MARRIAGE, FUNERALS, RELIGIOUS, SPORTING (SUPPOPTEDE OF DAPTICIPANTS) RECREATIONAL EVENT. OF ANY 6. A SPECIAL EVENT MEANS A COLTURAL, MARKIAGE, FUNERALS, RELIGIOUS, SPORTING (SUPPORTERS OR PARTICIPANTS), RECREATIONAL EVENT, OR ANY ENTERTAINMENT, CONFERENCE, EXHIBITION OR SHOW, WHICH IS TO OCCUR OR BE HELD ON A SPECIFIC DAY OR A NUMBER OF SPECIFIC CONSECUTIVE DAYS AT A PREDETERMINED VENUE OR VENUES. 7. THE VEHICLE MUST BE MARKED IN THE PRESCRIBED MANNER. 8. IN THE CASE OF A LONG DISTANCE SERVICE THE HOLDER MUST KEEP IN THE UNHIGHER A COMPLETE DASSENGED LIGT AS DESCRIBED NAMELY NAME OF DASSENGED VEHICLE A COMPLETE PASSENGER LIST AS PRESCRIBED, NAMELY, NAME OF PASSENGER, CONTACT PERSON, CONTACT NUMBER AND ADDRESS. 9. THE AUTHORITY AND CONDITIONS CONTAINED HEREIN MAY BE REVIEWED AT ANY TIME. THESE CONDITIONS MUST BE DISPLAYED WITHIN THE VEHICLE AT ALL TIMES. NOTE: OP.8399476. (2) MAFATSHE J TRANSPORT AND PROJECTS (PTY) ID NO 201404958507. (3) DISTRICT: PRETORIA. POSTAL ADDRESS: 1397 BLOCK A, MABOPANE, MABOPANE, 0190. (4) NEW APPLICATION. (5) 1 X 16 PASSENGERS. (6) THE CONVEYANCE OF ORGANISED PARTIES. (7) AUTHORITY: THE CONVEYANCE OF: CHARTER TYPE SERVICE: NATIONAL ROUTE CODE: POADD POUTE CODE: BOARD ROUTE CODE: 8960096 DESTINATION:TO POINTS WITH A COMMON DESTINATION WITHIN THE BOUNDARIES OF THE REPUBLIC OF SOUTH AFRICA AND BACK TO POINTS WITHIN THE PROVINCE OF GAUTENG. ORIGIN: FROM POINTS SITUATED WITHIN THE PROVINCE OF GAUTENG DESCRIPTION: TRIPS MUST BE BETWEEN POINTS SITUATED WITHIN THE PROVINCE OF GAUTENG TO POINTS WITH A COMMON DESTINATION WITHIN THE BOUNDARIES OF THE REPUBLIC OF SOUTH AFRICA AND THE SAME GROUP BACK TO THE STARTING POINTS WITHIN THE PROVINCE OF GAUTENG WITHIN THE PROVINCE OF GAUTENG TIME-TABLES: PRE-ARRANGED TRIPS SERVICE CONDITIONS IMPOSED BY THE GAUTENG PROVINCIAL REGULATORY ENTITY: 1. THIS OPERATING LICENSE IS SUBJECT TO ALL RELEVANT PROVISIONS OF THE NATIONAL LAND TRANSPORT ACT 05 OF 2009, THE NATIONAL LAND TRANSPORT REGULATIONS OF 2009, THE REGULATIONS OF GAUTENG PUBLIC TRANSPORT REGULATORY ENTITY OF 2011, NATIONAL ROAD TRAFFIC ACT 93 OF 1996, REGULATIONS IN TERMS OF THE NATIONAL ROAD TRAFFIC ACT, 1996 AND ALL THE BY-LAWS RELEVANT TO THE LOCAL WITHIN THE APPLICANTES AREA OF OPERATION. 2. A VALID CERTIFICATE OF FITNESS (COF) MUST BE SUBMITTED TO THE GAUTENG PROVINCIAL REGULATORY ENTITY ON AN ANNUAL BASIS, THAT IS, ONE YEAR FROM THE DATE OF ISSUE. DATE OF ISSUE. 3. THE VEHICLE THAT WAS APPROVED FOR THE OPERATIONS SHALL NOT BE ALTERED WITHOUT THE APPROVAL OF THE GAUTENG PROVINCIAL REGULATORY ENTITY. 4. THE DISTINGUISHING MARK ISSUED WITH THE OPERATING LICENCE MUST BE DISPLAYED ON THE VEHICLE AT ALL TIMES IN THE MANNER PRESCRIBED. 5. THIS SERVICE IS FOR THE CONVEYANCE OF GROUPS OF PASSENGERS ON PRE-ARRANGED TRIPS INCLUDING SPECIAL EVENTS WITH A CHAUFFER DRIVEN VEHICLE. 6. A SPECIAL EVENT MEANS A CULTURAL, MARRIAGE, FUNERALS, RELIGIOUS, SPORTING (SUPPORTERS OR PARTICIPANTS), RECREATIONAL EVENT, OR ANY ENTERTAINMENT, CONFERENCE, EXHIBITION OR SHOW, WHICH IS TO OCCUR OR BE HELD ON A SPECIFIC DAY OR A NUMBER OF SPECIFIC CONSECUTIVE DAYS AT A PREDETERMINED VENUE OR VENUES. 7. THE VEHICLE MUST BE MARKED IN THE PRESCRIBED MANNER. 8. IN THE CASE OF A LONG DISTANCE SERVICE THE HOLDER MUST KEEP IN THE VEHICLE A COMPLETE PASSENGER LIST AS PRESCRIBED, NAMELY, NAME OF PASSENGER, CONTACT PERSON, CONTACT NUMBER AND ADDRESS. 9. THE AUTHORITY AND CONDITIONS CONTAINED HEREIN MAY BE REVIEWED AT ANY DATE OF ISSUE. 9. THE AUTHORITY AND CONDITIONS CONTAINED HEREIN MAY BE REVIEWED AT ANY TIME. NOTE: THESE CONDITIONS MUST BE DISPLAYED WITHIN THE VEHICLE AT ALL TIMES. OP.8399477. (2) MAFATSHE J TRANSPORT AND PROJECTS (PTY) ID NO 201404958507. (3) DISTRICT: PRETORIA. POSTAL ADDRESS: 1397 BLOCK A, MABOPANE, MABOPANE, 0190. (4) NEW APPLICATION. (5) 1 X 15 PASSENGERS. (6) THE CONVEYANCE OF ORGANISED PARTIES. (7) AUTHORITY: THE CONVEYANCE OF: CHARTER TYPE SERVICE: NATIONAL ROUTE CODE: POADD BOUTE CODE: BOARD ROUTE CODE: 8960097 DESTINATION:TO POINTS WITH A COMMON DESTINATION WITHIN THE BOUNDARIES OF THE REPUBLIC OF SOUTH AFRICA AND BACK TO POINTS WITHIN THE PROVINCE OF GAUTENG. ORIGIN: FROM POINTS SITUATED WITHIN THE PROVINCE OF GAUTENG DESCRIPTION: TRIPS MUST BE BETWEEN POINTS SITUATED WITHIN THE PROVINCE OF

No. 37634 **45**

GAUTENG TO POINTS WITH A COMMON DESTINATION WITHIN THE BOUNDARIES OF THE REPUBLIC OF SOUTH AFRICA AND THE SAME GROUP BACK TO THE STARTING POINTS WITHIN THE PROVINCE OF GAUTENG TIME-TABLES: PRE-ARRANGED TRIPS TIME-TABLES: PRE-ARRANGED TRIPS SERVICE CONDITIONS IMPOSED BY THE GAUTENG PROVINCIAL REGULATORY ENTITY: 1. THIS OPERATING LICENSE IS SUBJECT TO ALL RELEVANT PROVISIONS OF THE NATIONAL LAND TRANSPORT ACT 05 OF 2009, THE NATIONAL LAND TRANSPORT REGULATIONS OF 2009, THE REGULATIONS OF GAUTENG PUBLIC TRANSPORT REGULATORY ENTITY OF 2011, NATIONAL ROAD TRAFFIC ACT 93 OF 1996, REGULATIONS IN TERMS OF THE NATIONAL ROAD TRAFFIC ACT, 1996 AND ALL THE BY-LAWS RELEVANT TO THE LOCAL WITHIN THE APPLICANTES AREA OF OPERATION. 2. A VALID CERTIFICATE OF FITNESS (COF) MUST BE SUBMITTED TO THE GAUTENG PROVINCIAL REGULATORY ENTITY ON AN ANNUAL BASIS, THAT IS, ONE YEAR FROM THE DATE OF ISSUE. DATE OF ISSUE. 3. THE VEHICLE THAT WAS APPROVED FOR THE OPERATIONS SHALL NOT BE ALTERED WITHOUT THE APPROVAL OF THE GAUTENG PROVINCIAL REGULATORY ENTITY. 4. THE DISTINGUISHING MARK ISSUED WITH THE OPERATING LICENCE MUST BE DISPLAYED ON THE VEHICLE AT ALL TIMES IN THE MANNER PRESCRIBED. 5. THIS SERVICE IS FOR THE CONVEYANCE OF GROUPS OF PASSENGERS ON PRE-ARRANGED TRIPS INCLUDING SPECIAL EVENTS WITH A CHAUFFER DRIVEN VEHICLE. 6. A SPECIAL EVENT MEANS A CULTURAL, MARRIAGE, FUNERALS, RELIGIOUS, SPORTING (SUPPORTERS OR PARTICIPANTS), RECREATIONAL EVENT, OR ANY ENTERTAINMENT, CONFERENCE, EXHIBITION OR SHOW, WHICH IS TO OCCUR OR BE HELD ON A SPECIFIC DAY OR A NUMBER OF SPECIFIC CONSECUTIVE DAYS AT A PREDETERMINED VENUE OR VENUES. 7. THE VEHICLE MUST BE MARKED IN THE PRESCRIBED MANNER. 8. IN THE CASE OF A LONG DISTANCE SERVICE THE HOLDER MUST KEEP IN THE VEHICLE A COMPLETE PASSENGER LIST AS PRESCRIBED, NAMELY, NAME OF PASSENGER, CONTACT PERSON, CONTACT NUMBER AND ADDRESS. 9. THE AUTHORITY AND CONDITIONS CONTAINED HEREIN MAY BE REVIEWED AT ANY DATE OF ISSUE. THE AUTHORITY AND CONDITIONS CONTAINED HEREIN MAY BE REVIEWED AT ANY TIME. THESE CONDITIONS MUST BE DISPLAYED WITHIN THE VEHICLE AT ALL TIMES. NOTE: OP.8399478. (2) MAFATSHE J TRANSPORT AND PROJECTS (PTY) ID NO 201404958507. (3) DISTRICT: PRETORIA. POSTAL ADDRESS: 1397 BLOCK A, MABOPANE, MABOPANE, 0190. (4) NEW APPLICATION. (5) 1 X 13 PASSENGERS. (6) THE CONVEYANCE OF ORGANISED PARTIES. (7) AUTHORITY: THE CONVEYANCE OF: CHARTER TYPE SERVICE: NATIONAL ROUTE CODE: BOADD POUTE CODE: NATIONAL ROUTE CODE: BOARD ROUTE CODE: 8960098 DESTINATION:TO POINTS WITH A COMMON DESTINATION WITHIN THE BOUNDARIES OF THE REPUBLIC OF SOUTH AFRICA AND BACK TO POINTS WITHIN THE PROVINCE OF GAUTENG. OPICIN: FROM DOTING COMMON OF THE PROVINCE OF ORIGIN: FROM POINTS SITUATED WITHIN THE PROVINCE OF GAUTENG DESCRIPTION: TRIPS MUST BE BETWEEN POINTS SITUATED WITHIN THE PROVINCE OF GAUTENG TO POINTS WITH A COMMON DESTINATION WITHIN THE BOUNDARIES OF THE REPUBLIC OF SOUTH AFRICA AND THE SAME GROUP BACK TO THE STARTING POINTS WITHIN THE PROVINCE OF GAUTENG TIME TABLES, DE ADDANCED TRIPS WITHIN THE PROVINCE OF GAUTENG TIME-TABLES: PRE-ARRANGED TRIPS SERVICE CONDITIONS IMPOSED BY THE GAUTENG PROVINCIAL REGULATORY ENTITY: 1. THIS OPERATING LICENSE IS SUBJECT TO ALL RELEVANT PROVISIONS OF THE NATIONAL LAND TRANSPORT ACT 05 OF 2009, THE NATIONAL LAND TRANSPORT REGULATIONS OF 2009, THE REGULATIONS OF GAUTENG PUBLIC TRANSPORT REGULATORY ENTITY OF 2011, NATIONAL ROAD TRAFFIC ACT 93 OF 1996, REGULATIONS IN TERMS OF THE NATIONAL ROAD TRAFFIC ACT, 1996 AND ALL THE BY-LAWS RELEVANT TO THE LOCAL WITHIN THE APPLICANTES AREA OF OPERATION. 2. A VALID CERTIFICATE OF FITNESS (COF) MUST BE SUBMITTED TO THE GAUTENG PROVINCIAL REGULATORY ENTITY ON AN ANNUAL BASIS, THAT IS, ONE YEAR FROM THE DATE OF ISSUE. DATE OF ISSUE. 3. THE VEHICLE THAT WAS APPROVED FOR THE OPERATIONS SHALL NOT BE ALTERED WITHOUT THE APPROVAL OF THE GAUTENG PROVINCIAL REGULATORY ENTITY. 4. THE DISTINGUISHING MARK ISSUED WITH THE OPERATING LICENCE MUST BE DISPLAYED ON THE VEHICLE AT ALL TIMES IN THE MANNER PRESCRIBED. 5. THIS SERVICE IS FOR THE CONVEYANCE OF GROUPS OF PASSENGERS ON PRE-ARRANGED TRIPS INCLUDING SPECIAL EVENTS WITH A CHAUFFER DRIVEN VEHICLE. 6. A SPECIAL EVENT MEANS A CULTURAL, MARRIAGE, FUNERALS, RELIGIOUS, SPORTING (SUPPORTERS OR PARTICIPANTS), RECREATIONAL EVENT, OR ANY ENTERTAINMENT, CONFERENCE, EXHIBITION OR SHOW, WHICH IS TO OCCUR OR BE HELD ON A SPECIFIC DAY OR A NUMBER OF SPECIFIC CONSECUTIVE DAYS AT A PREDETERMINED VENUE OR VENUES. 7. THE VEHICLE MUST BE MARKED IN THE PRESCRIBED MANNER. 8. IN THE CASE OF A LONG DISTANCE SERVICE THE HOLDER MUST KEEP IN THE VEHICLE A COMPLETE PASSENGER LIST AS PRESCRIBED, NAMELY, NAME OF PASSENGER, CONTACT PERSON, CONTACT NUMBER AND ADDRESS. 9. THE AUTHORITY AND CONDITIONS CONTAINED HEREIN MAY BE REVIEWED AT ANY TIME. DATE OF ISSUE. TIME. NOTE: THESE CONDITIONS MUST BE DISPLAYED WITHIN THE VEHICLE AT ALL TIMES.

STREET THEN LEFT INTO RUTH FIRST AND RIGHT INTO ROLIHLAHLA STREET PROCEED NORTHWARD AND TURN RIGHT INTO JABULANI STREET TO PICK UP ONE LEARNER AT 06:25. MAKE A U-TURN AND TURN RIGHT INTO ROLIHLAHLA PROCEED NORTHWARD ACROOS CITROEN STREET AND PROCEED EASTWARD ALONG THE CURVE INTO ANTHESIS STREET TURN RIGHT INTO ACRIDIAN STREET AND LEFT INTO JALAPENO STREET TO PICK UP ONE LEARNER AT 06:30. PROCEED EASTWARD AND TURN RIGHT INTO VAN DEN BERG STREET TURN LEFT INTO SCHELGRASS STREET AND RIGHT INTO DR SADOVSKY STREET AND AGAIN RIGHT INTO SOPHIA ZODINOVA STREET AND PICK UP ONE LEARNER AT 06:45 PROCEED ALONG THE CURVE EASTWARD AND TURN LEFT INTO DR SADOVSKY STREET TURN RIGHT INTO SCHELGRASS STREET PROCEED EASTWARD AND TURN RIGHT INTO STRACHEN STREET PROCEED ACROSS W.F. NKOMO AND TURN LEFT INTO BOSHOK STREET AND DROP OFF ONE LEARNER AT WESTPARK PRIMARY SCHOOL AT 06:50. MAKE A U-TURN AND PROCEED WESTWARD AND TURN RIGHT INTO LEARNERS AT KWAGGASRAND PRIMARY SCHOOL. PROCEED NORTHWARD AND TURN RIGHT INTO MIDDLE INNER CRESE TURN RIGHT INTO ROD STREET ACROSS W.F. NKOMO INTO STRACHEN STREET, PROCEED NORTHWARD AND TURN RIGHT INTO LEWERIK AND LEFT INTO KIWIET STREET, TURN RIGHT INTO ROD STREET ACROSS W.F. NKOMO INTO STRACHEN STREET, PROCEED NORTHWARD AND TURN RIGHT INTO LEWERIK AND LEFT INTO KIWIET STREET, TURN RIGHT INTO ALBERTYN STREET AND DROP OFF TWO LEARNERS AT EASTWARD AND TURN LEFT INTO ALBERTYN STREET AND DROP OFF TWO LEARNERS AT BEYERS NAUDE PRIMARY SCHOOL AT 07:00. PROCEED AND TURN RIGHT INTO KIGHT INTO DU PLESSIS STREET TURN LEFT INTO LOBENT STREET TURN RIGHT INTO KNIGHT STREET AND RIGHT INTO SUM STREET THEN LEFT INTO HUD BURN STREET AND RIGHT INTO JAN ELLIS STREET AND LEFT INTO DOBBIN STREET AND DROP OFF TWO LEARNER AT NURSERY SCHOOL PROCEED NORTHWARD ALONG MARSBURG STREET AND DROP OFF THREE LEARNERS AT WESTERLIK PRIMARY SCHOOL. RETURN ROUTE TAKE SAME ROUTE BACK HOME IN THE AFTERNOON. SERVICE CONDITIONS IMPOSED BY THE GAUTEME DEDUVINCIAL DECHLATORY ENTITY. RETURN ROUTE TAKE SAME ROUTE BACK HOME IN THE AFTERNOON. SERVICE CONDITIONS IMPOSED BY THE GAUTENG PROVINCIAL REGULATORY ENTITY: 1. THIS OPERATING LICENSE IS SUBJECT TO ALL RELEVANT PROVISIONS OF THE NATIONAL LAND TRANSPORT ACT 05 OF 2009, THE NATIONAL LAND TRANSPORT REGULATIONS OF 2009, THE REGULATIONS OF GAUTENG PUBLIC TRANSPORT REGULATORY ENTITY OF 2011, NATIONAL ROAD TRAFFIC ACT 93 OF 1996, REGULATIONS IN TERMS OF THE NATIONAL ROAD TRAFFIC ACT, 1996 AND ALL THE BY-LAWS RELEVANT TO THE LOCAL AUTHORITIES WHERE THE OPERATOR OPERATES. 2. A VALID CERTIFICATE OF FITNESS (COF) MUST BE SUBMITTED TO THE BOARD ON AN ANNUAL BASIS, THAT IS, ONE YEAR FROM THE DATE OF ISSUE. 3. THE DISTINGUISHING MARK ISSUED WITH THE OPERATING LICENCE MUST BE DISPLAYED ON THE VEHICLE AT ALL TIMES IN THE MANNER PRESCRIBED. 4. THE OPERATOR IS ALSO ALLOWED TO TRANSPORT INDIVIDUALS OR GROUPS OF PASSENGERS (LEARNERS AND EDUCATORS) TO AND FROM THEIR EDUCATIONAL INSTITUTION ON UNSCHEDULED TRIPS THAT ARE CONCERNED EXCLUSIVELY WITH EDUCATION-RELATED ACTIVITIES. EDUCATION-RELATED ACTIVITIES 5. THE HOLDER OF THIS OPERATING LICENCE MUST HAVE IN THEIR VEHICLE, AT AN TIMES, A COMPLETED PASSENGER LIST REFLECTING THE NAME, CONTACT PERSON, CONTACT NUMBER AND ADDRESS OF EACH PASSENGER. 6. THE VEHICLE THAT WAS APPROVED FOR THE OPERATIONS SHALL NOT BE ALTERED WITHOUT THE THE GAUTENG PROVINCIAL REGULATORY ENTITY APPROVAL. 7. THE AUTHORITY AND CONDITIONS CONTAINED HEREIN MAY BE REVIEWED AT ANY AT ALL TIME. THE CONVEYANCE OF CHARTER TYPE SERVICE: NATIONAL ROUTE CODE: BOARD ROUTE CODE: 8960124 DESTINATION: TO POINTS WITH A COMMON DESTINATION WITHIN THE BOUNDARIES OF THE REPUBLIC OF SOUTH AFRICA AND BACK TO POINTS WITHIN THE PROVINCE OF GAUTENG. ORIGIN: FROM POINTS SITUATED WITHIN THE PROVINCE OF GAUTENG

DESCRIPTION: TRIPS MUST BE BETWEEN POINTS SITUATED WITHIN THE PROVINCE OF GAUTENG TO POINTS WITH A COMMON DESTINATION WITHIN THE BOUNDARIES OF THE REPUBLIC OF SOUTH AFRICA AND THE SAME GROUP BACK TO THE STARTING POINTS

REPUBLIC OF SOUTH AFRICA AND THE SAME GROUP BACK TO THE STARTING POINTS WITHIN THE PROVINCE OF GAUTENG. TIME TABLES: PRE-ARRANGED TRIPS SERVICE CONDITION IMPOSED BY THE GAUTENG PROVINCIAL REGULATORY ENTITY: 1. THIS OPERATING LICENSE IS SUBJECT TO ALL RELEVANT PROVISIONS OF THE NATIONAL LAND TRANSPORT ACT 05 OF 2009, THE NATIONAL LAND TRANSPORT REGULATIONS OF 2009, THE REGULATIONS OF GAUTENG PUBLIC TRANSPORT REGULATORY ENTITY OF 2011, NATIONAL ROAD TRAFFIC ACT 93 OF 1996, REGULATIONS IN TERMS OF THE NATIONAL ROAD TRAFFIC ACT, 1996 AND ALL THE BY-LAWS RELEVANT TO THE LOCAL WITHIN THE APPLICANTES AREA OF OPERATION. 2. A VALID CERTIFICATE OF FITNESS (COF) MUST BE SUBMITTED TO THE GAUTENG PROVINCIAL REGULATORY ENTITY ON AN ANNUAL BASIS, THAT IS, ONE YEAR FROM THE DATE OF ISSUE.

DATE OF ISSUE.

3. THE VEHICLE THAT WAS APPROVED FOR THE OPERATIONS SHALL NOT BE ALTERED WITHOUT THE APPROVAL OF THE GAUTENG PROVINCIAL REGULATORY ENTITY. WITHOUT THE APPROVAL OF THE GAUTENG PROVINCIAL REGULATORY ENTITY. 4. THE DISTINGUISHING MARK ISSUED WITH THE OPERATING LICENCE MUST BE DISPLAYED ON THE VEHICLE AT ALL TIMES IN THE MANNER PRESCRIBED. 5. THIS SERVICE IS FOR THE CONVEYANCE OF GROUPS OF PASSENGERS ON PRE-ARRANGED TRIPS INCLUDING SPECIAL EVENTS WITH A CHAUFFER DRIVEN VEHICLE. 6. A SPECIAL EVENT MEANS A CULTURAL, MARRIAGE, FUNERALS, RELIGIOUS, SPORTING (SUPPORTERS OR PARTICIPANTS), RECREATIONAL EVENT, OR ANY OP.8399479. (2) MAFATSHE J TRANSPORT AND PROJECTS (PTY) ID NO 201404958507. (3) DISTRICT: PRETORIA. POSTAL ADDRESS: 1397 BLOCK A, MABOPANE, MABOPANE, 0190. (4) NEW APPLICATION. (5) 1 X 13 PASSENGERS. (6) THE CONVEYANCE OF ORGANISED PARTIES. (7) AUTHORITY: THE CONVEYANCE OF: CHARTER TYPE SERVICE: NATIONAL ROUTE CODE: POAPD POUTE CODE: BOARD ROUTE CODE: 8960099 DESTINATION:TO POINTS WITH A COMMON DESTINATION WITHIN THE BOUNDARIES OF THE REPUBLIC OF SOUTH AFRICA AND BACK TO POINTS WITHIN THE PROVINCE OF GAUTENG. ORIGIN: FROM POINTS SITUATED WITHIN THE PROVINCE OF GAUTENG DESCRIPTION: TRIPS MUST BE BETWEEN POINTS SITUATED WITHIN THE PROVINCE OF GAUTENG TO POINTS WITH A COMMON DESTINATION WITHIN THE BOUNDARIES OF THE REPUBLIC OF SOUTH AFRICA AND THE SAME GROUP BACK TO THE STARTING POINTS WITHIN THE PROVINCE OF GAUTENG TIME-TABLES: PRE-ARRANGED TRIPS TIME-TABLES: PRE-ARRANGED TRIPS SERVICE CONDITIONS IMPOSED BY THE GAUTENG PROVINCIAL REGULATORY ENTITY: 1. THIS OPERATING LICENSE IS SUBJECT TO ALL RELEVANT PROVISIONS OF THE NATIONAL LAND TRANSPORT ACT 05 OF 2009, THE NATIONAL LAND TRANSPORT REGULATIONS OF 2009, THE REGULATIONS OF GAUTENG PUBLIC TRANSPORT REGULATORY ENTITY OF 2011, NATIONAL ROAD TRAFFIC ACT 93 OF 1996, REGULATIONS IN TERMS OF THE NATIONAL ROAD TRAFFIC ACT, 1996 AND ALL THE BY-LAWS RELEVANT TO THE LOCAL WITHIN THE APPLICANTES AREA OF OPERATION. 2. A VALID CERTIFICATE OF FITNESS (COF) MUST BE SUBMITTED TO THE GAUTENG PROVINCIAL REGULATORY ENTITY ON AN ANNUAL BASIS, THAT IS, ONE YEAR FROM THE DATE OF JESUE DATE OF ISSUE. 3. THE VEHICLE THAT WAS APPROVED FOR THE OPERATIONS SHALL NOT BE ALTERED WITHOUT THE APPROVAL OF THE GAUTENG PROVINCIAL REGULATORY ENTITY. 4. THE DISTINGUISHING MARK ISSUED WITH THE OPERATING LICENCE MUST BE DISPLAYED ON THE VEHICLE AT ALL TIMES IN THE MANNER PRESCRIBED. 5. THIS SERVICE IS FOR THE CONVEYANCE OF GROUPS OF PASSENGERS ON PRE-ARRANGED TRIPS INCLUDING SPECIAL EVENTS WITH A CHAUFFER DRIVEN VEHICLE. 6. A SPECIAL EVENT MEANS A CULTURAL, MARRIAGE, FUNERALS, RELIGIOUS, SPORTING (SUPPORTERS OR PARTICIPANTS), RECREATIONAL EVENT, OR ANY ENTERTAINMENT, CONFERENCE, EXHIBITION OR SHOW, WHICH IS TO OCCUR OR BE HELD ON A SPECIFIC DAY OR A NUMBER OF SPECIFIC CONSECUTIVE DAYS AT A PREDETERMINED VENUE OR VENUES. 7. THE VEHICLE MUST BE MARKED IN THE PRESCRIBED MANNER. 8. IN THE CASE OF A LONG DISTANCE SERVICE THE HOLDER MUST KEEP IN THE VEHICLE A COMPLETE PASSENGER LIST AS PRESCRIBED, NAMELY, NAME OF PASSENGER, CONTACT PERSON, CONTACT NUMBER AND ADDRESS. 9. THE AUTHORITY AND CONDITIONS CONTAINED HEREIN MAY BE REVIEWED AT ANY TIME. DATE OF ISSUE. TIME. NOTE THESE CONDITIONS MUST BE DISPLAYED WITHIN THE VEHICLE AT ALL TIMES. OP.8399480. (2) MASEMOLA TB ID NO 5703305749081. (3) DISTRICT: PRETORIA. POSTAL ADDRESS: 24 MAKHAMBENI STEET, ATTERIDGEVILLE, PRETORIA, 0008. (4) NEW APPLICATION. (5) 1 X 14 PASSENGERS. (6) THE CONVEYANCE OF OTHER. (7) AUTHORITY: THE CONVEYANCE OF: EDUCATION AND CHARTER SERVICE: NATIONAL ROUTE CODE: BOARD ROUTE CODE: 8960124 DESTINATION: TO WESTERLIG PRIMARY SCHOOL IN PRETORIA UNDER TSHWANE METRO. ORIGIN: FROM ATTERIDGEVILLE DESCRIPTION: EDUCATION SER DESCRIPTION: EDUCATION SERVICES IS SPECIFICALLY FOR THE CONVEYANCE OF LEARNERS, STUDENTS, PRE-SCHOOL CHILDREN, AND SUPERVISORS BETWEEN PLACES OF RESIDENCE (THEIR) AND EDUCATION, INSTITUTIONS. TIME-TABLES: THE SCHEDULES FOR THIS SERVICE IS AS FOLLOWS: DEPARTURE TIMES: 05H50 AM AND 07H00 AM. RETURN TIMES: 12H30 PM AND 14H25 PM. **RETURN TIMES:** DETAILED ROUTE DESCRIPTION: FROM 24 MAKHAMBENI STREET TURN RIGHT INTO NDUKULA STREET LEFT INTO THINDISA STREET RIGHT INTO KHOZA STREET AND LEFT INTO PHUDUHUDU STREET. TURN LEFT INTO MOGATANTSWE STREET AND LEFT INTO MEKATLHA STREET TURN LEFT INTO MOPHANE STREET AND PICK UP ONE LEARNER AT 06:00 PROCEED SOUTHWARD WITH MOPHANE STREET AND TURN LEFT INTO MORUKURU STREET AND RIGHT INTO KHOZA STREET THEN LEFT INTO THINDISA STREET AND LEFT INTO MOLOANTOA STREET AND RIGHT INTO MAUNDE STREET TO PICK UP ONE LEARNER AT CORNER MAUNDE AND HLAHLA STREET AT 06:05. PROCEED WESTWARD ALONG MAUNDE STREET AND TURN RIGHT INTO SEKHU STREET PROCEED ACROSS RAMOKGOPA STREET AND TURN LEFT INTO MOFOKENG STREET, RIGHT INTO MAKHISANE STREETAND LEFT INTO RONNIE MASWANGANYE STREET TO PICK ONE LEARNER AT 06:10, MAKE A U-TURN AND TURN LEFT INTO MAKHISANE STREET AND PICK UP WWO LEARNERS 06:12 PROCEED WESTWARD RAMOKGOPA STREET AND TURN LEFT INTO MATSEMELA STREET TO PICK ON LEARNER AT 06:15. MAKE A U-TURN AND TURN RIGHT INTO MAGOMEZULU STREET, LEFT INTO RAMOKGOPA STREET AND TURN RIGHT INTO MASUPHA STREET PROCEED NORTHWARD AND TURN RIGHT INTO W.F. NKOMO STREET PROCEED EASTWARD AND TURN LEFT INTO CITROEN DETAILED ROUTE DESCRIPTION: RIGHT INTO W.F. NKOMO STREET PROCEED EASTWARD AND TURN LEFT INTO CITROEN

ENTERTAINMENT, CONFERENCE, EXHIBITION OR SHOW, WHICH IS TO OCCUR OR BE HELD ON A SPECIFIC DAY OR A NUMBER OF SPECIFIC CONSECUTIVE DAYS AT A PREDETERMINED VENUE OR VENUES. 7. THE VEHICLE MUST BE MARKED IN THE PRESCRIBED MANNER. 8. IN THE CASE OF A LONG DISTANCE SERVICE THE HOLDER MUST KEEP IN THE VEHICLE A COMPLETE PASSENGER LIST AS PRESCRIBED, NAMELY, NAME OF PASSENGER, CONTACT PERSON, CONTACT NUMBER AND ADDRESS. 9. THE AUTHORITY AND CONDITIONS CONTAINED HEREIN MAY BE REVIEWED AT ANY TIME.

NOTE: THESE CONDITIONS MUST BE DISPLAYED WITHIN THE VEHICLE AT ALL TIMES.

3) 8657 BLOCK S, MAMELODI WEST, PRETORIA, 0122 MAMELODI AMALGAMATED TAXI ASSOCIATION

GPGTSHW 651 (15 Apr 2014)

15 APRIL 2014 GPGTSHW 651

- 1) AOGPGP0114751 2) FD SKOSANA 5401175530083
- 4) LGPGP0135158 Amendment of Route
- 6)

0

- 7.1.) Proposed List of Routes
- 7.1.1) Proposed List of Rodies
 7.1.1.) Minibus taxi-type service
 7.1.1.1 DENNEBOOM/MAMELODI EAST TAXI RANK (Origin), TEMBISA OAKMOOR TAXI RANK (Destination) -GPTSHMATA1932A1(1001MY1001MK10052127)FROM DENNEBOOM/MAMELODI EAST TAXI RANK LOAD, PROCEED AND JOIN MASAKHANE ROAD, PROCEED AND JOIN WATLOO ROAD, PROCEED AND JOIN WATER MEYER ROAD, TURN RIGHT INTO N4 WEST, PROCEED AND TURN LEFT INTO N1 SOUTH, PROCEED TURN LEFT INTO BOTHA AVENUE, DROP OFF AT IRENE STATION, PROCEED AND JOIN IRENE ROAD, PROCEED STRAIGHT UNTIL AT OLIFANTS FONTEIN ROAD DROP OFF, PROCEED AND PASS TEMBISA HOSPITAL DROP OFF, PROCEED AND JOIN BRIAN MAZIBUKO STREET, PROCEED STRAIGHT INTO TEMBISA OAKMOOR TAXI RANK DROP OFF AND LOAD.

5) 1 x 14 (Seating)

Gazette Number:

RETURN BACK THE SAME ROUTE.

7.1.1.2. DENNEBOOM/MAMELODI EAST TAXI RANK (Origin), TEMBISA OAKMOOR TAXI RANK (Destination) -GPTSHMATA1932(1001MY1001MK10052126)FROM DENNEBOOM/MAMELODI EAST TAXI RANK LOAD, PROCEED AND JOIN MASAKHANE ROAD, PROCEED AND JOIN WATLOO ROAD, PROCEED AND JOIN WATER MEYER ROAD, TURN RIGHT INTO N4 WEST, PROCEED AND TURN LEFT INTO N1 SOUTH, PROCEED TURN LEFT INTO JAN SMUTS OFF RAMP (R21) PROCEED AND TURN LEFT INTO OLIFANTSFONTEIN OFF RAMP, TURN RIGHT OLD KEMPTON PARK ROAD DROP OFF, PROCEED STRAIGHT AND TURN LEFT INTO OLD KEMPTON PARK DROP OFF ROAD, TURN RIGHT INTO TEMBISA SOUTH ROAD DROP OFF, PROCEED AND TURN LEFT INTO BRIAN MAZIBUKO STREET DROP OFF, PROCEED STRAIGHT INTO TEMBISA OAKMOOR TAXI RANK DROP OFF AND LOAD.

RETURN BACK THE SAME ROUTE.

7.1.1.3. DENNEBOOM/MAMELODI EAST TAXI RANK (Origin), WONDERBOOM STATION/WONDERPARK/ROSSLYN (Destination) - GPTSHMATA1931A1(1001MY1000N900052125)FROM DENNEBOOM/MAMELODI EAST TAXI RANK LOAD, INTO TSAMAYA ROAD PROCEED AND JOIN STORMVOEL PROCEED TURN RIGHT INTO N1 TO PIETERSBURG PROCEED TURN LEFT INTO ZAMBESI DRIVE PROCEED PASS KOLONADE, SINOVILLE PROCEED AND TURN RIGHT INTO LAVENDER ROAD, TURN LEFT INTO ONDERSTEPOORT, PROCEED AND PASS AKASIA, PROCEED AND JOIN BRITS ROAD PROCEED AND JOIN ROSSELYN ROAD, PROCEED STRAIGHT INTO ROSSLYN TAXI RANK DROP OFF AND LOAD.

RETURN BACK THE SAME ROUTE. DROP OFF AND LOAD.

7.1.1.4. DENNEBOOM/MAMELODI EAST TAXI RANK (Origin), WONDERBOOM STATION/WONDERPARK/ROSSLYN (Destination) - GPTSHMATA1931(1001MY1000N800052124)FROM DENNEBOOM/MAMELODI EAST TAXI RANK LOAD, INTO TSAMAYA ROAD PROCEED AND JOIN STORMVOEL PROCEED TURN RIGHT INTO N1 TO PIETERSBURG PROCEED TURN LEFT INTO ZAMBESI DRIVE PROCEED PASS KOLONADE, SINOVILLE PROCEED AND TURN RIGHT INTO LAVENDER ROAD, TURN LEFT INTO ONDERSTEPOORT ROAD TURN LEFT INTO M1 TO PRETORIA PROCEED UPTO WONDERBOOM STATION DROP OFF AND LOAD, TURN RIGHT INTO RACHEL DE BEER STREET PROCEED PASS THERESA PARK DROP OFF, PROCEED ON RACHEL DE BEER, PROCEED AND JOIN BRITS ROAD, CROSS OVER (R80) MABOPANE HIGHWAY TURN RIGHT INTO HEINRICH AVENUE TURN RIGHT INTO WONDERPARK SHOPPING CENTRE DROP OFF AND LOAD, FROM WONDERPARK SHOPPING CENTRE TURN LEFT INTO HEINRICH AVENUE TURN LEFT INTO BRITS ROAD PROCEED AND TURN LEFT INTO R80 MABOPANE HIGHWAY PROCEED UNTIL AT ROSSLYN OFF RAMP TURN LEFT INTO BRITS ROAD PROCEED AND JOIN ROSSLYN ROAD INTO ROSSLYN SHOPPING CENTRE DROP OFF AND LOAD,

RETURN BACK SAME ROUTE TO WONDERBOOM STATION, TURN RIGHT INTO ONDERSTEPOORT ROAD PROCEED AND TURN RIGHT INTO LAVENDER ROAD PROCEED AND TURN LEFT INTO ZAMBESI ROAD PROCEED, PASS SINOVILLE, PASS KOLONADE PROCEED AND TURN RIGHT INTO N1 SOUTH PROCEED AND TURN LEFT INTO STORNVOEL / MAMELODI OFF RAMP PROCEED AND TURN LEFT STORMVOEL ROAD TURN RIGHT INTO MASAKHANE ROAD TURN RIGHT INTO ZASM STREET, TURN RIGHT INTO DENNEBOOM STATION DROP OFF.

7.1.1.5. DENNEBOOM STATION MAIN TAXI RANK (Origin), EKANGALA TEMPORARY ALLOCATED TAXI RANK (Destination) - GPTSHMATA1929(1001MY1201D410052123)FROM DENNEBOOM STATION LOAD, TURN RIGHT INTO TSAMAYA ROAD, PROCEED AND TURN LEFT INTO BAVIAAN ROAD,PROCEED AND RIGHT INTO CULLINAN ROAD, PROCEED AND PASS CULLINAN SHOPPING CENTRE, PROCEED AND TURN LEFT INTO BRONKORSPRUIT ROAD, PROCEED AND TURN RIGHT INTO EKANGALA TAXI RANK, OFFLOAD AND LOAD .

RETURN SAME ROUTE

7.1.1.6. DENNEBOOM/MAMELODI EAST TAXI RANK (Origin), HAMMANSKRAAL/KOPANONG MAIN TAXI RANK (Destination) - GPTSHMATA1928(1001MY1001N100052122)FROM DENNEBOOM STATION MAIN TAXI RANK, LOAD, TURN LEFT INTO TSAMAYA ROAD, PROCEED STRAIGHT INTO STORMVOEL STREET, PROCEED AND TURN RIGHT INTO N1 NORTH, PROCEED TURN LEFT AT WALLMANSTHAL OFF RAMP, TURN RIGHT INTO R101 NORTH, PROCEED AND CROSS DOUGLAS ROAD, PROCEED AND TURN LEFT INTO HAMMANSKRAAL/KOPANONG MAIN TAXI RANK.

FROM HAMMANSKRAAL KOPANONG MAIN TAXI RANK, LOAD, TURN RIGHT INTO HERMAN STREET, TURN RIGHT INTO R101, TURN LEFT TOWARDS WALLMANSTHAL ROAD, PROCEED AND TURN RIGHT INTO N1 SOUTH, PROCEED AND TURN LEFT INTO STORMVOEL/MAMELODI OFF RAMP, PROCEED AND TURN LEFT STORMVOEL ROAD, PROCEED AND TURN RIGHT INTO MASAKHANE ROAD, TURN RIGHT INTO ZASM STREET, PROCEE INTO DENNEBOOM MAIN TAXI RANK. OFFLOAD AND LOAD

7.1.1.7. DENNEBOOM/MAMELODI EAST TAXI RANK (Origin), MIDRAND/ALEXANDRA/SANDTON CITY (Destination) -GPTSHMATA1927(1001MY1001KO10052121)FROM DENNEBOOM/MAMELODI EAST MAIN TAXI RANK, LOAD, PROCEED INTO MASAKHANE ROAD. PROCEED INTO WATLOO ROAD. PROCEED STRAIGHT INTO WATERMEYER ROAD, PROCEED AND TURN RIGHT INTO N4 WEST, PROCEED AND TURN LEFT N1 SOUTH, PROCEED AND PASS CENTURION, PROCEED TURN LEFT INTO OLD JOHANNESBURG ROAD, PROCEED AND TURN RIGHT INTO BRAKFONTEIN ROAD, PROCEED AND TURN LEFT INTO OLD JOHANNESBURG ROAD PROCEED AND TURN RIGHT INTO R562 WEST, TURN LEFT INTO NOORDWYK LEYER ROAD, PLROCEED AND TURN LEFT INTO VODACOM BOULEVARD, OFFLOAD ONLY, TURN BACK INTO BOULEVARD ROAD, PROCEED AND TURN LEFT INTO NOORDWYK LEYER ROAD, PROCEED AND TURN LEFT INTO NEW ROAD AVENUE PROCEED AND TURN RIGHT INTO OLD PRETORIA MAIN ROAD, PROCEED AND TURN LEFT INTO SUID STREET, PROCEED INTO MIDRAND TAXI RANK, OFFLOAD ONLY, TURN RIGHT INTO SUID STREET, TURN LEFT INTO OLD PRETORIA MAIN ROAD, PROCEED AND TURN RIGHT INTO ALLENDALE ROAD, TURN LEFT MI SOUTH. PROCEED AND OFFRAMP LEFT INTO WOODMEAD ROAD, PROCEED AND TURN LEFT INTO WOODMEAD DRIVE, PROCEED AND TURN RIGHT INTO PRETORIA MAIN ROAD, PROCEED AND TURN LEFT INTO WATT AVENUE, PROCEED AND TURN LEFT INTO THIRD AVENUE, PROCEED INTO ALEXANDER MAIN TAXI RANK, OFFLOAD ONLY, PROCEED AND TURN RIGHT INTO THIRD AVENUE, PROCEED AND TURN LEFT INTO OLD PRETORIA MAIN ROAD, PROCEED AND TURN RIGHT INTO M85 (ARTRIGHT DRIVE), PROCEED AND TURN LEFT INTO KATHERINE AVENUE, TURN RIGHT SANDTON CITY MAIN TAXI RANK, OFFLOAD AND LOAD.

RETURN BACK USING SAME ROUTE.

7.1.1.8. DENNEBOOM/MAMELODI EAST TAXI RANK (Origin), CENTURION TAXI RANK (Destination) -GPTSHMATA1926(1001MY1001KT00052120)FROM DENNEBOOM/MAMELODI EAST MAIN TAXI RANK, LOAD, PROCEED INTO MASAKHANE ROAD, PROCEED INTO WATLOO ROAD, PROCEED INTO WATERMEYER ROAD, PROCEED AND TURN RIGHT INTO N4 WEST, PROCEED ANDD TURN LEFT INTO N1 SOUTH, PROCEED AND OFFRAMP LEFT INTO JOHN VOSTER DRIVE, PROCEED AND TURN RIGHT INTO LENCHEN AVENUE, TURN LEFT INTO SOUTH STREET, TURN LEFT INTO CENTURION MAIN TAXI RANK, OFFLOAD AND LOAD.

RETURN TRIP.

FROM CENTURION MAIN TAXI RANK, LOAD, TURN RIGHT INTO SOUTH STREET, PROCEED AND TURN RIGHT INTO HEUEEL STREET, PROCEED AND TURN LEFT INTO JOHN VOSTER DRIVE, PROCEED AND TURN LEFT INTO N1 NORTH, PROCEED AND TURN LEFT INTO N4 EAST, PROCEED AND TURN LEFT INTO WATERMEYER ROAD, PROCEED AINTO WATLOO ROAD, TURN LEFT INTO ZASM STREET, PROCEED AND TURN RIGHT INTO MASAKHANE ROAD, PROCEED AND ENTER DENNEBOOM STATION MAIN TAXI RANK, OFFLOAD AND LOAD,

7.1.1.9. DENNEBOOM/MAMELODI EAST TAXI RANK (Origin), BROOKLYN TAXI RANK (Destination) -GPTSHMATA1925(1001MY1000L300052119)FROM DENNEBOOM/MAMELODI EAST TAXI RANK LOAD, PROCEED AND JOIN MASAKHANE ROAD, PROCEED AND JOIN SIMON VER MOOTEN ROAD DROP OFF AND LOAD, PROCEED AND TURN RIGHT INTO N4, TO PRETORIA, PROCEED AND TURN LEFT INTO GORDON ROAD DROP OFF AND LOAD, PROCEED AND JOIN DUNCAN ROAD DROP OFF AND LOAD, PROCEED UPTO BROOKLYN SHOPPING CENTRE TAXI RANK DROP OFF AND LOAD.

RETURN ROUTE:

FROM BROOKLYN SHOPPING CENTRE TAXI RANK LOAD, PROCEED INTO DUNCAN STREET, PROCEED AND TURN RIGHT INTO LYNWOOD ROAD DROP OFF AND LOAD, PROCEED AND TURN LEFT INTO LYNBURN ROAD DROP OFF AND LOAD, PROCEED TURN RIGHT INTO WATER MEYER STREET DROP OFF AND LOAD, PROCEED AND JOIN WATLOO ROAD, TURN LEFT INTO ZASM ROAD, PROCEED STRAIGHT INTO DENNEBOOM/MAMELODI EAST TAXI RANK.

7.1.1.1 DENNEBOOM/MAMELODI EAST TAXI RANK (Origin), ONBEKEND/WELBEKEND TEMPORARY ALLOCATED TAXI RANK (Destination) - GPTSHMATA1924(1001MY1205UD00052118)FROM DENNEBOOM/MAMELODI EAST TAXI RANK LOAD, PROCEED AND JOIN MASAKHANE ROAD, PROCEED AND JOIN SIMON VER MOOTEN ROAD DROP OFF AND LOAD, PROCEED AND TURN LEFT INTO LYWOOD ROAD DROP OFF AND LOAD, PROCEED AND TURN RIGHT INTO HANS STRYDOM ROAD DROP OFF AND LOAD, PROCEED AND TURN LEFT INTO GARSFONTEIN ROAD DROP OFF AND LOAD, PROCEED AND PASS PRETORIA EAST HOSPITAL DROP OFF AND LOAD, PASS WOODLANDS BOULEVARD, MOOIKLOOF, RIETFONTIEN, GROOTFONTEIN, TIERPOORT, PROCEED AND TURN LEFT INTO R25 TO BRONKHORSPRUIT, PROCEED AND TURN LEFT INTO M6(LYNWOOD ROAD) DROP OFF AND LOAD.

RETURN BACK THE SAME ROUTE, DROP OFF AND LOAD.

7.1.1.1 DENNEBOOM/MAMELODI EAST TAXI RANK (Origin), WOODLOANDS/MORELETA EAST TEMPORARY ALLOCATED TAXI RANK (Destination) - GPTSHMATA1923(1001MY1205MW00052116)FROM DENNEBOOM/MAMELODI EAST TAXI RANK LOAD, PROCEED AND JOIN MASAKHANE ROAD, TURN LEFT INTO SIMON VER MOOTEN ROAD DROP OFF AND LOAD, PROCEED AND TURN LEFT INTO OLD PRETORIA ROAD DROP OFF AND LOAD, PROCEED TURN RIGHT INTO LIBERTAS ROAD DROP OFF AND LOAD, PROCEED TURN LEFT INTO STELLENBERG AVENUE DROP OFF AND LOAD, PROCEED AND TURN RIGHT INTO HANS STRYDOM ROAD DROP OFF AND LOAD, PROCEED AND TURN LEFT INTO OLYMPUS DRIVE DROP OFF AND LOAD, PROCEED AND JOIN DEVILLE BOIS MARVIL DRIVE DROP OFF AND LOAD, PROCEED AND PASS WOOD LANDS BOULEVARD AND GOLF COURT DROP OFF AND LOAD, PROCEED STRAIGHT UPTO OLIVEWOOD CENTRE DROP OFF AND LOAD, PROCEED STRAIGHT UPTO ELARDUS PARK SHOPPING CENTRE DROP OFF AND LOAD.

RETURN BACK THE SAME ROUTE, DROP OFF AND LOAD.

7.1.1.1 DENNEBOOM/MAMELODI EAST TAXI RANK (Origin), ELARDUSPARK VIA MORELETA PARK TEMPORARY ALLOCATED TAXI RANK (Destination) - GPTSHMATA1922(1001MY1205MT00052115)FROM DENNEBOOM/MAMELODI EAST TAXI RANK LOAD, PROCEED AND JOIN MASAKHANE ROAD, PROCEED AND JOIN WATLOO ROAD, PROCEED AND JOIN WATER MEYER STREET DROP OFF AND LOAD, PROCEED AND TURN RIGHT INTO CUSSONIA STREET DROP OFF AND LOAD, PROCEED AND TURN LEFT INTO MEIRING NAUDE STREET DROP OFF AND LOAD, PROCEED AND CROSS LYNWOOD ROAD, PROCEED STRAIGHT INTO N1 SOUTH, PROCEED STRIAGHT AND TURN LEFT INTO DELMAS OFF RAMP, TURN RIGHT INTO ELARDUS PARK SHOPPING CENTRE DROP OFF AND LOAD.

RETURN BACK THE SAME ROUTE, DROP OFF AND LOAD.

7.1.1.1 DENNEBOOM/MAMELODI EAST TAXI RANK (Origin), CONSTANTIA PARK TEMPORARY ALLOCATED TAXI RANK (Destination) - GPTSHMATA1921(1001MY1205OE00052114)FROM DENNEBOOM/MAMELODI EAST TAXI RANK LOAD, PROCEED AND JOIN MASAKHANE ROAD, PROCEED AND JOIN SIMON VER MOOTEN ROAD DROP OFF AND LOAD, PROCEED AND TURN RIGHT INTO LYNWOOD ROAD DROP OFF AND LOAD, PROCEED AND TURN LEFT INTO GENERAL LOUIS BOTHA AVENUE DROP OFF AND LOAD, PROCEED STRAIGHT AND TURN LEFT INTO ATTER BURY ROAD DROP OFF AND LOAD, PROCEED TURN RIGHT INTO WINDSOR DRIVE DROP OFF AND LOAD, PROCEED AND TURN RIGHT INTO JAQUELINE STREET DROP OFF AND LOAD, PROCEED TURN LEFT INTO SERENE STREET DROP OFF AND LOAD, PROCEED AND TURN LEFT INTO SERENE STREET DROP OFF AND LOAD, PROCEED AND TURN LEFT INTO ISIE SMUTS STREET DROP OFF AND LOAD, PROCEED AND TURN LEFT INTO DUVERNOY STREET DROP OFF AND LOAD, PROCEED STRAIGHT INTO CONSTANTIA PARK TEMPORARY ALLOCATED TAXI RANK DROP OFF AND LOAD.

RETURN BACK THE SAME ROUTE, DROP OFF AND LOAD.

7.1.1.1 DENNEBOOM/MAMELODI EAST TAXI RANK (Origin), SILVERLAKE TEMORARY ALLOCATED TAXI RANK (Destination) - GPTSHMATA1920A1(1001MY1000MM00052113)FROM DENNEBOOM/MAMELODI EAST TAXI RANK LOAD, PROCEED INTO MASAKHANE ROAD, PROCEED AND JOIN SIMON VER MOOTEN ROAD DROP OFF AND LOAD, PROCEED AND TURN LEFT INTO OLD PRETORIA ROAD DROP OFF AND LOAD, PROCEED AND TURN RIGHT INTO LIBERTAS ROAD DROP OFF AND LOAD, PROCEED AND TURN LEFT INTO STELLENBERG ROAD DROP OFF AND LOAD, PROCEED AND PASS HANSDRIJDOM ROAD, PROCEED INTO TRADE CENTRE DROP OFF AND LOAD.

RETURN BACK THE SAME ROUTE, DROP OFF AND LOAD.

7.1.1.1 DENNEBOOM/MAMELODI EAST TAXI RANK (Origin), SILVERLAKE TEMORARY ALLOCATED TAXI RANK (Destination) - GPTSHMATA1920(1001MY1000MM00052112)FROM DENNEBOOM/MAMELODI EAST TAXI RANK LOAD, PROCEED AND JOIN MASAKHANE ROAD, PROCEED AND JOIN SIMON VER MOOTEN ROAD DROP OFF AND LOAD, PROCEED AND TURN LEFT INTO LYNWOOD ROAD DROP OFF AND LOAD, PROCEED AND PASS HANSDRIJDOM ROAD, PROCEED STRAIGHT INTO SILVERLAKE TEMPORARY ALLOCATED TAXI RANK DROP OFF AND LOAD.

RETURN

FROM SILVERLAKE TEMPORARY ALLOCATED TAXI RANK LOAD, PROCEED AND JOIN LYNWOOD ROAD, PROCEED STRAIGHT AND TURN RIGHT INTO SIMON VER MOOTEN ROAD DROP OFF AND LOAD, PROCEED AND JOIN ZASAM STREET DROP OFF AND LOAD, PROCEED AND TURN RIGHT INTO MASAKHANE ROAD, PROCEED INTO DENNEBOOM/MAMELODI EAST TAXI RANK.

7.1.1.1 DENNEBOOM/MAMELODI EAST TAXI RANK (Origin), ERASMUS KLOOF TAXI RANK (Destination) -GPTSHMATA1919(1001MY10011Q00052099)FROM DENNEBOOM/MAMELODI EAST TAXI RANK LOAD, PROCEED INTO MASAKHANE ROAD, TURN LEFT INTO SIMON VER MOOTEN ROAD DROP OFF AND LOAD, PROCEED STRAIGHT AND TURN LEFT INTO LYNWOOD ROAD DROP OFF AND LOAD, TURN RIGHT INTO HANS STRYDOM ROAD DROP OFF AND LOAD, PROCEED AND TURN LEFT INTO DELFY STREET DROP OFF AND LOAD, PROCEED AND TURN RIGHT INTO RUBEN STEIN ROAD DROP OFF AND LOAD, PROCEED STRAIGHT INTO ERASMUS KLOOF TAXI RANK DROP OFF AND LOAD.

RETURN BACK THE SAME ROUTE, AND DROPPING OFF AND LOAD.

7.1.1.1 DENNEBOOM/MAMELODI EAST TAXI RANK (Origin), WATERKLOOF VIA LYNWOOD ROAD (BROOKLYN SHOPPING CENTRE) (Destination) - GPTSHMATA1918(1001MY1205O400052098)FROM DENNEBOOM/MAMELODI EAST TAXI RANK LOAD, PROCEED INTO MASAKHANE ROAD, PROCEED AND JOIN WATLOO ROAD, PROCEED AND JOIN WATER MEYER ROAD DROP OFF AND LOAD, PROCEED AND JOIN LYNBURG STREET DROP OFF AND LOAD, PROCEED AND TURN LEFT INTO GLENWOOD ROAD DROP OFF AND LOAD, TURN RIGHT INTO LYNWOOD ROAD DROP OFF AND LOAD, PROCEED STRAIGHT AND TURN LEFT INTO DUNCAN ROAD DROP OFF AND LOAD, TURN LEFT INTO CROWN STREET DROP OFF AND LOAD, PROCEED AND TURN RIGHT INTO BROOKLYN SHOPPING CENTRE DROP OFF AND LOAD.

RETURN BACK THE SAME ROUTE, DROP OFF AND LOAD.

7.1.1.1 DENNEBOOM/MAMELODI EAST TAXI RANK (Origin), WATERKLOOF VIA HYPERAMA (INFORMALTAXI RANK) (Destination) - GPTSHMATA1917(1001MY1205O400052097)FROM DENNEBOOM/MAMELODI EAST TAXI RANK LOAD, PROCEED INTO MASAKHANE ROAD, DROP OFF AND LOAD PROCEED AND JOIN WATLOO ROAD, DROP OFF AND LOAD, PROCEED AND JOIN WATER MEYER STREET, DROP OFF AND LOAD, TURN LEFT INTO GLENWOOD ROAD, DROP OFF AND LOAD PROCEED AND TURN RIGHT INTO INGERSOL ROAD DROP OFF AND LOAD, PROCEED AND JOIN LOIS AVENUE DROP OFF AND LOAD, PROCEED STRAIGHT AND TURN RIGHT INTO HYPERAMA SHOPPING CENTRE DROP OFF AND LOAD.

RETURN BACK THE SAME ROUTE TO DENNEBOOM/ MAMELODI EAST TAXI RANK DROP OFF AND LOAD.

7.1.1.1 DENNEBOOM STATION MAIN TAXI RANK (Origin), NEW ROAD\B3 TEMPORARY ALLOCATED TAXI RANK (Destination) - GPTSHMATA1915(1001MY13743Y00052095)FROM DENNEBOOM STATION MAIN TAXI RANK LOAD, TURN LEFT INTO TSAMAYA ROAD ,TURN RIGHT INTO MAKHUBELA STREET, DROP OFF AND LOAD,TURN LEFT INTO SHABANGU STREET, DROP OFF AND LOAD, TURN RIGHT INTO SIBANDA STREET, DROP OFF AND LOAD, PROCEED AND TURN RIGHT INTO MASEHLE STREET, DROP OFF AND LOAD, TURN RIGHT INTO KUBONE STREET, DROP OFF AND LOAD,

RETURN

FROM KUBONE STREET, PROCEED INTO MAKHUBELA STREET, DROP OFF AND LOAD, PROCEED AND TURN LEFT INTO TSAMAYA ROAD, DROP OFF AND LOAD, TURN RIGHT INTO DENNEBOOM STATION MAIN TAXI RANK.DROP OFF AND LOAD.

7.1.1.2 DENNEBOOM STATION MAIN TAXI RANK (Origin), SANDS\KUBONE TEMPORARY ALLOCATED TAXI RANK (Destination) - GPTSHMATA1914(1001MY138AP600052094)FROM DENNEBOOM STATION MAIN TAXI RANK .TURN LEFT INTO TSAMAYA ROAD ,TURN RIGHT INTO MAKHUBELA STREET,DROP OFF AND LOAD ,JOIN KUBONE STREET,PROCEED INTO H.M PITJE STREET,TURN LEFT INTO TSOMO STREET DROP OFF AND LOAD,PROCEED TO BALEBOGENG CENTRE,DROP OFF AND LOAD.

RETURN BACK USING THE SAME ROUTES.

7.1.1.2 DENNEBOOM STATION MAIN TAXI RANK (Origin), SANDS\MASEKO TEMPORARY ALLOCATED TAXI RANK (Destination) - GPTSHMATA1913(1001MY138EEQ00052086)FROM DENNEBOOM STATION MAIN TAXI RANK .TURN RIGHT INTO TSAMAYA ROAD PROCEED AND TURN LEFT INTO DR REBEIRO DRIVE, TURN RIGHT INTO

SHABANGU STREET, AND PROCEED PASS MASEKO SHOPPING CENTRE, PROCEED AND JOIN TSOMO STREET, TURN LEFT INTO SIBANDA STREET, DROP OFF AND LOAD PROCEED TO WATERKLOOF STREET.THEN JOIN TSAMAYA ROAD, DROP OFF AND LOAD, THE PROCEED TO DENNEBOOM STATION MAIN TAXI RANK,

RETURN BACK USING THE SAME ROUTES.

- 7.1.1.2 DENNEBOOM STATION MAIN TAXI RANK (Origin), MAHUBE\EXT10\EXT17 TEMPORARY ALLOCATED TAXI RANK (Destination) GPTSHMATA1912(1001MY1000NP00052081)FROM DENNEBOOM STATION MAIN TAXI RANK .TURN RIGHT INTO TSAMAYA ROAD PROCEED AND TURN RIGHT INTO MALULEKE STREET, JOIN HANS STRYDOM,TURN LEFT IN TSAMAYA ROAD PROCEED AND TURN LEFT INTO DENNEBOOM STATION MAIN TAXI RANK.
- 7.1.1.2 DENNEBOOM STATION MAIN TAXI RANK (Origin), PHASE 5\RDP\LUSAKA\EXT11\EXT 5 TEMPORARY ALLOACTED TAXI RANK (Destination) - GPTSHMATA1911(1001MY1205RN00052079)FROM DENNEBOOM STATION MAIN TAXI RANK .TURN RIGHT INTO TSAMAYA ROAD PROCEED AND TURN RIGHT INTO SHILOBANE STREET DROP OFF AND LOAD, PROCEED TURN LEFT INTO HANS STRYDOM ROAD, PROCEED AND TURN RIGHT INTO HECTOR PIETERSON DRIVE DROP OFF AND LOAD.

RETURN BACK USING THE SAME ROUTES.

- 7.1.1.2 DENNEBOOM STATION MAIN TAXI RANK (Origin), LION BRIDGE\MOTIMALENYORA\EXT 4 TEMPORARY ALLOCATED TAXI RANK (Destination) - GPTSHMATA1910(1001MY1001MY00052076)FROM DENNEBOOM STATION MAIN TAXI RANK .TURN RIGHT INTO TSAMAYA ROAD PROCEED AND TURN RIGHT INTO PHIRI STREET PROCEED TURN LEFT INTO HINTER LAND DRIVE PROCEED AND TURN LEFT INTO BROADWAY DRIVE ,PROCEED AND JOIN PHATUDI STREET,PROCEED TURN LEFT INTO TSAMAYA ROAD ,PROCEED NAD TURN LEFT INTO THE DENNEBOOM MAIN TAXI RANK.DROP OFF AND LOAD.
- 7.1.1.2 DENNEBOOM STATION MAIN TAXI RANK (Origin), SHELL GARAGE\PHOMOLONG\EXT 6 TEMPORARY ALLOCATED TAXI RANK (Destination) - GPTSHMATA1909(1001MY1000GX00052075)FROM DENNEBOOM STATION MAIN TAXI RANK, LOAD, TURN RIGHT INTO TSAMAYA ROAD PROCEED AND TURN RIGHT INTO HINTER LAND DRIVE PROCEED AND PASS HANS STRYDOM ROAD, DROP OFF AND LOAD,PROCEED AND CHANGE INTO MOHWELERENG STREET PROCEED UP TO HANS STRYDOM ROAD DROP OFF AND LOAD.

RETURN1:

FROM MAHWELERENG TURN LEFT INTO HANS STRYDOM ROAD, PROCEED TURN RIGHT INTO HINTER LAND DRIVE, PROCEED TURN LEFT INTO TSAMAYA ROAD PROCEED TURN LEFT INTO DENNEBOOM MAIN TAXI RANK, DROP OFF AND LOAD.

7.1.1.2 DENNEBOOM STATION MAIN TAXI RANK (Origin), BUFFERZONE/IKAGENG/PHOMOLONG/MAMELODI EXTENSION 6 TEMPORARY ALLOCATED TAXI RANK (Destination) -GPTSHMATA1908(1001MY1000GX00052074)FROM DENNEBOOM STATION MAIN TAXI RANK, LOAD, TURN RIGHT INTO TSAMAYA ROAD PROCEED INTO SERAPENG STREET, PASS MAMELODI DAY HOSPITAL PROCEED ,TURN LEFT INTO MOTIMALENYORA STREET, DROP OFF AND LOAD,PROCEED AND TURN RIGHT INTO POLOMETSI STREET, DROP OFF AND LOAD,TURN RIGHT INTO MOLOKOLOKO STREET DROP OFF AND LOAD,PROCEED TURN RIGHT INTO HINTER LAND DRIVE,PROCEED AND PASS HANS STRYDOM ROAD, DROP OFF AND LOAD,PROCEED AND CHANGE INTO MOHWELERENG STREET PROCEED UP TO HANS STRYDOM ROAD DROP OFF AND LOAD.

RETURN BACK USING THE SAME ROUTES LOAD.

7.1.1.2 NELLMAPIUS MAIN TAXI RANK (Origin), PRETORIA BLOED STREET MAIN TAXI RANK (Destination) -GPTSHMATA1907A1(1000PN10010L00052073)FROM NELLMIPIUS TAXI RANK, LOAD, PROCEED ALWYN STREET, TURN RIGHT INTO OLD PRETORIA ROAD, PROCEED TRURN RIGHT INTO SILVERTON OAKLAND ROAD, PROCEED TO STORMVOEL ROAD, PROCEED TO MICHAEL BRINK ROAD, PROCEED AND TURN LEFT INTO H.F. VERWOED DRIVE, PROCEED AND TURN RIGHT INTO DOCTOR SAVAGE ROAD, PROCEDD TO BLOED STREET RANK OFFLOAD AND LOAD ALL THE WAY.

RETURN ROUTE:

FROM BLOED STREET TAXI RANK, TURN RIGHT INTO BOOM STREET, PROCEED TO DR SALVAGE ROAD, TURN LEFT INOT VOORTREKKER ROAD, PROCEED TURN RIGHT INTO FREDERIKA STREET, PROCEED AND TURN RIGHT INTO FRATES DRIVE, TURN LEFT INTO MICHAEL BRINK STREET, PROCEED TO STORMVOEL ROAD, PROCEED AND TURN RIGHT INTO SILVERTON AUCKLAND ROAD, PROCEED AND TURN RIGHT INTO PRETORIA ROAD, PROCEED AND TURN LEFT INTO ALWYN ROAD, PROCEED AND ENTER NELLMAPIUS TAXI RANK,

OFFLOAD AND LOAD ALL THE WAY.

7.1.1.2 NELLMAPIUS MAIN TAXI RANK (Origin), PRETORIA BLOED STREET MAIN TAXI RANK (Destination) -GPTSHMATA1907(1000PN10010L00052072)FROM NELLMIPIUS TAXI RANK, LOAD, PROCEED INTO ALWYN STREET, TURN RIGHT INTO OLD PRETORIA ROAD, PROCEED AND TURN LEFT INTO WATERMEYER ROAD, PROCEED AND TURN RIGHT INTO N4 WEST, PROCEED TO PRETORIA STREET, PROCEED AND TURN RIGHT INTO BEATRICE STREET, PROCEEDAND TURN LEFT INTO DR SALVAGE ROAD, PROCEED TO BLOED STREET, OFFLOAD AND LOAD ALL THE WAY.

RETURN ROUTE:

FROM BLOED STREET, LOAD, TURN RIGHT INTO BOOM STREET, PROCEED AND TURN RIGHT INTO PRINSLOO STREET, PROCEED AND TURN RIGHT INOT PRINSLOO STREET, PROCEED AND TURN LEFT INTO WATERMEYER ROAD, PROCEED AND TURN RIGHT INTO PRETORIA ROAD, PROCEED AND TURN LEFT INTO ALWYN STREET, PROCEED AND ENTER NELLMAPIUS TAXI RANK, OFFLOAD AND LOAD ALL THE WAY.

7.1.1.2 NELLMAPIUS MAIN TAXI RANK (Origin), BOSMAN STATION TAXI RANK (Destination) -GPTSHMATA1906(1000PN10012J00052071)FROM NELLMAPIUS TAXI RANK, LOAD, PROCEED TO ALWYN STREET, TURN LEFT INTO LESEDI STREET, PROCEED TO OLD PRETORIA ROAD, TURN LEFT INTO SIMON VERMOTEN, PROCEED AND TURN RIGHT INTO N4, PROCEED TO PRETORIUS STREET, TURN LEFT INTO PAUL KRUGER STREET,TURN RIGHT INTO SCHIDING STREET,PROCEED TO BOSMAN STATION, OFFLOAD,

RETURN BY TURNING RIGHT INTO JACOB MAREE STREET, TURN RIGHT INTO SCHOEMAN STREET, BACK INTO N4 EAST, PROCEED TURN LEFT INTO SIMON VERMOTEN, PROCEED AND TURN RIGHT INTO OLD PRETORIA ROAD, PROCEED AND ENTER NELLMAPIUS TAXI RANK, OFFLOAD AND LOAD ALL THE WAY.

7.1.1.3 NELLMAPIUS MAIN TAXI RANK (Origin), PRINSLOO TEMPORARY ALLOCATED TAXI RANK (Destination) -GPTSHMATA1905(1000PN1000LT00052070)FROM NELLMAPIUS MAIN TAXI RANK, LOAD, PROCEED TO ALWYN STREET, TURN RIGHT INTO OLD PRETORIA ROAD, PROCEED TO CHURCH STREET, PROCEED AND TUR NLEFT IJNTO PRINSLOO STREET, TURN RIGHT INTO PRETORIA STREET, PROCEED AND TURN RIGHT INTO VANDERWALT STREET, PROCEED TO BLOED TAXI RANK, OFFLOAD, PROCEED AND TURN RIGHT INTO BOOM STREET, PROCEED INTO PRINSLOO STREET, AND ENTER PRINSLOO STREET TEMPORARY RANK, OFFLOAD AND LOAD ALL THE WAY.

RETURN ROUTE:

FROM PRINSLOO STREET TEMPORARY TAXI RANK, LOAD, PROCEED AND TURN LEFT INTO CHURCH STREET,PROCEED TO OLD PRETORIA ROAD, PROCEED AND TURN LEFT INTO ALWYN STREET, AND ENTER NELLMAPIUS TAXI RANK, OFFLOAD AND LOAD ALL THE WAY.

7.1.1.3 NELLMAPIUS TAXI RANK (Origin), MARABASTAD\JERUSELEM TAXI RANK (Destination) -GPTSHMATA1904(1000PO1001IF00052069)FROM NELLMAPIUS TOWNSHIP MAIN TAXI RANK, LOAD, PROCEED TO ALWYN STREET, TURN RIGHT INTO OLD PRETORIA STREET, TURN RIGHT INTO HANS STRYDOM, TURN RIGHT INTO N4 WEST, PROCEED TO PRETORIUS STREET, PROCEED AND TURN RIGHT INTO BOSMAN STREET,PROCEED TURN LEFT INTO BLOEDSTREET, PROCEED TURN RIGHT INTO JERUSALEM STREET, PROCEED AND ENTER JERUSALEM TAXI RANK, OFFLOAD AND LOAD.

RETURN ROUTE:

FROM JERUSALEM TAXI RANK, LOAD, PROCEED TO BOOM STREET, PROCEED AND TURN RIGHTY INTO ANDRIES STREET, PROCEED AND TUR NLEFT INTO SCHOEMAN STREET, PROCEED TO N2 EAST, PROCEED, TURN HANS STRYDOM STREET, PROCEED AN D TURN LEFT INTO OLD PRETORIA ROAD, PROCEED AND TURN ALWYN STREET, PROCEED AND ENTER NELLMAPIUS TOWN, OFFLAOD AND LOAD ALL THE WAY.

7.1.1.3 DENNEBOOM/MAMELODI EAST TAXI RANK (Origin), MARABASTAD VIA GEZINA/SOUTPAN/CHAMBELIN (Destination) - GPTSHMATA1903A4(1001MY1001IF00052052)FROM MAMELODI EAST TAXI RANK, LOAD, TURN LEFT INTO TSAMAYA ROAD, TURN RIGHT INTO CROSS ROAD, PROCEED INTO LEDWABA STREET, PROCEED INTO SIBANDA STREET, TURN RIGHT INTO TSAMAYA ROAD, PASS DENNEBOOM TAXI RANK, PROCEED TO STORMVEOL ROAD, TURN LEFT INTO SOUTPAN ROAD, PROCEED TO DR SALVAGE ROAD, PROCEED STRAIGHT INTO BLOED STREET, OFFLOAD AND LOAD, PROCEED AND TURN RIGHT INTO JERUSALEM STREET, PROCEED AND ENTER MARABASTAD MAIN TAXI RANK, OFFLOAD AND LOAD.

RETURN USING SAME ROUTE

7.1.1.3 DENNEBOOM/MAMELODI EAST TAXI RANK (Origin), MARABASTAD VIA GEZINA/SOUTPAN/CHAMBELIN (Destination) - GPTSHMATA1903A3(1001MY1001IF00052051)FROM MAMELODI EAST TAXI RANK, LOAD, TURN LEFT INTO TSAMAYA ROAD, TURN RIGHT INTO CROSS ROAD, PROCEED INTO LEDWABA STREET, PROCEED

INTO SIBANDA STREET, TURN RIGHT INTO TSAMAYA ROAD, PASS DENNEBOOM TAXI RANK, PROCEED TO STORMVEOL ROAD, PROCEED TO MICHAEL BRINK STREET, TURN LEFT INTO D.F. MALAN, TURN RIGHT INTO H.F VERWOED DRIVE, PROCEED AND TURN RIGHT INTO DR SALVAGE ROAD, PROCEED TURN LEFT INTO BLOED STREET, PROCEED TURN RIGHT INTO JERUSALEM STREET, PROCEED AND ENTER JERUSALEM TAXI RANK, OFFLOAD AND LOAD ALL THE WAY.

RETURN ROUTE:

FROM JERUSALEM TAXI RANK, LOAD, PROCEED TO BOOM STREET, PROCEED AND TURN LEFT INTO DR SALVAGE STREET, PROCEED AND TURN LEFT INTO VOORTREKKER ROAD, PROCEED TURN RIGHT INTO FREDERIKA STREET, PROCEED AND TURN RIGHT INTO FRATES STREET, PROCEED AND TURN LEFT INTO MICHAEL BRINK, PROCEED TO STORMVOEL ROAD, PROCEED AND TURN RIGHT INTO MASAKHANE ROAD, PROCEED INTO TSAMAYA ROAD, TURN LEFT INTO SIBANDA STREET, TURN RIGHT INTO LEDWABA STREET, PROCEED INTO CROSS ROAD, PROCEED AND TURN LEFT INTO TSAMAYA ROAD, PROCEED AND ENTER MAMELODI EAST TAXI RANK, OFFLOAD AND ALL THE WAY.

7.1.1.3 DENNEBOOM/MAMELODI EAST TAXI RANK (Origin), MARABASTAD VIA GEZINA/SOUTPAN/CHAMBELIN (Destination) - GPTSHMATA1903A2(1001MY1001IF00052045)FROM DENNEBOOM TAXI RANK, TURN RIGHT INTO TSAMAYA ROAD, PROCEED TO STORMVOEL ROAD,PROCEED TO MICHAEL BRINK, TURN LEFT INTO CHAMBERLIAN ROAD, PROCEED TURN RIGHT INTO SOUTPAN ROAD,PROCEED TO BLOED STREET, OFFLOAD ONLY, TURN RIGHT INTO JERUSALEM STREET, PROCEED AND ENTER JERUSALEM TAXI RANK, OFFLOAD AND LOAD ALL THE WAY.

RETURN ROUTE:

FROM JERUSALEM TAXI RANK, LOAD, TURN RIGHT INTO BOOM STREET, PROCEED TO DR SALVAGE, PROCEED TO SOUTPAN ROAD, PROCEED AND TURN LEFT INTO SOUTPAN, PROCEED TO STORMVOEL, PROCEED TO MASAKHANE ROAD, PROCEED AND TURN RIGHT INTO ZASM STREET, TURN RIGHT INTO MASAKHANE STREET, PROCEED AND ENTER DENNEBOOM TAXI RANK, OFFLOAD AND LOAD ALL THE WAY

7.1.1.3 DENNEBOOM/MAMELODI EAST TAXI RANK (Origin), MARABASTAD VIA GEZINA/SOUTPAN/CHAMBELIN (Destination) - GPTSHMATA1903A1(1001MY1001IF00052044)FROM DENNEBOOM TAXI RANK, LOAD, TURN LEFT INTO TSAMAYA ROAD, PROCEED TO STORMVOEL, PROCEED AND TURN LEFT INTO SOUTPAN ROAD, PROCEED TO BLOED STREET, OFFLOAD ONLY, TURN RIGHT INTO JERUSALEM STREET, PROCEED AND ENTER JERUSALEM TAXI RANK, OFFLOAD AND LOAD ALL THE WAY.

RETURN ROUTE:

FROM JERUSALEM TAXI RANK, LOAD, TURN RIGHT INTO BOOM STREET, PROCEED TO DR SALVAGE, PROCEED TO SOUTPAN ROAD, PROCEED AND TURN LEFT INTO SOUTPAN, PROCEED INTO MICHAEL BRINK, PROCEED TO STORMVOEL, PROCEED TO MASAKHANE ROAD, PROCEED AND TURN RIGHT INTO ZASM STREET, TURN RIGHT INTO MASAKHANE STREET, PROCEED AND ENTER DENNEBOOM TAXI RANK, OFFLOAD AND LOAD ALL THE WAY.

7.1.1.3 DENNEBOOM/MAMELODI EAST TAXI RANK (Origin), MARABASTAD VIA GEZINA/SOUTPAN/CHAMBELIN (Destination) - GPTSHMATA1903(1001MY1001IF00052042)(A) FROM DENNEBOOM TAXI RANK, LOAD, TURN LEFT INTO TSAMAYA ROAD, PROCEED TO STORMVEOL ROAD, PROCEED TO MICHAEL BRINK STREET, TURN LEFT INTO D.F. MALAN, TURN RIGHT INTO H.F VERWOED DRIVE, PROCEED AND TURN RIGHT INTO DR SALVAGE ROAD, PROCEED TURN LEFT INTO BLOED STREET, PROCEED TURN RIGHT INTO JERUSALEM STREET, PROCEED AND ENTER JERUSALEM TAXI RANK, OFFLOAD AND LOAD ALL THE WAY.

RETURN ROUTE:

FROM JERUSALEM TAXI RANK, LOAD, PROCEED TO BOOM STREET, PROCEED AND TURN LEFT INTO DR SALVAGE STREET, PROCEED AND TURN LEFT INTO VOORTREKKER ROAD, PROCEED TURN RIGHT INTO FREDERIKA STREET, PROCEED AND STURN RIGHT INTO FRATES STREET, PROCED AND TURN LEFT INTO MICHAEL BRIK, PROCEED TO STORMVOEL ROAD, PROCEED AND TURN RIGHT INTO MASAKHANE ROAD, PROCEED AND TURN RIGHT INTO ZASM STREET, TURN RIGHT INTO MASAKHANE STREET, PROCEED AND ENTER DENNEBOOM TAXI RANK, OFFLOAD AND LOAD ALL THE WAY.

7.1.1.3 DENNEBOOM STATION MAIN TAXI RANK (Origin), BOSMAN STATION TAXI RANK (Destination) -GPTSHMATA1902(1001MY1001K100052041)FROM DENNEBOOM STATION MAIN TAXI RANK, LOAD, PROCEED STRAIGHT INTO MASAKHANE ROAD, PROCEED STRAIGHT INTO WATLOO ROAD, PROCEED STRAIGHT INTO WATERMEYER ROAD, PROCEED AND TURN RIGHT INTO N4 WEST, PROCEED STRAIGHT INTO PRETORIUS STREET, PROCEED AND TURN LEFT INTO GORDON ROAD, LOAD AND OFFLOAD, PROCEED AND TURN RIGHT INTO DUNCAN STREET, OFFLOAD ONLY, PROCEED AND TURN RIGHT INTO LYNWOOD ROAD, LOAD AND OFFLOAD, PROCEED AND TURN RIGHT INTO PARK STREET, OFFLOAD, PROCEED AND PASS LOFTUS STADIUM, PROCEED AND TURN LEFT INTO ANDRIES STREET OFFLOAD PROCEED AND TURN RIGHT INTO BOSMAN STATION MAIN TAXI RANK, LOAD AND OFFLOAD.

RETURN USING SAME ROUTE:

- 7.1.1.3 DENNEBOOM\MAMELODI MAIN TAXI RANK (Origin), PRETORIA CBD (Destination) -
 - GPTSHMATA1901A1(1001MY1001OL00052038)ALTERNATIVE 1.

FROM DENNEBOOM STATION MAIN TAXI RANK, PROCEED AND JOIN PRETORIUS STREET, COLBAYN, PROCEED AND TURN LEFT INTO HEMILTON ROAD, TURN RIGHT IN EASLYN STREET, PROCEED TO SUNNYSIDE, JOIN SKINNER STREET, TURN RIGHT VAN DER WALT STRET, PROCEED INTO BLOED STREET, PROCEED TO BLOED STREET MAIN TAXI RANK, OFFLOAD ONLY,

RETURN ROUTE:

FROM BLOED STREET MAIN TAXI RANK, TURN RIGHT INTO BOOM STREET, TURN RIGHT INTO PRINSLOO STREET, LOAD, PROCEED AND TURN LEFT INTO SCHOEMAN STREET, PROCEED STRAIGHT INTO N4 EAST, TURN LEFT INTO WATERMEYER STREET, PROCEED STRAIGHT INTO WATLOO ROAD, PROCEED AND TURN LEFT INTO ZASM STREET, PROCEED AND TURN RIGHT INTO MASAKHANE STREET, PROCEED AND ENTER DENNEBOOM STATION MAIN TAXI RANK. OFFLOAD AND LOAD.

7.1.1.3 DENNEBOOM STATION MAIN TAXI RANK (Origin), PRETORIA BLOED STREET MAIN TAXI RANK (Destination) -GPTSHMATA1901(1001MY10010L00052037)FROM DENNEBOOM/MAMELODI EAST TAXI RANK, LOAD, TURN LEFT INTO TSAMAYA ROAD,PROCEED TO WATLOO ROAD, TURN RIGHT INTO OLD PRETORIA ROAD, PROCEED INTO CHURCH STREET, PROCEED AND TURN LEFT INTO PRINSLOO STREET,TURN RIGHT INTO PRETORIUS STREET, TURN RIGHT INTO VANDER WALT STREET, PROCEED AND TURN RIGHT INTO BLOED STREET TAXI RANK, OFFLOAD AND LOAD. OFFLOAD AND LOAD ALL THE WAY.

RETURN ROUTE:

FROM BLOED STREET MAIN TAXI RANK, LOAD, TURN RIGHT INTO PRINSLOO STREET, PROCEED AND TURN LEFT INTO VERMELEUN STREET, PROCEED INTO CHURCH STREET, PROCEED TO OLD PRETORIA ROAD, PROCEED AND TURN LEFT INTO WATLOO ROAD, TURN INTO ZASM STREET, TURN INTO MASAKHANE ROAD, PROCEED AND ENTER DENNEBOOM/ MAMELODI EAST TAXI RANK, OFFLOAD AND LOAD ALL THE WAY.

7.1.1.4 DENNEBOOM MAMELODI MAIN TAXI RANK (Origin), CENTURION TAXI RANK (Destination) -

GPTSH(MATA)1935(1001P91001KT00170561)ALTERNATIVE: From N1 turn left into Rigel Avenue, turn right into Rigel Avenue proceed straight and turn left into Nepture street proceed and turn left into Orion street and turn right into Muskejaad street proceed turn right into Cliff street proceed into Skilpal street proceed and turn left into Elephant street proceed and turn left into Cliff street.

Proceed and off rand into Delmas Road turn right into Hans strydom proceed and join M10 Sunderland Ridge turn left into Kruger Avenue turn right into Hofmeyer turn left into Botha Avenue proceed and turn right into M19 Cantonment Road.

Proceed and join Rabie proceed and turn left into Jean Avenue proceed and turn right into Hendrick Verwoed Avenue. Proceed and turn left into Embarkment road proceed and turn right into Gordon Hood and turn left into Heuwel Avenue proceed and turn right into Mike Crawford street proceed into Centurion taxi rank. RETURN ROUTE FROM CENTURION TO MAMELODI

Nellmapius to John Voster.

From Centurion main taxi rank proceed and turn right into South street proceed and turn right into Heuwel street proceed and turn left into John Voster proceed and turn left into Nellmapius road proceed straight pass R21 proceed and turn left into Delmas Road proceed and turn right into N1 north proceed and join N4 proceed and turn left into Water Meyer proceed and join Watloo Road proceed and turn right into Tsamaya Road, proceed and turn right into Denneboom main taxi rank.

- 7.1.1.4 MAMELODI EAST TEMPORARY ALLOCATED TAXI RANK (Origin), ROSSLYN MAIN TAXI RANK (Destination) -GPTSH(MATA)1931A1(10024D1001Q600170903)From Mamelodi East informal Taxi Rank join Baviaan Road proceed and turn left into Zambezi/ cullinan Road proceed, drop and load at Baviaanspoort, kameeldrift, Zambezi Shopping mall, kolonade, Sinoville proceed and turn right into Lavender road, turn left into Onderstepoort, proceed and pass Akasia proceed and join Brits Road proceed and join Rosslyn road proceed and turn left into Rosslyn Shopping Centre proceed and turn left into Rosslyn Taxi Rank drop and load all the way.
- 7.1.1.4 DENNEBOOM/MAMELODI EAST TAXI RANK (Origin), Cullinan (Oak Ave & R513) (Destination) -GPTSH(MATA)1930(1001QA1000Q210120460)FROM DENNEBOOM/ MAMELODI EAST TAXI RANK LOAD, TURN RIGHT INTO TSAMAYA ROAD, PROCEED AND TURN LEFT INTO BAVIAAN ROAD, PROCEED AND RIGHT INTO CULLINAN ROAD, PROCEED STRAIGHT INTO CULLINAN SHOPPING CENTRE DROP OFF AND LOAD, AND RETURN BACK SAME ROUTE TO DENNEBOOM /MAMELODI EAST TAXI RANK.
- 7.1.1.4 DENNEBOOM STATION MAIN TAXI RANK (Origin), DENNILTON MAIN TAXI RANK* (Destination) -GPSTH(MATA)1933 (1001MY10020G00170533)FROM DENNEBOOM/ MAMELODI EAST TAXI RANK LOAD, TURN RIGHT INTO TSAMAYA ROAD, PROCEED AND TURN LEFT INTO BAVIAAN ROAD, PROCEED STRAIGHT AND JOIN MOLOTO, PROCEED AND PASS MOLOTO VILLAGE, PROCEED AND TURN LEFT INTO KWAMHLANGA TAXI RANK, OFF LOAD AND RETURN BACK TO MOLOTO ROAD, PROCEED AND TURN RIGHT INTO

DENNILTON ROAD, PROCEED AND OFFF LOAD AT MOTHETSI SHOPPING CENTER, PHILADELPHIA HOSPITAL, TURN RIGHT INTO VERINA ROAD, TURN LEFT INTO DENNILTON TAXI RANK, OFFLOAD AND LOAD.

RETURN BACK SAME ROUTE TO DENNEBOOM /MAMELODI EAST TAXI RANK.

7.1.1.4 DENNEBOOM\MAMELODI MAIN TAXI RANK (Origin), DE LA REY (Lyttleton Manor) (Destination) -

GPTSH(MATA)1938(1001P91372YD00170574)ALTERNATIVE

From Denneboom – Simon Ver Mooten turn left proceed – drop and load on corner Hans Strydom (M10) and R104 (Bronkhorstpruit) proceed straight drop and load into Mooiplaas A.H. proceed into Pienaarspoort A.H. area drop and load proceed and turn right on R515 (R25) Kempton park.

Proceed into Bapsfontein A.H. Road. Proceed drop & load in Donkerhoek A.H. area proceed drop/load in Boschkop A.H. area proceed drop/load in Kanana informal settlement area.

Proceed and turn left into R25 drop/load on Rietfontein A.H. area proceed drop/load in Dorstfontein A.H. area proceed drop/load in Vaalbank A.H. area. Proceed and turn left into Dela Ray street proceed turn right into Lamhan street informal taxi rank.

Return the same route drop off and load all the way.

RETURN ROUTE

From Onbekend informal taxi rank proceed straight on R25 Bronkhorstpruit Road proceed and pass corner M6 and R25 informal taxi rank proceed on R25 north and turn left into R515 (R25) proceed and turn left into R104 proceed and turn right into Hans Strydom proceed into Mamelodi East taxi rank drop off and load all the way.

7.1.1.4 Silverton (Old Pretoria Rd) (Origin), Silverton (Old Pretoria Rd) (Destination) -

GPTSH(MATA)1937(1000PH1000PH00170570)FROM SILVERTON RAILWAY STATION TO AROUND SILVERTON AREA

From Silverton station on Moreleta street towards west proceed straight turn left into Cresswell street proceed turn right into Pretoria Road proceed straight turn left into Cussonia street proceed straight turn left into Onida street proceed join Fakkel street proceed straight turn left into Moreleta street to Silverton station load and off load. Drop off and load all the way.

B. From Silverton station on Moreleta street toward west into Dykor street proceed straight turn left into Pretoria street proceed and turn right into Fakkel street proceed and turn left into President street proceed straight turn left into Van wyk street proceed straight turn left into Jansmyn street proceed and turn right into Fountain street proceed turn left into Moreleta street. Proceed up to Silverton station informal taxi rank, drop off and load all the way.

7.1.1.4 Silverton (Old Pretoria Rd) (Origin), EASTLYN PLAZA MAIN TAXI RANK (Destination) -

GPTSH(MATA)1936(1000PH1001TZ00170565)From Silverton station on Moreleta street proceed straight towards west turn right into Dykor street proceed straight, turn left into Stormvoel street proceed straight turn right into Malgas road and turn left into East Lynn taxi rank. Drop off and load all the way.

B. From Silverton station on Moreleta street towards west proceed straight turn right into Cresswell street proceed turn left into koedoespoort street proceed straight into Baviaanspoort road and turn left into Malgas street and turn left into East Lynn taxi tank. Drop off and load all the way.

7.1.1.4 DENNEBOOM/MAMELODI EAST TAXI RANK (Origin), SOSHANGUVE (SOSHANGUVE) (Destination) -GPTSH(MATA)1936A(1001QA1000MW00170899)From Denneboom Taxi Rank in Mamelodi via Stormvoel Road into N1 High way join to Bakwena Platinum Road- join Mabopane High Way (R80) – join Commissioner Street- proceed and turn right into Buitekant Street – proceed and turn left into Rietgat Taxi Rank and back to Mamelodi using the same route off loading only.

From Rietgat Taxi rank in Soshanguve- turn right into Buitekant Street- proceed into Commissioner Street – join Mabopane High Way (R80) join Bakwena Platinum Road join N1 High Way into Stormvoel Road turn right into Denneboom Taxi rank off loading only and return back to Soshanguve using the same route. ALTERNATIVE ROUTE

From Denneboom Taxi Rank in Mamelodi turn left into Stormvoel road, proceed with Stormvoel road, turn right into N1 Pietersburg High Way proceed and turn left into Walmanstal R163 road proceed and turn right into Hammanskraal R101 road, turn right into Rooival R101 road proceed and turn right into Soutpans M35 road, proceed and turn left into Soshanguve road and turn right into Commissioner road proceed and turn right into Buitekant Street proceed and turn left into Rietgat Taxi Rank in Soshanguve and return using the same route(back to denneboom taxi rank) in Mamelodi.

- 7.1.1.4 DENNEBOOM STATION MAIN TAXI RANK (Origin), Gapamadi (Greater Groblersdal Rural) (Destination) -GPSTH(MATA)1934 (1001MY52096L10170534)DENNEBOOM /MAMELODI EAST TAXI RANK. GA-GAPANE MAIN TAXI RANK FROM DENNEBOOM/MAMELODI EAST TAXI RANK, LOAD, TURN LEFT INTO TSAMAYA ROAD, PROCEED STRAIGHT AND JOIN STORMVOEL ROAD, TURN RIGHT INTO N1 NORTH, OFFRAMP INTO TZANEEN ROAD, PROCEED AND PASS PIETERSBURG, TURN RIGHT INTO SOLOMON DALE ROAD, PROCEED AND PASS MOEKETSI RAILWAY STATION, JOIN DUIWELKLOOF ROAD, TURN LEFT INTO MODJADJI DRIVE, TURN LEFT INTO GA-KGAPANE MAIN TAXI RANK. OFF-LOAD AND LOAD. RETURN BACK SAME ROUTE TO DENNEBOOM /MAMELODI EAST TAXI RANK.
- 7.1.1.4 DENNEBOOM STATION MAIN TAXI RANK (Origin), NELLMAPIUS\EXT1,2,3,4 (Destination) -GPTSHMATA1916(1001MY1001PO00052312)FROM DENNEBOOM STATION MAIN TAXI RANK .TURN LEFT INTO MASAKHANE ROAD,JOIN SIMON VERMOOTEN ROAD,DROP OFF AND LOAD,TURN LEFT INTO PRETORIA ROAD,TURN LEFT INTO LOV DRIVE AVENUE INTO NELLMAPIUS. DROP OFF AND LOAD.

RETURN BACK THE SAME ROUTES.

- 7.2.) Current List of Routes
- 7.2.1.) Minibus taxi-type service
- 7.2.1.1. DENNEBOOM/MAMELODI EAST TAXI RANK (Origin), Cullinan (Oak Ave & R513) (Destination) -GPTSH(MATA)1930(1001QA1000Q210120460)FROM DENNEBOOM/ MAMELODI EAST TAXI RANK LOAD, TURN RIGHT INTO TSAMAYA ROAD, PROCEED AND TURN LEFT INTO BAVIAAN ROAD, PROCEED AND RIGHT INTO CULLINAN ROAD, PROCEED STRAIGHT INTO CULLINAN SHOPPING CENTRE DROP OFF AND LOAD, AND RETURN BACK SAME ROUTE TO DENNEBOOM /MAMELODI EAST TAXI RANK.
- 7.2.1.2. NELLMAPIUS MAIN TAXI RANK (Origin), PRETORIA BLOED STREET MAIN TAXI RANK (Destination) -GPTSHMATA1907A1(1000PN10010L00052073)FROM NELLMIPIUS TAXI RANK, LOAD, PROCEED ALWYN STREET, TURN RIGHT INTO OLD PRETORIA ROAD, PROCEED TRURN RIGHT INTO SILVERTON OAKLAND ROAD, PROCEED TO STORMVOEL ROAD, PROCEED TO MICHAEL BRINK ROAD, PROCEED AND TURN LEFT INTO H.F. VERWOED DRIVE, PROCEED AND TURN RIGHT INTO DOCTOR SAVAGE ROAD, PROCEDD TO BLOED STREET RANK OFFLOAD AND LOAD ALL THE WAY.

RETURN ROUTE:

FROM BLOED STREET TAXI RANK, TURN RIGHT INTO BOOM STREET, PROCEED TO DR SALVAGE ROAD, TURN LEFT INOT VOORTREKKER ROAD, PROCEED TURN RIGHT INTO FREDERIKA STREET, PROCEED AND TURN RIGHT INTO FRATES DRIVE, TURN LEFT INTO MICHAEL BRINK STREET, PROCEED TO STORMVOEL ROAD, PROCEED AND TURN RIGHT INTO SILVERTON AUCKLAND ROAD, PROCEED AND TURN RIGHT INTO PRETORIA ROAD, PROCEED AND TURN LEFT INTO ALWYN ROAD, PROCEED AND ENTER NELLMAPIUS TAXI RANK, OFFLOAD AND LOAD ALL THE WAY.

7.2.1.3. DENNEBOOM/MAMELODI EAST TAXI RANK (Origin), WATERKLOOF VIA LYNWOOD ROAD (BROOKLYN SHOPPING CENTRE) (Destination) - GPTSHMATA1918(1001MY1205O400052098)FROM DENNEBOOM/MAMELODI EAST TAXI RANK LOAD, PROCEED INTO MASAKHANE ROAD, PROCEED AND JOIN WATLOO ROAD, PROCEED AND JOIN WATER MEYER ROAD DROP OFF AND LOAD, PROCEED AND JOIN LYNBURG STREET DROP OFF AND LOAD, PROCEED AND TURN LEFT INTO GLENWOOD ROAD DROP OFF AND LOAD, TURN RIGHT INTO LYNWOOD ROAD DROP OFF AND LOAD, PROCEED STRAIGHT AND TURN LEFT INTO DUNCAN ROAD DROP OFF AND LOAD, TURN LEFT INTO CROWN STREET DROP OFF AND LOAD, PROCEED AND TURN RIGHT INTO BROOKLYN SHOPPING CENTRE DROP OFF AND LOAD.

RETURN BACK THE SAME ROUTE, DROP OFF AND LOAD.

7.2.1.4. DENNEBOOM STATION MAIN TAXI RANK (Origin), PHASE 5\RDP\LUSAKA\EXT11\EXT 5 TEMPORARY ALLOACTED TAXI RANK (Destination) - GPTSHMATA1911(1001MY1205RN00052079)FROM DENNEBOOM STATION MAIN TAXI RANK .TURN RIGHT INTO TSAMAYA ROAD PROCEED AND TURN RIGHT INTO SHILOBANE STREET DROP OFF AND LOAD,PROCEED TURN LEFT INTO HANS STRYDOM ROAD,PROCEED AND TURN RIGHT INTO HECTOR PIETERSON DRIVE DROP OFF AND LOAD.

RETURN BACK USING THE SAME ROUTES.

- 7.2.1.5. DENNEBOOM STATION MAIN TAXI RANK (Origin), MAHUBE\EXT10\EXT17 TEMPORARY ALLOCATED TAXI RANK (Destination) - GPTSHMATA1912(1001MY1000NP00052081)FROM DENNEBOOM STATION MAIN TAXI RANK .TURN RIGHT INTO TSAMAYA ROAD PROCEED AND TURN RIGHT INTO MALULEKE STREET, JOIN HANS STRYDOM,TURN LEFT IN TSAMAYA ROAD PROCEED AND TURN LEFT INTO DENNEBOOM STATION MAIN TAXI RANK.
- 7.2.1.6. DENNEBOOM STATION MAIN TAXI RANK (Origin), SANDS\MASEKO TEMPORARY ALLOCATED TAXI RANK (Destination) - GPTSHMATA1913(1001MY138EEQ00052086)FROM DENNEBOOM STATION MAIN TAXI RANK .TURN RIGHT INTO TSAMAYA ROAD PROCEED AND TURN LEFT INTO DR REBEIRO DRIVE, TURN RIGHT INTO SHABANGU STREET, AND PROCEED PASS MASEKO SHOPPING CENTRE, PROCEED AND JOIN TSOMO STREET, TURN LEFT INTO SIBANDA STREET, DROP OFF AND LOAD PROCEED TO WATERKLOOF STREET.THEN JOIN TSAMAYA ROAD, DROP OFF AND LOAD, THE PROCEED TO DENNEBOOM STATION MAIN TAXI RANK,

RETURN BACK USING THE SAME ROUTES.

7.2.1.7. DENNEBOOM/MAMELODI EAST TAXI RANK (Origin), ERASMUS KLOOF TAXI RANK (Destination) -GPTSHMATA1919(1001MY10011Q00052099)FROM DENNEBOOM/MAMELODI EAST TAXI RANK LOAD, PROCEED INTO MASAKHANE ROAD, TURN LEFT INTO SIMON VER MOOTEN ROAD DROP OFF AND LOAD, PROCEED STRAIGHT AND TURN LEFT INTO LYNWOOD ROAD DROP OFF AND LOAD, TURN RIGHT INTO HANS STRYDOM ROAD DROP OFF AND LOAD, PROCEED AND TURN LEFT INTO DELFY STREET DROP OFF AND LOAD, PROCEED AND TURN RIGHT INTO RUBEN STEIN ROAD DROP OFF AND LOAD, PROCEED STRAIGHT INTO ROAD DROP OFF AND LOAD, OFF AND LOAD, PROCEED STRAIGHT INTO RUBEN STEIN ROAD DROP OFF AND LOAD, PROCEED STRAIGHT INTO ROAD DROP OFF AND TURN RIGHT INTO RUBEN STEIN ROAD DROP OFF AND LOAD, PROCEED STRAIGHT INTO ROAD DROP OFF AND TURN RIGHT INTO RUBEN STEIN ROAD DROP OFF AND LOAD, PROCEED STRAIGHT INTO ROAD DROP OFF AND TURN RIGHT INTO RUBEN STEIN ROAD DROP OFF AND LOAD, PROCEED STRAIGHT INTO ROAD DROP OFF AND TURN RIGHT INTO RUBEN STEIN ROAD DROP OFF AND LOAD, PROCEED STRAIGHT INTO

RETURN BACK THE SAME ROUTE, AND DROPPING OFF AND LOAD.

7.2.1.8. DENNEBOOM/MAMELODI EAST TAXI RANK (Origin), BROOKLYN TAXI RANK (Destination) -GPTSHMATA1925(1001MY1000L300052119)FROM DENNEBOOM/MAMELODI EAST TAXI RANK LOAD, PROCEED AND JOIN MASAKHANE ROAD, PROCEED AND JOIN SIMON VER MOOTEN ROAD DROP OFF AND LOAD, PROCEED AND TURN RIGHT INTO N4, TO PRETORIA, PROCEED AND TURN LEFT INTO GORDON ROAD DROP OFF AND LOAD, PROCEED AND JOIN DUNCAN ROAD DROP OFF AND LOAD, PROCEED UPTO BROOKLYN SHOPPING CENTRE TAXI RANK DROP OFF AND LOAD.

RETURN ROUTE:

FROM BROOKLYN SHOPPING CENTRE TAXI RANK LOAD, PROCEED INTO DUNCAN STREET, PROCEED AND TURN RIGHT INTO LYNWOOD ROAD DROP OFF AND LOAD, PROCEED AND TURN LEFT INTO LYNBURN ROAD DROP OFF AND LOAD, PROCEED TURN RIGHT INTO WATER MEYER STREET DROP OFF AND LOAD, PROCEED AND JOIN WATLOO ROAD, TURN LEFT INTO ZASM ROAD, PROCEED STRAIGHT INTO DENNEBOOM/MAMELODI EAST TAXI RANK.

7.2.1.9. DENNEBOOM/MAMELODI EAST TAXI RANK (Origin), CENTURION TAXI RANK (Destination) -GPTSHMATA1926(1001MY1001KT00052120)FROM DENNEBOOM/MAMELODI EAST MAIN TAXI RANK, LOAD, PROCEED INTO MASAKHANE ROAD, PROCEED INTO WATLOO ROAD, PROCEED INTO WATERMEYER ROAD, PROCEED AND TURN RIGHT INTO N4 WEST, PROCEED ANDD TURN LEFT INTO N1 SOUTH, PROCEED AND OFFRAMP LEFT INTO JOHN VOSTER DRIVE, PROCEED AND TURN RIGHT INTO LENCHEN AVENUE, TURN LEFT INTO SOUTH STREET, TURN LEFT INTO CENTURION MAIN TAXI RANK, OFFLOAD AND LOAD.

RETURN TRIP.

FROM CENTURION MAIN TAXI RANK, LOAD, TURN RIGHT INTO SOUTH STREET, PROCEED AND TURN RIGHT INTO HEUEEL STREET, PROCEED AND TURN LEFT INTO JOHN VOSTER DRIVE, PROCEED AND TURN LEFT INTO N1 NORTH, PROCEED AND TURN LEFT INTO N4 EAST, PROCEED AND TURN LEFT INTO WATERMEYER ROAD, PROCEED AINTO WATLOO ROAD, TURN LEFT INTO ZASM STREET, PROCEED AND TURN RIGHT INTO MASAKHANE ROAD, PROCEED AND ENTER DENNEBOOM STATION MAIN TAXI RANK, OFFLOAD AND LOAD,

7.2.1.1 DENNEBOOM/MAMELODI EAST TAXI RANK (Origin), MIDRAND/ALEXANDRA/SANDTON CITY (Destination) -GPTSHMATA1927(1001MY1001KO10052121)FROM DENNEBOOM/MAMELODI EAST MAIN TAXI RANK, LÓAD, PROCEED INTO MASAKHANE ROAD, PROCEED INTO WATLOO ROAD, PROCEED STRAIGHT INTO WATERMEYER ROAD, PROCEED AND TURN RIGHT INTO N4 WEST, PROCEED AND TURN LEFT N1 SOUTH, PROCEED AND PASS CENTURION, PROCEED TURN LEFT INTO OLD JOHANNESBURG ROAD, PROCEED AND TURN RIGHT INTO BRAKFONTEIN ROAD, PROCEED AND TURN LEFT INTO OLD JOHANNESBURG ROAD PROCEED AND TURN RIGHT INTO R562 WEST, TURN LEFT INTO NOORDWYK LEYER ROAD, PLROCEED AND TURN LEFT INTO VODACOM BOULEVARD, OFFLOAD ONLY, TURN BACK INTO BOULEVARD ROAD, PROCEED AND TURN LEFT INTO NOORDWYK LEYER ROAD, PROCEED AND TURN LEFT INTO NEW ROAD AVENUE, PROCEED AND TURN RIGHT INTO OLD PRETORIA MAIN ROAD, PROCEED AND TURN LEFT INTO SUID STREET, PROCEED INTO MIDRAND TAXI RANK, OFFLOAD ONLY, TURN RIGHT INTO SUID STREET, TURN LEFT INTO OLD PRETORIA MAIN ROAD, PROCEED AND TURN RIGHT INTO ALLENDALE ROAD, TURN LEFT MI SOUTH, PROCEED AND OFFRAMP LEFT INTO WOODMEAD ROAD, PROCEED AND TURN LEFT INTO WOODMEAD DRIVE, PROCEED AND TURN RIGHT INTO PRETORIA MAIN ROAD, PROCEED AND TURN LEFT INTO WATT AVENUE, PROCEED AND TURN LEFT INTO THIRD AVENUE, PROCEED INTO ALEXANDER MAIN TAXI RANK, OFFLOAD ONLY, PROCEED AND TURN RIGHT INTO THIRD AVENUE, PROCEED AND TURN LEFT INTO OLD PRETORIA MAIN ROAD, PROCEED AND TURN RIGHT INTO M85 (ARTRIGHT DRIVE), PROCEED AND TURN LEFT INTO KATHERINE AVENUE, TURN RIGHT SANDTON CITY MAIN TAXI RANK, OFFLOAD AND LOAD.

RETURN BACK USING SAME ROUTE.

7.2.1.1 DENNEBOOM/MAMELODI EAST TAXI RANK (Origin), HAMMANSKRAAL/KOPANONG MAIN TAXI RANK (Destination) - GPTSHMATA1928(1001MY1001N100052122)FROM DENNEBOOM STATION MAIN TAXI RANK, LOAD, TURN LEFT INTO TSAMAYA ROAD, PROCEED STRAIGHT INTO STORMVOEL STREET, PROCEED AND TURN RIGHT INTO N1 NORTH, PROCEED TURN LEFT AT WALLMANSTHAL OFF RAMP, TURN RIGHT INTO R101 NORTH, PROCEED AND CROSS DOUGLAS ROAD, PROCEED AND TURN LEFT INTO HAMMANSKRAAL/KOPANONG

MAIN TAXI RANK.

FROM HAMMANSKRAAL KOPANONG MAIN TAXI RANK, LOAD, TURN RIGHT INTO HERMAN STREET, TURN RIGHT INTO R101, TURN LEFT TOWARDS WALLMANSTHAL ROAD, PROCEED AND TURN RIGHT INTO N1 SOUTH, PROCEED AND TURN LEFT INTO STORMVOEL/MAMELODI OFF RAMP, PROCEED AND TURN LEFT STORMVOEL ROAD, PROCEED AND TURN RIGHT INTO MASAKHANE ROAD, TURN RIGHT INTO ZASM STREET, PROCEE INTO DENNEBOOM MAIN TAXI RANK. OFFLOAD AND LOAD

7.2.1.1 DENNEBOOM STATION MAIN TAXI RANK (Origin), EKANGALA TEMPORARY ALLOCATED TAXI RANK (Destination) - GPTSHMATA1929(1001MY1201D410052123)FROM DENNEBOOM STATION LOAD, TURN RIGHT INTO TSAMAYA ROAD, PROCEED AND TURN LEFT INTO BAVIAAN ROAD,PROCEED AND RIGHT INTO CULLINAN ROAD, PROCEED AND PASS CULLINAN SHOPPING CENTRE, PROCEED AND TURN LEFT INTO BRONKORSPRUIT ROAD, PROCEED AND TURN RIGHT INTO EKANGALA TAXI RANK, OFFLOAD AND LOAD.

RETURN SAME ROUTE

7.2.1.1 DENNEBOOM/MAMELODI EAST TAXI RANK (Origin), WONDERBOOM STATION/WONDERPARK/ROSSLYN (Destination) - GPTSHMATA1931(1001MY1000N800052124)FROM DENNEBOOM/MAMELODI EAST TAXI RANK LOAD, INTO TSAMAYA ROAD PROCEED AND JOIN STORMVOEL PROCEED TURN RIGHT INTO N1 TO PIETERSBURG PROCEED TURN LEFT INTO ZAMBESI DRIVE PROCEED PASS KOLONADE, SINOVILLE PROCEED AND TURN RIGHT INTO LAVENDER ROAD, TURN LEFT INTO ONDERSTEPOORT ROAD TURN LEFT INTO M1 TO PRETORIA PROCEED UPTO WONDERBOOM STATION DROP OFF AND LOAD, TURN RIGHT INTO RACHEL DE BEER STREET PROCEED PASS THERESA PARK DROP OFF, PROCEED ON RACHEL DE BEER, PROCEED AND JOIN BRITS ROAD, CROSS OVER (R80) MABOPANE HIGHWAY TURN RIGHT INTO HEINRICH AVENUE TURN RIGHT INTO WONDERPARK SHOPPING CENTRE DROP OFF AND LOAD, FROM WONDERPARK SHOPPING CENTRE TURN LEFT INTO HEINRICH AVENUE TURN LEFT INTO BRITS ROAD PROCEED AND TURN LEFT INTO R80 MABOPANE HIGHWAY PROCEED UNTIL AT ROSSLYN OFF RAMP TURN LEFT INTO BRITS ROAD PROCEED AND JOIN ROSSLYN ROAD INTO ROSSLYN SHOPPING CENTRE DROP OFF AND LOAD,

RETURN BACK SAME ROUTE TO WONDERBOOM STATION, TURN RIGHT INTO ONDERSTEPOORT ROAD PROCEED AND TURN RIGHT INTO LAVENDER ROAD PROCEED AND TURN LEFT INTO ZAMBESI ROAD PROCEED, PASS SINOVILLE, PASS KOLONADE PROCEED AND TURN RIGHT INTO N1 SOUTH PROCEED AND TURN LEFT INTO STORNVOEL / MAMELODI OFF RAMP PROCEED AND TURN LEFT STORMVOEL ROAD TURN RIGHT INTO MASAKHANE ROAD TURN RIGHT INTO ZASM STREET, TURN RIGHT INTO DENNEBOOM STATION DROP OFF.

7.2.1.1 DENNEBOOM/MAMELODI EAST TAXI RANK (Origin), WONDERBOOM STATION/WONDERPARK/ROSSLYN (Destination) - GPTSHMATA1931A1(1001MY1000N900052125)FROM DENNEBOOM/MAMELODI EAST TAXI RANK LOAD, INTO TSAMAYA ROAD PROCEED AND JOIN STORMVOEL PROCEED TURN RIGHT INTO N1 TO PIETERSBURG PROCEED TURN LEFT INTO ZAMBESI DRIVE PROCEED PASS KOLONADE, SINOVILLE PROCEED AND TURN RIGHT INTO LAVENDER ROAD, TURN LEFT INTO ONDERSTEPOORT, PROCEED AND PASS AKASIA, PROCEED AND JOIN BRITS ROAD PROCEED AND JOIN ROSSELYN ROAD, PROCEED STRAIGHT INTO ROSSLYN TAXI RANK DROP OFF AND LOAD.

RETURN BACK THE SAME ROUTE. DROP OFF AND LOAD.

7.2.1.1 DENNEBOOM/MAMELODI EAST TAXI RANK (Origin), TEMBISA OAKMOOR TAXI RANK (Destination) -GPTSHMATA1932(1001MY1001MK10052126)FROM DENNEBOOM/MAMELODI EAST TAXI RANK LOAD, PROCEED AND JOIN MASAKHANE ROAD, PROCEED AND JOIN WATLOO ROAD, PROCEED AND JOIN WATER MEYER ROAD, TURN RIGHT INTO N4 WEST, PROCEED AND TURN LEFT INTO N1 SOUTH, PROCEED TURN LEFT INTO JAN SMUTS OFF RAMP (R21) PROCEED AND TURN LEFT INTO OLIFANTSFONTEIN OFF RAMP, TURN RIGHT OLD KEMPTON PARK ROAD DROP OFF, PROCEED STRAIGHT AND TURN LEFT INTO OLD KEMPTON PARK DROP OFF ROAD, TURN RIGHT INTO TEMBISA SOUTH ROAD DROP OFF, PROCEED AND TURN LEFT INTO BRIAN MAZIBUKO STREET DROP OFF, PROCEED STRAIGHT INTO TEMBISA OAKMOOR TAXI RANK DROP OFF AND LOAD.

RETURN BACK THE SAME ROUTE.

7.2.1.1 DENNEBOOM/MAMELODI EAST TAXI RANK (Origin), TEMBISA OAKMOOR TAXI RANK (Destination) -GPTSHMATA1932A1(1001MY1001MK10052127)FROM DENNEBOOM/MAMELODI EAST TAXI RANK LOAD, PROCEED AND JOIN MASAKHANE ROAD, PROCEED AND JOIN WATLOO ROAD, PROCEED AND JOIN WATER MEYER ROAD, TURN RIGHT INTO N4 WEST, PROCEED AND TURN LEFT INTO N1 SOUTH, PROCEED TURN LEFT INTO BOTHA AVENUE, DROP OFF AT IRENE STATION, PROCEED AND JOIN IRENE ROAD, PROCEED STRAIGHT UNTIL AT OLIFANTS FONTEIN ROAD DROP OFF, PROCEED AND PASS TEMBISA HOSPITAL DROP OFF,

PROCEED AND JOIN BRIAN MAZIBUKO STREET, PROCEED STRAIGHT INTO TEMBISA OAKMOOR TAXI RANK DROP OFF AND LOAD.

RETURN BACK THE SAME ROUTE.

- 7.2.1.1 DENNEBOOM STATION MAIN TAXI RANK (Origin), LION BRIDGE\MOTIMALENYORA\EXT 4 TEMPORARY ALLOCATED TAXI RANK (Destination) - GPTSHMATA1910(1001MY1001MY00052076)FROM DENNEBOOM STATION MAIN TAXI RANK .TURN RIGHT INTO TSAMAYA ROAD PROCEED AND TURN RIGHT INTO PHIRI STREET PROCEED TURN LEFT INTO HINTER LAND DRIVE PROCEED AND TURN LEFT INTO BROADWAY DRIVE ,PROCEED AND JOIN PHATUDI STREET,PROCEED TURN LEFT INTO TSAMAYA ROAD ,PROCEED NAD TURN LEFT INTO THE DENNEBOOM MAIN TAXI RANK.DROP OFF AND LOAD.
- 7.2.1.1 DENNEBOOM STATION MAIN TAXI RANK (Origin), SHELL GARAGE\PHOMOLONG\EXT 6 TEMPORARY ALLOCATED TAXI RANK (Destination) - GPTSHMATA1909(1001MY1000GX00052075)FROM DENNEBOOM STATION MAIN TAXI RANK, LOAD, TURN RIGHT INTO TSAMAYA ROAD PROCEED AND TURN RIGHT INTO HINTER LAND DRIVE PROCEED AND PASS HANS STRYDOM ROAD, DROP OFF AND LOAD,PROCEED AND CHANGE INTO MOHWELERENG STREET PROCEED UP TO HANS STRYDOM ROAD DROP OFF AND LOAD.

RETURN1:

FROM MAHWELERENG TURN LEFT INTO HANS STRYDOM ROAD, PROCEED TURN RIGHT INTO HINTER LAND DRIVE, PROCEED TURN LEFT INTO TSAMAYA ROAD PROCEED TURN LEFT INTO DENNEBOOM MAIN TAXI RANK, DROP OFF AND LOAD.

7.2.1.1 DENNEBOOM STATION MAIN TAXI RANK (Origin), BUFFERZONE/IKAGENG/PHOMOLONG/MAMELODI EXTENSION 6 TEMPORARY ALLOCATED TAXI RANK (Destination) -GPTSHMATA1908(1001MY1000GX00052074)FROM DENNEBOOM STATION MAIN TAXI RANK, LOAD, TURN RIGHT INTO TSAMAYA ROAD PROCEED INTO SERAPENG STREET, PASS MAMELODI DAY HOSPITAL PROCEED, TURN LEFT INTO MOTIMALENYORA STREET, DROP OFF AND LOAD,PROCEED AND TURN RIGHT INTO POLOMETSI STREET, DROP OFF AND LOAD,TURN RIGHT INTO MOLOKOLOKO STREET DROP OFF AND LOAD,PROCEED TURN RIGHT INTO HINTER LAND DRIVE,PROCEED AND PASS HANS STRYDOM ROAD, DROP OFF AND LOAD,PROCEED AND CHANGE INTO MOHWELERENG STREET PROCEED UP TO HANS STRYDOM ROAD DROP OFF AND LOAD.

RETURN BACK USING THE SAME ROUTES LOAD.

7.2.1.2 DENNEBOOM\MAMELODI MAIN TAXI RANK (Origin), PRETORIA CBD (Destination) -GPTSHMATA1901A1(1001MY1001OL00052038)ALTERNATIVE 1. FROM DENNEBOOM STATION MAIN TAXI RANK, PROCEED AND JOIN PRETORIUS STREET, COLBAYN, PROCEED AND TURN LEFT INTO HEMILTON ROAD, TURN RIGHT IN EASLYN STREET, PROCEED TO SUNNYSIDE, JOIN SKINNER STREET, TURN RIGHT VAN DER WALT STRET, PROCEED INTO BLOED STREET, PROCEED TO BLOED STREET MAIN TAXI RANK, OFFLOAD ONLY,

RETURN ROUTE:

FROM BLOED STREET MAIN TAXI RANK, TURN RIGHT INTO BOOM STREET, TURN RIGHT INTO PRINSLOO STREET, LOAD, PROCEED AND TURN LEFT INTO SCHOEMAN STREET, PROCEED STRAIGHT INTO N4 EAST, TURN LEFT INTO WATERMEYER STREET, PROCEED STRAIGHT INTO WATLOO ROAD, PROCEED AND TURN LEFT INTO ZASM STREET, PROCEED AND TURN RIGHT INTO MASAKHANE STREET, PROCEED AND ENTER DENNEBOOM STATION MAIN TAXI RANK. OFFLOAD AND LOAD.

7.2.1.2 DENNEBOOM STATION MAIN TAXI RANK (Origin), BOSMAN STATION TAXI RANK (Destination) -GPTSHMATA1902(1001MY1001K100052041)FROM DENNEBOOM STATION MAIN TAXI RANK, LOAD, PROCEED STRAIGHT INTO MASAKHANE ROAD, PROCEED STRAIGHT INTO WATLOO ROAD, PROCEED STRAIGHT INTO WATERMEYER ROAD, PROCEED AND TURN RIGHT INTO N4 WEST, PROCEED STRAIGHT INTO PRETORIUS STREET, PROCEED AND TURN LEFT INTO GORDON ROAD, LOAD AND OFFLOAD, PROCEED AND TURN RIGHT INTO DUNCAN STREET, OFFLOAD ONLY, PROCEED AND TURN RIGHT INTO LYNWOOD ROAD, LOAD AND OFFLOAD, PROCEED AND TURN RIGHT INTO PARK STREET, OFFLOAD, PROCEED AND PASS LOFTUS STADIUM, PROCEED AND TURN LEFT INTO ANDRIES STREET OFFLOAD PROCEED AND TURN RIGHT INTO BOSMAN STATION MAIN TAXI RANK, LOAD AND OFFLOAD.

RETURN USING SAME ROUTE:

7.2.1.2 DENNEBOOM/MAMELODI EAST TAXI RANK (Origin), SILVERLAKE TEMORARY ALLOCATED TAXI RANK (Destination) - GPTSHMATA1920(1001MY1000MM00052112)FROM DENNEBOOM/MAMELODI EAST TAXI RANK LOAD, PROCEED AND JOIN MASAKHANE ROAD, PROCEED AND JOIN SIMON VER MOOTEN ROAD DROP OFF AND LOAD, PROCEED AND TURN LEFT INTO LYNWOOD ROAD DROP OFF AND LOAD, PROCEED AND PASS HANSDRIJDOM ROAD, PROCEED STRAIGHT INTO SILVERLAKE TEMPORARY ALLOCATED TAXI RANK DROP OFF AND LOAD.

RETURN

FROM SILVERLAKE TEMPORARY ALLOCATED TAXI RANK LOAD, PROCEED AND JOIN LYNWOOD ROAD, PROCEED STRAIGHT AND TURN RIGHT INTO SIMON VER MOOTEN ROAD DROP OFF AND LOAD, PROCEED AND JOIN ZASAM STREET DROP OFF AND LOAD, PROCEED AND TURN RIGHT INTO MASAKHANE ROAD, PROCEED INTO DENNEBOOM/MAMELODI EAST TAXI RANK.

7.2.1.2 DENNEBOOM/MAMELODI EAST TAXI RANK (Origin), SILVERLAKE TEMORARY ALLOCATED TAXI RANK (Destination) - GPTSHMATA1920A1(1001MY1000MM00052113)FROM DENNEBOOM/MAMELODI EAST TAXI RANK LOAD, PROCEED INTO MASAKHANE ROAD, PROCEED AND JOIN SIMON VER MOOTEN ROAD DROP OFF AND LOAD, PROCEED AND TURN LEFT INTO OLD PRETORIA ROAD DROP OFF AND LOAD, PROCEED AND TURN RIGHT INTO LIBERTAS ROAD DROP OFF AND LOAD, PROCEED AND TURN LEFT INTO STELLENBERG ROAD DROP OFF AND LOAD, PROCEED AND PASS HANSDRIJDOM ROAD, PROCEED INTO TRADE CENTRE DROP OFF AND LOAD.

RETURN BACK THE SAME ROUTE, DROP OFF AND LOAD.

7.2.1.2 DENNEBOOM/MAMELODI EAST TAXI RANK (Origin), CONSTANTIA PARK TEMPORARY ALLOCATED TAXI RANK (Destination) - GPTSHMATA1921(1001MY1205OE00052114)FROM DENNEBOOM/MAMELODI EAST TAXI RANK LOAD, PROCEED AND JOIN MASAKHANE ROAD, PROCEED AND JOIN SIMON VER MOOTEN ROAD DROP OFF AND LOAD, PROCEED AND TURN RIGHT INTO LYNWOOD ROAD DROP OFF AND LOAD, PROCEED AND TURN LEFT INTO GENERAL LOUIS BOTHA AVENUE DROP OFF AND LOAD, PROCEED STRAIGHT AND TURN LEFT INTO ATTER BURY ROAD DROP OFF AND LOAD, PROCEED TURN RIGHT INTO JAQUELINE STREET DROP OFF AND LOAD, PROCEED TURN LEFT INTO SERENE STREET DROP OFF AND LOAD, PROCEED AND TURN LEFT INTO SERENE STREET DROP OFF AND LOAD, PROCEED AND TURN LEFT INTO SERENE STREET DROP OFF AND LOAD, PROCEED AND TURN LEFT INTO SERENE STREET DROP OFF AND LOAD, PROCEED AND TURN LEFT INTO ISIE SMUTS STREET DROP OFF AND LOAD, PROCEED AND TURN LEFT INTO DUVERNOY STREET DROP OFF AND LOAD, PROCEED STRAIGHT INTO CONSTANTIA PARK TEMPORARY ALLOCATED TAXI RANK DROP OFF AND LOAD.

RETURN BACK THE SAME ROUTE, DROP OFF AND LOAD.

7.2.1.2 DENNEBOOM STATION MAIN TAXI RANK (Origin), NELLMAPIUS\EXT1,2,3,4 (Destination) -GPTSHMATA1916(1001MY1001PO00052312)FROM DENNEBOOM STATION MAIN TAXI RANK .TURN LEFT INTO MASAKHANE ROAD,JOIN SIMON VERMOOTEN ROAD,DROP OFF AND LOAD,TURN LEFT INTO PRETORIA ROAD,TURN LEFT INTO LOV DRIVE AVENUE INTO NELLMAPIUS. DROP OFF AND LOAD.

RETURN BACK THE SAME ROUTES.

7.2.1.2 DENNEBOOM/MAMELODI EAST TAXI RANK (Origin), WATERKLOOF VIA HYPERAMA (INFORMALTAXI RANK) (Destination) - GPTSHMATA1917(1001MY1205O400052097)FROM DENNEBOOM/MAMELODI EAST TAXI RANK LOAD, PROCEED INTO MASAKHANE ROAD, DROP OFF AND LOAD PROCEED AND JOIN WATLOO ROAD, DROP OFF AND LOAD, PROCEED AND JOIN WATER MEYER STREET, DROP OFF AND LOAD, TURN LEFT INTO GLENWOOD ROAD, DROP OFF AND LOAD PROCEED AND TURN RIGHT INTO INGERSOL ROAD DROP OFF AND LOAD, PROCEED AND JOIN LOIS AVENUE DROP OFF AND LOAD, PROCEED STRAIGHT AND TURN RIGHT INTO HYPERAMA SHOPPING CENTRE DROP OFF AND LOAD.

RETURN BACK THE SAME ROUTE TO DENNEBOOM/ MAMELODI EAST TAXI RANK DROP OFF AND LOAD.

7.2.1.2 DENNEBOOM STATION MAIN TAXI RANK (Origin), PRETORIA BLOED STREET MAIN TAXI RANK (Destination) -GPTSHMATA1901(1001MY10010L00052037)FROM DENNEBOOM/MAMELODI EAST TAXI RANK, LOAD, TURN LEFT INTO TSAMAYA ROAD,PROCEED TO WATLOO ROAD, TURN RIGHT INTO OLD PRETORIA ROAD, PROCEED INTO CHURCH STREET, PROCEED AND TURN LEFT INTO PRINSLOO STREET,TURN RIGHT INTO PRETORIUS STREET, TURN RIGHT INTO VANDER WALT STREET, PROCEED AND TURN RIGHT INTO BLOED STREET TAXI RANK, OFFLOAD AND LOAD. OFFLOAD AND LOAD ALL THE WAY.

RETURN ROUTE:

FROM BLOED STREET MAIN TAXI RANK, LOAD, TURN RIGHT INTO PRINSLOO STREET, PROCEED AND TURN LEFT INTO VERMELEUN STREET, PROCEED INTO CHURCH STREET, PROCEED TO OLD PRETORIA ROAD, PROCEED AND TURN LEFT INTO WATLOO ROAD, TURN INTO ZASM STREET, TURN INTO MASAKHANE ROAD, PROCEED AND ENTER DENNEBOOM/ MAMELODI EAST TAXI RANK, OFFLOAD AND LOAD ALL THE WAY.

7.2.1.2 DENNEBOOM STATION MAIN TAXI RANK (Origin), NEW ROAD\B3 TEMPORARY ALLOCATED TAXI RANK (Destination) - GPTSHMATA1915(1001MY13743Y00052095)FROM DENNEBOOM STATION MAIN TAXI RANK LOAD, TURN LEFT INTO TSAMAYA ROAD ,TURN RIGHT INTO MAKHUBELA STREET, DROP OFF AND LOAD,TURN LEFT

INTO SHABANGU STREET, DROP OFF AND LOAD, TURN RIGHT INTO SIBANDA STREET, DROP OFF AND LOAD, PROCEED AND TURN RIGHT INTO MASEHLE STREET, DROP OFF AND LOAD, TURN RIGHT INTO KUBONE STREET, DROP OFF AND LOAD,

RETURN

FROM KUBONE STREET, PROCEED INTO MAKHUBELA STREET, DROP OFF AND LOAD, PROCEED AND TURN LEFT INTO TSAMAYA ROAD, DROP OFF AND LOAD, TURN RIGHT INTO DENNEBOOM STATION MAIN TAXI RANK.DROP OFF AND LOAD.

7.2.1.2 DENNEBOOM STATION MAIN TAXI RANK (Origin), SANDS\KUBONE TEMPORARY ALLOCATED TAXI RANK (Destination) - GPTSHMATA1914(1001MY138AP600052094)FROM DENNEBOOM STATION MAIN TAXI RANK .TURN LEFT INTO TSAMAYA ROAD ,TURN RIGHT INTO MAKHUBELA STREET,DROP OFF AND LOAD ,JOIN KUBONE STREET,PROCEED INTO H.M PITJE STREET,TURN LEFT INTO TSOMO STREET DROP OFF AND LOAD,PROCEED TO BALEBOGENG CENTRE,DROP OFF AND LOAD.

RETURN BACK USING THE SAME ROUTES.

7.2.1.3 DENNEBOOM/MAMELODI EAST TAXI RANK (Origin), MARABASTAD VIA GEZINA/SOUTPAN/CHAMBELIN (Destination) - GPTSHMATA1903(1001MY1001IF00052042)(A)

FROM DENNEBOOM TAXI RANK, LOAD, TURN LEFT INTO TSAMAYA ROAD, PROCEED TO STORMVEOL ROAD, PROCEED TO MICHAEL BRINK STREET, TURN LEFT INTO D.F. MALAN, TURN RIGHT INTO H.F VERWOED DRIVE, PROCEED AND TURN RIGHT INTO DR SALVAGE ROAD, PROCEED TURN LEFT INTO BLOED STREET, PROCEED TURN RIGHT INTO JERUSALEM STREET, PROCEED AND ENTER JERUSALEM TAXI RANK, OFFLOAD AND LOAD ALL THE WAY.

RETURN ROUTE:

FROM JERUSALEM TAXI RANK, LOAD, PROCEED TO BOOM STREET, PROCEED AND TURN LEFT INTO DR SALVAGE STREET, PROCEED AND TURN LEFT INTO VOORTREKKER ROAD, PROCEED TURN RIGHT INTO FREDERIKA STREET, PROCEED AND STURN RIGHT INTO FRATES STREET, PROCED AND TURN LEFT INTO MICHAEL BRIK, PROCEED TO STORMVOEL ROAD, PROCEED AND TURN RIGHT INTO MASAKHANE ROAD, PROCEED AND TURN RIGHT INTO ZASM STREET, TURN RIGHT INTO MASAKHANE STREET, PROCEED AND ENTER DENNEBOOM TAXI RANK, OFFLOAD AND LOAD ALL THE WAY.

7.2.1.3 DENNEBOOM/MAMELODI EAST TAXI RANK (Origin), MARABASTAD VIA GEZINA/SOUTPAN/CHAMBELIN (Destination) - GPTSHMATA1903A1(1001MY1001IF00052044)FROM DENNEBOOM TAXI RANK, LOAD, TURN LEFT INTO TSAMAYA ROAD, PROCEED TO STORMVOEL, PROCEED AND TURN LEFT INTO SOUTPAN ROAD, PROCEED TO BLOED STREET, OFFLOAD ONLY, TURN RIGHT INTO JERUSALEM STREET, PROCEED AND ENTER JERUSALEM TAXI RANK, OFFLOAD AND LOAD ALL THE WAY.

RETURN ROUTE:

FROM JERUSALEM TAXI RANK, LOAD, TURN RIGHT INTO BOOM STREET, PROCEED TO DR SALVAGE, PROCEED TO SOUTPAN ROAD, PROCEED AND TURN LEFT INTO SOUTPAN, PROCEED INTO MICHAEL BRINK, PROCEED TO STORMVOEL, PROCEED TO MASAKHANE ROAD, PROCEED AND TURN RIGHT INTO ZASM STREET, TURN RIGHT INTO MASAKHANE STREET, PROCEED AND ENTER DENNEBOOM TAXI RANK, OFFLOAD AND LOAD ALL THE WAY.

7.2.1.3 DENNEBOOM/MAMELODI EAST TAXI RANK (Origin), MARABASTAD VIA GEZINA/SOUTPAN/CHAMBELIN (Destination) - GPTSHMATA1903A2(1001MY1001IF00052045)FROM DENNEBOOM TAXI RANK, TURN RIGHT INTO TSAMAYA ROAD, PROCEED TO STORMVOEL ROAD,PROCEED TO MICHAEL BRINK, TURN LEFT INTO CHAMBERLIAN ROAD, PROCEED TURN RIGHT INTO SOUTPAN ROAD,PROCEED TO BLOED STREET, OFFLOAD ONLY, TURN RIGHT INTO JERUSALEM STREET, PROCEED AND ENTER JERUSALEM TAXI RANK, OFFLOAD AND LOAD ALL THE WAY.

RETURN ROUTE:

FROM JERUSALEM TAXI RANK, LOAD, TURN RIGHT INTO BOOM STREET, PROCEED TO DR SALVAGE, PROCEED TO SOUTPAN ROAD, PROCEED AND TURN LEFT INTO SOUTPAN, PROCEED TO STORMVOEL, PROCEED TO MASAKHANE ROAD, PROCEED AND TURN RIGHT INTO ZASM STREET, TURN RIGHT INTO MASAKHANE STREET, PROCEED AND ENTER DENNEBOOM TAXI RANK, OFFLOAD AND LOAD ALL THE WAY

7.2.1.3 DENNEBOOM/MAMELODI EAST TAXI RANK (Origin), MARABASTAD VIA GEZINA/SOUTPAN/CHAMBELIN (Destination) - GPTSHMATA1903A3(1001MY1001IF00052051)FROM MAMELODI EAST TAXI RANK, LOAD, TURN LEFT INTO TSAMAYA ROAD, TURN RIGHT INTO CROSS ROAD, PROCEED INTO LEDWABA STREET, PROCEED INTO SIBANDA STREET, TURN RIGHT INTO TSAMAYA ROAD, PASS DENNEBOOM TAXI RANK, PROCEED TO STORMVEOL ROAD, PROCEED TO MICHAEL BRINK STREET, TURN LEFT INTO D.F. MALAN, TURN RIGHT INTO H.F VERWOED DRIVE, PROCEED AND TURN RIGHT INTO DR SALVAGE ROAD, PROCEED TURN LEFT INTO BLOED STREET, PROCEED TURN RIGHT INTO JERUSALEM STREET, PROCEED AND ENTER JERUSALEM TAXI RANK, OFFLOAD AND LOAD ALL THE WAY.

RETURN ROUTE:

FROM JERUSALEM TAXI RANK, LOAD, PROCEED TO BOOM STREET, PROCEED AND TURN LEFT INTO DR SALVAGE STREET, PROCEED AND TURN LEFT INTO VOORTREKKER ROAD, PROCEED TURN RIGHT INTO FREDERIKA STREET, PROCEED AND TURN RIGHT INTO FRATES STREET, PROCEED AND TURN LEFT INTO MICHAEL BRINK, PROCEED TO STORMVOEL ROAD, PROCEED AND TURN RIGHT INTO MASAKHANE ROAD, PROCEED INTO TSAMAYA ROAD, TURN LEFT INTO SIBANDA STREET, TURN RIGHT INTO LEDWABA STREET, PROCEED INTO CROSS ROAD, PROCEED AND TURN LEFT INTO TSAMAYA ROAD, PROCEED AND ENTER MAMELODI EAST TAXI RANK, OFFLOAD AND ALL THE WAY.

7.2.1.3 DENNEBOOM/MAMELODI EAST TAXI RANK (Origin), MARABASTAD VIA GEZINA/SOUTPAN/CHAMBELIN (Destination) - GPTSHMATA1903A4(1001MY1001IF00052052)FROM MAMELODI EAST TAXI RANK, LOAD, TURN LEFT INTO TSAMAYA ROAD, TURN RIGHT INTO CROSS ROAD, PROCEED INTO LEDWABA STREET, PROCEED INTO SIBANDA STREET, TURN RIGHT INTO TSAMAYA ROAD, PASS DENNEBOOM TAXI RANK, PROCEED TO STORMVEOL ROAD, TURN LEFT INTO SOUTPAN ROAD, PROCEED TO DR SALVAGE ROAD, PROCEED STRAIGHT INTO BLOED STREET, OFFLOAD AND LOAD, PROCEED AND TURN RIGHT INTO JERUSALEM STREET, PROCEED AND ENTER MARABASTAD MAIN TAXI RANK, OFFLOAD AND LOAD.

RETURN USING SAME ROUTE

7.2.1.3 NELLMAPIUS TAXI RANK (Origin), MARABASTAD\JERUSELEM TAXI RANK (Destination) -GPTSHMATA1904(1000PO1001IF00052069)FROM NELLMAPIUS TOWNSHIP MAIN TAXI RANK, LOAD, PROCEED TO ALWYN STREET, TURN RIGHT INTO OLD PRETORIA STREET, TURN RIGHT INTO HANS STRYDOM, TURN RIGHT INTO N4 WEST, PROCEED TO PRETORIUS STREET, PROCEED AND TURN RIGHT INTO BOSMAN STREET, PROCEED TURN LEFT INTO BLOEDSTREET, PROCEED TURN RIGHT INTO JERUSALEM STREET, PROCEED AND ENTER JERUSALEM TAXI RANK, OFFLOAD AND LOAD.

RETURN ROUTE:

FROM JERUSALEM TAXI RANK, LOAD, PROCEED TO BOOM STREET, PROCEED AND TURN RIGHTY INTO ANDRIES STREET, PROCEED AND TUR NLEFT INTO SCHOEMAN STREET, PROCEED TO N2 EAST, PROCEED, TURN HANS STRYDOM STREET, PROCEED AN D TURN LEFT INTO OLD PRETORIA ROAD, PROCEED AND TURN ALWYN STREET, PROCEED AND ENTER NELLMAPIUS TOWN, OFFLAOD AND LOAD ALL THE WAY.

7.2.1.3 NELLMAPIUS MAIN TAXI RANK (Origin), PRINSLOO TEMPORARY ALLOCATED TAXI RANK (Destination) -GPTSHMATA1905(1000PN1000LT00052070)FROM NELLMAPIUS MAIN TAXI RANK, LOAD, PROCEED TO ALWYN STREET, TURN RIGHT INTO OLD PRETORIA ROAD, PROCEED TO CHURCH STREET, PROCEED AND TUR NLEFT IJNTO PRINSLOO STREET, TURN RIGHT INTO PRETORIA STREET, PROCEED AND TURN RIGHT INTO VANDERWALT STREET, PROCEED TO BLOED TAXI RANK, OFFLOAD, PROCEED AND TURN RIGHT INTO BOOM STREET, PROCEED INTO PRINSLOO STREET, AND ENTER PRINSLOO STREET TEMPORARY RANK, OFFLOAD AND LOAD ALL THE WAY.

RETURN ROUTE:

FROM PRINSLOO STREET TEMPORARY TAXI RANK, LOAD, PROCEED AND TURN LEFT INTO CHURCH STREET,PROCEED TO OLD PRETORIA ROAD, PROCEED AND TURN LEFT INTO ALWYN STREET, AND ENTER NELLMAPIUS TAXI RANK, OFFLOAD AND LOAD ALL THE WAY.

7.2.1.3 NELLMAPIUS MAIN TAXI RANK (Origin), BOSMAN STATION TAXI RANK (Destination) -GPTSHMATA1906(1000PN10012J00052071)FROM NELLMAPIUS TAXI RANK, LOAD, PROCEED TO ALWYN STREET, TURN LEFT INTO LESEDI STREET, PROCEED TO OLD PRETORIA ROAD, TURN LEFT INTO SIMON VERMOTEN, PROCEED AND TURN RIGHT INTO N4, PROCEED TO PRETORIUS STREET, TURN LEFT INTO PAUL KRUGER STREET,TURN RIGHT INTO SCHIDING STREET,PROCEED TO BOSMAN STATION, OFFLOAD,

RETURN BY TURNING RIGHT INTO JACOB MAREE STREET, TURN RIGHT INTO SCHOEMAN STREET, BACK INTO N4 EAST, PROCEED TURN LEFT INTO SIMON VERMOTEN, PROCEED AND TURN RIGHT INTO OLD PRETORIA ROAD, PROCEED AND ENTER NELLMAPIUS TAXI RANK, OFFLOAD AND LOAD ALL THE WAY.

7.2.1.3 NELLMAPIUS MAIN TAXI RANK (Origin), PRETORIA BLOED STREET MAIN TAXI RANK (Destination) -GPTSHMATA1907(1000PN10010L00052072)FROM NELLMIPIUS TAXI RANK, LOAD, PROCEED INTO ALWYN STREET, TURN RIGHT INTO OLD PRETORIA ROAD, PROCEED AND TURN LEFT INTO WATERMEYER ROAD, PROCEED AND TURN RIGHT INTO N4 WEST, PROCEED TO PRETORIA STREET, PROCEED AND TURN RIGHT INTO BEATRICE STREET, PROCEEDAND TURN LEFT INTO DR SALVAGE ROAD, PROCEED TO BLOED STREET,

OFFLOAD AND LOAD ALL THE WAY.

RETURN ROUTE:

FROM BLOED STREET, LOAD, TURN RIGHT INTO BOOM STREET, PROCEED AND TURN RIGHT INTO PRINSLOO STREET, PROCEED AND TURN RIGHT INOT PRINSLOO STREET, PROCEED AND TURN LEFT INTO WATERMEYER ROAD, PROCEED AND TURN RIGHT INTO PRETORIA ROAD, PROCEED AND TURN LEFT INTO ALWYN STREET, PROCEED AND ENTER NELLMAPIUS TAXI RANK, OFFLOAD AND LOAD ALL THE WAY.

7.2.1.3 DENNEBOOM/MAMELODI EAST TAXI RANK (Origin), ELARDUSPARK VIA MORELETA PARK TEMPORARY ALLOCATED TAXI RANK (Destination) - GPTSHMATA1922(1001MY1205MT00052115)FROM DENNEBOOM/MAMELODI EAST TAXI RANK LOAD, PROCEED AND JOIN MASAKHANE ROAD, PROCEED AND JOIN WATLOO ROAD, PROCEED AND JOIN WATER MEYER STREET DROP OFF AND LOAD, PROCEED AND TURN RIGHT INTO CUSSONIA STREET DROP OFF AND LOAD, PROCEED AND TURN LEFT INTO MEIRING NAUDE STREET DROP OFF AND LOAD, PROCEED AND CROSS LYNWOOD ROAD, PROCEED STRAIGHT INTO N1 SOUTH, PROCEED STRIAGHT AND TURN LEFT INTO DELMAS OFF RAMP, TURN RIGHT INTO ELARDUS PARK SHOPPING CENTRE DROP OFF AND LOAD.

RETURN BACK THE SAME ROUTE, DROP OFF AND LOAD.

7.2.1.4 DENNEBOOM/MAMELODI EAST TAXI RANK (Origin), WOODLOANDS/MORELETA EAST TEMPORARY ALLOCATED TAXI RANK (Destination) - GPTSHMATA1923(1001MY1205MW00052116)FROM DENNEBOOM/MAMELODI EAST TAXI RANK LOAD, PROCEED AND JOIN MASAKHANE ROAD, TURN LEFT INTO SIMON VER MOOTEN ROAD DROP OFF AND LOAD, PROCEED AND TURN LEFT INTO OLD PRETORIA ROAD DROP OFF AND LOAD, PROCEED TURN RIGHT INTO LIBERTAS ROAD DROP OFF AND LOAD, PROCEED TURN LEFT INTO STELLENBERG AVENUE DROP OFF AND LOAD, PROCEED AND TURN RIGHT INTO HANS STRYDOM ROAD DROP OFF AND LOAD, PROCEED AND TURN LEFT INTO OLYMPUS DRIVE DROP OFF AND LOAD, PROCEED AND JOIN DEVILLE BOIS MARVIL DRIVE DROP OFF AND LOAD, PROCEED AND PASS WOOD LANDS BOULEVARD AND GOLF COURT DROP OFF AND LOAD, PROCEED STRAIGHT UPTO OLIVEWOOD CENTRE DROP OFF AND LOAD, PROCEED STRAIGHT UPTO ELARDUS PARK SHOPPING CENTRE DROP OFF AND LOAD.

RETURN BACK THE SAME ROUTE, DROP OFF AND LOAD.

7.2.1.4 DENNEBOOM/MAMELODI EAST TAXI RANK (Origin), ONBEKEND/WELBEKEND TEMPORARY ALLOCATED TAXI RANK (Destination) - GPTSHMATA1924(1001MY1205UD00052118)FROM DENNEBOOM/MAMELODI EAST TAXI RANK LOAD, PROCEED AND JOIN MASAKHANE ROAD, PROCEED AND JOIN SIMON VER MOOTEN ROAD DROP OFF AND LOAD, PROCEED AND TURN LEFT INTO LYWOOD ROAD DROP OFF AND LOAD, PROCEED AND TURN RIGHT INTO HANS STRYDOM ROAD DROP OFF AND LOAD, PROCEED AND TURN LEFT INTO GARSFONTEIN ROAD DROP OFF AND LOAD, PROCEED AND PASS PRETORIA EAST HOSPITAL DROP OFF AND LOAD, PASS WOODLANDS BOULEVARD, MOOIKLOOF, RIETFONTIEN, GROOTFONTEIN, TIERPOORT, PROCEED AND TURN LEFT INTO R25 TO BRONKHORSPRUIT, PROCEED AND TURN LEFT INTO M6(LYNWOOD ROAD) DROP OFF AND LOAD.

RETURN BACK THE SAME ROUTE, DROP OFF AND LOAD.

- 1) AOGPGP0114838 2) BM Mahlangu 7305215456084
- 4) LGPGP0133968 Transfer of OL

- 3) 101 STEGMAN STREET, EASTLYNNE, TSHWANE, 0186 Mamelodi Local Long Distance Taxi Association
 5) 1 x 15 (Seating)
- Gazette Number: GPGTSHW 651 (15 Apr 2014)

- 6)
- 7.1.) Proposed List of Routes
- 7.1.1.) Minibus taxi-type service
- 7.1.1.1. DENNEBOOM STATION MAIN TAXI RANK (Origin), MAMELODI DENNEBOOM TAXI RANK (Destination) -GPTSH(MALLDTA)2005(1001MY1001KB00056751)FROM DENNEBOOM TAXI RANK TURN RIGHT INTO TSAMAYA ROAD, PROCEED AND TURN RIGHT INTO SHILOVANE STREET, PROCEED AND TURN LEFT INTO HANS STRYDOM STREET, PROCEED AND TURN RIGHT INTO HECTOR PETERSON, PROCEED AND PASS PHASE 5 SECTION, PROCEED TO SECTION 11, OFFLOAD AND LOAD, PROCEED TO SECTION EXTENTION 22, OFFLOAD AND LOAD AFTER TRAFFIC CIRCLE MAKE A U-TURN INTO HECTOR PETERSON AND RETURN USING THE SAME ROUTE.
- 7.1.1.2. DENNEBOOM STATION MAIN TAXI RANK (Origin), MAMELODI DENNEBOOM TAXI RANK (Destination) -GPTSH(MALLDTA)2004(1001MY1001KB00056750)FROM DENNEBOOM TAXI RANK, LOAD AND TURN RIGHT INTO TSAMAYA ROAD, OFFLOAD AND LOAD, PROCEED TO MAHUBE VALLEY, TURN RIGHT INTO BOKAMOSO ROAD, OFFLOAD AND LOAD, PROCEED AND TURN RIGHT INTO HECTOR PETERSON STREET, OFFLOAD AND LOAD, PROCEED AND TURN LEFT INTO TSAMAYA ROAD, OFFLOADN AND LOAD ALONG THE WAY, AND TURN LEFT INTO DENNEBOOM TAXI RANK, OFFLOAD AND LOAD.

RETURN USING SAME ROUTE

7.1.1.3. DENNEBOOM STATION MAIN TAXI RANK (Origin), MAMELODI DENNEBOOM TAXI RANK (Destination) -GPTSH(MALLDTA)2003(1001MY1001KB00056749)FROM DENNEBOOM TAXI RANK LOAD AND PROCEED AND TURN RIGHT INTO TSAMAYA, PROCEED AND TURN RIGHT INTO BUFFERZONE SECTION, OFFLOAD AND LOAD, PROCEED TO IKAGENG SECTION, OFFLOAD AND LOAD, PROCEED TO EXTENTION 6, OFFLOAD AND LOAD ALL THE WAY, PROCEED TO EXTENTION 5, OFFLOAD AND LOAD.

RETURN ROUTE, FROM EXTENTION 5 TO DENNEBOOOM, FROM EXTENTION FIVE LOAD, RETURN USING THE SAME ROUTE, LOADING AND OFFLOADNG ALL THE WAY.

- 7.1.1.4. DENNEBOOM STATION MAIN TAXI RANK (Origin), Pretorius & Van Der Waldt (Pretorius & Van Der Waldt) (Destination) - GPTSH(MALLDTA)2002(1001MY1000L800056748)FROM DENNEBOOM STATION MAIN TAXI RANK, LOAD, TURN LEFT INTO MASAKHANE ROAD, PROCEED STRAIGHT INTO WATLOO ROAD, TURN RIGHT INTO PRETORIA STREET, PROCEED TO SILVERTON, OFFLOAD AND LOAD, PROCEED STRAIGHT INTO CHURCH STREET, OFFLOAD AND LOAD, PROCEED AND TURN RIGHT INTO VAN DER WALT STREET, OFFLOAD AND LOAD.
 - RETURN ROUTE:

FROM PRETORIA VAN DER WALT STREET INFORMAL TAXI, LOAD, TURN RIGHT INTO BOOM STREET, TURN RIGHT INTO PRINSLOO STREET, PROCEED AND TURN LEFT INTO CHURCH STREET,... PROCEED USING THE SAME ROUTE BACK TO DENNEBOOM STATION MAIN TAXI RANK.

7.1.1.5. DENNEBOOM STATION MAIN TAXI RANK (Origin), BELLE OMBRE MAIN TAXI RANK (Destination) -GPTSH(MALLDTA)2001.A1(1001MY1001R900056746)FROM DENNEBOOM STATION MAIN TAXI RANK, LOAD, TURN LEFT INTO TSAMAYA ROAD, PROCEED INTO STORMVOEL ROAD, PROCEED TO WATLOO STATION, OFFLOAD AND LOAD, PROCEED TO EERSTERUS STATION, OFFLOAD AND LOAD, PROCEED TO EASTLY SHOPPING CENTER, OFFLOAD AND LOAD, PROCEED AND TURN LEFT INTO C.R. SWART AVENUE, PROCEED INTO MICHEAL BRINK STREET, PROCEED TO VILLERIA, DROP OFF AN DLOAD, PROCEED TO GEZINA, DROP OFF AND LOAD, PROCEED AND TURN LEFT INTO HF VERWOERD 9TH AVENUE, DROP OFF AND LOAD, TURN RIGHT INTO DOCTOR SAVAGE ROAD, PROCEED TO HF VERWOERD HOSPITAL, DROP OFF AND LOAD, PROCEED AND TURN RIGHT INTO BLOED STREET, PROCEED TO PRINSLOO TAXI RANK, OFFLOA, PROCEED AND TURN RIGHT INTO JERUSALEM STREET, PROCEED AND TURN RIGHT INTO BOOM STREET, OFFLOAD, PROCEED TO MARABASTAD/BELLE OMBRE MAIN TAXI RANK, OFFLOAD AND LOAD,

RETURN ROUTE:

FROM MARABASTAD/BELLE OMBRE MAIN TAXI RANK, LOAD, TURN LEFT INTO BOOM STREET, TURN LEFT INTO VOORTEKKER ROAD, PROCEED AND TURN RIGHT INTO FREDERIKA STREET, OFFLOAD AND LOAD, TURN RIGHT INTO FRATES STRET, PROCEED AND TURN LEFT INTO MICHAEL BRINK STREET, OFFLOAD AND LOAD,... CONTINUE USING SAME ROUTE AS TAKEN WHEN COMING TO BELLE OMBRE, ALL THE WAY BACK TO DENNEBOOM STATIO MAIN TAXI RANK.

7.1.1.6. DENNEBOOM STATION MAIN TAXI RANK (Origin), BELLE OMBRE MAIN TAXI RANK (Destination) -GPTSH(MALLDTA)2001(1001MY1001R900056743)FROM DENNEBOOM STATION MAIN TAXI RANK, LOAD, TURN LEFT INTO TSAMAYA ROAD, PROCEED INTO STORMVOEL ROAD, PROCEED TO WATLOO STATION, OFFLOAD AND LOAD, PROCEED TO EERSTERUS STATION, OFFLOAD AND LOAD, PROCEED TO EASTLY SHOPPING CENTER, OFFLOAD AND LOAD, PROCEED AND TURN LEFT INTO C.R SWART AVENUE, PROCEED TO KILNER PARK SHOPPING CENTER, OFFLOAD AND LOAD, PROCEED AND TURN RIGHT INTO SOUTPANSBERG ROAD, OFFLOAD AND LOAD, PROCEED TO QUEENSWOOD SHOPPING CENTER, OFFLOAD AND LOAD, PROCEED TO RIETEN DALE OLD AGE HOSPITAL, OFFLOAD AND LOAD, PROCEED STRAIGHT INTO DOCTOR SAVAGE ROAD, TURN RIGHT INTO BLOED STREET, OFFLOAD AND LOAD, PROCEED TO BLOED STREET TAXI RANK, OFFLOAD, PROCEED AND TURN RIGHT INTO JERUSALEM STREET, OFFLOAD, TURN RIGHT INTO BOOM STREET, OFFLOAD, PROCEED TO MARABASTAD/BELLE OMBRE MAIN TAXI RANK, OFFLOAD AND LOAD, RETURN BACK USING THE SAME ROUTE.

- 1) AOGPGP0114834 2) TD MAHLASE 8409305772084
- 4) LGPGP0163933 Transfer of OL
- 6)

- Mamelodi Local Long Distance Taxi Association 5) 1 x 15 (Seating)
 - Gazette Number: GPGTSHW 651 (15 Apr 2014)

3) 33785 EXT 6, MAMELODI EAST, PRETORIA, 0152

- 7.1.) Proposed List of Routes
- 7.1.1.) Minibus taxi-type service
- 7.1.1.1. DENNEBOOM STATION MAIN TAXI RANK (Origin), BRONKHORSPRUIT MAIN TAXI RANK (Destination) -GPTSH(MALLDTA)2010.INP(1001MY10020800056761)FROM DENNEBOOM STATION MAIN TAXI RANK, LOAD, TURN LEFT INTO MASAKHANE ROAD, PROCEED STRAIGHT INTO WATLOO ROAD, TURN LEFT INTO CHURCH STREET, PROCEED SILVERTON, PROCEED INTO PRETORIA STREET, LOAD, PROCEED AND TURN LEFT INTO KRUGER STREET, PROCEED AND TURN RIGHT INTO BRONKHOSPRUIT MAIN TAXI RANK, OFFLAOD AND LOAD,

RETURN USING THE SAME ROUTE.

- 7.1.1.2. DENNEBOOM STATION MAIN TAXI RANK (Origin), Monsterloos (Greater Groblersdal Rural) (Destination) -GPTSH(MALLDTA)2011(1001MY520B5S10170127)FROM DENNEBOOM TAXI RANK VIA TSAMAYA ROAD, TURN LEFT AT HANS STRYDJOM ROAD, PROCEED AND JOIN R573 ROAD, TURN RIGHT AT MOLOTO ROAD, PROCEED STRAIGHT PAST KWAMHLANGA, TURN RIGHT AT MOTETI ROAD PAST PHILADELPHIA HOSPITAL. TURN LEFT AT R25 ROAD, PROCEED RIGHT AT R33 ROAD AND PROCEED PAST GROBLERSOAL THROUGH JAN VAN RIEBECK STREET, TURN LEFT AT MOTETEMA ROAD, PROCEED PAST MOTETEMA, PROCEED PAST TAFELKOP, TURN RIGHT AT R759 ROAD PROCEED AND GET INTO MONSERLUS TAXI RANK, OFFLOAD AND LOAD RETURN BACK TO DENNEBOOM TAXI RANK USING THE SAME ROUTE.
- 7.1.1.3. MAMELODI DENNEBOOM TAXI RANK (Origin), Akasia (Northern Pretoria) (Destination) -GPTSH(MALLDTA)2012(1001KB1201GG00170129)MAMELODI TO WONDERPARK FROM MAMELODI EAST TAXI RANK(MAHUBE) TURN RIGHT INTO HANS STRYDJOM, TURN LEFT INTO BAVIAANSPOORT WEG, PROCEED INTO ZAMBESI DRIVE, PROCEED PASS KOLONADE SHOPPING COMPLEX OFFLOADING, PROCEED PASS SINOVILLE. OFFLOAD AND PROCEED PASS WONDERBOOM STATION, OFFLOAD AND TURN LEFT INTO GERITZ MARITZ STREET, PROCEED AND TURN LEFT INTO BRITS ROAD, PROCEED AND TURN RIGHT INTO WONDERPARK SHOPPING CENTRE. OFFLOAD AND LOAD, RETURN BACK TO MAMELODI EAST (MAHUBE) TAXI RANK USING THE SAME ROUTE.
- 7.1.1.4. DENNEBOOM STATION MAIN TAXI RANK (Origin), BELLE OMBRE MAIN TAXI RANK (Destination) -GPTSH(MALLDTA)2001(1001MY1001R900056743)FROM DENNEBOOM STATION MAIN TAXI RANK, LOAD, TURN LEFT INTO TSAMAYA ROAD, PROCEED INTO STORMVOEL ROAD, PROCEED TO WATLOO STATION, OFFLOAD AND LOAD, PROCEED TO EERSTERUS STATION, OFFLOAD AND LOAD, PROCEED TO EASTLY SHOPPING CENTER, OFFLOAD AND LOAD, PROCEED AND TURN LEFT INTO C.R SWART AVENUE, PROCEED TO KILNER PARK SHOPPING CENTER, OFFLOAD AND LOAD, PROCEED AND TURN RIGHT INTO SOUTPANSBERG ROAD, OFFLOAD AND LOAD, PROCEED TO QUEENSWOOD SHOPPING CENTER, OFFLOAD AND LOAD, PROCEED TO RIETEN DALE OLD AGE HOSPITAL, OFFLOAD AND LOAD, PROCEED STRAIGHT INTO DOCTOR SAVAGE ROAD, TURN RIGHT INTO BLOED STREET, PROCEED TO BLOED STREET TAXI RANK, OFFLOAD, PROCEED AND TURN RIGHT INTO JERUSALEM STREET, OFFLOAD, TURN RIGHT INTO BOOM STREET, OFFLOAD, PROCEED TO MARABASTAD/BELLE OMBRE MAIN TAXI RANK, OFFLOAD AND LOAD, RETURN BACK USING THE SAME ROUTE.
- 7.1.1.5. DENNEBOOM STATION MAIN TAXI RANK (Origin), BELLE OMBRE MAIN TAXI RANK (Destination) -GPTSH(MALLDTA)2001.A1(1001MY1001R900056746)FROM DENNEBOOM STATION MAIN TAXI RANK, LOAD, TURN LEFT INTO TSAMAYA ROAD, PROCEED INTO STORMVOEL ROAD, PROCEED TO WATLOO STATION, OFFLOAD AND LOAD, PROCEED TO EERSTERUS STATION, OFFLOAD AND LOAD, PROCEED TO EASTLY SHOPPING CENTER, OFFLOAD AND LOAD, PROCEED AND TURN LEFT INTO C.R SWART AVENUE, PROCEED INTO MICHEAL BRINK STREET, PROCEED TO VILLERIA, DROP OFF AN DLOAD, PROCEED TO GEZINA, DROP OFF AND LOAD, PROCEED AND TURN LEFT INTO HF VERWOERD 9TH AVENUE, DROP OFF AND LOAD, TURN RIGHT INTO DOCTOR SAVAGE ROAD, PROCEED TO HF VERWOERD HOSPITAL, DROP OFF AND LOAD, PROCEED AND TURN RIGHT INTO BLOED STREET, PROCEED TO PRINSLOO TAXI RANK, OFFLOA, PROCEED AND TURN RIGHT INTO JERUSALEM STREET, PROCEED AND TURN RIGHT INTO BOOM STREET, OFFLOAD, PROCEED TO MARABASTAD/BELLE OMBRE MAIN TAXI RANK, OFFLOAD AND LOAD,

RETURN ROUTE:

FROM MARABASTAD/BELLE OMBRE MAIN TAXI RANK, LOAD, TURN LEFT INTO BOOM STREET, TURN LEFT INTO VOORTEKKER ROAD, PROCEED AND TURN RIGHT INTO FREDERIKA STREET, OFFLOAD AND LOAD, TURN RIGHT INTO FRATES STRET, PROCEED AND TURN LEFT INTO MICHAEL BRINK STREET, OFFLOAD AND LOAD,...CONTINUE USING SAME ROUTE AS TAKEN WHEN COMING TO BELLE OMBRE, ALL THE WAY BACK TO DENNEBOOM STATIO MAIN TAXI RANK. 7.1.1.6. DENNEBOOM STATION MAIN TAXI RANK (Origin), FALBANK MAIN TAXI RANK* (Destination) -GPTSH(MALLDTA)2008.INP(1001MY10021S00056759)FROM DENNEBOOM STATION MAIN TAXI RANK, LOAD, TURN RIGHT INTO TSAMAYA ROAD, PROCEED AND TURN LEFT INTO HANS STRYDOM STREET, PROCEED STRAIGHT INTO R573, PROCEED AND TURN RIGHT INTO MOLOTO ROAD, PROCEED TO MOLOTO VILLAGE, OFFLOAD, PROCEED AND TURN INTO R568, PROCEED AND TURN LEFT INTO VALBANK ROAD, PROCEED AND TURN RIGHT INTO VALBANK MAIN TAXI RANK. OFFLOAD AND LOAD.

RETURN BACK USING SAME ROUTE

7.1.1.7. DENNEBOOM STATION MAIN TAXI RANK (Origin), KWANDEBELE – KWA MHLANGA MAIN TAXI RANK* (Destination) - GPTSH(MALLDTA)2007.INP(1001MY10021R00056758)FROM DENNEBOOM STATION MAIN TAXI RANK, LOAD, TURN RIGHT INTO TSAMAYA ROAD, PROCEED AND TURN LEFT INTO HANS STRYDOM ROAD, PROCEED STRAIGHT R573, PROCEED AND TURN RIGHT INTO MOLOTO ROAD, PROCEED AND TURN LEFT INTO KWA MHLANGA TAXI RANK, OFFLOAD AND LOAD.

RETURN BACK USING SAME ROUTE.

7.1.1.8. DENNEBOOM STATION MAIN TAXI RANK (Origin), MACHIDING MAIN TAXI RANK* (Destination) -GPTSH(MALLDTA)2006.INP(1001MY10021Q00056755)FROM DENNEBOOM STATION MAIN TAXI RANK, LOAD, TURN RIGHT INTO TSAMAYA ROAD, TURN LEFT INTO HANS STRYDOM ROAD, PROCEED STRAIGHT INTO R573, PROCEED AND TURN RIGHT INTO MOLOTO ROAD, PROCEED AND PASS KWA MHLANGA, PROCEED AND TURN RIGHT INTO DENILTON TAXI RANK, OFFLOAD ONLY, PROCEED AND TURN RIGHT INTO MOLOTO ROAD, PROCEED AND TURN LEFT INTO MACHIDING ROAD, PROCEED AND TURN RIGHT INTO MOLOTO ROAD, RIGHT INTO DENILTON TAXI RANK, OFFLOAD ONLY, PROCEED AND TURN RIGHT INTO MOLOTO ROAD, PROCEED AND TURN LEFT INTO MACHIDING ROAD, PROCEED AND TURN RIGHT INTO MACHIDING MAIN TAXI RANK, OFFLOAD AND LOAD.

RETURN BACK USING SAME ROUTE:

- 7.1.1.9. DENNEBOOM STATION MAIN TAXI RANK (Origin), MAMELODI DENNEBOOM TAXI RANK (Destination) -GPTSH(MALLDTA)2005(1001MY1001KB00056751)FROM DENNEBOOM TAXI RANK TURN RIGHT INTO TSAMAYA ROAD, PROCEED AND TURN RIGHT INTO SHILOVANE STREET, PROCEED AND TURN LEFT INTO HANS STRYDOM STREET, PROCEED AND TURN RIGHT INTO HECTOR PETERSON, PROCEED AND PASS PHASE 5 SECTION, PROCEED TO SECTION 11, OFFLOAD AND LOAD, PROCEED TO SECTION EXTENTION 22, OFFLOAD AND LOAD AFTER TRAFFIC CIRCLE MAKE A U-TURN INTO HECTOR PETERSON AND RETURN USING THE SAME ROUTE.
- 7.1.1.1 DENNEBOOM STATION MAIN TAXI RANK (Origin), MAMELODI DENNEBOOM TAXI RANK (Destination) -GPTSH(MALLDTA)2004(1001MY1001KB00056750)FROM DENNEBOOM TAXI RANK, LOAD AND TURN RiGHT INTO TSAMAYA ROAD, OFFLOAD AND LOAD, PROCEED TO MAHUBE VALLEY, TURN RIGHT INTO BOKAMOSO ROAD, OFFLOAD AND LOAD, PROCEED AND TURN RIGHT INTO HECTOR PETERSON STREET, OFFLOAD AND LOAD, PROCEED AND TURN LEFT INTO TSAMAYA ROAD, OFFLOADN AND LOAD ALONG THE WAY, AND TURN LEFT INTO DENNEBOOM TAXI RANK, OFFLOAD AND LOAD.

RETURN USING SAME ROUTE

7.1.1.1 DENNEBOOM STATION MAIN TAXI RANK (Origin), MAMELODI DENNEBOOM TAXI RANK (Destination) -GPTSH(MALLDTA)2003(1001MY1001KB00056749)FROM DENNEBOOM TAXI RANK LOAD AND PROCEED AND TURN RIGHT INTO TSAMAYA, PROCEED AND TURN RIGHT INTO BUFFERZONE SECTION, OFFLOAD AND LOAD, PROCEED TO IKAGENG SECTION, OFFLOAD AND LOAD, PROCEED TO EXTENTION 6, OFFLOAD AND LOAD ALL THE WAY, PROCEED TO EXTENTION 5, OFFLOAD AND LOAD.

RETURN ROUTE, FROM EXTENTION 5 TO DENNEBOOOM, FROM EXTENTION FIVE LOAD, RETURN USING THE SAME ROUTE, LOADING AND OFFLOADNG ALL THE WAY.

7.1.1.1 DENNEBOOM STATION MAIN TAXI RANK (Origin), Pretorius & Van Der Waldt (Pretorius & Van Der Waldt) (Destination) - GPTSH(MALLDTA)2002(1001MY1000L800056748)FROM DENNEBOOM STATION MAIN TAXI RANK, LOAD, TURN LEFT INTO MASAKHANE ROAD, PROCEED STRAIGHT INTO WATLOO ROAD, TURN RIGHT INTO PRETORIA STREET, PROCEED TO SILVERTON, OFFLOAD AND LOAD, PROCEED STRAIGHT INTO CHURCH STREET, OFFLOAD AND LOAD, PROCEED AND TURN RIGHT INTO VAN DER WALT STREET, OFFLOAD AND LOAD.

RETURN ROUTE: FROM PRETORIA VAN DER WALT STREET INFORMAL TAXI, LOAD, TURN RIGHT INTO BOOM STREET, TURN 2

3) 2608 MAMELODI EAST, MEMELODI, PRETORIA,

0012 MAMELODI AMALGAMATED TAXI

Gazette Number: GPGTSHW 651 (15 Apr 2014)

ASSOCIATION

5) 1 x 10 (Seating)

- 1) AOGPGP0114823 2) KJ TLADI 7110250624087 7
- 4) LGPGP0137172 Transfer of OL
- 6)
- 7.1.) Proposed List of Routes
- 7.1.1.) Minibus taxi-type service
- 7.1.1.1. DENNEBOOM STATION MAIN TAXI RANK (Origin), PRETORIA BLOED STREET MAIN TAXI RANK (Destination) -GPTSHMATA1901(1001MY1001OL00052037)FROM DENNEBOOM/MAMELODI EAST TAXI RANK, LOAD, TURN LEFT INTO TSAMAYA ROAD,PROCEED TO WATLOO ROAD, TURN RIGHT INTO OLD PRETORIA ROAD, PROCEED INTO CHURCH STREET, PROCEED AND TURN LEFT INTO PRINSLOO STREET,TURN RIGHT INTO PRETORIUS STREET, TURN RIGHT INTO VANDER WALT STREET, PROCEED AND TURN RIGHT INTO BLOED STREET TAXI RANK, OFFLOAD AND LOAD. OFFLOAD AND LOAD ALL THE WAY.

RETURN ROUTE:

FROM BLOED STREET MAIN TAXI RANK, LOAD, TURN RIGHT INTO PRINSLOO STREET, PROCEED AND TURN LEFT INTO VERMELEUN STREET, PROCEED INTO CHURCH STREET, PROCEED TO OLD PRETORIA ROAD, PROCEED AND TURN LEFT INTO WATLOO ROAD, TURN INTO ZASM STREET, TURN INTO MASAKHANE ROAD, PROCEED AND ENTER DENNEBOOM/ MAMELODI EAST TAXI RANK, OFFLOAD AND LOAD ALL THE WAY.

7.1.1.2. DENNEBOOM/MAMELODI MAIN TAXI RANK (Origin), PRETORIA CBD (Destination) -GPTSHMATA1901A1(1001MY1001OL00052038)ALTERNATIVE 1. FROM DENNEBOOM STATION MAIN TAXI RANK, PROCEED AND JOIN PRETORIUS STREET, COLBAYN, PROCEED AND TURN LEFT INTO HEMILTON ROAD, TURN RIGHT IN EASLYN STREET, PROCEED TO SUNNYSIDE, JOIN SKINNER STREET, TURN RIGHT VAN DER WALT STRET, PROCEED INTO BLOED STREET, PROCEED TO BLOED STREET MAIN TAXI RANK, OFFLOAD ONLY,

RETURN ROUTE:

FROM BLOED STREET MAIN TAXI RANK, TURN RIGHT INTO BOOM STREET, TURN RIGHT INTO PRINSLOO STREET, LOAD, PROCEED AND TURN LEFT INTO SCHOEMAN STREET, PROCEED STRAIGHT INTO N4 EAST, TURN LEFT INTO WATERMEYER STREET, PROCEED STRAIGHT INTO WATLOO ROAD, PROCEED AND TURN LEFT INTO ZASM STREET, PROCEED AND TURN RIGHT INTO MASAKHANE STREET, PROCEED AND ENTER DENNEBOOM STATION MAIN TAXI RANK. OFFLOAD AND LOAD.

7.1.1.3. DENNEBOOM STATION MAIN TAXI RANK (Origin), BOSMAN STATION TAXI RANK (Destination) -GPTSHMATA1902(1001MY1001K100052041)FROM DENNEBOOM STATION MAIN TAXI RANK, LOAD, PROCEED STRAIGHT INTO MASAKHANE ROAD, PROCEED STRAIGHT INTO WATLOO ROAD, PROCEED STRAIGHT INTO WATERMEYER ROAD, PROCEED AND TURN RIGHT INTO N4 WEST, PROCEED STRAIGHT INTO PRETORIUS STREET, PROCEED AND TURN LEFT INTO GORDON ROAD, LOAD AND OFFLOAD, PROCEED AND TURN RIGHT INTO DUNCAN STREET, OFFLOAD ONLY, PROCEED AND TURN RIGHT INTO LYNWOOD ROAD, LOAD AND OFFLOAD, PROCEED AND TURN RIGHT INTO PARK STREET, OFFLOAD, PROCEED AND PASS LOFTUS STADIUM, PROCEED AND TURN LEFT INTO ANDRIES STREET OFFLOAD PROCEED AND TURN RIGHT INTO BOSMAN STATION MAIN TAXI RANK, LOAD AND OFFLOAD.

RETURN USING SAME ROUTE:

7.1.1.4. DENNEBOOM/MAMELODI EAST TAXI RANK (Origin), MARABASTAD VIA GEZINA/SOUTPAN/CHAMBELIN (Destination) - GPTSHMATA1903(1001MY1001IF00052042)(A) FROM DENNEBOOM TAXI RANK, LOAD, TURN LEFT INTO TSAMAYA ROAD, PROCEED TO STORMVEOL ROAD, PROCEED TO MICHAEL BRINK STREET, TURN LEFT INTO D.F. MALAN, TURN RIGHT INTO H.F VERWOED DRIVE, PROCEED AND TURN RIGHT INTO DR SALVAGE ROAD, PROCEED TURN LEFT INTO BLOED STREET, PROCEED TURN RIGHT INTO JERUSALEM STREET, PROCEED AND ENTER JERUSALEM TAXI RANK, OFFLOAD AND LOAD ALL THE WAY.

RETURN ROUTE:

FROM JERUSALEM TAXI RANK, LOAD, PROCEED TO BOOM STREET, PROCEED AND TURN LEFT INTO DR SALVAGE STREET, PROCEED AND TURN LEFT INTO VOORTREKKER ROAD, PROCEED TURN RIGHT INTO FREDERIKA STREET, PROCEED AND STURN RIGHT INTO FRATES STREET, PROCED AND TURN LEFT INTO MICHAEL BRIK, PROCEED TO STORMVOEL ROAD, PROCEED AND TURN RIGHT INTO MASAKHANE ROAD, PROCEED AND TURN RIGHT INTO ZASM STREET, TURN RIGHT INTO MASAKHANE STREET, PROCEED AND ENTER DENNEBOOM TAXI RANK, OFFLOAD AND LOAD ALL THE WAY.

7.1.1.5. DENNEBOOM/MAMELODI EAST TAXI RANK (Origin), MARABASTAD VIA GEZINA/SOUTPAN/CHAMBELIN (Destination) - GPTSHMATA1903A1(1001MY1001IF00052044)FROM DENNEBOOM TAXI RANK, LOAD, TURN LEFT INTO TSAMAYA ROAD, PROCEED TO STORMVOEL, PROCEED AND TURN LEFT INTO SOUTPAN ROAD, PROCEED TO BLOED STREET, OFFLOAD ONLY, TURN RIGHT INTO JERUSALEM STREET, PROCEED AND

ENTER JERUSALEM TAXI RANK, OFFLOAD AND LOAD ALL THE WAY.

RETURN ROUTE:

FROM JERUSALEM TAXI RANK, LOAD, TURN RIGHT INTO BOOM STREET, PROCEED TO DR SALVAGE, PROCEED TO SOUTPAN ROAD, PROCEED AND TURN LEFT INTO SOUTPAN, PROCEED INTO MICHAEL BRINK, PROCEED TO STORMVOEL, PROCEED TO MASAKHANE ROAD, PROCEED AND TURN RIGHT INTO ZASM STREET, TURN RIGHT INTO MASAKHANE STREET, PROCEED AND ENTER DENNEBOOM TAXI RANK, OFFLOAD AND LOAD ALL THE WAY.

7.1.1.6. DENNEBOOM/MAMELODI EAST TAXI RANK (Origin), MARABASTAD VIA GEZINA/SOUTPAN/CHAMBELIN (Destination) - GPTSHMATA1903A2(1001MY1001IF00052045)FROM DENNEBOOM TAXI RANK, TURN RIGHT INTO TSAMAYA ROAD, PROCEED TO STORMVOEL ROAD,PROCEED TO MICHAEL BRINK, TURN LEFT INTO CHAMBERLIAN ROAD, PROCEED TURN RIGHT INTO SOUTPAN ROAD,PROCEED TO BLOED STREET, OFFLOAD ONLY, TURN RIGHT INTO JERUSALEM STREET, PROCEED AND ENTER JERUSALEM TAXI RANK, OFFLOAD AND LOAD ALL THE WAY.

RETURN ROUTE:

FROM JERUSALEM TAXI RANK, LOAD, TURN RIGHT INTO BOOM STREET, PROCEED TO DR SALVAGE, PROCEED TO SOUTPAN ROAD, PROCEED AND TURN LEFT INTO SOUTPAN, PROCEED TO STORMVOEL, PROCEED TO MASAKHANE ROAD, PROCEED AND TURN RIGHT INTO ZASM STREET, TURN RIGHT INTO MASAKHANE STREET, PROCEED AND ENTER DENNEBOOM TAXI RANK, OFFLOAD AND LOAD ALL THE WAY

7.1.1.7. DENNEBOOM/MAMELODI EAST TAXI RANK (Origin), MARABASTAD VIA GEZINA/SOUTPAN/CHAMBELIN (Destination) - GPTSHMATA1903A3(1001MY1001IF00052051)FROM MAMELODI EAST TAXI RANK, LOAD, TURN LEFT INTO TSAMAYA ROAD, TURN RIGHT INTO CROSS ROAD, PROCEED INTO LEDWABA STREET, PROCEED INTO SIBANDA STREET, TURN RIGHT INTO TSAMAYA ROAD, PASS DENNEBOOM TAXI RANK, PROCEED TO STORMVEOL ROAD, PROCEED TO MICHAEL BRINK STREET, TURN LEFT INTO D.F. MALAN, TURN RIGHT INTO H.F VERWOED DRIVE, PROCEED AND TURN RIGHT INTO DR SALVAGE ROAD, PROCEED TURN LEFT INTO BLOED STREET, PROCEED TURN RIGHT INTO JERUSALEM STREET, PROCEED AND ENTER JERUSALEM TAXI RANK, OFFLOAD AND LOAD ALL THE WAY.

RETURN ROUTE:

FROM JERUSALEM TAXI RANK, LOAD, PROCEED TO BOOM STREET, PROCEED AND TURN LEFT INTO DR SALVAGE STREET, PROCEED AND TURN LEFT INTO VOORTREKKER ROAD, PROCEED TURN RIGHT INTO FREDERIKA STREET, PROCEED AND TURN RIGHT INTO FRATES STREET, PROCEED AND TURN LEFT INTO MICHAEL BRINK, PROCEED TO STORMVOEL ROAD, PROCEED AND TURN RIGHT INTO MASAKHANE ROAD, PROCEED INTO TSAMAYA ROAD, TURN LEFT INTO SIBANDA STREET, TURN RIGHT INTO LEDWABA STREET, PROCEED INTO CROSS ROAD, PROCEED AND TURN LEFT INTO TSAMAYA ROAD, PROCEED AND ENTER MAMELODI EAST TAXI RANK, OFFLOAD AND ALL THE WAY.

7.1.1.8. DENNEBOOM/MAMELODI EAST TAXI RANK (Origin), MARABASTAD VIA GEZINA/SOUTPAN/CHAMBELIN (Destination) - GPTSHMATA1903A4(1001MY1001IF00052052)FROM MAMELODI EAST TAXI RANK, LOAD, TURN LEFT INTO TSAMAYA ROAD, TURN RIGHT INTO CROSS ROAD, PROCEED INTO LEDWABA STREET, PROCEED INTO SIBANDA STREET, TURN RIGHT INTO TSAMAYA ROAD, PASS DENNEBOOM TAXI RANK, PROCEED TO STORMVEOL ROAD, TURN LEFT INTO SOUTPAN ROAD, PROCEED TO DR SALVAGE ROAD, PROCEED STRAIGHT INTO BLOED STREET, OFFLOAD AND LOAD, PROCEED AND TURN RIGHT INTO JERUSALEM STREET, PROCEED AND ENTER MARABASTAD MAIN TAXI RANK, OFFLOAD AND LOAD.

RETURN USING SAME ROUTE

7.1.1.9. NELLMAPIUS TAXI RANK (Origin), MARABASTAD\JERUSELEM TAXI RANK (Destination) -GPTSHMATA1904(1000PO1001IF00052069)FROM NELLMAPIUS TOWNSHIP MAIN TAXI RANK, LOAD, PROCEED TO ALWYN STREET, TURN RIGHT INTO OLD PRETORIA STREET,TURN RIGHT INTO HANS STRYDOM, TURN RIGHT INTO N4 WEST,PROCEED TO PRETORIUS STREET, PROCEED AND TURN RIGHT INTO BOSMAN STREET,PROCEED TURN LEFT INTO BLOEDSTREET, PROCEED TURN RIGHT INTO JERUSALEM STREET, PROCEED AND ENTER JERUSALEM TAXI RANK, OFFLOAD AND LOAD.

RETURN ROUTE:

FROM JERUSALEM TAXI RANK, LOAD, PROCEED TO BOOM STREET, PROCEED AND TURN RIGHTY INTO ANDRIES STREET, PROCEED AND TUR NLEFT INTO SCHOEMAN STREET, PROCEED TO N2 EAST, PROCEED, TURN HANS STRYDOM STREET, PROCEED AN D TURN LEFT INTO OLD PRETORIA ROAD, PROCEED AND TURN ALWYN STREET, PROCEED AND ENTER NELLMAPIUS TOWN, OFFLAOD AND LOAD ALL THE WAY.

7.1.1.1 NELLMAPIUS MAIN TAXI RANK (Origin), PRINSLOO TEMPORARY ALLOCATED TAXI RANK (Destination) -

GPTSHMATA1905(1000PN1000LT00052070)FROM NELLMAPIUS MAIN TAXI RANK, LOAD, PROCEED TO ALWYN STREET, TURN RIGHT INTO OLD PRETORIA ROAD, PROCEED TO CHURCH STREET, PROCEED AND TUR NLEFT IJNTO PRINSLOO STREET, TURN RIGHT INTO PRETORIA STREET, PROCEED AND TURN RIGHT INTO VANDERWALT STREET, PROCEED TO BLOED TAXI RANK, OFFLOAD, PROCEED AND TURN RIGHT INTO BOOM STREET, PROCEED INTO PRINSLOO STREET, AND ENTER PRINSLOO STREET TEMPORARY RANK, OFFLOAD AND LOAD ALL THE WAY.

RETURN ROUTE:

FROM PRINSLOO STREET TEMPORARY TAXI RANK, LOAD, PROCEED AND TURN LEFT INTO CHURCH STREET,PROCEED TO OLD PRETORIA ROAD, PROCEED AND TURN LEFT INTO ALWYN STREET, AND ENTER NELLMAPIUS TAXI RANK, OFFLOAD AND LOAD ALL THE WAY.

7.1.1.1 NELLMAPIUS MAIN TAXI RANK (Origin), BOSMAN STATION TAXI RANK (Destination) -GPTSHMATA1906(1000PN10012J00052071)FROM NELLMAPIUS TAXI RANK, LOAD, PROCEED TO ALWYN STREET, TURN LEFT INTO LESEDI STREET, PROCEED TO OLD PRETORIA ROAD, TURN LEFT INTO SIMON VERMOTEN, PROCEED AND TURN RIGHT INTO N4, PROCEED TO PRETORIUS STREET, TURN LEFT INTO PAUL KRUGER STREET,TURN RIGHT INTO SCHIDING STREET,PROCEED TO BOSMAN STATION, OFFLOAD,

RETURN BY TURNING RIGHT INTO JACOB MAREE STREET, TURN RIGHT INTO SCHOEMAN STREET, BACK INTO N4 EAST, PROCEED TURN LEFT INTO SIMON VERMOTEN, PROCEED AND TURN RIGHT INTO OLD PRETORIA ROAD, PROCEED AND ENTER NELLMAPIUS TAXI RANK, OFFLOAD AND LOAD ALL THE WAY.

7.1.1.1 NELLMAPIUS MAIN TAXI RANK (Origin), PRETORIA BLOED STREET MAIN TAXI RANK (Destination) -GPTSHMATA1907(1000PN1001OL00052072)FROM NELLMIPIUS TAXI RANK, LOAD, PROCEED INTO ALWYN STREET, TURN RIGHT INTO OLD PRETORIA ROAD, PROCEED AND TURN LEFT INTO WATERMEYER ROAD, PROCEED AND TURN RIGHT INTO N4 WEST, PROCEED TO PRETORIA STREET, PROCEED AND TURN RIGHT INTO BEATRICE STREET, PROCEEDAND TURN LEFT INTO DR SALVAGE ROAD, PROCEED TO BLOED STREET, OFFLOAD AND LOAD ALL THE WAY.

RETURN ROUTE:

FROM BLOED STREET, LOAD, TURN RIGHT INTO BOOM STREET, PROCEED AND TURN RIGHT INTO PRINSLOO STREET, PROCEED AND TURN RIGHT INOT PRINSLOO STREET, PROCEED AND TURN LEFT INTO WATERMEYER ROAD, PROCEED AND TURN RIGHT INTO PRETORIA ROAD, PROCEED AND TURN LEFT INTO ALWYN STREET, PROCEED AND ENTER NELLMAPIUS TAXI RANK, OFFLOAD AND LOAD ALL THE WAY.

7.1.1.1 NELLMAPIUS MAIN TAXI RANK (Origin), PRETORIA BLOED STREET MAIN TAXI RANK (Destination) -GPTSHMATA1907A1(1000PN10010L00052073)FROM NELLMIPIUS TAXI RANK, LOAD, PROCEED ALWYN STREET, TURN RIGHT INTO OLD PRETORIA ROAD, PROCEED TRURN RIGHT INTO SILVERTON OAKLAND ROAD, PROCEED TO STORMVOEL ROAD, PROCEED TO MICHAEL BRINK ROAD, PROCEED AND TURN LEFT INTO H.F. VERWOED DRIVE, PROCEED AND TURN RIGHT INTO DOCTOR SAVAGE ROAD, PROCEDD TO BLOED STREET RANK OFFLOAD AND LOAD ALL THE WAY.

RETURN ROUTE:

FROM BLOED STREET TAXI RANK, TURN RIGHT INTO BOOM STREET, PROCEED TO DR SALVAGE ROAD, TURN LEFT INOT VOORTREKKER ROAD, PROCEED TURN RIGHT INTO FREDERIKA STREET, PROCEED AND TURN RIGHT INTO FRATES DRIVE, TURN LEFT INTO MICHAEL BRINK STREET, PROCEED TO STORMVOEL ROAD, PROCEED AND TURN RIGHT INTO SILVERTON AUCKLAND ROAD, PROCEED AND TURN RIGHT INTO PRETORIA ROAD, PROCEED AND TURN LEFT INTO ALWYN ROAD, PROCEED AND ENTER NELLMAPIUS TAXI RANK, OFFLOAD AND LOAD ALL THE WAY.

7.1.1.1 DENNEBOOM STATION MAIN TAXI RANK (Origin), BUFFERZONE/IKAGENG/PHOMOLONG/MAMELODI EXTENSION 6 TEMPORARY ALLOCATED TAXI RANK (Destination) -GPTSHMATA1908(1001MY1000GX00052074)FROM DENNEBOOM STATION MAIN TAXI RANK, LOAD, TURN RIGHT INTO TSAMAYA ROAD PROCEED INTO SERAPENG STREET, PASS MAMELODI DAY HOSPITAL PROCEED, TURN LEFT INTO MOTIMALENYORA STREET, DROP OFF AND LOAD,PROCEED AND TURN RIGHT INTO POLOMETSI STREET, DROP OFF AND LOAD,TURN RIGHT INTO MOLOKOLOKO STREET DROP OFF AND LOAD,PROCEED TURN RIGHT INTO HINTER LAND DRIVE,PROCEED AND PASS HANS STRYDOM ROAD, DROP OFF AND LOAD,PROCEED AND CHANGE INTO MOHWELERENG STREET PROCEED UP TO HANS STRYDOM ROAD DROP OFF AND LOAD.

RETURN BACK USING THE SAME ROUTES LOAD.

7.1.1.1 DENNEBOOM STATION MAIN TAXI RANK (Origin), SHELL GARAGE\PHOMOLONG\EXT 6 TEMPORARY ALLOCATED TAXI RANK (Destination) - GPTSHMATA1909(1001MY1000GX00052075)FROM DENNEBOOM STATION MAIN TAXI RANK, LOAD, TURN RIGHT INTO TSAMAYA ROAD PROCEED AND TURN RIGHT INTO HINTER LAND

DRIVE PROCEED AND PASS HANS STRYDOM ROAD, DROP OFF AND LOAD, PROCEED AND CHANGE INTO MOHWELERENG STREET PROCEED UP TO HANS STRYDOM ROAD DROP OFF AND LOAD.

RETURN1:

FROM MAHWELERENG TURN LEFT INTO HANS STRYDOM ROAD, PROCEED TURN RIGHT INTO HINTER LAND DRIVE, PROCEED TURN LEFT INTO TSAMAYA ROAD PROCEED TURN LEFT INTO DENNEBOOM MAIN TAXI RANK, DROP OFF AND LOAD.

- 7.1.1.1 DENNEBOOM STATION MAIN TAXI RANK (Origin), LION BRIDGE\MOTIMALENYORA\EXT 4 TEMPORARY ALLOCATED TAXI RANK (Destination) - GPTSHMATA1910(1001MY1001MY00052076)FROM DENNEBOOM STATION MAIN TAXI RANK .TURN RIGHT INTO TSAMAYA ROAD PROCEED AND TURN RIGHT INTO PHIRI STREET PROCEED TURN LEFT INTO HINTER LAND DRIVE PROCEED AND TURN LEFT INTO BROADWAY DRIVE ,PROCEED AND JOIN PHATUDI STREET,PROCEED TURN LEFT INTO TSAMAYA ROAD ,PROCEED NAD TURN LEFT INTO THE DENNEBOOM MAIN TAXI RANK.DROP OFF AND LOAD.
- 7.1.1.1 DENNEBOOM STATION MAIN TAXI RANK (Origin), PHASE 5\RDP\LUSAKA\EXT11\EXT 5 TEMPORARY ALLOACTED TAXI RANK (Destination) - GPTSHMATA1911(1001MY1205RN00052079)FROM DENNEBOOM STATION MAIN TAXI RANK .TURN RIGHT INTO TSAMAYA ROAD PROCEED AND TURN RIGHT INTO SHILOBANE STREET DROP OFF AND LOAD,PROCEED TURN LEFT INTO HANS STRYDOM ROAD,PROCEED AND TURN RIGHT INTO HECTOR PIETERSON DRIVE DROP OFF AND LOAD.

RETURN BACK USING THE SAME ROUTES.

- 7.1.1.1 DENNEBOOM STATION MAIN TAXI RANK (Origin), MAHUBE\EXT10\EXT17 TEMPORARY ALLOCATED TAXI RANK (Destination) - GPTSHMATA1912(1001MY1000NP00052081)FROM DENNEBOOM STATION MAIN TAXI RANK .TURN RIGHT INTO TSAMAYA ROAD PROCEED AND TURN RIGHT INTO MALULEKE STREET, JOIN HANS STRYDOM,TURN LEFT IN TSAMAYA ROAD PROCEED AND TURN LEFT INTO DENNEBOOM STATION MAIN TAXI RANK.
- 7.1.1.1 DENNEBOOM STATION MAIN TAXI RANK (Origin), SANDS\MASEKO TEMPORARY ALLOCATED TAXI RANK (Destination) - GPTSHMATA1913(1001MY138EEQ00052086)FROM DENNEBOOM STATION MAIN TAXI RANK .TURN RIGHT INTO TSAMAYA ROAD PROCEED AND TURN LEFT INTO DR REBEIRO DRIVE, TURN RIGHT INTO SHABANGU STREET, AND PROCEED PASS MASEKO SHOPPING CENTRE, PROCEED AND JOIN TSOMO STREET, TURN LEFT INTO SIBANDA STREET, DROP OFF AND LOAD PROCEED TO WATERKLOOF STREET.THEN JOIN TSAMAYA ROAD, DROP OFF AND LOAD, THE PROCEED TO DENNEBOOM STATION MAIN TAXI RANK,

RETURN BACK USING THE SAME ROUTES.

7.1.1.2 DENNEBOOM STATION MAIN TAXI RANK (Origin), SANDS\KUBONE TEMPORARY ALLOCATED TAXI RANK (Destination) - GPTSHMATA1914(1001MY138AP600052094)FROM DENNEBOOM STATION MAIN TAXI RANK .TURN LEFT INTO TSAMAYA ROAD ,TURN RIGHT INTO MAKHUBELA STREET,DROP OFF AND LOAD ,JOIN KUBONE STREET,PROCEED INTO H.M PITJE STREET,TURN LEFT INTO TSOMO STREET DROP OFF AND LOAD,PROCEED TO BALEBOGENG CENTRE,DROP OFF AND LOAD.

RETURN BACK USING THE SAME ROUTES.

7.1.1.2 DENNEBOOM STATION MAIN TAXI RANK (Origin), NEW ROAD\B3 TEMPORARY ALLOCATED TAXI RANK (Destination) - GPTSHMATA1915(1001MY13743Y00052095)FROM DENNEBOOM STATION MAIN TAXI RANK LOAD, TURN LEFT INTO TSAMAYA ROAD, TURN RIGHT INTO MAKHUBELA STREET, DROP OFF AND LOAD, TURN LEFT INTO SHABANGU STREET, DROP OFF AND LOAD, TURN RIGHT INTO SIBANDA STREET, DROP OFF AND LOAD, PROCEED AND TURN RIGHT INTO MASEHLE STREET, DROP OFF AND LOAD, TURN RIGHT INTO KUBONE STREET, DROP OFF AND LOAD,

RETURN

FROM KUBONE STREET, PROCEED INTO MAKHUBELA STREET, DROP OFF AND LOAD, PROCEED AND TURN LEFT INTO TSAMAYA ROAD, DROP OFF AND LOAD, TURN RIGHT INTO DENNEBOOM STATION MAIN TAXI RANK.DROP OFF AND LOAD.

7.1.1.2 DENNEBOOM/MAMELODI EAST TAXI RANK (Origin), WATERKLOOF VIA HYPERAMA (INFORMALTAXI RANK) (Destination) - GPTSHMATA1917(1001MY1205O400052097)FROM DENNEBOOM/MAMELODI EAST TAXI RANK LOAD, PROCEED INTO MASAKHANE ROAD, DROP OFF AND LOAD PROCEED AND JOIN WATLOO ROAD, DROP 4 OFF AND LOAD, PROCEED AND JOIN WATER MEYER STREET, DROP OFF AND LOAD, TURN LEFT INTO GLENWOOD ROAD, DROP OFF AND LOAD PROCEED AND TURN RIGHT INTO INGERSOL ROAD DROP OFF AND LOAD, PROCEED AND JOIN LOIS AVENUE DROP OFF AND LOAD, PROCEED STRAIGHT AND TURN RIGHT INTO HYPERAMA SHOPPING CENTRE DROP OFF AND LOAD.

RETURN BACK THE SAME ROUTE TO DENNEBOOM/ MAMELODI EAST TAXI RANK DROP OFF AND LOAD.

7.1.1.2 DENNEBOOM/MAMELODI EAST TAXI RANK (Origin), WATERKLOOF VIA LYNWOOD ROAD (BROOKLYN SHOPPING CENTRE) (Destination) - GPTSHMATA1918(1001MY1205O400052098)FROM DENNEBOOM/MAMELODI EAST TAXI RANK LOAD, PROCEED INTO MASAKHANE ROAD, PROCEED AND JOIN WATLOO ROAD, PROCEED AND JOIN WATER MEYER ROAD DROP OFF AND LOAD, PROCEED AND JOIN LYNBURG STREET DROP OFF AND LOAD, PROCEED AND TURN LEFT INTO GLENWOOD ROAD DROP OFF AND LOAD, TURN RIGHT INTO LYNWOOD ROAD DROP OFF AND LOAD, PROCEED STRAIGHT AND TURN LEFT INTO DUNCAN ROAD DROP OFF AND LOAD, TURN LEFT INTO CROWN STREET DROP OFF AND LOAD, PROCEED AND TURN RIGHT INTO BROOKLYN SHOPPING CENTRE DROP OFF AND LOAD.

RETURN BACK THE SAME ROUTE, DROP OFF AND LOAD.

7.1.1.2 DENNEBOOM/MAMELODI EAST TAXI RANK (Origin), ERASMUS KLOOF TAXI RANK (Destination) -GPTSHMATA1919(1001MY10011Q00052099)FROM DENNEBOOM/MAMELODI EAST TAXI RANK LOAD, PROCEED INTO MASAKHANE ROAD, TURN LEFT INTO SIMON VER MOOTEN ROAD DROP OFF AND LOAD, PROCEED STRAIGHT AND TURN LEFT INTO LYNWOOD ROAD DROP OFF AND LOAD, TURN RIGHT INTO HANS STRYDOM ROAD DROP OFF AND LOAD, PROCEED AND TURN LEFT INTO DELFY STREET DROP OFF AND LOAD, PROCEED AND TURN RIGHT INTO RUBEN STEIN ROAD DROP OFF AND LOAD, PROCEED STRAIGHT INTO ERASMUS KLOOF TAXI RANK DROP OFF AND LOAD.

RETURN BACK THE SAME ROUTE, AND DROPPING OFF AND LOAD.

7.1.1.2 DENNEBOOM/MAMELODI EAST TAXI RANK (Origin), SILVERLAKE TEMORARY ALLOCATED TAXI RANK (Destination) - GPTSHMATA1920(1001MY1000MM00052112)FROM DENNEBOOM/MAMELODI EAST TAXI RANK LOAD, PROCEED AND JOIN MASAKHANE ROAD, PROCEED AND JOIN SIMON VER MOOTEN ROAD DROP OFF AND LOAD, PROCEED AND TURN LEFT INTO LYNWOOD ROAD DROP OFF AND LOAD, PROCEED AND PASS HANSDRIJDOM ROAD, PROCEED STRAIGHT INTO SILVERLAKE TEMPORARY ALLOCATED TAXI RANK DROP OFF AND LOAD.

RETURN

FROM SILVERLAKE TEMPORARY ALLOCATED TAXI RANK LOAD, PROCEED AND JOIN LYNWOOD ROAD, PROCEED STRAIGHT AND TURN RIGHT INTO SIMON VER MOOTEN ROAD DROP OFF AND LOAD, PROCEED AND JOIN ZASAM STREET DROP OFF AND LOAD, PROCEED AND TURN RIGHT INTO MASAKHANE ROAD, PROCEED INTO DENNEBOOM/MAMELODI EAST TAXI RANK.

7.1.1.2 DENNEBOOM/MAMELODI EAST TAXI RANK (Origin), SILVERLAKE TEMORARY ALLOCATED TAXI RANK (Destination) - GPTSHMATA1920A1(1001MY1000MM00052113)FROM DENNEBOOM/MAMELODI EAST TAXI RANK LOAD, PROCEED INTO MASAKHANE ROAD, PROCEED AND JOIN SIMON VER MOOTEN ROAD DROP OFF AND LOAD, PROCEED AND TURN LEFT INTO OLD PRETORIA ROAD DROP OFF AND LOAD, PROCEED AND TURN RIGHT INTO LIBERTAS ROAD DROP OFF AND LOAD, PROCEED AND TURN LEFT INTO STELLENBERG ROAD DROP OFF AND LOAD, PROCEED AND PASS HANSDRIJDOM ROAD, PROCEED INTO TRADE CENTRE DROP OFF AND LOAD.

RETURN BACK THE SAME ROUTE, DROP OFF AND LOAD.

7.1.1.2 DENNEBOOM/MAMELODI EAST TAXI RANK (Origin), CONSTANTIA PARK TEMPORARY ALLOCATED TAXI RANK (Destination) - GPTSHMATA1921(1001MY1205OE00052114)FROM DENNEBOOM/MAMELODI EAST TAXI RANK LOAD, PROCEED AND JOIN MASAKHANE ROAD, PROCEED AND JOIN SIMON VER MOOTEN ROAD DROP OFF AND LOAD, PROCEED AND TURN RIGHT INTO LYNWOOD ROAD DROP OFF AND LOAD, PROCEED AND TURN LEFT INTO GENERAL LOUIS BOTHA AVENUE DROP OFF AND LOAD, PROCEED STRAIGHT AND TURN LEFT INTO ATTER BURY ROAD DROP OFF AND LOAD, PROCEED TURN RIGHT INTO WINDSOR DRIVE DROP OFF AND LOAD, PROCEED AND TURN RIGHT INTO JAQUELINE STREET DROP OFF AND LOAD, PROCEED TURN LEFT INTO SERENE STREET DROP OFF AND LOAD, PROCEED AND TURN LEFT INTO SERENE STREET DROP OFF AND LOAD, PROCEED AND TURN LEFT INTO SERENE STREET DROP OFF AND LOAD, PROCEED AND TURN LEFT INTO ISIE SMUTS STREET DROP OFF AND LOAD, PROCEED AND TURN LEFT INTO DUVERNOY STREET DROP OFF AND LOAD, PROCEED STRAIGHT INTO CONSTANTIA PARK TEMPORARY ALLOCATED TAXI RANK DROP OFF AND LOAD.

RETURN BACK THE SAME ROUTE, DROP OFF AND LOAD.

7.1.1.2 DENNEBOOM/MAMELODI EAST TAXI RANK (Origin), ELARDUSPARK VIA MORELETA PARK TEMPORARY ALLOCATED TAXI RANK (Destination) - GPTSHMATA1922(1001MY1205MT00052115)FROM DENNEBOOM/MAMELODI EAST TAXI RANK LOAD, PROCEED AND JOIN MASAKHANE ROAD, PROCEED AND JOIN WATLOO ROAD, PROCEED AND JOIN WATER MEYER STREET DROP OFF AND LOAD, PROCEED AND TURN RIGHT INTO CUSSONIA STREET DROP OFF AND LOAD, PROCEED AND TURN LEFT INTO MEIRING NAUDE STREET DROP OFF AND LOAD, PROCEED AND CROSS LYNWOOD ROAD, PROCEED STRAIGHT INTO N1 SOUTH, PROCEED STRIAGHT AND TURN LEFT INTO DELMAS OFF RAMP, TURN RIGHT INTO ELARDUS PARK SHOPPING CENTRE DROP OFF AND LOAD.

RETURN BACK THE SAME ROUTE, DROP OFF AND LOAD.

7.1.1.2 DENNEBOOM/MAMELODI EAST TAXI RANK (Origin), WOODLOANDS/MORELETA EAST TEMPORARY ALLOCATED TAXI RANK (Destination) - GPTSHMATA1923(1001MY1205MW00052116)FROM DENNEBOOM/MAMELODI EAST TAXI RANK LOAD, PROCEED AND JOIN MASAKHANE ROAD, TURN LEFT INTO SIMON VER MOOTEN ROAD DROP OFF AND LOAD, PROCEED AND TURN LEFT INTO OLD PRETORIA ROAD DROP OFF AND LOAD, PROCEED TURN RIGHT INTO LIBERTAS ROAD DROP OFF AND LOAD, PROCEED TURN LEFT INTO STELLENBERG AVENUE DROP OFF AND LOAD, PROCEED AND TURN RIGHT INTO HANS STRYDOM ROAD DROP OFF AND LOAD, PROCEED AND TURN LEFT INTO OLYMPUS DRIVE DROP OFF AND LOAD, PROCEED AND JOIN DEVILLE BOIS MARVIL DRIVE DROP OFF AND LOAD, PROCEED AND PASS WOOD LANDS BOULEVARD AND GOLF COURT DROP OFF AND LOAD, PROCEED STRAIGHT UPTO OLIVEWOOD CENTRE DROP OFF AND LOAD, PROCEED STRAIGHT UPTO ELARDUS PARK SHOPPING CENTRE DROP OFF AND LOAD.

RETURN BACK THE SAME ROUTE, DROP OFF AND LOAD.

7.1.1.3 DENNEBOOM/MAMELODI EAST TAXI RANK (Origin), ONBEKEND/WELBEKEND TEMPORARY ALLOCATED TAXI RANK (Destination) - GPTSHMATA1924(1001MY1205UD00052118)FROM DENNEBOOM/MAMELODI EAST TAXI RANK LOAD, PROCEED AND JOIN MASAKHANE ROAD, PROCEED AND JOIN SIMON VER MOOTEN ROAD DROP OFF AND LOAD, PROCEED AND TURN LEFT INTO LYWOOD ROAD DROP OFF AND LOAD, PROCEED AND TURN RIGHT INTO HANS STRYDOM ROAD DROP OFF AND LOAD, PROCEED AND TURN LEFT INTO GARSFONTEIN ROAD DROP OFF AND LOAD, PROCEED AND PASS PRETORIA EAST HOSPITAL DROP OFF AND LOAD, PASS WOODLANDS BOULEVARD, MOOIKLOOF, RIETFONTIEN, GROOTFONTEIN, TIERPOORT, PROCEED AND TURN LEFT INTO R25 TO BRONKHORSPRUIT, PROCEED AND TURN LEFT INTO M6(LYNWOOD ROAD) DROP OFF AND LOAD.

RETURN BACK THE SAME ROUTE, DROP OFF AND LOAD.

7.1.1.3 DENNEBOOM/MAMELODI EAST TAXI RANK (Origin), BROOKLYN TAXI RANK (Destination) -GPTSHMATA1925(1001MY1000L300052119)FROM DENNEBOOM/MAMELODI EAST TAXI RANK LOAD, PROCEED AND JOIN MASAKHANE ROAD, PROCEED AND JOIN SIMON VER MOOTEN ROAD DROP OFF AND LOAD, PROCEED AND TURN RIGHT INTO N4, TO PRETORIA, PROCEED AND TURN LEFT INTO GORDON ROAD DROP OFF AND LOAD, PROCEED AND JOIN DUNCAN ROAD DROP OFF AND LOAD, PROCEED UPTO BROOKLYN SHOPPING CENTRE TAXI RANK DROP OFF AND LOAD.

RETURN ROUTE:

FROM BROOKLYN SHOPPING CENTRE TAXI RANK LOAD, PROCEED INTO DUNCAN STREET, PROCEED AND TURN RIGHT INTO LYNWOOD ROAD DROP OFF AND LOAD, PROCEED AND TURN LEFT INTO LYNBURN ROAD DROP OFF AND LOAD, PROCEED TURN RIGHT INTO WATER MEYER STREET DROP OFF AND LOAD, PROCEED AND JOIN WATLOO ROAD, TURN LEFT INTO ZASM ROAD, PROCEED STRAIGHT INTO DENNEBOOM/MAMELODI EAST TAXI RANK.

7.1.1.3 DENNEBOOM/MAMELODI EAST TAXI RANK (Origin), CENTURION TAXI RANK (Destination) -GPTSHMATA1926(1001MY1001KT00052120)FROM DENNEBOOM/MAMELODI EAST MAIN TAXI RANK, LOAD, PROCEED INTO MASAKHANE ROAD, PROCEED INTO WATLOO ROAD, PROCEED INTO WATERMEYER ROAD, PROCEED AND TURN RIGHT INTO N4 WEST, PROCEED ANDD TURN LEFT INTO N1 SOUTH, PROCEED AND OFFRAMP LEFT INTO JOHN VOSTER DRIVE, PROCEED AND TURN RIGHT INTO LENCHEN AVENUE, TURN LEFT INTO SOUTH STREET, TURN LEFT INTO CENTURION MAIN TAXI RANK, OFFLOAD AND LOAD.

RETURN TRIP.

FROM CENTURION MAIN TAXI RANK, LOAD, TURN RIGHT INTO SOUTH STREET, PROCEED AND TURN RIGHT INTO HEUEEL STREET, PROCEED AND TURN LEFT INTO JOHN VOSTER DRIVE, PROCEED AND TURN LEFT INTO N1 NORTH, PROCEED AND TURN LEFT INTO N4 EAST, PROCEED AND TURN LEFT INTO WATERMEYER ROAD, PROCEED AINTO WATLOO ROAD, TURN LEFT INTO ZASM STREET, PROCEED AND TURN RIGHT INTO MASAKHANE ROAD, PROCEED AND ENTER DENNEBOOM STATION MAIN TAXI RANK, OFFLOAD AND LOAD, 7.1.1.3 DENNEBOOM/MAMELODI EAST TAXI RANK (Origin), MIDRAND/ALEXANDRA/SANDTON CITY (Destination) -GPTSHMATA1927(1001MY1001KO10052121)FROM DENNEBOOM/MAMELODI EAST MAIN TAXI RANK, LOAD, PROCEED INTO MASAKHANE ROAD, PROCEED INTO WATLOO ROAD, PROCEED STRAIGHT INTO WATERMEYER ROAD, PROCEED AND TURN RIGHT INTO N4 WEST, PROCEED AND TURN LEFT N1 SOUTH, PROCEED AND PASS CENTURION, PROCEED TURN LEFT INTO OLD JOHANNESBURG ROAD, PROCEED AND TURN RIGHT INTO BRAKFONTEIN ROAD, PROCEED AND TURN LEFT INTO OLD JOHANNESBURG ROAD, PROCEED AND TURN RIGHT INTO R562 WEST, TURN LEFT INTO NOORDWYK LEYER ROAD, PLROCEED AND TURN LEFT INTO VODACOM BOULEVARD, OFFLOAD ONLY, TURN BACK INTO BOULEVARD ROAD, PROCEED AND TURN LEFT INTO NOORDWYK LEYER ROAD, PROCEED AND TURN LEFT INTO NEW ROAD AVENUE. PROCEED AND TURN RIGHT INTO OLD PRETORIA MAIN ROAD. PROCEED AND TURN LEFT INTO SUID STREET. PROCEED INTO MIDRAND TAXI RANK, OFFLOAD ONLY, TURN RIGHT INTO SUID STREET, TURN LEFT INTO OLD PRETORIA MAIN ROAD, PROCEED AND TURN RIGHT INTO ALLENDALE ROAD, TURN LEFT MI SOUTH, PROCEED AND OFFRAMP LEFT INTO WOODMEAD ROAD, PROCEED AND TURN LEFT INTO WOODMEAD DRIVE, PROCEED AND TURN RIGHT INTO PRETORIA MAIN ROAD, PROCEED AND TURN LEFT INTO WATT AVENUE, PROCEED AND TURN LEFT INTO THIRD AVENUE, PROCEED INTO ALEXANDER MAIN TAXI RANK, OFFLOAD ONLY, PROCEED AND TURN RIGHT INTO THIRD AVENUE, PROCEED AND TURN LEFT INTO OLD PRETORIA MAIN ROAD, PROCEED AND TURN RIGHT INTO M85 (ARTRIGHT DRIVE), PROCEED AND TURN LEFT INTO KATHERINE AVENUE, TURN RIGHT SANDTON CITY MAIN TAXI RANK, OFFLOAD AND LOAD.

RETURN BACK USING SAME ROUTE.

7.1.1.3 DENNEBOOM/MAMELODI EAST TAXI RANK (Origin), HAMMANSKRAAL/KOPANONG MAIN TAXI RANK (Destination) - GPTSHMATA1928(1001MY1001N100052122)FROM DENNEBOOM STATION MAIN TAXI RANK, LOAD, TURN LEFT INTO TSAMAYA ROAD, PROCEED STRAIGHT INTO STORMVOEL STREET, PROCEED AND TURN RIGHT INTO N1 NORTH, PROCEED TURN LEFT AT WALLMANSTHAL OFF RAMP, TURN RIGHT INTO R101 NORTH, PROCEED AND CROSS DOUGLAS ROAD, PROCEED AND TURN LEFT INTO HAMMANSKRAAL/KOPANONG MAIN TAXI RANK.

FROM HAMMANSKRAAL KOPANONG MAIN TAXI RANK, LOAD, TURN RIGHT INTO HERMAN STREET, TURN RIGHT INTO R101, TURN LEFT TOWARDS WALLMANSTHAL ROAD, PROCEED AND TURN RIGHT INTO N1 SOUTH, PROCEED AND TURN LEFT INTO STORMVOEL/MAMELODI OFF RAMP, PROCEED AND TURN LEFT STORMVOEL ROAD, PROCEED AND TURN RIGHT INTO MASAKHANE ROAD, TURN RIGHT INTO ZASM STREET, PROCEE INTO DENNEBOOM MAIN TAXI RANK. OFFLOAD AND LOAD

7.1.1.3 DENNEBOOM STATION MAIN TAXI RANK (Origin), EKANGALA TEMPORARY ALLOCATED TAXI RANK (Destination) - GPTSHMATA1929(1001MY1201D410052123)FROM DENNEBOOM STATION LOAD, TURN RIGHT INTO TSAMAYA ROAD, PROCEED AND TURN LEFT INTO BAVIAAN ROAD,PROCEED AND RIGHT INTO CULLINAN ROAD, PROCEED AND PASS CULLINAN SHOPPING CENTRE, PROCEED AND TURN LEFT INTO BRONKORSPRUIT ROAD, PROCEED AND TURN RIGHT INTO EKANGALA TAXI RANK, OFFLOAD AND LOAD.

RETURN SAME ROUTE

7.1.1.3 DENNEBOOM/MAMELODI EAST TAXI RANK (Origin), WONDERBOOM STATION/WONDERPARK/ROSSLYN (Destination) - GPTSHMATA1931(1001MY1000N800052124)FROM DENNEBOOM/MAMELODI EAST TAXI RANK LOAD, INTO TSAMAYA ROAD PROCEED AND JOIN STORMVOEL PROCEED TURN RIGHT INTO N1 TO PIETERSBURG PROCEED TURN LEFT INTO ZAMBESI DRIVE PROCEED PASS KOLONADE, SINOVILLE PROCEED AND TURN RIGHT INTO LAVENDER ROAD, TURN LEFT INTO ONDERSTEPOORT ROAD TURN LEFT INTO M1 TO PRETORIA PROCEED UPTO WONDERBOOM STATION DROP OFF AND LOAD, TURN RIGHT INTO RACHEL DE BEER STREET PROCEED PASS THERESA PARK DROP OFF, PROCEED ON RACHEL DE BEER, PROCEED AND JOIN BRITS ROAD, CROSS OVER (R80) MABOPANE HIGHWAY TURN RIGHT INTO HEINRICH AVENUE TURN RIGHT INTO WONDERPARK SHOPPING CENTRE DROP OFF AND LOAD, FROM WONDERPARK SHOPPING CENTRE TURN LEFT INTO HEINRICH AVENUE TURN LEFT INTO BRITS ROAD PROCEED AND TURN LEFT INTO R80 MABOPANE HIGHWAY PROCEED UNTIL AT ROSSLYN OFF RAMP TURN LEFT INTO BRITS ROAD PROCEED AND JOIN ROSSLYN ROAD INTO ROSSLYN SHOPPING CENTRE DROP OFF AND LOAD,

RETURN BACK SAME ROUTE TO WONDERBOOM STATION, TURN RIGHT INTO ONDERSTEPOORT ROAD PROCEED AND TURN RIGHT INTO LAVENDER ROAD PROCEED AND TURN LEFT INTO ZAMBESI ROAD PROCEED, PASS SINOVILLE, PASS KOLONADE PROCEED AND TURN RIGHT INTO N1 SOUTH PROCEED AND TURN LEFT INTO STORNVOEL / MAMELODI OFF RAMP PROCEED AND TURN LEFT STORMVOEL ROAD TURN RIGHT INTO MASAKHANE ROAD TURN RIGHT INTO ZASM STREET, TURN RIGHT INTO DENNEBOOM STATION DROP OFF.

7.1.1.3 DENNEBOOM/MAMELODI EAST TAXI RANK (Origin), WONDERBOOM STATION/WONDERPARK/ROSSLYN (Destination) - GPTSHMATA1931A1(1001MY1000N900052125)FROM DENNEBOOM/MAMELODI EAST TAXI RANK LOAD, INTO TSAMAYA ROAD PROCEED AND JOIN STORMVOEL PROCEED TURN RIGHT INTO N1 TO PIETERSBURG PROCEED TURN LEFT INTO ZAMBESI DRIVE PROCEED PASS KOLONADE, SINOVILLE PROCEED

AND TURN RIGHT INTO LAVENDER ROAD, TURN LEFT INTO ONDERSTEPOORT, PROCEED AND PASS AKASIA, PROCEED AND JOIN BRITS ROAD PROCEED AND JOIN ROSSELYN ROAD, PROCEED STRAIGHT INTO ROSSLYN TAXI RANK DROP OFF AND LOAD.

RETURN BACK THE SAME ROUTE. DROP OFF AND LOAD.

7.1.1.3 DENNEBOOM/MAMELODI EAST TAXI RANK (Origin), TEMBISA OAKMOOR TAXI RANK (Destination) -GPTSHMATA1932(1001MY1001MK10052126)FROM DENNEBOOM/MAMELODI EAST TAXI RANK LOAD, PROCEED AND JOIN MASAKHANE ROAD, PROCEED AND JOIN WATLOO ROAD, PROCEED AND JOIN WATER MEYER ROAD, TURN RIGHT INTO N4 WEST, PROCEED AND TURN LEFT INTO N1 SOUTH, PROCEED TURN LEFT INTO JAN SMUTS OFF RAMP (R21) PROCEED AND TURN LEFT INTO OLIFANTSFONTEIN OFF RAMP, TURN RIGHT OLD KEMPTON PARK ROAD DROP OFF, PROCEED STRAIGHT AND TURN LEFT INTO OLD KEMPTON PARK DROP OFF ROAD, TURN RIGHT INTO TEMBISA SOUTH ROAD DROP OFF, PROCEED AND TURN LEFT INTO BRIAN MAZIBUKO STREET DROP OFF, PROCEED STRAIGHT INTO TEMBISA OAKMOOR TAXI RANK DROP OFF AND LOAD.

RETURN BACK THE SAME ROUTE.

7.1.1.3 DENNEBOOM/MAMELODI EAST TAXI RANK (Origin), TEMBISA OAKMOOR TAXI RANK (Destination) -GPTSHMATA1932A1(1001MY1001MK10052127)FROM DENNEBOOM/MAMELODI EAST TAXI RANK LOAD, PROCEED AND JOIN MASAKHANE ROAD, PROCEED AND JOIN WATLOO ROAD, PROCEED AND JOIN WATER MEYER ROAD, TURN RIGHT INTO N4 WEST, PROCEED AND TURN LEFT INTO N1 SOUTH, PROCEED TURN LEFT INTO BOTHA AVENUE, DROP OFF AT IRENE STATION, PROCEED AND JOIN IRENE ROAD, PROCEED STRAIGHT UNTIL AT OLIFANTS FONTEIN ROAD DROP OFF, PROCEED AND PASS TEMBISA HOSPITAL DROP OFF, PROCEED AND JOIN BRIAN MAZIBUKO STREET, PROCEED STRAIGHT INTO TEMBISA OAKMOOR TAXI RANK DROP OFF AND LOAD.

RETURN BACK THE SAME ROUTE.

7.1.1.4 DENNEBOOM STATION MAIN TAXI RANK (Origin), NELLMAPIUS\EXT1,2,3,4 (Destination) -GPTSHMATA1916(1001MY1001PO00052312)FROM DENNEBOOM STATION MAIN TAXI RANK .TURN LEFT INTO MASAKHANE ROAD,JOIN SIMON VERMOOTEN ROAD,DROP OFF AND LOAD,TURN LEFT INTO PRETORIA ROAD,TURN LEFT INTO LOV DRIVE AVENUE INTO NELLMAPIUS. DROP OFF AND LOAD.

RETURN BACK THE SAME ROUTES.

- 1) AOGPGP0114757 2) RG MASEMOLA 8810125641088 9
- 4) LGPGP0165476 Transfer of OL

3) 4546 MOTLOTLEGI STR, NELLMAPIUS X4, PRETORIA, 0122 MAMELODI AMALGAMATED TAXI ASSOCIATION
5) 1 x 15 (Seating)

Gazette Number: GPGTSHW 651 (15 Apr 2014)

- 6)
- 7.1.) Proposed List of Routes
- 7.1.1.) Minibus taxi-type service
- 7.1.1.1. DENNEBOOM STATION MAIN TAXI RANK (Origin), PRETORIA BLOED STREET MAIN TAXI RANK (Destination) -GPTSHMATA1901(1001MY1001OL00052037)FROM DENNEBOOM/MAMELODI EAST TAXI RANK, LOAD, TURN LEFT INTO TSAMAYA ROAD,PROCEED TO WATLOO ROAD, TURN RIGHT INTO OLD PRETORIA ROAD, PROCEED INTO CHURCH STREET, PROCEED AND TURN LEFT INTO PRINSLOO STREET,TURN RIGHT INTO PRETORIUS STREET, TURN RIGHT INTO VANDER WALT STREET, PROCEED AND TURN RIGHT INTO BLOED STREET TAXI RANK, OFFLOAD AND LOAD. OFFLOAD AND LOAD ALL THE WAY.

RETURN ROUTE:

FROM BLOED STREET MAIN TAXI RANK, LOAD, TURN RIGHT INTO PRINSLOO STREET, PROCEED AND TURN LEFT INTO VERMELEUN STREET, PROCEED INTO CHURCH STREET, PROCEED TO OLD PRETORIA ROAD, PROCEED AND TURN LEFT INTO WATLOO ROAD, TURN INTO ZASM STREET, TURN INTO MASAKHANE ROAD, PROCEED AND ENTER DENNEBOOM/ MAMELODI EAST TAXI RANK, OFFLOAD AND LOAD ALL THE WAY.

7.1.1.2. DENNEBOOM/MAMELODI MAIN TAXI RANK (Origin), PRETORIA CBD (Destination) -GPTSHMATA1901A1(1001MY1001OL00052038)ALTERNATIVE 1. FROM DENNEBOOM STATION MAIN TAXI RANK, PROCEED AND JOIN PRETORIUS STREET, COLBAYN, PROCEED AND TURN LEFT INTO HEMILTON ROAD, TURN RIGHT IN EASLYN STREET, PROCEED TO SUNNYSIDE, JOIN SKINNER STREET, TURN RIGHT VAN DER WALT STRET, PROCEED INTO BLOED STREET, PROCEED TO BLOED STREET MAIN TAXI RANK, OFFLOAD ONLY,

RETURN ROUTE: FROM BLOED STREET MAIN TAXI RANK, TURN RIGHT INTO BOOM STREET, TURN RIGHT INTO PRINSLOO STREET, LOAD, PROCEED AND TURN LEFT INTO SCHOEMAN STREET, PROCEED STRAIGHT INTO N4 EAST, TURN LEFT INTO WATERMEYER STREET, PROCEED STRAIGHT INTO WATLOO ROAD, PROCEED AND TURN LEFT INTO ZASM STREET, PROCEED AND TURN RIGHT INTO MASAKHANE STREET, PROCEED AND ENTER DENNEBOOM STATION MAIN TAXI RANK. OFFLOAD AND LOAD.

7.1.1.3. DENNEBOOM STATION MAIN TAXI RANK (Origin), BOSMAN STATION TAXI RANK (Destination) -GPTSHMATA1902(1001MY1001K100052041)FROM DENNEBOOM STATION MAIN TAXI RANK, LOAD, PROCEED STRAIGHT INTO MASAKHANE ROAD, PROCEED STRAIGHT INTO WATLOO ROAD, PROCEED STRAIGHT INTO WATERMEYER ROAD, PROCEED AND TURN RIGHT INTO N4 WEST, PROCEED STRAIGHT INTO PRETORIUS STREET, PROCEED AND TURN LEFT INTO GORDON ROAD, LOAD AND OFFLOAD, PROCEED AND TURN RIGHT INTO DUNCAN STREET, OFFLOAD ONLY, PROCEED AND TURN RIGHT INTO LYNWOOD ROAD, LOAD AND OFFLOAD, PROCEED AND TURN RIGHT INTO PARK STREET, OFFLOAD, PROCEED AND TURN RIGHT INTO STADIUM, PROCEED AND TURN LEFT INTO ANDRIES STREET OFFLOAD PROCEED AND TURN RIGHT INTO BOSMAN STATION MAIN TAXI RANK, LOAD AND OFFLOAD.

RETURN USING SAME ROUTE:

7.1.1.4. DENNEBOOM/MAMELODI EAST TAXI RANK (Origin), MARABASTAD VIA GEZINA/SOUTPAN/CHAMBELIN (Destination) - GPTSHMATA1903(1001MY1001IF00052042)(A) FROM DENNEBOOM TAXI RANK, LOAD, TURN LEFT INTO TSAMAYA ROAD, PROCEED TO STORMVEOL ROAD, PROCEED TO MICHAEL BRINK STREET, TURN LEFT INTO D.F. MALAN, TURN RIGHT INTO H.F VERWOED DRIVE, PROCEED AND TURN RIGHT INTO DR SALVAGE ROAD, PROCEED TURN LEFT INTO BLOED STREET, PROCEED TURN RIGHT INTO JERUSALEM STREET, PROCEED AND ENTER JERUSALEM TAXI RANK, OFFLOAD AND LOAD ALL THE WAY.

RETURN ROUTE:

FROM JERUSALEM TAXI RANK, LOAD, PROCEED TO BOOM STREET, PROCEED AND TURN LEFT INTO DR SALVAGE STREET, PROCEED AND TURN LEFT INTO VOORTREKKER ROAD, PROCEED TURN RIGHT INTO FREDERIKA STREET, PROCEED AND STURN RIGHT INTO FRATES STREET, PROCED AND TURN LEFT INTO MICHAEL BRIK, PROCEED TO STORMVOEL ROAD, PROCEED AND TURN RIGHT INTO MASAKHANE ROAD, PROCEED AND TURN RIGHT INTO ZASM STREET, TURN RIGHT INTO MASAKHANE STREET, PROCEED AND ENTER DENNEBOOM TAXI RANK, OFFLOAD AND LOAD ALL THE WAY.

1

7.1.1.5. DENNEBOOM/MAMELODI EAST TAXI RANK (Origin), MARABASTAD VIA GEZINA/SOUTPAN/CHAMBELIN (Destination) - GPTSHMATA1903A1(1001MY1001IF00052044)FROM DENNEBOOM TAXI RANK, LOAD, TURN LEFT INTO TSAMAYA ROAD, PROCEED TO STORMVOEL, PROCEED AND TURN LEFT INTO SOUTPAN ROAD, PROCEED TO BLOED STREET, OFFLOAD ONLY, TURN RIGHT INTO JERUSALEM STREET, PROCEED AND

This gazette is also available free online at **www.gpwonline.co.za**

ENTER JERUSALEM TAXI RANK, OFFLOAD AND LOAD ALL THE WAY.

RETURN ROUTE:

FROM JERUSALEM TAXI RANK, LOAD, TURN RIGHT INTO BOOM STREET, PROCEED TO DR SALVAGE, PROCEED TO SOUTPAN ROAD, PROCEED AND TURN LEFT INTO SOUTPAN, PROCEED INTO MICHAEL BRINK, PROCEED TO STORMVOEL, PROCEED TO MASAKHANE ROAD, PROCEED AND TURN RIGHT INTO ZASM STREET, TURN RIGHT INTO MASAKHANE STREET, PROCEED AND ENTER DENNEBOOM TAXI RANK, OFFLOAD AND LOAD ALL THE WAY.

7.1.1.6. DENNEBOOM/MAMELODI EAST TAXI RANK (Origin), MARABASTAD VIA GEZINA/SOUTPAN/CHAMBELIN (Destination) - GPTSHMATA1903A2(1001MY1001IF00052045)FROM DENNEBOOM TAXI RANK, TURN RIGHT INTO TSAMAYA ROAD, PROCEED TO STORMVOEL ROAD,PROCEED TO MICHAEL BRINK, TURN LEFT INTO CHAMBERLIAN ROAD, PROCEED TURN RIGHT INTO SOUTPAN ROAD,PROCEED TO BLOED STREET, OFFLOAD ONLY, TURN RIGHT INTO JERUSALEM STREET, PROCEED AND ENTER JERUSALEM TAXI RANK, OFFLOAD AND LOAD ALL THE WAY.

RETURN ROUTE:

FROM JERUSALEM TAXI RANK, LOAD, TURN RIGHT INTO BOOM STREET, PROCEED TO DR SALVAGE, PROCEED TO SOUTPAN ROAD, PROCEED AND TURN LEFT INTO SOUTPAN, PROCEED TO STORMVOEL, PROCEED TO MASAKHANE ROAD, PROCEED AND TURN RIGHT INTO ZASM STREET, TURN RIGHT INTO MASAKHANE STREET, PROCEED AND ENTER DENNEBOOM TAXI RANK, OFFLOAD AND LOAD ALL THE WAY

7.1.1.7. DENNEBOOM/MAMELODI EAST TAXI RANK (Origin), MARABASTAD VIA GEZINA/SOUTPAN/CHAMBELIN (Destination) - GPTSHMATA1903A3(1001MY1001IF00052051)FROM MAMELODI EAST TAXI RANK, LOAD, TURN LEFT INTO TSAMAYA ROAD, TURN RIGHT INTO CROSS ROAD, PROCEED INTO LEDWABA STREET, PROCEED INTO SIBANDA STREET, TURN RIGHT INTO TSAMAYA ROAD, PASS DENNEBOOM TAXI RANK, PROCEED TO STORMVEOL ROAD, PROCEED TO MICHAEL BRINK STREET, TURN LEFT INTO D.F. MALAN, TURN RIGHT INTO H.F VERWOED DRIVE, PROCEED AND TURN RIGHT INTO DR SALVAGE ROAD, PROCEED TURN LEFT INTO BLOED STREET, PROCEED TURN RIGHT INTO JERUSALEM STREET, PROCEED AND ENTER JERUSALEM TAXI RANK, OFFLOAD AND LOAD ALL THE WAY.

RETURN ROUTE:

FROM JERUSALEM TAXI RANK, LOAD, PROCEED TO BOOM STREET, PROCEED AND TURN LEFT INTO DR SALVAGE STREET, PROCEED AND TURN LEFT INTO VOORTREKKER ROAD, PROCEED TURN RIGHT INTO FREDERIKA STREET, PROCEED AND TURN RIGHT INTO FRATES STREET, PROCEED AND TURN LEFT INTO MICHAEL BRINK, PROCEED TO STORMVOEL ROAD, PROCEED AND TURN RIGHT INTO MASAKHANE ROAD, PROCEED INTO TSAMAYA ROAD, TURN LEFT INTO SIBANDA STREET, TURN RIGHT INTO LEDWABA STREET, PROCEED INTO CROSS ROAD, PROCEED AND TURN LEFT INTO TSAMAYA ROAD, PROCEED AND ENTER MAMELODI EAST TAXI RANK, OFFLOAD AND ALL THE WAY.

7.1.1.8. DENNEBOOM/MAMELODI EAST TAXI RANK (Origin), MARABASTAD VIA GEZINA/SOUTPAN/CHAMBELIN (Destination) - GPTSHMATA1903A4(1001MY1001IF00052052)FROM MAMELODI EAST TAXI RANK, LOAD, TURN LEFT INTO TSAMAYA ROAD, TURN RIGHT INTO CROSS ROAD, PROCEED INTO LEDWABA STREET, PROCEED INTO SIBANDA STREET, TURN RIGHT INTO TSAMAYA ROAD, PASS DENNEBOOM TAXI RANK, PROCEED TO STORMVEOL ROAD, TURN LEFT INTO SOUTPAN ROAD, PROCEED TO DR SALVAGE ROAD, PROCEED STRAIGHT INTO BLOED STREET, OFFLOAD AND LOAD, PROCEED AND TURN RIGHT INTO JERUSALEM STREET, PROCEED AND ENTER MARABASTAD MAIN TAXI RANK, OFFLOAD AND LOAD.

RETURN USING SAME ROUTE

7.1.1.9. NELLMAPIUS TAXI RANK (Origin), MARABASTAD\JERUSELEM TAXI RANK (Destination) -GPTSHMATA1904(1000PO1001IF00052069)FROM NELLMAPIUS TOWNSHIP MAIN TAXI RANK, LOAD, PROCEED TO ALWYN STREET, TURN RIGHT INTO OLD PRETORIA STREET,TURN RIGHT INTO HANS STRYDOM, TURN RIGHT INTO N4 WEST,PROCEED TO PRETORIUS STREET, PROCEED AND TURN RIGHT INTO BOSMAN STREET,PROCEED TURN LEFT INTO BLOEDSTREET, PROCEED TURN RIGHT INTO JERUSALEM STREET, PROCEED AND ENTER JERUSALEM TAXI RANK, OFFLOAD AND LOAD.

RETURN ROUTE:

FROM JERUSALEM TAXI RANK, LOAD, PROCEED TO BOOM STREET, PROCEED AND TURN RIGHTY INTO ANDRIES STREET, PROCEED AND TUR NLEFT INTO SCHOEMAN STREET, PROCEED TO N2 EAST, PROCEED, TURN HANS STRYDOM STREET, PROCEED AND TURN LEFT INTO OLD PRETORIA ROAD, PROCEED AND TURN ALWYN STREET, PROCEED AND ENTER NELLMAPIUS TOWN, OFFLAOD AND LOAD ALL THE WAY.

7.1.1.1 NELLMAPIUS MAIN TAXI RANK (Origin), PRINSLOO TEMPORARY ALLOCATED TAXI RANK (Destination) -

GPTSHMATA1905(1000PN1000LT00052070)FROM NELLMAPIUS MAIN TAXI RANK, LOAD, PROCEED TO ALWYN STREET, TURN RIGHT INTO OLD PRETORIA ROAD, PROCEED TO CHURCH STREET, PROCEED AND TUR NLEFT IJNTO PRINSLOO STREET, TURN RIGHT INTO PRETORIA STREET, PROCEED AND TURN RIGHT INTO VANDERWALT STREET, PROCEED TO BLOED TAXI RANK, OFFLOAD, PROCEED AND TURN RIGHT INTO BOOM STREET, PROCEED INTO PRINSLOO STREET, AND ENTER PRINSLOO STREET TEMPORARY RANK, OFFLOAD AND LOAD ALL THE WAY.

RETURN ROUTE:

FROM PRINSLOO STREET TEMPORARY TAXI RANK, LOAD, PROCEED AND TURN LEFT INTO CHURCH STREET, PROCEED TO OLD PRETORIA ROAD, PROCEED AND TURN LEFT INTO ALWYN STREET, AND ENTER NELLMAPIUS TAXI RANK, OFFLOAD AND LOAD ALL THE WAY.

7.1.1.1 NELLMAPIUS MAIN TAXI RANK (Origin), BOSMAN STATION TAXI RANK (Destination) -GPTSHMATA1906(1000PN10012J00052071)FROM NELLMAPIUS TAXI RANK, LOAD, PROCEED TO ALWYN STREET, TURN LEFT INTO LESEDI STREET, PROCEED TO OLD PRETORIA ROAD, TURN LEFT INTO SIMON VERMOTEN, PROCEED AND TURN RIGHT INTO N4, PROCEED TO PRETORIUS STREET, TURN LEFT INTO PAUL KRUGER STREET,TURN RIGHT INTO SCHIDING STREET,PROCEED TO BOSMAN STATION, OFFLOAD,

RETURN BY TURNING RIGHT INTO JACOB MAREE STREET, TURN RIGHT INTO SCHOEMAN STREET, BACK INTO N4 EAST, PROCEED TURN LEFT INTO SIMON VERMOTEN, PROCEED AND TURN RIGHT INTO OLD PRETORIA ROAD, PROCEED AND ENTER NELLMAPIUS TAXI RANK, OFFLOAD AND LOAD ALL THE WAY.

7.1.1.1 NELLMAPIUS MAIN TAXI RANK (Origin), PRETORIA BLOED STREET MAIN TAXI RANK (Destination) -GPTSHMATA1907(1000PN10010L00052072)FROM NELLMIPIUS TAXI RANK, LOAD, PROCEED INTO ALWYN STREET, TURN RIGHT INTO OLD PRETORIA ROAD, PROCEED AND TURN LEFT INTO WATERMEYER ROAD, PROCEED AND TURN RIGHT INTO N4 WEST, PROCEED TO PRETORIA STREET, PROCEED AND TURN RIGHT INTO BEATRICE STREET, PROCEEDAND TURN LEFT INTO DR SALVAGE ROAD, PROCEED TO BLOED STREET, OFFLOAD AND LOAD ALL THE WAY.

RETURN ROUTE:

FROM BLOED STREET, LOAD, TURN RIGHT INTO BOOM STREET, PROCEED AND TURN RIGHT INTO PRINSLOO STREET, PROCEED AND TURN RIGHT INOT PRINSLOO STREET, PROCEED AND TURN LEFT INTO WATERMEYER ROAD, PROCEED AND TURN RIGHT INTO PRETORIA ROAD, PROCEED AND TURN LEFT INTO ALWYN STREET, PROCEED AND ENTER NELLMAPIUS TAXI RANK, OFFLOAD AND LOAD ALL THE WAY.

7.1.1.1 NELLMAPIUS MAIN TAXI RANK (Origin), PRETORIA BLOED STREET MAIN TAXI RANK (Destination) -GPTSHMATA1907A1(1000PN10010L00052073)FROM NELLMIPIUS TAXI RANK, LOAD, PROCEED ALWYN STREET, TURN RIGHT INTO OLD PRETORIA ROAD, PROCEED TRURN RIGHT INTO SILVERTON OAKLAND ROAD, PROCEED TO STORMVOEL ROAD, PROCEED TO MICHAEL BRINK ROAD, PROCEED AND TURN LEFT INTO H.F. VERWOED DRIVE, PROCEED AND TURN RIGHT INTO DOCTOR SAVAGE ROAD, PROCEDD TO BLOED STREET RANK OFFLOAD AND LOAD ALL THE WAY.

RETURN ROUTE:

FROM BLOED STREET TAXI RANK, TURN RIGHT INTO BOOM STREET, PROCEED TO DR SALVAGE ROAD, TURN LEFT INOT VOORTREKKER ROAD, PROCEED TURN RIGHT INTO FREDERIKA STREET, PROCEED AND TURN RIGHT INTO FRATES DRIVE, TURN LEFT INTO MICHAEL BRINK STREET, PROCEED TO STORMVOEL ROAD, PROCEED AND TURN RIGHT INTO SILVERTON AUCKLAND ROAD, PROCEED AND TURN RIGHT INTO PRETORIA ROAD, PROCEED AND TURN LEFT INTO ALWYN ROAD, PROCEED AND ENTER NELLMAPIUS TAXI RANK, OFFLOAD AND LOAD ALL THE WAY.

7.1.1.1 DENNEBOOM STATION MAIN TAXI RANK (Origin), BUFFERZONE/IKAGENG/PHOMOLONG/MAMELODI EXTENSION 6 TEMPORARY ALLOCATED TAXI RANK (Destination) -GPTSHMATA1908(1001MY1000GX00052074)FROM DENNEBOOM STATION MAIN TAXI RANK, LOAD, TURN RIGHT INTO TSAMAYA ROAD PROCEED INTO SERAPENG STREET, PASS MAMELODI DAY HOSPITAL PROCEED ,TURN LEFT INTO MOTIMALENYORA STREET, DROP OFF AND LOAD,PROCEED AND TURN RIGHT INTO POLOMETSI STREET, DROP OFF AND LOAD,TURN RIGHT INTO MOLOKOLOKO STREET DROP OFF AND LOAD ,PROCEED TURN RIGHT INTO HINTER LAND DRIVE,PROCEED AND PASS HANS STRYDOM ROAD, DROP OFF AND LOAD,PROCEED AND CHANGE INTO MOHWELERENG STREET PROCEED UP TO HANS STRYDOM ROAD DROP OFF AND LOAD.

RETURN BACK USING THE SAME ROUTES LOAD.

7.1.1.1 DENNEBOOM STATION MAIN TAXI RANK (Origin), SHELL GARAGE\PHOMOLONG\EXT 6 TEMPORARY ALLOCATED TAXI RANK (Destination) - GPTSHMATA1909(1001MY1000GX00052075)FROM DENNEBOOM STATION MAIN TAXI RANK, LOAD, TURN RIGHT INTO TSAMAYA ROAD PROCEED AND TURN RIGHT INTO HINTER LAND

DRIVE PROCEED AND PASS HANS STRYDOM ROAD, DROP OFF AND LOAD, PROCEED AND CHANGE INTO MOHWELERENG STREET PROCEED UP TO HANS STRYDOM ROAD DROP OFF AND LOAD.

RETURN1:

FROM MAHWELERENG TURN LEFT INTO HANS STRYDOM ROAD, PROCEED TURN RIGHT INTO HINTER LAND DRIVE, PROCEED TURN LEFT INTO TSAMAYA ROAD PROCEED TURN LEFT INTO DENNEBOOM MAIN TAXI RANK, DROP OFF AND LOAD.

- 7.1.1.1 DENNEBOOM STATION MAIN TAXI RANK (Origin), LION BRIDGE\MOTIMALENYORA\EXT 4 TEMPORARY ALLOCATED TAXI RANK (Destination) - GPTSHMATA1910(1001MY1001MY00052076)FROM DENNEBOOM STATION MAIN TAXI RANK .TURN RIGHT INTO TSAMAYA ROAD PROCEED AND TURN RIGHT INTO PHIRI STREET PROCEED TURN LEFT INTO HINTER LAND DRIVE PROCEED AND TURN LEFT INTO BROADWAY DRIVE ,PROCEED AND JOIN PHATUDI STREET,PROCEED TURN LEFT INTO TSAMAYA ROAD ,PROCEED NAD TURN LEFT INTO THE DENNEBOOM MAIN TAXI RANK.DROP OFF AND LOAD.
- 7.1.1.1 DENNEBOOM STATION MAIN TAXI RANK (Origin), PHASE 5\RDP\LUSAKA\EXT11\EXT 5 TEMPORARY ALLOACTED TAXI RANK (Destination) - GPTSHMATA1911(1001MY1205RN00052079)FROM DENNEBOOM STATION MAIN TAXI RANK .TURN RIGHT INTO TSAMAYA ROAD PROCEED AND TURN RIGHT INTO SHILOBANE STREET DROP OFF AND LOAD,PROCEED TURN LEFT INTO HANS STRYDOM ROAD,PROCEED AND TURN RIGHT INTO HECTOR PIETERSON DRIVE DROP OFF AND LOAD.

RETURN BACK USING THE SAME ROUTES.

- 7.1.1.1 DENNEBOOM STATION MAIN TAXI RANK (Origin), MAHUBE\EXT10\EXT17 TEMPORARY ALLOCATED TAXI RANK (Destination) - GPTSHMATA1912(1001MY1000NP00052081)FROM DENNEBOOM STATION MAIN TAXI RANK .TURN RIGHT INTO TSAMAYA ROAD PROCEED AND TURN RIGHT INTO MALULEKE STREET, JOIN HANS STRYDOM,TURN LEFT IN TSAMAYA ROAD PROCEED AND TURN LEFT INTO DENNEBOOM STATION MAIN TAXI RANK.
- 7.1.1.1 DENNEBOOM STATION MAIN TAXI RANK (Origin), SANDS\MASEKO TEMPORARY ALLOCATED TAXI RANK (Destination) - GPTSHMATA1913(1001MY138EEQ00052086)FROM DENNEBOOM STATION MAIN TAXI RANK .TURN RIGHT INTO TSAMAYA ROAD PROCEED AND TURN LEFT INTO DR REBEIRO DRIVE, TURN RIGHT INTO SHABANGU STREET, AND PROCEED PASS MASEKO SHOPPING CENTRE, PROCEED AND JOIN TSOMO STREET, TURN LEFT INTO SIBANDA STREET, DROP OFF AND LOAD PROCEED TO WATERKLOOF STREET.THEN JOIN TSAMAYA ROAD, DROP OFF AND LOAD, THE PROCEED TO DENNEBOOM STATION MAIN TAXI RANK,

RETURN BACK USING THE SAME ROUTES.

7.1.1.2 DENNEBOOM STATION MAIN TAXI RANK (Origin), SANDS\KUBONE TEMPORARY ALLOCATED TAXI RANK (Destination) - GPTSHMATA1914(1001MY138AP600052094)FROM DENNEBOOM STATION MAIN TAXI RANK .TURN LEFT INTO TSAMAYA ROAD ,TURN RIGHT INTO MAKHUBELA STREET,DROP OFF AND LOAD ,JOIN KUBONE STREET,PROCEED INTO H.M PITJE STREET,TURN LEFT INTO TSOMO STREET DROP OFF AND LOAD,PROCEED TO BALEBOGENG CENTRE,DROP OFF AND LOAD.

RETURN BACK USING THE SAME ROUTES.

7.1.1.2 DENNEBOOM STATION MAIN TAXI RANK (Origin), NEW ROAD\B3 TEMPORARY ALLOCATED TAXI RANK (Destination) - GPTSHMATA1915(1001MY13743Y00052095)FROM DENNEBOOM STATION MAIN TAXI RANK LOAD, TURN LEFT INTO TSAMAYA ROAD, TURN RIGHT INTO MAKHUBELA STREET, DROP OFF AND LOAD, TURN LEFT INTO SHABANGU STREET, DROP OFF AND LOAD, TURN RIGHT INTO SIBANDA STREET, DROP OFF AND LOAD, PROCEED AND TURN RIGHT INTO MASEHLE STREET, DROP OFF AND LOAD, TURN RIGHT INTO KUBONE STREET, DROP OFF AND LOAD,

RETURN

FROM KUBONE STREET, PROCEED INTO MAKHUBELA STREET, DROP OFF AND LOAD, PROCEED AND TURN LEFT INTO TSAMAYA ROAD, DROP OFF AND LOAD, TURN RIGHT INTO DENNEBOOM STATION MAIN TAXI RANK.DROP OFF AND LOAD.

7.1.1.2 DENNEBOOM/MAMELODI EAST TAXI RANK (Origin), WATERKLOOF VIA HYPERAMA (INFORMALTAXI RANK) (Destination) - GPTSHMATA1917(1001MY1205O400052097)FROM DENNEBOOM/MAMELODI EAST TAXI RANK LOAD, PROCEED INTO MASAKHANE ROAD, DROP OFF AND LOAD PROCEED AND JOIN WATLOO ROAD, DROP

OFF AND LOAD, PROCEED AND JOIN WATER MEYER STREET, DROP OFF AND LOAD, TURN LEFT INTO GLENWOOD ROAD, DROP OFF AND LOAD PROCEED AND TURN RIGHT INTO INGERSOL ROAD DROP OFF AND LOAD, PROCEED AND JOIN LOIS AVENUE DROP OFF AND LOAD, PROCEED STRAIGHT AND TURN RIGHT INTO HYPERAMA SHOPPING CENTRE DROP OFF AND LOAD.

RETURN BACK THE SAME ROUTE TO DENNEBOOM/ MAMELODI EAST TAXI RANK DROP OFF AND LOAD.

7.1.1.2 DENNEBOOM/MAMELODI EAST TAXI RANK (Origin), WATERKLOOF VIA LYNWOOD ROAD (BROOKLYN SHOPPING CENTRE) (Destination) - GPTSHMATA1918(1001MY1205O400052098)FROM DENNEBOOM/MAMELODI EAST TAXI RANK LOAD, PROCEED INTO MASAKHANE ROAD, PROCEED AND JOIN WATLOO ROAD, PROCEED AND JOIN WATER MEYER ROAD DROP OFF AND LOAD, PROCEED AND JOIN LYNBURG STREET DROP OFF AND LOAD, PROCEED AND TURN LEFT INTO GLENWOOD ROAD DROP OFF AND LOAD, TURN RIGHT INTO LYNWOOD ROAD DROP OFF AND LOAD, PROCEED STRAIGHT AND TURN LEFT INTO DUNCAN ROAD DROP OFF AND LOAD, TURN LEFT INTO CROWN STREET DROP OFF AND LOAD, PROCEED AND TURN RIGHT INTO BROOKLYN SHOPPING CENTRE DROP OFF AND LOAD.

RETURN BACK THE SAME ROUTE, DROP OFF AND LOAD.

7.1.1.2 DENNEBOOM/MAMELODI EAST TAXI RANK (Origin), ERASMUS KLOOF TAXI RANK (Destination) -GPTSHMATA1919(1001MY10011Q00052099)FROM DENNEBOOM/MAMELODI EAST TAXI RANK LOAD, PROCEED INTO MASAKHANE ROAD, TURN LEFT INTO SIMON VER MOOTEN ROAD DROP OFF AND LOAD, PROCEED STRAIGHT AND TURN LEFT INTO LYNWOOD ROAD DROP OFF AND LOAD, TURN RIGHT INTO HANS STRYDOM ROAD DROP OFF AND LOAD, PROCEED AND TURN LEFT INTO DELFY STREET DROP OFF AND LOAD, PROCEED AND TURN RIGHT INTO RUBEN STEIN ROAD DROP OFF AND LOAD, PROCEED STRAIGHT INTO ERASMUS KLOOF TAXI RANK DROP OFF AND LOAD.

RETURN BACK THE SAME ROUTE, AND DROPPING OFF AND LOAD.

7.1.1.2 DENNEBOOM/MAMELODI EAST TAXI RANK (Origin), SILVERLAKE TEMORARY ALLOCATED TAXI RANK (Destination) - GPTSHMATA1920(1001MY1000MM00052112)FROM DENNEBOOM/MAMELODI EAST TAXI RANK LOAD, PROCEED AND JOIN MASAKHANE ROAD, PROCEED AND JOIN SIMON VER MOOTEN ROAD DROP OFF AND LOAD, PROCEED AND TURN LEFT INTO LYNWOOD ROAD DROP OFF AND LOAD, PROCEED AND PASS HANSDRIJDOM ROAD, PROCEED STRAIGHT INTO SILVERLAKE TEMPORARY ALLOCATED TAXI RANK DROP OFF AND LOAD.

RETURN

FROM SILVERLAKE TEMPORARY ALLOCATED TAXI RANK LOAD, PROCEED AND JOIN LYNWOOD ROAD, PROCEED STRAIGHT AND TURN RIGHT INTO SIMON VER MOOTEN ROAD DROP OFF AND LOAD, PROCEED AND JOIN ZASAM STREET DROP OFF AND LOAD, PROCEED AND TURN RIGHT INTO MASAKHANE ROAD, PROCEED INTO DENNEBOOM/MAMELODI EAST TAXI RANK.

7.1.1.2 DENNEBOOM/MAMELODI EAST TAXI RANK (Origin), SILVERLAKE TEMORARY ALLOCATED TAXI RANK (Destination) - GPTSHMATA1920A1(1001MY1000MM00052113)FROM DENNEBOOM/MAMELODI EAST TAXI RANK LOAD, PROCEED INTO MASAKHANE ROAD, PROCEED AND JOIN SIMON VER MOOTEN ROAD DROP OFF AND LOAD, PROCEED AND TURN LEFT INTO OLD PRETORIA ROAD DROP OFF AND LOAD, PROCEED AND TURN RIGHT INTO LIBERTAS ROAD DROP OFF AND LOAD, PROCEED AND TURN LEFT INTO STELLENBERG ROAD DROP OFF AND LOAD, PROCEED AND PASS HANSDRIJDOM ROAD, PROCEED INTO TRADE CENTRE DROP OFF AND LOAD.

RETURN BACK THE SAME ROUTE, DROP OFF AND LOAD.

7.1.1.2 DENNEBOOM/MAMELODI EAST TAXI RANK (Origin), CONSTANTIA PARK TEMPORARY ALLOCATED TAXI RANK (Destination) - GPTSHMATA1921(1001MY1205OE00052114)FROM DENNEBOOM/MAMELODI EAST TAXI RANK LOAD, PROCEED AND JOIN MASAKHANE ROAD, PROCEED AND JOIN SIMON VER MOOTEN ROAD DROP OFF AND LOAD, PROCEED AND TURN RIGHT INTO LYNWOOD ROAD DROP OFF AND LOAD, PROCEED AND TURN LEFT INTO GENERAL LOUIS BOTHA AVENUE DROP OFF AND LOAD, PROCEED STRAIGHT AND TURN LEFT INTO ATTER BURY ROAD DROP OFF AND LOAD, PROCEED TURN RIGHT INTO WINDSOR DRIVE DROP OFF AND LOAD, PROCEED AND TURN RIGHT INTO JAQUELINE STREET DROP OFF AND LOAD, PROCEED TURN LEFT INTO SERENE STREET DROP OFF AND LOAD, PROCEED AND TURN LEFT INTO SERENE STREET DROP OFF AND LOAD, PROCEED AND TURN LEFT INTO ISIE SMUTS STREET DROP OFF AND LOAD, PROCEED AND TURN LEFT INTO DUVERNOY STREET DROP OFF AND LOAD, PROCEED STRAIGHT INTO CONSTANTIA PARK TEMPORARY ALLOCATED TAXI RANK DROP OFF AND LOAD.

RETURN BACK THE SAME ROUTE, DROP OFF AND LOAD.

7.1.1.2 DENNEBOOM/MAMELODI EAST TAXI RANK (Origin), ELARDUSPARK VIA MORELETA PARK TEMPORARY ALLOCATED TAXI RANK (Destination) - GPTSHMATA1922(1001MY1205MT00052115)FROM DENNEBOOM/MAMELODI EAST TAXI RANK LOAD, PROCEED AND JOIN MASAKHANE ROAD, PROCEED AND JOIN WATLOO ROAD, PROCEED AND JOIN WATER MEYER STREET DROP OFF AND LOAD, PROCEED AND TURN RIGHT INTO CUSSONIA STREET DROP OFF AND LOAD, PROCEED AND TURN LEFT INTO MEIRING NAUDE STREET DROP OFF AND LOAD, PROCEED AND CROSS LYNWOOD ROAD, PROCEED STRAIGHT INTO N1 SOUTH, PROCEED STRIAGHT AND TURN LEFT INTO DELMAS OFF RAMP, TURN RIGHT INTO ELARDUS PARK SHOPPING CENTRE DROP OFF AND LOAD.

RETURN BACK THE SAME ROUTE, DROP OFF AND LOAD.

7.1.1.2 DENNEBOOM/MAMELODI EAST TAXI RANK (Origin), WOODLOANDS/MORELETA EAST TEMPORARY ALLOCATED TAXI RANK (Destination) - GPTSHMATA1923(1001MY1205MW00052116)FROM DENNEBOOM/MAMELODI EAST TAXI RANK LOAD, PROCEED AND JOIN MASAKHANE ROAD, TURN LEFT INTO SIMON VER MOOTEN ROAD DROP OFF AND LOAD, PROCEED AND TURN LEFT INTO OLD PRETORIA ROAD DROP OFF AND LOAD, PROCEED TURN RIGHT INTO LIBERTAS ROAD DROP OFF AND LOAD, PROCEED TURN LEFT INTO STELLENBERG AVENUE DROP OFF AND LOAD, PROCEED AND TURN RIGHT INTO HANS STRYDOM ROAD DROP OFF AND LOAD, PROCEED AND TURN LEFT INTO OLYMPUS DRIVE DROP OFF AND LOAD, PROCEED AND JOIN DEVILLE BOIS MARVIL DRIVE DROP OFF AND LOAD, PROCEED AND PASS WOOD LANDS BOULEVARD AND GOLF COURT DROP OFF AND LOAD, PROCEED STRAIGHT UPTO OLIVEWOOD CENTRE DROP OFF AND LOAD, PROCEED STRAIGHT UPTO ELARDUS PARK SHOPPING CENTRE DROP OFF AND LOAD.

RETURN BACK THE SAME ROUTE, DROP OFF AND LOAD.

7.1.1.3 DENNEBOOM/MAMELODI EAST TAXI RANK (Origin), ONBEKEND/WELBEKEND TEMPORARY ALLOCATED TAXI RANK (Destination) - GPTSHMATA1924(1001MY1205UD00052118)FROM DENNEBOOM/MAMELODI EAST TAXI RANK LOAD, PROCEED AND JOIN MASAKHANE ROAD, PROCEED AND JOIN SIMON VER MOOTEN ROAD DROP OFF AND LOAD, PROCEED AND TURN LEFT INTO LYWOOD ROAD DROP OFF AND LOAD, PROCEED AND TURN RIGHT INTO HANS STRYDOM ROAD DROP OFF AND LOAD, PROCEED AND TURN LEFT INTO GARSFONTEIN ROAD DROP OFF AND LOAD, PROCEED AND PASS PRETORIA EAST HOSPITAL DROP OFF AND LOAD, PASS WOODLANDS BOULEVARD, MOOIKLOOF, RIETFONTIEN, GROOTFONTEIN, TIERPOORT, PROCEED AND TURN LEFT INTO R25 TO BRONKHORSPRUIT, PROCEED AND TURN LEFT INTO M6(LYNWOOD ROAD) DROP OFF AND LOAD.

RETURN BACK THE SAME ROUTE, DROP OFF AND LOAD.

7.1.1.3 DENNEBOOM/MAMELODI EAST TAXI RANK (Origin), BROOKLYN TAXI RANK (Destination) -GPTSHMATA1925(1001MY1000L300052119)FROM DENNEBOOM/MAMELODI EAST TAXI RANK LOAD, PROCEED AND JOIN MASAKHANE ROAD, PROCEED AND JOIN SIMON VER MOOTEN ROAD DROP OFF AND LOAD, PROCEED AND TURN RIGHT INTO N4, TO PRETORIA, PROCEED AND TURN LEFT INTO GORDON ROAD DROP OFF AND LOAD, PROCEED AND JOIN DUNCAN ROAD DROP OFF AND LOAD, PROCEED UPTO BROOKLYN SHOPPING CENTRE TAXI RANK DROP OFF AND LOAD.

RETURN ROUTE:

FROM BROOKLYN SHOPPING CENTRE TAXI RANK LOAD, PROCEED INTO DUNCAN STREET, PROCEED AND TURN RIGHT INTO LYNWOOD ROAD DROP OFF AND LOAD, PROCEED AND TURN LEFT INTO LYNBURN ROAD DROP OFF AND LOAD, PROCEED TURN RIGHT INTO WATER MEYER STREET DROP OFF AND LOAD, PROCEED AND JOIN WATLOO ROAD, TURN LEFT INTO ZASM ROAD, PROCEED STRAIGHT INTO DENNEBOOM/MAMELODI EAST TAXI RANK.

7.1.1.3 DENNEBOOM/MAMELODI EAST TAXI RANK (Origin), CENTURION TAXI RANK (Destination) -GPTSHMATA1926(1001MY1001KT00052120)FROM DENNEBOOM/MAMELODI EAST MAIN TAXI RANK, LOAD, PROCEED INTO MASAKHANE ROAD, PROCEED INTO WATLOO ROAD, PROCEED INTO WATERMEYER ROAD, PROCEED AND TURN RIGHT INTO N4 WEST, PROCEED ANDD TURN LEFT INTO N1 SOUTH, PROCEED AND OFFRAMP LEFT INTO JOHN VOSTER DRIVE, PROCEED AND TURN RIGHT INTO LENCHEN AVENUE, TURN LEFT INTO SOUTH STREET, TURN LEFT INTO CENTURION MAIN TAXI RANK, OFFLOAD AND LOAD.

RETURN TRIP.

FROM CENTURION MAIN TAXI RANK, LOAD, TURN RIGHT INTO SOUTH STREET, PROCEED AND TURN RIGHT INTO HEUEEL STREET, PROCEED AND TURN LEFT INTO JOHN VOSTER DRIVE, PROCEED AND TURN LEFT INTO N1 NORTH, PROCEED AND TURN LEFT INTO N4 EAST, PROCEED AND TURN LEFT INTO WATERMEYER ROAD, PROCEED AINTO WATLOO ROAD, TURN LEFT INTO ZASM STREET, PROCEED AND TURN RIGHT INTO MASAKHANE ROAD, PROCEED AND ENTER DENNEBOOM STATION MAIN TAXI RANK, OFFLOAD AND LOAD, 7.1.1.3 DENNEBOOM/MAMELODI EAST TAXI RANK (Origin), MIDRAND/ALEXANDRA/SANDTON CITY (Destination) -GPTSHMATA1927(1001MY1001KO10052121)FROM DENNEBOOM/MAMELODI EAST MAIN TAXI RANK, LOAD, PROCEED INTO MASAKHANE ROAD, PROCEED INTO WATLOO ROAD, PROCEED STRAIGHT INTO WATERMEYER ROAD, PROCEED AND TURN RIGHT INTO N4 WEST, PROCEED AND TURN LEFT N1 SOUTH, PROCEED AND PASS CENTURION, PROCEED TURN LEFT INTO OLD JOHANNESBURG ROAD, PROCEED AND TURN RIGHT INTO BRAKFONTEIN ROAD, PROCEED AND TURN LEFT INTO OLD JOHANNESBURG ROAD, PROCEED AND TURN RIGHT INTO R562 WEST, TURN LEFT INTO NOORDWYK LEYER ROAD, PLROCEED AND TURN LEFT INTO VODACOM BOULEVARD, OFFLOAD ONLY, TURN BACK INTO BOULEVARD ROAD, PROCEED AND TURN LEFT INTO NOORDWYK LEYER ROAD, PROCEED AND TURN LEFT INTO NEW ROAD AVENUE, PROCEED AND TURN RIGHT INTO OLD PRETORIA MAIN ROAD, PROCEED AND TURN LEFT INTO SUID STREET, PROCEED INTO MIDRAND TAXI RANK, OFFLOAD ONLY, TURN RIGHT INTO SUID STREET, TURN LEFT INTO OLD PRETORIA MAIN ROAD, PROCEED AND TURN RIGHT INTO ALLENDALE ROAD, TURN LEFT MI SOUTH, PROCEED AND OFFRAMP LEFT INTO WOODMEAD ROAD, PROCEED AND TURN LEFT INTO WOODMEAD DRIVE, PROCEED AND TURN RIGHT INTO PRETORIA MAIN ROAD, PROCEED AND TURN LEFT INTO WATT AVENUE, PROCEED AND TURN LEFT INTO THIRD AVENUE, PROCEED INTO ALEXANDER MAIN TAXI RANK, OFFLOAD ONLY, PROCEED AND TURN RIGHT INTO THIRD AVENUE, PROCEED AND TURN LEFT INTO OLD PRETORIA MAIN ROAD, PROCEED AND TURN RIGHT INTO M85 (ARTRIGHT DRIVE), PROCEED AND TURN LEFT INTO KATHERINE AVENUE, TURN RIGHT SANDTON CITY MAIN TAXI RANK, OFFLOAD AND LOAD.

RETURN BACK USING SAME ROUTE.

7.1.1.3 DENNEBOOM/MAMELODI EAST TAXI RANK (Origin), HAMMANSKRAAL/KOPANONG MAIN TAXI RANK (Destination) - GPTSHMATA1928(1001MY1001N100052122)FROM DENNEBOOM STATION MAIN TAXI RANK, LOAD, TURN LEFT INTO TSAMAYA ROAD, PROCEED STRAIGHT INTO STORMVOEL STREET, PROCEED AND TURN RIGHT INTO N1 NORTH, PROCEED TURN LEFT AT WALLMANSTHAL OFF RAMP, TURN RIGHT INTO R101 NORTH, PROCEED AND CROSS DOUGLAS ROAD, PROCEED AND TURN LEFT INTO HAMMANSKRAAL/KOPANONG MAIN TAXI RANK.

FROM HAMMANSKRAAL KOPANONG MAIN TAXI RANK, LOAD, TURN RIGHT INTO HERMAN STREET, TURN RIGHT INTO R101, TURN LEFT TOWARDS WALLMANSTHAL ROAD, PROCEED AND TURN RIGHT INTO N1 SOUTH, PROCEED AND TURN LEFT INTO STORMVOEL/MAMELODI OFF RAMP, PROCEED AND TURN LEFT STORMVOEL ROAD, PROCEED AND TURN RIGHT INTO MASAKHANE ROAD, TURN RIGHT INTO ZASM STREET, PROCEE INTO DENNEBOOM MAIN TAXI RANK. OFFLOAD AND LOAD

7.1.1.3 DENNEBOOM STATION MAIN TAXI RANK (Origin), EKANGALA TEMPORARY ALLOCATED TAXI RANK (Destination) - GPTSHMATA1929(1001MY1201D410052123)FROM DENNEBOOM STATION LOAD, TURN RIGHT INTO TSAMAYA ROAD, PROCEED AND TURN LEFT INTO BAVIAAN ROAD,PROCEED AND RIGHT INTO CULLINAN ROAD, PROCEED AND PASS CULLINAN SHOPPING CENTRE, PROCEED AND TURN LEFT INTO BRONKORSPRUIT ROAD, PROCEED AND TURN RIGHT INTO EKANGALA TAXI RANK, OFFLOAD AND LOAD.

RETURN SAME ROUTE

7.1.1.3 DENNEBOOM/MAMELODI EAST TAXI RANK (Origin), WONDERBOOM STATION/WONDERPARK/ROSSLYN (Destination) - GPTSHMATA1931(1001MY1000N800052124)FROM DENNEBOOM/MAMELODI EAST TAXI RANK LOAD, INTO TSAMAYA ROAD PROCEED AND JOIN STORMVOEL PROCEED TURN RIGHT INTO N1 TO PIETERSBURG PROCEED TURN LEFT INTO ZAMBESI DRIVE PROCEED PASS KOLONADE, SINOVILLE PROCEED AND TURN RIGHT INTO LAVENDER ROAD, TURN LEFT INTO ONDERSTEPOORT ROAD TURN LEFT INTO M1 TO PRETORIA PROCEED UPTO WONDERBOOM STATION DROP OFF AND LOAD, TURN RIGHT INTO RACHEL DE BEER STREET PROCEED PASS THERESA PARK DROP OFF, PROCEED ON RACHEL DE BEER, PROCEED AND JOIN BRITS ROAD, CROSS OVER (R80) MABOPANE HIGHWAY TURN RIGHT INTO HEINRICH AVENUE TURN RIGHT INTO WONDERPARK SHOPPING CENTRE DROP OFF AND LOAD, FROM WONDERPARK SHOPPING CENTRE TURN LEFT INTO HEINRICH AVENUE TURN LEFT INTO BRITS ROAD PROCEED AND TURN LEFT INTO R80 MABOPANE HIGHWAY PROCEED UNTIL AT ROSSLYN OFF RAMP TURN LEFT INTO BRITS ROAD PROCEED AND JOIN ROSSLYN ROAD INTO ROSSLYN SHOPPING CENTRE DROP OFF AND LOAD,

RETURN BACK SAME ROUTE TO WONDERBOOM STATION, TURN RIGHT INTO ONDERSTEPOORT ROAD PROCEED AND TURN RIGHT INTO LAVENDER ROAD PROCEED AND TURN LEFT INTO ZAMBESI ROAD PROCEED, PASS SINOVILLE, PASS KOLONADE PROCEED AND TURN RIGHT INTO N1 SOUTH PROCEED AND TURN LEFT INTO STORNVOEL / MAMELODI OFF RAMP PROCEED AND TURN LEFT STORMVOEL ROAD TURN RIGHT INTO MASAKHANE ROAD TURN RIGHT INTO ZASM STREET, TURN RIGHT INTO DENNEBOOM STATION DROP OFF.

7.1.1.3 DENNEBOOM/MAMELODI EAST TAXI RANK (Origin), WONDERBOOM STATION/WONDERPARK/ROSSLYN (Destination) - GPTSHMATA1931A1(1001MY1000N900052125)FROM DENNEBOOM/MAMELODI EAST TAXI RANK LOAD, INTO TSAMAYA ROAD PROCEED AND JOIN STORMVOEL PROCEED TURN RIGHT INTO N1 TO PIETERSBURG PROCEED TURN LEFT INTO ZAMBESI DRIVE PROCEED PASS KOLONADE, SINOVILLE PROCEED AND TURN RIGHT INTO LAVENDER ROAD, TURN LEFT INTO ONDERSTEPOORT, PROCEED AND PASS AKASIA, PROCEED AND JOIN BRITS ROAD PROCEED AND JOIN ROSSELYN ROAD, PROCEED STRAIGHT INTO ROSSLYN TAXI RANK DROP OFF AND LOAD.

- RETURN BACK THE SAME ROUTE. DROP OFF AND LOAD.
- 7.1.1.3 DENNEBOOM/MAMELODI EAST TAXI RANK (Origin), TEMBISA OAKMOOR TAXI RANK (Destination) -GPTSHMATA1932(1001MY1001MK10052126)FROM DENNEBOOM/MAMELODI EAST TAXI RANK LOAD, PROCEED AND JOIN MASAKHANE ROAD, PROCEED AND JOIN WATLOO ROAD, PROCEED AND JOIN WATER MEYER ROAD, TURN RIGHT INTO N4 WEST, PROCEED AND TURN LEFT INTO N1 SOUTH, PROCEED TURN LEFT INTO JAN SMUTS OFF RAMP (R21) PROCEED AND TURN LEFT INTO OLIFANTSFONTEIN OFF RAMP, TURN RIGHT OLD KEMPTON PARK ROAD DROP OFF, PROCEED STRAIGHT AND TURN LEFT INTO OLD KEMPTON PARK DROP OFF ROAD, TURN RIGHT INTO TEMBISA SOUTH ROAD DROP OFF, PROCEED AND TURN LEFT INTO BRIAN MAZIBUKO STREET DROP OFF, PROCEED STRAIGHT INTO TEMBISA OAKMOOR TAXI RANK DROP OFF AND LOAD.

RETURN BACK THE SAME ROUTE.

7.1.1.3 DENNEBOOM/MAMELODI EAST TAXI RANK (Origin), TEMBISA OAKMOOR TAXI RANK (Destination) -GPTSHMATA1932A1(1001MY1001MK10052127)FROM DENNEBOOM/MAMELODI EAST TAXI RANK LOAD, PROCEED AND JOIN MASAKHANE ROAD, PROCEED AND JOIN WATLOO ROAD, PROCEED AND JOIN WATER MEYER ROAD, TURN RIGHT INTO N4 WEST, PROCEED AND TURN LEFT INTO N1 SOUTH, PROCEED TURN LEFT INTO BOTHA AVENUE, DROP OFF AT IRENE STATION, PROCEED AND JOIN IRENE ROAD, PROCEED STRAIGHT UNTIL AT OLIFANTS FONTEIN ROAD DROP OFF, PROCEED AND PASS TEMBISA HOSPITAL DROP OFF, PROCEED AND JOIN BRIAN MAZIBUKO STREET, PROCEED STRAIGHT INTO TEMBISA OAKMOOR TAXI RANK DROP OFF AND LOAD.

RETURN BACK THE SAME ROUTE.

7.1.1.4 DENNEBOOM STATION MAIN TAXI RANK (Origin), NELLMAPIUS\EXT1,2,3,4 (Destination) -GPTSHMATA1916(1001MY1001PO00052312)FROM DENNEBOOM STATION MAIN TAXI RANK .TURN LEFT INTO MASAKHANE ROAD,JOIN SIMON VERMOOTEN ROAD,DROP OFF AND LOAD,TURN LEFT INTO PRETORIA ROAD,TURN LEFT INTO LOV DRIVE AVENUE INTO NELLMAPIUS. DROP OFF AND LOAD.

RETURN BACK THE SAME ROUTES.

- 7.1.1.4 DENNEBOOM/MAMELODI EAST TAXI RANK (Origin), Cullinan (Oak Ave & R513) (Destination) -GPTSH(MATA)1930(1001QA1000Q210120460)FROM DENNEBOOM/ MAMELODI EAST TAXI RANK LOAD, TURN RIGHT INTO TSAMAYA ROAD, PROCEED AND TURN LEFT INTO BAVIAAN ROAD, PROCEED AND RIGHT INTO CULLINAN ROAD, PROCEED STRAIGHT INTO CULLINAN SHOPPING CENTRE DROP OFF AND LOAD,AND RETURN BACK SAME ROUTE TO DENNEBOOM /MAMELODI EAST TAXI RANK.
- 7.1.1.4 DENNEBOOM STATION MAIN TAXI RANK (Origin), DENNILTON MAIN TAXI RANK* (Destination) -GPSTH(MATA)1933 (1001MY10020G00170533)FROM DENNEBOOM/ MAMELODI EAST TAXI RANK LOAD, TURN RIGHT INTO TSAMAYA ROAD, PROCEED AND TURN LEFT INTO BAVIAAN ROAD, PROCEED STRAIGHT AND JOIN MOLOTO, PROCEED AND PASS MOLOTO VILLAGE, PROCEED AND TURN LEFT INTO KWAMHLANGA TAXI RANK, OFF LOAD AND RETURN BACK TO MOLOTO ROAD, PROCEED AND TURN RIGHT INTO DENNILTON ROAD, PROCEED AND OFFF LOAD AT MOTHETSI SHOPPING CENTER, PHILADELPHIA HOSPITAL, TURN RIGHT INTO VERINA ROAD, TURN LEFT INTO DENNILTON TAXI RANK, OFFLOAD AND LOAD.

RETURN BACK SAME ROUTE TO DENNEBOOM /MAMELODI EAST TAXI RANK.

- 7.1.1.4 DENNEBOOM STATION MAIN TAXI RANK (Origin), Gapamadi (Greater Groblersdal Rural) (Destination) -GPSTH(MATA)1934 (1001MY52096L10170534)DENNEBOOM /MAMELODI EAST TAXI RANK. GA-GAPANE MAIN TAXI RANK FROM DENNEBOOM/MAMELODI EAST TAXI RANK, LOAD, TURN LEFT INTO TSAMAYA ROAD, PROCEED STRAIGHT AND JOIN STORMVOEL ROAD, TURN RIGHT INTO N1 NORTH, OFFRAMP INTO TZANEEN ROAD, PROCEED AND PASS PIETERSBURG, TURN RIGHT INTO SOLOMON DALE ROAD, PROCEED AND PASS MOEKETSI RAILWAY STATION, JOIN DUIWELKLOOF ROAD, TURN LEFT INTO MODJADJI DRIVE, TURN LEFT INTO GA-KGAPANE MAIN TAXI RANK. OFF-LOAD AND LOAD. RETURN BACK SAME ROUTE TO DENNEBOOM /MAMELODI EAST TAXI RANK.
- 7.1.1.4 DENNEBOOM\MAMELODI MAIN TAXI RANK (Origin), CENTURION TAXI RANK (Destination) -GPTSH(MATA)1935(1001P91001KT00170561)ALTERNATIVE: From N1 turn left into Rigel Avenue, turn right into Rigel Avenue proceed straight and turn left into Nepture street proceed and turn left into Orion street and turn right into

Muskejaad street proceed turn right into Cliff street proceed into Skilpal street proceed and turn left into Elephant street proceed and turn left into Cliff street.

Proceed and off rand into Delmas Road turn right into Hans strydom proceed and join M10 Sunderland Ridge turn left into Kruger Avenue turn right into Hofmeyer turn left into Botha Avenue proceed and turn right into M19 Cantonment Road.

Proceed and join Rabie proceed and turn left into Jean Avenue proceed and turn right into Hendrick Verwoed Avenue. Proceed and turn left into Embarkment road proceed and turn right into Gordon Hood and turn left into Heuwel Avenue proceed and turn right into Mike Crawford street proceed into Centurion taxi rank. RETURN ROUTE FROM CENTURION TO MAMELODI

Nellmapius to John Voster.

From Centurion main taxi rank proceed and turn right into South street proceed and turn right into Heuwel street proceed and turn left into John Voster proceed and turn left into Nellmapius road proceed straight pass R21 proceed and turn left into Delmas Road proceed and turn right into N1 north proceed and join N4 proceed and turn left into Water Meyer proceed and join Watloo Road proceed and turn right into Tsamaya Road, proceed and turn right into Denneboom main taxi rank.

7.1.1.4 Silverton (Old Pretoria Rd) (Origin), EASTLYN PLAZA MAIN TAXI RANK (Destination) -

GPTSH(MATA)1936(1000PH1001TZ00170565)From Silverton station on Moreleta street proceed straight towards west turn right into Dykor street proceed straight, turn left into Stormvoel street proceed straight turn right into Malgas road and turn left into East Lynn taxi rank. Drop off and load all the way.

B. From Silverton station on Moreleta street towards west proceed straight turn right into Cresswell street proceed turn left into koedoespoort street proceed straight into Baviaanspoort road and turn left into Malgas street and turn left into East Lynn taxi tank. Drop off and load all the way.

7.1.1.4 Silverton (Old Pretoria Rd) (Origin), Silverton (Old Pretoria Rd) (Destination) -

GPTSH(MATA)1937(1000PH1000PH00170570)FROM SILVERTON RAILWAY STATION TO AROUND SILVERTON AREA

From Silverton station on Moreleta street towards west proceed straight turn left into Cresswell street proceed turn right into Pretoria Road proceed straight turn left into Cussonia street proceed straight turn left into Onida street proceed join Fakkel street proceed straight turn left into Moreleta street to Silverton station load and off load. Drop off and load all the way.

B. From Silverton station on Moreleta street toward west into Dykor street proceed straight turn left into Pretoria street proceed and turn right into Fakkel street proceed and turn left into President street proceed straight turn left into Van wyk street proceed straight turn left into Jansmyn street proceed and turn right into Fountain street proceed turn left into Moreleta street. Proceed up to Silverton station informal taxi rank, drop off and load all the way.

7.1.1.4 DENNEBOOM\MAMELODI MAIN TAXI RANK (Origin), DE LA REY (Lyttleton Manor) (Destination) -

GPTSH(MATA)1938(1001P91372YD00170574)ALTERNATIVE

From Denneboom – Simon Ver Mooten turn left proceed – drop and load on corner Hans Strydom (M10) and R104 (Bronkhorstpruit) proceed straight drop and load into Mooiplaas A.H. proceed into Pienaarspoort A.H. area drop and load proceed and turn right on R515 (R25) Kempton park.

Proceed into Bapsfontein A.H. Road. Proceed drop & load in Donkerhoek A.H. area proceed drop/load in Boschkop A.H. area proceed drop/load in Kanana informal settlement area.

Proceed and turn left into R25 drop/load on Rietfontein A.H. area proceed drop/load in Dorstfontein A.H. area proceed drop/load in Vaalbank A.H. area. Proceed and turn left into Dela Ray street proceed turn right into Lamhan street informal taxi rank.

Return the same route drop off and load all the way.

RETURN ROUTE

From Onbekend informal taxi rank proceed straight on R25 Bronkhorstpruit Road proceed and pass corner M6 and R25 informal taxi rank proceed on R25 north and turn left into R515 (R25) proceed and turn left into R104 proceed and turn right into Hans Strydom proceed into Mamelodi East taxi rank drop off and load all the way.

7.1.1.4 DENNEBOOM/MAMELODI EAST TAXI RANK (Origin), SOSHANGUVE (SOSHANGUVE) (Destination) -

GPTSH(MATA)1936A(1001QA1000MW00170899)From Denneboom Taxi Rank in Mamelodi via Stormvoel Road into N1 High way join to Bakwena Platinum Road- join Mabopane High Way (R80) – join Commissioner Street- proceed and turn right into Buitekant Street – proceed and turn left into Rietgat Taxi Rank and back to Mamelodi using the same route off loading only.

From Rietgat Taxi rank in Soshanguve- turn right into Buitekant Street- proceed into Commissioner Street – join Mabopane High Way (R80) join Bakwena Platinum Road join N1 High Way into Stormvoel Road turn right into Denneboom Taxi rank off loading only and return back to Soshanguve using the same route. ALTERNATIVE ROUTE

From Denneboom Taxi Rank in Mamelodi turn left into Stormvoel road, proceed with Stormvoel road, turn right into N1 Pietersburg High Way proceed and turn left into Walmanstal R163 road proceed and turn right into Hammanskraal R101 road, turn right into Rooival R101 road proceed and turn right into Soutpans M35 road, proceed and turn left into Soshanguve road and turn right into Commissioner road proceed and turn right into Buitekant Street proceed and turn left into Rietgat Taxi Rank in Soshanguve and return using the same route(back to denneboom taxi rank) in Mamelodi.

7.1.1.4 MAMELODI EAST TEMPORARY ALLOCATED TAXI RANK (Origin), ROSSLYN MAIN TAXI RANK (Destination) -GPTSH(MATA)1931A1(10024D1001Q600170903)From Mamelodi East informal Taxi Rank join Baviaan Road proceed and turn left into Zambezi/ cullinan Road proceed, drop and load at Baviaanspoort, kameeldrift, Zambezi Shopping mall, kolonade, Sinoville proceed and turn right into Lavender road, turn left into Onderstepoort, proceed and pass Akasia proceed and join Brits Road proceed and join Rosslyn road proceed and turn left into Rosslyn Shopping Centre proceed and turn left into Rosslyn Taxi Rank drop and load all the way.

Association

5) 1 x 15 (Seating)

3) 36549 MASHISHING STREET, MAMELODI,

Gazette Number: GPGTSHW 651 (15 Apr 2014)

TSHWANE, 0002 Mamelodi Local Long Distance Taxi

1

- 1) AOGPGP0114755 2) MD SEROKA 6201165516087 3
- 4) LGPGP0168882 Transfer of OL
- 6)
- 7.1.) Proposed List of Routes
- 7.1.1.) Minibus taxi-type service
- 7.1.1.1. DENNEBOOM STATION MAIN TAXI RANK (Origin), KWANDEBELE KWA MHLANGA MAIN TAXI RANK* (Destination) - GPTSH(MALLDTA)2007.INP(1001MY10021R00056758)FROM DENNEBOOM STATION MAIN TAXI RANK, LOAD, TURN RIGHT INTO TSAMAYA ROAD, PROCEED AND TURN LEFT INTO HANS STRYDOM ROAD, PROCEED STRAIGHT R573, PROCEED AND TURN RIGHT INTO MOLOTO ROAD, PROCEED AND TURN LEFT INTO KWA MHLANGA TAXI RANK, OFFLOAD AND LOAD.

RETURN BACK USING SAME ROUTE.

7.1.1.2. DENNEBOOM STATION MAIN TAXI RANK (Origin), FALBANK MAIN TAXI RANK* (Destination) -GPTSH(MALLDTA)2008.INP(1001MY10021S00056759)FROM DENNEBOOM STATION MAIN TAXI RANK, LOAD, TURN RIGHT INTO TSAMAYA ROAD, PROCEED AND TURN LEFT INTO HANS STRYDOM STREET, PROCEED STRAIGHT INTO R573, PROCEED AND TURN RIGHT INTO MOLOTO ROAD, PROCEED TO MOLOTO VILLAGE, OFFLOAD, PROCEED AND TURN INTO R568, PROCEED AND TURN LEFT INTO VALBANK ROAD, PROCEED AND TURN RIGHT INTO VALBANK MAIN TAXI RANK. OFFLOAD AND LOAD.

RETURN BACK USING SAME ROUTE

7.1.1.3. DENNEBOOM STATION MAIN TAXI RANK (Origin), BRONKHORSPRUIT MAIN TAXI RANK (Destination) -GPTSH(MALLDTA)2010.INP(1001MY10020800056761)FROM DENNEBOOM STATION MAIN TAXI RANK, LOAD, TURN LEFT INTO MASAKHANE ROAD, PROCEED STRAIGHT INTO WATLOO ROAD, TURN LEFT INTO CHURCH STREET, PROCEED SILVERTON, PROCEED INTO PRETORIA STREET, LOAD, PROCEED AND TURN LEFT INTO KRUGER STREET, PROCEED AND TURN RIGHT INTO BRONKHOSPRUIT MAIN TAXI RANK, OFFLAOD AND LOAD,

RETURN USING THE SAME ROUTE.

7.1.1.4. DENNEBOOM STATION MAIN TAXI RANK (Origin), MACHIDING MAIN TAXI RANK* (Destination) -GPTSH(MALLDTA)2006.INP(1001MY10021Q00056755)FROM DENNEBOOM STATION MAIN TAXI RANK, LOAD, TURN RIGHT INTO TSAMAYA ROAD, TURN LEFT INTO HANS STRYDOM ROAD, PROCEED STRAIGHT INTO R573, PROCEED AND TURN RIGHT INTO MOLOTO ROAD, PROCEED AND PASS KWA MHLANGA, PROCEED AND TURN RIGHT INTO DENILTON TAXI RANK, OFFLOAD ONLY, PROCEED AND TURN RIGHT INTO MOLOTO ROAD, PROCEED AND TURN LEFT INTO MACHIDING ROAD, PROCEED AND TURN RIGHT INTO MOLOTO ROAD, RIGHT INTO DENILTON TAXI RANK, OFFLOAD ONLY, PROCEED AND TURN RIGHT INTO MOLOTO ROAD, PROCEED AND TURN LEFT INTO MACHIDING ROAD, PROCEED AND TURN RIGHT INTO MACHIDING MAIN TAXI RANK, OFFLOAD AND LOAD.

RETURN BACK USING SAME ROUTE:

- 7.1.1.5. DENNEBOOM STATION MAIN TAXI RANK (Origin), MAMELODI DENNEBOOM TAXI RANK (Destination) -GPTSH(MALLDTA)2005(1001MY1001KB00056751)FROM DENNEBOOM TAXI RANK TURN RIGHT INTO TSAMAYA ROAD, PROCEED AND TURN RIGHT INTO SHILOVANE STREET, PROCEED AND TURN LEFT INTO HANS STRYDOM STREET, PROCEED AND TURN RIGHT INTO HECTOR PETERSON, PROCEED AND PASS PHASE 5 SECTION, PROCEED TO SECTION 11, OFFLOAD AND LOAD, PROCEED TO SECTION EXTENTION 22, OFFLOAD AND LOAD AFTER TRAFFIC CIRCLE MAKE A U-TURN INTO HECTOR PETERSON AND RETURN USING THE SAME ROUTE.
- 7.1.1.6. DENNEBOOM STATION MAIN TAXI RANK (Origin), MAMELODI DENNEBOOM TAXI RANK (Destination) -GPTSH(MALLDTA)2004(1001MY1001KB00056750)FROM DENNEBOOM TAXI RANK, LOAD AND TURN RIGHT INTO TSAMAYA ROAD, OFFLOAD AND LOAD, PROCEED TO MAHUBE VALLEY, TURN RIGHT INTO BOKAMOSO ROAD, OFFLOAD AND LOAD, PROCEED AND TURN RIGHT INTO HECTOR PETERSON STREET, OFFLOAD AND LOAD, PROCEED AND TURN LEFT INTO TSAMAYA ROAD, OFFLOADN AND LOAD ALONG THE WAY, AND TURN LEFT INTO DENNEBOOM TAXI RANK, OFFLOAD AND LOAD.

RETURN USING SAME ROUTE

7.1.1.7. DENNEBOOM STATION MAIN TAXI RANK (Origin), MAMELODI DENNEBOOM TAXI RANK (Destination) -GPTSH(MALLDTA)2003(1001MY1001KB00056749)FROM DENNEBOOM TAXI RANK LOAD AND PROCEED AND TURN RIGHT INTO TSAMAYA, PROCEED AND TURN RIGHT INTO BUFFERZONE SECTION, OFFLOAD AND LOAD, PROCEED TO IKAGENG SECTION, OFFLOAD AND LOAD, PROCEED TO EXTENTION 6, OFFLOAD AND LOAD ALL THE WAY, PROCEED TO EXTENTION 5, OFFLOAD AND LOAD.

RETURN ROUTE, FROM EXTENTION 5 TO DENNEBOOOM, FROM EXTENTION FIVE LOAD, RETURN USING THE SAME ROUTE, LOADING AND OFFLOADNG ALL THE WAY.

- 7.1.1.8. DENNEBOOM STATION MAIN TAXI RANK (Origin), BELLE OMBRE MAIN TAXI RANK (Destination) -GPTSH(MALLDTA)2001(1001MY1001R900056743)FROM DENNEBOOM STATION MAIN TAXI RANK, LOAD, TURN LEFT INTO TSAMAYA ROAD, PROCEED INTO STORMVOEL ROAD, PROCEED TO WATLOO STATION, OFFLOAD AND LOAD, PROCEED TO EERSTERUS STATION, OFFLOAD AND LOAD, PROCEED TO EASTLY SHOPPING CENTER, OFFLOAD AND LOAD, PROCEED AND TURN LEFT INTO C.R SWART AVENUE, PROCEED TO KILNER PARK SHOPPING CENTER, OFFLOAD AND LOAD, PROCEED AND TURN RIGHT INTO SOUTPANSBERG ROAD, OFFLOAD AND LOAD, PROCEED TO QUEENSWOOD SHOPPING CENTER, OFFLOAD AND LOAD, PROCEED TO RIETEN DALE OLD AGE HOSPITAL, OFFLOAD AND LOAD, PROCEED STRAIGHT INTO DOCTOR SAVAGE ROAD, TURN RIGHT INTO BLOED STREET, PROCEED TO BLOED STREET TAXI RANK, OFFLOAD, PROCEED AND TURN RIGHT INTO JERUSALEM STREET, OFFLOAD, TURN RIGHT INTO BOOM STREET, OFFLOAD, PROCEED TO MARABASTAD/BELLE OMBRE MAIN TAXI RANK, OFFLOAD AND LOAD, RETURN BACK USING THE SAME ROUTE.
- 7.1.1.9. DENNEBOOM STATION MAIN TAXI RANK (Origin), BELLE OMBRE MAIN TAXI RANK (Destination) -GPTSH(MALLDTA)2001.A1(1001MY1001R900056746)FROM DENNEBOOM STATION MAIN TAXI RANK, LOAD, TURN LEFT INTO TSAMAYA ROAD, PROCEED INTO STORMVOEL ROAD, PROCEED TO WATLOO STATION, OFFLOAD AND LOAD, PROCEED TO EERSTERUS STATION, OFFLOAD AND LOAD, PROCEED TO EASTLY SHOPPING CENTER, OFFLOAD AND LOAD, PROCEED AND TURN LEFT INTO C.R SWART AVENUE, PROCEED INTO MICHEAL BRINK STREET, PROCEED TO VILLERIA, DROP OFF AN DLOAD, PROCEED TO GEZINA, DROP OFF AND LOAD, PROCEED AND TURN LEFT INTO HF VERWOERD 9TH AVENUE, DROP OFF AND LOAD, TURN RIGHT INTO DOCTOR SAVAGE ROAD, PROCEED TO HF VERWOERD HOSPITAL, DROP OFF AND LOAD, PROCEED AND TURN RIGHT INTO BLOED STREET, PROCEED TO PRINSLOO TAXI RANK, OFFLOA, PROCEED AND TURN RIGHT INTO JERUSALEM STREET, PROCEED AND TURN RIGHT INTO BOOM STREET, OFFLOAD, PROCEED TO MARABASTAD/BELLE OMBRE MAIN TAXI RANK, OFFLOAD AND LOAD,

RETURN ROUTE:

FROM MARABASTAD/BELLE OMBRE MAIN TAXI RANK, LOAD, TURN LEFT INTO BOOM STREET, TURN LEFT INTO VOORTEKKER ROAD, PROCEED AND TURN RIGHT INTO FREDERIKA STREET, OFFLOAD AND LOAD, TURN RIGHT INTO FRATES STRET, PROCEED AND TURN LEFT INTO MICHAEL BRINK STREET, OFFLOAD AND LOAD,... CONTINUE USING SAME ROUTE AS TAKEN WHEN COMING TO BELLE OMBRE, ALL THE WAY BACK TO DENNEBOOM STATIO MAIN TAXI RANK.

7.1.1.1 DENNEBOOM STATION MAIN TAXI RANK (Origin), Pretorius & Van Der Waldt (Pretorius & Van Der Waldt) (Destination) - GPTSH(MALLDTA)2002(1001MY1000L800056748)FROM DENNEBOOM STATION MAIN TAXI RANK, LOAD, TURN LEFT INTO MASAKHANE ROAD, PROCEED STRAIGHT INTO WATLOO ROAD, TURN RIGHT INTO PRETORIA STREET, PROCEED TO SILVERTON, OFFLOAD AND LOAD, PROCEED STRAIGHT INTO CHURCH STREET, OFFLOAD AND LOAD, PROCEED AND TURN RIGHT INTO VAN DER WALT STREET, OFFLOAD AND LOAD.

RETURN ROUTE:

FROM PRETORIA VAN DER WALT STREET INFORMAL TAXI, LOAD, TURN RIGHT INTO BOOM STREET, TURN RIGHT INTO PRINSLOO STREET, PROCEED AND TURN LEFT INTO CHURCH STREET,... PROCEED USING THE SAME ROUTE BACK TO DENNEBOOM STATION MAIN TAXI RANK.

- 1) AOGPGP0114755 2) SS TSWATLANE 8808055629081 1
- 4) LGPGP0138605 Transfer of OL

- 3) 325 LEBANON, MABOPANE, PRETORIA, 0190 SIMUNYE TAXI ASSOCIATION
- 5) 1 x 15 (Seating)
- Gazette Number: GPGTSHW 651 (15 Apr 2014)

- 6)
- 7.1.) Proposed List of Routes
- 7.1.1.) Minibus taxi-type service
- 7.1.1.1. PRETORIA BLOED STREET MAIN TAXI RANK (Origin), Marapyane (Dr J S Moroka Rural) (Destination) -GPTSH(SITA)3403(10010L8201M610120853)FROM PRETORIA BLOED WEST TAXI RANK LOAD, TURN LEFT INTO VAN DER WALT AND TURN RIGHT INTO BOOM STREET, TURN LEFT INTO DR SALVAGE, PROCEED STRAIGHT INTO SOUTPAN ROAD, TURN LEFT INTO C.R. SWART AVENUE, TURN RIGHT INTO STORMVOEL, TURN LEFT INTO N1 NORTH, OFF RAMP INTO PIENAARS RIVER TURN RIGHT INTO RUST DER VENTER, TURN LEFT INTO N1 NORTH, OFF LOAD, PROCEED STRAIGHT UNTIL PHAKE VILLAGE, OFF LOAD PROCEED STRAIGHT UNTIL MAMEHLAKE VILLAGE, OFF LOAD PROCEED STRAIGHT UNTIL NOKANENG VILLAGE OFF LOAD, PROCEED UNTIL SIABE VILLAGE OFF LOAD PROCEED STRAIGHT AND TURN RIGHT INTO MARAPIYANE TAXI RANK, OFF LOAD AND LAOD AND RETURN BACK THE SAME ROUT UNTIL PRINSLOO STREET. TURN RIGHT INTO BLOED STREET TURN RIGHT INTO RIET STREET, TURN RIGHTI INTO WALKER STREET TURN RIGHT INTO BLOED STREET AND PROCEED STRAIGHT INTO BOSMAN STREET OFF LOAD AND TURN LEFT INTO SCHEIDING STREET AND PROCEED STRAIGHT INTO BELL OMBRE STREET OFF LOAD AND TURN LEFT INTO POTGIETER STREET, PROCEED INTO BELL OMBRE STREET OFF LOAD AND RETURN NEFT INTO POTGIETER STREET, PROCEED INTO BELL OMBRE STREET OFF LOAD AND RETURN TO BOOM STREET TURN RIGHT INTO BLOEDWEST TAXI RANK.
- 7.1.1.2. BELLE OMBRE MAIN TAXI RANK (Origin), Giyani Taxi Rank (Destination) -GPTSH(SITA)3402(1001R95001EP10120852)FROM GIYANE TAXI RANK LOAD, TURN RIGHT INTO SHIRBART STREET, TURN LEFT INTO SCHOEMAN STREET, JOIN N1 NORTH, PROCEED STRAIGHT INTO BAKWENA PLAZA TOLL GATE, PROCEED STRAIGHT INTO CAROUSEL PLAZA, TURN LEFT INTO R101 IN VAN RENSBURG, PROCEED STRAIGHT INTO PHIPHIRUST, PROCEED ON N1 THROUGH PIETERSBURG, OFF RAMP INTO GROBLERS STREET TURN LEFT INTO MARKET STEET, JOIN N1 STREET TO MATOKS, OFF LOAD AT MASUBELELE TAXI RANK PROCEED STRAIGHT INTO RAMOKGOPA ROAD, OFF RAMP INTO MOEKETSI ROAD, JOIN R81, PROCEED STRAIGHT INTO GIYANE SHELL GARAGE AND PROCEED STRAIGHT INTO GIYANE TAXI RANK OFF LOAD AND LOAD AND RETURN BACK SAME ROUTE UNTIL N1, JOIN N2 NORTH PRETORIA STREET AND TURN LEFT INTO NELSON MANDELA DRIVE, TURN RIGHT INTO SKINNER STREET, TURN LEFT INTO ANDRIES STREET, TURN RIGHT INTO SCHEIDING STREET, TURN RIGH INTO BOSMAN STREET OFF LOAD, TURN LEFT INTO PRETIORIUS STREET, TURN RIGHT INTO POTGIETER STREET, OFF LOAD AT BELLE OMBRE TAXI RANK.
- 7.1.1.3. BELLE OMBRE MAIN TAXI RANK (Origin), Burgersfort Taxi Rank (Destination) -GPTSH(SITA)3401(1001R95000ZA10120851)FROM BELLE OMBRE RANK LOAD, TURN RIGHT INTO SHUBART STREET, TURN LEFT INTO SCHOEMAN STREET AND JOIN N4, PROCEED STRAIGHTAND OFF RAMP IN MIDDLEBURG R35, TURN RIGHT INTO ROSENEKAL OFF LOAD, PROCEED STRAIGHT ON R555, TO STEEL POORT OFF LOAD, TURN RIGHT INTO R052 PROCEED STRAIGHT AND TURN LEFT INTO BURGERSFORT TAXI RANK DROP OFF AND LOAD AND RETURN BACK SAME ROUTE STRAIGHT INTO PRETORUIS STREET TURN LEFT INTO MANDELA STREET AND TURN RIGHT INTO SKINNER STREET, AND TURN RIGHT INTO ANDRIES STREET, TURN RIGHT INTO SCHEIDING STREET, AND TURN RIGHT INTO BOSMAN STREET, OFF LOAD AND TURN LEFT INTO PRETORIUS STREET, TURN RIGHT INTO POTGIETER STREET AND PROCEED STRAIGHT INTO POTGIETER STREET AND PROCEED STRAIGHT INTO BELLE OMBRE TAXI RANK

- 1) AOGPGP0114789 2) tshepo cornelius makondo 9 8305315429089
- 4) LGPGP0138986 Transfer of OL
- 6)

- p o box 1928, hammanskraal, pretoria, 0400 Stinkwater Eersterus Taxi Association
- 5) 1 x 15 (Seating)
- Gazette Number: GPGTSHW 651 (15 Apr 2014)

- 7.1.) Proposed List of Routes
- 7.1.1.) Minibus taxi-type service
- 7.1.1.1. STINKWATER (Origin), BELLE OMBRE MAIN TAXI RANK (Destination) -
 - GPTSH(SETA)3905(1001T51001R900151757)FROM STINKWATER TEMPORARY ALLOCATION TURN RIGHT INTO MASHIGO GARAGE PROCEED STRAIGHT TO RDP REFENTSE DROP OFF AND LOAD PROCEED STRAIGHT TO DILOPYE VILLAGE LOAD PASS SUURMAN VILLAGE LOAD,SEKAMPANENG VILLAGE LOAD,THAMBO VILLE LOAD ,TURN RIGHT INTO DURABUILD ROAD LOAD,PROCEED AND TURN RIGHT INTO KANANA VILLAGE LOAD, PROCEED TO R101 ROAD DROP OFF ONLY, TURN RIGHT INTO PAUL KRUGER DROP OFF TURN LEFT INTO BOOM STREET DROP OFF, TURN RIGHT INTO SURBTH STREET, TURN LEFT INTO VERMUELEN DROP OFF ONLY,TURN LEFT DU-TOIT STREET TURN LEFT INTO BLOED STREET AND BLOED STREET AND BLOED STREET TAXI RANK TURN RIGHT INTO POTGIETER STREET,INTO BELLE OMBRE TAXI RANK AND RETURN THE SAME ROUTE TO STINKWATER.
- 7.1.1.2. STINKWATER (Origin), BLOED STREET TAXI RANK (Destination) GPTSH(SETA)3904 A1(1001T510010500151755)FROM STINKWATER TEMPORARY ALLOCATION TURN RIGHT INTO MASHIGO GARAGE PROCEED STRAIGHT TO RDP REFENTSE DROP OFF AND LOAD PROCEED STRAIGHT TO DILOPYE VILLAGE LOAD PASS SUURMAN VILLAGE LOAD,SEKAMPANENG VILLAGE LOAD,THAMBO VILLE LOAD ,TURN RIGHT INTO DURABUILD ROAD LOAD,PROCEED AND TURN RIGHT INTO KANANA VILLAGE LOAD, PROCEED TO R101 ROAD DROP OFF ONLY, TURN RIGHT INTO PAUL KRUGER DROP OFF TURN LEFT INTO BOOM STREET DROP OFF, TURN RIGHT INTO SURBTH STREET, TURN LEFT INTO VERMUELEN DROP OFF ONLY,TURN LEFT INTO DU-TOIT STREET TURN LEFT INTO BLOED STREET TURN RIGHT INTO POTGIETER STREET, PROCEED STRAIGHT INTO
- 7.1.1.3. STINKWATER (Origin), BLOED STREET TAXI RANK (Destination) -GPTSH(SETA)3904(1001T510010500151754)FROM STINKWATER TEMPORARY ALLOCATION TURN RIGHT INTO MASHIGO GARAGE PROCEED STRAIGHT TO RDP REFENTSE DROP OFF AND LOAD,PASS MOGOGELO DROP OFF AND LOAD, PASS EERSTERUST DROP OFF AND LOAD,F4 DROP OFF AND LOAD,PASS SOUTPAN VILLAGE DROP OFF AND LOAD, PASS SOUTPAN ROAD, PROCEED STRAIGHT INTO PAUL KRUGER STREET DROP OFF, TURN LEFT INTO ANDRIES STREET DROP OFF TURN LEFT INTO VERMUELEN STREET TURN LEFT INTO BEATRIX STREET, TURN LEFT INTO SOUTPANSBERG- WEG ROAD PROCEED STRAIGHT INTO BLOED MAIN TAXI RANK, RETURN BACK SAME ROUTE TO STINKWATER TEMPORARY ALLOCATION
- 7.1.1.4. Kopanong (Kopanong Center(Ruth First Rd)) (Origin), Mafikeng Taxi Rank (Destination) -GPTSH(SETA)3903(1000NT6000YX10151753)KOPANONG SHOPPING COMPLEX TURN LEFT INTO R101,TURN LEFT INTO KUDUBE ROAD PROCEED TO KANANA VILLAGE DROP OF AND LOAD, PROCEED STRAIGHT TO SUURMAN VILLAGE PASS DILOPYE ,STINKWATER VILLAGE ,REFENTSE RDP HOUSES, DROP OFF AND LOAD PROCEED TO MOGOGELO VILLAGE DROP OFF AND LOAD, PROCEED TO EERSTERUST VILLAGE DROP OFF AND LOAD ,PROCEED STRAIGHT TO F4 VILLAGE DROP OF AND LOAD, PASS SOUTPAN VILLAGE DROP OFF AND LOAD ,TURN LEFT INTO SOUTPAN ROAD PROCEED STRAIGHT DROP OFF BLOCK V, BLOCK R DROP OFF, TURN LEFT INTO SOUTPAN ROAD PROCEED STRAIGHT INTO SOSHANGUVE HIGHWAY TURN RIGHT INTO ROSSLYN PROCEED STRAIGHT TO BRITS (R526) DROP OFF, PROCEED STRAIGHT TO N4 IN RUSTENBURG DROP OFF PASS SWARTREGENS DROP OFF, PASS ZEERUST DROP OFF, PROCCED STRAIGHT TO N4 MAFIKENG DROP OFF TURN RIGHT INTO MANDELA DRIVEDROP OFF TURN LEFT INTO HATCHARD STREET PROCEED INTO MAFIKENG MAIN TAXI RANK RETURN BACK SAME WAY TO KOPANONG SHOPPING COMPLEX (HAMMANSKRAAL)
- 7.1.1.5. Kopanong (Kopanong Center(Ruth First Rd)) (Origin), Mafikeng Taxi Rank (Destination) -GPTSH(SETA)3903A1(1000NT6000YX10151752)FROM KOPANONG SHOPPING COMPLEX TURN LEFT INTO R101,TURN LEFT INTO KUDUBE ROAD PROCEED TO KANANA VILLAGE DROP OF AND LOAD , PROCEED STRAIGHT TO SUURMAN VILLAGE PASS DILOPYE, STINKWATER VILLAGE , REFENTSE RDP HOUSES, DROP OFF AND LOAD PROCEED TO MOGOGELO VILLAGE DROP OFF AND LOAD, PROCEED TO EERSTERUS VILLAGE DROP OFF AND LOAD ,PROCEED STRAIGHT TO F4 VILLAGE DROP OF AND LOAD, PASS SOUTPAN VILLAGE DROP OFF AND LOAD ,TURN LEFT INTO SOUTPAN ROAD PROCEED STRAIGHT DROP OFF BLOCK V, BLOCK R DROP OFF, TURN LEFT INTO SOUTPAN ROAD PROCEED STRAIGHT INTO SOSHANGUVE HIGHWAY TURN RIGHT INTO ROSSLYN PROCEED STRAIGHT TO BRITS (R526) DROP OFF, PROCEED STRAIGHT TO N4 IN RUSTENBURG DROP OFF, PROCEED AND TURN LEFT INTO KOSTER ROAD DROP OFF ONLY PROCEED TO LUCHTENBURG DROP OFF PROCEED STRAIGHT INTO MANDELA DRIVE IN MAFIKENG TURN LEFT INTO HATCHARD STREET PROCEED INTO MAFIKENG MAIN TAXI RANK RETURN BACK SAME ROUTE
- 7.1.1.6. Kopanong (Kopanong Center(Ruth First Rd)) (Origin), Rosslyn(Main Rank) (Piet Pretorius) (Destination) -

GPTSH(SETA)3902(1000NT1000MV00151751)FROM KOPANONG SHOPPING COMPLEX TURN LEFT INTO R101,TURN LEFT INTO KUDUBE ROAD PROCEED TO KANANA VILLAGE DROP OF AND LOAD, PROCEED STRAIGHT TO SUURMAN VILLAGE PASS DILOPYE, STINKWATER VILLAGE, REFENTSE RDP HOUSES, DROP OFF AND LOAD PROCEED TO MOGOGELO VILLAGE DROP OFF AND LOAD, PROCEED TO EERSTERUST VILLAGE DROP OFF AND LOAD, PROCEED STRAIGHT TO F4 VILLAGE DROP OF AND LOAD, PASS SOUTPAN VILLAGE DROP OFF AND LOAD, TURN LEFT INTO SOUTPAN ROAD PROCEED STRAIGHT DROP OFF BLOCK V, BLOCK R DROP OFF, TURN LEFT INTO SOUTPAN ROAD PROCEED STRAIGHT INTO SOSHANGUVE HIGHWAYDROP OFF TURN RIGHT INTO ROSSLYN PIET PRETORIUS MAIN TAXI RANK RETURN BACK SAME WAY TO KOPANONG SHOPPING COMPLEX HAMANKRAAL

- 7.1.1.7. Kopanong (Kopanong Center(Ruth First Rd)) (Origin), MABOPANE STATION MAIN TAXI RANK (Destination) -GPTSH(SETA)3901A1(1000NT1001T900151750)MAIN TAXI RANK FROM KOPANONG SHOPPING COMPLEX TURN LEFT INTO R101,TURN LEFT INTO KUDUBE ROAD PROCEED TO KANANA VILLAGE DROP OF AND LOAD, PROCEED STRAIGHT TO SURUMANE VILLAGE PASS DILOPYE, STINKWATER VILLAGE, REFENTSE RDP HOUSES, DROP OFF AND LOAD PROCEED TO MOGOGELO VILLAGE DROP OFF AND LOAD, PROCEED TO EERSTERUST VILLAGE DROP OFF AND LOAD, PROCEED STRAIGHT TO F4 VILLAGE DROP OF AND LOAD, PASS SOUTPAN VILLAGE DROP OFF AND LOAD, TURN LEFT INTO SOUTPAN ROAD PROCEED STRAIGHT DROP OFF BLOCK V, BLOCK R DROP OFF, TURN RIGHT INTO BLOCK KK DROP OFF PROCEED STRAIGHT TO BLOCK DD DROP OFF BLOCK BB DROP OFF AND TURN LEFT INTO MANGOPE HIGHWAY DROP OFF PROCEED TO MABOPANE RAILWAY MAIN TAXI RANK. RETURN BACK SAME WAY TO KOPANONG SHOPPING COMPLEX
- 7.1.1.8. Kopanong (Kopanong Center(Ruth First Rd)) (Origin), MABOPANE STATION MAIN TAXI RANK (Destination) -GPTSH(SETA)3901(1000NT1001T900151749)FROM KOPANONG SHOPPING COMPLEX TURN LEFT INTO R101, TURN LEFT INTO KUDUBE ROAD, PROCEED AND PASS KANANA OFFLOAD & LOAD, PROCEED AND JOIN DURABUILD ROAD AND PROCEED TO TEMBA MAGISTRATE COURT OFFLOAD AND LOAD, PROCEED TO TEMBA VILLAGE, OFFLOAD AND LOAD, PROCEED TO SEKAMPANENG OFFLODING AND LOAD, PROCEED PASS UNIT 7 DROP OFF AND LOAD,PROCEED TO UNIT D OUTLINE DROP OFF AND LOAD PROCEED STRAIGHT TO UNIT 5,SURUMANE PASS DILOPYE,STINKWATER ,REFENTSE RDP HOUSES, DROP OFF AND LOAD, PROCEED TO EERSTIRUS VILLAGE DROP OFF AND LOAD, PROCEED STRAIGHT TO F4 VILLAGE DROP OFF AND LOAD, PASS SOUTPAN ROAD, PROCEED DROP OFF @ BLOCK V, BLOCK R DROP OFF ONLY, PROCEED INTO BLOCK FF OUTLINE TURN LEFT INTO SHELL GARAGE DROP OFF, PASS BLOCK FF DROP OFF PASS BLOCK GG DROP OFF, TURN RIGHT INTO BLOCK DD DROP OFF, PROCEED TO MASHAMAITE, LEFT TO MANGOPE HIGHWAY TO MABOPANE

6)

- 1) AOGPGP0114788 2) A TSHIKHUDO 7406056141080 8
- 4) LGPGP0141128 Transfer of OL

- 3) 243 RAMOKGOPA STREET, SAULSVILLLE, PRETORIA, 0125 Atteridgeville Saulsville Taxi Owners Association
- 5) 1 x 15 (Seating)
- Gazette Number: GPGTSHW 651 (15 Apr 2014)

- 7.1.) Proposed List of Routes
- 7.1.1.) Minibus taxi-type service
- 7.1.1.1. MPHALANE MAIN TAXI RANK (Origin), KALAFONG HOSPITAL TAXI RANK (Destination) -GPTSHASTOA0206(1000K01000K300052588)FROM MPHALANE MAIN TAXI RANK, ,TURN LEFT INTO MAUNDE STREET,TURN LEFT INTO KHOZA STREET,DROP OFF AND LOAD,PROCEED STRAIGHT TO TECHNICAL,DROP OFF AND LOAD,TURN RIGHT INTO KALAFONG MAIN TAXI RANK,RETURN BACK SAME ROUTE TO MPHALANE MAIN TAXI RANK
- 7.1.1.2. MPHALANE MAIN TAXI RANK (Origin), KALAFONG HOSPITAL TAXI RANK (Destination) -GPTSHASTOA0206A1(1000K01000K300052589)ALTERNATIVE A1: FROM MPHALANE MAIN TAXI RANK,LOAD,TURN RIGHT INTO MAUNDE STREET,DROP OFF AND LOAD,TURN LEFT INTO HLAHLA STREET,TURN RIGHT INTO MAREKA STREET,JOIN SEEISO STREET,DFROP OFF AND LOAD,TURN RIGHT INTO KALAFONG HOSPITAL,DROP OFF AND LOAD,RETURN BACK SAME ROUTE TO MPHALANE MAIN TAXI RANK
- 7.1.1.3. MPHALANE MAIN TAXI RANK (Origin), LAUDIUM MAIN TAXI RANK (Destination) -GPTSHASTOA0207(1000K01001QF00052590)FROM MPHALANE MAIN TAXI RANK,LOAD,TURN INTO RIGHT INTO MAUNDE STREET,DROP OFF AND LOAD,TURN RIGHT INTO KWAGA ROAD,TURN RIGHT INTO SCHURINEBERG STREET,ENTRE LADIUM MAIN TAXI RANK

RETURN:

FROM LAUDIUM MAIN TAXI RANK, LOAD, TURN RIGHT INTO SCHURINEBERG STREET, TURN LEFT INTO KWAGA ROAD, TURN LEFT INTO MAUNDE STREET, DROP OFF AND LOAD, PROCEED INTO EXTENTION 6,7,17, DROP OFF AND LOAD, RETURN BACK TO MPHALANE MAIN TAXI RANK.

- 7.1.1.4. MPHALANE MAIN TAXI RANK (Origin), ATTERIDGEVILLE STATION TAXI RANK (Destination) -GPTSHASTOA0208(1000K01000JT00052592)FROM MPHALANE MAIN TAXI RANK, TURN RIGHT INTO MAUNDE STREET, TURN RIGHT INTO HLAHLA STREER, PROCEED STRAIGHT TURN LEFT INTO LETSWALO STREET, TURN LEFT INTO MADIBA STREET, DROP OFF AND LOAD, TURN RIGHT INTO MAGOMBANE STREET, TURN LEFT INTO MAUNDE STREET, TURN RIGHT INTO HLAHLA STREET, PROCEED STRIAGHT INTO MORWE STREET, TURN RIGHT ENTER ATTRIDGEVILLE STATION, DROP OFF AND LOAD, RETURN BACK SAME ROUTE BACK TO MPHALANE MAIN TAXI RANK.
- 7.1.1.5. MPHALANE MAIN TAXI RANK (Origin), EXTENSION 6,7&17;RAZAVILLE;PHOMOLONG (Destination) -GPTSHASTOA0209(1000K01000GX00052593)FROM MPHALANE MAIN TAXI RANK,TURN LEFT INTO MAUNDE STREET,PROCEED,PASS PHOMOLONG SECTION,DROP OFF AND LOAD,BRAZAVILLE,SUPERMARKET DROP OFF AND LOAD,TURN LEFT INTO MASUPA STREET,TURN RIGHT INTO RAMOKGOPA STREET DROP OFF AND LOAD,TURN LEFT INTO KOMANE STREET,TURN RIGHT INTO MORWE STREET,RETURN BACK SAME ROUTE TO MPHALANE MAIN TAXI RANK.
- 7.1.1.6. MPHALANE MAIN TAXI RANK (Origin), PRETORIA RETAIL PARK MAIN TAXI RANK (Destination) -GPTSHASTOA0210(1000K01001MX00052594)FROM MPHALANE MAIN TAXI RANK,TURN LEFT INTO MASUPA STREET,TURN RIGHT INTO CHURCH STREET (R104),TURN LEFT INTO DF MALAN ROAD,TURN RIGHT INTO BOOM STREET,TURN LEFT INTO MARABASTARD MAIN TAXI RANK,DROP OFF ONLY,TURN RIGHT INTO ANDRIES STREET,TURN LEFT INTO VERMEULIN STREET,TURN LEFT INTO VANDER-WALT MAIN TAXI RANK.

RETURN:

FROM WANDER- WALT MAIN TAXI RANK, LOAD, TURN LEFT INTO PROED STREET, RIGHT INTO DF MALAN ROAD, OFF-RAMP INTO T.U.T, TURN LEFT INTO VAN-DEMBERG STREET, TURN RIGHT INTO STAATSARTILLERIE STREET, TURN LEFT INTO DUPLESSI STREET, TURN LEFT INTO ALBERTINO STREET, TURN RIGHT INTO MOKEL STREET, TURN LEFT INTO SECHARACHANG STREET, TURN RIGHT INTO N4, OFFRAMP INTO ARCADIAN STREET, TURN LEFT INTO LAUTUS STREET, PROCEED TO LAUTUAS EXTENTION, TURN RIGHT JOIN R104, TURN LEFT INTO MASUPA STREET, TURN RIGHT INTO MAUNDE STREET, JOIN R511, TURN LEFT INTO R512, TURN LEFT INTO R104, PROCEED INTO BROEDERSTROOM TAXI RANK, DROP OFF AND LOAD, PROCEED AND TURN RIGHT INTO MPHALANE MAIN TAXI RANK.

7.1.1.7. ATTERIDGEVILLE MPHALANE MAIN TAXI RANK (Origin), SAUSVILLE STATION MAIN TAXI RANK (Destination) -GPSHASTOA0205A1(1000JS1000K100052586)ALTERNATIVE:A1 FROM MPHALANE MAIN TAXI RANK ,LOAD,TURN LEFT INTO MAUNDE STREET,PROCEED STRAIGHT INTO

PHOMOLONG SECTION, DROP OFF AND LOAD, BRAZAVILLE, DROP OFF AND LOAD MABUNDA SECTION, DROP OFF AND LOAD, EXTENTION 17, DROP OFF AND LOAD, SUPERMAKET DROP OFF AND LOAD, TURN LEFT INTO MOJAJI STREET, TURN LEFT INTO TLHAKOLE STREET, TURN RIGHT INTO CHAUKE STREET, PROCEED TURN LEFT INTO MASUPA STREET, PROCEED STRAIGHT INTO SAUSVILLE STATION. RETUN BACK SAME ROUTE. BACK TO MPHALANE MAIN TAXI RANK.

7.1.1.8. MPHALANE MAIN TAXI RANK (Origin), BLOED STREET RETAIL PARK MAIN TAXI RANK (Destination) -GPTSHASTOA0201(1000K01001Q500052573)FROM MPHALANE MAIN TAXI RANK,LOAD,TURN INTO RIGHT INTO MAUNDE STREET,TURN LEFT INTO HLAHLA STREET,TURN RIGHT INTO MAREKA STREET,JOIN SEISO STREET,TURN RIGHT INTO R104, PROCEED ,DROP OFF AND LOAD,TURN LEFT INTO BOOM STREET,TURN LEFT INTO ANDRIES STREET,TURN RIGHT INTO VERMEULIN STREET,TURN LEFT INTO DU-TOIT STREET, ENTER BLOED STREET RETAIL PARK MAIN TAXI RANK.

RETURN:

FROM PRETORIA RETAIL PARK MAIN TAXI RANK,LOAD,TURN LEFT INTO BLOED STREET,TURN LEFT INTO DF MALAN ROAD,TURN RIGHT INTO R104, DROP OFF AND LOAD,PROCEED STRAIGHT,TURN LEFT INTO SEISO STREET,JOIN MAREKA STREET,TURN LEFT INTO HLAHLA STREET, TURN RIGHT MAUNDE STREET,DROP OFF AND LOAD,PROCEED INTO EXTENTION 6,7,17 DROP OFF ONLY,RETURN BACK TO MPHALANE MAIN TAXI RANK.

7.1.1.9. MPHALANE MAIN TAXI RANK (Origin), BLOED STREET RETAIL PARK MAIN TAXI RANK (Destination) - GPTSHASTOA0201A1(1000K01001Q500052574)ALTERNATIVE:A1

FROM MPHALANE MAIN TAXI RANK,LOAD,TURN RIGHT INTO R104,TURN LEFT INTO PAND ROAD,DROP OFF AND LOAD,PROCEED TO LUITUS TURN RIGHT INTO ARCADIAN,OFFRAMP INTO N4 TO KWAGAA PLAZA,JOIN VOM HAGEN STREET,TURN RIGHT DF MALN ,TURN LEFT INTO STRUBEN STREET,TURN RIGHT INTO SHURBAT STREET,TURN LEFT INTO VERMEULIN STREET,TURN LEFT INTO DU-TOIT STREET,ENTER BLOED STREET RETAIL PARK MAIN TAXI RANK.

RETURN:

FROM PRETORIA RETAIL PARK MAIN TAXI RANK,LOAD,TURN LEFT INTO BLOED STREET,TURN LEFT INTO DF MALAN ROAD,TURN LEFT INTO VOM-HAGEN STREET,JOIN N4,OFF-RAMP JOIN ARCADIAN STREET,PROCEED TURN LEFT INTO LAUTUS STREET,PASS LUITUS SECTION JOIN R104,DROP OFF,TURN LEFT INTO MASUPA STREET,ENTRE MPHALANE MAIN TAXI RANK.

7.1.1.1 MPHALANE MAIN TAXI RANK (Origin), VANDERWALT STREET TAXI RANK (Destination) -GPTSHASTOA0202(1000K01000LC00052575)FROM MPHALANE MAIN TAXI RANK,LOAD,TURN RIGHT INTO MAUNDE STREET,TURN LEFT INTO KWAGGA ROAD,TURN RIGHT INTO SOUTER STREET,DROP OFF AND LOAD,JOIN SCHUMAN STREET,DROP OFF ONLY,PROCEED ,TURN LEFT INTO DU-TOIT STREET,DROP OFF,TURN LEFT INTO PRETORIUS STREET,TURN RIGHT INTO WANDER-WALT STREET, WANDER WALT TAXI RANK.

RETURN:

FROM WANDER- WALT MAIN TAXI RANK,LOAD,TURN LEFT INTO PROES STREET,TURN LEFT INTO SCHURBAT STREET,TURN RIGHT INTO SKINNNER STREET, JOIN MICHEL STREET,DROP OFF AND LOAD,TURN LEFT INTO KWAGGA ROAD,DROP OFF AND LOAD,TURN RIHGT INTO MAUNDE STREET,ENTER MPHALANE MAIN TAXI RANK.

ALTERNATIVE RETURN:

FROM WANDER- WALT MAIN TAXI RANK,LOAD,TURN LEFT INTO PROES STREET,RIGHT INTO DF MALAN ROAD TURN LEFT INTO VOM-HAGEN STREET,JOIN N4 PROCEED INTO KWAGGA PLAZAAR,OFF-RAMP AND JOIN ACADIAN STREET,PROCEED INTO KALAFONG HOSPITAL ,DROP OFF ONLY,TURN RIGHT INTO MORWE STREET,TURN LEFT INTO KOMANE STREET,TURN RIGHT INTO RAMUSHU STREET,DROP OFF ONLY,TURN LEFT INTO SEKHU STREET,TURN RIGHT INTO RAMOKGOPA STREET,ENTER MPHALANE MAIN TAXI RANK.

7.1.1.1 ATTERIDGEVILLE MPHALANE MAIN TAXI RANK (Origin), LAUDIUM MAIN TAXI RANK (Destination) -GPTSHASTOA0203(1000JT1001QF00052576)FROM MPHALANE MAIN TAXI RANK,LOAD,TURN RIGHT INTO MAUNDE STREET,PROCEED STRAIGHT INTO ISCOR TAXI RANK DROP ONLY,ALONG THE ROUTE OF DROP OFF AND LOAD,TURN LEFT INTO KWAGA ROAD,TURN RIGHT INTO TRANSORANGE STREET,DROP OFF AND LOAD,TURN LEFT INTO KWAGA ROAD,TURN RIGHT INTO JEWEL STREET,TURN RIGHT INTO TANGERINE STREET,PROCEED STRAIGHT TO 9TH STREET,ENTER LAUDIUM MAIN TAXI RANK.

RETURN:

FROM LAUDIUM MAIN TAXI RANK,LOAD,TURN LEFT INTO JEWEL STREET,PROCEED AND TURN LEFT INTO KWAGA ROAD,TURN LEFT INTO ISCOR TAXI RANK DROP OFF AND LOAD,TURN RIGHT INTO MAUNDE STREET,DROP OFF ONLY,PROCEED AND DROP OFF INTO BRAZAVILLE,EXTENTION 6,DROP OFF ONLY,EXTERNTION 17, PHOMOLONG DROP OFF ONLY,JOIN MAUNDE STREET, ENTER MPHALANE MAIN TAXI RANK.

- 7.1.1.1 MPHALANE MAIN TAXI RANK (Origin), ISCOR MAIN TAXI RANK (Destination) -GPTSHASTOA0204(1000K01000K900052581)FROM MPHALANE MAIN TAXI RANK, TURN RIGHT INTO MAUNDE STREET, PROCEED STRAIGHT TURN LEFT INTO SEKHU STREET, TURN RIGHT INTO MORWE STREET, TURN LEFT INTO TLOU STREET, TURN RIGHT INTO R104, TURN LEFT INTO CITRON STREET, TURN LEFT INTO MAKHOSONKE STREET, TURN LEFT INTO RUTH FIRST, JOIN CITRON STREET, TURN LEFT INTO TLOU STREET, TURN RIGHT INTO MORWE STREET, TURN LEFT INTO SEKHU STREET, TURN LEFT INTO MAUNDE STREET, TURN RIGHT INTO MORWE STREET, TURN LEFT INTO SEKHU STREET, TUNR LEFT INTO MAUNDE STREET, PROCEED STRAIGHT INTO ISCOR MAIN TAXI RANK, RETURN SAME ROUTE
- 7.1.1.1 ATTERIDGEVILLE MPHALANE MAIN TAXI RANK (Origin), SAUSVILLE STATION MAIN TAXI RANK (Destination) -GPTSHASTOA0205(1000JT1000K100052583)FROM ATTRIDGEVILLE MAIN TAXI RANK,LOAD,TURN LEFT INTO MAUNDE STREET,TURN RIGHT INTO MASUPA STREET,PROCEED STRAIGHT,PASS SAULSVILLE STATION,DROP OFF AND LOAD,TURN RIGHT INTO SEKHU STREET,DROP OFF AND LOAD,TURN RIGHT INTO MAUNDE STREET,ENTRE MPHALANE MAIN TAXI RANK.RETURN BACK USING THE SAME ROUTE

- 1) AOGPGP0114761 2) JM TSHUKULU 5405225688080 9
- 4) LGPGP0165556 Transfer of OL 6)

- 3) 2714 SECTION D, EKANGALA, PRETORIA, 1021 Mamelodi Local Long Distance Taxi Association 5) 1 x 13 (Seating)
- Gazette Number: GPGTSHW 651 (15 Apr 2014)

- 7.1.) Proposed List of Routes 7.1.1.) Minibus taxi-type service
- 7.1.1.1. DENNEBOOM STATION MAIN TAXI RANK (Origin), Pretorius & Van Der Waldt (Pretorius & Van Der Waldt) (Destination) - GPTSH(MALLDTA)2002(1001MY1000L800056748)FROM DENNEBOOM STATION MAIN TAXI RANK, LOAD, TURN LEFT INTO MASAKHANE ROAD, PROCEED STRAIGHT INTO WATLOO ROAD, TURN RIGHT INTO PRETORIA STREET, PROCEED TO SILVERTON, OFFLOAD AND LOAD, PROCEED STRAIGHT INTO CHURCH STREET, OFFLOAD AND LOAD, PROCEED AND TURN RIGHT INTO VAN DER WALT STREET, OFFLOAD AND LOAD.

RETURN ROUTE: FROM PRETORIA VAN DER WALT STREET INFORMAL TAXI, LOAD, TURN RIGHT INTO BOOM STREET, TURN RIGHT INTO PRINSLOO STREET, PROCEED AND TURN LEFT INTO CHURCH STREET,...PROCEED USING THE SAME ROUTE BACK TO DENNEBOOM STATION MAIN TAXI RANK.

7.1.1.2. DENNEBOOM STATION MAIN TAXI RANK (Origin), BELLE OMBRE MAIN TAXI RANK (Destination) -GPTSH(MALLDTA)2001.A1(1001MY1001R900056746)FROM DENNEBOOM STATION MAIN TAXI RANK, LOAD, TURN LEFT INTO TSAMAYA ROAD, PROCEED INTO STORMVOEL ROAD, PROCEED TO WATLOO STATION, OFFLOAD AND LOAD, PROCEED TO EERSTERUS STATION, OFFLOAD AND LOAD, PROCEED TO EASTLY SHOPPING CENTER, OFFLOAD AND LOAD, PROCEED AND TURN LEFT INTO C.R SWART AVENUE, PROCEED INTO MICHEAL BRINK STREET, PROCEED TO VILLERIA, DROP OFF AN DLOAD, PROCEED TO GEZINA, DROP OFF AND LOAD, PROCEED AND TURN LEFT INTO HF VERWOERD 9TH AVENUE, DROP OFF AND LOAD, TURN RIGHT INTO DOCTOR SAVAGE ROAD, PROCEED TO HF VERWOERD HOSPITAL, DROP OFF AND LOAD, PROCEED AND TURN RIGHT INTO BLOED STREET, PROCEED TO PRINSLOO TAXI RANK, OFFLOA, PROCEED AND TURN RIGHT INTO JERUSALEM STREET, PROCEED AND TURN RIGHT INTO BOOM STREET, OFFLOAD, PROCEED TO MARABASTAD/BELLE OMBRE MAIN TAXI RANK, OFFLOAD AND LOAD,

RETURN ROUTE FROM MARABASTAD/BELLE OMBRE MAIN TAXI RANK, LOAD, TURN LEFT INTO BOOM STREET, TURN LEFT INTO VOORTEKKER ROAD, PROCEED AND TURN RIGHT INTO FREDERIKA STREET, OFFLOAD AND LOAD, TURN RIGHT INTO FRATES STRET, PROCEED AND TURN LEFT INTO MICHAEL BRINK STREET, OFFLOAD AND LOAD, ... CONTINUE USING SAME ROUTE AS TAKEN WHEN COMING TO BELLE OMBRE, ALL THE WAY BACK TO DENNEBOOM STATIO MAIN TAXI RANK.

- 7.1.1.3. DENNEBOOM STATION MAIN TAXI RANK (Origin), BELLE OMBRE MAIN TAXI RANK (Destination) -GPTSH(MALLDTA)2001(1001MY1001R900056743)FROM DENNEBOOM STATION MAIN TAXI RANK, LOAD, TURN LEFT INTO TSAMAYA ROAD, PROCEED INTO STORMVOEL ROAD, PROCEED TO WATLOO STATION, OFFLOAD AND LOAD, PROCEED TO EERSTERUS STATION, OFFLOAD AND LOAD, PROCEED TO EASTLY SHOPPING CENTER, OFFLOAD AND LOAD, PROCEED AND TURN LEFT INTO C.R SWART AVENUE, PROCEED TO KILNER PARK SHOPPING CENTER, OFFLOAD AND LOAD, PROCEED AND TURN RIGHT INTO SOUTPANSBERG ROAD, OFFLOAD AND LOAD, PROCEED TO QUEENSWOOD SHOPPING CENTER, OFFLOAD AND LOAD, PROCEED TO RIETEN DALE OLD AGE HOSPITAL, OFFLOAD AND LOAD, PROCEED STRAIGHT INTO DOCTOR SAVAGE ROAD, TURN RIGHT INTO BLOED STREET, PROCEED TO BLOED STREET TAXI RANK, OFFLOAD, PROCEED AND TURN RIGHT INTO JERUSALEM STREET, OFFLOAD, TURN RIGHT INTO BOOM STREET, OFFLOAD, PROCEED TO MARABASTAD/BELLE OMBRE MAIN TAXI RANK, OFFLOAD AND LOAD, RETURN BACK USING THE SAME ROUTE.
- 7.1.1.4. DENNEBOOM STATION MAIN TAXI RANK (Origin), MAMELODI DENNEBOOM TAXI RANK (Destination) -GPTSH(MALLDTA)2003(1001MY1001KB00056749)FROM DENNEBOOM TAXI RANK LOAD AND PROCEED AND TURN RIGHT INTO TSAMAYA, PROCEED AND TURN RIGHT INTO BUFFERZONE SECTION, OFFLOAD AND LOAD, PROCEED TO IKAGENG SECTION, OFFLOAD AND LOAD, PROCEED TO EXTENTION 6, OFFLOAD AND LOAD ALL THE WAY, PROCEED TO EXTENTION 5, OFFLOAD AND LOAD.

RETURN ROUTE, FROM EXTENTION 5 TO DENNEBOOOM, FROM EXTENTION FIVE LOAD, RETURN USING THE SAME ROUTE, LOADING AND OFFLOADNG ALL THE WAY.

7.1.1.5. DENNEBOOM STATION MAIN TAXI RANK (Origin), MAMELODI DENNEBOOM TAXI RANK (Destination) -GPTSH(MALLDTA)2004(1001MY1001KB00056750)FROM DENNEBOOM TAXI RANK , LOAD AND TURN RIGHT INTO TSAMAYA ROAD, OFFLOAD AND LOAD, PROCEED TO MAHUBE VALLEY, TURN RIGHT INTO BOKAMOSO ROAD, OFFLOAD AND LOAD, PROCEED AND TURN RIGHT INTO HECTOR PETERSON STREET, OFFLOAD AND LOAD , PROCEED AND TURN LEFT INTO TSAMAYA ROAD , OFFLOADN AND LOAD ALONG THE WAY ,AND

TURN LEFT INTO DENNEBOOM TAXI RANK, OFFLOAD AND LOAD.

RETURN USING SAME ROUTE

- 7.1.1.6. DENNEBOOM STATION MAIN TAXI RANK (Origin), MAMELODI DENNEBOOM TAXI RANK (Destination) -GPTSH(MALLDTA)2005(1001MY1001KB00056751)FROM DENNEBOOM TAXI RANK TURN RIGHT INTO TSAMAYA ROAD, PROCEED AND TURN RIGHT INTO SHILOVANE STREET, PROCEED AND TURN LEFT INTO HANS STRYDOM STREET, PROCEED AND TURN RIGHT INTO HECTOR PETERSON, PROCEED AND PASS PHASE 5 SECTION, PROCEED TO SECTION 11, OFFLOAD AND LOAD, PROCEED TO SECTION EXTENTION 22, OFFLOAD AND LOAD AFTER TRAFFIC CIRCLE MAKE A U-TURN INTO HECTOR PETERSON AND RETURN USING THE SAME ROUTE.
- 7.1.1.7. DENNEBOOM STATION MAIN TAXI RANK (Origin), MACHIDING MAIN TAXI RANK* (Destination) -GPTSH(MALLDTA)2006.INP(1001MY10021Q00056755)FROM DENNEBOOM STATION MAIN TAXI RANK, LOAD, TURN RIGHT INTO TSAMAYA ROAD, TURN LEFT INTO HANS STRYDOM ROAD, PROCEED STRAIGHT INTO R573, PROCEED AND TURN RIGHT INTO MOLOTO ROAD, PROCEED AND PASS KWA MHLANGA, PROCEED AND TURN RIGHT INTO DENILTON TAXI RANK, OFFLOAD ONLY, PROCEED AND TURN RIGHT INTO MOLOTO ROAD, PROCEED AND TURN LEFT INTO MACHIDING ROAD, PROCEED AND TURN RIGHT INTO MOLOTO ROAD, RIGHT INTO DENILTON TAXI RANK, OFFLOAD ONLY, PROCEED AND TURN RIGHT INTO MOLOTO ROAD, PROCEED AND TURN LEFT INTO MACHIDING ROAD, PROCEED AND TURN RIGHT INTO MACHIDING MAIN TAXI RANK, OFFLOAD AND LOAD.

RETURN BACK USING SAME ROUTE:

7.1.1.8. DENNEBOOM STATION MAIN TAXI RANK (Origin), KWANDEBELE – KWA MHLANGA MAIN TAXI RANK* (Destination) - GPTSH(MALLDTA)2007.INP(1001MY10021R00056758)FROM DENNEBOOM STATION MAIN TAXI RANK, LOAD, TURN RIGHT INTO TSAMAYA ROAD, PROCEED AND TURN LEFT INTO HANS STRYDOM ROAD, PROCEED STRAIGHT R573, PROCEED AND TURN RIGHT INTO MOLOTO ROAD, PROCEED AND TURN LEFT INTO KWA MHLANGA TAXI RANK, OFFLOAD AND LOAD.

RETURN BACK USING SAME ROUTE.

7.1.1.9. DENNEBOOM STATION MAIN TAXI RANK (Origin), FALBANK MAIN TAXI RANK* (Destination) -GPTSH(MALLDTA)2008.INP(1001MY10021S00056759)FROM DENNEBOOM STATION MAIN TAXI RANK, LOAD, TURN RIGHT INTO TSAMAYA ROAD, PROCEED AND TURN LEFT INTO HANS STRYDOM STREET, PROCEED STRAIGHT INTO R573, PROCEED AND TURN RIGHT INTO MOLOTO ROAD, PROCEED TO MOLOTO VILLAGE, OFFLOAD, PROCEED AND TURN INTO R568, PROCEED AND TURN LEFT INTO VALBANK ROAD, PROCEED AND TURN RIGHT INTO VALBANK MAIN TAXI RANK. OFFLOAD AND LOAD.

RETURN BACK USING SAME ROUTE

7.1.1.1 DENNEBOOM STATION MAIN TAXI RANK (Origin), BRONKHORSPRUIT MAIN TAXI RANK (Destination) -GPTSH(MALLDTA)2010.INP(1001MY10020800056761)FROM DENNEBOOM STATION MAIN TAXI RANK, LOAD, TURN LEFT INTO MASAKHANE ROAD, PROCEED STRAIGHT INTO WATLOO ROAD, TURN LEFT INTO CHURCH STREET, PROCEED SILVERTON, PROCEED INTO PRETORIA STREET, LOAD, PROCEED AND TURN LEFT INTO KRUGER STREET, PROCEED AND TURN RIGHT INTO BRONKHOSPRUIT MAIN TAXI RANK, OFFLAOD AND LOAD,

RETURN USING THE SAME ROUTE.

3) 474 NINTH STREET, MARABASTAD, MARABASTAD, 0142 GAMOKONE STINKWATER HAMMANSKRAAL

Gazette Number: GPGTSHW 651 (15 Apr 2014)

TAXI ASSOCIATION. 5) 1 x 13 (Seating)

- 1) AOGPGP0114807 2) SJ MOAGA 7003185058085 2
- 4) LGPGP0166988 Transfer of OL
- 6)
- 7.1.) Proposed List of Routes
- 7.1.1.) Minibus taxi-type service
- 7.1.1.1. BLOED STREET TAXI RANK (Origin), STINKWATER (Destination) -

GPTSHGSHTA1203(1001051001T500054683)FROM BLOED STREET MAIN TAXI RANK,LOAD, PROCEED AND TURN RIGHT INTO PAUL KRUGER STREET, OFFLOAD AND LOAD, PROCEED TO WONDERBOOM, OFFLOAD AND LOAD, PROCEED INTO ONDERSTEPOORT, INTO LEFT INTO ROSSLYN ROAD, TURN RIGHT INTO ROSSLYN ROAD,OFFLOAD AND LOAD, TURN RIGHT INTO SOUTPAN ROAD,PROCEED TO BLOCK R, OFFLOAD AND LOAD, TURN RIGHT INTO KUDUBE ROAD, OFFLOAD AND LOAD, PROCEED TO BLOCK T, OFFLOAD AND LOAD, PROCEED TO F4, PROCEED TO EERSTERUS, OFFLOAD AND LOAD, PROCEED TO MOGOGELO, OFFLOAD AND LOAD, PROCEED TO STINKWATER, OFFLOAD AND LOAD, PROCEED TO REFENTSE RDP SETLEMENT, OFFLOAD AND LOAD, PROCEED TO DILOPYE SUURMAN SKAMPANENG, OFF LOAD AND LOAD, PROCEED TO KANANA OFFLAOD AND LAOD.

RETURN BACK THE SAME WAY TO BLOED STREET MAIN TAXI I RANK.

7.1.1.2. MARABASTAD MAIN TAXI RANK (Origin), HAMMANSKRAAL/(TEMBA CITY) MAIN TAXI RANK (Destination) -GPTSHGSHTA1201(1001IF1001MW00052375)FROM MARABASTAD TAXI RANK, LOAD, PROCEED TO SÉVENTH STREET, TURN RIGHT INTO BLOED STREET, TURN RIGHTI INTO D.F. MALAN STREET, PROCEED AND TURN LEFT INTO PAULKRUGER STREET TURN RIGHT INTO (ROSSLYN ROAD) R101, PROCEED AND TURN LEFT TO HAMMANSKRAAL ROAD, OFFLOAD, , , PROCEED AND TURN LEFT INTO KUDUBE ROAD, PROCEED AND TURN RIGHT INTO JUBILEE ROAD, OFFLOAD, PROCEED TO TEMBA CITY SHOPPING CENTRE TEMPORARY ALLOCATED RANK, OFFLOAD, RETURN BACK TO JUBILEE ROAD AND TURN LEFT INTO KUDUBE ROAD. PROCEED AND TURN RIGHT INTO R101, PASS HAMMANSKRAAL TAXI RANK, PROCEED WITH R101 UNTIL ROSSLYN ROAD, OFFLOAD AND LOAD, PROCEED AND TURN LEFT INTO PAUL KRUGER STREET, OFFLOAD AND LOAD, PROCEED TO WONDERBOOM OFFLOAD AND LOAD, PROCEED AND TURN RIGHT INTO D.F MALAN STREET, OFFLOAD AND LAOD, TURN LEFT INTO BOOM STREET, OFFLOAD, PROCEED AND TURN RIGHT INTO SCHURBART STREET, OFFLAOD, PROCEED AND TURN LEFT INTO VERMULEN STREET , OFFLOAD, PROCEED AND TURN LEFT INTO BEATRIX STREET, OFFLOAD, TURN LEFT INTO PROES STREET, PROCEED AND TURN RIGHT INTO DU TOIT STREET, PROCEED AND TURN LEFT INTO BLOED STREET, PROCEED AND TURN RIGHT INTO VADERWALDT STREET, PROCEED AND ENTER BLOED STREET TAXI RANK, OFFLOAD AND LOAD NO LOADING OF PASSENGERS ON RETURN TRIP AT HAMMANSKRAAL TAXI RANK AND ON THE ROUTE IN HAMMANSKRAAL.

7.1.1.3. BAZAAR MAIN TAXI RANK (Origin), MAKAPANSTAD MAIN TAXI RANK (Destination) -GPTSH(GSHTA)1202(1001TA1001T400054323)FROM BAZAAR TAXI RANK,LOAD, PROCEED TO SEVENTH STREET,PROCEED AND TURN LEFT INTO BOOM STREET,PROCEED AND TURN LEFT INTO PAUL KRUGER STREET, PROCEED TO WONDERBOOM, OFFLOAD AND LOAD, PROCEED AND TURN LEFT INTO ROSSLYN ROAD, TURN RIGHT INTO SOUTPAN ROAD,OFFLOAD AND LOAD, PROCEED TO BLOCK R,OFFLOAD AND LOAD,PROCEED TO BLOCK V,OFFLOAD AND LOAD, PROCEED TO MOTLE, OFFLOAD AND LOAD, PROCEED TO SWARTDAM, OFFLOAD AND LOAD, PROCEED TO MAKAPANSTAD TAXI RANK, OFFLOAD AND LOAD.

RETURN BACK THE SAME ROUTE TO BAZAAR.

- 7.1.1.4. KOPANONG TAXI RANK (Origin), MABOPANE STATION MAIN TAXI RANK (Destination) -GPTSH(GSHTA)1205(1001T81001T900054324)FROM KOPANONG TAXI RANK, LOAD, PROCEED AND TURN LEFT INTO R101, TURN LEFT INTO KUDUBE ROAD, PROCEED TO KANAKA, OFFLOAD AND LOAD,PROCEED TO SEKAMPANENG, DROP OFF AND LOAD, PROCEED TO SUURMAN, DROP OFF AND LOAD, PROCEED TO DILOPYE DROP OFF AND LOAD, PROCEED TO STINKWATER ,DROP OFF AND LOAD, PROCEED TO EESTERUS DROP OFF AND LOAD, PROCEED TO F4 DROP OFF AND LOAD PROCEED TO MABOPANE TAXI RANK DROP OFF AND LOAD RETURN BACK THE SAME ROUTE
- 7.1.1.5. SOUTPAN MAIN TAXI RANK (Origin), TEMBA MAGISTRATE COURT TAXI RANK (Destination) -GPTSH(GSHTA)1204(1001T71001T600054325)FROM SOUTPAN TAXI RANK,LOAD, PROCEED TO SOUTPAN ROAD, PROCEED STRAIGHT TO MOTLE,OFFLOAD AND LOAD, PROCEED TO MOGOGELE,OFFLOAD AND LOAD, PROCEEDAND TURN LEFT INTO STINKWATER,OFFLOAD AND LAOD, PROCEED TO DILOPYE,OFFLOAD AND LAOD, PROCEED TO SUURMAN,OFFLOAD AND LOAD, PROCEED TO SEKAMPANENG,OFFLOAD AND LOAD, PROCEED TO TEMBA MAGISTRATE COURT, OFFLOAD AND LOAD.

RETURN THE SAME ROUTE.

- 1) AOGPGP0114816 2) FL BAPELA 7601020961080
- 3) 19157 SECTION V, MAMELODI WEST, PRETORIA, 0122 MAMELODI AMALGAMATED TAXI ASSOCIATION
- 5) 1 x 15 (Seating)
 - Gazette Number: GPGTSHW 651 (15 Apr 2014)

6)

- 7.1.) Proposed List of Routes
- 7.1.1.) Minibus taxi-type service

4) LGPGP0132901 Transfer of OL

7.1.1.1. DENNEBOOM STATION MAIN TAXI RANK (Origin), SHELL GARAGE\PHOMOLONG\EXT 6 TEMPORARY ALLOCATED TAXI RANK (Destination) - GPTSHMATA1909(1001MY1000GX00052075)FROM DENNEBOOM STATION MAIN TAXI RANK, LOAD, TURN RIGHT INTO TSAMAYA ROAD PROCEED AND TURN RIGHT INTO HINTER LAND DRIVE PROCEED AND PASS HANS STRYDOM ROAD, DROP OFF AND LOAD,PROCEED AND CHANGE INTO MOHWELERENG STREET PROCEED UP TO HANS STRYDOM ROAD DROP OFF AND LOAD.

RETURN1:

FROM MAHWELERENG TURN LEFT INTO HANS STRYDOM ROAD, PROCEED TURN RIGHT INTO HINTER LAND DRIVE, PROCEED TURN LEFT INTO TSAMAYA ROAD PROCEED TURN LEFT INTO DENNEBOOM MAIN TAXI RANK, DROP OFF AND LOAD.

- 7.1.1.2. DENNEBOOM STATION MAIN TAXI RANK (Origin), LION BRIDGE\MOTIMALENYORA\EXT 4 TEMPORARY ALLOCATED TAXI RANK (Destination) - GPTSHMATA1910(1001MY1001MY00052076)FROM DENNEBOOM STATION MAIN TAXI RANK .TURN RIGHT INTO TSAMAYA ROAD PROCEED AND TURN RIGHT INTO PHIRI STREET PROCEED TURN LEFT INTO HINTER LAND DRIVE PROCEED AND TURN LEFT INTO BROADWAY DRIVE ,PROCEED AND JOIN PHATUDI STREET,PROCEED TURN LEFT INTO TSAMAYA ROAD ,PROCEED NAD TURN LEFT INTO THE DENNEBOOM MAIN TAXI RANK.DROP OFF AND LOAD.
- 7.1.1.3. DENNEBOOM STATION MAIN TAXI RANK (Origin), PHASE 5\RDP\LUSAKA\EXT11\EXT 5 TEMPORARY ALLOACTED TAXI RANK (Destination) - GPTSHMATA1911(1001MY1205RN00052079)FROM DENNEBOOM STATION MAIN TAXI RANK .TURN RIGHT INTO TSAMAYA ROAD PROCEED AND TURN RIGHT INTO SHILOBANE STREET DROP OFF AND LOAD,PROCEED TURN LEFT INTO HANS STRYDOM ROAD,PROCEED AND TURN RIGHT INTO HECTOR PIETERSON DRIVE DROP OFF AND LOAD.

RETURN BACK USING THE SAME ROUTES.

- 7.1.1.4. DENNEBOOM STATION MAIN TAXI RANK (Origin), MAHUBE\EXT10\EXT17 TEMPORARY ALLOCATED TAXI RANK (Destination) - GPTSHMATA1912(1001MY1000NP00052081)FROM DENNEBOOM STATION MAIN TAXI RANK .TURN RIGHT INTO TSAMAYA ROAD PROCEED AND TURN RIGHT INTO MALULEKE STREET, JOIN HANS STRYDOM,TURN LEFT IN TSAMAYA ROAD PROCEED AND TURN LEFT INTO DENNEBOOM STATION MAIN TAXI RANK.
- 7.1.1.5. DENNEBOOM STATION MAIN TAXI RANK (Origin), SANDS\MASEKO TEMPORARY ALLOCATED TAXI RANK (Destination) - GPTSHMATA1913(1001MY138EEQ00052086)FROM DENNEBOOM STATION MAIN TAXI RANK .TURN RIGHT INTO TSAMAYA ROAD PROCEED AND TURN LEFT INTO DR REBEIRO DRIVE, TURN RIGHT INTO SHABANGU STREET, AND PROCEED PASS MASEKO SHOPPING CENTRE, PROCEED AND JOIN TSOMO STREET, TURN LEFT INTO SIBANDA STREET, DROP OFF AND LOAD PROCEED TO WATERKLOOF STREET.THEN JOIN TSAMAYA ROAD, DROP OFF AND LOAD, THE PROCEED TO DENNEBOOM STATION MAIN TAXI RANK,

RETURN BACK USING THE SAME ROUTES.

7.1.1.6. DENNEBOOM STATION MAIN TAXI RANK (Origin), SANDS\KUBONE TEMPORARY ALLOCATED TAXI RANK (Destination) - GPTSHMATA1914(1001MY138AP600052094)FROM DENNEBOOM STATION MAIN TAXI RANK .TURN LEFT INTO TSAMAYA ROAD ,TURN RIGHT INTO MAKHUBELA STREET,DROP OFF AND LOAD ,JOIN KUBONE STREET,PROCEED INTO H.M PITJE STREET,TURN LEFT INTO TSOMO STREET DROP OFF AND LOAD,PROCEED TO BALEBOGENG CENTRE,DROP OFF AND LOAD.

RETURN BACK USING THE SAME ROUTES.

7.1.1.7. DENNEBOOM STATION MAIN TAXI RANK (Origin), NEW ROAD\B3 TEMPORARY ALLOCATED TAXI RANK (Destination) - GPTSHMATA1915(1001MY13743Y00052095)FROM DENNEBOOM STATION MAIN TAXI RANK LOAD, TURN LEFT INTO TSAMAYA ROAD ,TURN RIGHT INTO MAKHUBELA STREET, DROP OFF AND LOAD,TURN LEFT INTO SHABANGU STREET, DROP OFF AND LOAD, TURN RIGHT INTO SIBANDA STREET, DROP OFF AND LOAD, PROCEED AND TURN RIGHT INTO MASEHLE STREET, DROP OFF AND LOAD, TURN RIGHT INTO KUBONE

STREET, DROP OFF AND LOAD,

RETURN

FROM KUBONE STREET, PROCEED INTO MAKHUBELA STREET, DROP OFF AND LOAD, PROCEED AND TURN LEFT INTO TSAMAYA ROAD, DROP OFF AND LOAD, TURN RIGHT INTO DENNEBOOM STATION MAIN TAXI RANK.DROP OFF AND LOAD.

7.1.1.8. DENNEBOOM/MAMELODI EAST TAXI RANK (Origin), WATERKLOOF VIA HYPERAMA (INFORMALTAXI RANK) (Destination) - GPTSHMATA1917(1001MY1205O400052097)FROM DENNEBOOM/MAMELODI EAST TAXI RANK LOAD, PROCEED INTO MASAKHANE ROAD, DROP OFF AND LOAD PROCEED AND JOIN WATLOO ROAD, DROP OFF AND LOAD, PROCEED AND JOIN WATER MEYER STREET, DROP OFF AND LOAD, TURN LEFT INTO GLENWOOD ROAD, DROP OFF AND LOAD PROCEED AND TURN RIGHT INTO INGERSOL ROAD DROP OFF AND LOAD, PROCEED AND JOIN LOIS AVENUE DROP OFF AND LOAD, PROCEED STRAIGHT AND TURN RIGHT INTO HYPERAMA SHOPPING CENTRE DROP OFF AND LOAD.

RETURN BACK THE SAME ROUTE TO DENNEBOOM/ MAMELODI EAST TAXI RANK DROP OFF AND LOAD.

7.1.1.9. DENNEBOOM/MAMELODI EAST TAXI RANK (Origin), WATERKLOOF VIA LYNWOOD ROAD (BROOKLYN SHOPPING CENTRE) (Destination) - GPTSHMATA1918(1001MY1205O400052098)FROM DENNEBOOM/MAMELODI EAST TAXI RANK LOAD, PROCEED INTO MASAKHANE ROAD, PROCEED AND JOIN WATLOO ROAD, PROCEED AND JOIN WATER MEYER ROAD DROP OFF AND LOAD, PROCEED AND JOIN LYNBURG STREET DROP OFF AND LOAD, PROCEED AND TURN LEFT INTO GLENWOOD ROAD DROP OFF AND LOAD, TURN RIGHT INTO LYNWOOD ROAD DROP OFF AND LOAD, PROCEED STRAIGHT AND TURN LEFT INTO DUNCAN ROAD DROP OFF AND LOAD, TURN LEFT INTO CROWN STREET DROP OFF AND LOAD, PROCEED AND TURN RIGHT INTO BROOKLYN SHOPPING CENTRE DROP OFF AND LOAD.

RETURN BACK THE SAME ROUTE, DROP OFF AND LOAD.

7.1.1.1 DENNEBOOM/MAMELODI EAST TAXI RANK (Origin), ERASMUS KLOOF TAXI RANK (Destination) -GPTSHMATA1919(1001MY10011Q00052099)FROM DENNEBOOM/MAMELODI EAST TAXI RANK LOAD, PROCEED INTO MASAKHANE ROAD, TURN LEFT INTO SIMON VER MOOTEN ROAD DROP OFF AND LOAD, PROCEED STRAIGHT AND TURN LEFT INTO LYNWOOD ROAD DROP OFF AND LOAD, TURN RIGHT INTO HANS STRYDOM ROAD DROP OFF AND LOAD, PROCEED AND TURN LEFT INTO DELFY STREET DROP OFF AND LOAD, PROCEED AND TURN RIGHT INTO RUBEN STEIN ROAD DROP OFF AND LOAD, PROCEED STRAIGHT INTO ERASMUS KLOOF TAXI RANK DROP OFF AND LOAD.

RETURN BACK THE SAME ROUTE, AND DROPPING OFF AND LOAD.

7.1.1.1 DENNEBOOM/MAMELODI EAST TAXI RANK (Origin), MARABASTAD VIA GEZINA/SOUTPAN/CHAMBELIN (Destination) - GPTSHMATA1903A3(1001MY1001IF00052051)FROM MAMELODI EAST TAXI RANK, LOAD, TURN LEFT INTO TSAMAYA ROAD, TURN RIGHT INTO CROSS ROAD, PROCEED INTO LEDWABA STREET, PROCEED INTO SIBANDA STREET, TURN RIGHT INTO TSAMAYA ROAD, PASS DENNEBOOM TAXI RANK, PROCEED TO STORMVEOL ROAD, PROCEED TO MICHAEL BRINK STREET, TURN LEFT INTO D.F. MALAN, TURN RIGHT INTO H.F VERWOED DRIVE, PROCEED AND TURN RIGHT INTO DR SALVAGE ROAD, PROCEED TURN LEFT INTO BLOED STREET, PROCEED TURN RIGHT INTO JERUSALEM STREET, PROCEED AND ENTER JERUSALEM TAXI RANK, OFFLOAD AND LOAD ALL THE WAY.

RETURN ROUTE:

FROM JERUSALEM TAXI RANK, LOAD, PROCEED TO BOOM STREET, PROCEED AND TURN LEFT INTO DR SALVAGE STREET, PROCEED AND TURN LEFT INTO VOORTREKKER ROAD, PROCEED TURN RIGHT INTO FREDERIKA STREET, PROCEED AND TURN RIGHT INTO FRATES STREET, PROCEED AND TURN LEFT INTO MICHAEL BRINK, PROCEED TO STORMVOEL ROAD, PROCEED AND TURN RIGHT INTO MASAKHANE ROAD, PROCEED INTO TSAMAYA ROAD, TURN LEFT INTO SIBANDA STREET, TURN RIGHT INTO LEDWABA STREET, PROCEED INTO CROSS ROAD, PROCEED AND TURN LEFT INTO TSAMAYA ROAD, PROCEED AND ENTER MAMELODI EAST TAXI RANK, OFFLOAD AND ALL THE WAY.

7.1.1.1 DENNEBOOM STATION MAIN TAXI RANK (Origin), BUFFERZONE/IKAGENG/PHOMOLONG/MAMELODI EXTENSION 6 TEMPORARY ALLOCATED TAXI RANK (Destination) -GPTSHMATA1908(1001MY1000GX00052074)FROM DENNEBOOM STATION MAIN TAXI RANK, LOAD, TURN RIGHT INTO TSAMAYA ROAD PROCEED INTO SERAPENG STREET, PASS MAMELODI DAY HOSPITAL PROCEED ,TURN LEFT INTO MOTIMALENYORA STREET, DROP OFF AND LOAD,PROCEED AND TURN RIGHT INTO POLOMETSI STREET, DROP OFF AND LOAD,TURN RIGHT INTO MOLOKOLOKO STREET DROP OFF AND LOAD ,PROCEED TURN RIGHT INTO HINTER LAND DRIVE,PROCEED AND PASS HANS STRYDOM ROAD, DROP OFF AND LOAD, PROCEED AND CHANGE INTO MOHWELERENG STREET PROCEED UP TO HANS STRYDOM ROAD DROP OFF AND LOAD.

RETURN BACK USING THE SAME ROUTES LOAD.

7.1.1.1 NELLMAPIUS MAIN TAXI RANK (Origin), PRETORIA BLOED STREET MAIN TAXI RANK (Destination) -GPTSHMATA1907A1(1000PN10010L00052073)FROM NELLMIPIUS TAXI RANK, LOAD, PROCEED ALWYN STREET, TURN RIGHT INTO OLD PRETORIA ROAD, PROCEED TRURN RIGHT INTO SILVERTON OAKLAND ROAD, PROCEED TO STORMVOEL ROAD, PROCEED TO MICHAEL BRINK ROAD, PROCEED AND TURN LEFT INTO H.F. VERWOED DRIVE, PROCEED AND TURN RIGHT INTO DOCTOR SAVAGE ROAD, PROCEDD TO BLOED STREET RANK OFFLOAD AND LOAD ALL THE WAY.

RETURN ROUTE:

FROM BLOED STREET TAXI RANK, TURN RIGHT INTO BOOM STREET, PROCEED TO DR SALVAGE ROAD, TURN LEFT INOT VOORTREKKER ROAD, PROCEED TURN RIGHT INTO FREDERIKA STREET, PROCEED AND TURN RIGHT INTO FRATES DRIVE, TURN LEFT INTO MICHAEL BRINK STREET, PROCEED TO STORMVOEL ROAD, PROCEED AND TURN RIGHT INTO SILVERTON AUCKLAND ROAD, PROCEED AND TURN RIGHT INTO PRETORIA ROAD, PROCEED AND TURN LEFT INTO ALWYN ROAD, PROCEED AND ENTER NELLMAPIUS TAXI RANK, OFFLOAD AND LOAD ALL THE WAY.

7.1.1.1 NELLMAPIUS MAIN TAXI RANK (Origin), PRETORIA BLOED STREET MAIN TAXI RANK (Destination) -GPTSHMATA1907(1000PN10010L00052072)FROM NELLMIPIUS TAXI RANK, LOAD, PROCEED INTO ALWYN STREET, TURN RIGHT INTO OLD PRETORIA ROAD, PROCEED AND TURN LEFT INTO WATERMEYER ROAD, PROCEED AND TURN RIGHT INTO N4 WEST, PROCEED TO PRETORIA STREET, PROCEED AND TURN RIGHT INTO BEATRICE STREET, PROCEEDAND TURN LEFT INTO DR SALVAGE ROAD, PROCEED TO BLOED STREET, OFFLOAD AND LOAD ALL THE WAY.

RETURN ROUTE:

FROM BLOED STREET, LOAD, TURN RIGHT INTO BOOM STREET, PROCEED AND TURN RIGHT INTO PRINSLOO STREET, PROCEED AND TURN RIGHT INOT PRINSLOO STREET, PROCEED AND TURN LEFT INTO WATERMEYER ROAD, PROCEED AND TURN RIGHT INTO PRETORIA ROAD, PROCEED AND TURN LEFT INTO ALWYN STREET, PROCEED AND ENTER NELLMAPIUS TAXI RANK, OFFLOAD AND LOAD ALL THE WAY.

7.1.1.1 NELLMAPIUS MAIN TAXI RANK (Origin), BOSMAN STATION TAXI RANK (Destination) -GPTSHMATA1906(1000PN10012J00052071)FROM NELLMAPIUS TAXI RANK, LOAD, PROCEED TO ALWYN STREET, TURN LEFT INTO LESEDI STREET, PROCEED TO OLD PRETORIA ROAD, TURN LEFT INTO SIMON VERMOTEN, PROCEED AND TURN RIGHT INTO N4, PROCEED TO PRETORIUS STREET, TURN LEFT INTO PAUL KRUGER STREET, TURN RIGHT INTO SCHIDING STREET, PROCEED TO BOSMAN STATION, OFFLOAD,

RETURN BY TURNING RIGHT INTO JACOB MAREE STREET, TURN RIGHT INTO SCHOEMAN STREET, BACK INTO N4 EAST, PROCEED TURN LEFT INTO SIMON VERMOTEN, PROCEED AND TURN RIGHT INTO OLD PRETORIA ROAD, PROCEED AND ENTER NELLMAPIUS TAXI RANK, OFFLOAD AND LOAD ALL THE WAY.

7.1.1.1 NELLMAPIUS MAIN TAXI RANK (Origin), PRINSLOO TEMPORARY ALLOCATED TAXI RANK (Destination) -GPTSHMATA1905(1000PN1000LT00052070)FROM NELLMAPIUS MAIN TAXI RANK, LOAD, PROCEED TO ALWYN STREET, TURN RIGHT INTO OLD PRETORIA ROAD, PROCEED TO CHURCH STREET, PROCEED AND TUR NLEFT IJNTO PRINSLOO STREET, TURN RIGHT INTO PRETORIA STREET, PROCEED AND TURN RIGHT INTO VANDERWALT STREET, PROCEED TO BLOED TAXI RANK, OFFLOAD, PROCEED AND TURN RIGHT INTO BOOM STREET, PROCEED INTO PRINSLOO STREET, AND ENTER PRINSLOO STREET TEMPORARY RANK, OFFLOAD AND LOAD ALL THE WAY.

RETURN ROUTE:

FROM PRINSLOO STREET TEMPORARY TAXI RANK, LOAD, PROCEED AND TURN LEFT INTO CHURCH STREET, PROCEED TO OLD PRETORIA ROAD, PROCEED AND TURN LEFT INTO ALWYN STREET, AND ENTER NELLMAPIUS TAXI RANK, OFFLOAD AND LOAD ALL THE WAY.

7.1.1.1 NELLMAPIUS TAXI RANK (Origin), MARABASTAD\JERUSELEM TAXI RANK (Destination) -GPTSHMATA1904(1000PO1001IF00052069)FROM NELLMAPIUS TOWNSHIP MAIN TAXI RANK, LOAD, PROCEED TO ALWYN STREET, TURN RIGHT INTO OLD PRETORIA STREET,TURN RIGHT INTO HANS STRYDOM, TURN RIGHT INTO N4 WEST,PROCEED TO PRETORIUS STREET, PROCEED AND TURN RIGHT INTO BOSMAN STREET,PROCEED TURN LEFT INTO BLOEDSTREET, PROCEED TURN RIGHT INTO JERUSALEM STREET, PROCEED AND ENTER JERUSALEM TAXI RANK, OFFLOAD AND LOAD.

RETURN ROUTE: FROM JERUSALEM TAXI RANK, LOAD, PROCEED TO BOOM STREET, PROCEED AND TURN RIGHTY INTO ANDRIES STREET, PROCEED AND TUR NLEFT INTO SCHOEMAN STREET, PROCEED TO N2 EAST, PROCEED, TURN HANS STRYDOM STREET, PROCEED AND TURN LEFT INTO OLD PRETORIA ROAD, PROCEED AND TURN ALWYN STREET, PROCEED AND ENTER NELLMAPIUS TOWN, OFFLAOD AND LOAD ALL THE WAY.

7.1.1.1 DENNEBOOM/MAMELODI EAST TAXI RANK. (Origin), MARABASTAD VIA GEZINA/SOUTPAN/CHAMBELIN (Destination) - GPTSHMATA1903A4(1001MY1001IF00052052)FROM MAMELODI EAST TAXI RANK, LOAD, TURN LEFT INTO TSAMAYA ROAD, TURN RIGHT INTO CROSS ROAD, PROCEED INTO LEDWABA STREET, PROCEED INTO SIBANDA STREET, TURN RIGHT INTO TSAMAYA ROAD, PASS DENNEBOOM TAXI RANK, PROCEED TO STORMVEOL ROAD, TURN LEFT INTO SOUTPAN ROAD, PROCEED TO DR SALVAGE ROAD, PROCEED STRAIGHT INTO BLOED STREET, OFFLOAD AND LOAD, PROCEED AND TURN RIGHT INTO JERUSALEM STREET, PROCEED AND ENTER MARABASTAD MAIN TAXI RANK, OFFLOAD AND LOAD.

RETURN USING SAME ROUTE

7.1.1.1 DENNEBOOM/MAMELODI EAST TAXI RANK (Origin), SILVERLAKE TEMORARY ALLOCATED TAXI RANK (Destination) - GPTSHMATA1920A1(1001MY1000MM00052113)FROM DENNEBOOM/MAMELODI EAST TAXI RANK LOAD, PROCEED INTO MASAKHANE ROAD, PROCEED AND JOIN SIMON VER MOOTEN ROAD DROP OFF AND LOAD, PROCEED AND TURN LEFT INTO OLD PRETORIA ROAD DROP OFF AND LOAD, PROCEED AND TURN RIGHT INTO LIBERTAS ROAD DROP OFF AND LOAD, PROCEED AND TURN LEFT INTO STELLENBERG ROAD DROP OFF AND LOAD, PROCEED AND PASS HANSDRIJDOM ROAD, PROCEED INTO TRADE CENTRE DROP OFF AND LOAD.

RETURN BACK THE SAME ROUTE, DROP OFF AND LOAD.

7.1.1.2 DENNEBOOM/MAMELODI EAST TAXI RANK (Origin), HAMMANSKRAAL/KOPANONG MAIN TAXI RANK (Destination) - GPTSHMATA1928(1001MY1001N100052122)FROM DENNEBOOM STATION MAIN TAXI RANK, LOAD, TURN LEFT INTO TSAMAYA ROAD, PROCEED STRAIGHT INTO STORMVOEL STREET, PROCEED AND TURN RIGHT INTO N1 NORTH, PROCEED TURN LEFT AT WALLMANSTHAL OFF RAMP, TURN RIGHT INTO R101 NORTH, PROCEED AND CROSS DOUGLAS ROAD, PROCEED AND TURN LEFT INTO HAMMANSKRAAL/KOPANONG MAIN TAXI RANK.

FROM HAMMANSKRAAL KOPANONG MAIN TAXI RANK, LOAD, TURN RIGHT INTO HERMAN STREET, TURN RIGHT INTO R101, TURN LEFT TOWARDS WALLMANSTHAL ROAD, PROCEED AND TURN RIGHT INTO N1 SOUTH, PROCEED AND TURN LEFT INTO STORMVOEL/MAMELODI OFF RAMP, PROCEED AND TURN LEFT STORMVOEL ROAD, PROCEED AND TURN RIGHT INTO MASAKHANE ROAD, TURN RIGHT INTO ZASM STREET, PROCEE INTO DENNEBOOM MAIN TAXI RANK. OFFLOAD AND LOAD

7.1.1.2 DENNEBOOM STATION MAIN TAXI RANK (Origin), EKANGALA TEMPORARY ALLOCATED TAXI RANK (Destination) - GPTSHMATA1929(1001MY1201D410052123)FROM DENNEBOOM STATION LOAD, TURN RIGHT INTO TSAMAYA ROAD, PROCEED AND TURN LEFT INTO BAVIAAN ROAD,PROCEED AND RIGHT INTO CULLINAN ROAD, PROCEED AND PASS CULLINAN SHOPPING CENTRE, PROCEED AND TURN LEFT INTO BRONKORSPRUIT ROAD, PROCEED AND TURN RIGHT INTO EKANGALA TAXI RANK, OFFLOAD AND LOAD.

RETURN SAME ROUTE

7.1.1.2 DENNEBOOM/MAMELODI EAST TAXI RANK (Origin), WONDERBOOM STATION/WONDERPARK/ROSSLYN (Destination) - GPTSHMATA1931(1001MY1000N800052124)FROM DENNEBOOM/MAMELODI EAST TAXI RANK LOAD, INTO TSAMAYA ROAD PROCEED AND JOIN STORMVOEL PROCEED TURN RIGHT INTO N1 TO PIETERSBURG PROCEED TURN LEFT INTO ZAMBESI DRIVE PROCEED PASS KOLONADE, SINOVILLE PROCEED AND TURN RIGHT INTO LAVENDER ROAD, TURN LEFT INTO ONDERSTEPOORT ROAD TURN LEFT INTO M1 TO PRETORIA PROCEED UPTO WONDERBOOM STATION DROP OFF AND LOAD, TURN RIGHT INTO RACHEL DE BEER STREET PROCEED PASS THERESA PARK DROP OFF, PROCEED ON RACHEL DE BEER, PROCEED AND JOIN BRITS ROAD, CROSS OVER (R80) MABOPANE HIGHWAY TURN RIGHT INTO HEINRICH AVENUE TURN RIGHT INTO WONDERPARK SHOPPING CENTRE DROP OFF AND LOAD, FROM WONDERPARK SHOPPING CENTRE TURN LEFT INTO HEINRICH AVENUE TURN LEFT INTO BRITS ROAD PROCEED AND TURN LEFT INTO R80 MABOPANE HIGHWAY PROCEED UNTIL AT ROSSLYN OFF RAMP TURN LEFT INTO BRITS ROAD PROCEED AND JOIN ROSSLYN ROAD INTO ROSSLYN SHOPPING CENTRE DROP OFF AND LOAD,

RETURN BACK SAME ROUTE TO WONDERBOOM STATION, TURN RIGHT INTO ONDERSTEPOORT ROAD PROCEED AND TURN RIGHT INTO LAVENDER ROAD PROCEED AND TURN LEFT INTO ZAMBESI ROAD PROCEED, PASS SINOVILLE, PASS KOLONADE PROCEED AND TURN RIGHT INTO N1 SOUTH PROCEED AND TURN LEFT INTO STORNVOEL / MAMELODI OFF RAMP PROCEED AND TURN LEFT STORMVOEL ROAD TURN RIGHT INTO MASAKHANE ROAD TURN RIGHT INTO ZASM STREET, TURN RIGHT INTO DENNEBOOM STATION DROP OFF. 7.1.1.2 DENNEBOOM/MAMELODI EAST TAXI RANK (Origin), WONDERBOOM STATION/WONDERPARK/ROSSLYN (Destination) - GPTSHMATA1931A1(1001MY1000N900052125)FROM DENNEBOOM/MAMELODI EAST TAXI RANK LOAD, INTO TSAMAYA ROAD PROCEED AND JOIN STORMVOEL PROCEED TURN RIGHT INTO N1 TO PIETERSBURG PROCEED TURN LEFT INTO ZAMBESI DRIVE PROCEED PASS KOLONADE, SINOVILLE PROCEED AND TURN RIGHT INTO LAVENDER ROAD, TURN LEFT INTO ONDERSTEPOORT, PROCEED AND PASS AKASIA, PROCEED AND JOIN BRITS ROAD PROCEED AND JOIN ROSSELYN ROAD, PROCEED STRAIGHT INTO ROSSLYN TAXI RANK DROP OFF AND LOAD.

RETURN BACK THE SAME ROUTE. DROP OFF AND LOAD.

7.1.1.2 DENNEBOOM/MAMELODI EAST TAXI RANK (Origin), TEMBISA OAKMOOR TAXI RANK (Destination) -GPTSHMATA1932(1001MY1001MK10052126)FROM DENNEBOOM/MAMELODI EAST TAXI RANK LOAD, PROCEED AND JOIN MASAKHANE ROAD, PROCEED AND JOIN WATLOO ROAD, PROCEED AND JOIN WATER MEYER ROAD, TURN RIGHT INTO N4 WEST, PROCEED AND TURN LEFT INTO N1 SOUTH, PROCEED TURN LEFT INTO JAN SMUTS OFF RAMP (R21) PROCEED AND TURN LEFT INTO OLIFANTSFONTEIN OFF RAMP, TURN RIGHT OLD KEMPTON PARK ROAD DROP OFF, PROCEED STRAIGHT AND TURN LEFT INTO OLD KEMPTON PARK DROP OFF ROAD, TURN RIGHT INTO TEMBISA SOUTH ROAD DROP OFF, PROCEED AND TURN LEFT INTO BRIAN MAZIBUKO STREET DROP OFF, PROCEED STRAIGHT INTO TEMBISA OAKMOOR TAXI RANK DROP OFF AND LOAD.

RETURN BACK THE SAME ROUTE.

7.1.1.2 DENNEBOOM/MAMELODI EAST TAXI RANK (Origin), TEMBISA OAKMOOR TAXI RANK (Destination) -GPTSHMATA1932A1(1001MY1001MK10052127)FROM DENNEBOOM/MAMELODI EAST TAXI RANK LOAD, PROCEED AND JOIN MASAKHANE ROAD, PROCEED AND JOIN WATLOO ROAD, PROCEED AND JOIN WATER MEYER ROAD, TURN RIGHT INTO N4 WEST, PROCEED AND TURN LEFT INTO N1 SOUTH, PROCEED TURN LEFT INTO BOTHA AVENUE, DROP OFF AT IRENE STATION, PROCEED AND JOIN IRENE ROAD, PROCEED STRAIGHT UNTIL AT OLIFANTS FONTEIN ROAD DROP OFF, PROCEED AND PASS TEMBISA HOSPITAL DROP OFF, PROCEED AND JOIN BRIAN MAZIBUKO STREET, PROCEED STRAIGHT INTO TEMBISA OAKMOOR TAXI RANK DROP OFF AND LOAD.

RETURN BACK THE SAME ROUTE.

7.1.1.2 DENNEBOOM/MAMELODI EAST TAXI RANK (Origin), MARABASTAD VIA GEZINA/SOUTPAN/CHAMBELIN (Destination) - GPTSHMATA1903A2(1001MY1001IF00052045)FROM DENNEBOOM TAXI RANK, TURN RIGHT INTO TSAMAYA ROAD, PROCEED TO STORMVOEL ROAD,PROCEED TO MICHAEL BRINK, TURN LEFT INTO CHAMBERLIAN ROAD, PROCEED TURN RIGHT INTO SOUTPAN ROAD,PROCEED TO BLOED STREET, OFFLOAD ONLY, TURN RIGHT INTO JERUSALEM STREET, PROCEED AND ENTER JERUSALEM TAXI RANK, OFFLOAD AND LOAD ALL THE WAY.

RETURN ROUTE:

FROM JERUSALEM TAXI RANK, LOAD, TURN RIGHT INTO BOOM STREET, PROCEED TO DR SALVAGE, PROCEED TO SOUTPAN ROAD, PROCEED AND TURN LEFT INTO SOUTPAN, PROCEED TO STORMVOEL, PROCEED TO MASAKHANE ROAD, PROCEED AND TURN RIGHT INTO ZASM STREET, TURN RIGHT INTO MASAKHANE STREET, PROCEED AND ENTER DENNEBOOM TAXI RANK, OFFLOAD AND LOAD ALL THE WAY

7.1.1.2 DENNEBOOM/MAMELODI EAST TAXI RANK (Origin), MARABASTAD VIA GEZINA/SOUTPAN/CHAMBELIN (Destination) - GPTSHMATA1903A1(1001MY1001IF00052044)FROM DENNEBOOM TAXI RANK, LOAD, TURN LEFT INTO TSAMAYA ROAD, PROCEED TO STORMVOEL, PROCEED AND TURN LEFT INTO SOUTPAN ROAD, PROCEED TO BLOED STREET, OFFLOAD ONLY, TURN RIGHT INTO JERUSALEM STREET, PROCEED AND ENTER JERUSALEM TAXI RANK, OFFLOAD AND LOAD ALL THE WAY.

RETURN ROUTE:

FROM JERUSALEM TAXI RANK, LOAD, TURN RIGHT INTO BOOM STREET, PROCEED TO DR SALVAGE, PROCEED TO SOUTPAN ROAD, PROCEED AND TURN LEFT INTO SOUTPAN, PROCEED INTO MICHAEL BRINK, PROCEED TO STORMVOEL, PROCEED TO MASAKHANE ROAD, PROCEED AND TURN RIGHT INTO ZASM STREET, TURN RIGHT INTO MASAKHANE STREET, PROCEED AND ENTER DENNEBOOM TAXI RANK, OFFLOAD AND LOAD ALL THE WAY.

7.1.1.2 DENNEBOOM/MAMELODI EAST TAXI RANK (Origin), MARABASTAD VIA GEZINA/SOUTPAN/CHAMBELIN (Destination) - GPTSHMATA1903(1001MY1001IF00052042)(A) FROM DENNEBOOM TAXI RANK, LOAD, TURN LEFT INTO TSAMAYA ROAD, PROCEED TO STORMVEOL ROAD, PROCEED TO MICHAEL BRINK STREET, TURN LEFT INTO D.F. MALAN, TURN RIGHT INTO H.F VERWOED

DRIVE, PROCEED AND TURN RIGHT INTO DR SALVAGE ROAD, PROCEED TURN LEFT INTO BLOED STREET, PROCEED TURN RIGHT INTO JERUSALEM STREET, PROCEED AND ENTER JERUSALEM TAXI RANK, OFFLOAD AND LOAD ALL THE WAY.

RETURN ROUTE:

FROM JERUSALEM TAXI RANK, LOAD, PROCEED TO BOOM STREET, PROCEED AND TURN LEFT INTO DR SALVAGE STREET, PROCEED AND TURN LEFT INTO VOORTREKKER ROAD, PROCEED TURN RIGHT INTO FREDERIKA STREET, PROCEED AND STURN RIGHT INTO FRATES STREET, PROCED AND TURN LEFT INTO MICHAEL BRIK, PROCEED TO STORMVOEL ROAD, PROCEED AND TURN RIGHT INTO MASAKHANE ROAD, PROCEED AND TURN RIGHT INTO ZASM STREET, TURN RIGHT INTO MASAKHANE STREET, PROCEED AND ENTER DENNEBOOM TAXI RANK, OFFLOAD AND LOAD ALL THE WAY.

7.1.1.2 DENNEBOOM STATION MAIN TAXI RANK (Origin), BOSMAN STATION TAXI RANK (Destination) -GPTSHMATA1902(1001MY1001K100052041)FROM DENNEBOOM STATION MAIN TAXI RANK, LOAD, PROCEED STRAIGHT INTO MASAKHANE ROAD, PROCEED STRAIGHT INTO WATLOO ROAD, PROCEED STRAIGHT INTO WATERMEYER ROAD, PROCEED AND TURN RIGHT INTO N4 WEST, PROCEED STRAIGHT INTO PRETORIUS STREET, PROCEED AND TURN LEFT INTO GORDON ROAD, LOAD AND OFFLOAD, PROCEED AND TURN RIGHT INTO DUNCAN STREET, OFFLOAD ONLY, PROCEED AND TURN RIGHT INTO LYNWOOD ROAD, LOAD AND OFFLOAD, PROCEED AND TURN RIGHT INTO PARK STREET, OFFLOAD, PROCEED AND PASS LOFTUS STADIUM, PROCEED AND TURN LEFT INTO ANDRIES STREET OFFLOAD PROCEED AND TURN RIGHT INTO BOSMAN STATION MAIN TAXI RANK, LOAD AND OFFLOAD.

RETURN USING SAME ROUTE:

7.1.1.3 DENNEBOOM/MAMELODI MAIN TAXI RANK (Origin), PRETORIA CBD (Destination) -GPTSHMATA1901A1(1001MY1001OL00052038)ALTERNATIVE 1. FROM DENNEBOOM STATION MAIN TAXI RANK, PROCEED AND JOIN PRETORIUS STREET, COLBAYN, PROCEED AND TURN LEFT INTO HEMILTON ROAD, TURN RIGHT IN EASLYN STREET, PROCEED TO SUNNYSIDE, JOIN SKINNER STREET, TURN RIGHT VAN DER WALT STRET, PROCEED INTO BLOED STREET, PROCEED TO BLOED STREET MAIN TAXI RANK, OFFLOAD ONLY,

RETURN ROUTE:

FROM BLOED STREET MAIN TAXI RANK, TURN RIGHT INTO BOOM STREET, TURN RIGHT INTO PRINSLOO STREET, LOAD, PROCEED AND TURN LEFT INTO SCHOEMAN STREET, PROCEED STRAIGHT INTO N4 EAST, TURN LEFT INTO WATERMEYER STREET, PROCEED STRAIGHT INTO WATLOO ROAD, PROCEED AND TURN LEFT INTO ZASM STREET, PROCEED AND TURN RIGHT INTO MASAKHANE STREET, PROCEED AND ENTER DENNEBOOM STATION MAIN TAXI RANK. OFFLOAD AND LOAD.

7.1.1.3 DENNEBOOM STATION MAIN TAXI RANK (Origin), PRETORIA BLOED STREET MAIN TAXI RANK (Destination) -GPTSHMATA1901(1001MY10010L00052037); ROM DENNEBOOM/MAMELODI EAST TAXI RANK, LOAD, TURN LEFT INTO TSAMAYA ROAD, PROCEED TO WATLOO ROAD, TURN RIGHT INTO OLD PRETORIA ROAD, PROCEED INTO CHURCH STREET, PROCEED AND TURN LEFT INTO PRINSLOO STREET, TURN RIGHT INTO PRETORIUS STREET, TURN RIGHT INTO VANDER WALT STREET, PROCEED AND TURN RIGHT INTO BLOED STREET TAXI RANK, OFFLOAD AND LOAD. OFFLOAD AND LOAD ALL THE WAY.

RETURN ROUTE:

FROM BLOED STREET MAIN TAXI RANK, LOAD, TURN RIGHT INTO PRINSLOO STREET, PROCEED AND TURN LEFT INTO VERMELEUN STREET, PROCEED INTO CHURCH STREET, PROCEED TO OLD PRETORIA ROAD, PROCEED AND TURN LEFT INTO WATLOO ROAD, TURN INTO ZASM STREET, TURN INTO MASAKHANE ROAD, PROCEED AND ENTER DENNEBOOM/ MAMELODI EAST TAXI RANK, OFFLOAD AND LOAD ALL THE WAY.

7.1.1.3 DENNEBOOM/MAMELODI EAST TAXI RANK (Origin), SILVERLAKE TEMORARY ALLOCATED TAXI RANK (Destination) - GPTSHMATA1920(1001MY1000MM00052112)FROM DENNEBOOM/MAMELODI EAST TAXI RANK LOAD, PROCEED AND JOIN MASAKHANE ROAD, PROCEED AND JOIN SIMON VER MOOTEN ROAD DROP OFF AND LOAD, PROCEED AND TURN LEFT INTO LYNWOOD ROAD DROP OFF AND LOAD, PROCEED AND PASS HANSDRIJDOM ROAD, PROCEED STRAIGHT INTO SILVERLAKE TEMPORARY ALLOCATED TAXI RANK DROP OFF AND LOAD.

RETURN

FROM SILVERLAKE TEMPORARY ALLOCATED TAXI RANK LOAD, PROCEED AND JOIN LYNWOOD ROAD, PROCEED STRAIGHT AND TURN RIGHT INTO SIMON VER MOOTEN ROAD DROP OFF AND LOAD, PROCEED AND JOIN ZASAM STREET DROP OFF AND LOAD, PROCEED AND TURN RIGHT INTO MASAKHANE ROAD, PROCEED INTO DENNEBOOM/MAMELODI EAST TAXI RANK.

7.1.1.3 DENNEBOOM/MAMELODI EAST TAXI RANK (Origin), CONSTANTIA PARK TEMPORARY ALLOCATED TAXI RANK (Destination) - GPTSHMATA1921(1001MY1205OE00052114)FROM DENNEBOOM/MAMELODI EAST TAXI RANK LOAD, PROCEED AND JOIN MASAKHANE ROAD, PROCEED AND JOIN SIMON VER MOOTEN ROAD DROP OFF

AND LOAD, PROCEED AND TURN RIGHT INTO LYNWOOD ROAD DROP OFF AND LOAD, PROCEED AND TURN LEFT INTO GENERAL LOUIS BOTHA AVENUE DROP OFF AND LOAD, PROCEED STRAIGHT AND TURN LEFT INTO ATTER BURY ROAD DROP OFF AND LOAD, PROCEED TURN RIGHT INTO WINDSOR DRIVE DROP OFF AND LOAD, PROCEED AND TURN RIGHT INTO JAQUELINE STREET DROP OFF AND LOAD, PROCEED TURN LEFT INTO SERENE STREET DROP OFF AND LOAD, PROCEED AND TURN LEFT INTO ISIE SMUTS STREET DROP OFF AND LOAD, PROCEED AND TURN LEFT INTO DUVERNOY STREET DROP OFF AND LOAD, PROCEED STRAIGHT INTO CONSTANTIA PARK TEMPORARY ALLOCATED TAXI RANK DROP OFF AND LOAD.

RETURN BACK THE SAME ROUTE, DROP OFF AND LOAD.

7.1.1.3 DENNEBOOM/MAMELODI EAST TAXI RANK (Origin), ELARDUSPARK VIA MORELETA PARK TEMPORARY ALLOCATED TAXI RANK (Destination) - GPTSHMATA1922(1001MY1205MT00052115)FROM DENNEBOOM/MAMELODI EAST TAXI RANK LOAD, PROCEED AND JOIN MASAKHANE ROAD, PROCEED AND JOIN WATLOO ROAD, PROCEED AND JOIN WATER MEYER STREET DROP OFF AND LOAD, PROCEED AND TURN RIGHT INTO CUSSONIA STREET DROP OFF AND LOAD, PROCEED AND TURN LEFT INTO MEIRING NAUDE STREET DROP OFF AND LOAD, PROCEED AND CROSS LYNWOOD ROAD, PROCEED STRAIGHT INTO N1 SOUTH, PROCEED STRIAGHT AND TURN LEFT INTO DELMAS OFF RAMP, TURN RIGHT INTO ELARDUS PARK SHOPPING CENTRE DROP OFF AND LOAD.

RETURN BACK THE SAME ROUTE, DROP OFF AND LOAD.

7.1.1.3 DENNEBOOM/MAMELODI EAST TAXI RANK (Origin), WOODLOANDS/MORELETA EAST TEMPORARY ALLOCATED TAXI RANK (Destination) - GPTSHMATA1923(1001MY1205MW00052116)FROM DENNEBOOM/MAMELODI EAST TAXI RANK LOAD, PROCEED AND JOIN MASAKHANE ROAD, TURN LEFT INTO SIMON VER MOOTEN ROAD DROP OFF AND LOAD, PROCEED AND TURN LEFT INTO OLD PRETORIA ROAD DROP OFF AND LOAD, PROCEED TURN RIGHT INTO LIBERTAS ROAD DROP OFF AND LOAD, PROCEED TURN LEFT INTO STELLENBERG AVENUE DROP OFF AND LOAD, PROCEED AND TURN RIGHT INTO HANS STRYDOM ROAD DROP OFF AND LOAD, PROCEED AND TURN LEFT INTO OLYMPUS DRIVE DROP OFF AND LOAD, PROCEED AND JOIN DEVILLE BOIS MARVIL DRIVE DROP OFF AND LOAD, PROCEED AND PASS WOOD LANDS BOULEVARD AND GOLF COURT DROP OFF AND LOAD, PROCEED STRAIGHT UPTO OLIVEWOOD CENTRE DROP OFF AND LOAD, PROCEED STRAIGHT UPTO ELARDUS PARK SHOPPING CENTRE DROP OFF AND LOAD.

RETURN BACK THE SAME ROUTE, DROP OFF AND LOAD.

7.1.1.3 DENNEBOOM/MAMELODI EAST TAXI RANK (Origin), ONBEKEND/WELBEKEND TEMPORARY ALLOCATED TAXI RANK (Destination) - GPTSHMATA1924(1001MY1205UD00052118)FROM DENNEBOOM/MAMELODI EAST TAXI RANK LOAD, PROCEED AND JOIN MASAKHANE ROAD, PROCEED AND JOIN SIMON VER MOOTEN ROAD DROP OFF AND LOAD, PROCEED AND TURN LEFT INTO LYWOOD ROAD DROP OFF AND LOAD, PROCEED AND TURN RIGHT INTO HANS STRYDOM ROAD DROP OFF AND LOAD, PROCEED AND TURN LEFT INTO GARSFONTEIN ROAD DROP OFF AND LOAD, PROCEED AND PASS PRETORIA EAST HOSPITAL DROP OFF AND LOAD, PASS WOODLANDS BOULEVARD, MOOIKLOOF, RIETFONTIEN, GROOTFONTEIN, TIERPOORT, PROCEED AND TURN LEFT INTO R25 TO BRONKHORSPRUIT, PROCEED AND TURN LEFT INTO M6(LYNWOOD ROAD) DROP OFF AND LOAD.

RETURN BACK THE SAME ROUTE, DROP OFF AND LOAD.

7.1.1.3 DENNEBOOM/MAMELODI EAST TAXI RANK (Origin), BROOKLYN TAXI RANK (Destination) -GPTSHMATA1925(1001MY1000L300052119)FROM DENNEBOOM/MAMELODI EAST TAXI RANK LOAD, PROCEED AND JOIN MASAKHANE ROAD, PROCEED AND JOIN SIMON VER MOOTEN ROAD DROP OFF AND LOAD, PROCEED AND TURN RIGHT INTO N4, TO PRETORIA, PROCEED AND TURN LEFT INTO GORDON ROAD DROP OFF AND LOAD, PROCEED AND JOIN DUNCAN ROAD DROP OFF AND LOAD, PROCEED UPTO BROOKLYN SHOPPING CENTRE TAXI RANK DROP OFF AND LOAD.

RETURN ROUTE:

FROM BROOKLYN SHOPPING CENTRE TAXI RANK LOAD, PROCEED INTO DUNCAN STREET, PROCEED AND TURN RIGHT INTO LYNWOOD ROAD DROP OFF AND LOAD, PROCEED AND TURN LEFT INTO LYNBURN ROAD DROP OFF AND LOAD, PROCEED TURN RIGHT INTO WATER MEYER STREET DROP OFF AND LOAD, PROCEED AND JOIN WATLOO ROAD, TURN LEFT INTO ZASM ROAD, PROCEED STRAIGHT INTO DENNEBOOM/MAMELODI EAST TAXI RANK.

7.1.1.3 DENNEBOOM/MAMELODI EAST TAXI RANK (Origin), CENTURION TAXI RANK (Destination) -GPTSHMATA1926(1001MY1001KT00052120)FROM DENNEBOOM/MAMELODI EAST MAIN TAXI RANK, LOAD, PROCEED INTO MASAKHANE ROAD, PROCEED INTO WATLOO ROAD, PROCEED INTO WATERMEYER ROAD, PROCEED AND TURN RIGHT INTO N4 WEST, PROCEED ANDD TURN LEFT INTO N1 SOUTH, PROCEED AND OFFRAMP LEFT INTO JOHN VOSTER DRIVE, PROCEED AND TURN RIGHT INTO LENCHEN AVENUE, TURN LEFT INTO SOUTH STREET, TURN LEFT INTO CENTURION MAIN TAXI RANK, OFFLOAD AND LOAD. RETURN TRIP.

FROM CENTURION MAIN TAXI RANK, LOAD, TURN RIGHT INTO SOUTH STREET, PROCEED AND TURN RIGHT INTO HEUEEL STREET, PROCEED AND TURN LEFT INTO JOHN VOSTER DRIVE, PROCEED AND TURN LEFT INTO N1 NORTH, PROCEED AND TURN LEFT INTO N4 EAST, PROCEED AND TURN LEFT INTO WATERMEYER ROAD, PROCEED AINTO WATLOO ROAD, TURN LEFT INTO ZASM STREET, PROCEED AND TURN RIGHT INTO MASAKHANE ROAD, PROCEED AND ENTER DENNEBOOM STATION MAIN TAXI RANK, OFFLOAD AND LOAD,

7.1.1.3 DENNEBOOM/MAMELODI EAST TAXI RANK (Origin), MIDRAND/ALEXANDRA/SANDTON CITY (Destination) -GPTSHMATA1927(1001MY1001KO10052121)FROM DENNEBOOM/MAMELODI EAST MAIN TAXI RANK, LOAD, PROCEED INTO MASAKHANE ROAD, PROCEED INTO WATLOO ROAD, PROCEED STRAIGHT INTO WATERMEYER ROAD, PROCEED AND TURN RIGHT INTO N4 WEST, PROCEED AND TURN LEFT N1 SOUTH, PROCEED AND PASS CENTURION, PROCEED TURN LEFT INTO OLD JOHANNESBURG ROAD, PROCEED AND TURN RIGHT INTO BRAKFONTEIN ROAD, PROCEED AND TURN LEFT INTO OLD JOHANNESBURG ROAD, PROCEED AND TURN RIGHT INTO R562 WEST, TURN LEFT INTO NOORDWYK LEYER ROAD, PLROCEED AND TURN LEFT INTO VODACOM BOULEVARD, OFFLOAD ONLY, TURN BACK INTO BOULEVARD ROAD, PROCEED AND TURN LEFT INTO NOORDWYK LEYER ROAD, PROCEED AND TURN LEFT INTO NEW ROAD AVENUE, PROCEED AND TURN RIGHT INTO OLD PRETORIA MAIN ROAD, PROCEED AND TURN LEFT INTO SUID STREET, PROCEED INTO MIDRAND TAXI RANK, OFFLOAD ONLY, TURN RIGHT INTO SUID STREET, TURN LEFT INTO OLD PRETORIA MAIN ROAD, PROCEED AND TURN RIGHT INTO ALLENDALE ROAD, TURN LEFT MI SOUTH PROCEED AND OFFRAMP LEFT INTO WOODMEAD ROAD, PROCEED AND TURN LEFT INTO WOODMEAD DRIVE, PROCEED AND TURN RIGHT INTO PRETORIA MAIN ROAD, PROCEED AND TURN LEFT INTO WATT AVENUE, PROCEED AND TURN LEFT INTO THIRD AVENUE, PROCEED INTO ALEXANDER MAIN TAXI RANK, OFFLOAD ONLY, PROCEED AND TURN RIGHT INTO THIRD AVENUE, PROCEED AND TURN LEFT INTO OLD PRETORIA MAIN ROAD, PROCEED AND TURN RIGHT INTO M85 (ARTRIGHT DRIVE), PROCEED AND TURN LEFT INTO KATHERINE AVENUE, TURN RIGHT SANDTON CITY MAIN TAXI RANK, OFFLOAD AND LOAD.

RETURN BACK USING SAME ROUTE.

7.1.1.4 DENNEBOOM STATION MAIN TAXI RANK (Origin), NELLMAPIUS\EXT1,2,3,4 (Destination) -GPTSHMATA1916(1001MY1001PO00052312)FROM DENNEBOOM STATION MAIN TAXI RANK .TURN LEFT INTO MASAKHANE ROAD, JOIN SIMON VERMOOTEN ROAD, DROP OFF AND LOAD, TURN LEFT INTO PRETORIA ROAD, TURN LEFT INTO LOV DRIVE AVENUE INTO NELLMAPIUS. DROP OFF AND LOAD.

RETURN BACK THE SAME ROUTES.

7.1.1.4 DENNEBOOM/MAMELODI EAST TAXI RANK (Origin), Cullinan (Oak Ave & R513) (Destination) -GPTSH(MATA)1930(1001QA1000Q210120460)FROM DENNEBOOM/ MAMELODI EAST TAXI RANK LOAD, TURN RIGHT INTO TSAMAYA ROAD, PROCEED AND TURN LEFT INTO BAVIAAN ROAD, PROCEED AND RIGHT INTO CULLINAN ROAD, PROCEED STRAIGHT INTO CULLINAN SHOPPING CENTRE DROP OFF AND LOAD, AND RETURN BACK SAME ROUTE TO DENNEBOOM /MAMELODI EAST TAXI RANK.

- 1) AOGPGP0114816 2) FL BAPELA 7601020961080
- 3) 19157 SECTION V, MAMELODI WEST, PRETORIA, 0122 MAMELODI AMALGAMATED TAXI ASSOCIATION
- 5) 1 x 14 (Seating)

Gazette Number: GPGTSHW 651 (15 Apr 2014)

- 4) LGPGP0136486 Transfer of OL
- 6)
- 7.1.) Proposed List of Routes
- 7.1.1.) Minibus taxi-type service
- 7.1.1.1. DENNEBOOM/MAMELODI EAST TAXI RANK (Origin), WONDERBOOM STATION/WONDERPARK/ROSSLYN (Destination) - GPTSHMATA1931A1(1001MY1000N900052125)FROM DENNEBOOM/MAMELODI EAST TAXI RANK LOAD, INTO TSAMAYA ROAD PROCEED AND JOIN STORMVOEL PROCEED TURN RIGHT INTO N1 TO PIETERSBURG PROCEED TURN LEFT INTO ZAMBESI DRIVE PROCEED PASS KOLONADE, SINOVILLE PROCEED AND TURN RIGHT INTO LAVENDER ROAD, TURN LEFT INTO ONDERSTEPOORT, PROCEED AND PASS AKASIA, PROCEED AND JOIN BRITS ROAD PROCEED AND JOIN ROSSELYN ROAD, PROCEED STRAIGHT INTO ROSSLYN TAXI RANK DROP OFF AND LOAD.

RETURN BACK THE SAME ROUTE. DROP OFF AND LOAD.

7.1.1.2. DENNEBOOM/MAMELODI EAST TAXI RANK (Origin), TEMBISA OAKMOOR TAXI RANK (Destination) -GPTSHMATA1932(1001MY1001MK10052126)FROM DENNEBOOM/MAMELODI EAST TAXI RANK LOAD, PROCEED AND JOIN MASAKHANE ROAD, PROCEED AND JOIN WATLOO ROAD, PROCEED AND JOIN WATER MEYER ROAD, TURN RIGHT INTO N4 WEST, PROCEED AND TURN LEFT INTO N1 SOUTH, PROCEED TURN LEFT INTO JAN SMUTS OFF RAMP (R21) PROCEED AND TURN LEFT INTO OLIFANTSFONTEIN OFF RAMP, TURN RIGHT OLD KEMPTON PARK ROAD DROP OFF, PROCEED STRAIGHT AND TURN LEFT INTO OLD KEMPTON PARK DROP OFF ROAD, TURN RIGHT INTO TEMBISA SOUTH ROAD DROP OFF, PROCEED AND TURN LEFT INTO BRIAN MAZIBUKO STREET DROP OFF, PROCEED STRAIGHT INTO TEMBISA OAKMOOR TAXI RANK DROP OFF AND LOAD.

RETURN BACK THE SAME ROUTE.

7.1.1.3. DENNEBOOM/MAMELODI EAST TAXI RANK (Origin), CENTURION TAXI RANK (Destination) -GPTSHMATA1926(1001MY1001KT00052120)FROM DENNEBOOM/MAMELODI EAST MAIN TAXI RANK, LOAD, PROCEED INTO MASAKHANE ROAD, PROCEED INTO WATLOO ROAD, PROCEED INTO WATERMEYER ROAD, PROCEED AND TURN RIGHT INTO N4 WEST, PROCEED ANDD TURN LEFT INTO N1 SOUTH, PROCEED AND OFFRAMP LEFT INTO JOHN VOSTER DRIVE, PROCEED AND TURN RIGHT INTO LENCHEN AVENUE, TURN LEFT INTO SOUTH STREET, TURN LEFT INTO CENTURION MAIN TAXI RANK, OFFLOAD AND LOAD.

RETURN TRIP.

FROM CENTURION MAIN TAXI RANK, LOAD, TURN RIGHT INTO SOUTH STREET, PROCEED AND TURN RIGHT INTO HEUEEL STREET, PROCEED AND TURN LEFT INTO JOHN VOSTER DRIVE, PROCEED AND TURN LEFT INTO N1 NORTH, PROCEED AND TURN LEFT INTO N4 EAST, PROCEED AND TURN LEFT INTO WATERMEYER ROAD, PROCEED AINTO WATLOO ROAD, TURN LEFT INTO ZASM STREET, PROCEED AND TURN RIGHT INTO MASAKHANE ROAD, PROCEED AND ENTER DENNEBOOM STATION MAIN TAXI RANK, OFFLOAD AND LOAD,

7.1.1.4. DENNEBOOM/MAMELODI EAST TAXI RANK (Origin), BROOKLYN TAXI RANK (Destination) -GPTSHMATA1925(1001MY1000L300052119)FROM DENNEBOOM/MAMELODI EAST TAXI RANK LOAD, PROCEED AND JOIN MASAKHANE ROAD, PROCEED AND JOIN SIMON VER MOOTEN ROAD DROP OFF AND LOAD, PROCEED AND TURN RIGHT INTO N4, TO PRETORIA, PROCEED AND TURN LEFT INTO GORDON ROAD DROP OFF AND LOAD, PROCEED AND JOIN DUNCAN ROAD DROP OFF AND LOAD, PROCEED UPTO BROOKLYN SHOPPING CENTRE TAXI RANK DROP OFF AND LOAD.

RETURN ROUTE:

FROM BROOKLYN SHOPPING CENTRE TAXI RANK LOAD, PROCEED INTO DUNCAN STREET, PROCEED AND TURN RIGHT INTO LYNWOOD ROAD DROP OFF AND LOAD, PROCEED AND TURN LEFT INTO LYNBURN ROAD DROP OFF AND LOAD, PROCEED TURN RIGHT INTO WATER MEYER STREET DROP OFF AND LOAD, PROCEED AND JOIN WATLOO ROAD, TURN LEFT INTO ZASM ROAD, PROCEED STRAIGHT INTO DENNEBOOM/MAMELODI EAST TAXI RANK.

7.1.1.5. DENNEBOOM/MAMELODI EAST TAXI RANK (Origin), ONBEKEND/WELBEKEND TEMPORARY ALLOCATED TAXI RANK (Destination) - GPTSHMATA1924(1001MY1205UD00052118)FROM DENNEBOOM/MAMELODI EAST TAXI RANK LOAD, PROCEED AND JOIN MASAKHANE ROAD, PROCEED AND JOIN SIMON VER MOOTEN ROAD DROP OFF AND LOAD, PROCEED AND TURN LEFT INTO LYWOOD ROAD DROP OFF AND LOAD, PROCEED AND TURN

RIGHT INTO HANS STRYDOM ROAD DROP OFF AND LOAD, PROCEED AND TURN LEFT INTO GARSFONTEIN ROAD DROP OFF AND LOAD, PROCEED AND PASS PRETORIA EAST HOSPITAL DROP OFF AND LOAD, PASS WOODLANDS BOULEVARD, MOOIKLOOF, RIETFONTIEN, GROOTFONTEIN, TIERPOORT, PROCEED AND TURN LEFT INTO R25 TO BRONKHORSPRUIT, PROCEED AND TURN LEFT INTO M6(LYNWOOD ROAD) DROP OFF AND LOAD.

RETURN BACK THE SAME ROUTE, DROP OFF AND LOAD.

7.1.1.6. DENNEBOOM/MAMELODI EAST TAXI RANK (Origin), WOODLOANDS/MORELETA EAST TEMPORARY ALLOCATED TAXI RANK (Destination) - GPTSHMATA1923(1001MY1205MW00052116)FROM DENNEBOOM/MAMELODI EAST TAXI RANK LOAD, PROCEED AND JOIN MASAKHANE ROAD, TURN LEFT INTO SIMON VER MOOTEN ROAD DROP OFF AND LOAD, PROCEED AND TURN LEFT INTO OLD PRETORIA ROAD DROP OFF AND LOAD, PROCEED TURN RIGHT INTO LIBERTAS ROAD DROP OFF AND LOAD, PROCEED TURN LEFT INTO STELLENBERG AVENUE DROP OFF AND LOAD, PROCEED AND TURN RIGHT INTO HANS STRYDOM ROAD DROP OFF AND LOAD, PROCEED AND TURN LEFT INTO OLYMPUS DRIVE DROP OFF AND LOAD, PROCEED AND JOIN DEVILLE BOIS MARVIL DRIVE DROP OFF AND LOAD, PROCEED AND PASS WOOD LANDS BOULEVARD AND GOLF COURT DROP OFF AND LOAD, PROCEED STRAIGHT UPTO OLIVEWOOD CENTRE DROP OFF AND LOAD, PROCEED STRAIGHT UPTO ELARDUS PARK SHOPPING CENTRE DROP OFF AND LOAD.

RETURN BACK THE SAME ROUTE, DROP OFF AND LOAD.

7.1.1.7. DENNEBOOM/MAMELODI EAST TAXI RANK (Origin), ELARDUSPARK VIA MORELETA PARK TEMPORARY ALLOCATED TAXI RANK (Destination) - GPTSHMATA1922(1001MY1205MT00052115)FROM DENNEBOOM/MAMELODI EAST TAXI RANK LOAD, PROCEED AND JOIN MASAKHANE ROAD, PROCEED AND JOIN WATLOO ROAD, PROCEED AND JOIN WATER MEYER STREET DROP OFF AND LOAD, PROCEED AND TURN RIGHT INTO CUSSONIA STREET DROP OFF AND LOAD, PROCEED AND TURN LEFT INTO MEIRING NAUDE STREET DROP OFF AND LOAD, PROCEED AND CROSS LYNWOOD ROAD, PROCEED STRAIGHT INTO N1 SOUTH, PROCEED STRIAGHT AND TURN LEFT INTO DELMAS OFF RAMP, TURN RIGHT INTO ELARDUS PARK SHOPPING CENTRE DROP OFF AND LOAD.

RETURN BACK THE SAME ROUTE, DROP OFF AND LOAD.

7.1.1.8. DENNEBOOM/MAMELODI EAST TAXI RANK (Origin), CONSTANTIA PARK TEMPORARY ALLOCATED TAXI RANK (Destination) - GPTSHMATA1921(1001MY12050E00052114)FROM DENNEBOOM/MAMELODI EAST TAXI RANK LOAD, PROCEED AND JOIN MASAKHANE ROAD, PROCEED AND JOIN SIMON VER MOOTEN ROAD DROP OFF AND LOAD, PROCEED AND TURN RIGHT INTO LYNWOOD ROAD DROP OFF AND LOAD, PROCEED AND TURN LEFT INTO GENERAL LOUIS BOTHA AVENUE DROP OFF AND LOAD, PROCEED STRAIGHT AND TURN LEFT INTO ATTER BURY ROAD DROP OFF AND LOAD, PROCEED TURN RIGHT INTO WINDSOR DRIVE DROP OFF AND LOAD, PROCEED AND TURN RIGHT INTO JAQUELINE STREET DROP OFF AND LOAD, PROCEED TURN LEFT INTO SERENE STREET DROP OFF AND LOAD, PROCEED AND TURN LEFT INTO SERENE STREET DROP OFF AND LOAD, PROCEED AND TURN LEFT INTO STREET DROP OFF AND LOAD, PROCEED AND TURN LEFT INTO STREET DROP OFF AND LOAD, PROCEED AND TURN LEFT INTO STREET DROP OFF AND LOAD, PROCEED AND TURN LEFT INTO STREET DROP OFF AND LOAD, PROCEED AND TURN LEFT INTO STREET DROP OFF AND LOAD, PROCEED AND TURN LEFT INTO STREET DROP OFF AND LOAD, PROCEED AND TURN LEFT INTO STREET DROP OFF AND LOAD, PROCEED AND TURN LEFT INTO STREET DROP OFF AND LOAD, PROCEED AND TURN LEFT INTO STREET DROP OFF AND LOAD, PROCEED AND TURN LEFT INTO STREET DROP OFF AND LOAD, PROCEED AND TURN LEFT INTO STREET DROP OFF AND LOAD, PROCEED AND TURN LEFT INTO STREET DROP OFF AND LOAD, PROCEED AND TURN LEFT INTO STREET DROP OFF AND LOAD, PROCEED AND TURN LEFT INTO DUVERNOY STREET DROP OFF AND LOAD, PROCEED STRAIGHT INTO CONSTANTIA PARK TEMPORARY ALLOCATED TAXI RANK DROP OFF AND LOAD.

RETURN BACK THE SAME ROUTE, DROP OFF AND LOAD.

7.1.19. DENNEBOOM/MAMELODI EAST TAXI RANK (Origin), WONDERBOOM STATION/WONDERPARK/ROSSLYN (Destination) - GPTSHMATA1931(1001MY1000N800052124)FROM DENNEBOOM/MAMELODI EAST TAXI RANK LOAD, INTO TSAMAYA ROAD PROCEED AND JOIN STORMVOEL PROCEED TURN RIGHT INTO N1 TO PIETERSBURG PROCEED TURN LEFT INTO ZAMBESI DRIVE PROCEED PASS KOLONADE, SINOVILLE PROCEED AND TURN RIGHT INTO LAVENDER ROAD, TURN LEFT INTO ONDERSTEPOORT ROAD TURN LEFT INTO M1 TO PRETORIA PROCEED UPTO WONDERBOOM STATION DROP OFF AND LOAD, TURN RIGHT INTO RACHEL DE BEER STREET PROCEED PASS THERESA PARK DROP OFF, PROCEED ON RACHEL DE BEER, PROCEED AND JOIN BRITS ROAD, CROSS OVER (R80) MABOPANE HIGHWAY TURN RIGHT INTO HEINRICH AVENUE TURN RIGHT INTO WONDERPARK SHOPPING CENTRE DROP OFF AND LOAD, FROM WONDERPARK SHOPPING CENTRE TURN LEFT INTO HEINRICH AVENUE TURN LEFT INTO BRITS ROAD PROCEED AND TURN LEFT INTO R80 MABOPANE HIGHWAY PROCEED UNTIL AT ROSSLYN OFF RAMP TURN LEFT INTO BRITS ROAD PROCEED AND JOIN ROSSLYN ROAD INTO ROSSLYN SHOPPING CENTRE DROP OFF AND LOAD,

RETURN BACK SAME ROUTE TO WONDERBOOM STATION, TURN RIGHT INTO ONDERSTEPOORT ROAD PROCEED AND TURN RIGHT INTO LAVENDER ROAD PROCEED AND TURN LEFT INTO ZAMBESI ROAD PROCEED, PASS SINOVILLE, PASS KOLONADE PROCEED AND TURN RIGHT INTO N1 SOUTH PROCEED AND TURN LEFT INTO STORNVOEL / MAMELODI OFF RAMP PROCEED AND TURN LEFT STORMVOEL ROAD TURN RIGHT INTO MASAKHANE ROAD TURN RIGHT INTO ZASM STREET, TURN RIGHT INTO DENNEBOOM STATION DROP OFF.

7.1.1.1 DENNEBOOM/MAMELODI EAST TAXI RANK (Origin), HAMMANSKRAAL/KOPANONG MAIN TAXI RANK (Destination)

- GPTSHMATA1928(1001MY1001N100052122)FROM DENNEBOOM STATION MAIN TAXI RANK, LOAD, TURN LEFT INTO TSAMAYA ROAD, PROCEED STRAIGHT INTO STORMVOEL STREET, PROCEED AND TURN RIGHT INTO N1 NORTH, PROCEED TURN LEFT AT WALLMANSTHAL OFF RAMP, TURN RIGHT INTO R101 NORTH, PROCEED AND CROSS DOUGLAS ROAD, PROCEED AND TURN LEFT INTO HAMMANSKRAAL/KOPANONG MAIN TAXI RANK.

FROM HAMMANSKRAAL KOPANONG MAIN TAXI RANK, LOAD, TURN RIGHT INTO HERMAN STREET, TURN RIGHT INTO R101, TURN LEFT TOWARDS WALLMANSTHAL ROAD, PROCEED AND TURN RIGHT INTO N1 SOUTH, PROCEED AND TURN LEFT INTO STORMVOEL/MAMELODI OFF RAMP, PROCEED AND TURN LEFT STORMVOEL ROAD, PROCEED AND TURN RIGHT INTO MASAKHANE ROAD, TURN RIGHT INTO ZASM STREET, PROCEE INTO DENNEBOOM MAIN TAXI RANK. OFFLOAD AND LOAD

7.1.1.1 DENNEBOOM/MAMELODI EAST TAXI RANK (Origin), MIDRAND/ALEXANDRA/SANDTON CITY (Destination) -GPTSHMATA1927(1001MY1001KO10052121)FROM DENNEBOOM/MAMELODI EAST MAIN TAXI RANK, LOAD, PROCEED INTO MASAKHANE ROAD, PROCEED INTO WATLOO ROAD, PROCEED STRAIGHT INTO WATERMEYER ROAD, PROCEED AND TURN RIGHT INTO N4 WEST, PROCEED AND TURN LEFT N1 SOUTH, PROCEED AND PASS CENTURION, PROCEED TURN LEFT INTO OLD JOHANNESBURG ROAD, PROCEED AND TURN RIGHT INTO BRAKFONTEIN ROAD, PROCEED AND TURN LEFT INTO OLD JOHANNESBURG ROAD, PROCEED AND TURN RIGHT INTO R562 WEST, TURN LEFT INTO NOORDWYK LEYER ROAD, PLROCEED AND TURN LEFT INTO VODACOM BOULEVARD, OFFLOAD ONLY, TURN BACK INTO BOULEVARD ROAD, PROCEED AND TURN LEFT INTO NOORDWYK LEYER ROAD. PROCEED AND TURN LEFT INTO NEW ROAD AVENUE. PROCEED AND TURN RIGHT INTO OLD PRETORIA MAIN ROAD, PROCEED AND TURN LEFT INTO SUID STREET, PROCEED INTO MIDRAND TAXI RANK, OFFLOAD ONLY, TURN RIGHT INTO SUID STREET, TURN LEFT INTO OLD PRETORIA MAIN ROAD, PROCEED AND TURN RIGHT INTO ALLENDALE ROAD, TURN LEFT MI SOUTH, PROCEED AND OFFRAMP LEFT INTO WOODMEAD ROAD, PROCEED AND TURN LEFT INTO WOODMEAD DRIVE, PROCEED AND TURN RIGHT INTO PRETORIA MAIN ROAD, PROCEED AND TURN LEFT INTO WATT AVENUE, PROCEED AND TURN LEFT INTO THIRD AVENUE, PROCEED INTO ALEXANDER MAIN TAXI RANK, OFFLOAD ONLY, PROCEED AND TURN RIGHT INTO THIRD AVENUE, PROCEED AND TURN LEFT INTO OLD PRETORIA MAIN ROAD, PROCEED AND TURN RIGHT INTO M85 (ARTRIGHT DRIVE), PROCEED AND TURN LEFT INTO KATHERINE AVENUE, TURN RIGHT SANDTON CITY MAIN TAXI RANK, OFFLOAD AND LOAD.

RETURN BACK USING SAME ROUTE.

7.1.1.1 DENNEBOOM/MAMELODI EAST TAXI RANK (Origin), SILVERLAKE TEMORARY ALLOCATED TAXI RANK (Destination) - GPTSHMATA1920(1001MY1000MM00052112)FROM DENNEBOOM/MAMELODI EAST TAXI RANK LOAD, PROCEED AND JOIN MASAKHANE ROAD, PROCEED AND JOIN SIMON VER MOOTEN ROAD DROP OFF AND LOAD, PROCEED AND TURN LEFT INTO LYNWOOD ROAD DROP OFF AND LOAD, PROCEED AND PASS HANSDRIJDOM ROAD, PROCEED STRAIGHT INTO SILVERLAKE TEMPORARY ALLOCATED TAXI RANK DROP OFF AND LOAD.

RETURN

FROM SILVERLAKE TEMPORARY ALLOCATED TAXI RANK LOAD, PROCEED AND JOIN LYNWOOD ROAD, PROCEED STRAIGHT AND TURN RIGHT INTO SIMON VER MOOTEN ROAD DROP OFF AND LOAD, PROCEED AND JOIN ZASAM STREET DROP OFF AND LOAD, PROCEED AND TURN RIGHT INTO MASAKHANE ROAD, PROCEED INTO DENNEBOOM/MAMELODI EAST TAXI RANK.

7.1.1.1 DENNEBOOM/MAMELODI EAST TAXI RANK (Origin), ERASMUS KLOOF TAXI RANK (Destination) -GPTSHMATA1919(1001MY10011Q00052099)FROM DENNEBOOM/MAMELODI EAST TAXI RANK LOAD, PROCEED INTO MASAKHANE ROAD, TURN LEFT INTO SIMON VER MOOTEN ROAD DROP OFF AND LOAD, PROCEED STRAIGHT AND TURN LEFT INTO LYNWOOD ROAD DROP OFF AND LOAD, TURN RIGHT INTO HANS STRYDOM ROAD DROP OFF AND LOAD, PROCEED AND TURN LEFT INTO DELFY STREET DROP OFF AND LOAD, PROCEED AND TURN RIGHT INTO RUBEN STEIN ROAD DROP OFF AND LOAD, PROCEED STRAIGHT INTO ERASMUS KLOOF TAXI RANK DROP OFF AND LOAD.

RETURN BACK THE SAME ROUTE, AND DROPPING OFF AND LOAD.

7.1.1.1 DENNEBOOM STATION MAIN TAXI RANK (Origin), PRETORIA BLOED STREET MAIN TAXI RANK (Destination) -GPTSHMATA1901(1001MY10010L00052037)FROM DENNEBOOM/MAMELODI EAST TAXI RANK, LOAD, TURN LEFT INTO TSAMAYA ROAD,PROCEED TO WATLOO ROAD, TURN RIGHT INTO OLD PRETORIA ROAD, PROCEED INTO CHURCH STREET, PROCEED AND TURN LEFT INTO PRINSLOO STREET,TURN RIGHT INTO PRETORIUS STREET, TURN RIGHT INTO VANDER WALT STREET, PROCEED AND TURN RIGHT INTO BLOED STREET TAXI RANK, OFFLOAD AND LOAD. OFFLOAD AND LOAD ALL THE WAY.

RETURN ROUTE:

FROM BLOED STREET MAIN TAXI RANK, LGAD, TURN RIGHT INTO PRINSLOO STREET, PROCEED AND TURN LEFT INTO VERMELEUN STREET, PROCEED INTO CHURCH STREET, PROCEED TO OLD PRETORIA ROAD,

PROCEED AND TURN LEFT INTO WATLOO ROAD, TURN INTO ZASM STREET, TURN INTO MASAKHANE ROAD, PROCEED AND ENTER DENNEBOOM/ MAMELODI EAST TAXI RANK, OFFLOAD AND LOAD ALL THE WAY.

7.1.1.1 DENNEBOOM/MAMELODI EAST TAXI RANK (Origin), WATERKLOOF VIA LYNWOOD ROAD (BROOKLYN SHOPPING CENTRE) (Destination) - GPTSHMATA1918(1001MY1205O400052098)FROM DENNEBOOM/MAMELODI EAST TAXI RANK LOAD, PROCEED INTO MASAKHANE ROAD, PROCEED AND JOIN WATLOO ROAD, PROCEED AND JOIN WATER MEYER ROAD DROP OFF AND LOAD, PROCEED AND JOIN LYNBURG STREET DROP OFF AND LOAD, PROCEED AND TURN LEFT INTO GLENWOOD ROAD DROP OFF AND LOAD, TURN RIGHT INTO LYNWOOD ROAD DROP OFF AND LOAD, PROCEED STRAIGHT AND TURN LEFT INTO DUNCAN ROAD DROP OFF AND LOAD, TURN LEFT INTO CROWN STREET DROP OFF AND LOAD, PROCEED AND TURN RIGHT INTO BROOKLYN SHOPPING CENTRE DROP OFF AND LOAD.

RETURN BACK THE SAME ROUTE, DROP OFF AND LOAD.

7.1.1.1 DENNEBOOM/MAMELODI EAST TAXI RANK (Origin), WATERKLOOF VIA HYPERAMA (INFORMALTAXI RANK) (Destination) - GPTSHMATA1917(1001MY1205O400052097)FROM DENNEBOOM/MAMELODI EAST TAXI RANK LOAD, PROCEED INTO MASAKHANE ROAD DROP OFF AND LOAD PROCEED AND JOIN WATLOO ROAD, DROP OFF AND LOAD, PROCEED AND JOIN WATER MEYER STREET, DROP OFF AND LOAD, TURN LEFT INTO GLENWOOD ROAD, DROP OFF AND LOAD PROCEED AND TURN RIGHT INTO INGERSOL ROAD DROP OFF AND LOAD, PROCEED AND JOIN LOIS AVENUE DROP OFF AND LOAD, PROCEED STRAIGHT AND TURN RIGHT INTO HYPERAMA SHOPPING CENTRE DROP OFF AND LOAD.

RETURN BACK THE SAME ROUTE TO DENNEBOOM/ MAMELODI EAST TAXI RANK DROP OFF AND LOAD.

7.1.1.1 DENNEBOOM STATION MAIN TAXI RANK (Origin), NEW ROAD\B3 TEMPORARY ALLOCATED TAXI RANK (Destination) - GPTSHMATA1915(1001MY13743Y00052095)FROM DENNEBOOM STATION MAIN TAXI RANK LOAD, TURN LEFT INTO TSAMAYA ROAD ,TURN RIGHT INTO MAKHUBELA STREET, DROP OFF AND LOAD,TURN LEFT INTO SHABANGU STREET, DROP OFF AND LOAD, TURN RIGHT INTO SIBANDA STREET, DROP OFF AND LOAD, PROCEED AND TURN RIGHT INTO MASEHLE STREET, DROP OFF AND LOAD, TURN RIGHT INTO KUBONE STREET, DROP OFF AND LOAD,

RETURN

FROM KUBONE STREET, PROCEED INTO MAKHUBELA STREET, DROP OFF AND LOAD, PROCEED AND TURN LEFT INTO TSAMAYA ROAD, DROP OFF AND LOAD, TURN RIGHT INTO DENNEBOOM STATION MAIN TAXI RANK.DROP OFF AND LOAD.

7.1.1.1 DENNEBOOM STATION MAIN TAXI RANK (Origin), SANDS\KUBONE TEMPORARY ALLOCATED TAXI RANK (Destination) - GPTSHMATA1914(1001MY138AP600052094)FROM DENNEBOOM STATION MAIN TAXI RANK .TURN LEFT INTO TSAMAYA ROAD ,TURN RIGHT INTO MAKHUBELA STREET,DROP OFF AND LOAD ,JOIN KUBONE STREET,PROCEED INTO H.M PITJE STREET,TURN LEFT INTO TSOMO STREET DROP OFF AND LOAD,PROCEED TO BALEBOGENG CENTRE.DROP OFF AND LOAD.

RETURN BACK USING THE SAME ROUTES.

7.1.1.1 DENNEBOOM STATION MAIN TAXI RANK (Origin), SANDS\MASEKO TEMPORARY ALLOCATED TAXI RANK (Destination) - GPTSHMATA1913(1001MY138EEQ00052086)FROM DENNEBOOM STATION MAIN TAXI RANK .TURN RIGHT INTO TSAMAYA ROAD PROCEED AND TURN LEFT INTO DR REBEIRO DRIVE, TURN RIGHT INTO SHABANGU STREET, AND PROCEED PASS MASEKO SHOPPING CENTRE, PROCEED AND JOIN TSOMO STREET, TURN LEFT INTO SIBANDA STREET, DROP OFF AND LOAD PROCEED TO WATERKLOOF STREET.THEN JOIN TSAMAYA ROAD, DROP OFF AND LOAD, THE PROCEED TO DENNEBOOM STATION MAIN TAXI RANK,

RETURN BACK USING THE SAME ROUTES.

- 7.1.1.2 DENNEBOOM STATION MAIN TAXI RANK (Origin), MAHUBE\EXT10\EXT17 TEMPORARY ALLOCATED TAXI RANK (Destination) - GPTSHMATA1912(1001MY1000NP00052081)FROM DENNEBOOM STATION MAIN TAXI RANK.TURN RIGHT INTO TSAMAYA ROAD PROCEED AND TURN RIGHT INTO MALULEKE STREET, JOIN HANS STRYDOM,TURN LEFT IN TSAMAYA ROAD PROCEED AND TURN LEFT INTO DENNEBOOM STATION MAIN TAXI RANK.
- 7.1.1.2 DENNEBOOM STATION MAIN TAXI RANK (Origin), PHASE 5\RDP\LUSAKA\EXT11\EXT 5 TEMPORARY ALLOACTED TAXI RANK (Destination) GPTSHMATA1911(1001MY1205RN00052079)FROM DENNEBOOM STATION MAIN TAXI

RANK .TURN RIGHT INTO TSAMAYA ROAD PROCEED AND TURN RIGHT INTO SHILOBANE STREET DROP OFF AND LOAD, PROCEED TURN LEFT INTO HANS STRYDOM ROAD, PROCEED AND TURN RIGHT INTO HECTOR PIETERSON DRIVE DROP OFF AND LOAD.

RETURN BACK USING THE SAME ROUTES.

- 7.1.1.2 DENNEBOOM STATION MAIN TAXI RANK (Origin), LION BRIDGE\MOTIMALENYORA\EXT 4 TEMPORARY ALLOCATED TAXI RANK (Destination) - GPTSHMATA1910(1001MY1001MY00052076)FROM DENNEBOOM STATION MAIN TAXI RANK .TURN RIGHT INTO TSAMAYA ROAD PROCEED AND TURN RIGHT INTO PHIRI STREET PROCEED TURN LEFT INTO HINTER LAND DRIVE PROCEED AND TURN LEFT INTO BROADWAY DRIVE ,PROCEED AND JOIN PHATUDI STREET,PROCEED TURN LEFT INTO TSAMAYA ROAD ,PROCEED NAD TURN LEFT INTO THE DENNEBOOM MAIN TAXI RANK.DROP OFF AND LOAD.
- 7.1.1.2 DENNEBOOM STATION MAIN TAXI RANK (Origin), SHELL GARAGE\PHOMOLONG\EXT 6 TEMPORARY ALLOCATED TAXI RANK (Destination) - GPTSHMATA1909(1001MY1000GX00052075)FROM DENNEBOOM STATION MAIN TAXI RANK, LOAD, TURN RIGHT INTO TSAMAYA ROAD PROCEED AND TURN RIGHT INTO HINTER LAND DRIVE PROCEED AND PASS HANS STRYDOM ROAD, DROP OFF AND LOAD,PROCEED AND CHANGE INTO MOHWELERENG STREET PROCEED UP TO HANS STRYDOM ROAD DROP OFF AND LOAD.

RETURN1:

FROM MAHWELERENG TURN LEFT INTO HANS STRYDOM ROAD, PROCEED TURN RIGHT INTO HINTER LAND DRIVE, PROCEED TURN LEFT INTO TSAMAYA ROAD PROCEED TURN LEFT INTO DENNEBOOM MAIN TAXI RANK, DROP OFF AND LOAD.

7.1.1.2 DENNEBOOM STATION MAIN TAXI RANK (Origin), BUFFERZONE/IKAGENG/PHOMOLONG/MAMELODI EXTENSION 6 TEMPORARY ALLOCATED TAXI RANK (Destination) -GPTSHMATA1908(1001MY1000GX00052074)FROM DENNEBOOM STATION MAIN TAXI RANK, LOAD, TURN RIGHT INTO TSAMAYA ROAD PROCEED INTO SERAPENG STREET, PASS MAMELODI DAY HOSPITAL PROCEED, TURN LEFT INTO MOTIMALENYORA STREET, DROP OFF AND LOAD,PROCEED AND TURN RIGHT INTO POLOMETSI STREET, DROP OFF AND LOAD,TURN RIGHT INTO MOLOKOLOKO STREET DROP OFF AND LOAD,PROCEED TURN RIGHT INTO HINTER LAND DRIVE,PROCEED AND PASS HANS STRYDOM ROAD, DROP OFF AND LOAD,PROCEED AND CHANGE INTO MOHWELERENG STREET PROCEED UP TO HANS STRYDOM ROAD DROP OFF AND LOAD.

RETURN BACK USING THE SAME ROUTES LOAD.

7.1.1.2 NELLMAPIUS MAIN TAXI RANK (Origin), PRETORIA BLOED STREET MAIN TAXI RANK (Destination) -GPTSHMATA1907(1000PN10010L00052072)FROM NELLMIPIUS TAXI RANK, LOAD, PROCEED INTO ALWYN STREET, TURN RIGHT INTO OLD PRETORIA ROAD, PROCEED AND TURN LEFT INTO WATERMEYER ROAD, PROCEED AND TURN RIGHT INTO N4 WEST, PROCEED TO PRETORIA STREET, PROCEED AND TURN RIGHT INTO BEATRICE STREET, PROCEEDAND TURN LEFT INTO DR SALVAGE ROAD, PROCEED TO BLOED STREET, OFFLOAD AND LOAD ALL THE WAY.

RETURN ROUTE:

FROM BLOED STREET, LOAD, TURN RIGHT INTO BOOM STREET, PROCEED AND TURN RIGHT INTO PRINSLOO STREET, PROCEED AND TURN RIGHT INOT PRINSLOO STREET, PROCEED AND TURN LEFT INTO WATERMEYER ROAD, PROCEED AND TURN RIGHT INTO PRETORIA ROAD, PROCEED AND TURN LEFT INTO ALWYN STREET, PROCEED AND ENTER NELLMAPIUS TAXI RANK, OFFLOAD AND LOAD ALL THE WAY.

7.1.1.2 NELLMAPIUS MAIN TAXI RANK (Origin), BOSMAN STATION TAXI RANK (Destination) -GPTSHMATA1906(1000PN10012J00052071)FROM NELLMAPIUS TAXI RANK, LOAD, PROCEED TO ALWYN STREET, TURN LEFT INTO LESEDI STREET, PROCEED TO OLD PRETORIA ROAD, TURN LEFT INTO SIMON VERMOTEN, PROCEED AND TURN RIGHT INTO N4, PROCEED TO PRETORIUS STREET, TURN LEFT INTO PAUL KRUGER STREET,TURN RIGHT INTO SCHIDING STREET,PROCEED TO BOSMAN STATION, OFFLOAD,

RETURN BY TURNING RIGHT INTO JACOB MAREE STREET, TURN RIGHT INTO SCHOEMAN STREET, BACK INTO N4 EAST, PROCEED TURN LEFT INTO SIMON VERMOTEN, PROCEED AND TURN RIGHT INTO OLD PRETORIA ROAD, PROCEED AND ENTER NELLMAPIUS TAXI RANK, OFFLOAD AND LOAD ALL THE WAY.

7.1.1.2 NELLMAPIUS MAIN TAXI RANK (Origin), PRINSLOO TEMPORARY ALLOCATED TAXI RANK (Destination) -GPTSHMATA1905(1000PN1000LT00052070)FROM NELLMAPIUS MAIN TAXI RANK, LOAD, PROCEED TO ALWYN STREET, TURN RIGHT INTO OLD PRETORIA ROAD, PROCEED TO CHURCH STREET, PROCEED AND TUR NLEFT IJNTO PRINSLOO STREET, TURN RIGHT INTO PRETORIA STREET, PROCEED AND TURN RIGHT INTO VANDERWALT STREET, PROCEED TO BLOED TAXI RANK, OFFLOAD, PROCEED AND TURN RIGHT INTO BOOM

STREET, PROCEED INTO PRINSLOO STREET, AND ENTER PRINSLOO STREET TEMPORARY RANK, OFFLOAD AND LOAD ALL THE WAY.

RETURN ROUTE:

FROM PRINSLOO STREET TEMPORARY TAXI RANK, LOAD, PROCEED AND TURN LEFT INTO CHURCH STREET, PROCEED TO OLD PRETORIA ROAD, PROCEED AND TURN LEFT INTO ALWYN STREET, AND ENTER NELLMAPIUS TAXI RANK, OFFLOAD AND LOAD ALL THE WAY.

7.1.1.2 NELLMAPIUS TAXI RANK (Origin), MARABASTAD\JERUSELEM TAXI RANK (Destination) -GPTSHMATA1904(1000PO1001IF00052069)FROM NELLMAPIUS TOWNSHIP MAIN TAXI RANK, LOAD, PROCEED TO ALWYN STREET, TURN RIGHT INTO OLD PRETORIA STREET,TURN RIGHT INTO HANS STRYDOM, TURN RIGHT INTO N4 WEST,PROCEED TO PRETORIUS STREET, PROCEED AND TURN RIGHT INTO BOSMAN STREET,PROCEED TURN LEFT INTO BLOEDSTREET, PROCEED TURN RIGHT INTO JERUSALEM STREET, PROCEED AND ENTER JERUSALEM TAXI RANK, OFFLOAD AND LOAD.

RETURN ROUTE:

FROM JERUSALEM TAXI RANK, LOAD, PROCEED TO BOOM STREET, PROCEED AND TURN RIGHTY INTO ANDRIES STREET, PROCEED AND TUR NLEFT INTO SCHOEMAN STREET, PROCEED TO N2 EAST, PROCEED, TURN HANS STRYDOM STREET, PROCEED AND TURN LEFT INTO OLD PRETORIA ROAD, PROCEED AND TURN ALWYN STREET, PROCEED AND ENTER NELLMAPIUS TOWN, OFFLAOD AND LOAD ALL THE WAY.

7.1.1.2 DENNEBOOM/MAMELODI EAST TAXI RANK (Origin), MARABASTAD VIA GEZINA/SOUTPAN/CHAMBELIN (Destination) - GPTSHMATA1903A4(1001MY1001IF00052052)FROM MAMELODI EAST TAXI RANK, LOAD, TURN LEFT INTO TSAMAYA ROAD, TURN RIGHT INTO CROSS ROAD, PROCEED INTO LEDWABA STREET, PROCEED INTO SIBANDA STREET, TURN RIGHT INTO TSAMAYA ROAD, PASS DENNEBOOM TAXI RANK, PROCEED TO STORMVEOL ROAD, TURN LEFT INTO SOUTPAN ROAD, PROCEED TO DR SALVAGE ROAD, PROCEED STRAIGHT INTO BLOED STREET, OFFLOAD AND LOAD, PROCEED AND TURN RIGHT INTO JERUSALEM STREET, PROCEED AND ENTER MARABASTAD MAIN TAXI RANK, OFFLOAD AND LOAD.

RETURN USING SAME ROUTE

7.1.1.3 DENNEBOOM/MAMELODI EAST TAXI RANK (Origin), MARABASTAD VIA GEZINA/SOUTPAN/CHAMBELIN (Destination) - GPTSHMATA1903A3(1001MY1001IF00052051)FROM MAMELODI EAST TAXI RANK, LOAD, TURN LEFT INTO TSAMAYA ROAD, TURN RIGHT INTO CROSS ROAD, PROCEED INTO LEDWABA STREET, PROCEED INTO SIBANDA STREET, TURN RIGHT INTO TSAMAYA ROAD, PASS DENNEBOOM TAXI RANK, PROCEED TO STORMVEOL ROAD, PROCEED TO MICHAEL BRINK STREET, TURN LEFT INTO D.F. MALAN, TURN RIGHT INTO H.F VERWOED DRIVE, PROCEED AND TURN RIGHT INTO DR SALVAGE ROAD, PROCEED TURN LEFT INTO BLOED STREET, PROCEED TURN RIGHT INTO JERUSALEM STREET, PROCEED AND ENTER JERUSALEM TAXI RANK, OFFLOAD AND LOAD ALL THE WAY.

RETURN ROUTE:

FROM JERUSALEM TAXI RANK, LOAD, PROCEED TO BOOM STREET, PROCEED AND TURN LEFT INTO DR SALVAGE STREET, PROCEED AND TURN LEFT INTO VOORTREKKER ROAD, PROCEED TURN RIGHT INTO FREDERIKA STREET, PROCEED AND TURN RIGHT INTO FRATES STREET, PROCEED AND TURN LEFT INTO MICHAEL BRINK, PROCEED TO STORMVOEL ROAD, PROCEED AND TURN RIGHT INTO MASAKHANE ROAD, PROCEED INTO TSAMAYA ROAD, TURN LEFT INTO SIBANDA STREET, TURN RIGHT INTO LEDWABA STREET, PROCEED INTO CROSS ROAD, PROCEED AND TURN LEFT INTO TSAMAYA ROAD, PROCEED AND ENTER MAMELODI EAST TAXI RANK, OFFLOAD AND ALL THE WAY.

7.1.1.3 DENNEBOOM/MAMELODI EAST TAXI RANK (Úrigin), MARABASTAD VIA GEZINA/SOUTPAN/CHAMBELIN (Destination) - GPTSHMATA1903A2(1001MY1001IF00052045)FROM DENNEBOOM TAXI RANK, TURN RIGHT INTO TSAMAYA ROAD, PROCEED TO STORMVOEL ROAD,PROCEED TO MICHAEL BRINK, TURN LEFT INTO CHAMBERLIAN ROAD, PROCEED TURN RIGHT INTO SOUTPAN ROAD,PROCEED TO BLOED STREET, OFFLOAD ONLY, TURN RIGHT INTO JERUSALEM STREET, PROCEED AND ENTER JERUSALEM TAXI RANK, OFFLOAD AND LOAD ALL THE WAY.

RETURN ROUTE:

FROM JERUSALEM TAXI RANK, LOAD, TURN RIGHT INTO BOOM STREET, PROCEED TO DR SALVAGE, PROCEED TO SOUTPAN ROAD, PROCEED AND TURN LEFT INTO SOUTPAN, PROCEED TO STORMVOEL, PROCEED TO MASAKHANE ROAD, PROCEED AND TURN RIGHT INTO ZASM STREET, TURN RIGHT INTO MASAKHANE STREET, PROCEED AND ENTER DENNEBOOM TAXI RANK, OFFLOAD AND LOAD ALL THE WAY

7.1.1.3 DENNEBOOM/MAMELODI EAST TAXI RANK (Origin), MARABASTAD VIA GEZINA/SOUTPAN/CHAMBELIN (Destination) - GPTSHMATA1903A1(1001MY1001IF00052044)FROM DENNEBOOM TAXI RANK, LOAD, TURN LEFT INTO TSAMAYA ROAD, PROCEED TO STORMVOEL, PROCEED AND TURN LEFT INTO SOUTPAN ROAD, PROCEED TO BLOED STREET, OFFLOAD ONLY, TURN RIGHT INTO JERUSALEM STREET, PROCEED AND ENTER JERUSALEM TAXI RANK, OFFLOAD AND LOAD ALL THE WAY.

RETURN ROUTE:

FROM JERUSALEM TAXI RANK, LOAD, TURN RIGHT INTO BOOM STREET, PROCEED TO DR SALVAGE, PROCEED TO SOUTPAN ROAD, PROCEED AND TURN LEFT INTO SOUTPAN, PROCEED INTO MICHAEL BRINK, PROCEED TO STORMVOEL, PROCEED TO MASAKHANE ROAD, PROCEED AND TURN RIGHT INTO ZASM STREET, TURN RIGHT INTO MASAKHANE STREET, PROCEED AND ENTER DENNEBOOM TAXI RANK, OFFLOAD AND LOAD ALL THE WAY.

7.1.1.3 DENNEBOOM/MAMELODI EAST TAXI RANK (Origin), MARABASTAD VIA GEZINA/SOUTPAN/CHAMBELIN (Destination) - GPTSHMATA1903(1001MY1001IF00052042)(A) FROM DENNEBOOM TAXI RANK, LOAD, TURN LEFT INTO TSAMAYA ROAD, PROCEED TO STORMVEOL ROAD, PROCEED TO MICHAEL BRINK STREET, TURN LEFT INTO D.F. MALAN, TURN RIGHT INTO H.F VERWOED DRIVE, PROCEED AND TURN RIGHT INTO DR SALVAGE ROAD, PROCEED TURN LEFT INTO BLOED STREET, PROCEED TURN RIGHT INTO JERUSALEM STREET, PROCEED AND ENTER JERUSALEM TAXI RANK, OFFLOAD AND LOAD ALL THE WAY.

RETURN ROUTE:

FROM JERUSALEM TAXI RANK, LOAD, PROCEED TO BOOM STREET, PROCEED AND TURN LEFT INTO DR SALVAGE STREET, PROCEED AND TURN LEFT INTO VOORTREKKER ROAD, PROCEED TURN RIGHT INTO FREDERIKA STREET, PROCEED AND STURN RIGHT INTO FRATES STREET, PROCED AND TURN LEFT INTO MICHAEL BRIK, PROCEED TO STORMVOEL ROAD, PROCEED AND TURN RIGHT INTO MASAKHANE ROAD, PROCEED AND TURN RIGHT INTO ZASM STREET, TURN RIGHT INTO MASAKHANE STREET, PROCEED AND ENTER DENNEBOOM TAXI RANK, OFFLOAD AND LOAD ALL THE WAY.

7.1.1.3 DENNEBOOM STATION MAIN TAXI RANK (Origin), BOSMAN STATION TAXI RANK (Destination) -GPTSHMATA1902(1001MY1001K100052041)FROM DENNEBOOM STATION MAIN TAXI RANK, LOAD, PROCEED STRAIGHT INTO MASAKHANE ROAD, PROCEED STRAIGHT INTO WATLOO ROAD, PROCEED STRAIGHT INTO WATERMEYER ROAD, PROCEED AND TURN RIGHT INTO N4 WEST, PROCEED STRAIGHT INTO PRETORIUS STREET, PROCEED AND TURN LEFT INTO GORDON ROAD, LOAD AND OFFLOAD, PROCEED AND TURN RIGHT INTO DUNCAN STREET, OFFLOAD ONLY, PROCEED AND TURN RIGHT INTO LYNWOOD ROAD, LOAD AND OFFLOAD, PROCEED AND TURN RIGHT INTO PARK STREET, OFFLOAD, PROCEED AND PASS LOFTUS STADIUM, PROCEED AND TURN LEFT INTO ANDRIES STREET OFFLOAD PROCEED AND TURN RIGHT INTO BOSMAN STATION MAIN TAXI RANK, LOAD AND OFFLOAD.

RETURN USING SAME ROUTE:

7.1.1.3 DENNEBOOM/MAMELODI MAIN TAXI RANK (Origin), PRETORIA CBD (Destination) -GPTSHMATA1901A1(1001MY1001OL00052038)ALTERNATIVE 1. FROM DENNEBOOM STATION MAIN TAXI RANK, PROCEED AND JOIN PRETORIUS STREET, COLBAYN, PROCEED AND TURN LEFT INTO HEMILTON ROAD, TURN RIGHT IN EASLYN STREET, PROCEED TO SUNNYSIDE, JOIN SKINNER STREET, TURN RIGHT VAN DER WALT STRET, PROCEED INTO BLOED STREET, PROCEED TO BLOED STREET MAIN TAXI RANK, OFFLOAD ONLY,

RETURN ROUTE:

FROM BLOED STREET MAIN TAXI RANK, TURN RIGHT INTO BOOM STREET, TURN RIGHT INTO PRINSLOO STREET, LOAD, PROCEED AND TURN LEFT INTO SCHOEMAN STREET, PROCEED STRAIGHT INTO N4 EAST, TURN LEFT INTO WATERMEYER STREET, PROCEED STRAIGHT INTO WATLOO ROAD, PROCEED AND TURN LEFT INTO ZASM STREET, PROCEED AND TURN RIGHT INTO MASAKHANE STREET, PROCEED AND ENTER DENNEBOOM STATION MAIN TAXI RANK. OFFLOAD AND LOAD.

- 7.1.1.3 DENNEBOOM/MAMELODI EAST TAXI RANK (Origin), Cullinan (Oak Ave & R513) (Destination) -GPTSH(MATA)1930(1001QA1000Q210120460)FROM DENNEBOOM/ MAMELODI EAST TAXI RANK LOAD, TURN RIGHT INTO TSAMAYA ROAD, PROCEED AND TURN LEFT INTO BAVIAAN ROAD, PROCEED AND RIGHT INTO CULLINAN ROAD, PROCEED STRAIGHT INTO CULLINAN SHOPPING CENTRE DROP OFF AND LOAD, AND RETURN BACK SAME ROUTE TO DENNEBOOM /MAMELODI EAST TAXI RANK.
- 7.1.1.3 DENNEBOOM STATION MAIN TAXI RANK (Origin), NELLMAPIUS\EXT1,2,3,4 (Destination) -GPTSHMATA1916(1001MY1001PO00052312)FROM DENNEBOOM STATION MAIN TAXI RANK .TURN LEFT INTO MASAKHANE ROAD,JOIN SIMON VERMOOTEN ROAD,DROP OFF AND LOAD,TURN LEFT INTO PRETORIA ROAD,TURN LEFT INTO LOV DRIVE AVENUE INTO NELLMAPIUS. DROP OFF AND LOAD.

RETURN BACK THE SAME ROUTES.

- 1) AOGPGP0114816 2) FL BAPELA 7601020961080 2
- 3) 19157 SECTION V, MAMELODI WEST, PRETORIA, 0122 MAMELODI AMALGAMATED TAXI ASSOCIATION

GPGTSHW 651 (15 Apr 2014)

- 4) LGPGP0136484 Transfer of OL
- 6)
- 7.1.) Proposed List of Routes
- 7.1.1.) Minibus taxi-type service
- 7.1.1.1. DENNEBOOM STATION MAIN TAXI RANK (Origin), PRETORIA BLOED STREET MAIN TAXI RANK (Destination) -GPTSHMATA1901(1001MY10010L00052037)FROM DENNEBOOM/MAMELODI EAST TAXI RANK, LOAD, TURN LEFT INTO TSAMAYA ROAD,PROCEED TO WATLOO ROAD, TURN RIGHT INTO OLD PRETORIA ROAD, PROCEED INTO CHURCH STREET, PROCEED AND TURN LEFT INTO PRINSLOO STREET,TURN RIGHT INTO PRETORIUS STREET, TURN RIGHT INTO VANDER WALT STREET, PROCEED AND TURN RIGHT INTO BLOED STREET TAXI RANK, OFFLOAD AND LOAD. OFFLOAD AND LOAD ALL THE WAY.

RETURN ROUTE:

FROM BLOED STREET MAIN TAXI RANK, LOAD, TURN RIGHT INTO PRINSLOO STREET, PROCEED AND TURN LEFT INTO VERMELEUN STREET, PROCEED INTO CHURCH STREET, PROCEED TO OLD PRETORIA ROAD, PROCEED AND TURN LEFT INTO WATLOO ROAD, TURN INTO ZASM STREET, TURN INTO MASAKHANE ROAD, PROCEED AND ENTER DENNEBOOM/ MAMELODI EAST TAXI RANK, OFFLOAD AND LOAD ALL THE WAY.

5) 1 x 15 (Seating) Gazette Number:

7.1.1.2. DENNEBOOM/MAMELODI MAIN TAXI RANK (Origin), PRETORIA CBD (Destination) -GPTSHMATA1901A1(1001MY1001OL00052038)ALTERNATIVE 1. FROM DENNEBOOM STATION MAIN TAXI RANK, PROCEED AND JOIN PRETORIUS STREET, COLBAYN, PROCEED AND TURN LEFT INTO HEMILTON ROAD, TURN RIGHT IN EASLYN STREET, PROCEED TO SUNNYSIDE, JOIN SKINNER STREET, TURN RIGHT VAN DER WALT STRET, PROCEED INTO BLOED STREET, PROCEED TO BLOED STREET MAIN TAXI RANK, OFFLOAD ONLY,

RETURN ROUTE:

FROM BLOED STREET MAIN TAXI RANK, TURN RIGHT INTO BOOM STREET, TURN RIGHT INTO PRINSLOO STREET, LOAD, PROCEED AND TURN LEFT INTO SCHOEMAN STREET, PROCEED STRAIGHT INTO N4 EAST, TURN LEFT INTO WATERMEYER STREET, PROCEED STRAIGHT INTO WATLOO ROAD, PROCEED AND TURN LEFT INTO ZASM STREET, PROCEED AND TURN RIGHT INTO MASAKHANE STREET, PROCEED AND ENTER DENNEBOOM STATION MAIN TAXI RANK. OFFLOAD AND LOAD.

7.1.1.3. DENNEBOOM STATION MAIN TAXI RANK (Origin), BOSMAN STATION TAXI RANK (Destination) -GPTSHMATA1902(1001MY1001K100052041)FROM DENNEBOOM STATION MAIN TAXI RANK, LOAD, PROCEED STRAIGHT INTO MASAKHANE ROAD, PROCEED STRAIGHT INTO WATLOO ROAD, PROCEED STRAIGHT INTO WATERMEYER ROAD, PROCEED AND TURN RIGHT INTO N4 WEST, PROCEED STRAIGHT INTO PRETORIUS STREET, PROCEED AND TURN LEFT INTO GORDON ROAD, LOAD AND OFFLOAD, PROCEED AND TURN RIGHT INTO DUNCAN STREET, OFFLOAD ONLY, PROCEED AND TURN RIGHT INTO LYNWOOD ROAD, LOAD AND OFFLOAD, PROCEED AND TURN RIGHT INTO PARK STREET, OFFLOAD, PROCEED AND PASS LOFTUS STADIUM, PROCEED AND TURN LEFT INTO ANDRIES STREET OFFLOAD PROCEED AND TURN RIGHT INTO BOSMAN STATION MAIN TAXI RANK, LOAD AND OFFLOAD.

RETURN USING SAME ROUTE:

7.1.1.4. DENNEBOOM/MAMELODI EAST TAXI RANK (Origin), MARABASTAD VIA GEZINA/SOUTPAN/CHAMBELIN (Destination) - GPTSHMATA1903(1001MY1001IF00052042)(A) FROM DENNEBOOM TAXI RANK, LOAD, TURN LEFT INTO TSAMAYA ROAD, PROCEED TO STORMVEOL ROAD, PROCEED TO MICHAEL BRINK STREET, TURN LEFT INTO D.F. MALAN, TURN RIGHT INTO H.F VERWOED DRIVE, PROCEED AND TURN RIGHT INTO DR SALVAGE ROAD, PROCEED TURN LEFT INTO BLOED STREET, PROCEED TURN RIGHT INTO JERUSALEM STREET, PROCEED AND ENTER JERUSALEM TAXI RANK, OFFLOAD AND LOAD ALL THE WAY.

RETURN ROUTE: FROM JERUSALEM TAXI RANK, LOAD, PROCEED TO BOOM STREET, PROCEED AND TURN LEFT INTO DR SALVAGE STREET, PROCEED AND TURN LEFT INTO VOORTREKKER ROAD, PROCEED TURN RIGHT INTO FREDERIKA STREET, PROCEED AND STURN RIGHT INTO FRATES STREET, PROCED AND TURN LEFT INTO MICHAEL BRIK, PROCEED TO STORMVOEL ROAD, PROCEED AND TURN RIGHT INTO MASAKHANE ROAD, PROCEED AND TURN RIGHT INTO ZASM STREET, TURN RIGHT INTO MASAKHANE STREET, PROCEED AND ENTER DENNEBOOM TAXI RANK, OFFLOAD AND LOAD ALL THE WAY.

7.1.1.5. DENNEBOOM/MAMELODI EAST TAXI RANK (Origin), MARABASTAD VIA GEZINA/SOUTPAN/CHAMBELIN (Destination) - GPTSHMATA1903A1(1001MY1001IF00052044)FROM DENNEBOOM TAXI RANK, LOAD, TURN LEFT INTO TSAMAYA ROAD, PROCEED TO STORMVOEL, PROCEED AND TURN LEFT INTO SOUTPAN ROAD, PROCEED TO BLOED STREET, OFFLOAD ONLY, TURN RIGHT INTO JERUSALEM STREET, PROCEED AND

ENTER JERUSALEM TAXI RANK, OFFLOAD AND LOAD ALL THE WAY.

RETURN ROUTE:

FROM JERUSALEM TAXI RANK, LOAD, TURN RIGHT INTO BOOM STREET, PROCEED TO DR SALVAGE, PROCEED TO SOUTPAN ROAD, PROCEED AND TURN LEFT INTO SOUTPAN, PROCEED INTO MICHAEL BRINK, PROCEED TO STORMVOEL, PROCEED TO MASAKHANE ROAD, PROCEED AND TURN RIGHT INTO ZASM STREET, TURN RIGHT INTO MASAKHANE STREET, PROCEED AND ENTER DENNEBOOM TAXI RANK, OFFLOAD AND LOAD ALL THE WAY.

7.1.1.6. DENNEBOOM/MAMELODI EAST TAXI RANK (Origin), MARABASTAD VIA GEZINA/SOUTPAN/CHAMBELIN (Destination) - GPTSHMATA1903A2(1001MY1001IF00052045)FROM DENNEBOOM TAXI RANK, TURN RIGHT INTO TSAMAYA ROAD, PROCEED TO STORMVOEL ROAD,PROCEED TO MICHAEL BRINK, TURN LEFT INTO CHAMBERLIAN ROAD, PROCEED TURN RIGHT INTO SOUTPAN ROAD,PROCEED TO BLOED STREET, OFFLOAD ONLY, TURN RIGHT INTO JERUSALEM STREET, PROCEED AND ENTER JERUSALEM TAXI RANK, OFFLOAD AND LOAD ALL THE WAY.

RETURN ROUTE:

FROM JERUSALEM TAXI RANK, LOAD, TURN RIGHT INTO BOOM STREET, PROCEED TO DR SALVAGE, PROCEED TO SOUTPAN ROAD, PROCEED AND TURN LEFT INTO SOUTPAN, PROCEED TO STORMVOEL, PROCEED TO MASAKHANE ROAD, PROCEED AND TURN RIGHT INTO ZASM STREET, TURN RIGHT INTO MASAKHANE STREET, PROCEED AND ENTER DENNEBOOM TAXI RANK, OFFLOAD AND LOAD ALL THE WAY

7.1.1.7. DENNEBOOM/MAMELODI EAST TAXI RANK (Origin), MARABASTAD VIA GEZINA/SOUTPAN/CHAMBELIN (Destination) - GPTSHMATA1903A3(1001MY1001IF00052051)FROM MAMELODI EAST TAXI RANK, LOAD, TURN LEFT INTO TSAMAYA ROAD, TURN RIGHT INTO CROSS ROAD, PROCEED INTO LEDWABA STREET, PROCEED INTO SIBANDA STREET, TURN RIGHT INTO TSAMAYA ROAD, PASS DENNEBOOM TAXI RANK, PROCEED TO STORMVEOL ROAD, PROCEED TO MICHAEL BRINK STREET, TURN LEFT INTO D.F. MALAN, TURN RIGHT INTO H.F VERWOED DRIVE, PROCEED AND TURN RIGHT INTO DR SALVAGE ROAD, PROCEED TURN LEFT INTO BLOED STREET, PROCEED TURN RIGHT INTO JERUSALEM STREET, PROCEED AND ENTER JERUSALEM TAXI RANK, OFFLOAD AND LOAD ALL THE WAY.

RETURN ROUTE:

FROM JERUSALEM TAXI RANK, LOAD, PROCEED TO BOOM STREET, PROCEED AND TURN LEFT INTO DR SALVAGE STREET, PROCEED AND TURN LEFT INTO VOORTREKKER ROAD, PROCEED TURN RIGHT INTO FREDERIKA STREET, PROCEED AND TURN RIGHT INTO FRATES STREET, PROCEED AND TURN LEFT INTO MICHAEL BRINK, PROCEED TO STORMVOEL ROAD, PROCEED AND TURN RIGHT INTO MASAKHANE ROAD, PROCEED INTO TSAMAYA ROAD, TURN LEFT INTO SIBANDA STREET, TURN RIGHT INTO LEDWABA STREET, PROCEED INTO CROSS ROAD, PROCEED AND TURN LEFT INTO TSAMAYA ROAD, PROCEED AND ENTER MAMELODI EAST TAXI RANK, OFFLOAD AND ALL THE WAY.

7.1.1.8. DENNEBOOM/MAMELODI EAST TAXI RANK (Origin), MARABASTAD VIA GEZINA/SOUTPAN/CHAMBELIN (Destination) - GPTSHMATA1903A4(1001MY1001IF00052052)FROM MAMELODI EAST TAXI RANK, LOAD, TURN LEFT INTO TSAMAYA ROAD, TURN RIGHT INTO CROSS ROAD, PROCEED INTO LEDWABA STREET, PROCEED INTO SIBANDA STREET, TURN RIGHT INTO TSAMAYA ROAD, PASS DENNEBOOM TAXI RANK, PROCEED TO STORMVEOL ROAD, TURN LEFT INTO SOUTPAN ROAD, PROCEED TO DR SALVAGE ROAD, PROCEED STRAIGHT INTO BLOED STREET, OFFLOAD AND LOAD, PROCEED AND TURN RIGHT INTO JERUSALEM STREET, PROCEED AND ENTER MARABASTAD MAIN TAXI RANK, OFFLOAD AND LOAD.

RETURN USING SAME ROUTE

7.1.1.9. NELLMAPIUS MAIN TAXI RANK (Origin), PRINSLOO TEMPORARY ALLOCATED TAXI RANK (Destination) -GPTSHMATA1905(1000PN1000LT00052070)FROM NELLMAPIUS MAIN TAXI RANK, LOAD, PROCEED TO ALWYN STREET, TURN RIGHT INTO OLD PRETORIA ROAD, PROCEED TO CHURCH STREET, PROCEED AND TUR NLEFT IJNTO PRINSLOO STREET, TURN RIGHT INTO PRETORIA STREET, PROCEED AND TURN RIGHT INTO VANDERWALT STREET, PROCEED TO BLOED TAXI RANK, OFFLOAD, PROCEED AND TURN RIGHT INTO BOOM STREET, PROCEED INTO PRINSLOO STREET, AND ENTER PRINSLOO STREET TEMPORARY RANK, OFFLOAD AND LOAD ALL THE WAY.

RETURN ROUTE:

FROM PRINSLOO STREET TEMPORARY TAXI RANK, LOAD, PROCEED AND TURN LEFT INTO CHURCH STREET, PROCEED TO OLD PRETORIA ROAD, PROCEED AND TURN LEFT INTO ALWYN STREET, AND ENTER NELLMAPIUS TAXI RANK, OFFLOAD AND LOAD ALL THE WAY.

7.1.1.1 NELLMAPIUS MAIN TAXI RANK (Origin), BOSMAN STATION TAXI RANK (Destination) -

GPTSHMATA1906(1000PN10012J00052071)FROM NELLMAPIUS TAXI RANK, LOAD, PROCEED TO ALWYN STREET, TURN LEFT INTO LESEDI STREET, PROCEED TO OLD PRETORIA ROAD, TURN LEFT INTO SIMON VERMOTEN, PROCEED AND TURN RIGHT INTO N4, PROCEED TO PRETORIUS STREET, TURN LEFT INTO PAUL KRUGER STREET, TURN RIGHT INTO SCHIDING STREET, PROCEED TO BOSMAN STATION, OFFLOAD,

RETURN BY TURNING RIGHT INTO JACOB MAREE STREET, TURN RIGHT INTO SCHOEMAN STREET, BACK INTO N4 EAST, PROCEED TURN LEFT INTO SIMON VERMOTEN, PROCEED AND TURN RIGHT INTO OLD PRETORIA ROAD, PROCEED AND ENTER NELLMAPIUS TAXI RANK, OFFLOAD AND LOAD ALL THE WAY.

7.1.1.1 NELLMAPIUS MAIN TAXI RANK (Origin), PRETORIA BLOED STREET MAIN TAXI RANK (Destination) -GPTSHMATA1907(1000PN10010L00052072)FROM NELLMIPIUS TAXI RANK, LOAD, PROCEED INTO ALWYN STREET, TURN RIGHT INTO OLD PRETORIA ROAD, PROCEED AND TURN LEFT INTO WATERMEYER ROAD, PROCEED AND TURN RIGHT INTO N4 WEST, PROCEED TO PRETORIA STREET, PROCEED AND TURN RIGHT INTO BEATRICE STREET, PROCEEDAND TURN LEFT INTO DR SALVAGE ROAD, PROCEED TO BLOED STREET, OFFLOAD AND LOAD ALL THE WAY.

RETURN ROUTE:

FROM BLOED STREET, LOAD, TURN RIGHT INTO BOOM STREET, PROCEED AND TURN RIGHT INTO PRINSLOO STREET, PROCEED AND TURN RIGHT INOT PRINSLOO STREET, PROCEED AND TURN LEFT INTO WATERMEYER ROAD, PROCEED AND TURN RIGHT INTO PRETORIA ROAD, PROCEED AND TURN LEFT INTO ALWYN STREET, PROCEED AND ENTER NELLMAPIUS TAXI RANK, OFFLOAD AND LOAD ALL THE WAY.

7.1.1.1 DENNEBOOM STATION MAIN TAXI RANK (Origin), BUFFERZONE/IKAGENG/PHOMOLONG/MAMELODI EXTENSION 6 TEMPORARY ALLOCATED TAXI RANK (Destination) -GPTSHMATA1908(1001MY1000GX00052074)FROM DENNEBOOM STATION MAIN TAXI RANK, LOAD, TURN RIGHT INTO TSAMAYA ROAD PROCEED INTO SERAPENG STREET, PASS MAMELODI DAY HOSPITAL PROCEED, TURN LEFT INTO MOTIMALENYORA STREET, DROP OFF AND LOAD,PROCEED AND TURN RIGHT INTO POLOMETSI STREET, DROP OFF AND LOAD,TURN RIGHT INTO MOLOKOLOKO STREET DROP OFF AND LOAD,PROCEED TURN RIGHT INTO HINTER LAND DRIVE,PROCEED AND PASS HANS STRYDOM ROAD, DROP OFF AND LOAD,PROCEED AND CHANGE INTO MOHWELERENG STREET PROCEED UP TO HANS STRYDOM ROAD DROP OFF AND LOAD.

RETURN BACK USING THE SAME ROUTES LOAD.

7.1.1.1 DENNEBOOM STATION MAIN TAXI RANK (Origin), SHELL GARAGE\PHOMOLONG\EXT 6 TEMPORARY ALLOCATED TAXI RANK (Destination) - GPTSHMATA1909(1001MY1000GX00052075)FROM DENNEBOOM STATION MAIN TAXI RANK, LOAD, TURN RIGHT INTO TSAMAYA ROAD PROCEED AND TURN RIGHT INTO HINTER LAND DRIVE PROCEED AND PASS HANS STRYDOM ROAD, DROP OFF AND LOAD,PROCEED AND CHANGE INTO MOHWELERENG STREET PROCEED UP TO HANS STRYDOM ROAD DROP OFF AND LOAD.

RETURN1:

FROM MAHWELERENG TURN LEFT INTO HANS STRYDOM ROAD, PROCEED TURN RIGHT INTO HINTER LAND DRIVE, PROCEED TURN LEFT INTO TSAMAYA ROAD PROCEED TURN LEFT INTO DENNEBOOM MAIN TAXI RANK, DROP OFF AND LOAD.

- 7.1.1.1 DENNEBOOM STATION MAIN TAXI RANK (Origin), LION BRIDGE\MOTIMALENYORA\EXT 4 TEMPORARY ALLOCATED TAXI RANK (Destination) - GPTSHMATA1910(1001MY1001MY00052076)FROM DENNEBOOM STATION MAIN TAXI RANK .TURN RIGHT INTO TSAMAYA ROAD PROCEED AND TURN RIGHT INTO PHIRI STREET PROCEED TURN LEFT INTO HINTER LAND DRIVE PROCEED AND TURN LEFT INTO BROADWAY DRIVE ,PROCEED AND JOIN PHATUDI STREET,PROCEED TURN LEFT INTO TSAMAYA ROAD ,PROCEED NAD TURN LEFT INTO THE DENNEBOOM MAIN TAXI RANK.DROP OFF AND LOAD.
- 7.1.1.1 DENNEBOOM STATION MAIN TAXI RANK (Origin), PHASE 5\RDP\LUSAKA\EXT11\EXT 5 TEMPORARY ALLOACTED TAXI RANK (Destination) - GPTSHMATA1911(1001MY1205RN00052079)FROM DENNEBOOM STATION MAIN TAXI RANK .TURN RIGHT INTO TSAMAYA ROAD PROCEED AND TURN RIGHT INTO SHILOBANE STREET DROP OFF AND LOAD,PROCEED TURN LEFT INTO HANS STRYDOM ROAD,PROCEED AND TURN RIGHT INTO HECTOR PIETERSON DRIVE DROP OFF AND LOAD.

RETURN BACK USING THE SAME ROUTES.

7.1.1.1 DENNEBOOM STATION MAIN TAXI RANK (Origin), MAHUBE\EXT10\EXT17 TEMPORARY ALLOCATED TAXI RANK (Destination) - GPTSHMATA1912(1001MY1000NP00052081)FROM DENNEBOOM STATION MAIN TAXI RANK .TURN RIGHT INTO TSAMAYA ROAD PROCEED AND TURN RIGHT INTO MALULEKE STREET, JOIN HANS STRYDOM,TURN LEFT IN TSAMAYA ROAD PROCEED AND TURN LEFT INTO DENNEBOOM STATION MAIN TAXI

RANK.

7.1.1.1 DENNEBOOM STATION MAIN TAXI RANK (Origin), SANDS\MASEKO TEMPORARY ALLOCATED TAXI RANK (Destination) - GPTSHMATA1913(1001MY138EEQ00052086)FROM DENNEBOOM STATION MAIN TAXI RANK .TURN RIGHT INTO TSAMAYA ROAD PROCEED AND TURN LEFT INTO DR REBEIRO DRIVE, TURN RIGHT INTO SHABANGU STREET, AND PROCEED PASS MASEKO SHOPPING CENTRE, PROCEED AND JOIN TSOMO STREET, TURN LEFT INTO SIBANDA STREET, DROP OFF AND LOAD PROCEED TO WATERKLOOF STREET.THEN JOIN TSAMAYA ROAD, DROP OFF AND LOAD, THE PROCEED TO DENNEBOOM STATION MAIN TAXI RANK,

RETURN BACK USING THE SAME ROUTES.

7.1.1.1 DENNEBOOM STATION MAIN TAXI RANK (Origin), SANDS\KUBONE TEMPORARY ALLOCATED TAXI RANK (Destination) - GPTSHMATA1914(1001MY138AP600052094)FROM DENNEBOOM STATION MAIN TAXI RANK .TURN LEFT INTO TSAMAYA ROAD ,TURN RIGHT INTO MAKHUBELA STREET,DROP OFF AND LOAD ,JOIN KUBONE STREET,PROCEED INTO H.M PITJE STREET,TURN LEFT INTO TSOMO STREET DROP OFF AND LOAD,PROCEED TO BALEBOGENG CENTRE,DROP OFF AND LOAD.

RETURN BACK USING THE SAME ROUTES.

7.1.1.1 DENNEBOOM STATION MAIN TAXI RANK (Origin), NEW ROAD\B3 TEMPORARY ALLOCATED TAXI RANK (Destination) - GPTSHMATA1915(1001MY13743Y00052095)FROM DENNEBOOM STATION MAIN TAXI RANK LOAD, TURN LEFT INTO TSAMAYA ROAD ,TURN RIGHT INTO MAKHUBELA STREET, DROP OFF AND LOAD,TURN LEFT INTO SHABANGU STREET, DROP OFF AND LOAD, TURN RIGHT INTO SIBANDA STREET, DROP OFF AND LOAD, PROCEED AND TURN RIGHT INTO MASEHLE STREET, DROP OFF AND LOAD, TURN RIGHT INTO KUBONE STREET, DROP OFF AND LOAD,

RETURN

FROM KUBONE STREET, PROCEED INTO MAKHUBELA STREET, DROP OFF AND LOAD, PROCEED AND TURN LEFT INTO TSAMAYA ROAD, DROP OFF AND LOAD, TURN RIGHT INTO DENNEBOOM STATION MAIN TAXI RANK.DROP OFF AND LOAD.

7.1.1.2 DENNEBOOM/MAMELODI EAST TAXI RANK (Origin), WATERKLOOF VIA HYPERAMA (INFORMALTAXI RANK) (Destination) - GPTSHMATA1917(1001MY1205O400052097)FROM DENNEBOOM/MAMELODI EAST TAXI RANK LOAD, PROCEED INTO MASAKHANE ROAD, DROP OFF AND LOAD PROCEED AND JOIN WATLOO ROAD, DROP OFF AND LOAD, PROCEED AND JOIN WATER MEYER STREET, DROP OFF AND LOAD, TURN LEFT INTO GLENWOOD ROAD, DROP OFF AND LOAD PROCEED AND TURN RIGHT INTO INGERSOL ROAD DROP OFF AND LOAD, PROCEED AND JOIN LOIS AVENUE DROP OFF AND LOAD, PROCEED STRAIGHT AND TURN RIGHT INTO HYPERAMA SHOPPING CENTRE DROP OFF AND LOAD.

RETURN BACK THE SAME ROUTE TO DENNEBOOM/ MAMELODI EAST TAXI RANK DROP OFF AND LOAD.

7.1.1.2 DENNEBOOM/MAMELODI EAST TAXI RANK (Origin), WATERKLOOF VIA LYNWOOD ROAD (BROOKLYN SHOPPING CENTRE) (Destination) - GPTSHMATA1918(1001MY1205O400052098)FROM DENNEBOOM/MAMELODI EAST TAXI RANK LOAD, PROCEED INTO MASAKHANE ROAD, PROCEED AND JOIN WATLOO ROAD, PROCEED AND JOIN WATER MEYER ROAD DROP OFF AND LOAD, PROCEED AND JOIN LYNBURG STREET DROP OFF AND LOAD, PROCEED AND TURN LEFT INTO GLENWOOD ROAD DROP OFF AND LOAD, TURN RIGHT INTO LYNWOOD ROAD DROP OFF AND LOAD, PROCEED STRAIGHT AND TURN LEFT INTO DUNCAN ROAD DROP OFF AND LOAD, TURN LEFT INTO CROWN STREET DROP OFF AND LOAD, PROCEED AND TURN RIGHT INTO BROOKLYN SHOPPING CENTRE DROP OFF AND LOAD.

RETURN BACK THE SAME ROUTE, DROP OFF AND LOAD.

7.1.1.2 DENNEBOOM/MAMELODI EAST TAXI RANK (Origin), ERASMUS KLOOF TAXI RANK (Destination) -GPTSHMATA1919(1001MY10011Q00052099)FROM DENNEBOOM/MAMELODI EAST TAXI RANK LOAD, PROCEED INTO MASAKHANE ROAD, TURN LEFT INTO SIMON VER MOOTEN ROAD DROP OFF AND LOAD, PROCEED STRAIGHT AND TURN LEFT INTO LYNWOOD ROAD DROP OFF AND LOAD, TURN RIGHT INTO HANS STRYDOM ROAD DROP OFF AND LOAD, PROCEED AND TURN LEFT INTO DELFY STREET DROP OFF AND LOAD, PROCEED AND TURN RIGHT INTO RUBEN STEIN ROAD DROP OFF AND LOAD, PROCEED STRAIGHT INTO ERASMUS KLOOF TAXI RANK DROP OFF AND LOAD.

RETURN BACK THE SAME ROUTE, AND DROPPING OFF AND LOAD.

7.1.1.2 DENNEBOOM/MAMELODI EAST TAXI RANK (Origin), SILVERLAKE TEMORARY ALLOCATED TAXI RANK (Destination) - GPTSHMATA1920(1001MY1000MM00052112)FROM DENNEBOOM/MAMELODI EAST TAXI RANK LOAD, PROCEED AND JOIN MASAKHANE ROAD, PROCEED AND JOIN SIMON VER MOOTEN ROAD DROP OFF AND LOAD, PROCEED AND TURN LEFT INTO LYNWOOD ROAD DROP OFF AND LOAD, PROCEED AND PASS HANSDRIJDOM ROAD, PROCEED STRAIGHT INTO SILVERLAKE TEMPORARY ALLOCATED TAXI RANK DROP OFF AND LOAD.

RETURN

FROM SILVERLAKE TEMPORARY ALLOCATED TAXI RANK LOAD, PROCEED AND JOIN LYNWOOD ROAD, PROCEED STRAIGHT AND TURN RIGHT INTO SIMON VER MOOTEN ROAD DROP OFF AND LOAD, PROCEED AND JOIN ZASAM STREET DROP OFF AND LOAD, PROCEED AND TURN RIGHT INTO MASAKHANE ROAD, PROCEED INTO DENNEBOOM/MAMELODI EAST TAXI RANK.

7.1.1.2 DENNEBOOM/MAMELODI EAST TAXI RANK (Origin), CONSTANTIA PARK TEMPORARY ALLOCATED TAXI RANK (Destination) - GPTSHMATA1921(1001MY1205OE00052114)FROM DENNEBOOM/MAMELODI EAST TAXI RANK LOAD, PROCEED AND JOIN MASAKHANE ROAD, PROCEED AND JOIN SIMON VER MOOTEN ROAD DROP OFF AND LOAD, PROCEED AND TURN RIGHT INTO LYNWOOD ROAD DROP OFF AND LOAD, PROCEED AND TURN LEFT INTO GENERAL LOUIS BOTHA AVENUE DROP OFF AND LOAD, PROCEED STRAIGHT AND TURN LEFT INTO ATTER BURY ROAD DROP OFF AND LOAD, PROCEED TURN RIGHT INTO JAQUELINE STREET DROP OFF AND LOAD, PROCEED TURN LEFT INTO SERENE STREET DROP OFF AND LOAD, PROCEED AND TURN LEFT INTO SERENE STREET DROP OFF AND LOAD, PROCEED AND TURN LEFT INTO SERENE STREET DROP OFF AND LOAD, PROCEED AND TURN LEFT INTO SERENE STREET DROP OFF AND LOAD, PROCEED AND TURN LEFT INTO SERENE STREET DROP OFF AND LOAD, PROCEED AND TURN LEFT INTO SERENE STREET DROP OFF AND LOAD, PROCEED AND TURN LEFT INTO SERENE STREET DROP OFF AND LOAD, PROCEED AND TURN LEFT INTO SERENE STREET DROP OFF AND LOAD, PROCEED AND TURN LEFT INTO SERENE STREET DROP OFF AND LOAD, PROCEED AND TURN LEFT INTO SERENE STREET DROP OFF AND LOAD, PROCEED AND TURN LEFT INTO DUVERNOY STREET DROP OFF AND LOAD, PROCEED AND TURN LEFT INTO CONSTANTIA PARK TEMPORARY ALLOCATED TAXI RANK DROP OFF AND LOAD.

RETURN BACK THE SAME ROUTE, DROP OFF AND LOAD.

7.1.1.2 DENNEBOOM/MAMELODI EAST TAXI RANK (Origin), ELARDUSPARK VIA MORELETA PARK TEMPORARY ALLOCATED TAXI RANK (Destination) - GPTSHMATA1922(1001MY1205MT00052115)FROM DENNEBOOM/MAMELODI EAST TAXI RANK LOAD, PROCEED AND JOIN MASAKHANE ROAD, PROCEED AND JOIN WATLOO ROAD, PROCEED AND JOIN WATER MEYER STREET DROP OFF AND LOAD, PROCEED AND TURN RIGHT INTO CUSSONIA STREET DROP OFF AND LOAD, PROCEED AND TURN LEFT INTO MEIRING NAUDE STREET DROP OFF AND LOAD, PROCEED AND CROSS LYNWOOD ROAD, PROCEED STRAIGHT INTO N1 SOUTH, PROCEED STRIAGHT AND TURN LEFT INTO DELMAS OFF RAMP, TURN RIGHT INTO ELARDUS PARK SHOPPING CENTRE DROP OFF AND LOAD.

RETURN BACK THE SAME ROUTE, DROP OFF AND LOAD.

7.1.1.2 DENNEBOOM/MAMELODI EAST TAXI RANK (Origin), WOODLOANDS/MORELETA EAST TEMPORARY ALLOCATED TAXI RANK (Destination) - GPTSHMATA1923(1001MY1205MW00052116)FROM DENNEBOOM/MAMELODI EAST TAXI RANK LOAD, PROCEED AND JOIN MASAKHANE ROAD, TURN LEFT INTO SIMON VER MOOTEN ROAD DROP OFF AND LOAD, PROCEED AND TURN LEFT INTO OLD PRETORIA ROAD DROP OFF AND LOAD, PROCEED TURN RIGHT INTO LIBERTAS ROAD DROP OFF AND LOAD, PROCEED TURN LEFT INTO STELLENBERG AVENUE DROP OFF AND LOAD, PROCEED AND TURN RIGHT INTO HANS STRYDOM ROAD DROP OFF AND LOAD, PROCEED AND TURN LEFT INTO OLYMPUS DRIVE DROP OFF AND LOAD, PROCEED AND JOIN DEVILLE BOIS MARVIL DRIVE DROP OFF AND LOAD, PROCEED AND PASS WOOD LANDS BOULEVARD AND GOLF COURT DROP OFF AND LOAD, PROCEED STRAIGHT UPTO OLIVEWOOD CENTRE DROP OFF AND LOAD, PROCEED STRAIGHT UPTO ELARDUS PARK SHOPPING CENTRE DROP OFF AND LOAD.

RETURN BACK THE SAME ROUTE, DROP OFF AND LOAD.

7.1.1.2 DENNEBOOM/MAMELODI EAST TAXI RANK (Origin), ONBEKEND/WELBEKEND TEMPORARY ALLOCATED TAXI RANK (Destination) - GPTSHMATA1924(1001MY1205UD00052118)FROM DENNEBOOM/MAMELODI EAST TAXI RANK LOAD, PROCEED AND JOIN MASAKHANE ROAD, PROCEED AND JOIN SIMON VER MOOTEN ROAD DROP OFF AND LOAD, PROCEED AND TURN LEFT INTO LYWOOD ROAD DROP OFF AND LOAD, PROCEED AND TURN RIGHT INTO HANS STRYDOM ROAD DROP OFF AND LOAD, PROCEED AND TURN LEFT INTO GARSFONTEIN ROAD DROP OFF AND LOAD, PROCEED AND PASS PRETORIA EAST HOSPITAL DROP OFF AND LOAD, PASS WOODLANDS BOULEVARD, MOOIKLOOF, RIETFONTIEN, GROOTFONTEIN, TIERPOORT, PROCEED AND TURN LEFT INTO R25 TO BRONKHORSPRUIT, PROCEED AND TURN LEFT INTO M6(LYNWOOD ROAD) DROP OFF AND LOAD.

RETURN BACK THE SAME ROUTE, DROP OFF AND LOAD.

7.1.1.2 DENNEBOOM/MAMELODI EAST TAXI RANK (Origin), BROOKLYN TAXI RANK (Destination) -GPTSHMATA1925(1001MY1000L300052119)FROM DENNEBOOM/MAMELODI EAST TAXI RANK LOAD, PROCEED AND JOIN MASAKHANE ROAD, PROCEED AND JOIN SIMON VER MOOTEN ROAD DROP OFF AND LOAD,

PROCEED AND TURN RIGHT INTO N4, TO PRETORIA, PROCEED AND TURN LEFT INTO GORDON ROAD DROP OFF AND LOAD, PROCEED AND JOIN DUNCAN ROAD DROP OFF AND LOAD, PROCEED UPTO BROOKLYN SHOPPING CENTRE TAXI RANK DROP OFF AND LOAD.

RETURN ROUTE:

FROM BROOKLYN SHOPPING CENTRE TAXI RANK LOAD, PROCEED INTO DUNCAN STREET, PROCEED AND TURN RIGHT INTO LYNWOOD ROAD DROP OFF AND LOAD, PROCEED AND TURN LEFT INTO LYNBURN ROAD DROP OFF AND LOAD, PROCEED TURN RIGHT INTO WATER MEYER STREET DROP OFF AND LOAD, PROCEED AND JOIN WATLOO ROAD, TURN LEFT INTO ZASM ROAD, PROCEED STRAIGHT INTO DENNEBOOM/MAMELODI EAST TAXI RANK.

7.1.1.2 DENNEBOOM/MAMELODI EAST TAXI RANK (Origin), CENTURION TAXI RANK (Destination) -GPTSHMATA1926(1001MY1001KT00052120)FROM DENNEBOOM/MAMELODI EAST MAIN TAXI RANK, LOAD, PROCEED INTO MASAKHANE ROAD, PROCEED INTO WATLOO ROAD, PROCEED INTO WATERMEYER ROAD, PROCEED AND TURN RIGHT INTO N4 WEST, PROCEED ANDD TURN LEFT INTO N1 SOUTH, PROCEED AND OFFRAMP LEFT INTO JOHN VOSTER DRIVE, PROCEED AND TURN RIGHT INTO LENCHEN AVENUE, TURN LEFT INTO SOUTH STREET, TURN LEFT INTO CENTURION MAIN TAXI RANK, OFFLOAD AND LOAD.

RETURN TRIP.

FROM CENTURION MAIN TAXI RANK, LOAD, TURN RIGHT INTO SOUTH STREET, PROCEED AND TURN RIGHT INTO HEUEEL STREET, PROCEED AND TURN LEFT INTO JOHN VOSTER DRIVE, PROCEED AND TURN LEFT INTO N1 NORTH, PROCEED AND TURN LEFT INTO N4 EAST, PROCEED AND TURN LEFT INTO WATERMEYER ROAD, PROCEED AINTO WATLOO ROAD, TURN LEFT INTO ZASM STREET, PROCEED AND TURN RIGHT INTO MASAKHANE ROAD, PROCEED AND ENTER DENNEBOOM STATION MAIN TAXI RANK, OFFLOAD AND LOAD,

7.1.1.3 DENNEBOOM/MAMELODI EAST TAXI RANK (Origin), MIDRAND/ALEXANDRA/SANDTON CITY (Destination) -GPTSHMATA1927(1001MY1001KO10052121)FROM DENNEBOOM/MAMELODI EAST MAIN TAXI RANK, LOAD, PROCEED INTO MASAKHANE ROAD, PROCEED INTO WATLOO ROAD, PROCEED STRAIGHT INTO WATERMEYER ROAD, PROCEED AND TURN RIGHT INTO N4 WEST, PROCEED AND TURN LEFT N1 SOUTH, PROCEED AND PASS CENTURION, PROCEED TURN LEFT INTO OLD JOHANNESBURG ROAD, PROCEED AND TURN RIGHT INTO BRAKFONTEIN ROAD. PROCEED AND TURN LEFT INTO OLD JOHANNESBURG ROAD. PROCEED AND TURN RIGHT INTO R562 WEST, TURN LEFT INTO NOORDWYK LEYER ROAD, PLROCEED AND TURN LEFT INTO VODACOM BOULEVARD, OFFLOAD ONLY, TURN BACK INTO BOULEVARD ROAD, PROCEED AND TURN LEFT INTO NOORDWYK LEYER ROAD, PROCEED AND TURN LEFT INTO NEW ROAD AVENUE, PROCEED AND TURN RIGHT INTO OLD PRETORIA MAIN ROAD, PROCEED AND TURN LEFT INTO SUID STREET, PROCEED INTO MIDRAND TAXI RANK, OFFLOAD ONLY, TURN RIGHT INTO SUID STREET, TURN LEFT INTO OLD PRETORIA MAIN ROAD, PROCEED AND TURN RIGHT INTO ALLENDALE ROAD, TURN LEFT MI SOUTH. PROCEED AND OFFRAMP LEFT INTO WOODMEAD ROAD, PROCEED AND TURN LEFT INTO WOODMEAD DRIVE, PROCEED AND TURN RIGHT INTO PRETORIA MAIN ROAD, PROCEED AND TURN LEFT INTO WATT AVENUE, PROCEED AND TURN LEFT INTO THIRD AVENUE, PROCEED INTO ALEXANDER MAIN TAXI RANK, OFFLOAD ONLY, PROCEED AND TURN RIGHT INTO THIRD AVENUE, PROCEED AND TURN LEFT INTO OLD PRETORIA MAIN ROAD, PROCEED AND TURN RIGHT INTO M85 (ARTRIGHT DRIVE), PROCEED AND TURN LEFT INTO KATHERINE AVENUE, TURN RIGHT SANDTON CITY MAIN TAXI RANK, OFFLOAD AND LOAD.

RETURN BACK USING SAME ROUTE.

7.1.1.3 DENNEBOOM/MAMELODI EAST TAXI RANK (Origin), HAMMANSKRAAL/KOPANONG MAIN TAXI RANK (Destination) - GPTSHMATA1928(1001MY1001N100052122)FROM DENNEBOOM STATION MAIN TAXI RANK, LOAD, TURN LEFT INTO TSAMAYA ROAD, PROCEED STRAIGHT INTO STORMVOEL STREET, PROCEED AND TURN RIGHT INTO N1 NORTH, PROCEED TURN LEFT AT WALLMANSTHAL OFF RAMP, TURN RIGHT INTO R101 NORTH, PROCEED AND CROSS DOUGLAS ROAD, PROCEED AND TURN LEFT INTO HAMMANSKRAAL/KOPANONG MAIN TAXI RANK.

FROM HAMMANSKRAAL KOPANONG MAIN TAXI RANK, LOAD, TURN RIGHT INTO HERMAN STREET, TURN RIGHT INTO R101, TURN LEFT TOWARDS WALLMANSTHAL ROAD, PROCEED AND TURN RIGHT INTO N1 SOUTH, PROCEED AND TURN LEFT INTO STORMVOEL/MAMELODI OFF RAMP, PROCEED AND TURN LEFT STORMVOEL ROAD, PROCEED AND TURN RIGHT INTO MASAKHANE ROAD, TURN RIGHT INTO ZASM STREET, PROCEE INTO DENNEBOOM MAIN TAXI RANK. OFFLOAD AND LOAD

7.1.1.3 DENNEBOOM/MAMELODI EAST TAXI RANK (Origin), WONDERBOOM STATION/WONDERPARK/ROSSLYN (Destination) - GPTSHMATA1931(1001MY1000N800052124)FROM DENNEBOOM/MAMELODI EAST TAXI RANK LOAD, INTO TSAMAYA ROAD PROCEED AND JOIN STORMVOEL PROCEED TURN RIGHT INTO N1 TO PIETERSBURG PROCEED TURN LEFT INTO ZAMBESI DRIVE PROCEED PASS KOLONADE, SINOVILLE PROCEED AND TURN RIGHT INTO LAVENDER ROAD, TURN LEFT INTO ONDERSTEPOORT ROAD TURN LEFT INTO M1 TO

7

PRETORIA PROCEED UPTO WONDERBOOM STATION DROP OFF AND LOAD, TURN RIGHT INTO RACHEL DE BEER STREET PROCEED PASS THERESA PARK DROP OFF, PROCEED ON RACHEL DE BEER, PROCEED AND JOIN BRITS ROAD, CROSS OVER (R80) MABOPANE HIGHWAY TURN RIGHT INTO HEINRICH AVENUE TURN RIGHT INTO WONDERPARK SHOPPING CENTRE DROP OFF AND LOAD, FROM WONDERPARK SHOPPING CENTRE TURN LEFT INTO HEINRICH AVENUE TURN LEFT INTO BRITS ROAD PROCEED AND TURN LEFT INTO R80 MABOPANE HIGHWAY PROCEED UNTIL AT ROSSLYN OFF RAMP TURN LEFT INTO BRITS ROAD PROCEED AND JOIN ROSSLYN ROAD INTO ROSSLYN SHOPPING CENTRE DROP OFF AND LOAD,

RETURN BACK SAME ROUTE TO WONDERBOOM STATION, TURN RIGHT INTO ONDERSTEPOORT ROAD PROCEED AND TURN RIGHT INTO LAVENDER ROAD PROCEED AND TURN LEFT INTO ZAMBESI ROAD PROCEED, PASS SINOVILLE, PASS KOLONADE PROCEED AND TURN RIGHT INTO N1 SOUTH PROCEED AND TURN LEFT INTO STORNVOEL / MAMELODI OFF RAMP PROCEED AND TURN LEFT STORMVOEL ROAD TURN RIGHT INTO MASAKHANE ROAD TURN RIGHT INTO ZASM STREET, TURN RIGHT INTO DENNEBOOM STATION DROP OFF.

7.1.1.3 DENNEBOOM/MAMELODI EAST TAXI RANK (Origin), WONDERBOOM STATION/WONDERPARK/ROSSLYN (Destination) - GPTSHMATA1931A1(1001MY1000N900052125)FROM DENNEBOOM/MAMELODI EAST TAXI RANK LOAD, INTO TSAMAYA ROAD PROCEED AND JOIN STORMVOEL PROCEED TURN RIGHT INTO N1 TO PIETERSBURG PROCEED TURN LEFT INTO ZAMBESI DRIVE PROCEED PASS KOLONADE, SINOVILLE PROCEED AND TURN RIGHT INTO LAVENDER ROAD, TURN LEFT INTO ONDERSTEPOORT, PROCEED AND PASS AKASIA, PROCEED AND JOIN BRITS ROAD PROCEED AND JOIN ROSSELYN ROAD, PROCEED STRAIGHT INTO ROSSLYN TAXI RANK DROP OFF AND LOAD.

RETURN BACK THE SAME ROUTE. DROP OFF AND LOAD.

7.1.1.3 DENNEBOOM/MAMELODI EAST TAXI RANK (Origin), TEMBISA OAKMOOR TAXI RANK (Destination) -GPTSHMATA1932(1001MY1001MK10052126)FROM DENNEBOOM/MAMELODI EAST TAXI RANK LOAD, PROCEED AND JOIN MASAKHANE ROAD, PROCEED AND JOIN WATLOO ROAD, PROCEED AND JOIN WATER MEYER ROAD, TURN RIGHT INTO N4 WEST, PROCEED AND TURN LEFT INTO N1 SOUTH, PROCEED TURN LEFT INTO JAN SMUTS OFF RAMP (R21) PROCEED AND TURN LEFT INTO OLIFANTSFONTEIN OFF RAMP, TURN RIGHT OLD KEMPTON PARK ROAD DROP OFF, PROCEED STRAIGHT AND TURN LEFT INTO OLD KEMPTON PARK DROP OFF ROAD, TURN RIGHT INTO TEMBISA SOUTH ROAD DROP OFF, PROCEED AND TURN LEFT INTO BRIAN MAZIBUKO STREET DROP OFF, PROCEED STRAIGHT INTO TEMBISA OAKMOOR TAXI RANK DROP OFF AND LOAD.

RETURN BACK THE SAME ROUTE.

7.1.1.3 DENNEBOOM STATION MAIN TAXI RANK (Origin), NELLMAPIUS\EXT1,2,3,4 (Destination) -GPTSHMATA1916(1001MY1001PO00052312)FROM DENNEBOOM STATION MAIN TAXI RANK .TURN LEFT INTO MASAKHANE ROAD,JOIN SIMON VERMOOTEN ROAD,DROP OFF AND LOAD,TURN LEFT INTO PRETORIA ROAD,TURN LEFT INTO LOV DRIVE AVENUE INTO NELLMAPIUS. DROP OFF AND LOAD.

RETURN BACK THE SAME ROUTES.

7.1.1.3 DENNEBOOM/MAMELODI EAST TAXI RANK (Origin), Cullinan (Oak Ave & R513) (Destination) -GPTSH(MATA)1930(1001QA1000Q210120460)FROM DENNEBOOM/ MAMELODI EAST TAXI RANK LOAD, TURN RIGHT INTO TSAMAYA ROAD, PROCEED AND TURN LEFT INTO BAVIAAN ROAD, PROCEED AND RIGHT INTO CULLINAN ROAD, PROCEED STRAIGHT INTO CULLINAN SHOPPING CENTRE DROP OFF AND LOAD, AND RETURN BACK SAME ROUTE TO DENNEBOOM /MAMELODI EAST TAXI RANK. 6)

- 1) AOGPGP0114805 2) RALEKOA DM 6004041324084 5
- 3) PO BOX16106, LYTTELTON, PRETORIA, 0001 Centurion Taxi Association

4) LGPGP0154304 Transfer of OL

- 5) 1 x 15 (Seating)
- Gazette Number: GPGTSHW 651 (15 Apr 2014)

- 7.1.) Proposed List of Routes
- 7.1.1.) Minibus taxi-type service
- 7.1.1.1. CENTURION CBD MAIN TAXI RANK (Origin), CENTURION STATION TAXI RANK (Destination) -GPTSH(CETA)0804(1001U91001UD00055082)FROM CENTURION CBD MAIN TAXI RANK, LOAD, TURN LEFT INTO SOUTH STREET, TURN RIGHT INTO GEHARD STREET,OFFLOAD AND LAOD, PROCEED TO STATION ROAD,OFFLOAD AND LOAD, PROCEE AND ENTER CENTURION STATION TAXI RANK, OFFLOAD AND LOAD.

RETURN BACK WITH THE SAME ROUTE TO CENTURION CBD MAIN TAXI RANK.

- 7.1.1.2. MARABASTAD/ BELLE OMBRE MAIN TAXI RANK (Origin), PINE DENE RAILWAY STATION TAXI RANK (Destination) - GPTSH(CETA)0803(1001UA1001UC00055079)FROM MARABASTAD/ BELLE OMBRE TAXI RANK, LOAD, TUR NLEFT ITO BOOM STREET, PROCEED TO BLOED STREET RETAIL PARK TAXI RANK, OFFLOAD AND LOAD, PROCEED AND TURN LEFT INTO ANDRIES STREET TAXI RANK, OFFLOAD AND LAOD, PROCEED AND TURN RIGHT INTO MINAAR STEET, OFFLOAD AND LOAD, TURN LEFT INTO PAUL KRUGER STREET, OFFLOAD AND LOAD, PROCEED AND TURN RIGHT INTO ANDRIES STREET, TURN RIGHT INTO NELSON MANDELA DRIVE, OFFLOAD AND LOAD, PROCEED TO M18, OFFLOAD AT FOUNTAIN, PROCEED TO BOTHA AVENUE, OFFLOAD AND LOAD, PROCEED TO CENTURION STATION TAXI RANK, OFFLOAD AND LOAD,PROCEED TO DOREENKLOOF TAXI RANK, OFFLOAD AND LOAD, PROCEED TO IRENE STATION TAXI RANK, OFFLOAD AND LAOD, PROCEED AND ENTER PINEDENE RAILWAY STATION TAXI RANK, OFFLOAD AND LOAD, RETURN BACK TO MARABASTAD/ BELLE OMBRE TAXI RANK.
- 7.1.1.3. CENTURION CBD MAIN TAXI RANK (Origin), CENTURION STATION TAXI RANK (Destination) -GPTSH(CETA)0804-A1(1001U91001UD00055084)ALTERNATIVE A1: FROM CENTURION STATION TAXI RANK, LOAD, TURN LEFT INTO LENCHEN STREET, PROCEED STRAIGHT WITH LENCHEN STREET, OFFLOAD AND LOAD ALL THE WAY, TURN LEDT INTO CLIFTEN STREET, TURN RIGHT INTO STATION ROAD, OFFLOAD AND LOAD, PROCEED STRAIGHT AND ENTER CENTURION STATION TAXI RANK, OFFLOAD AND LOAD.

RETURN BACK WITH THE SAME ROUTE TO CENTURION CBD MAIN TAXI RANK.

- 7.1.1.4. CENTURION CBD MAIN TAXI RANK (Origin), R21 BUSINESS PARK (Destination) -GPTSH(CETA)0805(1001U91001UE00055086)FROM CENTURION CBD MAIN TAXI RANK, LOAD, TURN RIGHT INTO SOUTH STREET, LEFT INTO JOHN VORSTER DRIVE, OFFLOAD AND LOAD, PROCED AND TUR NLEFT INTO NELMAPIUS ROAD, OFFFLOAD AND LOAD, PROCEED TO IRENE STATION TAXI RANK, OFFLOAD AND LOAD, TURN LEFT INTO NELMAPIUS ROAD, PROCEED STRAIGHT WHILE OFFLOAD AND LOADING ONT THE WAY, TURN LEFT INTO RYNEVELDT STREET, OFFLOAD AND LOAD, PROCEED TO RYNEVELDT SHOPPING CENTRE, OFFLOAD AND LOAD, RETURN BACK BY TURNING LEFT INTO NELMAPIUS STREET, OFFLOADING AND LOADING ALL THE WAY BACK TO CENTURION CBD MAIN TAXI RANK
- 7.1.1.5. CENTURION CBD MAIN TAXI RANK (Origin), OLIVENHOUTBOSCH TAXI RANK (Destination) -GPTSH(CETA)0806(1001U91001QK00055091)FROM CENTURION CBD MAIN TAXI RANK, LOAD, TURN LEFT INTO SOUTH EAST STREET, TURN RIGHT INTO LENCHEN STREET, TUR NLEFT INTO JOHN VORSTER DRIVE, TURN RIGHT INTO N1/KRUGERSDORP FREEWAY, TURN LEFT INTO R55, TURN RIGHT INTO OLIVENHOUTBOSCH EXT. 12 & 13, OFFLOAD AND LOAD, PROCEED AND ENTER OLIVENHOUTBOSCH TAXI RANK, OFFLOAD AND LOAD

RETURN BACK TO OLIVENHOUTBOSCH TAXI RANK WITH THE SAME ROUTE.

7.1.1.6. CENTURION CBD MAIN TAXI RANK (Origin), WIERDAPARK MAIN TAXI RANK (Destination) -GPTSH(CETA)0809(1001U91001QL00055095)FROM CENTURION CBD MAIN TAXI RANK, LOAD, TURN LEFT INTO SOUTH EAST STREET, TURN LEFT INTO HENDRICK VERWOED DRIVE, OFFLOAD AND LOAD, PROCEED AND TURN RIGHT INTO WILLEM BOTHA STREET, OFFLOAD AND LOAD, PROCEED TURN LEFT INTO RUIMTE AND ROOIHUSKRAAL, OFFLOAD AND LOAD, PROCEED AND ENTER WIERDA PARK TAXI RANK, OFFLOADA ND LOAD.

RETURN BACK TO CENTURION CBD MAIN TAXI RANK USING THE SAME ROUTE.

7.1.1.7. IRENE RAILWAY STATION TAXI RANK (Origin), BRACKFONTEIN INFORMAL TAXI RANK (Destination) -

GPTSH(CETA)0808(1000KT1001UG00055094)FROM IRENE RAILWAY STATION TAXI RANK, LOAD, TURN LEFT INTO M18, TURN RIGHT INTO NELMAPIUS DRIVE,OFFLOAD AND LOAD, PROCEED AND TURN LEFT INTO OLD JOHANNESBURG ROAD,OFFLOAD ND LOAD, TURN LEFT INTO BRACKFONTEIN, OFFLOAD AND LOAD, PROCEED AND TURN RIGHTOLIVENHOUTBOSCH M36, OFFLOAD AND LOAD, PROCEED TO CHECKERS WAREHOUSE, OFFLOAD AND LOAD.

RETURN BACK WITH THE SAME ROUTE, OLD JOHANNESBURG ROAD, PROCEED AND PASS NELMAPIUS, PROCEED TO GATEWAY INDUSTRIAL PARK, OFFLOAD AND LOAD, PROCEED STRAIGHT AND ENTER IRENE RAILWAY STATION TAXI RANK.

7.1.1.8. IRENE RAILWAY STATION TAXI RANK (Origin), HIGHVELD /TEKNOPARK (Destination) -GPTSH(CETA)0807(1000KT1001UF00055093)FROM IRENE RAILWAY STATION TAXI RANK, LOAD, TURN LEFT INTO M18, TURN RIGHT INTO NELMAPIUS DRIVE, TURN RIHGT INTO JIHN VORSTER DRIVE, OFFLOAD AND LOAD, TURN LEFT INTO OAK AVENUE, OFFLOAD AND LOAD, PROCEED TO 91 OAK AVENUE, OFFLOAD AND LOAD, RETURN BACK WITH OAK AVENUE, TURN LEFT INTO WITCH HEZEL AVENUE, OFFLOAD AND LOAD, PROCEED TO ECO SHOPPING COMPLEX, OFFLOAD AND LOAD.

RETURN WITH THE SAME ROUTE BACK TO IRENE RAILWAY STATION TAXI RANK.

7.1.1.9. CENTURION CBD MAIN TAXI RANK (Origin), OLIVENHOUTBOSCH TAXI RANK (Destination) -GPTSH(CETA)0806.A1(1001U91001QK00055092)ALTERNATIVE A1: FROM CENTURION CBD MAIN TAXI RANK, LOAD, TURN LEFT INTO SOUTH EAST STREET, TURN LEFT INTO HENDRICK VERWOED DRIVE, OFFLOAD AND LOAD, PROCEED AND TURN RIGHT INTO WILLEM BOTHA STREET, OFFLOAD AND LOAD, PROCEED TURN LEFT INTO RUIMTE AND ROOIHUSKRAAL, OFFLOAD AND LOAD, PROCEED AND TURN LEFT INTO R55_OFFLOAD AN LOAD, PROCEED TO OLIVENHOUTBOSCH EXT. 12 & 13, OFFLOAD AND LOAD, PROCEED AND ENTER OLIVENHOUTBOSCH TAXI RANK, OFFLOAD AND LOAD.

RETURN BACK TO OLIVENHOUTBOSCH TAXI RANK WITH THE SAME ROUTE.

- 7.1.1.1 MARABASTAD/ BELLE OMBRE MAIN TAXI RANK (Origin), PIERRE VAN RYN SHOPPING CENTRE TAXI RANK (Destination) - GPTSH (CETA)0802(1001UA1001UB00055076)FROM MARABASTAD/ BELLE OMBRE, LOAD, TURN LEFT INTO BOOM STREET, TURN LEFT INTO POTGIETER STREET, PROCEED AND TURN RIGHT INTO BELLE OMBRE TAXI RANK, OFFLOAD AND LOAD, TURN LEFT INTO BOOM STREET, PROCEED AND TURN RIGHT INTO BLOED STREET RETAIL PARK TAXI RANK, OFFLOAD AND LOAD. RETURN BACK TO BLOED STREET, TURN LEFT INTO ANDRIES STREET, LOAD, PROCEED WITH ANDRIES STREET, TURN RIGHT INTO MINAAR, PROCEED AND TURN LEFT INTO PAUL KRUGER STREET, PROCEED TO SCHIEDING STREET, PROCED TO ANDRIES STREET, PROCEED TO NELSON MANDELA DRIVE/R21, PROCEED TO MONUMENT PARK, OFFLOAD AND LOAD, TURN LEFT INTO HANS STRIJDOM DRIVE, PROCEED AND TURN RIGHT INTO KIRRIE KLAPPER STREET, OFFLOAD AND LOAD, PROCEED TO PIERRE VAN RYNEVELDT SHOPPING CENTRE,OFFLOAD AND LOAD, PROCEED TO NELMAPIUS DRIVE AND BACK WITH RYNEVELD STREET, TURN RIGHT INTO DAN PIENAAR, OFFLOAD AND LOAD, AND TURN LEFT INTO KIRKNEST AND RETURN BACK TO MARABASTAD/ BELLE OMBRE TAXI RANK.
- 7.1.1.1 CENTURION CBD MAIN TAXI RANK (Origin), PRETORIA BLOED STREET RETAIL PARK MAIN TAXI RANK (Destination) - GPTSH(CETA)0801(1001U91001MX00055073)FROM CENTURION CBD MAIN TAXI RANK, LOAD. TURN LEFT INTO SOUTH STREET, PROCEED AND TURN RIGHT INTO GEHARD STREET, OFFLOAD AND LAOD PROCEED AND TUN LEFT INTO JEAN AVENUE, OFFLOAD AND LAOD, PROCEED AND TURN RIGHT INTO RABIE STREET, OFFLOAD AND LAOD, PROCEED TO CANTONMENT, OFFLOAD AND LOAD, PROCEED AND TURN NLEFT INTO BOTHA AVENUE, OFFLOAD AND LAOD, PROCEED WITH M18 TO PRETORIA, OFFLOAD AND LOAD, PROCEED TO RAILWAY STREET, PROCEED AND TURN LEFT INTO SCHEIDING STREET, OFFLOAD AND LOAD, PROCEEDANND TUR NRIGHT INTO BOSMAN STREET, OFFFLOAD AND LOAD, PROCEED AND TURN LEFT INTO BLOED STREET, OFFLPOAD AND LOAD, PROCEEDAND TURN RIGHT INTO POTGIETER STREET OFFLOAD AND LAOD, TURN LEFT INTO BELLE OMBRE STATION, OFFLOAD, TURN LEFT INTO BOOM STREET TURN LDFT INTO POTGIETER STREET, PROCEEDAND TURN RIGHT INTO BELLE OMBRE TAXI RANK, OFFLOAD AND LOAD, TURN LEFT INTO BOOM STREET, PROCEED AND TURN RIGHT INTO BLOED STREET RETAIL PARK TAXI RANK, OFFLOAD AND LOAD. RETURN BACK TO BLOED STREET, TURN LEFT INTO ANDRIES STREET, LOAD, PROCEED WITH ANDRIES STREET, TURN RIGHT INTO MINAAR, PROCEED AND TURN LEFT INTO PAUL KRUGER STREET, PROCEED TO SCHIEDING STREET, LOAD, PROCEED BACK TO CENTURION CBD MAIN TAXI RANK WITH THE SAME ROUTE. ROUTE A WITHIN THE MUNICIPALITY BOUNDARIES OF CENTURION.

1) AOGPGP0114786 2) JJ Skosana 7503045972086

4) LGPGP0166131 Amendment of Route

- 3) 971 MOUNTAIN VIEW, KWAMHLANGA, MPUMALANGA, 1022 Pretoria Plaza Taxi Association
 5) 1 x 15 (Seating)
- Gazette Number: GPGTSHW 651 (15 Apr 2014)

6)

7.1.) Proposed List of Routes

- 7.1.1.) Minibus taxi-type service
- 7.1.1.1. EASTLYN PLAZA MAIN TAXI RANK (Origin), Matshiding (Dr J S Moroka Rural) (Destination) -GPTSH(PPTA)2808.INP(1001TZ8200UO10181632)FROM EASTLY PLAZA MAIN TAXI RANK, LOAD, TURN RIGHT INTO MALGAS STREET, TURN LEFT INTO BAVIANS ROAD, PROCEED STRAIGHT INTO MOLOTO ROAD (R573), PROCEED AND PASS KWA-MHLANGA, PROCEED AND PASS KWAGAFONTEIN, PROCEED AND TURN LEFT INTO KLIPLAATDRIFT ROAD, PROCEED AND TURN RIGHT MATSHIDING MAIN TAXI RANK. OFFLOAD AND LOAD.

RETURN ROUTE: FROM MATSHIDING AMIN TAXI RANK, LOAD, TURN LEFT INTO KLIPLAATDRIFT ROAD, PROCEED AND TURN RIGHT INTO R573 (MOLOTO ROAD), PROCEED AND TURN LEFT INTO CULLINAN ROAD, PROCEED AND TURN RIGHT INTO HANS STRYDOM ROAD, PROCEED AND TURN RIGHT INTO TSAMAYA ROAD, PROCEED TO DENNEBOOM STATION MAIN TAXI RANK, OFFLOAD ONLY, PROCEED STRAIGHT INTO STORMVOEL ROAD, PROCEED AND TURN LEFT INTO C.R SWART ROAD (M22), TURN RIGHT INTO SOUTPANSBERG ROAD, PROCEED STRAIGHT INTO DOCTOR SAVAGE ROAD, TURN RIGHT INTO BLOED STREET, PROCEED AND TURN RIGHT TO JERUSALEM STREET INFORMAL TAXI RANK, OFFLOAD ONLY, PROCEED AND TURN RIGHT INTO BOOM STREET, PROCEED AND TURN LEFT INTO DOCTOR SAVAGE, PROCEED AND TURN RIGHT INTO SOUTPANSBERG ROAD, PROCEED AND TURN LEFT INTO C.R SWART ROAD, PROCEED AND TURN RIGHT INTO STORMVOEL ROAD, PROCEED AND TURN LEFT INTO BAVIANS ROAD, PROCEED AND TURN RIGHT INTO STORMVOEL ROAD, PROCEED AND TURN LEFT INTO BAVIANS ROAD, PROCEED AND TURN MALGAS STREET, PROCEED AND TURN LEFT INTO EASTLYN MAIN TAXI RANK, OFFLOAD AND LOAD.

- 7.1.1.2. EASTLYN PLAZA MAIN TAXI RANK (Origin), MAHUBE\EXT10\EXT17 TEMPORARY ALLOCATED TAXI RANK (Destination) - GPTSH(PPTA)2809.INP(1001TZ1001PK00181631)FROM EASTLYN PLAZA MAIN TAXI RANK, LOAD, TURN RIGHT INTO MALGAS STREET, TURN LEFT INTO BAVIANS ROAD, PROCEED STRAIGHT TO MAHUBE TAXI RANK
- 7.1.1.3. EASTLYN PLAZA MAIN TAXI RANK (Origin), Nell Mapius (Pretoria) (Destination) -GPTSH(PPTA)2810.INP(1001TZ1205RM00181630)FROM EASTLYN PLAZA MAIN TAXI RANK, LOAD, TURN RIGHT INTO MALGAS STREET, TURN RIHGT TO KODOSPROORT TURN LEFT INTO CHURCH STREET AND PROCEED STRAIHGT TO NELLMAPHIUS, RETURN ROUTE: JOIN KOLLONADE ZAMBEZI ROAD, TURN LEFT INTO JAN COETZIE STREET, TURN LEFT INTO STOROMVOEL STREET, TURN RIHGT INTO DAKOR STREET, PROCEED STAIHGT INTO CHURCH STREET, PROCEED TO EAST LYNN TAXI RANK OFF-LOAD AND LOAD
- 7.1.1.4. EASTLYN PLAZA MAIN TAXI RANK (Origin), HAMMANSKRAAL/KOPANONG SHOPPING COMPLEX MAIN TAXI RANK (Destination) - GPTSH(PPTA)2812.INPFROM(1001TZ1001O400181628)EASTLYN PLAZA MAIN TAXI RANK, LOAD, TURN RIGHT INTO MALGAS STREET, TURN LEFT INTO BAVIANWEG R513, PROCEED AND TURN LEFT INTO ZAMBEZI ROAD,, TURN RIGHT INTO LAVENDER ROAD, PROCEED INTO R101, PROCEED TO BON ACCORD OFFLOAD AND LOAD, PROCEED TO PYAMID OFFLOAD AND LOAD, PROCEED TO VASFONTEIN OFFLOAD AND LOAD, TURN RIGHT INTO RENBRO SHOPPING COMPLEX HAMMANSKRAAL. RETURN BACK THE SAME ROUTE. JOIN VENTURE WITH HATO.
- 7.1.1.5. EASTLYN PLAZA MAIN TAXI RANK (Origin), Polokwane Indian Centre Taxi rank (Destination) -GPTSH(PPTA)2811.INP(1001TZ50023G10181627)FROM EASTLYN PLAZA MAIN TAXI RANK, LOAD, TURN RIGHT INTO MALGAS STREET, TURN RIHGT TO KODOSPROORT TURN RIHGT INTO STORMVOEL TURN RIGHT INTO BAVIAANSPOORT, JOIN N1 NORTH, PROCEED STRAGHT TO NABOOMSPRUIT OFFLOAD AND PROCEED STRAIGHT WITH R101 OR BACK TO N1 AND PROCEED TO MOKOPANE OFFLOAD, PROCEED TO GROBLERSDAL OFFLOD, PROCEED TO PEITERSBURG PICK AND PAY TAXI RANK OFFLOAD AND LOAD, RETURN BACK THE SAME ROUTE.
- 7.1.1.6. EASTLYN PLAZA MAIN TAXI RANK (Origin), Monsterloos (Greater Groblersdal Rural) (Destination) -GPTSH(PPTA)2807.INP(1001TZ520B5S10181626)FROM EASTLYN PLAZA MAIN TAXI RANK, LOAD, TURN RIGHT INTO MALGAS STREET, TURN LEFT INTO BAVIANS ROAD, PROCEED STRAIGHT INTO MOLOTO ROAD (R573), PROCEED AND DROP OFF KWA-MHLANGA, PROCEED AND DROP OFF KWAGAFONTEIN, PROCEED AND TURN RIGHT INTO PHILADELPHIA HOSPITAL ROAD, PROCEED AND DROP OFF DENILTON, PROCEED AND TURN RIGHT INTO PHILADELPHIA HOSPITAL ROAD, PROCEED AND DROP OFF DENILTON, PROCEED AND TURN LEFT INTO R25, PROCEED AND TURN RIGHT INTO R33, TURN RIGHT INTO VAN RIEBEK STREET, TURN RIGHT INTO R11, TURN LEFT KLIP STREET, PROCEED AND TURN LEFT GLOBLERSDAL TAXI RANK, OFFLOAD ONLY, PROCEED AND TURN RIGHT INTO KLIP STREET, TURN RIGHT AND JOIN R33, PROCEED AND TURN LEFT INTO R579, PROCEED AND TURN RIGHT INTO MONSTERLOOS TAXI RANK DROP OFF, PROCEED AND JOIN STRAIHGT TO JANE FURSE DROP OFF, RETURN BACK THE SAME ROUTE. ALNATIVELY

FROM EAST LYNNE TAXI RANK TO WALLMANSDAL PROCESSED MOLOTO ROAD, TURN LEFT BUFFOL DRIF ROAD PROCESSED STRAIGHT TO WALLMANSDAL TAXI RANK DROP OFF AND LOAD

FROM WALLMANSDAL TAXI RANK TO HAMMASKRAAL TAXI RANK DROP OFF AND LOAD FROM WALLMANSDAL TO KWAMHLANGA DROP OFF AND LOAD FROM DOORNPORT TAXI RANK LOAD TO TOWN PROCEED PAUL KRUGER STREET, TURN LEFT VERMELEEN STREET, DROP OFF AND LOAD PROCEED STRAIGHT TURN LEFT TO DU TOIT STREET DROP OFF AND LOAD, TURN LEFT TO PROES STREET PROCEED STRAIGHT, TURN RIGHT AT PAUL KRUGER BACK TO SORNOVILLE

7.1.1.7. EASTLYN PLAZA MAIN TAXI RANK (Origin), Koedoespoort (Cresswell & Moreleta) (Destination) -GPTSH(PPTA)2806(1001TZ1000MJ00054798)FROM EASTLYN PLAZA MAIN TAXI RANK, LOAD, TURN RIGHT INTO DARLING STREET, PROCEED PASS STORMVOEL ROAD AND ENTER KOEDUSPOORT ROAD, PROCEED STRAIGHT INTO KOEDUSPOORT STATION TAXI RANK. DROP OFF AND LOAD.

RETURN USING SAME ROUTE

- 7.1.1.8. EASTLYN PLAZA MAIN TAXI RANK (Origin), WONDERBOOM STATION MAIN TAXI RANK (Destination) -GPTSH(PPTA)2805(1001TZ1001U300054797)FROM EASTLYN PLAZA MAIN TAXI RANK, LOAD, TURN RIGHT INTO DARLING STREET, TURN LEFT INTO BABIANSPOORT ROAD, TURN LEFT INTO ZAMBEZI STREET, TURN LEFT INTO VIS VANGER STREET, TURN RIGHT INTO BESEM BESIE STREET, TURN RIGHT INTO BRAAM PRETORIUS STREET, TURN LEFT INTO LAVENDER STREET, TURN RIGHT INTO PAUL KRUGER STREET, PROCEED AND TURN RIGHT INTO WONDERBOOM STATION MAIN TAXI RANK, DROP OFF AND LOAD.RETURN USING THE SAME ROUTE.
- 7.1.1.9. EASTLYN PLAZA MAIN TAXI RANK (Origin), DOORMPORT MAIN TAXI RANK (Destination) -GPTSH(PPTA)2804(1001TZ1001U200054796)FROM EASTLYN PLAZA MAIN TAXI RANK, LOAD, TURN RIGHT INTO DARLING STREET, TURN LEFT INTO BABIANSPOORT ROAD, PROCEED AND TURN LEFT INTO ZAMBEZI ROAD, TURN LEFT INTO LAVENDER ROAD, TURN RIGHT INTO R101 ROAD, TURN RIGHT INTO AIRPORT ROAD, PROCEED AND TURN RIGHT INTO DORMPOORT MAIN TAXI RANK, DROP OFF AND LOAD,

RETURN ROUTE:

FROM DOORMPORT MAIN TAXI RANK, LOAD, TURN RIGHT INTO AIRPORT ROAD, TURN RIGHT INTO DOCTOR SWANNEPOEL, TURN LEFT INTO AMANDER STREET, PROCEED AND TURN LEFT INTO TSAMA STREET, TURN RIGHT INTO VISVANGER STREET, TURN LEFT INTO AMBEZI STREET, TURN RIGHT INTO BABIANSPOORT ROAD, TURN RIGHT INTO DARLING STREET, PROCEED AND TURN RIGHT INTO EASTLYN PLAZA MAIN TAXI RANK. DROP OFF AND LOAD.

7.1.1.1 WONDERBOOM STATION MAIN TAXI RANK (Origin), WAVERLY 18 AVENUE INFORMAL TAXI RANK (Destination) -GPTSH(PPTA)2803(1001U31001U100054795)FROM WONDERBOOM STATION TAXI RANK, LOAD, TURN RIGHT INTO PAUL KRUGER STREET, OFFLOAD, TURN LEFT INTO LOUS TRIDCHARD STREET,OFFLOAD, PROCEED AND TURN LEFT INTO VOORTREKKER ROAD, OFFLOAD, TURN RIGHT INTO MEYER STREET, OFFLOAD, PROCEED AND TURN RIGHT INTO 18 AVENUE, OFFLOAD, DROP OFF AND LOAD.

RETURN BACK USING SAME ROUTE

- 7.1.1.1 EASTLYN PLAZA MAIN TAXI RANK (Origin), KAMEELDRIFT WALMAN CROSS TEMPORARY ALLOCATED TAXI RANK (Destination) - GPTSH(PPTA)2802(1001TZ1001U000054794)FROM EASTLYN PLAZA MAIN TAXI RANK, LOAD, TURN RIGHT INTO DARLING STREET, TURN LEFT INTO BABIANSPOORT ROAD, PROCEED PASS ZAMBEZI ROAD, PROCEED INTO MOLOTO ROAD, PROCEED TO ROODE PLAT DAM, PROCEED TO WALMAN CROSS TEMPORARY ALLOCATED TAXI RANK (INFORMAL), DROP OFF AND LOAD. RETURN USING SAME ROUTE
- 7.1.1.1 EASTLYN PLAZA MAIN TAXI RANK (Origin), EASTLYN PLAZA MAIN TAXI RANK (Destination) -GPTSH(PPTA)2801.A1(1001TZ1001TZ00054793)FROM EASTLYN PLAZA MAIN TAXI RANK, LOAD, TURN RIGHT INTO DARLING STREET, TURN LEFT INTO BABIANSPOORT ROAD, PROCEED AND TURN RIGHT INTO ZAMBEZI ROAD, PROCEED TO BABIANSPOORT PRISON, DROP OFF AND LOAD, TURN RIGHT INTO KAMEELFONTEIN ROAD, PROCEED AND TURN LEFT INTO MOLOTO ROAD, PROCEED AND PASS ZAMBEZI, PROCEED INTO BABIANSPOORT ROAD, PROCEED STRAIGHT AND ENTER EASTLYN PLAZA MAIN TAXI RANK. DROP OFF AND LOAD (*ROUND ROUTE)
- 7.1.1.1 EASTLYN PLAZA MAIN TAXI RANK (Origin), WONDERBOOM STATION MAIN TAXI RANK (Destination) -GPTSH(PPTA)2801(1001TZ1001U300054792)FROM EASTLYN PLAZA MAIN TAXI RANK, LOAD, TURN RIGHT INTO MALGAS STREET, TURN LEFT INTO BABIANSPOORT ROAD, PROCEED AND TURN LEFT INTO MOLOTO ROAD,PROCEED AND JOIN ZAMBEZI ROAD, TURN LEFT INTO LAVENDER ROAD, PROCEED AND TURN RIGHT INTO PAUL KRUGER, PROCEED TO WONDERBOOM MAIN TAXI RANK. DROP OFF AND LOAD.

DROP OFF AND LOAD ALL ALONG THE ROUTE: RETURN BACK USING SAME ROUTE.

- 7.2.) Current List of Routes
- 7.2.1.) Minibus taxi-type service
- 7.2.1.1. EASTLYN PLAZA MAIN TAXI RANK (Origin), WONDERBOOM STATION MAIN TAXI RANK (Destination) -GPTSH(PPTA)2801(1001TZ1001U300054792)FROM EASTLYN PLAZA MAIN TAXI RANK, LOAD, TURN RIGHT INTO MALGAS STREET, TURN LEFT INTO BABIANSPOORT ROAD, PROCEED AND TURN LEFT INTO MOLOTO ROAD,PROCEED AND JOIN ZAMBEZI ROAD, TURN LEFT INTO LAVENDER ROAD, PROCEED AND TURN RIGHT INTO PAUL KRUGER, PROCEED TO WONDERBOOM MAIN TAXI RANK. DROP OFF AND LOAD.

DROP OFF AND LOAD ALL ALONG THE ROUTE: RETURN BACK USING SAME ROUTE.

- 7.2.1.2. EASTLYN PLAZA MAIN TAXI RANK (Origin), EASTLYN PLAZA MAIN TAXI RANK (Destination) -GPTSH(PPTA)2801.A1(1001TZ1001TZ00054793)FROM EASTLYN PLAZA MAIN TAXI RANK, LOAD, TURN RIGHT INTO DARLING STREET, TURN LEFT INTO BABIANSPOORT ROAD, PROCEED AND TURN RIGHT INTO ZAMBEZI ROAD, PROCEED TO BABIANSPOORT PRISON, DROP OFF AND LOAD, TURN RIGHT INTO KAMEELFONTEIN ROAD, PROCEED AND TURN LEFT INTO MOLOTO ROAD, PROCEED AND PASS ZAMBEZI, PROCEED INTO BABIANSPOORT ROAD, PROCEED STRAIGHT AND ENTER EASTLYN PLAZA MAIN TAXI RANK. DROP OFF AND LOAD (*ROUND ROUTE)
- 7.2.1.3. EASTLYN PLAZA MAIN TAXI RANK (Origin), KAMEELDRIFT WALMAN CROSS TEMPORARY ALLOCATED TAXI RANK (Destination) - GPTSH(PPTA)2802(1001TZ1001U000054794)FROM EASTLYN PLAZA MAIN TAXI RANK, LOAD, TURN RIGHT INTO DARLING STREET, TURN LEFT INTO BABIANSPOORT ROAD, PROCEED PASS ZAMBEZI ROAD, PROCEED INTO MOLOTO ROAD, PROCEED TO ROODE PLAT DAM, PROCEED TO WALMAN CROSS TEMPORARY ALLOCATED TAXI RANK (INFORMAL), DROP OFF AND LOAD. RETURN USING SAME ROUTE
- 7.2.1.4. WONDERBOOM STATION MAIN TAXI RANK (Origin), WAVERLY 18 AVENUE INFORMAL TAXI RANK (Destination) -GPTSH(PPTA)2803(1001U31001U100054795)FROM WONDERBOOM STATION TAXI RANK, LOAD, TURN RIGHT INTO PAUL KRUGER STREET, OFFLOAD, TURN LEFT INTO LOUS TRIDCHARD STREET, OFFLOAD, PROCEED AND TURN LEFT INTO VOORTREKKER ROAD, OFFLOAD, TURN RIGHT INTO MEYER STREET, OFFLOAD, PROCEED AND TURN RIGHT INTO 18 AVENUE, OFFLOAD, DROP OFF AND LOAD.

RETURN BACK USING SAME ROUTE

7.2.1.5. EASTLYN PLAZA MAIN TAXI RANK (Origin), DOORMPORT MAIN TAXI RANK (Destination) -GPTSH(PPTA)2804(1001TZ1001U200054796)FROM EASTLYN PLAZA MAIN TAXI RANK, LOAD, TURN RIGHT INTO DARLING STREET, TURN LEFT INTO BABIANSPOORT ROAD, PROCEED AND TURN LEFT INTO ZAMBEZI ROAD, TURN LEFT INTO LAVENDER ROAD, TURN RIGHT INTO R101 ROAD, TURN RIGHT INTO AIRPORT ROAD, PROCEED AND TURN RIGHT INTO DORMPOORT MAIN TAXI RANK, DROP OFF AND LOAD,

RETURN ROUTE:

FROM DOORMPORT MAIN TAXI RANK, LOAD, TURN RIGHT INTO AIRPORT ROAD, TURN RIGHT INTO DOCTOR SWANNEPOEL, TURN LEFT INTO AMANDER STREET, PROCEED AND TURN LEFT INTO TSAMA STREET, TURN RIGHT INTO VISVANGER STREET, TURN LEFT INTO AMBEZI STREET, TURN RIGHT INTO BABIANSPOORT ROAD, TURN RIGHT INTO DARLING STREET, PROCEED AND TURN RIGHT INTO EASTLYN PLAZA MAIN TAXI RANK. DROP OFF AND LOAD.

- 7.2.1.6. EASTLYN PLAZA MAIN TAXI RANK (Origin), WONDERBOOM STATION MAIN TAXI RANK (Destination) -GPTSH(PPTA)2805(1001TZ1001U300054797)FROM EASTLYN PLAZA MAIN TAXI RANK, LOAD, TURN RIGHT INTO DARLING STREET, TURN LEFT INTO BABIANSPOORT ROAD, TURN LEFT INTO ZAMBEZI STREET, TURN LEFT INTO VIS VANGER STREET, TURN RIGHT INTO BESEM BESIE STREET, TURN RIGHT INTO BRAAM PRETORIUS STREET, TURN LEFT INTO LAVENDER STREET, TURN RIGHT INTO PAUL KRUGER STREET, PROCEED AND TURN RIGHT INTO WONDERBOOM STATION MAIN TAXI RANK, DROP OFF AND LOAD.RETURN USING THE SAME ROUTE.
- 7.2.1.7. EASTLYN PLAZA MAIN TAXI RANK (Origin), Koedoespoort (Cresswell & Moreleta) (Destination) -

GPTSH(PPTA)2806(1001TZ1000MJ00054798)FROM EASTLYN PLAZA MAIN TAXI RANK, LOAD, TURN RIGHT INTO DARLING STREET, PROCEED PASS STORMVOEL ROAD AND ENTER KOEDUSPOORT ROAD, PROCEED STRAIGHT INTO KOEDUSPOORT STATION TAXI RANK. DROP OFF AND LOAD.

RETURN USING SAME ROUTE

3) 971 MOUNTAIN VIEW, KWAMHLANGA,

Gazette Number: GPGTSHW 651 (15 Apr 2014)

5) 1 x 15 (Seating)

MPUMALANGA, 1022 Pretoria Plaza Taxi Association

- 1) AOGPGP0114786 2) JJ Skosana 7503045972086 6
- 4) LGPGP0166477 Amendment of Route
- 6)
- 7.1.) Proposed List of Routes
- 7.1.1.) Minibus taxi-type service
- 7.1.1.1. EASTLYN PLAZA MAIN TAXI RANK (Origin), WONDERBOOM STATION MAIN TAXI RANK (Destination) -GPTSH(PPTA)2801(1001TZ1001U300054792)FROM EASTLYN PLAZA MAIN TAXI RANK, LOAD, TURN RIGHT INTO MALGAS STREET, TURN LEFT INTO BABIANSPOORT ROAD, PROCEED AND TURN LEFT INTO MOLOTO ROAD,PROCEED AND JOIN ZAMBEZI ROAD, TURN LEFT INTO LAVENDER ROAD, PROCEED AND TURN RIGHT INTO PAUL KRUGER, PROCEED TO WONDERBOOM MAIN TAXI RANK. DROP OFF AND LOAD.

DROP OFF AND LOAD ALL ALONG THE ROUTE: RETURN BACK USING SAME ROUTE.

- 7.1.1.2. EASTLYN PLAZA MAIN TAXI RANK (Origin), EASTLYN PLAZA MAIN TAXI RANK (Destination) -GPTSH(PPTA)2801.A1(1001TZ1001TZ00054793)FROM EASTLYN PLAZA MAIN TAXI RANK, LOAD, TURN RIGHT INTO DARLING STREET, TURN LEFT INTO BABIANSPOORT ROAD, PROCEED AND TURN RIGHT INTO ZAMBEZI ROAD, PROCEED TO BABIANSPOORT PRISON, DROP OFF AND LOAD, TURN RIGHT INTO KAMEELFONTEIN ROAD, PROCEED AND TURN LEFT INTO MOLOTO ROAD, PROCEED AND PASS ZAMBEZI, PROCEED INTO BABIANSPOORT ROAD, PROCEED STRAIGHT AND ENTER EASTLYN PLAZA MAIN TAXI RANK. DROP OFF AND LOAD (*ROUND ROUTE)
- 7.1.1.3. EASTLYN PLAZA MAIN TAXI RANK (Origin), KAMEELDRIFT WALMAN CROSS TEMPORARY ALLOCATED TAXI RANK (Destination) - GPTSH(PPTA)2802(1001TZ1001U000054794)FROM EASTLYN PLAZA MAIN TAXI RANK, LOAD, TURN RIGHT INTO DARLING STREET, TURN LEFT INTO BABIANSPOORT ROAD, PROCEED PASS ZAMBEZI ROAD, PROCEED INTO MOLOTO ROAD, PROCEED TO ROODE PLAT DAM, PROCEED TO WALMAN CROSS TEMPORARY ALLOCATED TAXI RANK (INFORMAL), DROP OFF AND LOAD. RETURN USING SAME ROUTE
- 7.1.1.4. WONDERBOOM STATION MAIN TAXI RANK (Origin), WAVERLY 18 AVENUE INFORMAL TAXI RANK (Destination) -GPTSH(PPTA)2803(1001U31001U100054795)FROM WONDERBOOM STATION TAXI RANK, LOAD, TURN RIGHT INTO PAUL KRUGER STREET, OFFLOAD, TURN LEFT INTO LOUS TRIDCHARD STREET,OFFLOAD, PROCEED AND TURN LEFT INTO VOORTREKKER ROAD, OFFLOAD, TURN RIGHT INTO MEYER STREET, OFFLOAD, PROCEED AND TURN RIGHT INTO 18 AVENUE, OFFLOAD, DROP OFF AND LOAD.

RETURN BACK USING SAME ROUTE

7.1.1.5. EASTLYN PLAZA MAIN TAXI RANK (Origin), DOORMPORT MAIN TAXI RANK (Destination) -GPTSH(PPTA)2804(1001TZ1001U200054796)FROM EASTLYN PLAZA MAIN TAXI RANK, LOAD, TURN RIGHT INTO DARLING STREET, TURN LEFT INTO BABIANSPOORT ROAD, PROCEED AND TURN LEFT INTO ZAMBEZI ROAD, TURN LEFT INTO LAVENDER ROAD, TURN RIGHT INTO R101 ROAD, TURN RIGHT INTO AIRPORT ROAD, PROCEED AND TURN RIGHT INTO DORMPOORT MAIN TAXI RANK, DROP OFF AND LOAD,

RETURN ROUTE:

FROM DOORMPORT MAIN TAXI RANK, LOAD, TURN RIGHT INTO AIRPORT ROAD, TURN RIGHT INTO DOCTOR SWANNEPOEL, TURN LEFT INTO AMANDER STREET, PROCEED AND TURN LEFT INTO TSAMA STREET, TURN RIGHT INTO VISVANGER STREET, TURN LEFT INTO AMBEZI STREET, TURN RIGHT INTO BABIANSPOORT ROAD, TURN RIGHT INTO DARLING STREET, PROCEED AND TURN RIGHT INTO EASTLYN PLAZA MAIN TAXI RANK. DROP OFF AND LOAD.

- 7.1.1.6. EASTLYN PLAZA MAIN TAXI RANK (Origin), WONDERBOOM STATION MAIN TAXI RANK (Destination) -GPTSH(PPTA)2805(1001TZ1001U300054797)FROM EASTLYN PLAZA MAIN TAXI RANK, LOAD, TURN RIGHT INTO DARLING STREET, TURN LEFT INTO BABIANSPOORT ROAD, TURN LEFT INTO ZAMBEZI STREET, TURN LEFT INTO VIS VANGER STREET, TURN RIGHT INTO BESEM BESIE STREET, TURN RIGHT INTO BRAAM PRETORIUS STREET, TURN LEFT INTO LAVENDER STREET, TURN RIGHT INTO PAUL KRUGER STREET, PROCEED AND TURN RIGHT INTO WONDERBOOM STATION MAIN TAXI RANK, DROP OFF AND LOAD.RETURN USING THE SAME ROUTE.
- 7.1.1.7. EASTLYN PLAZA MAIN TAXI RANK (Origin), Koedoespoort (Cresswell & Moreleta) (Destination) -GPTSH(PPTA)2806(1001TZ1000MJ00054798)FROM EASTLYN PLAZA MAIN TAXI RANK, LOAD, TURN RIGHT INTO 1

DARLING STREET, PROCEED PASS STORMVOEL ROAD AND ENTER KOEDUSPOORT ROAD, PROCEED STRAIGHT INTO KOEDUSPOORT STATION TAXI RANK. DROP OFF AND LOAD.

RETURN USING SAME ROUTE

7.1.1.8. EASTLYN PLAZA MAIN TAXI RANK (Origin), Matshiding (Dr J S Moroka Rural) (Destination) -GPTSH(PPTA)2808.INP(1001TZ8200UO10181632)FROM EASTLY PLAZA MAIN TAXI RANK, LOAD, TURN RIGHT INTO MALGAS STREET, TURN LEFT INTO BAVIANS ROAD, PROCEED STRAIGHT INTO MOLOTO ROAD (R573), PROCEED AND PASS KWA-MHLANGA, PROCEED AND PASS KWAGAFONTEIN, PROCEED AND TURN LEFT INTO KLIPLAATDRIFT ROAD, PROCEED AND TURN RIGHT MATSHIDING MAIN TAXI RANK. OFFLOAD AND LOAD.

RETURN ROUTE:

FROM MATSHIDING AMIN TAXI RANK, LOAD, TURN LEFT INTO KLIPLAATDRIFT ROAD, PROCEED AND TURN RIGHT INTO R573 (MOLOTO ROAD), PROCEED AND TURN LEFT INTO CULLINAN ROAD, PROCEED AND TURN RIGHT INTO HANS STRYDOM ROAD, PROCEED AND TURN RIGHT INTO TSAMAYA ROAD, PROCEED TO DENNEBOOM STATION MAIN TAXI RANK, OFFLOAD ONLY, PROCEED STRAIGHT INTO STORMVOEL ROAD, PROCEED AND TURN LEFT INTO C.R SWART ROAD (M22), TURN RIGHT INTO SOUTPANSBERG ROAD, PROCEED STRAIGHT INTO DOCTOR SAVAGE ROAD, TURN RIGHT INTO BLOED STREET, PROCEED AND TURN RIGHT TO JERUSALEM STREET INFORMAL TAXI RANK, OFFLOAD ONLY, PROCEED AND TURN RIGHT INTO BOOM STREET, PROCEED AND TURN LEFT INTO DOCTOR SAVAGE, PROCEED AND TURN RIGHT INTO SOUTPANSBERG ROAD, PROCEED AND TURN LEFT INTO C.R SWART ROAD, PROCEED AND TURN RIGHT INTO STORMVOEL ROAD, PROCEED AND TURN LEFT INTO BAVIANS ROAD, PROCEED AND TURN RIGHT INTO STORMVOEL ROAD, PROCEED AND TURN LEFT INTO BAVIANS ROAD, PROCEED AND TURN MALGAS STREET, PROCEED AND TURN LEFT INTO BAXIANS, OFFLOAD AND LOAD.

- 7.1.1.9. EASTLYN PLAZA MAIN TAXI RANK (Origin), MAHUBE\EXT10\EXT17 TEMPORARY ALLOCATED TAXI RANK (Destination) - GPTSH(PPTA)2809.INP(1001TZ1001PK00181631)FROM EASTLYN PLAZA MAIN TAXI RANK, LOAD, TURN RIGHT INTO MALGAS STREET, TURN LEFT INTO BAVIANS ROAD, PROCEED STRAIGHT TO MAHUBE TAXI RANK
- 7.1.1.1 EASTLYN PLAZA MAIN TAXI RANK (Origin), Nell Mapius (Pretoria) (Destination) -GPTSH(PPTA)2810.INP(1001TZ1205RM00181630)FROM EASTLYN PLAZA MAIN TAXI RANK, LOAD, TURN RIGHT INTO MALGAS STREET, TURN RIHGT TO KODOSPROORT TURN LEFT INTO CHURCH STREET AND PROCEED STRAIHGT TO NELLMAPHIUS, RETURN ROUTE: JOIN KOLLONADE ZAMBEZI ROAD, TURN LEFT INTO JAN COETZIE STREET, TURN LEFT INTO STOROMVOEL STREET, TURN RIHGT INTO DAKOR STREET, PROCEED STAIHGT INTO CHURCH STREET, PROCEED TO EAST LYNN TAXI RANK OFF-LOAD AND LOAD
- 7.1.1.1 EASTLYN PLAZA MAIN TAXI RANK (Origin), HAMMANSKRAAL/KOPANONG SHOPPING COMPLEX MAIN TAXI RANK (Destination) - GPTSH(PPTA)2812.INPFROM(1001TZ1001O400181628)EASTLYN PLAZA MAIN TAXI RANK, LOAD, TURN RIGHT INTO MALGAS STREET, TURN LEFT INTO BAVIANWEG R513, PROCEED AND TURN LEFT INTO ZAMBEZI ROAD,, TURN RIGHT INTO LAVENDER ROAD, PROCEED INTO R101, PROCEED TO BON ACCORD OFFLOAD AND LOAD, PROCEED TO PYAMID OFFLOAD AND LOAD, PROCEED TO VASFONTEIN OFFLOAD AND LOAD, TURN RIGHT INTO RENBRO SHOPPING COMPLEX HAMMANSKRAAL. RETURN BACK THE SAME ROUTE. JOIN VENTURE WITH HATO.
- 7.1.1.1 EASTLYN PLAZA MAIN TAXI RANK (Origin), Polokwane Indian Centre Taxi rank (Destination) -GPTSH(PPTA)2811.INP(1001TZ50023G10181627)FROM EASTLYN PLAZA MAIN TAXI RANK, LOAD, TURN RIGHT INTO MALGAS STREET, TURN RIHGT TO KODOSPROORT TURN RIHGT INTO STORMVOEL TURN RIGHT INTO BAVIAANSPOORT, JOIN N1 NORTH, PROCEED STRAGHT TO NABOOMSPRUIT OFFLOAD AND PROCEED STRAIGHT WITH R101 OR BACK TO N1 AND PROCEED TO MOKOPANE OFFLOAD, PROCEED TO GROBLERSDAL OFFLOD, PROCEED TO PEITERSBURG PICK AND PAY TAXI RANK OFFLOAD AND LOAD, RETURN BACK THE SAME ROUTE.
- 7.1.1.1 EASTLYN PLAZA MAIN TAXI RANK (Origin), Monsterloos (Greater Groblersdal Rural) (Destination) -GPTSH(PPTA)2807.INP(1001TZ520B5S10181626)FROM EASTLYN PLAZA MAIN TAXI RANK, LOAD, TURN RIGHT INTO MALGAS STREET, TURN LEFT INTO BAVIANS ROAD, PROCEED STRAIGHT INTO MOLOTO ROAD (R573), PROCEED AND DROP OFF KWA-MHLANGA, PROCEED AND DROP OFF KWAGAFONTEIN, PROCEED AND TURN RIGHT INTO PHILADELPHIA HOSPITAL ROAD, PROCEED AND DROP OFF DENILTON, PROCEED AND TURN LEFT INTO R25, PROCEED AND TURN RIGHT INTO R33, TURN RIGHT INTO VAN RIEBEK STREET, TURN RIGHT INTO R11, TURN LEFT KLIP STREET, PROCEED AND TURN LEFT GLOBLERSDAL TAXI RANK, OFFLOAD ONLY, PROCEED AND TURN RIGHT INTO KLIP STREET, TURN RIGHT AND JOIN R33, PROCEED AND TURN LEFT INTO R579, PROCEED AND TURN RIGHT INTO MONSTERLOOS TAXI RANK DROP OFF, PROCEED AND JOIN STRAIHGT TO JANE FURSE DROP OFF, RETURN BACK THE SAME ROUTE. ALNATIVELY

FROM EAST LYNNE TAXI RANK TO WALLMANSDAL PROCESSED MOLOTO ROAD, TURN LEFT BUFFOL DRIF ROAD PROCESSED STRAIGHT TO WALLMANSDAL TAXI RANK DROP OFF AND LOAD FROM WALLMANSDAL TAXI RANK TO HAMMASKRAAL TAXI RANK DROP OFF AND LOAD FROM WALLMANSDAL TO KWAMHLANGA DROP OFF AND LOAD FROM DOORNPORT TAXI RANK LOAD TO TOWN PROCEED PAUL KRUGER STREET, TURN LEFT VERMELEEN STREET, DROP OFF AND LOAD PROCEED STRAIGHT TURN LEFT TO DU TOIT STREET DROP OFF AND LOAD, TURN LEFT TO PROES STREET PROCEED STRAIGHT, TURN RIGHT AT PAUL KRUGER BACK TO SORNOVILLE

- 7.2.) Current List of Routes
- 7.2.1.) Minibus taxi-type service
- 7.2.1.1. EASTLYN PLAZA MAIN TAXI RANK (Origin), WONDERBOOM STATION MAIN TAXI RANK (Destination) -GPTSH(PPTA)2801(1001TZ1001U300054792)FROM EASTLYN PLAZA MAIN TAXI RANK, LOAD, TURN RIGHT INTO MALGAS STREET, TURN LEFT INTO BABIANSPOORT ROAD, PROCEED AND TURN LEFT INTO MOLOTO ROAD,PROCEED AND JOIN ZAMBEZI ROAD, TURN LEFT INTO LAVENDER ROAD, PROCEED AND TURN RIGHT INTO PAUL KRUGER, PROCEED TO WONDERBOOM MAIN TAXI RANK. DROP OFF AND LOAD.

DROP OFF AND LOAD ALL ALONG THE ROUTE: RETURN BACK USING SAME ROUTE.

- 7.2.1.2. EASTLYN PLAZA MAIN TAXI RANK (Origin), EASTLYN PLAZA MAIN TAXI RANK (Destination) -GPTSH(PPTA)2801.A1(1001TZ1001TZ00054793)FROM EASTLYN PLAZA MAIN TAXI RANK, LOAD, TURN RIGHT INTO DARLING STREET, TURN LEFT INTO BABIANSPOORT ROAD, PROCEED AND TURN RIGHT INTO ZAMBEZI ROAD, PROCEED TO BABIANSPOORT PRISON, DROP OFF AND LOAD, TURN RIGHT INTO KAMEELFONTEIN ROAD, PROCEED AND TURN LEFT INTO MOLOTO ROAD, PROCEED AND PASS ZAMBEZI, PROCEED INTO BABIANSPOORT ROAD, PROCEED STRAIGHT AND ENTER EASTLYN PLAZA MAIN TAXI RANK. DROP OFF AND LOAD (*ROUND ROUTE)
- 7.2.1.3. EASTLYN PLAZA MAIN TAXI RANK (Origin), KAMEELDRIFT WALMAN CROSS TEMPORARY ALLOCATED TAXI RANK (Destination) - GPTSH(PPTA)2802(1001TZ1001U000054794)FROM EASTLYN PLAZA MAIN TAXI RANK, LOAD, TURN RIGHT INTO DARLING STREET, TURN LEFT INTO BABIANSPOORT ROAD, PROCEED PASS ZAMBEZI ROAD, PROCEED INTO MOLOTO ROAD, PROCEED TO ROODE PLAT DAM, PROCEED TO WALMAN CROSS TEMPORARY ALLOCATED TAXI RANK (INFORMAL), DROP OFF AND LOAD. RETURN USING SAME ROUTE
- 7.2.1.4. WONDERBOOM STATION MAIN TAXI RANK (Origin), WAVERLY 18 AVENUE INFORMAL TAXI RANK (Destination) -GPTSH(PPTA)2803(1001U31001U100054795)FROM WONDERBOOM STATION TAXI RANK, LOAD, TURN RIGHT INTO PAUL KRUGER STREET, OFFLOAD, TURN LEFT INTO LOUS TRIDCHARD STREET,OFFLOAD, PROCEED AND TURN LEFT INTO VOORTREKKER ROAD, OFFLOAD, TURN RIGHT INTO MEYER STREET, OFFLOAD, PROCEED AND TURN RIGHT INTO 18 AVENUE, OFFLOAD, DROP OFF AND LOAD.

RETURN BACK USING SAME ROUTE

7.2.1.5. EASTLYN PLAZA MAIN TAXI RANK (Origin), DOORMPORT MAIN TAXI RANK (Destination) -GPTSH(PPTA)2804(1001TZ1001U200054796)FROM EASTLYN PLAZA MAIN TAXI RANK, LOAD, TURN RIGHT INTO DARLING STREET, TURN LEFT INTO BABIANSPOORT ROAD, PROCEED AND TURN LEFT INTO ZAMBEZI ROAD, TURN LEFT INTO LAVENDER ROAD, TURN RIGHT INTO R101 ROAD, TURN RIGHT INTO AIRPORT ROAD, PROCEED AND TURN RIGHT INTO DORMPOORT MAIN TAXI RANK, DROP OFF AND LOAD,

RETURN ROUTE:

FROM DOORMPORT MAIN TAXI RANK, LOAD, TURN RIGHT INTO AIRPORT ROAD, TURN RIGHT INTO DOCTOR SWANNEPOEL, TURN LEFT INTO AMANDER STREET, PROCEED AND TURN LEFT INTO TSAMA STREET, TURN RIGHT INTO VISVANGER STREET, TURN LEFT INTO AMBEZI STREET, TURN RIGHT INTO BABIANSPOORT ROAD, TURN RIGHT INTO DARLING STREET, PROCEED AND TURN RIGHT INTO EASTLYN PLAZA MAIN TAXI RANK. DROP OFF AND LOAD.

- 7.2.1.6. EASTLYN PLAZA MAIN TAXI RANK (Origin), WONDERBOOM STATION MAIN TAXI RANK (Destination) -GPTSH(PPTA)2805(1001TZ1001U300054797)FROM EASTLYN PLAZA MAIN TAXI RANK, LOAD, TURN RIGHT INTO DARLING STREET, TURN LEFT INTO BABIANSPOORT ROAD, TURN LEFT INTO ZAMBEZI STREET, TURN LEFT INTO VIS VANGER STREET, TURN RIGHT INTO BESEM BESIE STREET, TURN RIGHT INTO BRAAM PRETORIUS STREET, TURN LEFT INTO LAVENDER STREET, TURN RIGHT INTO PAUL KRUGER STREET, PROCEED AND TURN RIGHT INTO WONDERBOOM STATION MAIN TAXI RANK, DROP OFF AND LOAD.RETURN USING THE SAME ROUTE.
- 7.2.1.7. EASTLYN PLAZA MAIN TAXI RANK (Origin), Koedoespoort (Cresswell & Moreleta) (Destination) -

4

GPTSH(PPTA)2806(1001TZ1000MJ00054798)FROM EASTLYN PLAZA MAIN TAXI RANK, LOAD, TURN RIGHT INTO DARLING STREET, PROCEED PASS STORMVOEL ROAD AND ENTER KOEDUSPOORT ROAD, PROCEED STRAIGHT INTO KOEDUSPOORT STATION TAXI RANK. DROP OFF AND LOAD.

RETURN USING SAME ROUTE

Association

5) 1 x 15 (Seating)

3) EASTSIDE PLAZA ROOM1, BAVIAANSPOORT ROAD, EASTLYNN, 0186 Pretoria Plaza Taxi

Gazette Number: GPGTSHW 651 (15 Apr 2014)

- 1) AOGPGP0114789 2) J.E MATHIBELA 6008025285088 3
- 4) LGPGP0113396 Amendment of Route
- 6)
- 7.1.) Proposed List of Routes
- 7.1.1.) Minibus taxi-type service
- 7.1.1.1. EASTLYN PLAZA MAIN TAXI RANK (Origin), Monsterloos (Greater Groblersdal Rural) (Destination) -GPTSH(PPTA)2807.INP(1001TZ520B5S10181626)FROM EASTLYN PLAZA MAIN TAXI RANK, LOAD, TURN RIGHT INTO MALGAS STREET, TURN LEFT INTO BAVIANS ROAD, PROCEED STRAIGHT INTO MOLOTO ROAD (R573), PROCEED AND DROP OFF KWA-MHLANGA, PROCEED AND DROP OFF KWAGAFONTEIN, PROCEED AND TURN RIGHT INTO PHILADELPHIA HOSPITAL ROAD, PROCEED AND DROP OFF DENILTON, PROCEED AND TURN RIGHT INTO R25, PROCEED AND TURN RIGHT INTO R33, TURN RIGHT INTO VAN RIEBEK STREET, TURN RIGHT INTO R25, PROCEED AND TURN RIGHT INTO R33, TURN RIGHT INTO VAN RIEBEK STREET, TURN RIGHT INTO R11, TURN LEFT KLIP STREET, PROCEED AND TURN LEFT GLOBLERSDAL TAXI RANK, OFFLOAD ONLY, PROCEED AND TURN RIGHT INTO KLIP STREET, TURN RIGHT AND JOIN R33, PROCEED AND TURN LEFT INTO R579, PROCEED AND TURN RIGHT INTO MONSTERLOOS TAXI RANK DROP OFF, PROCEED AND JOIN STRAIHGT TO JANE FURSE DROP OFF, RETURN BACK THE SAME ROUTE. ALNATIVELY FROM EAST LYNNE TAXI RANK TO WALLMANSDAL PROCESSED MOLOTO ROAD, TURN LEFT BUFFOL DRIF ROAD PROCESSED STRAIGHT TO WALLMANSDAL TAXI RANK DROP OFF AND LOAD FROM WALLMANSDAL TAXI RANK TO HAMMASKRAAL TAXI RANK DROP OFF AND LOAD

FROM WALLMANSDAL TO KWAMHLANGA DROP OFF AND LOAD FROM DOORNPORT TAXI RANK LOAD TO TOWN PROCEED PAUL KRUGER STREET, TURN LEFT VERMELEEN STREET, DROP OFF AND LOAD PROCEED STRAIGHT TURN LEFT TO DU TOIT STREET DROP OFF AND LOAD, TURN LEFT TO PROES STREET PROCEED STRAIGHT, TURN RIGHT AT PAUL KRUGER BACK TO SORNOVILLE

- 7.1.1.2. EASTLYN PLAZA MAIN TAXI RANK (Origin), Polokwane Indian Centre Taxi rank (Destination) -GPTSH(PPTA)2811.INP(1001TZ50023G10181627)FROM EASTLYN PLAZA MAIN TAXI RANK, LOAD, TURN RIGHT INTO MALGAS STREET, TURN RIHGT TO KODOSPROORT TURN RIHGT INTO STORMVOEL TURN RIGHT INTO BAVIAANSPOORT, JOIN N1 NORTH, PROCEED STRAGHT TO NABOOMSPRUIT OFFLOAD AND PROCEED STRAIGHT WITH R101 OR BACK TO N1 AND PROCEED TO MOKOPANE OFFLOAD, PROCEED TO GROBLERSDAL OFFLOD, PROCEED TO PEITERSBURG PICK AND PAY TAXI RANK OFFLOAD AND LOAD, RETURN BACK THE SAME ROUTE.
- 7.1.1.3. EASTLYN PLAZA MAIN TAXI RANK (Origin), HAMMANSKRAAL/KOPANONG SHOPPING COMPLEX MAIN TAXI RANK (Destination) - GPTSH(PPTA)2812.INPFROM(1001TZ1001O400181628)EASTLYN PLAZA MAIN TAXI RANK, LOAD, TURN RIGHT INTO MALGAS STREET, TURN LEFT INTO BAVIANWEG R513, PROCEED AND TURN LEFT INTO ZAMBEZI ROAD,, TURN RIGHT INTO LAVENDER ROAD, PROCEED INTO R101, PROCEED TO BON ACCORD OFFLOAD AND LOAD, PROCEED TO PYAMID OFFLOAD AND LOAD, PROCEED TO VASFONTEIN OFFLOAD AND LOAD, TURN RIGHT INTO RENBRO SHOPPING COMPLEX HAMMANSKRAAL. RETURN BACK THE SAME ROUTE. JOIN VENTURE WITH HATO.
- 7.1.1.4. EASTLYN PLAZA MAIN TAXI RANK (Origin), Nell Mapius (Pretoria) (Destination) -GPTSH(PPTA)2810.INP(1001TZ1205RM00181630)FROM EASTLYN PLAZA MAIN TAXI RANK, LOAD, TURN RIGHT INTO MALGAS STREET, TURN RIHGT TO KODOSPROORT TURN LEFT INTO CHURCH STREET AND PROCEED STRAIHGT TO NELLMAPHIUS, RETURN ROUTE: JOIN KOLLONADE ZAMBEZI ROAD, TURN LEFT INTO JAN COETZIE STREET, TURN LEFT INTO STOROMVOEL STREET, TURN RIHGT INTO DAKOR STREET, PROCEED STAIHGT INTO CHURCH STREET, PROCEED TO EAST LYNN TAXI RANK OFF-LOAD AND LOAD
- 7.1.1.5. EASTLYN PLAZA MAIN TAXI RANK (Origin), MAHUBE\EXT10\EXT17 TEMPORARY ALLOCATED TAXI RANK (Destination) - GPTSH(PPTA)2809.INP(1001TZ1001PK00181631)FROM EASTLYN PLAZA MAIN TAXI RANK, LOAD, TURN RIGHT INTO MALGAS STREET, TURN LEFT INTO BAVIANS ROAD, PROCEED STRAIGHT TO MAHUBE TAXI RANK
- 7.1.1.6. EASTLYN PLAZA MAIN TAXI RANK (Origin), Matshiding (Dr J S Moroka Rural) (Destination) -GPTSH(PPTA)2808.INP(1001TZ8200UO10181632)FROM EASTLY PLAZA MAIN TAXI RANK, LOAD, TURN RIGHT INTO MALGAS STREET, TURN LEFT INTO BAVIANS ROAD, PROCEED STRAIGHT INTO MOLOTO ROAD (R573), PROCEED AND PASS KWA-MHLANGA, PROCEED AND PASS KWAGAFONTEIN, PROCEED AND TURN LEFT INTO KLIPLAATDRIFT ROAD, PROCEED AND TURN RIGHT MATSHIDING MAIN TAXI RANK. OFFLOAD AND LOAD.

RETURN ROUTE:

FROM MATSHIDING AMIN TAXI RANK, LOAD, TURN LEFT INTO KLIPLAATDRIFT ROAD, PROCEED AND TURN RIGHT INTO R573 (MOLOTO ROAD), PROCEED AND TURN LEFT INTO CULLINAN ROAD, PROCEED AND TURN RIGHT INTO HANS STRYDOM ROAD, PROCEED AND TURN RIGHT INTO TSAMAYA ROAD, PROCEED TO DENNEBOOM STATION MAIN TAXI RANK, OFFLOAD ONLY, PROCEED STRAIGHT INTO STORMVOEL ROAD, PROCEED AND TURN LEFT INTO C.R SWART ROAD (M22), TURN RIGHT INTO SOUTPANSBERG ROAD, PROCEED STRAIGHT INTO DOCTOR SAVAGE ROAD, TURN RIGHT INTO BLOED STREET, PROCEED AND TURN

RIGHT TO JERUSALEM STREET INFORMAL TAXI RANK, OFFLOAD ONLY, PROCEED AND TURN RIGHT INTO BOOM STREET, PROCEED AND TURN LEFT INTO DOCTOR SAVAGE, PROCEED AND TURN LEFT INTO SOUTPANSBERG ROAD, PROCEED AND TURN LEFT INTO C.R SWART ROAD, PROCEED AND TURN RIGHT INTO STORMVOEL ROAD, PROCEED AND TURN LEFT INTO BAVIANS ROAD, PROCEED AND TURN MALGAS STREET, PROCEED AND TURN LEFT INTO EASTLYN MAIN TAXI RANK, OFFLOAD AND LOAD.

- 7.1.1.7. EASTLYN PLAZA MAIN TAXI RANK (Origin), WONDERBOOM STATION MAIN TAXI RANK (Destination) -GPTSH(PPTA)2805(1001TZ1001U300054797)FROM EASTLYN PLAZA MAIN TAXI RANK, LOAD, TURN RIGHT INTO DARLING STREET, TURN LEFT INTO BABIANSPOORT ROAD, TURN LEFT INTO ZAMBEZI STREET, TURN LEFT INTO VIS VANGER STREET, TURN RIGHT INTO BESEM BESIE STREET, TURN RIGHT INTO BRAAM PRETORIUS STREET, TURN LEFT INTO LAVENDER STREET, TURN RIGHT INTO PAUL KRUGER STREET, PROCEED AND TURN RIGHT INTO WONDERBOOM STATION MAIN TAXI RANK, DROP OFF AND LOAD.RETURN USING THE SAME ROUTE.
- 7.1.1.8. EASTLYN PLAZA MAIN TAXI RANK (Origin), Koedoespoort (Cresswell & Moreleta) (Destination) -GPTSH(PPTA)2806(1001TZ1000MJ00054798)FROM EASTLYN PLAZA MAIN TAXI RANK, LOAD, TURN RIGHT INTO DARLING STREET, PROCEED PASS STORMVOEL ROAD AND ENTER KOEDUSPOORT ROAD, PROCEED STRAIGHT INTO KOEDUSPOORT STATION TAXI RANK. DROP OFF AND LOAD.

RETURN USING SAME ROUTE

7.1.1.9. EASTLYN PLAZA MAIN TAXI RANK (Origin), DOORMPORT MAIN TAXI RANK (Destination) -GPTSH(PPTA)2804(1001TZ1001U200054796)FROM EASTLYN PLAZA MAIN TAXI RANK, LOAD, TURN RIGHT INTO DARLING STREET, TURN LEFT INTO BABIANSPOORT ROAD, PROCEED AND TURN LEFT INTO ZAMBEZI ROAD, TURN LEFT INTO LAVENDER ROAD, TURN RIGHT INTO R101 ROAD, TURN RIGHT INTO AIRPORT ROAD, PROCEED AND TURN RIGHT INTO DORMPOORT MAIN TAXI RANK, DROP OFF AND LOAD,

RETURN ROUTE:

FROM DOORMPORT MAIN TAXI RANK, LOAD, TURN RIGHT INTO AIRPORT ROAD, TURN RIGHT INTO DOCTOR SWANNEPOEL, TURN LEFT INTO AMANDER STREET, PROCEED AND TURN LEFT INTO TSAMA STREET, TURN RIGHT INTO VISVANGER STREET, TURN LEFT INTO AMBEZI STREET, TURN RIGHT INTO BABIANSPOORT ROAD, TURN RIGHT INTO DARLING STREET, PROCEED AND TURN RIGHT INTO EASTLYN PLAZA MAIN TAXI RANK. DROP OFF AND LOAD.

7.1.1.1 WONDERBOOM STATION MAIN TAXI RANK (Origin), WAVERLY 18 AVENUE INFORMAL TAXI RANK (Destination) -GPTSH(PPTA)2803(1001U31001U100054795)FROM WONDERBOOM STATION TAXI RANK, LOAD, TURN RIGHT INTO PAUL KRUGER STREET, OFFLOAD, TURN LEFT INTO LOUS TRIDCHARD STREET,OFFLOAD, PROCEED AND TURN LEFT INTO VOORTREKKER ROAD, OFFLOAD, TURN RIGHT INTO MEYER STREET, OFFLOAD, PROCEED AND TURN RIGHT INTO 18 AVENUE, OFFLOAD, DROP OFF AND LOAD.

RETURN BACK USING SAME ROUTE

- 7.1.1.1 EASTLYN PLAZA MAIN TAXI RANK (Origin), KAMEELDRIFT WALMAN CROSS TEMPORARY ALLOCATED TAXI RANK (Destination) - GPTSH(PPTA)2802(1001TZ1001U000054794)FROM EASTLYN PLAZA MAIN TAXI RANK, LOAD, TURN RIGHT INTO DARLING STREET, TURN LEFT INTO BABIANSPOORT ROAD, PROCEED PASS ZAMBEZI ROAD, PROCEED INTO MOLOTO ROAD, PROCEED TO ROODE PLAT DAM, PROCEED TO WALMAN CROSS TEMPORARY ALLOCATED TAXI RANK (INFORMAL), DROP OFF AND LOAD. RETURN USING SAME ROUTE
- 7.1.1.1 EASTLYN PLAZA MAIN TAXI RANK (Origin), EASTLYN PLAZA MAIN TAXI RANK (Destination) -GPTSH(PPTA)2801.A1(1001TZ1001TZ00054793)FROM EASTLYN PLAZA MAIN TAXI RANK, LOAD, TURN RIGHT INTO DARLING STREET, TURN LEFT INTO BABIANSPOORT ROAD, PROCEED AND TURN RIGHT INTO ZAMBEZI ROAD, PROCEED TO BABIANSPOORT PRISON, DROP OFF AND LOAD, TURN RIGHT INTO KAMEELFONTEIN ROAD, PROCEED AND TURN LEFT INTO MOLOTO ROAD, PROCEED AND PASS ZAMBEZI, PROCEED INTO BABIANSPOORT ROAD, PROCEED STRAIGHT AND ENTER EASTLYN PLAZA MAIN TAXI RANK. DROP OFF AND LOAD (*ROUND ROUTE)
- 7.1.1.1 EASTLYN PLAZA MAIN TAXI RANK (Origin), WONDERBOOM STATION MAIN TAXI RANK (Destination) -GPTSH(PPTA)2801(1001TZ1001U300054792)FROM EASTLYN PLAZA MAIN TAXI RANK, LOAD, TURN RIGHT INTO MALGAS STREET, TURN LEFT INTO BABIANSPOORT ROAD, PROCEED AND TURN LEFT INTO MOLOTO ROAD,PROCEED AND JOIN ZAMBEZI ROAD, TURN LEFT INTO LAVENDER ROAD, PROCEED AND TURN RIGHT INTO PAUL KRUGER, PROCEED TO WONDERBOOM MAIN TAXI RANK. DROP OFF AND LOAD.

DROP OFF AND LOAD ALL ALONG THE ROUTE: RETURN BACK USING SAME ROUTE.

- 7.2.) Current List of Routes
- 7.2.1.) Minibus taxi-type service
- 7.2.1.1. EASTLYN PLAZA MAIN TAXI RANK (Origin), WONDERBOOM STATION MAIN TAXI RANK (Destination) -GPTSH(PPTA)2801(1001TZ1001U300054792)FROM EASTLYN PLAZA MAIN TAXI RANK, LOAD, TURN RIGHT INTO MALGAS STREET, TURN LEFT INTO BABIANSPOORT ROAD, PROCEED AND TURN LEFT INTO MOLOTO ROAD,PROCEED AND JOIN ZAMBEZI ROAD, TURN LEFT INTO LAVENDER ROAD, PROCEED AND TURN RIGHT INTO PAUL KRUGER, PROCEED TO WONDERBOOM MAIN TAXI RANK. DROP OFF AND LOAD.

DROP OFF AND LOAD ALL ALONG THE ROUTE: RETURN BACK USING SAME ROUTE.

- 7.2.1.2. EASTLYN PLAZA MAIN TAXI RANK (Origin), EASTLYN PLAZA MAIN TAXI RANK (Destination) -GPTSH(PPTA)2801.A1(1001TZ1001TZ00054793)FROM EASTLYN PLAZA MAIN TAXI RANK, LOAD, TURN RIGHT INTO DARLING STREET, TURN LEFT INTO BABIANSPOORT ROAD, PROCEED AND TURN RIGHT INTO ZAMBEZI ROAD, PROCEED TO BABIANSPOORT PRISON, DROP OFF AND LOAD, TURN RIGHT INTO KAMEELFONTEIN ROAD, PROCEED AND TURN LEFT INTO MOLOTO ROAD, PROCEED AND PASS ZAMBEZI, PROCEED INTO BABIANSPOORT ROAD, PROCEED STRAIGHT AND ENTER EASTLYN PLAZA MAIN TAXI RANK. DROP OFF AND LOAD (*ROUND ROUTE)
- 7.2.1.3. EASTLYN PLAZA MAIN TAXI RANK (Origin), KAMEELDRIFT WALMAN CROSS TEMPORARY ALLOCATED TAXI RANK (Destination) - GPTSH(PPTA)2802(1001TZ1001U000054794)FROM EASTLYN PLAZA MAIN TAXI RANK, LOAD, TURN RIGHT INTO DARLING STREET, TURN LEFT INTO BABIANSPOORT ROAD, PROCEED PASS ZAMBEZI ROAD, PROCEED INTO MOLOTO ROAD, PROCEED TO ROODE PLAT DAM, PROCEED TO WALMAN CROSS TEMPORARY ALLOCATED TAXI RANK (INFORMAL), DROP OFF AND LOAD. RETURN USING SAME ROUTE
- 7.2.1.4. WONDERBOOM STATION MAIN TAXI RANK (Origin), WAVERLY 18 AVENUE INFORMAL TAXI RANK (Destination) -GPTSH(PPTA)2803(1001U31001U100054795)FROM WONDERBOOM STATION TAXI RANK, LOAD, TURN RIGHT INTO PAUL KRUGER STREET, OFFLOAD, TURN LEFT INTO LOUS TRIDCHARD STREET,OFFLOAD, PROCEED AND TURN LEFT INTO VOORTREKKER ROAD, OFFLOAD, TURN RIGHT INTO MEYER STREET, OFFLOAD, PROCEED AND TURN RIGHT INTO 18 AVENUE, OFFLOAD, DROP OFF AND LOAD.

RETURN BACK USING SAME ROUTE

7.2.1.5. EASTLYN PLAZA MAIN TAXI RANK (Origin), DOORMPORT MAIN TAXI RANK (Destination) -GPTSH(PPTA)2804(1001TZ1001U200054796)FROM EASTLYN PLAZA MAIN TAXI RANK, LOAD, TURN RIGHT INTO DARLING STREET, TURN LEFT INTO BABIANSPOORT ROAD, PROCEED AND TURN LEFT INTO ZAMBEZI ROAD, TURN LEFT INTO LAVENDER ROAD, TURN RIGHT INTO R101 ROAD, TURN RIGHT INTO AIRPORT ROAD, PROCEED AND TURN RIGHT INTO DORMPOORT MAIN TAXI RANK, DROP OFF AND LOAD,

RETURN ROUTE:

FROM DOORMPORT MAIN TAXI RANK, LOAD, TURN RIGHT INTO AIRPORT ROAD, TURN RIGHT INTO DOCTOR SWANNEPOEL, TURN LEFT INTO AMANDER STREET, PROCEED AND TURN LEFT INTO TSAMA STREET, TURN RIGHT INTO VISVANGER STREET, TURN LEFT INTO AMBEZI STREET, TURN RIGHT INTO BABIANSPOORT ROAD, TURN RIGHT INTO DARLING STREET, PROCEED AND TURN RIGHT INTO EASTLYN PLAZA MAIN TAXI RANK. DROP OFF AND LOAD.

7.2.1.6. EASTLYN PLAZA MAIN TAXI RANK (Origin), WONDERBOOM STATION MAIN TAXI RANK (Destination) -GPTSH(PPTA)2805(1001TZ1001U300054797)FROM EASTLYN PLAZA MAIN TAXI RANK, LOAD, TURN RIGHT INTO DARLING STREET, TURN LEFT INTO BABIANSPOORT ROAD, TURN LEFT INTO ZAMBEZI STREET, TURN LEFT INTO VIS VANGER STREET, TURN RIGHT INTO BESEM BESIE STREET, TURN RIGHT INTO BRAAM PRETORIUS STREET, TURN LEFT INTO LAVENDER STREET, TURN RIGHT INTO PAUL KRUGER STREET, PROCEED AND TURN RIGHT INTO WONDERBOOM STATION MAIN TAXI RANK, DROP OFF AND LOAD.RETURN USING THE SAME ROUTE. 7.2.1.7. EASTLYN PLAZA MAIN TAXI RANK (Origin), Koedoespoort (Cresswell & Moreleta) (Destination) -GPTSH(PPTA)2806(1001TZ1000MJ00054798)FROM EASTLYN PLAZA MAIN TAXI RANK, LOAD, TURN RIGHT INTO DARLING STREET, PROCEED PASS STORMVOEL ROAD AND ENTER KOEDUSPOORT ROAD, PROCEED STRAIGHT INTO KOEDUSPOORT STATION TAXI RANK. DROP OFF AND LOAD.

RETURN USING SAME ROUTE

5) 1 x 15 (Seating)

- 1) AOGPGP0114755 2) T.M NALANE 6809135668083 8
- 3) 212 DINDKENG STR, MORETELE VIEW, MAMELODI, 0101 MAMELODI AMALGAMATED TAXI ASSOCIATION

Gazette Number: GPGTSHW 651 (15 Apr 2014)

- 4) LGPGP0111751 Amendment of Route
- 6)
- 7.1.) Proposed List of Routes
- 7.1.1.) Minibus taxi-type service
- 7.1.1.1. DENNEBOOM/MAMELODI EAST TAXI RANK (Origin), TEMBISA OAKMOOR TAXI RANK (Destination) -GPTSHMATA1932A1(1001MY1001MK10052127)FROM DENNEBOOM/MAMELODI EAST TAXI RANK LOAD, PROCEED AND JOIN MASAKHANE ROAD, PROCEED AND JOIN WATLOO ROAD, PROCEED AND JOIN WATER MEYER ROAD, TURN RIGHT INTO N4 WEST, PROCEED AND TURN LEFT INTO N1 SOUTH, PROCEED TURN LEFT INTO BOTHA AVENUE, DROP OFF AT IRENE STATION, PROCEED AND JOIN IRENE ROAD, PROCEED STRAIGHT UNTIL AT OLIFANTS FONTEIN ROAD DROP OFF, PROCEED AND PASS TEMBISA HOSPITAL DROP OFF, PROCEED AND JOIN BRIAN MAZIBUKO STREET, PROCEED STRAIGHT INTO TEMBISA OAKMOOR TAXI RANK

RETURN BACK THE SAME ROUTE.

DROP OFF AND LOAD.

7.1.1.2. DENNEBOOM/MAMELODI EAST TAXI RANK (Origin), TEMBISA OAKMOOR TAXI RANK (Destination) -GPTSHMATA1932(1001MY1001MK10052126)FROM DENNEBOOM/MAMELODI EAST TAXI RANK LOAD, PROCEED AND JOIN MASAKHANE ROAD, PROCEED AND JOIN WATLOO ROAD, PROCEED AND JOIN WATER MEYER ROAD, TURN RIGHT INTO N4 WEST, PROCEED AND TURN LEFT INTO N1 SOUTH, PROCEED TURN LEFT INTO JAN SMUTS OFF RAMP (R21) PROCEED AND TURN LEFT INTO OLIFANTSFONTEIN OFF RAMP, TURN RIGHT OLD KEMPTON PARK ROAD DROP OFF, PROCEED STRAIGHT AND TURN LEFT INTO OLD KEMPTON PARK DROP OFF ROAD, TURN RIGHT INTO TEMBISA SOUTH ROAD DROP OFF, PROCEED AND TURN LEFT INTO BRIAN MAZIBUKO STREET DROP OFF, PROCEED STRAIGHT INTO TEMBISA OAKMOOR TAXI RANK DROP OFF AND LOAD.

RETURN BACK THE SAME ROUTE.

7.1.1.3. DENNEBOOM/MAMELODI EAST TAXI RANK (Origin), WONDERBOOM STATION/WONDERPARK/ROSSLYN (Destination) - GPTSHMATA1931A1(1001MY1000N900052125)FROM DENNEBOOM/MAMELODI EAST TAXI RANK LOAD, INTO TSAMAYA ROAD PROCEED AND JOIN STORMVOEL PROCEED TURN RIGHT INTO N1 TO PIETERSBURG PROCEED TURN LEFT INTO ZAMBESI DRIVE PROCEED PASS KOLONADE, SINOVILLE PROCEED AND TURN RIGHT INTO LAVENDER ROAD, TURN LEFT INTO ONDERSTEPOORT, PROCEED AND PASS AKASIA, PROCEED AND JOIN BRITS ROAD PROCEED AND JOIN ROSSELYN ROAD, PROCEED STRAIGHT INTO ROSSLYN TAXI RANK DROP OFF AND LOAD.

RETURN BACK THE SAME ROUTE. DROP OFF AND LOAD.

7.1.1.4. DENNEBOOM/MAMELODI EAST TAXI RANK (Origin), WONDERBOOM STATION/WONDERPARK/ROSSLYN (Destination) - GPTSHMATA1931(1001MY1000N800052124)FROM DENNEBOOM/MAMELODI EAST TAXI RANK LOAD, INTO TSAMAYA ROAD PROCEED AND JOIN STORMVOEL PROCEED TURN RIGHT INTO N1 TO PIETERSBURG PROCEED TURN LEFT INTO ZAMBESI DRIVE PROCEED PASS KOLONADE, SINOVILLE PROCEED AND TURN RIGHT INTO LAVENDER ROAD, TURN LEFT INTO ONDERSTEPOORT ROAD TURN LEFT INTO M1 TO PRETORIA PROCEED UPTO WONDERBOOM STATION DROP OFF AND LOAD, TURN RIGHT INTO RACHEL DE BEER STREET PROCEED PASS THERESA PARK DROP OFF, PROCEED ON RACHEL DE BEER, PROCEED AND JOIN BRITS ROAD, CROSS OVER (R80) MABOPANE HIGHWAY TURN RIGHT INTO HEINRICH AVENUE TURN RIGHT INTO WONDERPARK SHOPPING CENTRE DROP OFF AND LOAD, FROM WONDERPARK SHOPPING CENTRE TURN LEFT INTO HEINRICH AVENUE TURN LEFT INTO R80 MABOPANE HIGHWAY PROCEED UNTIL AT ROSSLYN OFF RAMP TURN LEFT INTO BRITS ROAD PROCEED AND JOIN ROSSLYN ROAD INTO ROSSLYN SHOPPING CENTRE DROP OFF AND LOAD,

RETURN BACK SAME ROUTE TO WONDERBOOM STATION, TURN RIGHT INTO ONDERSTEPOORT ROAD PROCEED AND TURN RIGHT INTO LAVENDER ROAD PROCEED AND TURN LEFT INTO ZAMBESI ROAD PROCEED, PASS SINOVILLE, PASS KOLONADE PROCEED AND TURN RIGHT INTO N1 SOUTH PROCEED AND TURN LEFT INTO STORNVOEL / MAMELODI OFF RAMP PROCEED AND TURN LEFT STORMVOEL ROAD TURN RIGHT INTO MASAKHANE ROAD TURN RIGHT INTO ZASM STREET, TURN RIGHT INTO DENNEBOOM STATION DROP OFF.

7.1.1.5. DENNEBOOM STATION MAIN TAXI RANK (Origin), EKANGALA TEMPORARY ALLOCATED TAXI RANK (Destination) - GPTSHMATA1929(1001MY1201D410052123)FROM DENNEBOOM STATION LOAD, TURN RIGHT INTO TSAMAYA ROAD, PROCEED AND TURN LEFT INTO BAVIAAN ROAD,PROCEED AND RIGHT INTO CULLINAN ROAD,

PROCEED AND PASS CULLINAN SHOPPING CENTRE, PROCEED AND TURN LEFT INTO BRONKORSPRUIT ROAD, PROCEED AND TURN RIGHT INTO EKANGALA TAXI RANK, OFFLOAD AND LOAD .

RETURN SAME ROUTE

7.1.1.6. DENNEBOOM/MAMELODI EAST TAXI RANK (Origin), HAMMANSKRAAL/KOPANONG MAIN TAXI RANK (Destination) - GPTSHMATA1928(1001MY1001N100052122)FROM DENNEBOOM STATION MAIN TAXI RANK, LOAD, TURN LEFT INTO TSAMAYA ROAD, PROCEED STRAIGHT INTO STORMVOEL STREET, PROCEED AND TURN RIGHT INTO N1 NORTH, PROCEED TURN LEFT AT WALLMANSTHAL OFF RAMP, TURN RIGHT INTO R101 NORTH, PROCEED AND CROSS DOUGLAS ROAD, PROCEED AND TURN LEFT INTO HAMMANSKRAAL/KOPANONG MAIN TAXI RANK

FROM HAMMANSKRAAL KOPANONG MAIN TAXI RANK, LOAD, TURN RIGHT INTO HERMAN STREET, TURN RIGHT INTO R101, TURN LEFT TOWARDS WALLMANSTHAL ROAD, PROCEED AND TURN RIGHT INTO N1 SOUTH, PROCEED AND TURN LEFT INTO STORMVOEL/MAMELODI OFF RAMP, PROCEED AND TURN LEFT STORMVOEL ROAD, PROCEED AND TURN RIGHT INTO MASAKHANE ROAD, TURN RIGHT INTO ZASM STREET, PROCEE INTO DENNEBOOM MAIN TAXI RANK. OFFLOAD AND LOAD

7.1.1.7. DENNEBOOM/MAMELODI EAST TAXI RANK (Origin), MIDRAND/ALEXANDRA/SANDTON CITY (Destination) -GPTSHMATA1927(1001MY1001KO10052121)FROM DENNEBOOM/MAMELODI EAST MAIN TAXI RANK, LOAD, PROCEED INTO MASAKHANE ROAD, PROCEED INTO WATLOO ROAD, PROCEED STRAIGHT INTO WATERMEYER ROAD, PROCEED AND TURN RIGHT INTO N4 WEST, PROCEED AND TURN LEFT N1 SOUTH, PROCEED AND PASS CENTURION, PROCEED TURN LEFT INTO OLD JOHANNESBURG ROAD, PROCEED AND TURN RIGHT INTO BRAKFONTEIN ROAD. PROCEED AND TURN LEFT INTO OLD JOHANNESBURG ROAD. PROCEED AND TURN RIGHT INTO R562 WEST, TURN LEFT INTO NOORDWYK LEYER ROAD, PLROCEED AND TURN LEFT INTO VODACOM BOULEVARD, OFFLOAD ONLY, TURN BACK INTO BOULEVARD ROAD, PROCEED AND TURN LEFT INTO NOORDWYK LEYER ROAD, PROCEED AND TURN LEFT INTO NEW ROAD AVENUE. PROCEED AND TURN RIGHT INTO OLD PRETORIA MAIN ROAD, PROCEED AND TURN LEFT INTO SUID STREET, PROCEED INTO MIDRAND TAXI RANK, OFFLOAD ONLY, TURN RIGHT INTO SUID STREET, TURN LEFT INTO OLD PRETORIA MAIN ROAD, PROCEED AND TURN RIGHT INTO ALLENDALE ROAD, TURN LEFT MI SOUTH, PROCEED AND OFFRAMP LEFT INTO WOODMEAD ROAD, PROCEED AND TURN LEFT INTO WOODMEAD DRIVE. PROCEED AND TURN RIGHT INTO PRETORIA MAIN ROAD, PROCEED AND TURN LEFT INTO WATT AVENUE, PROCEED AND TURN LEFT INTO THIRD AVENUE, PROCEED INTO ALEXANDER MAIN TAXI RANK, OFFLOAD ONLY, PROCEED AND TURN RIGHT INTO THIRD AVENUE, PROCEED AND TURN LEFT INTO OLD PRETORIA MAIN ROAD, PROCEED AND TURN RIGHT INTO M85 (ARTRIGHT DRIVE), PROCEED AND TURN LEFT INTO KATHERINE AVENUE, TURN RIGHT SANDTON CITY MAIN TAXI RANK, OFFLOAD AND LOAD.

RETURN BACK USING SAME ROUTE.

7.1.1.8. DENNEBOOM/MAMELODI EAST TAXI RANK (Origin), CENTURION TAXI RANK (Destination) -GPTSHMATA1926(1001MY1001KT00052120)FROM DENNEBOOM/MAMELODI EAST MAIN TAXI RANK, LOAD, PROCEED INTO MASAKHANE ROAD, PROCEED INTO WATLOO ROAD, PROCEED INTO WATERMEYER ROAD, PROCEED AND TURN RIGHT INTO N4 WEST, PROCEED ANDD TURN LEFT INTO N1 SOUTH, PROCEED AND OFFRAMP LEFT INTO JOHN VOSTER DRIVE, PROCEED AND TURN RIGHT INTO LENCHEN AVENUE, TURN LEFT INTO SOUTH STREET, TURN LEFT INTO CENTURION MAIN TAXI RANK, OFFLOAD AND LOAD.

RETURN TRIP

FROM CENTURION MAIN TAXI RANK, LOAD, TURN RIGHT INTO SOUTH STREET, PROCEED AND TURN RIGHT INTO HEUEEL STREET, PROCEED AND TURN LEFT INTO JOHN VOSTER DRIVE, PROCEED AND TURN LEFT INTO N1 NORTH, PROCEED AND TURN LEFT INTO N4 EAST, PROCEED AND TURN LEFT INTO WATERMEYER ROAD. PROCEED AINTO WATLOO ROAD, TURN LEFT INTO ZASM STREET, PROCEED AND TURN RIGHT INTO MASAKHANE ROAD, PROCEED AND ENTER DENNEBOOM STATION MAIN TAXI RANK, OFFLOAD AND LOAD,

7.1.1.9. DENNEBOOM/MAMELODI EAST TAXI RANK (Origin), BROOKLYN TAXI RANK (Destination) -GPTSHMATA1925(1001MY1000L300052119)FROM DENNEBOOM/MAMELODI EAST TAXI RANK LOAD, PROCEED AND JOIN MASAKHANE ROAD, PROCEED AND JOIN SIMON VER MOOTEN ROAD DROP OFF AND LOAD, PROCEED AND TURN RIGHT INTO N4, TO PRETORIA, PROCEED AND TURN LEFT INTO GORDON ROAD DROP OFF AND LOAD, PROCEED AND JOIN DUNCAN ROAD DROP OFF AND LOAD, PROCEED UPTO BROOKLYN SHOPPING CENTRE TAXI RANK DROP OFF AND LOAD.

RETURN ROUTE:

FROM BROOKLYN SHOPPING CENTRE TAXI RANK LOAD, PROCEED INTO DUNCAN STREET, PROCEED AND TURN RIGHT INTO LYNWOOD ROAD DROP OFF AND LOAD, PROCEED AND TURN LEFT INTO LYNBURN ROAD DROP OFF AND LOAD, PROCEED TURN RIGHT INTO WATER MEYER STREET DROP OFF AND LOAD, PROCEED 2

AND JOIN WATLOO ROAD, TURN LEFT INTO ZASM ROAD, PROCEED STRAIGHT INTO DENNEBOOM/MAMELODI EAST TAXI RANK.

7.1.1.1 DENNEBOOM/MAMELODI EAST TAXI RANK (Origin), ONBEKEND/WELBEKEND TEMPORARY ALLOCATED TAXI RANK (Destination) - GPTSHMATA1924(1001MY1205UD00052118)FROM DENNEBOOM/MAMELODI EAST TAXI RANK LOAD, PROCEED AND JOIN MASAKHANE ROAD, PROCEED AND JOIN SIMON VER MOOTEN ROAD DROP OFF AND LOAD, PROCEED AND TURN LEFT INTO LYWOOD ROAD DROP OFF AND LOAD, PROCEED AND TURN RIGHT INTO HANS STRYDOM ROAD DROP OFF AND LOAD, PROCEED AND TURN LEFT INTO GARSFONTEIN ROAD DROP OFF AND LOAD, PROCEED AND PASS PRETORIA EAST HOSPITAL DROP OFF AND LOAD, PASS WOODLANDS BOULEVARD, MOOIKLOOF, RIETFONTIEN, GROOTFONTEIN, TIERPOORT, PROCEED AND TURN LEFT INTO R25 TO BRONKHORSPRUIT, PROCEED AND TURN LEFT INTO M6(LYNWOOD ROAD) DROP OFF AND LOAD.

RETURN BACK THE SAME ROUTE, DROP OFF AND LOAD.

7.1.1.1 DENNEBOOM/MAMELODI EAST TAXI RANK (Origin), WOODLOANDS/MORELETA EAST TEMPORARY ALLOCATED TAXI RANK (Destination) - GPTSHMATA1923(1001MY1205MW00052116)FROM DENNEBOOM/MAMELODI EAST TAXI RANK LOAD, PROCEED AND JOIN MASAKHANE ROAD, TURN LEFT INTO SIMON VER MOOTEN ROAD DROP OFF AND LOAD, PROCEED AND TURN LEFT INTO OLD PRETORIA ROAD DROP OFF AND LOAD, PROCEED TURN RIGHT INTO LIBERTAS ROAD DROP OFF AND LOAD, PROCEED TURN LEFT INTO STELLENBERG AVENUE DROP OFF AND LOAD, PROCEED AND TURN RIGHT INTO HANS STRYDOM ROAD DROP OFF AND LOAD, PROCEED AND TURN LEFT INTO OLYMPUS DRIVE DROP OFF AND LOAD, PROCEED AND JOIN DEVILLE BOIS MARVIL DRIVE DROP OFF AND LOAD, PROCEED STRAIGHT UPTO OLIVEWOOD CENTRE DROP OFF AND LOAD, PROCEED STRAIGHT UPTO ELARDUS PARK SHOPPING CENTRE DROP OFF AND LOAD.

RETURN BACK THE SAME ROUTE, DROP OFF AND LOAD.

7.1.1.1 DENNEBOOM/MAMELODI EAST TAXI RANK (Origin), ELARDUSPARK VIA MORELETA PARK TEMPORARY ALLOCATED TAXI RANK (Destination) - GPTSHMATA1922(1001MY1205MT00052115)FROM DENNEBOOM/MAMELODI EAST TAXI RANK LOAD, PROCEED AND JOIN MASAKHANE ROAD, PROCEED AND JOIN WATLOO ROAD, PROCEED AND JOIN WATER MEYER STREET DROP OFF AND LOAD, PROCEED AND TURN RIGHT INTO CUSSONIA STREET DROP OFF AND LOAD, PROCEED AND TURN LEFT INTO MEIRING NAUDE STREET DROP OFF AND LOAD, PROCEED AND CROSS LYNWOOD ROAD, PROCEED STRAIGHT INTO N1 SOUTH, PROCEED STRIAGHT AND TURN LEFT INTO DELMAS OFF RAMP, TURN RIGHT INTO ELARDUS PARK SHOPPING CENTRE DROP OFF AND LOAD.

RETURN BACK THE SAME ROUTE, DROP OFF AND LOAD.

7.1.1.1 DENNEBOOM/MAMELODI EAST TAXI RANK (Origin), CONSTANTIA PARK TEMPORARY ALLOCATED TAXI RANK (Destination) - GPTSHMATA1921(1001MY1205OE00052114)FROM DENNEBOOM/MAMELODI EAST TAXI RANK LOAD, PROCEED AND JOIN MASAKHANE ROAD, PROCEED AND JOIN SIMON VER MOOTEN ROAD DROP OFF AND LOAD, PROCEED AND TURN RIGHT INTO LYNWOOD ROAD DROP OFF AND LOAD, PROCEED AND TURN LEFT INTO GENERAL LOUIS BOTHA AVENUE DROP OFF AND LOAD, PROCEED STRAIGHT AND TURN LEFT INTO ATTER BURY ROAD DROP OFF AND LOAD, PROCEED TURN RIGHT INTO WINDSOR DRIVE DROP OFF AND LOAD, PROCEED AND TURN RIGHT INTO JAQUELINE STREET DROP OFF AND LOAD, PROCEED TURN LEFT INTO SERENE STREET DROP OFF AND LOAD, PROCEED AND TURN LEFT DROP OFF AND LOAD, PROCEED AND TURN LEFT INTO ISIE SMUTS STREET DROP OFF AND LOAD, PROCEED AND TURN LEFT INTO DUVERNOY STREET DROP OFF AND LOAD, PROCEED STRAIGHT INTO CONSTANTIA PARK TEMPORARY ALLOCATED TAXI RANK DROP OFF AND LOAD.

RETURN BACK THE SAME ROUTE, DROP OFF AND LOAD.

7.1.1.1 DENNEBOOM/MAMELODI EAST TAXI RANK (Origin), SILVERLAKE TEMORARY ALLOCATED TAXI RANK (Destination) - GPTSHMATA1920A1(1001MY1000MM00052113)FROM DENNEBOOM/MAMELODI EAST TAXI RANK LOAD, PROCEED INTO MASAKHANE ROAD, PROCEED AND JOIN SIMON VER MOOTEN ROAD DROP OFF AND LOAD, PROCEED AND TURN LEFT INTO OLD PRETORIA ROAD DROP OFF AND LOAD, PROCEED AND TURN RIGHT INTO LIBERTAS ROAD DROP OFF AND LOAD, PROCEED AND TURN LEFT INTO STELLENBERG ROAD DROP OFF AND LOAD, PROCEED AND PASS HANSDRIJDOM ROAD, PROCEED INTO TRADE CENTRE DROP OFF AND LOAD.

RETURN BACK THE SAME ROUTE, DROP OFF AND LOAD.

7.1.1.1 DENNEBOOM/MAMELODI EAST TAXI RANK (Origin), SILVERLAKE TEMORARY ALLOCATED TAXI RANK (Destination) - GPTSHMATA1920(1001MY1000MM00052112)FROM DENNEBOOM/MAMELODI EAST TAXI RANK LOAD, PROCEED AND JOIN MASAKHANE ROAD, PROCEED AND JOIN SIMON VER MOOTEN ROAD DROP OFF 3

AND LOAD, PROCEED AND TURN LEFT INTO LYNWOOD ROAD DROP OFF AND LOAD, PROCEED AND PASS HANSDRIJDOM ROAD, PROCEED STRAIGHT INTO SILVERLAKE TEMPORARY ALLOCATED TAXI RANK DROP OFF AND LOAD.

RETURN

FROM SILVERLAKE TEMPORARY ALLOCATED TAXI RANK LOAD, PROCEED AND JOIN LYNWOOD ROAD, PROCEED STRAIGHT AND TURN RIGHT INTO SIMON VER MOOTEN ROAD DROP OFF AND LOAD, PROCEED AND JOIN ZASAM STREET DROP OFF AND LOAD, PROCEED AND TURN RIGHT INTO MASAKHANE ROAD, PROCEED INTO DENNEBOOM/MAMELODI EAST TAXI RANK.

7.1.1.1 DENNEBOOM/MAMELODI EAST TAXI RANK (Origin), ERASMUS KLOOF TAXI RANK (Destination) -GPTSHMATA1919(1001MY10011Q00052099)FROM DENNEBOOM/MAMELODI EAST TAXI RANK LOAD, PROCEED INTO MASAKHANE ROAD, TURN LEFT INTO SIMON VER MOOTEN ROAD DROP OFF AND LOAD, PROCEED STRAIGHT AND TURN LEFT INTO LYNWOOD ROAD DROP OFF AND LOAD, TURN RIGHT INTO HANS STRYDOM ROAD DROP OFF AND LOAD, PROCEED AND TURN LEFT INTO DELFY STREET DROP OFF AND LOAD, PROCEED AND TURN RIGHT INTO RUBEN STEIN ROAD DROP OFF AND LOAD, PROCEED STRAIGHT INTO ERASMUS KLOOF TAXI RANK DROP OFF AND LOAD.

RETURN BACK THE SAME ROUTE, AND DROPPING OFF AND LOAD.

7.1.1.1 DENNEBOOM/MAMELODI EAST TAXI RANK (Origin), WATERKLOOF VIA LYNWOOD ROAD (BROOKLYN SHOPPING CENTRE) (Destination) - GPTSHMATA1918(1001MY1205O400052098)FROM DENNEBOOM/MAMELODI EAST TAXI RANK LOAD, PROCEED INTO MASAKHANE ROAD, PROCEED AND JOIN WATLOO ROAD, PROCEED AND JOIN WATER MEYER ROAD DROP OFF AND LOAD, PROCEED AND JOIN LYNBURG STREET DROP OFF AND LOAD, PROCEED AND TURN LEFT INTO GLENWOOD ROAD DROP OFF AND LOAD, TURN RIGHT INTO LYNWOOD ROAD DROP OFF AND LOAD, PROCEED STRAIGHT AND TURN LEFT INTO DUNCAN ROAD DROP OFF AND LOAD, TURN LEFT INTO CROWN STREET DROP OFF AND LOAD, PROCEED AND TURN RIGHT INTO BROOKLYN SHOPPING CENTRE DROP OFF AND LOAD.

RETURN BACK THE SAME ROUTE, DROP OFF AND LOAD.

7.1.1.1 DENNEBOOM/MAMELODI EAST TAXI RANK (Origin), WATERKLOOF VIA HYPERAMA (INFORMALTAXI RANK) (Destination) - GPTSHMATA1917(1001MY1205O400052097)FROM DENNEBOOM/MAMELODI EAST TAXI RANK LOAD, PROCEED INTO MASAKHANE ROAD, DROP OFF AND LOAD PROCEED AND JOIN WATLOO ROAD, DROP OFF AND LOAD, PROCEED AND JOIN WATER MEYER STREET, DROP OFF AND LOAD, TURN LEFT INTO GLENWOOD ROAD, DROP OFF AND LOAD PROCEED AND TURN RIGHT INTO INGERSOL ROAD DROP OFF AND LOAD, PROCEED AND JOIN LOIS AVENUE DROP OFF AND LOAD, PROCEED STRAIGHT AND TURN RIGHT INTO HYPERAMA SHOPPING CENTRE DROP OFF AND LOAD.

RETURN BACK THE SAME ROUTE TO DENNEBOOM/ MAMELODI EAST TAXI RANK DROP OFF AND LOAD.

7.1.1.1 DENNEBOOM STATION MAIN TAXI RANK (Origin), NEW ROAD\B3 TEMPORARY ALLOCATED TAXI RANK (Destination) - GPTSHMATA1915(1001MY13743Y00052095)FROM DENNEBOOM STATION MAIN TAXI RANK LOAD, TURN LEFT INTO TSAMAYA ROAD, TURN RIGHT INTO MAKHUBELA STREET, DROP OFF AND LOAD,TURN LEFT INTO SHABANGU STREET, DROP OFF AND LOAD, TURN RIGHT INTO SIBANDA STREET, DROP OFF AND LOAD, PROCEED AND TURN RIGHT INTO MASEHLE STREET, DROP OFF AND LOAD, TURN RIGHT INTO KUBONE STREET, DROP OFF AND LOAD,

RETURN

FROM KUBONE STREET, PROCEED INTO MAKHUBELA STREET, DROP OFF AND LOAD, PROCEED AND TURN LEFT INTO TSAMAYA ROAD, DROP OFF AND LOAD, TURN RIGHT INTO DENNEBOOM STATION MAIN TAXI RANK.DROP OFF AND LOAD.

7.1.1.2 DENNEBOOM STATION MAIN TAXI RANK (Origin), SANDS\KUBONE TEMPORARY ALLOCATED TAXI RANK (Destination) - GPTSHMATA1914(1001MY138AP600052094)FROM DENNEBOOM STATION MAIN TAXI RANK.TURN LEFT INTO TSAMAYA ROAD, TURN RIGHT INTO MAKHUBELA STREET,DROP OFF AND LOAD,JOIN KUBONE STREET,PROCEED INTO H.M PITJE STREET,TURN LEFT INTO TSOMO STREET DROP OFF AND LOAD,PROCEED TO BALEBOGENG CENTRE,DROP OFF AND LOAD.

RETURN BACK USING THE SAME ROUTES.

7.1.1.2 DENNEBOOM STATION MAIN TAXI RANK (Origin), SANDS\MASEKO TEMPORARY ALLOCATED TAXI RANK (Destination) - GPTSHMATA1913(1001MY138EEQ00052086)FROM DENNEBOOM STATION MAIN TAXI RANK .TURN

RIGHT INTO TSAMAYA ROAD PROCEED AND TURN LEFT INTO DR REBEIRO DRIVE, TURN RIGHT INTO SHABANGU STREET, AND PROCEED PASS MASEKO SHOPPING CENTRE, PROCEED AND JOIN TSOMO STREET, TURN LEFT INTO SIBANDA STREET, DROP OFF AND LOAD PROCEED TO WATERKLOOF STREET.THEN JOIN TSAMAYA ROAD, DROP OFF AND LOAD, THE PROCEED TO DENNEBOOM STATION MAIN TAXI RANK,

RETURN BACK USING THE SAME ROUTES.

- 7.1.1.2 DENNEBOOM STATION MAIN TAXI RANK (Origin), MAHUBE\EXT10\EXT17 TEMPORARY ALLOCATED TAXI RANK (Destination) - GPTSHMATA1912(1001MY1000NP00052081)FROM DENNEBOOM STATION MAIN TAXI RANK.TURN RIGHT INTO TSAMAYA ROAD PROCEED AND TURN RIGHT INTO MALULEKE STREET, JOIN HANS STRYDOM,TURN LEFT IN TSAMAYA ROAD PROCEED AND TURN LEFT INTO DENNEBOOM STATION MAIN TAXI RANK.
- 7.1.1.2 DENNEBOOM STATION MAIN TAXI RANK (Origin), PHASE 5\RDP\LUSAKA\EXT11\EXT 5 TEMPORARY ALLOACTED TAXI RANK (Destination) - GPTSHMATA1911(1001MY1205RN00052079)FROM DENNEBOOM STATION MAIN TAXI RANK .TURN RIGHT INTO TSAMAYA ROAD PROCEED AND TURN RIGHT INTO SHILOBANE STREET DROP OFF AND LOAD,PROCEED TURN LEFT INTO HANS STRYDOM ROAD,PROCEED AND TURN RIGHT INTO HECTOR PIETERSON DRIVE DROP OFF AND LOAD.

RETURN BACK USING THE SAME ROUTES.

- 7.1.1.2 DENNEBOOM STATION MAIN TAXI RANK (Origin), LION BRIDGE\MOTIMALENYORA\EXT 4 TEMPORARY ALLOCATED TAXI RANK (Destination) - GPTSHMATA1910(1001MY1001MY00052076)FROM DENNEBOOM STATION MAIN TAXI RANK .TURN RIGHT INTO TSAMAYA ROAD PROCEED AND TURN RIGHT INTO PHIRI STREET PROCEED TURN LEFT INTO HINTER LAND DRIVE PROCEED AND TURN LEFT INTO BROADWAY DRIVE ,PROCEED AND JOIN PHATUDI STREET,PROCEED TURN LEFT INTO TSAMAYA ROAD ,PROCEED NAD TURN LEFT INTO THE DENNEBOOM MAIN TAXI RANK.DROP OFF AND LOAD.
- 7.1.1.2 DENNEBOOM STATION MAIN TAXI RANK (Origin), SHELL GARAGE\PHOMOLONG\EXT 6 TEMPORARY ALLOCATED TAXI RANK (Destination) - GPTSHMATA1909(1001MY1000GX00052075)FROM DENNEBOOM STATION MAIN TAXI RANK, LOAD, TURN RIGHT INTO TSAMAYA ROAD PROCEED AND TURN RIGHT INTO HINTER LAND DRIVE PROCEED AND PASS HANS STRYDOM ROAD, DROP OFF AND LOAD,PROCEED AND CHANGE INTO MOHWELERENG STREET PROCEED UP TO HANS STRYDOM ROAD DROP OFF AND LOAD.

RETURN1:

FROM MAHWELERENG TURN LEFT INTO HANS STRYDOM ROAD, PROCEED TURN RIGHT INTO HINTER LAND DRIVE, PROCEED TURN LEFT INTO TSAMAYA ROAD PROCEED TURN LEFT INTO DENNEBOOM MAIN TAXI RANK, DROP OFF AND LOAD.

7.1.1.2 DENNEBOOM STATION MAIN TAXI RANK (Origin), BUFFERZONE/IKAGENG/PHOMOLONG/MAMELODI EXTENSION 6 TEMPORARY ALLOCATED TAXI RANK (Destination) -GPTSHMATA1908(1001MY1000GX00052074)FROM DENNEBOOM STATION MAIN TAXI RANK, LOAD, TURN RIGHT INTO TSAMAYA ROAD PROCEED INTO SERAPENG STREET, PASS MAMELODI DAY HOSPITAL PROCEED, TURN LEFT INTO MOTIMALENYORA STREET, DROP OFF AND LOAD,PROCEED AND TURN RIGHT INTO POLOMETSI STREET, DROP OFF AND LOAD,TURN RIGHT INTO MOLOKOLOKO STREET DROP OFF AND LOAD,PROCEED TURN RIGHT INTO HINTER LAND DRIVE,PROCEED AND PASS HANS STRYDOM ROAD, DROP OFF AND LOAD,PROCEED AND CHANGE INTO MOHWELERENG STREET PROCEED UP TO HANS STRYDOM ROAD DROP OFF AND LOAD.

RETURN BACK USING THE SAME ROUTES LOAD.

7.1.1.2 NELLMAPIUS MAIN TAXI RANK (Origin), PRETORIA BLOED STREET MAIN TAXI RANK (Destination) -GPTSHMATA1907A1(1000PN1001OL00052073)FROM NELLMIPIUS TAXI RANK, LOAD, PROCEED ALWYN STREET, TURN RIGHT INTO OLD PRETORIA ROAD, PROCEED TRURN RIGHT INTO SILVERTON OAKLAND ROAD, PROCEED TO STORMVOEL ROAD, PROCEED TO MICHAEL BRINK ROAD, PROCEED AND TURN LEFT INTO H.F. VERWOED DRIVE, PROCEED AND TURN RIGHT INTO DOCTOR SAVAGE ROAD, PROCEDD TO BLOED STREET RANK OFFLOAD AND LOAD ALL THE WAY.

RETURN ROUTE:

FROM BLOED STREET TAXI RANK, TURN RIGHT INTO BOOM STREET, PROCEED TO DR SALVAGE ROAD, TURN LEFT INOT VOORTREKKER ROAD, PROCEED TURN RIGHT INTO FREDERIKA STREET, PROCEED AND TURN RIGHT INTO FRATES DRIVE, TURN LEFT INTO MICHAEL BRINK STREET, PROCEED TO STORMVOEL ROAD, PROCEED AND TURN RIGHT INTO SILVERTON AUCKLAND ROAD, PROCEED AND TURN RIGHT INTO PRETORIA

)

ROAD, PROCEED AND TURN LEFT INTO ALWYN ROAD, PROCEED AND ENTER NELLMAPIUS TAXI RANK, OFFLOAD AND LOAD ALL THE WAY.

7.1.1.2 NELLMAPIUS MAIN TAXI RANK (Origin), PRETORIA BLOED STREET MAIN TAXI RANK (Destination) -GPTSHMATA1907(1000PN1001OL00052072)FROM NELLMIPIUS TAXI RANK, LOAD, PROCEED INTO ALWYN STREET, TURN RIGHT INTO OLD PRETORIA ROAD, PROCEED AND TURN LEFT INTO WATERMEYER ROAD, PROCEED AND TURN RIGHT INTO N4 WEST, PROCEED TO PRETORIA STREET, PROCEED AND TURN RIGHT INTO BEATRICE STREET, PROCEEDAND TURN LEFT INTO DR SALVAGE ROAD, PROCEED TO BLOED STREET, OFFLOAD AND LOAD ALL THE WAY.

RETURN ROUTE:

FROM BLOED STREET, LOAD, TURN RIGHT INTO BOOM STREET, PROCEED AND TURN RIGHT INTO PRINSLOO STREET, PROCEED AND TURN RIGHT INOT PRINSLOO STREET, PROCEED AND TURN LEFT INTO WATERMEYER ROAD, PROCEED AND TURN RIGHT INTO PRETORIA ROAD, PROCEED AND TURN LEFT INTO ALWYN STREET, PROCEED AND ENTER NELLMAPIUS TAXI RANK, OFFLOAD AND LOAD ALL THE WAY.

7.1.1.2 NELLMAPIUS MAIN TAXI RANK (Origin), BOSMAN STATION TAXI RANK (Destination) -GPTSHMATA1906(1000PN10012J00052071)FROM NELLMAPIUS TAXI RANK, LOAD, PROCEED TO ALWYN STREET, TURN LEFT INTO LESEDI STREET, PROCEED TO OLD PRETORIA ROAD, TURN LEFT INTO SIMON VERMOTEN, PROCEED AND TURN RIGHT INTO N4, PROCEED TO PRETORIUS STREET, TURN LEFT INTO PAUL KRUGER STREET,TURN RIGHT INTO SCHIDING STREET,PROCEED TO BOSMAN STATION, OFFLOAD,

RETURN BY TURNING RIGHT INTO JACOB MAREE STREET, TURN RIGHT INTO SCHOEMAN STREET, BACK INTO N4 EAST, PROCEED TURN LEFT INTO SIMON VERMOTEN, PROCEED AND TURN RIGHT INTO OLD PRETORIA ROAD, PROCEED AND ENTER NELLMAPIUS TAXI RANK, OFFLOAD AND LOAD ALL THE WAY.

7.1.1.3 NELLMAPIUS MAIN TAXI RANK (Origin), PRINSLOO TEMPORARY ALLOCATED TAXI RANK (Destination) -GPTSHMATA1905(1000PN1000LT00052070)FROM NELLMAPIUS MAIN TAXI RANK, LOAD, PROCEED TO ALWYN STREET, TURN RIGHT INTO OLD PRETORIA ROAD, PROCEED TO CHURCH STREET, PROCEED AND TUR NLEFT IJNTO PRINSLOO STREET, TURN RIGHT INTO PRETORIA STREET, PROCEED AND TURN RIGHT INTO VANDERWALT STREET, PROCEED TO BLOED TAXI RANK, OFFLOAD, PROCEED AND TURN RIGHT INTO BOOM STREET, PROCEED INTO PRINSLOO STREET, AND ENTER PRINSLOO STREET TEMPORARY RANK, OFFLOAD AND LOAD ALL THE WAY.

RETURN ROUTE:

FROM PRINSLOO STREET TEMPORARY TAXI RANK, LOAD, PROCEED AND TURN LEFT INTO CHURCH STREET, PROCEED TO OLD PRETORIA ROAD, PROCEED AND TURN LEFT INTO ALWYN STREET, AND ENTER NELLMAPIUS TAXI RANK, OFFLOAD AND LOAD ALL THE WAY.

7.1.1.3 NELLMAPIUS TAXI RANK (Origin), MARABASTAD\JERUSELEM TAXI RANK (Destination) -GPTSHMATA1904(1000PO1001)F00052069)FROM NELLMAPIUS TOWNSHIP MAIN TAXI RANK, LOAD, PROCEED TO ALWYN STREET, TURN RIGHT INTO OLD PRETORIA STREET,TURN RIGHT INTO HANS STRYDOM, TURN RIGHT INTO N4 WEST,PROCEED TO PRETORIUS STREET, PROCEED AND TURN RIGHT INTO BOSMAN STREET,PROCEED TURN LEFT INTO BLOEDSTREET, PROCEED TURN RIGHT INTO JERUSALEM STREET, PROCEED AND ENTER JERUSALEM TAXI RANK, OFFLOAD AND LOAD.

RETURN ROUTE: FROM JERUSALEM TAXI RANK, LOAD, PROCEED TO BOOM STREET, PROCEED AND TURN RIGHTY INTO ANDRIES STREET, PROCEED AND TUR NLEFT INTO SCHOEMAN STREET, PROCEED TO N2 EAST, PROCEED, TURN HANS STRYDOM STREET, PROCEED AND TURN LEFT INTO OLD PRETORIA ROAD, PROCEED AND TURN ALWYN STREET, PROCEED AND ENTER NELLMAPIUS TOWN, OFFLAOD AND LOAD ALL THE WAY.

7.1.1.3 DENNEBOOM/MAMELODI EAST TAXI RANK (Origin), MARABASTAD VIA GEZINA/SOUTPAN/CHAMBELIN (Destination) - GPTSHMATA1903A2(1001MY1001IF00052045)FROM DENNEBOOM TAXI RANK, TURN RIGHT INTO TSAMAYA ROAD, PROCEED TO STORMVOEL ROAD,PROCEED TO MICHAEL BRINK, TURN LEFT INTO CHAMBERLIAN ROAD, PROCEED TURN RIGHT INTO SOUTPAN ROAD,PROCEED TO BLOED STREET, OFFLOAD ONLY, TURN RIGHT INTO JERUSALEM STREET, PROCEED AND ENTER JERUSALEM TAXI RANK, OFFLOAD AND LOAD ALL THE WAY.

RETURN ROUTE:

FROM JERUSALEM TAXI RANK, LOAD, TURN RIGHT INTO BOOM STREET, PROCEED TO DR SALVAGE, PROCEED TO SOUTPAN ROAD, PROCEED AND TURN LEFT INTO SOUTPAN, PROCEED TO STORMVOEL, PROCEED TO MASAKHANE ROAD, PROCEED AND TURN RIGHT INTO ZASM STREET, TURN RIGHT INTO MASAKHANE STREET, PROCEED AND ENTER DENNEBOOM TAXI RANK, OFFLOAD AND LOAD ALL THE WAY 7.1.1.3 DENNEBOOM STATION MAIN TAXI RANK (Origin), NELLMAPIUS\EXT1,2,3,4 (Destination) -GPTSHMATA1916(1001MY1001PO00052312)FROM DENNEBOOM STATION MAIN TAXI RANK .TURN LEFT INTO MASAKHANE ROAD,JOIN SIMON VERMOOTEN ROAD,DROP OFF AND LOAD,TURN LEFT INTO PRETORIA ROAD,TURN LEFT INTO LOV DRIVE AVENUE INTO NELLMAPIUS. DROP OFF AND LOAD.

RETURN BACK THE SAME ROUTES.

7.1.1.3 DENNEBOOM/MAMELODI EAST TAXI RANK (Origin), MARABASTAD VIA GEZINA/SOUTPAN/CHAMBELIN (Destination) - GPTSHMATA1903A1(1001MY1001IF00052044)FROM DENNEBOOM TAXI RANK, LOAD, TURN LEFT INTO TSAMAYA ROAD, PROCEED TO STORMVOEL, PROCEED AND TURN LEFT INTO SOUTPAN ROAD, PROCEED TO BLOED STREET, OFFLOAD ONLY, TURN RIGHT INTO JERUSALEM STREET, PROCEED AND ENTER JERUSALEM TAXI RANK, OFFLOAD AND LOAD ALL THE WAY.

RETURN ROUTE:

FROM JERUSALEM TAXI RANK, LOAD, TURN RIGHT INTO BOOM STREET, PROCEED TO DR SALVAGE, PROCEED TO SOUTPAN ROAD, PROCEED AND TURN LEFT INTO SOUTPAN, PROCEED INTO MICHAEL BRINK, PROCEED TO STORMVOEL, PROCEED TO MASAKHANE ROAD, PROCEED AND TURN RIGHT INTO ZASM STREET, TURN RIGHT INTO MASAKHANE STREET, PROCEED AND ENTER DENNEBOOM TAXI RANK, OFFLOAD AND LOAD ALL THE WAY.

7.1.1.3 DENNEBOOM/MAMELODI EAST TAXI RANK (Origin), MARABASTAD VIA GEZINA/SOUTPAN/CHAMBELIN (Destination) - GPTSHMATA1903(1001MY1001IF00052042)(A) FROM DENNEBOOM TAXI RANK, LOAD, TURN LEFT INTO TSAMAYA ROAD, PROCEED TO STORMVEOL ROAD, PROCEED TO MICHAEL BRINK STREET, TURN LEFT INTO D.F. MALAN, TURN RIGHT INTO H.F VERWOED DRIVE, PROCEED AND TURN RIGHT INTO DR SALVAGE ROAD, PROCEED TURN LEFT INTO BLOED STREET, PROCEED TURN RIGHT INTO JERUSALEM STREET, PROCEED AND ENTER JERUSALEM TAXI RANK, OFFLOAD AND LOAD ALL THE WAY.

RETURN ROUTE:

FROM JERUSALEM TAXI RANK, LOAD, PROCEED TO BOOM STREET, PROCEED AND TURN LEFT INTO DR SALVAGE STREET, PROCEED AND TURN LEFT INTO VOORTREKKER ROAD, PROCEED TURN RIGHT INTO FREDERIKA STREET, PROCEED AND STURN RIGHT INTO FRATES STREET, PROCED AND TURN LEFT INTO MICHAEL BRIK, PROCEED TO STORMVOEL ROAD, PROCEED AND TURN RIGHT INTO MASAKHANE ROAD, PROCEED AND TURN RIGHT INTO ZASM STREET, TURN RIGHT INTO MASAKHANE STREET, PROCEED AND ENTER DENNEBOOM TAXI RANK, OFFLOAD AND LOAD ALL THE WAY.

7.1.1.3 DENNEBOOM STATION MAIN TAXI RANK (Origin), BOSMAN STATION TAXI RANK (Destination) -GPTSHMATA1902(1001MY1001K100052041)FROM DENNEBOOM STATION MAIN TAXI RANK, LOAD, PROCEED STRAIGHT INTO MASAKHANE ROAD, PROCEED STRAIGHT INTO WATLOO ROAD, PROCEED STRAIGHT INTO WATERMEYER ROAD, PROCEED AND TURN RIGHT INTO N4 WEST, PROCEED STRAIGHT INTO PRETORIUS STREET, PROCEED AND TURN LEFT INTO GORDON ROAD, LOAD AND OFFLOAD, PROCEED AND TURN RIGHT INTO DUNCAN STREET, OFFLOAD ONLY, PROCEED AND TURN RIGHT INTO LYNWOOD ROAD, LOAD AND OFFLOAD, PROCEED AND TURN RIGHT INTO PARK STREET, OFFLOAD, PROCEED AND PASS LOFTUS STADIUM, PROCEED AND TURN LEFT INTO ANDRIES STREET OFFLOAD PROCEED AND TURN RIGHT INTO BOSMAN STATION MAIN TAXI RANK, LOAD AND OFFLOAD.

RETURN USING SAME ROUTE:

7.1.1.3 MAMELODI EAST TEMPORARY ALLOCATED TAXI RANK (Origin), ROSSLYN MAIN TAXI RANK (Destination) -GPTSH(MATA)1931A1(10024D1001Q600170903)From Mamelodi East informal Taxi Rank join Baviaan Road proceed and turn left into Zambezi/ cullinan Road proceed, drop and load at Baviaanspoort, kameeldrift, Zambezi Shopping mall, kolonade, Sinoville proceed and turn right into Lavender road, turn left into Onderstepoort, proceed and pass Akasia proceed and join Brits Road proceed and join Rosslyn road proceed and turn left into Rosslyn Shopping Centre proceed and turn left into Rosslyn Taxi Rank drop and load all the way.

7.1.1.3 DENNEBOOM/MAMELODI EAST TAXI RANK (Origin), SOSHANGUVE (SOSHANGUVE) (Destination) -GPTSH(MATA)1936A(1001QA1000MW00170899)From Denneboom Taxi Rank in Mamelodi via Stormvoel Road into N1 High way join to Bakwena Platinum Road- join Mabopane High Way (R80) – join Commissioner Street- proceed and turn right into Buitekant Street – proceed and turn left into Rietgat Taxi Rank and back to Mamelodi using the same route off loading only.

From Rietgat Taxi rank in Soshanguve- turn right into Buitekant Street- proceed into Commissioner Street – join Mabopane High Way (R80) join Bakwena Platinum Road join N1 High Way into Stormvoel Road turn right into Denneboom Taxi rank off loading only and return back to Soshanguve using the same route. ALTERNATIVE ROUTE

From Denneboom Taxi Rank in Mamelodi turn left into Stormvoel road, proceed with Stormvoel road, turn right into N1 Pietersburg High Way proceed and turn left into Walmanstal R163 road proceed and turn right into Hammanskraal R101

road, turn right into Rooival R101 road proceed and turn right into Soutpans M35 road, proceed and turn left into Soshanguve road and turn right into Commissioner road proceed and turn right into Buitekant Street proceed and turn left into Rietgat Taxi Rank in Soshanguve and return using the same route(back to denneboom taxi rank) in Mamelodi.

7.1.1.3 DENNEBOOM\MAMELODI MAIN TAXI RANK (Origin), DE LA REY (Lyttleton Manor) (Destination) -GPTSH(MATA)1938(1001P91372YD00170574)ALTERNATIVE

From Denneboom – Simon Ver Mooten turn left proceed – drop and load on corner Hans Strydom (M10) and R104 (Bronkhorstpruit) proceed straight drop and load into Mooiplaas A.H. proceed into Pienaarspoort A.H. area drop and load proceed and turn right on R515 (R25) Kempton park.

Proceed into Bapsfontein A.H. Road. Proceed drop & load in Donkerhoek A.H. area proceed drop/load in Boschkop A.H. area proceed drop/load in Kanana informal settlement area.

Proceed and turn left into R25 drop/load on Rietfontein A.H. area proceed drop/load in Dorstfontein A.H. area proceed drop/load in Vaalbank A.H. area. Proceed and turn left into Dela Ray street proceed turn right into Lamhan street informal taxi rank.

Return the same route drop off and load all the way.

RETURN ROUTE

From Onbekend informal taxi rank proceed straight on R25 Bronkhorstpruit Road proceed and pass corner M6 and R25 informal taxi rank proceed on R25 north and turn left into R515 (R25) proceed and turn left into R104 proceed and turn right into Hans Strydom proceed into Mamelodi East taxi rank drop off and load all the way.

7.1.1.4 Silverton (Old Pretoria Rd) (Origin), Silverton (Old Pretoria Rd) (Destination) -GPTSH(MATA)1937(1000PH1000PH00170570)FROM SILVERTON RAILWAY STATION TO AROUND SILVERTON AREA

From Silverton station on Moreleta street towards west proceed straight turn left into Cresswell street proceed turn right into Pretoria Road proceed straight turn left into Cussonia street proceed straight turn left into Onida street proceed join Fakkel street proceed straight turn left into Moreleta street to Silverton station load and off load. Drop off and load all the way.

B. From Silverton station on Moreleta street toward west into Dykor street proceed straight turn left into Pretoria street proceed and turn right into Fakkel street proceed and turn left into President street proceed straight turn left into Van wyk street proceed straight turn left into Jansmyn street proceed and turn right into Fountain street proceed turn left into Moreleta street. Proceed up to Silverton station informal taxi rank, drop off and load all the way.

7.1.1.4 Silverton (Old Pretoria Rd) (Origin), EASTLYN PLAZA MAIN TAXI RANK (Destination) -

GPTSH(MATA)1936(1000PH1001TZ00170565)From Silverton station on Moreleta street proceed straight towards west turn right into Dykor street proceed straight, turn left into Stormvoel street proceed straight turn right into Malgas road and turn left into East Lynn taxi rank. Drop off and load all the way.

B. From Silverton station on Moreleta street towards west proceed straight turn right into Cresswell street proceed turn left into koedoespoort street proceed straight into Baviaanspoort road and turn left into Malgas street and turn left into East Lynn taxi tank. Drop off and load all the way.

7.1.1.4 DENNEBOOM MAMELODI MAIN TAXI RANK (Origin), CENTURION TAXI RANK (Destination) -

GPTSH(MATA)1935(1001P91001KT00170561)ALTERNATIVE: From N1 turn left into Rigel Avenue, turn right into Rigel Avenue proceed straight and turn left into Nepture street proceed and turn left into Orion street and turn right into Muskejaad street proceed turn right into Cliff street proceed into Skilpal street proceed and turn left into Elephant street proceed and turn left into Cliff street.

Proceed and off rand into Delmas Road turn right into Hans strydom proceed and join M10 Sunderland Ridge turn left into Kruger Avenue turn right into Hofmeyer turn left into Botha Avenue proceed and turn right into M19 Cantonment Road.

Proceed and join Rabie proceed and turn left into Jean Avenue proceed and turn right into Hendrick Verwoed Avenue. Proceed and turn left into Embarkment road proceed and turn right into Gordon Hood and turn left into Heuwel Avenue proceed and turn right into Mike Crawford street proceed into Centurion taxi rank. RETURN ROUTE FROM CENTURION TO MAMELODI

Nellmapius to John Voster.

From Centurion main taxi rank proceed and turn right into South street proceed and turn right into Heuwel street proceed and turn left into John Voster proceed and turn left into Nellmapius road proceed straight pass R21 proceed and turn left into Delmas Road proceed and turn right into N1 north proceed and join N4 proceed and turn left into Water Meyer proceed and join Watloo Road proceed and turn right into Tsamaya Road, proceed and turn right into Denneboom main taxi rank.

- 7.1.1.4 DENNEBOOM STATION MAIN TAXI RANK (Origin), Gapamadi (Greater Groblersdal Rural) (Destination) -GPSTH(MATA)1934 (1001MY52096L10170534)DENNEBOOM /MAMELODI EAST TAXI RANK. GA-GAPANE MAIN TAXI RANK FROM DENNEBOOM/MAMELODI EAST TAXI RANK, LOAD, TURN LEFT INTO TSAMAYA ROAD, PROCEED STRAIGHT AND JOIN STORMVOEL ROAD, TURN RIGHT INTO N1 NORTH, OFFRAMP INTO TZANEEN ROAD, PROCEED AND PASS PIETERSBURG, TURN RIGHT INTO SOLOMON DALE ROAD, PROCEED AND PASS MOEKETSI RAILWAY STATION, JOIN DUIWELKLOOF ROAD, TURN LEFT INTO MODJADJI DRIVE, TURN LEFT INTO GA-KGAPANE MAIN TAXI RANK. OFF-LOAD AND LOAD. RETURN BACK SAME ROUTE TO DENNEBOOM /MAMELODI EAST TAXI RANK.
- 7.1.1.4 DENNEBOOM STATION MAIN TAXI RANK (Origin), DENNILTON MAIN TAXI RANK* (Destination) -GPSTH(MATA)1933 (1001MY10020G00170533)FROM DENNEBOOM/ MAMELODI EAST TAXI RANK LOAD, TURN

RIGHT INTO TSAMAYA ROAD, PROCEED AND TURN LEFT INTO BAVIAAN ROAD, PROCEED STRAIGHT AND JOIN MOLOTO, PROCEED AND PASS MOLOTO VILLAGE, PROCEED AND TURN LEFT INTO KWAMHLANGA TAXI RANK, OFF LOAD AND RETURN BACK TO MOLOTO ROAD, PROCEED AND TURN RIGHT INTO DENNILTON ROAD, PROCEED AND OFFF LOAD AT MOTHETSI SHOPPING CENTER, PHILADELPHIA HOSPITAL, TURN RIGHT INTO VERINA ROAD, TURN LEFT INTO DENNILTON TAXI RANK, OFFLOAD AND LOAD.

RETURN BACK SAME ROUTE TO DENNEBOOM /MAMELODI EAST TAXI RANK.

- 7.1.1.4 DENNEBOOM/MAMELODI EAST TAXI RANK (Origin), Cullinan (Oak Ave & R513) (Destination) -GPTSH(MATA)1930(1001QA1000Q210120460)FROM DENNEBOOM/ MAMELODI EAST TAXI RANK LOAD, TURN RIGHT INTO TSAMAYA ROAD, PROCEED AND TURN LEFT INTO BAVIAAN ROAD, PROCEED AND RIGHT INTO CULLINAN ROAD, PROCEED STRAIGHT INTO CULLINAN SHOPPING CENTRE DROP OFF AND LOAD, AND RETURN BACK SAME ROUTE TO DENNEBOOM /MAMELODI EAST TAXI RANK.
- 7.1.1.4 DENNEBOOM/MAMELODI EAST TAXI RANK (Origin), MARABASTAD VIA GEZINA/SOUTPAN/CHAMBELIN (Destination) - GPTSHMATA1903A4(1001MY1001IF00052052)FROM MAMELODI EAST TAXI RANK, LOAD, TURN LEFT INTO TSAMAYA ROAD, TURN RIGHT INTO CROSS ROAD, PROCEED INTO LEDWABA STREET, PROCEED INTO SIBANDA STREET, TURN RIGHT INTO TSAMAYA ROAD, PASS DENNEBOOM TAXI RANK, PROCEED TO STORMVEOL ROAD, TURN LEFT INTO SOUTPAN ROAD, PROCEED TO DR SALVAGE ROAD, PROCEED STRAIGHT INTO BLOED STREET, OFFLOAD AND LOAD, PROCEED AND TURN RIGHT INTO JERUSALEM STREET, PROCEED AND ENTER MARABASTAD MAIN TAXI RANK, OFFLOAD AND LOAD.

RETURN USING SAME ROUTE

7.1.1.4 DENNEBOOM/MAMELODI EAST TAXI RANK (Origin), MARABASTAD VIA GEZINA/SOUTPAN/CHAMBELIN (Destination) - GPTSHMATA1903A3(1001MY1001IF00052051)FROM MAMELODI EAST TAXI RANK, LOAD, TURN LEFT INTO TSAMAYA ROAD, TURN RIGHT INTO CROSS ROAD, PROCEED INTO LEDWABA STREET, PROCEED INTO SIBANDA STREET, TURN RIGHT INTO TSAMAYA ROAD, PASS DENNEBOOM TAXI RANK, PROCEED TO STORMVEOL ROAD, PROCEED TO MICHAEL BRINK STREET, TURN LEFT INTO D.F. MALAN, TURN RIGHT INTO H.F VERWOED DRIVE, PROCEED AND TURN RIGHT INTO DR SALVAGE ROAD, PROCEED TURN LEFT INTO BLOED STREET, PROCEED TURN RIGHT INTO JERUSALEM STREET, PROCEED AND ENTER JERUSALEM TAXI RANK, OFFLOAD AND LOAD ALL THE WAY.

RETURN ROUTE:

FROM JERUSALEM TAXI RANK, LOAD, PROCEED TO BOOM STREET, PROCEED AND TURN LEFT INTO DR SALVAGE STREET, PROCEED AND TURN LEFT INTO VOORTREKKER ROAD, PROCEED TURN RIGHT INTO FREDERIKA STREET, PROCEED AND TURN RIGHT INTO FRATES STREET, PROCEED AND TURN LEFT INTO MICHAEL BRINK, PROCEED TO STORMVOEL ROAD, PROCEED AND TURN RIGHT INTO MASAKHANE ROAD, PROCEED INTO TSAMAYA ROAD, TURN LEFT INTO SIBANDA STREET, TURN RIGHT INTO LEDWABA STREET, PROCEED INTO CROSS ROAD, PROCEED AND TURN LEFT INTO TSAMAYA ROAD, PROCEED AND ENTER MAMELODI EAST TAXI RANK, OFFLOAD AND ALL THE WAY.

7.1.1.4 DENNEBOOM\MAMELODI MAIN TAXI RANK (Origin), PRETORIA CBD (Destination) -GPTSHMATA1901A1(1001MY1001OL00052038)ALTERNATIVE 1. FROM DENNEBOOM STATION MAIN TAXI RANK, PROCEED AND JOIN PRETORIUS STREET, COLBAYN, PROCEED AND TURN LEFT INTO HEMILTON ROAD, TURN RIGHT IN EASLYN STREET, PROCEED TO SUNNYSIDE, JOIN SKINNER STREET, TURN RIGHT VAN DER WALT STRET, PROCEED INTO BLOED STREET, PROCEED TO BLOED STREET MAIN TAXI RANK, OFFLOAD ONLY,

RETURN ROUTE:

FROM BLOED STREET MAIN TAXI RANK, TURN RIGHT INTO BOOM STREET, TURN RIGHT INTO PRINSLOO STREET, LOAD, PROCEED AND TURN LEFT INTO SCHOEMAN STREET, PROCEED STRAIGHT INTO N4 EAST, TURN LEFT INTO WATERMEYER STREET, PROCEED STRAIGHT INTO WATLOO ROAD, PROCEED AND TURN LEFT INTO ZASM STREET, PROCEED AND TURN RIGHT INTO MASAKHANE STREET, PROCEED AND ENTER DENNEBOOM STATION MAIN TAXI RANK. OFFLOAD AND LOAD.

7.1.1.4 DENNEBOOM STATION MAIN TAXI RANK (Origin), PRETORIA BLOED STREET MAIN TAXI RANK (Destination) -GPTSHMATA1901(1001MY1001OL00052037)FROM DENNEBOOM/MAMELODI EAST TAXI RANK, LOAD, TURN LEFT INTO TSAMAYA ROAD, PROCEED TO WATLOO ROAD, TURN RIGHT INTO OLD PRETORIA ROAD, PROCEED INTO CHURCH STREET, PROCEED AND TURN LEFT INTO PRINSLOO STREET, TURN RIGHT INTO PRETORIUS STREET, TURN RIGHT INTO VANDER WALT STREET, PROCEED AND TURN RIGHT INTO BLOED STREET TAXI RANK, OFFLOAD AND LOAD. OFFLOAD AND LOAD ALL THE WAY.

RETURN ROUTE:

FROM BLOED STREET MAIN TAXI RANK, LOAD, TURN RIGHT INTO PRINSLOO STREET, PROCEED AND TURN LEFT INTO VERMELEUN STREET, PROCEED INTO CHURCH STREET, PROCEED TO OLD PRETORIA ROAD,

PROCEED AND TURN LEFT INTO WATLOO ROAD, TURN INTO ZASM STREET, TURN INTO MASAKHANE ROAD, PROCEED AND ENTER DENNEBOOM/ MAMELODI EAST TAXI RANK, OFFLOAD AND LOAD ALL THE WAY.

- 7.2.) Current List of Routes
- 7.2.1.) Minibus taxi-type service
- 7.2.1.1. DENNEBOOM/MAMELODI EAST TAXI RANK (Origin), CENTURION TAXI RANK (Destination) -GPTSHMATA1926(1001MY1001KT00052120)FROM DENNEBOOM/MAMELODI EAST MAIN TAXI RANK, LOAD, PROCEED INTO MASAKHANE ROAD, PROCEED INTO WATLOO ROAD, PROCEED INTO WATERMEYER ROAD, PROCEED AND TURN RIGHT INTO N4 WEST, PROCEED ANDD TURN LEFT INTO N1 SOUTH, PROCEED AND OFFRAMP LEFT INTO JOHN VOSTER DRIVE, PROCEED AND TURN RIGHT INTO LENCHEN AVENUE, TURN LEFT INTO SOUTH STREET, TURN LEFT INTO CENTURION MAIN TAXI RANK, OFFLOAD AND LOAD.

RETURN TRIP.

FROM CENTURION MAIN TAXI RANK, LOAD, TURN RIGHT INTO SOUTH STREET, PROCEED AND TURN RIGHT INTO HEUEEL STREET, PROCEED AND TURN LEFT INTO JOHN VOSTER DRIVE, PROCEED AND TURN LEFT INTO N1 NORTH, PROCEED AND TURN LEFT INTO N4 EAST, PROCEED AND TURN LEFT INTO WATERMEYER ROAD, PROCEED AINTO WATLOO ROAD, TURN LEFT INTO ZASM STREET, PROCEED AND TURN RIGHT INTO MASAKHANE ROAD, PROCEED AND ENTER DENNEBOOM STATION MAIN TAXI RANK, OFFLOAD AND LOAD,

7.2.1.2. DENNEBOOM/MAMELODI EAST TAXI RANK (Origin), ELARDUSPARK VIA MORELETA PARK TEMPORARY ALLOCATED TAXI RANK (Destination) - GPTSHMATA1922(1001MY1205MT00052115)FROM DENNEBOOM/MAMELODI EAST TAXI RANK LOAD, PROCEED AND JOIN MASAKHANE ROAD, PROCEED AND JOIN WATLOO ROAD, PROCEED AND JOIN WATER MEYER STREET DROP OFF AND LOAD, PROCEED AND TURN RIGHT INTO CUSSONIA STREET DROP OFF AND LOAD, PROCEED AND TURN LEFT INTO MEIRING NAUDE STREET DROP OFF AND LOAD, PROCEED AND CROSS LYNWOOD ROAD, PROCEED STRAIGHT INTO N1 SOUTH, PROCEED STRIAGHT AND TURN LEFT INTO DELMAS OFF RAMP, TURN RIGHT INTO ELARDUS PARK SHOPPING CENTRE DROP OFF AND LOAD.

RETURN BACK THE SAME ROUTE, DROP OFF AND LOAD.

7.2.1.3. DENNEBOOM/MAMELODI EAST TAXI RANK (Origin), MIDRAND/ALEXANDRA/SANDTON CITY (Destination) -GPTSHMATA1927(1001MY1001KO10052121)FROM DENNEBOOM/MAMELODI EAST MAIN TAXI RANK. LOAD. PROCEED INTO MASAKHANE ROAD, PROCEED INTO WATLOO ROAD, PROCEED STRAIGHT INTO WATERMEYER ROAD, PROCEED AND TURN RIGHT INTO N4 WEST, PROCEED AND TURN LEFT N1 SOUTH, PROCEED AND PASS CENTURION. PROCEED TURN LEFT INTO OLD JOHANNESBURG ROAD. PROCEED AND TURN RIGHT INTO BRAKFONTEIN ROAD, PROCEED AND TURN LEFT INTO OLD JOHANNESBURG ROAD, PROCEED AND TURN RIGHT INTO R562 WEST, TURN LEFT INTO NOORDWYK LEYER ROAD, PLROCEED AND TURN LEFT INTO VODACOM BOULEVARD, OFFLOAD ONLY, TURN BACK INTO BOULEVARD ROAD, PROCEED AND TURN LEFT INTO NOORDWYK LEYER ROAD, PROCEED AND TURN LEFT INTO NEW ROAD AVENUE, PROCEED AND TURN RIGHT INTO OLD PRETORIA MAIN ROAD, PROCEED AND TURN LEFT INTO SUID STREET, PROCEED INTO MIDRAND TAXI RANK, OFFLOAD ONLY, TURN RIGHT INTO SUID STREET, TURN LEFT INTO OLD PRETORIA MAIN ROAD, PROCEED AND TURN RIGHT INTO ALLENDALE ROAD, TURN LEFT MI SOUTH, PROCEED AND OFFRAMP LEFT INTO WOODMEAD ROAD, PROCEED AND TURN LEFT INTO WOODMEAD DRIVE, PROCEED AND TURN RIGHT INTO PRETORIA MAIN ROAD, PROCEED AND TURN LEFT INTO WATT AVENUE, PROCEED AND TURN LEFT INTO THIRD AVENUE, PROCEED INTO ALEXANDER MAIN TAXI RANK, OFFLOAD ONLY, PROCEED AND TURN RIGHT INTO THIRD AVENUE, PROCEED AND TURN LEFT INTO OLD PRETORIA MAIN ROAD, PROCEED AND TURN RIGHT INTO M85 (ARTRIGHT DRIVE), PROCEED AND TURN LEFT INTO KATHERINE AVENUE, TURN RIGHT SANDTON CITY MAIN TAXI RANK, OFFLOAD AND LOAD.

RETURN BACK USING SAME ROUTE.

7.2.1.4. DENNEBOOM/MAMELODI EAST TAXI RANK (Origin), HAMMANSKRAAL/KOPANONG MAIN TAXI RANK (Destination) - GPTSHMATA1928(1001MY1001N100052122)FROM DENNEBOOM STATION MAIN TAXI RANK, LOAD, TURN LEFT INTO TSAMAYA ROAD, PROCEED STRAIGHT INTO STORMVOEL STREET, PROCEED AND TURN RIGHT INTO N1 NORTH, PROCEED TURN LEFT AT WALLMANSTHAL OFF RAMP, TURN RIGHT INTO R101 NORTH, PROCEED AND CROSS DOUGLAS ROAD, PROCEED AND TURN LEFT INTO HAMMANSKRAAL/KOPANONG MAIN TAXI RANK.

FROM HAMMANSKRAAL KOPANONG MAIN TAXI RANK, LOAD, TURN RIGHT INTO HERMAN STREET, TURN RIGHT INTO R101, TURN LEFT TOWARDS WALLMANSTHAL ROAD, PROCEED AND TURN RIGHT INTO N1 SOUTH, PROCEED AND TURN LEFT INTO STORMVOEL/MAMELODI OFF RAMP, PROCEED AND TURN LEFT STORMVOEL ROAD, PROCEED AND TURN RIGHT INTO MASAKHANE ROAD, TURN RIGHT INTO ZASM STREET, PROCEE INTO DENNEBOOM MAIN TAXI RANK. OFFLOAD AND LOAD

7.2.1.5. DENNEBOOM STATION MAIN TAXI RANK (Origin), EKANGALA TEMPORARY ALLOCATED TAXI RANK (Destination) - GPTSHMATA1929(1001MY1201D410052123)FROM DENNEBOOM STATION LOAD, TURN RIGHT INTO TSAMAYA ROAD, PROCEED AND TURN LEFT INTO BAVIAAN ROAD,PROCEED AND RIGHT INTO CULLINAN ROAD, PROCEED AND PASS CULLINAN SHOPPING CENTRE, PROCEED AND TURN LEFT INTO BRONKORSPRUIT ROAD, PROCEED AND TURN RIGHT INTO EKANGALA TAXI RANK, OFFLOAD AND LOAD .

RETURN SAME ROUTE

7.2.1.6. DENNEBOOM/MAMELODI EAST TAXI RANK (Origin), WONDERBOOM STATION/WONDERPARK/ROSSLYN (Destination) - GPTSHMATA1931(1001MY1000N800052124)FROM DENNEBOOM/MAMELODI EAST TAXI RANK LOAD, INTO TSAMAYA ROAD PROCEED AND JOIN STORMVOEL PROCEED TURN RIGHT INTO N1 TO PIETERSBURG PROCEED TURN LEFT INTO ZAMBESI DRIVE PROCEED PASS KOLONADE, SINOVILLE PROCEED AND TURN RIGHT INTO LAVENDER ROAD, TURN LEFT INTO ONDERSTEPOORT ROAD TURN LEFT INTO M1 TO PRETORIA PROCEED UPTO WONDERBOOM STATION DROP OFF AND LOAD, TURN RIGHT INTO RACHEL DE BEER STREET PROCEED PASS THERESA PARK DROP OFF, PROCEED ON RACHEL DE BEER, PROCEED AND JOIN BRITS ROAD, CROSS OVER (R80) MABOPANE HIGHWAY TURN RIGHT INTO HEINRICH AVENUE TURN RIGHT INTO WONDERPARK SHOPPING CENTRE DROP OFF AND LOAD, FROM WONDERPARK SHOPPING CENTRE TURN LEFT INTO HEINRICH AVENUE TURN LEFT INTO R80 MABOPANE HIGHWAY PROCEED UNTIL AT ROSSLYN OFF RAMP TURN LEFT INTO BRITS ROAD PROCEED AND JOIN ROSSLYN ROAD INTO ROSSLYN SHOPPING CENTRE DROP OFF AND LOAD,

RETURN BACK SAME ROUTE TO WONDERBOOM STATION, TURN RIGHT INTO ONDERSTEPOORT ROAD PROCEED AND TURN RIGHT INTO LAVENDER ROAD PROCEED AND TURN LEFT INTO ZAMBESI ROAD PROCEED, PASS SINOVILLE, PASS KOLONADE PROCEED AND TURN RIGHT INTO N1 SOUTH PROCEED AND TURN LEFT INTO STORNVOEL / MAMELODI OFF RAMP PROCEED AND TURN LEFT STORMVOEL ROAD TURN RIGHT INTO MASAKHANE ROAD TURN RIGHT INTO ZASM STREET, TURN RIGHT INTO DENNEBOOM STATION DROP OFF.

7.2.1.7. DENNEBOOM/MAMELODI EAST TAXI RANK (Origin), WONDERBOOM STATION/WONDERPARK/ROSSLYN (Destination) - GPTSHMATA1931A1(1001MY1000N900052125)FROM DENNEBOOM/MAMELODI EAST TAXI RANK LOAD, INTO TSAMAYA ROAD PROCEED AND JOIN STORMVOEL PROCEED TURN RIGHT INTO N1 TO PIETERSBURG PROCEED TURN LEFT INTO ZAMBESI DRIVE PROCEED PASS KOLONADE, SINOVILLE PROCEED AND TURN RIGHT INTO LAVENDER ROAD, TURN LEFT INTO ONDERSTEPOORT, PROCEED AND PASS AKASIA, PROCEED AND JOIN BRITS ROAD PROCEED AND JOIN ROSSELYN ROAD, PROCEED STRAIGHT INTO ROSSLYN TAXI RANK DROP OFF AND LOAD.

RETURN BACK THE SAME ROUTE. DROP OFF AND LOAD.

7.2.1.8. DENNEBOOM/MAMELODI EAST TAXI RANK (Origin), TEMBISA OAKMOOR TAXI RANK (Destination) -GPTSHMATA1932(1001MY1001MK10052126)FROM DENNEBOOM/MAMELODI EAST TAXI RANK LOAD, PROCEED AND JOIN MASAKHANE ROAD, PROCEED AND JOIN WATLOO ROAD, PROCEED AND JOIN WATER MEYER ROAD, TURN RIGHT INTO N4 WEST, PROCEED AND TURN LEFT INTO N1 SOUTH, PROCEED TURN LEFT INTO JAN SMUTS OFF RAMP (R21) PROCEED AND TURN LEFT INTO OLIFANTSFONTEIN OFF RAMP, TURN RIGHT OLD KEMPTON PARK ROAD DROP OFF, PROCEED STRAIGHT AND TURN LEFT INTO OLD KEMPTON PARK DROP OFF ROAD, TURN RIGHT INTO TEMBISA SOUTH ROAD DROP OFF, PROCEED AND TURN LEFT INTO BRIAN MAZIBUKO STREET DROP OFF, PROCEED STRAIGHT INTO TEMBISA OAKMOOR TAXI RANK DROP OFF AND LOAD.

RETURN BACK THE SAME ROUTE.

7.2.1.9. DENNEBOOM/MAMELODI EAST TAXI RANK (Origin), TEMBISA OAKMOOR TAXI RANK (Destination) -GPTSHMATA1932A1(1001MY1001MK10052127)FROM DENNEBOOM/MAMELODI EAST TAXI RANK LOAD, PROCEED AND JOIN MASAKHANE ROAD, PROCEED AND JOIN WATLOO ROAD, PROCEED AND JOIN WATER MEYER ROAD, TURN RIGHT INTO N4 WEST, PROCEED AND TURN LEFT INTO N1 SOUTH, PROCEED TURN LEFT INTO BOTHA AVENUE, DROP OFF AT IRENE STATION, PROCEED AND JOIN IRENE ROAD, PROCEED STRAIGHT UNTIL AT OLIFANTS FONTEIN ROAD DROP OFF, PROCEED AND PASS TEMBISA HOSPITAL DROP OFF, PROCEED AND JOIN BRIAN MAZIBUKO STREET, PROCEED STRAIGHT INTO TEMBISA OAKMOOR TAXI RANK DROP OFF AND LOAD.

RETURN BACK THE SAME ROUTE.

7.2.1.1 DENNEBOOM STATION MAIN TAXI RANK (Origin), NELLMAPIUS\EXT1,2,3,4 (Destination) -GPTSHMATA1916(1001MY1001PO00052312)FROM DENNEBOOM STATION MAIN TAXI RANK .TURN LEFT INTO MASAKHANE ROAD,JOIN SIMON VERMOOTEN ROAD,DROP OFF AND LOAD,TURN LEFT INTO PRETORIA ROAD,TURN LEFT INTO LOV DRIVE AVENUE INTO NELLMAPIUS. DROP OFF AND LOAD.

RETURN BACK THE SAME ROUTES.

7.2.1.1 DENNEBOOM STATION MAIN TAXI RANK (Origin), PRETORIA BLOED STREET MAIN TAXI RANK (Destination) -GPTSHMATA1901(1001MY1001OL00052037)FROM DENNEBOOM/MAMELODI EAST TAXI RANK, LOAD, TURN LEFT INTO TSAMAYA ROAD,PROCEED TO WATLOO ROAD, TURN RIGHT INTO OLD PRETORIA ROAD, PROCEED INTO CHURCH STREET, PROCEED AND TURN LEFT INTO PRINSLOO STREET,TURN RIGHT INTO PRETORIUS STREET, TURN RIGHT INTO VANDER WALT STREET, PROCEED AND TURN RIGHT INTO BLOED STREET TAXI RANK, OFFLOAD AND LOAD. OFFLOAD AND LOAD ALL THE WAY.

RETURN ROUTE:

FROM BLOED STREET MAIN TAXI RANK, LOAD, TURN RIGHT INTO PRINSLOO STREET, PROCEED AND TURN LEFT INTO VERMELEUN STREET, PROCEED INTO CHURCH STREET, PROCEED TO OLD PRETORIA ROAD, PROCEED AND TURN LEFT INTO WATLOO ROAD, TURN INTO ZASM STREET, TURN INTO MASAKHANE ROAD, PROCEED AND ENTER DENNEBOOM/ MAMELODI EAST TAXI RANK, OFFLOAD AND LOAD ALL THE WAY.

7.2.1.1 DENNEBOOMMAMELODI MAIN TAXI RANK (Origin), PRETORIA CBD (Destination) -GPTSHMATA1901A1(1001MY1001OL00052038)ALTERNATIVE 1. FROM DENNEBOOM STATION MAIN TAXI RANK, PROCEED AND JOIN PRETORIUS STREET, COLBAYN, PROCEED AND TURN LEFT INTO HEMILTON ROAD, TURN RIGHT IN EASLYN STREET, PROCEED TO SUNNYSIDE, JOIN SKINNER STREET, TURN RIGHT VAN DER WALT STRET, PROCEED INTO BLOED STREET, PROCEED TO BLOED STREET MAIN TAXI RANK, OFFLOAD ONLY,

RETURN ROUTE:

FROM BLOED STREET MAIN TAXI RANK, TURN RIGHT INTO BOOM STREET, TURN RIGHT INTO PRINSLOO STREET, LOAD, PROCEED AND TURN LEFT INTO SCHOEMAN STREET, PROCEED STRAIGHT INTO N4 EAST, TURN LEFT INTO WATERMEYER STREET, PROCEED STRAIGHT INTO WATLOO ROAD, PROCEED AND TURN LEFT INTO ZASM STREET, PROCEED AND TURN RIGHT INTO MASAKHANE STREET, PROCEED AND ENTER DENNEBOOM STATION MAIN TAXI RANK. OFFLOAD AND LOAD.

7.2.1.1 DENNEBOOM STATION MAIN TAXI RANK (Origin), BOSMAN STATION TAXI RANK (Destination) -GPTSHMATA1902(1001MY1001K100052041)FROM DENNEBOOM STATION MAIN TAXI RANK, LOAD, PROCEED STRAIGHT INTO MASAKHANE ROAD, PROCEED STRAIGHT INTO WATLOO ROAD, PROCEED STRAIGHT INTO WATERMEYER ROAD, PROCEED AND TURN RIGHT INTO N4 WEST, PROCEED STRAIGHT INTO PRETORIUS STREET, PROCEED AND TURN LEFT INTO GORDON ROAD, LOAD AND OFFLOAD, PROCEED AND TURN RIGHT INTO DUNCAN STREET, OFFLOAD ONLY, PROCEED AND TURN RIGHT INTO LYNWOOD ROAD, LOAD AND OFFLOAD, PROCEED AND TURN RIGHT INTO PARK STREET, OFFLOAD, PROCEED AND PASS LOFTUS STADIUM, PROCEED AND TURN LEFT INTO ANDRIES STREET OFFLOAD PROCEED AND TURN RIGHT INTO BOSMAN STATION MAIN TAXI RANK, LOAD AND OFFLOAD.

RETURN USING SAME ROUTE:

7.2.1.1 DENNEBOOM/MAMELODI EAST TAXI RANK (Origin), MARABASTAD VIA GEZINA/SOUTPAN/CHAMBELIN (Destination) - GPTSHMATA1903(1001MY1001IF00052042)(A) FROM DENNEBOOM TAXI RANK, LOAD, TURN LEFT INTO TSAMAYA ROAD, PROCEED TO STORMVEOL ROAD, PROCEED TO MICHAEL BRINK STREET, TURN LEFT INTO D.F. MALAN, TURN RIGHT INTO H.F VERWOED DRIVE, PROCEED AND TURN RIGHT INTO DR SALVAGE ROAD, PROCEED TURN LEFT INTO BLOED STREET, PROCEED TURN RIGHT INTO JERUSALEM STREET, PROCEED AND ENTER JERUSALEM TAXI RANK, OFFLOAD AND LOAD ALL THE WAY.

RETURN ROUTE:

FROM JERUSALEM TAXI RANK, LOAD, PROCEED TO BOOM STREET, PROCEED AND TURN LEFT INTO DR SALVAGE STREET, PROCEED AND TURN LEFT INTO VOORTREKKER ROAD, PROCEED TURN RIGHT INTO FREDERIKA STREET, PROCEED AND STURN RIGHT INTO FRATES STREET, PROCED AND TURN LEFT INTO MICHAEL BRIK, PROCEED TO STORMVOEL ROAD, PROCEED AND TURN RIGHT INTO MASAKHANE ROAD, PROCEED AND TURN RIGHT INTO ZASM STREET, TURN RIGHT INTO MASAKHANE STREET, PROCEED AND ENTER DENNEBOOM TAXI RANK, OFFLOAD AND LOAD ALL THE WAY.

7.2.1.1 DENNEBOOM/MAMELODI EAST TAXI RANK (Origin), MARABASTAD VIA GEZINA/SOUTPAN/CHAMBELIN (Destination) - GPTSHMATA1903A1(1001MY1001IF00052044)FROM DENNEBOOM TAXI RANK, LOAD, TURN LEFT INTO TSAMAYA ROAD, PROCEED TO STORMVOEL, PROCEED AND TURN LEFT INTO SOUTPAN ROAD, PROCEED TO BLOED STREET, OFFLOAD ONLY, TURN RIGHT INTO JERUSALEM STREET, PROCEED AND

ENTER JERUSALEM TAXI RANK, OFFLOAD AND LOAD ALL THE WAY.

RETURN ROUTE:

FROM JERUSALEM TAXI RANK, LOAD, TURN RIGHT INTO BOOM STREET, PROCEED TO DR SALVAGE, PROCEED TO SOUTPAN ROAD, PROCEED AND TURN LEFT INTO SOUTPAN, PROCEED INTO MICHAEL BRINK, PROCEED TO STORMVOEL, PROCEED TO MASAKHANE ROAD, PROCEED AND TURN RIGHT INTO ZASM STREET, TURN RIGHT INTO MASAKHANE STREET, PROCEED AND ENTER DENNEBOOM TAXI RANK, OFFLOAD AND LOAD ALL THE WAY.

7.2.1.1 DENNEBOOM/MAMELODI EAST TAXI RANK (Origin), MARABASTAD VIA GEZINA/SOUTPAN/CHAMBELIN (Destination) - GPTSHMATA1903A2(1001MY1001IF00052045)FROM DENNEBOOM TAXI RANK, TURN RIGHT INTO TSAMAYA ROAD, PROCEED TO STORMVOEL ROAD,PROCEED TO MICHAEL BRINK, TURN LEFT INTO CHAMBERLIAN ROAD, PROCEED TURN RIGHT INTO SOUTPAN ROAD,PROCEED TO BLOED STREET, OFFLOAD ONLY, TURN RIGHT INTO JERUSALEM STREET, PROCEED AND ENTER JERUSALEM TAXI RANK, OFFLOAD AND LOAD ALL THE WAY.

RETURN ROUTE:

FROM JERUSALEM TAXI RANK, LOAD, TURN RIGHT INTO BOOM STREET, PROCEED TO DR SALVAGE, PROCEED TO SOUTPAN ROAD, PROCEED AND TURN LEFT INTO SOUTPAN, PROCEED TO STORMVOEL, PROCEED TO MASAKHANE ROAD, PROCEED AND TURN RIGHT INTO ZASM STREET, TURN RIGHT INTO MASAKHANE STREET, PROCEED AND ENTER DENNEBOOM TAXI RANK, OFFLOAD AND LOAD ALL THE WAY

7.2.1.1 DENNEBOOM/MAMELODI EAST TAXI RANK (Origin), MARABASTAD VIA GEZINA/SOUTPAN/CHAMBELIN (Destination) - GPTSHMATA1903A3(1001MY1001IF00052051)FROM MAMELODI EAST TAXI RANK, LOAD, TURN LEFT INTO TSAMAYA ROAD, TURN RIGHT INTO CROSS ROAD, PROCEED INTO LEDWABA STREET, PROCEED INTO SIBANDA STREET, TURN RIGHT INTO TSAMAYA ROAD, PASS DENNEBOOM TAXI RANK, PROCEED TO STORMVEOL ROAD, PROCEED TO MICHAEL BRINK STREET, TURN LEFT INTO D.F. MALAN, TURN RIGHT INTO H.F VERWOED DRIVE, PROCEED AND TURN RIGHT INTO DR SALVAGE ROAD, PROCEED TURN LEFT INTO BLOED STREET, PROCEED TURN RIGHT INTO JERUSALEM STREET, PROCEED AND ENTER JERUSALEM TAXI RANK, OFFLOAD AND LOAD ALL THE WAY.

RETURN ROUTE:

FROM JERUSALEM TAXI RANK, LOAD, PROCEED TO BOOM STREET, PROCEED AND TURN LEFT INTO DR SALVAGE STREET, PROCEED AND TURN LEFT INTO VOORTREKKER ROAD, PROCEED TURN RIGHT INTO FREDERIKA STREET, PROCEED AND TURN RIGHT INTO FRATES STREET, PROCEED AND TURN LEFT INTO MICHAEL BRINK, PROCEED TO STORMVOEL ROAD, PROCEED AND TURN RIGHT INTO MASAKHANE ROAD, PROCEED INTO TSAMAYA ROAD, TURN LEFT INTO SIBANDA STREET, TURN RIGHT INTO LEDWABA STREET, PROCEED INTO CROSS ROAD, PROCEED AND TURN LEFT INTO TSAMAYA ROAD, PROCEED AND ENTER MAMELODI EAST TAXI RANK, OFFLOAD AND ALL THE WAY.

7.2.1.1 DENNEBOOM/MAMELODI EAST TAXI RANK (Origin), MARABASTAD VIA GEZINA/SOUTPAN/CHAMBELIN (Destination) - GPTSHMATA1903A4(1001MY1001IF00052052)FROM MAMELODI EAST TAXI RANK, LOAD, TURN LEFT INTO TSAMAYA ROAD, TURN RIGHT INTO CROSS ROAD, PROCEED INTO LEDWABA STREET, PROCEED INTO SIBANDA STREET, TURN RIGHT INTO TSAMAYA ROAD, PASS DENNEBOOM TAXI RANK, PROCEED TO STORMVEOL ROAD, TURN LEFT INTO SOUTPAN ROAD, PROCEED TO DR SALVAGE ROAD, PROCEED STRAIGHT INTO BLOED STREET, OFFLOAD AND LOAD, PROCEED AND TURN RIGHT INTO JERUSALEM STREET, PROCEED AND ENTER MARABASTAD MAIN TAXI RANK, OFFLOAD AND LOAD.

RETURN USING SAME ROUTE

7.2.1.1 NELLMAPIUS TAXI RANK (Origin), MARABASTAD\JERUSELEM TAXI RANK (Destination) -GPTSHMATA1904(1000PO1001IF00052069)FROM NELLMAPIUS TOWNSHIP MAIN TAXI RANK, LOAD, PROCEED TO ALWYN STREET, TURN RIGHT INTO OLD PRETORIA STREET,TURN RIGHT INTO HANS STRYDOM, TURN RIGHT INTO N4 WEST,PROCEED TO PRETORIUS STREET, PROCEED AND TURN RIGHT INTO BOSMAN STREET,PROCEED TURN LEFT INTO BLOEDSTREET, PROCEED TURN RIGHT INTO JERUSALEM STREET, PROCEED AND ENTER JERUSALEM TAXI RANK, OFFLOAD AND LOAD.

RETURN ROUTE:

FROM JERUSALEM TAXI RANK, LOAD, PROCEED TO BOOM STREET, PROCEED AND TURN RIGHTY INTO ANDRIES STREET, PROCEED AND TUR NLEFT INTO SCHOEMAN STREET, PROCEED TO N2 EAST, PROCEED, TURN HANS STRYDOM STREET, PROCEED AND TURN LEFT INTO OLD PRETORIA ROAD, PROCEED AND TURN ALWYN STREET, PROCEED AND ENTER NELLMAPIUS TOWN, OFFLAOD AND LOAD ALL THE WAY.

7.2.1.2 NELLMAPIUS MAIN TAXI RANK (Origin), PRINSLOO TEMPORARY ALLOCATED TAXI RANK (Destination) -

GPTSHMATA1905(1000PN1000LT00052070)FROM NELLMAPIUS MAIN TAXI RANK, LOAD, PROCEED TO ALWYN STREET, TURN RIGHT INTO OLD PRETORIA ROAD, PROCEED TO CHURCH STREET, PROCEED AND TUR NLEFT IJNTO PRINSLOO STREET, TURN RIGHT INTO PRETORIA STREET, PROCEED AND TURN RIGHT INTO VANDERWALT STREET, PROCEED TO BLOED TAXI RANK, OFFLOAD, PROCEED AND TURN RIGHT INTO BOOM STREET, PROCEED INTO PRINSLOO STREET, AND ENTER PRINSLOO STREET TEMPORARY RANK, OFFLOAD AND LOAD ALL THE WAY.

RETURN ROUTE:

FROM PRINSLOO STREET TEMPORARY TAXI RANK, LOAD, PROCEED AND TURN LEFT INTO CHURCH STREET, PROCEED TO OLD PRETORIA ROAD, PROCEED AND TURN LEFT INTO ALWYN STREET, AND ENTER NELLMAPIUS TAXI RANK, OFFLOAD AND LOAD ALL THE WAY.

7.2.1.2 NELLMAPIUS MAIN TAXI RANK (Origin), BOSMAN STATION TAXI RANK (Destination) -GPTSHMATA1906(1000PN10012J00052071)FROM NELLMAPIUS TAXI RANK, LOAD, PROCEED TO ALWYN STREET, TURN LEFT INTO LESEDI STREET, PROCEED TO OLD PRETORIA ROAD, TURN LEFT INTO SIMON VERMOTEN, PROCEED AND TURN RIGHT INTO N4, PROCEED TO PRETORIUS STREET, TURN LEFT INTO PAUL KRUGER STREET,TURN RIGHT INTO SCHIDING STREET,PROCEED TO BOSMAN STATION, OFFLOAD,

RETURN BY TURNING RIGHT INTO JACOB MAREE STREET, TURN RIGHT INTO SCHOEMAN STREET, BACK INTO N4 EAST, PROCEED TURN LEFT INTO SIMON VERMOTEN, PROCEED AND TURN RIGHT INTO OLD PRETORIA ROAD, PROCEED AND ENTER NELLMAPIUS TAXI RANK, OFFLOAD AND LOAD ALL THE WAY.

7.2.1.2 NELLMAPIUS MAIN TAXI RANK (Origin), PRETORIA BLOED STREET MAIN TAXI RANK (Destination) -GPTSHMATA1907(1000PN10010L00052072)FROM NELLMIPIUS TAXI RANK, LOAD, PROCEED INTO ALWYN STREET, TURN RIGHT INTO OLD PRETORIA ROAD, PROCEED AND TURN LEFT INTO WATERMEYER ROAD, PROCEED AND TURN RIGHT INTO N4 WEST, PROCEED TO PRETORIA STREET, PROCEED AND TURN RIGHT INTO BEATRICE STREET, PROCEEDAND TURN LEFT INTO DR SALVAGE ROAD, PROCEED TO BLOED STREET, OFFLOAD AND LOAD ALL THE WAY.

RETURN ROUTE:

FROM BLOED STREET, LOAD, TURN RIGHT INTO BOOM STREET, PROCEED AND TURN RIGHT INTO PRINSLOO STREET, PROCEED AND TURN RIGHT INOT PRINSLOO STREET, PROCEED AND TURN LEFT INTO WATERMEYER ROAD, PROCEED AND TURN RIGHT INTO PRETORIA ROAD, PROCEED AND TURN LEFT INTO ALWYN STREET, PROCEED AND ENTER NELLMAPIUS TAXI RANK, OFFLOAD AND LOAD ALL THE WAY.

7.2.1.2 NELLMAPIUS MAIN TAXI RANK (Origin), PRETORIA BLOED STREET MAIN TAXI RANK (Destination) -GPTSHMATA1907A1(1000PN1001OL00052073)FROM NELLMIPIUS TAXI RANK, LOAD, PROCEED ALWYN STREET, TURN RIGHT INTO OLD PRETORIA ROAD, PROCEED TRURN RIGHT INTO SILVERTON OAKLAND ROAD, PROCEED TO STORMVOEL ROAD, PROCEED TO MICHAEL BRINK ROAD, PROCEED AND TURN LEFT INTO H.F. VERWOED DRIVE, PROCEED AND TURN RIGHT INTO DOCTOR SAVAGE ROAD, PROCEDD TO BLOED STREET RANK OFFLOAD AND LOAD ALL THE WAY.

RETURN ROUTE:

FROM BLOED STREET TAXI RANK, TURN RIGHT INTO BOOM STREET, PROCEED TO DR SALVAGE ROAD, TURN LEFT INOT VOORTREKKER ROAD, PROCEED TURN RIGHT INTO FREDERIKA STREET, PROCEED AND TURN RIGHT INTO FRATES DRIVE, TURN LEFT INTO MICHAEL BRINK STREET, PROCEED TO STORMVOEL ROAD, PROCEED AND TURN RIGHT INTO SILVERTON AUCKLAND ROAD, PROCEED AND TURN RIGHT INTO PRETORIA ROAD, PROCEED AND TURN LEFT INTO ALWYN ROAD, PROCEED AND ENTER NELLMAPIUS TAXI RANK, OFFLOAD AND LOAD ALL THE WAY.

7.2.1.2 DENNEBOOM STATION MAIN TAXI RANK (Origin), BUFFERZONE/IKAGENG/PHOMOLONG/MAMELODI EXTENSION 6 TEMPORARY ALLOCATED TAXI RANK (Destination) -GPTSHMATA1908(1001MY1000GX00052074)FROM DENNEBOOM STATION MAIN TAXI RANK, LOAD, TURN RIGHT INTO TSAMAYA ROAD PROCEED INTO SERAPENG STREET, PASS MAMELODI DAY HOSPITAL PROCEED, TURN LEFT INTO MOTIMALENYORA STREET, DROP OFF AND LOAD,PROCEED AND TURN RIGHT INTO POLOMETSI STREET, DROP OFF AND LOAD,TURN RIGHT INTO MOLOKOLOKO STREET DROP OFF AND LOAD,PROCEED TURN RIGHT INTO HINTER LAND DRIVE,PROCEED AND PASS HANS STRYDOM ROAD, DROP OFF AND LOAD,PROCEED AND CHANGE INTO MOHWELERENG STREET PROCEED UP TO HANS STRYDOM ROAD DROP OFF AND LOAD.

RETURN BACK USING THE SAME ROUTES LOAD.

7.2.1.2 DENNEBOOM STATION MAIN TAXI RANK (Origin), SHELL GARAGE\PHOMOLONG\EXT 6 TEMPORARY ALLOCATED TAXI RANK (Destination) - GPTSHMATA1909(1001MY1000GX00052075)FROM DENNEBOOM STATION MAIN TAXI RANK, LOAD, TURN RIGHT INTO TSAMAYA ROAD PROCEED AND TURN RIGHT INTO HINTER LAND DRIVE PROCEED AND PASS HANS STRYDOM ROAD, DROP OFF AND LOAD, PROCEED AND CHANGE INTO MOHWELERENG STREET PROCEED UP TO HANS STRYDOM ROAD DROP OFF AND LOAD.

RETURN1:

FROM MAHWELERENG TURN LEFT INTO HANS STRYDOM ROAD, PROCEED TURN RIGHT INTO HINTER LAND DRIVE, PROCEED TURN LEFT INTO TSAMAYA ROAD PROCEED TURN LEFT INTO DENNEBOOM MAIN TAXI RANK, DROP OFF AND LOAD.

- 7.2.1.2 DENNEBOOM STATION MAIN TAXI RANK (Origin), LION BRIDGE\MOTIMALENYORA\EXT 4 TEMPORARY ALLOCATED TAXI RANK (Destination) - GPTSHMATA1910(1001MY1001MY00052076)FROM DENNEBOOM STATION MAIN TAXI RANK .TURN RIGHT INTO TSAMAYA ROAD PROCEED AND TURN RIGHT INTO PHIRI STREET PROCEED TURN LEFT INTO HINTER LAND DRIVE PROCEED AND TURN LEFT INTO BROADWAY DRIVE ,PROCEED AND JOIN PHATUDI STREET,PROCEED TURN LEFT INTO TSAMAYA ROAD ,PROCEED NAD TURN LEFT INTO THE DENNEBOOM MAIN TAXI RANK.DROP OFF AND LOAD.
- 7.2.1.2 DENNEBOOM STATION MAIN TAXI RANK (Origin), PHASE 5\RDP\LUSAKA\EXT11\EXT 5 TEMPORARY ALLOACTED TAXI RANK (Destination) - GPTSHMATA1911(1001MY1205RN00052079)FROM DENNEBOOM STATION MAIN TAXI RANK .TURN RIGHT INTO TSAMAYA ROAD PROCEED AND TURN RIGHT INTO SHILOBANE STREET DROP OFF AND LOAD,PROCEED TURN LEFT INTO HANS STRYDOM ROAD,PROCEED AND TURN RIGHT INTO HECTOR PIETERSON DRIVE DROP OFF AND LOAD.

RETURN BACK USING THE SAME ROUTES.

- 7.2.1.2 DENNEBOOM STATION MAIN TAXI RANK (Origin), MAHUBE\EXT10\EXT17 TEMPORARY ALLOCATED TAXI RANK (Destination) GPTSHMATA1912(1001MY1000NP00052081)FROM DENNEBOOM STATION MAIN TAXI RANK .TURN RIGHT INTO TSAMAYA ROAD PROCEED AND TURN RIGHT INTO MALULEKE STREET, JOIN HANS STRYDOM,TURN LEFT IN TSAMAYA ROAD PROCEED AND TURN LEFT INTO DENNEBOOM STATION MAIN TAXI RANK.
- 7.2.1.2 DENNEBOOM STATION MAIN TAXI RANK (Origin), SANDS\MASEKO TEMPORARY ALLOCATED TAXI RANK (Destination) - GPTSHMATA1913(1001MY138EEQ00052086)FROM DENNEBOOM STATION MAIN TAXI RANK .TURN RIGHT INTO TSAMAYA ROAD PROCEED AND TURN LEFT INTO DR REBEIRO DRIVE, TURN RIGHT INTO SHABANGU STREET, AND PROCEED PASS MASEKO SHOPPING CENTRE, PROCEED AND JOIN TSOMO STREET, TURN LEFT INTO SIBANDA STREET, DROP OFF AND LOAD PROCEED TO WATERKLOOF STREET.THEN JOIN TSAMAYA ROAD, DROP OFF AND LOAD, THE PROCEED TO DENNEBOOM STATION MAIN TAXI RANK,

RETURN BACK USING THE SAME ROUTES.

7.2.1.3 DENNEBOOM STATION MAIN TAXI RANK (Origin), SANDS\KUBONE TEMPORARY ALLOCATED TAXI RANK (Destination) - GPTSHMATA1914(1001MY138AP600052094)FROM DENNEBOOM STATION MAIN TAXI RANK .TURN LEFT INTO TSAMAYA ROAD ,TURN RIGHT INTO MAKHUBELA STREET,DROP OFF AND LOAD ,JOIN KUBONE STREET,PROCEED INTO H.M PITJE STREET,TURN LEFT INTO TSOMO STREET DROP OFF AND LOAD,PROCEED TO BALEBOGENG CENTRE,DROP OFF AND LOAD.

RETURN BACK USING THE SAME ROUTES.

7.2.1.3 DENNEBOOM STATION MAIN TAXI RANK (Origin), NEW ROAD\B3 TEMPORARY ALLOCATED TAXI RANK (Destination) - GPTSHMATA1915(1001MY13743Y00052095)FROM DENNEBOOM STATION MAIN TAXI RANK LOAD, TURN LEFT INTO TSAMAYA ROAD, TURN RIGHT INTO MAKHUBELA STREET, DROP OFF AND LOAD, TURN LEFT INTO SHABANGU STREET, DROP OFF AND LOAD, TURN RIGHT INTO SIBANDA STREET, DROP OFF AND LOAD, PROCEED AND TURN RIGHT INTO MASEHLE STREET, DROP OFF AND LOAD, TURN RIGHT INTO KUBONE STREET, DROP OFF AND LOAD,

RETURN

FROM KUBONE STREET, PROCEED INTO MAKHUBELA STREET, DROP OFF AND LOAD, PROCEED AND TURN LEFT INTO TSAMAYA ROAD, DROP OFF AND LOAD, TURN RIGHT INTO DENNEBOOM STATION MAIN TAXI RANK.DROP OFF AND LOAD.

7.2.1.3 DENNEBOOM/MAMELODI EAST TAXI RANK (Origin), WATERKLOOF VIA HYPERAMA (INFORMALTAXI RANK) (Destination) - GPTSHMATA1917(1001MY1205O400052097)FROM DENNEBOOM/MAMELODI EAST TAXI RANK LOAD, PROCEED INTO MASAKHANE ROAD, DROP OFF AND LOAD PROCEED AND JOIN WATLOO ROAD, DROP

OFF AND LOAD, PROCEED AND JOIN WATER MEYER STREET, DROP OFF AND LOAD, TURN LEFT INTO GLENWOOD ROAD, DROP OFF AND LOAD PROCEED AND TURN RIGHT INTO INGERSOL ROAD DROP OFF AND LOAD, PROCEED AND JOIN LOIS AVENUE DROP OFF AND LOAD, PROCEED STRAIGHT AND TURN RIGHT INTO HYPERAMA SHOPPING CENTRE DROP OFF AND LOAD.

RETURN BACK THE SAME ROUTE TO DENNEBOOM/ MAMELODI EAST TAXI RANK DROP OFF AND LOAD.

7.2.1.3 DENNEBOOM/MAMELODI EAST TAXI RANK (Origin), WATERKLOOF VIA LYNWOOD ROAD (BROOKLYN SHOPPING CENTRE) (Destination) - GPTSHMATA1918(1001MY1205O400052098)FROM DENNEBOOM/MAMELODI EAST TAXI RANK LOAD, PROCEED INTO MASAKHANE ROAD, PROCEED AND JOIN WATLOO ROAD, PROCEED AND JOIN WATER MEYER ROAD DROP OFF AND LOAD, PROCEED AND JOIN WATER MEYER ROAD DROP OFF AND LOAD, PROCEED AND JOIN UNBURG STREET DROP OFF AND LOAD, PROCEED AND TURN LEFT INTO GLENWOOD ROAD DROP OFF AND LOAD, TURN RIGHT INTO LYNWOOD ROAD DROP OFF AND LOAD, PROCEED STRAIGHT AND TURN LEFT INTO DUNCAN ROAD DROP OFF AND LOAD, TURN LEFT INTO CROWN STREET DROP OFF AND LOAD, PROCEED AND TURN RIGHT INTO BROOKLYN SHOPPING CENTRE DROP OFF AND LOAD.

RETURN BACK THE SAME ROUTE, DROP OFF AND LOAD.

7.2.1.3 DENNEBOOM/MAMELODI EAST TAXI RANK (Origin), ERASMUS KLOOF TAXI RANK (Destination) -GPTSHMATA1919(1001MY10011Q00052099)FROM DENNEBOOM/MAMELODI EAST TAXI RANK LOAD, PROCEED INTO MASAKHANE ROAD, TURN LEFT INTO SIMON VER MOOTEN ROAD DROP OFF AND LOAD, PROCEED STRAIGHT AND TURN LEFT INTO LYNWOOD ROAD DROP OFF AND LOAD, TURN RIGHT INTO HANS STRYDOM ROAD DROP OFF AND LOAD, PROCEED AND TURN LEFT INTO DELFY STREET DROP OFF AND LOAD, PROCEED AND TURN RIGHT INTO RUBEN STEIN ROAD DROP OFF AND LOAD, PROCEED STRAIGHT INTO ERASMUS KLOOF TAXI RANK DROP OFF AND LOAD.

RETURN BACK THE SAME ROUTE, AND DROPPING OFF AND LOAD.

7.2.1.3 DENNEBOOM/MAMELODI EAST TAXI RANK (Origin), CONSTANTIA PARK TEMPORARY ALLOCATED TAXI RANK (Destination) - GPTSHMATA1921(1001MY1205OE00052114)FROM DENNEBOOM/MAMELODI EAST TAXI RANK LOAD, PROCEED AND JOIN MASAKHANE ROAD, PROCEED AND JOIN SIMON VER MOOTEN ROAD DROP OFF AND LOAD, PROCEED AND TURN RIGHT INTO LYNWOOD ROAD DROP OFF AND LOAD, PROCEED AND TURN LEFT INTO GENERAL LOUIS BOTHA AVENUE DROP OFF AND LOAD, PROCEED STRAIGHT AND TURN LEFT INTO ATTER BURY ROAD DROP OFF AND LOAD, PROCEED TURN RIGHT INTO WINDSOR DRIVE DROP OFF AND LOAD, PROCEED AND TURN RIGHT INTO JAQUELINE STREET DROP OFF AND LOAD, PROCEED TURN LEFT INTO SERENE STREET DROP OFF AND LOAD, PROCEED AND TURN LEFT INTO SERENE STREET DROP OFF AND LOAD, PROCEED AND TURN LEFT INTO ISIE SMUTS STREET DROP OFF AND LOAD, PROCEED AND TURN LEFT INTO DUVERNOY STREET DROP OFF AND LOAD, PROCEED STRAIGHT INTO CONSTANTIA PARK TEMPORARY ALLOCATED TAXI RANK DROP OFF AND LOAD.

RETURN BACK THE SAME ROUTE, DROP OFF AND LOAD.

7.2.1.3 DENNEBOOM/MAMELODI EAST TAXI RANK (Origin), SILVERLAKE TEMORARY ALLOCATED TAXI RANK (Destination) - GPTSHMATA1920A1(1001MY1000MM00052113)FROM DENNEBOOM/MAMELODI EAST TAXI RANK LOAD, PROCEED INTO MASAKHANE ROAD, PROCEED AND JOIN SIMON VER MOOTEN ROAD DROP OFF AND LOAD, PROCEED AND TURN LEFT INTO OLD PRETORIA ROAD DROP OFF AND LOAD, PROCEED AND TURN RIGHT INTO LIBERTAS ROAD DROP OFF AND LOAD, PROCEED AND TURN LEFT INTO STELLENBERG ROAD DROP OFF AND LOAD, PROCEED AND PASS HANSDRIJDOM ROAD, PROCEED INTO TRADE CENTRE DROP OFF AND LOAD.

RETURN BACK THE SAME ROUTE, DROP OFF AND LOAD.

7.2.1.3 DENNEBOOM/MAMELODI EAST TAXI RANK (Origin), SILVERLAKE TEMORARY ALLOCATED TAXI RANK (Destination) - GPTSHMATA1920(1001MY1000MM00052112)FROM DENNEBOOM/MAMELODI EAST TAXI RANK LOAD, PROCEED AND JOIN MASAKHANE ROAD, PROCEED AND JOIN SIMON VER MOOTEN ROAD DROP OFF AND LOAD, PROCEED AND TURN LEFT INTO LYNWOOD ROAD DROP OFF AND LOAD, PROCEED AND PASS HANSDRIJDOM ROAD, PROCEED STRAIGHT INTO SILVERLAKE TEMPORARY ALLOCATED TAXI RANK DROP OFF AND LOAD.

RETURN

FROM SILVERLAKE TEMPORARY ALLOCATED TAXI RANK LOAD, PROCEED AND JOIN LYNWOOD ROAD, PROCEED STRAIGHT AND TURN RIGHT INTO SIMON VER MOOTEN ROAD DROP OFF AND LOAD, PROCEED AND JOIN ZASAM STREET DROP OFF AND LOAD, PROCEED AND TURN RIGHT INTO MASAKHANE ROAD, PROCEED INTO DENNEBOOM/MAMELODI EAST TAXI RANK. 7.2.1.3 DENNEBOOM/MAMELODI EAST TAXI RANK (Origin), WOODLOANDS/MORELETA EAST TEMPORARY ALLOCATED TAXI RANK (Destination) - GPTSHMATA1923(1001MY1205MW00052116)FROM DENNEBOOM/MAMELODI EAST TAXI RANK LOAD, PROCEED AND JOIN MASAKHANE ROAD, TURN LEFT INTO SIMON VER MOOTEN ROAD DROP OFF AND LOAD, PROCEED AND TURN LEFT INTO OLD PRETORIA ROAD DROP OFF AND LOAD, PROCEED TURN RIGHT INTO LIBERTAS ROAD DROP OFF AND LOAD, PROCEED TURN LEFT INTO STELLENBERG AVENUE DROP OFF AND LOAD, PROCEED AND TURN RIGHT INTO HANS STRYDOM ROAD DROP OFF AND LOAD, PROCEED AND TURN LEFT INTO OLYMPUS DRIVE DROP OFF AND LOAD, PROCEED AND JOIN DEVILLE BOIS MARVIL DRIVE DROP OFF AND LOAD, PROCEED AND PASS WOOD LANDS BOULEVARD AND GOLF COURT DROP OFF AND LOAD, PROCEED STRAIGHT UPTO OLIVEWOOD CENTRE DROP OFF AND LOAD, PROCEED STRAIGHT UPTO ELARDUS PARK SHOPPING CENTRE DROP OFF AND LOAD.

RETURN BACK THE SAME ROUTE, DROP OFF AND LOAD.

7.2.1.3 DENNEBOOM/MAMELODI EAST TAXI RANK (Origin), ONBEKEND/WELBEKEND TEMPORARY ALLOCATED TAXI RANK (Destination) - GPTSHMATA1924(1001MY1205UD00052118)FROM DENNEBOOM/MAMELODI EAST TAXI RANK LOAD, PROCEED AND JOIN MASAKHANE ROAD, PROCEED AND JOIN SIMON VER MOOTEN ROAD DROP OFF AND LOAD, PROCEED AND TURN LEFT INTO LYWOOD ROAD DROP OFF AND LOAD, PROCEED AND TURN RIGHT INTO HANS STRYDOM ROAD DROP OFF AND LOAD, PROCEED AND TURN LEFT INTO GARSFONTEIN ROAD DROP OFF AND LOAD, PROCEED AND PASS PRETORIA EAST HOSPITAL DROP OFF AND LOAD, PASS WOODLANDS BOULEVARD, MOOIKLOOF, RIETFONTIEN, GROOTFONTEIN, TIERPOORT, PROCEED AND TURN LEFT INTO R25 TO BRONKHORSPRUIT, PROCEED AND TURN LEFT INTO M6(LYNWOOD ROAD) DROP OFF AND LOAD.

RETURN BACK THE SAME ROUTE, DROP OFF AND LOAD.

7.2.1.4 DENNEBOOM/MAMELODI EAST TAXI RANK (Origin), BROOKLYN TAXI RANK (Destination) -GPTSHMATA1925(1001MY1000L300052119)FROM DENNEBOOM/MAMELODI EAST TAXI RANK LOAD, PROCEED AND JOIN MASAKHANE ROAD, PROCEED AND JOIN SIMON VER MOOTEN ROAD DROP OFF AND LOAD, PROCEED AND TURN RIGHT INTO N4, TO PRETORIA, PROCEED AND TURN LEFT INTO GORDON ROAD DROP OFF AND LOAD, PROCEED AND JOIN DUNCAN ROAD DROP OFF AND LOAD, PROCEED UPTO BROOKLYN SHOPPING CENTRE TAXI RANK DROP OFF AND LOAD.

RETURN ROUTE:

FROM BROOKLYN SHOPPING CENTRE TAXI RANK LOAD, PROCEED INTO DUNCAN STREET, PROCEED AND TURN RIGHT INTO LYNWOOD ROAD DROP OFF AND LOAD, PROCEED AND TURN LEFT INTO LYNBURN ROAD DROP OFF AND LOAD, PROCEED TURN RIGHT INTO WATER MEYER STREET DROP OFF AND LOAD, PROCEED AND JOIN WATLOO ROAD, TURN LEFT INTO ZASM ROAD, PROCEED STRAIGHT INTO DENNEBOOM/MAMELODI EAST TAXI RANK.

- 1) AOGPGP0114833 2) SS Ramongana 5102025916080
- 3) 8249 Zone 4, Ga-Rankuwa, Ga-Rankuwa, 0208 Ga-Rankuwa United Taxi Association
 5) 1 x 16 (Seating)
- Gazette Number: GPGTSHW 651 (15 Apr 2014)
- 4) LNWN/A23501 Amendment of Route6)
- 0)
- 7.1.) Proposed List of Routes
- 7.1.1.) Minibus taxi-type service
- 7.1.1.1. Ga-Rankuwa NU (Brits Rural) (Origin), BLOED (Pretoria CBD) (Destination) -BRCNWGUTA02(6201FP136V3N10047272)from Garankuwa Taxi Rank to Pretoria in Bloed Street Taxi Rank through Rosslyn, PTA North,Wonderboom, Park Town,Capital Park DF Malan,Orchards, Chantelle Tereza Park, Vanderhoff,Schbbart,Paul Kruger,Andries St,Vermeulen, Du Toit Street,Bloed Street Taxi Rank and Back.
- 7.1.1.2. Ga-Rankuwa NU (Brits Rural) (Origin), Mafikeng Taxi Rank (Destination) -GPTSH(GUTA)4001(1201FP6000YX10152885)FROM GA-RANKUWA TAXI RANK TURN LEFT INTO PILANE STREET. PROCEED STRAIHGT AND TURN LEFT INTO KGWARE ROAD (M21), TURN RIGHT INTO (OLD N4) ROAD, PROCEED TO SPOORWEG R566,TURN RIGHT HERWOED(R511),TURN LEFT PIENAAR STREET,TURN LEFT DEWITS STREET INTO BRITS TAXI RANK OFFLOAD/LOAD BACK INTO RUGTER STREET, TURN RIGHT INTO(N4) PROCEEDTHROUGH SHELL ULTRA CITY MARIKANA TOLL PLAZA OFF RAMP(R30), NELSON MANDELA DRIVE,TURN RIGHT BOSCH STREET,PROCEED TURN LEFT.PRESS MBEKI STREET STRAIGHT INTO RUSTERNBURG TAXI RANK OFFLOAD/LOAD AND BACK INTO WATSONIA STREET, BACK INTO RUSTERNBURG KLOOF(N4), PROCEED STRAIGHT MOGWASE (R566)HIGHWAY LOST CITY (R566) PROCEED STRAIGHT INTO SWARTRUGENS (N4), TURN INTO (R509) PROCEED STRAIGHT TO TAXI RANK OFFLOAD, PROCEED STRAIGHT INTO (N4) HIGHWAY MAIN STREET TO MAFIKENG TURN LEFT GERRIT MARITS , TURN LEFT D SHIPPART STREET (R49) TURN RIGHT INTO RISSIK STREET INTO MAFIKENG TAXI RANK AND RETURN THE SAME THE SAME ROUTE.
- 7.1.1.3. Ga-Rankuwa NU (Brits Rural) (Origin), Mafikeng Taxi Rank (Destination) -GPTSH(GUTA)4001A1(1201FP6000YX10152886)FROM GARANKUWA TAXI RANK THROUGH PILANE STREET TURN LEFT KGWARE ROAD ,JUMP OLD (N4) HIGHWAY ,DE WILD (R566) ROAD PROCEED STRAIGHT BRITS (R512) ROAD PROCEED STRAIGHT MARIKANA TOLL PLAZA ,PROCEED STRAIGHT RUSTERNBURG (R513) TURN LEFT KOSTER ROAD (R52) PROCEED STRAIGHT LICHTENBURG(R503) TURN RIGHT RISSIK STREET TURN RIGHT GERRIT MARITS(R18) DRIVE PROCEED STRAIGHT TURN LEFT ROOIGROUND (ITSOSENG)DRIVE TURN RIGHT BAKERVILLE (505) ROAD TURN RIGHT INTO SHIPPORT (R49) TURN LEFT INTO SLURRY ROAD INTO MAFIKENG TAXI RANK OFFLOAD/LOAD BACK INTO MOFOLO STREET LEFT INTO VALLEY STRAIGHT PROCEED TO MMABATHO TAXI RANK OFFLOAD/LOAD RETURN THE SAME ROUTE.
- 7.1.1.4. Ga-Rankuwa NU (Brits Rural) (Origin), Rustenburg Taxi Rank(Rustenburg) (Destination) -GPTSH(GUTA)4002(1201FP6000YJ10152887)FROM GARANKUWA TAXI RANK TURN LEFT INTO PILANE STREET TURN LEFT INTO KGWARI ROAD (M21),TURN RIGHT INTO DE WILD (R566) ROAD PROCEED STRAIGHT BOKFONTEIN STREET TURN LEFT(R30) ROAD TURN RIGHT INTO (N4) FREEWAY NEXT TO SHELL GARAGE POROCEED STRAIGHT MOOI NOOI TOLL PLAZA,PROCEED INTO (N4) HIGHWAY INTO (R30) ROAD TURN LEFT ENGINE GARAGE ,LEFT INTO NELSON MANDELA DRIVE, STRAIGHT BETWEEN TWO BP GARAGE TURN LEFT,INTO MALAN STREET LEFT INTO RUSTERNBURG TAXI RANK OFFLOAD/LOAD AND RETURN THE SAME ROUTE.
- 7.1.1.5. Ga-Rankuwa NU (Brits Rural) (Origin), Rustenburg Taxi Rank(Rustenburg) (Destination) -GPTSH(GUTA)4002A1(1201FP6000YJ10152888)FROM GARANKUWA TAXI RANK MOLOTLE STREET TURN LEFT PILANE STREET, TURN LEFT INTO KWARI ROAD(M21) PROCEED UP TO SKIETFONTEIN BUTCHERY TURN RIGHT INTO SILKAATSNEK STREET TURN LEFT XANADU ROAD(R512) PELINDABA TOLL PLAZA BROEDESTROOM ROAD(R512) TURN LEFT INTO (R512) TUNNEL PROCEED STRAIGHT NEXT TO IFAFA MALL TURN LEFT ECO-PARK STREET TURN RIGHT INTO (R512) TUNNEL PROCEED STRAIGHT NEXT TO IFAFA MALL TURN LEFT ECO-PARK STREET) TURN RIGHT INTO BYEKOS STREET (R514) BEETHOVEN STREET (R511) TURN LEFT RUSTERNBURG ROAD THEN INTO SCOTT STREET HAKUNA MATATA TUNNEL NEXT TO ENGINE GARAGE PROCEED STRAIGHT(R512) ROAD TYHEN INTO MOOI NOOI ROAD(R104), BUFFELSFONTEIN STREET INTO MAJAKANENI STREET STRAIGHT INTO ELANDSDRIF ROAD (R104) AND PROCEED ALONG (R104) INTO (N4) FREEWAY OFFRAMP.TURN INTO VALENCIA STREET(R24) TURN RIGHT WATERVAL ROAD (R30) TURN LEFT MOLEM STREET INTO NELSON MANDELA DRIVE TURN RIGHT MALAN STREET LEFT INTO RUSTERNBURG TAXI RANK OFFLOAD/LOAD RETURN THE SAME ROUTE.
- 7.1.1.6. Ga-Rankuwa NU (Brits Rural) (Origin), Brits Taxi Rank (Destination) -GPTSH(GUTA)4004(1201FP1000Z800152889)FROM GOERGE MUKHARI HOSPITAL TAXI RANK LOAD,TURN RIGHT INTO PILANE STREET AND LEFT PROCEED STRAIGHT AND TURN LEFT INTO KGWARE ROAD PROCEED AND TURN RIGHT INTO (R566) PROCEED STRAIGHT INTO INDUSTRIAL SITE TURN RIGHT INTO KROKODIL DRIFT AVENUE PROCEED AND TURN RIGHT INTO PIET-PRETORIUS STREET PROCEED AND TURN LEFT INTO TARF STREET PROCEED AND TURN LEFT INTO MARTHINUS RUS STREET DROP OFF PROCEED TURN RIGHT INTO BRITS HENDRICK VERWOED AVENUE PROCEED STRAIGHT AND TURN RIGHT INTO BRITS MAIN TAXI

RANK DROP OFF GO BACK AND JOIN CROCODILE, TURN RIGHT PROCEED, TURN LEFT INTO PIENAAR STREET BRITS C.B.D DROP OFF PROCEED AND TURN LEFT INTO BEHRENSSTREET PROCEED TURN RRIGHT INTO BEHRENS GARAGE ,TAXI RANK DROP OFF/LOAD TURN RIGHT INTO BEHRENS STREET TURN LEFT INTO RAILWAY STREET PROCEED AND TURN RIGHT INTO RAILWAY LINE, TURN LEFT INTO TOM STREET PROCEED,STOP SIGN TURN INTO CAREL STREET PROCEED AND TURN LEFT INTO CROCODILE STREET PROCEED,ROBOT TURN RIGHT INTO HENDRIK VERWOED AVENUE GO BACK TO GARANKUWA USING THE SAME ROUTE.

- 7.1.1.7. Ga-Rankuwa NU (Brits Rural) (Origin), Mabopane railway Station Taxi Rank(Brits) (Destination) -GPTSH(GUTA)4005(1201FP1000ZC00152890)FROM GARANKUWA TAXI RANK, LOAD, TURN LEFT INTO MOLOTLEGI STREET, TURN RIGHT INTO GARANKUWA SHOPPING COMPLEX. DROPOFF/LOAD, TURN INTO Various ZONES (1,2,3,4,5,6,7,8,15RDP,16 & 20) TURN BACK INTO MOLOTLEGI STREET PROCEED AND TURN RIGHT INTO LUCAS MANGOPE DRIVE (M21) DROP OFF/LOAD PROCEED THROUGH TSUNAMI VILLAGE DROP OFF/LOAD PROCEED INTO UNIT 17 DROP OFF/LOAD PROCEED INTO GARANKUWA INDUSTRIAL SITE DOP OFF/LOAD.PROCEED INTO HEBRON DROP OFF/LOAD PROCEED INTO ODI HOSPITAL DROP OFF/LOAD. PROCEED STRAIGHT WITH ODINBURG ROAD, PROCEED TO KLIPGAT TAXI RAK OFFLOAD, BACK TO ODINBURG ROAD TURN LEFT TO ODI PRESON STREET, TURN BACK INTO LUCAS MANGOPE DRIVE PROCEED INTO MORULA SUN DROP OFF/LOAD, PROCEED INTO MABOPANE TOWNSHIP DROP OFF/LOAD PROCEED TURN LEFT INTO LUCAS MANGOPE ROAD DROP OFF/LOAD PROCEED TO LEBANON STREET. TURN RIGHT INTO NGAKA MASEKO HIGH SCHOOL, DROP OFF/LOAD PROCEED TURN RIGHT MATHLENG STREET ,DROP OFF/LOAD PROCEED INTO SIAMISANG PRIMARY SCHOOL DROP OFF/LOAD. PROCEED AND TURN RIGHT AND LEFT DROP OFF/LOAD PROCEED INTO MABOPANE SHOPPING COMPLEX DROP OFF. PROCEED AND TURN RIGHT INTO MABOPANE STATION TAXI RANK.DROP OFF/LOAD TURN BACK THE SAME ROUTE TO GARANKUWA.
- 7.1.1.8. Ga-Rankuwa NU (Brits Rural) (Origin), BLOED STREET TAXI RANK (Destination) -GPTSH(GUTA)4007(1201FP1001O510152891)FROM GARANKUWA HOSPITAL TAXI RANK INTO PILANE PILANE STREET,TURN RIGHT INTO MOLOTLEGI,TURN RIGHT INTO(R566)ROSSLYN ROAD PROCEED STRAIGHT,TURN RIGHT INTO DOREEN ROAD(M20) SPAR COMPLEX.TURN LEFT TO DAAN DE WET NEL DRIVE INTO FIRST STREET TO PRETORIA NORTH INTO GERRIT MARITZ, TURN RIGHT KOOS DE LANEY DROP OFF/LOAD TURN LEFT PRESIDENT STEYN,TURN RIGHT TO RACHEL DE BEER STREET DROP OFF/LOAD,PAUL KRUGER TO WONDERBOOM DROP OFF/LOAD, DF MALAN(M1) DRIVE.TURN LEFT TO LAVENDER DRIVE,MAKRO TO LOUIS TRIECHARTT STREET, TO FRED NICHOLSON STREET, FRANCINAHSTREET, VOORTREKKER STREET, Y-JUNCTION,HF VERWOED STREET TO VOORTREKKER STREET(M5), DR SAVAGE STREET,SOUTPANSBERG STREET,BOOM STREET DROP OFF/LOAD AND TURN RIGHT INTO PRINSLOO STREET,TURN LEFT TO VAN DER WALDT STREET AND TO BLOED STREET TAXI RANK.
- 7.1.1.9. Ga-Rankuwa NU (Brits Rural) (Origin), Mothutlung Taxi Rank(Brits) (Destination) -GPTSH(GUTA)4003(1201FP10010C00152892)FROM GARANKUWA OK TAXI RANK,LOAD,TURN RIGHT AND LEFT INTO KGWARE ROAD PROCEED STRAIGHT INTO ZONE 16,JEALOUS DOWN TURN RIGHT PROCEED-STRAIGHT INTO MMAKAU DROP OFF AND LOAD,PROCEED STRAIGHT TO MOUMONG DROP OFF/LOAD TURN RIGHT INTO MOTHUTLUNG DROPOFF/LOAD,PROCEED TO ENGEN GARAGE TURN LEFT DROP OFF/LOAD. PROCEED STRAIGHT AND TURN RIGHT DROP OFF/ LOAD,PROCEED STRAIGHT TO STOP SIGN,TURN RIGHT DROP OFF/LOAD.PROCEED STRAIGHT BACK TO GARANKUWA SAME ROUTE.
- 7.1.1.1 Ga-Rankuwa Zone1 (Ga Rankuwa) (Origin), Soshanguve (Northern Pretoria) (Destination) -GPTSH(GUTA)4006(12062012055T00202094)GARANKUWA TAXI RANK TO SOSHANGUVE:FROM GARANKUWA TAXI RANK AND GEORGE MUKHARI HOSPITAL LOAD AND TURN LEFT PASS MEDUNSA AND MEDUNSA STATION.PROCEED AND TURN LEFT INTO (M17) DROP OFF/LOAD.PROCEED INTO EXTENSION 10 AND 11 DROP OFF/LOAD. PROCEED INTO T.T EXTENSION DROP OFF/LOAD. PROCEED INTO SOSHANGUVE EXT UU AND WW DROP OFF/LOAD. PROCEED TURN LEFT INTO BUITEKANT ROAD (LEBALENG) DROP OFF/LOAD PROCEED, TURN LEFT INTO SOSHANGUVE BLUE MAIN TAXI RANK DROP OFF/LOAD TURN BACK SAME ROUTE TO GARANKUWA TAXI RANK AND GEORGE MUKHARI HOSPITAL.
- 7.1.1.1 GA-RANKUWA MAIN TAXI RANK (Origin), Bloed Street Taxi Rank(Pretoria) (Destination) -GPTSH(GUTA)4013(10021A10010O00202146)From Ga-rankuwa taxi rank to Pretoria Bloed Street Taxi rank via Rosslyn, Orchards,Chantelle,WonderPark,Tereza Park,PTA North, Wonderboom, Park town, DF Malan,Capital Park, Paul Kruger St, Andries St, Vermeulen St, Du Toit St, Bloed Street Taxi Rank and Back.
- 7.1.1.1 Ga-Rankuwa Taxi Rank(Ga-Rankuwa) (Origin), Van Der Waldt & Bloed (Van Der Waldt & Bloed) (Destination) -GPTSH(GUTA)4014(1000ZJ1000LF00202147)From Ga-Rankuwa taxi Rank to Pretoria Taxi Rank (Van der Walt Street) via Rosslyn, Orchards, WonderPark via R80, VanderHoff St, Marabastad to Pretoria Taxi Rank-Van Der Walt Street and return.ALTERNATIVE 1. From Ga-Rankuwa taxi Rank through Klersroord, Wonderboom, D.F. Malan drive, Boom Street, Schubart street, Paul Kruger, Andries street, into Vermeulen Street, Beatrix Street, Du Toit street into Bloed Street to Bloede Street Taxi Rank and Back.
- 7.2.) Current List of Routes

7.2.1.) Minibus taxi-type service

7.2.1.1. Ga-Rankuwa NU (Brits Rural) (Origin), BLOED (Pretoria CBD) (Destination) -

BRCNWGUTA02(6201FP136V3N10047272)from Garankuwa Taxi Rank to Pretoria in Bloed Street Taxi Rank through Rosslyn, PTA North,Wonderboom,

Park Town,Capital Park DF Malan,Orchards, Chantelle Tereza Park, Vanderhoff,Schbbart,Paul Kruger,Andries St,Vermeulen,

Du Toit Street, Bloed Street Taxi Rank and Back.

5) 1 x 13 (Seating)

3) 8249 Zone 4, Ga-Rankuwa, Ga-Rankuwa, 0208 Ga-Rankuwa United Taxi Association

Gazette Number: GPGTSHW 651 (15 Apr 2014)

- 1) AOGPGP0114833 2) SS Ramongana 5102025916080 9
- 4) LNWN/A25384 Amendment of Route
- 6)
- 7.1.) Proposed List of Routes
- 7.1.1.) Minibus taxi-type service
- 7.1.1.1. Ga-Rankuwa NU (Brits Rural) (Origin), Mafikeng Taxi Rank (Destination) -
- GPTSH(GUTA)4001(1201FP6000YX10152885)FROM GA-RANKUWA TAXI RANK TURN LEFT INTO PILANE STREET. PROCEED STRAIHGT AND TURN LEFT INTO KGWARE ROAD (M21), TURN RIGHT INTO (OLD N4) ROAD, PROCEED TO SPOORWEG R566,TURN RIGHT HERWOED(R511),TURN LEFT PIENAAR STREET,TURN LEFT DEWITS STREET INTO BRITS TAXI RANK OFFLOAD/LOAD BACK INTO RUGTER STREET, TURN RIGHT INTO(N4) PROCEEDTHROUGH SHELL ULTRA CITY MARIKANA TOLL PLAZA OFF RAMP(R30), NELSON MANDELA DRIVE,TURN RIGHT BOSCH STREET,PROCEED TURN LEFT.PRESS MBEKI STREET STRAIGHT INTO RUSTERNBURG TAXI RANK OFFLOAD /LOAD AND BACK INTO WATSONIA STREET, BACK INTO RUSTERNBURG KLOOF(N4), PROCEED STRAIGHT MOGWASE (R566)HIGHWAY LOST CITY (R566) PROCEED STRAIGHT INTO SWARTRUGENS (N4), TURN INTO (R509) PROCEED STRAIGHT TO TAXI RANK OFFLOAD, PROCEED STRAIGHT INTO (N4) HIGHWAY MAIN STREET TO MAFIKENG TURN LEFT GERRIT MARITS , TURN LEFT TO SHIPPART STREET (R49) TURN RIGHT INTO RISSIK STREET INTO MAFIKENG TAXI RANK AND RETURN THE SAME THE SAME ROUTE.
- 7.1.1.2. Ga-Rankuwa NU (Brits Rural) (Origin), Mafikeng Taxi Rank (Destination) -GPTSH(GUTA)4001A1(1201FP6000YX10152886)FROM GARANKUWA TAXI RANK THROUGH PILANE STREET TURN LEFT KGWARE ROAD ,JUMP OLD (N4) HIGHWAY ,DE WILD (R566) ROAD PROCEED STRAIGHT BRITS (R512) ROAD PROCEED STRAIGHT MARIKANA TOLL PLAZA ,PROCEED STRAIGHT RUSTERNBURG (R513) TURN LEFT KOSTER ROAD (R52) PROCEED STRAIGHT LICHTENBURG(R503) TURN RIGHT RISSIK STREET TURN RIGHT GERRIT MARITS(R18) DRIVE PROCEED STRAIGHT TURN LEFT ROOIGROUND (ITSOSENG)DRIVE TURN RIGHT BAKERVILLE (505) ROAD TURN RIGHT INTO SHIPPORT (R49) TURN LEFT INTO SLURRY ROAD INTO MAFIKENG TAXI RANK OFFLOAD/LOAD BACK INTO MOFOLO STREET LEFT INTO VALLEY STRAIGHT PROCEED TO MMABATHO TAXI RANK OFFLOAD/LOAD RETURN THE SAME ROUTE.
- 7.1.1.3. Ga-Rankuwa NU (Brits Rural) (Origin), Rustenburg Taxi Rank(Rustenburg) (Destination) -GPTSH(GUTA)4002(1201FP6000YJ10152887)FROM GARANKUWA TAXI RANK TURN LEFT INTO PILANE STREET TURN LEFT INTO KGWARI ROAD (M21),TURN RIGHT INTO DE WILD (R566) ROAD PROCEED STRAIGHT BOKFONTEIN STREET TURN LEFT(R30) ROAD TURN RIGHT INTO (N4) FREEWAY NEXT TO SHELL GARAGE POROCEED STRAIGHT MOOI NOOI TOLL PLAZA,PROCEED INTO (N4) HIGHWAY INTO (R30) ROAD TURN LEFT ENGINE GARAGE ,LEFT INTO NELSON MANDELA DRIVE, STRAIGHT BETWEEN TWO BP GARAGE TURN LEFT,INTO MALAN STREET LEFT INTO RUSTERNBURG TAXI RANK OFFLOAD/LOAD AND RETURN THE SAME ROUTE.
- 7.1.1.4. Ga-Rankuwa NU (Brits Rural) (Origin), Rustenburg Taxi Rank(Rustenburg) (Destination) -GPTSH(GUTA)4002A1(1201FP6000YJ10152888)FROM GARANKUWA TAXI RANK MOLOTLE STREET TURN LEFT PILANE STREET, TURN LEFT INTO KWARI ROAD(M21) PROCEED UP TO SKIETFONTEIN BUTCHERY TURN RIGHT INTO SILKAATSNEK STREET TURN LEFT XANADU ROAD(R512) PELINDABA TOLL PLAZA BROEDESTROOM ROAD(R512) TURN LEFT INTO (R512) TUNNEL PROCEED STRAIGHT NEXT TO IFAFA MALL TURN LEFT ECO-PARK STREET TURN RIGHT WESTLAKE STREET PROCEED STRAIGHT INTO RIETFONTEIN(CHARLES STREET) TURN RIGHT INTO BYEKOS STREET (R514) BEETHOVEN STREET (R511) TURN LEFT RUSTERNBURG ROAD THEN INTO SCOTT STREET HAKUNA MATATA TUNNEL NEXT TO ENGINE GARAGE PROCEED STRAIGHT(R512) ROAD TYHEN INTO MOOI NOOI ROAD(R104),BUFFELSFONTEIN STREET INTO MAJAKANENI STREET STRAIGHT INTO ELANDSDRIF ROAD (R104) AND PROCEED ALONG (R104) INTO (N4) FREEWAY OFFRAMP.TURN INTO VALENCIA STREET(R24) TURN RIGHT WATERVAL ROAD (R30) TURN LEFT MOLEM STREET INTO NELSON MANDELA DRIVE TURN RIGHT MALAN STREET LEFT INTO RUSTERNBURG TAXI RANK OFFLOAD/LOAD RETURN THE SAME ROUTE.
- 7.1.1.5. Ga-Rankuwa NU (Brits Rural) (Origin), Brits Taxi Rank (Destination) -GPTSH(GUTA)4004(1201FP1000Z800152889)FROM GOERGE MUKHARI HOSPITAL TAXI RANK LOAD, TURN RIGHT INTO PILANE STREET AND LEFT PROCEED STRAIGHT AND TURN LEFT INTO KGWARE ROAD PROCEED AND TURN RIGHT INTO (R566) PROCEED STRAIGHT INTO INDUSTRIAL SITE TURN RIGHT INTO KROKODIL DRIFT AVENUE PROCEED AND TURN RIGHT INTO PIET-PRETORIUS STREET PROCEED AND TURN LEFT INTO TARF STREET PROCEED AND TURN LEFT INTO MARTHINUS RUS STREET DROP OFF PROCEED TURN RIGHT INTO BRITS HENDRICK VERWOED AVENUE PROCEED STRAIGHT AND TURN RIGHT INTO BRITS MAIN TAXI RANK DROP OFF GO BACK AND JOIN CROCODILE, TURN RIGHT PROCEED, TURN LEFT INTO PIENAAR STREET BRITS C.B.D DROP OFF PROCEED AND TURN LEFT INTO BEHRENSSTREET PROCEED TURN RIGHT INTO BEHRENS GARAGE ,TAXI RANK DROP OFF/LOAD TURN RIGHT INTO BEHRENS STREET TURN LEFT INTO RAILWAY STREET PROCEED AND TURN RIGHT INTO RAILWAY LINE, TURN LEFT INTO TOM STREET PROCEED, ROBOT TURN INTO CAREL STREET PROCEED AND TURN LEFT INTO CROCODILE STREET PROCEED, ROBOT TURN RIGHT INTO HENDRIK VERWOED AVENUE GO BACK TO GARANKUWA USING THE SAME ROUTE.

- 7.1.1.6. Ga-Rankuwa NU (Brits Rural) (Origin), Mabopane railway Station Taxi Rank(Brits) (Destination) -GPTSH(GUTA)4005(1201FP1000ZC00152890)FROM GARANKUWA TAXI RANK, LOAD TURN LEFT INTO MOLOTLEGI STREET, TURN RIGHT INTO GARANKUWA SHOPPING COMPLEX. DROPOFF/LOAD, TURN INTO Various ZONES (1,2,3,4,5,6,7,8,15RDP,16 & 20) TURN BACK INTO MOLOTLEGI STREET PROCEED AND TURN RIGHT INTO LUCAS MANGOPE DRIVE (M21) DROP OFF/LOAD PROCEED THROUGH TSUNAMI VILLAGE DROP OFF/LOAD PROCEED INTO UNIT 17 DROP OFF/LOAD PROCEED INTO GARANKUWA INDUSTRIAL SITE DOP OFF/LOAD.PROCEED INTO HEBRON DROP OFF/LOAD PROCEED INTO ODI HOSPITAL DROP OFF/LOAD. PROCEED STRAIGHT WITH ODINBURG ROAD, PROCEED TO KLIPGAT TAXI RAK OFFLOAD, BACK TO ODINBURG ROAD TURN LEFT TO ODI PRESON STREET, TURN BACK INTO LUCAS MANGOPE DRIVE PROCEED INTO MORULA SUN DROP OFF/LOAD, PROCEED INTO MABOPANE TOWNSHIP DROP OFF/LOAD PROCEED TURN LEFT INTO LUCAS MANGOPE ROAD DROP OFF/LOAD PROCEED TO LEBANON STREET. TURN RIGHT INTO NGAKA MASEKO HIGH SCHOOL, DROP OFF/LOAD PROCEED TURN RIGHT MATHLENG STREET ,DROP OFF/LOAD PROCEED INTO SIAMISANG PRIMARY SCHOOL DROP OFF/LOAD. PROCEED AND TURN RIGHT AND LEFT DROP OFF/LOAD PROCEED INTO MABOPANE SHOPPING COMPLEX DROP OFF. PROCEED AND TURN RIGHT INTO MABOPANE STATION TAXI RANK.DROP OFF/LOAD TURN BACK THE SAME ROUTE TO GARANKUWA.
- 7.1.1.7. Ga-Rankuwa NU (Brits Rural) (Origin), BLOED STREET TAXI RANK (Destination) -GPTSH(GUTA)4007(1201FP1001O510152891)FROM GARANKUWA HOSPITAL TAXI RANK INTO PILANE PILANE STREET,TURN RIGHT INTO MOLOTLEGI,TURN RIGHT INTO(R566)ROSSLYN ROAD PROCEED STRAIGHT,TURN RIGHT INTO DOREEN ROAD(M20) SPAR COMPLEX.TURN LEFT TO DAAN DE WET NEL DRIVE INTO FIRST STREET TO PRETORIA NORTH INTO GERRIT MARITZ, TURN RIGHT KOOS DE LANEY DROP OFF/LOAD TURN LEFT PRESIDENT STEYN,TURN RIGHT TO RACHEL DE BEER STREET DROP OFF/LOAD,PAUL KRUGER TO WONDERBOOM DROP OFF/LOAD, DF MALAN(M1) DRIVE.TURN LEFT TO LAVENDER DRIVE,MAKRO TO LOUIS TRIECHARTT STREET, TO FRED NICHOLSON STREET, FRANCINAHSTREET, VOORTREKKER STREET, Y-JUNCTION,HF VERWOED STREET TO VOORTREKKER STREET(M5), DR SAVAGE STREET,SOUTPANSBERG STREET,BOOM STREET DROP OFF/LOAD AND TURN RIGHT INTO PRINSLOO STREET,TURN LEFT TO VAN DER WALDT STREET AND TO BLOED STREET TAXI RANK.
- 7.1.1.8. Ga-Rankuwa NU (Brits Rural) (Origin), Mothutlung Taxi Rank(Brits) (Destination) -GPTSH(GUTA)4003(1201FP10010C00152892)FROM GARANKUWA OK TAXI RANK,LOAD,TURN RIGHT AND LEFT INTO KGWARE ROAD PROCEED STRAIGHT INTO ZONE 16,JEALOUS DOWN TURN RIGHT PROCEED-STRAIGHT INTO MMAKAU DROP OFF AND LOAD,PROCEED STRAIGHT TO MOUMONG DROP OFF/LOAD TURN RIGHT INTO MOTHUTLUNG DROPOFF/LOAD,PROCEED TO ENGEN GARAGE TURN LEFT DROP OFF/LOAD. PROCEED STRAIGHT AND TURN RIGHT DROP OFF/ LOAD,PROCEED STRAIGHT TO STOP SIGN,TURN RIGHT DROP OFF/LOAD.PROCEED STRAIGHT BACK TO GARANKUWA SAME ROUTE.
- 7.1.1.9. Ga-Rankuwa NU (Brits Rural) (Origin), Mabopane railway Station Taxi Rank(Brits) (Destination) -BRCNWGUTA10(6201FP6000ZC00047800)From Ga-rankuwa hospital taxi rank through Zones 1,2,3,4,5,6,7,8 and Ga-rankuwa Heights,Ga-rankuwa view (RDP)Hebron, Morula View,Block B through Lovedy street,Terminus to Walter Garage,Lebanon,MalatIheng,Manamelong School to Mabopane Railway Station taxi rank and back.

ALTERNATIVE

From Ga-rankuwa hospital taxi rank through M17, Soshanguve to Mabopane station taxi rank and back.

- 7.1.1.1 Ga-Rankuwa Zone1 (Ga Rankuwa) (Origin), Soshanguve (Northern Pretoria) (Destination) -GPTSH(GUTA)4006(12062012055T00202094)GARANKUWA TAXI RANK TO SOSHANGUVE:FROM GARANKUWA TAXI RANK AND GEORGE MUKHARI HOSPITAL LOAD AND TURN LEFT PASS MEDUNSA AND MEDUNSA STATION.PROCEED AND TURN LEFT INTO (M17) DROP OFF/LOAD.PROCEED INTO EXTENSION 10 AND 11 DROP OFF/LOAD. PROCEED INTO T.T EXTENSION DROP OFF/LOAD. PROCEED INTO SOSHANGUVE EXT UU AND WW DROP OFF/LOAD. PROCEED TURN LEFT INTO BUITEKANT ROAD (LEBALENG) DROP OFF/LOAD PROCEED, TURN LEFT INTO SOSHANGUVE BLUE MAIN TAXI RANK DROP OFF/LOAD TURN BACK SAME ROUTE TO GARANKUWA TAXI RANK AND GEORGE MUKHARI HOSPITAL.
- 7.1.1.1 GA-RANKUWA MAIN TAXI RANK (Origin), Bloed Street Taxi Rank(Pretoria) (Destination) -GPTSH(GUTA)4013(10021A10010O00202146)From Ga-rankuwa taxi rank to Pretoria Bloed Street Taxi rank via Rosslyn, Orchards,Chantelle,WonderPark,Tereza Park,PTA North, Wonderboom, Park town, DF Malan,Capital Park, Paul Kruger St, Andries St, Vermeulen St, Du Toit St, Bloed Street Taxi Rank and Back.
- 7.1.1.1 Ga-Rankuwa Taxi Rank(Ga-Rankuwa) (Origin), Van Der Waldt & Bloed (Van Der Waldt & Bloed) (Destination) -GPTSH(GUTA)4014(1000ZJ1000LF00202147)From Ga-Rankuwa taxi Rank to Pretoria Taxi Rank (Van der Walt Street) via Rosslyn, Orchards, WonderPark via R80, VanderHoff St, Marabastad to Pretoria Taxi Rank-Van Der Walt Street and return.ALTERNATIVE 1. From Ga-Rankuwa taxi Rank through Klersroord, Wonderboom, D.F. Malan drive, Boom Street, Schubart street, Paul Kruger, Andries street, into Vermeulen Street, Beatrix Street, Du Toit street into Bloed Street to Bloede Street Taxi Rank and Back.

- 7.2.) Current List of Routes
- 7.2.1.) Minibus taxi-type service
- 7.2.1.1. Ga-Rankuwa NU (Brits Rural) (Origin), Mabopane railway Station Taxi Rank(Brits) (Destination) -BRCNWGUTA10(6201FP6000ZC00047800)From Ga-rankuwa hospital taxi rank through Zones 1,2,3,4,5,6,7,8 and Ga-rankuwa Heights,Ga-rankuwa view (RDP)Hebron, Morula View,Block B through Lovedy street,Terminus to Walter Garage,Lebanon,Malatlheng,Manamelong School to Mabopane Railway Station taxi rank and back.

ALTERNATIVE

From Ga-rankuwa hospital taxi rank through M17, Soshanguve to Mabopane station taxi rank and back.

1

- 1) AOGPGP0114768 2) MS LEDWABA 6912210353082 7
- 3) 13119 PO RETHABILE, MAMELODI EAST, PRETORIA, 0122 MAMELODI AMALGAMATED TAXI ASSOCIATION

Gazette Number: GPGTSHW 651 (15 Apr 2014)

- 4) LGPGP0126115 Transfer of OL
- 6)
- 7.1.) Proposed List of Routes
- 7.1.1.) Minibus taxi-type service
- 7.1.1.1. DENNEBOOM/MAMELODI EAST TAXI RANK (Origin), BROOKLYN TAXI RANK (Destination) -GPTSHMATA1925(1001MY1000L300052119)FROM DENNEBOOM/MAMELODI EAST TAXI RANK LOAD, PROCEED AND JOIN MASAKHANE ROAD, PROCEED AND JOIN SIMON VER MOOTEN ROAD DROP OFF AND LOAD, PROCEED AND TURN RIGHT INTO N4, TO PRETORIA, PROCEED AND TURN LEFT INTO GORDON ROAD DROP OFF AND LOAD, PROCEED AND JOIN DUNCAN ROAD DROP OFF AND LOAD, PROCEED UPTO BROOKLYN

RETURN ROUTE:

FROM BROOKLYN SHOPPING CENTRE TAXI RANK LOAD, PROCEED INTO DUNCAN STREET, PROCEED AND TURN RIGHT INTO LYNWOOD ROAD DROP OFF AND LOAD, PROCEED AND TURN LEFT INTO LYNBURN ROAD DROP OFF AND LOAD, PROCEED TURN RIGHT INTO WATER MEYER STREET DROP OFF AND LOAD, PROCEED AND JOIN WATLOO ROAD, TURN LEFT INTO ZASM ROAD, PROCEED STRAIGHT INTO DENNEBOOM/MAMELODI EAST TAXI RANK.

5) 1 x 14 (Seating)

7.1.1.2. DENNEBOOM/MAMELODI EAST TAXI RANK (Origin), ONBEKEND/WELBEKEND TEMPORARY ALLOCATED TAXI RANK (Destination) - GPTSHMATA1924(1001MY1205UD00052118)FROM DENNEBOOM/MAMELODI EAST TAXI RANK LOAD, PROCEED AND JOIN MASAKHANE ROAD, PROCEED AND JOIN SIMON VER MOOTEN ROAD DROP OFF AND LOAD, PROCEED AND TURN LEFT INTO LYWOOD ROAD DROP OFF AND LOAD, PROCEED AND TURN RIGHT INTO HANS STRYDOM ROAD DROP OFF AND LOAD, PROCEED AND TURN LEFT INTO GARSFONTEIN ROAD DROP OFF AND LOAD, PROCEED AND PASS PRETORIA EAST HOSPITAL DROP OFF AND LOAD, PASS WOODLANDS BOULEVARD, MOOIKLOOF, RIETFONTIEN, GROOTFONTEIN, TIERPOORT, PROCEED AND TURN LEFT INTO R25 TO BRONKHORSPRUIT, PROCEED AND TURN LEFT INTO M6(LYNWOOD ROAD) DROP OFF AND LOAD.

RETURN BACK THE SAME ROUTE, DROP OFF AND LOAD.

SHOPPING CENTRE TAXI RANK DROP OFF AND LOAD.

7.1.1.3. DENNEBOOM/MAMELODI EAST TAXI RANK (Origin), WOODLOANDS/MORELETA EAST TEMPORARY ALLOCATED TAXI RANK (Destination) - GPTSHMATA1923(1001MY1205MW00052116)FROM DENNEBOOM/MAMELODI EAST TAXI RANK LOAD, PROCEED AND JOIN MASAKHANE ROAD, TURN LEFT INTO SIMON VER MOOTEN ROAD DROP OFF AND LOAD, PROCEED AND TURN LEFT INTO OLD PRETORIA ROAD DROP OFF AND LOAD, PROCEED TURN RIGHT INTO LIBERTAS ROAD DROP OFF AND LOAD, PROCEED TURN LEFT INTO STELLENBERG AVENUE DROP OFF AND LOAD, PROCEED AND TURN RIGHT INTO HANS STRYDOM ROAD DROP OFF AND LOAD, PROCEED AND TURN LEFT INTO OLYMPUS DRIVE DROP OFF AND LOAD, PROCEED AND JOIN DEVILLE BOIS MARVIL DRIVE DROP OFF AND LOAD, PROCEED AND PASS WOOD LANDS BOULEVARD AND GOLF COURT DROP OFF AND LOAD, PROCEED STRAIGHT UPTO OLIVEWOOD CENTRE DROP OFF AND LOAD, PROCEED STRAIGHT UPTO ELARDUS PARK SHOPPING CENTRE DROP OFF AND LOAD.

RETURN BACK THE SAME ROUTE, DROP OFF AND LOAD.

7.1.1.4. DENNEBOOM/MAMELODI EAST TAXI RANK (Origin), ELARDUSPARK VIA MORELETA PARK TEMPORARY ALLOCATED TAXI RANK (Destination) - GPTSHMATA1922(1001MY1205MT00052115)FROM DENNEBOOM/MAMELODI EAST TAXI RANK LOAD, PROCEED AND JOIN MASAKHANE ROAD, PROCEED AND JOIN WATLOO ROAD, PROCEED AND JOIN WATER MEYER STREET DROP OFF AND LOAD, PROCEED AND TURN RIGHT INTO CUSSONIA STREET DROP OFF AND LOAD, PROCEED AND TURN LEFT INTO MEIRING NAUDE STREET DROP OFF AND LOAD, PROCEED AND CROSS LYNWOOD ROAD, PROCEED STRAIGHT INTO N1 SOUTH, PROCEED STRIAGHT AND TURN LEFT INTO DELMAS OFF RAMP, TURN RIGHT INTO ELARDUS PARK SHOPPING CENTRE DROP OFF AND LOAD.

RETURN BACK THE SAME ROUTE, DROP OFF AND LOAD.

7.1.1.5. DENNEBOOM/MAMELODI EAST TAXI RANK (Origin), CONSTANTIA PARK TEMPORARY ALLOCATED TAXI RANK (Destination) - GPTSHMATA1921(1001MY1205OE00052114)FROM DENNEBOOM/MAMELODI EAST TAXI RANK LOAD, PROCEED AND JOIN MASAKHANE ROAD, PROCEED AND JOIN SIMON VER MOOTEN ROAD DROP OFF AND LOAD, PROCEED AND TURN RIGHT INTO LYNWOOD ROAD DROP OFF AND LOAD, PROCEED AND TURN LEFT INTO GENERAL LOUIS BOTHA AVENUE DROP OFF AND LOAD, PROCEED STRAIGHT AND TURN LEFT INTO ATTER BURY ROAD DROP OFF AND LOAD, PROCEED TURN RIGHT INTO WINDSOR DRIVE DROP OFF AND LOAD, PROCEED AND TURN RIGHT INTO JAQUELINE STREET DROP OFF AND LOAD, PROCEED TURN LEFT INTO SERENE STREET DROP OFF AND LOAD, PROCEED AND TURN LEFT INTO SERENE STREET DROP OFF AND LOAD, PROCEED AND TURN LEFT INTO SERENE STREET DROP OFF AND LOAD, PROCEED AND TURN DROP OFF AND LOAD, PROCEED AND TURN LEFT INTO DUVERNOY STREET DROP OFF AND LOAD, PROCEED STRAIGHT INTO CONSTANTIA PARK TEMPORARY ALLOCATED TAXI RANK DROP OFF AND LOAD.

RETURN BACK THE SAME ROUTE, DROP OFF AND LOAD.

7.1.1.6. DENNEBOOM/MAMELODI EAST TAXI RANK (Origin), SILVERLAKE TEMORARY ALLOCATED TAXI RANK (Destination) - GPTSHMATA1920A1(1001MY1000MM00052113)FROM DENNEBOOM/MAMELODI EAST TAXI RANK LOAD, PROCEED INTO MASAKHANE ROAD, PROCEED AND JOIN SIMON VER MOOTEN ROAD DROP OFF AND LOAD, PROCEED AND TURN LEFT INTO OLD PRETORIA ROAD DROP OFF AND LOAD, PROCEED AND TURN RIGHT INTO LIBERTAS ROAD DROP OFF AND LOAD, PROCEED AND TURN LEFT INTO STELLENBERG ROAD DROP OFF AND LOAD, PROCEED AND PASS HANSDRIJDOM ROAD, PROCEED INTO TRADE CENTRE DROP OFF AND LOAD.

RETURN BACK THE SAME ROUTE, DROP OFF AND LOAD.

7.1.1.7. DENNEBOOM/MAMELODI EAST TAXI RANK (Origin), WONDERBOOM STATION/WONDERPARK/ROSSLYN (Destination) - GPTSHMATA1931A1(1001MY1000N900052125)FROM DENNEBOOM/MAMELODI EAST TAXI RANK LOAD, INTO TSAMAYA ROAD PROCEED AND JOIN STORMVOEL PROCEED TURN RIGHT INTO N1 TO PIETERSBURG PROCEED TURN LEFT INTO ZAMBESI DRIVE PROCEED PASS KOLONADE, SINOVILLE PROCEED AND TURN RIGHT INTO LAVENDER ROAD, TURN LEFT INTO ONDERSTEPOORT, PROCEED AND PASS AKASIA, PROCEED AND JOIN BRITS ROAD PROCEED AND JOIN ROSSELYN ROAD, PROCEED STRAIGHT INTO ROSSLYN TAXI RANK DROP OFF AND LOAD.

RETURN BACK THE SAME ROUTE. DROP OFF AND LOAD.

7.1.1.8. DENNEBOOM/MAMELODI EAST TAXI RANK (Origin), WONDERBOOM STATION/WONDERPARK/ROSSLYN (Destination) - GPTSHMATA1931(1001MY1000N800052124)FROM DENNEBOOM/MAMELODI EAST TAXI RANK LOAD, INTO TSAMAYA ROAD PROCEED AND JOIN STORMVOEL PROCEED TURN RIGHT INTO N1 TO PIETERSBURG PROCEED TURN LEFT INTO ZAMBESI DRIVE PROCEED PASS KOLONADE, SINOVILLE PROCEED AND TURN RIGHT INTO LAVENDER ROAD, TURN LEFT INTO ONDERSTEPOORT ROAD TURN LEFT INTO M1 TO PRETORIA PROCEED UPTO WONDERBOOM STATION DROP OFF AND LOAD, TURN RIGHT INTO RACHEL DE BEER STREET PROCEED PASS THERESA PARK DROP OFF, PROCEED ON RACHEL DE BEER, PROCEED AND JOIN BRITS ROAD, CROSS OVER (R80) MABOPANE HIGHWAY TURN RIGHT INTO HEINRICH AVENUE TURN RIGHT INTO WONDERPARK SHOPPING CENTRE DROP OFF AND LOAD, FROM WONDERPARK SHOPPING CENTRE TURN LEFT INTO HEINRICH AVENUE TURN LEFT INTO BRITS ROAD PROCEED AND TURN LEFT INTO R80 MABOPANE HIGHWAY PROCEED UNTIL AT ROSSLYN OFF RAMP TURN LEFT INTO BRITS ROAD PROCEED AND JOIN ROSSLYN ROAD INTO ROSSLYN SHOPPING CENTRE DROP OFF AND LOAD,

RETURN BACK SAME ROUTE TO WONDERBOOM STATION, TURN RIGHT INTO ONDERSTEPOORT ROAD PROCEED AND TURN RIGHT INTO LAVENDER ROAD PROCEED AND TURN LEFT INTO ZAMBESI ROAD PROCEED, PASS SINOVILLE, PASS KOLONADE PROCEED AND TURN RIGHT INTO N1 SOUTH PROCEED AND TURN LEFT INTO STORNVOEL / MAMELODI OFF RAMP PROCEED AND TURN LEFT STORMVOEL ROAD TURN RIGHT INTO MASAKHANE ROAD TURN RIGHT INTO ZASM STREET, TURN RIGHT INTO DENNEBOOM STATION DROP OFF.

7.1.1.9. DENNEBOOM STATION MAIN TAXI RANK (Origin), EKANGALA TEMPORARY ALLOCATED TAXI RANK (Destination) - GPTSHMATA1929(1001MY1201D410052123)FROM DENNEBOOM STATION LOAD, TURN RIGHT INTO TSAMAYA ROAD, PROCEED AND TURN LEFT INTO BAVIAAN ROAD,PROCEED AND RIGHT INTO CULLINAN ROAD, PROCEED AND PASS CULLINAN SHOPPING CENTRE, PROCEED AND TURN LEFT INTO BRONKORSPRUIT ROAD, PROCEED AND TURN RIGHT INTO EKANGALA TAXI RANK, OFFLOAD AND LOAD.

RETURN SAME ROUTE

7.1.1.1 DENNEBOOM/MAMELODI EAST TAXI RANK (Origin), HAMMANSKRAAL/KOPANONG MAIN TAXI RANK (Destination) - GPTSHMATA1928(1001MY1001N100052122)FROM DENNEBOOM STATION MAIN TAXI RANK, LOAD, TURN LEFT INTO TSAMAYA ROAD, PROCEED STRAIGHT INTO STORMVOEL STREET, PROCEED AND TURN RIGHT INTO N1 NORTH, PROCEED TURN LEFT AT WALLMANSTHAL OFF RAMP, TURN RIGHT INTO R101 NORTH, PROCEED AND CROSS DOUGLAS ROAD, PROCEED AND TURN LEFT INTO HAMMANSKRAAL/KOPANONG MAIN TAXI RANK.

FROM HAMMANSKRAAL KOPANONG MAIN TAXI RANK, LOAD, TURN RIGHT INTO HERMAN STREET, TURN RIGHT INTO R101, TURN LEFT TOWARDS WALLMANSTHAL ROAD, PROCEED AND TURN RIGHT INTO N1 SOUTH, PROCEED AND TURN LEFT INTO STORMVOEL/MAMELODI OFF RAMP, PROCEED AND TURN LEFT STORMVOEL ROAD, PROCEED AND TURN RIGHT INTO MASAKHANE ROAD, TURN RIGHT INTO ZASM STREET, PROCEE INTO DENNEBOOM MAIN TAXI RANK. OFFLOAD AND LOAD 7.1.1.1 DENNEBOOM/MAMELODI EAST TAXI RANK (Origin), MIDRAND/ALEXANDRA/SANDTON CITY (Destination) -GPTSHMATA1927(1001MY1001KO10052121)FROM DENNEBOOM/MAMELODI EAST MAIN TAXI RANK, LOAD, PROCEED INTO MASAKHANE ROAD, PROCEED INTO WATLOO ROAD, PROCEED STRAIGHT INTO WATERMEYER ROAD, PROCEED AND TURN RIGHT INTO N4 WEST, PROCEED AND TURN LEFT N1 SOUTH, PROCEED AND PASS CENTURION, PROCEED TURN LEFT INTO OLD JOHANNESBURG ROAD, PROCEED AND TURN RIGHT INTO BRAKFONTEIN ROAD, PROCEED AND TURN LEFT INTO OLD JOHANNESBURG ROAD. PROCEED AND TURN RIGHT INTO R562 WEST, TURN LEFT INTO NOORDWYK LEYER ROAD, PLROCEED AND TURN LEFT INTO VODACOM BOULEVARD, OFFLOAD ONLY, TURN BACK INTO BOULEVARD ROAD, PROCEED AND TURN LEFT INTO NOORDWYK LEYER ROAD, PROCEED AND TURN LEFT INTO NEW ROAD AVENUE PROCEED AND TURN RIGHT INTO OLD PRETORIA MAIN ROAD, PROCEED AND TURN LEFT INTO SUID STREET, PROCEED INTO MIDRAND TAXI RANK, OFFLOAD ONLY, TURN RIGHT INTO SUID STREET, TURN LEFT INTO OLD PRETORIA MAIN ROAD, PROCEED AND TURN RIGHT INTO ALLENDALE ROAD, TURN LEFT MI SOUTH, PROCEED AND OFFRAMP LEFT INTO WOODMEAD ROAD, PROCEED AND TURN LEFT INTO WOODMEAD DRIVE, PROCEED AND TURN RIGHT INTO PRETORIA MAIN ROAD, PROCEED AND TURN LEFT INTO WATT AVENUE, PROCEED AND TURN LEFT INTO THIRD AVENUE, PROCEED INTO ALEXANDER MAIN TAXI RANK, OFFLOAD ONLY, PROCEED AND TURN RIGHT INTO THIRD AVENUE, PROCEED AND TURN LEFT INTO OLD PRETORIA MAIN ROAD, PROCEED AND TURN RIGHT INTO M85 (ARTRIGHT DRIVE), PROCEED AND TURN LEFT INTO KATHERINE AVENUE, TURN RIGHT SANDTON CITY MAIN TAXI RANK, OFFLOAD AND LOAD.

RETURN BACK USING SAME ROUTE.

7.1.1.1 DENNEBOOM/MAMELODI EAST TAXI RANK (Origin), CENTURION TAXI RANK (Destination) -GPTSHMATA1926(1001MY1001KT00052120)FROM DENNEBOOM/MAMELODI EAST MAIN TAXI RANK, LOAD, PROCEED INTO MASAKHANE ROAD, PROCEED INTO WATLOO ROAD, PROCEED INTO WATERMEYER ROAD, PROCEED AND TURN RIGHT INTO N4 WEST, PROCEED ANDD TURN LEFT INTO N1 SOUTH, PROCEED AND OFFRAMP LEFT INTO JOHN VOSTER DRIVE, PROCEED AND TURN RIGHT INTO LENCHEN AVENUE, TURN LEFT INTO SOUTH STREET, TURN LEFT INTO CENTURION MAIN TAXI RANK, OFFLOAD AND LOAD.

RETURN TRIP.

FROM CENTURION MAIN TAXI RANK, LOAD, TURN RIGHT INTO SOUTH STREET, PROCEED AND TURN RIGHT INTO HEUEEL STREET, PROCEED AND TURN LEFT INTO JOHN VOSTER DRIVE, PROCEED AND TURN LEFT INTO N1 NORTH, PROCEED AND TURN LEFT INTO N4 EAST, PROCEED AND TURN LEFT INTO WATERMEYER ROAD, PROCEED AINTO WATLOO ROAD, TURN LEFT INTO ZASM STREET, PROCEED AND TURN RIGHT INTO MASAKHANE ROAD, PROCEED AND ENTER DENNEBOOM STATION MAIN TAXI RANK, OFFLOAD AND LOAD,

7.1.1.1 DENNEBOOM/MAMELODI EAST TAXI RANK (Origin), TEMBISA OAKMOOR TAXI RANK (Destination) -GPTSHMATA1932(1001MY1001MK10052126)FROM DENNEBOOM/MAMELODI EAST TAXI RANK LOAD, PROCEED AND JOIN MASAKHANE ROAD, PROCEED AND JOIN WATLOO ROAD, PROCEED AND JOIN WATER MEYER ROAD, TURN RIGHT INTO N4 WEST, PROCEED AND TURN LEFT INTO N1 SOUTH, PROCEED TURN LEFT INTO JAN SMUTS OFF RAMP (R21) PROCEED AND TURN LEFT INTO OLIFANTSFONTEIN OFF RAMP, TURN RIGHT OLD KEMPTON PARK ROAD DROP OFF, PROCEED STRAIGHT AND TURN LEFT INTO OLD KEMPTON PARK DROP OFF ROAD, TURN RIGHT INTO TEMBISA SOUTH ROAD DROP OFF, PROCEED AND TURN LEFT INTO BRIAN MAZIBUKO STREET DROP OFF, PROCEED STRAIGHT INTO TEMBISA OAKMOOR TAXI RANK DROP OFF AND LOAD.

RETURN BACK THE SAME ROUTE.

7.1.1.1 DENNEBOOM STATION MAIN TAXI RANK (Origin), NEW ROAD\B3 TEMPORARY ALLOCATED TAXI RANK (Destination) - GPTSHMATA1915(1001MY13743Y00052095)FROM DENNEBOOM STATION MAIN TAXI RANK LOAD, TURN LEFT INTO TSAMAYA ROAD, TURN RIGHT INTO MAKHUBELA STREET, DROP OFF AND LOAD, TURN LEFT INTO SHABANGU STREET, DROP OFF AND LOAD, TURN RIGHT INTO SIBANDA STREET, DROP OFF AND LOAD, PROCEED AND TURN RIGHT INTO MASEHLE STREET, DROP OFF AND LOAD, TURN RIGHT INTO KUBONE STREET, DROP OFF AND LOAD,

RETURN

FROM KUBONE STREET, PROCEED INTO MAKHUBELA STREET, DROP OFF AND LOAD, PROCEED AND TURN LEFT INTO TSAMAYA ROAD, DROP OFF AND LOAD, TURN RIGHT INTO DENNEBOOM STATION MAIN TAXI RANK.DROP OFF AND LOAD.

7.1.1.1 DENNEBOOM STATION MAIN TAXI RANK (Origin), SANDS\KUBONE TEMPORARY ALLOCATED TAXI RANK

(Destination) - GPTSHMATA1914(1001MY138AP600052094)FROM DENNEBOOM STATION MAIN TAXI RANK .TURN LEFT INTO TSAMAYA ROAD ,TURN RIGHT INTO MAKHUBELA STREET,DROP OFF AND LOAD ,JOIN KUBONE STREET,PROCEED INTO H.M PITJE STREET,TURN LEFT INTO TSOMO STREET DROP OFF AND LOAD,PROCEED TO BALEBOGENG CENTRE,DROP OFF AND LOAD.

RETURN BACK USING THE SAME ROUTES.

7.1.1.1 DENNEBOOM STATION MAIN TAXI RANK (Origin), SANDS\MASEKO TEMPORARY ALLOCATED TAXI RANK (Destination) - GPTSHMATA1913(1001MY138EEQ00052086)FROM DENNEBOOM STATION MAIN TAXI RANK .TURN RIGHT INTO TSAMAYA ROAD PROCEED AND TURN LEFT INTO DR REBEIRO DRIVE, TURN RIGHT INTO SHABANGU STREET, AND PROCEED PASS MASEKO SHOPPING CENTRE, PROCEED AND JOIN TSOMO STREET, TURN LEFT INTO SIBANDA STREET, DROP OFF AND LOAD PROCEED TO WATERKLOOF STREET.THEN JOIN TSAMAYA ROAD, DROP OFF AND LOAD, THE PROCEED TO DENNEBOOM STATION MAIN TAXI RANK,

RETURN BACK USING THE SAME ROUTES.

- 7.1.1.1 DENNEBOOM STATION MAIN TAXI RANK (Origin), MAHUBE\EXT10\EXT17 TEMPORARY ALLOCATED TAXI RANK (Destination) - GPTSHMATA1912(1001MY1000NP00052081)FROM DENNEBOOM STATION MAIN TAXI RANK .TURN RIGHT INTO TSAMAYA ROAD PROCEED AND TURN RIGHT INTO MALULEKE STREET, JOIN HANS STRYDOM,TURN LEFT IN TSAMAYA ROAD PROCEED AND TURN LEFT INTO DENNEBOOM STATION MAIN TAXI RANK.
- 7.1.1.1 DENNEBOOM STATION MAIN TAXI RANK (Origin), PHASE 5\RDP\LUSAKA\EXT11\EXT 5 TEMPORARY ALLOACTED TAXI RANK (Destination) - GPTSHMATA1911(1001MY1205RN00052079)FROM DENNEBOOM STATION MAIN TAXI RANK .TURN RIGHT INTO TSAMAYA ROAD PROCEED AND TURN RIGHT INTO SHILOBANE STREET DROP OFF AND LOAD,PROCEED TURN LEFT INTO HANS STRYDOM ROAD,PROCEED AND TURN RIGHT INTO HECTOR PIETERSON DRIVE DROP OFF AND LOAD.

RETURN BACK USING THE SAME ROUTES.

- 7.1.1.1 DENNEBOOM STATION MAIN TAXI RANK (Origin), LION BRIDGE\MOTIMALENYORA\EXT 4 TEMPORARY ALLOCATED TAXI RANK (Destination) - GPTSHMATA1910(1001MY1001MY00052076)FROM DENNEBOOM STATION MAIN TAXI RANK .TURN RIGHT INTO TSAMAYA ROAD PROCEED AND TURN RIGHT INTO PHIRI STREET PROCEED TURN LEFT INTO HINTER LAND DRIVE PROCEED AND TURN LEFT INTO BROADWAY DRIVE ,PROCEED AND JOIN PHATUDI STREET,PROCEED TURN LEFT INTO TSAMAYA ROAD ,PROCEED NAD TURN LEFT INTO THE DENNEBOOM MAIN TAXI RANK.DROP OFF AND LOAD.
- 7.1.1.2 DENNEBOOM STATION MAIN TAXI RANK (Origin), SHELL GARAGE\PHOMOLONG\EXT 6 TEMPORARY ALLOCATED TAXI RANK (Destination) - GPTSHMATA1909(1001MY1000GX00052075)FROM DENNEBOOM STATION MAIN TAXI RANK, LOAD, TURN RIGHT INTO TSAMAYA ROAD PROCEED AND TURN RIGHT INTO HINTER LAND DRIVE PROCEED AND PASS HANS STRYDOM ROAD, DROP OFF AND LOAD,PROCEED AND CHANGE INTO MOHWELERENG STREET PROCEED UP TO HANS STRYDOM ROAD DROP OFF AND LOAD.


RETURN1:


FROM MAHWELERENG TURN LEFT INTO HANS STRYDOM ROAD, PROCEED TURN RIGHT INTO HINTER LAND DRIVE, PROCEED TURN LEFT INTO TSAMAYA ROAD PROCEED TURN LEFT INTO DENNEBOOM MAIN TAXI RANK, DROP OFF AND LOAD.

7.1.1.2 DENNEBOOM STATION MAIN TAXI RANK (Origin), BUFFERZONE/IKAGENG/PHOMOLONG/MAMELODI EXTENSION 6 TEMPORARY ALLOCATED TAXI RANK (Destination) -GPTSHMATA1908(1001MY1000GX00052074)FROM DENNEBOOM STATION MAIN TAXI RANK, LOAD, TURN RIGHT INTO TSAMAYA ROAD PROCEED INTO SERAPENG STREET, PASS MAMELODI DAY HOSPITAL PROCEED, TURN LEFT INTO MOTIMALENYORA STREET, DROP OFF AND LOAD,PROCEED AND TURN RIGHT INTO POLOMETSI STREET, DROP OFF AND LOAD,TURN RIGHT INTO MOLOKOLOKO STREET DROP OFF AND LOAD,PROCEED TURN RIGHT INTO HINTER LAND DRIVE,PROCEED AND PASS HANS STRYDOM ROAD, DROP OFF AND LOAD,PROCEED AND CHANGE INTO MOHWELERENG STREET PROCEED UP TO HANS STRYDOM ROAD DROP OFF AND LOAD.

RETURN BACK USING THE SAME ROUTES LOAD.

7.1.1.2 DENNEBOOM STATION MAIN TAXI RANK (Origin), BOSMAN STATION TAXI RANK (Destination) -GPTSHMATA1902(1001MY1001K100052041)FROM DENNEBOOM STATION MAIN TAXI RANK, LOAD, PROCEED 4





STRAIGHT INTO MASAKHANE ROAD, PROCEED STRAIGHT INTO WATLOO ROAD, PROCEED STRAIGHT INTO WATERMEYER ROAD, PROCEED AND TURN RIGHT INTO N4 WEST, PROCEED STRAIGHT INTO PRETORIUS STREET, PROCEED AND TURN LEFT INTO GORDON ROAD, LOAD AND OFFLOAD, PROCEED AND TURN RIGHT INTO DUNCAN STREET, OFFLOAD ONLY, PROCEED AND TURN RIGHT INTO LYNWOOD ROAD, LOAD AND OFFLOAD, PROCEED AND TURN RIGHT INTO PARK STREET, OFFLOAD, PROCEED AND PASS LOFTUS STADIUM, PROCEED AND TURN LEFT INTO ANDRIES STREET OFFLOAD PROCEED AND TURN RIGHT INTO BOSMAN STATION MAIN TAXI RANK, LOAD AND OFFLOAD.

RETURN USING SAME ROUTE:

7.1.1.2 DENNEBOOM\MAMELODI MAIN TAXI RANK (Origin), PRETORIA CBD (Destination) -

PROCEED TO BLOED STREET MAIN TAXI RANK, OFFLOAD ONLY,

GPTSHMATA1901A1(1001MY1001OL00052038)ALTERNATIVE 1. FROM DENNEBOOM STATION MAIN TAXI RANK, PROCEED AND JOIN PRETORIUS STREET, COLBAYN, PROCEED AND TURN LEFT INTO HEMILTON ROAD, TURN RIGHT IN EASLYN STREET, PROCEED TO SUNNYSIDE, JOIN SKINNER STREET, TURN RIGHT VAN DER WALT STRET, PROCEED INTO BLOED STREET,

RETURN ROUTE:

FROM BLOED STREET MAIN TAXI RANK, TURN RIGHT INTO BOOM STREET, TURN RIGHT INTO PRINSLOO STREET, LOAD, PROCEED AND TURN LEFT INTO SCHOEMAN STREET, PROCEED STRAIGHT INTO N4 EAST, TURN LEFT INTO WATERMEYER STREET, PROCEED STRAIGHT INTO WATLOO ROAD, PROCEED AND TURN LEFT INTO ZASM STREET, PROCEED AND TURN RIGHT INTO MASAKHANE STREET, PROCEED AND ENTER DENNEBOOM STATION MAIN TAXI RANK. OFFLOAD AND LOAD.

7.1.1.2 DENNEBOOM STATION MAIN TAXI RANK (Origin), PRETORIA BLOED STREET MAIN TAXI RANK (Destination) -GPTSHMATA1901(1001MY1001OL00052037)FROM DENNEBOOM/MAMELODI EAST TAXI RANK, LOAD, TURN LEFT INTO TSAMAYA ROAD, PROCEED TO WATLOO ROAD, TURN RIGHT INTO OLD PRETORIA ROAD, PROCEED INTO CHURCH STREET, PROCEED AND TURN LEFT INTO PRINSLOO STREET, TURN RIGHT INTO PRETORIUS STREET, TURN RIGHT INTO VANDER WALT STREET, PROCEED AND TURN RIGHT INTO BLOED STREET TAXI RANK, OFFLOAD AND LOAD. OFFLOAD AND LOAD ALL THE WAY.

RETURN ROUTE:

FROM BLOED STREET MAIN TAXI RANK, LOAD, TURN RIGHT INTO PRINSLOO STREET, PROCEED AND TURN LEFT INTO VERMELEUN STREET, PROCEED INTO CHURCH STREET, PROCEED TO OLD PRETORIA ROAD, PROCEED AND TURN LEFT INTO WATLOO ROAD, TURN INTO ZASM STREET, TURN INTO MASAKHANE ROAD, PROCEED AND ENTER DENNEBOOM/ MAMELODI EAST TAXI RANK, OFFLOAD AND LOAD ALL THE WAY.

7.1.1.2 NELLMAPIUS MAIN TAXI RANK (Origin), PRINSLOO TEMPORARY ALLOCATED TAXI RANK (Destination) -GPTSHMATA1905(1000PN1000LT00052070)FROM NELLMAPIUS MAIN TAXI RANK, LOAD, PROCEED TO ALWYN STREET, TURN RIGHT INTO OLD PRETORIA ROAD, PROCEED TO CHURCH STREET, PROCEED AND TUR NLEFT IJNTO PRINSLOO STREET, TURN RIGHT INTO PRETORIA STREET, PROCEED AND TURN RIGHT INTO VANDERWALT STREET, PROCEED TO BLOED TAXI RANK, OFFLOAD, PROCEED AND TURN RIGHT INTO BOOM STREET, PROCEED INTO PRINSLOO STREET, AND ENTER PRINSLOO STREET TEMPORARY RANK, OFFLOAD AND LOAD ALL THE WAY.

RETURN ROUTE:

FROM PRINSLOO STREET TEMPORARY TAXI RANK, LOAD, PROCEED AND TURN LEFT INTO CHURCH STREET, PROCEED TO OLD PRETORIA ROAD, PROCEED AND TURN LEFT INTO ALWYN STREET, AND ENTER NELLMAPIUS TAXI RANK, OFFLOAD AND LOAD ALL THE WAY.

7.1.1.2 DENNEBOOM/MAMELODI EAST TAXI RANK (Origin), TEMBISA OAKMOOR TAXI RANK (Destination) -GPTSHMATA1932A1(1001MY1001MK10052127)FROM DENNEBOOM/MAMELODI EAST TAXI RANK LOAD, PROCEED AND JOIN MASAKHANE ROAD, PROCEED AND JOIN WATLOO ROAD, PROCEED AND JOIN WATER MEYER ROAD, TURN RIGHT INTO N4 WEST, PROCEED AND TURN LEFT INTO N1 SOUTH, PROCEED TURN LEFT INTO BOTHA AVENUE, DROP OFF AT IRENE STATION, PROCEED AND JOIN IRENE ROAD, PROCEED STRAIGHT UNTIL AT OLIFANTS FONTEIN ROAD DROP OFF, PROCEED AND PASS TEMBISA HOSPITAL DROP OFF, PROCEED AND JOIN BRIAN MAZIBUKO STREET, PROCEED STRAIGHT INTO TEMBISA OAKMOOR TAXI RANK DROP OFF AND LOAD.

RETURN BACK THE SAME ROUTE.

7.1.1.2 DENNEBOOM/MAMELODI EAST TAXI RANK (Origin), WATERKLOOF VIA HYPERAMA (INFORMALTAXI RANK) (Destination) - GPTSHMATA1917(1001MY1205O400052097)FROM DENNEBOOM/MAMELODI EAST TAXI RANK LOAD, PROCEED INTO MASAKHANE ROAD, DROP OFF AND LOAD PROCEED AND JOIN WATLOO ROAD, DROP OFF AND LOAD, PROCEED AND JOIN WATER MEYER STREET, DROP OFF AND LOAD, TURN LEFT INTO GLENWOOD ROAD, DROP OFF AND LOAD PROCEED AND TURN RIGHT INTO INGERSOL ROAD DROP OFF AND LOAD, PROCEED AND JOIN LOIS AVENUE DROP OFF AND LOAD, PROCEED STRAIGHT AND TURN RIGHT INTO

HYPERAMA SHOPPING CENTRE DROP OFF AND LOAD.

RETURN BACK THE SAME ROUTE TO DENNEBOOM/ MAMELODI EAST TAXI RANK DROP OFF AND LOAD.

7.1.1.2 DENNEBOOM/MAMELODI EAST TAXI RANK (Origin), MARABASTAD VIA GEZINA/SOUTPAN/CHAMBELIN (Destination) - GPTSHMATA1903A2(1001MY1001IF00052045)FROM DENNEBOOM TAXI RANK, TURN RIGHT INTO TSAMAYA ROAD, PROCEED TO STORMVOEL ROAD,PROCEED TO MICHAEL BRINK, TURN LEFT INTO CHAMBERLIAN ROAD, PROCEED TURN RIGHT INTO SOUTPAN ROAD,PROCEED TO BLOED STREET, OFFLOAD ONLY, TURN RIGHT INTO JERUSALEM STREET, PROCEED AND ENTER JERUSALEM TAXI RANK, OFFLOAD AND LOAD ALL THE WAY.

RETURN ROUTE:

FROM JERUSALEM TAXI RANK, LOAD, TURN RIGHT INTO BOOM STREET, PROCEED TO DR SALVAGE, PROCEED TO SOUTPAN ROAD, PROCEED AND TURN LEFT INTO SOUTPAN, PROCEED TO STORMVOEL, PROCEED TO MASAKHANE ROAD, PROCEED AND TURN RIGHT INTO ZASM STREET, TURN RIGHT INTO MASAKHANE STREET, PROCEED AND ENTER DENNEBOOM TAXI RANK, OFFLOAD AND LOAD ALL THE WAY

7.1.1.2 DENNEBOOM/MAMELODI EAST TAXI RANK (Origin), MARABASTAD VIA GEZINA/SOUTPAN/CHAMBELIN (Destination) - GPTSHMATA1903(1001MY1001IF00052042)(A) FROM DENNEBOOM TAXI RANK, LOAD, TURN LEFT INTO TSAMAYA ROAD, PROCEED TO STORMVEOL ROAD, PROCEED TO MICHAEL BRINK STREET, TURN LEFT INTO D.F. MALAN, TURN RIGHT INTO H.F VERWOED DRIVE, PROCEED AND TURN RIGHT INTO DR SALVAGE ROAD, PROCEED TURN LEFT INTO BLOED STREET, PROCEED TURN RIGHT INTO JERUSALEM STREET, PROCEED AND ENTER JERUSALEM TAXI RANK, OFFLOAD AND LOAD ALL THE WAY.

RETURN ROUTE:

FROM JERUSALEM TAXI RANK, LOAD, PROCEED TO BOOM STREET, PROCEED AND TURN LEFT INTO DR SALVAGE STREET, PROCEED AND TURN LEFT INTO VOORTREKKER ROAD, PROCEED TURN RIGHT INTO FREDERIKA STREET, PROCEED AND STURN RIGHT INTO FRATES STREET, PROCED AND TURN LEFT INTO MICHAEL BRIK, PROCEED TO STORMVOEL ROAD, PROCEED AND TURN RIGHT INTO MASAKHANE ROAD, PROCEED AND TURN RIGHT INTO ZASM STREET, TURN RIGHT INTO MASAKHANE STREET, PROCEED AND ENTER DENNEBOOM TAXI RANK, OFFLOAD AND LOAD ALL THE WAY.

7.1.1.3 NELLMAPIUS MAIN TAXI RANK (Origin), PRETORIA BLOED STREET MAIN TAXI RANK (Destination) -GPTSHMATA1907A1(1000PN10010L00052073)FROM NELLMIPIUS TAXI RANK, LOAD, PROCEED ALWYN STREET, TURN RIGHT INTO OLD PRETORIA ROAD, PROCEED TRURN RIGHT INTO SILVERTON OAKLAND ROAD, PROCEED TO STORMVOEL ROAD, PROCEED TO MICHAEL BRINK ROAD, PROCEED AND TURN LEFT INTO H.F. VERWOED DRIVE, PROCEED AND TURN RIGHT INTO DOCTOR SAVAGE ROAD, PROCEDD TO BLOED STREET RANK OFFLOAD AND LOAD ALL THE WAY.

RETURN ROUTE:

FROM BLOED STREET TAXI RANK, TURN RIGHT INTO BOOM STREET, PROCEED TO DR SALVAGE ROAD, TURN LEFT INOT VOORTREKKER ROAD, PROCEED TURN RIGHT INTO FREDERIKA STREET, PROCEED AND TURN RIGHT INTO FRATES DRIVE, TURN LEFT INTO MICHAEL BRINK STREET, PROCEED TO STORMVOEL ROAD, PROCEED AND TURN RIGHT INTO SILVERTON AUCKLAND ROAD, PROCEED AND TURN RIGHT INTO PRETORIA ROAD, PROCEED AND TURN LEFT INTO ALWYN ROAD, PROCEED AND ENTER NELLMAPIUS TAXI RANK, OFFLOAD AND LOAD ALL THE WAY.

7.1.1.3 NELLMAPIUS MAIN TAXI RANK (Origin), PRETORIA BLOED STREET MAIN TAXI RANK (Destination) -GPTSHMATA1907(1000PN1001OL00052072)FROM NELLMIPIUS TAXI RANK, LOAD, PROCEED INTO ALWYN STREET, TURN RIGHT INTO OLD PRETORIA ROAD, PROCEED AND TURN LEFT INTO WATERMEYER ROAD, PROCEED AND TURN RIGHT INTO N4 WEST, PROCEED TO PRETORIA STREET, PROCEED AND TURN RIGHT INTO BEATRICE STREET, PROCEEDAND TURN LEFT INTO DR SALVAGE ROAD, PROCEED TO BLOED STREET, OFFLOAD AND LOAD ALL THE WAY.

RETURN ROUTE:

FROM BLOED STREET, LOAD, TURN RIGHT INTO BOOM STREET, PROCEED AND TURN RIGHT INTO PRINSLOO STREET, PROCEED AND TURN RIGHT INOT PRINSLOO STREET, PROCEED AND TURN LEFT INTO WATERMEYER ROAD, PROCEED AND TURN RIGHT INTO PRETORIA ROAD, PROCEED AND TURN LEFT INTO ALWYN STREET, PROCEED AND ENTER NELLMAPIUS TAXI RANK, OFFLOAD AND LOAD ALL THE WAY.

7.1.1.3 NELLMAPIUS MAIN TAXI RANK (Origin), BOSMAN STATION TAXI RANK (Destination) -GPTSHMATA1906(1000PN10012J00052071)FROM NELLMAPIUS TAXI RANK, LOAD, PROCEED TO ALWYN STREET, TURN LEFT INTO LESEDI STREET, PROCEED TO OLD PRETORIA ROAD, TURN LEFT INTO SIMON VERMOTEN, PROCEED AND TURN RIGHT INTO N4, PROCEED TO PRETORIUS STREET, TURN LEFT INTO PAUL

KRUGER STREET, TURN RIGHT INTO SCHIDING STREET, PROCEED TO BOSMAN STATION, OFFLOAD,

RETURN BY TURNING RIGHT INTO JACOB MAREE STREET, TURN RIGHT INTO SCHOEMAN STREET, BACK INTO N4 EAST, PROCEED TURN LEFT INTO SIMON VERMOTEN, PROCEED AND TURN RIGHT INTO OLD PRETORIA ROAD, PROCEED AND ENTER NELLMAPIUS TAXI RANK, OFFLOAD AND LOAD ALL THE WAY.

7.1.1.3 DENNEBOOM/MAMELODI EAST TAXI RANK (Origin), WATERKLOOF VIA LYNWOOD ROAD (BROOKLYN SHOPPING CENTRE) (Destination) - GPTSHMATA1918(1001MY1205O400052098)FROM DENNEBOOM/MAMELODI EAST TAXI RANK LOAD, PROCEED INTO MASAKHANE ROAD, PROCEED AND JOIN WATLOO ROAD, PROCEED AND JOIN WATER MEYER ROAD DROP OFF AND LOAD, PROCEED AND JOIN LYNBURG STREET DROP OFF AND LOAD, PROCEED AND TURN LEFT INTO GLENWOOD ROAD DROP OFF AND LOAD, TURN RIGHT INTO LYNWOOD ROAD DROP OFF AND LOAD, PROCEED STRAIGHT AND TURN LEFT INTO DUNCAN ROAD DROP OFF AND LOAD, TURN LEFT INTO CROWN STREET DROP OFF AND LOAD, PROCEED AND TURN RIGHT INTO BROOKLYN SHOPPING CENTRE DROP OFF AND LOAD.

RETURN BACK THE SAME ROUTE, DROP OFF AND LOAD.

7.1.1.3 DENNEBOOM/MAMELODI EAST TAXI RANK (Origin), ERASMUS KLOOF TAXI RANK (Destination) -GPTSHMATA1919(1001MY10011Q00052099)FROM DENNEBOOM/MAMELODI EAST TAXI RANK LOAD, PROCEED INTO MASAKHANE ROAD, TURN LEFT INTO SIMON VER MOOTEN ROAD DROP OFF AND LOAD, PROCEED STRAIGHT AND TURN LEFT INTO LYNWOOD ROAD DROP OFF AND LOAD, TURN RIGHT INTO HANS STRYDOM ROAD DROP OFF AND LOAD, PROCEED AND TURN LEFT INTO DELFY STREET DROP OFF AND LOAD, PROCEED AND TURN RIGHT INTO RUBEN STEIN ROAD DROP OFF AND LOAD, PROCEED STRAIGHT INTO ERASMUS KLOOF TAXI RANK DROP OFF AND LOAD.

RETURN BACK THE SAME ROUTE, AND DROPPING OFF AND LOAD.

7.1.1.3 NELLMAPIUS TAXI RANK (Origin), MARABASTAD\JERUSELEM TAXI RANK (Destination) -GPTSHMATA1904(1000PO1001IF00052069)FROM NELLMAPIUS TOWNSHIP MAIN TAXI RANK, LOAD, PROCEED TO ALWYN STREET, TURN RIGHT INTO OLD PRETORIA STREET,TURN RIGHT INTO HANS STRYDOM, TURN RIGHT INTO N4 WEST, PROCEED TO PRETORIUS STREET, PROCEED AND TURN RIGHT INTO BOSMAN STREET,PROCEED TURN LEFT INTO BLOEDSTREET, PROCEED TURN RIGHT INTO JERUSALEM STREET, PROCEED AND ENTER JERUSALEM TAXI RANK, OFFLOAD AND LOAD.

RETURN ROUTE:

FROM JERUSALEM TAXI RANK, LOAD, PROCEED TO BOOM STREET, PROCEED AND TURN RIGHTY INTO ANDRIES STREET, PROCEED AND TUR NLEFT INTO SCHOEMAN STREET, PROCEED TO N2 EAST, PROCEED, TURN HANS STRYDOM STREET, PROCEED AND TURN LEFT INTO OLD PRETORIA ROAD, PROCEED AND TURN ALWYN STREET, PROCEED AND ENTER NELLMAPIUS TOWN, OFFLAOD AND LOAD ALL THE WAY.

7.1.1.3 DENNEBOOM/MAMELODI EAST TAXI RANK (Origin), SILVERLAKE TEMORARY ALLOCATED TAXI RANK (Destination) - GPTSHMATA1920(1001MY1000MM00052112)FROM DENNEBOOM/MAMELODI EAST TAXI RANK LOAD, PROCEED AND JOIN MASAKHANE ROAD, PROCEED AND JOIN SIMON VER MOOTEN ROAD DROP OFF AND LOAD, PROCEED AND TURN LEFT INTO LYNWOOD ROAD DROP OFF AND LOAD, PROCEED AND PASS HANSDRIJDOM ROAD, PROCEED STRAIGHT INTO SILVERLAKE TEMPORARY ALLOCATED TAXI RANK DROP OFF AND LOAD.

RETURN

FROM SILVERLAKE TEMPORARY ALLOCATED TAXI RANK LOAD, PROCEED AND JOIN LYNWOOD ROAD, PROCEED STRAIGHT AND TURN RIGHT INTO SIMON VER MOOTEN ROAD DROP OFF AND LOAD, PROCEED AND JOIN ZASAM STREET DROP OFF AND LOAD, PROCEED AND TURN RIGHT INTO MASAKHANE ROAD, PROCEED INTO DENNEBOOM/MAMELODI EAST TAXI RANK.

7.1.1.3 DENNEBOOM/MAMELODI EAST TAXI RANK (Origin), MARABASTAD VIA GEZINA/SOUTPAN/CHAMBELIN (Destination) - GPTSHMATA1903A1(1001MY1001IF00052044)FROM DENNEBOOM TAXI RANK, LOAD, TURN LEFT INTO TSAMAYA ROAD, PROCEED TO STORMVOEL, PROCEED AND TURN LEFT INTO SOUTPAN ROAD, PROCEED TO BLOED STREET, OFFLOAD ONLY, TURN RIGHT INTO JERUSALEM STREET, PROCEED AND ENTER JERUSALEM TAXI RANK, OFFLOAD AND LOAD ALL THE WAY.

RETURN ROUTE:

FROM JERUSALEM TAXI RANK, LOAD, TURN RIGHT INTO BOOM STREET, PROCEED TO DR SALVAGE, PROCEED TO SOUTPAN ROAD, PROCEED AND TURN LEFT INTO SOUTPAN, PROCEED INTO MICHAEL BRINK, PROCEED TO STORMVOEL, PROCEED TO MASAKHANE ROAD, PROCEED AND TURN RIGHT INTO ZASM STREET, TURN RIGHT INTO MASAKHANE STREET, PROCEED AND ENTER DENNEBOOM TAXI RANK, OFFLOAD AND LOAD ALL THE WAY.

7.1.1.3 DENNEBOOM/MAMELODI MAIN TAXI RANK (Origin), CENTURION TAXI RANK (Destination) -

GPTSH(MATA)1935(1001P91001KT00170561)ALTERNATIVE: From N1 turn left into Rigel Avenue, turn right into Rigel Avenue proceed straight and turn left into Nepture street proceed and turn left into Orion street and turn right into Muskejaad street proceed turn right into Cliff street proceed into Skilpal street proceed and turn left into Elephant street proceed and turn left into Cliff street.

Proceed and off rand into Delmas Road turn right into Hans strydom proceed and join M10 Sunderland Ridge turn left into Kruger Avenue turn right into Hofmeyer turn left into Botha Avenue proceed and turn right into M19 Cantonment Road.

Proceed and join Rabie proceed and turn left into Jean Avenue proceed and turn right into Hendrick Verwoed Avenue. Proceed and turn left into Embarkment road proceed and turn right into Gordon Hood and turn left into Heuwel Avenue proceed and turn right into Mike Crawford street proceed into Centurion taxi rank. RETURN ROUTE FROM CENTURION TO MAMELODI

Nellmapius to John Voster.

From Centurion main taxi rank proceed and turn right into South street proceed and turn right into Heuwel street proceed and turn left into John Voster proceed and turn left into Nellmapius road proceed straight pass R21 proceed and turn left into Delmas Road proceed and turn right into N1 north proceed and join N4 proceed and turn left into Water Meyer proceed and join Watloo Road proceed and turn right into Tsamaya Road, proceed and turn right into Denneboom main taxi rank.

7.1.1.3 DENNEBOOM STATION MAIN TAXI RANK (Origin), DENNILTON MAIN TAXI RANK* (Destination) -GPSTH(MATA)1933 (1001MY10020G00170533)FROM DENNEBOOM/ MAMELODI EAST TAXI RANK LOAD, TURN RIGHT INTO TSAMAYA ROAD, PROCEED AND TURN LEFT INTO BAVIAAN ROAD, PROCEED STRAIGHT AND JOIN MOLOTO, PROCEED AND PASS MOLOTO VILLAGE, PROCEED AND TURN LEFT INTO KWAMHLANGA TAXI RANK, OFF LOAD AND RETURN BACK TO MOLOTO ROAD, PROCEED AND TURN RIGHT INTO DENNILTON ROAD, PROCEED AND OFFF LOAD AT MOTHETSI SHOPPING CENTER, PHILADELPHIA HOSPITAL, TURN RIGHT INTO VERINA ROAD, TURN LEFT INTO DENNILTON TAXI RANK, OFFLOAD AND LOAD.

RETURN BACK SAME ROUTE TO DENNEBOOM /MAMELODI EAST TAXI RANK.

- 7.1.1.4 MAMELODI EAST TEMPORARY ALLOCATED TAXI RANK (Origin), ROSSLYN MAIN TAXI RANK (Destination) -GPTSH(MATA)1931A1(10024D1001Q600170903)From Mamelodi East informal Taxi Rank join Baviaan Road proceed and turn left into Zambezi/ cullinan Road proceed, drop and load at Baviaanspoort, kameeldrift, Zambezi Shopping mall, kolonade, Sinoville proceed and turn right into Lavender road, turn left into Onderstepoort, proceed and pass Akasia proceed and join Brits Road proceed and join Rosslyn road proceed and turn left into Rosslyn Shopping Centre proceed and turn left into Rosslyn Taxi Rank drop and load all the way.
- 7.1.1.4 DENNEBOOM/MAMELODI EAST TAXI RANK (Origin), MARABASTAD VIA GEZINA/SOUTPAN/CHAMBELIN (Destination) - GPTSHMATA1903A4(1001MY1001IF00052052)FROM MAMELODI EAST TAXI RANK, LOAD, TURN LEFT INTO TSAMAYA ROAD, TURN RIGHT INTO CROSS ROAD, PROCEED INTO LEDWABA STREET, PROCEED INTO SIBANDA STREET, TURN RIGHT INTO TSAMAYA ROAD, PASS DENNEBOOM TAXI RANK, PROCEED TO STORMVEOL ROAD, TURN LEFT INTO SOUTPAN ROAD, PROCEED TO DR SALVAGE ROAD, PROCEED STRAIGHT INTO BLOED STREET, OFFLOAD AND LOAD, PROCEED AND TURN RIGHT INTO JERUSALEM STREET, PROCEED AND ENTER MARABASTAD MAIN TAXI RANK, OFFLOAD AND LOAD.

RETURN USING SAME ROUTE

7.1.1.4 DENNEBOOM/MAMELODI EAST TAXI RANK (Origin), MARABASTAD VIA GEZINA/SOUTPAN/CHAMBELIN (Destination) - GPTSHMATA1903A3(1001MY1001IF00052051)FROM MAMELODI EAST TAXI RANK, LOAD, TURN LEFT INTO TSAMAYA ROAD, TURN RIGHT INTO CROSS ROAD, PROCEED INTO LEDWABA STREET, PROCEED INTO SIBANDA STREET, TURN RIGHT INTO TSAMAYA ROAD, PASS DENNEBOOM TAXI RANK, PROCEED TO STORMVEOL ROAD, PROCEED TO MICHAEL BRINK STREET, TURN LEFT INTO D.F. MALAN, TURN RIGHT INTO H.F VERWOED DRIVE, PROCEED AND TURN RIGHT INTO DR SALVAGE ROAD, PROCEED TURN LEFT INTO BLOED STREET, PROCEED TURN RIGHT INTO JERUSALEM STREET, PROCEED AND ENTER JERUSALEM TAXI RANK, OFFLOAD AND LOAD ALL THE WAY.

RETURN ROUTE:

FROM JERUSALEM TAXI RANK, LOAD, PROCEED TO BOOM STREET, PROCEED AND TURN LEFT INTO DR SALVAGE STREET, PROCEED AND TURN LEFT INTO VOORTREKKER ROAD, PROCEED TURN RIGHT INTO FREDERIKA STREET, PROCEED AND TURN RIGHT INTO FRATES STREET, PROCEED AND TURN LEFT INTO MICHAEL BRINK, PROCEED TO STORMVOEL ROAD, PROCEED AND TURN RIGHT INTO MASAKHANE ROAD, PROCEED INTO TSAMAYA ROAD, TURN LEFT INTO SIBANDA STREET, TURN RIGHT INTO LEDWABA STREET, PROCEED INTO CROSS ROAD, PROCEED AND TURN LEFT INTO TSAMAYA ROAD, PROCEED AND ENTER MAMELODI EAST TAXI RANK, OFFLOAD AND ALL THE WAY.

7.1.1.4 DENNEBOOM STATION MAIN TAXI RANK (Origin), Gapamadi (Greater Groblersdal Rural) (Destination) -

GPSTH(MATA)1934 (1001MY52096L10170534)DENNEBOOM /MAMELODI EAST TAXI RANK. GA-GAPANE MAIN TAXI RANK FROM DENNEBOOM/MAMELODI EAST TAXI RANK, LOAD, TURN LEFT INTO TSAMAYA ROAD, PROCEED STRAIGHT AND JOIN STORMVOEL ROAD, TURN RIGHT INTO N1 NORTH, OFFRAMP INTO TZANEEN ROAD, PROCEED AND PASS PIETERSBURG, TURN RIGHT INTO SOLOMON DALE ROAD, PROCEED AND PASS MOEKETSI RAILWAY STATION, JOIN DUIWELKLOOF ROAD, TURN LEFT INTO MODJADJI DRIVE, TURN LEFT INTO GA-KGAPANE MAIN TAXI RANK. OFF-LOAD AND LOAD. RETURN BACK SAME ROUTE TO DENNEBOOM /MAMELODI EAST TAXI RANK.

7.1.1.4 DENNEBOOM/MAMELODI EAST TAXI RANK (Origin), SOSHANGUVE (SOSHANGUVE) (Destination) -GPTSH(MATA)1936A(1001QA1000MW00170899)From Denneboom Taxi Rank in Mamelodi via Stormvoel Road into N1 High way join to Bakwena Platinum Road- join Mabopane High Way (R80) – join Commissioner Street- proceed and turn right into Buitekant Street – proceed and turn left into Rietgat Taxi Rank and back to Mamelodi using the same route off loading only.

From Rietgat Taxi rank in Soshanguve- turn right into Buitekant Street- proceed into Commissioner Street – join Mabopane High Way (R80) join Bakwena Platinum Road join N1 High Way into Stormvoel Road turn right into Denneboom Taxi rank off loading only and return back to Soshanguve using the same route. ALTERNATIVE ROUTE

From Denneboom Taxi Rank in Mamelodi turn left into Stormvoel road, proceed with Stormvoel road, turn right into N1 Pietersburg High Way proceed and turn left into Walmanstal R163 road proceed and turn right into Hammanskraal R101 road, turn right into Rooival R101 road proceed and turn right into Soutpans M35 road, proceed and turn left into Soshanguve road and turn right into Commissioner road proceed and turn right into Buitekant Street proceed and turn left into Rietgat Taxi Rank in Soshanguve and return using the same route(back to denneboom taxi rank) in Mamelodi.

7.1.1.4 DENNEBOOM\MAMELODI MAIN TAXI RANK (Origin), DE LA REY (Lyttleton Manor) (Destination) -

GPTSH(MATA)1938(1001P91372YD00170574)ALTERNATIVE

From Denneboom – Simon Ver Mooten turn left proceed – drop and load on corner Hans Strydom (M10) and R104 (Bronkhorstpruit) proceed straight drop and load into Mooiplaas A.H. proceed into Pienaarspoort A.H. area drop and load proceed and turn right on R515 (R25) Kempton park.

Proceed into Bapsfontein A.H. Road. Proceed drop & load in Donkerhoek A.H. area proceed drop/load in Boschkop A.H. area proceed drop/load in Kanana informal settlement area.

Proceed and turn left into R25 drop/load on Rietfontein A.H. area proceed drop/load in Dorstfontein A.H. area proceed drop/load in Vaalbank A.H. area. Proceed and turn left into Dela Ray street proceed turn right into Lamhan street informal taxi rank.

Return the same route drop off and load all the way.

RETURN ROUTE

From Onbekend informal taxi rank proceed straight on R25 Bronkhorstpruit Road proceed and pass corner M6 and R25 informal taxi rank proceed on R25 north and turn left into R515 (R25) proceed and turn left into R104 proceed and turn right into Hans Strydom proceed into Mamelodi East taxi rank drop off and load all the way.

7.1.1.4 Silverton (Old Pretoria Rd) (Origin), Silverton (Old Pretoria Rd) (Destination) -

GPTSH(MATA)1937(1000PH1000PH00170570)FROM SILVERTON RAILWAY STATION TO AROUND SILVERTON AREA

From Silverton station on Moreleta street towards west proceed straight turn left into Cresswell street proceed turn right into Pretoria Road proceed straight turn left into Cussonia street proceed straight turn left into Onida street proceed join Fakkel street proceed straight turn left into Moreleta street to Silverton station load and off load. Drop off and load all the way.

B. From Silverton station on Moreleta street toward west into Dykor street proceed straight turn left into Pretoria street proceed and turn right into Fakkel street proceed and turn left into President street proceed straight turn left into Van wyk street proceed straight turn left into Jansmyn street proceed and turn right into Fountain street proceed turn left into Moreleta street. Proceed up to Silverton station informal taxi rank, drop off and load all the way.

7.1.1.4 Silverton (Old Pretoria Rd) (Origin), EASTLYN PLAZA MAIN TAXI RANK (Destination) -

GPTSH(MATA)1936(1000PH1001TZ00170565)From Silverton station on Moreleta street proceed straight towards west turn right into Dykor street proceed straight, turn left into Stormvoel street proceed straight turn right into Malgas road and turn left into East Lynn taxi rank. Drop off and load all the way.

B. From Silverton station on Moreleta street towards west proceed straight turn right into Cresswell street proceed turn left into koedoespoort street proceed straight into Baviaanspoort road and turn left into Malgas street and turn left into East Lynn taxi tank. Drop off and load all the way.

7.1.1.4 DENNEBOOM STATION MAIN TAXI RANK (Origin), NELLMAPIUS\EXT1,2,3,4 (Destination) -GPTSHMATA1916(1001MY1001PO00052312)FROM DENNEBOOM STATION MAIN TAXI RANK .TURN LEFT INTO MASAKHANE ROAD,JOIN SIMON VERMOOTEN ROAD,DROP OFF AND LOAD,TURN LEFT INTO PRETORIA ROAD,TURN LEFT INTO LOV DRIVE AVENUE INTO NELLMAPIUS. DROP OFF AND LOAD.

RETURN BACK THE SAME ROUTES.

7.1.1.4 DENNEBOOM/MAMELODI EAST TAXI RANK (Origin), Cullinan (Oak Ave & R513) (Destination) -GPTSH(MATA)1930(1001QA1000Q210120460)FROM DENNEBOOM/ MAMELODI EAST TAXI RANK LOAD, TURN RIGHT INTO TSAMAYA ROAD, PROCEED AND TURN LEFT INTO BAVIAAN ROAD, PROCEED AND RIGHT INTO CULLINAN ROAD, PROCEED STRAIGHT INTO CULLINAN SHOPPING CENTRE DROP OFF AND LOAD, AND RETURN BACK SAME ROUTE TO DENNEBOOM /MAMELODI EAST TAXI RANK.

1

- 1) AOGPGP0114818 2) JS MAHLANGU 7907205538084 3
- 450 DF MALAN BOOM STREET, TSHWANE, PRETORIA, 0142 PADNATO LOCAL TAXI ASSOCIATION
 1 x 15 (Seating)

Gazette Number: GPGTSHW 651 (15 Apr 2014)

- 4) LGPGP0112003 Transfer of OL
- 6)
- 7.1.) Proposed List of Routes
- 7.1.1.) Minibus taxi-type service
- 7.1.1.1. MARABASTAD MAIN TAXI RANK (Origin), DIE BEINES TEMPORARY ALLOCATED RANK (Destination) -GPTSH(PLTA)2401(1001IF1001UH00055103)FROM MARABASTAD TAXI RANK,LOAD, PROCEED AND TURN RIGHT INTO BLOED STREET, TURN RIGHT INTO DF MALAN ROAD, TURN LEFT INTO VAN DER HOF STREET, TURN RIGHT INTO BANADES STREET, DROP OFF AND LOAD, TURN RIGHT INTO VAN DER HOF ROAD, TURN RIGHT INTO HENDRECKS STREET, PROCEED TO SAREL STREET, PROCEED STRAIGHT TO BEVERLY STREET, OFLOAD AND LOAD, PROCEED AND TURN RIGHT INTO ALFRED BOEYES AND HALTMANN AVENUE, PROCEED AND TURN RIGHT INTO KENNETH STREET, PROCEED STRAIGHT INTO RIETFONTEIN ROAD,OFFLOAD AND LAOD, TURN LEFT INTO SWARTSPRUIT STREET, OFFLOAD AND LOAD, PROCEED TO VAN DER HOFF ROAD, PROCEED AND TURN RIGHT INTO DE BEINES, OFFLOAD AND LOAD.

RETURN BACK TO MARABASTAD MAIN TAXI RANK WITH THE SAME ROUTE.

- 7.1.1.2. PRETORIA BLOED STREET RETAIL PARK MAIN TAXI RANK (Origin), DIE BEINES TEMPORARY ALLOCATED RANK (Destination) - GPTSH(PLTA)2402(1001MX1001UH00055104)FROM PRETORIA BLOED MAIN TAXI RANK, TURN RIGHT INTO POTGITER STREET, DROP OFF AND LOAD, JOIN MOGUL STREET, TURN LEFT INTO JERUSALEM STREET, TURN RIGHT INTO BLOED STREET, PROCEED STRAIGHT INTO DF MALAN ROAD, TURN LEFT INTO STAATSARTILLIERE STREET, TURN RIGHT INTO TECHNIKON STREET, DROP OFF AND LOAD, TURN LEFT INTO STYTZE WIERDER STREET, TURN RIGHT INTO MOKEL STREET, JOIN JAN HEUIKELMANN ROAD, DROP OFF AND LOAD, TURN RIGHT INTO BREMER STREET,TURN LEFT INTO VANDERHOFF STREET,TURN RIGHT INTO HORSNEK ROAD,TURN LEFT INTO RIEDFONTEIN ROAD,TURN LEFT INTO SWARTSPRIUT ROAD,TURN LEFT INTO VANDERHOFF ROAD,ENTER DIE BEINES TEMPORARY ALLOCATED RANK ,DROP OFF AND LOAD, RETURN BACK USING THE SAME ROUTE.
- 7.1.1.3. PRETORIA BLOED STREET RETAIL PARK MAIN TAXI RANK (Origin), PRETORIA STATION MAIN TAXI RANK (Destination) - GPTSH(PLTA)2403(1001MX1001RO00055105)FROM PRETORIA BLOED MAIN TAXI RANK, TURN LEFT INTO ANDRIES STREET, TURN RIGHT INTO SCHEIDEN STREET, DROP OFF, TURN RIGHT INTO BOSMAN STREET, PROCEED AND ENTER PRETORIA STATION MAIN TAXI RANK, DROP OFF ONLY,

RETURN

FROM PRETORIA STATION MAIN TAXI RANK, PROCEED INTO BOSMAN STREETJOIN BOOM STREET, TURN RIGHT INTO BLOED STREET AND ENTER BLOED STREET, RETURN BACK TO THE PRETORIA BLOED RETAIL PARK MAIN TAXI RANK.

Association

5) 1 x 13 (Seating)

3) 1718 FLAMINGO BLDG, EERSTE FABRIEK,

Gazette Number: GPGTSHW 652 (29 Apr 2014)

TSHWANE, 0122 Mamelodi Local Long Distance Taxi

29 APRIL 2014 GPGTSHW 652

- 1) AOGPGP0114842 2) FV MASOMBUKA 8111195370082
- 4) LGPGP0134196 Transfer of OL6)
- 0)
- 7.1.) Proposed List of Routes
- 7.1.1.) Minibus taxi-type service
- 7.1.1.1. DENNEBOOM STATION MAIN TAXI RANK (Origin), MAMELODI DENNEBOOM TAXI RANK (Destination) -GPTSH(MALLDTA)2005(1001MY1001KB00056751)FROM DENNEBOOM TAXI RANK TURN RIGHT INTO TSAMAYA ROAD, PROCEED AND TURN RIGHT INTO SHILOVANE STREET, PROCEED AND TURN LEFT INTO HANS STRYDOM STREET, PROCEED AND TURN RIGHT INTO HECTOR PETERSON, PROCEED AND PASS PHASE 5 SECTION, PROCEED TO SECTION 11, OFFLOAD AND LOAD, PROCEED TO SECTION EXTENTION 22, OFFLOAD AND LOAD AFTER TRAFFIC CIRCLE MAKE A U-TURN INTO HECTOR PETERSON AND RETURN USING THE SAME ROUTE.
- 7.1.1.2. DENNEBOOM STATION MAIN TAXI RANK (Origin), MAMELODI DENNEBOOM TAXI RANK (Destination) -GPTSH(MALLDTA)2004(1001MY1001KB00056750)FROM DENNEBOOM TAXI RANK, LOAD AND TURN RIGHT INTO TSAMAYA ROAD, OFFLOAD AND LOAD, PROCEED TO MAHUBE VALLEY, TURN RIGHT INTO BOKAMOSO ROAD, OFFLOAD AND LOAD, PROCEED AND TURN RIGHT INTO HECTOR PETERSON STREET, OFFLOAD AND LOAD, PROCEED AND TURN LEFT INTO TSAMAYA ROAD, OFFLOADN AND LOAD ALONG THE WAY, AND TURN LEFT INTO DENNEBOOM TAXI RANK, OFFLOAD AND LOAD.

RETURN USING SAME ROUTE

7.1.1.3. DENNEBOOM STATION MAIN TAXI RANK (Origin), MAMELODI DENNEBOOM TAXI RANK (Destination) -GPTSH(MALLDTA)2003(1001MY1001KB00056749)FROM DENNEBOOM TAXI RANK LOAD AND PROCEED AND TURN RIGHT INTO TSAMAYA, PROCEED AND TURN RIGHT INTO BUFFERZONE SECTION, OFFLOAD AND LOAD, PROCEED TO IKAGENG SECTION, OFFLOAD AND LOAD, PROCEED TO EXTENTION 6, OFFLOAD AND LOAD ALL THE WAY, PROCEED TO EXTENTION 5, OFFLOAD AND LOAD.

RETURN ROUTE, FROM EXTENTION 5 TO DENNEBOOOM, FROM EXTENTION FIVE LOAD, RETURN USING THE SAME ROUTE, LOADING AND OFFLOADNG ALL THE WAY.

7.1.1.4. DENNEBOOM STATION MAIN TAXI RANK (Origin), Pretorius & Van Der Waldt (Pretorius & Van Der Waldt) (Destination) - GPTSH(MALLDTA)2002(1001MY1000L800056748)FROM DENNEBOOM STATION MAIN TAXI RANK, LOAD, TURN LEFT INTO MASAKHANE ROAD, PROCEED STRAIGHT INTO WATLOO ROAD, TURN RIGHT INTO PRETORIA STREET, PROCEED TO SILVERTON, OFFLOAD AND LOAD, PROCEED STRAIGHT INTO CHURCH STREET, OFFLOAD AND LOAD, PROCEED AND TURN RIGHT INTO VAN DER WALT STREET, OFFLOAD AND LOAD.

RETURN ROUTE:

FROM PRETORIA VAN DER WALT STREET INFORMAL TAXI, LOAD, TURN RIGHT INTO BOOM STREET, TURN RIGHT INTO PRINSLOO STREET, PROCEED AND TURN LEFT INTO CHURCH STREET,... PROCEED USING THE SAME ROUTE BACK TO DENNEBOOM STATION MAIN TAXI RANK.

7.1.1.5. DENNEBOOM STATION MAIN TAXI RANK (Origin), BELLE OMBRE MAIN TAXI RANK (Destination) -GPTSH(MALLDTA)2001.A1(1001MY1001R900056746)FROM DENNEBOOM STATION MAIN TAXI RANK, LOAD, TURN LEFT INTO TSAMAYA ROAD, PROCEED INTO STORMVOEL ROAD, PROCEED TO WATLOO STATION, OFFLOAD AND LOAD, PROCEED TO EERSTERUS STATION, OFFLOAD AND LOAD, PROCEED TO EASTLY SHOPPING CENTER, OFFLOAD AND LOAD, PROCEED AND TURN LEFT INTO C.R SWART AVENUE, PROCEED INTO MICHEAL BRINK STREET, PROCEED TO VILLERIA, DROP OFF AN DLOAD, PROCEED TO GEZINA, DROP OFF AND LOAD, PROCEED AND TURN LEFT INTO HF VERWOERD 9TH AVENUE, DROP OFF AND LOAD, TURN RIGHT INTO DOCTOR SAVAGE ROAD, PROCEED TO HF VERWOERD HOSPITAL, DROP OFF AND LOAD, PROCEED AND TURN RIGHT INTO BLOED STREET, PROCEED TO PRINSLOO TAXI RANK, OFFLOA, PROCEED AND TURN RIGHT INTO JERUSALEM STREET, PROCEED AND TURN RIGHT INTO BOOM STREET, OFFLOAD, PROCEED TO MARABASTAD/BELLE OMBRE MAIN TAXI RANK, OFFLOAD AND LOAD,

RETURN ROUTE:

FROM MARABASTAD/BELLE OMBRE MAIN TAXI RANK, LOAD, TURN LEFT INTO BOOM STREET, TURN LEFT INTO VOORTEKKER ROAD, PROCEED AND TURN RIGHT INTO FREDERIKA STREET, OFFLOAD AND LOAD, TURN RIGHT INTO FRATES STRET, PROCEED AND TURN LEFT INTO MICHAEL BRINK STREET, OFFLOAD AND LOAD,...CONTINUE USING SAME ROUTE AS TAKEN WHEN COMING TO BELLE OMBRE, ALL THE WAY BACK TO DENNEBOOM STATIO MAIN TAXI RANK.

7.1.1.6. DENNEBOOM STATION MAIN TAXI RANK (Origin), BELLE OMBRE MAIN TAXI RANK (Destination) -GPTSH(MALLDTA)2001(1001MY1001R900056743)FROM DENNEBOOM STATION MAIN TAXI RANK, LOAD, TURN LEFT INTO TSAMAYA ROAD, PROCEED INTO STORMVOEL ROAD, PROCEED TO WATLOO STATION, OFFLOAD AND LOAD, PROCEED TO EERSTERUS STATION, OFFLOAD AND LOAD, PROCEED TO EASTLY SHOPPING CENTER, OFFLOAD AND LOAD, PROCEED AND TURN LEFT INTO C.R SWART AVENUE, PROCEED TO KILNER PARK SHOPPING CENTER, OFFLOAD AND LOAD, PROCEED AND TURN RIGHT INTO SOUTPANSBERG ROAD, OFFLOAD AND LOAD, PROCEED TO QUEENSWOOD SHOPPING CENTER, OFFLOAD AND LOAD, PROCEED TO RIETEN DALE OLD AGE HOSPITAL, OFFLOAD AND LOAD, PROCEED STRAIGHT INTO DOCTOR SAVAGE ROAD, TURN RIGHT INTO BLOED STREET, OFFLOAD AND LOAD, PROCEED TO BLOED STREET TAXI RANK, OFFLOAD, PROCEED AND TURN RIGHT INTO JERUSALEM STREET, OFFLOAD, TURN RIGHT INTO BOOM STREET, OFFLOAD, PROCEED TO MARABASTAD/BELLE OMBRE MAIN TAXI RANK, OFFLOAD AND LOAD, RETURN BACK USING THE SAME ROUTE.

- 1) AOGPGP0114836 2) TS KODI 8108095604081
- 4) LGPGP0132482 Transfer of OL

- 3) 57 DEPKUI STREET, ONVERWATCH, PRETORIA, 0557 Mamelodi Local Long Distance Taxi Association
 5) 1 x 13 (Seating)
- Gazette Number: GPGTSHW 652 (29 Apr 2014)

- 6)
- 7.1.) Proposed List of Routes
- 7.1.1.) Minibus taxi-type service
- 7.1.1.1. DENNEBOOM STATION MAIN TAXI RANK (Origin), BELLE OMBRE MAIN TAXI RANK (Destination) -GPTSH(MALLDTA)2001(1001MY1001R900056743)FROM DENNEBOOM STATION MAIN TAXI RANK, LOAD, TURN LEFT INTO TSAMAYA ROAD, PROCEED INTO STORMVOEL ROAD, PROCEED TO WATLOO STATION, OFFLOAD AND LOAD, PROCEED TO EERSTERUS STATION, OFFLOAD AND LOAD, PROCEED TO EASTLY SHOPPING CENTER, OFFLOAD AND LOAD, PROCEED AND TURN LEFT INTO C.R SWART AVENUE, PROCEED TO KILNER PARK SHOPPING CENTER, OFFLOAD AND LOAD, PROCEED AND TURN RIGHT INTO SOUTPANSBERG ROAD, OFFLOAD AND LOAD, PROCEED TO QUEENSWOOD SHOPPING CENTER, OFFLOAD AND LOAD, PROCEED TO RIETEN DALE OLD AGE HOSPITAL, OFFLOAD AND LOAD, PROCEED STRAIGHT INTO DOCTOR SAVAGE ROAD, TURN RIGHT INTO BLOED STREET, PROCEED TO BLOED STREET TAXI RANK, OFFLOAD, PROCEED AND TURN RIGHT INTO JERUSALEM STREET, OFFLOAD, TURN RIGHT INTO BOOM STREET, OFFLOAD, PROCEED TO MARABASTAD/BELLE OMBRE MAIN TAXI RANK, OFFLOAD AND LOAD, RETURN BACK USING THE SAME ROUTE.
- 7.1.1.2. DENNEBOOM STATION MAIN TAXI RANK (Origin), BELLE OMBRE MAIN TAXI RANK (Destination) -GPTSH(MALLDTA)2001.A1(1001MY1001R900056746)FROM DENNEBOOM STATION MAIN TAXI RANK, LOAD, TURN LEFT INTO TSAMAYA ROAD, PROCEED INTO STORMVOEL ROAD, PROCEED TO WATLOO STATION, OFFLOAD AND LOAD, PROCEED TO EERSTERUS STATION, OFFLOAD AND LOAD, PROCEED TO EASTLY SHOPPING CENTER, OFFLOAD AND LOAD, PROCEED AND TURN LEFT INTO C.R. SWART AVENUE, PROCEED INTO MICHEAL BRINK STREET, PROCEED TO VILLERIA, DROP OFF AN DLOAD, PROCEED TO GEZINA, DROP OFF AND LOAD, PROCEED AND TURN LEFT INTO HF VERWOERD 9TH AVENUE, DROP OFF AND LOAD, TURN RIGHT INTO DOCTOR SAVAGE ROAD, PROCEED TO HF VERWOERD HOSPITAL, DROP OFF AND LOAD, PROCEED AND TURN RIGHT INTO BLOED STREET, PROCEED TO PRINSLOO TAXI RANK, OFFLOA, PROCEED AND TURN RIGHT INTO JERUSALEM STREET, PROCEED AND TURN RIGHT INTO BOOM STREET, OFFLOAD, PROCEED TO MARABASTAD/BELLE OMBRE MAIN TAXI RANK, OFFLOAD AND LOAD,

RETURN ROUTE:

FROM MARABASTAD/BELLE OMBRE MAIN TAXI RANK, LOAD, TURN LEFT INTO BOOM STREET, TURN LEFT INTO VOORTEKKER ROAD, PROCEED AND TURN RIGHT INTO FREDERIKA STREET, OFFLOAD AND LOAD, TURN RIGHT INTO FRATES STRET, PROCEED AND TURN LEFT INTO MICHAEL BRINK STREET, OFFLOAD AND LOAD,...CONTINUE USING SAME ROUTE AS TAKEN WHEN COMING TO BELLE OMBRE, ALL THE WAY BACK TO DENNEBOOM STATIO MAIN TAXI RANK.

7.1.1.3. DENNEBOOM STATION MAIN TAXI RANK (Origin), Pretorius & Van Der Waldt (Pretorius & Van Der Waldt) (Destination) - GPTSH(MALLDTA)2002(1001MY1000L800056748)FROM DENNEBOOM STATION MAIN TAXI RANK, LOAD, TURN LEFT INTO MASAKHANE ROAD, PROCEED STRAIGHT INTO WATLOO ROAD, TURN RIGHT INTO PRETORIA STREET, PROCEED TO SILVERTON, OFFLOAD AND LOAD, PROCEED STRAIGHT INTO CHURCH STREET, OFFLOAD AND LOAD, PROCEED AND TURN RIGHT INTO VAN DER WALT STREET, OFFLOAD AND LOAD.

RETURN ROUTE:

FROM PRETORIA VAN DER WALT STREET INFORMAL TAXI, LOAD, TURN RIGHT INTO BOOM STREET, TURN RIGHT INTO PRINSLOO STREET, PROCEED AND TURN LEFT INTO CHURCH STREET,... PROCEED USING THE SAME ROUTE BACK TO DENNEBOOM STATION MAIN TAXI RANK.

7.1.1.4. DENNEBOOM STATION MAIN TAXI RANK (Origin), MAMELODI DENNEBOOM TAXI RANK (Destination) -GPTSH(MALLDTA)2003(1001MY1001KB00056749)FROM DENNEBOOM TAXI RANK LOAD AND PROCEED AND TURN RIGHT INTO TSAMAYA, PROCEED AND TURN RIGHT INTO BUFFERZONE SECTION, OFFLOAD AND LOAD, PROCEED TO IKAGENG SECTION, OFFLOAD AND LOAD, PROCEED TO EXTENTION 6, OFFLOAD AND LOAD ALL THE WAY, PROCEED TO EXTENTION 5, OFFLOAD AND LOAD.

RETURN ROUTE, FROM EXTENTION 5 TO DENNEBOOOM, FROM EXTENTION FIVE LOAD, RETURN USING THE SAME ROUTE, LOADING AND OFFLOADNG ALL THE WAY.

7.1.1.5. DENNEBOOM STATION MAIN TAXI RANK (Origin), MAMELODI DENNEBOOM TAXI RANK (Destination) -GPTSH(MALLDTA)2004(1001MY1001KB00056750)FROM DENNEBOOM TAXI RANK , LOAD AND TURN RIGHT INTO TSAMAYA ROAD , OFFLOAD AND LOAD , PROCEED TO MAHUBE VALLEY , TURN RIGHT INTO BOKAMOSO ROAD , OFFLOAD AND LOAD , PROCEED AND TURN RIGHT INTO HECTOR PETERSON STREET , OFFLOAD AND LOAD , PROCEED AND TURN LEFT INTO TSAMAYA ROAD , OFFLOADN AND LOAD ALONG THE WAY ,AND

TURN LEFT INTO DENNEBOOM TAXI RANK, OFFLOAD AND LOAD.

RETURN USING SAME ROUTE

7.1.1.6. DENNEBOOM STATION MAIN TAXI RANK (Origin), MAMELODI DENNEBOOM TAXI RANK (Destination) -GPTSH(MALLDTA)2005(1001MY1001KB00056751)FROM DENNEBOOM TAXI RANK TURN RIGHT INTO TSAMAYA ROAD, PROCEED AND TURN RIGHT INTO SHILOVANE STREET, PROCEED AND TURN LEFT INTO HANS STRYDOM STREET, PROCEED AND TURN RIGHT INTO HECTOR PETERSON, PROCEED AND PASS PHASE 5 SECTION, PROCEED TO SECTION 11, OFFLOAD AND LOAD, PROCEED TO SECTION EXTENTION 22, OFFLOAD AND LOAD AFTER TRAFFIC CIRCLE MAKE A U-TURN INTO HECTOR PETERSON AND RETURN USING THE SAME ROUTE.

Association

5) 1 x 15 (Seating)

3) UNIT 30 DRAGON FLY, COSMOSVIEW ESTATE, CENTURION, 0157 Mamelodi Local Long Distance Taxi

Gazette Number: GPGTSHW 652 (29 Apr 2014)

- 1) AOGPGP0114836 2) SV MAHLANGU 8112295615087 8
- 4) LGPGP0141154 Transfer of OL
- 6)
- 7.1.) Proposed List of Routes
- 7.1.1.) Minibus taxi-type service
- 7.1.1.1 DENNEBOOM STATION MAIN TAXI RANK (Origin), BELLE OMBRE MAIN TAXI RANK (Destination) -GPTSH(MALLDTA)2001(1001MY1001R900056743)FROM DENNEBOOM STATION MAIN TAXI RANK, LOAD, TURN LEFT INTO TSAMAYA ROAD, PROCEED INTO STORMVOEL ROAD, PROCEED TO WATLOO STATION, OFFLOAD AND LOAD, PROCEED TO EERSTERUS STATION, OFFLOAD AND LOAD, PROCEED TO EASTLY SHOPPING CENTER, OFFLOAD AND LOAD, PROCEED AND TURN LEFT INTO C.R SWART AVENUE, PROCEED TO KILNER PARK SHOPPING CENTER, OFFLOAD AND LOAD, PROCEED AND TURN RIGHT INTO SOUTPANSBERG ROAD, OFFLOAD AND LOAD, PROCEED TO QUEENSWOOD SHOPPING CENTER, OFFLOAD AND LOAD, PROCEED TO RIETEN DALE OLD AGE HOSPITAL, OFFLOAD AND LOAD, PROCEED STRAIGHT INTO DOCTOR SAVAGE ROAD, TURN RIGHT INTO BLOED STREET, PROCEED TO BLOED STREET TAXI RANK, OFFLOAD, PROCEED AND TURN RIGHT INTO JERUSALEM STREET, OFFLOAD, TURN RIGHT INTO BOOM STREET, OFFLOAD, PROCEED TO MARABASTAD/BELLE OMBRE MAIN TAXI RANK, OFFLOAD AND LOAD, RETURN BACK USING THE SAME ROUTE.
- 7.1.1.2. DENNEBOOM STATION MAIN TAXI RANK (Origin), BELLE OMBRE MAIN TAXI RANK (Destination) -GPTSH(MALLDTA)2001.A1(1001MY1001R900056746)FROM DENNEBOOM STATION MAIN TAXI RANK, LOAD, TURN LEFT INTO TSAMAYA ROAD, PROCEED INTO STORMVOEL ROAD, PROCEED TO WATLOO STATION, OFFLOAD AND LOAD, PROCEED TO EERSTERUS STATION, OFFLOAD AND LOAD, PROCEED TO EASTLY SHOPPING CENTER, OFFLOAD AND LOAD, PROCEED AND TURN LEFT INTO C.R SWART AVENUE, PROCEED INTO MICHEAL BRINK STREET, PROCEED TO VILLERIA, DROP OFF AN DLOAD, PROCEED TO GEZINA, DROP OFF AND LOAD, PROCEED AND TURN LEFT INTO HF VERWOERD 9TH AVENUE, DROP OFF AND LOAD, TURN RIGHT INTO DOCTOR SAVAGE ROAD, PROCEED TO HF VERWOERD HOSPITAL, DROP OFF AND LOAD, PROCEED AND TURN RIGHT INTO BLOED STREET, PROCEED TO PRINSLOO TAXI RANK, OFFLOA, PROCEED AND TURN RIGHT INTO JERUSALEM STREET, PROCEED AND TURN RIGHT INTO BOOM STREET, OFFLOAD, PROCEED TO MARABASTAD/BELLE OMBRE MAIN TAXI RANK, OFFLOAD AND LOAD,

RETURN ROUTE:

FROM MARABASTAD/BELLE OMBRE MAIN TAXI RANK, LOAD, TURN LEFT INTO BOOM STREET, TURN LEFT INTO VOORTEKKER ROAD, PROCEED AND TURN RIGHT INTO FREDERIKA STREET, OFFLOAD AND LOAD, TURN RIGHT INTO FRATES STRET, PROCEED AND TURN LEFT INTO MICHAEL BRINK STREET, OFFLOAD AND LOAD,... CONTINUE USING SAME ROUTE AS TAKEN WHEN COMING TO BELLE OMBRE, ALL THE WAY BACK TO DENNEBOOM STATIO MAIN TAXI RANK.

7.1.1.3. DENNEBOOM STATION MAIN TAXI RANK (Origin), Pretorius & Van Der Waldt (Pretorius & Van Der Waldt) (Destination) - GPTSH(MALLDTA)2002(1001MY1000L800056748)FROM DENNEBOOM STATION MAIN TAXI RANK, LOAD, TURN LEFT INTO MASAKHANE ROAD, PROCEED STRAIGHT INTO WATLOO ROAD, TURN RIGHT INTO PRETORIA STREET, PROCEED TO SILVERTON, OFFLOAD AND LOAD, PROCEED STRAIGHT INTO CHURCH STREET, OFFLOAD AND LOAD, PROCEED AND TURN RIGHT INTO VAN DER WALT STREET, OFFLOAD AND LOAD.

RETURN ROUTE: FROM PRETORIA VAN DER WALT STREET INFORMAL TAXI, LOAD, TURN RIGHT INTO BOOM STREET, TURN RIGHT INTO PRINSLOO STREET, PROCEED AND TURN LEFT INTO CHURCH STREET,...PROCEED USING THE SAME ROUTE BACK TO DENNEBOOM STATION MAIN TAXI RANK.

7.1.1.4. DENNEBOOM STATION MAIN TAXI RANK (Origin), MAMELODI DENNEBOOM TAXI RANK (Destination) -GPTSH(MALLDTA)2003(1001MY1001KB00056749)FROM DENNEBOOM TAXI RANK LOAD AND PROCEED AND TURN RIGHT INTO TSAMAYA, PROCEED AND TURN RIGHT INTO BUFFERZONE SECTION, OFFLOAD AND LOAD, PROCEED TO IKAGENG SECTION, OFFLOAD AND LOAD, PROCEED TO EXTENTION 6, OFFLOAD AND LOAD ALL THE WAY, PROCEED TO EXTENTION 5, OFFLOAD AND LOAD.

RETURN ROUTE, FROM EXTENTION 5 TO DENNEBOOOM, FROM EXTENTION FIVE LOAD, RETURN USING THE SAME ROUTE, LOADING AND OFFLOADNG ALL THE WAY.

7.1.1.5. DENNEBOOM STATION MAIN TAXI RANK (Origin), MAMELODI DENNEBOOM TAXI RANK (Destination) -GPTSH(MALLDTA)2004(1001MY1001KB00056750)FROM DENNEBOOM TAXI RANK , LOAD AND TURN RIGHT INTO TSAMAYA ROAD , OFFLOAD AND LOAD , PROCEED TO MAHUBE VALLEY , TURN RIGHT INTO BOKAMOSO ROAD , OFFLOAD AND LOAD , PROCEED AND TURN RIGHT INTO HECTOR PETERSON STREET , OFFLOAD AND

LOAD , PROCEED AND TURN LEFT INTO TSAMAYA ROAD , OFFLOADN AND LOAD ALONG THE WAY ,AND TURN LEFT INTO DENNEBOOM TAXI RANK , OFFLOAD AND LOAD.

RETURN USING SAME ROUTE

7.1.1.6. DENNEBOOM STATION MAIN TAXI RANK (Origin), MAMELODI DENNEBOOM TAXI RANK (Destination) -GPTSH(MALLDTA)2005(1001MY1001KB00056751)FROM DENNEBOOM TAXI RANK TURN RIGHT INTO TSAMAYA ROAD, PROCEED AND TURN RIGHT INTO SHILOVANE STREET, PROCEED AND TURN LEFT INTO HANS STRYDOM STREET, PROCEED AND TURN RIGHT INTO HECTOR PETERSON, PROCEED AND PASS PHASE 5 SECTION, PROCEED TO SECTION 11, OFFLOAD AND LOAD, PROCEED TO SECTION EXTENTION 22, OFFLOAD AND LOAD AFTER TRAFFIC CIRCLE MAKE A U-TURN INTO HECTOR PETERSON AND RETURN USING THE SAME ROUTE.

- 1) AOGPGP0114863 2) SP CHABALALA 8012257020088 7
- 3) 5009 MALEBO STR, NELLMAPIUS X2, PRETORIA, 0122 MAMELODI AMALGAMATED TAXI ASSOCIATION

Gazette Number: GPGTSHW 652 (29 Apr 2014)

- 4) LGPGP0160149 Transfer of OL
- 6)
- 7.1.) Proposed List of Routes
- 7.1.1.) Minibus taxi-type service
- 7.1.1.1. NELLMAPIUS MAIN TAXI RANK (Origin), BOSMAN STATION TAXI RANK (Destination) -GPTSHMATA1906(1000PN10012J00052071)FROM NELLMAPIUS TAXI RANK, LOAD, PROCEED TO ALWYN STREET, TURN LEFT INTO LESEDI STREET, PROCEED TO OLD PRETORIA ROAD, TURN LEFT INTO SIMON VERMOTEN, PROCEED AND TURN RIGHT INTO N4, PROCEED TO PRETORIUS STREET, TURN LEFT INTO PAUL KRUGER STREET,TURN RIGHT INTO SCHIDING STREET,PROCEED TO BOSMAN STATION, OFFLOAD,

RETURN BY TURNING RIGHT INTO JACOB MAREE STREET, TURN RIGHT INTO SCHOEMAN STREET, BACK INTO N4 EAST, PROCEED TURN LEFT INTO SIMON VERMOTEN, PROCEED AND TURN RIGHT INTO OLD PRETORIA ROAD, PROCEED AND ENTER NELLMAPIUS TAXI RANK, OFFLOAD AND LOAD ALL THE WAY.

5) 1 x 15 (Seating)

7.1.1.2. NELLMAPIUS MAIN TAXI RANK (Origin), PRETORIA BLOED STREET MAIN TAXI RANK (Destination) -GPTSHMATA1907(1000PN1001OL00052072)FROM NELLMIPIUS TAXI RANK, LOAD, PROCEED INTO ALWYN STREET, TURN RIGHT INTO OLD PRETORIA ROAD, PROCEED AND TURN LEFT INTO WATERMEYER ROAD, PROCEED AND TURN RIGHT INTO N4 WEST, PROCEED TO PRETORIA STREET, PROCEED AND TURN RIGHT INTO BEATRICE STREET, PROCEEDAND TURN LEFT INTO DR SALVAGE ROAD, PROCEED TO BLOED STREET, OFFLOAD AND LOAD ALL THE WAY.

RETURN ROUTE:

FROM BLOED STREET, LOAD, TURN RIGHT INTO BOOM STREET, PROCEED AND TURN RIGHT INTO PRINSLOO STREET, PROCEED AND TURN RIGHT INOT PRINSLOO STREET, PROCEED AND TURN LEFT INTO WATERMEYER ROAD, PROCEED AND TURN RIGHT INTO PRETORIA ROAD, PROCEED AND TURN LEFT INTO ALWYN STREET, PROCEED AND ENTER NELLMAPIUS TAXI RANK, OFFLOAD AND LOAD ALL THE WAY.

7.1.1.3. NELLMAPIUS MAIN TAXI RANK (Origin), PRETORIA BLOED STREET MAIN TAXI RANK (Destination) -GPTSHMATA1907A1(1000PN10010L00052073)FROM NELLMIPIUS TAXI RANK, LOAD, PROCEED ALWYN STREET, TURN RIGHT INTO OLD PRETORIA ROAD, PROCEED TRURN RIGHT INTO SILVERTON OAKLAND ROAD, PROCEED TO STORMVOEL ROAD, PROCEED TO MICHAEL BRINK ROAD, PROCEED AND TURN LEFT INTO H.F. VERWOED DRIVE, PROCEED AND TURN RIGHT INTO DOCTOR SAVAGE ROAD, PROCEDD TO BLOED STREET RANK OFFLOAD AND LOAD ALL THE WAY.

RETURN ROUTE:

FROM BLOED STREET TAXI RANK, TURN RIGHT INTO BOOM STREET, PROCEED TO DR SALVAGE ROAD, TURN LEFT INOT VOORTREKKER ROAD, PROCEED TURN RIGHT INTO FREDERIKA STREET, PROCEED AND TURN RIGHT INTO FRATES DRIVE, TURN LEFT INTO MICHAEL BRINK STREET, PROCEED TO STORMVOEL ROAD, PROCEED AND TURN RIGHT INTO SILVERTON AUCKLAND ROAD, PROCEED AND TURN RIGHT INTO PRETORIA ROAD, PROCEED AND TURN LEFT INTO ALWYN ROAD, PROCEED AND ENTER NELLMAPIUS TAXI RANK, OFFLOAD AND LOAD ALL THE WAY.

7.1.1.4. DENNEBOOM STATION MAIN TAXI RANK (Origin), BUFFERZONE/IKAGENG/PHOMOLONG/MAMELODI EXTENSION 6 TEMPORARY ALLOCATED TAXI RANK (Destination) -

GPTSHMATA1908(1001MY1000GX00052074)FROM DENNEBOOM STATION MAIN TAXI RANK, LOAD, TURN RIGHT INTO TSAMAYA ROAD PROCEED INTO SERAPENG STREET, PASS MAMELODI DAY HOSPITAL PROCEED ,TURN LEFT INTO MOTIMALENYORA STREET, DROP OFF AND LOAD,PROCEED AND TURN RIGHT INTO POLOMETSI STREET, DROP OFF AND LOAD,TURN RIGHT INTO MOLOKOLOKO STREET DROP OFF AND LOAD ,PROCEED TURN RIGHT INTO HINTER LAND DRIVE,PROCEED AND PASS HANS STRYDOM ROAD, DROP OFF AND LOAD,PROCEED AND CHANGE INTO MOHWELERENG STREET PROCEED UP TO HANS STRYDOM ROAD DROP OFF AND LOAD.

RETURN BACK USING THE SAME ROUTES LOAD.

7.1.1.5. DENNEBOOM STATION MAIN TAXI RANK (Origin), SHELL GARAGE\PHOMOLONG\EXT 6 TEMPORARY ALLOCATED TAXI RANK (Destination) - GPTSHMATA1909(1001MY1000GX00052075)FROM DENNEBOOM STATION MAIN TAXI RANK, LOAD, TURN RIGHT INTO TSAMAYA ROAD PROCEED AND TURN RIGHT INTO HINTER LAND DRIVE PROCEED AND PASS HANS STRYDOM ROAD, DROP OFF AND LOAD,PROCEED AND CHANGE INTO MOHWELERENG STREET PROCEED UP TO HANS STRYDOM ROAD DROP OFF AND LOAD.

RETURN1:

FROM MAHWELERENG TURN LEFT INTO HANS STRYDOM ROAD, PROCEED TURN RIGHT INTO HINTER LAND DRIVE, PROCEED TURN LEFT INTO TSAMAYA ROAD PROCEED TURN LEFT INTO DENNEBOOM MAIN TAXI RANK, DROP OFF AND LOAD.

- 7.1.1.6. DENNEBOOM STATION MAIN TAXI RANK (Origin), LION BRIDGE\MOTIMALENYORA\EXT 4 TEMPORARY ALLOCATED TAXI RANK (Destination) - GPTSHMATA1910(1001MY1001MY00052076)FROM DENNEBOOM STATION MAIN TAXI RANK .TURN RIGHT INTO TSAMAYA ROAD PROCEED AND TURN RIGHT INTO PHIRI STREET PROCEED TURN LEFT INTO HINTER LAND DRIVE PROCEED AND TURN LEFT INTO BROADWAY DRIVE ,PROCEED AND JOIN PHATUDI STREET,PROCEED TURN LEFT INTO TSAMAYA ROAD ,PROCEED NAD TURN LEFT INTO THE DENNEBOOM MAIN TAXI RANK.DROP OFF AND LOAD.
- 7.1.1.7. DENNEBOOM STATION MAIN TAXI RANK (Origin), PHASE 5\RDP\LUSAKA\EXT11\EXT 5 TEMPORARY ALLOACTED TAXI RANK (Destination) - GPTSHMATA1911(1001MY1205RN00052079)FROM DENNEBOOM STATION MAIN TAXI RANK .TURN RIGHT INTO TSAMAYA ROAD PROCEED AND TURN RIGHT INTO SHILOBANE STREET DROP OFF AND LOAD,PROCEED TURN LEFT INTO HANS STRYDOM ROAD,PROCEED AND TURN RIGHT INTO HECTOR PIETERSON DRIVE DROP OFF AND LOAD.

RETURN BACK USING THE SAME ROUTES.

- 7.1.1.8. DENNEBOOM STATION MAIN TAXI RANK (Origin), MAHUBE\EXT10\EXT17 TEMPORARY ALLOCATED TAXI RANK (Destination) - GPTSHMATA1912(1001MY1000NP00052081)FROM DENNEBOOM STATION MAIN TAXI RANK .TURN RIGHT INTO TSAMAYA ROAD PROCEED AND TURN RIGHT INTO MALULEKE STREET, JOIN HANS STRYDOM,TURN LEFT IN TSAMAYA ROAD PROCEED AND TURN LEFT INTO DENNEBOOM STATION MAIN TAXI RANK.
- 7.1.1.9. DENNEBOOM STATION MAIN TAXI RANK (Origin), SANDS\MASEKO TEMPORARY ALLOCATED TAXI RANK (Destination) - GPTSHMATA1913(1001MY138EEQ00052086)FROM DENNEBOOM STATION MAIN TAXI RANK .TURN RIGHT INTO TSAMAYA ROAD PROCEED AND TURN LEFT INTO DR REBEIRO DRIVE, TURN RIGHT INTO SHABANGU STREET, AND PROCEED PASS MASEKO SHOPPING CENTRE, PROCEED AND JOIN TSOMO STREET, TURN LEFT INTO SIBANDA STREET, DROP OFF AND LOAD PROCEED TO WATERKLOOF STREET.THEN JOIN TSAMAYA ROAD, DROP OFF AND LOAD, THE PROCEED TO DENNEBOOM STATION MAIN TAXI RANK,

RETURN BACK USING THE SAME ROUTES.

7.1.1.1 DENNEBOOM STATION MAIN TAXI RANK (Origin), SANDS\KUBONE TEMPORARY ALLOCATED TAXI RANK (Destination) - GPTSHMATA1914(1001MY138AP600052094)FROM DENNEBOOM STATION MAIN TAXI RANK .TURN LEFT INTO TSAMAYA ROAD ,TURN RIGHT INTO MAKHUBELA STREET,DROP OFF AND LOAD ,JOIN KUBONE STREET,PROCEED INTO H.M PITJE STREET,TURN LEFT INTO TSOMO STREET DROP OFF AND LOAD,PROCEED TO BALEBOGENG CENTRE,DROP OFF AND LOAD.

RETURN BACK USING THE SAME ROUTES.

7.1.1.1 DENNEBOOM STATION MAIN TAXI RANK (Origin), NEW ROAD\B3 TEMPORARY ALLOCATED TAXI RANK (Destination) - GPTSHMATA1915(1001MY13743Y00052095)FROM DENNEBOOM STATION MAIN TAXI RANK LOAD, TURN LEFT INTO TSAMAYA ROAD, TURN RIGHT INTO MAKHUBELA STREET, DROP OFF AND LOAD, TURN LEFT INTO SHABANGU STREET, DROP OFF AND LOAD, TURN RIGHT INTO SIBANDA STREET, DROP OFF AND LOAD, PROCEED AND TURN RIGHT INTO MASEHLE STREET, DROP OFF AND LOAD, TURN RIGHT INTO KUBONE STREET, DROP OFF AND LOAD,

RETURN

FROM KUBONE STREET, PROCEED INTO MAKHUBELA STREET, DROP OFF AND LOAD, PROCEED AND TURN LEFT INTO TSAMAYA ROAD, DROP OFF AND LOAD, TURN RIGHT INTO DENNEBOOM STATION MAIN TAXI RANK.DROP OFF AND LOAD.

7.1.1.1 DENNEBOOM/MAMELODI EAST TAXI RANK (Origin), WATERKLOOF VIA HYPERAMA (INFORMALTAXI RANK) (Destination) - GPTSHMATA1917(1001MY1205O400052097)FROM DENNEBOOM/MAMELODI EAST TAXI RANK LOAD, PROCEED INTO MASAKHANE ROAD, DROP OFF AND LOAD PROCEED AND JOIN WATLOO ROAD, DROP OFF AND LOAD, PROCEED AND JOIN WATER MEYER STREET, DROP OFF AND LOAD, TURN LEFT INTO GLENWOOD ROAD, DROP OFF AND LOAD PROCEED AND TURN RIGHT INTO INGERSOL ROAD DROP OFF AND LOAD, PROCEED AND JOIN LOIS AVENUE DROP OFF AND LOAD, PROCEED STRAIGHT AND TURN RIGHT INTO HYPERAMA SHOPPING CENTRE DROP OFF AND LOAD. RETURN BACK THE SAME ROUTE TO DENNEBOOM/ MAMELODI EAST TAXI RANK DROP OFF AND LOAD.

7.1.1.1 DENNEBOOM/MAMELODI EAST TAXI RANK (Origin), WATERKLOOF VIA LYNWOOD ROAD (BROOKLYN SHOPPING CENTRE) (Destination) - GPTSHMATA1918(1001MY1205O400052098)FROM DENNEBOOM/MAMELODI EAST TAXI RANK LOAD, PROCEED INTO MASAKHANE ROAD, PROCEED AND JOIN WATLOO ROAD, PROCEED AND JOIN WATER MEYER ROAD DROP OFF AND LOAD, PROCEED AND JOIN LYNBURG STREET DROP OFF AND LOAD, PROCEED AND TURN LEFT INTO GLENWOOD ROAD DROP OFF AND LOAD, TURN RIGHT INTO LYNWOOD ROAD DROP OFF AND LOAD, PROCEED STRAIGHT AND TURN LEFT INTO DUNCAN ROAD DROP OFF AND LOAD, TURN LEFT INTO CROWN STREET DROP OFF AND LOAD, PROCEED AND TURN RIGHT INTO BROOKLYN SHOPPING CENTRE DROP OFF AND LOAD.

RETURN BACK THE SAME ROUTE, DROP OFF AND LOAD.

7.1.1.1 DENNEBOOM/MAMELODI EAST TAXI RANK (Origin), ERASMUS KLOOF TAXI RANK (Destination) -GPTSHMATA1919(1001MY10011Q00052099)FROM DENNEBOOM/MAMELODI EAST TAXI RANK LOAD, PROCEED INTO MASAKHANE ROAD, TURN LEFT INTO SIMON VER MOOTEN ROAD DROP OFF AND LOAD, PROCEED STRAIGHT AND TURN LEFT INTO LYNWOOD ROAD DROP OFF AND LOAD, TURN RIGHT INTO HANS STRYDOM ROAD DROP OFF AND LOAD, PROCEED AND TURN LEFT INTO DELFY STREET DROP OFF AND LOAD, PROCEED AND TURN RIGHT INTO RUBEN STEIN ROAD DROP OFF AND LOAD, PROCEED STRAIGHT INTO ERASMUS KLOOF TAXI RANK DROP OFF AND LOAD.

RETURN BACK THE SAME ROUTE, AND DROPPING OFF AND LOAD.

7.1.1.1 NELLMAPIUS MAIN TAXI RANK (Origin), PRINSLOO TEMPORARY ALLOCATED TAXI RANK (Destination) -GPTSHMATA1905(1000PN1000LT00052070)FROM NELLMAPIUS MAIN TAXI RANK, LOAD, PROCEED TO ALWYN STREET, TURN RIGHT INTO OLD PRETORIA ROAD, PROCEED TO CHURCH STREET, PROCEED AND TUR NLEFT IJNTO PRINSLOO STREET, TURN RIGHT INTO PRETORIA STREET, PROCEED AND TURN RIGHT INTO VANDERWALT STREET, PROCEED TO BLOED TAXI RANK, OFFLOAD, PROCEED AND TURN RIGHT INTO BOOM STREET, PROCEED INTO PRINSLOO STREET, AND ENTER PRINSLOO STREET TEMPORARY RANK, OFFLOAD AND LOAD ALL THE WAY.

RETURN ROUTE:

FROM PRINSLOO STREET TEMPORARY TAXI RANK, LOAD, PROCEED AND TURN LEFT INTO CHURCH STREET, PROCEED TO OLD PRETORIA ROAD, PROCEED AND TURN LEFT INTO ALWYN STREET, AND ENTER NELLMAPIUS TAXI RANK, OFFLOAD AND LOAD ALL THE WAY.

7.1.1.1 NELLMAPIUS TAXI RANK (Origin), MARABASTAD\JERUSELEM TAXI RANK (Destination) -GPTSHMATA1904(1000PO1001IF00052069)FROM NELLMAPIUS TOWNSHIP MAIN TAXI RANK, LOAD, PROCEED TO ALWYN STREET, TURN RIGHT INTO OLD PRETORIA STREET,TURN RIGHT INTO HANS STRYDOM, TURN RIGHT INTO N4 WEST, PROCEED TO PRETORIUS STREET, PROCEED AND TURN RIGHT INTO BOSMAN STREET,PROCEED TURN LEFT INTO BLOEDSTREET, PROCEED TURN RIGHT INTO JERUSALEM STREET, PROCEED AND ENTER JERUSALEM TAXI RANK, OFFLOAD AND LOAD.

RETURN ROUTE:

FROM JERUSALEM TAXI RANK, LOAD, PROCEED TO BOOM STREET, PROCEED AND TURN RIGHTY INTO ANDRIES STREET, PROCEED AND TUR NLEFT INTO SCHOEMAN STREET, PROCEED TO N2 EAST, PROCEED, TURN HANS STRYDOM STREET, PROCEED AND TURN LEFT INTO OLD PRETORIA ROAD, PROCEED AND TURN ALWYN STREET, PROCEED AND ENTER NELLMAPIUS TOWN, OFFLAOD AND LOAD ALL THE WAY.

7.1.1.1 DENNEBOOM/MAMELODI EAST TAXI RANK (Origin), MARABASTAD VIA GEZINA/SOUTPAN/CHAMBELIN (Destination) - GPTSHMATA1903A4(1001MY1001IF00052052)FROM MAMELODI EAST TAXI RANK, LOAD, TURN LEFT INTO TSAMAYA ROAD, TURN RIGHT INTO CROSS ROAD, PROCEED INTO LEDWABA STREET, PROCEED INTO SIBANDA STREET, TURN RIGHT INTO TSAMAYA ROAD, PASS DENNEBOOM TAXI RANK, PROCEED TO STORMVEOL ROAD, TURN LEFT INTO SOUTPAN ROAD, PROCEED TO DR SALVAGE ROAD, PROCEED STRAIGHT INTO BLOED STREET, OFFLOAD AND LOAD, PROCEED AND TURN RIGHT INTO JERUSALEM STREET, PROCEED AND ENTER MARABASTAD MAIN TAXI RANK, OFFLOAD AND LOAD.

RETURN USING SAME ROUTE

7.1.1.1 DENNEBOOM/MAMELODI EAST TAXI RANK (Origin), MARABASTAD VIA GEZINA/SOUTPAN/CHAMBELIN (Destination) - GPTSHMATA1903A3(1001MY1001IF00052051)FROM MAMELODI EAST TAXI RANK, LOAD, TURN LEFT INTO TSAMAYA ROAD, TURN RIGHT INTO CROSS ROAD, PROCEED INTO LEDWABA STREET, PROCEED INTO SIBANDA STREET, TURN RIGHT INTO TSAMAYA ROAD, PASS DENNEBOOM TAXI RANK, PROCEED TO

STORMVEOL ROAD, PROCEED TO MICHAEL BRINK STREET, TURN LEFT INTO D.F. MALAN, TURN RIGHT INTO H.F VERWOED DRIVE, PROCEED AND TURN RIGHT INTO DR SALVAGE ROAD, PROCEED TURN LEFT INTO BLOED STREET, PROCEED TURN RIGHT INTO JERUSALEM STREET, PROCEED AND ENTER JERUSALEM TAXI RANK, OFFLOAD AND LOAD ALL THE WAY.

RETURN ROUTE:

FROM JERUSALEM TAXI RANK, LOAD, PROCEED TO BOOM STREET, PROCEED AND TURN LEFT INTO DR SALVAGE STREET, PROCEED AND TURN LEFT INTO VOORTREKKER ROAD, PROCEED TURN RIGHT INTO FREDERIKA STREET, PROCEED AND TURN RIGHT INTO FRATES STREET, PROCEED AND TURN LEFT INTO MICHAEL BRINK, PROCEED TO STORMVOEL ROAD, PROCEED AND TURN RIGHT INTO MASAKHANE ROAD, PROCEED INTO TSAMAYA ROAD, TURN LEFT INTO SIBANDA STREET, TURN RIGHT INTO LEDWABA STREET, PROCEED INTO CROSS ROAD, PROCEED AND TURN LEFT INTO TSAMAYA ROAD, PROCEED AND ENTER MAMELODI EAST TAXI RANK, OFFLOAD AND ALL THE WAY.

7.1.1.1 DENNEBOOM/MAMELODI EAST TAXI RANK (Origin), WOODLOANDS/MORELETA EAST TEMPORARY ALLOCATED TAXI RANK (Destination) - GPTSHMATA1923(1001MY1205MW00052116)FROM DENNEBOOM/MAMELODI EAST TAXI RANK LOAD, PROCEED AND JOIN MASAKHANE ROAD, TURN LEFT INTO SIMON VER MOOTEN ROAD DROP OFF AND LOAD, PROCEED AND TURN LEFT INTO OLD PRETORIA ROAD DROP OFF AND LOAD, PROCEED TURN RIGHT INTO LIBERTAS ROAD DROP OFF AND LOAD, PROCEED TURN RIGHT INTO LIBERTAS ROAD DROP OFF AND LOAD, PROCEED TURN RIGHT OFF AND LOAD, PROCEED AND TURN LEFT INTO OLD PRETORIA ROAD DROP OFF AND LOAD, PROCEED TURN RIGHT INTO LIBERTAS ROAD DROP OFF AND LOAD, PROCEED TURN LEFT INTO STELLENBERG AVENUE DROP OFF AND LOAD, PROCEED AND TURN LEFT INTO OLYMPUS DRIVE DROP OFF AND LOAD, PROCEED AND JOIN DEVILLE BOIS MARVIL DRIVE DROP OFF AND LOAD, PROCEED AND PASS WOOD LANDS BOULEVARD AND GOLF COURT DROP OFF AND LOAD, PROCEED STRAIGHT UPTO OLIVEWOOD CENTRE DROP OFF AND LOAD, PROCEED STRAIGHT UPTO ELARDUS PARK SHOPPING CENTRE DROP OFF AND LOAD.

RETURN BACK THE SAME ROUTE, DROP OFF AND LOAD.

7.1.1.2 DENNEBOOM/MAMELODI EAST TAXI RANK (Origin), ONBEKEND/WELBEKEND TEMPORARY ALLOCATED TAXI RANK (Destination) - GPTSHMATA1924(1001MY1205UD00052118)FROM DENNEBOOM/MAMELODI EAST TAXI RANK LOAD, PROCEED AND JOIN MASAKHANE ROAD, PROCEED AND JOIN SIMON VER MOOTEN ROAD DROP OFF AND LOAD, PROCEED AND TURN LEFT INTO LYWOOD ROAD DROP OFF AND LOAD, PROCEED AND TURN RIGHT INTO HANS STRYDOM ROAD DROP OFF AND LOAD, PROCEED AND TURN LEFT INTO GARSFONTEIN ROAD DROP OFF AND LOAD, PROCEED AND PASS PRETORIA EAST HOSPITAL DROP OFF AND LOAD, PASS WOODLANDS BOULEVARD, MOOIKLOOF, RIETFONTIEN, GROOTFONTEIN, TIERPOORT, PROCEED AND TURN LEFT INTO R25 TO BRONKHORSPRUIT, PROCEED AND TURN LEFT INTO M6(LYNWOOD ROAD) DROP OFF AND LOAD.

RETURN BACK THE SAME ROUTE, DROP OFF AND LOAD.

7.1.1.2 DENNEBOOM/MAMELODI EAST TAXI RANK (Origin), BROOKLYN TAXI RANK (Destination) -GPTSHMATA1925(1001MY1000L300052119)FROM DENNEBOOM/MAMELODI EAST TAXI RANK LOAD, PROCEED AND JOIN MASAKHANE ROAD, PROCEED AND JOIN SIMON VER MOOTEN ROAD DROP OFF AND LOAD, PROCEED AND TURN RIGHT INTO N4, TO PRETORIA, PROCEED AND TURN LEFT INTO GORDON ROAD DROP OFF AND LOAD, PROCEED AND JOIN DUNCAN ROAD DROP OFF AND LOAD, PROCEED UPTO BROOKLYN SHOPPING CENTRE TAXI RANK DROP OFF AND LOAD.

RETURN ROUTE:

FROM BROOKLYN SHOPPING CENTRE TAXI RANK LOAD, PROCEED INTO DUNCAN STREET, PROCEED AND TURN RIGHT INTO LYNWOOD ROAD DROP OFF AND LOAD, PROCEED AND TURN LEFT INTO LYNBURN ROAD DROP OFF AND LOAD, PROCEED TURN RIGHT INTO WATER MEYER STREET DROP OFF AND LOAD, PROCEED AND JOIN WATLOO ROAD, TURN LEFT INTO ZASM ROAD, PROCEED STRAIGHT INTO DENNEBOOM/MAMELODI EAST TAXI RANK.

7.1.1.2 DENNEBOOM/MAMELODI EAST TAXI RANK (Origin), CENTURION TAXI RANK (Destination) -GPTSHMATA1926(1001MY1001KT00052120)FROM DENNEBOOM/MAMELODI EAST MAIN TAXI RANK, LOAD, PROCEED INTO MASAKHANE ROAD, PROCEED INTO WATLOO ROAD, PROCEED INTO WATERMEYER ROAD, PROCEED AND TURN RIGHT INTO N4 WEST, PROCEED ANDD TURN LEFT INTO N1 SOUTH, PROCEED AND OFFRAMP LEFT INTO JOHN VOSTER DRIVE, PROCEED AND TURN RIGHT INTO LENCHEN AVENUE, TURN LEFT INTO SOUTH STREET, TURN LEFT INTO CENTURION MAIN TAXI RANK, OFFLOAD AND LOAD.

RETURN TRIP.

FROM CENTURION MAIN TAXI RANK, LOAD, TURN RIGHT INTO SOUTH STREET, PROCEED AND TURN RIGHT INTO HEUEEL STREET, PROCEED AND TURN LEFT INTO JOHN VOSTER DRIVE, PROCEED AND TURN LEFT INTO N1 NORTH, PROCEED AND TURN LEFT INTO N4 EAST, PROCEED AND TURN LEFT INTO WATERMEYER ROAD, PROCEED AINTO WATLOO ROAD, TURN LEFT INTO ZASM STREET, PROCEED AND TURN RIGHT INTO MASAKHANE ROAD, PROCEED AND ENTER DENNEBOOM STATION MAIN TAXI RANK, OFFLOAD AND LOAD,

7.1.1.2 DENNEBOOM/MAMELODI EAST TAXI RANK (Origin), MIDRAND/ALEXANDRA/SANDTON CITY (Destination) -GPTSHMATA1927(1001MY1001KO10052121)FROM DENNEBOOM/MAMELODI EAST MAIN TAXI RANK, LOAD, PROCEED INTO MASAKHANE ROAD, PROCEED INTO WATLOO ROAD, PROCEED STRAIGHT INTO WATERMEYER ROAD, PROCEED AND TURN RIGHT INTO N4 WEST, PROCEED AND TURN LEFT N1 SOUTH, PROCEED AND PASS CENTURION, PROCEED TURN LEFT INTO OLD JOHANNESBURG ROAD, PROCEED AND TURN RIGHT INTO BRAKFONTEIN ROAD, PROCEED AND TURN LEFT INTO OLD JOHANNESBURG ROAD PROCEED AND TURN RIGHT INTO R562 WEST, TURN LEFT INTO NOORDWYK LEYER ROAD, PLROCEED AND TURN LEFT INTO VODACOM BOULEVARD, OFFLOAD ONLY, TURN BACK INTO BOULEVARD ROAD, PROCEED AND TURN LEFT INTO NOORDWYK LEYER ROAD, PROCEED AND TURN LEFT INTO NEW ROAD AVENUE, PROCEED AND TURN RIGHT INTO OLD PRETORIA MAIN ROAD, PROCEED AND TURN LEFT INTO SUID STREET, PROCEED INTO MIDRAND TAXI RANK, OFFLOAD ONLY, TURN RIGHT INTO SUID STREET, TURN LEFT INTO OLD PRETORIA MAIN ROAD, PROCEED AND TURN RIGHT INTO ALLENDALE ROAD, TURN LEFT MI SOUTH, PROCEED AND OFFRAMP LEFT INTO WOODMEAD ROAD, PROCEED AND TURN LEFT INTO WOODMEAD DRIVE, PROCEED AND TURN RIGHT INTO PRETORIA MAIN ROAD, PROCEED AND TURN LEFT INTO WATT AVENUE, PROCEED AND TURN LEFT INTO THIRD AVENUE, PROCEED INTO ALEXANDER MAIN TAXI RANK, OFFLOAD ONLY, PROCEED AND TURN RIGHT INTO THIRD AVENUE, PROCEED AND TURN LEFT INTO OLD PRETORIA MAIN ROAD, PROCEED AND TURN RIGHT INTO M85 (ARTRIGHT DRIVE), PROCEED AND TURN LEFT INTO KATHERINE AVENUE, TURN RIGHT SANDTON CITY MAIN TAXI RANK, OFFLOAD AND LOAD.

RETURN BACK USING SAME ROUTE.

7.1.1.2 DENNEBOOM/MAMELODI EAST TAXI RANK (Origin), HAMMANSKRAAL/KOPANONG MAIN TAXI RANK (Destination) - GPTSHMATA1928(1001MY1001N100052122)FROM DENNEBOOM STATION MAIN TAXI RANK, LOAD, TURN LEFT INTO TSAMAYA ROAD, PROCEED STRAIGHT INTO STORMVOEL STREET, PROCEED AND TURN RIGHT INTO N1 NORTH, PROCEED TURN LEFT AT WALLMANSTHAL OFF RAMP, TURN RIGHT INTO R101 NORTH, PROCEED AND CROSS DOUGLAS ROAD, PROCEED AND TURN LEFT INTO HAMMANSKRAAL/KOPANONG MAIN TAXI RANK.

FROM HAMMANSKRAAL KOPANONG MAIN TAXI RANK, LOAD, TURN RIGHT INTO HERMAN STREET, TURN RIGHT INTO R101, TURN LEFT TOWARDS WALLMANSTHAL ROAD, PROCEED AND TURN RIGHT INTO N1 SOUTH, PROCEED AND TURN LEFT INTO STORMVOEL/MAMELODI OFF RAMP, PROCEED AND TURN LEFT STORMVOEL ROAD, PROCEED AND TURN RIGHT INTO MASAKHANE ROAD, TURN RIGHT INTO ZASM STREET, PROCEE INTO DENNEBOOM MAIN TAXI RANK. OFFLOAD AND LOAD

7.1.1.2 DENNEBOOM STATION MAIN TAXI RANK (Origin), EKANGALA TEMPORARY ALLOCATED TAXI RANK (Destination) - GPTSHMATA1929(1001MY1201D410052123)FROM DENNEBOOM STATION LOAD, TURN RIGHT INTO TSAMAYA ROAD, PROCEED AND TURN LEFT INTO BAVIAAN ROAD,PROCEED AND RIGHT INTO CULLINAN ROAD, PROCEED AND PASS CULLINAN SHOPPING CENTRE, PROCEED AND TURN LEFT INTO BRONKORSPRUIT ROAD, PROCEED AND TURN RIGHT INTO EKANGALA TAXI RANK, OFFLOAD AND LOAD.

RETURN SAME ROUTE

7.1.1.2 DENNEBOOM/MAMELODI EAST TAXI RANK (Origin), WONDERBOOM STATION/WONDERPARK/ROSSLYN (Destination) - GPTSHMATA1931(1001MY1000N800052124)FROM DENNEBOOM/MAMELODI EAST TAXI RANK LOAD, INTO TSAMAYA ROAD PROCEED AND JOIN STORMVOEL PROCEED TURN RIGHT INTO N1 TO PIETERSBURG PROCEED TURN LEFT INTO ZAMBESI DRIVE PROCEED PASS KOLONADE, SINOVILLE PROCEED AND TURN RIGHT INTO LAVENDER ROAD, TURN LEFT INTO ONDERSTEPOORT ROAD TURN LEFT INTO M1 TO PRETORIA PROCEED UPTO WONDERBOOM STATION DROP OFF AND LOAD, TURN RIGHT INTO RACHEL DE BEER STREET PROCEED PASS THERESA PARK DROP OFF, PROCEED ON RACHEL DE BEER, PROCEED AND JOIN BRITS ROAD, CROSS OVER (R80) MABOPANE HIGHWAY TURN RIGHT INTO HEINRICH AVENUE TURN RIGHT INTO WONDERPARK SHOPPING CENTRE DROP OFF AND LOAD, FROM WONDERPARK SHOPPING CENTRE TURN LEFT INTO HEINRICH AVENUE TURN LEFT INTO BRITS ROAD PROCEED AND TURN LEFT INTO R80 MABOPANE HIGHWAY PROCEED UNTIL AT ROSSLYN OFF RAMP TURN LEFT INTO BRITS ROAD PROCEED AND JOIN ROSSLYN ROAD INTO ROSSLYN SHOPPING CENTRE DROP OFF AND LOAD,

RETURN BACK SAME ROUTE TO WONDERBOOM STATION, TURN RIGHT INTO ONDERSTEPOORT ROAD PROCEED AND TURN RIGHT INTO LAVENDER ROAD PROCEED AND TURN LEFT INTO ZAMBESI ROAD PROCEED, PASS SINOVILLE, PASS KOLONADE PROCEED AND TURN RIGHT INTO N1 SOUTH PROCEED AND TURN LEFT INTO STORNVOEL / MAMELODI OFF RAMP PROCEED AND TURN LEFT STORMVOEL ROAD TURN RIGHT INTO MASAKHANE ROAD TURN RIGHT INTO ZASM STREET, TURN RIGHT INTO DENNEBOOM STATION DROP OFF. 7.1.1.2 DENNEBOOM/MAMELODI EAST TAXI RANK (Origin), WONDERBOOM STATION/WONDERPARK/ROSSLYN (Destination) - GPTSHMATA1931A1(1001MY1000N900052125)FROM DENNEBOOM/MAMELODI EAST TAXI RANK LOAD, INTO TSAMAYA ROAD PROCEED AND JOIN STORMVOEL PROCEED TURN RIGHT INTO N1 TO PIETERSBURG PROCEED TURN LEFT INTO ZAMBESI DRIVE PROCEED PASS KOLONADE, SINOVILLE PROCEED AND TURN RIGHT INTO LAVENDER ROAD, TURN LEFT INTO ONDERSTEPOORT, PROCEED AND PASS AKASIA, PROCEED AND JOIN BRITS ROAD PROCEED AND JOIN ROSSELYN ROAD, PROCEED STRAIGHT INTO ROSSLYN TAXI RANK DROP OFF AND LOAD.

RETURN BACK THE SAME ROUTE. DROP OFF AND LOAD.

7.1.1.2 DENNEBOOM/MAMELODI EAST TAXI RANK (Origin), TEMBISA OAKMOOR TAXI RANK (Destination) -GPTSHMATA1932(1001MY1001MK10052126)FROM DENNEBOOM/MAMELODI EAST TAXI RANK LOAD, PROCEED AND JOIN MASAKHANE ROAD, PROCEED AND JOIN WATLOO ROAD, PROCEED AND JOIN WATER MEYER ROAD, TURN RIGHT INTO N4 WEST, PROCEED AND TURN LEFT INTO N1 SOUTH, PROCEED TURN LEFT INTO JAN SMUTS OFF RAMP (R21) PROCEED AND TURN LEFT INTO OLIFANTSFONTEIN OFF RAMP, TURN RIGHT OLD KEMPTON PARK ROAD DROP OFF, PROCEED STRAIGHT AND TURN LEFT INTO OLD KEMPTON PARK DROP OFF ROAD, TURN RIGHT INTO TEMBISA SOUTH ROAD DROP OFF, PROCEED AND TURN LEFT INTO BRIAN MAZIBUKO STREET DROP OFF, PROCEED STRAIGHT INTO TEMBISA OAKMOOR TAXI RANK DROP OFF AND LOAD.

RETURN BACK THE SAME ROUTE.

7.1.1.2 DENNEBOOM/MAMELODI EAST TAXI RANK (Origin), TEMBISA OAKMOOR TAXI RANK (Destination) -GPTSHMATA1932A1(1001MY1001MK10052127)FROM DENNEBOOM/MAMELODI EAST TAXI RANK LOAD, PROCEED AND JOIN MASAKHANE ROAD, PROCEED AND JOIN WATLOO ROAD, PROCEED AND JOIN WATER MEYER ROAD, TURN RIGHT INTO N4 WEST, PROCEED AND TURN LEFT INTO N1 SOUTH, PROCEED TURN LEFT INTO BOTHA AVENUE, DROP OFF AT IRENE STATION, PROCEED AND JOIN IRENE ROAD, PROCEED STRAIGHT UNTIL AT OLIFANTS FONTEIN ROAD DROP OFF, PROCEED AND PASS TEMBISA HOSPITAL DROP OFF, PROCEED AND JOIN BRIAN MAZIBUKO STREET, PROCEED STRAIGHT INTO TEMBISA OAKMOOR TAXI RANK DROP OFF AND LOAD.

RETURN BACK THE SAME ROUTE.

7.1.1.3 DENNEBOOM/MAMELODI EAST TAXI RANK (Origin), MARABASTAD VIA GEZINA/SOUTPAN/CHAMBELIN (Destination) - GPTSHMATA1903A2(1001MY1001IF00052045)FROM DENNEBOOM TAXI RANK, TURN RIGHT INTO TSAMAYA ROAD, PROCEED TO STORMVOEL ROAD,PROCEED TO MICHAEL BRINK, TURN LEFT INTO CHAMBERLIAN ROAD, PROCEED TURN RIGHT INTO SOUTPAN ROAD,PROCEED TO BLOED STREET, OFFLOAD ONLY, TURN RIGHT INTO JERUSALEM STREET, PROCEED AND ENTER JERUSALEM TAXI RANK, OFFLOAD AND LOAD ALL THE WAY.

RETURN ROUTE:

FROM JERUSALEM TAXI RANK, LOAD, TURN RIGHT INTO BOOM STREET, PROCEED TO DR SALVAGE, PROCEED TO SOUTPAN ROAD, PROCEED AND TURN LEFT INTO SOUTPAN, PROCEED TO STORMVOEL, PROCEED TO MASAKHANE ROAD, PROCEED AND TURN RIGHT INTO ZASM STREET, TURN RIGHT INTO MASAKHANE STREET, PROCEED AND ENTER DENNEBOOM TAXI RANK, OFFLOAD AND LOAD ALL THE WAY

7.1.1.3 DENNEBOOM/MAMELODI EAST TAXI RANK (Origin), MARABASTAD VIA GEZINA/SOUTPAN/CHAMBELIN (Destination) - GPTSHMATA1903A1(1001MY1001IF00052044)FROM DENNEBOOM TAXI RANK, LOAD, TURN LEFT INTO TSAMAYA ROAD, PROCEED TO STORMVOEL, PROCEED AND TURN LEFT INTO SOUTPAN ROAD, PROCEED TO BLOED STREET, OFFLOAD ONLY, TURN RIGHT INTO JERUSALEM STREET, PROCEED AND ENTER JERUSALEM TAXI RANK, OFFLOAD AND LOAD ALL THE WAY.

RETURN ROUTE:

FROM JERUSALEM TAXI RANK, LOAD, TURN RIGHT INTO BOOM STREET, PROCEED TO DR SALVAGE, PROCEED TO SOUTPAN ROAD, PROCEED AND TURN LEFT INTO SOUTPAN, PROCEED INTO MICHAEL BRINK, PROCEED TO STORMVOEL, PROCEED TO MASAKHANE ROAD, PROCEED AND TURN RIGHT INTO ZASM STREET, TURN RIGHT INTO MASAKHANE STREET, PROCEED AND ENTER DENNEBOOM TAXI RANK, OFFLOAD AND LOAD ALL THE WAY.

7.1.1.3 DENNEBOOM STATION MAIN TAXI RANK (Origin), PRETORIA BLOED STREET MAIN TAXI RANK (Destination) -GPTSHMATA1901(1001MY1001OL00052037)FROM DENNEBOOM/MAMELODI EAST TAXI RANK, LOAD, TURN LEFT INTO TSAMAYA ROAD,PROCEED TO WATLOO ROAD, TURN RIGHT INTO OLD PRETORIA ROAD, PROCEED INTO CHURCH STREET, PROCEED AND TURN LEFT INTO PRINSLOO STREET,TURN RIGHT INTO PRETORIUS STREET, TURN RIGHT INTO VANDER WALT STREET, PROCEED AND TURN RIGHT INTO BLOED STREET TAXI RANK, OFFLOAD AND LOAD. OFFLOAD AND LOAD ALL THE WAY.

RETURN ROUTE:

FROM BLOED STREET MAIN TAXI RANK, LOAD, TURN RIGHT INTO PRINSLOO STREET, PROCEED AND TURN LEFT INTO VERMELEUN STREET, PROCEED INTO CHURCH STREET, PROCEED TO OLD PRETORIA ROAD, PROCEED AND TURN LEFT INTO WATLOO ROAD, TURN INTO ZASM STREET, TURN INTO MASAKHANE ROAD, PROCEED AND ENTER DENNEBOOM/ MAMELODI EAST TAXI RANK, OFFLOAD AND LOAD ALL THE WAY.

7.1.1.3 DENNEBOOM\MAMELODI MAIN TAXI RANK (Origin), PRETORIA CBD (Destination) -

GPTSHMATA1901A1(1001MY10010L00052038)ALTERNATIVE 1. FROM DENNEBOOM STATION MAIN TAXI RANK, PROCEED AND JOIN PRETORIUS STREET, COLBAYN, PROCEED AND TURN LEFT INTO HEMILTON ROAD, TURN RIGHT IN EASLYN STREET, PROCEED TO SUNNYSIDE, JOIN SKINNER STREET, TURN RIGHT VAN DER WALT STRET, PROCEED INTO BLOED STREET, PROCEED TO BLOED STREET MAIN TAXI RANK, OFFLOAD ONLY,

RETURN ROUTE:

FROM BLOED STREET MAIN TAXI RANK, TURN RIGHT INTO BOOM STREET, TURN RIGHT INTO PRINSLOO STREET, LOAD, PROCEED AND TURN LEFT INTO SCHOEMAN STREET, PROCEED STRAIGHT INTO N4 EAST, TURN LEFT INTO WATERMEYER STREET, PROCEED STRAIGHT INTO WATLOO ROAD, PROCEED AND TURN LEFT INTO ZASM STREET, PROCEED AND TURN RIGHT INTO MASAKHANE STREET, PROCEED AND ENTER DENNEBOOM STATION MAIN TAXI RANK. OFFLOAD AND LOAD.

7.1.1.3 DENNEBOOM STATION MAIN TAXI RANK (Origin), BOSMAN STATION TAXI RANK (Destination) -GPTSHMATA1902(1001MY1001K100052041)FROM DENNEBOOM STATION MAIN TAXI RANK, LOAD, PROCEED STRAIGHT INTO MASAKHANE ROAD, PROCEED STRAIGHT INTO WATLOO ROAD, PROCEED STRAIGHT INTO WATERMEYER ROAD, PROCEED AND TURN RIGHT INTO N4 WEST, PROCEED STRAIGHT INTO PRETORIUS STREET, PROCEED AND TURN LEFT INTO GORDON ROAD, LOAD AND OFFLOAD, PROCEED AND TURN RIGHT INTO DUNCAN STREET, OFFLOAD ONLY, PROCEED AND TURN RIGHT INTO LYNWOOD ROAD, LOAD AND OFFLOAD, PROCEED AND TURN RIGHT INTO PARK STREET, OFFLOAD, PROCEED AND PASS LOFTUS STADIUM, PROCEED AND TURN LEFT INTO ANDRIES STREET OFFLOAD PROCEED AND TURN RIGHT INTO BOSMAN STATION MAIN TAXI RANK, LOAD AND OFFLOAD.

RETURN USING SAME ROUTE:

7.1.1.3 DENNEBOOM/MAMELODI EAST TAXI RANK (Origin), MARABASTAD VIA GEZINA/SOUTPAN/CHAMBELIN (Destination) - GPTSHMATA1903(1001MY1001IF00052042)(A) FROM DENNEBOOM TAXI RANK, LOAD, TURN LEFT INTO TSAMAYA ROAD, PROCEED TO STORMVEOL ROAD, PROCEED TO MICHAEL BRINK STREET, TURN LEFT INTO D.F. MALAN, TURN RIGHT INTO H.F VERWOED DRIVE, PROCEED AND TURN RIGHT INTO DR SALVAGE ROAD, PROCEED TURN LEFT INTO BLOED STREET, PROCEED TURN RIGHT INTO JERUSALEM STREET, PROCEED AND ENTER JERUSALEM TAXI RANK, OFFLOAD AND LOAD ALL THE WAY.

RETURN ROUTE:

FROM JERUSALEM TAXI RANK, LOAD, PROCEED TO BOOM STREET, PROCEED AND TURN LEFT INTO DR SALVAGE STREET, PROCEED AND TURN LEFT INTO VOORTREKKER ROAD, PROCEED TURN RIGHT INTO FREDERIKA STREET, PROCEED AND STURN RIGHT INTO FRATES STREET, PROCED AND TURN LEFT INTO MICHAEL BRIK, PROCEED TO STORMVOEL ROAD, PROCEED AND TURN RIGHT INTO MASAKHANE ROAD, PROCEED AND TURN RIGHT INTO ZASM STREET, TURN RIGHT INTO MASAKHANE STREET, PROCEED AND ENTER DENNEBOOM TAXI RANK, OFFLOAD AND LOAD ALL THE WAY.

7.1.1.3 DENNEBOOM/MAMELODI EAST TAXI RANK (Origin), SILVERLAKE TEMORARY ALLOCATED TAXI RANK (Destination) - GPTSHMATA1920(1001MY1000MM00052112)FROM DENNEBOOM/MAMELODI EAST TAXI RANK LOAD, PROCEED AND JOIN MASAKHANE ROAD, PROCEED AND JOIN SIMON VER MOOTEN ROAD DROP OFF AND LOAD, PROCEED AND TURN LEFT INTO LYNWOOD ROAD DROP OFF AND LOAD, PROCEED AND PASS HANSDRIJDOM ROAD, PROCEED STRAIGHT INTO SILVERLAKE TEMPORARY ALLOCATED TAXI RANK DROP OFF AND LOAD.

RETURN

FROM SILVERLAKE TEMPORARY ALLOCATED TAXI RANK LOAD, PROCEED AND JOIN LYNWOOD ROAD, PROCEED STRAIGHT AND TURN RIGHT INTO SIMON VER MOOTEN ROAD DROP OFF AND LOAD, PROCEED AND JOIN ZASAM STREET DROP OFF AND LOAD, PROCEED AND TURN RIGHT INTO MASAKHANE ROAD, PROCEED INTO DENNEBOOM/MAMELODI EAST TAXI RANK.

7.1.1.3 DENNEBOOM/MAMELODI EAST TAXI RANK (Origin), SILVERLAKE TEMORARY ALLOCATED TAXI RANK (Destination) - GPTSHMATA1920A1(1001MY1000MM00052113)FROM DENNEBOOM/MAMELODI EAST TAXI RANK LOAD, PROCEED INTO MASAKHANE ROAD, PROCEED AND JOIN SIMON VER MOOTEN ROAD DROP OFF AND LOAD, PROCEED AND TURN LEFT INTO OLD PRETORIA ROAD DROP OFF AND LOAD, PROCEED AND TURN

RIGHT INTO LIBERTAS ROAD DROP OFF AND LOAD, PROCEED AND TURN LEFT INTO STELLENBERG ROAD DROP OFF AND LOAD, PROCEED AND PASS HANSDRIJDOM ROAD, PROCEED INTO TRADE CENTRE DROP OFF AND LOAD.

RETURN BACK THE SAME ROUTE, DROP OFF AND LOAD.

7.1.1.3 DENNEBOOM/MAMELODI EAST TAXI RANK (Origin), CONSTANTIA PARK TEMPORARY ALLOCATED TAXI RANK (Destination) - GPTSHMATA1921(1001MY1205OE00052114)FROM DENNEBOOM/MAMELODI EAST TAXI RANK LOAD, PROCEED AND JOIN MASAKHANE ROAD, PROCEED AND JOIN SIMON VER MOOTEN ROAD DROP OFF AND LOAD, PROCEED AND TURN RIGHT INTO LYNWOOD ROAD DROP OFF AND LOAD, PROCEED AND TURN LEFT INTO GENERAL LOUIS BOTHA AVENUE DROP OFF AND LOAD, PROCEED STRAIGHT AND TURN LEFT INTO ATTER BURY ROAD DROP OFF AND LOAD, PROCEED TURN RIGHT INTO WINDSOR DRIVE DROP OFF AND LOAD, PROCEED AND TURN RIGHT INTO JAQUELINE STREET DROP OFF AND LOAD, PROCEED TURN LEFT INTO SERENE STREET DROP OFF AND LOAD, PROCEED AND TURN LEFT INTO SERENE STREET DROP OFF AND LOAD, PROCEED AND TURN LEFT INTO ISIE SMUTS STREET DROP OFF AND LOAD, PROCEED AND TURN LEFT INTO DUVERNOY STREET DROP OFF AND LOAD, PROCEED STRAIGHT INTO CONSTANTIA PARK TEMPORARY ALLOCATED TAXI RANK DROP OFF AND LOAD.

RETURN BACK THE SAME ROUTE, DROP OFF AND LOAD.

7.1.1.3 DENNEBOOM/MAMELODI EAST TAXI RANK (Origin), ELARDUSPARK VIA MORELETA PARK TEMPORARY ALLOCATED TAXI RANK (Destination) - GPTSHMATA1922(1001MY1205MT00052115)FROM DENNEBOOM/MAMELODI EAST TAXI RANK LOAD, PROCEED AND JOIN MASAKHANE ROAD, PROCEED AND JOIN WATLOO ROAD, PROCEED AND JOIN WATER MEYER STREET DROP OFF AND LOAD, PROCEED AND TURN RIGHT INTO CUSSONIA STREET DROP OFF AND LOAD, PROCEED AND TURN LEFT INTO MEIRING NAUDE STREET DROP OFF AND LOAD, PROCEED AND CROSS LYNWOOD ROAD, PROCEED STRAIGHT INTO N1 SOUTH, PROCEED STRIAGHT AND TURN LEFT INTO DELMAS OFF RAMP, TURN RIGHT INTO ELARDUS PARK SHOPPING CENTRE DROP OFF AND LOAD.

RETURN BACK THE SAME ROUTE, DROP OFF AND LOAD.

7.1.1.4 DENNEBOOM STATION MAIN TAXI RANK (Origin), NELLMAPIUS\EXT1,2,3,4 (Destination) -GPTSHMATA1916(1001MY1001PO00052312)FROM DENNEBOOM STATION MAIN TAXI RANK .TURN LEFT INTO MASAKHANE ROAD,JOIN SIMON VERMOOTEN ROAD,DROP OFF AND LOAD,TURN LEFT INTO PRETORIA ROAD,TURN LEFT INTO LOV DRIVE AVENUE INTO NELLMAPIUS. DROP OFF AND LOAD.

RETURN BACK THE SAME ROUTES.

7.1.1.4 DENNEBOOM/MAMELODI EAST TAXI RANK (Origin), Cullinan (Oak Ave & R513) (Destination) -GPTSH(MATA)1930(1001QA1000Q210120460)FROM DENNEBOOM/ MAMELODI EAST TAXI RANK LOAD, TURN RIGHT INTO TSAMAYA ROAD, PROCEED AND TURN LEFT INTO BAVIAAN ROAD, PROCEED AND RIGHT INTO CULLINAN ROAD, PROCEED STRAIGHT INTO CULLINAN SHOPPING CENTRE DROP OFF AND LOAD, AND RETURN BACK SAME ROUTE TO DENNEBOOM /MAMELODI EAST TAXI RANK.

ASSOCIATION

5) 1 x 13 (Seating)

3) 19896 KHUTSONG SECTION, MAMELODI EAST, PRETORIA, 0122 MAMELODI AMALGAMATED TAXI

Gazette Number: GPGTSHW 652 (29 Apr 2014)

- 1) AOGPGP0114865 2) MD GOMBA 5905095329087 9
- 4) LGPGP0123613 Transfer of OL
- 6)
- 7.1.) Proposed List of Routes
- 7.1.1.) Minibus taxi-type service
- 7.1.1.1. DENNEBOOM/MAMELODI EAST TAXI RANK (Origin), MARABASTAD VIA GEZINA/SOUTPAN/CHAMBELIN (Destination) - GPTSHMATA1903A4(1001MY1001IF00052052)FROM MAMELODI EAST TAXI RANK, LOAD, TURN LEFT INTO TSAMAYA ROAD, TURN RIGHT INTO CROSS ROAD, PROCEED INTO LEDWABA STREET, PROCEED INTO SIBANDA STREET, TURN RIGHT INTO TSAMAYA ROAD, PASS DENNEBOOM TAXI RANK, PROCEED TO STORMVEOL ROAD, TURN LEFT INTO SOUTPAN ROAD, PROCEED TO DR SALVAGE ROAD, PROCEED STRAIGHT INTO BLOED STREET, OFFLOAD AND LOAD, PROCEED AND TURN RIGHT INTO JERUSALEM STREET, PROCEED AND ENTER MARABASTAD MAIN TAXI RANK, OFFLOAD AND LOAD.

RETURN USING SAME ROUTE

7.1.1.2. NELLMAPIUS TAXI RANK (Origin), MARABASTAD\JERUSELEM TAXI RANK (Destination) -GPTSHMATA1904(1000PO1001IF00052069)FROM NELLMAPIUS TOWNSHIP MAIN TAXI RANK, LOAD, PROCEED TO ALWYN STREET, TURN RIGHT INTO OLD PRETORIA STREET,TURN RIGHT INTO HANS STRYDOM, TURN RIGHT INTO N4 WEST, PROCEED TO PRETORIUS STREET, PROCEED AND TURN RIGHT INTO BOSMAN STREET,PROCEED TURN LEFT INTO BLOEDSTREET, PROCEED TURN RIGHT INTO JERUSALEM STREET, PROCEED AND ENTER JERUSALEM TAXI RANK, OFFLOAD AND LOAD.

RETURN ROUTE:

FROM JERUSALEM TAXI RANK, LOAD, PROCEED TO BOOM STREET, PROCEED AND TURN RIGHTY INTO ANDRIES STREET, PROCEED AND TUR NLEFT INTO SCHOEMAN STREET, PROCEED TO N2 EAST, PROCEED, TURN HANS STRYDOM STREET, PROCEED AND TURN LEFT INTO OLD PRETORIA ROAD, PROCEED AND TURN ALWYN STREET, PROCEED AND ENTER NELLMAPIUS TOWN, OFFLAOD AND LOAD ALL THE WAY.

7.1.1.3. NELLMAPIUS MAIN TAXI RANK (Origin), PRINSLOO TEMPORARY ALLOCATED TAXI RANK (Destination) -GPTSHMATA1905(1000PN1000LT00052070)FROM NELLMAPIUS MAIN TAXI RANK, LOAD, PROCEED TO ALWYN STREET, TURN RIGHT INTO OLD PRETORIA ROAD, PROCEED TO CHURCH STREET, PROCEED AND TUR NLEFT IJNTO PRINSLOO STREET, TURN RIGHT INTO PRETORIA STREET, PROCEED AND TURN RIGHT INTO VANDERWALT STREET, PROCEED TO BLOED TAXI RANK, OFFLOAD, PROCEED AND TURN RIGHT INTO BOOM STREET, PROCEED INTO PRINSLOO STREET, AND ENTER PRINSLOO STREET TEMPORARY RANK, OFFLOAD AND LOAD ALL THE WAY.

RETURN ROUTE:

FROM PRINSLOO STREET TEMPORARY TAXI RANK, LOAD, PROCEED AND TURN LEFT INTO CHURCH STREET, PROCEED TO OLD PRETORIA ROAD, PROCEED AND TURN LEFT INTO ALWYN STREET, AND ENTER NELLMAPIUS TAXI RANK, OFFLOAD AND LOAD ALL THE WAY.

7.1.1.4. NELLMAPIUS MAIN TAXI RANK (Origin), BOSMAN STATION TAXI RANK (Destination) -GPTSHMATA1906(1000PN10012J00052071)FROM NELLMAPIUS TAXI RANK, LOAD, PROCEED TO ALWYN STREET, TURN LEFT INTO LESEDI STREET, PROCEED TO OLD PRETORIA ROAD, TURN LEFT INTO SIMON VERMOTEN, PROCEED AND TURN RIGHT INTO N4, PROCEED TO PRETORIUS STREET, TURN LEFT INTO PAUL KRUGER STREET,TURN RIGHT INTO SCHIDING STREET,PROCEED TO BOSMAN STATION, OFFLOAD,

RETURN BY TURNING RIGHT INTO JACOB MAREE STREET, TURN RIGHT INTO SCHOEMAN STREET, BACK INTO N4 EAST, PROCEED TURN LEFT INTO SIMON VERMOTEN, PROCEED AND TURN RIGHT INTO OLD PRETORIA ROAD, PROCEED AND ENTER NELLMAPIUS TAXI RANK, OFFLOAD AND LOAD ALL THE WAY.

7.1.1.5. NELLMAPIUS MAIN TAXI RANK (Origin), PRETORIA BLOED STREET MAIN TAXI RANK (Destination) -GPTSHMATA1907(1000PN1001OL00052072)FROM NELLMIPIUS TAXI RANK, LOAD, PROCEED INTO ALWYN STREET, TURN RIGHT INTO OLD PRETORIA ROAD, PROCEED AND TURN LEFT INTO WATERMEYER ROAD, PROCEED AND TURN RIGHT INTO N4 WEST, PROCEED TO PRETORIA STREET, PROCEED AND TURN RIGHT INTO BEATRICE STREET, PROCEEDAND TURN LEFT INTO DR SALVAGE ROAD, PROCEED TO BLOED STREET, OFFLOAD AND LOAD ALL THE WAY.

RETURN ROUTE:

FROM BLOED STREET, LOAD, TURN RIGHT INTO BOOM STREET, PROCEED AND TURN RIGHT INTO PRINSLOO STREET, PROCEED AND TURN RIGHT INOT PRINSLOO STREET, PROCEED AND TURN LEFT INTO WATERMEYER ROAD, PROCEED AND TURN RIGHT INTO PRETORIA ROAD, PROCEED AND TURN LEFT INTO

ALWYN STREET, PROCEED AND ENTER NELLMAPIUS TAXI RANK, OFFLOAD AND LOAD ALL THE WAY.

7.1.1.6. NELLMAPIUS MAIN TAXI RANK (Origin), PRETORIA BLOED STREET MAIN TAXI RANK (Destination) -GPTSHMATA1907A1(1000PN10010L00052073)FROM NELLMIPIUS TAXI RANK, LOAD, PROCEED ALWYN STREET, TURN RIGHT INTO OLD PRETORIA ROAD, PROCEED TRURN RIGHT INTO SILVERTON OAKLAND ROAD, PROCEED TO STORMVOEL ROAD, PROCEED TO MICHAEL BRINK ROAD, PROCEED AND TURN LEFT INTO H.F. VERWOED DRIVE, PROCEED AND TURN RIGHT INTO DOCTOR SAVAGE ROAD, PROCEDD TO BLOED STREET RANK OFFLOAD AND LOAD ALL THE WAY.

RETURN ROUTE:

FROM BLOED STREET TAXI RANK, TURN RIGHT INTO BOOM STREET, PROCEED TO DR SALVAGE ROAD, TURN LEFT INOT VOORTREKKER ROAD, PROCEED TURN RIGHT INTO FREDERIKA STREET, PROCEED AND TURN RIGHT INTO FRATES DRIVE, TURN LEFT INTO MICHAEL BRINK STREET, PROCEED TO STORMVOEL ROAD, PROCEED AND TURN RIGHT INTO SILVERTON AUCKLAND ROAD, PROCEED AND TURN RIGHT INTO PRETORIA ROAD, PROCEED AND TURN LEFT INTO ALWYN ROAD, PROCEED AND ENTER NELLMAPIUS TAXI RANK, OFFLOAD AND LOAD ALL THE WAY.

7.1.1.7. DENNEBOOM STATION MAIN TAXI RANK (Origin), BUFFERZONE/IKAGENG/PHOMOLONG/MAMELODI EXTENSION 6 TEMPORARY ALLOCATED TAXI RANK (Destination) -GPTSHMATA1908(1001MY1000GX00052074)FROM DENNEBOOM STATION MAIN TAXI RANK, LOAD, TURN RIGHT INTO TSAMAYA ROAD PROCEED INTO SERAPENG STREET, PASS MAMELODI DAY HOSPITAL PROCEED, TURN LEFT INTO MOTIMALENYORA STREET, DROP OFF AND LOAD,PROCEED AND TURN RIGHT INTO POLOMETSI STREET, DROP OFF AND LOAD,TURN RIGHT INTO MOLOKOLOKO STREET DROP OFF AND LOAD,PROCEED TURN RIGHT INTO HINTER LAND DRIVE,PROCEED AND PASS HANS STRYDOM ROAD, DROP OFF AND LOAD,PROCEED AND CHANGE INTO MOHWELERENG STREET PROCEED UP TO HANS STRYDOM ROAD DROP OFF AND LOAD.

RETURN BACK USING THE SAME ROUTES LOAD.

7.1.1.8. DENNEBOOM STATION MAIN TAXI RANK (Origin), SHELL GARAGE\PHOMOLONG\EXT 6 TEMPORARY ALLOCATED TAXI RANK (Destination) - GPTSHMATA1909(1001MY1000GX00052075)FROM DENNEBOOM STATION MAIN TAXI RANK, LOAD, TURN RIGHT INTO TSAMAYA ROAD PROCEED AND TURN RIGHT INTO HINTER LAND DRIVE PROCEED AND PASS HANS STRYDOM ROAD, DROP OFF AND LOAD,PROCEED AND CHANGE INTO MOHWELERENG STREET PROCEED UP TO HANS STRYDOM ROAD DROP OFF AND LOAD.

RETURN1:

FROM MAHWELERENG TURN LEFT INTO HANS STRYDOM ROAD, PROCEED TURN RIGHT INTO HINTER LAND DRIVE, PROCEED TURN LEFT INTO TSAMAYA ROAD PROCEED TURN LEFT INTO DENNEBOOM MAIN TAXI RANK, DROP OFF AND LOAD.

- 7.1.1.9. DENNEBOOM STATION MAIN TAXI RANK (Origin), LION BRIDGE\MOTIMALENYORA\EXT 4 TEMPORARY ALLOCATED TAXI RANK (Destination) - GPTSHMATA1910(1001MY1001MY00052076)FROM DENNEBOOM STATION MAIN TAXI RANK .TURN RIGHT INTO TSAMAYA ROAD PROCEED AND TURN RIGHT INTO PHIRI STREET PROCEED TURN LEFT INTO HINTER LAND DRIVE PROCEED AND TURN LEFT INTO BROADWAY DRIVE ,PROCEED AND JOIN PHATUDI STREET,PROCEED TURN LEFT INTO TSAMAYA ROAD ,PROCEED NAD TURN LEFT INTO THE DENNEBOOM MAIN TAXI RANK.DROP OFF AND LOAD.
- 7.1.1.1 DENNEBOOM STATION MAIN TAXI RANK (Origin), PHASE 5\RDP\LUSAKA\EXT11\EXT 5 TEMPORARY ALLOACTED TAXI RANK (Destination) - GPTSHMATA1911(1001MY1205RN00052079)FROM DENNEBOOM STATION MAIN TAXI RANK .TURN RIGHT INTO TSAMAYA ROAD PROCEED AND TURN RIGHT INTO SHILOBANE STREET DROP OFF AND LOAD,PROCEED TURN LEFT INTO HANS STRYDOM ROAD,PROCEED AND TURN RIGHT INTO HECTOR PIETERSON DRIVE DROP OFF AND LOAD.

RETURN BACK USING THE SAME ROUTES.

- 7.1.1.1 DENNEBOOM STATION MAIN TAXI RANK (Origin), MAHUBE\EXT10\EXT17 TEMPORARY ALLOCATED TAXI RANK (Destination) - GPTSHMATA1912(1001MY1000NP00052081)FROM DENNEBOOM STATION MAIN TAXI RANK .TURN RIGHT INTO TSAMAYA ROAD PROCEED AND TURN RIGHT INTO MALULEKE STREET, JOIN HANS STRYDOM,TURN LEFT IN TSAMAYA ROAD PROCEED AND TURN LEFT INTO DENNEBOOM STATION MAIN TAXI RANK.
- 7.1.1.1 DENNEBOOM STATION MAIN TAXI RANK (Origin), SANDS\MASEKO TEMPORARY ALLOCATED TAXI RANK (Destination) - GPTSHMATA1913(1001MY138EEQ00052086)FROM DENNEBOOM STATION MAIN TAXI RANK .TURN 2

RIGHT INTO TSAMAYA ROAD PROCEED AND TURN LEFT INTO DR REBEIRO DRIVE, TURN RIGHT INTO SHABANGU STREET, AND PROCEED PASS MASEKO SHOPPING CENTRE, PROCEED AND JOIN TSOMO STREET, TURN LEFT INTO SIBANDA STREET, DROP OFF AND LOAD PROCEED TO WATERKLOOF STREET.THEN JOIN TSAMAYA ROAD, DROP OFF AND LOAD, THE PROCEED TO DENNEBOOM STATION MAIN TAXI RANK,

RETURN BACK USING THE SAME ROUTES.

7.1.1.1 DENNEBOOM STATION MAIN TAXI RANK (Origin), SANDS\KUBONE TEMPORARY ALLOCATED TAXI RANK (Destination) - GPTSHMATA1914(1001MY138AP600052094)FROM DENNEBOOM STATION MAIN TAXI RANK .TURN LEFT INTO TSAMAYA ROAD ,TURN RIGHT INTO MAKHUBELA STREET,DROP OFF AND LOAD ,JOIN KUBONE STREET,PROCEED INTO H.M PITJE STREET,TURN LEFT INTO TSOMO STREET DROP OFF AND LOAD,PROCEED TO BALEBOGENG CENTRE,DROP OFF AND LOAD.

RETURN BACK USING THE SAME ROUTES.

7.1.1.1 DENNEBOOM STATION MAIN TAXI RANK (Origin), NEW ROAD\B3 TEMPORARY ALLOCATED TAXI RANK (Destination) - GPTSHMATA1915(1001MY13743Y00052095)FROM DENNEBOOM STATION MAIN TAXI RANK LOAD, TURN LEFT INTO TSAMAYA ROAD, TURN RIGHT INTO MAKHUBELA STREET, DROP OFF AND LOAD, TURN LEFT INTO SHABANGU STREET, DROP OFF AND LOAD, TURN RIGHT INTO SIBANDA STREET, DROP OFF AND LOAD, PROCEED AND TURN RIGHT INTO MASEHLE STREET, DROP OFF AND LOAD, TURN RIGHT INTO KUBONE STREET, DROP OFF AND LOAD,

RETURN

FROM KUBONE STREET, PROCEED INTO MAKHUBELA STREET, DROP OFF AND LOAD, PROCEED AND TURN LEFT INTO TSAMAYA ROAD, DROP OFF AND LOAD, TURN RIGHT INTO DENNEBOOM STATION MAIN TAXI RANK.DROP OFF AND LOAD.

7.1.1.1 DENNEBOOM/MAMELODI EAST TAXI RANK (Origin), WATERKLOOF VIA HYPERAMA (INFORMALTAXI RANK) (Destination) - GPTSHMATA1917(1001MY1205O400052097)FROM DENNEBOOM/MAMELODI EAST TAXI RANK LOAD, PROCEED INTO MASAKHANE ROAD, DROP OFF AND LOAD PROCEED AND JOIN WATLOO ROAD, DROP OFF AND LOAD, PROCEED AND JOIN WATER MEYER STREET, DROP OFF AND LOAD, TURN LEFT INTO GLENWOOD ROAD, DROP OFF AND LOAD PROCEED AND TURN RIGHT INTO INGERSOL ROAD DROP OFF AND LOAD, PROCEED AND JOIN LOIS AVENUE DROP OFF AND LOAD, PROCEED STRAIGHT AND TURN RIGHT INTO HYPERAMA SHOPPING CENTRE DROP OFF AND LOAD.

RETURN BACK THE SAME ROUTE TO DENNEBOOM/ MAMELODI EAST TAXI RANK DROP OFF AND LOAD.

7.1.1.1 DENNEBOOM/MAMELODI EAST TAXI RANK (Origin), WATERKLOOF VIA LYNWOOD ROAD (BROOKLYN SHOPPING CENTRE) (Destination) - GPTSHMATA1918(1001MY1205O400052098)FROM DENNEBOOM/MAMELODI EAST TAXI RANK LOAD, PROCEED INTO MASAKHANE ROAD, PROCEED AND JOIN WATLOO ROAD, PROCEED AND JOIN WATER MEYER ROAD DROP OFF AND LOAD, PROCEED AND JOIN LYNBURG STREET DROP OFF AND LOAD, PROCEED AND TURN LEFT INTO GLENWOOD ROAD DROP OFF AND LOAD, TURN RIGHT INTO LYNWOOD ROAD DROP OFF AND LOAD, PROCEED STRAIGHT AND TURN LEFT INTO DUNCAN ROAD DROP OFF AND LOAD, TURN LEFT INTO CROWN STREET DROP OFF AND LOAD, PROCEED AND TURN RIGHT INTO BROOKLYN SHOPPING CENTRE DROP OFF AND LOAD.

RETURN BACK THE SAME ROUTE, DROP OFF AND LOAD.

7.1.1.1 DENNEBOOM/MAMELODI EAST TAXI RANK (Origin), ERASMUS KLOOF TAXI RANK (Destination) -GPTSHMATA1919(1001MY10011Q00052099)FROM DENNEBOOM/MAMELODI EAST TAXI RANK LOAD, PROCEED INTO MASAKHANE ROAD, TURN LEFT INTO SIMON VER MOOTEN ROAD DROP OFF AND LOAD, PROCEED STRAIGHT AND TURN LEFT INTO LYNWOOD ROAD DROP OFF AND LOAD, TURN RIGHT INTO HANS STRYDOM ROAD DROP OFF AND LOAD, PROCEED AND TURN LEFT INTO DELFY STREET DROP OFF AND LOAD, PROCEED AND TURN RIGHT INTO RUBEN STEIN ROAD DROP OFF AND LOAD, PROCEED STRAIGHT INTO ERASMUS KLOOF TAXI RANK DROP OFF AND LOAD.

RETURN BACK THE SAME ROUTE, AND DROPPING OFF AND LOAD.

7.1.1.1 DENNEBOOM/MAMELODI EAST TAXI RANK (Origin), MARABASTAD VIA GEZINA/SOUTPAN/CHAMBELIN (Destination) - GPTSHMATA1903A3(1001MY1001IF00052051)FROM MAMELODI EAST TAXI RANK, LOAD, TURN LEFT INTO TSAMAYA ROAD, TURN RIGHT INTO CROSS ROAD, PROCEED INTO LEDWABA STREET, PROCEED INTO SIBANDA STREET, TURN RIGHT INTO TSAMAYA ROAD, PASS DENNEBOOM TAXI RANK, PROCEED TO

STORMVEOL ROAD, PROCEED TO MICHAEL BRINK STREET, TURN LEFT INTO D.F. MALAN, TURN RIGHT INTO H.F. VERWOED DRIVE, PROCEED AND TURN RIGHT INTO DR SALVAGE ROAD, PROCEED TURN LEFT INTO BLOED STREET, PROCEED TURN RIGHT INTO JERUSALEM STREET, PROCEED AND ENTER JERUSALEM TAXI RANK, OFFLOAD AND LOAD ALL THE WAY.

RETURN ROUTE:

FROM JERUSALEM TAXI RANK, LOAD, PROCEED TO BOOM STREET, PROCEED AND TURN LEFT INTO DR SALVAGE STREET. PROCEED AND TURN LEFT INTO VOORTREKKER ROAD, PROCEED TURN RIGHT INTO FREDERIKA STREET, PROCEED AND TURN RIGHT INTO FRATES STREET, PROCEED AND TURN LEFT INTO MICHAEL BRINK, PROCEED TO STORMVOEL ROAD, PROCEED AND TURN RIGHT INTO MASAKHANE ROAD. PROCEED INTO TSAMAYA ROAD, TURN LEFT INTO SIBANDA STREET, TURN RIGHT INTO LEDWABA STREET, PROCEED INTO CROSS ROAD, PROCEED AND TURN LEFT INTO TSAMAYA ROAD, PROCEED AND ENTER MAMELODI EAST TAXI RANK, OFFLOAD AND ALL THE WAY.

7.1.1.1 DENNEBOOM/MAMELODI EAST TAXI RANK (Origin), SILVERLAKE TEMORARY ALLOCATED TAXI RANK (Destination) - GPTSHMATA1920A1(1001MY1000MM00052113)FROM DENNEBOOM/MAMELODI EAST TAXI RANK LOAD, PROCEED INTO MASAKHANE ROAD, PROCEED AND JOIN SIMON VER MOOTEN ROAD DROP OFF AND LOAD. PROCEED AND TURN LEFT INTO OLD PRETORIA ROAD DROP OFF AND LOAD, PROCEED AND TURN RIGHT INTO LIBERTAS ROAD DROP OFF AND LOAD, PROCEED AND TURN LEFT INTO STELLENBERG ROAD DROP OFF AND LOAD, PROCEED AND PASS HANSDRIJDOM ROAD, PROCEED INTO TRADE CENTRE DROP OFF AND LOAD.

RETURN BACK THE SAME ROUTE, DROP OFF AND LOAD.

7.1.1.2 DENNEBOOM/MAMELODI EAST TAXI RANK (Origin), CONSTANTIA PARK TEMPORARY ALLOCATED TAXI RANK (Destination) - GPTSHMATA1921(1001MY1205OE00052114)FROM DENNEBOOM/MAMELODI EAST TAXI RANK LOAD, PROCEED AND JOIN MASAKHANE ROAD, PROCEED AND JOIN SIMON VER MOOTEN ROAD DROP OFF AND LOAD, PROCEED AND TURN RIGHT INTO LYNWOOD ROAD DROP OFF AND LOAD, PROCEED AND TURN LEFT INTO GENERAL LOUIS BOTHA AVENUE DROP OFF AND LOAD, PROCEED STRAIGHT AND TURN LEFT INTO ATTER BURY ROAD DROP OFF AND LOAD, PROCEED TURN RIGHT INTO WINDSOR DRIVE DROP OFF AND LOAD, PROCEED AND TURN RIGHT INTO JAQUELINE STREET DROP OFF AND LOAD, PROCEED TURN LEFT INTO SERENE STREET DROP OFF AND LOAD, PROCEED AND TURN LEFT INTO ISIE SMUTS STREET DROP OFF AND LOAD, PROCEED AND TURN LEFT INTO DUVERNOY STREET DROP OFF AND LOAD, PROCEED STRAIGHT INTO CONSTANTIA PARK TEMPORARY ALLOCATED TAXI RANK DROP OFF AND LOAD.

RETURN BACK THE SAME ROUTE, DROP OFF AND LOAD.

7.1.1.2 DENNEBOOM/MAMELODI EAST TAXI RANK (Origin), ELARDUSPARK VIA MORELETA PARK TEMPORARY ALLOCATED TAXI RANK (Destination) - GPTSHMATA1922(1001MY1205MT00052115)FROM DENNEBOOM/MAMELODI EAST TAXI RANK LOAD, PROCEED AND JOIN MASAKHANE ROAD, PROCEED AND JOIN WATLOO ROAD, PROCEED AND JOIN WATER MEYER STREET DROP OFF AND LOAD, PROCEED AND TURN RIGHT INTO CUSSONIA STREET DROP OFF AND LOAD, PROCEED AND TURN LEFT INTO MEIRING NAUDE STREET DROP OFF AND LOAD, PROCEED AND CROSS LYNWOOD ROAD, PROCEED STRAIGHT INTO N1 SOUTH, PROCEED STRIAGHT AND TURN LEFT INTO DELMAS OFF RAMP, TURN RIGHT INTO ELARDUS PARK SHOPPING CENTRE DROP OFF AND LOAD.

RETURN BACK THE SAME ROUTE, DROP OFF AND LOAD.

7.1.1.2 DENNEBOOM/MAMELODI EAST TAXI RANK (Origin), WOODLOANDS/MORELETA EAST TEMPORARY ALLOCATED TAXI RANK (Destination) - GPTSHMATA1923(1001MY1205MW00052116)FROM DENNEBOOM/MAMELODI EAST TAXI RANK LOAD, PROCEED AND JOIN MASAKHANE ROAD, TURN LEFT INTO SIMON VER MOOTEN ROAD DROP OFF AND LOAD, PROCEED AND TURN LEFT INTO OLD PRETORIA ROAD DROP OFF AND LOAD, PROCEED TURN RIGHT INTO LIBERTAS ROAD DROP OFF AND LOAD, PROCEED TURN LEFT INTO STELLENBERG AVENUE DROP OFF AND LOAD, PROCEED AND TURN RIGHT INTO HANS STRYDOM ROAD DROP OFF AND LOAD, PROCEED AND TURN LEFT INTO OLYMPUS DRIVE DROP OFF AND LOAD, PROCEED AND JOIN DEVILLE BOIS MARVIL DRIVE DROP OFF AND LOAD, PROCEED AND PASS WOOD LANDS BOULEVARD AND GOLF COURT DROP OFF AND LOAD, PROCEED STRAIGHT UPTO OLIVEWOOD CENTRE DROP OFF AND LOAD, PROCEED STRAIGHT UPTO ELARDUS PARK SHOPPING CENTRE DROP OFF AND LOAD.

RETURN BACK THE SAME ROUTE, DROP OFF AND LOAD.

7.1.1.2 DENNEBOOM/MAMELODI EAST TAXI RANK (Origin), ONBEKEND/WELBEKEND TEMPORARY ALLOCATED TAXI RANK (Destination) - GPTSHMATA1924(1001MY1205UD00052118)FROM DENNEBOOM/MAMELODI EAST TAXI RANK LOAD, PROCEED AND JOIN MASAKHANE ROAD, PROCEED AND JOIN SIMON VER MOOTEN ROAD DROP 4

OFF AND LOAD, PROCEED AND TURN LEFT INTO LYWOOD ROAD DROP OFF AND LOAD, PROCEED AND TURN RIGHT INTO HANS STRYDOM ROAD DROP OFF AND LOAD, PROCEED AND TURN LEFT INTO GARSFONTEIN ROAD DROP OFF AND LOAD, PROCEED AND PASS PRETORIA EAST HOSPITAL DROP OFF AND LOAD, PASS WOODLANDS BOULEVARD, MOOIKLOOF, RIETFONTIEN, GROOTFONTEIN, TIERPOORT, PROCEED AND TURN LEFT INTO R25 TO BRONKHORSPRUIT, PROCEED AND TURN LEFT INTO M6(LYNWOOD ROAD) DROP OFF AND LOAD.

RETURN BACK THE SAME ROUTE, DROP OFF AND LOAD.

7.1.1.2 DENNEBOOM/MAMELODI EAST TAXI RANK (Origin), BROOKLYN TAXI RANK (Destination) -

GPTSHMATA1925(1001MY1000L300052119)FROM DENNEBOOM/MAMELODI EAST TAXI RANK LOAD, PROCEED AND JOIN MASAKHANE ROAD, PROCEED AND JOIN SIMON VER MOOTEN ROAD DROP OFF AND LOAD, PROCEED AND TURN RIGHT INTO N4, TO PRETORIA, PROCEED AND TURN LEFT INTO GORDON ROAD DROP OFF AND LOAD, PROCEED AND JOIN DUNCAN ROAD DROP OFF AND LOAD, PROCEED UPTO BROOKLYN SHOPPING CENTRE TAXI RANK DROP OFF AND LOAD.

RETURN ROUTE:

FROM BROOKLYN SHOPPING CENTRE TAXI RANK LOAD, PROCEED INTO DUNCAN STREET, PROCEED AND TURN RIGHT INTO LYNWOOD ROAD DROP OFF AND LOAD, PROCEED AND TURN LEFT INTO LYNBURN ROAD DROP OFF AND LOAD, PROCEED TURN RIGHT INTO WATER MEYER STREET DROP OFF AND LOAD, PROCEED AND JOIN WATLOO ROAD, TURN LEFT INTO ZASM ROAD, PROCEED STRAIGHT INTO DENNEBOOM/MAMELODI EAST TAXI RANK.

7.1.1.2 DENNEBOOM/MAMELODI EAST TAXI RANK (Origin), CENTURION TAXI RANK (Destination) -GPTSHMATA1926(1001MY1001KT00052120)FROM DENNEBOOM/MAMELODI EAST MAIN TAXI RANK, LOAD, PROCEED INTO MASAKHANE ROAD, PROCEED INTO WATLOO ROAD, PROCEED INTO WATERMEYER ROAD, PROCEED AND TURN RIGHT INTO N4 WEST, PROCEED ANDD TURN LEFT INTO N1 SOUTH, PROCEED AND OFFRAMP LEFT INTO JOHN VOSTER DRIVE, PROCEED AND TURN RIGHT INTO LENCHEN AVENUE, TURN LEFT INTO SOUTH STREET, TURN LEFT INTO CENTURION MAIN TAXI RANK, OFFLOAD AND LOAD.

RETURN TRIP.

FROM CENTURION MAIN TAXI RANK, LOAD, TURN RIGHT INTO SOUTH STREET, PROCEED AND TURN RIGHT INTO HEUEEL STREET, PROCEED AND TURN LEFT INTO JOHN VOSTER DRIVE, PROCEED AND TURN LEFT INTO N1 NORTH, PROCEED AND TURN LEFT INTO N4 EAST, PROCEED AND TURN LEFT INTO WATERMEYER ROAD, PROCEED AINTO WATLOO ROAD, TURN LEFT INTO ZASM STREET, PROCEED AND TURN RIGHT INTO MASAKHANE ROAD, PROCEED AND ENTER DENNEBOOM STATION MAIN TAXI RANK, OFFLOAD AND LOAD,

7.1.1.2 DENNEBOOM/MAMELODI EAST TAXI RANK (Origin), MIDRAND/ALEXANDRA/SANDTON CITY (Destination) -GPTSHMATA1927(1001MY1001KO10052121)FROM DENNEBOOM/MAMELODI EAST MAIN TAXI RANK, LOAD, PROCEED INTO MASAKHANE ROAD, PROCEED INTO WATLOO ROAD, PROCEED STRAIGHT INTO WATERMEYER ROAD, PROCEED AND TURN RIGHT INTO N4 WEST, PROCEED AND TURN LEFT N1 SOUTH, PROCEED AND PASS CENTURION, PROCEED TURN LEFT INTO OLD JOHANNESBURG ROAD, PROCEED AND TURN RIGHT INTO BRAKFONTEIN ROAD, PROCEED AND TURN LEFT INTO OLD JOHANNESBURG ROAD PROCEED AND TURN RIGHT INTO R562 WEST, TURN LEFT INTO NOORDWYK LEYER ROAD, PLROCEED AND TURN LEFT INTO VODACOM BOULEVARD, OFFLOAD ONLY, TURN BACK INTO BOULEVARD ROAD, PROCEED AND TURN LEFT INTO NOORDWYK LEYER ROAD, PROCEED AND TURN LEFT INTO NEW ROAD AVENUE, PROCEED AND TURN RIGHT INTO OLD PRETORIA MAIN ROAD, PROCEED AND TURN LEFT INTO SUID STREET, PROCEED INTO MIDRAND TAXI RANK, OFFLOAD ONLY, TURN RIGHT INTO SUID STREET, TURN LEFT INTO OLD PRETORIA MAIN ROAD, PROCEED AND TURN RIGHT INTO ALLENDALE ROAD, TURN LEFT MI SOUTH PROCEED AND OFFRAMP LEFT INTO WOODMEAD ROAD, PROCEED AND TURN LEFT INTO WOODMEAD DRIVE, PROCEED AND TURN RIGHT INTO PRETORIA MAIN ROAD. PROCEED AND TURN LEFT INTO WATT AVENUE. PROCEED AND TURN LEFT INTO THIRD AVENUE, PROCEED INTO ALEXANDER MAIN TAXI RANK, OFFLOAD ONLY, PROCEED AND TURN RIGHT INTO THIRD AVENUE, PROCEED AND TURN LEFT INTO OLD PRETORIA MAIN ROAD, PROCEED AND TURN RIGHT INTO M85 (ARTRIGHT DRIVE), PROCEED AND TURN LEFT INTO KATHERINE AVENUE, TURN RIGHT SANDTON CITY MAIN TAXI RANK, OFFLOAD AND LOAD.

RETURN BACK USING SAME ROUTE.

7.1.1.2 DENNEBOOM/MAMELODI EAST TAXI RANK (Origin), HAMMANSKRAAL/KOPANONG MAIN TAXI RANK (Destination) - GPTSHMATA1928(1001MY1001N100052122)FROM DENNEBOOM STATION MAIN TAXI RANK, LOAD, TURN LEFT INTO TSAMAYA ROAD, PROCEED STRAIGHT INTO STORMVOEL STREET, PROCEED AND TURN RIGHT INTO N1 NORTH, PROCEED TURN LEFT AT WALLMANSTHAL OFF RAMP, TURN RIGHT INTO R101 NORTH, PROCEED AND CROSS DOUGLAS ROAD, PROCEED AND TURN LEFT INTO HAMMANSKRAAL/KOPANONG MAIN TAXI RANK.

FROM HAMMANSKRAAL KOPANONG MAIN TAXI RANK, LOAD, TURN RIGHT INTO HERMAN STREET, TURN RIGHT INTO R101, TURN LEFT TOWARDS WALLMANSTHAL ROAD, PROCEED AND TURN RIGHT INTO N1 SOUTH, PROCEED AND TURN LEFT INTO STORMVOEL/MAMELODI OFF RAMP, PROCEED AND TURN LEFT STORMVOEL ROAD, PROCEED AND TURN RIGHT INTO MASAKHANE ROAD, TURN RIGHT INTO ZASM STREET, PROCEE INTO DENNEBOOM MAIN TAXI RANK. OFFLOAD AND LOAD

7.1.1.2 DENNEBOOM STATION MAIN TAXI RANK (Origin), EKANGALA TEMPORARY ALLOCATED TAXI RANK (Destination) - GPTSHMATA1929(1001MY1201D410052123)FROM DENNEBOOM STATION LOAD, TURN RIGHT INTO TSAMAYA ROAD, PROCEED AND TURN LEFT INTO BAVIAAN ROAD,PROCEED AND RIGHT INTO CULLINAN ROAD, PROCEED AND PASS CULLINAN SHOPPING CENTRE, PROCEED AND TURN LEFT INTO BRONKORSPRUIT ROAD, PROCEED AND TURN RIGHT INTO EKANGALA TAXI RANK, OFFLOAD AND LOAD.

RETURN SAME ROUTE

7.1.1.2 DENNEBOOM/MAMELODI EAST TAXI RANK (Origin), WONDERBOOM STATION/WONDERPARK/ROSSLYN (Destination) - GPTSHMATA1931(1001MY1000N800052124)FROM DENNEBOOM/MAMELODI EAST TAXI RANK LOAD, INTO TSAMAYA ROAD PROCEED AND JOIN STORMVOEL PROCEED TURN RIGHT INTO N1 TO PIETERSBURG PROCEED TURN LEFT INTO ZAMBESI DRIVE PROCEED PASS KOLONADE, SINOVILLE PROCEED AND TURN RIGHT INTO LAVENDER ROAD, TURN LEFT INTO ONDERSTEPOORT ROAD TURN LEFT INTO M1 TO PRETORIA PROCEED UPTO WONDERBOOM STATION DROP OFF AND LOAD, TURN RIGHT INTO RACHEL DE BEER STREET PROCEED PASS THERESA PARK DROP OFF, PROCEED ON RACHEL DE BEER, PROCEED AND JOIN BRITS ROAD, CROSS OVER (R80) MABOPANE HIGHWAY TURN RIGHT INTO HEINRICH AVENUE TURN RIGHT INTO WONDERPARK SHOPPING CENTRE DROP OFF AND LOAD, FROM WONDERPARK SHOPPING CENTRE TURN LEFT INTO HEINRICH AVENUE TURN LEFT INTO R80 MABOPANE HIGHWAY PROCEED UNTIL AT ROSSLYN OFF RAMP TURN LEFT INTO BRITS ROAD PROCEED AND JOIN ROSSLYN ROAD INTO ROSSLYN SHOPPING CENTRE DROP OFF AND LOAD,

RETURN BACK SAME ROUTE TO WONDERBOOM STATION, TURN RIGHT INTO ONDERSTEPOORT ROAD PROCEED AND TURN RIGHT INTO LAVENDER ROAD PROCEED AND TURN LEFT INTO ZAMBESI ROAD PROCEED, PASS SINOVILLE, PASS KOLONADE PROCEED AND TURN RIGHT INTO N1 SOUTH PROCEED AND TURN LEFT INTO STORNVOEL / MAMELODI OFF RAMP PROCEED AND TURN LEFT STORMVOEL ROAD TURN RIGHT INTO MASAKHANE ROAD TURN RIGHT INTO ZASM STREET, TURN RIGHT INTO DENNEBOOM STATION DROP OFF.

7.1.1.3 DENNEBOOM/MAMELODI EAST TAXI RANK (Origin), WONDERBOOM STATION/WONDERPARK/ROSSLYN (Destination) - GPTSHMATA1931A1(1001MY1000N900052125)FROM DENNEBOOM/MAMELODI EAST TAXI RANK LOAD, INTO TSAMAYA ROAD PROCEED AND JOIN STORMVOEL PROCEED TURN RIGHT INTO N1 TO PIETERSBURG PROCEED TURN LEFT INTO ZAMBESI DRIVE PROCEED PASS KOLONADE, SINOVILLE PROCEED AND TURN RIGHT INTO LAVENDER ROAD, TURN LEFT INTO ONDERSTEPOORT, PROCEED AND PASS AKASIA, PROCEED AND JOIN BRITS ROAD PROCEED AND JOIN ROSSELYN ROAD, PROCEED STRAIGHT INTO ROSSLYN TAXI RANK DROP OFF AND LOAD.

RETURN BACK THE SAME ROUTE. DROP OFF AND LOAD.

7.1.1.3 DENNEBOOM/MAMELODI EAST TAXI RANK (Origin), TEMBISA OAKMOOR TAXI RANK (Destination) -GPTSHMATA1932(1001MY1001MK10052126)FROM DENNEBOOM/MAMELODI EAST TAXI RANK LOAD, PROCEED AND JOIN MASAKHANE ROAD, PROCEED AND JOIN WATLOO ROAD, PROCEED AND JOIN WATER MEYER ROAD, TURN RIGHT INTO N4 WEST, PROCEED AND TURN LEFT INTO N1 SOUTH, PROCEED TURN LEFT INTO JAN SMUTS OFF RAMP (R21) PROCEED AND TURN LEFT INTO OLIFANTSFONTEIN OFF RAMP, TURN RIGHT OLD KEMPTON PARK ROAD DROP OFF, PROCEED STRAIGHT AND TURN LEFT INTO OLD KEMPTON PARK DROP OFF ROAD, TURN RIGHT INTO TEMBISA SOUTH ROAD DROP OFF, PROCEED AND TURN LEFT INTO BRIAN MAZIBUKO STREET DROP OFF, PROCEED STRAIGHT INTO TEMBISA OAKMOOR TAXI RANK DROP OFF AND LOAD.

RETURN BACK THE SAME ROUTE.

7.1.1.3 DENNEBOOM/MAMELODI EAST TAXI RANK (Origin), TEMBISA OAKMOOR TAXI RANK (Destination) -GPTSHMATA1932A1(1001MY1001MK10052127)FROM DENNEBOOM/MAMELODI EAST TAXI RANK LOAD, PROCEED AND JOIN MASAKHANE ROAD, PROCEED AND JOIN WATLOO ROAD, PROCEED AND JOIN WATER MEYER ROAD, TURN RIGHT INTO N4 WEST, PROCEED AND TURN LEFT INTO N1 SOUTH, PROCEED TURN LEFT INTO BOTHA AVENUE, DROP OFF AT IRENE STATION, PROCEED AND JOIN IRENE ROAD, PROCEED STRAIGHT UNTIL AT OLIFANTS FONTEIN ROAD DROP OFF, PROCEED AND PASS TEMBISA HOSPITAL DROP OFF, PROCEED AND JOIN BRIAN MAZIBUKO STREET, PROCEED STRAIGHT INTO TEMBISA OAKMOOR TAXI RANK DROP OFF AND LOAD. RETURN BACK THE SAME ROUTE.

7.1.1.3 DENNEBOOM/MAMELODI EAST TAXI RANK (Origin), MARABASTAD VIA GEZINA/SOUTPAN/CHAMBELIN (Destination) - GPTSHMATA1903A2(1001MY1001IF00052045)FROM DENNEBOOM TAXI RANK, TURN RIGHT INTO TSAMAYA ROAD, PROCEED TO STORMVOEL ROAD,PROCEED TO MICHAEL BRINK, TURN LEFT INTO CHAMBERLIAN ROAD, PROCEED TURN RIGHT INTO SOUTPAN ROAD,PROCEED TO BLOED STREET, OFFLOAD ONLY, TURN RIGHT INTO JERUSALEM STREET, PROCEED AND ENTER JERUSALEM TAXI RANK, OFFLOAD AND LOAD ALL THE WAY.

RETURN ROUTE:

FROM JERUSALEM TAXI RANK, LOAD, TURN RIGHT INTO BOOM STREET, PROCEED TO DR SALVAGE, PROCEED TO SOUTPAN ROAD, PROCEED AND TURN LEFT INTO SOUTPAN, PROCEED TO STORMVOEL, PROCEED TO MASAKHANE ROAD, PROCEED AND TURN RIGHT INTO ZASM STREET, TURN RIGHT INTO MASAKHANE STREET, PROCEED AND ENTER DENNEBOOM TAXI RANK, OFFLOAD AND LOAD ALL THE WAY

7.1.1.3 DENNEBOOM/MAMELODI EAST TAXI RANK (Origin), MARABASTAD VIA GEZINA/SOUTPAN/CHAMBELIN (Destination) - GPTSHMATA1903A1(1001MY1001IF00052044)FROM DENNEBOOM TAXI RANK, LOAD, TURN LEFT INTO TSAMAYA ROAD, PROCEED TO STORMVOEL, PROCEED AND TURN LEFT INTO SOUTPAN ROAD, PROCEED TO BLOED STREET, OFFLOAD ONLY, TURN RIGHT INTO JERUSALEM STREET, PROCEED AND ENTER JERUSALEM TAXI RANK, OFFLOAD AND LOAD ALL THE WAY.

RETURN ROUTE:

FROM JERUSALEM TAXI RANK, LOAD, TURN RIGHT INTO BOOM STREET, PROCEED TO DR SALVAGE, PROCEED TO SOUTPAN ROAD, PROCEED AND TURN LEFT INTO SOUTPAN, PROCEED INTO MICHAEL BRINK, PROCEED TO STORMVOEL, PROCEED TO MASAKHANE ROAD, PROCEED AND TURN RIGHT INTO ZASM STREET, TURN RIGHT INTO MASAKHANE STREET, PROCEED AND ENTER DENNEBOOM TAXI RANK, OFFLOAD AND LOAD ALL THE WAY.

7.1.1.3 DENNEBOOM/MAMELODI EAST TAXI RANK (Origin), MARABASTAD VIA GEZINA/SOUTPAN/CHAMBELIN (Destination) - GPTSHMATA1903(1001MY1001IF00052042)(A) FROM DENNEBOOM TAXI RANK, LOAD, TURN LEFT INTO TSAMAYA ROAD, PROCEED TO STORMVEOL ROAD, PROCEED TO MICHAEL BRINK STREET, TURN LEFT INTO D.F. MALAN, TURN RIGHT INTO H.F VERWOED DRIVE, PROCEED AND TURN RIGHT INTO DR SALVAGE ROAD, PROCEED TURN LEFT INTO BLOED STREET, PROCEED TURN RIGHT INTO JERUSALEM STREET, PROCEED AND ENTER JERUSALEM TAXI RANK, OFFLOAD AND LOAD ALL THE WAY.

RETURN ROUTE:

FROM JERUSALEM TAXI RANK, LOAD, PROCEED TO BOOM STREET, PROCEED AND TURN LEFT INTO DR SALVAGE STREET, PROCEED AND TURN LEFT INTO VOORTREKKER ROAD, PROCEED TURN RIGHT INTO FREDERIKA STREET, PROCEED AND STURN RIGHT INTO FRATES STREET, PROCED AND TURN LEFT INTO MICHAEL BRIK, PROCEED TO STORMVOEL ROAD, PROCEED AND TURN RIGHT INTO MASAKHANE ROAD, PROCEED AND TURN RIGHT INTO ZASM STREET, TURN RIGHT INTO MASAKHANE STREET, PROCEED AND ENTER DENNEBOOM TAXI RANK, OFFLOAD AND LOAD ALL THE WAY.

7.1.1.3 DENNEBOOM STATION MAIN TAXI RANK (Origin), BOSMAN STATION TAXI RANK (Destination) -GPTSHMATA1902(1001MY1001K100052041)FROM DENNEBOOM STATION MAIN TAXI RANK, LOAD, PROCEED STRAIGHT INTO MASAKHANE ROAD, PROCEED STRAIGHT INTO WATLOO ROAD, PROCEED STRAIGHT INTO WATERMEYER ROAD, PROCEED AND TURN RIGHT INTO N4 WEST, PROCEED STRAIGHT INTO PRETORIUS STREET, PROCEED AND TURN LEFT INTO GORDON ROAD, LOAD AND OFFLOAD, PROCEED AND TURN RIGHT INTO DUNCAN STREET, OFFLOAD ONLY, PROCEED AND TURN RIGHT INTO LYNWOOD ROAD, LOAD AND OFFLOAD, PROCEED AND TURN RIGHT INTO PARK STREET, OFFLOAD, PROCEED AND PASS LOFTUS STADIUM, PROCEED AND TURN LEFT INTO ANDRIES STREET OFFLOAD PROCEED AND TURN RIGHT INTO BOSMAN STATION MAIN TAXI RANK, LOAD AND OFFLOAD.

RETURN USING SAME ROUTE:

7.1.1.3 DENNEBOOM\MAMELODI MAIN TAXI RANK (Origin), PRETORIA CBD (Destination) -GPTSHMATA1901A1(1001MY1001OL00052038)ALTERNATIVE 1. FROM DENNEBOOM STATION MAIN TAXI RANK, PROCEED AND JOIN PRETORIUS STREET, COLBAYN, PROCEED AND TURN LEFT INTO HEMILTON ROAD, TURN RIGHT IN EASLYN STREET, PROCEED TO SUNNYSIDE, JOIN SKINNER STREET, TURN RIGHT VAN DER WALT STRET, PROCEED INTO BLOED STREET, PROCEED TO BLOED STREET MAIN TAXI RANK, OFFLOAD ONLY,

RETURN ROUTE: FROM BLOED STREET MAIN TAXI RANK, TURN RIGHT INTO BOOM STREET, TURN RIGHT INTO PRINSLOO

STREET, LOAD, PROCEED AND TURN LEFT INTO SCHOEMAN STREET, PROCEED STRAIGHT INTO N4 EAST, TURN LEFT INTO WATERMEYER STREET, PROCEED STRAIGHT INTO WATLOO ROAD, PROCEED AND TURN LEFT INTO ZASM STREET, PROCEED AND TURN RIGHT INTO MASAKHANE STREET, PROCEED AND ENTER DENNEBOOM STATION MAIN TAXI RANK. OFFLOAD AND LOAD.

7.1.1.3 DENNEBOOM STATION MAIN TAXI RANK (Origin), PRETORIA BLOED STREET MAIN TAXI RANK (Destination) -GPTSHMATA1901(1001MY1001OL00052037)FROM DENNEBOOM/MAMELODI EAST TAXI RANK, LOAD, TURN LEFT INTO TSAMAYA ROAD,PROCEED TO WATLOO ROAD, TURN RIGHT INTO OLD PRETORIA ROAD, PROCEED INTO CHURCH STREET, PROCEED AND TURN LEFT INTO PRINSLOO STREET,TURN RIGHT INTO PRETORIUS STREET, TURN RIGHT INTO VANDER WALT STREET, PROCEED AND TURN RIGHT INTO BLOED STREET TAXI RANK, OFFLOAD AND LOAD. OFFLOAD AND LOAD ALL THE WAY.

RETURN ROUTE:

FROM BLOED STREET MAIN TAXI RANK, LOAD, TURN RIGHT INTO PRINSLOO STREET, PROCEED AND TURN LEFT INTO VERMELEUN STREET, PROCEED INTO CHURCH STREET, PROCEED TO OLD PRETORIA ROAD, PROCEED AND TURN LEFT INTO WATLOO ROAD, TURN INTO ZASM STREET, TURN INTO MASAKHANE ROAD, PROCEED AND ENTER DENNEBOOM/ MAMELODI EAST TAXI RANK, OFFLOAD AND LOAD ALL THE WAY.

7.1.1.3 DENNEBOOM/MAMELODI EAST TAXI RANK (Origin), SILVERLAKE TEMORARY ALLOCATED TAXI RANK (Destination) - GPTSHMATA1920(1001MY1000MM00052112)FROM DENNEBOOM/MAMELODI EAST TAXI RANK LOAD, PROCEED AND JOIN MASAKHANE ROAD, PROCEED AND JOIN SIMON VER MOOTEN ROAD DROP OFF AND LOAD, PROCEED AND TURN LEFT INTO LYNWOOD ROAD DROP OFF AND LOAD, PROCEED AND PASS HANSDRIJDOM ROAD, PROCEED STRAIGHT INTO SILVERLAKE TEMPORARY ALLOCATED TAXI RANK DROP OFF AND LOAD.

RETURN

FROM SILVERLAKE TEMPORARY ALLOCATED TAXI RANK LOAD, PROCEED AND JOIN LYNWOOD ROAD, PROCEED STRAIGHT AND TURN RIGHT INTO SIMON VER MOOTEN ROAD DROP OFF AND LOAD, PROCEED AND JOIN ZASAM STREET DROP OFF AND LOAD, PROCEED AND TURN RIGHT INTO MASAKHANE ROAD, PROCEED INTO DENNEBOOM/MAMELODI EAST TAXI RANK.

7.1.1.4 DENNEBOOM STATION MAIN TAXI RANK (Origin), NELLMAPIUS\EXT1,2,3,4 (Destination) -GPTSHMATA1916(1001MY1001PO00052312)FROM DENNEBOOM STATION MAIN TAXI RANK .TURN LEFT INTO MASAKHANE ROAD,JOIN SIMON VERMOOTEN ROAD,DROP OFF AND LOAD,TURN LEFT INTO PRETORIA ROAD,TURN LEFT INTO LOV DRIVE AVENUE INTO NELLMAPIUS. DROP OFF AND LOAD.

RETURN BACK THE SAME ROUTES.

7.1.1.4 DENNEBOOM/MAMELODI EAST TAXI RANK (Origin), Cullinan (Oak Ave & R513) (Destination) -GPTSH(MATA)1930(1001QA1000Q210120460)FROM DENNEBOOM/ MAMELODI EAST TAXI RANK LOAD, TURN RIGHT INTO TSAMAYA ROAD, PROCEED AND TURN LEFT INTO BAVIAAN ROAD, PROCEED AND RIGHT INTO CULLINAN ROAD, PROCEED STRAIGHT INTO CULLINAN SHOPPING CENTRE DROP OFF AND LOAD, AND RETURN BACK SAME ROUTE TO DENNEBOOM /MAMELODI EAST TAXI RANK.

ASSOCIATION

5) 1 x 13 (Seating)

3) 1173 WOODLANDS, QUEENSWOOD, PRETORIA, 0186 MAMELODI AMALGAMATED TAXI

Gazette Number: GPGTSHW 652 (29 Apr 2014)

- 1) AOGPGP0114866 2) EA PROZESKY 7410095200089
- 4) LGPGP0124458 Transfer of OL
- 6)
- 7.1.) Proposed List of Routes
- 7.1.1.) Minibus taxi-type service
- 7.1.1.1. DENNEBOOM/MAMELODI EAST TAXI RANK (Origin), MARABASTAD VIA GEZINA/SOUTPAN/CHAMBELIN (Destination) - GPTSHMATA1903A4(1001MY1001IF00052052)FROM MAMELODI EAST TAXI RANK, LOAD, TURN LEFT INTO TSAMAYA ROAD, TURN RIGHT INTO CROSS ROAD, PROCEED INTO LEDWABA STREET, PROCEED INTO SIBANDA STREET, TURN RIGHT INTO TSAMAYA ROAD, PASS DENNEBOOM TAXI RANK, PROCEED TO STORMVEOL ROAD, TURN LEFT INTO SOUTPAN ROAD, PROCEED TO DR SALVAGE ROAD, PROCEED STRAIGHT INTO BLOED STREET, OFFLOAD AND LOAD, PROCEED AND TURN RIGHT INTO JERUSALEM STREET, PROCEED AND ENTER MARABASTAD MAIN TAXI RANK, OFFLOAD AND LOAD.

RETURN USING SAME ROUTE

7.1.1.2. NELLMAPIUS TAXI RANK (Origin), MARABASTAD\JERUSELEM TAXI RANK (Destination) -GPTSHMATA1904(1000PO1001IF00052069)FROM NELLMAPIUS TOWNSHIP MAIN TAXI RANK, LOAD, PROCEED TO ALWYN STREET, TURN RIGHT INTO OLD PRETORIA STREET,TURN RIGHT INTO HANS STRYDOM, TURN RIGHT INTO N4 WEST,PROCEED TO PRETORIUS STREET, PROCEED AND TURN RIGHT INTO BOSMAN STREET,PROCEED TURN LEFT INTO BLOEDSTREET, PROCEED TURN RIGHT INTO JERUSALEM STREET, PROCEED AND ENTER JERUSALEM TAXI RANK, OFFLOAD AND LOAD.

RETURN ROUTE:

FROM JERUSALEM TAXI RANK, LOAD, PROCEED TO BOOM STREET, PROCEED AND TURN RIGHTY INTO ANDRIES STREET, PROCEED AND TUR NLEFT INTO SCHOEMAN STREET, PROCEED TO N2 EAST, PROCEED, TURN HANS STRYDOM STREET, PROCEED AND TURN LEFT INTO OLD PRETORIA ROAD, PROCEED AND TURN ALWYN STREET, PROCEED AND ENTER NELLMAPIUS TOWN, OFFLAOD AND LOAD ALL THE WAY.

7.1.1.3. NELLMAPIUS MAIN TAXI RANK (Origin), PRINSLOO TEMPORARY ALLOCATED TAXI RANK (Destination) -GPTSHMATA1905(1000PN1000LT00052070)FROM NELLMAPIUS MAIN TAXI RANK, LOAD, PROCEED TO ALWYN STREET, TURN RIGHT INTO OLD PRETORIA ROAD, PROCEED TO CHURCH STREET, PROCEED AND TUR NLEFT IJNTO PRINSLOO STREET, TURN RIGHT INTO PRETORIA STREET, PROCEED AND TURN RIGHT INTO VANDERWALT STREET, PROCEED TO BLOED TAXI RANK, OFFLOAD, PROCEED AND TURN RIGHT INTO BOOM STREET, PROCEED INTO PRINSLOO STREET, AND ENTER PRINSLOO STREET TEMPORARY RANK, OFFLOAD AND LOAD ALL THE WAY.

RETURN ROUTE:

FROM PRINSLOO STREET TEMPORARY TAXI RANK, LOAD, PROCEED AND TURN LEFT INTO CHURCH STREET, PROCEED TO OLD PRETORIA ROAD, PROCEED AND TURN LEFT INTO ALWYN STREET, AND ENTER NELLMAPIUS TAXI RANK, OFFLOAD AND LOAD ALL THE WAY.

7.1.1.4. NELLMAPIUS MAIN TAXI RANK (Origin), BOSMAN STATION TAXI RANK (Destination) -GPTSHMATA1906(1000PN10012J00052071)FROM NELLMAPIUS TAXI RANK, LOAD, PROCEED TO ALWYN STREET, TURN LEFT INTO LESEDI STREET, PROCEED TO OLD PRETORIA ROAD, TURN LEFT INTO SIMON VERMOTEN, PROCEED AND TURN RIGHT INTO N4, PROCEED TO PRETORIUS STREET, TURN LEFT INTO PAUL KRUGER STREET,TURN RIGHT INTO SCHIDING STREET,PROCEED TO BOSMAN STATION, OFFLOAD,

RETURN BY TURNING RIGHT INTO JACOB MAREE STREET, TURN RIGHT INTO SCHOEMAN STREET, BACK INTO N4 EAST, PROCEED TURN LEFT INTO SIMON VERMOTEN, PROCEED AND TURN RIGHT INTO OLD PRETORIA ROAD, PROCEED AND ENTER NELLMAPIUS TAXI RANK, OFFLOAD AND LOAD ALL THE WAY.

7.1.1.5. NELLMAPIUS MAIN TAXI RANK (Origin), PRETORIA BLOED STREET MAIN TAXI RANK (Destination) -GPTSHMATA1907(1000PN1001OL00052072)FROM NELLMIPIUS TAXI RANK, LOAD, PROCEED INTO ALWYN STREET, TURN RIGHT INTO OLD PRETORIA ROAD, PROCEED AND TURN LEFT INTO WATERMEYER ROAD, PROCEED AND TURN RIGHT INTO N4 WEST, PROCEED TO PRETORIA STREET, PROCEED AND TURN RIGHT INTO BEATRICE STREET, PROCEEDAND TURN LEFT INTO DR SALVAGE ROAD, PROCEED TO BLOED STREET, OFFLOAD AND LOAD ALL THE WAY.

RETURN ROUTE:

FROM BLOED STREET, LOAD, TURN RIGHT INTO BOOM STREET, PROCEED AND TURN RIGHT INTO PRINSLOO STREET, PROCEED AND TURN RIGHT INOT PRINSLOO STREET, PROCEED AND TURN LEFT INTO WATERMEYER ROAD, PROCEED AND TURN RIGHT INTO PRETORIA ROAD, PROCEED AND TURN LEFT INTO

ALWYN STREET, PROCEED AND ENTER NELLMAPIUS TAXI RANK, OFFLOAD AND LOAD ALL THE WAY.

7.1.1.6. NELLMAPIUS MAIN TAXI RANK (Origin), PRETORIA BLOED STREET MAIN TAXI RANK (Destination) -GPTSHMATA1907A1(1000PN10010L00052073)FROM NELLMIPIUS TAXI RANK, LOAD, PROCEED ALWYN STREET, TURN RIGHT INTO OLD PRETORIA ROAD, PROCEED TRURN RIGHT INTO SILVERTON OAKLAND ROAD, PROCEED TO STORMVOEL ROAD, PROCEED TO MICHAEL BRINK ROAD, PROCEED AND TURN LEFT INTO H.F. VERWOED DRIVE, PROCEED AND TURN RIGHT INTO DOCTOR SAVAGE ROAD, PROCEDD TO BLOED STREET RANK OFFLOAD AND LOAD ALL THE WAY.

RETURN ROUTE:

FROM BLOED STREET TAXI RANK, TURN RIGHT INTO BOOM STREET, PROCEED TO DR SALVAGE ROAD, TURN LEFT INOT VOORTREKKER ROAD, PROCEED TURN RIGHT INTO FREDERIKA STREET, PROCEED AND TURN RIGHT INTO FRATES DRIVE, TURN LEFT INTO MICHAEL BRINK STREET, PROCEED TO STORMVOEL ROAD, PROCEED AND TURN RIGHT INTO SILVERTON AUCKLAND ROAD, PROCEED AND TURN RIGHT INTO PRETORIA ROAD, PROCEED AND TURN LEFT INTO ALWYN ROAD, PROCEED AND ENTER NELLMAPIUS TAXI RANK, OFFLOAD AND LOAD ALL THE WAY.

7.1.1.7. DENNEBOOM STATION MAIN TAXI RANK (Origin), BUFFERZONE/IKAGENG/PHOMOLONG/MAMELODI EXTENSION 6 TEMPORARY ALLOCATED TAXI RANK (Destination) -GPTSHMATA1908(1001MY1000GX00052074)FROM DENNEBOOM STATION MAIN TAXI RANK, LOAD, TURN RIGHT INTO TSAMAYA ROAD PROCEED INTO SERAPENG STREET, PASS MAMELODI DAY HOSPITAL PROCEED, TURN LEFT INTO MOTIMALENYORA STREET, DROP OFF AND LOAD,PROCEED AND TURN RIGHT INTO POLOMETSI STREET, DROP OFF AND LOAD,TURN RIGHT INTO MOLOKOLOKO STREET DROP OFF AND LOAD,PROCEED TURN RIGHT INTO HINTER LAND DRIVE,PROCEED AND PASS HANS STRYDOM ROAD, DROP OFF AND LOAD,PROCEED AND CHANGE INTO MOHWELERENG STREET PROCEED UP TO HANS STRYDOM ROAD DROP OFF AND LOAD.

RETURN BACK USING THE SAME ROUTES LOAD.

7.1.1.8. DENNEBOOM STATION MAIN TAXI RANK (Origin), SHELL GARAGE\PHOMOLONG\EXT 6 TEMPORARY ALLOCATED TAXI RANK (Destination) - GPTSHMATA1909(1001MY1000GX00052075)FROM DENNEBOOM STATION MAIN TAXI RANK, LOAD, TURN RIGHT INTO TSAMAYA ROAD PROCEED AND TURN RIGHT INTO HINTER LAND DRIVE PROCEED AND PASS HANS STRYDOM ROAD, DROP OFF AND LOAD,PROCEED AND CHANGE INTO MOHWELERENG STREET PROCEED UP TO HANS STRYDOM ROAD DROP OFF AND LOAD.

RETURN1:

FROM MAHWELERENG TURN LEFT INTO HANS STRYDOM ROAD, PROCEED TURN RIGHT INTO HINTER LAND DRIVE, PROCEED TURN LEFT INTO TSAMAYA ROAD PROCEED TURN LEFT INTO DENNEBOOM MAIN TAXI RANK, DROP OFF AND LOAD.

- 7.1.1.9. DENNEBOOM STATION MAIN TAXI RANK (Origin), LION BRIDGE\MOTIMALENYORA\EXT 4 TEMPORARY ALLOCATED TAXI RANK (Destination) - GPTSHMATA1910(1001MY1001MY00052076)FROM DENNEBOOM STATION MAIN TAXI RANK .TURN RIGHT INTO TSAMAYA ROAD PROCEED AND TURN RIGHT INTO PHIRI STREET PROCEED TURN LEFT INTO HINTER LAND DRIVE PROCEED AND TURN LEFT INTO BROADWAY DRIVE ,PROCEED AND JOIN PHATUDI STREET,PROCEED TURN LEFT INTO TSAMAYA ROAD ,PROCEED NAD TURN LEFT INTO THE DENNEBOOM MAIN TAXI RANK.DROP OFF AND LOAD.
- 7.1.1.1 DENNEBOOM STATION MAIN TAXI RANK (Origin), PHASE 5\RDP\LUSAKA\EXT11\EXT 5 TEMPORARY ALLOACTED TAXI RANK (Destination) - GPTSHMATA1911(1001MY1205RN00052079)FROM DENNEBOOM STATION MAIN TAXI RANK .TURN RIGHT INTO TSAMAYA ROAD PROCEED AND TURN RIGHT INTO SHILOBANE STREET DROP OFF AND LOAD,PROCEED TURN LEFT INTO HANS STRYDOM ROAD,PROCEED AND TURN RIGHT INTO HECTOR PIETERSON DRIVE DROP OFF AND LOAD.

RETURN BACK USING THE SAME ROUTES.

- 7.1.1.1 DENNEBOOM STATION MAIN TAXI RANK (Origin), MAHUBE\EXT10\EXT17 TEMPORARY ALLOCATED TAXI RANK (Destination) - GPTSHMATA1912(1001MY1000NP00052081)FROM DENNEBOOM STATION MAIN TAXI RANK .TURN RIGHT INTO TSAMAYA ROAD PROCEED AND TURN RIGHT INTO MALULEKE STREET, JOIN HANS STRYDOM,TURN LEFT IN TSAMAYA ROAD PROCEED AND TURN LEFT INTO DENNEBOOM STATION MAIN TAXI RANK.
- 7.1.1.1 DENNEBOOM STATION MAIN TAXI RANK (Origin), SANDS\MASEKO TEMPORARY ALLOCATED TAXI RANK (Destination) - GPTSHMATA1913(1001MY138EEQ00052086)FROM DENNEBOOM STATION MAIN TAXI RANK .TURN 2

RIGHT INTO TSAMAYA ROAD PROCEED AND TURN LEFT INTO DR REBEIRO DRIVE, TURN RIGHT INTO SHABANGU STREET, AND PROCEED PASS MASEKO SHOPPING CENTRE, PROCEED AND JOIN TSOMO STREET, TURN LEFT INTO SIBANDA STREET, DROP OFF AND LOAD PROCEED TO WATERKLOOF STREET.THEN JOIN TSAMAYA ROAD, DROP OFF AND LOAD, THE PROCEED TO DENNEBOOM STATION MAIN TAXI RANK,

RETURN BACK USING THE SAME ROUTES.

7.1.1.1 DENNEBOOM STATION MAIN TAXI RANK (Origin), SANDS\KUBONE TEMPORARY ALLOCATED TAXI RANK (Destination) - GPTSHMATA1914(1001MY138AP600052094)FROM DENNEBOOM STATION MAIN TAXI RANK .TURN LEFT INTO TSAMAYA ROAD ,TURN RIGHT INTO MAKHUBELA STREET,DROP OFF AND LOAD ,JOIN KUBONE STREET,PROCEED INTO H.M PITJE STREET,TURN LEFT INTO TSOMO STREET DROP OFF AND LOAD,PROCEED TO BALEBOGENG CENTRE,DROP OFF AND LOAD.

RETURN BACK USING THE SAME ROUTES.

7.1.1.1 DENNEBOOM STATION MAIN TAXI RANK (Origin), NEW ROAD\B3 TEMPORARY ALLOCATED TAXI RANK (Destination) - GPTSHMATA1915(1001MY13743Y00052095)FROM DENNEBOOM STATION MAIN TAXI RANK LOAD, TURN LEFT INTO TSAMAYA ROAD, TURN RIGHT INTO MAKHUBELA STREET, DROP OFF AND LOAD, TURN LEFT INTO SHABANGU STREET, DROP OFF AND LOAD, TURN RIGHT INTO SIBANDA STREET, DROP OFF AND LOAD, PROCEED AND TURN RIGHT INTO MASEHLE STREET, DROP OFF AND LOAD, TURN RIGHT INTO KUBONE STREET, DROP OFF AND LOAD,

RETURN

FROM KUBONE STREET, PROCEED INTO MAKHUBELA STREET, DROP OFF AND LOAD, PROCEED AND TURN LEFT INTO TSAMAYA ROAD, DROP OFF AND LOAD, TURN RIGHT INTO DENNEBOOM STATION MAIN TAXI RANK.DROP OFF AND LOAD.

7.1.1.1 DENNEBOOM/MAMELODI EAST TAXI RANK (Origin), WATERKLOOF VIA HYPERAMA (INFORMALTAXI RANK) (Destination) - GPTSHMATA1917(1001MY1205O400052097)FROM DENNEBOOM/MAMELODI EAST TAXI RANK LOAD, PROCEED INTO MASAKHANE ROAD, DROP OFF AND LOAD PROCEED AND JOIN WATLOO ROAD, DROP OFF AND LOAD, PROCEED AND JOIN WATER MEYER STREET, DROP OFF AND LOAD, TURN LEFT INTO GLENWOOD ROAD, DROP OFF AND LOAD PROCEED AND TURN RIGHT INTO INGERSOL ROAD DROP OFF AND LOAD, PROCEED AND JOIN LOIS AVENUE DROP OFF AND LOAD, PROCEED STRAIGHT AND TURN RIGHT INTO HYPERAMA SHOPPING CENTRE DROP OFF AND LOAD.

RETURN BACK THE SAME ROUTE TO DENNEBOOM/ MAMELODI EAST TAXI RANK DROP OFF AND LOAD.

7.1.1.1 DENNEBOOM/MAMELODI EAST TAXI RANK (Origin), WATERKLOOF VIA LYNWOOD ROAD (BROOKLYN SHOPPING CENTRE) (Destination) - GPTSHMATA1918(1001MY1205O400052098)FROM DENNEBOOM/MAMELODI EAST TAXI RANK LOAD, PROCEED INTO MASAKHANE ROAD, PROCEED AND JOIN WATLOO ROAD, PROCEED AND JOIN WATER MEYER ROAD DROP OFF AND LOAD, PROCEED AND JOIN LYNBURG STREET DROP OFF AND LOAD, PROCEED AND TURN LEFT INTO GLENWOOD ROAD DROP OFF AND LOAD, TURN RIGHT INTO LYNWOOD ROAD DROP OFF AND LOAD, PROCEED STRAIGHT AND TURN LEFT INTO DUNCAN ROAD DROP OFF AND LOAD, TURN LEFT INTO CROWN STREET DROP OFF AND LOAD, PROCEED AND TURN RIGHT INTO BROOKLYN SHOPPING CENTRE DROP OFF AND LOAD.

RETURN BACK THE SAME ROUTE, DROP OFF AND LOAD.

7.1.1.1 DENNEBOOM/MAMELODI EAST TAXI RANK (Origin), ERASMUS KLOOF TAXI RANK (Destination) -GPTSHMATA1919(1001MY10011Q00052099)FROM DENNEBOOM/MAMELODI EAST TAXI RANK LOAD, PROCEED INTO MASAKHANE ROAD, TURN LEFT INTO SIMON VER MOOTEN ROAD DROP OFF AND LOAD, PROCEED STRAIGHT AND TURN LEFT INTO LYNWOOD ROAD DROP OFF AND LOAD, TURN RIGHT INTO HANS STRYDOM ROAD DROP OFF AND LOAD, PROCEED AND TURN LEFT INTO DELFY STREET DROP OFF AND LOAD, PROCEED AND TURN RIGHT INTO RUBEN STEIN ROAD DROP OFF AND LOAD, PROCEED STRAIGHT INTO ERASMUS KLOOF TAXI RANK DROP OFF AND LOAD.

RETURN BACK THE SAME ROUTE, AND DROPPING OFF AND LOAD.

7.1.1.1 DENNEBOOM/MAMELODI EAST TAXI RANK (Origin), MARABASTAD VIA GEZINA/SOUTPAN/CHAMBELIN (Destination) - GPTSHMATA1903A3(1001MY1001IF00052051)FROM MAMELODI EAST TAXI RANK, LOAD, TURN LEFT INTO TSAMAYA ROAD, TURN RIGHT INTO CROSS ROAD, PROCEED INTO LEDWABA STREET, PROCEED INTO SIBANDA STREET, TURN RIGHT INTO TSAMAYA ROAD, PASS DENNEBOOM TAXI RANK, PROCEED TO

STORMVEOL ROAD, PROCEED TO MICHAEL BRINK STREET, TURN LEFT INTO D.F. MALAN, TURN RIGHT INTO H.F. VERWOED DRIVE, PROCEED AND TURN RIGHT INTO DR SALVAGE ROAD, PROCEED TURN LEFT INTO BLOED STREET, PROCEED TURN RIGHT INTO JERUSALEM STREET, PROCEED AND ENTER JERUSALEM TAXI RANK, OFFLOAD AND LOAD ALL THE WAY.

RETURN ROUTE:

FROM JERUSALEM TAXI RANK, LOAD, PROCEED TO BOOM STREET, PROCEED AND TURN LEFT INTO DR SALVAGE STREET, PROCEED AND TURN LEFT INTO VOORTREKKER ROAD, PROCEED TURN RIGHT INTO FREDERIKA STREET, PROCEED AND TURN RIGHT INTO FRATES STREET, PROCEED AND TURN LEFT INTO MICHAEL BRINK, PROCEED TO STORMVOEL ROAD, PROCEED AND TURN RIGHT INTO MASAKHANE ROAD, PROCEED INTO TSAMAYA ROAD, TURN LEFT INTO SIBANDA STREET, TURN RIGHT INTO LEDWABA STREET, PROCEED INTO CROSS ROAD, PROCEED AND TURN LEFT INTO TSAMAYA ROAD, PROCEED AND ENTER MAMELODI EAST TAXI RANK, OFFLOAD AND ALL THE WAY.

7.1.1.1 DENNEBOOM/MAMELODI EAST TAXI RANK (Origin), MARABASTAD VIA GEZINA/SOUTPAN/CHAMBELIN (Destination) - GPTSHMATA1903A2(1001MY1001IF00052045)FROM DENNEBOOM TAXI RANK, TURN RIGHT INTO TSAMAYA ROAD, PROCEED TO STORMVOEL ROAD,PROCEED TO MICHAEL BRINK, TURN LEFT INTO CHAMBERLIAN ROAD, PROCEED TURN RIGHT INTO SOUTPAN ROAD,PROCEED TO BLOED STREET, OFFLOAD ONLY, TURN RIGHT INTO JERUSALEM STREET, PROCEED AND ENTER JERUSALEM TAXI RANK, OFFLOAD AND LOAD ALL THE WAY.

RETURN ROUTE:

FROM JERUSALEM TAXI RANK, LOAD, TURN RIGHT INTO BOOM STREET, PROCEED TO DR SALVAGE, PROCEED TO SOUTPAN ROAD, PROCEED AND TURN LEFT INTO SOUTPAN, PROCEED TO STORMVOEL, PROCEED TO MASAKHANE ROAD, PROCEED AND TURN RIGHT INTO ZASM STREET, TURN RIGHT INTO MASAKHANE STREET, PROCEED AND ENTER DENNEBOOM TAXI RANK, OFFLOAD AND LOAD ALL THE WAY

7.1.1.2 DENNEBOOM/MAMELODI EAST TAXI RANK (Origin), MARABASTAD VIA GEZINA/SOUTPAN/CHAMBELIN (Destination) - GPTSHMATA1903A1(1001MY1001IF00052044)FROM DENNEBOOM TAXI RANK, LOAD, TURN LEFT INTO TSAMAYA ROAD, PROCEED TO STORMVOEL, PROCEED AND TURN LEFT INTO SOUTPAN ROAD, PROCEED TO BLOED STREET, OFFLOAD ONLY, TURN RIGHT INTO JERUSALEM STREET, PROCEED AND ENTER JERUSALEM TAXI RANK, OFFLOAD AND LOAD ALL THE WAY.

RETURN ROUTE:

FROM JERUSALEM TAXI RANK, LOAD, TURN RIGHT INTO BOOM STREET, PROCEED TO DR SALVAGE, PROCEED TO SOUTPAN ROAD, PROCEED AND TURN LEFT INTO SOUTPAN, PROCEED INTO MICHAEL BRINK, PROCEED TO STORMVOEL, PROCEED TO MASAKHANE ROAD, PROCEED AND TURN RIGHT INTO ZASM STREET, TURN RIGHT INTO MASAKHANE STREET, PROCEED AND ENTER DENNEBOOM TAXI RANK, OFFLOAD AND LOAD ALL THE WAY.

7.1.1.2 DENNEBOOM/MAMELODI EAST TAXI RANK (Origin), MARABASTAD VIA GEZINA/SOUTPAN/CHAMBELIN (Destination) - GPTSHMATA1903(1001MY1001IF00052042)(A) FROM DENNEBOOM TAXI RANK, LOAD, TURN LEFT INTO TSAMAYA ROAD, PROCEED TO STORMVEOL ROAD, PROCEED TO MICHAEL BRINK STREET, TURN LEFT INTO D.F. MALAN, TURN RIGHT INTO H.F VERWOED DRIVE, PROCEED AND TURN RIGHT INTO DR SALVAGE ROAD, PROCEED TURN LEFT INTO BLOED STREET, PROCEED TURN RIGHT INTO JERUSALEM STREET, PROCEED AND ENTER JERUSALEM TAXI RANK, OFFLOAD AND LOAD ALL THE WAY.

RETURN ROUTE:

FROM JERUSALEM TAXI RANK, LOAD, PROCEED TO BOOM STREET, PROCEED AND TURN LEFT INTO DR SALVAGE STREET, PROCEED AND TURN LEFT INTO VOORTREKKER ROAD, PROCEED TURN RIGHT INTO FREDERIKA STREET, PROCEED AND STURN RIGHT INTO FRATES STREET, PROCED AND TURN LEFT INTO MICHAEL BRIK, PROCEED TO STORMVOEL ROAD, PROCEED AND TURN RIGHT INTO MASAKHANE ROAD, PROCEED AND TURN RIGHT INTO ZASM STREET, TURN RIGHT INTO MASAKHANE STREET, PROCEED AND ENTER DENNEBOOM TAXI RANK, OFFLOAD AND LOAD ALL THE WAY.

7.1.1.2 DENNEBOOM STATION MAIN TAXI RANK (Origin), BOSMAN STATION TAXI RANK (Destination) -GPTSHMATA1902(1001MY1001K100052041)FROM DENNEBOOM STATION MAIN TAXI RANK, LOAD, PROCEED STRAIGHT INTO MASAKHANE ROAD, PROCEED STRAIGHT INTO WATLOO ROAD, PROCEED STRAIGHT INTO WATERMEYER ROAD, PROCEED AND TURN RIGHT INTO N4 WEST, PROCEED STRAIGHT INTO PRETORIUS STREET, PROCEED AND TURN LEFT INTO GORDON ROAD, LOAD AND OFFLOAD, PROCEED AND TURN RIGHT INTO DUNCAN STREET, OFFLOAD ONLY, PROCEED AND TURN RIGHT INTO LYNWOOD ROAD, LOAD AND OFFLOAD, PROCEED AND TURN RIGHT INTO PARK STREET, OFFLOAD, PROCEED AND PASS LOFTUS STADIUM, PROCEED AND TURN LEFT INTO ANDRIES STREET OFFLOAD PROCEED AND TURN RIGHT INTO BOSMAN STATION MAIN TAXI RANK, LOAD AND OFFLOAD.

RETURN USING SAME ROUTE:

7.1.1.2 DENNEBOOM\MAMELODI MAIN TAXI RANK (Origin), PRETORIA CBD (Destination) -GPTSHMATA1901A1(1001MY1001OL00052038)ALTERNATIVE 1. FROM DENNEBOOM STATION MAIN TAXI RANK, PROCEED AND JOIN PRETORIUS STREET, COLBAYN, PROCEED AND TURN LEFT INTO HEMILTON ROAD, TURN RIGHT IN EASLYN STREET, PROCEED TO SUNNYSIDE, JOIN SKINNER STREET, TURN RIGHT VAN DER WALT STRET, PROCEED INTO BLOED STREET, PROCEED TO BLOED STREET MAIN TAXI RANK, OFFLOAD ONLY,

RETURN ROUTE:

FROM BLOED STREET MAIN TAXI RANK, TURN RIGHT INTO BOOM STREET, TURN RIGHT INTO PRINSLOO STREET, LOAD, PROCEED AND TURN LEFT INTO SCHOEMAN STREET, PROCEED STRAIGHT INTO N4 EAST, TURN LEFT INTO WATERMEYER STREET, PROCEED STRAIGHT INTO WATLOO ROAD, PROCEED AND TURN LEFT INTO ZASM STREET, PROCEED AND TURN RIGHT INTO MASAKHANE STREET, PROCEED AND ENTER DENNEBOOM STATION MAIN TAXI RANK. OFFLOAD AND LOAD.

7.1.1.2 DENNEBOOM STATION MAIN TAXI RANK (Origin), PRETORIA BLOED STREET MAIN TAXI RANK (Destination) -GPTSHMATA1901(1001MY1001OL00052037)FROM DENNEBOOM/MAMELODI EAST TAXI RANK, LOAD, TURN LEFT INTO TSAMAYA ROAD,PROCEED TO WATLOO ROAD, TURN RIGHT INTO OLD PRETORIA ROAD, PROCEED INTO CHURCH STREET, PROCEED AND TURN LEFT INTO PRINSLOO STREET,TURN RIGHT INTO PRETORIUS STREET, TURN RIGHT INTO VANDER WALT STREET, PROCEED AND TURN RIGHT INTO BLOED STREET TAXI RANK, OFFLOAD AND LOAD. OFFLOAD AND LOAD ALL THE WAY.

RETURN ROUTE:

FROM BLOED STREET MAIN TAXI RANK, LOAD, TURN RIGHT INTO PRINSLOO STREET, PROCEED AND TURN LEFT INTO VERMELEUN STREET, PROCEED INTO CHURCH STREET, PROCEED TO OLD PRETORIA ROAD, PROCEED AND TURN LEFT INTO WATLOO ROAD, TURN INTO ZASM STREET, TURN INTO MASAKHANE ROAD, PROCEED AND ENTER DENNEBOOM/ MAMELODI EAST TAXI RANK, OFFLOAD AND LOAD ALL THE WAY.

7.1.1.2 DENNEBOOM/MAMELODI EAST TAXI RANK (Origin), SILVERLAKE TEMORARY ALLOCATED TAXI RANK (Destination) - GPTSHMATA1920(1001MY1000MM00052112)FROM DENNEBOOM/MAMELODI EAST TAXI RANK LOAD, PROCEED AND JOIN MASAKHANE ROAD, PROCEED AND JOIN SIMON VER MOOTEN ROAD DROP OFF AND LOAD, PROCEED AND TURN LEFT INTO LYNWOOD ROAD DROP OFF AND LOAD, PROCEED AND PASS HANSDRIJDOM ROAD, PROCEED STRAIGHT INTO SILVERLAKE TEMPORARY ALLOCATED TAXI RANK DROP OFF AND LOAD.

RETURN

FROM SILVERLAKE TEMPORARY ALLOCATED TAXI RANK LOAD, PROCEED AND JOIN LYNWOOD ROAD, PROCEED STRAIGHT AND TURN RIGHT INTO SIMON VER MOOTEN ROAD DROP OFF AND LOAD, PROCEED AND JOIN ZASAM STREET DROP OFF AND LOAD, PROCEED AND TURN RIGHT INTO MASAKHANE ROAD, PROCEED INTO DENNEBOOM/MAMELODI EAST TAXI RANK.

7.1.1.2 DENNEBOOM/MAMELODI EAST TAXI RANK (Origin), MIDRAND/ALEXANDRA/SANDTON CITY (Destination) GPTSHMATA1927(1001MY1001KO10052121)FROM DENNEBOOM/MAMELODI EAST MAIN TAXI RANK. LOAD. PROCEED INTO MASAKHANE ROAD, PROCEED INTO WATLOO ROAD, PROCEED STRAIGHT INTO WATERMEYER ROAD, PROCEED AND TURN RIGHT INTO N4 WEST, PROCEED AND TURN LEFT N1 SOUTH, PROCEED AND PASS CENTURION, PROCEED TURN LEFT INTO OLD JOHANNESBURG ROAD, PROCEED AND TURN RIGHT INTO BRAKFONTEIN ROAD, PROCEED AND TURN LEFT INTO OLD JOHANNESBURG ROAD, PROCEED AND TURN RIGHT INTO R562 WEST, TURN LEFT INTO NOORDWYK LEYER ROAD, PLROCEED AND TURN LEFT INTO VODACOM BOULEVARD, OFFLOAD ONLY, TURN BACK INTO BOULEVARD ROAD, PROCEED AND TURN LEFT INTO NOORDWYK LEYER ROAD, PROCEED AND TURN LEFT INTO NEW ROAD AVENUE PROCEED AND TURN RIGHT INTO OLD PRETORIA MAIN ROAD, PROCEED AND TURN LEFT INTO SUID STREET, PROCEED INTO MIDRAND TAXI RANK, OFFLOAD ONLY, TURN RIGHT INTO SUID STREET, TURN LEFT INTO OLD PRETORIA MAIN ROAD, PROCEED AND TURN RIGHT INTO ALLENDALE ROAD, TURN LEFT MI SOUTH, PROCEED AND OFFRAMP LEFT INTO WOODMEAD ROAD, PROCEED AND TURN LEFT INTO WOODMEAD DRIVE, PROCEED AND TURN RIGHT INTO PRETORIA MAIN ROAD, PROCEED AND TURN LEFT INTO WATT AVENUE, PROCEED AND TURN LEFT INTO THIRD AVENUE, PROCEED INTO ALEXANDER MAIN TAXI RANK, OFFLOAD ONLY, PROCEED AND TURN RIGHT INTO THIRD AVENUE, PROCEED AND TURN LEFT INTO OLD PRETORIA MAIN ROAD, PROCEED AND TURN RIGHT INTO M85 (ARTRIGHT DRIVE), PROCEED AND TURN LEFT INTO KATHERINE AVENUE, TURN RIGHT SANDTON CITY MAIN TAXI RANK, OFFLOAD AND LOAD.

RETURN BACK USING SAME ROUTE.

7.1.1.2 DENNEBOOM/MAMELODI EAST TAXI RANK (Origin), HAMMANSKRAAL/KOPANONG MAIN TAXI RANK (Destination) - GPTSHMATA1928(1001MY1001N100052122)FROM DENNEBOOM STATION MAIN TAXI RANK, LOAD, TURN LEFT INTO TSAMAYA ROAD, PROCEED STRAIGHT INTO STORMVOEL STREET, PROCEED AND TURN RIGHT INTO N1

NORTH, PROCEED TURN LEFT AT WALLMANSTHAL OFF RAMP, TURN RIGHT INTO R101 NORTH, PROCEED AND CROSS DOUGLAS ROAD, PROCEED AND TURN LEFT INTO HAMMANSKRAAL/KOPANONG MAIN TAXI RANK.

FROM HAMMANSKRAAL KOPANONG MAIN TAXI RANK, LOAD, TURN RIGHT INTO HERMAN STREET, TURN RIGHT INTO R101, TURN LEFT TOWARDS WALLMANSTHAL ROAD, PROCEED AND TURN RIGHT INTO N1 SOUTH, PROCEED AND TURN LEFT INTO STORMVOEL/MAMELODI OFF RAMP, PROCEED AND TURN LEFT STORMVOEL ROAD, PROCEED AND TURN RIGHT INTO MASAKHANE ROAD, TURN RIGHT INTO ZASM STREET, PROCEE INTO DENNEBOOM MAIN TAXI RANK. OFFLOAD AND LOAD

7.1.1.2 DENNEBOOM STATION MAIN TAXI RANK (Origin), EKANGALA TEMPORARY ALLOCATED TAXI RANK (Destination) - GPTSHMATA1929(1001MY1201D410052123)FROM DENNEBOOM STATION LOAD, TURN RIGHT INTO TSAMAYA ROAD, PROCEED AND TURN LEFT INTO BAVIAAN ROAD,PROCEED AND RIGHT INTO CULLINAN ROAD, PROCEED AND PASS CULLINAN SHOPPING CENTRE, PROCEED AND TURN LEFT INTO BRONKORSPRUIT ROAD, PROCEED AND TURN RIGHT INTO EKANGALA TAXI RANK, OFFLOAD AND LOAD.

RETURN SAME ROUTE

7.1.1.2 DENNEBOOM/MAMELODI EAST TAXI RANK (Origin), WONDERBOOM STATION/WONDERPARK/ROSSLYN (Destination) - GPTSHMATA1931(1001MY1000N800052124)FROM DENNEBOOM/MAMELODI EAST TAXI RANK LOAD, INTO TSAMAYA ROAD PROCEED AND JOIN STORMVOEL PROCEED TURN RIGHT INTO N1 TO PIETERSBURG PROCEED TURN LEFT INTO ZAMBESI DRIVE PROCEED PASS KOLONADE, SINOVILLE PROCEED AND TURN RIGHT INTO LAVENDER ROAD, TURN LEFT INTO ONDERSTEPOORT ROAD TURN LEFT INTO M1 TO PRETORIA PROCEED UPTO WONDERBOOM STATION DROP OFF AND LOAD, TURN RIGHT INTO RACHEL DE BEER STREET PROCEED PASS THERESA PARK DROP OFF, PROCEED ON RACHEL DE BEER, PROCEED AND JOIN BRITS ROAD, CROSS OVER (R80) MABOPANE HIGHWAY TURN RIGHT INTO HEINRICH AVENUE TURN RIGHT INTO WONDERPARK SHOPPING CENTRE DROP OFF AND LOAD, FROM WONDERPARK SHOPPING CENTRE TURN LEFT INTO HEINRICH AVENUE TURN LEFT INTO R80 MABOPANE HIGHWAY PROCEED UNTIL AT ROSSLYN OFF RAMP TURN LEFT INTO BRITS ROAD PROCEED AND JOIN ROSSLYN ROAD INTO ROSSLYN SHOPPING CENTRE DROP OFF AND LOAD,

RETURN BACK SAME ROUTE TO WONDERBOOM STATION, TURN RIGHT INTO ONDERSTEPOORT ROAD PROCEED AND TURN RIGHT INTO LAVENDER ROAD PROCEED AND TURN LEFT INTO ZAMBESI ROAD PROCEED, PASS SINOVILLE, PASS KOLONADE PROCEED AND TURN RIGHT INTO N1 SOUTH PROCEED AND TURN LEFT INTO STORNVOEL / MAMELODI OFF RAMP PROCEED AND TURN LEFT STORMVOEL ROAD TURN RIGHT INTO MASAKHANE ROAD TURN RIGHT INTO ZASM STREET, TURN RIGHT INTO DENNEBOOM STATION DROP OFF.

7.1.1.3 DENNEBOOM/MAMELODI EAST TAXI RANK (Origin), WONDERBOOM STATION/WONDERPARK/ROSSLYN (Destination) - GPTSHMATA1931A1(1001MY1000N900052125)FROM DENNEBOOM/MAMELODI EAST TAXI RANK LOAD, INTO TSAMAYA ROAD PROCEED AND JOIN STORMVOEL PROCEED TURN RIGHT INTO N1 TO PIETERSBURG PROCEED TURN LEFT INTO ZAMBESI DRIVE PROCEED PASS KOLONADE, SINOVILLE PROCEED AND TURN RIGHT INTO LAVENDER ROAD, TURN LEFT INTO ONDERSTEPOORT, PROCEED AND PASS AKASIA, PROCEED AND JOIN BRITS ROAD PROCEED AND JOIN ROSSELYN ROAD, PROCEED STRAIGHT INTO ROSSLYN TAXI RANK DROP OFF AND LOAD.

RETURN BACK THE SAME ROUTE. DROP OFF AND LOAD.

7.1.1.3 DENNEBOOM/MAMELODI EAST TAXI RANK (Origin), TEMBISA OAKMOOR TAXI RANK (Destination) -GPTSHMATA1932(1001MY1001MK10052126)FROM DENNEBOOM/MAMELODI EAST TAXI RANK LOAD, PROCEED AND JOIN MASAKHANE ROAD, PROCEED AND JOIN WATLOO ROAD, PROCEED AND JOIN WATER MEYER ROAD, TURN RIGHT INTO N4 WEST, PROCEED AND TURN LEFT INTO N1 SOUTH, PROCEED TURN LEFT INTO JAN SMUTS OFF RAMP (R21) PROCEED AND TURN LEFT INTO OLIFANTSFONTEIN OFF RAMP, TURN RIGHT OLD KEMPTON PARK ROAD DROP OFF, PROCEED STRAIGHT AND TURN LEFT INTO OLD KEMPTON PARK DROP OFF ROAD, TURN RIGHT INTO TEMBISA SOUTH ROAD DROP OFF, PROCEED AND TURN LEFT INTO BRIAN MAZIBUKO STREET DROP OFF, PROCEED STRAIGHT INTO TEMBISA OAKMOOR TAXI RANK DROP OFF AND LOAD.

RETURN BACK THE SAME ROUTE.

7.1.1.3 DENNEBOOM/MAMELODI EAST TAXI RANK (Origin), TEMBISA OAKMOOR TAXI RANK (Destination) -GPTSHMATA1932A1(1001MY1001MK10052127)FROM DENNEBOOM/MAMELODI EAST TAXI RANK LOAD, PROCEED AND JOIN MASAKHANE ROAD, PROCEED AND JOIN WATLOO ROAD, PROCEED AND JOIN WATER MEYER ROAD, TURN RIGHT INTO N4 WEST, PROCEED AND TURN LEFT INTO N1 SOUTH, PROCEED TURN LEFT INTO BOTHA AVENUE, DROP OFF AT IRENE STATION, PROCEED AND JOIN IRENE ROAD, PROCEED STRAIGHT UNTIL AT OLIFANTS FONTEIN ROAD DROP OFF, PROCEED AND PASS TEMBISA HOSPITAL DROP OFF, PROCEED AND JOIN BRIAN MAZIBUKO STREET, PROCEED STRAIGHT INTO TEMBISA OAKMOOR TAXI RANK DROP OFF AND LOAD.

RETURN BACK THE SAME ROUTE.

7.1.1.3 DENNEBOOM/MAMELODI EAST TAXI RANK (Origin), SILVERLAKE TEMORARY ALLOCATED TAXI RANK (Destination) - GPTSHMATA1920A1(1001MY1000MM00052113)FROM DENNEBOOM/MAMELODI EAST TAXI RANK LOAD, PROCEED INTO MASAKHANE ROAD, PROCEED AND JOIN SIMON VER MOOTEN ROAD DROP OFF AND LOAD, PROCEED AND TURN LEFT INTO OLD PRETORIA ROAD DROP OFF AND LOAD, PROCEED AND TURN RIGHT INTO LIBERTAS ROAD DROP OFF AND LOAD, PROCEED AND TURN LEFT INTO STELLENBERG ROAD DROP OFF AND LOAD, PROCEED AND PASS HANSDRIJDOM ROAD, PROCEED INTO TRADE CENTRE DROP OFF AND LOAD.

RETURN BACK THE SAME ROUTE, DROP OFF AND LOAD.

7.1.1.3 DENNEBOOM/MAMELODI EAST TAXI RANK (Origin), CONSTANTIA PARK TEMPORARY ALLOCATED TAXI RANK (Destination) - GPTSHMATA1921(1001MY1205OE00052114)FROM DENNEBOOM/MAMELODI EAST TAXI RANK LOAD, PROCEED AND JOIN MASAKHANE ROAD, PROCEED AND JOIN SIMON VER MOOTEN ROAD DROP OFF AND LOAD, PROCEED AND TURN RIGHT INTO LYNWOOD ROAD DROP OFF AND LOAD, PROCEED AND TURN LEFT INTO GENERAL LOUIS BOTHA AVENUE DROP OFF AND LOAD, PROCEED STRAIGHT AND TURN LEFT INTO ATTER BURY ROAD DROP OFF AND LOAD, PROCEED TURN RIGHT INTO WINDSOR DRIVE DROP OFF AND LOAD, PROCEED AND TURN RIGHT INTO JAQUELINE STREET DROP OFF AND LOAD, PROCEED TURN LEFT INTO SERENE STREET DROP OFF AND LOAD, PROCEED AND TURN LEFT INTO SERENE STREET DROP OFF AND LOAD, PROCEED AND TURN LEFT INTO ISIE SMUTS STREET DROP OFF AND LOAD, PROCEED AND TURN LEFT INTO DUVERNOY STREET DROP OFF AND LOAD, PROCEED STRAIGHT INTO CONSTANTIA PARK TEMPORARY ALLOCATED TAXI RANK DROP OFF AND LOAD.

RETURN BACK THE SAME ROUTE, DROP OFF AND LOAD.

7.1.1.3 DENNEBOOM/MAMELODI EAST TAXI RANK (Origin), ELARDUSPARK VIA MORELETA PARK TEMPORARY ALLOCATED TAXI RANK (Destination) - GPTSHMATA1922(1001MY1205MT00052115)FROM DENNEBOOM/MAMELODI EAST TAXI RANK LOAD, PROCEED AND JOIN MASAKHANE ROAD, PROCEED AND JOIN WATLOO ROAD, PROCEED AND JOIN WATER MEYER STREET DROP OFF AND LOAD, PROCEED AND TURN RIGHT INTO CUSSONIA STREET DROP OFF AND LOAD, PROCEED AND TURN LEFT INTO MEIRING NAUDE STREET DROP OFF AND LOAD, PROCEED AND CROSS LYNWOOD ROAD, PROCEED STRAIGHT INTO N1 SOUTH, PROCEED STRIAGHT AND TURN LEFT INTO DELMAS OFF RAMP, TURN RIGHT INTO ELARDUS PARK SHOPPING CENTRE DROP OFF AND LOAD.

RETURN BACK THE SAME ROUTE, DROP OFF AND LOAD.

7.1.1.3 DENNEBOOM/MAMELODI EAST TAXI RANK (Origin), WOODLOANDS/MORELETA EAST TEMPORARY ALLOCATED TAXI RANK (Destination) - GPTSHMATA1923(1001MY1205MW00052116)FROM DENNEBOOM/MAMELODI EAST TAXI RANK LOAD, PROCEED AND JOIN MASAKHANE ROAD, TURN LEFT INTO SIMON VER MOOTEN ROAD DROP OFF AND LOAD, PROCEED AND TURN LEFT INTO OLD PRETORIA ROAD DROP OFF AND LOAD, PROCEED TURN RIGHT INTO LIBERTAS ROAD DROP OFF AND LOAD, PROCEED TURN LEFT INTO STELLENBERG AVENUE DROP OFF AND LOAD, PROCEED AND TURN RIGHT INTO HANS STRYDOM ROAD DROP OFF AND LOAD, PROCEED AND TURN LEFT INTO OLYMPUS DRIVE DROP OFF AND LOAD, PROCEED AND JOIN DEVILLE BOIS MARVIL DRIVE DROP OFF AND LOAD, PROCEED AND PASS WOOD LANDS BOULEVARD AND GOLF COURT DROP OFF AND LOAD, PROCEED STRAIGHT UPTO OLIVEWOOD CENTRE DROP OFF AND LOAD, PROCEED STRAIGHT UPTO ELARDUS PARK SHOPPING CENTRE DROP OFF AND LOAD.

RETURN BACK THE SAME ROUTE, DROP OFF AND LOAD.

7.1.1.3 DENNEBOOM/MAMELODI EAST TAXI RANK (Origin), ONBEKEND/WELBEKEND TEMPORARY ALLOCATED TAXI RANK (Destination) - GPTSHMATA1924(1001MY1205UD00052118)FROM DENNEBOOM/MAMELODI EAST TAXI RANK LOAD, PROCEED AND JOIN MASAKHANE ROAD, PROCEED AND JOIN SIMON VER MOOTEN ROAD DROP OFF AND LOAD, PROCEED AND TURN LEFT INTO LYWOOD ROAD DROP OFF AND LOAD, PROCEED AND TURN RIGHT INTO HANS STRYDOM ROAD DROP OFF AND LOAD, PROCEED AND TURN LEFT INTO GARSFONTEIN ROAD DROP OFF AND LOAD, PROCEED AND PASS PRETORIA EAST HOSPITAL DROP OFF AND LOAD, PASS WOODLANDS BOULEVARD, MOOIKLOOF, RIETFONTIEN, GROOTFONTEIN, TIERPOORT, PROCEED AND TURN LEFT INTO R25 TO BRONKHORSPRUIT, PROCEED AND TURN LEFT INTO M6(LYNWOOD ROAD) DROP OFF AND LOAD.

RETURN BACK THE SAME ROUTE, DROP OFF AND LOAD.

7.1.1.3 DENNEBOOM/MAMELODI EAST TAXI RANK (Origin), BROOKLYN TAXI RANK (Destination) -GPTSHMATA1925(1001MY1000L300052119)FROM DENNEBOOM/MAMELODI EAST TAXI RANK LOAD, PROCEED AND JOIN MASAKHANE ROAD, PROCEED AND JOIN SIMON VER MOOTEN ROAD DROP OFF AND LOAD, PROCEED AND TURN RIGHT INTO N4, TO PRETORIA, PROCEED AND TURN LEFT INTO GORDON ROAD DROP OFF AND LOAD, PROCEED AND JOIN DUNCAN ROAD DROP OFF AND LOAD, PROCEED UPTO BROOKLYN SHOPPING CENTRE TAXI RANK DROP OFF AND LOAD.

RETURN ROUTE:

FROM BROOKLYN SHOPPING CENTRE TAXI RANK LOAD, PROCEED INTO DUNCAN STREET, PROCEED AND TURN RIGHT INTO LYNWOOD ROAD DROP OFF AND LOAD, PROCEED AND TURN LEFT INTO LYNBURN ROAD DROP OFF AND LOAD, PROCEED TURN RIGHT INTO WATER MEYER STREET DROP OFF AND LOAD, PROCEED AND JOIN WATLOO ROAD, TURN LEFT INTO ZASM ROAD, PROCEED STRAIGHT INTO DENNEBOOM/MAMELODI EAST TAXI RANK.

7.1.1.3 DENNEBOOM/MAMELODI EAST TAXI RANK (Origin), CENTURION TAXI RANK (Destination) -GPTSHMATA1926(1001MY1001KT00052120)FROM DENNEBOOM/MAMELODI EAST MAIN TAXI RANK, LOAD, PROCEED INTO MASAKHANE ROAD, PROCEED INTO WATLOO ROAD, PROCEED INTO WATERMEYER ROAD, PROCEED AND TURN RIGHT INTO N4 WEST, PROCEED ANDD TURN LEFT INTO N1 SOUTH, PROCEED AND OFFRAMP LEFT INTO JOHN VOSTER DRIVE, PROCEED AND TURN RIGHT INTO LENCHEN AVENUE, TURN LEFT INTO SOUTH STREET, TURN LEFT INTO CENTURION MAIN TAXI RANK, OFFLOAD AND LOAD.

RETURN TRIP.

FROM CENTURION MAIN TAXI RANK, LOAD, TURN RIGHT INTO SOUTH STREET, PROCEED AND TURN RIGHT INTO HEUEEL STREET, PROCEED AND TURN LEFT INTO JOHN VOSTER DRIVE, PROCEED AND TURN LEFT INTO N1 NORTH, PROCEED AND TURN LEFT INTO N4 EAST, PROCEED AND TURN LEFT INTO WATERMEYER ROAD, PROCEED AINTO WATLOO ROAD, TURN LEFT INTO ZASM STREET, PROCEED AND TURN RIGHT INTO MASAKHANE ROAD, PROCEED AND ENTER DENNEBOOM STATION MAIN TAXI RANK, OFFLOAD AND LOAD,

7.1.1.4 DENNEBOOM STATION MAIN TAXI RANK (Origin), NELLMAPIUS\EXT1,2,3,4 (Destination) -GPTSHMATA1916(1001MY1001PO00052312)FROM DENNEBOOM STATION MAIN TAXI RANK .TURN LEFT INTO MASAKHANE ROAD,JOIN SIMON VERMOOTEN ROAD,DROP OFF AND LOAD,TURN LEFT INTO PRETORIA ROAD,TURN LEFT INTO LOV DRIVE AVENUE INTO NELLMAPIUS. DROP OFF AND LOAD.

RETURN BACK THE SAME ROUTES.

7.1.1.4 DENNEBOOM/MAMELODI EAST TAXI RANK (Origin), Cullinan (Oak Ave & R513) (Destination) -GPTSH(MATA)1930(1001QA1000Q210120460)FROM DENNEBOOM/ MAMELODI EAST TAXI RANK LOAD, TURN RIGHT INTO TSAMAYA ROAD, PROCEED AND TURN LEFT INTO BAVIAAN ROAD, PROCEED AND RIGHT INTO CULLINAN ROAD, PROCEED STRAIGHT INTO CULLINAN SHOPPING CENTRE DROP OFF AND LOAD, AND RETURN BACK SAME ROUTE TO DENNEBOOM /MAMELODI EAST TAXI RANK.

- 1) AOGPGP0114850 2) O.E KOLE 5502095765087 1
- 4) LGPGP0167650 Transfer of OL
- 6)
- 7.1.) Proposed List of Routes
- 7.1.1.) Long distance service

- 3) 1324 BLOCK K, SOSHANGUVE, PRETORIA, 0152 Bazaar Pretoria Local and Long Distance Taxi Association
- 5) 1 x 15 (Seating)
- Gazette Number: GPGTSHW 652 (29 Apr 2014)
- 7.1.1.1. MARABASTAD MAIN TAXI RANK (Origin), Marble Hall (Marblehall) (Via Point 1), Marble Hall (Marblehall) (Destination) -GPTSH(BPLALDTA)0303.INP(1001IF8201N610058112)0304 FROM MARABASTAD TAXI RANK, LOAD TURN LEFT INTO BOOM STREET, TURN LEFT INTO SOUTPAN ROAD, PROCEED AND ENTER THE CIRCLE, TURN LEFT INTO BAVIANSPOORT ROAD, PROCEED INTO MOLOTO ROAD, PROCEED INTO R573 IN MHLANGA, TURN LEFT INTO 15 BATALION ROAD, TURN RIGHT INTO VALBANK ROAD, PROCEED AND TURN LEFT INTO R573, PROCEED AND TURN LEFT INTO MARBLE HALL TAXI RANK.

RETURN USING SAME ROUTE

7.1.1.2. MARABASTAD MAIN TAXI RANK (Origin), MABOPANE STATION MAIN TAXI RANK (Destination) -GPTSH(BPLLDTA)0304(1001IF1001T900058456)FROM MARABASTAD MAIN TAXI RANK, LOAD, TURN LEFT INTO MABOPANE HIGHWAY,PROCEED STRAIGHT INTO COMMISSIONER STREET, PROCEED AND TURN RIGHT INTO BUITEKANT STREET, PROCEED AND TURN LEFT INTO MABOPANE STATION, OFFLOAD AND LOAD.

RETURN BACK THE SAME ROUTE

- 1) AOGPGP0114849 2) MS MALATJE 6402265279085 8
- 3) 14220 MOTHUTSE STREET, MAMELODI, PRETORIA, 0122 MAMELODI AMALGAMATED TAXI ASSOCIATION

Gazette Number: GPGTSHW 652 (29 Apr 2014)

- 4) LGPGP0140136 Transfer of OL
- 6)
- 7.1.) Proposed List of Routes
- 7.1.1.) Minibus taxi-type service
- 7.1.1.1. DENNEBOOM STATION MAIN TAXI RANK (Origin), PRETORIA BLOED STREET MAIN TAXI RANK (Destination) -GPTSHMATA1901(1001MY1001OL00052037)FROM DENNEBOOM/MAMELODI EAST TAXI RANK, LOAD, TURN LEFT INTO TSAMAYA ROAD,PROCEED TO WATLOO ROAD, TURN RIGHT INTO OLD PRETORIA ROAD, PROCEED INTO CHURCH STREET, PROCEED AND TURN LEFT INTO PRINSLOO STREET,TURN RIGHT INTO PRETORIUS STREET, TURN RIGHT INTO VANDER WALT STREET, PROCEED AND TURN RIGHT INTO BLOED STREET TAXI RANK, OFFLOAD AND LOAD. OFFLOAD AND LOAD ALL THE WAY.

RETURN ROUTE:

FROM BLOED STREET MAIN TAXI RANK, LOAD, TURN RIGHT INTO PRINSLOO STREET, PROCEED AND TURN LEFT INTO VERMELEUN STREET, PROCEED INTO CHURCH STREET, PROCEED TO OLD PRETORIA ROAD, PROCEED AND TURN LEFT INTO WATLOO ROAD, TURN INTO ZASM STREET, TURN INTO MASAKHANE ROAD, PROCEED AND ENTER DENNEBOOM/ MAMELODI EAST TAXI RANK, OFFLOAD AND LOAD ALL THE WAY.

5) 1 x 14 (Seating)

7.1.1.2. DENNEBOOM\MAMELODI MAIN TAXI RANK (Origin), PRETORIA CBD (Destination) -GPTSHMATA1901A1(1001MY1001OL00052038)ALTERNATIVE 1. FROM DENNEBOOM STATION MAIN TAXI RANK, PROCEED AND JOIN PRETORIUS STREET. COLBAYN.

PROCEED AND JURN LEFT INTO HEMILTON ROAD, TURN RIGHT IN EASLYN STREET, PROCEED TO SUNNYSIDE, JOIN SKINNER STREET, TURN RIGHT VAN DER WALT STRET, PROCEED INTO BLOED STREET, PROCEED TO BLOED STREET MAIN TAXI RANK, OFFLOAD ONLY,

RETURN ROUTE:

FROM BLOED STREET MAIN TAXI RANK, TURN RIGHT INTO BOOM STREET, TURN RIGHT INTO PRINSLOO STREET, LOAD, PROCEED AND TURN LEFT INTO SCHOEMAN STREET, PROCEED STRAIGHT INTO N4 EAST, TURN LEFT INTO WATERMEYER STREET, PROCEED STRAIGHT INTO WATLOO ROAD, PROCEED AND TURN LEFT INTO ZASM STREET, PROCEED AND TURN RIGHT INTO MASAKHANE STREET, PROCEED AND ENTER DENNEBOOM STATION MAIN TAXI RANK. OFFLOAD AND LOAD.

7.1.1.3. DENNEBOOM STATION MAIN TAXI RANK (Origin), BOSMAN STATION TAXI RANK (Destination) -GPTSHMATA1902(1001MY1001K100052041)FROM DENNEBOOM STATION MAIN TAXI RANK, LOAD, PROCEED STRAIGHT INTO MASAKHANE ROAD, PROCEED STRAIGHT INTO WATLOO ROAD, PROCEED STRAIGHT INTO WATERMEYER ROAD, PROCEED AND TURN RIGHT INTO N4 WEST, PROCEED STRAIGHT INTO PRETORIUS STREET, PROCEED AND TURN LEFT INTO GORDON ROAD, LOAD AND OFFLOAD, PROCEED AND TURN RIGHT INTO DUNCAN STREET, OFFLOAD ONLY, PROCEED AND TURN RIGHT INTO LYNWOOD ROAD, LOAD AND OFFLOAD, PROCEED AND TURN RIGHT INTO PARK STREET, OFFLOAD, PROCEED AND PASS LOFTUS STADIUM, PROCEED AND TURN LEFT INTO ANDRIES STREET OFFLOAD PROCEED AND TURN RIGHT INTO BOSMAN STATION MAIN TAXI RANK, LOAD AND OFFLOAD.

RETURN USING SAME ROUTE:

7.1.1.4. DENNEBOOM/MAMELODI EAST TAXI RANK (Origin), MARABASTAD VIA GEZINA/SOUTPAN/CHAMBELIN (Destination) - GPTSHMATA1903(1001MY1001IF00052042)(A) FROM DENNEBOOM TAXI RANK, LOAD, TURN LEFT INTO TSAMAYA ROAD, PROCEED TO STORMVEOL ROAD, PROCEED TO MICHAEL BRINK STREET, TURN LEFT INTO D.F. MALAN, TURN RIGHT INTO H.F VERWOED DRIVE, PROCEED AND TURN RIGHT INTO DR SALVAGE ROAD, PROCEED TURN LEFT INTO BLOED STREET, PROCEED TURN RIGHT INTO JERUSALEM STREET, PROCEED AND ENTER JERUSALEM TAXI RANK, OFFLOAD AND LOAD ALL THE WAY.

RETURN ROUTE:

FROM JERUSALEM TAXI RANK, LOAD, PROCEED TO BOOM STREET, PROCEED AND TURN LEFT INTO DR SALVAGE STREET, PROCEED AND TURN LEFT INTO VOORTREKKER ROAD, PROCEED TURN RIGHT INTO FREDERIKA STREET, PROCEED AND STURN RIGHT INTO FRATES STREET, PROCED AND TURN LEFT INTO MICHAEL BRIK, PROCEED TO STORMVOEL ROAD, PROCEED AND TURN RIGHT INTO MASAKHANE ROAD, PROCEED AND TURN RIGHT INTO ZASM STREET, TURN RIGHT INTO MASAKHANE STREET, PROCEED AND ENTER DENNEBOOM TAXI RANK, OFFLOAD AND LOAD ALL THE WAY.

7.1.1.5. DENNEBOOM/MAMELODI EAST TAXI RANK (Origin), MARABASTAD VIA GEZINA/SOUTPAN/CHAMBELIN (Destination) - GPTSHMATA1903A1(1001MY1001IF00052044)FROM DENNEBOOM TAXI RANK, LOAD, TURN LEFT INTO TSAMAYA ROAD, PROCEED TO STORMVOEL, PROCEED AND TURN LEFT INTO SOUTPAN ROAD, PROCEED TO BLOED STREET, OFFLOAD ONLY, TURN RIGHT INTO JERUSALEM STREET, PROCEED AND ENTER JERUSALEM TAXI RANK, OFFLOAD AND LOAD ALL THE WAY.

RETURN ROUTE:

FROM JERUSALEM TAXI RANK, LOAD, TURN RIGHT INTO BOOM STREET, PROCEED TO DR SALVAGE, PROCEED TO SOUTPAN ROAD, PROCEED AND TURN LEFT INTO SOUTPAN, PROCEED INTO MICHAEL BRINK, PROCEED TO STORMVOEL, PROCEED TO MASAKHANE ROAD, PROCEED AND TURN RIGHT INTO ZASM STREET, TURN RIGHT INTO MASAKHANE STREET, PROCEED AND ENTER DENNEBOOM TAXI RANK, OFFLOAD AND LOAD ALL THE WAY.

7.1.1.6. DENNEBOOM/MAMELODI EAST TAXI RANK (Origin), MARABASTAD VIA GEZINA/SOUTPAN/CHAMBELIN (Destination) - GPTSHMATA1903A2(1001MY1001IF00052045)FROM DENNEBOOM TAXI RANK, TURN RIGHT INTO TSAMAYA ROAD, PROCEED TO STORMVOEL ROAD,PROCEED TO MICHAEL BRINK, TURN LEFT INTO CHAMBERLIAN ROAD, PROCEED TURN RIGHT INTO SOUTPAN ROAD,PROCEED TO BLOED STREET, OFFLOAD ONLY, TURN RIGHT INTO JERUSALEM STREET, PROCEED AND ENTER JERUSALEM TAXI RANK, OFFLOAD AND LOAD ALL THE WAY.

RETURN ROUTE:

FROM JERUSALEM TAXI RANK, LOAD, TURN RIGHT INTO BOOM STREET, PROCEED TO DR SALVAGE, PROCEED TO SOUTPAN ROAD, PROCEED AND TURN LEFT INTO SOUTPAN, PROCEED TO STORMVOEL, PROCEED TO MASAKHANE ROAD, PROCEED AND TURN RIGHT INTO ZASM STREET, TURN RIGHT INTO MASAKHANE STREET, PROCEED AND ENTER DENNEBOOM TAXI RANK, OFFLOAD AND LOAD ALL THE WAY

7.1.1.7. DENNEBOOM/MAMELODI EAST TAXI RANK (Origin), MARABASTAD VIA GEZINA/SOUTPAN/CHAMBELIN (Destination) - GPTSHMATA1903A3(1001MY1001IF00052051)FROM MAMELODI EAST TAXI RANK, LOAD, TURN LEFT INTO TSAMAYA ROAD, TURN RIGHT INTO CROSS ROAD, PROCEED INTO LEDWABA STREET, PROCEED INTO SIBANDA STREET, TURN RIGHT INTO TSAMAYA ROAD, PASS DENNEBOOM TAXI RANK, PROCEED TO STORMVEOL ROAD, PROCEED TO MICHAEL BRINK STREET, TURN LEFT INTO D.F. MALAN, TURN RIGHT INTO H.F VERWOED DRIVE, PROCEED AND TURN RIGHT INTO DR SALVAGE ROAD, PROCEED TURN LEFT INTO BLOED STREET, PROCEED TURN RIGHT INTO JERUSALEM STREET, PROCEED AND ENTER JERUSALEM TAXI RANK, OFFLOAD AND LOAD ALL THE WAY.

RETURN ROUTE:

FROM JERUSALEM TAXI RANK, LOAD, PROCEED TO BOOM STREET, PROCEED AND TURN LEFT INTO DR SALVAGE STREET, PROCEED AND TURN LEFT INTO VOORTREKKER ROAD, PROCEED TURN RIGHT INTO FREDERIKA STREET, PROCEED AND TURN RIGHT INTO FRATES STREET, PROCEED AND TURN LEFT INTO MICHAEL BRINK, PROCEED TO STORMVOEL ROAD, PROCEED AND TURN RIGHT INTO MASAKHANE ROAD, PROCEED INTO TSAMAYA ROAD, TURN LEFT INTO SIBANDA STREET, TURN RIGHT INTO LEDWABA STREET, PROCEED INTO CROSS ROAD, PROCEED AND TURN LEFT INTO TSAMAYA ROAD, PROCEED AND ENTER MAMELODI EAST TAXI RANK, OFFLOAD AND ALL THE WAY.

7.1.1.8. DENNEBOOM/MAMELODI EAST TAXI RANK (Origin), MARABASTAD VIA GEZINA/SOUTPAN/CHAMBELIN (Destination) - GPTSHMATA1903A4(1001MY1001IF00052052)FROM MAMELODI EAST TAXI RANK, LOAD, TURN LEFT INTO TSAMAYA ROAD, TURN RIGHT INTO CROSS ROAD, PROCEED INTO LEDWABA STREET, PROCEED INTO SIBANDA STREET, TURN RIGHT INTO TSAMAYA ROAD, PASS DENNEBOOM TAXI RANK, PROCEED TO STORMVEOL ROAD, TURN LEFT INTO SOUTPAN ROAD, PROCEED TO DR SALVAGE ROAD, PROCEED STRAIGHT INTO BLOED STREET, OFFLOAD AND LOAD, PROCEED AND TURN RIGHT INTO JERUSALEM STREET, PROCEED AND ENTER MARABASTAD MAIN TAXI RANK, OFFLOAD AND LOAD.

RETURN USING SAME ROUTE

7.1.1.9. NELLMAPIUS TAXI RANK (Origin), MARABASTAD\JERUSELEM TAXI RANK (Destination) -GPTSHMATA1904(1000PO1001IF00052069)FROM NELLMAPIUS TOWNSHIP MAIN TAXI RANK, LOAD, PROCEED TO ALWYN STREET, TURN RIGHT INTO OLD PRETORIA STREET,TURN RIGHT INTO HANS STRYDOM, TURN RIGHT INTO N4 WEST, PROCEED TO PRETORIUS STREET, PROCEED AND TURN RIGHT INTO BOSMAN STREET,PROCEED TURN LEFT INTO BLOEDSTREET, PROCEED TURN RIGHT INTO JERUSALEM STREET, PROCEED AND ENTER JERUSALEM TAXI RANK, OFFLOAD AND LOAD.

RETURN ROUTE:

FROM JERUSALEM TAXI RANK, LOAD, PROCEED TO BOOM STREET, PROCEED AND TURN RIGHTY INTO ANDRIES STREET, PROCEED AND TUR NLEFT INTO SCHOEMAN STREET, PROCEED TO N2 EAST, PROCEED, TURN HANS STRYDOM STREET, PROCEED AND TURN LEFT INTO OLD PRETORIA ROAD, PROCEED AND TURN ALWYN STREET, PROCEED AND ENTER NELLMAPIUS TOWN, OFFLAOD AND LOAD ALL THE WAY.

7.1.1.1 NELLMAPIUS MAIN TAXI RANK (Origin), PRINSLOO TEMPORARY ALLOCATED TAXI RANK (Destination) -

GPTSHMATA1905(1000PN1000LT00052070)FROM NELLMAPIUS MAIN TAXI RANK, LOAD, PROCEED TO ALWYN STREET, TURN RIGHT INTO OLD PRETORIA ROAD, PROCEED TO CHURCH STREET, PROCEED AND TUR NLEFT IJNTO PRINSLOO STREET, TURN RIGHT INTO PRETORIA STREET, PROCEED AND TURN RIGHT INTO VANDERWALT STREET, PROCEED TO BLOED TAXI RANK, OFFLOAD, PROCEED AND TURN RIGHT INTO BOOM STREET, PROCEED INTO PRINSLOO STREET, AND ENTER PRINSLOO STREET TEMPORARY RANK, OFFLOAD AND LOAD ALL THE WAY.

RETURN ROUTE:

FROM PRINSLOO STREET TEMPORARY TAXI RANK, LOAD, PROCEED AND TURN LEFT INTO CHURCH STREET, PROCEED TO OLD PRETORIA ROAD, PROCEED AND TURN LEFT INTO ALWYN STREET, AND ENTER NELLMAPIUS TAXI RANK, OFFLOAD AND LOAD ALL THE WAY.

7.1.1.1 NELLMAPIUS MAIN TAXI RANK (Origin), BOSMAN STATION TAXI RANK (Destination) -GPTSHMATA1906(1000PN10012J00052071)FROM NELLMAPIUS TAXI RANK, LOAD, PROCEED TO ALWYN STREET, TURN LEFT INTO LESEDI STREET, PROCEED TO OLD PRETORIA ROAD, TURN LEFT INTO SIMON VERMOTEN, PROCEED AND TURN RIGHT INTO N4, PROCEED TO PRETORIUS STREET, TURN LEFT INTO PAUL KRUGER STREET,TURN RIGHT INTO SCHIDING STREET,PROCEED TO BOSMAN STATION, OFFLOAD,

RETURN BY TURNING RIGHT INTO JACOB MAREE STREET, TURN RIGHT INTO SCHOEMAN STREET, BACK INTO N4 EAST, PROCEED TURN LEFT INTO SIMON VERMOTEN, PROCEED AND TURN RIGHT INTO OLD PRETORIA ROAD, PROCEED AND ENTER NELLMAPIUS TAXI RANK, OFFLOAD AND LOAD ALL THE WAY.

7.1.1.1 NELLMAPIUS MAIN TAXI RANK (Origin), PRETORIA BLOED STREET MAIN TAXI RANK (Destination) -GPTSHMATA1907(1000PN1001OL00052072)FROM NELLMIPIUS TAXI RANK, LOAD, PROCEED INTO ALWYN STREET, TURN RIGHT INTO OLD PRETORIA ROAD, PROCEED AND TURN LEFT INTO WATERMEYER ROAD, PROCEED AND TURN RIGHT INTO N4 WEST, PROCEED TO PRETORIA STREET, PROCEED AND TURN RIGHT INTO BEATRICE STREET, PROCEEDAND TURN LEFT INTO DR SALVAGE ROAD, PROCEED TO BLOED STREET, OFFLOAD AND LOAD ALL THE WAY.

RETURN ROUTE:

FROM BLOED STREET, LOAD, TURN RIGHT INTO BOOM STREET, PROCEED AND TURN RIGHT INTO PRINSLOO STREET, PROCEED AND TURN RIGHT INOT PRINSLOO STREET, PROCEED AND TURN LEFT INTO WATERMEYER ROAD, PROCEED AND TURN RIGHT INTO PRETORIA ROAD, PROCEED AND TURN LEFT INTO ALWYN STREET, PROCEED AND ENTER NELLMAPIUS TAXI RANK, OFFLOAD AND LOAD ALL THE WAY.

7.1.1.1 NELLMAPIUS MAIN TAXI RANK (Origin), PRETORIA BLOED STREET MAIN TAXI RANK (Destination) -GPTSHMATA1907A1(1000PN10010L00052073)FROM NELLMIPIUS TAXI RANK, LOAD, PROCEED ALWYN STREET, TURN RIGHT INTO OLD PRETORIA ROAD, PROCEED TRURN RIGHT INTO SILVERTON OAKLAND ROAD, PROCEED TO STORMVOEL ROAD, PROCEED TO MICHAEL BRINK ROAD, PROCEED AND TURN LEFT INTO H.F. VERWOED DRIVE, PROCEED AND TURN RIGHT INTO DOCTOR SAVAGE ROAD, PROCEDD TO BLOED STREET RANK OFFLOAD AND LOAD ALL THE WAY.

RETURN ROUTE:

FROM BLOED STREET TAXI RANK, TURN RIGHT INTO BOOM STREET, PROCEED TO DR SALVAGE ROAD, TURN LEFT INOT VOORTREKKER ROAD, PROCEED TURN RIGHT INTO FREDERIKA STREET, PROCEED AND TURN RIGHT INTO FRATES DRIVE, TURN LEFT INTO MICHAEL BRINK STREET, PROCEED TO STORMVOEL ROAD, PROCEED AND TURN RIGHT INTO SILVERTON AUCKLAND ROAD, PROCEED AND TURN RIGHT INTO PRETORIA ROAD, PROCEED AND TURN LEFT INTO ALWYN ROAD, PROCEED AND ENTER NELLMAPIUS TAXI RANK, OFFLOAD AND LOAD ALL THE WAY.

7.1.1.1 DENNEBOOM STATION MAIN TAXI RANK (Origin), BUFFERZONE/IKAGENG/PHOMOLONG/MAMELODI EXTENSION 6 TEMPORARY ALLOCATED TAXI RANK (Destination) -GPTSHMATA1908(1001MY1000GX00052074)FROM DENNEBOOM STATION MAIN TAXI RANK, LOAD, TURN RIGHT INTO TSAMAYA ROAD PROCEED INTO SERAPENG STREET, PASS MAMELODI DAY HOSPITAL PROCEED, TURN LEFT INTO MOTIMALENYORA STREET, DROP OFF AND LOAD,PROCEED AND TURN RIGHT INTO POLOMETSI STREET, DROP OFF AND LOAD,TURN RIGHT INTO MOLOKOLOKO STREET DROP OFF AND LOAD,PROCEED TURN RIGHT INTO HINTER LAND DRIVE,PROCEED AND PASS HANS STRYDOM ROAD, DROP OFF AND LOAD,PROCEED AND CHANGE INTO MOHWELERENG STREET PROCEED UP TO HANS STRYDOM ROAD DROP OFF AND LOAD.

RETURN BACK USING THE SAME ROUTES LOAD.

7.1.1.1 DENNEBOOM STATION MAIN TAXI RANK (Origin), SHELL GARAGE\PHOMOLONG\EXT 6 TEMPORARY ALLOCATED TAXI RANK (Destination) - GPTSHMATA1909(1001MY1000GX00052075)FROM DENNEBOOM STATION MAIN TAXI RANK, LOAD, TURN RIGHT INTO TSAMAYA ROAD PROCEED AND TURN RIGHT INTO HINTER LAND

DRIVE PROCEED AND PASS HANS STRYDOM ROAD, DROP OFF AND LOAD, PROCEED AND CHANGE INTO MOHWELERENG STREET PROCEED UP TO HANS STRYDOM ROAD DROP OFF AND LOAD.

RETURN1:

FROM MAHWELERENG TURN LEFT INTO HANS STRYDOM ROAD, PROCEED TURN RIGHT INTO HINTER LAND DRIVE, PROCEED TURN LEFT INTO TSAMAYA ROAD PROCEED TURN LEFT INTO DENNEBOOM MAIN TAXI RANK, DROP OFF AND LOAD.

- 7.1.1.1 DENNEBOOM STATION MAIN TAXI RANK (Origin), LION BRIDGE\MOTIMALENYORA\EXT 4 TEMPORARY ALLOCATED TAXI RANK (Destination) - GPTSHMATA1910(1001MY1001MY00052076)FROM DENNEBOOM STATION MAIN TAXI RANK .TURN RIGHT INTO TSAMAYA ROAD PROCEED AND TURN RIGHT INTO PHIRI STREET PROCEED TURN LEFT INTO HINTER LAND DRIVE PROCEED AND TURN LEFT INTO BROADWAY DRIVE ,PROCEED AND JOIN PHATUDI STREET,PROCEED TURN LEFT INTO TSAMAYA ROAD ,PROCEED NAD TURN LEFT INTO THE DENNEBOOM MAIN TAXI RANK.DROP OFF AND LOAD.
- 7.1.1.1 DENNEBOOM STATION MAIN TAXI RANK (Origin), PHASE 5\RDP\LUSAKA\EXT11\EXT 5 TEMPORARY ALLOACTED TAXI RANK (Destination) - GPTSHMATA1911(1001MY1205RN00052079)FROM DENNEBOOM STATION MAIN TAXI RANK .TURN RIGHT INTO TSAMAYA ROAD PROCEED AND TURN RIGHT INTO SHILOBANE STREET DROP OFF AND LOAD,PROCEED TURN LEFT INTO HANS STRYDOM ROAD,PROCEED AND TURN RIGHT INTO HECTOR PIETERSON DRIVE DROP OFF AND LOAD.

RETURN BACK USING THE SAME ROUTES.

- 7.1.1.1 DENNEBOOM STATION MAIN TAXI RANK (Origin), MAHUBE\EXT10\EXT17 TEMPORARY ALLOCATED TAXI RANK (Destination) - GPTSHMATA1912(1001MY1000NP00052081)FROM DENNEBOOM STATION MAIN TAXI RANK .TURN RIGHT INTO TSAMAYA ROAD PROCEED AND TURN RIGHT INTO MALULEKE STREET, JOIN HANS STRYDOM,TURN LEFT IN TSAMAYA ROAD PROCEED AND TURN LEFT INTO DENNEBOOM STATION MAIN TAXI RANK.
- 7.1.1.1 DENNEBOOM STATION MAIN TAXI RANK (Origin), SANDS\MASEKO TEMPORARY ALLOCATED TAXI RANK (Destination) - GPTSHMATA1913(1001MY138EEQ00052086)FROM DENNEBOOM STATION MAIN TAXI RANK .TURN RIGHT INTO TSAMAYA ROAD PROCEED AND TURN LEFT INTO DR REBEIRO DRIVE, TURN RIGHT INTO SHABANGU STREET, AND PROCEED PASS MASEKO SHOPPING CENTRE, PROCEED AND JOIN TSOMO STREET, TURN LEFT INTO SIBANDA STREET, DROP OFF AND LOAD PROCEED TO WATERKLOOF STREET.THEN JOIN TSAMAYA ROAD, DROP OFF AND LOAD, THE PROCEED TO DENNEBOOM STATION MAIN TAXI RANK,

RETURN BACK USING THE SAME ROUTES.

7.1.1.2 DENNEBOOM STATION MAIN TAXI RANK (Origin), SANDS\KUBONE TEMPORARY ALLOCATED TAXI RANK (Destination) - GPTSHMATA1914(1001MY138AP600052094)FROM DENNEBOOM STATION MAIN TAXI RANK .TURN LEFT INTO TSAMAYA ROAD ,TURN RIGHT INTO MAKHUBELA STREET,DROP OFF AND LOAD ,JOIN KUBONE STREET,PROCEED INTO H.M PITJE STREET,TURN LEFT INTO TSOMO STREET DROP OFF AND LOAD,PROCEED TO BALEBOGENG CENTRE,DROP OFF AND LOAD.

RETURN BACK USING THE SAME ROUTES.

7.1.1.2 DENNEBOOM STATION MAIN TAXI RANK (Origin), NEW ROAD\B3 TEMPORARY ALLOCATED TAXI RANK (Destination) - GPTSHMATA1915(1001MY13743Y00052095)FROM DENNEBOOM STATION MAIN TAXI RANK LOAD, TURN LEFT INTO TSAMAYA ROAD, TURN RIGHT INTO MAKHUBELA STREET, DROP OFF AND LOAD,TURN LEFT INTO SHABANGU STREET, DROP OFF AND LOAD, TURN RIGHT INTO SIBANDA STREET, DROP OFF AND LOAD, PROCEED AND TURN RIGHT INTO MASEHLE STREET, DROP OFF AND LOAD, TURN RIGHT INTO KUBONE STREET, DROP OFF AND LOAD,

RETURN

FROM KUBONE STREET, PROCEED INTO MAKHUBELA STREET, DROP OFF AND LOAD, PROCEED AND TURN LEFT INTO TSAMAYA ROAD, DROP OFF AND LOAD, TURN RIGHT INTO DENNEBOOM STATION MAIN TAXI RANK.DROP OFF AND LOAD.

7.1.1.2 DENNEBOOM/MAMELODI EAST TAXI RANK (Origin), WATERKLOOF VIA HYPERAMA (INFORMALTAXI RANK) (Destination) - GPTSHMATA1917(1001MY1205O400052097)FROM DENNEBOOM/MAMELODI EAST TAXI RANK LOAD, PROCEED INTO MASAKHANE ROAD, DROP OFF AND LOAD PROCEED AND JOIN WATLOO ROAD, DROP

OFF AND LOAD, PROCEED AND JOIN WATER MEYER STREET, DROP OFF AND LOAD, TURN LEFT INTO GLENWOOD ROAD, DROP OFF AND LOAD PROCEED AND TURN RIGHT INTO INGERSOL ROAD DROP OFF AND LOAD, PROCEED AND JOIN LOIS AVENUE DROP OFF AND LOAD, PROCEED STRAIGHT AND TURN RIGHT INTO HYPERAMA SHOPPING CENTRE DROP OFF AND LOAD.

RETURN BACK THE SAME ROUTE TO DENNEBOOM/ MAMELODI EAST TAXI RANK DROP OFF AND LOAD.

7.1.1.2 DENNEBOOM/MAMELODI EAST TAXI RANK (Origin), WATERKLOOF VIA LYNWOOD ROAD (BROOKLYN SHOPPING CENTRE) (Destination) - GPTSHMATA1918(1001MY1205O400052098)FROM DENNEBOOM/MAMELODI EAST TAXI RANK LOAD, PROCEED INTO MASAKHANE ROAD, PROCEED AND JOIN WATLOO ROAD, PROCEED AND JOIN WATER MEYER ROAD DROP OFF AND LOAD, PROCEED AND JOIN LYNBURG STREET DROP OFF AND LOAD, PROCEED AND TURN LEFT INTO GLENWOOD ROAD DROP OFF AND LOAD, TURN RIGHT INTO LYNWOOD ROAD DROP OFF AND LOAD, PROCEED STRAIGHT AND TURN LEFT INTO DUNCAN ROAD DROP OFF AND LOAD, TURN LEFT INTO CROWN STREET DROP OFF AND LOAD, PROCEED AND TURN RIGHT INTO BROOKLYN SHOPPING CENTRE DROP OFF AND LOAD.

RETURN BACK THE SAME ROUTE, DROP OFF AND LOAD.

7.1.1.2 DENNEBOOM/MAMELODI EAST TAXI RANK (Origin), ERASMUS KLOOF TAXI RANK (Destination) -GPTSHMATA1919(1001MY10011Q00052099)FROM DENNEBOOM/MAMELODI EAST TAXI RANK LOAD, PROCEED INTO MASAKHANE ROAD, TURN LEFT INTO SIMON VER MOOTEN ROAD DROP OFF AND LOAD, PROCEED STRAIGHT AND TURN LEFT INTO LYNWOOD ROAD DROP OFF AND LOAD, TURN RIGHT INTO HANS STRYDOM ROAD DROP OFF AND LOAD, PROCEED AND TURN LEFT INTO DELFY STREET DROP OFF AND LOAD, PROCEED AND TURN RIGHT INTO RUBEN STEIN ROAD DROP OFF AND LOAD, PROCEED STRAIGHT INTO ERASMUS KLOOF TAXI RANK DROP OFF AND LOAD.

RETURN BACK THE SAME ROUTE, AND DROPPING OFF AND LOAD.

7.1.1.2 DENNEBOOM/MAMELODI EAST TAXI RANK (Origin), SILVERLAKE TEMORARY ALLOCATED TAXI RANK (Destination) - GPTSHMATA1920(1001MY1000MM00052112)FROM DENNEBOOM/MAMELODI EAST TAXI RANK LOAD, PROCEED AND JOIN MASAKHANE ROAD, PROCEED AND JOIN SIMON VER MOOTEN ROAD DROP OFF AND LOAD, PROCEED AND TURN LEFT INTO LYNWOOD ROAD DROP OFF AND LOAD, PROCEED AND PASS HANSDRIJDOM ROAD, PROCEED STRAIGHT INTO SILVERLAKE TEMPORARY ALLOCATED TAXI RANK DROP OFF AND LOAD.

RETURN

FROM SILVERLAKE TEMPORARY ALLOCATED TAXI RANK LOAD, PROCEED AND JOIN LYNWOOD ROAD, PROCEED STRAIGHT AND TURN RIGHT INTO SIMON VER MOOTEN ROAD DROP OFF AND LOAD, PROCEED AND JOIN ZASAM STREET DROP OFF AND LOAD, PROCEED AND TURN RIGHT INTO MASAKHANE ROAD, PROCEED INTO DENNEBOOM/MAMELODI EAST TAXI RANK.

7.1.1.2 DENNEBOOM/MAMELODI EAST TAXI RANK (Origin), SILVERLAKE TEMORARY ALLOCATED TAXI RANK (Destination) - GPTSHMATA1920A1(1001MY1000MM00052113)FROM DENNEBOOM/MAMELODI EAST TAXI RANK LOAD, PROCEED INTO MASAKHANE ROAD, PROCEED AND JOIN SIMON VER MOOTEN ROAD DROP OFF AND LOAD, PROCEED AND TURN LEFT INTO OLD PRETORIA ROAD DROP OFF AND LOAD, PROCEED AND TURN RIGHT INTO LIBERTAS ROAD DROP OFF AND LOAD, PROCEED AND TURN LEFT INTO STELLENBERG ROAD DROP OFF AND LOAD, PROCEED AND PASS HANSDRIJDOM ROAD, PROCEED INTO TRADE CENTRE DROP OFF AND LOAD.

RETURN BACK THE SAME ROUTE, DROP OFF AND LOAD.

7.1.1.2 DENNEBOOM/MAMELODI EAST TAXI RANK (Origin), CONSTANTIA PARK TEMPORARY ALLOCATED TAXI RANK (Destination) - GPTSHMATA1921(1001MY1205OE00052114)FROM DENNEBOOM/MAMELODI EAST TAXI RANK LOAD, PROCEED AND JOIN MASAKHANE ROAD, PROCEED AND JOIN SIMON VER MOOTEN ROAD DROP OFF AND LOAD, PROCEED AND TURN RIGHT INTO LYNWOOD ROAD DROP OFF AND LOAD, PROCEED AND TURN LEFT INTO GENERAL LOUIS BOTHA AVENUE DROP OFF AND LOAD, PROCEED STRAIGHT AND TURN LEFT INTO ATTER BURY ROAD DROP OFF AND LOAD, PROCEED TURN RIGHT INTO JAQUELINE STREET DROP OFF AND LOAD, PROCEED TURN LEFT INTO SERENE STREET DROP OFF AND LOAD, PROCEED AND TURN LEFT INTO SERENE STREET DROP OFF AND LOAD, PROCEED AND TURN LEFT INTO SERENE STREET DROP OFF AND LOAD, PROCEED AND TURN LEFT INTO SERENE STREET DROP OFF AND LOAD, PROCEED AND TURN LEFT INTO SERENE STREET DROP OFF AND LOAD, PROCEED AND TURN LEFT INTO SERENE STREET DROP OFF AND LOAD, PROCEED AND TURN LEFT INTO SERENE STREET DROP OFF AND LOAD, PROCEED AND TURN LEFT INTO SERENE STREET DROP OFF AND LOAD, PROCEED AND TURN LEFT INTO SERENE STREET DROP OFF AND LOAD, PROCEED AND TURN LEFT INTO DUVERNOY STREET DROP OFF AND LOAD, PROCEED AND TURN LEFT INTO DUVERNOY STREET DROP OFF AND LOAD, PROCEED AND TURN LEFT INTO DUVERNOY STREET DROP OFF AND LOAD.

RETURN BACK THE SAME ROUTE, DROP OFF AND LOAD.

7.1.1.2 DENNEBOOM/MAMELODI EAST TAXI RANK (Origin), ELARDUSPARK VIA MORELETA PARK TEMPORARY ALLOCATED TAXI RANK (Destination) - GPTSHMATA1922(1001MY1205MT00052115)FROM DENNEBOOM/MAMELODI EAST TAXI RANK LOAD, PROCEED AND JOIN MASAKHANE ROAD, PROCEED AND JOIN WATLOO ROAD, PROCEED AND JOIN WATER MEYER STREET DROP OFF AND LOAD, PROCEED AND TURN RIGHT INTO CUSSONIA STREET DROP OFF AND LOAD, PROCEED AND TURN LEFT INTO MEIRING NAUDE STREET DROP OFF AND LOAD, PROCEED AND CROSS LYNWOOD ROAD, PROCEED STRAIGHT INTO N1 SOUTH, PROCEED STRIAGHT AND TURN LEFT INTO DELMAS OFF RAMP, TURN RIGHT INTO ELARDUS PARK SHOPPING CENTRE DROP OFF AND LOAD.

RETURN BACK THE SAME ROUTE, DROP OFF AND LOAD.

7.1.1.2 DENNEBOOM/MAMELODI EAST TAXI RANK (Origin), WOODLOANDS/MORELETA EAST TEMPORARY ALLOCATED TAXI RANK (Destination) - GPTSHMATA1923(1001MY1205MW00052116)FROM DENNEBOOM/MAMELODI EAST TAXI RANK LOAD, PROCEED AND JOIN MASAKHANE ROAD, TURN LEFT INTO SIMON VER MOOTEN ROAD DROP OFF AND LOAD, PROCEED AND TURN LEFT INTO OLD PRETORIA ROAD DROP OFF AND LOAD, PROCEED TURN RIGHT INTO LIBERTAS ROAD DROP OFF AND LOAD, PROCEED TURN LEFT INTO STELLENBERG AVENUE DROP OFF AND LOAD, PROCEED AND TURN RIGHT INTO HANS STRYDOM ROAD DROP OFF AND LOAD, PROCEED AND TURN LEFT INTO OLYMPUS DRIVE DROP OFF AND LOAD, PROCEED AND JOIN DEVILLE BOIS MARVIL DRIVE DROP OFF AND LOAD, PROCEED AND PASS WOOD LANDS BOULEVARD AND GOLF COURT DROP OFF AND LOAD, PROCEED STRAIGHT UPTO OLIVEWOOD CENTRE DROP OFF AND LOAD, PROCEED STRAIGHT UPTO ELARDUS PARK SHOPPING CENTRE DROP OFF AND LOAD.

RETURN BACK THE SAME ROUTE, DROP OFF AND LOAD.

7.1.1.3 DENNEBOOM/MAMELODI EAST TAXI RANK (Origin), ONBEKEND/WELBEKEND TEMPORARY ALLOCATED TAXI RANK (Destination) - GPTSHMATA1924(1001MY1205UD00052118)FROM DENNEBOOM/MAMELODI EAST TAXI RANK LOAD, PROCEED AND JOIN MASAKHANE ROAD, PROCEED AND JOIN SIMON VER MOOTEN ROAD DROP OFF AND LOAD, PROCEED AND TURN LEFT INTO LYWOOD ROAD DROP OFF AND LOAD, PROCEED AND TURN RIGHT INTO HANS STRYDOM ROAD DROP OFF AND LOAD, PROCEED AND TURN LEFT INTO GARSFONTEIN ROAD DROP OFF AND LOAD, PROCEED AND PASS PRETORIA EAST HOSPITAL DROP OFF AND LOAD, PASS WOODLANDS BOULEVARD, MOOIKLOOF, RIETFONTIEN, GROOTFONTEIN, TIERPOORT, PROCEED AND TURN LEFT INTO R25 TO BRONKHORSPRUIT, PROCEED AND TURN LEFT INTO M6(LYNWOOD ROAD) DROP OFF AND LOAD.

RETURN BACK THE SAME ROUTE, DROP OFF AND LOAD.

7.1.1.3 DENNEBOOM/MAMELODI EAST TAXI RANK (Origin), BROOKLYN TAXI RANK (Destination) -GPTSHMATA1925(1001MY1000L300052119)FROM DENNEBOOM/MAMELODI EAST TAXI RANK LOAD, PROCEED AND JOIN MASAKHANE ROAD, PROCEED AND JOIN SIMON VER MOOTEN ROAD DROP OFF AND LOAD, PROCEED AND TURN RIGHT INTO N4, TO PRETORIA, PROCEED AND TURN LEFT INTO GORDON ROAD DROP OFF AND LOAD, PROCEED AND JOIN DUNCAN ROAD DROP OFF AND LOAD, PROCEED UPTO BROOKLYN SHOPPING CENTRE TAXI RANK DROP OFF AND LOAD.

RETURN ROUTE:

FROM BROOKLYN SHOPPING CENTRE TAXI RANK LOAD, PROCEED INTO DUNCAN STREET, PROCEED AND TURN RIGHT INTO LYNWOOD ROAD DROP OFF AND LOAD, PROCEED AND TURN LEFT INTO LYNBURN ROAD DROP OFF AND LOAD, PROCEED TURN RIGHT INTO WATER MEYER STREET DROP OFF AND LOAD, PROCEED AND JOIN WATLOO ROAD, TURN LEFT INTO ZASM ROAD, PROCEED STRAIGHT INTO DENNEBOOM/MAMELODI EAST TAXI RANK.

7.1.1.3 DENNEBOOM/MAMELODI EAST TAXI RANK (Origin), CENTURION TAXI RANK (Destination) -GPTSHMATA1926(1001MY1001KT00052120)FROM DENNEBOOM/MAMELODI EAST MAIN TAXI RANK, LOAD, PROCEED INTO MASAKHANE ROAD, PROCEED INTO WATLOO ROAD, PROCEED INTO WATERMEYER ROAD, PROCEED AND TURN RIGHT INTO N4 WEST, PROCEED ANDD TURN LEFT INTO N1 SOUTH, PROCEED AND OFFRAMP LEFT INTO JOHN VOSTER DRIVE, PROCEED AND TURN RIGHT INTO LENCHEN AVENUE, TURN LEFT INTO SOUTH STREET, TURN LEFT INTO CENTURION MAIN TAXI RANK, OFFLOAD AND LOAD.

RETURN TRIP.

FROM CENTURION MAIN TAXI RANK, LOAD, TURN RIGHT INTO SOUTH STREET, PROCEED AND TURN RIGHT INTO HEUEEL STREET, PROCEED AND TURN LEFT INTO JOHN VOSTER DRIVE, PROCEED AND TURN LEFT INTO N1 NORTH, PROCEED AND TURN LEFT INTO N4 EAST, PROCEED AND TURN LEFT INTO WATERMEYER ROAD, PROCEED AINTO WATLOO ROAD, TURN LEFT INTO ZASM STREET, PROCEED AND TURN RIGHT INTO MASAKHANE ROAD, PROCEED AND ENTER DENNEBOOM STATION MAIN TAXI RANK, OFFLOAD AND LOAD, 7.1.1.3 DENNEBOOM/MAMELODI EAST TAXI RANK (Origin), MIDRAND/ALEXANDRA/SANDTON CITY (Destination) GPTSHMATA1927(1001MY1001KO10052121)FROM DENNEBOOM/MAMELODI EAST MAIN TAXI RANK, LOAD, PROCEED INTO MASAKHANE ROAD, PROCEED INTO WATLOO ROAD, PROCEED STRAIGHT INTO WATERMEYER ROAD, PROCEED AND TURN RIGHT INTO N4 WEST, PROCEED AND TURN LEFT N1 SOUTH, PROCEED AND PASS CENTURION, PROCEED TURN LEFT INTO OLD JOHANNESBURG ROAD, PROCEED AND TURN RIGHT INTO BRAKFONTEIN ROAD, PROCEED AND TURN LEFT INTO OLD JOHANNESBURG ROAD, PROCEED AND TURN RIGHT INTO R562 WEST, TURN LEFT INTO NOORDWYK LEYER ROAD, PLROCEED AND TURN LEFT INTO VODACOM BOULEVARD, OFFLOAD ONLY, TURN BACK INTO BOULEVARD ROAD, PROCEED AND TURN LEFT INTO NOORDWYK LEYER ROAD, PROCEED AND TURN LEFT INTO NEW ROAD AVENUE. PROCEED AND TURN RIGHT INTO OLD PRETORIA MAIN ROAD, PROCEED AND TURN LEFT INTO SUID STREET, PROCEED INTO MIDRAND TAXI RANK, OFFLOAD ONLY, TURN RIGHT INTO SUID STREET, TURN LEFT INTO OLD PRETORIA MAIN ROAD, PROCEED AND TURN RIGHT INTO ALLENDALE ROAD, TURN LEFT MI SOUTH. PROCEED AND OFFRAMP LEFT INTO WOODMEAD ROAD, PROCEED AND TURN LEFT INTO WOODMEAD DRIVE. PROCEED AND TURN RIGHT INTO PRETORIA MAIN ROAD, PROCEED AND TURN LEFT INTO WATT AVENUE, PROCEED AND TURN LEFT INTO THIRD AVENUE, PROCEED INTO ALEXANDER MAIN TAXI RANK, OFFLOAD ONLY, PROCEED AND TURN RIGHT INTO THIRD AVENUE, PROCEED AND TURN LEFT INTO OLD PRETORIA MAIN ROAD, PROCEED AND TURN RIGHT INTO M85 (ARTRIGHT DRIVE), PROCEED AND TURN LEFT INTO KATHERINE AVENUE, TURN RIGHT SANDTON CITY MAIN TAXI RANK, OFFLOAD AND LOAD.

RETURN BACK USING SAME ROUTE.

7.1.1.3 DENNEBOOM/MAMELODI EAST TAXI RANK (Origin), HAMMANSKRAAL/KOPANONG MAIN TAXI RANK (Destination) - GPTSHMATA1928(1001MY1001N100052122)FROM DENNEBOOM STATION MAIN TAXI RANK, LOAD, TURN LEFT INTO TSAMAYA ROAD, PROCEED STRAIGHT INTO STORMVOEL STREET, PROCEED AND TURN RIGHT INTO N1 NORTH, PROCEED TURN LEFT AT WALLMANSTHAL OFF RAMP, TURN RIGHT INTO R101 NORTH, PROCEED AND CROSS DOUGLAS ROAD, PROCEED AND TURN LEFT INTO HAMMANSKRAAL/KOPANONG MAIN TAXI RANK.

FROM HAMMANSKRAAL KOPANONG MAIN TAXI RANK, LOAD, TURN RIGHT INTO HERMAN STREET, TURN RIGHT INTO R101, TURN LEFT TOWARDS WALLMANSTHAL ROAD, PROCEED AND TURN RIGHT INTO N1 SOUTH, PROCEED AND TURN LEFT INTO STORMVOEL/MAMELODI OFF RAMP, PROCEED AND TURN LEFT STORMVOEL ROAD, PROCEED AND TURN RIGHT INTO MASAKHANE ROAD, TURN RIGHT INTO ZASM STREET, PROCEE INTO DENNEBOOM MAIN TAXI RANK. OFFLOAD AND LOAD

7.1.1.3 DENNEBOOM STATION MAIN TAXI RANK (Origin), EKANGALA TEMPORARY ALLOCATED TAXI RANK (Destination) - GPTSHMATA1929(1001MY1201D410052123)FROM DENNEBOOM STATION LOAD, TURN RIGHT INTO TSAMAYA ROAD, PROCEED AND TURN LEFT INTO BAVIAAN ROAD,PROCEED AND RIGHT INTO CULLINAN ROAD, PROCEED AND PASS CULLINAN SHOPPING CENTRE, PROCEED AND TURN LEFT INTO BRONKORSPRUIT ROAD, PROCEED AND TURN RIGHT INTO EKANGALA TAXI RANK, OFFLOAD AND LOAD.

RETURN SAME ROUTE

7.1.1.3 DENNEBOOM/MAMELODI EAST TAXI RANK (Origin), WONDERBOOM STATION/WONDERPARK/ROSSLYN (Destination) - GPTSHMATA1931(1001MY1000N800052124)FROM DENNEBOOM/MAMELODI EAST TAXI RANK LOAD, INTO TSAMAYA ROAD PROCEED AND JOIN STORMVOEL PROCEED TURN RIGHT INTO N1 TO PIETERSBURG PROCEED TURN LEFT INTO ZAMBESI DRIVE PROCEED PASS KOLONADE, SINOVILLE PROCEED AND TURN RIGHT INTO LAVENDER ROAD, TURN LEFT INTO ONDERSTEPOORT ROAD TURN LEFT INTO M1 TO PRETORIA PROCEED UPTO WONDERBOOM STATION DROP OFF AND LOAD, TURN RIGHT INTO RACHEL DE BEER STREET PROCEED PASS THERESA PARK DROP OFF, PROCEED ON RACHEL DE BEER, PROCEED AND JOIN BRITS ROAD, CROSS OVER (R80) MABOPANE HIGHWAY TURN RIGHT INTO HEINRICH AVENUE TURN RIGHT INTO WONDERPARK SHOPPING CENTRE DROP OFF AND LOAD, FROM WONDERPARK SHOPPING CENTRE TURN LEFT INTO HEINRICH AVENUE TURN LEFT INTO BRITS ROAD PROCEED AND TURN LEFT INTO R80 MABOPANE HIGHWAY PROCEED UNTIL AT ROSSLYN OFF RAMP TURN LEFT INTO BRITS ROAD PROCEED AND JOIN ROSSLYN ROAD INTO ROSSLYN SHOPPING CENTRE DROP OFF AND LOAD,

RETURN BACK SAME ROUTE TO WONDERBOOM STATION, TURN RIGHT INTO ONDERSTEPOORT ROAD PROCEED AND TURN RIGHT INTO LAVENDER ROAD PROCEED AND TURN LEFT INTO ZAMBESI ROAD PROCEED, PASS SINOVILLE, PASS KOLONADE PROCEED AND TURN RIGHT INTO N1 SOUTH PROCEED AND TURN LEFT INTO STORNVOEL / MAMELODI OFF RAMP PROCEED AND TURN LEFT STORMVOEL ROAD TURN RIGHT INTO MASAKHANE ROAD TURN RIGHT INTO ZASM STREET, TURN RIGHT INTO DENNEBOOM STATION DROP OFF.

7.1.1.3 DENNEBOOM/MAMELODI EAST TAXI RANK (Origin), WONDERBOOM STATION/WONDERPARK/ROSSLYN (Destination) - GPTSHMATA1931A1(1001MY1000N900052125)FROM DENNEBOOM/MAMELODI EAST TAXI RANK LOAD, INTO TSAMAYA ROAD PROCEED AND JOIN STORMVOEL PROCEED TURN RIGHT INTO N1 TO PIETERSBURG PROCEED TURN LEFT INTO ZAMBESI DRIVE PROCEED PASS KOLONADE, SINOVILLE PROCEED AND TURN RIGHT INTO LAVENDER ROAD, TURN LEFT INTO ONDERSTEPOORT, PROCEED AND PASS AKASIA, PROCEED AND JOIN BRITS ROAD PROCEED AND JOIN ROSSELYN ROAD, PROCEED STRAIGHT INTO ROSSLYN TAXI RANK DROP OFF AND LOAD.

RETURN BACK THE SAME ROUTE. DROP OFF AND LOAD.

7.1.1.3 DENNEBOOM/MAMELODI EAST TAXI RANK (Origin), TEMBISA OAKMOOR TAXI RANK (Destination) -GPTSHMATA1932(1001MY1001MK10052126)FROM DENNEBOOM/MAMELODI EAST TAXI RANK LOAD, PROCEED AND JOIN MASAKHANE ROAD, PROCEED AND JOIN WATLOO ROAD, PROCEED AND JOIN WATER MEYER ROAD, TURN RIGHT INTO N4 WEST, PROCEED AND TURN LEFT INTO N1 SOUTH, PROCEED TURN LEFT INTO JAN SMUTS OFF RAMP (R21) PROCEED AND TURN LEFT INTO OLIFANTSFONTEIN OFF RAMP, TURN RIGHT OLD KEMPTON PARK ROAD DROP OFF, PROCEED STRAIGHT AND TURN LEFT INTO OLD KEMPTON PARK DROP OFF ROAD, TURN RIGHT INTO TEMBISA SOUTH ROAD DROP OFF, PROCEED AND TURN LEFT INTO BRIAN MAZIBUKO STREET DROP OFF, PROCEED STRAIGHT INTO TEMBISA OAKMOOR TAXI RANK DROP OFF AND LOAD.

RETURN BACK THE SAME ROUTE.

7.1.1.3 DENNEBOOM/MAMELODI EAST TAXI RANK (Origin), TEMBISA OAKMOOR TAXI RANK (Destination) -GPTSHMATA1932A1(1001MY1001MK10052127)FROM DENNEBOOM/MAMELODI EAST TAXI RANK LOAD, PROCEED AND JOIN MASAKHANE ROAD, PROCEED AND JOIN WATLOO ROAD, PROCEED AND JOIN WATER MEYER ROAD, TURN RIGHT INTO N4 WEST, PROCEED AND TURN LEFT INTO N1 SOUTH, PROCEED TURN LEFT INTO BOTHA AVENUE, DROP OFF AT IRENE STATION, PROCEED AND JOIN IRENE ROAD, PROCEED STRAIGHT UNTIL AT OLIFANTS FONTEIN ROAD DROP OFF, PROCEED AND PASS TEMBISA HOSPITAL DROP OFF, PROCEED AND JOIN BRIAN MAZIBUKO STREET, PROCEED STRAIGHT INTO TEMBISA OAKMOOR TAXI RANK DROP OFF AND LOAD.

RETURN BACK THE SAME ROUTE.

7.1.1.4 DENNEBOOM STATION MAIN TAXI RANK (Origin), NELLMAPIUS\EXT1,2,3,4 (Destination) -GPTSHMATA1916(1001MY1001PO00052312)FROM DENNEBOOM STATION MAIN TAXI RANK .TURN LEFT INTO MASAKHANE ROAD,JOIN SIMON VERMOOTEN ROAD,DROP OFF AND LOAD,TURN LEFT INTO PRETORIA ROAD,TURN LEFT INTO LOV DRIVE AVENUE INTO NELLMAPIUS. DROP OFF AND LOAD.

RETURN BACK THE SAME ROUTES.

7.1.1.4 DENNEBOOM/MAMELODI EAST TAXI RANK (Origin), Cullinan (Oak Ave & R513) (Destination) -GPTSH(MATA)1930(1001QA1000Q210120460)FROM DENNEBOOM/ MAMELODI EAST TAXI RANK LOAD, TURN RIGHT INTO TSAMAYA ROAD, PROCEED AND TURN LEFT INTO BAVIAAN ROAD, PROCEED AND RIGHT INTO CULLINAN ROAD, PROCEED STRAIGHT INTO CULLINAN SHOPPING CENTRE DROP OFF AND LOAD, AND RETURN BACK SAME ROUTE TO DENNEBOOM /MAMELODI EAST TAXI RANK.

 807 Dr van der Merwe street, Doornpoort, Doornpoort, 0208 Ga-Rankuwa United Taxi Association

Gazette Number: GPGTSHW 652 (29 Apr 2014)

- 1) AOGPGP0114849 2) MR Metsoamere 5903315388082 3
- 4) LNWN/A71346 Amendment of Route
- 6)
- 7.1.) Proposed List of Routes
- 7.1.1.) Minibus taxi-type service
- 7.1.1.1. Ga-Rankuwa NU (Brits Rural) (Origin), Mabopane railway Station Taxi Rank(Brits) (Destination) -BRCNWGUTA01(6201FP6000ZC00047262) From Ga- Rankuwa Taxi Rank to Mabopane Railway Station through Zones 1,2,3,4,5,6,7,8 Ga-Rankuwa Heights,Ga Rankuwa View (RDP)Hebron,Morula sun,Morula View,Block B through Loveday Street,Terminus to Walter Garage,Lebanon,MalatIheng,Manamelong School to Mabopne Railway Station and return Alternative

5) 1 x 15 (Seating)

From Ga-Rankuwa Taxi Rank through M17 to Soshanguve and back.

- 7.1.1.2. Ga-Rankuwa NU (Brits Rural) (Origin), Mafikeng Taxi Rank (Destination) -GPTSH(GUTA)4001(1201FP6000YX10152885)FROM GA-RANKUWA TAXI RANK TURN LEFT INTO PILANE STREET. PROCEED STRAIHGT AND TURN LEFT INTO KGWARE ROAD (M21), TURN RIGHT INTO (OLD N4) ROAD, PROCEED TO SPOORWEG R566,TURN RIGHT HERWOED(R511),TURN LEFT PIENAAR STREET,TURN LEFT DEWITS STREET INTO BRITS TAXI RANK OFFLOAD/LOAD BACK INTO RUGTER STREET, TURN RIGHT INTO(N4) PROCEEDTHROUGH SHELL ULTRA CITY MARIKANA TOLL PLAZA OFF RAMP(R30), NELSON MANDELA DRIVE,TURN RIGHT BOSCH STREET,PROCEED TURN LEFT.PRESS MBEKI STREET STRAIGHT INTO RUSTERNBURG TAXI RANK OFFLOAD /LOAD AND BACK INTO WATSONIA STREET, BACK INTO RUSTERNBURG KLOOF(N4), PROCEED STRAIGHT MOGWASE (R566)HIGHWAY LOST CITY (R566) PROCEED STRAIGHT INTO SWARTRUGENS (N4), TURN INTO (R509) PROCEED STRAIGHT TO TAXI RANK OFFLOAD, PROCEED STRAIGHT INTO (N4) HIGHWAY MAIN STREET TO MAFIKENG TURN LEFT GERRIT MARITS , TURN LEFT TO SHIPPART STREET (R49) TURN RIGHT INTO RISSIK STREET INTO MAFIKENG TAXI RANK AND RETURN THE SAME THE SAME ROUTE.
- 7.1.1.3. Ga-Rankuwa NU (Brits Rural) (Origin), Mafikeng Taxi Rank (Destination) -GPTSH(GUTA)4001A1(1201FP6000YX10152886)FROM GARANKUWA TAXI RANK THROUGH PILANE STREET TURN LEFT KGWARE ROAD ,JUMP OLD (N4) HIGHWAY ,DE WILD (R566) ROAD PROCEED STRAIGHT BRITS (R512) ROAD PROCEED STRAIGHT MARIKANA TOLL PLAZA ,PROCEED STRAIGHT RUSTERNBURG (R513) TURN LEFT KOSTER ROAD (R52) PROCEED STRAIGHT LICHTENBURG(R503) TURN RIGHT RISSIK STREET TURN RIGHT GERRIT MARITS(R18) DRIVE PROCEED STRAIGHT TURN LEFT ROOIGROUND (ITSOSENG)DRIVE TURN RIGHT BAKERVILLE (505) ROAD TURN RIGHT INTO SHIPPORT (R49) TURN LEFT INTO SLURRY ROAD INTO MAFIKENG TAXI RANK OFFLOAD/LOAD BACK INTO MOFOLO STREET LEFT INTO VALLEY STRAIGHT PROCEED TO MMABATHO TAXI RANK OFFLOAD/LOAD RETURN THE SAME ROUTE.
- 7.1.1.4. Ga-Rankuwa NU (Brits Rural) (Origin), Rustenburg Taxi Rank(Rustenburg) (Destination) -GPTSH(GUTA)4002(1201FP6000YJ10152887)FROM GARANKUWA TAXI RANK TURN LEFT INTO PILANE STREET TURN LEFT INTO KGWARI ROAD (M21),TURN RIGHT INTO DE WILD (R566) ROAD PROCEED STRAIGHT BOKFONTEIN STREET TURN LEFT(R30) ROAD TURN RIGHT INTO (N4) FREEWAY NEXT TO SHELL GARAGE POROCEED STRAIGHT MOOI NOOI TOLL PLAZA,PROCEED INTO (N4) HIGHWAY INTO (R30) ROAD TURN LEFT ENGINE GARAGE ,LEFT INTO NELSON MANDELA DRIVE, STRAIGHT BETWEEN TWO BP GARAGE TURN LEFT,INTO MALAN STREET LEFT INTO RUSTERNBURG TAXI RANK OFFLOAD/LOAD AND RETURN THE SAME ROUTE.
- 7.1.1.5. Ga-Rankuwa NU (Brits Rural) (Origin), Rustenburg Taxi Rank(Rustenburg) (Destination) -GPTSH(GUTA)4002A1(1201FP6000YJ10152888)FROM GARANKUWA TAXI RANK MOLOTLE STREET TURN LEFT PILANE STREET, TURN LEFT INTO KWARI ROAD(M21) PROCEED UP TO SKIETFONTEIN BUTCHERY TURN RIGHT INTO SILKAATSNEK STREET TURN LEFT XANADU ROAD(R512) PELINDABA TOLL PLAZA BROEDESTROOM ROAD(R512) TURN LEFT INTO (R512) TUNNEL PROCEED STRAIGHT NEXT TO IFAFA MALL TURN LEFT ECO-PARK STREET TURN RIGHT WESTLAKE STREET PROCEED STRAIGHT NEXT TO IFAFA MALL TURN LEFT ECO-PARK STREET) TURN RIGHT INTO BYEKOS STREET (R514) BEETHOVEN STREET (R511) TURN LEFT RUSTERNBURG ROAD THEN INTO SCOTT STREET HAKUNA MATATA TUNNEL NEXT TO ENGINE GARAGE PROCEED STRAIGHT(R512) ROAD TYHEN INTO MOOI NOOI ROAD(R104), BUFFELSFONTEIN STREET INTO MAJAKANENI STREET STRAIGHT INTO ELANDSDRIF ROAD (R104) AND PROCEED ALONG (R104) INTO (N4) FREEWAY OFFRAMP.TURN INTO VALENCIA STREET(R24) TURN RIGHT WATERVAL ROAD (R30) TURN LEFT MOLEM STREET INTO NELSON MANDELA DRIVE TURN RIGHT MALAN STREET LEFT INTO RUSTERNBURG TAXI RANK OFFLOAD/LOAD RETURN THE SAME ROUTE.
- 7.1.1.6. Ga-Rankuwa NU (Brits Rural) (Origin), Brits Taxi Rank (Destination) -GPTSH(GUTA)4004(1201FP1000Z800152889)FROM GOERGE MUKHARI HOSPITAL TAXI RANK LOAD,TURN RIGHT INTO PILANE STREET AND LEFT PROCEED STRAIGHT AND TURN LEFT INTO KGWARE ROAD PROCEED AND TURN RIGHT INTO (R566) PROCEED STRAIGHT INTO INDUSTRIAL SITE TURN RIGHT INTO KROKODIL DRIFT AVENUE PROCEED AND TURN RIGHT INTO PIET-PRETORIUS STREET PROCEED AND TURN LEFT INTO TARF STREET PROCEED AND TURN LEFT INTO MARTHINUS RUS STREET DROP OFF PROCEED TURN RIGHT INTO BRITS HENDRICK VERWOED AVENUE PROCEED STRAIGHT AND TURN RIGHT INTO BRITS MAIN TAXI

RANK DROP OFF GO BACK AND JOIN CROCODILE, TURN RIGHT PROCEED, TURN LEFT INTO PIENAAR STREET BRITS C.B.D DROP OFF PROCEED AND TURN LEFT INTO BEHRENSSTREET PROCEED TURN RRIGHT INTO BEHRENS GARAGE ,TAXI RANK DROP OFF/LOAD TURN RIGHT INTO BEHRENS STREET TURN LEFT INTO RAILWAY STREET PROCEED AND TURN RIGHT INTO RAILWAY LINE, TURN LEFT INTO TOM STREET PROCEED, STOP SIGN TURN INTO CAREL STREET PROCEED AND TURN LEFT INTO CROCODILE STREET PROCEED, ROBOT TURN RIGHT INTO HENDRIK VERWOED AVENUE GO BACK TO GARANKUWA USING THE SAME ROUTE.

- 7.1.1.7. Ga-Rankuwa NU (Brits Rural) (Origin), Mabopane railway Station Taxi Rank(Brits) (Destination) -GPTSH(GUTA)4005(1201FP1000ZC00152890)FROM GARANKUWA TAXI RANK, LOAD, TURN LEFT INTO MOLOTLEGI STREET, TURN RIGHT INTO GARANKUWA SHOPPING COMPLEX. DROPOFF/LOAD, TURN INTO Various ZONES (1,2,3,4,5,6,7,8,15RDP,16 & 20) TURN BACK INTO MOLOTLEGI STREET PROCEED AND TURN RIGHT INTO LUCAS MANGOPE DRIVE (M21) DROP OFF/LOAD PROCEED THROUGH TSUNAMI VILLAGE DROP OFF/LOAD PROCEED INTO UNIT 17 DROP OFF/LOAD PROCEED INTO GARANKUWA INDUSTRIAL SITE DOP OFF/LOAD.PROCEED INTO HEBRON DROP OFF/LOAD PROCEED INTO ODI HOSPITAL DROP OFF/LOAD. PROCEED STRAIGHT WITH ODINBURG ROAD, PROCEED TO KLIPGAT TAXI RAK OFFLOAD, BACK TO ODINBURG ROAD TURN LEFT TO ODI PRESON STREET, TURN BACK INTO LUCAS MANGOPE DRIVE PROCEED INTO MORULA SUN DROP OFF/LOAD, PROCEED INTO MABOPANE TOWNSHIP DROP OFF/LOAD PROCEED TURN LEFT INTO LUCAS MANGOPE ROAD DROP OFF/LOAD PROCEED TO LEBANON STREET. TURN RIGHT INTO NGAKA MASEKO HIGH SCHOOL, DROP OFF/LOAD PROCEED TURN RIGHT MATHLENG STREET .DROP OFF/LOAD PROCEED INTO SIAMISANG PRIMARY SCHOOL DROP OFF/LOAD. PROCEED AND TURN RIGHT AND LEFT DROP OFF/LOAD PROCEED INTO MABOPANE SHOPPING COMPLEX DROP OFF. PROCEED AND TURN RIGHT INTO MABOPANE STATION TAXI RANK.DROP OFF/LOAD TURN BACK THE SAME ROUTE TO GARANKUWA.
- 7.1.1.8. Ga-Rankuwa NU (Brits Rural) (Origin), BLOED STREET TAXI RANK (Destination) -GPTSH(GUTA)4007(1201FP1001O510152891)FROM GARANKUWA HOSPITAL TAXI RANK INTO PILANE PILANE STREET,TURN RIGHT INTO MOLOTLEGI,TURN RIGHT INTO(R566)ROSSLYN ROAD PROCEED STRAIGHT,TURN RIGHT INTO DOREEN ROAD(M20) SPAR COMPLEX.TURN LEFT TO DAAN DE WET NEL DRIVE INTO FIRST STREET TO PRETORIA NORTH INTO GERRIT MARITZ, TURN RIGHT KOOS DE LANEY DROP OFF/LOAD TURN LEFT PRESIDENT STEYN,TURN RIGHT TO RACHEL DE BEER STREET DROP OFF/LOAD,PAUL KRUGER TO WONDERBOOM DROP OFF/LOAD, DF MALAN(M1) DRIVE.TURN LEFT TO LAVENDER DRIVE,MAKRO TO LOUIS TRIECHARTT STREET, TO FRED NICHOLSON STREET, FRANCINAHSTREET, VOORTREKKER STREET, Y-JUNCTION,HF VERWOED STREET TO VOORTREKKER STREET(M5), DR SAVAGE STREET,SOUTPANSBERG STREET,BOOM STREET DROP OFF/LOAD AND TURN RIGHT INTO PRINSLOO STREET,TURN LEFT TO VAN DER WALDT STREET AND TO BLOED STREET TAXI RANK.
- 7.1.1.9. Ga-Rankuwa NU (Brits Rural) (Origin), Mothutlung Taxi Rank(Brits) (Destination) -GPTSH(GUTA)4003(1201FP10010C00152892)FROM GARANKUWA OK TAXI RANK,LOAD,TURN RIGHT AND LEFT INTO KGWARE ROAD PROCEED STRAIGHT INTO ZONE 16,JEALOUS DOWN TURN RIGHT PROCEED-STRAIGHT INTO MMAKAU DROP OFF AND LOAD,PROCEED STRAIGHT TO MOUMONG DROP OFF/LOAD TURN RIGHT INTO MOTHUTLUNG DROPOFF/LOAD,PROCEED TO ENGEN GARAGE TURN LEFT DROP OFF/LOAD. PROCEED STRAIGHT AND TURN RIGHT DROP OFF/ LOAD,PROCEED STRAIGHT TO STOP SIGN,TURN RIGHT DROP OFF/LOAD.PROCEED STRAIGHT BACK TO GARANKUWA SAME ROUTE.
- 7.1.1.1 Ga-Rankuwa Zone1 (Ga Rankuwa) (Origin), Soshanguve (Northern Pretoria) (Destination) -GPTSH(GUTA)4006(12062012055T00202094)GARANKUWA TAXI RANK TO SOSHANGUVE:FROM GARANKUWA TAXI RANK AND GEORGE MUKHARI HOSPITAL LOAD AND TURN LEFT PASS MEDUNSA AND MEDUNSA STATION.PROCEED AND TURN LEFT INTO (M17) DROP OFF/LOAD.PROCEED INTO EXTENSION 10 AND 11 DROP OFF/LOAD. PROCEED INTO T.T EXTENSION DROP OFF/LOAD. PROCEED INTO SOSHANGUVE EXT UU AND WW DROP OFF/LOAD. PROCEED TURN LEFT INTO BUITEKANT ROAD (LEBALENG) DROP OFF/LOAD PROCEED, TURN LEFT INTO SOSHANGUVE BLUE MAIN TAXI RANK DROP OFF/LOAD TURN BACK SAME ROUTE TO GARANKUWA TAXI RANK AND GEORGE MUKHARI HOSPITAL.
- 7.1.1.1 GA-RANKUWA MAIN TAXI RANK (Origin), Bloed Street Taxi Rank(Pretoria) (Destination) -GPTSH(GUTA)4013(10021A10010O00202146)From Ga-rankuwa taxi rank to Pretoria Bloed Street Taxi rank via Rosslyn, Orchards,Chantelle,WonderPark,Tereza Park,PTA North, Wonderboom, Park town, DF Malan,Capital Park, Paul Kruger St, Andries St, Vermeulen St, Du Toit St, Bloed Street Taxi Rank and Back.
- 7.1.1.1 Ga-Rankuwa Taxi Rank(Ga-Rankuwa) (Origin), Van Der Waldt & Bloed (Van Der Waldt & Bloed) (Destination) -GPTSH(GUTA)4014(1000ZJ1000LF00202147)From Ga-Rankuwa taxi Rank to Pretoria Taxi Rank (Van der Walt Street) via Rosslyn, Orchards, WonderPark via R80, VanderHoff St, Marabastad to Pretoria Taxi Rank-Van Der Walt Street and return.ALTERNATIVE 1. From Ga-Rankuwa taxi Rank through Klersroord, Wonderboom, D.F. Malan drive, Boom Street, Schubart street, Paul Kruger, Andries street, into Vermeulen Street, Beatrix Street, Du Toit street into Bloed Street to Bloede Street Taxi Rank and Back.
- 7.2.) Current List of Routes

7.2.1.) Minibus taxi-type service

7.2.1.1. Ga-Rankuwa NU (Brits Rural) (Origin), Mabopane railway Station Taxi Rank(Brits) (Destination) -BRCNWGUTA01(6201FP6000ZC00047262) From Ga- Rankuwa Taxi Rank to Mabopane Railway Station through Zones 1,2,3,4,5,6,7,8 Ga-Rankuwa Heights,Ga Rankuwa View (RDP)Hebron,Morula sun,Morula View,Block B through Loveday Street,Terminus to Walter Garage,Lebanon,Malatlheng,Manamelong School to Mabopne Railway Station and return Alternative

From Ga-Rankuwa Taxi Rank through M17 to Soshanguve and back.

5) 1 x 14 (Seating)

3) 45 JAN COETZEE, JAN NIEMAND PARK, TSHWANE,

Gazette Number: GPGTSHW 652 (29 Apr 2014)

0122 Mamelodi Local Long Distance Taxi Association

- 1) AOGPGP0114849 2) VJ NDULI 8403185289087
- 4) LGPGP0165771 Transfer of OL
- 6)
- 7.1.) Proposed List of Routes
- 7.1.1.) Minibus taxi-type service
- 7.1.1.1. DENNEBOOM STATION MAIN TAXI RANK (Origin), Pretorius & Van Der Waldt (Pretorius & Van Der Waldt) (Destination) - GPTSH(MALLDTA)2002(1001MY1000L800056748)FROM DENNEBOOM STATION MAIN TAXI RANK, LOAD, TURN LEFT INTO MASAKHANE ROAD, PROCEED STRAIGHT INTO WATLOO ROAD, TURN RIGHT INTO PRETORIA STREET, PROCEED TO SILVERTON, OFFLOAD AND LOAD, PROCEED STRAIGHT INTO CHURCH STREET, OFFLOAD AND LOAD, PROCEED AND TURN RIGHT INTO VAN DER WALT STREET, OFFLOAD AND LOAD.

RETURN ROUTE: FROM PRETORIA VAN DER WALT STREET INFORMAL TAXI, LOAD, TURN RIGHT INTO BOOM STREET, TURN RIGHT INTO PRINSLOO STREET, PROCEED AND TURN LEFT INTO CHURCH STREET,... PROCEED USING THE SAME ROUTE BACK TO DENNEBOOM STATION MAIN TAXI RANK.

7.1.1.2. DENNEBOOM STATION MAIN TAXI RANK (Origin), BELLE OMBRE MAIN TAXI RANK (Destination) -GPTSH(MALLDTA)2001.A1(1001MY1001R900056746)FROM DENNEBOOM STATION MAIN TAXI RANK, LOAD, TURN LEFT INTO TSAMAYA ROAD, PROCEED INTO STORMVOEL ROAD, PROCEED TO WATLOO STATION, OFFLOAD AND LOAD, PROCEED TO EERSTERUS STATION, OFFLOAD AND LOAD, PROCEED TO EASTLY SHOPPING CENTER, OFFLOAD AND LOAD, PROCEED AND TURN LEFT INTO C.R SWART AVENUE, PROCEED INTO MICHEAL BRINK STREET, PROCEED TO VILLERIA, DROP OFF AN DLOAD, PROCEED TO GEZINA, DROP OFF AND LOAD, PROCEED AND TURN LEFT INTO HF VERWOERD 9TH AVENUE, DROP OFF AND LOAD, TURN RIGHT INTO DOCTOR SAVAGE ROAD, PROCEED TO HF VERWOERD HOSPITAL, DROP OFF AND LOAD, PROCEED AND TURN RIGHT INTO BLOED STREET, PROCEED TO PRINSLOO TAXI RANK, OFFLOA, PROCEED AND TURN RIGHT INTO JERUSALEM STREET, PROCEED AND TURN RIGHT INTO BOOM STREET, OFFLOAD, PROCEED TO MARABASTAD/BELLE OMBRE MAIN TAXI RANK, OFFLOAD AND LOAD,

RETURN ROUTE: FROM MARABASTAD/BELLE OMBRE MAIN TAXI RANK, LOAD, TURN LEFT INTO BOOM STREET, TURN LEFT INTO VOORTEKKER ROAD, PROCEED AND TURN RIGHT INTO FREDERIKA STREET, OFFLOAD AND LOAD, TURN RIGHT INTO FRATES STRET, PROCEED AND TURN LEFT INTO MICHAEL BRINK STREET, OFFLOAD AND LOAD,... CONTINUE USING SAME ROUTE AS TAKEN WHEN COMING TO BELLE OMBRE, ALL THE WAY BACK TO DENNEBOOM STATIO MAIN TAXI RANK.

- 7.1.1.3. DENNEBOOM STATION MAIN TAXI RANK (Origin), BELLE OMBRE MAIN TAXI RANK (Destination) -GPTSH(MALLDTA)2001(1001MY1001R900056743)FROM DENNEBOOM STATION MAIN TAXI RANK, LOAD, TURN LEFT INTO TSAMAYA ROAD, PROCEED INTO STORMVOEL ROAD, PROCEED TO WATLOO STATION, OFFLOAD AND LOAD, PROCEED TO EERSTERUS STATION, OFFLOAD AND LOAD, PROCEED TO EASTLY SHOPPING CENTER, OFFLOAD AND LOAD, PROCEED AND TURN LEFT INTO C.R SWART AVENUE, PROCEED TO KILNER PARK SHOPPING CENTER, OFFLOAD AND LOAD, PROCEED AND TURN RIGHT INTO SOUTPANSBERG ROAD, OFFLOAD AND LOAD, PROCEED TO QUEENSWOOD SHOPPING CENTER, OFFLOAD AND LOAD, PROCEED TO RIETEN DALE OLD AGE HOSPITAL, OFFLOAD AND LOAD, PROCEED STRAIGHT INTO DOCTOR SAVAGE ROAD, TURN RIGHT INTO BLOED STREET, OFFLOAD AND LOAD, PROCEED TO BLOED STREET TAXI RANK, OFFLOAD, PROCEED AND TURN RIGHT INTO JERUSALEM STREET, OFFLOAD, TURN RIGHT INTO BOOM STREET, OFFLOAD, PROCEED TO MARABASTAD/BELLE OMBRE MAIN TAXI RANK, OFFLOAD AND LOAD, RETURN BACK USING THE SAME ROUTE.
- 7.1.1.4. DENNEBOOM STATION MAIN TAXI RANK (Origin), MAMELODI DENNEBOOM TAXI RANK (Destination) -GPTSH(MALLDTA)2003(1001MY1001KB00056749)FROM DENNEBOOM TAXI RANK LOAD AND PROCEED AND TURN RIGHT INTO TSAMAYA, PROCEED AND TURN RIGHT INTO BUFFERZONE SECTION, OFFLOAD AND LOAD, PROCEED TO IKAGENG SECTION, OFFLOAD AND LOAD, PROCEED TO EXTENTION 6, OFFLOAD AND LOAD ALL THE WAY, PROCEED TO EXTENTION 5, OFFLOAD AND LOAD.

RETURN ROUTE, FROM EXTENTION 5 TO DENNEBOOOM, FROM EXTENTION FIVE LOAD, RETURN USING THE SAME ROUTE, LOADING AND OFFLOADNG ALL THE WAY.

7.1.1.5. DENNEBOOM STATION MAIN TAXI RANK (Origin), MAMELODI DENNEBOOM TAXI RANK (Destination) -GPTSH(MALLDTA)2004(1001MY1001KB00056750)FROM DENNEBOOM TAXI RANK , LOAD AND TURN RIGHT INTO TSAMAYA ROAD , OFFLOAD AND LOAD , PROCEED TO MAHUBE VALLEY , TURN RIGHT INTO BOKAMOSO ROAD , OFFLOAD AND LOAD , PROCEED AND TURN RIGHT INTO HECTOR PETERSON STREET , OFFLOAD AND LOAD , PROCEED AND TURN LEFT INTO TSAMAYA ROAD , OFFLOADN AND LOAD ALONG THE WAY ,AND

TURN LEFT INTO DENNEBOOM TAXI RANK, OFFLOAD AND LOAD.

RETURN USING SAME ROUTE

- 7.1.1.6. DENNEBOOM STATION MAIN TAXI RANK (Origin), MAMELODI DENNEBOOM TAXI RANK (Destination) -GPTSH(MALLDTA)2005(1001MY1001KB00056751)FROM DENNEBOOM TAXI RANK TURN RIGHT INTO TSAMAYA ROAD, PROCEED AND TURN RIGHT INTO SHILOVANE STREET, PROCEED AND TURN LEFT INTO HANS STRYDOM STREET, PROCEED AND TURN RIGHT INTO HECTOR PETERSON, PROCEED AND PASS PHASE 5 SECTION, PROCEED TO SECTION 11, OFFLOAD AND LOAD, PROCEED TO SECTION EXTENTION 22, OFFLOAD AND LOAD AFTER TRAFFIC CIRCLE MAKE A U-TURN INTO HECTOR PETERSON AND RETURN USING THE SAME ROUTE.
- 7.1.1.7. DENNEBOOM STATION MAIN TAXI RANK (Origin), MACHIDING MAIN TAXI RANK* (Destination) -GPTSH(MALLDTA)2006.INP(1001MY10021Q00056755)FROM DENNEBOOM STATION MAIN TAXI RANK, LOAD, TURN RIGHT INTO TSAMAYA ROAD, TURN LEFT INTO HANS STRYDOM ROAD, PROCEED STRAIGHT INTO R573, PROCEED AND TURN RIGHT INTO MOLOTO ROAD, PROCEED AND PASS KWA MHLANGA, PROCEED AND TURN RIGHT INTO DENILTON TAXI RANK, OFFLOAD ONLY, PROCEED AND TURN RIGHT INTO MOLOTO ROAD, PROCEED AND TURN LEFT INTO MACHIDING ROAD, PROCEED AND TURN RIGHT INTO MOLOTO ROAD, RIGHT INTO DENILTON TAXI RANK, OFFLOAD ONLY, PROCEED AND TURN RIGHT INTO MOLOTO ROAD, PROCEED AND TURN LEFT INTO MACHIDING ROAD, PROCEED AND TURN RIGHT INTO MACHIDING MAIN TAXI RANK, OFFLOAD AND LOAD.

RETURN BACK USING SAME ROUTE:

7.1.1.8. DENNEBOOM STATION MAIN TAXI RANK (Origin), BRONKHORSPRUIT MAIN TAXI RANK (Destination) -GPTSH(MALLDTA)2010.INP(1001MY10020800056761)FROM DENNEBOOM STATION MAIN TAXI RANK, LOAD, TURN LEFT INTO MASAKHANE ROAD, PROCEED STRAIGHT INTO WATLOO ROAD, TURN LEFT INTO CHURCH STREET, PROCEED SILVERTON, PROCEED INTO PRETORIA STREET, LOAD, PROCEED AND TURN LEFT INTO KRUGER STREET, PROCEED AND TURN RIGHT INTO BRONKHOSPRUIT MAIN TAXI RANK, OFFLAOD AND LOAD,

RETURN USING THE SAME ROUTE.

7.1.1.9. DENNEBOOM STATION MAIN TAXI RANK (Origin), FALBANK MAIN TAXI RANK* (Destination) -GPTSH(MALLDTA)2008.INP(1001MY10021S00056759)FROM DENNEBOOM STATION MAIN TAXI RANK, LOAD, TURN RIGHT INTO TSAMAYA ROAD, PROCEED AND TURN LEFT INTO HANS STRYDOM STREET, PROCEED STRAIGHT INTO R573, PROCEED AND TURN RIGHT INTO MOLOTO ROAD, PROCEED TO MOLOTO VILLAGE, OFFLOAD, PROCEED AND TURN INTO R568, PROCEED AND TURN LEFT INTO VALBANK ROAD, PROCEED AND TURN RIGHT INTO VALBANK MAIN TAXI RANK. OFFLOAD AND LOAD.

RETURN BACK USING SAME ROUTE

7.1.1.1 DENNEBOOM STATION MAIN TAXI RANK (Origin), KWANDEBELE – KWA MHLANGA MAIN TAXI RANK* (Destination) - GPTSH(MALLDTA)2007.INP(1001MY10021R00056758)FROM DENNEBOOM STATION MAIN TAXI RANK, LOAD, TURN RIGHT INTO TSAMAYA ROAD, PROCEED AND TURN LEFT INTO HANS STRYDOM ROAD, PROCEED STRAIGHT R573, PROCEED AND TURN RIGHT INTO MOLOTO ROAD, PROCEED AND TURN LEFT INTO KWA MHLANGA TAXI RANK, OFFLOAD AND LOAD.

RETURN BACK USING SAME ROUTE.

- 1) AOGPGP0114691 2) NP DITSHEGO 6807175584087
- 4) LGPGP0142025 Transfer of OL
- 6)

- 3) 2460 MALANDELA STREET, TSAKANE, BRAKPAN, 1550 GREATER BRAKPAN TAXI ASSOCIATION
- 5) 1 x 15 (Seating) Gazette Number: GPG110 (09 Apr 2014)

- /
- 7.1.) Proposed List of Routes
- 7.1.1.) Minibus taxi-type service
- 7.1.1.1. BRAKPAN STATION TAXI RANK (Origin), PRETORIA PUTLA TAXI RANK (Destination) -GPEMM(GBTA)0810(1001ZV10020410056521)FROM BRAKPAN STATION TAXI RANK LOAD,TURN LEFT STATION ROAD,PROCEED STRAIGHT INTO MAIN REEF ROAD,TURN RIGHT INTO SNAKE ROAD,TURN LEFT INTO PRETORIA ROAD,TURN RIGHT INTO GREAT NORTH ROAD,PROCEED STRAIGHT AND TURN RIGHT INTO BRAND WOOD PARK,TURN RIGHT INTO R21,PROCEED STRAIGHT AND JOIN VAN DER WALT STREET, TURN RIGHT INTO BOOM STREET,TURN LEFT INTO H.F. VERWOERD ROAD,TURN RIGHT INTO PUTLA TAXI RANK DROP OFF AND LOAD AND RETURN BACK SAME ROUTE TO BRAKPAN STATION TAXI RANK
- 7.1.1.2. BRAKPAN STATION TAXI RANK (Origin), BOSMAN STATION MAIN TAXI RANK (Destination) -GPEMM(GBTA)0809(1001ZV1001RS10056520)FROM BRAKPAN STATION TAXI RANK LOAD, TURN LEFT INTO STATION ROAD, PROCEED STRAIGHT INTO MAIN REEF ROAD, TURN RIGHT INTO SNAKE ROAD, TURN LEFT INTO PRETORIA ROAD, TURN RIGHT INTO GREAT NORTH ROAD, PROCEED STRAIGHT AND TURN RIGHT INTO BRAND WOOD PARK, TURN RIGHT INTO R21, PROCEED STRAIGHT AND JOIN VAN DER WALT STREET, TURN LEFT INTO RAILWAY STREET, TURN RIGHT INTO BOSMAN STREET, PROCEED STRAIGHT INTO PRETORIA STATION BOSMAN TAXI RANK DROP OFF AND LOAD AND RETURN BACK SAME ROUTE TO BRAKPAN STATION TAXI RANK.
- 7.1.1.3. TSAKANE MAIN TAXI RANK (Origin), HEIDELBERG TAXI RANK* (Destination) -GPEMM(GBTA)0808(1001ZZ1001WM10056519)FROM TSAKANE TAXI RANK LOAD,PROCEED STRAIGHT AND JOIN GELUKSDAL ROAD,TURN LEFT INTO R23,TURN LEFT INTO LOUW STREET,TURN RIGHT INTO JACOBS STREET,TURN LEFT INTO VOORTREKKER STREET,PROCEED STRAIGHT INTO HEIDELBERG TAXI RANK DROP OFF AND LOAD AND RETURN BACK SAME ROUTE TO TSAKANE TAXI RANK.
- 7.1.1.4. GELUKSDAL BLUE TAXI RANK (Origin), DUNSWART STATION TAXI RANK (Destination) -GPEMM(GBTA)0806(1001ZW1001JS00056518)FROM GELUKSDAL BLUE TAXI RANK TAXI LOAD,PROCEED STRAIGHT INTO UITTOG AVENUE,TURN LEFT INTO GELUKSDAL ROAD,TURN RIGHT INTO HEILDELBURG ROAD PROCEED STRAIGHT AND TURN LEFT INTO AIRPORT ROAD DROP OFF AND LOAD,TURN RIGHT INTO VAN DYK ROAD,PROCEED STRAIGHT INTO BARRY MARAIS DRIVE ,TURN RIGHT COMMISSIONER STREET DROP OFF,TURN LEFT INTO MAIN REEF ROAD TURN LEFT INTO DUNSWART STATION TAXI RANK DROP OFF AND LOAD AND RETURN BACK SAME ROUTE TO GELUKSDAL BLUE TAXI RANK .
- 7.1.1.5. GELUKSDAL BLUE TAXI RANK (Origin), CARNIVAL CITY TAXI RANK (Destination) -GPEMM(GBTA)0805(1001ZW1001ZX00056517)FROM GELUKSDAL BLUE TAXI RANK TAXI LOAD,PROCEED STRAIGHT INTO UITTOG AVENUE,TURN LEFT INTO GELUKSDAL ROAD,PROCEED STRAIGHT AND TURN RIGHT INTO HEIDELBURG ROAD,TURN LEFT INTO AIRPORT ROAD DROP OFF,PROCEED STRAIGHT AND TURN LEFT INTO ELSBURG ROAD,TURN RIGHT INTO CARNIVAL CITY TAXI RANK DROP OFF AND LOAD AND RETURN BACK SAME ROUTE TO GELUKSDAL BLUE TAXI RANK.
- 7.1.1.6. GELUKSDAL BLUE TAXI RANK (Origin), BRAKPAN STATION TAXI RANK (Destination) -GPEMM(GBTA)0804A2(1001ZW1001ZV00056516)FROM GELUKSDAL BLUE TAXI RANK TAXI LOAD, PROCEED STRAIGHT INTO UITTOG AVENUE, TURN RIGHT INTO RUTH FIRST STREET,TURN RIGHT INTI KENNETH WILLIAMS DRIVE,TUTRN LEFT INTO RHEUMANELLA DRIVE,TURN LEFT INTO GELUKSDAL ROAD,TURN RIGHT INTO HEIDELBERG ROAD,TURN RIGHT INTO KOOT STREET DROP OFF AND LOAD,PROCEED STRAIGHT AND JOIN DENNER ROAD,DROP OFF AND LOAD,PROCED STRAIGHT AND JOIN GOODS ROAD, TURN RIGHT INTO STOFFBERG AVENUE DROP OFF AND LOAD,PROCED STRAIGHT AND JOIN GOODS ROAD, TURN RIGHT INTO CAVENDISH AVENUE ROP OFF AND LOAD,TURN LEFT INTO VOORTREKKER STREET DROP OFF AND LOAD,PROCEED STRAIGHT AND TURN LEFT INTO STATION ROAD DROP OFF AND LOAD,PROCEED STRAIGHT INTO BRAKPAN STATION TAXI RANK DROP OFF AND LOAD AND RETURN BACK SAME ROUTE TO GELUKSDAL BLUE TAXI RANK.
- 7.1.1.7. GELUKSDAL BLUE TAXI RANK (Origin), BRAKPAN STATION TAXI RANK (Destination) -GPEMM(GBTA)0804A1(1001ZW1001ZV00056515)FROM GELUKSDAL BLUE TAXI RANK TAXI LOAD, PROCEED STRAIGHT INTO UITTOG AVENUE, TURN RIGHT INTO RHEUMANELLA DRIVE, TURN LEFT INTO GELUKSDAL ROAD, TURN RIGHT INTO HEIDELBERG ROAD, TURN RIGHT INTO KOOT STREET DROP OFF AND LOAD, PROCEED STRAIGHT AND JOIN DENNER ROAD, DROP OFF AND LOAD, PROCED STRAIGHT AND JOIN GOODS ROAD, TURN RIGHT INTO STOFFBERG AVENUE DROP OFF AND LOAD ALONG THE ROUTE ,PROCEED STRAIGHT AND TURN LEFT INTO CAVENDISH AVENUE ROP OFF AND LOAD ,TURN LEFT INTO VOORTREKKER STREET DROP OFF AND LOAD,PROCEED STRIAGHT AND TURN LEFT INTO STATION ROAD DROP OFF AND

LOAD, PROCEED STRAIGHT INTO BRAKPAN STATION TAXI RANK DROP OFF AND LOAD AND RETURN BACK SAME ROUTE TO GELUKSDAL BLUE TAXI RANK.

В

- 7.1.1.8. GELUKSDAL BLUE TAXI RANK (Origin), BRAKPAN STATION TAXI RANK (Destination) -GPEMM(GBTA)0804(1001ZW1001ZV00056514)FROM GELUKSDAL BLUE TAXI RANK LOAD, PROCEED STRAIGHT INTO UITTOG AVENUE, TURN RIGHT GELUKSDAL ROAD, TURN LEFT INTO 12TH ROAD DROP OFF AND LOAD ALONG THE ROUTE, TURN LEFT INTO ERGO ROAD DROP OFF AND LOAD ALONG THE ROUTE, PROCEED STRAIGHT AND JOIN LEMMER ROAD DROP OFF AND LOAD ALONG THE ROUTE, TURN RIGHT INTO GOODS ROAD DROP OFF AND LOAD ALONG THE ROUTE ,TURN RIGHT INTO STOFFBERG AVENUE DROP OFF AND LOAD ALONG THE ROUTE ,PROCEED STRAIGHT AND TURN LEFT INTO CAVENDISH AVENUE ROP OFF AND LOAD ALONG THE ROUTE ,PROCEED STRAIGHT AND TURN LEFT INTO CAVENDISH AVENUE ROP OFF AND LOAD ,TURN LEFT INTO VOORTREKKER STREET DROP OFF AND LOAD,PROCEED STRIAGHT AND TURN LEFT INTO STATION ROAD DROP OFF AND LOAD,PROCEED STRAIGHT INTO BRAKPAN STATION TAXI RANK DROP OFF AND LOAD AND RETURN BACK SAME ROUTE TO GELUKSDAL BLUE TAXI RANK.
- 7.1.1.9. CARNIVAL CITY TAXI RANK (Origin), ALBERTON PADSTOW TAXI RANK (Destination) -GPEMM(GBTA)0837(1001ZX1001OP00056551)FROM CARNIVAL CITY CASINO TAXI RANK,TURN RIGHT INTO R554,TURN LEFT INTO HEIDELBURG ROAD,TURN RIGHT INTO PADSTONE STREET, TU RN LEFT INTO PADSTON TAXI RANK DROP OFF AND LOAD AND RETURN BACK SAME ROUTE TO TSAKANE TOWNSHIP.
- 7.1.1.1 TSAKANE MAIN TAXI RANK (Origin), ALBERTON PADSTOW TAXI RANK (Destination) -GPEMM(GBTA)0836(1001ZZ1001OP00056550)FROM TSAKANE TOWNSHIP LOAD, TURN LEFT INTO ZULU STREET, PROCEED STRAIGHT AND JOIN 12TH ROAD, TURN LEFT INTO GELUKSDAL ROAD, TURN RIGHT INTO HEIDELBURG ROAD, TURN LEFT INTO ELSBURG ROAD R554, TURN LEFT INTO HEIDELBURG ROAD, TURN RIGHT INTO PADSTON STREET, TURN LEFT INTO PADSTONE TAXI RANK DROP OFF AND LOAD AND RETURN BACK SAME ROUTE TO TSAKANE TOWNSHIP.
- 7.1.1.1 TSAKANE MAIN TAXI RANK (Origin), BRAKPAN STATION TAXI RANK (Destination) -GPEMM(GBTA)0835(1001ZZ1001ZV00056549)FROM TSAKANE TOWNSHIP LOAD,PROCEED STRAIGHT AND JOIN GELUKSDAL ROAD DROP OFF AND LOAD,TURN RIGHT INTO HEIDELBURG ROAD DROP OFF AND LOAD,PROCEED STRAIGHT INTO DALPARK EXTENSION 1 DROP OFF AND LOAD,PROCEED STRAIGHT INTO MINNERBRON, PROCEED STRAIGHT INTO DALPARK EXTENSION 6 DROP OFF AND LOAD, PROCEED STRAIGHT INTO LACHVILLE DROP OFF AND LOAD, PROCEED STRAIGHT INTO BRENDHEST DROP OFF AND LOAD, PROCEED STRAIGHT INTO STATE MINES DROP OFF AND LOAD, AND RETURN BACK SAME ROUTE TO TSAKANE TOWNSHIP.
- 7.1.1.1 Geluksdal (Geluksdal Rank) (Origin), SPRINGS STATION MAIN TAXI RANK (Destination) -GPEMM(GBTA)0834(1000OE1001K900056548)FROM GELUKSDAL TEMPORARY ALLOCATED TAXI RANK LOAD,TURN LEFT INTO GELUKSDAL ROAD, TURN LEFT INTO 12TH ROAD,TURN RIGHT INTO KWA-THEMA ROAD, TURN RIGHT INTO SPRINGS WEST ROAD,TURN LEFT INTO 2ND STREET,TURN LEFT INTO 2ND AVENUE,TURN RIGHT INTO 1ST STREET,TURN LEFT INTO SPRING STATION TAXI RANK DROP OFF AND LOAD AND RETURN BACK SAME ROUTE TO GELUKSDAL TEMPORARY ALLOCATED TAXI RANK.
- 7.1.1.1 TSAKANE MAIN TAXI RANK (Origin), KEMPTON PARK STATION TAXI RANK (Destination) -GPEMM(GBTA)0833(1001ZZ1001K600056547)FROM TSAKANE MAIN TAXI RANK LOAD, TURN LEFT INTO VLAKFONTEIN ROAD, TURN RIGHT INTO 12TH ROAD, TURN LEFT INTO ERGO ROAD, TURN LEFT INTO SPRINGS ROAD, TURN RIGHT INTO M45, TURN RIGHT INTO R23, PROCEED STRAIGHT INTO O.RELLY MERRY STREET, TURN RIGHT INTO GREAT NORTH STREET, PROCEED STRAIGHT INTO NORTH ROAD, PROCEED STRAIGHT AND JOIN PRETORIA ROAD, PROCEED STRAIGHT INTO V.R SWART DROP OFF, PROCEED STRAIGHT AND JOIN ZUURFONTEIN ROAD, PROCEED STRAIGHT INTO KEMPTON PARK STATION TAXI RANK DROP OFF AND LOAD AND RETURN BACK SAME ROUTE TO TSAKANE MAIN TAXI RANK.
- 7.1.1.1 BRAKPAN STATION TAXI RANK (Origin), DAVEYTON CENTRAL TAXI RANK (Destination) -GPEMM(GBTA)0832(1001ZV1001JU00056546)FROM BRAKPAN STATION TAXI RANK LOAD, TURN LEFT INTO STATION ROAD, TURN RIGHT INTO VOORTREKKER STREET, TURN RIGHT INTO HOSPITAL STREET, TURN RIGHT INTO MAINREEF ROAD, TURN LEFT INTO KINGSWAY STREET, TURN RIGHT INTO HERALD STREET, PROCEED STRAIGGHT AND TURN LEFT INTO ESSELEN TURN LEFT INTO DAVEYTON CIVIC TAXI RANK DROP OFF AND LOAD AND RETURN BACK SAME ROUTE TO BRAKPAN STATION TAXI RANK.
- 7.1.1.1 BRAKPAN STATION TAXI RANK (Origin), BENONI MARKET TAXI RANK (Destination) -GPEMM(GBTA)0831(1001ZV1001K200056545)FROMB RAKPAN STATION TAXI RANK LOAD, TURN LEFT INTO STATION ROAD, TURN RIGHT INTO VOORTREKKER STREET, PROCEED STRAIGHT AND TURN LEFT PRINCE GEORGE, PROCEED STRAIGHT AND JOIN MAIN REEF ROAD, PROCEED STRAIGHT INOT NEW MODDER ROAD, TURN LEFT INTO AMPTHILL AVENUE, TURN LEFT INTO KIMBLETON AVENUE, PROCEED STRAIGHT AND JOIN LIVERPOOL ROAD, TURN RIGHT INTO LUTON, INTO BENONI MARKET TAXI RANK DROP OFF AND LOAD AND RETURN BACK SAME ROUTE TO BRAKPAN STATION TAXI RANK.

- 7.1.1.1 BRAKPAN STATION TAXI RANK (Origin), Duduza (Duduza) (Destination) -GPEMM(GBTA)0830(1001ZV1000OA00056543)FROM BRAKPAN STATION TAXI RANK LOAD, TURN RIGHT INTO STATION ROAD, TURN RIGHT INTO STOFFBERG ROAD, PROCEED STRAIGHTAND TURTN LEFT INTO GOODS ROAD, TURN LEFT INTO LEMMER ROAD, TURN RIGHT ERGO ROAD, TURN RIGHT INTO 12TH ROAD, TURN LEFT INTO VLAKFONTEIN ROAD, TURN RIGHT INTO SONNERSTRAL ROAD, TURN LEFT INTO NDUDULA STREET DROP OFF, TURN LEFT INTO NALA STREET DROP OFF, TURN RIGHT INTO LEKOPE STREET DROP OFF, PROCEED STRAIGHT INTO JACOBS STREET DROP OFF AND RETURN BACK SAME ROUTE TO BRAKPAN STATION TAXI RANK.
- 7.1.1.1 TSAKANE MAIN TAXI RANK (Origin), DAVEYTON CENTRAL TAXI RANK (Destination) -GPEMM(GBTA)0829(1001ZZ1001JU00056542)FROM TSAKANE PHOLOSONG TAXI RANK LOAD, TURN RIGHT INTO NDABA STREET, TURN RIGHT INTO 12TH ROAD, TURN LEFT INTO GELUKSDAL ROAD, TURN LEFF INTO RHEUMANELLA CRESENT, PROCEED STRAIGHT INTO UITTOG AVENUE, TURN LEFTINTO GELUKSDAL ROAD, TURN RIGHT INTO HEIDELBURG ROAD, TURN RIGHT INTO MODDER ROAD, TURN LEFT INTO MAIN REEF ROAD, PROCEED STRAIGHT INTO EISELLEN STREET, PROCEED STRAIGHT INTO DAVEYTON CIVIC RANK DROP OFF AND LOAD AND RETURN BACK SAME ROUTE TO TSAKANE PHOLOSONG TAXI RANK.
- 7.1.1.1 TSAKANE MAIN TAXI RANK (Origin), DAVEYTON MAIN TAXI RANK (Destination) -GPEMM(GBTA)0828(1001ZZ1001K000056541)FROM TSAKANE MAIN TAXI RANK LOAD, TURN LEFT INTO VLAKFONTEIN ROAD, TURN RIGHT INTO 12TH ROAD, TURN RIGHT INTO KWATHEMA ROAD, TURN RIGHT INTO SPRINGS WEST ROAD, TURN LEFT INTO PRINCE GEORGE, TURN LEFT INTO PRINCE GEORGE AVENUE, PROCEED STRAIGHT INTO M545, TURN RIGHT INTO HERALD STREET, TURN LEFT INTO ESSELEN STREET, TURN LEFT INTO DAVEYTON CIVIC TAXI RANK DROP OFF AND LOAD AND RETURN BACK SAME ROUTE TO TSAKANE MAIN TAXI RANK.
- 7.1.1.1 BRAKPAN STATION TAXI RANK (Origin), BENONI STATION TAXI RANK (Destination) -GPEMM(GBTA)0827A1(1001ZV1000P100056540)FROM BRAKPAN STATION TAXI RANK LOAD, TURN LEFT INTO STATION ROAD, TURN RIGHT INTO VOORTREKKER STREET, TURN LEFT INTO PRINCE GEORGE AVENUE, PROCEED STRAIGHT AND JOIN MAIN REEF ROAD, TURN LEFT INTO AMPHILL ROAD DROP OFF, TURN LEFT INTO LIVERPOOL STREET, TURN RIGHT INTO LUTON ROAD, INTO BENONI TAXI RANK DROP OFF AND LOAD AND RETURN BACK SAME ROUTE TO BRAKPAN STATION TAXI RANK.
- 7.1.1.2 BRAKPAN STATION TAXI RANK (Origin), BENONI STATION TAXI RANK (Destination) -GPEMM(GBTA)0827(1001ZV1000P100056539)FROM BRAKPAN STATION TAXI RANK LOAD, TURN LEFT INTO STATION ROAD, TURN LEFT INTO M56, TURN RIGHT INTO R23, TURN LEFT INTO LANCASTER ROAD, TURN RIGHT INTO DAGENHAM STREET, TURN RIGHT INTO BOLTON, TURN RIGHT INTO LUTON STREET, PROCEED STRAIGHT INTO BENONI STATION TAXI RANK DROP OFF AND LOAD AND RETURN BACK SAME ROUTE TO BRAKPAN STATION TAXI RANK.
- 7.1.1.2 CARNIVAL CITY TAXI RANK (Origin), BENONI STATION TAXI RANK (Destination) -GPEMM(GBTA)0826(1001ZX1000P100056538)FROM CARNIVAL CITY TAXI RANK LOAD, TURN LEFT INTO R554, TURN LEFT INTO R23,(RANGE VIEW ROAD), TURN LEFT INTO LANCASTER STREET, TURN RIGHT INTO DAGENHAM STREET, TURN RIGHT INTO LUTON ROAD INTO BENONI STATION TAXI RANK DROP OFF AND LOAD AND RETURN BACK SAME ROUTE TO CARNIVAL CITY TAXI RANK.
- 7.1.1.2 BRAKPAN STATION TAXI RANK (Origin), SPRINGS STATION MAIN TAXI RANK (Destination) -GPEMM(GBTA)0824(1001ZV1001K900056537)FROM BRAKPAN STATION TAXI RANK LOAD TURN LEFT INTO STATION ROAD, TURN LEFT INTO STOFFBERG AVENUE, TURN RIGHT INTO PRINCE GEORGE AVENUE, TURN LEFT INTO MAIN REEF ROAD, TURN LEFT INTO 1ST STREET DROP OFF, TURN LEFT INTO SPRINGS STATION TAXI RANK DROP OFF AN DLOAD AND RETURN BACK SAME ROUTE TO BRAKPAN STATION TAXI RANK .
- 7.1.1.2 TSAKANE MAIN TAXI RANK (Origin), EDENVALE TAXI RANK (Destination) -GPEMM(GBTA)0823(1001ZZ1001NK00056536)FROM TSAKANE MAIN TAXI RANK LOAD, TURN LEFT INTO VLAKFONTEIN ROAD, TURN RIGHT INTO 12TH ROAD, TURN LEFT INTO ERGO ROAD, TURN LEFT INTO SPRINGS ROAD, TURN RIGHT INTO R23 HEIDELBERG, TURN LEFT INTO N12, OFF RAMP INTO EDENVALE, ROAD, TURN RIGHT INTO VAN HENDRICK STREET, TURN RIGHT INTO 2ND AVENUE, TURN LEFT INTO VOORTREKKER ROAD, TURN RIGHT INTO HENDRICK POTGIETER STREET, PROCEED STRAIGHT TO EDENVALE WEST ROAD, TURN RIGHT INTO EDENVALE MAIN TAXI RANK DROP OFF AND LOAD AND RETURN BACK SAME ROUTE TO TSAKANE MAIN TAXI RANK.
- 7.1.1.2 TSAKANE MAIN TAXI RANK (Origin), GERMISTON STATION MAIN TAXI RANK (Destination) -GPEMM(GBTA)0822A1(1001ZZ1001N300056535)FROM TSAKANE MAIN TAXI RANK LOAD,TURN LEFT INTO VLAKFONTEIN ROAD,TURN RIGHT INTO 12TH ROAD,TURN LEFT INTO ERGO ROAD,TURN LEFT INTO SPRINGS ROAD,TURN RIGHT INTO HEIDELBERG ROAD,TURN LEFT INTO AIRPORT ROAD, PROCEED STRAIGHT AND JOIN JUBILEE ROAD,TURN LEFT INTO LEEWPOORT ROAD DROP OFF, PROCEED STRAIGHT AND TURN LEFT

INTO M46 WEST, TURN RIGHT INTO RAILWAY STREET DROP OFF, TURN RIGHT INTO PLANTATION STREET PROCEED STRAIGHT INTO GERMISTON STATION TAXI RANK AND RETURN BACK SAME ROUTE TO TSAKANE MAIN TAXI RANK.,

- 7.1.1.2 TSAKANE MAIN TAXI RANK (Origin), GERMISTON STATION MAIN TAXI RANK (Destination) -GPEMM(GBTA)0822(1001ZZ1001N300056534)FROM TSAKANE MAIN TAXOI RANK LOAD, TURN LEFT INTO VLAKFONTEIN ROAD, TURN RIGHT INTO 12TH ROAD, TURN LEFT INTO ERGO ROAD, TURN LEFT INTO N17, OFF RAMP AND TURN RIGHT INTO OSBORN ROAD, TURN RIGHT OINTO ELSBURG ROAD, TURN RIGHT INTO DUNKIRK ROAD, TURN LEFT INTO RAILWAY STREET DROP OFF, TURN LEFT INTO PLANTATION ROAD, PROCEED STRAIGHT INTO GERMISTON STATION TAXI RANK AND RETURN BACK SAME ROUTE TO TSAKANE MAIN TAXI RANK.
- 7.1.1.2 BRAKPAN STATION TAXI RANK (Origin), JOHANNESBURG WANDERES MAIN RANK (Destination) -GPEMM(GBTA)0821(1001ZV1001M410056533)FROM BRAKPAN STATION TAXI RANK LOAD, TURN LEFT INTO STATION, TURN LEFT INTO VOORTREKKER ROAD, TURN LEFT INTO VAN DER WALT STREET, TURN RIGHT INTO HENDRICK PORGIETER,PROCEED STRSAIGHT AND JOIN ATHLONE ROAD,PROCEED STRAIGHT AND TURN LEFT INTO HEIDELBURG ROAD, ON RAMP INTO N17,TURN RIGHT INTO WEMMER PAN ROAD,PROCEED STRAIGHT INTO ROSETTEN ROAD DROP OFF ALONG THE ROUTE ,PROCED STRAIGHT AND JOIN VON WEILLEIGH DROP OFF,PROCED STRAIGHT AND JOIN KLEIN STREET DROP OFF,PROCEED STRAIGHT INTO WANDERERS STREET TAXI RANK DROP OFF AND LOAD AND RETURN BACK SAME ROUTE TO BRAKPAN STATION TAXI RANK.
- 7.1.1.2 TSAKANE MAIN TAXI RANK (Origin), DUNSWART STATION TAXI RANK (Destination) -GPEMM(GBTA)0820(1001ZZ1001JS00056532)FROM TAXI TSAKANE MAIN RANK LOAD, TURN LEFT INTO VLAKFONTEIN ROAD, TURN RIGHT INTO 12TH ROAD, TURN LEFT INTO ERGO ROAD, TURN LEFT INTO N17, TURN RIGHT INTO HEIDELBURG ROAD, TURN LEFT INTO AIRPORT ROAD, TURN RIGHT INTO BARRY MARAIS ROAD DROP OFF, PROCEED STRAIGHT AND TURN RIGHT INTO COMMISSIONER STREET, TURN LEFT INTO MAIN REEF ROAD, TURN LEFT INTO DUNSWART TAXI RANK DROP OFF AND LOAD AND RETURN BACK SAME ROUTE TO TSAKANE MAIN TAXI RANK.
- 7.1.1.2 TSAKANE MAIN TAXI RANK (Origin), VOSLOORUS TRANSFER TAXI RANK (Destination) -GPEMM(GBTA)0819A1(1001ZZ1001OV00056531)FROM TSAKANE MAIN TAXI RANK LOAD, TURN LEFT INTO VLAKFONTEIN ROAD, TURN RIGHT INTO 12TH ROAD, TURN LEFT INTO ERGO ROAD, TURN LEFT INTO SPRINGS ROAD, PROCEED STRAIGHT AND JOIN R554, TURN LEFT INTO BARRY MARAIS ROAD, TURN LEFT INTO VOSLOORUS TRANSFER TAXI RANK DROP OFF AND LOAD AND RETURN BACK SAME ROUTE TO TSAKANE MAIN TAXI RANK.
- 7.1.1.2 TSAKANE MAIN TAXI RANK (Origin), VOSLOORUS TRANSFER TAXI RANK (Destination) -GPEMM(GBTA)0819(1001ZZ1001OV00056530)FROM TSAKANE MAIN TAXI RANK LOAD, TURN LEFT INTO VLAKFONTEIN ROAD, TURN LEFT INTO 12TH ROAD, TURN RIGHT INTO GELUKSDAL ROAD, TURN LEFT INTO HEIDELBERG ROAD, TURN RIGHT INTO R550, TURN RIGHT INTO DIANA ROAD, TURN RIGHT INTO R103, TUR N LEFT INTO BARRY MARAIS ROAD, TURN LET INTO VOSLOORUS TRANSFER TAXI RANLK DROP OFF AND LOAD AND RETURN BACK SAME ROUTE TO TSAKANE MAIN TAXI RANK.
- 7.1.1.3 MALANDELA TAXI RANK (Origin), DUNSWART STATION TAXI RANK (Destination) -GPEMM(GBTA)0817A1(1002061001JS00056529)FROM MALANDELA TAXI RANK LOAD, TURN LEFT INTO ZULU, PROCEED STRAIGHT INTO 12TH ROAD, TURN LEFT INTO GELUKSDAL ROAD, TURN RIGHT INTO HEIDELBURG ROAD, TURN LEFT INTO ELSBURG ROAD, PROCEED STRAIGHT INTO CARNIVAL CITY DROP OFF, TURN RIGHT INTO VAN DYK ROAD, TURN LEFT INTO AIRPORT ROAD, TURN RIGHT INTO BARRY MARAIS ROAD, PROCEED STRAIGHT AND JOIN COMMISSIONER DROP OFF AND LOAD, TURN LEFT INTO MAIN REEF ROAD, TURN LEFT INTO DUNSWART TAXI RANK DROP OFF AN DLOAD AND RETURN BACK SAME ROUTE TO MALANDELA TAXI RANK.
- 7.1.1.3 MALANDELA TAXI RANK (Origin), DUNSWART STATION TAXI RANK (Destination) -GPEMM(GBTA)0817(1002061001JS00056528)FROM MALANDELA TAXI RANK LOAD, TURN LEFT INTO ZULU, PROCEED STRAIGHT INTO 12TH ROAD, TURN LEFT INTO GELUKSDAL ROAD, TURN RIGHT INTO HEIDELBURG ROAD, TURN LEFT INTO AIRPORT ROAD, TURN RIGHT INTO BARRY MARAIS ROAD, PROCEED STRAIGHT AND JOIN COMMISSIONER DROP OFF AND LOAD, TURN LEFT INTO MAIN REEF ROAD, TURN LEFT INTO DUNSWART TAXI RANK DROP OFF AN DLOAD AND RETURN BACK SAME ROUTE TO MALANDELA TAXI RANK.
- 7.1.1.3 CARNIVAL CITY TAXI RANK (Origin), JOHANNERSBURG CNR.WANDERERS STREET & NOORD STREET TEMPORARY ALLOCATED TAXI RANK (Destination) - GPEMM(GBTA)0816(1001ZX10020510056527)FROM CARNIVAL CASINO TAXI RANK LOAD,TURN LEFT INTO R554,TURN LEFT INTO R23,TURN LEFT N17, OFF RAMP,TURN LEFT INTO PRETORIA ROAD,TURN LEFT INTO M2,TURN LEFT JOE SLOVO DRIVE,TURN LEFT INTO ANDERSON STREET,TURN RIGHT INTO TROYE STREET DROP OFF,TURN LEFT INTO COMMISSIONER STREET DROP OFF, TURN RIGHT INTO VON WEILLEIGH STREET DROP OFF, KLEIN STREET DROP OFF,TURN

LEFT PLEIN DROP OFF , TURN RIGHT INTO WANDERERS STREET DROP OFF AND LOAD IN CORNER WANDERERS AND NOORD STREET AND RETURN BACK SAME ROUTE TO CARNIVAL CITY CASINO TAXI RANK.

- 7.1.1.3 BRAKPAN STATION TAXI RANK (Origin), GERMISTON MAIN TAXI RANK (Destination) -GPEMM(GBTA)0815(1001ZV1001MM00056526)FROM GREATER BRAKPAN STATION TAXI RANK LOAD, TURN LEFT INTO STATION ROAD, TURN LEFT INTO VOORTREKKER, TURN LEFT INTO VAN DER WALT STREET, TURN RIGHT INTO HENDRICK POTGIETER, PROCEED STRAIGHT INTO ATHLONE SDTREET, PROCEED STRAIGHT INTO AIRPORT ROAD DROP OFF AND LOAD, PROCEED STRAIGHT INTO JUBILEE STREET, TURN LEFT INTO LEEUWKOP ROAD, TURN ROIGHT INTO M46 WEST, TURN RIGHT INTO RAILWAY STREET, TURN RIGHT INTO GERMISTON STATION TAXI RANK DROP OFF AND LOAD AND RETURN BACK SAME ROUTE TO GREATER BRAKPAN STATION TAXI RANK.
- 7.1.1.3 TSAKANE MAIN TAXI RANK (Origin), BRAKPAN STATION TAXI RANK (Destination) -GPEMM(GBTA)0812A1(1001ZZ1001ZV00056525)FROM TSAKANE TOWNSHIP PROCEED STRAIGHT INTO BLACK ROAD,TURN LEFT INTO VLAKFONTEIN DROP OFF AND LOAD, ,TURN RIGHT INTO 12TH ROAD DROP OFF AND LOAD,TURN RIGHT INTO KWA THEMA ROAD,PROCEED STRAIGHT AND JOIN RIETVILLE ,TURNN LEFT INTO PRINCE GEORGE STREET DROP OFF AND LOAD,TURN LEFT INTO STOFFBERG STREET,TURN RIGHT INTO STATION ROAD,PROCEED STRAIGHT INTO BRAKPAN STATION TAXI RANK DROP OFF AND LOAD AND RETURN BACK SAME ROUTE TO TSAKANE TOWNSHIP..
- 7.1.1.3 TSAKANE MAIN TAXI RANK (Origin), BRAKPAN STATION TAXI RANK (Destination) -GPEMM(GBTA)0812(1001ZZ1001ZV00056524)FROM TSAKANE TOWNSHIP PROCEED STRAIGHT INTO BLACK ROAD,TURN LEFT INTO VLAKFONTEIN DROP OFF AND LOAD, TURN RIGHT INTO 12TH ROAD DROP OFF AND LOAD,TURN LEFT INTO ERGO ROAD DROP OFF AND LOAD, TURN LEFT INTO LEMMER ROAD DROP OFF AND LOAD,TURN RIGHT INTO GOODS ROAD DROP OFF AND LOAD,TURN RIGHT INTO STOFBERG ROAD,TURN LEFT INTO CAVENDISH ROAD DROP OFF AND LOAD,TURN LEFT INTO VOORTREKKER DROP OFF,TURN LEFT INTOO STATION ROAD DROP OFF,PROCEED STRAIGHT INTO BRAKPAN STATION TAXI RANK DROP OFF AND LOD AND RETURN BACK SAME ROUTE TO TSAKANE TOWNSHIP.
- 7.1.1.3 TSAKANE MAIN TAXI RANK (Origin), MEYERTON TAXI RANK (MEYERTON) (Destination) -GPEMM(GBTA)0811(1001ZZ10002J10056523)FROM TSAKANE MAIN TAXI RANK TURN RIGHT INTO BLACK ROAD,TURN RIGHT INTO NDABA STREET,PROCEED STRAIGHT INTO 12TH ROAD,TURN LEFT INTO GELUKSDAL ROAD,TURN LEFT INTO HEIDELBURG ROAD,PROCEED STRAIGHT AND TURN RIGHT INTO R550,TURN LEFT INTO M6,PROCEED STRAIGHT INTO DALESIDE DROP OFF,PROCEED STRAIGHT INTO MEYERTON TAXI RANK DROP OFF AND LOAD AND RETURN BACK SAME ROUTE TO TSAKANE MAIN TAXI RANK.
- 7.1.1.3 BRAKPAN STATION TAXI RANK (Origin), PRETORIA PUTLA TAXI RANK (Destination) -GPEMM(GBTA)0810A1(1001ZV10020410056522)FROM BRAKPAN STATION TAXI RANK LOAD, TURN LEFT STATION ROAD, PROCEED STRAIGHT INTO MAIN REEF ROAD, TURN RIGHT INTO SNAKE ROAD, TURN LEFT INTO PRETORIA ROAD, TURN RIGHT INTO GREAT NORTH ROAD , PROCEED STRAIGHT AND TURN RIGHT INTO BRAND WOOD PARK, TURN RIGHT INTO R23, PROCEED STRAIGHT AND TURN RIGHT INTO PRETORIA ROAD, DROP OFF AT OAKMOOR EAST TAXI RANK, PROCEED STRAIGHT AND TURN RIGHT INTO OLIFANTSFONTEIN ROAD, ON RAMP INTO R21, PROCEED STRAIGHT AND JOIN VAN DER WALT STREET, TURN RIGHT INTO BOOM STREET, TURN LEFT INTO H.F. VERWOERD ROAD , TURN RIGHT INTO PUTLA TAXI RANK DROP OFF AND LOAD AND RETURN BACK SAME ROUTE TO BRAKPAN STATION TAXI RANK.

1) AOGPGP0114691 2) PV MHLONGO 7010215502081 7	3) PO BOX 10609, GELUKSDAL, BRAKPAN, 1546 GREATER BRAKPAN TAXI ASSOCIATION
4) LGPGP0142027 Transfer of OL	5) 1 x 15 (Seating)
6)	Gazette Number: GPG110 (09 Apr 2014)

7.1.) Proposed List of Routes

7.1.1.) Minibus taxi-type service

- 7.1.1.1. TSAKANE MAIN TAXI RANK (Origin), HEIDELBERG TAXI RANK* (Destination) -GPEMM(GBTA)0808(1001ZZ1001WM10056519)FROM TSAKANE TAXI RANK LOAD,PROCEED STRAIGHT AND JOIN GELUKSDAL ROAD,TURN LEFT INTO R23,TURN LEFT INTO LOUW STREET,TURN RIGHT INTO JACOBS STREET,TURN LEFT INTO VOORTREKKER STREET,PROCEED STRAIGHT INTO HEIDELBERG TAXI RANK DROP OFF AND LOAD AND RETURN BACK SAME ROUTE TO TSAKANE TAXI RANK.
- 7.1.1.2. BRAKPAN STATION TAXI RANK (Origin), BOSMAN STATION MAIN TAXI RANK (Destination) -GPEMM(GBTA)0809(1001ZV1001RS10056520)FROM BRAKPAN STATION TAXI RANK LOAD, TURN LEFT INTO STATION ROAD, PROCEED STRAIGHT INTO MAIN REEF ROAD, TURN RIGHT INTO SNAKE ROAD, TURN LEFT INTO PRETORIA ROAD, TURN RIGHT INTO GREAT NORTH ROAD ,PROCEED STRAIGHT AND TURN RIGHT INTO BRAND WOOD PARK, TURN RIGHT INTO R21,PROCEED STRAIGHT AND JOIN VAN DER WALT STREET, TURN

LEFT INTO RAILWAY STREET, TURN RIGHT INTO BOSMAN STREET, PROCEED STRAIGHT INTO PRETORIA STATION BOSMAN TAXI RANK DROP OFF AND LOAD AND RETURN BACK SAME ROUTE TO BRAKPAN STATION TAXI RANK.

- 7.1.1.3. BRAKPAN STATION TAXI RANK (Origin), PRETORIA PUTLA TAXI RANK (Destination) -GPEMM(GBTA)0810(1001ZV10020410056521)FROM BRAKPAN STATION TAXI RANK LOAD, TURN LEFT STATION ROAD, PROCEED STRAIGHT INTO MAIN REEF ROAD, TURN RIGHT INTO SNAKE ROAD, TURN LEFT INTO PRETORIA ROAD, TURN RIGHT INTO GREAT NORTH ROAD , PROCEED STRAIGHT AND TURN RIGHT INTO BRAND WOOD PARK, TURN RIGHT INTO R21, PROCEED STRAIGHT AND JOIN VAN DER WALT STREET, TURN RIGHT INTO BOOM STREET, TURN LEFT INTO H.F. VERWOERD ROAD , TURN RIGHT INTO PUTLA TAXI RANK DROP OFF AND LOAD AND RETURN BACK SAME ROUTE TO BRAKPAN STATION TAXI RANK
- 7.1.1.4. BRAKPAN STATION TAXI RANK (Origin), PRETORIA PUTLA TAXI RANK (Destination) -GPEMM(GBTA)0810A1(1001ZV10020410056522)FROM BRAKPAN STATION TAXI RANK LOAD, TURN LEFT STATION ROAD, PROCEED STRAIGHT INTO MAIN REEF ROAD, TURN RIGHT INTO SNAKE ROAD, TURN LEFT INTO PRETORIA ROAD, TURN RIGHT INTO GREAT NORTH ROAD , PROCEED STRAIGHT AND TURN RIGHT INTO BRAND WOOD PARK, TURN RIGHT INTO R23, PROCEED STRAIGHT AND TURN RIGHT INTO PRETORIA ROAD, DROP OFF AT OAKMOOR EAST TAXI RANK, PROCEED STRAIGHT AND TURN RIGHT INTO OLIFANTSFONTEIN ROAD, ON RAMP INTO R21, PROCEED STRAIGHT AND JOIN VAN DER WALT STREET, TURN RIGHT INTO BOOM STREET, TURN LEFT INTO H.F. VERWOERD ROAD , TURN RIGHT INTO PUTLA TAXI RANK DROP OFF AND LOAD AND RETURN BACK SAME ROUTE TO BRAKPAN STATION TAXI RANK.
- 7.1.1.5. TSAKANE MAIN TAXI RANK (Origin), MEYERTON TAXI RANK (MEYERTON) (Destination) -GPEMM(GBTA)0811(1001ZZ10002J10056523)FROM TSAKANE MAIN TAXI RANK TURN RIGHT INTO BLACK ROAD, TURN RIGHT INTO NDABA STREET, PROCEED STRAIGHT INTO 12TH ROAD, TURN LEFT INTO GELUKSDAL ROAD, TURN LEFT INTO HEIDELBURG ROAD, PROCEED STRAIGHT AND TURN RIGHT INTO R550, TURN LEFT INTO M6, PROCEED STRAIGHT INTO DALESIDE DROP OFF, PROCEED STRAIGHT INTO MEYERTON TAXI RANK DROP OFF AND LOAD AND RETURN BACK SAME ROUTE TO TSAKANE MAIN TAXI RANK.
- 7.1.1.6. TSAKANE MAIN TAXI RANK (Origin), BRAKPAN STATION TAXI RANK (Destination) -GPEMM(GBTA)0812(1001ZZ1001ZV00056524)FROM TSAKANE TOWNSHIP PROCEED STRAIGHT INTO BLACK ROAD,TURN LEFT INTO VLAKFONTEIN DROP OFF AND LOAD, ,TURN RIGHT INTO 12TH ROAD DROP OFF AND LOAD,TURN LEFT INTO ERGO ROAD DROP OFF AND LOAD ,TURN LEFT INTO LEMMER ROAD DROP OFF AND LOAD,TURN RIGHT INTO GOODS ROAD DROP OFF AND LOAD,TURN RIGHT INTO STOFBERG ROAD,TURN LEFT INTO CAVENDISH ROAD DROP OFF AND LOAD,TURN LEFT INTO VOORTREKKER DROP OFF,TURN LEFT INTOO STATION ROAD DROP OFF,PROCEED STRAIGHT INTO BRAKPAN STATION TAXI RANK DROP OFF AND LOD AND RETURN BACK SAME ROUTE TO TSAKANE TOWNSHIP.
- 7.1.1.7. TSAKANE MAIN TAXI RANK (Origin), BRAKPAN STATION TAXI RANK (Destination) -GPEMM(GBTA)0812A1(1001ZZ1001ZV00056525)FROM TSAKANE TOWNSHIP PROCEED STRAIGHT INTO BLACK ROAD,TURN LEFT INTO VLAKFONTEIN DROP OFF AND LOAD, ,TURN RIGHT INTO 12TH ROAD DROP OFF AND LOAD,TURN RIGHT INTO KWA THEMA ROAD,PROCEED STRAIGHT AND JOIN RIETVILLE ,TURNN LEFT INTO PRINCE GEORGE STREET DROP OFF AND LOAD,TURN LEFT INTO STOFFBERG STREET,TURN RIGHT INTO STATION ROAD,PROCEED STRAIGHT INTO BRAKPAN STATION TAXI RANK DROP OFF AND LOAD AND RETURN BACK SAME ROUTE TO TSAKANE TOWNSHIP..
- 7.1.1.8. BRAKPAN STATION TAXI RANK (Origin), GERMISTON MAIN TAXI RANK (Destination) -GPEMM(GBTA)0815(1001ZV1001MM00056526)FROM GREATER BRAKPAN STATION TAXI RANK LOAD, TURN LEFT INTO STATION ROAD, TURN LEFT INTO VOORTREKKER, TURN LEFT INTO VAN DER WALT STREET, TURN RIGHT INTO HENDRICK POTGIETER, PROCEED STRAIGHT INTO ATHLONE SDTREET, PROCEED STRAIGHT INTO AIRPORT ROAD DROP OFF AND LOAD, PROCEED STRAIGHT INTO JUBILEE STREET, TURN LEFT INTO LEEUWKOP ROAD, TURN ROIGHT INTO M46 WEST, TURN RIGHT INTO RAILWAY STREET, TURN RIGHT INTO GERMISTON STATION TAXI RANK DROP OFF AND LOAD AND RETURN BACK SAME ROUTE TO GREATER BRAKPAN STATION TAXI RANK.
- 7.1.1.9. CARNIVAL CITY TAXI RANK (Origin), JOHANNERSBURG CNR.WANDERERS STREET & NOORD STREET TEMPORARY ALLOCATED TAXI RANK (Destination) - GPEMM(GBTA)0816(1001ZX10020510056527)FROM CARNIVAL CASINO TAXI RANK LOAD, TURN LEFT INTO R554, TURN LEFT INTO R23, TURN LEFT N17, OFF RAMP, TURN LEFT INTO PRETORIA ROAD, TURN LEFT INTO M2, TURN LEFT JOE SLOVO DRIVE, TURN LEFT INTO ANDERSON STREET, TURN RIGHT INTO TROYE STREET DROP OFF, TURN LEFT INTO COMMISSIONER STREET DROP OFF, TURN RIGHT INTO VON WEILLEIGH STREET DROP OFF, KLEIN STREET DROP OFF, TURN LEFT PLEIN DROP OFF, TURN RIGHT INTO WANDERERS STREET DROP OFF AND LOAD IN CORNER WANDERERS AND NOORD STREET AND RETURN BACK SAME ROUTE TO CARNIVAL CITY CASINO TAXI RANK.
- 7.1.1.1 MALANDELA TAXI RANK (Origin), DUNSWART STATION TAXI RANK (Destination) -GPEMM(GBTA)0817(1002061001JS00056528)FROM MALANDELA TAXI RANK LOAD, TURN LEFT INTO ZULU,

6

PROCEED STRAIGHT INTO 12TH ROAD, TURN LEFT INTO GELUKSDAL ROAD, TURN RIGHT INTO HEIDELBURG ROAD, TURN LEFT INTO AIRPORT ROAD, TURN RIGHT INTO BARRY MARAIS ROAD, PROCEED STRAIGHT AND JOIN COMMISSIONER DROP OFF AND LOAD, TURN LEFT INTO MAIN REEF ROAD, TURN LEFT INTO DUNSWART TAXI RANK DROP OFF AN DLOAD AND RETURN BACK SAME ROUTE TO MALANDELA TAXI RANK.

- 7.1.1.1 MALANDELA TAXI RANK (Origin), DUNSWART STATION TAXI RANK (Destination) -GPEMM(GBTA)0817A1(1002061001JS00056529)FROM MALANDELA TAXI RANK LOAD, TURN LEFT INTO ZULU, PROCEED STRAIGHT INTO 12TH ROAD, TURN LEFT INTO GELUKSDAL ROAD, TURN RIGHT INTO HEIDELBURG ROAD, TURN LEFT INTO ELSBURG ROAD, PROCEED STRAIGHT INTO CARNIVAL CITY DROP OFF, TURN RIGHT INTO VAN DYK ROAD, TURN LEFT INTO AIRPORT ROAD, TURN RIGHT INTO BARRY MARAIS ROAD, PROCEED STRAIGHT AND JOIN COMMISSIONER DROP OFF AND LOAD, TURN LEFT INTO MAIN REEF ROAD, TURN LEFT INTO DUNSWART TAXI RANK DROP OFF AN DLOAD AND RETURN BACK SAME ROUTE TO MALANDELA TAXI RANK.
- 7.1.1.1 TSAKANE MAIN TAXI RANK (Origin), VOSLOORUS TRANSFER TAXI RANK (Destination) -GPEMM(GBTA)0819(1001ZZ1001OV00056530)FROM TSAKANE MAIN TAXI RANK LOAD, TURN LEFT INTO VLAKFONTEIN ROAD, TURN LEFT INTO 12TH ROAD, TURN RIGHT INTO GELUKSDAL ROAD, TURN LEFT INTO HEIDELBERG ROAD, TURN RIGHT INTO R550, TURN RIGHT INTO DIANA ROAD, TURN RIGHT INTO R103, TUR N LEFT INTO BARRY MARAIS ROAD, TURN LET INTO VOSLOORUS TRANSFER TAXI RANLK DROP OFF AND LOAD AND RETURN BACK SAME ROUTE TO TSAKANE MAIN TAXI RANK.
- 7.1.1.1 TSAKANE MAIN TAXI RANK (Origin), VOSLOORUS TRANSFER TAXI RANK (Destination) -GPEMM(GBTA)0819A1(1001ZZ1001OV00056531)FROM TSAKANE MAIN TAXI RANK LOAD, TURN LEFT INTO VLAKFONTEIN ROAD, TURN RIGHT INTO 12TH ROAD, TURN LEFT INTO ERGO ROAD, TURN LEFT INTO SPRINGS ROAD, PROCEED STRAIGHT AND JOIN R554, TURN LEFT INTO BARRY MARAIS ROAD, TURN LEFT INTO VOSLOORUS TRANSFER TAXI RANK DROP OFF AND LOAD AND RETURN BACK SAME ROUTE TO TSAKANE MAIN TAXI RANK.
- 7.1.1.1 TSAKANE MAIN TAXI RANK (Origin), DUNSWART STATION TAXI RANK (Destination) -GPEMM(GBTA)0820(1001ZZ1001JS00056532)FROM TAXI TSAKANE MAIN RANK LOAD, TURN LEFT INTO VLAKFONTEIN ROAD, TURN RIGHT INTO 12TH ROAD, TURN LEFT INTO ERGO ROAD, TURN LEFT INTO N17, TURN RIGHT INTO HEIDELBURG ROAD, TURN LEFT INTO AIRPORT ROAD, TURN RIGHT INTO BARRY MARAIS ROAD DROP OFF, PROCEED STRAIGHT AND TURN RIGHT INTO COMMISSIONER STREET, TURN LEFT INTO MAIN REEF ROAD, TURN LEFT INTO DUNSWART TAXI RANK DROP OFF AND LOAD AND RETURN BACK SAME ROUTE TO TSAKANE MAIN TAXI RANK.
- 7.1.1.1 BRAKPAN STATION TAXI RANK (Origin), JOHANNESBURG WANDERES MAIN RANK (Destination) -GPEMM(GBTA)0821(1001ZV1001M410056533)FROM BRAKPAN STATION TAXI RANK LOAD, TURN LEFT INTO STATION, TURN LEFT INTO VOORTREKKER ROAD, TURN LEFT INTO VAN DER WALT STREET, TURN RIGHT INTO HENDRICK PORGIETER, PROCEED STRSAIGHT AND JOIN ATHLONE ROAD, PROCEED STRAIGHT AND TURN LEFT INTO HEIDELBURG ROAD, ON RAMP INTO N17, TURN RIGHT INTO WEMMER PAN ROAD, PROCEED STRAIGHT INTO ROSETTEN ROAD DROP OFF ALONG THE ROUTE , PROCED STRAIGHT AND JOIN VON WEILLEIGH DROP OFF, PROCED STRAIGHT AND JOIN KLEIN STREET DROP OFF, PROCEED STRAIGHT INTO WANDERERS STREET TAXI RANK DROP OFF AND LOAD AND RETURN BACK SAME ROUTE TO BRAKPAN STATION TAXI RANK.
- 7.1.1.1 TSAKANE MAIN TAXI RANK (Origin), GERMISTON STATION MAIN TAXI RANK (Destination) -GPEMM(GBTA)0822(1001ZZ1001N300056534)FROM TSAKANE MAIN TAXOI RANK LOAD, TURN LEFT INTO VLAKFONTEIN ROAD, TURN RIGHT INTO 12TH ROAD, TURN LEFT INTO ERGO ROAD, TURN LEFT INTO N17, OFF RAMP AND TURN RIGHT INTO OSBORN ROAD, TURN RIGHT OINTO ELSBURG ROAD, TURN RIGHT INTO DUNKIRK ROAD, TURN LEFT INTO RAILWAY STREET DROP OFF, TURN LEFT INTO PLANTATION ROAD, PROCEED STRAIGHT INTO GERMISTON STATION TAXI RANK AND RETURN BACK SAME ROUTE TO TSAKANE MAIN TAXI RANK.
- 7.1.1.1 TSAKANE MAIN TAXI RANK (Origin), GERMISTON STATION MAIN TAXI RANK (Destination) -GPEMM(GBTA)0822A1(1001ZZ1001N300056535)FROM TSAKANE MAIN TAXI RANK LOAD, TURN LEFT INTO VLAKFONTEIN ROAD, TURN RIGHT INTO 12TH ROAD, TURN LEFT INTO ERGO ROAD, TURN LEFT INTO SPRINGS ROAD, TURN RIGHT INTO HEIDELBERG ROAD, TURN LEFT INTO AIRPORT ROAD, PROCEED STRAIGHT AND JOIN JUBILEE ROAD, TURN LEFT INTO LEEWPOORT ROAD DROP OFF, PROCEED STRAIGHT AND TURN LEFT INTO M46 WEST, TURN RIGHT INTO RAILWAY STREET DROP OFF, TURN RIGHT INTO PLANTATION STREET PROCEED STRAIGHT INTO GERMISTON STATION TAXI RANK AND RETURN BACK SAME ROUTE TO TSAKANE MAIN TAXI RANK.,
- 7.1.1.1 TSAKANE MAIN TAXI RANK (Origin), EDENVALE TAXI RANK (Destination) -GPEMM(GBTA)0823(1001ZZ1001NK00056536)FROM TSAKANE MAIN TAXI RANK LOAD, TURN LEFT INTO VLAKFONTEIN ROAD, TURN RIGHT INTO 12TH ROAD, TURN LEFT INTO ERGO ROAD, TURN LEFT INTO

7

SPRINGS ROAD, TURN RIGHT INTO R23 HEIDELBERG, TURN LEFT INTO N12, OFF RAMP INTO EDENVALE, ROAD, TURN RIGHT INTO VAN HENDRICK STREET, TURN RIGHT INTO 2ND AVENUE, TURN LEFT INTO VOORTREKKER ROAD, TURN RIGHT INTO HENDRICK POTGIETER STREET, PROCEED STRAIGHT TO EDENVALE WEST ROAD, TURN RIGHT INTO EDENVALE MAIN TAXI RANK DROP OFF AND LOAD AND RETURN BACK SAME ROUTE TO TSAKANE MAIN TAXI RANK.

- 7.1.1.1 BRAKPAN STATION TAXI RANK (Origin), SPRINGS STATION MAIN TAXI RANK (Destination) -GPEMM(GBTA)0824(1001ZV1001K900056537)FROM BRAKPAN STATION TAXI RANK LOAD TURN LEFT INTO STATION ROAD,TURN LEFT INTO STOFFBERG AVENUE,TURN RIGHT INTO PRINCE GEORGE AVENUE,TURN LEFT INTO MAIN REEF ROAD, TURN LEFT INTO 1ST STREET DROP OFF, TURN LEFT INTO SPRINGS STATION TAXI RANK DROP OFF AN DLOAD AND RETURN BACK SAME ROUTE TO BRAKPAN STATION TAXI RANK.
- 7.1.1.2 CARNIVAL CITY TAXI RANK (Origin), BENONI STATION TAXI RANK (Destination) -GPEMM(GBTA)0826(1001ZX1000P100056538)FROM CARNIVAL CITY TAXI RANK LOAD, TURN LEFT INTO R554, TURN LEFT INTO R23,(RANGE VIEW ROAD), TURN LEFT INTO LANCASTER STREET, TURN RIGHT INTO DAGENHAM STREET, TURN RIGHT INTO LUTON ROAD INTO BENONI STATION TAXI RANK DROP OFF AND LOAD AND RETURN BACK SAME ROUTE TO CARNIVAL CITY TAXI RANK.
- 7.1.1.2 BRAKPAN STATION TAXI RANK (Origin), BENONI STATION TAXI RANK (Destination) -GPEMM(GBTA)0827(1001ZV1000P100056539)FROM BRAKPAN STATION TAXI RANK LOAD, TURN LEFT INTO STATION ROAD, TURN LEFT INTO M56, TURN RIGHT INTO R23, TURN LEFT INTO LANCASTER ROAD, TURN RIGHT INTO DAGENHAM STREET, TURN RIGHT INTO BOLTON, TURN RIGHT INTO LUTON STREET, PROCEED STRAIGHT INTO BENONI STATION TAXI RANK DROP OFF AND LOAD AND RETURN BACK SAME ROUTE TO BRAKPAN STATION TAXI RANK.
- 7.1.1.2 BRAKPAN STATION TAXI RANK (Origin), BENONI STATION TAXI RANK (Destination) -GPEMM(GBTA)0827A1(1001ZV1000P100056540)FROM BRAKPAN STATION TAXI RANK LOAD, TURN LEFT INTO STATION ROAD, TURN RIGHT INTO VOORTREKKER STREET, TURN LEFT INTO PRINCE GEORGE AVENUE, PROCEED STRAIGHT AND JOIN MAIN REEF ROAD, TURN LEFT INTO AMPHILL ROAD DROP OFF, TURN LEFT INTO LIVERPOOL STREET, TURN RIGHT INTO LUTON ROAD, INTO BENONI TAXI RANK DROP OFF AND LOAD AND RETURN BACK SAME ROUTE TO BRAKPAN STATION TAXI RANK.
- 7.1.1.2 TSAKANE MAIN TAXI RANK (Origin), DAVEYTON MAIN TAXI RANK (Destination) -GPEMM(GBTA)0828(1001ZZ1001K000056541)FROM TSAKANE MAIN TAXI RANK LOAD, TURN LEFT INTO VLAKFONTEIN ROAD, TURN RIGHT INTO 12TH ROAD, TURN RIGHT INTO KWATHEMA ROAD, TURN RIGHT INTO SPRINGS WEST ROAD, TURN LEFT INTO PRINCE GEORGE, TURN LEFT INTO PRINCE GEORGE AVENUE, PROCEED STRAIGHT INTO M545, TURN RIGHT INTO HERALD STREET, TURN LEFT INTO ESSELEN STREET, TURN LEFT INTO DAVEYTON CIVIC TAXI RANK DROP OFF AND LOAD AND RETURN BACK SAME ROUTE TO TSAKANE MAIN TAXI RANK.
- 7.1.1.2 TSAKANE MAIN TAXI RANK (Origin), DAVEYTON CENTRAL TAXI RANK (Destination) -GPEMM(GBTA)0829(1001ZZ1001JU00056542)FROM TSAKANE PHOLOSONG TAXI RANK LOAD, TURN RIGHT INTO NDABA STREET, TURN RIGHT INTO 12TH ROAD, TURN LEFT INTO GELUKSDAL ROAD, TURN LETF INTO RHEUMANELLA CRESENT, PROCEED STRAIGHT INTO UITTOG AVENUE, TURN LEFTINTO GELUKSDAL ROAD, TURN RIGHT INTO HEIDELBURG ROAD, TURN RIGHT INTO MODDER ROAD, TURN LEFT INTO MAIN REEF ROAD, PROCEED STRAIGHT INTO EISELLEN STREET, PROCEED STRAIGHT INTO DAVEYTON CIVIC RANK DROP OFF AND LOAD AND RETURN BACK SAME ROUTE TO TSAKANE PHOLOSONG TAXI RANK.
- 7.1.1.2 BRAKPAN STATION TAXI RANK (Origin), Duduza (Duduza) (Destination) -GPEMM(GBTA)0830(1001ZV1000OA00056543)FROM BRAKPAN STATION TAXI RANK LOAD, TURN RIGHT INTO STATION ROAD, TURN RIGHT INTO STOFFBERG ROAD, PROCEED STRAIGHTAND TURTN LEFT INTO GOODS ROAD, TURN LEFT INTO LEMMER ROAD, TURN RIGHT ERGO ROAD, TURN RIGHT INTO 12TH ROAD, TURN LEFT INTO VLAKFONTEIN ROAD, TURN RIGHT INTO SONNERSTRAL ROAD, TURN LEFT INTO NDUDULA STREET DROP OFF, TURN LEFT INTO NALA STREET DROP OFF, TURN RIGHT INTO LEKOPE STREET DROP OFF, PROCEED STRAIGHT INTO JACOBS STREET DROP OFF AND RETURN BACK SAME ROUTE TO BRAKPAN STATION TAXI RANK.
- 7.1.1.2 BRAKPAN STATION TAXI RANK (Origin), BENONI MARKET TAXI RANK (Destination) -GPEMM(GBTA)0831(1001ZV1001K200056545)FROMB RAKPAN STATION TAXI RANK LOAD, TURN LEFT INTO STATION ROAD, TURN RIGHT INTO VOORTREKKER STREET, PROCEED STRAIGHT AND TURN LEFT PRINCE GEORGE, PROCEED STRAIGHT AND JOIN MAIN REEF ROAD, PROCEED STRAIGHT INOT NEW MODDER ROAD, TURN LEFT INTO AMPTHILL AVENUE, TURN LEFT INTO KIMBLETON AVENUE, PROCEED STRAIGHT AND JOIN LIVERPOOL ROAD, TURN RIGHT INTO LUTON, INTO BENONI MARKET TAXI RANK DROP OFF AND LOAD AND RETURN BACK SAME ROUTE TO BRAKPAN STATION TAXI RANK.
- 7.1.1.2 BRAKPAN STATION TAXI RANK (Origin), DAVEYTON CENTRAL TAXI RANK (Destination) -

GPEMM(GBTA)0832(1001ZV1001JU00056546)FROM BRAKPAN STATION TAXI RANK LOAD, TURN LEFT INTO STATION ROAD, TURN RIGHT INTO VOORTREKKER STREET, TURN RIGHT INTO HOSPITAL STREET, TURN RIGHT INTO MAINREEF ROAD, TURN LEFT INTO KINGSWAY STREET, TURN RIGHT INTO HERALD STREET, PROCEED STRAIGGHT AND TURN LEFT INTO ESSELEN TURN LEFT INTO DAVEYTON CIVIC TAXI RANK DROP OFF AND LOAD AND RETURN BACK SAME ROUTE TO BRAKPAN STATION TAXI RANK.

- 7.1.1.2 TSAKANE MAIN TAXI RANK (Origin), KEMPTON PARK STATION TAXI RANK (Destination) -GPEMM(GBTA)0833(1001ZZ1001K600056547)FROM TSAKANE MAIN TAXI RANK LOAD, TURN LEFT INTO VLAKFONTEIN ROAD, TURN RIGHT INTO 12TH ROAD, TURN LEFT INTO ERGO ROAD, TURN LEFT INTO SPRINGS ROAD, TURN RIGHT INTO M45, TURN RIGHT INTO R23, PROCEED STRAIGHT INTO O.RELLY MERRY STREET, TURN RIGHT INTO GREAT NORTH STREET, PROCEED STRAIGHT INTO NORTH ROAD, PROCEED STRAIGHT AND JOIN PRETORIA ROAD, PROCEED STRAIGHT INTO V.R SWART DROP OFF, PROCEED STRAIGHT AND JOIN ZUURFONTEIN ROAD, PROCEED STRAIGHT INTO KEMPTON PARK STATION TAXI RANK DROP OFF AND LOAD AND RETURN BACK SAME ROUTE TO TSAKANE MAIN TAXI RANK.
- 7.1.1.2 Geluksdal (Geluksdal Rank) (Origin), SPRINGS STATION MAIN TAXI RANK (Destination) -GPEMM(GBTA)0834(1000OE1001K900056548)FROM GELUKSDAL TEMPORARY ALLOCATED TAXI RANK LOAD, TURN LEFT INTO GELUKSDAL ROAD, TURN LEFT INTO 12TH ROAD, TURN RIGHT INTO KWA-THEMA ROAD, TURN RIGHT INTO SPRINGS WEST ROAD, TURN LEFT INTO 2ND STREET, TURN LEFT INTO 2ND AVENUE, TURN RIGHT INTO 1ST STREET, TURN LEFT INTO SPRING STATION TAXI RANK DROP OFF AND LOAD AND RETURN BACK SAME ROUTE TO GELUKSDAL TEMPORARY ALLOCATED TAXI RANK.
- 7.1.1.3 TSAKANE MAIN TAXI RANK (Origin), BRAKPAN STATION TAXI RANK (Destination) -GPEMM(GBTA)0835(1001ZZ1001ZV00056549)FROM TSAKANE TOWNSHIP LOAD,PROCEED STRAIGHT AND JOIN GELUKSDAL ROAD DROP OFF AND LOAD,TURN RIGHT INTO HEIDELBURG ROAD DROP OFF AND LOAD,PROCEED STRAIGHT INTO DALPARK EXTENSION 1 DROP OFF AND LOAD,PROCEED STRAIGHT INTO MINNERBRON, PROCEED STRAIGHT INTO DALPARK EXTENSION 6 DROP OFF AND LOAD, PROCEED STRAIGHT INTO LACHVILLE DROP OFF AND LOAD, PROCEED STRAIGHT INTO BRENDHEST DROP OFF AND LOAD, PROCEED STRAIGHT INTO STATE MINES DROP OFF AND LOAD, AND RETURN BACK SAME ROUTE TO TSAKANE TOWNSHIP.
- 7.1.1.3 TSAKANE MAIN TAXI RANK (Origin), ALBERTON PADSTOW TAXI RANK (Destination) -GPEMM(GBTA)0836(1001ZZ1001OP00056550)FROM TSAKANE TOWNSHIP LOAD, TURN LEFT INTO ZULU STREET, PROCEED STRAIGHT AND JOIN 12TH ROAD, TURN LEFT INTO GELUKSDAL ROAD, TURN RIGHT INTO HEIDELBURG ROAD, TURN LEFT INTO ELSBURG ROAD R554, TURN LEFT INTO HEIDELBURG ROAD, TURN RIGHT INTO PADSTON STREET, TURN LEFT INTO PADSTONE TAXI RANK DROP OFF AND LOAD AND RETURN BACK SAME ROUTE TO TSAKANE TOWNSHIP.
- 7.1.1.3 CARNIVAL CITY TAXI RANK (Origin), ALBERTON PADSTOW TAXI RANK (Destination) -GPEMM(GBTA)0837(1001ZX1001OP00056551)FROM CARNIVAL CITY CASINO TAXI RANK,TURN RIGHT INTO R554,TURN LEFT INTO HEIDELBURG ROAD,TURN RIGHT INTO PADSTONE STREET, TU RN LEFT INTO PADSTON TAXI RANK DROP OFF AND LOAD AND RETURN BACK SAME ROUTE TO TSAKANE TOWNSHIP.
- 7.1.1.3 GELUKSDAL BLUE TAXI RANK (Origin), BRAKPAN STATION TAXI RANK (Destination) -GPEMM(GBTA)0804(1001ZW1001ZV00056514)FROM GELUKSDAL BLUE TAXI RANK LOAD, PROCEED STRAIGHT INTO UITTOG AVENUE, TURN RIGHT GELUKSDAL ROAD, TURN LEFT INTO 12TH ROAD DROP OFF AND LOAD ALONG THE ROUTE, TURN LEFT INTO ERGO ROAD DROP OFF AND LOAD ALONG THE ROUTE, PROCEED STRAIGHT AND JOIN LEMMER ROAD DROP OFF AND LOAD ALONG THE ROUTE, TURN RIGHT INTO GOODS ROAD DROP OFF AND LOAD ALONG THE ROUTE ,TURN RIGHT INTO STOFFBERG AVENUE DROP OFF AND LOAD ALONG THE ROUTE ,PROCEED STRAIGHT AND TURN LEFT INTO CAVENDISH AVENUE ROP OFF AND LOAD ALONG THE ROUTE ,PROCEED STRAIGHT AND TURN LEFT INTO CAVENDISH AVENUE ROP OFF AND LOAD ,TURN LEFT INTO VOORTREKKER STREET DROP OFF AND LOAD,PROCEED STRIAGHT AND TURN LEFT INTO STATION ROAD DROP OFF AND LOAD,PROCEED STRAIGHT INTO BRAKPAN STATION TAXI RANK DROP OFF AND LOAD AND RETURN BACK SAME ROUTE TO GELUKSDAL BLUE TAXI RANK.
- 7.1.1.3 GELUKSDAL BLUE TAXI RANK (Origin), BRAKPAN STATION TAXI RANK (Destination) -GPEMM(GBTA)0804A1(1001ZW1001ZV00056515)FROM GELUKSDAL BLUE TAXI RANK TAXI LOAD, PROCEED STRAIGHT INTO UITTOG AVENUE, TURN RIGHT INTO RHEUMANELLA DRIVE, TURN LEFT INTO GELUKSDAL ROAD, TURN RIGHT INTO HEIDELBERG ROAD, TURN RIGHT INTO KOOT STREET DROP OFF AND LOAD,PROCEED STRAIGHT AND JOIN DENNER ROAD,DROP OFF AND LOAD,PROCED STRAIGHT AND JOIN GOODS ROAD, TURN RIGHT INTO STOFFBERG AVENUE DROP OFF AND LOAD ALONG THE ROUTE ,PROCEED STRAIGHT AND TURN LEFT INTO CAVENDISH AVENUE ROP OFF AND LOAD ,TURN LEFT INTO VOORTREKKER STREET DROP OFF AND LOAD,PROCEED STRIAGHT AND TURN LEFT INTO STATION ROAD DROP OFF AND LOAD,PROCEED STRAIGHT INTO BRAKPAN STATION TAXI RANK DROP OFF AND LOAD AND RETURN BACK SAME ROUTE TO GELUKSDAL BLUE TAXI RANK.

В

- 7.1.1.3 GELUKSDAL BLUE TAXI RANK (Origin), BRAKPAN STATION TAXI RANK (Destination) -GPEMM(GBTA)0804A2(1001ZW1001ZV00056516)FROM GELUKSDAL BLUE TAXI RANK TAXI LOAD, PROCEED STRAIGHT INTO UITTOG AVENUE, TURN RIGHT INTO RUTH FIRST STREET, TURN RIGHT INTI KENNETH WILLIAMS DRIVE, TUTRN LEFT INTO RHEUMANELLA DRIVE, TURN LEFT INTO GELUKSDAL ROAD, TURN RIGHT INTO HEIDELBERG ROAD, TURN RIGHT INTO KOOT STREET DROP OFF AND LOAD, PROCEED STRAIGHT AND JOIN DENNER ROAD, DROP OFF AND LOAD, PROCED STRAIGHT AND JOIN GOODS ROAD, TURN RIGHT INTO STOFFBERG AVENUE DROP OFF AND LOAD, PROCED STRAIGHT AND JOIN GOODS ROAD, TURN RIGHT INTO CAVENDISH AVENUE ROP OFF AND LOAD, TURN LEFT INTO VOORTREKKER STREET DROP OFF AND LOAD, PROCEED STRAIGHT AND TURN LEFT INTO STATION ROAD DROP OFF AND LOAD, PROCEED STRAIGHT INTO BRAKPAN STATION TAXI RANK DROP OFF AND LOAD AND RETURN BACK SAME ROUTE TO GELUKSDAL BLUE TAXI RANK.
- 7.1.1.3 GELUKSDAL BLUE TAXI RANK (Origin), CARNIVAL CITY TAXI RANK (Destination) -GPEMM(GBTA)0805(1001ZW1001ZX00056517)FROM GELUKSDAL BLUE TAXI RANK TAXI LOAD,PROCEED STRAIGHT INTO UITTOG AVENUE,TURN LEFT INTO GELUKSDAL ROAD,PROCEED STRAIGHT AND TURN RIGHT INTO HEIDELBURG ROAD,TURN LEFT INTO AIRPORT ROAD DROP OFF,PROCEED STRAIGHT AND TURN LEFT INTO ELSBURG ROAD,TURN RIGHT INTO CARNIVAL CITY TAXI RANK DROP OFF AND LOAD AND RETURN BACK SAME ROUTE TO GELUKSDAL BLUE TAXI RANK.
- 7.1.1.3 GELUKSDAL BLUE TAXI RANK (Origin), DUNSWART STATION TAXI RANK (Destination) -GPEMM(GBTA)0806(1001ZW1001JS00056518)FROM GELUKSDAL BLUE TAXI RANK TAXI LOAD,PROCEED STRAIGHT INTO UITTOG AVENUE,TURN LEFT INTO GELUKSDAL ROAD,TURN RIGHT INTO HEILDELBURG ROAD PROCEED STRAIGHT AND TURN LEFT INTO AIRPORT ROAD DROP OFF AND LOAD,TURN RIGHT INTO VAN DYK ROAD,PROCEED STRAIGHT INTO BARRY MARAIS DRIVE ,TURN RIGHT COMMISSIONER STREET DROP OFF,TURN LEFT INTO MAIN REEF ROAD TURN LEFT INTO DUNSWART STATION TAXI RANK DROP OFF AND LOAD AND RETURN BACK SAME ROUTE TO GELUKSDAL BLUE TAXI RANK .

1) AOGPGP0114693 2) NE MASANGU 5205075320085 1	 53 SUN VALLEY, PIMVILLE ZONE 7 ORLANDO, SOWETO, 1808 FARADAY TAXI ASSOCIATION
4) LGPGP0140613 Transfer of OL	5) 1 x 13 (Seating)
6)	Gazette Number: GPG110 (09 Apr 2014)

- 7.1.) Proposed List of Routes
- 7.1.1.) Minibus taxi-type service
- 7.1.1.1. PLEIN (Johannesburg CBD) (Origin), RANDBURG MALL TAXI RANK @ JAN SMUTS & HENDRICK VERWOERD DRIVE (Destination) - GPCOJ(FTA)1830(135KHJ1001L800141365)FROM CORNER ELOFF STREET AND PLEIN STREET TEMPORARY ALLO9CATED TAXI RANK LOAD, TURN RIGHT RISSIK STREET, TURN LEFT DE KORTE STREET, TURN RIGHT BERTHA STREET, CONTINUE JAN SMUTS AVENUE, CONTINUE HENDRIK VERWOERD DRIVE, TURN RIGHT DOVER STREET, END DOVER STREET(C/O DOVER AND HILLTOP STR).

RETURN ROUTE: START DOVER STREET (C/O DOVER AND HILLTOP STR), TURN LEFT HENDRIK VERWOERD DRIVE, CONTINUE JAN SMUTS AVENUE, TURN LEFT JORISSEN STREET, TURN RIGHT HARRISON STREET, TURN LEFT DE VILLIERS STREET, TURN RIGHT WANDERERS STREET, TURN RIGHT PLEIN, END PLEIN (C/O PLEIN AND RISSIK STR).

7.1.1.2. Metro mall (Bree Str. & Sauer Str.) (Origin), CRAIGHALL PARK TEMPORARY ALLOCATED TAXI RANK (Destination) -GPCOJ(FTA)1822(1000F31001KZ00141382)FROM BREE STREET METRO MALL TAXI RANK LOAD, TURN RIGHT GWIGWI MORWEBI STREET (C/O SAUER AND PIM STREET LOAD , TURN RIGHT NTEMI PILLISO STREET, CONTINUE NELSON MANDELA BRIDGE, CONTINUE BERTHA STREET, CONTINUE JAN SMUTS AVENUE, TURN LEFT LOWER PK DRIVE, TURN RIGHT WESTWOLD WAY, CONTINUE AVONWOLD ROAD, TURN LEFT JAN SMUTS AVENUE, TURN LEFT EASTWOOD ROAD, CONTINUE SUTHERLAND AVENUE, CONTINUE BUCKINGHAM AVENUE, CONTINUE NORFOLK AVENUE, CONTINUE CAMBRIDGE AVENUE, CONTINUE GROSVENOR AVENUE, TURN RIGHT BUCKINGHAM AVENUE , END BUCKINGHAM AVENUE (C/O BUCKINGHAM AND JAN SMUTS AV). RETURN ROUTE: START BUCKINGHAM AVENUE (C/O BUCKINGHAM AND JAN SMUTS AV). RETURN ROUTE: START BUCKINGHAM AVENUE (C/O BUCKINGHAM AND JAN SMUTS AV). RETURN ROUTE: START BUCKINGHAM AVENUE (C/O BUCKINGHAM AND JAN SMUTS AV). RETURN ROUTE: CONTINUE CAMBRIDGE AVENUE, CONTINUE BORFOLK AVENUE, CONTINUE BUCKINGHAM AVENUE, CONTINUE SUTHERLAND AVENUE, CONTINUE BASTWOOD ROAD, TURN RIGHT JAN SMUTS AVENUE, TURN RIGHT AVONWOLD ROAD, CONTINUE WESTWOLD WAY, TURN LEFT INTO EASTWOODRD , TURN RIGHT AVONWOLD ROAD, CONTINUE BERTHA STREET, CONTINUE MANDELA DRIVE, CONTINUE NTEMIO MPILISO STREET, TURN LEFT PIM STREET, END GWIGWI MORWEBI STREET (C/O SAUER AND PIM STR). 7.1.1.3. Metro mall (Bree Str. & Sauer Str.) (Origin), Fairlands Road (JG Strijdom & Hoek en Steek) (Destination) -GPCOJ(FTA)1821(1000F31000ED00141383)FROM BREE STREET METRO MALL TAXI RANK LOAD, INTO GWIGWI MORWEBI STREET (C/O PIM AND SAUER STR) LOAD, TURN RIGHT INTO NTEMI MPILISO STREET, CONTINUE QUEEN ELIZABETH, CONTINUE BERTHA STREET, TURN LEFT DE KORTE STREET, TURN RIGHT YALE ROAD, TURN LEFT EMPIRE ROAD, CONTINUE STANLEY ROAD, CONTINUE STANLEY AVENUE, CONTINUE STANLEY STREET, TURN RIGHT ANNET ROAD, CONTINUE KINGS WAY, TURN RIGHT MAIN ROAD, CONTINUE BEYERS NAUDE DRIVE, TURN LEFT PENDORING ROAD, CONTINUE WELTEVREDEN ROAD, CONTINUE FOURTEENTH AVENUE, TURN RIGHT SOPHIA STREET, CONTINUE SMIT STREET, END SMIT STREET (C/O SMITH AND STILL STR).

RETURN ROUTE: START SMIT STREET (C/O SMITH AND STILL STR), CONTINUE SOPHIA STREET, TURN LEFT FOURTEENTH AVENUE, CONTINUE WELTEVREDEN ROAD, CONTINUE PENDORING ROAD, TURN RIGHT BEYERS NAUDE DRIVE, CONTINUE MAIN ROAD, TURN LEFT KINGS WAY, CONTINUE STANLEY AVENUE, CONTINUE STANLEY ROAD, CONTINUE EMPIRE ROAD, TURN RIGHT YALE ROAD, TURN LEFT JORISSEN STREET, TURN RIGHT BERTHA STREET, CONTINUE QUEEN ELIZABETH, CONTINUE WEST STREET, TURN LEFT PIM STREET, END PIM STREET (C/O PIM AND SAUER STR).

7.1.1.4. Metro mall (Bree Str. & Sauer Str.) (Origin), RANDBURG MALL TAXI RANK @ JAN SMUTS & HENDRICK VERWOERD DRIVE (Destination) - GPCOJ(FTA)1820(1000F31001L800141385)FROM BREE STREET METRO MALL TAXI RANK LOAD, TURN RIGHT INTO WEST STREET, PROCEED STRAIGHT INTO QUEEN ELIZABETH, PROCEED STRAIGHT INTO BERTHA STREET, PROCEED INTO JAN SMUTS AVENUE, INTO RANDBURG MALL TAXI RANK DROP OFF AND LOAD, END (JAN SMUTS AV AND HENDRIK VERWOERD DR).

RETURN ROUTE: START JAN SMUTS AVENUE (C/O JAN SMUTS AV AND HENDRIK VERWOERD DR), PROCEED STRAIGHT INTO BERTHA STREET, PROCEED TO QUEEN ELIZABETH, PROCEED STRAIGHT INTO WEST STREET, TURN LEFT PIM STREET, END (C/O PIM STR AND SAUER STR).

- 7.1.1.5. Metro mall (Bree Str. & Sauer Str.) (Origin), Randburg Taxi Rank (Destination) -GPCOJ(FTA)1819(1000F31000ZB00141386)FROM BREE STREET METRO MALL TAXI RANK LOAD, CONTINUE QUEEN ELIZABETH, TURN RIGHT INTO BERTHA STREET,PROCEED STRAIGHT INTO JAN SMUTS, START EMPIRE,TURN LEFT INTO EMPIRE STREET,PROCEED STRAIGHT AND TURN RIGHT BARRY HERTZOG AVENUE, TURN RIGHT RUSTENBURG ROAD, PROCEED STRAIGHT INTO BARRY HERTZOG AVENUE, TURN LEFT INTO FIRST AVENUE, TURN RIGHT INTO HENDRIK VERWOERD DRIVE, CONTINUE HENDRIK VERVOERD DRIVE,PROCEED STRAIGHT INTO BIG BEN TAXI RANK DROP OFF AND LOAD AND RETURN BACK SAME ROUTE TO METRO MALL TAXI RANK.
- 7.1.1.6. Metro mall (Bree Str. & Sauer Str.) (Origin), Strydom Park Taxi Rank (Randburg) (Destination) -GPCOJ(FTA)1816(1000F310017P00141387)FROM BREE STREET METRO MALL TAXI RANK LOAD, TURN RIGHT WEST STREET, CONTINUE QUEEN ELIZABETH, CONTINUE BERTHA STREET, CONTINUE JAN SMUTS AVENUE, CONTINUE EMPIRE ROAD, CONTINUE EMPIRE / BARRY HERTZOG FLYOVER, CONTINUE BARRY HERTZOG AVENUE, CONTINUE RUSTENBURG ROAD, TURN LEFT FIRST AVENUE, TURN RIGHT MAIN STREET, TURN LEFT CENTRAL ROAD, TURN RIGHT HANS STRIJDOM DRIVE, TURN LEFT HAMMER AVENUE, TURN LEFT GERHARDUS STREET, END GERHARDUS STREET (C/O GERHARDUS AND SUSAN STR).

RETURN ROUTE: START GERHARDUS STREET (C/O GERHARDUS AND SUSAN STR), TURN RIGHT HAMMER AVENUE, TURN RIGHT HANS STRIJDOM DRIVE, TURN LEFT CENTRAL ROAD, TURN RIGHT MAIN STREET, TURN LEFT FIRST AVENUE, TURN RIGHT RUSTENBURG ROAD, CONTINUE BARRY HERTZOG AVENUE, CONTINUE BARRY HERTZOG AVENUE, TURN LEFT EMPIRE ROAD, CONTINUE EMPIRE ROAD, TURN RIGHT JAN SMUTS AVENUE, CONTINUE JAN SMUTS AVENUE, CONTINUE BERTHA STREET, CONTINUE QUEEN ELIZABETH , CONTINUE WEST STREET, CONTINUE WEST STREET, TURN LEFT PIM STREET, END PIM STREET (C/O PIM AND SAUER STR).

7.1.1.7. Wanderers & Wolmarans (Wanderers & Wolmarans) (Origin), Boskop (Rabie Road) (Destination) -GPCOJ(FTA)1815(1000FT1000EN00141389)FROM CORNER WANDERERS STREET AND PLEIN STREET, TURN RIGHT RISSIK STREET, TURN LEFT DE KORTE STREET, CONTINUE DE KORTE STREET, TURN RIGHT BERTHA STREET, CONTINUE JAN SMUTS AVENUE, CONTINUE EMPIRE ROAD, CONTINUE EMPIRE / BARRY HERTZOG FLYOVER, CONTINUE BARRY HERTZOG AVENUE, CONTINUE LINDEN ROAD, CONTINUE THIRD AVENUE, TURN RIGHT FIRST STREET, CONTINUE WEST STREET, CONTINUE HANS STRIJDOM DRIVE, CONTINUE RABIE STREET, CONTINUE RABIE STREET , CONTINUE PRES FOUCHE STREET , END PRES FOUCHE STREET (C/O PRES FOUCHE STR AND SWAZI RD).

RETURN ROUTE: START PRES FOUCHE STREET (C/O PRES FOUCHE STR AND SWAZI RD), CONTINUE RABIE STREET, CONTINUE RABIE STREET, CONTINUE HANS STRIJDOM DRIVE, CONTINUE WEST STREET, CONTINUE FIRST STREET, TURN LEFT THIRD AVENUE, CONTINUE LINDEN ROAD, CONTINUE BARRY HERTZOG AVENUE, TURN LEFT EMPIRE ROAD, START EMPIRE ROAD, TURN RIGHT JAN SMUTS AVENUE, CONTINUE JAN SMUTS AVENUE, CONTINUE BERTHA STREET, TURN LEFT JUTA STREET, TURN RIGHT HARRISON STREET, TURN LEFT DE VILLIERS STREET, CONTINUE DE VILLIERS STREET, TURN RIGHT WANDERERS STREET, END WANDERERS STREET (C/O PLEIN AND WANDERERS STR).

7.1.1.8. Metro mall (Bree Str. & Sauer Str.) (Origin), Leeukop Prison (M71 Highway) (Destination) -GPCOJ(FTA)1832(1000F31000GL00141363)FROM BREE STREET METRO MALL TAXI RANK LOAD, TURN RIGHT WEST STREET, CONTINUE QUEEN ELIZABETH, CONTINUE BERTHA STREET, CONTINUE JAN SMUTS AVENUE, CONTINUE WILLIAM NICOL DRIVE, CONTINUE MAI.

RETURN ROUTE: START MAIN ROAD (C/O MAIN AND LACHLAN STR), CONTINUE WILLIAM NICOL DRIVE, CONTINUE JAN SMUTS AVENUE, CONTINUE BERTHA STREET, CONTINUE QUEEN ELIZABETH, CONTINUE WEST STREET, TURN LEFT PIM STREET, END PIM STREET (C/O PIM AND SAUER STR).

7.1.1.9. WANDERERS (Johannesburg CBD) (Origin), Florida (Northcliff) (Destination) -GPCOJ(FTA)1833(135KNG1205F300141362)FROM CORNER PLEIN STREET AND WANDERERS STREET, TURN RIGHT INTO RISSIK STREET, TURN LEFT INTO DE KORTE STREET,PROCEED STRAIGHT INTO ENOCH SONTONGA AVENUE, TURN RIGHT INTO ANNET ROAD, CONTINUE KINGS WAY, CONTINUE PERTH ROAD, TURN RIGHT LEWES ROAD, TURN LEFT TENBY STREET, TURN RIGHT THORNTON ROAD, CONTINUE EDWARD ROAD, CONTINUE CORONATION STREET, TURN LEFT JOHANNES ROAD, CONTINUE MEYER ROAD, TURN RIGHT EIGHTH STREET, TURN LEFT LONG ROAD, TURN RIGHT GORDON ROAD, CONTINUE GORDON ROAD, CORNER GORDON ROAD AND LANGE STREET AT FLORIDA TEMPORARY ALLOCATED TAXI RANK DROP OFF AND LOAD.

RETURN ROUTE: START BERGBRON DRIVE (C/O BERGBRON AND GORDON RD), TURN LEFT VERONA DRIVE, TURN LEFT BERGBRON DRIVE, TURN RIGHT WASHINGTON DRIVE, TURN LEFT COLUMBIA DRIVE, TURN RIGHT ROCKCLIFF DRIVE, CONTINUE FIFTH ROAD, TURN RIGHT NINTH STREET, TURN LEFT WEST ROAD, TURN RIGHT LONG ROAD, TURN LEFT EIGHTH STREET, TURN LEFT MEYER ROAD, CONTINUE JOHANNES ROAD, TURN RIGHT CORONATION STREET, CONTINUE EDWARD ROAD, CONTINUE THORNTON ROAD, TURN LEFT TENBY STREET, TURN RIGHT LEWES ROAD, TURN LEFT PERTH ROAD, CONTINUE KINGS WAY, CONTINUE ANNET ROAD, TURN LEFT ENOCH SONTONGA AVENUE, CONTINUE JORISSEN STREET, TURN RIGHT BERTHA STREET, CONTINUE QUEEN ELIZABETH, CONTINUE WEST STREET, TURN LEFT BREE STREET, TURN LEFT WANDERERS STREET, END (C/O PLEIN AND WANDERERS STR).

- 7.1.1.1 CAXTON (Johannesburg Other) (Origin), SMIT (Fairland) (Destination) -GPCOJ(FTA)1834(133QAW135VAW00141361)FROM CROESUS STATION CORNER CAXTON AND EDISON ROAD TEMPORARY ALLOCATED TAXI RANK, TURN RIGHT INTO NOBEL ROAD, TURN LEFT INTO PRICE STREET, TURN RIGHT INTO COMMANDO ROAD, TURN LEFT INTO HAMILTON STREET, TURN RIGHT INTO GRIFFITH ROAD. PROCEED INTO ERIC ROAD, PROCEED INTO 8TH STREET, TURN RIGHT JOHANNES STREET, PROCEED INTO MAIN STREET, TURN INTO WEST STREET, TURN LEFT INTO D.F. MALAN DRIVE, TURN LEFT INTO PANDORING DRIVE. PROCEED INTO WELTEVREEDEN ROAD, PROCEED TO 14TH AVENUE, TURN RIGHT INTO SOPHIA ROAD, PROCEED INTO SMITH STREET PASSING FAIRLANDS POLICE STATION, PROCEED INTO SPAR SHOPPING CENTRE RETURN TRIP SAME AS ABOVE
- 7.1.1.1 Metro mall (Bree Str. & Sauer Str.) (Origin), Northgate Shopping Centre (Olievenhout RD) (Destination) -GPCOJ(FTA)1835(1000F31000G600141360)FROM BREE STREET METRO MAL;L TAXI RANK LOAD, TURN LEFT INTO QUEEN ELIZABETH DRIVE, TURN LEFT INTO DE KORTE STREET (BRAAMFONTEIN), LEFT INTO ENOCH SONTONGA, RIGHT TO ANNET ROAD, INTO KINGSWAY ROAD, TURN RIGHT INTO UNIVERSITY ROAD JOINING MAIN ROAD (MALVILLE) PROCEEDING STRAIGHT TO D.F. MALAN DRIVE, TURNING RIGHT INTO NORTHUMBERLAND ROAD, STRAIGHT TO NORTHGATE SHOPPING CENTRE DROP OFF AND LOAD AND RETURN BACK THE SAME ROUTE TO BREE STREET TAXI RANK.
- 7.1.1.1 PLEIN (Johannesburg CBD) (Origin), SMIT (Fairland) (Destination) -GPCOJ(FTA)1836(135KHJ135VAW00141357)FROM CORNER RISSIK AND PLEIN STREET TEMP[ORARY ALLOCATED TAXI RANK LOA D, TURN LEFT DE KORTE STREET, CONTINUE ENOCH SONTONGA AVENUE, TURN RIGHT ANNET ROAD, CONTINUE KINGS WAY, TURN RIGHT MAIN ROAD, CONTINUE BEYERS NAUDE DRIVE, TURN LEFT PENDORING ROAD, CONTINUE WELTEVREDEN ROAD, CONTINUE FOURTEENTH AVENUE, TURN RIGHT SOPHIA STREET, CONTINUE SMIT STREET (C/O SMIT AND FIRST AV).

RETURN ROUTE: START SMIT STREET (C/O SMIT AND FIRST AV), CONTINUE SOPHIA STREET, TURN LEFT FOURTEENTH AVENUE, CONTINUE WELTEVREDEN ROAD, CONTINUE PENDORING ROAD, TURN RIGHT BEYERS NAUDE DRIVE, CONTINUE MAIN ROAD, TURN LEFT KINGS WAY, CONTINUE ANNET ROAD, TURN LEFT ENOCH SONTONGA AVENUE, CONTINUE JORISSEN STREET, TURN RIGHT HARRISON STREET, TURN LEFT BREE STREET, TURN LEFT WANDERERS STREET, TURN LEFT PLEIN , END PLEIN (C/O RISSIK AND PLEIN STR).

7.1.1.1 CAXTON (Johannesburg Other) (Origin), Northgate Shopping Centre (Olievenhout RD) (Destination) -

GPCOJ(FTA)1837(133QAW1000G600141356)FROM CROESUS STATION CORNER KELVIN STREET AND EDISON ROAD, TURN LEFT INTO MARAISBURG ROAD, TURN RIGHT N1 NATIONAL ON RAMP, CONTINUE N1 NATIONAL FREEWAY, CONTINUE D.F. MALAN OFF RAMP, TURN LEFT BEYERS NAUDE DRIVE, TURN RIGHT NORTHUMBERLAND AVENUE, TURN RIGHT OLIEVENHOUT AVENUE, END OLIEVENHOUT AVENUE (C/O OLIEVENHOUT AV AND DOUGLAS CRES). DROP OFF AND LOAD.

RETURN ROUTE: START OLIEVENHOUT AVENUE (C/O OLIEVENHOUT AV AND DOUGLAS CRES), TURN LEFT NORTHUMBERLAND AVENUE, TURN LEFT BEYERS NAUDE DRIVE, TURN RIGHT N1 WESTERN BYPASS ON RAMP, CONTINUE N1 NATIONAL FREEWAY, CONTINUE FOURTEENTH AVE OFF RAMP, CONTINUE N1 WESTERN BYPASS ON RAMP, TURN LEFT N1 NATIONAL FREEWAY, CONTINUE N1 NATIONAL OFF RAMP, CONTINUE MARAISBURG ROAD, TURN RIGHT KELVIN STREET, END KELVIN STREET (C/O KELVIN STR AND EDISON RD).

7.1.1.1 CAXTON (Johannesburg Other) (Origin), Northgate Shopping Centre (Olievenhout RD) (Destination) -GPCOJ(FTA)1837A1(133QAW1000G600141355)FROM CROESUS STATION CORNER KELVIN AND EDISON ROAD LOAD, TURN RIGHT MARAISBURG ROAD, TURN RIGHT N1 NATIONAL ON RAMP, CONTINUE N1 NATIONAL FREEWAY, CONTINUE HANS STRIJDOM OFF RAMP, SHARP RIGHT HANS STRIJDOM DRIVE, TURN RIGHT HAMMER AVENUE, TURN LEFT GERHARDUS STREET, END GERHARDUS STREET (C/O GERHARDUS AND SUSAN STR).

RETURN ROUTE: START GERHARDUS STREET C/O GERHARDUS AND SUSAN STR), TURN RIGHT HAMMER AVENUE, TURN LEFT HANS STRIJDOM DRIVE, TURN LEFT N1 NATIONAL ON RAMP, CONTINUE N1 NATIONAL FREEWAY, CONTINUE FOURTEENTH AVE OFF RAMP, CONTINUE N1 WESTERN BYPASS ON RAMP, TURN LEFT N1 NATIONAL FREEWAY, CONTINUE N1 NATIONAL OFF RAMP, CONTINUE MARAISBURG ROAD, TURN RIGHT KELVIN, END KELVIN (C/O KELVIN AND EDISON RD).

7.1.1.1 WANDERERS (Johannesburg CBD) (Origin), Strijdom Park (Sandton / Rosebank) (Destination) -GPCOJ(FTA)1847(135KNG120A0M00141341)FROM CORNER PLEIN STREET AND WANDERERS STREET, TEMPORARY ALLOCATED TAXI RANK LOAD, TURN RIGHT RISSIK STREET, TURN LEFT INTO DE KORTE STREET, TURN RIGHT INTO BERTHA STREET, CONTINUE JAN SMUTS AVENUE, CONTINUE EMPIRE ROAD, TURN RIGHT BARRY HERTZOG AVENUE, CONTINUE LINDEN ROAD, CONTINUE THIRD AVENUE, TURN RIGHT FIRST STREET, CONTINUE WEST STREET, CONTINUE HANS STRIJDOM DRIVE, TURN LEFT HAMMER AVENUE, TURN LEFT GERHARDUS STREET, END (C/O GERHARDUS AND SUSAN STREET).

RETURN ROUTE : START GERHARDUS STREET (C/O GERHARDUS AND SUSAN STREET), TURN RIGHT HAMMER AVENUE, TURN RIGHT HANS STRIJDOM DRIVE, CONTINUE WEST STREET, CONTINUE FIRST STREET, TURN LEFT THIRD AVENUE, CONTINUE LINDEN ROAD, CONTINUE BARRY HERTZOG AVENUE, TURN LEFT EMPIRE ROAD, TURN RIGHT JAN SMUTS, TURN LEFT JAN SMUTS AVENUE, CONTINUE BERTHA STREET, CONTINUE QUEEN ELIZABETH , CONTINUE WEST STREET, TURN LEFT BREE STREET, CONTINUE BREE STREET, TURN LEFT WANDERERS STREET, END WANDERERS STREET (C/O PLEIN AND WANDERERS STREET).

7.1.1.1 JOHANNESBURG METRO MALL TAXI RANK (Origin), BOSCHKOP TEMPORARY ALLOCATED TAXI RANK (Destination) - GPCOJ(FTA)1848(1001RW1001RJ10141260)FROM BREE STREET METRO MALL TAXI RANK LOAD, TURN RIGHT WEST STREET, CONTINUE QUEEN ELIZABETH, CONTINUE BERTHA STREET, CONTINUE JAN SMUTS AVENUE, CONTINUE EMPIRE ROAD, CONTINUE EMPIRE / BARRY HERTZOG FLYOVER, CONTINUE BARRY HERTZOG AVENUE, CONTINUE LINDEN ROAD, CONTINUE THIRD AVENUE, TURN RIGHT FIRST STREET, CONTINUE WEST STREET, CONTINUE HANS STRIJDOM DRIVE, CONTINUE RABIE STREET, CONTINUE PRES FOUCHE STREET AND END AT BOSCHKOP TEMPORARY ALLOCATED TAXI RANK. RETURN ROUTE: START PRES FOUCHE STREET (PRES FOUCHE STREET, ADD SWAZI RD), CONTINUE RABIE STREET, CONTINUE HANS STRIJDOM DRIVE, CONTINUE WEST STREET, TURN LEFT THIRD AVENUE, CONTINUE LINDEN ROAD, CONTINUE BARRY HERTZOG AVENUE, TURN LEFT EMPIRE ROAD, CONTINUE EMPIRE ROAD, TURN RIGHT JAN SMUTS AVENUE, CONTINUE JAN SMUTS AVENUE, CONTINUE BERTHA STREET, CONTINUE QUEEN ELIZABETH, CONTINUE WEST STREET, CONTINUE WEST STREET, TURN LEFT PIM STREET, END PIM STREET (PIM AND SAUER STREET).

7.1.1.1 JOHANNESBURG METRO MALL TAXI RANK (Origin), HONEYDEW (Destination) -GPCOJ(FTA)1849(1001RW1001ZF00141254)FROM BREE STREET TAXI RANK C/O PIM AND SAUER STR) LOAD, TURN RIGHT WEST STREET, CONTINUE QUEEN ELIZABETH, CONTINUE BERTHA STREET, TURN LEFT DE KORTE STREET, CONTINUE ENOCH SONTONGA AVENUE, TURN RIGHT ANNET ROAD, CONTINUE KINGS WAY, TURN RIGHT MAIN ROAD, CONTINUE BEYERS NAUDE DRIVE, CONTINUE BEYERS NAUDE]DRIVE, CONTINUE MAIN (M5)|ROAD, CONTINUE MULDERSDRIF (M5) ROAD,

RETURN ROUTE : START MULDERSDRIF (M5)|ROAD , CONTINUE MAIN (M5)|ROAD, CONTINUE BEYERS NAUDE|DRIVE, CONTINUE BEYERS NAUDE DRIVE, CONTINUE MAIN ROAD, TURN LEFT KINGS WAY, CONTINUE ANNET ROAD, TURN LEFT ENOCH SONTONGA AVENUE, CONTINUE JORISSEN STREET, TURN RIGHT BERTHA STREET, CONTINUE QUEEN ELIZABETH, CONTINUE WEST STREET, TURN LEFT PIM STREET (C/O PIM AND SAUER STR),

1) AOGPGP0114693 2) J SIBILOANE 6304195486089 3	3) 856 KHUMALO VALLEY, KATLEHONG, EKURHULENI, 1431 KATLEHONG PEOPLES TAXI ASSOCIATION
 4) LGPGP0139793 Transfer of OL 6) 	5) 1 x 15 (Seating) Gazette Number: GPG110 (09 Apr 2014)

7.1.) Proposed List of Routes

7.1.1.) Minibus taxi-type service

7.1.1.1. Sunrise(Katlehong) (Sunrise(Katlehong)) (Origin), JOHANNESBURG METRO MALL TAXI RANK (Destination) -GPEMM(KAPTA)1313A1(1000B31001RW10138093)FROM ZONKIZIZWE EXT.2 TEMPORARY ALLOCATED TAXI RANK(SUNRISE) LOAD, PROCEED STRAIGHT AND JOIN KGOTSO STREET,TURN RIGHT INTO MERCURY STREET DROP OFF AND LOAD CORNER MERCURY AND VERNUS STREET,PROCEED STRAIGHT AND JOIN BRICKFIELD STREET,PROCEED STRAIGHT INTO LEONDALE ROAD,PROCEED STRAIGHT INTO M2 EAST,OFF RAMP INTO RISSIK STREET DROP OFF,TURN LEFT INTO JEPPE STREET,PROCEED STRAIGHT INTO SAUER STREET DROP OFF,TURN LEFT INTO PIM STREET,INTO BREE TAXI RANK DROP OFF AND LOAD.

RETURN ROUTE FROM BREE TAXI RANK, PROCEED STRAIGHT INTO PIM STREET, TURN LEFT INTO WEST STREET, TURN LEFT INTO BREE STREET, PROCEED STRAIGHT AND TURN LEFT INTO END , TURN RIGHT INTO ROCKEY STREET, TURN RIGHT INTO SIVE WRIGHT STREET, PROCEED STRAIGHT INTO M2 EAST AND RETURN BACK SAME ROUTE TO SONTONGA MALL TAXI RANK.

- 7.1.1.2. ZONKIZIZWE TAXI RANK (Origin), GERMISTON STATION MAIN TAXI RANK (Destination) -GPEMM(KAPTA)1336(1001OT1001N300138101)FROM ZONKEZIZWE EXTENSION 1,2,3 TAXI RANKS THROUGH THE FOLLOWING STREETS:CHAT STREET, FIRST AVENUE STREET INTO M7(K146), TURN RIGHT INTO MERCURY STREET. PROCEED STRAIGHT TO BRICKFIELD ROAD, LEONDALE ROAD, INTO MEYER STREET AND TURN RIGHT INTO PARK ROAD, TURN RIGHT INTO RAILWAY STREET INTO GERMISTON STATION TAXI RANK DROP OFF AND LOAD AND RETURN BACK SAME ROUTE.
- 7.1.1.3. SPRUITVIEW SHOPPING CENTRE (Origin), Eastgate Mall Rank (Bradford Weg) (Destination) -GPEMM(KAPTA)1315A1(1001US1000HQ00138104)FROM SPRUITVIEW SHOPPING MALL TAXI RANK LOAD,TURN RIGHT INTO MOAGI STREET,TURN RIGHT INTO BRICKFIELD ROAD,PROCEED STRAIGHT INTO LEONDALE ROAD,TURN RIGHT INTO N3 NORTH,PROCEED STRAIGHT AND OFF RAMP INTO VAN BUREN STREET,PROCEED STRAIGHT INTO VAN DE LINDEN ROAD,TURN LEFT INTO SMITH ROAD DROP OFF AND LOAD,TURN RIGHT INTO ANGUS STREET OR TURN LEFT INTO BRADFORD STREET,PROCEED STRAIGHT INTO EAST GATE MALL SHOPPING TAXI RANK DROP OFF AND LOAD RETURN SAME ROUTE UNTIL N3,OFF RAMP INTO LEONDALE ROAD,PROCEED STRAIGHT INTO BRICKFIELD ,TURN RIGHT INTO O.J. SILUMA STREET,TURN RIGHT INTO O..A.D MAGAGULA CRESCENT,U-TURN AND PROCEED TO MAGAGULA,TURN LEFT INTO BRICKFIELD STREET,TURN RIGHT INTO MOAGI STREET INTO SPRUITVIEW SHOPPING MALL TAXI RANK DROP OFF AND LOAD.
- 7.1.1.4. SONTONGA TEMPORARY TAXI RANK (KATLEHONG) CNR. M7 & SONTONGA STR. (Origin), ELS PARK TEMP. ALLOCATEDTAXI RANK (Destination) - GPEMM(KAPTA)1309A1(13502710022U00138108)FROM SONTONGA STREET TEMPORARY ALLOCATED TAXI RANK CORNER M7 AND SONTONGA STREET LOAD, TURN LEFT INTO HOSPITAL STREET, TURN LEFT INTO KGOTSO STREET, PROCEED STRAIGHT INTO MASAKHANE STREET WITH DROP OFFS AND PICK UPS, PROCEED STRAIGHT AND JOIN BLACK REEF ROADTURN LEFT AT NEDERVEEN ROAD DROP OFF AND PICK UP, PROCEED STRAIGHT INTO VAN DYK ROAD, DROP OFF AND PICK UP, TURN LEFT INTO HIEDELBURG ROAD, TURN RIGHT INTO KING FISHER ROAD, TURN RIGHT INTO SUNWARD PARK PICK N' PAY DROP OFF AND LOAD AND RETURN THE SAME ROUTETO NATAL SPRUIT HOSPITAL TAXI RANK.
- 7.1.1.5. NATALSPRUIT HOSPITAL TAXI RANK IN KATLEHONG (Origin), LEONDALE (Spruitview) (Destination) -GPEMM(KAPTA)1328A7(1001L51350ZG00138830)FROM NATALSPRUIT HOSPITAL TAXI RANK LOAD, TURN LEFT INTO HOSPITAL STREET, TURN RIGHT INTO SONTONGA ROAD DROP LOAD THROUGH THE FOLLOWING SECTIONS; MOTSAMAI, MOPEDI, PHAKE, PHOKO, PHADIMA, TURN LEFT INTO VLAKPLAAS ROAD, TURN LEFT INTO BRICKFIELD ROAD, TURN LEFT INTO TSAKA STREET, TURN RIGHT INTO O.A.D. MAGAGULA STREET, PROCEED STRAIGHT WITH MAGAGULA DROP OFF AND LOAD TO SPRUITVIEW GARDENS U-TURN AND TURN LEFT INTO O.P.J. SILUMA DRIVE PROCEED AND JOIN MOAGI STREET, PROCEED STRAIGHT INTO LEONDALE SHOPPING COMPLEX DROP OFF AND LOAD,TURN RIGHT NTO BRICKFIELD ROAD, JOIN LEONDALE ROAD,DROP OFF AND LOAD, TURN RIGHT INTO NOLUTANDO STREET, DROP AND LOAD, PROCEED TO MARBLETON INTO A TEMPORARY ALLOCATED TAXI RANK DROP OFF AND LOAD AND RETURN BACK SAME ROUTE TO KATLEHONG HOSPITAL TAXI RANK.

- 7.1.1.6. NATALSPRUIT HOSPITAL TAXI RANK IN KATLEHONG (Origin), NGUZA (Vosloorus) (Destination) -GPEMM(KAPTA)1328A1(1001L51351CF00138831)FROM NATALSPRUIT HOSPITAL TAXI RANK LOAD,TURN LEFT INTO HOSPITAL STREET,TURN RIGHT INTO SONTONGA STREET,TURN LEFT INTO VLAKPLAAS ROAD DROP OFF AND LOAD, PROCEED STRAIGHT AND JOIN BARRY MARAIS ROAD,TURN LEFT INTO MOKGAKO STREET,TURN LEFT INTO HATTINGH DRIVE,TURN LEFT INTO M.C. BOTHA DRIVE DROP OFF AND LOAD,TURN LEFT INTO SAM SEKOATI STREET DROP OFF AND LOAD,PROCEED STRAIGHT AND TURN LEFT INTO SITHOHIMELA STREET DEROP OFF AND LOAD,TURN RIGHT INTO NGUZA STREET TEMPORARY ALLOCATED TAXI RANK DROP OFF AND LOAD AND RETURN BACK SAME ROUTE TO KATHLEHONG HOSPITAL TAXI RANK.
- 7.1.1.7. Natalspruit hospital (Kgotso Street) (Origin), OAKMORE STATION TAXI RANK (Destination) -GPEMM(KAPTA)1327(1000AH1001K400138832)FROM NATALSPRUIT TAXI RANK INTO KGOTSO STREET JOIN BLACK REEF ROAD, TURN LEFT HEIDELBERG ROAD, TUN RIGHT INTO N3 NORTH FREEWAY, TURN RIGHT INTO N12 FREEWAY, AND TURN LEFT INTO R24 FREEWAY. TURN LEFT INTO BARBARA ROAD, TURN RIGHT INTO BARBAZON ROAD JOIN ANDRE GREYVENSTEIN ROAD, TURN LEFT INTO PREATORIA ROAD PROCEED THROUGH KEMPTON PARK ALONG PRETORIA ROAD M57, TURN LEFT INTO SAM MOLELE DRIVE SOUTH, TURN RIGHT INTO SAM MOLELE DRIVE EAST, TURN RIGHT INTO BRIAN MAZIBUKO DRIVE EAST AND TURN RIGHT INTO OAKMOOR STATION AND RETURN.
- 7.1.1.8. Zonkesizwe (Zonkesizwe) (Origin), Natalspruit Station (Natalspruit Station) (Destination) -GPEMM(KAPTA)1332A1(1000A21000AL00138833)FROM ZONKIZIZWE EXTENSION 1, 2 AND 3 TAXI RANKS INTO FIRST AVENUE, JOIN CHAT STREET, TURRN RIGHT INTO MERCURY STREET, TURN LEFT INTO VENUS STREET, TURN RIGHT INTO SONTONGA ROAD, TURN RIGHT INTO HOSPITAL STREET TO NATALSPRUIT TAXI RANK DROP AND/ OR PROCEED WITH KGOTSO STREET, TURN LEFT INTO TSHABALALA STREET THROUGH MANDELA SECTION TO A TEMPORALY ALLOCATED TAXI RANK AT NATALSPRUIT STATION WITH INTERMEDIATE PICK UPS AND DROP OFFS AND RETURN SAME ROUTE.
- 7.1.1.9. Palmridge (Celtis Street & Palmridge Road) (Origin), JOHANNESBURG METRO MALL TAXI RANK (Destination) -GPEMM(KAPTA)1338(10009X1001RX10138836)FROM PALMRIDGE EXTENTION 6/7 (EMABHODINI) AT CORNER ESONTWENI STREETAND NAMHLANJE STREET, JOIN NAMHLANJE STREET, JOIN CELTIS STREET, TURN RIGHT INTO SONTONGA ROAD, TURN RIGHT INTO M7(K146) TO JOIN N12 NORTH TO STEELDALE. JOIN OLD HEIDELBURG ROAD VIA MARKET INTO M2 WEST. OFF INTO RISSIK ROAD, TURN LEFT INTO JEPPE STREET, TURN RIGHT AT WEST STREET INTO METRO MALL TAXI RANK DROP OFF AND LOAD. (JOINT VENTURE BETWEEN K.A.P.T.A. AND FARADAY TAXI ASSOCIATION). Operated by gata
- 7.1.1.1 PALMRIDGE TEMPORARY ALLOCATED TAXI RANK (Origin), NATALSPRUIT HOSPITAL TAXI RANK IN KATLEHONG (Destination) - GPEMM(KAPTA)1331(10009X1000AH00138837)FROM PALMRIDGE EXTENTION 6/7 (EMABHODINI) AT CORNER ESONTWENI STREETAND NAMHLANJE STREET, JOIN NAMHLANJE STREET, JOIN CELTIS STREET, TURN RIGHT INTO SONTONGA ROAD, TURN LEFT INTO M7 ROAD, TURN RIGHT INTO MPHIKE STREET DROP AND LOAD, VIA RAMOKONOPI WEST POLICE STATION THROUGH THE FOLLOWING SECTIONS: MONISE, MOKOENA, NDLANZI, HLONGWANE, TSOLO AND HLAHATSI DROP AND LOAD, TURN RIGHT INTO KGOTSO STREET, TURN LEFT INTO NATALSPRUIT HOSPITAL TAXI RANK DROP OFFF AND LOAD AND RETURN BACK SAME ROUTE.
- 7.1.1.1 PALMRIDGE TEMPORARY ALLOCATED TAXI RANK (Origin), NATALSPRUIT HOSPITAL TAXI RANK IN KATLEHONG (Destination) - GPEMM(KAPTA)1331A1(1001P21001L500138838)FROM PALMRIDGE EXTENTION 6 AT CORNER UMQANDANE AND SONTONGA TAXI RANK TURN LEFT INTO UMQANDANE STREET, TURN LEFT INTO UDENGE STREET, TURN LEFT INTO UMBULUZI STREET, TURN RIGHT INTO SEFOKOBELEA STREET, TURN LEFT INTO CELTIS STREET, TURN RIGHT INTO COMPRETUM DRIVE, TURN RIGHT INTO CELTIS STREET, TURN LEFT INTO PALMRIDGE ROAD, JOIN MASAKHANE ROAD, TURN LEFT INTO VENUS STREET, TURN RIGHT INTO KGOTSO STREET DROP/LOAD, TURN LEFT INTO NATALSPRUIT HOSPITAL TAXI RANK DROP AND LOAD RETURN SAME ROUTE.
- 7.1.1.1 Natalspruit hospital (Kgotso Street) (Origin), GERMISTON STATION MAIN TAXI RANK (Destination) -GPEMM(KAPTA)1302(1000AH1001N300138893)FROM NATALSPRUIT HOSPITAL TAXI RANK LOAD, TURN LEFT INTO HOSPITAL STREET, TURN LEFT INTO KGOTSO STREET DROP OFF AND LOAD, PROCEED STRAIGHT INTO MASAKHANE STREET DROP OFF AND LOAD, PROCEED STRAIGHT INTO BLACK REEF ROAD, PROCEED STRAIGHT INTO WITS RIFLES DRIVE DROP OFF AND LOAD, PROCEED STRAGHT INTO RUSSEL ROAD DROP OFF AND LOAD, PROCEED STRAIGHT INTO LAKE ROAD DROP OFF AND LOAD, PROCEED STRAIGHT INTO JOUBERT STREET DROP OFF AND LOAD, TURN LEFT INTO MEYER STREET DROP OFF AND LOAD, TURN RIGHT INTO JACK STREET DROP OFF AND LOAD, TURN RIGHT INTO RAILWAY STREET DROP OFF AND LOAD, TURN LEFT INTO PLANTATION ROAD DROP OFF INTO GERMISTON STATION TAXI RANK DROP OFF AND LOAD.

15

RETURN ROUTE: FROM THE TAXI RANK TURN RIGHT INTO PLANTATION ROAD, TURN RIGHT INTO RAND ROAD, TURN LEFT INTO PARK ROAD, TURN LEFT INTO VICTORIA STREET, TURN RIGHT INTO GEORGE STREET, TURN LEFT INTO JOUBERT STREET AND RETURN BACK SAME ROUTE TO NATALSPRUIT HOSPITAL TAXI RANK.

- 7.1.1.1 Natalspruit hospital (Kgotso Street) (Origin), ALEXANDRA PAN AFRICA TAXI RANK (Destination) -GPEMM(KAPTA)1330(1000AH1001NM10138883)FROM NATALSPRUIT TAXI RANK LOAD, INTO KGOTSO STREET, JOIN MASAKHANE STREET, JOIN BLACK REEF ROAD, TURN LEFT INTO HEIDELBERG ROAD, TURN RIGHT INTO N3 FREEWAY, TURN LEFT INTO MOODERFONTEIN OFF RAMP, TURN RIGHT INTO WORDS ROAD DROP LOAD NEAR EDENVALE HOSPITAL TURN LEFT INTO MAIN ROAD INTO CANNING ROAD JOIN NINTH AVENUE, TURN RIGHT INTO LOUIS BOTHA DRIVE DROP LOAD, TURN RIGHT INTO SECOND AVENUE INTO PAN AFRICAN TAXI RANK AND RETURN SAME ROUTE. (JOINT VENTURE - ATA)
- 7.1.1.1 NATALSPRUIT HOSPITAL TAXI RANK IN KATLEHONG (Origin), ROETS (Vosloorus) (Destination) -GPEMM(KAPTA)1328A3(1001L51350X100139172)FROM NATALSPRUIT HOSPITAL TAXI RANK LOAD,TURN LEFT INTO HOSPITAL STREET,TURN RIGHT INTO SONTONGA STREET,TURN LEFT INTO VLAKPLAAS ROAD DROP OFF AND LOAD,PROCEED STRAIGHT INTO BARRY MARAIS DRIVE DROP OFF AND LOAD,TURN LEFT INTO MOKGAKWE STREET, TURN RIGHT INTO M.C BOTHA DRIVE,TURN LEFT INTO ROETS DRIVE DROP OFF AND LOAD,TURN LEF TINTO NGUZA STREET TEMPORARY ALLOCATED TAXI RANK DROP OFF AND LOAD AND RETURN BACK SAME ROUTE TO KATHLEHONG HOSPITAL TAXI RANK.
- 7.1.1.1 PALMRIDGE TEMPORARY ALLOCATED TAXI RANK (Origin), VEREENIGING MAIN TAXI RANK (Destination) -GPEMM(KAPTA)1337(1001P21001GD10138882)FROM PALMRIDGE EXTENSION 1,2,3,4,5,6,7, AND 8 TAXI RANKS INTO MQANDANE STREET, JOIN NAMHLANJE STREET, JOIN CELTIS STREET, TURN RIGHT INTO SONTONGA ROAD,TURN LEFT INTO M7,TURN RIGHT INTO OLD VEREENIGING ROAD,TURN RIGHT INTO N12 FREEWAY, TURN LEF INTO MEYERTON OFF RAMP, DROP OFF,RETURN BACK TO N12 FREEWAY,OFF RAMP INTO VOORTREKKER ROAD, INTO VEREENIGING MAIN TAXI RANK DROP OFF AND LOAD AND RETURN BACK SAME ROUTE.

(THE OPERATION IS A JOINT VENTURE WITH MEYERTON AFRICAN TAXI ASSOCIATION).

7.1.1.1 SONTONGA TEMPORARY TAXI RANK (KATLEHONG) CNR. M7 & SONTONGA STR. (Origin), GERMISTON STATION MAIN TAXI RANK (Destination) - GPEMM(KAPTA)1301A1(134ZRN1001N300138881)FROM SONTONGA TEMPORARY ALLOCATED TAXI RANK CORNER M7 AND SONTONGA STREET,LOAD,PROCEED STRAIGHT INTO SONTONGA SHOPPING MALL LOAD,PROCEED STRAIGHT INTO KATLEHONG RECREATION CENTRE LOAD ALONG THE ROUTE,PROCEED STRAIGHT INTO MASAKHANE STREET,DROP OFF AND LOAD,PROCEED STRAIGHT INTO BLACK REEF ROAD,PROCEED STRAIGHT INTO WITS RIFLES DRIVE DROP OFF AND LOAD,PROCEED STRAGHT INTO RUSSEL ROAD DROP OFF AND LOAD,PROCEED STRAIGHT INTO LAKE ROAD DROP OFF AND LOAD,PROCEED STRAIGHT INTO JOUBERT STREET DROP OFF AND LOAD,TURN LEFT INTO MEYER STREET DROP OFF AND LOAD,TURN RIGHT INTO PARK STREET DROP OFF AND LOAD,TURN RIGHT INTO RAILWAY STREET DROP OFF AND LOAD,TURN LEFT INTO GERMISTON STATION TAXI RANK DROP OFF AND LOAD.

RETURN ROUTE: FROM THE TAXI RANK TURN RIGHT INTO PLANTATION ROAD, TURN RIGHT INTO RAND ROAD, TURN LEFT INTO PARK ROAD, TURN LEFT INTO VICTORIA STREET, TURN RIGHT INTO GEORGE STREET, TURN LEFT INTO JOUBERT STREET AND RETURN BACK SAME ROUTE TO NATALSPRUIT HOSPITAL TAXI RANK.

ALTERNATIVE RETURN ROUTE: FROM THE TAXI RANK TURN RIGHT INTO PLANTATION ROAD, TURN LEFT INTO RAILWAY STREET, TURN RIGHT INTO OOSTHUIZEN STREET OR LINTON JONES STREET, PROCEED STRAIGHT AND JOIN POWER STREET, TURN LEFT INTO JOUBERT STREET AND RETURN BACK SAME ROUTE TO NATALSPRUIT HOSPITAL TAXI RANK.

7.1.1.1 PALMRIDGE TEMPORARY ALLOCATED TAXI RANK (Origin), ALBERTON DU PLESSIS TAXI RANK (Destination) -GPEMM(KAPTA)1334(1001P210010Q00138840)FROM PALMRIDGE EXTENSION 1, 2, 3, 4, 5, 6, 7, AND 8 ANY OTHER NEW DEVELOPMENTS INTO THE FOLLOWING STREETS: UMQANDANE STREET, NAMHLANJE STREET, UMBULUZI STREET, CELTIS STREET, COMBRETUM STREET, PALMRIDGE ROAD, SONTONGA ROAD, TURN LEFT INTO M7 JOIN OLD VEREENIGING ROAD INTO OLD HEIDELBURG ROAD TURN RIGHT INTO RING ROAD WEST, PROCEED AND JOIN RING ROAD EAST, TURN RIGHT INTO DU PLESSIS STREET, TURN LEFT INTO DU PLESSIS TAXI RANK DROP OFF AND LOAD AND RETURN.

(THE OPERATION IS A JOINT VENTURE BETWEEN G.A.T.A. AND KAPTA).

7.1.1.1 PALMRIDGE TEMPORARY ALLOCATED TAXI RANK (Origin), HENNIE ALBERTS (Meyersdal) (Destination) -GPEMM(KAPTA)1335(1001P21355GH00138839)FROM PALMRIDGE EXTENSION 1, 2,3,4,5,6,7,8. AND TAXI RANK

16

INTO UMQANDANE STREET, NAMHLANJE STREET, UMBULUZI STREET, CELTIS STREET, COBRETOM STREET, PALMRIDGE ROAD, TURN LEFT INTO M7. JOIN KLIPRIVIER ROAD, TURN RIGHT INTO ANDRIES ROAD, TURN LEFT INTO DEVAAL STREET, JOIN MATHILDA STREET, PROCEED TO HENNIE ALBERTS STREET, CONTINUE TO MEYERSDAL TEMPORARY ALLOCATED TAXI RANK DROP OFF AND LOAD AND RETURN BACK SAME ROUTE.

- 7.1.1.1 NATALSPRUIT HOSPITAL TAXI RANK IN KATLEHONG (Origin), SUNWARD PARK PICK' PAY TEMPORARY ALLOCATED TAXI RANK (Destination) - GPEMM(KAPTA)1309(1001L510022U00139166)FROM NATALSPRUIT HOSPITAL TAXI RANK LOAD, TURN LEFT INTO HOSPITAL STREET, TURN LEFT INTO KGOTSO STREET, PROCEED STRAIGHT INTO MASAKHANE STREET DROP OFF AND LOAD, PROCEED STRAIGHT AND JOIN BLACK REEF ROAD DROP OFF AND LOAD, TURN LEFT INTO NEDERVEEN ROAD DROP OFF AND LOAD, PROCEED STRAIGHT INTO VAN DYK ROAD, DROP OFF AND LOAD, TURN LEFT INTO HEIDELBURG ROAD, TURN RIGHT INTO KINGFISHER ROAD, TURN RIGHT INTO SUNWARD PARK PICK N' PAY DROP OFF AND LOAD AND RETRUN BACK SAME ROUTE TO NATALSPRUIT HOSPITAL TAXI RANK.
- 7.1.1.2 DONDONALD TAXI RANK (Origin), Wadeville North (Osborn Road) (Destination) -GPEMM(KAPTA)1308A1(1000HU1000B200139158)FROM GERMISTON JOURBET STREET TEMPORALY ALLOCATED TAXI RANK LOAD, TURN RIGHT INTO PARK ROAD, TURN LEFT INTO VICTORIA ROAD AND PROCEED TO ELSBURG ROAD, TURN LEFT INTO VOORTREKKER ROAD, TURN LEFT INTO BRUG STREET, TURN RIGHT INTO GERMISTON HEIDELBERG ROAD, TURN RIGHT INTO GRACELAND VILLAGE AND WADEVILLE INDUSTRIAL SITE INT A TEMPORALY ALLOCATED RANK
- 7.1.1.2 Natalspruit hospital (Kgotso Street) (Origin), Piet Retief (Piet Retief) (Destination) -GPEMM(KAPTA)1324A1(1000AH8201I410139170)FROM NATALSPRUIT TAXI RANK INTO KGOTSO STREET JOIN BLACK REEF ROAD, TURN RIGHT INTO DEKEMA ROAD, TURN LEFT INTO OSBORN ROAD, TURN RIGHT INTO SOUTH RAND FREEWAY N17 EAST PROCEED STRAIGHT TO LEANDRA, KINROSS, TRICHARD, BETHAL, ERMELO, TURN RIGHT INTO R65 TO AMSTERDAM DROP AND LOAD, TURN RIGHT INTO R33 TURN LEFT INTO N2 TO PIET RETIEF DROP AND LOAD, AND RETURN SAME ROUTE TO KATHLEHONG HOSPITAL TAXI RANK.
- 7.1.1.2 MPHIKE STREET TEMPORARY TAXI RANK (KATLEHONG) (Origin), GERMISTON STATION MAIN TAXI RANK (Destination) - GPEMM(KAPTA)1301.A4(1352C11001N300139601)FROM MPHIKE TEMPORARY ALLOCATED TAXI RANK LOAD,TURN LEFT INTO SONTONGA STREET LOAD,TURN RIGHT INTO MASAKHANE STREET,DROP OFF AND LOAD,PROCEED STRAIGHT INTO BLACK REEF ROAD,PROCEED STRAIGHT INTO WITS RIFLES DRIVE DROP OFF AND LOAD,PROCEED STRAIGHT INTO RUSSEL ROAD DROP OFF AND LOAD,PROCEED STRAIGHT INTO LAKE ROAD DROP OFF AND LOAD DROP OFF AND LOAD,PROCEED STRAIGHT INTO JOUBERT STREET DROP OFF AND LOAD,TURN LEFT INTO MEYER STREET DROP OFF AND LOAD,TURN RIGHT INTO PARK STREET DROP OFF AND LOAD,TURN RIGHT INTO RAILWAY STREET DROP OFF AND LOAD,TURN LEFT INTO PLANTATION ROAD DROP OFF INTO GERMISTON STATION TAXI RANK DROP OFF AND LOAD.

RETURN ROUTE: FROM THE TAXI RANK TURN RIGHT INTO PLANTATION ROAD, TURN RIGHT INTO RAND ROAD, TURN LEFT INTO PARK ROAD, TURN LEFT INTO VICTORIA STREET, TURN RIGHT INTO GEORGE STREET, TURN LEFT INTO JOUBERT STREET AND RETURN BACK SAME ROUTE TO NATALSPRUIT HOSPITAL TAXI RANK.

ALTERNATIVE RETURN ROUTE: FROM THE TAXI RANK TURN RIGHT INTO PLANTATION ROAD, TURN LEFT INTO RAILWAY STREET, TURN RIGHT INTO OOSTHUIZEN STREET OR LINTON JONES STREET, PROCEED STRAIGHT AND JOIN POWER STREET, TURN LEFT INTO JOUBERT STREET AND RETURN BACK SAME ROUTE TO NATALSPRUIT HOSPITAL TAXI RANK.

- 7.1.1.2 KATLEHONG KAPTA TAXI RANK (Origin), NGUZA (Vosloorus) (Stopping Point 1), NGUZA (Vosloorus) (Destination) -GPEMM(KAPTA)1328A2(10010F1351CF00137297)FROM ENOCH SONTONGA TAXI RANK LOAD, TURN LEFT INTO SONTONGA ROAD, TURN LEFT INTO M7, TURN LEFT INTO KAUNDA ROAD, PROCEED STRAIGHT INTO MERCURY STREET, TURN RIGHT INTO MAHOADISA STREET DROP OFF AND LOAD, PROCEED TO NGANU ROAD DROP OFF AND LOAD, TURN LEFT INTO MAGODISA STREET, PROCEED TO NGUZA STREET TEMP0RARY ALLOCATED TAXI RANK DROP OFF AND LOAD AND RETURN BACK SAME ROUTE TO KATHLEHONG HOSPITAL T AXI RANK.
- 7.1.1.2 KATLEHONG KAPTA TAXI RANK (Origin), R543 (Piet Retief) (Destination) -GPEMM(KAPTA)1324(10010F1001N300137283)FROM NATALSPRUIT TAXI RANK INTO KGOTSO STREET JOIN BLACK REEF ROAD, TURN RIGHT INTO DEKEMA ROAD, TURN LEFT INTO OSBORN ROAD, TURN RIGHT INTO SOUTH RAND FREEWAY N17 EAST PROCEED STRAIGHT TO LEANDRA, KINROSS, TRICHARD, BETHAL, ERMELO, TURN RIGHT INTO N2, SHEEPMOOR, PUANBULT, DRIEFONTEIN, ISWEPE DROP AND LOAD, TO PIET RETIEF DROP AND LOAD, TURN LEFT INTO R543 TO MAHAMBA BOARDER INTO A TEMPORALY ALLOCATED RANK AND RETURN THE SAME ROUE COME BACK SAME ROUTE.
- 7.1.1.2 GERMISTON STATION MAIN TAXI RANK (Origin), Palmridge (Germiston) (Destination) -GPEMM(KAPTA)1318(1001N31205AW00137326)FROM GERMISTON STATION TAXI RANK, INTO PLANTATION 17

STREET TURN RIGHT INTO RAND ROAD TURN LEFT INTO PARK ROAD JOIN JACK STREET, PROCEED STRAIGHT INTO KAHAN ROAD INTO M2 FREEWAY, TURN LEFT INTO N3 SOUTH JOIN N12 WEST, TURN LEFT INTO R26 TO VEREENIGING.TURN LEFT INTO M7 ROAD.PROVINCIAL ROAD, TURN RIGHT INTO OLD RIETFONTEIN ROAD TURN RIGHT INTO PALMRIDGE ROAD TURN LEFT INTO CELTIS ROAD,TURN RIGHT INTO MQANDANE STREET AND TURN LEFT INTO A TEMPORALY ALLOCATED TAXI RANK AT EMAGANDAGANDENI.RETURN SAME ROUTE WITH PICK UP AND DROP OFFS BACK TO GERMISTON STATION TAXI RANK.

- 7.1.1.2 Katlehong & Tokoza (Germiston) (Origin), ALBERTON DU PLESSIS TAXI RANK (Destination) -GPEMM(KAPTA)1306(1205B010010Q00137288)FROM CORNER VERNUS AND MERCURY STREET TEMPORARY ALLOCATED TAXI RANK(KATLEHONG SOUTH) LOAD,TURN LEFT INTO MERCURY STREET,PROCEED STRAIGHT INTO BRICKFIELD STREET DROP OFF AND LOAD,PROCEED STRAIGHT INTO LEONDALE ROAD,TURN LEFT INTO N3 NORTH,OFF RAMP INTO GRAY AVENUE,TURN LEFT INTO KRITZINGER ROAD,TURN LEFT INTO PIETER UYS STREET,TURN RIGHT INTO DU PLESSIS STREET,INTO ALBERTON DU PLESSIS TAXI RANK DROP OFF AND LOAD AND RETURN BACK SAME ROUTE TO CORNER VERNUS AND MERCURY STREET TEMPORARY ALLOCATED TAXI RANK(KATLEHONG SOUTH)
- 7.1.1.2 GERMISTON STATION MAIN TAXI RANK (Origin), TSAKA TAXI RANK (Destination) -GPEMM(KAPTA)1321(1001N31001MP00137429)FROM GERMISTON TAXI RANK INTO PLANTATION ROAD, TURN RIGHT INTO RAND STREET, TURN LEFT INTO PARK ROAD JOIN JACK STREET, TURN RIGHT INTO MEYER STREET JOIN JOHAN RISSIK ROAD, TURN LEFT INTO SHAMROCK ROAD, TURN RIGHT INTO CHURCHILL ROAD JOIN MAIN ROAD, TURN RIGHT INTO GERMISTON ROAD, TURN RIGHT INTO HERMAN STREET R24 INDUSTRIAL AREA IN MEADOWDALE DROP AND LOAD, TURN LEFT INTO SHELTON AVENUE JOIN HARRIS ROAD, TURN RIGHT INTO VENDA ROAD, DROP OFF ALONG THE ROAD IN SEBENZA INDUSTRIES, TURN LEFT BUWBES STREET, TURN LEFT INTO TERRACE ROAD AND RIGHT INTO TSAKA TAXI RANK AND RETURN SAME ROUTE.
- 7.1.1.2 KATLEHONG KAPTA TAXI RANK (Origin), Nqutu Taxi Rank (Destination) -GPEMM(KAPTA)1325(10010F2001A010137432)FROM KATLEHONG HOSPITAL TAXI RANK LOAD, INTO KGOTSO STREET JOIN BLACK REEF ROAD, TURN LEFT INTO HEIDELBERG ROAD PICK UP POINTS AT MORENA BRIDGE RETURN WITH SAME ROAD (HEIDELBERG ROAD) ONTO N3 SOUTH FREEWAY ROAD, TURN LEFT INTO R23 BALFOUR ROAD, GREYLINGSTAD, STANDERTON, VOLKSRUST, TURN RIGHT INTO N11, TURN LEFT R34 UTRECHT ROAD PROCEED TO BLOOD RIVER, THROUGH NTABEBOMVU DROP AT KWA-GRACE PROCEED TO NQUTU TAXI RANK RETURN LOADING.
- 7.1.1.2 KGOTSO TEMPORARY ALLOCATED TAXI RANK (KATLEHONG) (Origin), GERMISTON STATION MAIN TAXI RANK (Destination) GPEMM(KAPTA)1301A3(1351SE1001N300137441)FROM KGOTSO TEMPORARY ALLOCATED TAXI RANK LOAD,PROCEED STRAIGHT INTO MASAKHANE STREET DROP OFF AND LOAD,PROCEED STRAIGHT INTO BLACK REEF ROAD,PROCEED STRAIGHT INTO WITS RIFLES DRIVE DROP OFF AND LOAD,PROCEED STRAGHT INTO RUSSEL ROAD DROP OFF AND LOAD,PROCEED STRAIGHT INTO JOUBERT STREET DROP OFF AND LOAD,TURN LEFT INTO MEYER STREET DROP OFF AND LOAD,TURN RIGHT INTO PARK STREET DROP OFF AND LOAD,TURN RIGHT INTO RAILWAY STREET DROP OFF AND LOAD,TURN LEFT INTO PLANTATION ROAD DROP OFF INTO GERMISTON STATION TAXI RANK DROP OFF AND LOAD.

RETURN ROUTE: FROM THE TAXI RANK TURN RIGHT INTO PLANTATION ROAD, TURN RIGHT INTO RAND ROAD, TURN LEFT INTO PARK ROAD, TURN LEFT INTO VICTORIA STREET, TURN RIGHT INTO GEORGE STREET, TURN LEFT INTO JOUBERT STREET AND RETURN BACK SAME ROUTE TO NATALSPRUIT HOSPITAL TAXI RANK.

ALTERNATIVE RETURN ROUTE: FROM THE TAXI RANK TURN RIGHT INTO PLANTATION ROAD, TURN LEFT INTO RAILWAY STREET, TURN RIGHT INTO OOSTHUIZEN STREET OR LINTON JONES STREET, PROCEED STRAIGHT AND JOIN POWER STREET, TURN LEFT INTO JOUBERT STREET AND RETURN BACK SAME ROUTE TO NATALSPRUIT HOSPITAL TAXI RANK.

7.1.1.3 KGOTSO TEMPORARY ALLOCATED TAXI RANK (KATLEHONG) (Origin), GERMISTON STATION MAIN TAXI RANK (Destination) - GPEMM(KAPTA)1301A2(1352C11001N300137447)FROM KWESINI TEMPORARY ALLOCATED TAXI RANK LOAD,PROCEED STRAIGHT INTO MASAKHANE STREET DROP OFF AND LOAD,PROCEED STRAIGHT INTO BLACK REEF ROAD,PROCEED STRAIGHT INTO WITS RIFLES DRIVE DROP OFF AND LOAD,PROCEED STRAIGHT INTO RUSSEL ROAD DROP OFF AND LOAD,PROCEED STRAIGHT INTO JOUBERT STREET DROP OFF AND LOAD,TURN LEFT INTO MEYER STREET DROP OFF AND LOAD,TURN RIGHT INTO PARK STREET DROP OFF AND LOAD,TURN RIGHT INTO RAILWAY STREET DROP OFF AND LOAD,TURN LEFT INTO PLANTATION ROAD DROP OFF INTO GERMISTON STATION TAXI RANK DROP OFF AND LOAD.

RETURN ROUTE: FROM THE TAXI RANK TURN RIGHT INTO PLANTATION ROAD, TURN RIGHT INTO RAND ROAD, TURN LEFT INTO PARK ROAD, TURN LEFT INTO VICTORIA STREET, TURN RIGHT INTO GEORGE STREET, TURN LEFT INTO JOUBERT STREET AND RETURN BACK SAME ROUTE TO NATALSPRUIT HOSPITAL TAXI RANK.

ALTERNATIVE RETURN ROUTE: FROM THE TAXI RANK TURN RIGHT INTO PLANTATION ROAD, TURN LEFT INTO RAILWAY STREET, TURN RIGHT INTO OOSTHUIZEN STREET OR LINTON JONES STREET, PROCEED STRAIGHT AND JOIN POWER STREET, TURN LEFT INTO JOUBERT STREET AND RETURN BACK SAME ROUTE TO NATALSPRUIT HOSPITAL TAXI RANK.

- 7.1.1.3 Katlehong & Tokoza (Germiston) (Origin), KATLEHONG KAPTA TAXI RANK (Destination) -GPEMM(KAPTA)1333(1205B010010F00137453)FROM MAGAGULA HEIGHTS TAXI RANK INTO S. RINGANE STREET, TURN LEFT INTO M7(K146), TURN RIGHT INTO PALMRIDGE AVENUE THROUGH KWANELE TOWNSHIP, TURN LEFT INTO VENUS STREET, TURN RIGHT INTO KGOTSO STREET DROP/LOAD, TURN LEFT INTO NATALSPRUIT TAXI RANK DROP OFF AND LOAD AND RETURN BACK SAME ROUTE.
- 7.1.1.3 MOLELEKI EXTENTION 2 TEMPORARY ALLOCATED TAXI RANK (Origin), GERMISTON STATION MAIN TAXI RANK (Destination) - GPEMM(KAPTA)1303(1359QL1001N300137458)FROM MOLELEKI EXTENSION 2 TAXI RANK LOAD,TURN LEFT INTO KGOTSO STREET,TURN LEFT INTO MERCURY AND VERNUS STREET DROP OFF AND LOAD,PROCEED STRAIGHT INTO BIERMAN STREET,PROCEED STRAIGHT AND JOIN BRICKFIELD STREET DROP OFF AND LOAD ,PROCEED STRAIGHT AND JOIN LEONDALE ROAD DROP OFF AND LOAD,PROCEED STRAIGHT AND JOIN OSBORN ROAD,PROCEED STRAIGHT ANDN JOIN WERBER ROAD DROP OFF AND LOAD, PROCEED STRAIGHT IN TO PRESIDENT STREET DROP OFF AND LOAD,TURN RIGHT INTO JACK STREET DROP OFF AND LOAD,PROCEED STRAIGHT AND JOIN PARK ROAD DROP OFF AND LOAD, TURN RIGHT INTO RAILWAY STREET,TURN LEFT INTO GERMISTON STATION TAXI RANK DROP OFF AND LOAD.

RETURN ROUTE: FROM THE TAXI RANK TURN RIGHT INTO PLANTATION ROAD, TURN LEFT INTO RAILWAY STREET, TURN RIGHT INTO LINTON JONES, TURN LEFT INTO WERBER STREET, TURN RIGHT INTO OSBORN STREET, PROCEED STRAIGHT AND JOIN LEONDALE ROAD, PROCEED STRAIGHT AND JOIN BRICKFIELD STREET, STREET, TURN RIGHT INTO VERNUS STREET, TURN LEFT INTO MAMPAI STREET INTO MOLELEKI EXTENSION 2 TEMPORARY ALLOCATED TAXI RANK.

7.1.1.3 MOLELEKI EXTENTION 2 TEMPORARY ALLOCATED TAXI RANK (Origin), GERMISTON STATION MAIN TAXI RANK (Destination) - GPEMM(KAPTA)1304(1359QL1001N300137461)FROM MOLELEKI EXTENTION 2 TAXI RANK LOAD, TURN LEFT INTO KGOTSO STREET, TURN LEFT INTO MERCURY AND VERNUS STREET DROP OFF AND LOAD, PROCEED STRAIGHT INTO BIERMAN STREET, PROCEED STRAIGHT AND JOIN BRICKFIELD STREET DROP OFF AND LOAD, PROCEED STRAIGHT AND JOIN LEONDALE ROAD DROP OFF AND LOAD, TURN LEFT INTO HEIDELBURG ROAD, TURN LEFT INTO NEDERVEEN ROAD, TURN RIGHT IN TO BLACK REEF ROAD DROP OFF LOAD, TURN RIGHT INTO DEKEMA ROAD DROP OFF AND LOAD, TURN LEFT INTO SHEFFIELD STREET DROP OFF AND LOAD, TURN LEFT INTO GUTHRIE STREET, TURN RIGHT INTO DRUG STREET DROP OFF AND LOAD, TURN LEFT INTO VOORTREKKER STREET, TURN RIGHT INTO DRUG STREET DROP OFF AND LOAD, TURN LEFT INTO VOORTREKKER STREET, TURN RIGHT INTO COLINWADE STREET DROP OFF AND LOAD ALONG THE ROUTE, TURN LEFT INTO LINTON JONES ROAD DROP OFF AND LOAD, TURN LEFT INTO RAILWAY STREET INTO GERMISTON STATION TAXI RANK DROP OFF AND LOAD.

RETURN ROUTE: FROM THE TAXI RANK, TURN LEFT INTO RAILWAY STREET, TURN RIGHT INTO LINTON JONES, TURN RIGHT INTO COLLINWADE STREET, AND RETURN BACK SAME ROUTE TO MOLELEKI EXTENSION 2 TEMPORARY ALLOCATED TAXI RANK.

7.1.1.3 KATLEHONG KAPTA TAXI RANK (Origin), EDENVALE EASTLEIGH COMMUTERS TAXI RANK (Destination) -GPEMM(KAPTA)1314(10010F1001MD00137463)FROM NATALSPRUIT HOSPITAL TAXI RANK LOAD, TURN LEFT INTO HOSPITAL STREET,TURN LEFT INTO KGOTSO STREET,PROCEED STRAIGHT INTO MASAKHANE STREET,PROCEED STRAIGHT INTO BLACK REEF ROAD,TURN LEFT INTO OLD HEIDELBURG ROAD,TURN RIGHT INTO N3 NORTH,PROCEED STRAIGHT AND OFF RAMP INTO VAN BUREN STREET,PROCEED STRAIGHT AND TURN LEFT INTO NORTH REEF ROAD DROP OFF AND LOAD,PROCEED STRAIGHT AND TURN LEFT INTO A.G.DE WITT STREET,PROCEED STRAIGHT INTO VAN RIEBEECK STREET DRO P OFF AND LOAD,TURN RIGHT INTO 9TH STREET,TURN RIGHT INTO ANDRIES POT GIETER STREET DROP OFF AND LOAD,PROCEED STRAIGHT AND TURN LEFT INTO EDENVALE ROAD,INTO EDENVALE EATLEIGH COMMUTERS TAXI RANK DROP OFF AND LOAD.

RETURN ROUTE:FROM TAXI RANK,TURN LEFT INTO MAIN ROAD,TURN RIGHT INTO HORWOOD STREET,TURN LEFT INTO 9TH STREET,TURN RIGHT INTO R24,PROCEED STRAIGHT INTO N3,OFF RAMP INTO OLD HEIDELBURG ROAD,TURN RIGHT INTO BLACK REEF ROAD,PROCEED STRAIGHT AND JOIN MASAKHANE STREET,PROCEED STRAIGHT INTO KGOTSO STREET,INTO NATALSPRUIT HOSPITAL TAXI RANK.

7.1.1.3 Sunriseview (Germiston) (Origin), JOHANNESBURG METRO MALL TAXI RANK (Destination) -GPEMM(KAPTA)1313A2(1205CM1001RX10137471)FROM MOLELEKI EXTENSION 2 TEMPORARY ALLOCATED TAXI RANK(KATLEHONG SOUTH)LOAD, TURN LEFT INTO KGOTSO STREET,TURN LEFT INTO MERCURY STREET,DROP OFF AND LOAD AT CORNER VERNUS STREET, PROCEED STRAIGHT AND JOIN BRICKFIELD STREET,PROCEED STRAIGHT INTO LEONDALE ROAD,PROCEED STRAIGHT INTO M2 EAST,OFF RAMP INTO RISSIK STREET DROP OFF,TURN LEFT INTO JEPPE STREET,PROCEED STRAIGHT INTO SAUER STREET DROP OFF,TURN LEFT INTO PIM STREET,INTO BREE TAXI RANK DROP OFF AND LOAD.

RETURN ROUTE:FROM BREE TAXI RANK,PROCEED STRAIGHT INTO PIM STREET,TURN LEFT INTO WEST STREET,TURN LEFT INTO BREE STREET,PROCEED STRAIGHT AND TURN LEFT INTO END ,TURN RIGHT INTO ROCKEY STREET,TURN RIGHT INTO SIVE WRIGHT STREET,PROCEED STRAIGHT INTO M2 EAST AND RETURN BACK SAME ROUTE TO SONTONGA MALL TAXI RANK. (Once operated)

- 7.1.1.3 GERMISTON STATION MAIN TAXI RANK (Origin), Spruitview (Germiston) (Destination) -GPEMM(KAPTA)1305(1001N31205C300137292)FROM GERMISTON PARK RANK LOAD AND PROCEED TO JACK STREET, KAHAN ROAD INTO M2, TURN LEFT INTO N3 SOUTH, TURN LEFT INTO LEONDALE ROAD TO PHUMULA DROP AND LOAD AT A TEMPORALY ALLOCATED RANK AND COME BACK WITH SAME ROAD TO SPRUITVIEW JOIN BRIECKFIELD ROAD, TURN RIGHT INTO O.P.J.SILUMA STREET, RIGHT INTO O.A.D. MAGAGULA CRESENT, U-TURNAND PROCEED WITH MAGAGULA, TURN LEFT INTO MOAGI STREET INTO SPRUITVIEW RETURN TO SPRUITVIEW SHOPPING CENTRE TAXI RANK DROP AND LOAD AND RETURN BACK SAME ROUTE TO GEMISTON PARK TAXI RANK.
- 7.1.1.3 GERMISTON STATION MAIN TAXI RANK (Origin), Rondebult (Germiston) (Destination) -GPEMM(KAPTA)1310A1(1001N31205CT00137320)FROM GERMISTON STATION TAXI RANK LOAD, TURN LEFT INTO RAILWAY STREET, TURN RIGHT INTO LINTON JONES STREET, TURN LEFT INTO VICTORIA ROAD ,PROCEED STRAIGHT INTO ELSBURG ROAD DROP OFF AND LOAD, TURN LEFT INTO VOORTREKKER ROAD DROP OFF AND LOAD, TURN LEFT INTO DRUG STREET DROP OFF AND LOAD, TURN RIGHT INTO HEIDELBURG ROAD DROP OFF AND LOAD, TURN RIGHT INTO VAN DYK ROAD DROP OFF AND LOAD, TURN LEFT INTO LEONDALE ROAD DROP OFF AND LOAD, OR TURN LEFT INTO HEIDELBURG ROAD DROP OFF AND LOAD ,PROCEED STRAIGHT INTO RONDEBULT, TURN LET INTO HEIDELBURG ROAD DROP OFF AND LOAD ,PROCEED STRAIGHT INTO RONDEBULT, TURN LET INTO GRAPEFRUIT STREET, PROCEED STRAIGHT INTO PHELINDABA STREET, TURN RIGHT INTO HIBISCUS STREET INTO RONDEBULT TEMPORARY ALLOCATED TAXI RANK DROP OFF AND LOAD, AND RETURN BACK SAME ROUTE TO GERMISTON STATION TAXI RANK.
- 7.1.1.3 JOUBERT (Germiston) (Origin), Eastrand Station (Commissioner Street) (Destination) -GPEMM(Kapta)1308(134ZOK1000BU00137305)FROM GERMISTON JOUBERT STREET TEMPORARY ALLOCATED TAXI RANK LOAD, TURN RIGHT INTO PARK ROAD, TURN LEFT INTO VICTORIA STREET AND PROCEED TO ELSBURG ROAD, TURN LEFT INTO VOORTREKKER ROAD, TURN LEFT INTO BRUG STREET PROCEED TO BOKSBURG ROAD, ENTER RAMAPHOSA STREET DROP OFF, TURN LEFT INTO ST. ANTHONY'S STREET, TURN LEFT INTO LEON FERREIRA TO EAST RAND STATION DROP OFF AND LOAD AND RETURN BACK SAME ROUTE TO GERMISTON JOUBERT STREET TEMPORARY ALLOCATED TAXI RANK.
- 7.1.1.3 GERMISTON STATION MAIN TAXI RANK (Origin), THITENG TAXI RANK (Destination) -GPEMM(KAPTA)1323(1001N31001SD00137312)FROM GERMISTON STATION TAXI RANK INTO PLANTATION STREET, TURN RIGHT INTO RAND ROAD, TURN LEFT INTO PARK ROAD JOIN JACK STREET, TURN RIGHT INTO MEYER STREET PROCEED STRAIGHT JOIN JOHAN RISSIK ROAD, TURN LEFT INTO SHAMROCK ROAD, TURN LEFT INTO CHURCHILL STREET JOIN MAIN STREET, TURN RIGHT INTO MAIN STREET JOIN GERMISTON/ EDENVALE STREET, TURN RIGHT INTO HERMAN STREET, TURN LEFT INTO SHALTON STREET, TURN RIGHT INTO SANDVALE JOIN BRABAZON ROAD, TURN LEFT TO ISANDO ROAD INTO ZUURFONTEIN ROAD PROCEED STRAIHGT TO TEMBISA SANGWENI TAXI AND RETURN.
- 7.1.1.4 GERMISTON STATION MAIN TAXI RANK (Origin), Rondebult (Germiston) (Destination) -GPEMM(KAPTA)1310(1001N31205CT00137316)FROM GERMISTON STATION TAXI RANK LOAD, TURN LEFT INTO RAILWAY STREET, TURN RIGHT IMNO LINTON JONES STREET, TURN LEFT INTO VICTORIA ROAD, PROCEED STRAIGHT INTO ELSBURG ROAD DROP OFF AND LOAD, TURN LEFT INTO VOORTREKKER ROAD DROP OFF AND LOAD, TURN LEFT INTO DRUG STREET DROP OFF AND LOAD, TURN RIGHT INTO HEIDELBURG ROAD DROP OFF AND LOAD, PROCEED STRAIGHT INTO VEGIELAND DROP OFF AND LOAD, TURN RIGHT INTO SOUTH BOUNDARY, TURN LEFT INTO KAOKAO STREET, PROCEED STRAIGHT AND CROSS A LEVEL CROSSING INTO RONDEBULT TEMPORARY ALLOCATED TAXI RANK DROP OFF AND LOAD AND RETURN BACK SAME ROUTE TO GERMISTON STATION TAXI RANK.
- 7.1.1.4 GERMISTON STATION MAIN TAXI RANK (Origin), Palmridge (Germiston) (Destination) -GPEMM(KAPTA)1318A1(1001N31205AW00137421)FROM GERMISTON STATION TAXI RANK, INTO PLANTATION STREET TURN RIGHT INTO RAND ROAD TURN LEFT INTO PARK ROAD JOIN JACK STREET, PROCEED STRAIGHT INTO KAHAN ROAD INTO M2 FREEWAY, TURN LEFT INTO N3 SOUTH JOIN N12 WEST, TURN LEFT INTO R26 TO VEREENIGING.TURN LEFT INTO M7 ROAD, TURN RIGHT INTO SONTONGA ROAD, TURN LEFT INTO CELTIS STREET, PROCEED STRAIGHT AND JOIN NAMHLANJE STREET, INTO SONWABO TEMPORARY

ALLOCATED TAXI RANK.

- 7.1.1.4 KATLEHONG KAPTA TAXI RANK (Origin), MAJOLA TAXI RANK(KWA THEMA) (Destination) -GPEMM(KAPTA)1312A1(1001OF1000OL00137837)FROM NATALSPRUIT HOSPITAL TAXI RANK LOAD, TURN INTO KGOTSO STREET PROCEED STRAIGHT INTO MASAKHANE STREET,,PROCEED STRAIGHT INTO BLACK REEF ROAD,TURN LEFT INTO NEDERVEEN ROAD,TURN LEFT INTO HEIDELBERG ROAD,TURN LEFT INTO VAN DYK ROAD DROP OFF AND LOAD,PROCEED STRAIGHT INTO NORTH BOUNDARY ROAD DROP OFF AND LOAD,PROCEED STRAIGHT INTO BRAKPAN ROAD DROP OFF AND LOAD,PROCEED STRAIGHT AND JOIN SPRINGS ROAD,TURN RIGHT INTO KWA THEMA ROAD,PROCEED STRAIGHT INTO MAJOLA TAXI RANK DROP OFF AND LOAD AND RETURN BACK SAME ROUTE TO NATALSPRUIT HOSPITAL TAXI RANK.
- 7.1.1.4 NATALSPRUIT HOSPITAL TAXI RANK (Origin), GERMISTON STATION MAIN TAXI RANK (Destination) -GPEMM(KAPTA)1302A(1002451001N300147804) FROM NATALSPRUIT HOSPITAL TAXI RANK LOAD, TURN LEFT INTO HOSPITAL STREET, TURN LEFT INTO KGOTSO STREET DROP OFF AND LOAD,PROCEED STRAIGHT INTO MASAKHANE STREET DROP OFF AND LOAD,PROCEED STRAIGHT INTO BLACK REEF ROAD,TURN RIGHT INTO JUNCTION HILL INTO DEKEMA ROAD DROP OFF AND LOAD,TURN LEFT INTO OSBORN ROAD, DROP OFF AND LOAD,PROCEED STRAIGHT INTO WERBER ROAD,PROCEED STRAIGHT IN TO PRESIDENT STREET DROP OFF AND LOAD,TURN RIGHT INTO JACK STREET DROP OFF AND LOAD,PROCEED STRAIGHT AND JOIN PARK ROAD DROP OFF AND LOAD, TURN RIGHT INTO RAILWAY STREET,TURN LEFT INTO GERMISTON STATION TAXI RANK DROP OFF AND LOAD. RETURN ROUTE: FROM THE TAXI RANK TURN RIGHT INTO PLANTATION ROAD, TURN LEFT INTO RAILWAY STREET,TURN RIGHT INTO LINTON JONES,TURN LEFT INTO WERBER STREET AND RETURN BACK SAME ROUTE TO KATLEHONG HOSPITAL TAXI RANK.
- 7.1.1.4 NATALSPRUIT HOSPITAL TAXI RANK IN KATLEHONG (Origin), DUDUZA BLUEGUM VIEW TEMPORARY ALLOCATED TAXI RANK (Destination) - GPEMM(KAPTA)1317(10010F10010800137829)FROM NATALSPRUIT HOSPITAL TAXI RANK LOAD, TURN LEFT INTO HOSPITAL ROAD, AND TURN RIGHT INTO SONTONGA ROAD, TURN LEFT INTO THUTONG STREET,TURN LEFT INTO BIERMAN ROAD, PROCEED STRAIGHT AND JOIN SEFOLO STREET, AND PROCEED STRAIGHT AND RIGHT INTO MOKGAKO STREET, TURN LEFT INTO M.C. BOTHA STREET DROP OFF AND LOAD AT LESEDI SHOPPING CENTRE AND TURN RIGHT INTO BARRY MARAIS ROAD, TURN RIGHT INTO GOLD SPOT TEMPORARY ALLOCATED TAXI RANK DROP OFF AND LOAD,TURN LEFT INTO BARRY MARAIS ROAD, TURN RIGHT INTO R103 PROCEED STRAIGHT AND TURN RIGHT INTO DIANA ROAD, PROCEED AND TURN RIGHT INTO R550 ALBERTON ROAD,TURN LEFT INTO SONNERSTRAAL STREET,INTO DUDUZA BLUE GUM VIEW TEMPORARY ALLOCATED TAXI RANK DROP OFF AND LOAD AND RETURN BACK SAME ROUTE TO NATALSPRUIT HOSPITAL TAXI RANK.
- 7.1.1.4 KATLEHONG KAPTA TAXI RANK (Origin), SPRINGS MAIN TAXI RANK (Destination) -GPEMM(KAPTA)1312(10010F10010G00137832)FROM NATALSPRUIT HOSPITAL TAXI RANK LOAD, TURN INTO KGOTSO STREET PROCEED STRAIGHT INTO MASAKHANE STREET, PROCEED STRAIGHT INTO BLACK REEF ROAD,TURN LEFT INTO NEDERVEEN ROAD,TURN LEFT INTO HEIDELBERG ROAD,TURN LEFT INTO VAN DYK ROAD DROP OFF AND LOAD,PROCEED STRAIGHT INTO NORTH BOUNDARY ROAD DROP OFF AND LOAD,PROCEED STRAIGHT INTO BRAKPAN ROAD DROP OFF AND LOAD,PROCEED STRAIGHT INTO CARNIVAL CITY TAXI RANK DROP OFF AND LOAD,PROCEED STRAIGHT AND JOIN SPRINGS ROAD,TURN LEFT INTO INDUSTRIA STREET,TURN RIGHT INTO SOUTH MAIN REEF ROAD,TURN LEFT INTO 1ST STREET,INTO SPRINGS MAIN TAXI RANK DROP OFF AND LOAD AND RETURN BACK SAME ROUTE TO NATALSPRUIT HOSPITAL TAXI RANK.
- 7.1.1.4 NATALSPRUIT HOSPITAL TAXI RANK IN KATLEHONG (Origin), MAIN REEF (Primrose) (Destination) -GPEMM(KAPTA)1311(10010F136FX700137842)FROM NATALSPRUIT HOSPITAL TAXI RANK LOAD, TURN LEFT INTO KGOTSO STREET, PROCEED STRAIGHT INTO MASAKHANE STREET PROCEED STRAIGHT INTO BLACK REEF ROAD,PROCEED STRAIGHT INTO WITS RIFLES DRIVE,PROCEED STRAIGHT INTO RUSSEL ROAD,TURN LEFT INTO RAND AIRPORT ROAD DROP OFF AND LOAD,TURN RIGHT INTO POWER STREET DROP OFF AND LOAD,TURN LEFT INTO LAKE ROAD DROP OFF AND LOAD,PROCEED STRAIGHT INTO REFINERY ROAD,TURN LEFT INTO BARLOW STREET,DROP OFF AND LOAD,PROCEED STRAIGHT INTO NASMITH AVENUE DROP OFF AND LOAD,PROCEED STRAIGHT INTO JUPITER STREET, TURN RIGHT INTO NASMITH AVENUE DROP OFF AND LOAD,PROCEED STRAIGHT INTO JUPITER STREET, TURN RIGHT INTO LOWER GERMISTON ROAD DROP OFF AND LOAD,TURN LEFT INTO MAIN REEF ROAD DROP OFF AND LOAD,TURN RIGHT INTO CLEVELAND ROAD DRO OFF ADN LOAD,TURN RIGHT INTO JULES STREET,PROCEED STRAIGHT INTO GELDENHUIS ROAD,PROCEED STRAIGHT INTO CYDONIA ROAD DROP OFF AND LOAD,RETURN BACK SAME ROUTE UNTIL MAIN REEF ROAD TEMPORARY ALLOCATED TAXI RANK DROP OFF AND LOAD AND RETURN BACK SAME ROUTE TO NATALSPSRUIT HOSPITAL TAXI RANK.
- 7.1.1.4 NATALSPRUIT HOSPITAL TAXI RANK IN KATLEHONG (Origin), ZONE 4 KATLEHONG GARDENS (Destination) -GPEMM(KAPTA)1328A5(10010F134ZYQ00137848)FROM NATALSPRUIT HOSPITAL TAXI RANK LOAD TURN LEFT INTO HOSPITAL STREET, TURN RIGHT INTO MPHIKE STREET THROUGH THE FOLLOWING SECTIONS;

HLAHATSI, PHAKE, TSOLO, AROUND KATLEHONG HIGH SCHOOL CIRCLE, DROP AND LOAD, HLONGWANE, MOSELIKI,NDLANZI, MOKOENA. MONISI, RAMOKONOPI WEST, POLICE STATION DROP LOAD, DIKOLE, SILUMAVIEW AND KATLEHONG GARDENS INTO A TEMPORALY ALLOCATED RANK AND RETURN THE SAME ROUTE.

- 7.1.1.4 NATALSPRUIT HOSPITAL TAXI RANK IN KATLEHONG (Origin), ELANDSFONTEIN STATION TAXI RANK (Destination) - GPEMM(KAPTA)1316(10010F1000IP00137856)FROM NATALSPRUIT HOSPITAL TAXI RANK LOAD, IO KGOTSO STREET, BLACK REEF ROAD, PROCEED THROUGH DINWIDDLE INTO WITS RIFLES DRIVE INTO RUSSEL ROAD INTO LAKE ROAD, PROCEED INTO JOUBERT STREET, TURN LEFT AT PRESIDENT STREET, TURN LEFT INTO JOHAN RISSIK ROAD DROP AND LOAD, JOIN MAY DEE STREET, JOIN SHAMROCK TURN RIGHT INTO PRETORIA ROAD JOIN KRAFT STREET AND TURN LEFRT INTO ELANDSFONTEIN TAXI RANK DROP AND LOAD RETURN THE SAME ROUTE.
- 7.1.1.4 KATLEHONG KAPTA TAXI RANK (Origin), EAST RAND STATION TAXI RANK (Destination) -GPEMM(KAPTA)1319(1001OF10010100137858)FROM NATALSPRUIT HOSPITAL TAXI RANK LOAD, JOIN KGOTSO STREET, JOIN MASAKHANE STREET, PROCEED WITH BLACK REEF ROAD, TURN RIGHT INTO DEKEMA ROAD, JOIN SAREL HATTING DROP AND LOAD, TURN LEFT INTO HIEDELBERG ROAD, TURN LEFT INTO BOKSBURG ROAD, TURN RIGHT INRO BUTCH JANTJIES STREET DROP AND LOAD, TURN LEFT INTO ELSBURG STREET, TURN LEFT INTO LEON FERREIRA STREET AND TURN LEFT INTO EAST RAND TAXI RANK AND RETURN THE SAME ROUTE.
- 7.1.1.5 NATALSPRUIT HOSPITAL TAXI RANK IN KATLEHONG (Origin), PALMRIDGE TEMPORARY ALLOCATED TAXI RANK (Destination) - GPEMM(KAPTA)1328A4(1001OF10009X00137862)FROM NATALSPRUIT HOSPITAL TAXI RANK LOAD, TURN LEFT INTO HOSPITAL STREET, TURN RIGHT INTO KGOTSO STREET DROP AND LOAD THROUGH THE FOLLOWING SECTIONS THWALA, NCALA, MAVIMBELA, RADEBE, MNGADI AND BUYAFUTHI HOSTEL, TURN LEFT INTO VENUS STREET, TURN RIGHT INTO MASAKHANE ROAD, JOIN PALMRIDGE ROAD, TURN RIGHT INTO CELTIS STREET AND TURN RIGHT INTO PALMRIDGE TAXI RANK DROP AND LOAD AND RETURN THE SAME ROUTE.
- 7.1.1.5 NATALSPRUIT HOSPITAL TAXI RANK IN KATLEHONG (Origin), GERMISTON STATION MAIN TAXI RANK (Destination) - GPEMM(KAPTA)1301(1001OF1001N300137880)FROM NATALSPRUIT HOSPITAL TAXI RANK LOAD, TURN LEFT INTO HOSPITAL STREET,TURN LEFT INTO KGOTSO STREET DROP OFF AND LOAD,PROCEED STRAIGHT INTO MASAKHANE STREET DROP OFF AND LOAD,PROCEED STRAIGHT INTO BLACK REEF ROAD, PROCEED STRAIGHT INTO WITS RIFLES DRIVE DROP OFF AND LOAD,PROCEED STRAIGHT INTO RUSSEL ROAD DROP OFF AND LOAD,PROCEED STRAIGHT INTO RUSSEL STRAIGHT INTO JOUBERT STREET DROP OFF AND LOAD,TURN LEFT INTO MEYER STREET DROP OFF AND LOAD,TURN RIGHT INTO JACK STREET DROP OFF AND LOAD,TURN RIGHT INTO RAILWAY STREET DROP OFF AND LOAD,TURN LEFT INTO PLANTATION ROAD DROP OFF INTO GERMISTON STATION TAXI RANK DROP OFF AND LOAD.

RETURN ROUTE: FROM THE TAXI RANK TURN RIGHT INTO PLANTATION ROAD, TURN RIGHT INTO RAND ROAD, TURN LEFT INTO PARK ROAD, TURN LEFT INTO VICTORIA STREET, TURN RIGHT INTO GEORGE STREET, TURN LEFT INTO JOUBERT STREET AND RETURN BACK SAME ROUTE TO NATALSPRUIT HOSPITAL TAXI RANK.

ALTERNATIVE RETURN ROUTE: FROM THE TAXI RANK TURN RIGHT INTO PLANTATION ROAD, TURN LEFT INTO RAILWAY STREET, TURN RIGHT INTO OOSTHUIZEN STREET OR LINTON JONES STREET, PROCEED STRAIGHT AND JOIN POWER STREET, TURN LEFT INTO JOUBERT STREET AND RETURN BACK SAME ROUTE TO NATALSPRUIT HOSPITAL TAXI RANK.

- 7.1.1.5 KATLEHONG KAPTA TAXI RANK (Origin), MASAKHANE (Katlehong & Tokoza) (Destination) -GPEMM(KAPTA)1328(10010F1352C100137887)FROM NATALSPRUIT HOSPITAL TAXI RANK LOAD, TURN LEFT INTO HOSPITAL STREET, TURN RIGHT INTO MASAKHANE ROAD DROP AND LOAD THROUGH THE FOLLOWING SECTIONS; THWALA, NGEMA, GOBA, NCALA, MAVIMBELA, ZUMA, RADEBE, SALI AND MNGADI AND PROCEED TO KWESINE TEMPORALY ALLOCATED RANK AND RETURN SAME ROUTE
- 7.1.1.5 NATALSPRUIT HOSPITAL TAXI RANK IN KATLEHONG (Origin), ZONE 7 / SILUMA TEMP. ALLOCATED TAXI RANK (Destination) - GPEMM(KAPTA)1328A6(1001OF134ZRN00137889)FROM NATALSPRUIT HOSPITAL TAXI RANK LOAD, TURN LEFT INTO HOSPITAL STREET, TURN RIGHT INTO SONTONGA ROAD DROP LOAD THROUGH THE FOLLOWING SECTIONS; MOTSAMAI, MOPEDI, PHAKE, PHOKO, PHADIMA, MOSELIKI, MOFOKENG, MOKOENA, MONISE, RAMOKOPI EAST, RAMOKONOPI WEST, DIKOLE, MOLELEKI, AP KHUMALO, SILUMA, KATLEHONG GARDENS, DROP AND LOAD INTO A TEMPORARY ALLOCATED TAXI RANK AND RETURN SAME ROUTE.
- 7.1.1.5 ZONKIZIZWE EXTENTION 2 (SUNRISE) TEMPORARY ALLOCATED TAXI RANK (Origin), GERMISTON STATION MAIN TAXI RANK (Destination) - GPEMM(KAPTA)1304A1(1000B31001N300138073)FROM ZONKIZIZWE EXTENSION 2(SUNRISE) TEMPORARY ALLOCATED TAXI RANK LOAD,PROCEED STRAIGHT INTO KHOTSO STREET,TURN RIGHT INTO MERCURY STREET AND VERNUS STREET DROP OFF AND LOAD,PROCEED STRAIGHT INTO 22

BIERMAN STREET, PROCEED STRAIGHT AND JOIN BRICKFIELD STREET DROP OFF AND LOAD, PROCEED STRAIGHT AND JOIN LEONDALE ROAD DROP OFF AND LOAD, TURN LEFT INTO HEIDELBURG ROAD, TURN LEFT INTO NEDERVEEN ROAD, TURN RIGHT IN TO BLACK REEF ROAD DROP OFF LOAD, TURN RIGHT INTO DEKEMA ROAD DROP OFF AND LOAD, TURN LEFT INTO SHEFFIELD STREET DROP OFF AND LOAD, TURN LEFT INTO GUTHRIE STREET, TURN RIGHT INTO DRUG STREET DROP OFF AND LOAD, TURN LEFT INTO VOORTREKKER STREET, TURN RIGHT INTO ELSBURG ROAD, PROCEED STRAIGHT INTO SIMON BEKKER STREET DROP OFF AND LOAD, TURN LEFT INTO COLINWADE STREET DROP OFF AND LOAD ALONG THE ROUTE, TURN LEFT INTO LINTON JONES ROAD DROP OFF AND LOAD, TURN LEFT INTO TAXI RANK DROP OFF AND LOAD.

RETURN ROUTE: FROM THE TAXI RANK, TURN LEFT INTO RAILWAY STREET, TURN RIGHT INTO LINTON JONES, TURN RIGHT INTO COLLINWADE STREET, AND RETURN BACK SAME ROUTE TO MOLELEKI EXTENSION 2 TEMPORARY ALLOCATED TAXI RANK.

7.1.1.5 ZONKIZIZWE EXTENTION 2 (SUNRISE) TEMPORARY ALLOCATED TAXI RANK (Origin), GERMISTON STATION MAIN TAXI RANK (Destination) - GPEMM*KAPTA)1303A1(1000B31001N300138079)FROM ZONKIZIZWE EXTENSION 2(SUNRISE) TEMPORARY ALLOCATED TAXI RANK LOAD,PROCEED STRAIGHT INTO KHOTSO STREET,TURN LEFT INTO MERCURY STREET AND VERNUS STREET DROP OFF AND LOAD,PROCEED STRAIGHT INTO BIERMAN STREET,PROCEED STRAIGHT AND JOIN BRICKFIELD ROAD,PROCEED STRAIGHT AND JOIN LEONDALE ROAD DROP OFF AND LOAD,PROCEED STRAIGHT AND JOIN OSBORN ROAD DROP OFF AND LOAD,TURN RIGHT INTO OLIVIER ROAD,PROCEED STRAIGHT INTO VOORTREKKER STREET,TURN LEFT INTO ELSBURG ROAD DROP OFF AND LOAD,PROCEED STRAIGHT INTO MEYER STREET DROP OFF AND LOAD,TURN RIGHT INTO JACK STREET DROP OFF AND LOAD,PROCEED STRAIGHT AND JOIN PARK,TURN RIGHT INTO RAILWAY STREET TURN LEFT INTO GERMISTON STATION TAXI RANK DROP OFF AND LOAD.

RETURN ROUTE: FROM THE TAXI RANK TURN RIGHT INTO PLANTATION ROAD, TURN LEFT INTO RAILWAY STREET, TURN RIGHT INTO LINTON JONES, TURN LEFT INTO VICTORIA STREET, TURN LEFT INTO ELSBURG AND RETURN BACK THE SAME ROUTE TO KATLEHONG HOSPITAL TAXI RANK.

7.1.1.5 ZONKIZIZWE EXTENTION 2 (SUNRISE) TEMPORARY ALLOCATED TAXI RANK (Origin), GERMISTON STATION MAIN TAXI RANK (Destination) - GPEMM(KAPTA)1307(1000B31001N300138081)FROM ZONKIZIZWE EXTENSION 2 (SUNRISE) KATLEHONG SOUTH LOAD,TURN RIGHT INTO MERCURY STREET DROP OFF AND LOAD CORNER OF VERNUS STREET AND MERCURY STREET,PROCEED STRAIGHT INTO BRICKFIELD STREET,TURN LEFT INTO N3,OFF RAMP INTO M2 EAST,TURN LEFT INTO REFINERY STREET,TURN LEFT INTO SHALAND STREET DROP OFF AND LOAD,RETURN BACK TO REFINERY STREET,TURN LEFT INTO JACK STREET,PROCEED STRAIGHT INTO PARK STREET,TURN RIGHT INTO RAILWAY STREET,TURN RIGHT INTO PLANTATION STREET INTO GERMISTON STATION TAXI RANK DROP OFF AND LOAD.

RETURN ROUTE: FROM THE TAXI RANK TURN RIGHT INTO PLANTATION ROAD, TURN RIGHT INTO RAND ROAD, TURN LEFT INTO PARK ROAD, PROCEED STRAIGHT INTO JACK STREET, PROCEED STRAIGHT INTO M2 WEST, PROCED STRAIGHT INTO N3 SOUTH AND RETURN BACK SAME ROUTE TO ZONKIZIZWE EXTENSION 2 (SUNRISE)KATLEHONG SOUTH.

7.1.1.5 Zonkesizwe (Zonkesizwe) (Origin), Natalspruit Station (Natalspruit Station) (Destination) -GPEMM(KAPTA)1332(1000A21000AL00138085)FROM ZONKIZIZWE EXTENSION 1, 2 AND 3 TAXI RANKS INTO FIRST AVENUE, JOIN CHAT STREET, TURRN RIGHT INTO MERCURY STREET, TURN LEFT INTO VENUS STREET, TURN RIGHT INTO SONTONGA ROAD, TURN RIGHT INTO HOSPITAL STREET TO NATALSPRUIT TAXI RANK DROP AND/ OR PROCEED WITH KGOTSO STREET, TURN LEFT INTO TSHABALALA STREET THROUGH MANDELA SECTION TO A TEMPORALY ALLOCATED TAXI RANK AT NATALSPRUIT STATION WITH INTERMEDIATE PICK UPS AND DROP OFFS AND RETURN SAME ROUTE.

1) AOGPGP0114702 2) SN XATI 7712025665087

6

4) LGPGP0136474 Transfer of OL

6)

 ROOM 29 BLOCK E, HOSTEL3, SEBOKENG, 1982 INTERNAL TAXI ASSOCIATION
 1 x 13 (Seating) Gazette Number: GPG110 (09 Apr 2014)

- 7.1.) Proposed List of Routes
- 7.1.1.) Minibus taxi-type service
- 7.1.1.1. SEBOKENG (MOTLALEPULA TAXI RANK) (Origin), RESIDENSIA TEMPORARY ALLOCATED TAXI RANK (Destination) - GPSDMITA0701A1(1001JC1001HT00051228)FROM SEBOKENG MOTLALEPULA TAXI RANK LOAD TURN RIGHT INTO MOSHOESHOE STREET PROCEED AT MASOHENG POST OFFICE DROP OFF AND LOAD TURN LEFT PASS COMMUNITY HALL DROP OFF AND LOAD PROCEED TO GOBI'S TWALA TURN RIGHT AND PROCEED TURN RIGHT AND PROCEED PASS BOTEBOTSEBO HIGH SCHOOL TURN LEFT AND TURN RIGHT

PROCEED STRAIGHT DROP OFF AND LOAD BETWEEN ZONE 13 & 14 TURN LEFT INTO MOSHOESHOE ROAD ALONG THE ROUTE DROP OFF AND LOAD TURN RIGHT INTO BOUNDRY ROAD DROP OFF AND LOAD PROCEED AND TURN RIGHT INTO SELBOURNE STREET DROP OFF AND LOAD JOIN RAILWAY STATION STREET AT RESIDENSIA STATION TAXI RANK DROP OFF AND LOAD BACK THE SAME ROUTE TURN RIGHT INTO EASTERN BY-PASS ROAD DROP OFF AND LOAD AT RESIDENSIA TEMPORARY ALLOCATED TAXI RANK DROP OFF AND LOAD AND RETURN BACK THE SAME ROUTE, PASSING MOTLALEPULA TAXI RANK DROP OFF AND LOAD AT THE FOLLOWING POINT: SEBOKENG HOSPITAL, SEBOKENG POLICE STATION AND ADMINISTRATION OFFICES, PROVINCIAL ADMINITRATION OFFICES, VAAL UNIVERSITY OF TECHNOLOGY(SEBOKENG) AND BACK THE SAME ROUTE TO SEBOKENG MOTLALEPULA TAXI RANK.

- 7.1.1.2. RESIDENSIA STATION TEMPORARY ALLOCATED TAXI RANK (Origin), BEVERLEY HILLS TEMPORARY ALOOCATED TAXI RANK (Destination) - GPSDMITA0702(1001JK1001JJ00051227)FROM RESIDENSIA TEMPORARY ALLOCATED TAXI RANK LOAD, TURN RIGHT INTO LEBOHANG MAHATA, PROCEED STRAIGHT INTO RESIDENSIA ALLOCATION RANK DROP OFF AND LOAD, PROCEED STRAIGHT AND TURN LEFT INTO UNION ROAD DROP OFF AND LOAD, PROCEED STRAIGHT INTO EASTON ROAD DROP OFF AND LOAD, PROCEED STRAIGHT INTO ZONE 3 DROP OFF AND LOAD, PROCEED STRAIGHT INTO BODEA ROAD DROP OFF AND LOAD, PROCEED STRAIGHT INTO MOSHOESHOE STREET DROP OFF AND LOAD, PROCEED STRAIGHT AND CROSS GOLDEN HIGHWAY DROP OFF AND LOAD, PROCEED STRAIGHT INTO BEVERLEY HIILLS DROP OFF AND LOAD, AND RETURN BACK SAME ROUTE TO RESIDENSIA TEMPORARY ALLOCATED TAXI RANK.
- 7.1.1.3. SEBOKENG (MOTLALEPULA TAXI RANK) (Origin), RESIDENSIA TEMPORARY ALLOCATED TAXI RANK (Destination) - GPSDMITA0701A5(1001JC1001HT00051184)FROM SEBOKENG MOTLALEPULA TAXI RANK TURN RIGHT INTO MOSHOESHOE ROAD, TURN RIGHT INTO HOUTKOP WEG LEFT INTO LEBOHANG MAHATA STREET ALONG LEBOHANG MAHATA STREET DROP OFF AND LOAD PROCEED STRAIGHT UP TO KWAGGASTROOM STATION DROP OFF AND LOAD PROCEED STRAIGHT UP TO EARTONSIDE STATION DROP OFF AND LOAD PROCEED STRAIGHT UP TO RESIDENSIA STATION DROP OFF AND LOAD PROCEED UP TO RESIDENSIA TEMPORARY ALLOCATED TAXI RANK DROP OFF AND LOAD AND RETURN BACK THE SAME ROUTE, PASSING MOTLALEPULA TAXI RANK DROP OFF AND LOAD AT THE FOLLOWING POINT: SEBOKENG HOSPITAL, SEBOKENG POLICE STATION AND ADMINISTRATION OFFICES, PROVINCIAL ADMINITRATION OFFICES, VAAL UNIVERSITY OF TECHNOLOGY(SEBOKENG) AND BACK THE SAME ROUTE TO SEBOKENG MOTLALEPULA TAXI RANK.
- 7.1.1.4. SEBOKENG (MOTLALEPULA TAXI RANK) (Origin), RESIDENSIA TEMPORARY ALLOCATED TAXI RANK (Destination) - GPSDMITA0701A3(1001JC1001HT00051182)FROM SEBOKENG MOTLALEPULA TAXI RANK LOAD TURN RIGHT INTO MOSHOESHOE STREET PROCEED STRAIGHT ALONG THE ROUTE DROP OFF AND LOAD PASS MACHAENENG TURN RIGHT INTO ADAMS ROAD DROP OFF AND LOAD,PROCEED STRAIGHT INTO ESTER MAZIBUKO STREET DROP OFF AND LOAD,TURN LEFT INTO UNION ROAD DROP OFF AND LOAD AT RESIDENSIA TEMPORARY ALLOCATED TAXI RANK TURN RIGHT INTO EASTERN BY-PASS TURN LEFT INTO RAILWAY STATION STREET AT RESIDENSIA STATION TAXI RANK DROP OFF AND LOAD BACK THE SAME ROUTE TURN RIGHT INTO EASTERN BY-PASS ROAD DROP OFF AND LOAD AT RESIDENSIA TEMPORARY ALLOCATED TAXI RANK DROP OFF AND LOAD AND RETURN BACK THE SAME ROUTE, PASSING MOTLALEPULA TAXI RANK DROP OFF AND LOAD AT THE FOLLOWING POINT: SEBOKENG HOSPITAL, SEBOKENG POLICE STATION AND ADMINISTRATION OFFICES, PROVINCIAL ADMINITRATION OFFICES, VAAL UNIVERSITY OF TECHNOLOGY(SEBOKENG) AND BACK THE SAME ROUTE TO SEBOKENG MOTLALEPULA TAXI RANK.
- 7.1.1.5. SEBOKENG (MOTLALEPULA TAXI RANK) (Origin), RESIDENSIA TEMPORARY ALLOCATED TAXI RANK (Destination) - GPSDMITA0701A4(1001JC1001HT00051180)FROM SEBOKENG MOTLALEPULA TAXI RANK LOAD TURN RIGHT INTO MOSHOESHOE STREET PROCEED AT MASOHENG POST OFFICE DROP OFF AND LOAD TURN LEFT PASS COMMUNITY HALL DROP OFF AND LOAD PROCEED TO GOBI'S TWALA TURN RIGHT INTO R553 GOLDEN HIGHWAY DROP OFF AND LOAD ALONG THE ROUTE TURN LEFT INTO BOITUMELO TOWNSHIP DROP OFF AND LOAD DRIVE BACK TO R553 GOLDEN HIGHWAY TURN LEFT INTO R28 RANDFONTEIN ROAD TURN RIGHT INTO BEVELY HILLS DROP OFF AND LOAD CROSS R553 GOLDEN HIGHWAY AND JOIN EASTERN ROAD DROP OFF AND LOAD JOIN UNION ROAD TURN LEFT INTO UNION ROAD DROP OFF AND LOAD AT RESIDENSIA TEMPORARY ALLOCATED TAXI RANK TURN RIGHT INTO EASTERN BY-PASS TURN LEFT INTO RAILWAY STATION STREET AT RESIDENSIA STATION TAXI RANK DROP OFF AND LOAD BACK THE SAME ROUTE TURN RIGHT INTO EASTERN BY-PASS ROAD DROP OFF AND LOAD AT RESIDENSIA TEMPORARY ALLOCATED TAXI RANK DROP OFF AND LOAD AND RETURN BACK THE SAME ROUTE. PASSING MOTLALEPULA TAXI RANK DROP OFF AND LOAD AT THE FOLLOWING POINT: SEBOKENG HOSPITAL SEBOKENG POLICE STATION AND ADMINISTRATION OFFICES, PROVINCIAL ADMINITRATION OFFICES, VAAL UNIVERSITY OF TECHNOLOGY (SEBOKENG) AND BACK THE SAME ROUTE TO SEBOKENG MOTLALEPULA TAXI RANK.
- 7.1.1.6. SEBOKENG (MOTLALEPULA TAXI RANK) (Origin), RESIDENSIA TEMPORARY ALLOCATED TAXI RANK (Destination) - GPSDMITA0701A2(1001JC1001HT00051175)FROM SEBOKENG MOTLALEPULA TAXI RANK LOAD TURN RIGHT INTO MOSHOESHOE STREET DROP OFF AND LOAD PROCEED AND TURN RIGHT AT SEFATSA

GARAGE JOINING (11) SEBE STREET AT THE T-JUNCTION TURN LEFT PROCEED AND TURN RIGHT INTO ZONE 10 DROP OFF AND LOAD PROCEED AND TURN RIGHT AND JOIN WISSELS MMOTA STREET JOIN VILAKAZI STREET ALONG THE ROUTE DROP OFF AND LOAD JOIN SEBE STREET BETWEEN ZONE 8 & 7 DROP OFF AND LOAD TURN LEFT INTO JOHAN VAN DER MERWE STREET JOIN SELBOURNE STREET DROP OFF AND LOAD JOIN RAILWAY STATION STREET AT RESIDENSIA STATION TAXI RANK DROP OFF AND LOAD BACK THE SAME ROUTE TURN RIGHT INTO EASTERN BY-PASS ROAD DROP OFF AND LOAD AT RESIDENSIA TEMPORARY ALLOCATED TAXI RANK DROP OFF AND LOAD AND RETURN BACK THE SAME ROUTE, PASSING MOTLALEPULA TAXI RANK DROP OFF AND LOAD AT THE FOLLOWING POINT: SEBOKENG HOSPITAL, SEBOKENG POLICE STATION AND ADMINISTRATION OFFICES, PROVINCIAL ADMINITRATION OFFICES, VAAL UNIVERSITY OF TECHNOLOGY(SEBOKENG) AND BACK THE SAME ROUTE TO SEBOKENG MOTLALEPULA TAXI RANK.

- 7.1.1.7. SEBOKENG (MOTLALEPULA TAXI RANK) (Origin), RESIDENSIA TEMPORARY ALLOCATED TAXI RANK (Destination) - GPSDMITA0701A6(1001JC1001HT00051174)FROM MOTLALEPULA TEMPORARY ALLOCATED TAXI RANK LOAD, TURN RIGHT INTO MOSHOESHOE STREET ,PROCEED STRAGHT AND TURN RIGHT INTO SEFATSA GARAGE .PROCEED STRAIGHT AND JOIN 11 SEBE STREET, DROP OFF AND LOAD, PROCEED STRAIGHT AND TURN LEFT INTO AT T-JUNCTION DROP OFF AND LOAD BETWEEN ZONE 10 AND 11 EXTENSION, TURN RIGHT INTO AT T -JUNCTON DROP OFF AND LOAD, PROCEED STRAIGHT AND JOIN WESSELS MMOTA STREET PROCEED STRAIGHT AND PASS MOLOANTOA GARAGE DROP OFF AND LOAD, TURN LEFT INTO JOUBERT STREET, DROP OFF AND LOAD, PROCEED STRAIGHT AND CROSS SELBOURNE ROAD DROP OFF AND LOAD.PROCEED STRAIGHT AND JOIN FREDERICK ROAD DROP OFF AND LOAD.PROCEED STRAIGHT AND CROSS UNION ROAD DROP OFF AND LOAD, PROCEED STRAIGHT AND JOIN FIRST AVENUE, DROP OFF AND LOAD, PROCEED STRAIGHT AND TURN RIGHT INTO ADAMS STREET DROP OFF AND LOAD, TURN LEFT INTO STERLING ROAD DROP OFF AND LOAD. TURN RIGHT INTO EASTON ROAD DROP OFF AND LOAD. PROCEED STRAIGHT AND JOIN ADAMS STREET DROP OFF AND LOAD, PROCEED STRAIGHT AND JOIN UNION ROAD, DROP OFF AND LOAD, PROCEED STRAIGHT AND PASS RESIDENSIA GARAGE DROP OFF AND LOAD, PROCEED STRAIGHT AND CROSS RAILWAY STREET DROP OFF AND LOAD PROCEED STRAIGHT INTO RESIDENSIA TEMPORARY ALLOCATED TAXI RANK DROP OFF AND LOAD AND RETURN BACK SAME ROUTE TO SEBOKENG MOTLALEPULA TEMPORARY ALLOCATED TAXI RANK.
- 7.1.1.8. SEBOKENG (MOTLALEPULA TAXI RANK) (Origin), RESIDENSIA TEMPORARY ALLOCATED TAXI RANK (Destination) - GPSDMITA0701(1001JC1001HT00051169)FROM MOTLALEPULA TAXI RANK LOAD TURN RIGHT INTO MOSHOESHOE STREET PROCEED TURN LEFT AT TEKANA EGEN GARAGE PROCEED ALONG THE ROUTE DROP OFF AND LOAD PASS SOUL TSOTETSI COMMUNITY HALL TURN RIGHT AT ZONE 14 STOP STREET PASS ZONE 14 AND TURN LEFT INTO MONNAFELA STREET TURN RIGHT INTO LEROTHODI STREET AT THE CLINIC TURN LEFT INTO MOSHOESHOE STREET DROP OFF AND LOAD AT SEBOKENG POST OFFICE TURN RIGHT INTO WISSELS MMOTA STREET PASS ZONE 11 & 12 PROCEED AND JOIN VILAKAZI STREET ALONG THE ROUTE DROP OFF AND LOAD JOIN SEBE STREET BETWEEN ZONE 8 & 7 DROP OFF AND LOAD TURN LEFT INTO JOHAN VAN DER MERWE STREET JOIN SELBOURNE STREET DROP OFF AND LOAD JOIN RAILWAY STATION STREET AT RESIDENSIA STATION TAXI RANK DROP OFF AND LOAD BACK THE SAME ROUTE TURN RIGHT INTO EASTERN BY-PASS ROAD DROP OFF AND LOAD AT RESIDENSIA TEMPORARY ALLOCATED TAXI RANK DROP OFF AND LOAD AND RETURN BACK THE SAME ROUTE, PASSING MOTLALEPULA TAXI RANK DROP OFF AND LOAD AT THE FOLLOWING POINT: SEBOKENG HOSPITAL, SEBOKENG POLICE STATION AND ADMINISTRATION OFFICES, PROVINCIAL ADMINITRATION OFFICES, VAAL UNIVERSITY OF TECHNOLOGY(SEBOKENG) AND BACK THE SAME ROUTE TO SEBOKENG MOTLALEPULA TAXI RANK.

1) AOGPGP0114705 2) M J MSIZA 6510245288081 3

4) LGPGP0134640 Transfer of OL

 4054 MALANDELA STR, TSAKANE, BRAKPAN, 1550 GREATER BRAKPAN TAXI ASSOCIATION
 1 x 15 (Seating)
 Gazette Number: GPG110 (09 Apr 2014)

6)

- 7.1.) Proposed List of Routes
- 7.1.1.) Minibus taxi-type service

7.1.1.1. GELUKSDAL BLUE TAXI RANK (Origin), BRAKPAN STATION TAXI RANK (Destination) -

GPEMM(GBTA)0804(1001ZW1001ZV00056514)FROM GELUKSDAL BLUE TAXI RANK LOAD, PROCEED STRAIGHT INTO UITTOG AVENUE, TURN RIGHT GELUKSDAL ROAD, TURN LEFT INTO 12TH ROAD DROP OFF AND LOAD ALONG THE ROUTE, TURN LEFT INTO ERGO ROAD DROP OFF AND LOAD ALONG THE ROUTE, PROCEED STRAIGHT AND JOIN LEMMER ROAD DROP OFF AND LOAD ALONG THE ROUTE, TURN RIGHT INTO GOODS ROAD DROP OFF AND LOAD ALONG THE ROUTE ,TURN RIGHT INTO STOFFBERG AVENUE DROP OFF AND LOAD ALONG THE ROUTE ,PROCEED STRAIGHT AND TURN LEFT INTO CAVENDISH AVENUE ROP OFF AND LOAD ,TURN LEFT INTO VOORTREKKER STREET DROP OFF AND LOAD,PROCEED STRIAGHT AND TURN LEFT INTO STATION ROAD DROP OFF AND LOAD,PROCEED STRAIGHT INTO BRAKPAN STATION TAXI RANK DROP OFF AND LOAD AND RETURN BACK SAME ROUTE TO GELUKSDAL BLUE TAXI RANK. 7.1.1.2. GELUKSDAL BLUE TAXI RANK (Origin), BRAKPAN STATION TAXI RANK (Destination) -GPEMM(GBTA)0804A1(1001ZW1001ZV00056515)FROM GELUKSDAL BLUE TAXI RANK TAXI LOAD, PROCEED STRAIGHT INTO UITTOG AVENUE, TURN RIGHT INTO RHEUMANELLA DRIVE, TURN LEFT INTO GELUKSDAL ROAD, TURN RIGHT INTO HEIDELBERG ROAD, TURN RIGHT INTO KOOT STREET DROP OFF AND LOAD,PROCEED STRAIGHT AND JOIN DENNER ROAD,DROP OFF AND LOAD,PROCED STRAIGHT AND JOIN GOODS ROAD, TURN RIGHT INTO STOFFBERG AVENUE DROP OFF AND LOAD ALONG THE ROUTE ,PROCEED STRAIGHT AND TURN LEFT INTO CAVENDISH AVENUE ROP OFF AND LOAD ,TURN LEFT INTO VOORTREKKER STREET DROP OFF AND LOAD,PROCEED STRIAGHT AND TURN LEFT INTO STATION ROAD DROP OFF AND LOAD,PROCEED STRAIGHT INTO BRAKPAN STATION TAXI RANK DROP OFF AND LOAD AND RETURN BACK SAME ROUTE TO GELUKSDAL BLUE TAXI RANK.

В

- 7.1.1.3. GELUKSDAL BLUE TAXI RANK (Origin), BRAKPAN STATION TAXI RANK (Destination) -GPEMM(GBTA)0804A2(1001ZW1001ZV00056516)FROM GELUKSDAL BLUE TAXI RANK TAXI LOAD, PROCEED STRAIGHT INTO UITTOG AVENUE, TURN RIGHT INTO RUTH FIRST STREET, TURN RIGHT INTI KENNETH WILLIAMS DRIVE, TUTRN LEFT INTO RHEUMANELLA DRIVE, TURN LEFT INTO GELUKSDAL ROAD, TURN RIGHT INTO HEIDELBERG ROAD, TURN RIGHT INTO KOOT STREET DROP OFF AND LOAD, PROCEED STRAIGHT AND JOIN DENNER ROAD, DROP OFF AND LOAD, PROCED STRAIGHT AND JOIN GOODS ROAD, TURN RIGHT INTO STOFFBERG AVENUE DROP OFF AND LOAD ALONG THE ROUTE , PROCEED STRAIGHT AND TURN LEFT INTO CAVENDISH AVENUE ROP OFF AND LOAD, TURN LEFT INTO VOORTREKKER STREET DROP OFF AND LOAD, PROCEED STRAIGHT AND TURN LEFT INTO STATION ROAD DROP OFF AND LOAD, PROCEED STRAIGHT INTO BRAKPAN STATION TAXI RANK DROP OFF AND LOAD AND RETURN BACK SAME ROUTE TO GELUKSDAL BLUE TAXI RANK.
- 7.1.1.4. GELUKSDAL BLUE TAXI RANK (Origin), CARNIVAL CITY TAXI RANK (Destination) -GPEMM(GBTA)0805(1001ZW1001ZX00056517)FROM GELUKSDAL BLUE TAXI RANK TAXI LOAD,PROCEED STRAIGHT INTO UITTOG AVENUE,TURN LEFT INTO GELUKSDAL ROAD,PROCEED STRAIGHT AND TURN RIGHT INTO HEIDELBURG ROAD,TURN LEFT INTO AIRPORT ROAD DROP OFF,PROCEED STRAIGHT AND TURN LEFT INTO ELSBURG ROAD,TURN RIGHT INTO CARNIVAL CITY TAXI RANK DROP OFF AND LOAD AND RETURN BACK SAME ROUTE TO GELUKSDAL BLUE TAXI RANK.
- 7.1.1.5. GELUKSDAL BLUE TAXI RANK (Origin), DUNSWART STATION TAXI RANK (Destination) -GPEMM(GBTA)0806(1001ZW1001JS00056518)FROM GELUKSDAL BLUE TAXI RANK TAXI LOAD, PROCEED STRAIGHT INTO UITTOG AVENUE, TURN LEFT INTO GELUKSDAL ROAD, TURN RIGHT INTO HEILDELBURG ROAD PROCEED STRAIGHT AND TURN LEFT INTO AIRPORT ROAD DROP OFF AND LOAD, TURN RIGHT INTO VAN DYK ROAD, PROCEED STRAIGHT INTO BARRY MARAIS DRIVE , TURN RIGHT COMMISSIONER STREET DROP OFF, TURN LEFT INTO MAIN REEF ROAD TURN LEFT INTO DUNSWART STATION TAXI RANK DROP OFF AND LOAD AND RETURN BACK SAME ROUTE TO GELUKSDAL BLUE TAXI RANK .
- 7.1.1.6. TSAKANE MAIN TAXI RANK (Origin), HEIDELBERG TAXI RANK* (Destination) -GPEMM(GBTA)0808(1001ZZ1001WM10056519)FROM TSAKANE TAXI RANK LOAD, PROCEED STRAIGHT AND JOIN GELUKSDAL ROAD, TURN LEFT INTO R23, TURN LEFT INTO LOUW STREET, TURN RIGHT INTO JACOBS STREET, TURN LEFT INTO VOORTREKKER STREET, PROCEED STRAIGHT INTO HEIDELBERG TAXI RANK DROP OFF AND LOAD AND RETURN BACK SAME ROUTE TO TSAKANE TAXI RANK.
- 7.1.1.7. BRAKPAN STATION TAXI RANK (Origin), BOSMAN STATION MAIN TAXI RANK (Destination) -GPEMM(GBTA)0809(1001ZV1001RS10056520)FROM BRAKPAN STATION TAXI RANK LOAD, TURN LEFT INTO STATION ROAD, PROCEED STRAIGHT INTO MAIN REEF ROAD, TURN RIGHT INTO SNAKE ROAD, TURN LEFT INTO PRETORIA ROAD, TURN RIGHT INTO GREAT NORTH ROAD, PROCEED STRAIGHT AND TURN RIGHT INTO BRAND WOOD PARK, TURN RIGHT INTO R21, PROCEED STRAIGHT AND JOIN VAN DER WALT STREET, TURN LEFT INTO RAILWAY STREET, TURN RIGHT INTO BOSMAN STREET, PROCEED STRAIGHT INTO PRETORIA STATION BOSMAN TAXI RANK DROP OFF AND LOAD AND RETURN BACK SAME ROUTE TO BRAKPAN STATION TAXI RANK.
- 7.1.1.8. BRAKPAN STATION TAXI RANK (Origin), PRETORIA PUTLA TAXI RANK (Destination) -GPEMM(GBTA)0810(1001ZV10020410056521)FROM BRAKPAN STATION TAXI RANK LOAD, TURN LEFT STATION ROAD, PROCEED STRAIGHT INTO MAIN REEF ROAD, TURN RIGHT INTO SNAKE ROAD, TURN LEFT INTO PRETORIA ROAD, TURN RIGHT INTO GREAT NORTH ROAD , PROCEED STRAIGHT AND TURN RIGHT INTO BRAND WOOD PARK, TURN RIGHT INTO R21, PROCEED STRAIGHT AND JOIN VAN DER WALT STREET, TURN RIGHT INTO BOOM STREET, TURN LEFT INTO H.F. VERWOERD ROAD , TURN RIGHT INTO PUTLA TAXI RANK DROP OFF AND LOAD AND RETURN BACK SAME ROUTE TO BRAKPAN STATION TAXI RANK
- 7.1.1.9. BRAKPAN STATION TAXI RANK (Origin), PRETORIA PUTLA TAXI RANK (Destination) -GPEMM(GBTA)0810A1(1001ZV10020410056522)FROM BRAKPAN STATION TAXI RANK LOAD,TURN LEFT STATION ROAD,PROCEED STRAIGHT INTO MAIN REEF ROAD,TURN RIGHT INTO SNAKE ROAD,TURN LEFT 26

INTO PRETORIA ROAD, TURN RIGHT INTO GREAT NORTH ROAD , PROCEED STRAIGHT AND TURN RIGHT INTO BRAND WOOD PARK, TURN RIGHT INTO R23, PROCEED STRAIGHT AND TURN RIGHT INTO PRETORIA ROAD, DROP OFF AT OAKMOOR EAST TAXI RANK, PROCEED STRAIGHT AND TURN RIGHT INTO OLIFANTSFONTEIN ROAD, ON RAMP INTO R21, PROCEED STRAIGHT AND JOIN VAN DER WALT STREET, TURN RIGHT INTO BOOM STREET, TURN LEFT INTO H.F. VERWOERD ROAD , TURN RIGHT INTO PUTLA TAXI RANK DROP OFF AND LOAD AND RETURN BACK SAME ROUTE TO BRAKPAN STATION TAXI RANK.

- 7.1.1.1 TSAKANE MAIN TAXI RANK (Origin), MEYERTON TAXI RANK (MEYERTON) (Destination) -GPEMM(GBTA)0811(1001ZZ10002J10056523)FROM TSAKANE MAIN TAXI RANK TURN RIGHT INTO BLACK ROAD,TURN RIGHT INTO NDABA STREET,PROCEED STRAIGHT INTO 12TH ROAD,TURN LEFT INTO GELUKSDAL ROAD,TURN LEFT INTO HEIDELBURG ROAD,PROCEED STRAIGHT AND TURN RIGHT INTO R550,TURN LEFT INTO M6,PROCEED STRAIGHT INTO DALESIDE DROP OFF,PROCEED STRAIGHT INTO MEYERTON TAXI RANK DROP OFF AND LOAD AND RETURN BACK SAME ROUTE TO TSAKANE MAIN TAXI RANK.
- 7.1.1.1 TSAKANE MAIN TAXI RANK (Origin), BRAKPAN STATION TAXI RANK (Destination) -GPEMM(GBTA)0812(1001ZZ1001ZV00056524)FROM TSAKANE TOWNSHIP PROCEED STRAIGHT INTO BLACK ROAD,TURN LEFT INTO VLAKFONTEIN DROP OFF AND LOAD, TURN RIGHT INTO 12TH ROAD DROP OFF AND LOAD,TURN LEFT INTO ERGO ROAD DROP OFF AND LOAD, TURN LEFT INTO LEMMER ROAD DROP OFF AND LOAD,TURN RIGHT INTO GOODS ROAD DROP OFF AND LOAD,TURN RIGHT INTO STOFBERG ROAD,TURN LEFT INTO CAVENDISH ROAD DROP OFF AND LOAD,TURN LEFT INTO VOORTREKKER DROP OFF,TURN LEFT INTOO STATION ROAD DROP OFF,PROCEED STRAIGHT INTO BRAKPAN STATION TAXI RANK DROP OFF AND LOD AND RETURN BACK SAME ROUTE TO TSAKANE TOWNSHIP.
- 7.1.1.1 TSAKANE MAIN TAXI RANK (Origin), BRAKPAN STATION TAXI RANK (Destination) -GPEMM(GBTA)0812A1(1001ZZ1001ZV00056525)FROM TSAKANE TOWNSHIP PROCEED STRAIGHT INTO BLACK ROAD,TURN LEFT INTO VLAKFONTEIN DROP OFF AND LOAD, ,TURN RIGHT INTO 12TH ROAD DROP OFF AND LOAD,TURN RIGHT INTO KWA THEMA ROAD,PROCEED STRAIGHT AND JOIN RIETVILLE ,TURNN LEFT INTO PRINCE GEORGE STREET DROP OFF AND LOAD,TURN LEFT INTO STOFFBERG STREET,TURN RIGHT INTO STATION ROAD,PROCEED STRAIGHT INTO BRAKPAN STATION TAXI RANK DROP OFF AND LOAD AND RETURN BACK SAME ROUTE TO TSAKANE TOWNSHIP..
- 7.1.1.1 BRAKPAN STATION TAXI RANK (Origin), GERMISTON MAIN TAXI RANK (Destination) -GPEMM(GBTA)0815(1001ZV1001MM00056526)FROM GREATER BRAKPAN STATION TAXI RANK LOAD, TURN LEFT INTO STATION ROAD, TURN LEFT INTO VOORTREKKER, TURN LEFT INTO VAN DER WALT STREET, TURN RIGHT INTO HENDRICK POTGIETER, PROCEED STRAIGHT INTO ATHLONE SDTREET, PROCEED STRAIGHT INTO AIRPORT ROAD DROP OFF AND LOAD, PROCEED STRAIGHT INTO JUBILEE STREET, TURN LEFT INTO LEEUWKOP ROAD, TURN ROIGHT INTO M46 WEST, TURN RIGHT INTO RAILWAY STREET, TURN RIGHT INTO GERMISTON STATION TAXI RANK DROP OFF AND LOAD AND RETURN BACK SAME ROUTE TO GREATER BRAKPAN STATION TAXI RANK.
- 7.1.1.1 CARNIVAL CITY TAXI RANK (Origin), JOHANNERSBURG CNR.WANDERERS STREET & NOORD STREET TEMPORARY ALLOCATED TAXI RANK (Destination) - GPEMM(GBTA)0816(1001ZX10020510056527)FROM CARNIVAL CASINO TAXI RANK LOAD, TURN LEFT INTO R554, TURN LEFT INTO R23, TURN LEFT N17, OFF RAMP, TURN LEFT INTO PRETORIA ROAD, TURN LEFT INTO M2, TURN LEFT JOE SLOVO DRIVE, TURN LEFT INTO ANDERSON STREET, TURN RIGHT INTO TROYE STREET DROP OFF, TURN LEFT INTO COMMISSIONER STREET DROP OFF, TURN RIGHT INTO VON WEILLEIGH STREET DROP OFF, KLEIN STREET DROP OFF, TURN LEFT PLEIN DROP OFF, TURN RIGHT INTO WANDERERS STREET DROP OFF AND LOAD IN CORNER WANDERERS AND NOORD STREET AND RETURN BACK SAME ROUTE TO CARNIVAL CITY CASINO TAXI RANK.
- 7.1.1.1 MALANDELA TAXI RANK (Origin), DUNSWART STATION TAXI RANK (Destination) -GPEMM(GBTA)0817(1002061001JS00056528)FROM MALANDELA TAXI RANK LOAD, TURN LEFT INTO ZULU, PROCEED STRAIGHT INTO 12TH ROAD, TURN LEFT INTO GELUKSDAL ROAD, TURN RIGHT INTO HEIDELBURG ROAD, TURN LEFT INTO AIRPORT ROAD, TURN RIGHT INTO BARRY MARAIS ROAD, PROCEED STRAIGHT AND JOIN COMMISSIONER DROP OFF AND LOAD, TURN LEFT INTO MAIN REEF ROAD, TURN LEFT INTO DUNSWART TAXI RANK DROP OFF AN DLOAD AND RETURN BACK SAME ROUTE TO MALANDELA TAXI RANK.
- 7.1.1.1 MALANDELA TAXI RANK (Origin), DUNSWART STATION TAXI RANK (Destination) -GPEMM(GBTA)0817A1(1002061001JS00056529)FROM MALANDELA TAXI RANK LOAD, TURN LEFT INTO ZULU, PROCEED STRAIGHT INTO 12TH ROAD, TURN LEFT INTO GELUKSDAL ROAD, TURN RIGHT INTO HEIDELBURG ROAD, TURN LEFT INTO ELSBURG ROAD, PROCEED STRAIGHT INTO CARNIVAL CITY DROP OFF, TURN RIGHT INTO VAN DYK ROAD, TURN LEFT INTO AIRPORT ROAD, TURN RIGHT INTO BARRY MARAIS ROAD, PROCEED STRAIGHT AND JOIN COMMISSIONER DROP OFF AND LOAD, TURN LEFT INTO MAIN REEF ROAD, TURN LEFT INTO DUNSWART TAXI RANK DROP OFF AN DLOAD AND RETURN BACK SAME ROUTE TO MALANDELA TAXI RANK.
- 7.1.1.1 TSAKANE MAIN TAXI RANK (Origin), VOSLOORUS TRANSFER TAXI RANK (Destination) -

GPEMM(GBTA)0819(1001ZZ1001OV00056530)FROM TSAKANE MAIN TAXI RANK LOAD, TURN LEFT INTO VLAKFONTEIN ROAD, TURN LEFT INTO 12TH ROAD, TURN RIGHT INTO GELUKSDAL ROAD, TURN LEFT INTO HEIDELBERG ROAD, TURN RIGHT INTO R550, TURN RIGHT INTO DIANA ROAD, TURN RIGHT INTO R103, TUR N LEFT INTO BARRY MARAIS ROAD, TURN LET INTO VOSLOORUS TRANSFER TAXI RANLK DROP OFF AND LOAD AND RETURN BACK SAME ROUTE TO TSAKANE MAIN TAXI RANK.

- 7.1.1.1 TSAKANE MAIN TAXI RANK (Origin), VOSLOORUS TRANSFER TAXI RANK (Destination) -GPEMM(GBTA)0819A1(1001ZZ1001OV00056531)FROM TSAKANE MAIN TAXI RANK LOAD, TURN LEFT INTO VLAKFONTEIN ROAD, TURN RIGHT INTO 12TH ROAD, TURN LEFT INTO ERGO ROAD, TURN LEFT INTO SPRINGS ROAD, PROCEED STRAIGHT AND JOIN R554, TURN LEFT INTO BARRY MARAIS ROAD, TURN LEFT INTO VOSLOORUS TRANSFER TAXI RANK DROP OFF AND LOAD AND RETURN BACK SAME ROUTE TO TSAKANE MAIN TAXI RANK.
- 7.1.1.1 TSAKANE MAIN TAXI RANK (Origin), DUNSWART STATION TAXI RANK (Destination) -GPEMM(GBTA)0820(1001ZZ1001JS00056532)FROM TAXI TSAKANE MAIN RANK LOAD, TURN LEFT INTO VLAKFONTEIN ROAD, TURN RIGHT INTO 12TH ROAD, TURN LEFT INTO ERGO ROAD, TURN LEFT INTO N17, TURN RIGHT INTO HEIDELBURG ROAD, TURN LEFT INTO AIRPORT ROAD, TURN RIGHT INTO BARRY MARAIS ROAD DROP OFF, PROCEED STRAIGHT AND TURN RIGHT INTO COMMISSIONER STREET, TURN LEFT INTO MAIN REEF ROAD, TURN LEFT INTO DUNSWART TAXI RANK DROP OFF AND LOAD AND RETURN BACK SAME ROUTE TO TSAKANE MAIN TAXI RANK.
- 7.1.1.2 BRAKPAN STATION TAXI RANK (Origin), JOHANNESBURG WANDERES MAIN RANK (Destination) -GPEMM(GBTA)0821(1001ZV1001M410056533)FROM BRAKPAN STATION TAXI RANK LOAD, TURN LEFT INTO STATION, TURN LEFT INTO VOORTREKKER ROAD, TURN LEFT INTO VAN DER WALT STREET, TURN RIGHT INTO HENDRICK PORGIETER,PROCEED STRSAIGHT AND JOIN ATHLONE ROAD,PROCEED STRAIGHT AND TURN LEFT INTO HEIDELBURG ROAD, ON RAMP INTO N17,TURN RIGHT INTO WEMMER PAN ROAD,PROCEED STRAIGHT INTO ROSETTEN ROAD DROP OFF ALONG THE ROUTE ,PROCED STRAIGHT AND JOIN VON WEILLEIGH DROP OFF,PROCED STRAIGHT AND JOIN KLEIN STREET DROP OFF,PROCEED STRAIGHT INTO WANDERERS STREET TAXI RANK DROP OFF AND LOAD AND RETURN BACK SAME ROUTE TO BRAKPAN STATION TAXI RANK.
- 7.1.1.2 TSAKANE MAIN TAXI RANK (Origin), GERMISTON STATION MAIN TAXI RANK (Destination) -GPEMM(GBTA)0822(1001ZZ1001N300056534)FROM TSAKANE MAIN TAXOI RANK LOAD, TURN LEFT INTO VLAKFONTEIN ROAD, TURN RIGHT INTO 12TH ROAD, TURN LEFT INTO ERGO ROAD, TURN LEFT INTO N17, OFF RAMP AND TURN RIGHT INTO OSBORN ROAD, TURN RIGHT OINTO ELSBURG ROAD, TURN RIGHT INTO DUNKIRK ROAD, TURN LEFT INTO RAILWAY STREET DROP OFF, TURN LEFT INTO PLANTATION ROAD, PROCEED STRAIGHT INTO GERMISTON STATION TAXI RANK AND RETURN BACK SAME ROUTE TO TSAKANE MAIN TAXI RANK.
- 7.1.1.2 TSAKANE MAIN TAXI RANK (Origin), GERMISTON STATION MAIN TAXI RANK (Destination) -GPEMM(GBTA)0822A1(1001ZZ1001N300056535)FROM TSAKANE MAIN TAXI RANK LOAD,TURN LEFT INTO VLAKFONTEIN ROAD,TURN RIGHT INTO 12TH ROAD,TURN LEFT INTO ERGO ROAD,TURN LEFT INTO SPRINGS ROAD,TURN RIGHT INTO HEIDELBERG ROAD,TURN LEFT INTO AIRPORT ROAD, PROCEED STRAIGHT AND JOIN JUBILEE ROAD,TURN LEFT INTO LEEWPOORT ROAD DROP OFF, PROCEED STRAIGHT AND TURN LEFT INTO M46 WEST,TURN RIGHT INTO RAILWAY STREET DROP OFF,TURN RIGHT INTO PLANTATION STREET PROCEED STRAIGHT INTO GERMISTON STATION TAXI RANK AND RETURN BACK SAME ROUTE TO TSAKANE MAIN TAXI RANK.,
- 7.1.1.2 TSAKANE MAIN TAXI RANK (Origin), EDENVALE TAXI RANK (Destination) -GPEMM(GBTA)0823(1001ZZ1001NK00056536)FROM TSAKANE MAIN TAXI RANK LOAD, TURN LEFT INTO VLAKFONTEIN ROAD, TURN RIGHT INTO 12TH ROAD, TURN LEFT INTO ERGO ROAD, TURN LEFT INTO SPRINGS ROAD, TURN RIGHT INTO R23 HEIDELBERG, TURN LEFT INTO N12, OFF RAMP INTO EDENVALE, ROAD, TURN RIGHT INTO VAN HENDRICK STREET, TURN RIGHT INTO 2ND AVENUE, TURN LEFT INTO VOORTREKKER ROAD, TURN RIGHT INTO HENDRICK POTGIETER STREET, PROCEED STRAIGHT TO EDENVALE WEST ROAD, TURN RIGHT INTO EDENVALE MAIN TAXI RANK DROP OFF AND LOAD AND RETURN BACK SAME ROUTE TO TSAKANE MAIN TAXI RANK.
- 7.1.1.2 BRAKPAN STATION TAXI RANK (Origin), SPRINGS STATION MAIN TAXI RANK (Destination) -GPEMM(GBTA)0824(1001ZV1001K900056537)FROM BRAKPAN STATION TAXI RANK LOAD TURN LEFT INTO STATION ROAD,TURN LEFT INTO STOFFBERG AVENUE,TURN RIGHT INTO PRINCE GEORGE AVENUE,TURN LEFT INTO MAIN REEF ROAD, TURN LEFT INTO 1ST STREET DROP OFF, TURN LEFT INTO SPRINGS STATION TAXI RANK DROP OFF AN DLOAD AND RETURN BACK SAME ROUTE TO BRAKPAN STATION TAXI RANK.
- 7.1.1.2 CARNIVAL CITY TAXI RANK (Origin), BENONI STATION TAXI RANK (Destination) -GPEMM(GBTA)0826(1001ZX1000P100056538)FROM CARNIVAL CITY TAXI RANK LOAD,TURN LEFT INTO R554, 28

TURN LEFT INTO R23,(RANGE VIEW ROAD), TURN LEFT INTO LANCASTER STREET, TURN RIGHT INTO DAGENHAM STREET, TURN RIGHT INTO LUTON ROAD INTO BENONI STATION TAXI RANK DROP OFF AND LOAD AND RETURN BACK SAME ROUTE TO CARNIVAL CITY TAXI RANK.

- 7.1.1.2 BRAKPAN STATION TAXI RANK (Origin), BENONI STATION TAXI RANK (Destination) -GPEMM(GBTA)0827(1001ZV1000P100056539)FROM BRAKPAN STATION TAXI RANK LOAD, TURN LEFT INTO STATION ROAD, TURN LEFT INTO M56, TURN RIGHT INTO R23, TURN LEFT INTO LANCASTER ROAD, TURN RIGHT INTO DAGENHAM STREET, TURN RIGHT INTO BOLTON, TURN RIGHT INTO LUTON STREET, PROCEED STRAIGHT INTO BENONI STATION TAXI RANK DROP OFF AND LOAD AND RETURN BACK SAME ROUTE TO BRAKPAN STATION TAXI RANK.
- 7.1.1.2 BRAKPAN STATION TAXI RANK (Origin), BENONI STATION TAXI RANK (Destination) -GPEMM(GBTA)0827A1(1001ZV1000P100056540)FROM BRAKPAN STATION TAXI RANK LOAD, TURN LEFT INTO STATION ROAD, TURN RIGHT INTO VOORTREKKER STREET, TURN LEFT INTO PRINCE GEORGE AVENUE, PROCEED STRAIGHT AND JOIN MAIN REEF ROAD, TURN LEFT INTO AMPHILL ROAD DROP OFF, TURN LEFT INTO LIVERPOOL STREET, TURN RIGHT INTO LUTON ROAD, INTO BENONI TAXI RANK DROP OFF AND LOAD AND RETURN BACK SAME ROUTE TO BRAKPAN STATION TAXI RANK.
- 7.1.1.2 TSAKANE MAIN TAXI RANK (Origin), DAVEYTON MAIN TAXI RANK (Destination) -GPEMM(GBTA)0828(1001ZZ1001K000056541)FROM TSAKANE MAIN TAXI RANK LOAD, TURN LEFT INTO VLAKFONTEIN ROAD, TURN RIGHT INTO 12TH ROAD, TURN RIGHT INTO KWATHEMA ROAD, TURN RIGHT INTO SPRINGS WEST ROAD, TURN LEFT INTO PRINCE GEORGE, TURN LEFT INTO PRINCE GEORGE AVENUE, PROCEED STRAIGHT INTO M545, TURN RIGHT INTO HERALD STREET, TURN LEFT INTO ESSELEN STREET, TURN LEFT INTO DAVEYTON CIVIC TAXI RANK DROP OFF AND LOAD AND RETURN BACK SAME ROUTE TO TSAKANE MAIN TAXI RANK.
- 7.1.1.2 TSAKANE MAIN TAXI RANK (Origin), DAVEYTON CENTRAL TAXI RANK (Destination) -GPEMM(GBTA)0829(1001ZZ1001JU00056542)FROM TSAKANE PHOLOSONG TAXI RANK LOAD, TURN RIGHT INTO NDABA STREET, TURN RIGHT INTO 12TH ROAD, TURN LEFT INTO GELUKSDAL ROAD, TURN LEFF INTO RHEUMANELLA CRESENT, PROCEED STRAIGHT INTO UITTOG AVENUE, TURN LEFTINTO GELUKSDAL ROAD, TURN RIGHT INTO HEIDELBURG ROAD, TURN RIGHT INTO MODDER ROAD, TURN LEFT INTO MAIN REEF ROAD, PROCEED STRAIGHT INTO EISELLEN STREET, PROCEED STRAIGHT INTO DAVEYTON CIVIC RANK DROP OFF AND LOAD AND RETURN BACK SAME ROUTE TO TSAKANE PHOLOSONG TAXI RANK.
- 7.1.1.3 BRAKPAN STATION TAXI RANK (Origin), Duduza (Duduza) (Destination) -GPEMM(GBTA)0830(1001ZV1000OA00056543)FROM BRAKPAN STATION TAXI RANK LOAD, TURN RIGHT INTO STATION ROAD, TURN RIGHT INTO STOFFBERG ROAD, PROCEED STRAIGHTAND TURTN LEFT INTO GOODS ROAD, TURN LEFT INTO LEMMER ROAD, TURN RIGHT ERGO ROAD, TURN RIGHT INTO 12TH ROAD, TURN LEFT INTO VLAKFONTEIN ROAD, TURN RIGHT INTO SONNERSTRAL ROAD, TURN LEFT INTO NDUDULA STREET DROP OFF, TURN LEFT INTO NALA STREET DROP OFF, TURN RIGHT INTO LEKOPE STREET DROP OFF, PROCEED STRAIGHT INTO JACOBS STREET DROP OFF AND RETURN BACK SAME ROUTE TO BRAKPAN STATION TAXI RANK.
- 7.1.1.3 BRAKPAN STATION TAXI RANK (Origin), BENONI MARKET TAXI RANK (Destination) -GPEMM(GBTA)0831(1001ZV1001K200056545)FROMB RAKPAN STATION TAXI RANK LOAD, TURN LEFT INTO STATION ROAD, TURN RIGHT INTO VOORTREKKER STREET, PROCEED STRAIGHT AND TURN LEFT PRINCE GEORGE, PROCEED STRAIGHT AND JOIN MAIN REEF ROAD, PROCEED STRAIGHT INOT NEW MODDER ROAD, TURN LEFT INTO AMPTHILL AVENUE, TURN LEFT INTO KIMBLETON AVENUE, PROCEED STRAIGHT AND JOIN LIVERPOOL ROAD, TURN RIGHT INTO LUTON, INTO BENONI MARKET TAXI RANK DROP OFF AND LOAD AND RETURN BACK SAME ROUTE TO BRAKPAN STATION TAXI RANK.
- 7.1.1.3 BRAKPAN STATION TAXI RANK (Origin), DAVEYTON CENTRAL TAXI RANK (Destination) -GPEMM(GBTA)0832(1001ZV1001JU00056546)FROM BRAKPAN STATION TAXI RANK LOAD, TURN LEFT INTO STATION ROAD, TURN RIGHT INTO VOORTREKKER STREET, TURN RIGHT INTO HOSPITAL STREET, TURN RIGHT INTO MAINREEF ROAD, TURN LEFT INTO KINGSWAY STREET, TURN RIGHT INTO HERALD STREET, PROCEED STRAIGGHT AND TURN LEFT INTO ESSELEN TURN LEFT INTO DAVEYTON CIVIC TAXI RANK DROP OFF AND LOAD AND RETURN BACK SAME ROUTE TO BRAKPAN STATION TAXI RANK.
- 7.1.1.3 TSAKANE MAIN TAXI RANK (Origin), KEMPTON PARK STATION TAXI RANK (Destination) -GPEMM(GBTA)0833(1001ZZ1001K600056547)FROM TSAKANE MAIN TAXI RANK LOAD, TURN LEFT INTO VLAKFONTEIN ROAD, TURN RIGHT INTO 12TH ROAD, TURN LEFT INTO ERGO ROAD, TURN LEFT INTO SPRINGS ROAD, TURN RIGHT INTO M45, TURN RIGHT INTO R23, PROCEED STRAIGHT INTO O.RELLY MERRY STREET, TURN RIGHT INTO GREAT NORTH STREET, PROCEED STRAIGHT INTO NORTH ROAD, PROCEED STRAIGHT AND JOIN PRETORIA ROAD, PROCEED STRAIGHT INTO V.R SWART DROP OFF, PROCEED STRAIGHT AND JOIN ZUURFONTEIN ROAD, PROCEED STRAIGHT INTO KEMPTON PARK STATION TAXI RANK DROP OFF AND LOAD AND RETURN BACK SAME ROUTE TO TSAKANE MAIN TAXI RANK.
- 7.1.1.3 Geluksdal (Geluksdal Rank) (Origin), SPRINGS STATION MAIN TAXI RANK (Destination) -

GPEMM(GBTA)0834(10000E1001K900056548)FROM GELUKSDAL TEMPORARY ALLOCATED TAXI RANK LOAD,TURN LEFT INTO GELUKSDAL ROAD, TURN LEFT INTO 12TH ROAD,TURN RIGHT INTO KWA-THEMA ROAD, TURN RIGHT INTO SPRINGS WEST ROAD,TURN LEFT INTO 2ND STREET,TURN LEFT INTO 2ND AVENUE,TURN RIGHT INTO 1ST STREET,TURN LEFT INTO SPRING STATION TAXI RANK DROP OFF AND LOAD AND RETURN BACK SAME ROUTE TO GELUKSDAL TEMPORARY ALLOCATED TAXI RANK.

- 7.1.1.3 TSAKANE MAIN TAXI RANK (Origin), BRAKPAN STATION TAXI RANK (Destination) -GPEMM(GBTA)0835(1001ZZ1001ZV00056549)FROM TSAKANE TOWNSHIP LOAD,PROCEED STRAIGHT AND JOIN GELUKSDAL ROAD DROP OFF AND LOAD,TURN RIGHT INTO HEIDELBURG ROAD DROP OFF AND LOAD,PROCEED STRAIGHT INTO DALPARK EXTENSION 1 DROP OFF AND LOAD,PROCEED STRAIGHT INTO MINNERBRON, PROCEED STRAIGHT INTO DALPARK EXTENSION 6 DROP OFF AND LOAD, PROCEED STRAIGHT INTO LACHVILLE DROP OFF AND LOAD, PROCEED STRAIGHT INTO BRENDHEST DROP OFF AND LOAD, PROCEED STRAIGHT INTO STATE MINES DROP OFF AND LOAD, AND RETURN BACK SAME ROUTE TO TSAKANE TOWNSHIP.
- 7.1.1.3 TSAKANE MAIN TAXI RANK (Origin), ALBERTON PADSTOW TAXI RANK (Destination) -GPEMM(GBTA)0836(1001ZZ1001OP00056550)FROM TSAKANE TOWNSHIP LOAD, TURN LEFT INTO ZULU STREET, PROCEED STRAIGHT AND JOIN 12TH ROAD, TURN LEFT INTO GELUKSDAL ROAD, TURN RIGHT INTO HEIDELBURG ROAD, TURN LEFT INTO ELSBURG ROAD R554, TURN LEFT INTO HEIDELBURG ROAD, TURN RIGHT INTO PADSTON STREET, TURN LEFT INTO PADSTONE TAXI RANK DROP OFF AND LOAD AND RETURN BACK SAME ROUTE TO TSAKANE TOWNSHIP.
- 7.1.1.3 CARNIVAL CITY TAXI RANK (Origin), ALBERTON PADSTOW TAXI RANK (Destination) -GPEMM(GBTA)0837(1001ZX1001OP00056551)FROM CARNIVAL CITY CASINO TAXI RANK,TURN RIGHT INTO R554,TURN LEFT INTO HEIDELBURG ROAD,TURN RIGHT INTO PADSTONE STREET, TU RN LEFT INTO PADSTON TAXI RANK DROP OFF AND LOAD AND RETURN BACK SAME ROUTE TO TSAKANE TOWNSHIP.

1) AOGPGP0114705 2) M J MSIZA 6510245288081

3) 4054 MALANDELA STR, TSAKANE, BRAKPAN, 1550 GREATER BRAKPAN TAXI ASSOCIATION
5) 1 x 10 (Seating)
Gazette Number: GPG110 (09 Apr 2014)

4) LGPGP0134638 Transfer of OL

6)

7.1.) Proposed List of Routes

- 7.1.1.) Minibus taxi-type service
- 7.1.1.1. GELUKSDAL BLUE TAXI RANK (Origin), BRAKPAN STATION TAXI RANK (Destination) -GPEMM(GBTA)0804(1001ZW1001ZV00056514)FROM GELUKSDAL BLUE TAXI RANK LOAD, PROCEED STRAIGHT INTO UITTOG AVENUE, TURN RIGHT GELUKSDAL ROAD, TURN LEFT INTO 12TH ROAD DROP OFF AND LOAD ALONG THE ROUTE, TURN LEFT INTO ERGO ROAD DROP OFF AND LOAD ALONG THE ROUTE, PROCEED STRAIGHT AND JOIN LEMMER ROAD DROP OFF AND LOAD ALONG THE ROUTE, TURN RIGHT INTO GOODS ROAD DROP OFF AND LOAD ALONG THE ROUTE ,TURN RIGHT INTO STOFFBERG AVENUE DROP OFF AND LOAD ALONG THE ROUTE ,PROCEED STRAIGHT AND TURN LEFT INTO CAVENDISH AVENUE ROP OFF AND LOAD ALONG THE ROUTE ,PROCEED STRAIGHT AND TURN LEFT INTO CAVENDISH AVENUE ROP OFF AND LOAD ,TURN LEFT INTO VOORTREKKER STREET DROP OFF AND LOAD,PROCEED STRAIGHT AND TURN LEFT INTO STATION ROAD DROP OFF AND LOAD,PROCEED STRAIGHT INTO BRAKPAN STATION TAXI RANK DROP OFF AND LOAD AND RETURN BACK SAME ROUTE TO GELUKSDAL BLUE TAXI RANK.
- 7.1.1.2. GELUKSDAL BLUE TAXI RANK (Origin), BRAKPAN STATION TAXI RANK (Destination) -GPEMM(GBTA)0804A1(1001ZW1001ZV00056515)FROM GELUKSDAL BLUE TAXI RANK TAXI LOAD, PROCEED STRAIGHT INTO UITTOG AVENUE, TURN RIGHT INTO RHEUMANELLA DRIVE, TURN LEFT INTO GELUKSDAL ROAD, TURN RIGHT INTO HEIDELBERG ROAD, TURN RIGHT INTO KOOT STREET DROP OFF AND LOAD,PROCEED STRAIGHT AND JOIN DENNER ROAD,DROP OFF AND LOAD,PROCED STRAIGHT AND JOIN GOODS ROAD, TURN RIGHT INTO STOFFBERG AVENUE DROP OFF AND LOAD ALONG THE ROUTE ,PROCEED STRAIGHT AND TURN LEFT INTO CAVENDISH AVENUE ROP OFF AND LOAD ,TURN LEFT INTO VOORTREKKER STREET DROP OFF AND LOAD,PROCEED STRIAGHT AND TURN LEFT INTO STATION ROAD DROP OFF AND LOAD,PROCEED STRAIGHT INTO BRAKPAN STATION TAXI RANK DROP OFF AND LOAD AND RETURN BACK SAME ROUTE TO GELUKSDAL BLUE TAXI RANK.

В

7.1.1.3. GELUKSDAL BLUE TAXI RANK (Origin), BRAKPAN STATION TAXI RANK (Destination) -GPEMM(GBTA)0804A2(1001ZW1001ZV00056516)FROM GELUKSDAL BLUE TAXI RANK TAXI LOAD, PROCEED STRAIGHT INTO UITTOG AVENUE, TURN RIGHT INTO RUTH FIRST STREET,TURN RIGHT INTI KENNETH WILLIAMS DRIVE,TUTRN LEFT INTO RHEUMANELLA DRIVE,TURN LEFT INTO GELUKSDAL ROAD,TURN RIGHT INTO HEIDELBERG ROAD,TURN RIGHT INTO KOOT STREET DROP OFF AND LOAD,PROCEED STRAIGHT AND JOIN DENNER ROAD,DROP OFF AND LOAD,PROCED STRAIGHT AND JOIN GOODS ROAD, TURN RIGHT INTO STOFFBERG AVENUE DROP OFF AND LOAD ALONG THE ROUTE ,PROCEED STRAIGHT AND TURN LEFT INTO CAVENDISH AVENUE ROP OFF AND LOAD ,TURN LEFT INTO VOORTREKKER STREET DROP OFF AND LOAD,PROCEED STRIAGHT AND TURN LEFT INTO STATION ROAD DROP OFF AND LOAD,PROCEED STRAIGHT INTO BRAKPAN STATION TAXI RANK DROP OFF AND LOAD AND RETURN BACK SAME ROUTE TO GELUKSDAL BLUE TAXI RANK.

- 7.1.1.4. GELUKSDAL BLUE TAXI RANK (Origin), CARNIVAL CITY TAXI RANK (Destination) -GPEMM(GBTA)0805(1001ZW1001ZX00056517)FROM GELUKSDAL BLUE TAXI RANK TAXI LOAD,PROCEED STRAIGHT INTO UITTOG AVENUE,TURN LEFT INTO GELUKSDAL ROAD,PROCEED STRAIGHT AND TURN RIGHT INTO HEIDELBURG ROAD,TURN LEFT INTO AIRPORT ROAD DROP OFF,PROCEED STRAIGHT AND TURN LEFT INTO ELSBURG ROAD,TURN RIGHT INTO CARNIVAL CITY TAXI RANK DROP OFF AND LOAD AND RETURN BACK SAME ROUTE TO GELUKSDAL BLUE TAXI RANK.
- 7.1.1.5. GELUKSDAL BLUE TAXI RANK (Origin), DUNSWART STATION TAXI RANK (Destination) -GPEMM(GBTA)0806(1001ZW1001JS00056518)FROM GELUKSDAL BLUE TAXI RANK TAXI LOAD, PROCEED STRAIGHT INTO UITTOG AVENUE, TURN LEFT INTO GELUKSDAL ROAD, TURN RIGHT INTO HEILDELBURG ROAD PROCEED STRAIGHT AND TURN LEFT INTO AIRPORT ROAD DROP OFF AND LOAD, TURN RIGHT INTO VAN DYK ROAD, PROCEED STRAIGHT INTO BARRY MARAIS DRIVE , TURN RIGHT COMMISSIONER STREET DROP OFF, TURN LEFT INTO MAIN REEF ROAD TURN LEFT INTO DUNSWART STATION TAXI RANK DROP OFF AND LOAD AND RETURN BACK SAME ROUTE TO GELUKSDAL BLUE TAXI RANK .
- 7.1.1.6. TSAKANE MAIN TAXI RANK (Origin), HEIDELBERG TAXI RANK* (Destination) -GPEMM(GBTA)0808(1001ZZ1001WM10056519)FROM TSAKANE TAXI RANK LOAD, PROCEED STRAIGHT AND JOIN GELUKSDAL ROAD, TURN LEFT INTO R23, TURN LEFT INTO LOUW STREET, TURN RIGHT INTO JACOBS STREET, TURN LEFT INTO VOORTREKKER STREET, PROCEED STRAIGHT INTO HEIDELBERG TAXI RANK DROP OFF AND LOAD AND RETURN BACK SAME ROUTE TO TSAKANE TAXI RANK.
- 7.1.1.7. BRAKPAN STATION TAXI RANK (Origin), BOSMAN STATION MAIN TAXI RANK (Destination) -GPEMM(GBTA)0809(1001ZV1001RS10056520)FROM BRAKPAN STATION TAXI RANK LOAD, TURN LEFT INTO STATION ROAD, PROCEED STRAIGHT INTO MAIN REEF ROAD, TURN RIGHT INTO SNAKE ROAD, TURN LEFT INTO PRETORIA ROAD, TURN RIGHT INTO GREAT NORTH ROAD ,PROCEED STRAIGHT AND TURN RIGHT INTO BRAND WOOD PARK, TURN RIGHT INTO R21,PROCEED STRAIGHT AND JOIN VAN DER WALT STREET, TURN LEFT INTO RAILWAY STREET, TURN RIGHT INTO BOSMAN STREET,PROCEED STRAIGHT INTO PRETORIA STATION BOSMAN TAXI RANK DROP OFF AND LOAD AND RETURN BACK SAME ROUTE TO BRAKPAN STATION TAXI RANK.
- 7.1.1.8. BRAKPAN STATION TAXI RANK (Origin), PRETORIA PUTLA TAXI RANK (Destination) -GPEMM(GBTA)0810(1001ZV10020410056521)FROM BRAKPAN STATION TAXI RANK LOAD, TURN LEFT STATION ROAD, PROCEED STRAIGHT INTO MAIN REEF ROAD, TURN RIGHT INTO SNAKE ROAD, TURN LEFT INTO PRETORIA ROAD, TURN RIGHT INTO GREAT NORTH ROAD , PROCEED STRAIGHT AND TURN RIGHT INTO BRAND WOOD PARK, TURN RIGHT INTO R21, PROCEED STRAIGHT AND JOIN VAN DER WALT STREET, TURN RIGHT INTO BOOM STREET, TURN LEFT INTO H.F. VERWOERD ROAD , TURN RIGHT INTO PUTLA TAXI RANK DROP OFF AND LOAD AND RETURN BACK SAME ROUTE TO BRAKPAN STATION TAXI RANK
- 7.1.1.9. BRAKPAN STATION TAXI RANK (Origin), PRETORIA PUTLA TAXI RANK (Destination) -GPEMM(GBTA)0810A1(1001ZV10020410056522)FROM BRAKPAN STATION TAXI RANK LOAD, TURN LEFT STATION ROAD, PROCEED STRAIGHT INTO MAIN REEF ROAD, TURN RIGHT INTO SNAKE ROAD, TURN LEFT INTO PRETORIA ROAD, TURN RIGHT INTO GREAT NORTH ROAD , PROCEED STRAIGHT AND TURN RIGHT INTO BRAND WOOD PARK, TURN RIGHT INTO R23, PROCEED STRAIGHT AND TURN RIGHT INTO PRETORIA ROAD, DROP OFF AT OAKMOOR EAST TAXI RANK, PROCEED STRAIGHT AND TURN RIGHT INTO OLIFANTSFONTEIN ROAD, ON RAMP INTO R21, PROCEED STRAIGHT AND JOIN VAN DER WALT STREET, TURN RIGHT INTO BOOM STREET, TURN LEFT INTO H.F. VERWOERD ROAD , TURN RIGHT INTO PUTLA TAXI RANK DROP OFF AND LOAD AND RETURN BACK SAME ROUTE TO BRAKPAN STATION TAXI RANK.
- 7.1.1.1 TSAKANE MAIN TAXI RANK (Origin), MEYERTON TAXI RANK (MEYERTON) (Destination) -GPEMM(GBTA)0811(1001ZZ10002J10056523)FROM TSAKANE MAIN TAXI RANK TURN RIGHT INTO BLACK ROAD,TURN RIGHT INTO NDABA STREET,PROCEED STRAIGHT INTO 12TH ROAD,TURN LEFT INTO GELUKSDAL ROAD,TURN LEFT INTO HEIDELBURG ROAD,PROCEED STRAIGHT AND TURN RIGHT INTO R550,TURN LEFT INTO M6,PROCEED STRAIGHT INTO DALESIDE DROP OFF,PROCEED STRAIGHT INTO MEYERTON TAXI RANK DROP OFF AND LOAD AND RETURN BACK SAME ROUTE TO TSAKANE MAIN TAXI RANK.
- 7.1.1.1 TSAKANE MAIN TAXI RANK (Origin), BRAKPAN STATION TAXI RANK (Destination) -GPEMM(GBTA)0812(1001ZZ1001ZV00056524)FROM TSAKANE TOWNSHIP PROCEED STRAIGHT INTO BLACK ROAD, TURN LEFT INTO VLAKFONTEIN DROP OFF AND LOAD, ,TURN RIGHT INTO 12TH ROAD DROP OFF AND 31

LOAD, TURN LEFT INTO ERGO ROAD DROP OFF AND LOAD, TURN LEFT INTO LEMMER ROAD DROP OFF AND LOAD, TURN RIGHT INTO GOODS ROAD DROP OFF AND LOAD, TURN RIGHT INTO STOFBERG ROAD, TURN LEFT INTO CAVENDISH ROAD DROP OFF AND LOAD, TURN LEFT INTO VOORTREKKER DROP OFF, TURN LEFT INTOO STATION ROAD DROP OFF, PROCEED STRAIGHT INTO BRAKPAN STATION TAXI RANK DROP OFF AND LOD AND RETURN BACK SAME ROUTE TO TSAKANE TOWNSHIP.

- 7.1.1.1 TSAKANE MAIN TAXI RANK (Origin), BRAKPAN STATION TAXI RANK (Destination) -GPEMM(GBTA)0812A1(1001ZZ1001ZV00056525)FROM TSAKANE TOWNSHIP PROCEED STRAIGHT INTO BLACK ROAD,TURN LEFT INTO VLAKFONTEIN DROP OFF AND LOAD, ,TURN RIGHT INTO 12TH ROAD DROP OFF AND LOAD,TURN RIGHT INTO KWA THEMA ROAD,PROCEED STRAIGHT AND JOIN RIETVILLE ,TURNN LEFT INTO PRINCE GEORGE STREET DROP OFF AND LOAD,TURN LEFT INTO STOFFBERG STREET,TURN RIGHT INTO STATION ROAD,PROCEED STRAIGHT INTO BRAKPAN STATION TAXI RANK DROP OFF AND LOAD AND RETURN BACK SAME ROUTE TO TSAKANE TOWNSHIP..
- 7.1.1.1 BRAKPAN STATION TAXI RANK (Origin), GERMISTON MAIN TAXI RANK (Destination) -GPEMM(GBTA)0815(1001ZV1001MM00056526)FROM GREATER BRAKPAN STATION TAXI RANK LOAD,TURN LEFT INTO STATION ROAD,TURN LEFT INTO VOORTREKKER, TURN LEFT INTO VAN DER WALT STREET,TURN RIGHT INTO HENDRICK POTGIETER,PROCEED STRAIGHT INTO ATHLONE SDTREET,PROCEED STRAIGHT INTO AIRPORT ROAD DROP OFF AND LOAD,PROCEED STRAIGHT INTO JUBILEE STREET, TURN LEFT INTO LEEUWKOP ROAD,TURN ROIGHT INTO M46 WEST,TURN RIGHT INTO RAILWAY STREET,TURN RIGHT INTO GERMISTON STATION TAXI RANK DROP OFF AND LOAD AND RETURN BACK SAME ROUTE TO GREATER BRAKPAN STATION TAXI RANK.
- 7.1.1.1 CARNIVAL CITY TAXI RANK (Origin), JOHANNERSBURG CNR.WANDERERS STREET & NOORD STREET TEMPORARY ALLOCATED TAXI RANK (Destination) - GPEMM(GBTA)0816(1001ZX10020510056527)FROM CARNIVAL CASINO TAXI RANK LOAD, TURN LEFT INTO R554, TURN LEFT INTO R23, TURN LEFT N17, OFF RAMP, TURN LEFT INTO PRETORIA ROAD, TURN LEFT INTO M2, TURN LEFT JOE SLOVO DRIVE, TURN LEFT INTO ANDERSON STREET, TURN RIGHT INTO TROYE STREET DROP OFF, TURN LEFT INTO COMMISSIONER STREET DROP OFF, TURN RIGHT INTO VON WEILLEIGH STREET DROP OFF, KLEIN STREET DROP OFF, TURN LEFT PLEIN DROP OFF, TURN RIGHT INTO WANDERERS STREET DROP OFF AND LOAD IN CORNER WANDERERS AND NOORD STREET AND RETURN BACK SAME ROUTE TO CARNIVAL CITY CASINO TAXI RANK.
- 7.1.1.1 MALANDELA TAXI RANK (Origin), DUNSWART STATION TAXI RANK (Destination) -GPEMM(GBTA)0817(1002061001JS00056528)FROM MALANDELA TAXI RANK LOAD, TURN LEFT INTO ZULU, PROCEED STRAIGHT INTO 12TH ROAD, TURN LEFT INTO GELUKSDAL ROAD, TURN RIGHT INTO HEIDELBURG ROAD, TURN LEFT INTO AIRPORT ROAD, TURN RIGHT INTO BARRY MARAIS ROAD, PROCEED STRAIGHT AND JOIN COMMISSIONER DROP OFF AND LOAD, TURN LEFT INTO MAIN REEF ROAD, TURN LEFT INTO DUNSWART TAXI RANK DROP OFF AN DLOAD AND RETURN BACK SAME ROUTE TO MALANDELA TAXI RANK.
- 7.1.1.1 MALANDELA TAXI RANK (Origin), DUNSWART STATION TAXI RANK (Destination) -GPEMM(GBTA)0817A1(1002061001JS00056529)FROM MALANDELA TAXI RANK LOAD, TURN LEFT INTO ZULU, PROCEED STRAIGHT INTO 12TH ROAD, TURN LEFT INTO GELUKSDAL ROAD, TURN RIGHT INTO HEIDELBURG ROAD, TURN LEFT INTO ELSBURG ROAD, PROCEED STRAIGHT INTO CARNIVAL CITY DROP OFF, TURN RIGHT INTO VAN DYK ROAD, TURN LEFT INTO AIRPORT ROAD, TURN RIGHT INTO BARRY MARAIS ROAD, PROCEED STRAIGHT AND JOIN COMMISSIONER DROP OFF AND LOAD, TURN LEFT INTO MAIN REEF ROAD, TURN LEFT INTO DUNSWART TAXI RANK DROP OFF AN DLOAD AND RETURN BACK SAME ROUTE TO MALANDELA TAXI RANK.
- 7.1.1.1 TSAKANE MAIN TAXI RANK (Origin), VOSLOORUS TRANSFER TAXI RANK (Destination) -GPEMM(GBTA)0819(1001ZZ1001OV00056530)FROM TSAKANE MAIN TAXI RANK LOAD, TURN LEFT INTO VLAKFONTEIN ROAD, TURN LEFT INTO 12TH ROAD, TURN RIGHT INTO GELUKSDAL ROAD, TURN LEFT INTO HEIDELBERG ROAD, TURN RIGHT INTO R550, TURN RIGHT INTO DIANA ROAD, TURN RIGHT INTO R103, TUR N LEFT INTO BARRY MARAIS ROAD, TURN LET INTO VOSLOORUS TRANSFER TAXI RANLK DROP OFF AND LOAD AND RETURN BACK SAME ROUTE TO TSAKANE MAIN TAXI RANK.
- 7.1.1.1 TSAKANE MAIN TAXI RANK (Origin), VOSLOORUS TRANSFER TAXI RANK (Destination) -GPEMM(GBTA)0819A1(1001ZZ1001OV00056531)FROM TSAKANE MAIN TAXI RANK LOAD, TURN LEFT INTO VLAKFONTEIN ROAD, TURN RIGHT INTO 12TH ROAD, TURN LEFT INTO ERGO ROAD, TURN LEFT INTO SPRINGS ROAD, PROCEED STRAIGHT AND JOIN R554, TURN LEFT INTO BARRY MARAIS ROAD, TURN LEFT INTO VOSLOORUS TRANSFER TAXI RANK DROP OFF AND LOAD AND RETURN BACK SAME ROUTE TO TSAKANE MAIN TAXI RANK.
- 7.1.1.1 TSAKANE MAIN TAXI RANK (Origin), DUNSWART STATION TAXI RANK (Destination) -GPEMM(GBTA)0820(1001ZZ1001JS00056532)FROM TAXI TSAKANE MAIN RANK LOAD, TURN LEFT INTO VLAKFONTEIN ROAD, TURN RIGHT INTO 12TH ROAD, TURN LEFT INTO ERGO ROAD, TURN LEFT INTO N17, TURN RIGHT INTO HEIDELBURG ROAD, TURN LEFT INTO AIRPORT ROAD, TURN RIGHT INTO BARRY MARAIS ROAD DROP OFF, PROCEED STRAIGHT AND TURN RIGHT INTO COMMISSIONER STREET, TURN LEFT INTO

MAIN REEF ROAD, TURN LEFT INTO DUNSWART TAXI RANK DROP OFF AND LOAD AND RETURN BACK SAME ROUTE TO TSAKANE MAIN TAXI RANK.

- 7.1.1.2 BRAKPAN STATION TAXI RANK (Origin), JOHANNESBURG WANDERES MAIN RANK (Destination) -GPEMM(GBTA)0821(1001ZV1001M410056533)FROM BRAKPAN STATION TAXI RANK LOAD, TURN LEFT INTO STATION, TURN LEFT INTO VOORTREKKER ROAD, TURN LEFT INTO VAN DER WALT STREET, TURN RIGHT INTO HENDRICK PORGIETER,PROCEED STRSAIGHT AND JOIN ATHLONE ROAD,PROCEED STRAIGHT AND TURN LEFT INTO HEIDELBURG ROAD, ON RAMP INTO N17,TURN RIGHT INTO WEMMER PAN ROAD,PROCEED STRAIGHT INTO ROSETTEN ROAD DROP OFF ALONG THE ROUTE ,PROCED STRAIGHT AND JOIN VON WEILLEIGH DROP OFF,PROCED STRAIGHT AND JOIN KLEIN STREET DROP OFF,PROCEED STRAIGHT INTO WANDERERS STREET TAXI RANK DROP OFF AND LOAD AND RETURN BACK SAME ROUTE TO BRAKPAN STATION TAXI RANK.
- 7.1.1.2 TSAKANE MAIN TAXI RANK (Origin), GERMISTON STATION MAIN TAXI RANK (Destination) -GPEMM(GBTA)0822(1001ZZ1001N300056534)FROM TSAKANE MAIN TAXOI RANK LOAD, TURN LEFT INTO VLAKFONTEIN ROAD, TURN RIGHT INTO 12TH ROAD, TURN LEFT INTO ERGO ROAD, TURN LEFT INTO N17, OFF RAMP AND TURN RIGHT INTO OSBORN ROAD, TURN RIGHT OINTO ELSBURG ROAD, TURN RIGHT INTO DUNKIRK ROAD, TURN LEFT INTO RAILWAY STREET DROP OFF, TURN LEFT INTO PLANTATION ROAD, PROCEED STRAIGHT INTO GERMISTON STATION TAXI RANK AND RETURN BACK SAME ROUTE TO TSAKANE MAIN TAXI RANK.
- 7.1.1.2 TSAKANE MAIN TAXI RANK (Origin), GERMISTON STATION MAIN TAXI RANK (Destination) -GPEMM(GBTA)0822A1(1001ZZ1001N300056535)FROM TSAKANE MAIN TAXI RANK LOAD, TURN LEFT INTO VLAKFONTEIN ROAD, TURN RIGHT INTO 12TH ROAD, TURN LEFT INTO ERGO ROAD, TURN LEFT INTO SPRINGS ROAD, TURN RIGHT INTO HEIDELBERG ROAD, TURN LEFT INTO AIRPORT ROAD, PROCEED STRAIGHT AND JOIN JUBILEE ROAD, TURN LEFT INTO LEEWPOORT ROAD DROP OFF, PROCEED STRAIGHT AND TURN LEFT INTO M46 WEST, TURN RIGHT INTO RAILWAY STREET DROP OFF, TURN RIGHT INTO PLANTATION STREET PROCEED STRAIGHT INTO GERMISTON STATION TAXI RANK AND RETURN BACK SAME ROUTE TO TSAKANE MAIN TAXI RANK.,
- 7.1.1.2 TSAKANE MAIN TAXI RANK (Origin), EDENVALE TAXI RANK (Destination) -GPEMM(GBTA)0823(1001ZZ1001NK00056536)FROM TSAKANE MAIN TAXI RANK LOAD, TURN LEFT INTO VLAKFONTEIN ROAD, TURN RIGHT INTO 12TH ROAD, TURN LEFT INTO ERGO ROAD, TURN LEFT INTO SPRINGS ROAD, TURN RIGHT INTO R23 HEIDELBERG, TURN LEFT INTO N12, OFF RAMP INTO EDENVALE, ROAD, TURN RIGHT INTO VAN HENDRICK STREET, TURN RIGHT INTO 2ND AVENUE, TURN LEFT INTO VOORTREKKER ROAD, TURN RIGHT INTO HENDRICK POTGIETER STREET, PROCEED STRAIGHT TO EDENVALE WEST ROAD, TURN RIGHT INTO EDENVALE MAIN TAXI RANK DROP OFF AND LOAD AND RETURN BACK SAME ROUTE TO TSAKANE MAIN TAXI RANK.
- 7.1.1.2 BRAKPAN STATION TAXI RANK (Origin), SPRINGS STATION MAIN TAXI RANK (Destination) -GPEMM(GBTA)0824(1001ZV1001K900056537)FROM BRAKPAN STATION TAXI RANK LOAD TURN LEFT INTO STATION ROAD,TURN LEFT INTO STOFFBERG AVENUE,TURN RIGHT INTO PRINCE GEORGE AVENUE,TURN LEFT INTO MAIN REEF ROAD, TURN LEFT INTO 1ST STREET DROP OFF, TURN LEFT INTO SPRINGS STATION TAXI RANK DROP OFF AN DLOAD AND RETURN BACK SAME ROUTE TO BRAKPAN STATION TAXI RANK.
- 7.1.1.2 CARNIVAL CITY TAXI RANK (Origin), BENONI STATION TAXI RANK (Destination) -GPEMM(GBTA)0826(1001ZX1000P100056538)FROM CARNIVAL CITY TAXI RANK LOAD, TURN LEFT INTO R554, TURN LEFT INTO R23,(RANGE VIEW ROAD), TURN LEFT INTO LANCASTER STREET, TURN RIGHT INTO DAGENHAM STREET, TURN RIGHT INTO LUTON ROAD INTO BENONI STATION TAXI RANK DROP OFF AND LOAD AND RETURN BACK SAME ROUTE TO CARNIVAL CITY TAXI RANK.
- 7.1.1.2 BRAKPAN STATION TAXI RANK (Origin), BENONI STATION TAXI RANK (Destination) -GPEMM(GBTA)0827(1001ZV1000P100056539)FROM BRAKPAN STATION TAXI RANK LOAD, TURN LEFT INTO STATION ROAD, TURN LEFT INTO M56, TURN RIGHT INTO R23, TURN LEFT INTO LANCASTER ROAD, TURN RIGHT INTO DAGENHAM STREET, TURN RIGHT INTO BOLTON, TURN RIGHT INTO LUTON STREET, PROCEED STRAIGHT INTO BENONI STATION TAXI RANK DROP OFF AND LOAD AND RETURN BACK SAME ROUTE TO BRAKPAN STATION TAXI RANK.
- 7.1.1.2 BRAKPAN STATION TAXI RANK (Origin), BENONI STATION TAXI RANK (Destination) -GPEMM(GBTA)0827A1(1001ZV1000P100056540)FROM BRAKPAN STATION TAXI RANK LOAD, TURN LEFT INTO STATION ROAD, TURN RIGHT INTO VOORTREKKER STREET, TURN LEFT INTO PRINCE GEORGE AVENUE, PROCEED STRAIGHT AND JOIN MAIN REEF ROAD, TURN LEFT INTO AMPHILL ROAD DROP OFF, TURN LEFT INTO LIVERPOOL STREET, TURN RIGHT INTO LUTON ROAD, INTO BENONI TAXI RANK DROP OFF AND LOAD AND RETURN BACK SAME ROUTE TO BRAKPAN STATION TAXI RANK.

- 7.1.1.2 TSAKANE MAIN TAXI RANK (Origin), DAVEYTON MAIN TAXI RANK (Destination) -GPEMM(GBTA)0828(1001ZZ1001K000056541)FROM TSAKANE MAIN TAXI RANK LOAD, TURN LEFT INTO VLAKFONTEIN ROAD, TURN RIGHT INTO 12TH ROAD, TURN RIGHT INTO KWATHEMA ROAD, TURN RIGHT INTO SPRINGS WEST ROAD, TURN LEFT INTO PRINCE GEORGE, TURN LEFT INTO PRINCE GEORGE AVENUE, PROCEED STRAIGHT INTO M545, TURN RIGHT INTO HERALD STREET, TURN LEFT INTO ESSELEN STREET, TURN LEFT INTO DAVEYTON CIVIC TAXI RANK DROP OFF AND LOAD AND RETURN BACK SAME ROUTE TO TSAKANE MAIN TAXI RANK.
- 7.1.1.2 TSAKANE MAIN TAXI RANK (Origin), DAVEYTON CENTRAL TAXI RANK (Destination) -GPEMM(GBTA)0829(1001ZZ1001JU00056542)FROM TSAKANE PHOLOSONG TAXI RANK LOAD, TURN RIGHT INTO NDABA STREET, TURN RIGHT INTO 12TH ROAD, TURN LEFT INTO GELUKSDAL ROAD, TURN LETF INTO RHEUMANELLA CRESENT, PROCEED STRAIGHT INTO UITTOG AVENUE, TURN LEFTINTO GELUKSDAL ROAD, TURN RIGHT INTO HEIDELBURG ROAD, TURN RIGHT INTO MODDER ROAD, TURN LEFT INTO MAIN REEF ROAD, PROCEED STRAIGHT INTO EISELLEN STREET, PROCEED STRAIGHT INTO DAVEYTON CIVIC RANK DROP OFF AND LOAD AND RETURN BACK SAME ROUTE TO TSAKANE PHOLOSONG TAXI RANK.
- 7.1.1.3 BRAKPAN STATION TAXI RANK (Origin), Duduza (Duduza) (Destination) -GPEMM(GBTA)0830(1001ZV1000OA00056543)FROM BRAKPAN STATION TAXI RANK LOAD, TURN RIGHT INTO STATION ROAD, TURN RIGHT INTO STOFFBERG ROAD, PROCEED STRAIGHTAND TURTN LEFT INTO GOODS ROAD, TURN LEFT INTO LEMMER ROAD, TURN RIGHT ERGO ROAD, TURN RIGHT INTO 12TH ROAD, TURN LEFT INTO VLAKFONTEIN ROAD, TURN RIGHT INTO SONNERSTRAL ROAD, TURN LEFT INTO NDUDULA STREET DROP OFF, TURN LEFT INTO NALA STREET DROP OFF, TURN RIGHT INTO LEKOPE STREET DROP OFF, PROCEED STRAIGHT INTO JACOBS STREET DROP OFF AND RETURN BACK SAME ROUTE TO BRAKPAN STATION TAXI RANK.
- 7.1.1.3 BRAKPAN STATION TAXI RANK (Origin), BENONI MARKET TAXI RANK (Destination) -GPEMM(GBTA)0831(1001ZV1001K200056545)FROMB RAKPAN STATION TAXI RANK LOAD, TURN LEFT INTO STATION ROAD, TURN RIGHT INTO VOORTREKKER STREET, PROCEED STRAIGHT AND TURN LEFT PRINCE GEORGE, PROCEED STRAIGHT AND JOIN MAIN REEF ROAD, PROCEED STRAIGHT INOT NEW MODDER ROAD, TURN LEFT INTO AMPTHILL AVENUE, TURN LEFT INTO KIMBLETON AVENUE, PROCEED STRAIGHT AND JOIN LIVERPOOL ROAD, TURN RIGHT INTO LUTON, INTO BENONI MARKET TAXI RANK DROP OFF AND LOAD AND RETURN BACK SAME ROUTE TO BRAKPAN STATION TAXI RANK.
- 7.1.1.3 BRAKPAN STATION TAXI RANK (Origin), DAVEYTON CENTRAL TAXI RANK (Destination) -GPEMM(GBTA)0832(1001ZV1001JU00056546)FROM BRAKPAN STATION TAXI RANK LOAD, TURN LEFT INTO STATION ROAD, TURN RIGHT INTO VOORTREKKER STREET, TURN RIGHT INTO HOSPITAL STREET, TURN RIGHT INTO MAINREEF ROAD, TURN LEFT INTO KINGSWAY STREET, TURN RIGHT INTO HERALD STREET, PROCEED STRAIGGHT AND TURN LEFT INTO ESSELEN TURN LEFT INTO DAVEYTON CIVIC TAXI RANK DROP OFF AND LOAD AND RETURN BACK SAME ROUTE TO BRAKPAN STATION TAXI RANK.
- 7.1.1.3 TSAKANE MAIN TAXI RANK (Origin), KEMPTON PARK STATION TAXI RANK (Destination) -GPEMM(GBTA)0833(1001ZZ1001K600056547)FROM TSAKANE MAIN TAXI RANK LOAD, TURN LEFT INTO VLAKFONTEIN ROAD, TURN RIGHT INTO 12TH ROAD, TURN LEFT INTO ERGO ROAD, TURN LEFT INTO SPRINGS ROAD, TURN RIGHT INTO M45, TURN RIGHT INTO R23, PROCEED STRAIGHT INTO O.RELLY MERRY STREET, TURN RIGHT INTO GREAT NORTH STREET, PROCEED STRAIGHT INTO NORTH ROAD, PROCEED STRAIGHT AND JOIN PRETORIA ROAD, PROCEED STRAIGHT INTO V.R SWART DROP OFF, PROCEED STRAIGHT AND JOIN ZUURFONTEIN ROAD, PROCEED STRAIGHT INTO KEMPTON PARK STATION TAXI RANK DROP OFF AND LOAD AND RETURN BACK SAME ROUTE TO TSAKANE MAIN TAXI RANK.
- 7.1.1.3 Geluksdal (Geluksdal Rank) (Origin), SPRINGS STATION MAIN TAXI RANK (Destination) -GPEMM(GBTA)0834(1000OE1001K900056548)FROM GELUKSDAL TEMPORARY ALLOCATED TAXI RANK LOAD,TURN LEFT INTO GELUKSDAL ROAD, TURN LEFT INTO 12TH ROAD,TURN RIGHT INTO KWA-THEMA ROAD, TURN RIGHT INTO SPRINGS WEST ROAD,TURN LEFT INTO 2ND STREET,TURN LEFT INTO 2ND AVENUE,TURN RIGHT INTO 1ST STREET,TURN LEFT INTO SPRING STATION TAXI RANK DROP OFF AND LOAD AND RETURN BACK SAME ROUTE TO GELUKSDAL TEMPORARY ALLOCATED TAXI RANK.
- 7.1.1.3 TSAKANE MAIN TAXI RANK (Origin), BRAKPAN STATION TAXI RANK (Destination) -GPEMM(GBTA)0835(1001ZZ1001ZV00056549)FROM TSAKANE TOWNSHIP LOAD,PROCEED STRAIGHT AND JOIN GELUKSDAL ROAD DROP OFF AND LOAD,TURN RIGHT INTO HEIDELBURG ROAD DROP OFF AND LOAD,PROCEED STRAIGHT INTO DALPARK EXTENSION 1 DROP OFF AND LOAD,PROCEED STRAIGHT INTO MINNERBRON, PROCEED STRAIGHT INTO DALPARK EXTENSION 6 DROP OFF AND LOAD, PROCEED STRAIGHT INTO LACHVILLE DROP OFF AND LOAD, PROCEED STRAIGHT INTO BRENDHEST DROP OFF AND LOAD, PROCEED STRAIGHT INTO STATE MINES DROP OFF AND LOAD, AND RETURN BACK SAME ROUTE TO TSAKANE TOWNSHIP.
- 7.1.1.3 TSAKANE MAIN TAXI RANK (Origin), ALBERTON PADSTOW TAXI RANK (Destination) -GPEMM(GBTA)0836(1001ZZ1001OP00056550)FROM TSAKANE TOWNSHIP LOAD,TURN LEFT INTO ZULU STREET,PROCEED STRAIGHT AND JOIN 12TH ROAD,TURN LEFT INTO GELUKSDAL ROAD,TURN RIGHT INTO HEIDELBURG ROAD,TURN LEFT INTO ELSBURG ROAD R554,TURN LEFT INTO HEIDELBURG ROAD,TURN 34

RIGHT INTO PADSTON STREET, TURN LEFT INTO PADSTONE TAXI RANK DROP OFF AND LOAD AND RETURN BACK SAME ROUTE TO TSAKANE TOWNSHIP.

5) 1 x 15 (Seating)

3) 4054 MALANDELA STR, TSAKANE, BRAKPAN, 1550 GREATER BRAKPAN TAXI ASSOCIATION

Gazette Number: GPG110 (09 Apr 2014)

7.1.1.3 CARNIVAL CITY TAXI RANK (Origin), ALBERTON PADSTOW TAXI RANK (Destination) -GPEMM(GBTA)0837(1001ZX1001OP00056551)FROM CARNIVAL CITY CASINO TAXI RANK,TURN RIGHT INTO R554,TURN LEFT INTO HEIDELBURG ROAD,TURN RIGHT INTO PADSTONE STREET, TU RN LEFT INTO PADSTON TAXI RANK DROP OFF AND LOAD AND RETURN BACK SAME ROUTE TO TSAKANE TOWNSHIP.

1) AOGPGP0114705 2)	M J MSIZA 6510245288081
5	

- 4) LGPGP0134636 Transfer of OL
- 6)
- 7.1.) Proposed List of Routes
- 7.1.1.) Minibus taxi-type service
- 7.1.1.1. GELUKSDAL BLUE TAXI RANK (Origin), BRAKPAN STATION TAXI RANK (Destination) -GPEMM(GBTA)0804(1001ZW1001ZV00056514)FROM GELUKSDAL BLUE TAXI RANK LOAD, PROCEED STRAIGHT INTO UITTOG AVENUE, TURN RIGHT GELUKSDAL ROAD, TURN LEFT INTO 12TH ROAD DROP OFF AND LOAD ALONG THE ROUTE, TURN LEFT INTO ERGO ROAD DROP OFF AND LOAD ALONG THE ROUTE, PROCEED STRAIGHT AND JOIN LEMMER ROAD DROP OFF AND LOAD ALONG THE ROUTE, TURN RIGHT INTO GOODS ROAD DROP OFF AND LOAD ALONG THE ROUTE ,TURN RIGHT INTO STOFFBERG AVENUE DROP OFF AND LOAD ALONG THE ROUTE ,PROCEED STRAIGHT AND TURN LEFT INTO CAVENDISH AVENUE ROP OFF AND LOAD ALONG THE ROUTE ,PROCEED STRAIGHT AND TURN LEFT INTO CAVENDISH AVENUE ROP OFF AND LOAD ,TURN LEFT INTO VOORTREKKER STREET DROP OFF AND LOAD,PROCEED STRAIGHT AND TURN LEFT INTO STATION ROAD DROP OFF AND LOAD,PROCEED STRAIGHT INTO BRAKPAN STATION TAXI RANK DROP OFF AND LOAD AND RETURN BACK SAME ROUTE TO GELUKSDAL BLUE TAXI RANK.
- 7.1.1.2. GELUKSDAL BLUE TAXI RANK (Origin), BRAKPAN STATION TAXI RANK (Destination) -GPEMM(GBTA)0804A1(1001ZW1001ZV00056515)FROM GELUKSDAL BLUE TAXI RANK TAXI LOAD, PROCEED STRAIGHT INTO UITTOG AVENUE, TURN RIGHT INTO RHEUMANELLA DRIVE, TURN LEFT INTO GELUKSDAL ROAD, TURN RIGHT INTO HEIDELBERG ROAD, TURN RIGHT INTO KOOT STREET DROP OFF AND LOAD, PROCEED STRAIGHT AND JOIN DENNER ROAD, DROP OFF AND LOAD, PROCED STRAIGHT AND JOIN GOODS ROAD, TURN RIGHT INTO STOFFBERG AVENUE DROP OFF AND LOAD ALONG THE ROUTE, PROCEED STRAIGHT AND TURN LEFT INTO CAVENDISH AVENUE ROP OFF AND LOAD, TURN LEFT INTO VOORTREKKER STREET DROP OFF AND LOAD, PROCEED STRIAGHT AND TURN LEFT INTO STATION ROAD DROP OFF AND LOAD, PROCEED STRAIGHT INTO BRAKPAN STATION TAXI RANK DROP OFF AND LOAD AND RETURN BACK SAME ROUTE TO GELUKSDAL BLUE TAXI RANK.
 - В
- 7.1.1.3. GELUKSDAL BLUE TAXI RANK (Origin), BRAKPAN STATION TAXI RANK (Destination) -GPEMM(GBTA)0804A2(1001ZW1001ZV00056516)FROM GELUKSDAL BLUE TAXI RANK TAXI LOAD, PROCEED STRAIGHT INTO UITTOG AVENUE, TURN RIGHT INTO RUTH FIRST STREET,TURN RIGHT INTI KENNETH WILLIAMS DRIVE,TUTRN LEFT INTO RHEUMANELLA DRIVE,TURN LEFT INTO GELUKSDAL ROAD,TURN RIGHT INTO HEIDELBERG ROAD,TURN RIGHT INTO KOOT STREET DROP OFF AND LOAD,PROCEED STRAIGHT AND JOIN DENNER ROAD,DROP OFF AND LOAD,PROCED STRAIGHT AND JOIN GOODS ROAD, TURN RIGHT INTO STOFFBERG AVENUE DROP OFF AND LOAD,PROCED STRAIGHT AND JOIN GOODS ROAD, TURN RIGHT INTO CAVENDISH AVENUE ROP OFF AND LOAD,TURN LEFT INTO VOORTREKKER STREET DROP OFF AND LOAD,PROCEED STRAIGHT AND TURN LEFT INTO STATION ROAD DROP OFF AND LOAD,PROCEED STRAIGHT INTO BRAKPAN STATION TAXI RANK DROP OFF AND LOAD AND RETURN BACK SAME ROUTE TO GELUKSDAL BLUE TAXI RANK.
- 7.1.1.4. GELUKSDAL BLUE TAXI RANK (Origin), CARNIVAL CITY TAXI RANK (Destination) -GPEMM(GBTA)0805(1001ZW1001ZX00056517)FROM GELUKSDAL BLUE TAXI RANK TAXI LOAD,PROCEED STRAIGHT INTO UITTOG AVENUE,TURN LEFT INTO GELUKSDAL ROAD,PROCEED STRAIGHT AND TURN RIGHT INTO HEIDELBURG ROAD,TURN LEFT INTO AIRPORT ROAD DROP OFF,PROCEED STRAIGHT AND TURN LEFT INTO ELSBURG ROAD,TURN RIGHT INTO CARNIVAL CITY TAXI RANK DROP OFF AND LOAD AND RETURN BACK SAME ROUTE TO GELUKSDAL BLUE TAXI RANK.
- 7.1.1.5. GELUKSDAL BLUE TAXI RANK (Origin), DUNSWART STATION TAXI RANK (Destination) -GPEMM(GBTA)0806(1001ZW1001JS00056518)FROM GELUKSDAL BLUE TAXI RANK TAXI LOAD,PROCEED STRAIGHT INTO UITTOG AVENUE,TURN LEFT INTO GELUKSDAL ROAD,TURN RIGHT INTO HEILDELBURG ROAD PROCEED STRAIGHT AND TURN LEFT INTO AIRPORT ROAD DROP OFF AND LOAD,TURN RIGHT INTO VAN DYK ROAD,PROCEED STRAIGHT INTO BARRY MARAIS DRIVE ,TURN RIGHT COMMISSIONER STREET

DROP OFF, TURN LEFT INTO MAIN REEF ROAD TURN LEFT INTO DUNSWART STATION TAXI RANK DROP OFF AND LOAD AND RETURN BACK SAME ROUTE TO GELUKSDAL BLUE TAXI RANK .

- 7.1.1.6. TSAKANE MAIN TAXI RANK (Origin), HEIDELBERG TAXI RANK* (Destination) -GPEMM(GBTA)0808(1001ZZ1001WM10056519)FROM TSAKANE TAXI RANK LOAD, PROCEED STRAIGHT AND JOIN GELUKSDAL ROAD, TURN LEFT INTO R23, TURN LEFT INTO LOUW STREET, TURN RIGHT INTO JACOBS STREET, TURN LEFT INTO VOORTREKKER STREET, PROCEED STRAIGHT INTO HEIDELBERG TAXI RANK DROP OFF AND LOAD AND RETURN BACK SAME ROUTE TO TSAKANE TAXI RANK.
- 7.1.1.7. BRAKPAN STATION TAXI RANK (Origin), BOSMAN STATION MAIN TAXI RANK (Destination) -GPEMM(GBTA)0809(1001ZV1001RS10056520)FROM BRAKPAN STATION TAXI RANK LOAD, TURN LEFT INTO STATION ROAD, PROCEED STRAIGHT INTO MAIN REEF ROAD, TURN RIGHT INTO SNAKE ROAD, TURN LEFT INTO PRETORIA ROAD, TURN RIGHT INTO GREAT NORTH ROAD ,PROCEED STRAIGHT AND TURN RIGHT INTO BRAND WOOD PARK, TURN RIGHT INTO R21,PROCEED STRAIGHT AND JOIN VAN DER WALT STREET, TURN LEFT INTO RAILWAY STREET, TURN RIGHT INTO BOSMAN STREET,PROCEED STRAIGHT INTO PRETORIA STATION BOSMAN TAXI RANK DROP OFF AND LOAD AND RETURN BACK SAME ROUTE TO BRAKPAN STATION TAXI RANK.
- 7.1.1.8. BRAKPAN STATION TAXI RANK (Origin), PRETORIA PUTLA TAXI RANK (Destination) -GPEMM(GBTA)0810(1001ZV10020410056521)FROM BRAKPAN STATION TAXI RANK LOAD, TURN LEFT STATION ROAD, PROCEED STRAIGHT INTO MAIN REEF ROAD, TURN RIGHT INTO SNAKE ROAD, TURN LEFT INTO PRETORIA ROAD, TURN RIGHT INTO GREAT NORTH ROAD, PROCEED STRAIGHT AND TURN RIGHT INTO BRAND WOOD PARK, TURN RIGHT INTO R21, PROCEED STRAIGHT AND JOIN VAN DER WALT STREET, TURN RIGHT INTO BOOM STREET, TURN LEFT INTO H.F. VERWOERD ROAD, TURN RIGHT INTO PUTLA TAXI RANK DROP OFF AND LOAD AND RETURN BACK SAME ROUTE TO BRAKPAN STATION TAXI RANK
- 7.1.1.9. BRAKPAN STATION TAXI RANK (Origin), PRETORIA PUTLA TAXI RANK (Destination) -GPEMM(GBTA)0810A1(1001ZV10020410056522)FROM BRAKPAN STATION TAXI RANK LOAD, TURN LEFT STATION ROAD, PROCEED STRAIGHT INTO MAIN REEF ROAD, TURN RIGHT INTO SNAKE ROAD, TURN LEFT INTO PRETORIA ROAD, TURN RIGHT INTO GREAT NORTH ROAD , PROCEED STRAIGHT AND TURN RIGHT INTO BRAND WOOD PARK, TURN RIGHT INTO R23, PROCEED STRAIGHT AND TURN RIGHT INTO PRETORIA ROAD, DROP OFF AT OAKMOOR EAST TAXI RANK, PROCEED STRAIGHT AND TURN RIGHT INTO OLIFANTSFONTEIN ROAD, ON RAMP INTO R21, PROCEED STRAIGHT AND JOIN VAN DER WALT STREET, TURN RIGHT INTO BOOM STREET, TURN LEFT INTO H.F. VERWOERD ROAD , TURN RIGHT INTO PUTLA TAXI RANK DROP OFF AND LOAD AND RETURN BACK SAME ROUTE TO BRAKPAN STATION TAXI RANK.
- 7.1.1.1 TSAKANE MAIN TAXI RANK (Origin), MEYERTON TAXI RANK (MEYERTON) (Destination) -GPEMM(GBTA)0811(1001ZZ10002J10056523)FROM TSAKANE MAIN TAXI RANK TURN RIGHT INTO BLACK ROAD,TURN RIGHT INTO NDABA STREET,PROCEED STRAIGHT INTO 12TH ROAD,TURN LEFT INTO GELUKSDAL ROAD,TURN LEFT INTO HEIDELBURG ROAD,PROCEED STRAIGHT AND TURN RIGHT INTO R550,TURN LEFT INTO M6,PROCEED STRAIGHT INTO DALESIDE DROP OFF,PROCEED STRAIGHT INTO MEYERTON TAXI RANK DROP OFF AND LOAD AND RETURN BACK SAME ROUTE TO TSAKANE MAIN TAXI RANK.
- 7.1.1.1 TSAKANE MAIN TAXI RANK (Origin), BRAKPAN STATION TAXI RANK (Destination) -GPEMM(GBTA)0812(1001ZZ1001ZV00056524)FROM TSAKANE TOWNSHIP PROCEED STRAIGHT INTO BLACK ROAD,TURN LEFT INTO VLAKFONTEIN DROP OFF AND LOAD, ,TURN RIGHT INTO 12TH ROAD DROP OFF AND LOAD,TURN LEFT INTO ERGO ROAD DROP OFF AND LOAD ,TURN LEFT INTO LEMMER ROAD DROP OFF AND LOAD,TURN RIGHT INTO GOODS ROAD DROP OFF AND LOAD,TURN RIGHT INTO STOFBERG ROAD,TURN LEFT INTO CAVENDISH ROAD DROP OFF AND LOAD,TURN LEFT INTO VOORTREKKER DROP OFF,TURN LEFT INTOO STATION ROAD DROP OFF,PROCEED STRAIGHT INTO BRAKPAN STATION TAXI RANK DROP OFF AND LOD AND RETURN BACK SAME ROUTE TO TSAKANE TOWNSHIP.
- 7.1.1.1 TSAKANE MAIN TAXI RANK (Origin), BRAKPAN STATION TAXI RANK (Destination) -GPEMM(GBTA)0812A1(1001ZZ1001ZV00056525)FROM TSAKANE TOWNSHIP PROCEED STRAIGHT INTO BLACK ROAD,TURN LEFT INTO VLAKFONTEIN DROP OFF AND LOAD, TURN RIGHT INTO 12TH ROAD DROP OFF AND LOAD,TURN RIGHT INTO KWA THEMA ROAD,PROCEED STRAIGHT AND JOIN RIETVILLE, TURNN LEFT INTO PRINCE GEORGE STREET DROP OFF AND LOAD,TURN LEFT INTO STOFFBERG STREET,TURN RIGHT INTO STATION ROAD,PROCEED STRAIGHT INTO BRAKPAN STATION TAXI RANK DROP OFF AND LOAD AND RETURN BACK SAME ROUTE TO TSAKANE TOWNSHIP..
- 7.1.1.1 BRAKPAN STATION TAXI RANK (Origin), GERMISTON MAIN TAXI RANK (Destination) -GPEMM(GBTA)0815(1001ZV1001MM00056526)FROM GREATER BRAKPAN STATION TAXI RANK LOAD, TURN LEFT INTO STATION ROAD, TURN LEFT INTO VOORTREKKER, TURN LEFT INTO VAN DER WALT STREET, TURN RIGHT INTO HENDRICK POTGIETER, PROCEED STRAIGHT INTO ATHLONE SDTREET, PROCEED STRAIGHT

INTO AIRPORT ROAD DROP OFF AND LOAD, PROCEED STRAIGHT INTO JUBILEE STREET, TURN LEFT INTO LEEUWKOP ROAD, TURN ROIGHT INTO M46 WEST, TURN RIGHT INTO RAILWAY STREET, TURN RIGHT INTO GERMISTON STATION TAXI RANK DROP OFF AND LOAD AND RETURN BACK SAME ROUTE TO GREATER BRAKPAN STATION TAXI RANK.

- 7.1.1.1 CARNIVAL CITY TAXI RANK (Origin), JOHANNERSBURG CNR.WANDERERS STREET & NOORD STREET TEMPORARY ALLOCATED TAXI RANK (Destination) - GPEMM(GBTA)0816(1001ZX10020510056527)FROM CARNIVAL CASINO TAXI RANK LOAD,TURN LEFT INTO R554,TURN LEFT INTO R23,TURN LEFT N17, OFF RAMP,TURN LEFT INTO PRETORIA ROAD,TURN LEFT INTO M2,TURN LEFT JOE SLOVO DRIVE,TURN LEFT INTO ANDERSON STREET,TURN RIGHT INTO TROYE STREET DROP OFF,TURN LEFT INTO COMMISSIONER STREET DROP OFF, TURN RIGHT INTO VON WEILLEIGH STREET DROP OFF, KLEIN STREET DROP OFF,TURN LEFT PLEIN DROP OFF, TURN RIGHT INTO WANDERERS STREET DROP OFF AND LOAD IN CORNER WANDERERS AND NOORD STREET AND RETURN BACK SAME ROUTE TO CARNIVAL CITY CASINO TAXI RANK.
- 7.1.1.1 MALANDELA TAXI RANK (Origin), DUNSWART STATION TAXI RANK (Destination) -GPEMM(GBTA)0817(1002061001JS00056528)FROM MALANDELA TAXI RANK LOAD, TURN LEFT INTO ZULU, PROCEED STRAIGHT INTO 12TH ROAD, TURN LEFT INTO GELUKSDAL ROAD, TURN RIGHT INTO HEIDELBURG ROAD, TURN LEFT INTO AIRPORT ROAD, TURN RIGHT INTO BARRY MARAIS ROAD, PROCEED STRAIGHT AND JOIN COMMISSIONER DROP OFF AND LOAD, TURN LEFT INTO MAIN REEF ROAD, TURN LEFT INTO DUNSWART TAXI RANK DROP OFF AN DLOAD AND RETURN BACK SAME ROUTE TO MALANDELA TAXI RANK.
- 7.1.1.1 MALANDELA TAXI RANK (Origin), DUNSWART STATION TAXI RANK (Destination) -GPEMM(GBTA)0817A1(1002061001JS00056529)FROM MALANDELA TAXI RANK LOAD, TURN LEFT INTO ZULU, PROCEED STRAIGHT INTO 12TH ROAD, TURN LEFT INTO GELUKSDAL ROAD, TURN RIGHT INTO HEIDELBURG ROAD, TURN LEFT INTO ELSBURG ROAD, PROCEED STRAIGHT INTO CARNIVAL CITY DROP OFF, TURN RIGHT INTO VAN DYK ROAD, TURN LEFT INTO AIRPORT ROAD, TURN RIGHT INTO BARRY MARAIS ROAD, PROCEED STRAIGHT AND JOIN COMMISSIONER DROP OFF AND LOAD, TURN LEFT INTO MAIN REEF ROAD, TURN LEFT INTO DUNSWART TAXI RANK DROP OFF AN DLOAD AND RETURN BACK SAME ROUTE TO MALANDELA TAXI RANK.
- 7.1.1.1 TSAKANE MAIN TAXI RANK (Origin), VOSLOORUS TRANSFER TAXI RANK (Destination) -GPEMM(GBTA)0819(1001ZZ1001OV00056530)FROM TSAKANE MAIN TAXI RANK LOAD, TURN LEFT INTO VLAKFONTEIN ROAD, TURN LEFT INTO 12TH ROAD, TURN RIGHT INTO GELUKSDAL ROAD, TURN LEFT INTO HEIDELBERG ROAD, TURN RIGHT INTO R550, TURN RIGHT INTO DIANA ROAD, TURN RIGHT INTO R103, TUR N LEFT INTO BARRY MARAIS ROAD, TURN LET INTO VOSLOORUS TRANSFER TAXI RANLK DROP OFF AND LOAD AND RETURN BACK SAME ROUTE TO TSAKANE MAIN TAXI RANK.
- 7.1.1.1 TSAKANE MAIN TAXI RANK (Origin), VOSLOORUS TRANSFER TAXI RANK (Destination) -GPEMM(GBTA)0819A1(1001ZZ1001OV00056531)FROM TSAKANE MAIN TAXI RANK LOAD, TURN LEFT INTO VLAKFONTEIN ROAD, TURN RIGHT INTO 12TH ROAD, TURN LEFT INTO ERGO ROAD, TURN LEFT INTO SPRINGS ROAD, PROCEED STRAIGHT AND JOIN R554, TURN LEFT INTO BARRY MARAIS ROAD, TURN LEFT INTO VOSLOORUS TRANSFER TAXI RANK DROP OFF AND LOAD AND RETURN BACK SAME ROUTE TO TSAKANE MAIN TAXI RANK.
- 7.1.1.1 TSAKANE MAIN TAXI RANK (Origin), DUNSWART STATION TAXI RANK (Destination) -GPEMM(GBTA)0820(1001ZZ1001JS00056532)FROM TAXI TSAKANE MAIN RANK LOAD, TURN LEFT INTO VLAKFONTEIN ROAD, TURN RIGHT INTO 12TH ROAD, TURN LEFT INTO ERGO ROAD, TURN LEFT INTO N17, TURN RIGHT INTO HEIDELBURG ROAD, TURN LEFT INTO AIRPORT ROAD, TURN RIGHT INTO BARRY MARAIS ROAD DROP OFF, PROCEED STRAIGHT AND TURN RIGHT INTO COMMISSIONER STREET, TURN LEFT INTO MAIN REEF ROAD, TURN LEFT INTO DUNSWART TAXI RANK DROP OFF AND LOAD AND RETURN BACK SAME ROUTE TO TSAKANE MAIN TAXI RANK.
- 7.1.1.2 BRAKPAN STATION TAXI RANK (Origin), JOHANNESBURG WANDERES MAIN RANK (Destination) -GPEMM(GBTA)0821(1001ZV1001M410056533)FROM BRAKPAN STATION TAXI RANK LOAD, TURN LEFT INTO STATION, TURN LEFT INTO VOORTREKKER ROAD, TURN LEFT INTO VAN DER WALT STREET, TURN RIGHT INTO HENDRICK PORGIETER, PROCEED STRSAIGHT AND JOIN ATHLONE ROAD, PROCEED STRAIGHT AND TURN LEFT INTO HEIDELBURG ROAD, ON RAMP INTO N17, TURN RIGHT INTO WEMMER PAN ROAD, PROCEED STRAIGHT INTO ROSETTEN ROAD DROP OFF ALONG THE ROUTE , PROCED STRAIGHT AND JOIN VON WEILLEIGH DROP OFF, PROCED STRAIGHT AND JOIN KLEIN STREET DROP OFF, PROCEED STRAIGHT INTO WANDERERS STREET TAXI RANK DROP OFF AND LOAD AND RETURN BACK SAME ROUTE TO BRAKPAN STATION TAXI RANK.
- 7.1.1.2 TSAKANE MAIN TAXI RANK (Origin), GERMISTON STATION MAIN TAXI RANK (Destination) -GPEMM(GBTA)0822(1001ZZ1001N300056534)FROM TSAKANE MAIN TAXOI RANK LOAD, TURN LEFT INTO VLAKFONTEIN ROAD, TURN RIGHT INTO 12TH ROAD, TURN LEFT INTO ERGO ROAD, TURN LEFT INTO N17, OFF RAMP AND TURN RIGHT INTO OSBORN ROAD, TURN RIGHT OINTO ELSBURG ROAD, TURN RIGHT INTO DUNKIRK ROAD, TURN LEFT INTO RAILWAY STREET DROP OFF, TURN LEFT INTO PLANTATION

ROAD, PROCEED STRAIGHT INTO GERMISTON STATION TAXI RANK AND RETURN BACK SAME ROUTE TO TSAKANE MAIN TAXI RANK.

- 7.1.1.2 TSAKANE MAIN TAXI RANK (Origin), GERMISTON STATION MAIN TAXI RANK (Destination) -GPEMM(GBTA)0822A1(1001ZZ1001N300056535)FROM TSAKANE MAIN TAXI RANK LOAD,TURN LEFT INTO VLAKFONTEIN ROAD,TURN RIGHT INTO 12TH ROAD,TURN LEFT INTO ERGO ROAD,TURN LEFT INTO SPRINGS ROAD,TURN RIGHT INTO HEIDELBERG ROAD,TURN LEFT INTO AIRPORT ROAD, PROCEED STRAIGHT AND JOIN JUBILEE ROAD,TURN LEFT INTO LEEWPOORT ROAD DROP OFF, PROCEED STRAIGHT AND TURN LEFT INTO M46 WEST,TURN RIGHT INTO RAILWAY STREET DROP OFF,TURN RIGHT INTO PLANTATION STREET PROCEED STRAIGHT INTO GERMISTON STATION TAXI RANK AND RETURN BACK SAME ROUTE TO TSAKANE MAIN TAXI RANK.,
- 7.1.1.2 TSAKANE MAIN TAXI RANK (Origin), EDENVALE TAXI RANK (Destination) -GPEMM(GBTA)0823(1001ZZ1001NK00056536)FROM TSAKANE MAIN TAXI RANK LOAD, TURN LEFT INTO VLAKFONTEIN ROAD, TURN RIGHT INTO 12TH ROAD, TURN LEFT INTO ERGO ROAD, TURN LEFT INTO SPRINGS ROAD, TURN RIGHT INTO R23 HEIDELBERG, TURN LEFT INTO N12, OFF RAMP INTO EDENVALE, ROAD, TURN RIGHT INTO VAN HENDRICK STREET, TURN RIGHT INTO 2ND AVENUE, TURN LEFT INTO VOORTREKKER ROAD, TURN RIGHT INTO HENDRICK POTGIETER STREET, PROCEED STRAIGHT TO EDENVALE WEST ROAD, TURN RIGHT INTO EDENVALE MAIN TAXI RANK DROP OFF AND LOAD AND RETURN BACK SAME ROUTE TO TSAKANE MAIN TAXI RANK.
- 7.1.1.2 BRAKPAN STATION TAXI RANK (Origin), SPRINGS STATION MAIN TAXI RANK (Destination) -GPEMM(GBTA)0824(1001ZV1001K900056537)FROM BRAKPAN STATION TAXI RANK LOAD TURN LEFT INTO STATION ROAD,TURN LEFT INTO STOFFBERG AVENUE,TURN RIGHT INTO PRINCE GEORGE AVENUE,TURN LEFT INTO MAIN REEF ROAD, TURN LEFT INTO 1ST STREET DROP OFF, TURN LEFT INTO SPRINGS STATION TAXI RANK DROP OFF AN DLOAD AND RETURN BACK SAME ROUTE TO BRAKPAN STATION TAXI RANK .
- 7.1.1.2 CARNIVAL CITY TAXI RANK (Origin), BENONI STATION TAXI RANK (Destination) -GPEMM(GBTA)0826(1001ZX1000P100056538)FROM CARNIVAL CITY TAXI RANK LOAD, TURN LEFT INTO R554, TURN LEFT INTO R23,(RANGE VIEW ROAD), TURN LEFT INTO LANCASTER STREET, TURN RIGHT INTO DAGENHAM STREET, TURN RIGHT INTO LUTON ROAD INTO BENONI STATION TAXI RANK DROP OFF AND LOAD AND RETURN BACK SAME ROUTE TO CARNIVAL CITY TAXI RANK.
- 7.1.1.2 BRAKPAN STATION TAXI RANK (Origin), BENONI STATION TAXI RANK (Destination) -GPEMM(GBTA)0827(1001ZV1000P100056539)FROM BRAKPAN STATION TAXI RANK LOAD, TURN LEFT INTO STATION ROAD, TURN LEFT INTO M56, TURN RIGHT INTO R23, TURN LEFT INTO LANCASTER ROAD, TURN RIGHT INTO DAGENHAM STREET, TURN RIGHT INTO BOLTON, TURN RIGHT INTO LUTON STREET, PROCEED STRAIGHT INTO BENONI STATION TAXI RANK DROP OFF AND LOAD AND RETURN BACK SAME ROUTE TO BRAKPAN STATION TAXI RANK.
- 7.1.1.2 BRAKPAN STATION TAXI RANK (Origin), BENONI STATION TAXI RANK (Destination) -GPEMM(GBTA)0827A1(1001ZV1000P100056540)FROM BRAKPAN STATION TAXI RANK LOAD, TURN LEFT INTO STATION ROAD, TURN RIGHT INTO VOORTREKKER STREET, TURN LEFT INTO PRINCE GEORGE AVENUE, PROCEED STRAIGHT AND JOIN MAIN REEF ROAD, TURN LEFT INTO AMPHILL ROAD DROP OFF, TURN LEFT INTO LIVERPOOL STREET, TURN RIGHT INTO LUTON ROAD, INTO BENONI TAXI RANK DROP OFF AND LOAD AND RETURN BACK SAME ROUTE TO BRAKPAN STATION TAXI RANK.
- 7.1.1.2 TSAKANE MAIN TAXI RANK (Origin), DAVEYTON MAIN TAXI RANK (Destination) -GPEMM(GBTA)0828(1001ZZ1001K000056541)FROM TSAKANE MAIN TAXI RANK LOAD, TURN LEFT INTO VLAKFONTEIN ROAD, TURN RIGHT INTO 12TH ROAD, TURN RIGHT INTO KWATHEMA ROAD, TURN RIGHT INTO SPRINGS WEST ROAD, TURN LEFT INTO PRINCE GEORGE, TURN LEFT INTO PRINCE GEORGE AVENUE, PROCEED STRAIGHT INTO M545, TURN RIGHT INTO HERALD STREET, TURN LEFT INTO ESSELEN STREET, TURN LEFT INTO DAVEYTON CIVIC TAXI RANK DROP OFF AND LOAD AND RETURN BACK SAME ROUTE TO TSAKANE MAIN TAXI RANK.
- 7.1.1.2 TSAKANE MAIN TAXI RANK (Origin), DAVEYTON CENTRAL TAXI RANK (Destination) -GPEMM(GBTA)0829(1001ZZ1001JU00056542)FROM TSAKANE PHOLOSONG TAXI RANK LOAD, TURN RIGHT INTO NDABA STREET, TURN RIGHT INTO 12TH ROAD, TURN LEFT INTO GELUKSDAL ROAD, TURN LEFT INTO RHEUMANELLA CRESENT, PROCEED STRAIGHT INTO UITTOG AVENUE, TURN LEFTINTO GELUKSDAL ROAD, TURN RIGHT INTO HEIDELBURG ROAD, TURN RIGHT INTO MODDER ROAD, TURN LEFT INTO MAIN REEF ROAD, PROCEED STRAIGHT INTO EISELLEN STREET, PROCEED STRAIGHT INTO DAVEYTON CIVIC RANK DROP OFF AND LOAD AND RETURN BACK SAME ROUTE TO TSAKANE PHOLOSONG TAXI RANK.
- 7.1.1.3 BRAKPAN STATION TAXI RANK (Origin), Duduza (Duduza) (Destination) -GPEMM(GBTA)0830(1001ZV1000OA00056543)FROM BRAKPAN STATION TAXI RANK LOAD, TURN RIGHT INTO STATION ROAD, TURN RIGHT INTO STOFFBERG ROAD, PROCEED STRAIGHTAND TURTN LEFT INTO GOODS

ROAD, TURN LEFT INTO LEMMER ROAD, TURN RIGHT ERGO ROAD, TURN RIGHT INTO 12TH ROAD, TURN LEFT INTO VLAKFONTEIN ROAD, TURN RIGHT INTO SONNERSTRAL ROAD, TURN LEFT INTO NDUDULA STREET DROP OFF, TURN LEFT INTO NALA STREET DROP OFF , TURN RIGHT INTO LEKOPE STREET DROP OFF, PROCEED STRAIGHT INTO JACOBS STREET DROP OFF AND RETURN BACK SAME ROUTE TO BRAKPAN STATION TAXI RANK.

- 7.1.1.3 BRAKPAN STATION TAXI RANK (Origin), BENONI MARKET TAXI RANK (Destination) -GPEMM(GBTA)0831(1001ZV1001K200056545)FROMB RAKPAN STATION TAXI RANK LOAD, TURN LEFT INTO STATION ROAD, TURN RIGHT INTO VOORTREKKER STREET, PROCEED STRAIGHT AND TURN LEFT PRINCE GEORGE, PROCEED STRAIGHT AND JOIN MAIN REEF ROAD, PROCEED STRAIGHT INOT NEW MODDER ROAD, TURN LEFT INTO AMPTHILL AVENUE, TURN LEFT INTO KIMBLETON AVENUE, PROCEED STRAIGHT AND JOIN LIVERPOOL ROAD, TURN RIGHT INTO LUTON, INTO BENONI MARKET TAXI RANK DROP OFF AND LOAD AND RETURN BACK SAME ROUTE TO BRAKPAN STATION TAXI RANK.
- 7.1.1.3 BRAKPAN STATION TAXI RANK (Origin), DAVEYTON CENTRAL TAXI RANK (Destination) -GPEMM(GBTA)0832(1001ZV1001JU00056546)FROM BRAKPAN STATION TAXI RANK LOAD, TURN LEFT INTO STATION ROAD, TURN RIGHT INTO VOORTREKKER STREET, TURN RIGHT INTO HOSPITAL STREET, TURN RIGHT INTO MAINREEF ROAD, TURN LEFT INTO KINGSWAY STREET, TURN RIGHT INTO HERALD STREET, PROCEED STRAIGGHT AND TURN LEFT INTO ESSELEN TURN LEFT INTO DAVEYTON CIVIC TAXI RANK DROP OFF AND LOAD AND RETURN BACK SAME ROUTE TO BRAKPAN STATION TAXI RANK.
- 7.1.1.3 TSAKANE MAIN TAXI RANK (Origin), KEMPTON PARK STATION TAXI RANK (Destination) -GPEMM(GBTA)0833(1001ZZ1001K600056547)FROM TSAKANE MAIN TAXI RANK LOAD, TURN LEFT INTO VLAKFONTEIN ROAD, TURN RIGHT INTO 12TH ROAD, TURN LEFT INTO ERGO ROAD, TURN LEFT INTO SPRINGS ROAD, TURN RIGHT INTO M45, TURN RIGHT INTO R23, PROCEED STRAIGHT INTO O.RELLY MERRY STREET, TURN RIGHT INTO GREAT NORTH STREET, PROCEED STRAIGHT INTO NORTH ROAD, PROCEED STRAIGHT AND JOIN PRETORIA ROAD, PROCEED STRAIGHT INTO V.R SWART DROP OFF, PROCEED STRAIGHT AND JOIN ZUURFONTEIN ROAD, PROCEED STRAIGHT INTO KEMPTON PARK STATION TAXI RANK DROP OFF AND LOAD AND RETURN BACK SAME ROUTE TO TSAKANE MAIN TAXI RANK.
- 7.1.1.3 Geluksdal (Geluksdal Rank) (Origin), SPRINGS STATION MAIN TAXI RANK (Destination) -GPEMM(GBTA)0834(1000OE1001K900056548)FROM GELUKSDAL TEMPORARY ALLOCATED TAXI RANK LOAD,TURN LEFT INTO GELUKSDAL ROAD, TURN LEFT INTO 12TH ROAD,TURN RIGHT INTO KWA-THEMA ROAD, TURN RIGHT INTO SPRINGS WEST ROAD,TURN LEFT INTO 2ND STREET,TURN LEFT INTO 2ND AVENUE,TURN RIGHT INTO 1ST STREET,TURN LEFT INTO SPRING STATION TAXI RANK DROP OFF AND LOAD AND RETURN BACK SAME ROUTE TO GELUKSDAL TEMPORARY ALLOCATED TAXI RANK.
- 7.1.1.3 TSAKANE MAIN TAXI RANK (Origin), BRAKPAN STATION TAXI RANK (Destination) -GPEMM(GBTA)0835(1001ZZ1001ZV00056549)FROM TSAKANE TOWNSHIP LOAD,PROCEED STRAIGHT AND JOIN GELUKSDAL ROAD DROP OFF AND LOAD,TURN RIGHT INTO HEIDELBURG ROAD DROP OFF AND LOAD,PROCEED STRAIGHT INTO DALPARK EXTENSION 1 DROP OFF AND LOAD,PROCEED STRAIGHT INTO MINNERBRON, PROCEED STRAIGHT INTO DALPARK EXTENSION 6 DROP OFF AND LOAD, PROCEED STRAIGHT INTO LACHVILLE DROP OFF AND LOAD, PROCEED STRAIGHT INTO BRENDHEST DROP OFF AND LOAD, PROCEED STRAIGHT INTO STATE MINES DROP OFF AND LOAD, AND RETURN BACK SAME ROUTE TO TSAKANE TOWNSHIP.
- 7.1.1.3 TSAKANE MAIN TAXI RANK (Origin), ALBERTON PADSTOW TAXI RANK (Destination) -GPEMM(GBTA)0836(1001ZZ1001OP00056550)FROM TSAKANE TOWNSHIP LOAD, TURN LEFT INTO ZULU STREET, PROCEED STRAIGHT AND JOIN 12TH ROAD, TURN LEFT INTO GELUKSDAL ROAD, TURN RIGHT INTO HEIDELBURG ROAD, TURN LEFT INTO ELSBURG ROAD R554, TURN LEFT INTO HEIDELBURG ROAD, TURN RIGHT INTO PADSTON STREET, TURN LEFT INTO PADSTONE TAXI RANK DROP OFF AND LOAD AND RETURN BACK SAME ROUTE TO TSAKANE TOWNSHIP.
- 7.1.1.3 CARNIVAL CITY TAXI RANK (Origin), ALBERTON PADSTOW TAXI RANK (Destination) -GPEMM(GBTA)0837(1001ZX1001OP00056551)FROM CARNIVAL CITY CASINO TAXI RANK, TURN RIGHT INTO R554, TURN LEFT INTO HEIDELBURG ROAD, TURN RIGHT INTO PADSTONE STREET, TU RN LEFT INTO PADSTON TAXI RANK DROP OFF AND LOAD AND RETURN BACK SAME ROUTE TO TSAKANE TOWNSHIP.

1) AOGPGP0114705 2) M J MSIZA 6510245288081 6

4) LGPGP0134637 Transfer of OL

6)

7.1.) Proposed List of Routes

3) 4054 MALANDELA STR, TSAKANE, BRAKPAN, 1550 GREATER BRAKPAN TAXI ASSOCIATION
5) 1 x 15 (Seating)
Gazette Number: GPG110 (09 Apr 2014)

- 7.1.1.) Minibus taxi-type service
- 7.1.1.1. GELUKSDAL BLUE TAXI RANK (Origin), BRAKPAN STATION TAXI RANK (Destination) -GPEMM(GBTA)0804(1001ZW1001ZV00056514)FROM GELUKSDAL BLUE TAXI RANK LOAD, PROCEED STRAIGHT INTO UITTOG AVENUE, TURN RIGHT GELUKSDAL ROAD, TURN LEFT INTO 12TH ROAD DROP OFF AND LOAD ALONG THE ROUTE, TURN LEFT INTO ERGO ROAD DROP OFF AND LOAD ALONG THE ROUTE, PROCEED STRAIGHT AND JOIN LEMMER ROAD DROP OFF AND LOAD ALONG THE ROUTE, TURN RIGHT INTO GOODS ROAD DROP OFF AND LOAD ALONG THE ROUTE ,TURN RIGHT INTO STOFFBERG AVENUE DROP OFF AND LOAD ALONG THE ROUTE ,PROCEED STRAIGHT AND TURN LEFT INTO CAVENDISH AVENUE ROP OFF AND LOAD ,TURN LEFT INTO VOORTREKKER STREET DROP OFF AND LOAD,PROCEED STRIAGHT AND TURN LEFT INTO STATION ROAD DROP OFF AND LOAD,PROCEED STRAIGHT INTO BRAKPAN STATION TAXI RANK DROP OFF AND LOAD AND RETURN BACK SAME ROUTE TO GELUKSDAL BLUE TAXI RANK.
- 7.1.1.2. GELUKSDAL BLUE TAXI RANK (Origin), BRAKPAN STATION TAXI RANK (Destination) -GPEMM(GBTA)0804A1(1001ZW1001ZV00056515)FROM GELUKSDAL BLUE TAXI RANK TAXI LOAD, PROCEED STRAIGHT INTO UITTOG AVENUE, TURN RIGHT INTO RHEUMANELLA DRIVE, TURN LEFT INTO GELUKSDAL ROAD, TURN RIGHT INTO HEIDELBERG ROAD, TURN RIGHT INTO KOOT STREET DROP OFF AND LOAD,PROCEED STRAIGHT AND JOIN DENNER ROAD,DROP OFF AND LOAD,PROCED STRAIGHT AND JOIN GOODS ROAD, TURN RIGHT INTO STOFFBERG AVENUE DROP OFF AND LOAD ALONG THE ROUTE ,PROCEED STRAIGHT AND TURN LEFT INTO CAVENDISH AVENUE ROP OFF AND LOAD ,TURN LEFT INTO VOORTREKKER STREET DROP OFF AND LOAD,PROCEED STRIAGHT AND TURN LEFT INTO STATION ROAD DROP OFF AND LOAD,PROCEED STRAIGHT INTO BRAKPAN STATION TAXI RANK DROP OFF AND LOAD AND RETURN BACK SAME ROUTE TO GELUKSDAL BLUE TAXI RANK.

В

- 7.1.1.3. GELUKSDAL BLUE TAXI RANK (Origin), BRAKPAN STATION TAXI RANK (Destination) -GPEMM(GBTA)0804A2(1001ZW1001ZV00056516)FROM GELUKSDAL BLUE TAXI RANK TAXI LOAD, PROCEED STRAIGHT INTO UITTOG AVENUE, TURN RIGHT INTO RUTH FIRST STREET, TURN RIGHT INTI KENNETH WILLIAMS DRIVE, TUTRN LEFT INTO RHEUMANELLA DRIVE, TURN LEFT INTO GELUKSDAL ROAD, TURN RIGHT INTO HEIDELBERG ROAD, TURN RIGHT INTO KOOT STREET DROP OFF AND LOAD, PROCEED STRAIGHT AND JOIN DENNER ROAD, DROP OFF AND LOAD, PROCED STRAIGHT AND JOIN GOODS ROAD, TURN RIGHT INTO STOFFBERG AVENUE DROP OFF AND LOAD ALONG THE ROUTE , PROCEED STRAIGHT AND TURN LEFT INTO CAVENDISH AVENUE ROP OFF AND LOAD, TURN LEFT INTO VOORTREKKER STREET DROP OFF AND LOAD, PROCEED STRAIGHT AND TURN LEFT INTO STATION ROAD DROP OFF AND LOAD, PROCEED STRAIGHT INTO BRAKPAN STATION TAXI RANK DROP OFF AND LOAD AND RETURN BACK SAME ROUTE TO GELUKSDAL BLUE TAXI RANK.
- 7.1.1.4. GELUKSDAL BLUE TAXI RANK (Origin), CARNIVAL CITY TAXI RANK (Destination) -GPEMM(GBTA)0805(1001ZW1001ZX00056517)FROM GELUKSDAL BLUE TAXI RANK TAXI LOAD,PROCEED STRAIGHT INTO UITTOG AVENUE,TURN LEFT INTO GELUKSDAL ROAD,PROCEED STRAIGHT AND TURN RIGHT INTO HEIDELBURG ROAD,TURN LEFT INTO AIRPORT ROAD DROP OFF,PROCEED STRAIGHT AND TURN LEFT INTO ELSBURG ROAD,TURN RIGHT INTO CARNIVAL CITY TAXI RANK DROP OFF AND LOAD AND RETURN BACK SAME ROUTE TO GELUKSDAL BLUE TAXI RANK.
- 7.1.1.5. GELUKSDAL BLUE TAXI RANK (Origin), DUNSWART STATION TAXI RANK (Destination) -GPEMM(GBTA)0806(1001ZW1001JS00056518)FROM GELUKSDAL BLUE TAXI RANK TAXI LOAD,PROCEED STRAIGHT INTO UITTOG AVENUE,TURN LEFT INTO GELUKSDAL ROAD,TURN RIGHT INTO HEILDELBURG ROAD PROCEED STRAIGHT AND TURN LEFT INTO AIRPORT ROAD DROP OFF AND LOAD,TURN RIGHT INTO VAN DYK ROAD,PROCEED STRAIGHT INTO BARRY MARAIS DRIVE ,TURN RIGHT COMMISSIONER STREET DROP OFF,TURN LEFT INTO MAIN REEF ROAD TURN LEFT INTO DUNSWART STATION TAXI RANK DROP OFF AND LOAD AND RETURN BACK SAME ROUTE TO GELUKSDAL BLUE TAXI RANK .
- 7.1.1.6. TSAKANE MAIN TAXI RANK (Origin), HEIDELBERG TAXI RANK* (Destination) -GPEMM(GBTA)0808(1001ZZ1001WM10056519)FROM TSAKANE TAXI RANK LOAD, PROCEED STRAIGHT AND JOIN GELUKSDAL ROAD, TURN LEFT INTO R23, TURN LEFT INTO LOUW STREET, TURN RIGHT INTO JACOBS STREET, TURN LEFT INTO VOORTREKKER STREET, PROCEED STRAIGHT INTO HEIDELBERG TAXI RANK DROP OFF AND LOAD AND RETURN BACK SAME ROUTE TO TSAKANE TAXI RANK.
- 7.1.1.7. BRAKPAN STATION TAXI RANK (Origin), BOSMAN STATION MAIN TAXI RANK (Destination) -GPEMM(GBTA)0809(1001ZV1001RS10056520)FROM BRAKPAN STATION TAXI RANK LOAD, TURN LEFT INTO STATION ROAD, PROCEED STRAIGHT INTO MAIN REEF ROAD, TURN RIGHT INTO SNAKE ROAD, TURN LEFT INTO PRETORIA ROAD, TURN RIGHT INTO GREAT NORTH ROAD , PROCEED STRAIGHT AND TURN RIGHT INTO BRAND WOOD PARK, TURN RIGHT INTO R21, PROCEED STRAIGHT AND JOIN VAN DER WALT STREET, TURN LEFT INTO RAILWAY STREET, TURN RIGHT INTO BOSMAN STREET, PROCEED STRAIGHT INTO PRETORIA STATION BOSMAN TAXI RANK DROP OFF AND LOAD AND RETURN BACK SAME ROUTE TO BRAKPAN STATION

TAXI RANK.

- 7.1.1.8. BRAKPAN STATION TAXI RANK (Origin), PRETORIA PUTLA TAXI RANK (Destination) -GPEMM(GBTA)0810(1001ZV10020410056521)FROM BRAKPAN STATION TAXI RANK LOAD, TURN LEFT STATION ROAD, PROCEED STRAIGHT INTO MAIN REEF ROAD, TURN RIGHT INTO SNAKE ROAD, TURN LEFT INTO PRETORIA ROAD, TURN RIGHT INTO GREAT NORTH ROAD, PROCEED STRAIGHT AND TURN RIGHT INTO BRAND WOOD PARK, TURN RIGHT INTO R21, PROCEED STRAIGHT AND JOIN VAN DER WALT STREET, TURN RIGHT INTO BOOM STREET, TURN LEFT INTO H.F. VERWOERD ROAD, TURN RIGHT INTO PUTLA TAXI RANK DROP OFF AND LOAD AND RETURN BACK SAME ROUTE TO BRAKPAN STATION TAXI RANK
- 7.1.1.9. BRAKPAN STATION TAXI RANK (Origin), PRETORIA PUTLA TAXI RANK (Destination) -GPEMM(GBTA)0810A1(1001ZV10020410056522)FROM BRAKPAN STATION TAXI RANK LOAD, TURN LEFT STATION ROAD, PROCEED STRAIGHT INTO MAIN REEF ROAD, TURN RIGHT INTO SNAKE ROAD, TURN LEFT INTO PRETORIA ROAD, TURN RIGHT INTO GREAT NORTH ROAD , PROCEED STRAIGHT AND TURN RIGHT INTO BRAND WOOD PARK, TURN RIGHT INTO R23, PROCEED STRAIGHT AND TURN RIGHT INTO PRETORIA ROAD, DROP OFF AT OAKMOOR EAST TAXI RANK, PROCEED STRAIGHT AND TURN RIGHT INTO OLIFANTSFONTEIN ROAD, ON RAMP INTO R21, PROCEED STRAIGHT AND JOIN VAN DER WALT STREET, TURN RIGHT INTO BOOM STREET, TURN LEFT INTO H.F. VERWOERD ROAD , TURN RIGHT INTO PUTLA TAXI RANK DROP OFF AND LOAD AND RETURN BACK SAME ROUTE TO BRAKPAN STATION TAXI RANK.
- 7.1.1.1 TSAKANE MAIN TAXI RANK (Origin), MEYERTON TAXI RANK (MEYERTON) (Destination) -GPEMM(GBTA)0811(1001ZZ10002J10056523)FROM TSAKANE MAIN TAXI RANK TURN RIGHT INTO BLACK ROAD, TURN RIGHT INTO NDABA STREET, PROCEED STRAIGHT INTO 12TH ROAD, TURN LEFT INTO GELUKSDAL ROAD, TURN LEFT INTO HEIDELBURG ROAD, PROCEED STRAIGHT AND TURN RIGHT INTO R550, TURN LEFT INTO M6, PROCEED STRAIGHT INTO DALESIDE DROP OFF, PROCEED STRAIGHT INTO MEYERTON TAXI RANK DROP OFF AND LOAD AND RETURN BACK SAME ROUTE TO TSAKANE MAIN TAXI RANK.
- 7.1.1.1 TSAKANE MAIN TAXI RANK (Origin), BRAKPAN STATION TAXI RANK (Destination) -GPEMM(GBTA)0812(1001ZZ1001ZV00056524)FROM TSAKANE TOWNSHIP PROCEED STRAIGHT INTO BLACK ROAD,TURN LEFT INTO VLAKFONTEIN DROP OFF AND LOAD, TURN RIGHT INTO 12TH ROAD DROP OFF AND LOAD,TURN LEFT INTO ERGO ROAD DROP OFF AND LOAD, TURN LEFT INTO LEMMER ROAD DROP OFF AND LOAD,TURN RIGHT INTO GOODS ROAD DROP OFF AND LOAD,TURN RIGHT INTO STOFBERG ROAD,TURN LEFT INTO CAVENDISH ROAD DROP OFF AND LOAD,TURN LEFT INTO VOORTREKKER DROP OFF,TURN LEFT INTOO STATION ROAD DROP OFF,PROCEED STRAIGHT INTO BRAKPAN STATION TAXI RANK DROP OFF AND LOD AND RETURN BACK SAME ROUTE TO TSAKANE TOWNSHIP.
- 7.1.1.1 TSAKANE MAIN TAXI RANK (Origin), BRAKPAN STATION TAXI RANK (Destination) -GPEMM(GBTA)0812A1(1001ZZ1001ZV00056525)FROM TSAKANE TOWNSHIP PROCEED STRAIGHT INTO BLACK ROAD,TURN LEFT INTO VLAKFONTEIN DROP OFF AND LOAD, ,TURN RIGHT INTO 12TH ROAD DROP OFF AND LOAD,TURN RIGHT INTO KWA THEMA ROAD,PROCEED STRAIGHT AND JOIN RIETVILLE ,TURNN LEFT INTO PRINCE GEORGE STREET DROP OFF AND LOAD,TURN LEFT INTO STOFFBERG STREET,TURN RIGHT INTO STATION ROAD,PROCEED STRAIGHT INTO BRAKPAN STATION TAXI RANK DROP OFF AND LOAD AND RETURN BACK SAME ROUTE TO TSAKANE TOWNSHIP..
- 7.1.1.1 BRAKPAN STATION TAXI RANK (Origin), GERMISTON MAIN TAXI RANK (Destination) -GPEMM(GBTA)0815(1001ZV1001MM00056526)FROM GREATER BRAKPAN STATION TAXI RANK LOAD, TURN LEFT INTO STATION ROAD, TURN LEFT INTO VOORTREKKER, TURN LEFT INTO VAN DER WALT STREET, TURN RIGHT INTO HENDRICK POTGIETER, PROCEED STRAIGHT INTO ATHLONE SDTREET, PROCEED STRAIGHT INTO AIRPORT ROAD DROP OFF AND LOAD, PROCEED STRAIGHT INTO JUBILEE STREET, TURN LEFT INTO LEEUWKOP ROAD, TURN ROIGHT INTO M46 WEST, TURN RIGHT INTO RAILWAY STREET, TURN RIGHT INTO GERMISTON STATION TAXI RANK DROP OFF AND LOAD AND RETURN BACK SAME ROUTE TO GREATER BRAKPAN STATION TAXI RANK.
- 7.1.1.1 CARNIVAL CITY TAXI RANK (Origin), JOHANNERSBURG CNR.WANDERERS STREET & NOORD STREET TEMPORARY ALLOCATED TAXI RANK (Destination) - GPEMM(GBTA)0816(1001ZX10020510056527)FROM CARNIVAL CASINO TAXI RANK LOAD,TURN LEFT INTO R554,TURN LEFT INTO R23,TURN LEFT N17, OFF RAMP,TURN LEFT INTO PRETORIA ROAD,TURN LEFT INTO M2,TURN LEFT JOE SLOVO DRIVE,TURN LEFT INTO ANDERSON STREET,TURN RIGHT INTO TROYE STREET DROP OFF,TURN LEFT INTO COMMISSIONER STREET DROP OFF, TURN RIGHT INTO VON WEILLEIGH STREET DROP OFF, KLEIN STREET DROP OFF,TURN LEFT PLEIN DROP OFF, TURN RIGHT INTO WANDERERS STREET DROP OFF AND LOAD IN CORNER WANDERERS AND NOORD STREET AND RETURN BACK SAME ROUTE TO CARNIVAL CITY CASINO TAXI RANK.
- 7.1.1.1 MALANDELA TAXI RANK (Origin), DUNSWART STATION TAXI RANK (Destination) -GPEMM(GBTA)0817(1002061001JS00056528)FROM MALANDELA TAXI RANK LOAD, TURN LEFT INTO ZULU, PROCEED STRAIGHT INTO 12TH ROAD, TURN LEFT INTO GELUKSDAL ROAD, TURN RIGHT INTO HEIDELBURG ROAD, TURN LEFT INTO AIRPORT ROAD, TURN RIGHT INTO BARRY MARAIS ROAD, PROCEED STRAIGHT AND

41

JOIN COMMISSIONER DROP OFF AND LOAD, TURN LEFT INTO MAIN REEF ROAD, TURN LEFT INTO DUNSWART TAXI RANK DROP OFF AN DLOAD AND RETURN BACK SAME ROUTE TO MALANDELA TAXI RANK.

- 7.1.1.1 MALANDELA TAXI RANK (Origin), DUNSWART STATION TAXI RANK (Destination) -GPEMM(GBTA)0817A1(1002061001JS00056529)FROM MALANDELA TAXI RANK LOAD, TURN LEFT INTO ZULU, PROCEED STRAIGHT INTO 12TH ROAD, TURN LEFT INTO GELUKSDAL ROAD, TURN RIGHT INTO HEIDELBURG ROAD, TURN LEFT INTO ELSBURG ROAD, PROCEED STRAIGHT INTO CARNIVAL CITY DROP OFF, TURN RIGHT INTO VAN DYK ROAD, TURN LEFT INTO AIRPORT ROAD, TURN RIGHT INTO BARRY MARAIS ROAD, PROCEED STRAIGHT AND JOIN COMMISSIONER DROP OFF AND LOAD, TURN LEFT INTO MAIN REEF ROAD, TURN LEFT INTO DUNSWART TAXI RANK DROP OFF AN DLOAD AND RETURN BACK SAME ROUTE TO MALANDELA TAXI RANK.
- 7.1.1.1 TSAKANE MAIN TAXI RANK (Origin), VOSLOORUS TRANSFER TAXI RANK (Destination) -GPEMM(GBTA)0819(1001ZZ1001OV00056530)FROM TSAKANE MAIN TAXI RANK LOAD, TURN LEFT INTO VLAKFONTEIN ROAD, TURN LEFT INTO 12TH ROAD, TURN RIGHT INTO GELUKSDAL ROAD, TURN LEFT INTO HEIDELBERG ROAD, TURN RIGHT INTO R550, TURN RIGHT INTO DIANA ROAD, TURN RIGHT INTO R103, TUR N LEFT INTO BARRY MARAIS ROAD, TURN LET INTO VOSLOORUS TRANSFER TAXI RANLK DROP OFF AND LOAD AND RETURN BACK SAME ROUTE TO TSAKANE MAIN TAXI RANK.
- 7.1.1.1 TSAKANE MAIN TAXI RANK (Origin), VOSLOORUS TRANSFER TAXI RANK (Destination) -GPEMM(GBTA)0819A1(1001ZZ1001OV00056531)FROM TSAKANE MAIN TAXI RANK LOAD, TURN LEFT INTO VLAKFONTEIN ROAD, TURN RIGHT INTO 12TH ROAD, TURN LEFT INTO ERGO ROAD, TURN LEFT INTO SPRINGS ROAD, PROCEED STRAIGHT AND JOIN R554, TURN LEFT INTO BARRY MARAIS ROAD, TURN LEFT INTO VOSLOORUS TRANSFER TAXI RANK DROP OFF AND LOAD AND RETURN BACK SAME ROUTE TO TSAKANE MAIN TAXI RANK.
- 7.1.1.1 TSAKANE MAIN TAXI RANK (Origin), DUNSWART STATION TAXI RANK (Destination) -GPEMM(GBTA)0820(1001ZZ1001JS00056532)FROM TAXI TSAKANE MAIN RANK LOAD, TURN LEFT INTO VLAKFONTEIN ROAD, TURN RIGHT INTO 12TH ROAD, TURN LEFT INTO ERGO ROAD, TURN LEFT INTO N17, TURN RIGHT INTO HEIDELBURG ROAD, TURN LEFT INTO AIRPORT ROAD, TURN RIGHT INTO BARRY MARAIS ROAD DROP OFF, PROCEED STRAIGHT AND TURN RIGHT INTO COMMISSIONER STREET, TURN LEFT INTO MAIN REEF ROAD, TURN LEFT INTO DUNSWART TAXI RANK DROP OFF AND LOAD AND RETURN BACK SAME ROUTE TO TSAKANE MAIN TAXI RANK.
- 7.1.1.2 BRAKPAN STATION TAXI RANK (Origin), JOHANNESBURG WANDERES MAIN RANK (Destination) -GPEMM(GBTA)0821(1001ZV1001M410056533)FROM BRAKPAN STATION TAXI RANK LOAD, TURN LEFT INTO STATION, TURN LEFT INTO VOORTREKKER ROAD, TURN LEFT INTO VAN DER WALT STREET, TURN RIGHT INTO HENDRICK PORGIETER, PROCEED STRSAIGHT AND JOIN ATHLONE ROAD, PROCEED STRAIGHT AND TURN LEFT INTO HEIDELBURG ROAD, ON RAMP INTO N17, TURN RIGHT INTO WEMMER PAN ROAD, PROCEED STRAIGHT INTO ROSETTEN ROAD DROP OFF ALONG THE ROUTE , PROCED STRAIGHT AND JOIN VON WEILLEIGH DROP OFF, PROCED STRAIGHT AND JOIN KLEIN STREET DROP OFF, PROCEED STRAIGHT INTO WANDERERS STREET TAXI RANK DROP OFF AND LOAD AND RETURN BACK SAME ROUTE TO BRAKPAN STATION TAXI RANK.
- 7.1.1.2 TSAKANE MAIN TAXI RANK (Origin), GERMISTON STATION MAIN TAXI RANK (Destination) -GPEMM(GBTA)0822(1001ZZ1001N300056534)FROM TSAKANE MAIN TAXOI RANK LOAD, TURN LEFT INTO VLAKFONTEIN ROAD, TURN RIGHT INTO 12TH ROAD, TURN LEFT INTO ERGO ROAD, TURN LEFT INTO N17, OFF RAMP AND TURN RIGHT INTO OSBORN ROAD, TURN RIGHT OINTO ELSBURG ROAD, TURN RIGHT INTO DUNKIRK ROAD, TURN LEFT INTO RAILWAY STREET DROP OFF, TURN LEFT INTO PLANTATION ROAD, PROCEED STRAIGHT INTO GERMISTON STATION TAXI RANK AND RETURN BACK SAME ROUTE TO TSAKANE MAIN TAXI RANK.
- 7.1.1.2 TSAKANE MAIN TAXI RANK (Origin), GERMISTON STATION MAIN TAXI RANK (Destination) -GPEMM(GBTA)0822A1(1001ZZ1001N300056535)FROM TSAKANE MAIN TAXI RANK LOAD, TURN LEFT INTO VLAKFONTEIN ROAD, TURN RIGHT INTO 12TH ROAD, TURN LEFT INTO ERGO ROAD, TURN LEFT INTO SPRINGS ROAD, TURN RIGHT INTO HEIDELBERG ROAD, TURN LEFT INTO AIRPORT ROAD, PROCEED STRAIGHT AND JOIN JUBILEE ROAD, TURN LEFT INTO LEEWPOORT ROAD DROP OFF, PROCEED STRAIGHT AND TURN LEFT INTO M46 WEST, TURN RIGHT INTO RAILWAY STREET DROP OFF, TURN RIGHT INTO PLANTATION STREET PROCEED STRAIGHT INTO GERMISTON STATION TAXI RANK AND RETURN BACK SAME ROUTE TO TSAKANE MAIN TAXI RANK.,
- 7.1.1.2 TSAKANE MAIN TAXI RANK (Origin), EDENVALE TAXI RANK (Destination) -GPEMM(GBTA)0823(1001ZZ1001NK00056536)FROM TSAKANE MAIN TAXI RANK LOAD, TURN LEFT INTO VLAKFONTEIN ROAD, TURN RIGHT INTO 12TH ROAD, TURN LEFT INTO ERGO ROAD, TURN LEFT INTO SPRINGS ROAD, TURN RIGHT INTO R23 HEIDELBERG, TURN LEFT INTO N12, OFF RAMP INTO EDENVALE, ROAD, TURN RIGHT INTO VAN HENDRICK STREET, TURN RIGHT INTO 2ND AVENUE, TURN LEFT INTO

VOORTREKKER ROAD, TURN RIGHT INTO HENDRICK POTGIETER STREET, PROCEED STRAIGHT TO EDENVALE WEST ROAD, TURN RIGHT INTO EDENVALE MAIN TAXI RANK DROP OFF AND LOAD AND RETURN BACK SAME ROUTE TO TSAKANE MAIN TAXI RANK.

- 7.1.1.2 BRAKPAN STATION TAXI RANK (Origin), SPRINGS STATION MAIN TAXI RANK (Destination) -GPEMM(GBTA)0824(1001ZV1001K900056537)FROM BRAKPAN STATION TAXI RANK LOAD TURN LEFT INTO STATION ROAD,TURN LEFT INTO STOFFBERG AVENUE,TURN RIGHT INTO PRINCE GEORGE AVENUE,TURN LEFT INTO MAIN REEF ROAD, TURN LEFT INTO 1ST STREET DROP OFF, TURN LEFT INTO SPRINGS STATION TAXI RANK DROP OFF AN DLOAD AND RETURN BACK SAME ROUTE TO BRAKPAN STATION TAXI RANK.
- 7.1.1.2 CARNIVAL CITY TAXI RANK (Origin), BENONI STATION TAXI RANK (Destination) -GPEMM(GBTA)0826(1001ZX1000P100056538)FROM CARNIVAL CITY TAXI RANK LOAD, TURN LEFT INTO R554, TURN LEFT INTO R23,(RANGE VIEW ROAD), TURN LEFT INTO LANCASTER STREET, TURN RIGHT INTO DAGENHAM STREET, TURN RIGHT INTO LUTON ROAD INTO BENONI STATION TAXI RANK DROP OFF AND LOAD AND RETURN BACK SAME ROUTE TO CARNIVAL CITY TAXI RANK.
- 7.1.1.2 BRAKPAN STATION TAXI RANK (Origin), BENONI STATION TAXI RANK (Destination) -GPEMM(GBTA)0827(1001ZV1000P100056539)FROM BRAKPAN STATION TAXI RANK LOAD, TURN LEFT INTO STATION ROAD, TURN LEFT INTO M56, TURN RIGHT INTO R23, TURN LEFT INTO LANCASTER ROAD, TURN RIGHT INTO DAGENHAM STREET, TURN RIGHT INTO BOLTON, TURN RIGHT INTO LUTON STREET, PROCEED STRAIGHT INTO BENONI STATION TAXI RANK DROP OFF AND LOAD AND RETURN BACK SAME ROUTE TO BRAKPAN STATION TAXI RANK.
- 7.1.1.2 BRAKPAN STATION TAXI RANK (Origin), BENONI STATION TAXI RANK (Destination) -GPEMM(GBTA)0827A1(1001ZV1000P100056540)FROM BRAKPAN STATION TAXI RANK LOAD, TURN LEFT INTO STATION ROAD, TURN RIGHT INTO VOORTREKKER STREET, TURN LEFT INTO PRINCE GEORGE AVENUE, PROCEED STRAIGHT AND JOIN MAIN REEF ROAD, TURN LEFT INTO AMPHILL ROAD DROP OFF, TURN LEFT INTO LIVERPOOL STREET, TURN RIGHT INTO LUTON ROAD, INTO BENONI TAXI RANK DROP OFF AND LOAD AND RETURN BACK SAME ROUTE TO BRAKPAN STATION TAXI RANK.
- 7.1.1.2 TSAKANE MAIN TAXI RANK (Origin), DAVEYTON MAIN TAXI RANK (Destination) -GPEMM(GBTA)0828(1001ZZ1001K000056541)FROM TSAKANE MAIN TAXI RANK LOAD, TURN LEFT INTO VLAKFONTEIN ROAD, TURN RIGHT INTO 12TH ROAD, TURN RIGHT INTO KWATHEMA ROAD, TURN RIGHT INTO SPRINGS WEST ROAD, TURN LEFT INTO PRINCE GEORGE, TURN LEFT INTO PRINCE GEORGE AVENUE, PROCEED STRAIGHT INTO M545, TURN RIGHT INTO HERALD STREET, TURN LEFT INTO ESSELEN STREET, TURN LEFT INTO DAVEYTON CIVIC TAXI RANK DROP OFF AND LOAD AND RETURN BACK SAME ROUTE TO TSAKANE MAIN TAXI RANK.
- 7.1.1.2 TSAKANE MAIN TAXI RANK (Origin), DAVEYTON CENTRAL TAXI RANK (Destination) -GPEMM(GBTA)0829(1001ZZ1001JU00056542)FROM TSAKANE PHOLOSONG TAXI RANK LOAD, TURN RIGHT INTO NDABA STREET, TURN RIGHT INTO 12TH ROAD, TURN LEFT INTO GELUKSDAL ROAD, TURN LEFF INTO RHEUMANELLA CRESENT, PROCEED STRAIGHT INTO UITTOG AVENUE, TURN LEFTINTO GELUKSDAL ROAD, TURN RIGHT INTO HEIDELBURG ROAD, TURN RIGHT INTO MODDER ROAD, TURN LEFT INTO MAIN REEF ROAD, PROCEED STRAIGHT INTO EISELLEN STREET, PROCEED STRAIGHT INTO DAVEYTON CIVIC RANK DROP OFF AND LOAD AND RETURN BACK SAME ROUTE TO TSAKANE PHOLOSONG TAXI RANK.
- 7.1.1.3 BRAKPAN STATION TAXI RANK (Origin), Duduza (Duduza) (Destination) -GPEMM(GBTA)0830(1001ZV1000OA00056543)FROM BRAKPAN STATION TAXI RANK LOAD, TURN RIGHT INTO STATION ROAD, TURN RIGHT INTO STOFFBERG ROAD, PROCEED STRAIGHTAND TURTN LEFT INTO GOODS ROAD, TURN LEFT INTO LEMMER ROAD, TURN RIGHT ERGO ROAD, TURN RIGHT INTO 12TH ROAD, TURN LEFT INTO VLAKFONTEIN ROAD, TURN RIGHT INTO SONNERSTRAL ROAD, TURN LEFT INTO NDUDULA STREET DROP OFF, TURN LEFT INTO NALA STREET DROP OFF, TURN RIGHT INTO LEKOPE STREET DROP OFF, PROCEED STRAIGHT INTO JACOBS STREET DROP OFF AND RETURN BACK SAME ROUTE TO BRAKPAN STATION TAXI RANK.
- 7.1.1.3 BRAKPAN STATION TAXI RANK (Origin), BENONI MARKET TAXI RANK (Destination) -GPEMM(GBTA)0831(1001ZV1001K200056545)FROMB RAKPAN STATION TAXI RANK LOAD, TURN LEFT INTO STATION ROAD, TURN RIGHT INTO VOORTREKKER STREET, PROCEED STRAIGHT AND TURN LEFT PRINCE GEORGE, PROCEED STRAIGHT AND JOIN MAIN REEF ROAD, PROCEED STRAIGHT INOT NEW MODDER ROAD, TURN LEFT INTO AMPTHILL AVENUE, TURN LEFT INTO KIMBLETON AVENUE, PROCEED STRAIGHT AND JOIN LIVERPOOL ROAD, TURN RIGHT INTO LUTON, INTO BENONI MARKET TAXI RANK DROP OFF AND LOAD AND RETURN BACK SAME ROUTE TO BRAKPAN STATION TAXI RANK.
- 7.1.1.3 BRAKPAN STATION TAXI RANK (Origin), DAVEYTON CENTRAL TAXI RANK (Destination) -GPEMM(GBTA)0832(1001ZV1001JU00056546)FROM BRAKPAN STATION TAXI RANK LOAD,TURN LEFT INTO STATION ROAD,TURN RIGHT INTO VOORTREKKER STREET, TURN RIGHT INTO HOSPITAL STREET,TURN

RIGHT INTO MAINREEF ROAD, TURN LEFT INTO KINGSWAY STREET, TURN RIGHT INTO HERALD STREET, PROCEED STRAIGGHT AND TURN LEFT INTO ESSELEN TURN LEFT INTO DAVEYTON CIVIC TAXI RANK DROP OFF AND LOAD AND RETURN BACK SAME ROUTE TO BRAKPAN STATION TAXI RANK.

- 7.1.1.3 TSAKANE MAIN TAXI RANK (Origin), KEMPTON PARK STATION TAXI RANK (Destination) -GPEMM(GBTA)0833(1001ZZ1001K600056547)FROM TSAKANE MAIN TAXI RANK LOAD, TURN LEFT INTO VLAKFONTEIN ROAD, TURN RIGHT INTO 12TH ROAD, TURN LEFT INTO ERGO ROAD, TURN LEFT INTO SPRINGS ROAD, TURN RIGHT INTO M45, TURN RIGHT INTO R23, PROCEED STRAIGHT INTO O.RELLY MERRY STREET, TURN RIGHT INTO GREAT NORTH STREET, PROCEED STRAIGHT INTO NORTH ROAD, PROCEED STRAIGHT AND JOIN PRETORIA ROAD, PROCEED STRAIGHT INTO V.R SWART DROP OFF, PROCEED STRAIGHT AND JOIN ZUURFONTEIN ROAD, PROCEED STRAIGHT INTO KEMPTON PARK STATION TAXI RANK DROP OFF AND LOAD AND RETURN BACK SAME ROUTE TO TSAKANE MAIN TAXI RANK.
- 7.1.1.3 Geluksdal (Geluksdal Rank) (Origin), SPRINGS STATION MAIN TAXI RANK (Destination) -GPEMM(GBTA)0834(10000E1001K900056548)FROM GELUKSDAL TEMPORARY ALLOCATED TAXI RANK LOAD, TURN LEFT INTO GELUKSDAL ROAD, TURN LEFT INTO 12TH ROAD, TURN RIGHT INTO KWA-THEMA ROAD, TURN RIGHT INTO SPRINGS WEST ROAD, TURN LEFT INTO 2ND STREET, TURN LEFT INTO 2ND AVENUE, TURN RIGHT INTO 1ST STREET, TURN LEFT INTO SPRING STATION TAXI RANK DROP OFF AND LOAD AND RETURN BACK SAME ROUTE TO GELUKSDAL TEMPORARY ALLOCATED TAXI RANK.
- 7.1.1.3 TSAKANE MAIN TAXI RANK (Origin), BRAKPAN STATION TAXI RANK (Destination) -GPEMM(GBTA)0835(1001ZZ1001ZV00056549)FROM TSAKANE TOWNSHIP LOAD,PROCEED STRAIGHT AND JOIN GELUKSDAL ROAD DROP OFF AND LOAD,TURN RIGHT INTO HEIDELBURG ROAD DROP OFF AND LOAD,PROCEED STRAIGHT INTO DALPARK EXTENSION 1 DROP OFF AND LOAD,PROCEED STRAIGHT INTO MINNERBRON, PROCEED STRAIGHT INTO DALPARK EXTENSION 6 DROP OFF AND LOAD, PROCEED STRAIGHT INTO LACHVILLE DROP OFF AND LOAD, PROCEED STRAIGHT INTO BRENDHEST DROP OFF AND LOAD, PROCEED STRAIGHT INTO STATE MINES DROP OFF AND LOAD, AND RETURN BACK SAME ROUTE TO TSAKANE TOWNSHIP.
- 7.1.1.3 TSAKANE MAIN TAXI RANK (Origin), ALBERTON PADSTOW TAXI RANK (Destination) -GPEMM(GBTA)0836(1001ZZ1001OP00056550)FROM TSAKANE TOWNSHIP LOAD, TURN LEFT INTO ZULU STREET, PROCEED STRAIGHT AND JOIN 12TH ROAD, TURN LEFT INTO GELUKSDAL ROAD, TURN RIGHT INTO HEIDELBURG ROAD, TURN LEFT INTO ELSBURG ROAD R554, TURN LEFT INTO HEIDELBURG ROAD, TURN RIGHT INTO PADSTON STREET, TURN LEFT INTO PADSTONE TAXI RANK DROP OFF AND LOAD AND RETURN BACK SAME ROUTE TO TSAKANE TOWNSHIP.
- 7.1.1.3 CARNIVAL CITY TAXI RANK (Origin), ALBERTON PADSTOW TAXI RANK (Destination) -GPEMM(GBTA)0837(1001ZX1001OP00056551)FROM CARNIVAL CITY CASINO TAXI RANK,TURN RIGHT INTO R554,TURN LEFT INTO HEIDELBURG ROAD,TURN RIGHT INTO PADSTONE STREET, TU RN LEFT INTO PADSTON TAXI RANK DROP OFF AND LOAD AND RETURN BACK SAME ROUTE TO TSAKANE TOWNSHIP.

3) 4054 MALANDELA STR, TSAKANE, BRAKPAN, 1550 GREATER BRAKPAN TAXI ASSOCIATION

Gazette Number: GPG110 (09 Apr 2014)

- 1) AOGPGP0114705 2) M J MSIZA 6510245288081 8
- 4) LGPGP0138062 Transfer of OL
- 6)
- 7.1.) Proposed List of Routes
- 7.1.1.) Minibus taxi-type service
- 7.1.1.1. TSAKANE MAIN TAXI RANK (Origin), DUNSWART STATION TAXI RANK (Destination) -GPEMM(GBTA)0820(1001ZZ1001JS00056532)FROM TAXI TSAKANE MAIN RANK LOAD, TURN LEFT INTO VLAKFONTEIN ROAD, TURN RIGHT INTO 12TH ROAD, TURN LEFT INTO ERGO ROAD, TURN LEFT INTO N17, TURN RIGHT INTO HEIDELBURG ROAD, TURN LEFT INTO AIRPORT ROAD, TURN RIGHT INTO BARRY MARAIS ROAD DROP OFF, PROCEED STRAIGHT AND TURN RIGHT INTO COMMISSIONER STREET, TURN LEFT INTO MAIN REEF ROAD, TURN LEFT INTO DUNSWART TAXI RANK DROP OFF AND LOAD AND RETURN BACK SAME ROUTE TO TSAKANE MAIN TAXI RANK.

5) 1 x 15 (Seating)

7.1.1.2. BRAKPAN STATION TAXI RANK (Origin), JOHANNESBURG WANDERES MAIN RANK (Destination) -GPEMM(GBTA)0821(1001ZV1001M410056533)FROM BRAKPAN STATION TAXI RANK LOAD, TURN LEFT INTO STATION, TURN LEFT INTO VOORTREKKER ROAD, TURN LEFT INTO VAN DER WALT STREET, TURN RIGHT INTO HENDRICK PORGIETER, PROCEED STRSAIGHT AND JOIN ATHLONE ROAD, PROCEED STRAIGHT AND TURN LEFT INTO HEIDELBURG ROAD, ON RAMP INTO N17, TURN RIGHT INTO WEMMER PAN ROAD, PROCEED STRAIGHT INTO ROSETTEN ROAD DROP OFF ALONG THE ROUTE , PROCED STRAIGHT AND JOIN VON WEILLEIGH DROP OFF, PROCED STRAIGHT AND JOIN KLEIN STREET DROP OFF, PROCEED STRAIGHT INTO WANDERERS STREET TAXI RANK DROP OFF AND LOAD AND RETURN BACK SAME ROUTE TO BRAKPAN STATION TAXI RANK.

- 7.1.1.3. TSAKANE MAIN TAXI RANK (Origin), GERMISTON STATION MAIN TAXI RANK (Destination) -GPEMM(GBTA)0822(1001ZZ1001N300056534)FROM TSAKANE MAIN TAXOI RANK LOAD, TURN LEFT INTO VLAKFONTEIN ROAD, TURN RIGHT INTO 12TH ROAD, TURN LEFT INTO ERGO ROAD, TURN LEFT INTO N17, OFF RAMP AND TURN RIGHT INTO OSBORN ROAD, TURN RIGHT OINTO ELSBURG ROAD, TURN RIGHT INTO DUNKIRK ROAD, TURN LEFT INTO RAILWAY STREET DROP OFF, TURN LEFT INTO PLANTATION ROAD, PROCEED STRAIGHT INTO GERMISTON STATION TAXI RANK AND RETURN BACK SAME ROUTE TO TSAKANE MAIN TAXI RANK.
- 7.1.1.4. TSAKANE MAIN TAXI RANK (Origin), GERMISTON STATION MAIN TAXI RANK (Destination) -GPEMM(GBTA)0822A1(1001ZZ1001N300056535)FROM TSAKANE MAIN TAXI RANK LOAD, TURN LEFT INTO VLAKFONTEIN ROAD, TURN RIGHT INTO 12TH ROAD, TURN LEFT INTO ERGO ROAD, TURN LEFT INTO SPRINGS ROAD, TURN RIGHT INTO HEIDELBERG ROAD, TURN LEFT INTO AIRPORT ROAD, PROCEED STRAIGHT AND JOIN JUBILEE ROAD, TURN LEFT INTO LEEWPOORT ROAD DROP OFF, PROCEED STRAIGHT AND TURN LEFT INTO M46 WEST, TURN RIGHT INTO RAILWAY STREET DROP OFF, TURN RIGHT INTO PLANTATION STREET PROCEED STRAIGHT INTO GERMISTON STATION TAXI RANK AND RETURN BACK SAME ROUTE TO TSAKANE MAIN TAXI RANK.,
- 7.1.1.5. TSAKANE MAIN TAXI RANK (Origin), EDENVALE TAXI RANK (Destination) -GPEMM(GBTA)0823(1001ZZ1001NK00056536)FROM TSAKANE MAIN TAXI RANK LOAD, TURN LEFT INTO VLAKFONTEIN ROAD, TURN RIGHT INTO 12TH ROAD, TURN LEFT INTO ERGO ROAD, TURN LEFT INTO SPRINGS ROAD, TURN RIGHT INTO R23 HEIDELBERG, TURN LEFT INTO N12, OFF RAMP INTO EDENVALE, ROAD, TURN RIGHT INTO VAN HENDRICK STREET, TURN RIGHT INTO 2ND AVENUE, TURN LEFT INTO VOORTREKKER ROAD, TURN RIGHT INTO HENDRICK POTGIETER STREET, PROCEED STRAIGHT TO EDENVALE WEST ROAD, TURN RIGHT INTO EDENVALE MAIN TAXI RANK DROP OFF AND LOAD AND RETURN BACK SAME ROUTE TO TSAKANE MAIN TAXI RANK.
- 7.1.1.6. BRAKPAN STATION TAXI RANK (Origin), SPRINGS STATION MAIN TAXI RANK (Destination) -GPEMM(GBTA)0824(1001ZV1001K900056537)FROM BRAKPAN STATION TAXI RANK LOAD TURN LEFT INTO STATION ROAD, TURN LEFT INTO STOFFBERG AVENUE, TURN RIGHT INTO PRINCE GEORGE AVENUE, TURN LEFT INTO MAIN REEF ROAD, TURN LEFT INTO 1ST STREET DROP OFF, TURN LEFT INTO SPRINGS STATION TAXI RANK DROP OFF AN DLOAD AND RETURN BACK SAME ROUTE TO BRAKPAN STATION TAXI RANK.
- 7.1.1.7. CARNIVAL CITY TAXI RANK (Origin), BENONI STATION TAXI RANK (Destination) -GPEMM(GBTA)0826(1001ZX1000P100056538)FROM CARNIVAL CITY TAXI RANK LOAD, TURN LEFT INTO R554, TURN LEFT INTO R23,(RANGE VIEW ROAD), TURN LEFT INTO LANCASTER STREET, TURN RIGHT INTO DAGENHAM STREET, TURN RIGHT INTO LUTON ROAD INTO BENONI STATION TAXI RANK DROP OFF AND LOAD AND RETURN BACK SAME ROUTE TO CARNIVAL CITY TAXI RANK.
- 7.1.1.8. BRAKPAN STATION TAXI RANK (Origin), BENONI STATION TAXI RANK (Destination) -GPEMM(GBTA)0827(1001ZV1000P100056539)FROM BRAKPAN STATION TAXI RANK LOAD, TURN LEFT INTO STATION ROAD, TURN LEFT INTO M56, TURN RIGHT INTO R23, TURN LEFT INTO LANCASTER ROAD, TURN RIGHT INTO DAGENHAM STREET, TURN RIGHT INTO BOLTON, TURN RIGHT INTO LUTON STREET, PROCEED STRAIGHT INTO BENONI STATION TAXI RANK DROP OFF AND LOAD AND RETURN BACK SAME ROUTE TO BRAKPAN STATION TAXI RANK.
- 7.1.1.9. BRAKPAN STATION TAXI RANK (Origin), BENONI STATION TAXI RANK (Destination) -GPEMM(GBTA)0827A1(1001ZV1000P100056540)FROM BRAKPAN STATION TAXI RANK LOAD, TURN LEFT INTO STATION ROAD, TURN RIGHT INTO VOORTREKKER STREET, TURN LEFT INTO PRINCE GEORGE AVENUE, PROCEED STRAIGHT AND JOIN MAIN REEF ROAD, TURN LEFT INTO AMPHILL ROAD DROP OFF, TURN LEFT INTO LIVERPOOL STREET, TURN RIGHT INTO LUTON ROAD,INTO BENONI TAXI RANK DROP OFF AND LOAD AND RETURN BACK SAME ROUTE TO BRAKPAN STATION TAXI RANK.
- 7.1.1.1 TSAKANE MAIN TAXI RANK (Origin), DAVEYTON MAIN TAXI RANK (Destination) -GPEMM(GBTA)0828(1001ZZ1001K000056541)FROM TSAKANE MAIN TAXI RANK LOAD, TURN LEFT INTO VLAKFONTEIN ROAD, TURN RIGHT INTO 12TH ROAD, TURN RIGHT INTO KWATHEMA ROAD, TURN RIGHT INTO SPRINGS WEST ROAD, TURN LEFT INTO PRINCE GEORGE, TURN LEFT INTO PRINCE GEORGE AVENUE, PROCEED STRAIGHT INTO M545, TURN RIGHT INTO HERALD STREET, TURN LEFT INTO ESSELEN STREET, TURN LEFT INTO DAVEYTON CIVIC TAXI RANK DROP OFF AND LOAD AND RETURN BACK SAME ROUTE TO TSAKANE MAIN TAXI RANK.
- 7.1.1.1 TSAKANE MAIN TAXI RANK (Origin), DAVEYTON CENTRAL TAXI RANK (Destination) -GPEMM(GBTA)0829(1001ZZ1001JU00056542)FROM TSAKANE PHOLOSONG TAXI RANK LOAD, TURN RIGHT INTO NDABA STREET, TURN RIGHT INTO 12TH ROAD, TURN LEFT INTO GELUKSDAL ROAD, TURN LEFT INTO RHEUMANELLA CRESENT, PROCEED STRAIGHT INTO UITTOG AVENUE, TURN LEFTINTO GELUKSDAL

ROAD, TURN RIGHT INTO HEIDELBURG ROAD, TURN RIGHT INTO MODDER ROAD, TURN LEFT INTO MAIN REEF ROAD, PROCEED STRAIGHT INTO EISELLEN STREET, PROCEED STRAIGHT INTO DAVEYTON CIVIC RANK DROP OFF AND LOAD AND RETURN BACK SAME ROUTE TO TSAKANE PHOLOSONG TAXI RANK.

- 7.1.1.1 BRAKPAN STATION TAXI RANK (Origin), Duduza (Duduza) (Destination) -GPEMM(GBTA)0830(1001ZV1000OA00056543)FROM BRAKPAN STATION TAXI RANK LOAD, TURN RIGHT INTO STATION ROAD, TURN RIGHT INTO STOFFBERG ROAD, PROCEED STRAIGHTAND TURTN LEFT INTO GOODS ROAD, TURN LEFT INTO LEMMER ROAD, TURN RIGHT ERGO ROAD, TURN RIGHT INTO 12TH ROAD, TURN LEFT INTO VLAKFONTEIN ROAD, TURN RIGHT INTO SONNERSTRAL ROAD, TURN LEFT INTO NDUDULA STREET DROP OFF, TURN LEFT INTO NALA STREET DROP OFF, TURN RIGHT INTO LEKOPE STREET DROP OFF, PROCEED STRAIGHT INTO JACOBS STREET DROP OFF AND RETURN BACK SAME ROUTE TO BRAKPAN STATION TAXI RANK.
- 7.1.1.1 BRAKPAN STATION TAXI RANK (Origin), BENONI MARKET TAXI RANK (Destination) -GPEMM(GBTA)0831(1001ZV1001K200056545)FROMB RAKPAN STATION TAXI RANK LOAD, TURN LEFT INTO STATION ROAD, TURN RIGHT INTO VOORTREKKER STREET, PROCEED STRAIGHT AND TURN LEFT PRINCE GEORGE, PROCEED STRAIGHT AND JOIN MAIN REEF ROAD, PROCEED STRAIGHT INOT NEW MODDER ROAD, TURN LEFT INTO AMPTHILL AVENUE, TURN LEFT INTO KIMBLETON AVENUE, PROCEED STRAIGHT AND JOIN LIVERPOOL ROAD, TURN RIGHT INTO LUTON, INTO BENONI MARKET TAXI RANK DROP OFF AND LOAD AND RETURN BACK SAME ROUTE TO BRAKPAN STATION TAXI RANK.
- 7.1.1.1 BRAKPAN STATION TAXI RANK (Origin), DAVEYTON CENTRAL TAXI RANK (Destination) -GPEMM(GBTA)0832(1001ZV1001JU00056546)FROM BRAKPAN STATION TAXI RANK LOAD, TURN LEFT INTO STATION ROAD, TURN RIGHT INTO VOORTREKKER STREET, TURN RIGHT INTO HOSPITAL STREET, TURN RIGHT INTO MAINREEF ROAD, TURN LEFT INTO KINGSWAY STREET, TURN RIGHT INTO HERALD STREET, PROCEED STRAIGGHT AND TURN LEFT INTO ESSELEN TURN LEFT INTO DAVEYTON CIVIC TAXI RANK DROP OFF AND LOAD AND RETURN BACK SAME ROUTE TO BRAKPAN STATION TAXI RANK.
- 7.1.1.1 TSAKANE MAIN TAXI RANK (Origin), KEMPTON PARK STATION TAXI RANK (Destination) -GPEMM(GBTA)0833(1001ZZ1001K600056547)FROM TSAKANE MAIN TAXI RANK LOAD, TURN LEFT INTO VLAKFONTEIN ROAD, TURN RIGHT INTO 12TH ROAD, TURN LEFT INTO ERGO ROAD, TURN LEFT INTO SPRINGS ROAD, TURN RIGHT INTO M45, TURN RIGHT INTO R23, PROCEED STRAIGHT INTO O.RELLY MERRY STREET, TURN RIGHT INTO GREAT NORTH STREET, PROCEED STRAIGHT INTO NORTH ROAD, PROCEED STRAIGHT AND JOIN PRETORIA ROAD, PROCEED STRAIGHT INTO V.R SWART DROP OFF, PROCEED STRAIGHT AND JOIN ZUURFONTEIN ROAD, PROCEED STRAIGHT INTO KEMPTON PARK STATION TAXI RANK DROP OFF AND LOAD AND RETURN BACK SAME ROUTE TO TSAKANE MAIN TAXI RANK.
- 7.1.1.1 Geluksdal (Geluksdal Rank) (Origin), SPRINGS STATION MAIN TAXI RANK (Destination) -GPEMM(GBTA)0834(1000OE1001K900056548)FROM GELUKSDAL TEMPORARY ALLOCATED TAXI RANK LOAD, TURN LEFT INTO GELUKSDAL ROAD, TURN LEFT INTO 12TH ROAD, TURN RIGHT INTO KWA-THEMA ROAD, TURN RIGHT INTO SPRINGS WEST ROAD, TURN LEFT INTO 2ND STREET, TURN LEFT INTO 2ND AVENUE, TURN RIGHT INTO 1ST STREET, TURN LEFT INTO SPRING STATION TAXI RANK DROP OFF AND LOAD AND RETURN BACK SAME ROUTE TO GELUKSDAL TEMPORARY ALLOCATED TAXI RANK.
- 7.1.1.1 TSAKANE MAIN TAXI RANK (Origin), BRAKPAN STATION TAXI RANK (Destination) -GPEMM(GBTA)0835(1001ZZ1001ZV00056549)FROM TSAKANE TOWNSHIP LOAD,PROCEED STRAIGHT AND JOIN GELUKSDAL ROAD DROP OFF AND LOAD,TURN RIGHT INTO HEIDELBURG ROAD DROP OFF AND LOAD,PROCEED STRAIGHT INTO DALPARK EXTENSION 1 DROP OFF AND LOAD,PROCEED STRAIGHT INTO MINNERBRON, PROCEED STRAIGHT INTO DALPARK EXTENSION 6 DROP OFF AND LOAD, PROCEED STRAIGHT INTO LACHVILLE DROP OFF AND LOAD, PROCEED STRAIGHT INTO BRENDHEST DROP OFF AND LOAD, PROCEED STRAIGHT INTO STATE MINES DROP OFF AND LOAD, AND RETURN BACK SAME ROUTE TO TSAKANE TOWNSHIP.
- 7.1.1.1 TSAKANE MAIN TAXI RANK (Origin), ALBERTON PADSTOW TAXI RANK (Destination) -GPEMM(GBTA)0836(1001ZZ1001OP00056550)FROM TSAKANE TOWNSHIP LOAD, TURN LEFT INTO ZULU STREET, PROCEED STRAIGHT AND JOIN 12TH ROAD, TURN LEFT INTO GELUKSDAL ROAD, TURN RIGHT INTO HEIDELBURG ROAD, TURN LEFT INTO ELSBURG ROAD R554, TURN LEFT INTO HEIDELBURG ROAD, TURN RIGHT INTO PADSTON STREET, TURN LEFT INTO PADSTONE TAXI RANK DROP OFF AND LOAD AND RETURN BACK SAME ROUTE TO TSAKANE TOWNSHIP.
- 7.1.1.1 CARNIVAL CITY TAXI RANK (Origin), ALBERTON PADSTOW TAXI RANK (Destination) -GPEMM(GBTA)0837(1001ZX1001OP00056551)FROM CARNIVAL CITY CASINO TAXI RANK, TURN RIGHT INTO R554, TURN LEFT INTO HEIDELBURG ROAD, TURN RIGHT INTO PADSTONE STREET, TU RN LEFT INTO PADSTON TAXI RANK DROP OFF AND LOAD AND RETURN BACK SAME ROUTE TO TSAKANE TOWNSHIP.
- 7.1.1.2 GELUKSDAL BLUE TAXI RANK (Origin), BRAKPAN STATION TAXI RANK (Destination) -GPEMM(GBTA)0804(1001ZW1001ZV00056514)FROM GELUKSDAL BLUE TAXI RANK LOAD, PROCEED STRAIGHT 46

INTO UITTOG AVENUE, TURN RIGHT GELUKSDAL ROAD, TURN LEFT INTO 12TH ROAD DROP OFF AND LOAD ALONG THE ROUTE, TURN LEFT INTO ERGO ROAD DROP OFF AND LOAD ALONG THE ROUTE, PROCEED STRAIGHT AND JOIN LEMMER ROAD DROP OFF AND LOAD ALONG THE ROUTE, TURN RIGHT INTO GOODS ROAD DROP OFF AND LOAD ALONG THE ROUTE, TURN RIGHT INTO STOFFBERG AVENUE DROP OFF AND LOAD ALONG THE ROUTE ,PROCEED STRAIGHT AND TURN LEFT INTO CAVENDISH AVENUE ROP OFF AND LOAD ,TURN LEFT INTO VOORTREKKER STREET DROP OFF AND LOAD,PROCEED STRAIGHT AND TURN LEFT INTO STATION ROAD DROP OFF AND LOAD,PROCEED STRAIGHT INTO BRAKPAN STATION TAXI RANK DROP OFF AND LOAD AND RETURN BACK SAME ROUTE TO GELUKSDAL BLUE TAXI RANK.

7.1.1.2 GELUKSDAL BLUE TAXI RANK (Origin), BRAKPAN STATION TAXI RANK (Destination) -GPEMM(GBTA)0804A1(1001ZW1001ZV00056515)FROM GELUKSDAL BLUE TAXI RANK TAXI LOAD, PROCEED STRAIGHT INTO UITTOG AVENUE, TURN RIGHT INTO RHEUMANELLA DRIVE, TURN LEFT INTO GELUKSDAL ROAD, TURN RIGHT INTO HEIDELBERG ROAD, TURN RIGHT INTO KOOT STREET DROP OFF AND LOAD, PROCEED STRAIGHT AND JOIN DENNER ROAD, DROP OFF AND LOAD, PROCED STRAIGHT AND JOIN GOODS ROAD, TURN RIGHT INTO STOFFBERG AVENUE DROP OFF AND LOAD ALONG THE ROUTE, PROCEED STRAIGHT AND TURN LEFT INTO CAVENDISH AVENUE ROP OFF AND LOAD ,TURN LEFT INTO VOORTREKKER STREET DROP OFF AND LOAD, PROCEED STRIAGHT AND TURN LEFT INTO STATION ROAD DROP OFF AND LOAD, PROCEED STRAIGHT INTO BRAKPAN STATION TAXI RANK DROP OFF AND LOAD AND RETURN BACK SAME ROUTE TO GELUKSDAL BLUE TAXI RANK.

В

- 7.1.1.2 GELUKSDAL BLUE TAXI RANK (Origin), BRAKPAN STATION TAXI RANK (Destination) -GPEMM(GBTA)0804A2(1001ZW1001ZV00056516)FROM GELUKSDAL BLUE TAXI RANK TAXI LOAD, PROCEED STRAIGHT INTO UITTOG AVENUE, TURN RIGHT INTO RUTH FIRST STREET, TURN RIGHT INTI KENNETH WILLIAMS DRIVE, TUTRN LEFT INTO RHEUMANELLA DRIVE, TURN LEFT INTO GELUKSDAL ROAD, TURN RIGHT INTO HEIDELBERG ROAD, TURN RIGHT INTO KOOT STREET DROP OFF AND LOAD, PROCEED STRAIGHT AND JOIN DENNER ROAD, DROP OFF AND LOAD, PROCED STRAIGHT AND JOIN GOODS ROAD, TURN RIGHT INTO STOFFBERG AVENUE DROP OFF AND LOAD ALONG THE ROUTE , PROCEED STRAIGHT AND TURN LEFT INTO CAVENDISH AVENUE ROP OFF AND LOAD, TURN LEFT INTO VOORTREKKER STREET DROP OFF AND LOAD, PROCEED STRAIGHT AND TURN LEFT INTO STATION ROAD DROP OFF AND LOAD, PROCEED STRAIGHT INTO BRAKPAN STATION TAXI RANK DROP OFF AND LOAD AND RETURN BACK SAME ROUTE TO GELUKSDAL BLUE TAXI RANK.
- 7.1.1.2 GELUKSDAL BLUE TAXI RANK (Origin), CARNIVAL CITY TAXI RANK (Destination) -GPEMM(GBTA)0805(1001ZW1001ZX00056517)FROM GELUKSDAL BLUE TAXI RANK TAXI LOAD,PROCEED STRAIGHT INTO UITTOG AVENUE,TURN LEFT INTO GELUKSDAL ROAD,PROCEED STRAIGHT AND TURN RIGHT INTO HEIDELBURG ROAD,TURN LEFT INTO AIRPORT ROAD DROP OFF,PROCEED STRAIGHT AND TURN LEFT INTO ELSBURG ROAD,TURN RIGHT INTO CARNIVAL CITY TAXI RANK DROP OFF AND LOAD AND RETURN BACK SAME ROUTE TO GELUKSDAL BLUE TAXI RANK.
- 7.1.1.2 GELUKSDAL BLUE TAXI RANK (Origin), DUNSWART STATION TAXI RANK (Destination) -GPEMM(GBTA)0806(1001ZW1001JS00056518)FROM GELUKSDAL BLUE TAXI RANK TAXI LOAD,PROCEED STRAIGHT INTO UITTOG AVENUE,TURN LEFT INTO GELUKSDAL ROAD,TURN RIGHT INTO HEILDELBURG ROAD PROCEED STRAIGHT AND TURN LEFT INTO AIRPORT ROAD DROP OFF AND LOAD,TURN RIGHT INTO VAN DYK ROAD,PROCEED STRAIGHT INTO BARRY MARAIS DRIVE ,TURN RIGHT COMMISSIONER STREET DROP OFF,TURN LEFT INTO MAIN REEF ROAD TURN LEFT INTO DUNSWART STATION TAXI RANK DROP OFF AND LOAD AND RETURN BACK SAME ROUTE TO GELUKSDAL BLUE TAXI RANK .
- 7.1.1.2 TSAKANE MAIN TAXI RANK (Origin), HEIDELBERG TAXI RANK* (Destination) -GPEMM(GBTA)0808(1001ZZ1001WM10056519)FROM TSAKANE TAXI RANK LOAD, PROCEED STRAIGHT AND JOIN GELUKSDAL ROAD, TURN LEFT INTO R23, TURN LEFT INTO LOUW STREET, TURN RIGHT INTO JACOBS STREET, TURN LEFT INTO VOORTREKKER STREET, PROCEED STRAIGHT INTO HEIDELBERG TAXI RANK DROP OFF AND LOAD AND RETURN BACK SAME ROUTE TO TSAKANE TAXI RANK.
- 7.1.1.2 BRAKPAN STATION TAXI RANK (Origin), BOSMAN STATION MAIN TAXI RANK (Destination) -GPEMM(GBTA)0809(1001ZV1001RS10056520)FROM BRAKPAN STATION TAXI RANK LOAD, TURN LEFT INTO STATION ROAD, PROCEED STRAIGHT INTO MAIN REEF ROAD, TURN RIGHT INTO SNAKE ROAD, TURN LEFT INTO PRETORIA ROAD, TURN RIGHT INTO GREAT NORTH ROAD ,PROCEED STRAIGHT AND TURN RIGHT INTO BRAND WOOD PARK, TURN RIGHT INTO R21,PROCEED STRAIGHT AND JOIN VAN DER WALT STREET, TURN LEFT INTO RAILWAY STREET, TURN RIGHT INTO BOSMAN STREET,PROCEED STRAIGHT INTO PRETORIA STATION BOSMAN TAXI RANK DROP OFF AND LOAD AND RETURN BACK SAME ROUTE TO BRAKPAN STATION TAXI RANK.
- 7.1.1.2 BRAKPAN STATION TAXI RANK (Origin), PRETORIA PUTLA TAXI RANK (Destination) -GPEMM(GBTA)0810(1001ZV10020410056521)FROM BRAKPAN STATION TAXI RANK LOAD, TURN LEFT STATION

ROAD, PROCEED STRAIGHT INTO MAIN REEF ROAD, TURN RIGHT INTO SNAKE ROAD, TURN LEFT INTO PRETORIA ROAD, TURN RIGHT INTO GREAT NORTH ROAD, PROCEED STRAIGHT AND TURN RIGHT INTO BRAND WOOD PARK, TURN RIGHT INTO R21, PROCEED STRAIGHT AND JOIN VAN DER WALT STREET, TURN RIGHT INTO BOOM STREET, TURN LEFT INTO H.F. VERWOERD ROAD, TURN RIGHT INTO PUTLA TAXI RANK DROP OFF AND LOAD AND RETURN BACK SAME ROUTE TO BRAKPAN STATION TAXI RANK

- 7.1.1.2 BRAKPAN STATION TAXI RANK (Origin), PRETORIA PUTLA TAXI RANK (Destination) -GPEMM(GBTA)0810A1(1001ZV10020410056522)FROM BRAKPAN STATION TAXI RANK LOAD, TURN LEFT STATION ROAD, PROCEED STRAIGHT INTO MAIN REEF ROAD, TURN RIGHT INTO SNAKE ROAD, TURN LEFT INTO PRETORIA ROAD, TURN RIGHT INTO GREAT NORTH ROAD , PROCEED STRAIGHT AND TURN RIGHT INTO BRAND WOOD PARK, TURN RIGHT INTO R23, PROCEED STRAIGHT AND TURN RIGHT INTO PRETORIA ROAD, DROP OFF AT OAKMOOR EAST TAXI RANK, PROCEED STRAIGHT AND TURN RIGHT INTO OLIFANTSFONTEIN ROAD, ON RAMP INTO R21, PROCEED STRAIGHT AND JOIN VAN DER WALT STREET, TURN RIGHT INTO BOOM STREET, TURN LEFT INTO H.F. VERWOERD ROAD , TURN RIGHT INTO PUTLA TAXI RANK DROP OFF AND LOAD AND RETURN BACK SAME ROUTE TO BRAKPAN STATION TAXI RANK.
- 7.1.1.2 TSAKANE MAIN TAXI RANK (Origin), MEYERTON TAXI RANK (MEYERTON) (Destination) -GPEMM(GBTA)0811(1001ZZ10002J10056523)FROM TSAKANE MAIN TAXI RANK TURN RIGHT INTO BLACK ROAD,TURN RIGHT INTO NDABA STREET,PROCEED STRAIGHT INTO 12TH ROAD,TURN LEFT INTO GELUKSDAL ROAD,TURN LEFT INTO HEIDELBURG ROAD,PROCEED STRAIGHT AND TURN RIGHT INTO R550,TURN LEFT INTO M6,PROCEED STRAIGHT INTO DALESIDE DROP OFF,PROCEED STRAIGHT INTO MEYERTON TAXI RANK DROP OFF AND LOAD AND RETURN BACK SAME ROUTE TO TSAKANE MAIN TAXI RANK.
- 7.1.1.3 TSAKANE MAIN TAXI RANK (Origin), BRAKPAN STATION TAXI RANK (Destination) -GPEMM(GBTA)0812(1001ZZ1001ZV00056524)FROM TSAKANE TOWNSHIP PROCEED STRAIGHT INTO BLACK ROAD,TURN LEFT INTO VLAKFONTEIN DROP OFF AND LOAD, TURN RIGHT INTO 12TH ROAD DROP OFF AND LOAD,TURN LEFT INTO ERGO ROAD DROP OFF AND LOAD, TURN LEFT INTO LEMMER ROAD DROP OFF AND LOAD,TURN RIGHT INTO GOODS ROAD DROP OFF AND LOAD,TURN RIGHT INTO STOFBERG ROAD,TURN LEFT INTO CAVENDISH ROAD DROP OFF AND LOAD,TURN LEFT INTO VOORTREKKER DROP OFF,TURN LEFT INTOO STATION ROAD DROP OFF,PROCEED STRAIGHT INTO BRAKPAN STATION TAXI RANK DROP OFF AND LOD AND RETURN BACK SAME ROUTE TO TSAKANE TOWNSHIP.
- 7.1.1.3 TSAKANE MAIN TAXI RANK (Origin), BRAKPAN STATION TAXI RANK (Destination) -GPEMM(GBTA)0812A1(1001ZZ1001ZV00056525)FROM TSAKANE TOWNSHIP PROCEED STRAIGHT INTO BLACK ROAD,TURN LEFT INTO VLAKFONTEIN DROP OFF AND LOAD, ,TURN RIGHT INTO 12TH ROAD DROP OFF AND LOAD,TURN RIGHT INTO KWA THEMA ROAD,PROCEED STRAIGHT AND JOIN RIETVILLE ,TURNN LEFT INTO PRINCE GEORGE STREET DROP OFF AND LOAD,TURN LEFT INTO STOFFBERG STREET,TURN RIGHT INTO STATION ROAD,PROCEED STRAIGHT INTO BRAKPAN STATION TAXI RANK DROP OFF AND LOAD AND RETURN BACK SAME ROUTE TO TSAKANE TOWNSHIP..
- 7.1.1.3 BRAKPAN STATION TAXI RANK (Origin), GERMISTON MAIN TAXI RANK (Destination) -GPEMM(GBTA)0815(1001ZV1001MM00056526)FROM GREATER BRAKPAN STATION TAXI RANK LOAD,TURN LEFT INTO STATION ROAD,TURN LEFT INTO VOORTREKKER, TURN LEFT INTO VAN DER WALT STREET,TURN RIGHT INTO HENDRICK POTGIETER,PROCEED STRAIGHT INTO ATHLONE SDTREET,PROCEED STRAIGHT INTO AIRPORT ROAD DROP OFF AND LOAD,PROCEED STRAIGHT INTO JUBILEE STREET, TURN LEFT INTO LEEUWKOP ROAD,TURN ROIGHT INTO M46 WEST,TURN RIGHT INTO RAILWAY STREET,TURN RIGHT INTO GERMISTON STATION TAXI RANK DROP OFF AND LOAD AND RETURN BACK SAME ROUTE TO GREATER BRAKPAN STATION TAXI RANK.
- 7.1.1.3 CARNIVAL CITY TAXI RANK (Origin), JOHANNERSBURG CNR.WANDERERS STREET & NOORD STREET TEMPORARY ALLOCATED TAXI RANK (Destination) - GPEMM(GBTA)0816(1001ZX10020510056527)FROM CARNIVAL CASINO TAXI RANK LOAD, TURN LEFT INTO R554, TURN LEFT INTO R23, TURN LEFT N17, OFF RAMP, TURN LEFT INTO PRETORIA ROAD, TURN LEFT INTO M2, TURN LEFT JOE SLOVO DRIVE, TURN LEFT INTO ANDERSON STREET, TURN RIGHT INTO TROYE STREET DROP OFF, TURN LEFT INTO COMMISSIONER STREET DROP OFF, TURN RIGHT INTO VON WEILLEIGH STREET DROP OFF, KLEIN STREET DROP OFF, TURN LEFT PLEIN DROP OFF, TURN RIGHT INTO WANDERERS STREET DROP OFF AND LOAD IN CORNER WANDERERS AND NOORD STREET AND RETURN BACK SAME ROUTE TO CARNIVAL CITY CASINO TAXI RANK.
- 7.1.1.3 MALANDELA TAXI RANK (Origin), DUNSWART STATION TAXI RANK (Destination) -GPEMM(GBTA)0817(1002061001JS00056528)FROM MALANDELA TAXI RANK LOAD, TURN LEFT INTO ZULU, PROCEED STRAIGHT INTO 12TH ROAD, TURN LEFT INTO GELUKSDAL ROAD, TURN RIGHT INTO HEIDELBURG ROAD, TURN LEFT INTO AIRPORT ROAD, TURN RIGHT INTO BARRY MARAIS ROAD, PROCEED STRAIGHT AND JOIN COMMISSIONER DROP OFF AND LOAD, TURN LEFT INTO MAIN REEF ROAD, TURN LEFT INTO DUNSWART TAXI RANK DROP OFF AN DLOAD AND RETURN BACK SAME ROUTE TO MALANDELA TAXI RANK.
- 7.1.1.3 MALANDELA TAXI RANK (Origin), DUNSWART STATION TAXI RANK (Destination) -

GPEMM(GBTA)0817A1(1002061001JS00056529)FROM MALANDELA TAXI RANK LOAD, TURN LEFT INTO ZULU, PROCEED STRAIGHT INTO 12TH ROAD, TURN LEFT INTO GELUKSDAL ROAD, TURN RIGHT INTO HEIDELBURG ROAD, TURN LEFT INTO ELSBURG ROAD, PROCEED STRAIGHT INTO CARNIVAL CITY DROP OFF, TURN RIGHT INTO VAN DYK ROAD, TURN LEFT INTO AIRPORT ROAD, TURN RIGHT INTO BARRY MARAIS ROAD, PROCEED STRAIGHT AND JOIN COMMISSIONER DROP OFF AND LOAD, TURN LEFT INTO MAIN REEF ROAD, TURN LEFT INTO DUNSWART TAXI RANK DROP OFF AN DLOAD AND RETURN BACK SAME ROUTE TO MALANDELA TAXI RANK.

- 7.1.1.3 TSAKANE MAIN TAXI RANK (Origin), VOSLOORUS TRANSFER TAXI RANK (Destination) -GPEMM(GBTA)0819(1001ZZ1001OV00056530)FROM TSAKANE MAIN TAXI RANK LOAD, TURN LEFT INTO VLAKFONTEIN ROAD, TURN LEFT INTO 12TH ROAD, TURN RIGHT INTO GELUKSDAL ROAD, TURN LEFT INTO HEIDELBERG ROAD, TURN RIGHT INTO R550, TURN RIGHT INTO DIANA ROAD, TURN RIGHT INTO R103, TUR N LEFT INTO BARRY MARAIS ROAD, TURN LET INTO VOSLOORUS TRANSFER TAXI RANLK DROP OFF AND LOAD AND RETURN BACK SAME ROUTE TO TSAKANE MAIN TAXI RANK.
- 7.1.1.3 TSAKANE MAIN TAXI RANK (Origin), VOSLOORUS TRANSFER TAXI RANK (Destination) -GPEMM(GBTA)0819A1(1001ZZ1001OV00056531)FROM TSAKANE MAIN TAXI RANK LOAD, TURN LEFT INTO VLAKFONTEIN ROAD, TURN RIGHT INTO 12TH ROAD, TURN LEFT INTO ERGO ROAD, TURN LEFT INTO SPRINGS ROAD, PROCEED STRAIGHT AND JOIN R554, TURN LEFT INTO BARRY MARAIS ROAD, TURN LEFT INTO VOSLOORUS TRANSFER TAXI RANK DROP OFF AND LOAD AND RETURN BACK SAME ROUTE TO TSAKANE MAIN TAXI RANK.

3) 02 WEBBER ROAD, GERMISTON, GERMISTON, 1401 GREATER GERMISTON TAXI ASSOCIATION

Gazette Number: GPG110 (09 Apr 2014)

- AOGPGP0114712 2) BD MPANZA 7009135407082
 2
 4) LGPGP0138374 Transfer of OL
- 6)

7.1.) Proposed List of Routes

7.1.1.) Minibus taxi-type service

7.1.1.1. GERMISTON STATION MAIN TAXI RANK (Origin), BENONI STATION TAXI RANK (Destination) -GPEMM(GGTA)0911(1001N31000P100055604)FROM GERMISTON STATION TAXI RANK LOAD,TURN LEFT INTO RAILWAY STREET,TURN LEFT INTO LINTON JONES STREET,PROCEED STRAIGHT AND JOIN TIDE ROAD,PROCEED STRAIGHT INTO LOWER BOKSBURG ROAD,PROCEED STRAIGHT INTO RONDEBULT ROAD,TURN LEFT INTO COMMISIONER STREET DROP OFF,PROCEED STRAIGHT INTO LEEUWPOORT STREET,PROCEED STRAIGHT AND JOIN COMMISIONER STREET DROP OFF, TURN RIGHT INTO LINCOLN ROAD DROP OFF,TURN RIGHT INTO BIRMINGHAM STREET,TURN LEFT INTO LYNTON STREET,DROP OFF AND LOAD,PROCEED STRAIGHT INTO BENONI STATION TAXI RANK DROP OFF AND LOAD AND RETURN BACK SAME ROUTE TO GERMISTON STATION TAXI RANK.

5) 1 x 11 (Seating)

7.1.1.2. GERMISTON STATION MAIN TAXI RANK (Origin), LESEDI TAXI RANK (VOSLOORUS) (Destination) -GPEMM(GGTA)0914(1001N31001UT00055610)FROM GERMISTON STATION TAXI RANK LOAD, TURN LEFT INTO RAILWAY STREET, TURN RIGHT INTO OOSTHUIZEN STREET, TURN LEFT INTO VICTORIA STREET, PROCEED STRAIGHT AND JOIN ELSBURG ROAD,PROCEED STRAIGHT AND JOIN OLIVIER ROAD,PROCEED STRAIGHT AND JOIN WERBER ROAD,PROCEED STRAIGHT AND JOIN OSBORN ROAD AND DEKEMA STREET, DROP OFF AND LOAD,PROCEED STRAIGHT AND JOIN LEONDALE ROAD,TURN LEFT INTO R103, OLD HEIDELBURG ROAD DROP OFF AND LOAD,TURN RIGHT INTO BARRY MARAIS DRIVE,TURN RIGHT INTO SAM SEKOATI AVENUE DROP OFF AND LOAD,PROCEED STRAIGHT AND JOIN UKUSAKUSA STREET DROP OFF AND LOAD,PROCEED STRAIGHT AND TURN RIGHT INTO UMZUKUZA STREET DROP OFF AND LOAD, PROCEED STRAIGHT INTO EXTENSION 25 DROP OFF AND LOAD,RETURN BACK TO SAM SEKOATI AVENUE, TURN LEFT INTO NGUZA STREET DROP OFF AND LOAD,PROCEED STRAIGHT INTO EXTENSION 28 DROP OFF AND LOAD ALONG THE ROUTE,TURN RIGHT INTO UMZILA STREET DROP OFF AND LOAD, PROCEED STRAIGHT INTO OFF AND LOAD,PROCEED STRAIGHT INTO EXTENSION 28 DROP OFF AND LOAD ALONG THE ROUTE,TURN RIGHT INTO UMZILA STREET DROP OFF AND LOAD, TURN LEFT INTO NGUZA STREET DROP OFF AND LOAD,RROCEED STRAIGHT INTO EXTENSION 28 DROP OFF AND LOAD ALONG THE ROUTE,TURN RIGHT INTO KHOZA STREET DROP OFF AND LOAD, TURN LEFT INTO ROETS DRIVE,TURN RIGHT INTO M.C. BOTHA DRIVE,TURN RIGHT INTO LESEDI TAXI RANK(VOSLOORUS) DROP OFF AND LOAD.

RETURN ROUTE: FROM LESEDI TAXI RANK TURN RIGHT INTO M.C.BOTHA DRIVE, PROCEED STRAIGHT AND JOIN BARRY MARAIS DRIVE, TURN RIGHT INTO OLD HEIDELBURG ROAD, LOAD, AND REUTRN BACK SAME ROUTE TO GERMISTON STATION TAXI RANK.

ALTERNATIVE RETURN ROUTE: FROM LESEDI TAXI RANK TURN RIGHT INTO M.C.BOTHA DRIVE, PROCEED STRAIGHT AND JOIN BARRY MARAIS DRIVE,ON RAMP INTO N3, OFF RAMP INTO GERMISTON,PROCEED STRAIGHT AND JOIN REFINERY ROAD DROP OFF,TURN LEFT INTO JACK STREET DROP OFF,TURN RIGHT INTO RAILWAY STREET,TURN LEFT INTO GERMISTON STATION TAXI RANK.

7.1.1.3. GERMISTON STATION MAIN TAXI RANK (Origin), VOSLOORUS TRANSFER TAXI RANK (Destination) -GPEMM(GGTA)0916(1001N31001OV00055616)FROM GERMISTON STATION TAXI RANK LOAD, TURN LEFT INTO

RAILWAY STREET, TURN RIGHT INTO OOSTHUIZEN STREET, TURN LEFT INTO VICTORIA STREET, PROCEED STRAIGHT AND JOIN ELSBURG ROAD, PROCEED STRAIGHT AND JOIN OLIVIER ROAD, PROCEED STRAIGHT AND JOIN WERBER ROAD, PROCEED STRAIGHT AND JOIN OSBORN ROAD, TURN LEFT INTO NITROGEN STREET DROP OFF AND LOAD, TURN LEFT INTO DRAGON STREET DROP OFF AND LOAD, TURN RIGHT INTO LEONDALE ROAD, TURN LEFT INTO R103, OLD HEIDELBURG ROAD DROP OFF AND LOAD, TURN RIGHT INTO BARRY MARAIS DRIVE, TURN LEFT INTO VOSLOORUS TRANSFER TAXI RANK DROP OFF AND LOAD AND RETURN BACK UNTIL ELSBURG JOIN MEYER STREET, TURN RIGHT INTO RAILWAY STREET, TURN LET INTO GERMISTON STATION TAXI RANK.

- 7.1.1.4. GERMISTON STATION MAIN TAXI RANK (Origin), CORNER LUTHANDO STREET & LEONDALE ROAD (LEONDALE) (Destination) - GPEMM(GGTA)0915(1001N31001UR00055617)FROM GERMISTON STATION RANK LOAD, FROM GERMISTON STATION TAXI RANK LOAD, TURN LEFT INTO RAILWAY STREET, TURN RIGHT INTO OOSTHUIZEN STREET, TURN LEFT INTO VICTORIA STREET, PROCEED STRAIGHT AND JOIN ELSBURG ROAD DROP OFF AND LOAD,PROCEED STRAIGHT AND JOIN OLIVIER ROAD DROP OFF AND LOAD,PROCEED STRAIGHT AND JOIN WERBER ROAD,PROCEED STRAIGHT AND JOIN OSBORN ROAD,PROCEED STRAIGHT AND DROP OFF AND LOAD AT LICENCE DEPARTMENT,TURN RIGHT INTO VAN DYK ROAD R554,PROCEED STRAIGHT AND JOIN LEONDALE ROAD,TURN LEFT INTO LUTHANDO STREET DROP OFF AND LOAD,TURN LEFT INTO LITHEMBA STREET,TURN RIGHT INTO BUSASA STREET,RETURN BACK TO LUTHANDO STREET AND LITHEMBA STREET DROP OFF AND LOAD AND RETURN BACK SAME ROUTE UNTIL ELSBURG JOIN MEYER STREET,TURN RIGHT INTO JACK STREET,TURN RIGHT INTO RAILWAY STREET,TURN LET INTO GERMISTON STATION TAXI RANK.
- 7.1.1.5. GERMISTON STATION MAIN TAXI RANK (Origin), JOHANNESBURG NOORD STREET TEMPORARY ALLOCATED TAXI RANK (Destination) - GPEMM(GGTA)0917.A1(1001N31001ND10055620)FROM GERMISTON STATION TAXI RANK LOAD, PROCEED STRAIGHT AND JOIN PLANTATION ROAD, TURN RIGHT INTO RAND ROAD, TURN LEFT INTO PARK STREET, TURN LEFT INTO JACK STREET, PROCEED STRAIGHT AND JOIN M2 WEST, OFF RAMP INTO CLEVELAND DROP OFF, ON RAMP AND JOIN M2 WEST, OFF RAMP INTO DENVER DROP OFF, ON RAMP INTO M2 WEST AND OFF RAMP INTO BENROSE DROP OFF, ON RAMP INTO M2 WEST, OFF RAMP INTO GAZAINE, ON RAMP INTO M2 WEST, ON RAMP INTO JOE SLOVO DRIVE, PROCEED STRAIGHT AND TURN LEFT INTO MOOI STREET DROP OFF, TURN RIGHT INTO END STREET, PROCEED STRAIGHT AND JOIN NOORD STREET TEMPORARY ALLOCATED TAXI RANK DROP OFF AND LOAD.

RETURN ROUTE: FROM NOORD STREET, TURN RIGHT INTO END STREET, TURN LEFT INTO ROCKEY STREET, TURN RIGHT INTO SIVEWRIGHT STREET, PROCEED STRAIGHT AND ON RAMP INTO M2 EAST, TURN RIGHT INTO REFINERY ROAD, TURN LEFT INTO JACK STREET DROP OFF, PROCEED STRAIGHT AND JOIN PARK ROAD DROP OFF, TURN RIGHT INTO RAILWAY STREET DROP OFF, TURN LEFT INTO GERNISTON STATION TAXI RANK.

- 7.1.1.6. GERMISTON STATION MAIN TAXI RANK (Origin), JOHANNESBURG NOORD STREET TEMPORARY ALLOCATED TAXI RANK (Destination) - GPEMM(GGTA)0917(1001N31001ND10055621)FROM GERMISTON STATION TAXI RANK LOAD,PROCEED STRAIGHT AND JOIN PLANTATION ROAD,TURN RIGHT INTO RAND ROAD,TURN LEFT INTO PARK STREET,TURN LEFT INTO JACK STREET,PROCEED STRAIGHT AND JOIN M2 WEST,OFF RAMP INTO CLEVELAND DROP OFF,ON RAMP AND JOIN M2 WEST,OFF RAMP INTO DENVER DROP OFF,ON RAMP INTO M2 WEST AND OFF RAMP INTO BENROSE DROP OFF,ON RAMP INTO M2 WEST,OFF RAMP INTO GAZAINE,ON RAMP INTO M2 WEST,ON RAMP INTO JOE SLOVO DRIVE,OFF RAMP INTO ANDERSON STREET DROP OFF,TURN RIGHT INTO TROYE STREET DROP OFF,PROCEED STRAIGHT AND JOIN TWIST STREET,TURN RIGHT INTO NOORD STTREET TEMPORARY ALLOCATED TAXI RANK DROP OFF AND LOAD . RETURN ROUTE: FROM NOORD STREET,TURN RIGHT INTO END STREET,TURN LEFT INTO M2 EAST,TURN RIGHT INTO SIVEWRIGHT STREET,PROCEED STRAIGHT AND ON RAMP INTO M2 EAST,TURN RIGHT INTO ROUTE: FROM NOORD STREET,TURN RIGHT INTO END STREET,TURN RIGHT INTO M2 FARST,TURN RIGHT INTO REFINERY ROAD,TURN LEFT INTO JACK STREET DROP OFF,PROCEED STRAIGHT AND NEAMP INTO M2 EAST,TURN RIGHT INTO REFINERY ROAD,TURN LEFT INTO JACK STREET DROP OFF,PROCEED STRAIGHT AND NEAMP INTO M2 EAST,TURN RIGHT INTO REFINERY ROAD,TURN LEFT INTO JACK STREET DROP OFF,PROCEED STRAIGHT AND STREET STRIGHT AND JOIN PARK ROAD DROP OFF, TURN RIGHT INTO RAILWAY STREET DROP OFF,TURN LEFT INTO GERMISTON STATION TAXI RANK.
- 7.1.1.7. GERMISTON STATION MAIN TAXI RANK (Origin), Brakpan Station (Station & Victoria) (Destination) -GPEMM(GGTA)0918(1001N310000J00055622)FROM GERMISTON STATION TAXI RANK LOAD, TURN LEFT INTO RAILWAY STREET, TURN LEFT INTO LINTON JONES STREET, PROCEED STRAIGHT AND JOIN TIDE ROAD, PROCEED STRAIGHT INTO LOWER BOKSBURG ROAD, PROCEED STRAIGHT INTO RONDEBULT ROAD, TURN LEFT INTO COMMISIONER STREET DROP OFF, PROCEED STRAIGHT INTO LEEUWPOORT STREET, TURN RIGHT INTO JUBILLE ROAD, PROCEED STRAIGHT AND JOIN AIRPORT ROAD, PROCEED STRAIGHT AND JOIN ATHLONE DRIVE, TURN LEFT INTO VAN DER WALT ROAD, DROP OFF, TURN RIGHT INTO VOORTREKKER STREET DROP OFF, PROCEED STRAIGHT INTO BRAKPAN STATION TAXI RANK DROP OFF AND LOAD AND RETURN BACK SAME ROUTE TO GERMISTON STATION TAXI RANK.

1) AOGPGP0114716 2) PP MASHABELA 8508045749086

3) 7 NBALO STREET, KWA-THEMA, SPRINGS, 1575 SPRINGS TAXI ASSOCIATION
5) 1 x 14 (Seating)

4) LGPGP0116992 Transfer of OL

Gazette Number: GPG110 (09 Apr 2014)

6)

7.1.) Proposed List of Routes

- 7.1.1.) Minibus taxi-type service
- 7.1.1.1. SPRINGS MAIN TAXI RANK (Origin), BENONI STATION TAXI RANK (Destination) -GPEMM(STA)2207(1001OG1000P100056013)FROM SPRINGS MAIN TAXI RANK LOAD, TURN LEFT INTO FIRST STREET, TURN RIGHT INTO FIRST AVENUE, TURN LEFT INTO FOURTH AVENUE, TURN RIGHT INTO PAUL KRUGER ROAD, TURN LEFT INTO MAIN REEF ROAD R29, TURN LEFT INTO RANGE VIEW ROAD, TURN RIGHT INTO VOORTREKKEER ROAD, TURN LEFT INTO UPPER AVENUE, TURN LEFT INTO LIVERPOOL ROAD, TURN RIGHT INTO LUTON ROAD, PROCEED STRAIGHT INTO BENONI STATION TAXI RANK DROP OFF AND LOAD AND RETURN BACK SAME ROUTE TO SPRINGS MAIN TAXI RANK.
- 7.1.1.2. SPRINGS MAIN TAXI RANK (Origin), BENONI STATION TAXI RANK (Destination) -

GPEMM(STA)2207.A1(1001OG1000P100056014)FROM SPRINGS MAIN TAXI RANK LOAD, TURN LEFT INTO FIRST STREET, TURN RIGHT INTO FIRST AVENUE, TURN LEFT INTO FOURTH AVENUE, TURN RIGHT INTO PAUL KRUGER ROAD, TURN LEFT INTO MAIN REEF ROAD R29, TURN LEFT INTO RANGE VIEW ROAD, TURN RIGHT INTO VOORTREKKER ROAD, TURN RIGHT INTO LAKESIDE MALL TAXI RANK DROP OFF, TURN LEFT INTO VOORTREKKER STREET, PROCEED STRAIGHT INTO AMPTHILL STREET, TURN RIGHT INTO HARPUR STREET, TURN LEFT INTO LIVERPOOL STREET, TURN RIGHT INTO LUTON STREET, INTO BENONI STATION TAXI RANK DROP OFF.

RETURN ROUTE: FROM TAXI RANK TURN LEFT INTO LUTON STREET, TURNLEFT INTO LIVERPOOL STREET, TURN RIGHT INTO HARPUR STREET, TURN RIGHT INTO RANGE VIEW ROAD, TURN LEFT INTO RANGE VIEW ROAD, TURN RIGHT INTO MAIN REEF ROAD AND RETURN BACK SAME ROUTE TO SPRINGS MAIN TAXI RANK.

- 7.1.1.3. SPRINGS MAIN TAXI RANK (Origin), JOHANNESBURG PARK CITY MAIN TAXI RANK (Destination) -GPEMM(STA)2211(1001OG1001S010056015)FROM SPRINGS MAIN TAXI RANK LOAD, TURN RIGHT INTO FIRST STREET RIGHT, TURN RIGHT INTO MAIN REEF ROAD, TURN LEFT INTO PLANTATION ROAD, TURN RIGHT INTO WEST ROAD R554, TURN LEFT INTO TONK METER ROAD, TURN RIGHT INTO N17, PROCEED STRAIGHT AND OFF RAMP INTO WEMMER PAN ROAD, TURN LEFT INTO FRINNEL ROAD, TURN RIGHT INTO ROSSETTENVILLE ROAD, PROCEED STRAIGHT AND JOIN VON WILLIEGH, TURN RIGHT INTO KLEIN STREET, TURN LEFT INTO PLEIN STREET, TURN LEFT INTO PLEIN STREET, TURN RIGHT INTO RISSIK STREET, TURN RIGHT INTO DE VILLERS STREET, TURN LEFT INTO WANDERERS STREET, TURN LEFT INTO JOHANNEBURG PARK CITY TAXI RANK DROP OFF AND LOAD AND RETURN BACK SAME ROUTE TO SPRINGS MAIN TAXI RANK.
- 7.1.1.4. SPRINGS MAIN TAXI RANK (Origin), LAS VEGAS TAXI RANK (ETWATWA) (Destination) -GPEMM(STA)2215(1001OG1001K800056016)FROM SPRINGS MAIN TAXI RANK LOAD, TURN LEFT INTO FIRST STREET, TURN RIGHT TO FIRST AVENUE, TURN LEFT INTO SECOND STREET, TURN RIGHT WELGEDAGT ROAD (R555,) TURN RIGHT INTO N12 WITBANK ROAD, PROCEED STRAIGHT AND JOIN HOLLFONTEIN ROAD, TURN LEFT INTO EISELEN STREET, PROCEED STRAIGHT UNTIL LASVEGAS TEMPORARY ALLOCATED TAXI RANK DROP OFF AND LOAD AND RETURN BACK SAME ROUTE TO SPRINGS MAIN TAXI RANK.
- 7.1.1.5. SPRINGS MAIN TAXI RANK (Origin), BRAKPAN TAXI RANK (Destination) -GPEMM(STA)2216(1001OG10010700056017)FROM SPRINGS MAIN TAXI RANK LOAD, TURN RIGHT AT FIRST STREET, TURN RIGHT AT MAIN REEF ROAD DROP OFF AND LOAD, PROCEED STRAIGHT INTO TRAFFIC CIRCLE AND JOIN OLYMPIA, TURN RIGHT INTO PRICE GEORGE STREET M46, TURN LEFT INTO THOMAS STREET, TURN RIGHT INTO TWEEDY STREET, PROCEED STRAIGHT AND JOIN STATION ROAD INTO BRAKPAN STATION TAXI RANK DROP OFF AND LOAD AND RETURN BACK SAME ROUTE TO SPRINGS MAIN TAXI RANK.
- 7.1.1.6. MAJOLA TAXI RANK(KWA THEMA) (Origin), NATALSPRUIT HOSPITAL TAXI RANK IN KATLEHONG (Destination) -GPEMM(STA)2218(1000OL1001L500056018)FROM MAJOLA TAXI RANK LOAD, TURN LEFT INTO MAJOLA STREET, TURN LEFT INTO THEMA ROAD, TURN LEFT INTO WEST ROAD, PROCEED STRAIGHT AND JOIN ALBERTON ROAD, TURN LEFT INTO TSWELOPELE, TURN RIGHT INTO KGOTSO PROCEED STRAIGHT AND TURN LEFT INTO NATALSPRUIT HOSPITAL TAXI RANK DROP OFF AND LOAD AND RETURN BACK SAME ROUTE TO SPRINGS MAIN TAXI RANK.
- 7.1.1.7. SPRINGS MAIN TAXI RANK (Origin), DAVEYTON MAIN TAXI RANK (Destination) -GPEMM(STA)2219(1001OG1001K000056019)FROM SPRINGS MAIN TAXI RANK LOAD, TURN LEFT INTO FIRST STREET, TURN RIGHT TO FIRST AVENUE, TURN LEFT INTO FOURTH AVENUE, TURN RIGHT INTO PAUL KRUGER ROAD, TURN RIGHT INTO HEILD STREET, TURN LEFT INTO EISELEN STREET, DROP OFF, PROCEED STRAIGHT INTO DAVEYTON TAXI RANK DROP OFF AND LOAD AND RETURN BACK SAME ROUTE TO SPRINGS MAIN TAXI RANK.
- 7.1.1.8. SPRINGS MAIN TAXI RANK (Origin), IMPUMELELO ROAD TEMPORARY ALLOCATED TAXI RANK(DEVON) (Destination) - GPEMM(STA)2221(1001OG1001VA00056020)FROM SPRINGS MAIN TAXI RANK LOAD,TURN LEFT INTO FIRST STREET,TURN RIGHT INTO FIRST AVENUE, PROCEED AND JOIN 3RD STREET, TUTRN LEFT ITNO ERMELO ROAD R29,PROCEED STRAIGHT AND PASS ENDICOTT DROP OFF AND LOAD,PROCEED STRAIGHT AND PASS DEVON DROP OFF AND LOAD AND RETURN BACK SAME ROUTE TO SPRINGS MAIN TAXI RANK.

- 7.1.1.9. SPRINGS MAIN TAXI RANK (Origin), NKOSI MAJOLA STREET (KWA THEMA) (Destination) -GPEMM(STA)2222(1001OG1001VB00056021)FROM SPRINGS MAIN TAXI RANK LOAD, TURN RIGHT AT FIRST STREET, TURN RIGHT AT MAIN REEF ROAD DROP OFF AND LOAD, PROCEED STRAIGHT AND TURN LEFT INTO PLANTATION ROAD DROP OFF AND LOAD, TURN RIGHT INTO WEST ROAD DROP OFF AND LOAD, TURN LEFT INTO THEMA ROAD DROP OFF AND LOAD, TURN LEFT INTO JOB MASEKO DROP OFF AND LOAD, TURN RIGHT INTO NKOSI STREET DROP OFF AND LOAD, TURN LEFT INTO THEMA ROAD DROP OFF AND LOAD, TURN RIGHT INTO MAJOLA STREET DROP OFF AND LOAD, TURN LEFT INTO THEMA ROAD DROP OFF AND LOAD, TURN LEFT INTO MAJOLA STREET DROP OFF AND LOAD, TURN LEFT INTO KGASOANE STREET, DROP OFF AND LOAD, TURN RIGHT AT HLABANE DROP OFF AND LOAD, TURN LEFT INTO SHABANGU STREET DROP OFF AND LOAD, TURN RIGHT AT HLABANE DROP OFF AND LOAD, TURN RIGHT INTO JOB MASEKO DROP OFF AND LOAD, TURN RIGHT INTO THEMA ROAD DROP OFF AND LOAD, TURN RIGHT INTO SPRINGS WEST ROAD DROP OFF AND LOAD, TURN LEFT INTO INDUSTRY ROAD DROP OFF AND LOAD, TURN RIGHT INTO SOUTH MAIN REEF ROAD DROP OFF AND LOAD, TURN LEFT INTO FIRST STREET DROP OFF AND LOAD, TURN LEFT INTO SPRINGS MAIN TAXI RANK DROP OFF AND LOAD.
- 7.1.1.1 SPRINGS MAIN TAXI RANK (Origin), KGASOANE STREET (KWA THEMA) (Destination) -GPEMM(STA)2222.A1(1001OG1001VC00056022)FROM SPRINGS MAIN TAXI RANK LOAD, TURN RIGHT AT FIRST STREET, TURN RIGHT AT MAIN REEF ROAD DROP OFF AND LOAD, PROCEED STRAIGHT AND TURN LEFT INTO PLANTATION ROAD DROP OFF AND LOAD, TURN RIGHT INTO WEST ROAD DROP OFF AND LOAD, TURN LEFT INTO THEMA ROAD DROP OFF AND LOAD, TURN LEFT INTO JOB MASEKO DROP OFF AND LOAD, TURN LEFT INTO NKOSI STREET, DROP OFF AND LOAD, TURN RIGHT INTO SHABANGU STREET DROP OFF AND LOAD, TURN RIGHT INTO HLABANE STREET, DROP OFF AND LOAD .TURN LEFT INTO KGASOANE STREET DROP OFF AND LOA D, PROCEED STRAIGHT INTO RHOKANA STREET DROP OFF AND LOAD, TURN LEFT INTO NIGEL ROAD DROP OF AND LOAD, PROCEED STRAIGHT INTO 2ND STREET DROP OFF AND LOAD, TURN LEFT INTO 2ND AVENUE DROP OFF AND LOAD, TURN RIGHT INTO 1ST STREET DROP OFF, TURN LEFT INTO SPRINGS MAIN TAXI RANK DROP OFF AND LOAD.
- 7.1.1.1 SPRINGS MAIN TAXI RANK (Origin), REST IN PEACE SECTION (KWA THEMA) (Destination) -GPEMM(STA)2222.A2(10010G1001VD00056023)FROM SPRINGS MAIN TAXI RANK LOAD, TURN RIGHT AT FIRST STREET, TURN RIGHT AT SOUTH MAIN REEF ROAD DROP OFF AND LOAD, TURN LEFT INTO PLANTATION ROAD DROP OFF AND LOAD, TURN RIGHT INTO SPRINGS WEST ROAD DROP OFF AND LOAD, TURN LEFT INTO VLAKFONTEIN ROAD DROP OFF AND LOAD, PROCEED STRAIGHT AND JOIN JOE MZAMANE DRIVE DROP OFF AND LOAD. TURN RIGHT INTO KGASOANE STREET DROP OFF AND LOAD, TURN LEFT INTO MOTLAPING STREET DROP OFF AND LOAD, TURN RIGHT INTO HUMA STREET DROP OFF AND LOAD, TURN LEFT INTO MARULE STREET DROP OFF AND LOAD, TURN RIGHT INTO BLOSSE STREET DROP OFF AND LOAD, TURN LEFT INTO RAMPELE STREET DROP OFF AND LOAD, TURN RIGHT INTO BLOSSE STREET DROP OFF AND LOAD, TURN LEFT INTO RAMPELE STREET DROP OFF AND LOAD, TURN RIGHT INTO THEM AROAD DROP OFF AND LOAD, PROCEED STRAIGHT AND TURN RIGHT INTO NKOSI STREET DROP OFF AND LOAD, TURN LEFT INTO JOB MASEKO STREET DROP OFF AND LOAD, TURN RIGHT INTO THEMA ROAD DROP OFF AND LOAD, TURN RIGHT INTO SPRINGS WEST ROAD R554(WITPOORT) DROP OFF AND LOAD, PROCEED STRAIGHT AND TURN LEFT INTO 2ND STREET DROP OFF AND LOAD, TURN LEFT INTO 2ND AVENUE DROP OFF AND LOAD, TURN RIGHT INTO 1ST STREET, TURN LEFT INTO SPRINGS MAIN TAXI RANK DROP OFF AND LOAD.
- 7.1.1.1 SPRINGS MAIN TAXI RANK (Origin), HLALA -BADUZA STREET (KWA THEMA) (Destination) -GPEMM(STA)2222.A3(1001OG1001VE00056024)FROM SPRINGS MAIN TAXI RANK LOAD, TURN RIGHT AT FIRST STREET, TURN RIGHT AT SOUTH MAIN REEF ROAD DROP OFF AND LOAD, PROCEED STRAIGHT AND TURN LEFT INTO INDUSTRY ROAD DROP OFF AND LOAD, PROCEED STRAIGHT AND TURN RIGHT INTO WEST ROAD DROP OFF AND LOAD, TURN RIGHT INTO EPSTEIN ROAD DROP OFF AND LOAD, TURN LEFT INTO MEYER DRIVE DROP OFF AND LOAD, TURN RIGHT INTO PRINCE GEORGE STREET DROP OFF AND LOAD, TURN LEFT INTO FALCRUM ROAD DROP OFF AND LOAD, TURN RIGHT INTO SAN SALVADOR AVENUE. DROP OFF AND LOAD, PROCEED STRAIGHT AND TURN RIGHT INTO FALKRUM ROAD DROP OFF AND LOAD, PROCEED STRAIGHT INTO THEMA ROAD DROP OFF AND LOAD, TURN LEFT INTO HABEDI STREET DROP OFF AND LOAD, TURN RIGHT INTO MOHLALA STREET DROP OFF AND LOAD, TURN LEFT INTO BADUZA STREET, TURN LEFT INTO SAM NGEMA DRIVE DROP OFF AND LOAD, TURN RIGHT INTO MONARENG STREET DROP OFF AND LOAD, TURN RIGHT INTO SHABANGU STREET, DROP OFFN AND LOAD, TURN LEFT INTO NYAWENI STREET DROP OFF AND LOAD, TURN LEFT INTO PHOSWAYO STREET DROP OFF AND LOAD, TURN LEFT INTO RAMOTHIBE STREET DROP OFF AND LOAD, TURN LEFT INTO KGASOANE STREET, DROP OFF AND LOAD, TURN RIGHT INTO NCWADI STREET DROP OFF AND LOAD, TURN RIGHT INTO THEMA ROAD DROP OFF AND LOAD, PROCEED STRAIGHT INTO FALCRUM STREET DROP OFF AND LOAD, TURN RIGHT INTO PRINCE GEORGE STREET DROP OFF AND LOAD, TURN LEFT INTO MEYER DRIVE DROP OFF AND LOAD, TURN RIGHT INTO OFF ROAD DROP OF AND LOAD, TURN LEFT INTO SPRINGS WEST ROAD DROP OFF AND LOAD, TURN LEFT INTO INDUSTRIA ROAD DROP OFF AND LOAD, TURN LEFT INTO GOLD ROAD DROP OFF AND LOAD, PROCEED STRAIGHT INTO MAIN AVENUE DROP OFF AND LOAD, TURN RIGHT INTO SOUTH MAIN REEF ROAD DROP OFF AND LOAD, T URN LEFT INTO 1ST STREET DROP OFF AND LOAD, TURN LEFT INTO SPRINGS MAIN TAXI RANK.
- 7.1.1.1 SPRINGS MAIN TAXI RANK (Origin), EXTENSION 2 (KWA THEMA) (Destination) -GPEMM(STA)2222.A4(1001OG1001VF00056025)FROM SPRINGS MAIN TAXI RANK LOAD, TURN RIGHT AT FIRST STREET, TURN RIGHT AT SOUTH MAIN REEF ROAD DROP OFF AND LOAD, TURN LEFT INTO PLANTATION ROAD DROP OFF AND LOAD, TURN RIGHT INTO SPRINGS WEST ROAD DROP OFF AND LOAD, TURN LEFT INTO

VLAKFONTEIN ROAD DROP OFF AND LOAD, PROCEED STRAIGHT AND JOIN JOE MZAMANE DRIVE DROP OFF AND LOAD, TURN LEFT INTO SAM NGEMA DRIVE DROP OFF AND LOAD, TURN RIGHT INTO KGASOANE STREET DROP OFF AND LOAD, TURN LEFT INTO SAM NGEMA DRIVE DROP OFF AND LOAD, TURN RIGHT INTO MARULE STREET DROP OFF AND LOAD, TURN LEFT INTO SEPTEMBER STREET DROP OFF AND LOAD, TURN LEFT INTO MASEBENI STREET DROP OFF AND LOAD, TURN RIGHT INTO KGASOANE STREET DROP OFF AND LOAD, TURN LEFT INTO MASEBENI STREET DROP OFF AND LOAD, TURN RIGHT INTO KGASOANE STREET DROP OFF AND LOAD, TURN LEFT INTO TONKMETER ROAD DROP OFF AND LOAD, TURN RIGHT INTO SPRINGS WEST ROAD DROP OFF AND LOAD, TURN LEFT INTO PLANTATION ROAD DROP OFF AND LOAD, TURN RIGHT INTO SOUTH MAIN REEF ROAD, TURN LEFT INTO 1ST STREET, TURN LEFT INTO SPRINGS MAIN TAXI RANK.

- 7.1.1.1 SPRINGS MAIN TAXI RANK (Origin), EXTENSION 2 &4 (KWA THEMA) (Destination) -GPEMM(STA)2222.A5(10010G1001VG00056026)FROM SPRINGS MAIN TAXI RANK LOAD, TURN RIGHT AT FIRST STREET, TURN RIGHT AT SOUTH MAIN REEF ROAD DROP OFF AND LOAD, TURN LEFT INTO PLANTATION ROAD DROP OFF AND LOAD, TURN RIGHT INTO SPRINGS WEST ROAD DROP OFF AND LOAD, TURN LEFT INTO TONKMETER ROAD DROP OFF AND LOAD, TURN RIGHT INTO RIGHT INTO RIETFONTEIN ROAD DROP OFF AND LOAD, TURN LEFT INTO JOE MZAMANE STREET DROP OFF AND LOAD , TURN LEFT INTO SAM NGEMA DRIVE DROP OFF AND LOAD, TURN LEFT INTO KGASOANE STREET, DROP OFF AND LOAD , TURN RIGHT INTO MASEBENI STREET DROP OFF AND LOAD, TURN LEFT INTO MOJELA STREET DROP OFF AND LOAD AND RETURN BACK SAME ROUTE TO SPRINGS MAIN TAXI RANK DROP OFF AND LOAD.
- 7.1.1.1 SPRINGS MAIN TAXI RANK (Origin), EXTENSION 3(KWA THEMA) (Destination) -GPEMM(STA)2222.A6(10010G1001VH00056027)FROM SPRINGS MAIN TAXI RANK LOAD, TURN RIGHT AT FIRST STREET, TURN RIGHT AT SOUTH MAIN REEF ROAD DROP OFF AND LOAD, TURN LEFT INTO PLANTATION ROAD DROP OFF AND LOAD, TURN RIGHT INTO SPRINGS WEST ROAD DROP OFF AND LOAD, TURN LEFT INTO TONKMETER ROAD DROP OFF AND LOAD, TURN RIGHT INTO KGASOANE STREET DROP OFF AND LOAD, TURN LEFT INTO MASEBENI STREET DROP OFF AND LOAD, TURN RIGHT INTO SEPTEMBER STREET DROP OFF AND LOAD, TURN LEFT INTO MARULE STREET DROP OFF AND LOAD, TURN RIGHT INTO KGASOANE STREET DROP OFF AND LOAD, TURN LEFT INTO JOE MZAMANE STREET DROP OFF AND LOAD AND RETURN BACK SAME ROUTE TO SPRINGS MAIN TAXI RANK.
- 7.1.1.1 SPRINGS MAIN TAXI RANK (Origin), SELCOURT TAXI RANK (Destination) -GPEMM(STA)2223(1001OG1001VI00056028)FROM SPRINGS MAIN TAXI RANK LOAD, TURN RIGHT AT FIRST STREET, TURN LEFT INTO 5TH AVENUE, TURN RIGHT AT THIRD STREET PROCEED STRAIGHT AND JOIN NIGEL ROAD, DROP OFF AND LOAD, TURN LEFT INTO CHARTERLAND AVENUE, TURN RIGHT INTO SELCOURT TAXI RANK DROP OFF AND LOAD.
- 7.1.1.1 SPRINGS MAIN TAXI RANK (Origin), SELCOURT TAXI RANK (Destination) -GPEMM(STA)2223.A1(1001OG1001VI00056029)FROM SPRINGS MAIN TAXI RANK LOAD, TURN RIGHT INTO FIRST STREET, TURN LEFT INTO 5TH AVENUE, TURN RIGHT AT THIRD STREET PROCEED STRAIGHT AND JOIN NIGEL ROAD, DROP OFF AND LOAD, TURN LEFT INTO DAVIS DRIVE DROP OFF AND LOAD, TURN LEFT INTO JAN SMUTS STREET DROP OFF AND LOAD, TURN RIGHT INTO WIT ROAD DROP OFF AND LOAD, TURN LEFT INTO JANSEN ROAD DROP OFF AND LOAD, TURN RIGHT INTO HASSETT ROAD DROP OFF AND LOAD, TURN RIGHT INTO COWAN ROAD DROP OFF AND LOAD, TURN RIGHT INTO BUTLER STREET, DROP OFF AND LOAD, TURN LEFT INTO WIT STREET DROP OFF AND LOAD, TURN RIGHT INTO BUTLER STREET, DROP OFF AND LOAD, TURN LEFT INTO WIT STREET DROP OFF AND LOAD, TURN RIGHT INTO CHARTERLAND AVENUE, DROP OFF AND LOAD, TURN LEFT INTO SELCOURT TAXI RANK DROP OFF AND LOAD.
- 7.1.1.1 SPRINGS MAIN TAXI RANK (Origin), ENSTRA TEMPORARY ALLOCATED TAXI RANK NEXT TO CARLETON PAPER AT 3RD STREET (Destination) - GPEMM(STA)2224(1001OG1001VJ00056030)FROM SPRINGS MAIN TAXI RANK LOAD, TURN LEFT INTO FIRST STREET, TURN LEFT INTO 1ST AVENUE, TURN LEFT INTO 4TH AVENUE, PROCEED STRAIGHT AND TURNN RIGHT INTO 3RD STREET, PROCEED STRAIGHT AND TURN RIGHT INTO ENSTRA TEMPORARAY ALLOCATED TAXI RANK INTO AT 3RD STREET DROP OFF AND LOAD AND RETURN BACK SAME ROUTE TO SPRINGS MAIN TAXI RANK.
- 7.1.1.1 SPRINGS MAIN TAXI RANK (Origin), DUDUZA NALA TAXI RANK (Destination) -GPEMM(STA)2225(1001OG10010600056031)FROM SPRINGS MAIN TAXI RANK LOAD, TURN RIGHT INTO FIRST STREET, TURN LEFT INTO FIFTH AVENUE, TURN RIGHT INTO THIRD STREET PROCEED THEN JOIN NIGEL ROAD PROCEED, PASS DUNNOTAR TAXI RANK, DROP OFF, TURN RIGHT TO VLAKFONTEIN ROAD DROP OFF, TURN LEFT INTO SONNERKRAAL ROAD, TURN LEFT INTO NDUDULA STREET,TURN LEFT INTO NALA STREET, TURN LEFT INTO DUDUZA NALA TAXI RANK DROP OFF AND LOAD AND RETURN BACK SAME ROUTE TO SPRINGS MAIN TAXI RANK.
- 7.1.1.2 SPRINGS MAIN TAXI RANK (Origin), DUDUZA NALA TAXI RANK (Destination) -GPEMM(STA)2225.A1(1001OG10010600056032)FROM SPRINGS MAIN TAXI RANK LOAD, TURN RIGHT AT FIRST STREET, TURN RIGHT AT SOUTH MAIN REEF ROAD DROP OFF AND LOAD, TURN LEFT INTO PLANTATION ROAD DROP OFF AND LOAD, TURN RIGHT INTO SPRINGS WEST ROAD DROP OFF AND LOAD, TURN LEFT INTO TONKMETER ROAD DROP OFF AND LOAD, PROCEED STRAIGHT INTO SONNEKRAAL STREET DROP OFF, TURN LEFT INTO NDUDULA STREET DROP OFF, TURN LEFT INTO NALA STREET DROP OFF, TURN LEFT INTO DUDUZA NALA TAXI RANK DROP OFF AND LOAD AND RETURN BACK SAME ROUTE TO SPRINGS MAIN TAXI

No. 37634 265

RANK.

1) AOGPGP0114740 2) LK ZWANE 7205195324080 9	3) 13493 MALEPE STREET EXT9, TSAKANE, BRAKPANE, 1550 GREATER BRAKPAN TAXI ASSOCIATION
4) LGPGP0136668 Transfer of OL 6)	5) 1 x 10 (Seating) Gazette Number: GPG110 (09 Apr 2014)

7.1.) Proposed List of Routes

- 7.1.1.) Minibus taxi-type service
- 7.1.1.1. BRAKPAN STATION TAXI RANK (Origin), PRETORIA PUTLA TAXI RANK (Destination) -GPEMM(GBTA)0810(1001ZV10020410056521)FROM BRAKPAN STATION TAXI RANK LOAD, TURN LEFT STATION ROAD, PROCEED STRAIGHT INTO MAIN REEF ROAD, TURN RIGHT INTO SNAKE ROAD, TURN LEFT INTO PRETORIA ROAD, TURN RIGHT INTO GREAT NORTH ROAD , PROCEED STRAIGHT AND TURN RIGHT INTO BRAND WOOD PARK, TURN RIGHT INTO R21, PROCEED STRAIGHT AND JOIN VAN DER WALT STREET, TURN RIGHT INTO BOOM STREET, TURN LEFT INTO H.F. VERWOERD ROAD , TURN RIGHT INTO PUTLA TAXI RANK DROP OFF AND LOAD AND RETURN BACK SAME ROUTE TO BRAKPAN STATION TAXI RANK
- 7.1.1.2. BRAKPAN STATION TAXI RANK (Origin), PRETORIA PUTLA TAXI RANK (Destination) -GPEMM(GBTA)0810A1(1001ZV10020410056522)FROM BRAKPAN STATION TAXI RANK LOAD, TURN LEFT STATION ROAD, PROCEED STRAIGHT INTO MAIN REEF ROAD, TURN RIGHT INTO SNAKE ROAD, TURN LEFT INTO PRETORIA ROAD, TURN RIGHT INTO GREAT NORTH ROAD , PROCEED STRAIGHT AND TURN RIGHT INTO BRAND WOOD PARK, TURN RIGHT INTO R23, PROCEED STRAIGHT AND TURN RIGHT INTO PRETORIA ROAD, DROP OFF AT OAKMOOR EAST TAXI RANK, PROCEED STRAIGHT AND TURN RIGHT INTO OLIFANTSFONTEIN ROAD, ON RAMP INTO R21, PROCEED STRAIGHT AND JOIN VAN DER WALT STREET, TURN RIGHT INTO BOOM STREET, TURN LEFT INTO H.F. VERWOERD ROAD , TURN RIGHT INTO PUTLA TAXI RANK DROP OFF AND LOAD AND RETURN BACK SAME ROUTE TO BRAKPAN STATION TAXI RANK.
- 7.1.1.3. TSAKANE MAIN TAXI RANK (Origin), MEYERTON TAXI RANK (MEYERTON) (Destination) -GPEMM(GBTA)0811(1001ZZ10002J10056523)FROM TSAKANE MAIN TAXI RANK TURN RIGHT INTO BLACK ROAD,TURN RIGHT INTO NDABA STREET,PROCEED STRAIGHT INTO 12TH ROAD,TURN LEFT INTO GELUKSDAL ROAD,TURN LEFT INTO HEIDELBURG ROAD,PROCEED STRAIGHT AND TURN RIGHT INTO R550,TURN LEFT INTO M6,PROCEED STRAIGHT INTO DALESIDE DROP OFF,PROCEED STRAIGHT INTO MEYERTON TAXI RANK DROP OFF AND LOAD AND RETURN BACK SAME ROUTE TO TSAKANE MAIN TAXI RANK.
- 7.1.1.4. TSAKANE MAIN TAXI RANK (Origin), BRAKPAN STATION TAXI RANK (Destination) -GPEMM(GBTA)0812(1001ZZ1001ZV00056524)FROM TSAKANE TOWNSHIP PROCEED STRAIGHT INTO BLACK ROAD,TURN LEFT INTO VLAKFONTEIN DROP OFF AND LOAD, ,TURN RIGHT INTO 12TH ROAD DROP OFF AND LOAD,TURN LEFT INTO ERGO ROAD DROP OFF AND LOAD ,TURN LEFT INTO LEMMER ROAD DROP OFF AND LOAD,TURN RIGHT INTO GOODS ROAD DROP OFF AND LOAD,TURN RIGHT INTO STOFBERG ROAD,TURN LEFT INTO CAVENDISH ROAD DROP OFF AND LOAD,TURN LEFT INTO VOORTREKKER DROP OFF,TURN LEFT INTOO STATION ROAD DROP OFF,PROCEED STRAIGHT INTO BRAKPAN STATION TAXI RANK DROP OFF AND LOD AND RETURN BACK SAME ROUTE TO TSAKANE TOWNSHIP.
- 7.1.1.5. TSAKANE MAIN TAXI RANK (Origin), BRAKPAN STATION TAXI RANK (Destination) -GPEMM(GBTA)0812A1(1001ZZ1001ZV00056525)FROM TSAKANE TOWNSHIP PROCEED STRAIGHT INTO BLACK ROAD,TURN LEFT INTO VLAKFONTEIN DROP OFF AND LOAD, ,TURN RIGHT INTO 12TH ROAD DROP OFF AND LOAD,TURN RIGHT INTO KWA THEMA ROAD,PROCEED STRAIGHT AND JOIN RIETVILLE ,TURNN LEFT INTO PRINCE GEORGE STREET DROP OFF AND LOAD,TURN LEFT INTO STOFFBERG STREET,TURN RIGHT INTO STATION ROAD,PROCEED STRAIGHT INTO BRAKPAN STATION TAXI RANK DROP OFF AND LOAD AND RETURN BACK SAME ROUTE TO TSAKANE TOWNSHIP..
- 7.1.1.6. BRAKPAN STATION TAXI RANK (Origin), GERMISTON MAIN TAXI RANK (Destination) -GPEMM(GBTA)0815(1001ZV1001MM00056526)FROM GREATER BRAKPAN STATION TAXI RANK LOAD, TURN LEFT INTO STATION ROAD, TURN LEFT INTO VOORTREKKER, TURN LEFT INTO VAN DER WALT STREET, TURN RIGHT INTO HENDRICK POTGIETER, PROCEED STRAIGHT INTO ATHLONE SDTREET, PROCEED STRAIGHT INTO AIRPORT ROAD DROP OFF AND LOAD, PROCEED STRAIGHT INTO JUBILEE STREET, TURN LEFT INTO LEEUWKOP ROAD, TURN ROIGHT INTO M46 WEST, TURN RIGHT INTO RAILWAY STREET, TURN RIGHT INTO GERMISTON STATION TAXI RANK DROP OFF AND LOAD AND RETURN BACK SAME ROUTE TO GREATER BRAKPAN STATION TAXI RANK.
- 7.1.1.7. CARNIVAL CITY TAXI RANK (Origin), JOHANNERSBURG CNR.WANDERERS STREET & NOORD STREET TEMPORARY ALLOCATED TAXI RANK (Destination) GPEMM(GBTA)0816(1001ZX10020510056527)FROM

CARNIVAL CASINO TAXI RANK LOAD, TURN LEFT INTO R554, TURN LEFT INTO R23, TURN LEFT N17, OFF RAMP, TURN LEFT INTO PRETORIA ROAD, TURN LEFT INTO M2, TURN LEFT JOE SLOVO DRIVE, TURN LEFT INTO ANDERSON STREET, TURN RIGHT INTO TROYE STREET DROP OFF, TURN LEFT INTO COMMISSIONER STREET DROP OFF, TURN RIGHT INTO VON WEILLEIGH STREET DROP OFF, KLEIN STREET DROP OFF, TURN LEFT PLEIN DROP OFF, TURN RIGHT INTO WANDERERS STREET DROP OFF AND LOAD IN CORNER WANDERERS AND NOORD STREET AND RETURN BACK SAME ROUTE TO CARNIVAL CITY CASINO TAXI RANK.

- 7.1.1.8. MALANDELA TAXI RANK (Origin), DUNSWART STATION TAXI RANK (Destination) -GPEMM(GBTA)0817(1002061001JS00056528)FROM MALANDELA TAXI RANK LOAD, TURN LEFT INTO ZULU, PROCEED STRAIGHT INTO 12TH ROAD, TURN LEFT INTO GELUKSDAL ROAD, TURN RIGHT INTO HEIDELBURG ROAD, TURN LEFT INTO AIRPORT ROAD, TURN RIGHT INTO BARRY MARAIS ROAD, PROCEED STRAIGHT AND JOIN COMMISSIONER DROP OFF AND LOAD, TURN LEFT INTO MAIN REEF ROAD, TURN LEFT INTO DUNSWART TAXI RANK DROP OFF AN DLOAD AND RETURN BACK SAME ROUTE TO MALANDELA TAXI RANK.
- 7.1.1.9. MALANDELA TAXI RANK (Origin), DUNSWART STATION TAXI RANK (Destination) -GPEMM(GBTA)0817A1(1002061001JS00056529)FROM MALANDELA TAXI RANK LOAD, TURN LEFT INTO ZULU, PROCEED STRAIGHT INTO 12TH ROAD, TURN LEFT INTO GELUKSDAL ROAD, TURN RIGHT INTO HEIDELBURG ROAD, TURN LEFT INTO ELSBURG ROAD, PROCEED STRAIGHT INTO CARNIVAL CITY DROP OFF, TURN RIGHT INTO VAN DYK ROAD, TURN LEFT INTO AIRPORT ROAD, TURN RIGHT INTO BARRY MARAIS ROAD, PROCEED STRAIGHT AND JOIN COMMISSIONER DROP OFF AND LOAD, TURN LEFT INTO MAIN REEF ROAD, TURN LEFT INTO DUNSWART TAXI RANK DROP OFF AN DLOAD AND RETURN BACK SAME ROUTE TO MALANDELA TAXI RANK.
- 7.1.1.1 TSAKANE MAIN TAXI RANK (Origin), VOSLOORUS TRANSFER TAXI RANK (Destination) -GPEMM(GBTA)0819(1001ZZ1001OV00056530)FROM TSAKANE MAIN TAXI RANK LOAD, TURN LEFT INTO VLAKFONTEIN ROAD, TURN LEFT INTO 12TH ROAD, TURN RIGHT INTO GELUKSDAL ROAD, TURN LEFT INTO HEIDELBERG ROAD, TURN RIGHT INTO R550, TURN RIGHT INTO DIANA ROAD, TURN RIGHT INTO R103, TUR N LEFT INTO BARRY MARAIS ROAD, TURN LET INTO VOSLOORUS TRANSFER TAXI RANLK DROP OFF AND LOAD AND RETURN BACK SAME ROUTE TO TSAKANE MAIN TAXI RANK.
- 7.1.1.1 TSAKANE MAIN TAXI RANK (Origin), VOSLOORUS TRANSFER TAXI RANK (Destination) -GPEMM(GBTA)0819A1(1001ZZ1001OV00056531)FROM TSAKANE MAIN TAXI RANK LOAD,TURN LEFT INTO VLAKFONTEIN ROAD,TURN RIGHT INTO 12TH ROAD,TURN LEFT INTO ERGO ROAD,TURN LEFT INTO SPRINGS ROAD,PROCEED STRAIGHT AND JOIN R554,TURN LEFT INTO BARRY MARAIS ROAD,TURN LEFT INTO VOSLOORUS TRANSFER TAXI RANK DROP OFF AND LOAD AND RETURN BACK SAME ROUTE TO TSAKANE MAIN TAXI RANK.
- 7.1.1.1 TSAKANE MAIN TAXI RANK (Origin), DUNSWART STATION TAXI RANK (Destination) -GPEMM(GBTA)0820(1001ZZ1001JS00056532)FROM TAXI TSAKANE MAIN RANK LOAD, TURN LEFT INTO VLAKFONTEIN ROAD, TURN RIGHT INTO 12TH ROAD, TURN LEFT INTO ERGO ROAD, TURN LEFT INTO N17, TURN RIGHT INTO HEIDELBURG ROAD, TURN LEFT INTO AIRPORT ROAD, TURN RIGHT INTO BARRY MARAIS ROAD DROP OFF, PROCEED STRAIGHT AND TURN RIGHT INTO COMMISSIONER STREET, TURN LEFT INTO MAIN REEF ROAD, TURN LEFT INTO DUNSWART TAXI RANK DROP OFF AND LOAD AND RETURN BACK SAME ROUTE TO TSAKANE MAIN TAXI RANK.
- 7.1.1.1 BRAKPAN STATION TAXI RANK (Origin), JOHANNESBURG WANDERES MAIN RANK (Destination) -GPEMM(GBTA)0821(1001ZV1001M410056533)FROM BRAKPAN STATION TAXI RANK LOAD, TURN LEFT INTO STATION, TURN LEFT INTO VOORTREKKER ROAD, TURN LEFT INTO VAN DER WALT STREET, TURN RIGHT INTO HENDRICK PORGIETER,PROCEED STRSAIGHT AND JOIN ATHLONE ROAD,PROCEED STRAIGHT AND TURN LEFT INTO HEIDELBURG ROAD, ON RAMP INTO N17,TURN RIGHT INTO WEMMER PAN ROAD,PROCEED STRAIGHT INTO ROSETTEN ROAD DROP OFF ALONG THE ROUTE ,PROCED STRAIGHT AND JOIN VON WEILLEIGH DROP OFF,PROCED STRAIGHT AND JOIN KLEIN STREET DROP OFF,PROCEED STRAIGHT INTO WANDERERS STREET TAXI RANK DROP OFF AND LOAD AND RETURN BACK SAME ROUTE TO BRAKPAN STATION TAXI RANK.
- 7.1.1.1 TSAKANE MAIN TAXI RANK (Origin), GERMISTON STATION MAIN TAXI RANK (Destination) -GPEMM(GBTA)0822(1001ZZ1001N300056534)FROM TSAKANE MAIN TAXOI RANK LOAD, TURN LEFT INTO VLAKFONTEIN ROAD, TURN RIGHT INTO 12TH ROAD, TURN LEFT INTO ERGO ROAD, TURN LEFT INTO N17, OFF RAMP AND TURN RIGHT INTO OSBORN ROAD, TURN RIGHT OINTO ELSBURG ROAD, TURN RIGHT INTO DUNKIRK ROAD, TURN LEFT INTO RAILWAY STREET DROP OFF, TURN LEFT INTO PLANTATION ROAD, PROCEED STRAIGHT INTO GERMISTON STATION TAXI RANK AND RETURN BACK SAME ROUTE TO TSAKANE MAIN TAXI RANK.
- 7.1.1.1 TSAKANE MAIN TAXI RANK (Origin), GERMISTON STATION MAIN TAXI RANK (Destination) -GPEMM(GBTA)0822A1(1001ZZ1001N300056535)FROM TSAKANE MAIN TAXI RANK LOAD,TURN LEFT INTO VLAKFONTEIN ROAD,TURN RIGHT INTO 12TH ROAD,TURN LEFT INTO ERGO ROAD,TURN LEFT INTO SPRINGS 55

ROAD, TURN RIGHT INTO HEIDELBERG ROAD, TURN LEFT INTO AIRPORT ROAD, PROCEED STRAIGHT AND JOIN JUBILEE ROAD, TURN LEFT INTO LEEWPOORT ROAD DROP OFF, PROCEED STRAIGHT AND TURN LEFT INTO M46 WEST, TURN RIGHT INTO RAILWAY STREET DROP OFF, TURN RIGHT INTO PLANTATION STREET PROCEED STRAIGHT INTO GERMISTON STATION TAXI RANK AND RETURN BACK SAME ROUTE TO TSAKANE MAIN TAXI RANK.,

- 7.1.1.1 TSAKANE MAIN TAXI RANK (Origin), EDENVALE TAXI RANK (Destination) -GPEMM(GBTA)0823(1001ZZ1001NK00056536)FROM TSAKANE MAIN TAXI RANK LOAD, TURN LEFT INTO VLAKFONTEIN ROAD, TURN RIGHT INTO 12TH ROAD, TURN LEFT INTO ERGO ROAD, TURN LEFT INTO SPRINGS ROAD, TURN RIGHT INTO R23 HEIDELBERG, TURN LEFT INTO N12, OFF RAMP INTO EDENVALE, ROAD, TURN RIGHT INTO VAN HENDRICK STREET, TURN RIGHT INTO 2ND AVENUE, TURN LEFT INTO VOORTREKKER ROAD, TURN RIGHT INTO HENDRICK POTGIETER STREET, PROCEED STRAIGHT TO EDENVALE WEST ROAD, TURN RIGHT INTO EDENVALE MAIN TAXI RANK DROP OFF AND LOAD AND RETURN BACK SAME ROUTE TO TSAKANE MAIN TAXI RANK.
- 7.1.1.1 BRAKPAN STATION TAXI RANK (Origin), SPRINGS STATION MAIN TAXI RANK (Destination) -GPEMM(GBTA)0824(1001ZV1001K900056537)FROM BRAKPAN STATION TAXI RANK LOAD TURN LEFT INTO STATION ROAD,TURN LEFT INTO STOFFBERG AVENUE,TURN RIGHT INTO PRINCE GEORGE AVENUE,TURN LEFT INTO MAIN REEF ROAD, TURN LEFT INTO 1ST STREET DROP OFF, TURN LEFT INTO SPRINGS STATION TAXI RANK DROP OFF AN DLOAD AND RETURN BACK SAME ROUTE TO BRAKPAN STATION TAXI RANK .
- 7.1.1.1 CARNIVAL CITY TAXI RANK (Origin), BENONI STATION TAXI RANK (Destination) -GPEMM(GBTA)0826(1001ZX1000P100056538)FROM CARNIVAL CITY TAXI RANK LOAD, TURN LEFT INTO R554, TURN LEFT INTO R23,(RANGE VIEW ROAD), TURN LEFT INTO LANCASTER STREET, TURN RIGHT INTO DAGENHAM STREET, TURN RIGHT INTO LUTON ROAD INTO BENONI STATION TAXI RANK DROP OFF AND LOAD AND RETURN BACK SAME ROUTE TO CARNIVAL CITY TAXI RANK.
- 7.1.1.1 BRAKPAN STATION TAXI RANK (Origin), BENONI STATION TAXI RANK (Destination) -GPEMM(GBTA)0827(1001ZV1000P100056539)FROM BRAKPAN STATION TAXI RANK LOAD, TURN LEFT INTO STATION ROAD, TURN LEFT INTO M56, TURN RIGHT INTO R23, TURN LEFT INTO LANCASTER ROAD, TURN RIGHT INTO DAGENHAM STREET, TURN RIGHT INTO BOLTON, TURN RIGHT INTO LUTON STREET, PROCEED STRAIGHT INTO BENONI STATION TAXI RANK DROP OFF AND LOAD AND RETURN BACK SAME ROUTE TO BRAKPAN STATION TAXI RANK.
- 7.1.1.2 BRAKPAN STATION TAXI RANK (Origin), BENONI STATION TAXI RANK (Destination) -GPEMM(GBTA)0827A1(1001ZV1000P100056540)FROM BRAKPAN STATION TAXI RANK LOAD, TURN LEFT INTO STATION ROAD, TURN RIGHT INTO VOORTREKKER STREET, TURN LEFT INTO PRINCE GEORGE AVENUE, PROCEED STRAIGHT AND JOIN MAIN REEF ROAD, TURN LEFT INTO AMPHILL ROAD DROP OFF, TURN LEFT INTO LIVERPOOL STREET, TURN RIGHT INTO LUTON ROAD,INTO BENONI TAXI RANK DROP OFF AND LOAD AND RETURN BACK SAME ROUTE TO BRAKPAN STATION TAXI RANK.
- 7.1.1.2 TSAKANE MAIN TAXI RANK (Origin), DAVEYTON MAIN TAXI RANK (Destination) -GPEMM(GBTA)0828(1001ZZ1001K000056541)FROM TSAKANE MAIN TAXI RANK LOAD, TURN LEFT INTO VLAKFONTEIN ROAD, TURN RIGHT INTO 12TH ROAD, TURN RIGHT INTO KWATHEMA ROAD, TURN RIGHT INTO SPRINGS WEST ROAD, TURN LEFT INTO PRINCE GEORGE, TURN LEFT INTO PRINCE GEORGE AVENUE, PROCEED STRAIGHT INTO M545, TURN RIGHT INTO HERALD STREET, TURN LEFT INTO ESSELEN STREET, TURN LEFT INTO DAVEYTON CIVIC TAXI RANK DROP OFF AND LOAD AND RETURN BACK SAME ROUTE TO TSAKANE MAIN TAXI RANK.
- 7.1.1.2 TSAKANE MAIN TAXI RANK (Origin), DAVEYTON CENTRAL TAXI RANK (Destination) -GPEMM(GBTA)0829(1001ZZ1001JU00056542)FROM TSAKANE PHOLOSONG TAXI RANK LOAD, TURN RIGHT INTO NDABA STREET, TURN RIGHT INTO 12TH ROAD, TURN LEFT INTO GELUKSDAL ROAD, TURN LETF INTO RHEUMANELLA CRESENT, PROCEED STRAIGHT INTO UITTOG AVENUE, TURN LEFTINTO GELUKSDAL ROAD, TURN RIGHT INTO HEIDELBURG ROAD, TURN RIGHT INTO MODDER ROAD, TURN LEFT INTO MAIN REEF ROAD, PROCEED STRAIGHT INTO EISELLEN STREET, PROCEED STRAIGHT INTO DAVEYTON CIVIC RANK DROP OFF AND LOAD AND RETURN BACK SAME ROUTE TO TSAKANE PHOLOSONG TAXI RANK.
- 7.1.1.2 BRAKPAN STATION TAXI RANK (Origin), Duduza (Duduza) (Destination) -GPEMM(GBTA)0830(1001ZV1000OA00056543)FROM BRAKPAN STATION TAXI RANK LOAD, TURN RIGHT INTO STATION ROAD, TURN RIGHT INTO STOFFBERG ROAD, PROCEED STRAIGHTAND TURTN LEFT INTO GOODS ROAD, TURN LEFT INTO LEMMER ROAD, TURN RIGHT ERGO ROAD, TURN RIGHT INTO 12TH ROAD, TURN LEFT INTO VLAKFONTEIN ROAD, TURN RIGHT INTO SONNERSTRAL ROAD, TURN LEFT INTO NDUDULA STREET DROP OFF, TURN LEFT INTO NALA STREET DROP OFF, TURN RIGHT INTO LEKOPE STREET DROP OFF, PROCEED STRAIGHT INTO JACOBS STREET DROP OFF AND RETURN BACK SAME ROUTE TO BRAKPAN STATION TAXI RANK.
- 7.1.1.2 BRAKPAN STATION TAXI RANK (Origin), BENONI MARKET TAXI RANK (Destination) -

GPEMM(GBTA)0831(1001ZV1001K200056545)FROMB RAKPAN STATION TAXI RANK LOAD, TURN LEFT INTO STATION ROAD, TURN RIGHT INTO VOORTREKKER STREET, PROCEED STRAIGHT AND TURN LEFT PRINCE GEORGE, PROCEED STRAIGHT AND JOIN MAIN REEF ROAD, PROCEED STRAIGHT INOT NEW MODDER ROAD, TURN LEFT INTO AMPTHILL AVENUE, TURN LEFT INTO KIMBLETON AVENUE, PROCEED STRAIGHT AND JOIN LIVERPOOL ROAD, TURN RIGHT INTO LUTON, INTO BENONI MARKET TAXI RANK DROP OFF AND LOAD AND RETURN BACK SAME ROUTE TO BRAKPAN STATION TAXI RANK.

- 7.1.1.2 BRAKPAN STATION TAXI RANK (Origin), DAVEYTON CENTRAL TAXI RANK (Destination) -GPEMM(GBTA)0832(1001ZV1001JU00056546)FROM BRAKPAN STATION TAXI RANK LOAD,TURN LEFT INTO STATION ROAD,TURN RIGHT INTO VOORTREKKER STREET, TURN RIGHT INTO HOSPITAL STREET,TURN RIGHT INTO MAINREEF ROAD, TURN LEFT INTO KINGSWAY STREET,TURN RIGHT INTO HERALD STREET,PROCEED STRAIGGHT AND TURN LEFT INTO ESSELEN TURN LEFT INTO DAVEYTON CIVIC TAXI RANK DROP OFF AND LOAD AND RETURN BACK SAME ROUTE TO BRAKPAN STATION TAXI RANK.
- 7.1.1.2 TSAKANE MAIN TAXI RANK (Origin), KEMPTON PARK STATION TAXI RANK (Destination) -GPEMM(GBTA)0833(1001ZZ1001K600056547)FROM TSAKANE MAIN TAXI RANK LOAD, TURN LEFT INTO VLAKFONTEIN ROAD, TURN RIGHT INTO 12TH ROAD, TURN LEFT INTO ERGO ROAD, TURN LEFT INTO SPRINGS ROAD, TURN RIGHT INTO M45, TURN RIGHT INTO R23, PROCEED STRAIGHT INTO O.RELLY MERRY STREET, TURN RIGHT INTO GREAT NORTH STREET, PROCEED STRAIGHT INTO NORTH ROAD, PROCEED STRAIGHT AND JOIN PRETORIA ROAD, PROCEED STRAIGHT INTO V.R SWART DROP OFF, PROCEED STRAIGHT AND JOIN ZUURFONTEIN ROAD, PROCEED STRAIGHT INTO KEMPTON PARK STATION TAXI RANK DROP OFF AND LOAD AND RETURN BACK SAME ROUTE TO TSAKANE MAIN TAXI RANK.
- 7.1.1.2 Geluksdal (Geluksdal Rank) (Origin), SPRINGS STATION MAIN TAXI RANK (Destination) -GPEMM(GBTA)0834(1000OE1001K900056548)FROM GELUKSDAL TEMPORARY ALLOCATED TAXI RANK LOAD,TURN LEFT INTO GELUKSDAL ROAD, TURN LEFT INTO 12TH ROAD,TURN RIGHT INTO KWA-THEMA ROAD, TURN RIGHT INTO SPRINGS WEST ROAD,TURN LEFT INTO 2ND STREET,TURN LEFT INTO 2ND AVENUE,TURN RIGHT INTO 1ST STREET,TURN LEFT INTO SPRING STATION TAXI RANK DROP OFF AND LOAD AND RETURN BACK SAME ROUTE TO GELUKSDAL TEMPORARY ALLOCATED TAXI RANK.
- 7.1.1.2 TSAKANE MAIN TAXI RANK (Origin), BRAKPAN STATION TAXI RANK (Destination) -GPEMM(GBTA)0835(1001ZZ1001ZV00056549)FROM TSAKANE TOWNSHIP LOAD,PROCEED STRAIGHT AND JOIN GELUKSDAL ROAD DROP OFF AND LOAD,TURN RIGHT INTO HEIDELBURG ROAD DROP OFF AND LOAD,PROCEED STRAIGHT INTO DALPARK EXTENSION 1 DROP OFF AND LOAD,PROCEED STRAIGHT INTO MINNERBRON, PROCEED STRAIGHT INTO DALPARK EXTENSION 6 DROP OFF AND LOAD, PROCEED STRAIGHT INTO LACHVILLE DROP OFF AND LOAD, PROCEED STRAIGHT INTO BRENDHEST DROP OFF AND LOAD, PROCEED STRAIGHT INTO STATE MINES DROP OFF AND LOAD, AND RETURN BACK SAME ROUTE TO TSAKANE TOWNSHIP.
- 7.1.1.2 TSAKANE MAIN TAXI RANK (Origin), ALBERTON PADSTOW TAXI RANK (Destination) -GPEMM(GBTA)0836(1001ZZ1001OP00056550)FROM TSAKANE TOWNSHIP LOAD, TURN LEFT INTO ZULU STREET, PROCEED STRAIGHT AND JOIN 12TH ROAD, TURN LEFT INTO GELUKSDAL ROAD, TURN RIGHT INTO HEIDELBURG ROAD, TURN LEFT INTO ELSBURG ROAD R554, TURN LEFT INTO HEIDELBURG ROAD, TURN RIGHT INTO PADSTON STREET, TURN LEFT INTO PADSTONE TAXI RANK DROP OFF AND LOAD AND RETURN BACK SAME ROUTE TO TSAKANE TOWNSHIP.
- 7.1.1.3 CARNIVAL CITY TAXI RANK (Origin), ALBERTON PADSTOW TAXI RANK (Destination) -GPEMM(GBTA)0837(1001ZX1001OP00056551)FROM CARNIVAL CITY CASINO TAXI RANK,TURN RIGHT INTO R554,TURN LEFT INTO HEIDELBURG ROAD,TURN RIGHT INTO PADSTONE STREET, TU RN LEFT INTO PADSTON TAXI RANK DROP OFF AND LOAD AND RETURN BACK SAME ROUTE TO TSAKANE TOWNSHIP.
- 7.1.1.3 BRAKPAN STATION TAXI RANK (Origin), BOSMAN STATION MAIN TAXI RANK (Destination) -GPEMM(GBTA)0809(1001ZV1001RS10056520)FROM BRAKPAN STATION TAXI RANK LOAD, TURN LEFT INTO STATION ROAD, PROCEED STRAIGHT INTO MAIN REEF ROAD, TURN RIGHT INTO SNAKE ROAD, TURN LEFT INTO PRETORIA ROAD, TURN RIGHT INTO GREAT NORTH ROAD ,PROCEED STRAIGHT AND TURN RIGHT INTO BRAND WOOD PARK, TURN RIGHT INTO R21,PROCEED STRAIGHT AND JOIN VAN DER WALT STREET, TURN LEFT INTO RAILWAY STREET, TURN RIGHT INTO BOSMAN STREET,PROCEED STRAIGHT INTO PRETORIA STATION BOSMAN TAXI RANK DROP OFF AND LOAD AND RETURN BACK SAME ROUTE TO BRAKPAN STATION TAXI RANK.
- 7.1.1.3 TSAKANE MAIN TAXI RANK (Origin), HEIDELBERG TAXI RANK* (Destination) -GPEMM(GBTA)0808(1001ZZ1001WM10056519)FROM TSAKANE TAXI RANK LOAD, PROCEED STRAIGHT AND JOIN GELUKSDAL ROAD, TURN LEFT INTO R23, TURN LEFT INTO LOUW STREET, TURN RIGHT INTO JACOBS STREET, TURN LEFT INTO VOORTREKKER STREET, PROCEED STRAIGHT INTO HEIDELBERG TAXI RANK DROP OFF AND LOAD AND RETURN BACK SAME ROUTE TO TSAKANE TAXI RANK.
- 7.1.1.3 GELUKSDAL BLUE TAXI RANK (Origin), DUNSWART STATION TAXI RANK (Destination) -

GPEMM(GBTA)0806(1001ZW1001JS00056518)FROM GELUKSDAL BLUE TAXI RANK TAXI LOAD,PROCEED STRAIGHT INTO UITTOG AVENUE,TURN LEFT INTO GELUKSDAL ROAD,TURN RIGHT INTO HEILDELBURG ROAD PROCEED STRAIGHT AND TURN LEFT INTO AIRPORT ROAD DROP OFF AND LOAD,TURN RIGHT INTO VAN DYK ROAD,PROCEED STRAIGHT INTO BARRY MARAIS DRIVE ,TURN RIGHT COMMISSIONER STREET DROP OFF,TURN LEFT INTO MAIN REEF ROAD TURN LEFT INTO DUNSWART STATION TAXI RANK DROP OFF AND LOAD AND RETURN BACK SAME ROUTE TO GELUKSDAL BLUE TAXI RANK.

- 7.1.1.3 GELUKSDAL BLUE TAXI RANK (Origin), CARNIVAL CITY TAXI RANK (Destination) -GPEMM(GBTA)0805(1001ZW1001ZX00056517)FROM GELUKSDAL BLUE TAXI RANK TAXI LOAD,PROCEED STRAIGHT INTO UITTOG AVENUE,TURN LEFT INTO GELUKSDAL ROAD,PROCEED STRAIGHT AND TURN RIGHT INTO HEIDELBURG ROAD,TURN LEFT INTO AIRPORT ROAD DROP OFF,PROCEED STRAIGHT AND TURN LEFT INTO ELSBURG ROAD,TURN RIGHT INTO CARNIVAL CITY TAXI RANK DROP OFF AND LOAD AND RETURN BACK SAME ROUTE TO GELUKSDAL BLUE TAXI RANK.
- 7.1.1.3 GELUKSDAL BLUE TAXI RANK (Origin), BRAKPAN STATION TAXI RANK (Destination) -GPEMM(GBTA)0804A2(1001ZW1001ZV00056516)FROM GELUKSDAL BLUE TAXI RANK TAXI LOAD, PROCEED STRAIGHT INTO UITTOG AVENUE, TURN RIGHT INTO RUTH FIRST STREET,TURN RIGHT INTI KENNETH WILLIAMS DRIVE,TUTRN LEFT INTO RHEUMANELLA DRIVE,TURN LEFT INTO GELUKSDAL ROAD,TURN RIGHT INTO HEIDELBERG ROAD,TURN RIGHT INTO KOOT STREET DROP OFF AND LOAD,PROCEED STRAIGHT AND JOIN DENNER ROAD,DROP OFF AND LOAD,PROCED STRAIGHT AND JOIN GOODS ROAD, TURN RIGHT INTO STOFFBERG AVENUE DROP OFF AND LOAD ALONG THE ROUTE ,PROCEED STRAIGHT AND TURN LEFT INTO CAVENDISH AVENUE ROP OFF AND LOAD, TURN LEFT INTO VOORTREKKER STREET DROP OFF AND LOAD,PROCEED STRAIGHT AND TURN LEFT INTO STATION ROAD DROP OFF AND LOAD,PROCEED STRAIGHT INTO BRAKPAN STATION TAXI RANK DROP OFF AND LOAD AND RETURN BACK SAME ROUTE TO GELUKSDAL BLUE TAXI RANK.
- 7.1.1.3 GELUKSDAL BLUE TAXI RANK (Origin), BRAKPAN STATION TAXI RANK (Destination) -GPEMM(GBTA)0804A1(1001ZW1001ZV00056515)FROM GELUKSDAL BLUE TAXI RANK TAXI LOAD, PROCEED STRAIGHT INTO UITTOG AVENUE, TURN RIGHT INTO RHEUMANELLA DRIVE,TURN LEFT INTO GELUKSDAL ROAD,TURN RIGHT INTO HEIDELBERG ROAD,TURN RIGHT INTO KOOT STREET DROP OFF AND LOAD,PROCEED STRAIGHT AND JOIN DENNER ROAD,DROP OFF AND LOAD,PROCED STRAIGHT AND JOIN GOODS ROAD, TURN RIGHT INTO STOFFBERG AVENUE DROP OFF AND LOAD ALONG THE ROUTE ,PROCEED STRAIGHT AND TURN LEFT INTO CAVENDISH AVENUE ROP OFF AND LOAD ,TURN LEFT INTO VOORTREKKER STREET DROP OFF AND LOAD,PROCEED STRIAGHT AND TURN LEFT INTO STATION ROAD DROP OFF AND LOAD,PROCEED STRAIGHT INTO BRAKPAN STATION TAXI RANK DROP OFF AND LOAD AND RETURN BACK SAME ROUTE TO GELUKSDAL BLUE TAXI RANK.

В

7.1.1.3 GELUKSDAL BLUE TAXI RANK (Origin), BRAKPAN STATION TAXI RANK (Destination) -GPEMM(GBTA)0804(1001ZW1001ZV00056514)FROM GELUKSDAL BLUE TAXI RANK LOAD, PROCEED STRAIGHT INTO UITTOG AVENUE, TURN RIGHT GELUKSDAL ROAD, TURN LEFT INTO 12TH ROAD DROP OFF AND LOAD ALONG THE ROUTE, TURN LEFT INTO ERGO ROAD DROP OFF AND LOAD ALONG THE ROUTE, PROCEED STRAIGHT AND JOIN LEMMER ROAD DROP OFF AND LOAD ALONG THE ROUTE, TURN RIGHT INTO GOODS ROAD DROP OFF AND LOAD ALONG THE ROUTE ,TURN RIGHT INTO STOFFBERG AVENUE DROP OFF AND LOAD ALONG THE ROUTE ,PROCEED STRAIGHT AND TURN LEFT INTO CAVENDISH AVENUE ROP OFF AND LOAD ALONG THE ROUTE ,PROCEED STRAIGHT AND TURN LEFT INTO CAVENDISH AVENUE ROP OFF AND LOAD ,TURN LEFT INTO VOORTREKKER STREET DROP OFF AND LOAD,PROCEED STRAIGHT AND TURN LEFT INTO STATION ROAD DROP OFF AND LOAD,PROCEED STRAIGHT INTO BRAKPAN STATION TAXI RANK DROP OFF AND LOAD AND RETURN BACK SAME ROUTE TO GELUKSDAL BLUE TAXI RANK.

1) AOGPGP0114741 2) NS MABOYANE 8611230216083

3) 2520 PROTEA NORTH, MNWEBA STREET, SOWETO, 1818 SOWETO TAXI SERVICES
5) 1 x 13 (Seating)
Gazette Number: GPG110 (09 Apr 2014)

4) LGPGP0129740 Transfer of OL6)

7.1.) Proposed List of Routes

8

7.1.1.) Minibus taxi-type service

7.1.1.1. LENASIA MAIN TAXI RANK (Origin), Protea Glen (Doornkop / Soweto) (Destination) -GPCOJ(STS)7422(1001SA12057R00121853)FROM STATION PLAZA STREET TURN LEFT INTO GERMSBOK STREET TURN RIGHT INTO NIRVANA DR AND TURN LEFT INTO LANASIA LINK TURN LEFT INTO N12 WEST ON RAMP PROCEED STRAIGHT TURN RIGHT INTO R558 PROCEED STRAIGHT AND TURN RIGHT INTO EXT 8 PROTEA GLEN THROUGH ALL EXT 7,6,5,4,3,2 AND 1.CROSS IMPALA RD R558 TO EXT 11,12,13,14,16, PROTEA GLEN. RETURN BACK.

- 7.1.1.2. LENASIA MAIN TAXI RANK (Origin), RANDFONTEIN STATION MAIN TAXI RANK (Destination) -GPCOJ(STS)7421(1001SA1001G110121852)FROM STATION PLAZA STREET TURN LEFT INTO GERMSBOK STREET TURN RIGHT INTO NIRVANA PROCEED TO LENASIA LINK TURN LEFT TO N12 ON RAMP PROCEED STRAIGHT TURN RIGHT ON R558 AND TURN LEFT INTO R559 PROCEED STRAIGHT TOWARDS TOEKOMRUS AND MOHLAKENG AND RANDFONTEIN STATION TAXI RANK.
- 7.1.1.3. LENASIA MAIN TAXI RANK (Origin), Westonaria Mines taxi rank(Westonaria) (Destination) -GPCOJ(STS)7420(1001SA1000WN10121851)FROM STATION PLAZA STREET TURN RIGHT INTO GERMSBOK STREET .TURN RIGHT INTO NIRVANA RD TURN LEFT INTO LENASIA LINK AND TURN LEFT INTO N12 WEST ON RAMP PROCEED STRAIGHT TURN RIGHT INTO 17 SHAFT PROCEED STRAIGHT WESTONARIA / BEKKERSDAL
- 7.1.1.4. LENASIA TAXI RANK (Origin), Zuurbekom (Westonaria) (Destination) -GPCOJ(STS)7419(10021P12056V10121850)FROM STATION PLAZA STREET TURN RIGHT INTO GEMSBOK STREET TURN RIGHT INTO NIRVANA RD TURN LEFT INTO LENASIA LINK TURN LEFT INTO N12 ON RAMP PROCEED STRAIGHT AT 2ND AVE AND TURN 2ND AVE .TO MODISE CHURCH FROM MODISE CHURCH CROSS N12 T05TH AVE SHEMBHE CHURCH
- 7.1.1.5. BARAGWANATH HOSPITAL MAIN TAXI RANK (Origin), Protea South (Doornkop / Soweto) (Destination) -GPCOJ(STS)7418(1001S312057Q00121849)TURN RIGHT INTO OLD POTCH RD PROCEED STRAIGHT PASS MIDWAY GARAGE AND PROTEA GARDEN MALL INTO PROTEA SOUTH TURN RIGHT INTO EMPIRE ROAD.
- 7.1.1.6. HIGHGATE SHOPPING CENTRE TAXI RANK (Origin), Protea Glen (Doornkop / Soweto) (Destination) -GPCOJ(STS)7438(1001XC12057R00122087)FROM HIGHGATE TURN RIGHT INTO COMMANDO RD CROSS MAIN REEF RD, PROCEED TO NEW CANANDA RD AND TURN RIGHT INTO SOWETO HIGHWAY TURN LEFT INTO KLIPSPRUIT VALLEY RD TURN RIGHT INTO OLD POTCH RD PROCEED TO MOROKA (SAPS) AND CHIAWELO AND BP MANGALANI GARAGE TURN RIGHT INTO TSHIANDA STREET PROCEED TO TSHITHUTHUNI STREET JOIN KUNENE STREET TURN RIGHT INTO NDABA STREET TURN RIGHT INTO MDLALOSE STREET TURN LEFT INTO RADEBE DR PROCEED TO LETSATSI STREET TURN LEFT AND PROCEED TO TOKOLOGO CENTER AND TURN RIGHT EXT 11,12,13AND PROCEED TO PROTEA GLEN EXT 1,2,3.4,5,6,7 AND 8.
- 7.1.1.7. HIGHGATE SHOPPING CENTRE TAXI RANK (Origin), KLIPTOWN TAXI RANK (Destination) -GPCOJ(STS)7437(1001XC10020S00122085)FROM HIGHGATE TURN RIGHT INTO COMMANDORD CROSS MAIN REEF RD INTO NEW CANANDA RD TURN RIGHT INTO SOWETO HIGHWAY TURN LEFT INTO KLIPSPRUIT VALLEY RD PROCEED AND TURN LEFT INTO MOROKA NANCEFIELD TURN LEFT INTO OLD POTCH RD TURN RIGHT INTOMOROLA STREET PROCEED TO MODJADJI STREET, TURN LEFT INTO KLIPSPRUIT VALLEY RD TURN AT SISULU SQUARE TURN LEFT INTO KLIPTOWN TAXI RANK.
- 7.1.1.8. HIGHGATE SHOPPING CENTRE TAXI RANK (Origin), Merafe Station (Next to Mapetla Bottle Store) (Destination) -GPCOJ(STS)7436(1001XC10004D00122084)FROM HIGHGATE TURN RIGHT INTO COMMANDO DR CROSS MAIN REEF RD INTO NEW CANANDA RD PROCEED TO SOWETO HIGHWAY AND TURN RIGHT TURN LEFT INTO KLIPSPRUIT VALLEY RD PROCEED AND TURN RIGHT INTO OLD POTCH RD PASS MOROKA SAPS TURN RIGHT INTO MABALANE STREET AND PROCEED TO MERAFE STATION TAXI RANK.
- 7.1.1.9. HIGHGATE SHOPPING CENTRE TAXI RANK (Origin), Emdeni (Doornkop / Soweto) (Destination) -GPCOJ(STS)7435(1001XC12057U00122083)FROM HIGHGATE TURN RIGHT INTO COMANDO RD CROSS MAIN REEF RD INTO NEW CANANDA RD TURN RIGHT INTO SOWETO HIGHWAY TURN LEFT INTO KLIPVALLEY RD PASS NANCEFIELD HOSTEL TURN RIGHT INTO OLD POTCH RD TURN RIGHT RODEPOORT RD TURN LEFT INTOPHELA STREET JOIN THE BARA –NALEDI –EMDENI TERMINUS ROUTE. ALTERNATIVE ROUTE TURN RIGHT AT NANCEFIELD HOSTEL INTO MOROKA NANCEFIELD RD JOIN THE MAIN ROUTE IN PHELA STREET AND PROCEED TO EMDENI TERMINUS.
- 7.1.1.1 Mofolo-Central (Diepkloof / Meadowlands) (Origin), Merafe Station (Next to Mapetla Bottle Store) (Destination) -GPCOJ(STS)7434(12058O10004D00122082)FROM CROSS RD TURN RIGHT INTO RODEPOORT RD TURN RIGHT INTO OLD POTCH RD PROCEED TO ZENEX GARAGE AND TURN RIGHT INTO MABALANE STREET AND CONTINUE TO MERAFE STATION TAXI RANK.
- 7.1.1.1 BARAGWANATH HOSPITAL MAIN TAXI RANK (Origin), Protea Glen (Doornkop / Soweto) (Destination) -GPCOJ(STS)7408(1001S312057R00119521)Start LENASIA DRIVE (c/o LENASIA St and GEMSBOK St), Turn Left R558 ROAD, Continue ADCOCK (R558) STREET, Continue ADCOCK STREET, End (c/o ADCOCK St and R41 MAIN Rd)

RETURN ROUTE

Start ADCOCK STREET (c/o ADCOCK St and R41 MAIN Rd), Continue ADCOCK (R558) STREET, Continue R558 ROAD, Turn Right LENASIA DRIVE, End (c/o LENASIA St and GEMSBOK St)

7.1.1.1 Naledi Ext 2 (Naledi Ext 2) (Origin), JOHANNESBURG METRO MALL TAXI RANK (Destination) -GPCOJ(STS)7407(10003V1001RW00119520)FROM NALEDI EXT 2 INTO LETSATSI STREET RADEBE DR TURN RIGHT INTO MDLALOSE STREET TURN LEFT INTO NDABA STREET TURN LEFT INTO KUNENE STREET PROCEED TO TSHITHUTHUNE AVE JOIN TSHIANDA STREET TURN LEFT INTO OLD POTCH RD PROCEED TO CHRIS HANI BARA HOSPITAL INTO N12 HIGHWAY TO M1 NORTH HIGHWAY PASS SELBY INTO VILLAGE MAIN TO SAUER STREET.ALTERNATIVELY OFF RAMP INTO BOOYSEN RD AND JOIN SAUER STREET TURN RIGHT INTO PRESIDENT STREET TO END STREET.

RETURN ROUTE

FROM SAUER STREET TURN RIGHT INTO BREE STREET TO END STREET TURN RIGHT INTO ROCKEY STREET CROSS SEIMENT ROAD TO ERROR STREET TURN RIGHT INTO STAIB STREET TURN RIGHT INTO VAN BEECK STREET PROCEED TO ERROR STREET TURN LEFT INTO RIVERWRIGHT AVE INTO MOSELEY STREET TURN RIGHT INTO JEPPE STREET PROCEED TO SAURER STREET AND TURN RIGHT THEN TURN LEFT INTO GWIGWI MRWEBI STREET, TURN LEFT INTO GWIGWI MRWEBI STREET TURN RIGHT INTO NTEMI PILISO STREET TURN LEFT INTO CARR STREET TURN RIGHT INTO M1 SOUTH ON RAMP STRAIGHT TO M2 SOUTH JOIN N12 WEST OFF RAMP TO OLD POTCH RD TURN RIGHT AND PROCEED TO NALEDI EXT 2 TAXI RANK.

7.1.1.1 JOHANNESBURG (JEPPE & POLLY TAXI RANK) (Origin), Merafe Station (Next to Mapetla Bottle Store) (Destination) -GPCOJ(STS)7405(1001ZL10004D00119508)FROM JOHANNESBURG POLLY STREET TAXI RANK, LOAD TURN LEFT INTO ANDERSON STREET TURN LEFT INTO VON WELIGH STREETTURN RIGHT INTO WEMMER JUBILEE STREET TO ELLOFF STREET EXT TURN RIGHT INTO STOTT STREET TO M1 WEST ON RAMP TO M2 SOUTH TO N12 HIGHWAY OFF RAMP INTO OLD POTCH TURN RIGHT AND PROCEED TO MERAFI STATION TAXI RANK. DROP OFF AND LOAD

RETURN USING SAME ROUTE

7.1.1.1 Merafe Station (Next to Mapetla Bottle Store) (Origin), JOHANNESBURG METRO MALL TAXI RANK (Destination) -GPCOJ(STS)7404(10004D1001RW00119505)FROM MERAFE STATION SOUTH INTO MABALANE STREET TURN LEFT INTO OLD POTCH RD TO CHRISHANI BARANGWANATH TO N12 EAST HIGHWAY TO M1 NORTH HIGHWAY PASS SELBY INTO VILLAGE MAIN INTO SAURER. ALTERNATIVELY BOOYSEN OFF RAMP INTO BOOYSEN RD AND JOIN SAUER STREET TURN RIGHT INTO PRESIDENT STREET INTO END STREET. DROP OFF AND LOAD.

RETURN ROUTE

FROM SAUER STREET TURN RIGHT BREE STREET AND PROCEED TO END STREET CROSS SIEMENT RD TO ERROR STREET TURN INTO STIAB STREET TURN RIGHT INTO VAN BEECK STREET PROCEED TO ERROR STREET TURN LEFT TO SIVERWRIGHT AVE INTO MOSELEY STREET TURN RIGHT INTO JEPPE STREET AND TURN SAUER AND TURN LEFT INTO GWIGWI MRWEBI STREET ,TURN LEFT INTO BREE STREET TAXI MALL RETURN BACK:TURN LEFT INTO GWIGWI MRWEBI STREET TURN RIGHT INTO NTEMI PILISO STREET TURN LEFT INTO CARR STREET TURN RIGHT INTO M1 SOUTH AND INTO N12 OFF RAMP INTO OLD POTCH RD STRAIGHT MERAFI STATION TAXI RANK.

7.1.1.1 JOHANNESBURG VON BRANDIS TEMPORARY ALLOCATED TAXI RANK (Origin), Emdeni (Doornkop / Soweto) (Destination) - GPCOJ(STS)7403(1001LH12057U00119504)FROM JOHANNESBURG VON BRANDIS TEMPORARY ALLOCATED TAXI RANK, LOAD, TURN RIGHT INTO ANDERSON STREET TURN LEFT INTO ELOFF STREET PROCEED TO ELOFF EXT TURN RIGHT INTO STOTT STREET TURN RIGHT INTO M1 WEST ON RAMP TO M2 SOUTH TO N12 HIGHWAY OFF RAMP INTO OLD POTCH TURN RIGHT AND PROCEED TO NALEDI BUS TERMINUS. DROP OFF AND LOAD.

RETURN USING SAME ROUTE

7.1.1.1 JOHANNESBURG (JEPPE & POLLY TAXI RANK) (Origin), Emdeni (Doornkop / Soweto) (Destination) -GPCOJ(STS)7402(1001ZL12057U00119503)FROM POLLY STREET TURN LEFT INTO ANDERSON STREET TURN LEFT INTO VON WEILLIGH STREET RIGHT INTO TURN WEMMER JUBILES RD TO ELOF EXT TURN RIGHT INTO STOTT STREET TO M2 SOUTH TO N12 HIGHWAY OFF RAMP INTO OLD POTCH RD AND PROCEED TO EMDENI BUS TERMINUS

RETURN USING SAME ROUTE

7.1.1.1 Emdeni (Doornkop / Soweto) (Origin), JOHANNESBURG METRO MALL TAXI RANK (Destination) -GPCOJ(STS)7401(12057U1001RW00119494)FROM EMDENI BUS TERMINUS INTO LEGWALE STREET PASS NALEDI DRIE HOEK PASS NALEDI SAPS ZENEX GARAGE TO TLADI LOCATION PASS TLADI CLINIC TO MOLETSANE PASS ENTOKOZWENI TO JABULANI FLATS TURN RIGHT INTO KOMA ROAD PASS BP GARAGE AND RAILWAY BRIDGE PASS MOLAPO AND MAPETLA LOCATION PASS ROCKVILLE AND CALTEX GARAGE PASS MOROKA SAPS TURN LEFT INTO POTCH ROAD PROCEED STRAIGHT TO CHIRIS HANI BARAGWANATH HOSPITAL TO N12 EAST HIGHWAY TO M1 NORTH HIGHWAY PASS SELBY INTO VILLAGE MAIN INTO SAURER STREET. ALTERNATIVELY BOOYSEN OFF RAMP INTO BOOYSEN ROAD AND JOIN SAURER STREET.TURN RIGHT INTO PRESIDENT STREET TO END STREET.

RETURN ROUTE

FROM SAUER STREET TURN RIGHT INTO BREE STREET AND PROCEED TO END STREET TURN RIGHT TO ROKECY STREET CROSS SIEMENT ROAD TO ERROR STREET TURN RIGHT TO STAIB STREET TURN RIGHT INTO VAN BEEK STREET PROCEED TO ERROR STREET TURN LEFT TO SIVERWRIGHT AVE INTO MOSELEY STREET TURN RIGHT INTO JEEPE STREET PROCEED TO SAURER STREET TURN LEFT INTO BREE STREET TAXI MALL. RETURN JOURNEY TURN LEFT INTO GWIGWI MRWEBI STREET TURN RIGHT INTO NTEMI PILISO STREET TURN LEFT INTO CARR STREET TURN RIGHT INTO M1 SOUTH ON RAMP STRAIGHT TO M2 SOUTH AND BACK TO NALEDI BUS TURMINUS.

- 7.1.1.1 VON BRANDIS STREET TEMPORARY ALLOCATED TAXI RANK (JOHANNESBURG) (Origin), CHIAWELO FANANANI (ESO RANK) (Destination) GPCOJ(STS)7457(1001FU10022I00122262)FROM VON BRANDIS STREET TURN RIGHT ITO ANDRERSON STREET TURN LEFT INTO ELOFF STREET PROCEEDSTRAIGHT TO ELOFF EXT TURN RIGHT INTO STOTT STREET TURN RIGHT INTO M1 WEST ON RAMP TO M2 SOUTH TO N12 HIGHWAY OFF RAMP INTO OLD POTCH PROCEED STRAIGHT TURN RIGHT INTO KLIPSPRUIT VALLEY TURN LEFT INTO MOROLA STREET JOIN MNTAMBO STREET PROCEED TO MHLABA TURN LEFT INTO MSOLEKWA TURN LEFT INTO VIKE STREET TURN RIGHT INTO STREET INTO TSHARITSE STREET TURN LEFT INTO MVISAUKELA STREET INTO VIKE STREET TURN RIGHT INTO WISANI JOIN KALINDE STREET INTO OLD POTCH RD RETURN BACK TO JOHANNESBURG CBD.
- 7.1.1.1 LENASIA TAXI RANK (Origin), CARLETONVILLE MAIN TAXI RANK (Destination) -GPCOJ(STS)7453(10021P60000M10122261)FROM LENASIA TAXI RANK TURN RIGHT INTO STATION PLAZA STREET TURN LEFT INTO GERMBOK STREET TURN RIGHT INTO NIRVANA DR PROCEED STRAIGHT TURN LEFT LENASIA LINK INTO N12WEST PASS ZUURBEKOM PASS LEBANON TURN RIGHT TURN RIGHT INTO CARLTONVILLE TURN RIGHT INTO WEST DREIFONTEIN MINES CROSS RAILWAY LINE CROSS MAIN STREET TURN LEFT INTO TAXI RANK.
- 7.1.1.2 POLLY (Johannesburg CBD) (Origin), Chiawelo (Doornkop / Soweto) (Destination) -GPCOJ(STS)7456(135KE512058700122260)FROM POLLY STREET TAXI RANK –FARADAY TURN LEFT INTO ANDERSON STREET TURN LEFT INTO VON WELLIGHT STREET TURN RIGHT INTO WEMMER JUBILEE RD TO ELOFF STREET TURN RIGHT INTO STOTT STREET TO M2 WEST HIGHWAY OFF RAMP INTO OLD POTCH RD PROCEED STRAIGHT TURN RIGHT INTO KLIPSPRUIT VALLY TURN LEFT INTO MOROLA STREET JOIN MNTAMBO STREET PROCEED TO MHLABA TURN LEFT INTO MBOLEKWA TURN LEFT INTO NEMATSWERANE INTO TSHARITSE STREET TURN LEFT INTO MAVISAUKELA STREET INTO VIKE STREET TURN RIGHT INTO WISANI JOIN KALINDE STREET INTO OLD POTCH RD RETURN BACK TO J.H.B. C.BA.D AREA
- 7.1.1.2 Bree A (Bree Street) (Origin), Chiawelo (Doornkop / Soweto) (Destination) -GPCOJ(STS)7455(1000F112058700122259)FROM BREE STREET TAXI RANK TURN LEFT INTO GWIGWI MRWEBI STREET TURN RIGHT INTO NTEMI PILISO STREET TURN LEFT INTO CARR STREET TURN RIGHT INTO MIRRAM MAKEBA STREET JOIN M2 SOUTH FREEWAY JOIN N12 WEST OFF RAMP INTO DOORNKOP MILITARY CAMP TURN RIGHT INTO OLD POTCH RD PROCEED STRAIGHT TURN LEFT INTO KLIPSPRUIT VALLEY TURN RIGHT INTO MOROLA STREET JOIN MNTAMBO STREET TURN LEFT PROCEED TO MHLABA TURN LEFT INTO MBOLEKWE TURN LEFT INTO NEMATSWERANE INTO TSHARITSE STREET LEFT MAVISAUKELA STREET INTO VIKE STREET TURN RIGHT WISANI JOIN KALINDE STREET INTO OLD POTCH RD RETURN BACK TO JOHANNESBURG C.B.D AREA.
- 7.1.1.2 LENASIA TAXI RANK (Origin), Protea (Doornkop / Soweto) (Destination) -GPCOJ(STS)7454(10021P12057X00122258)FROM LENASIA TAXI RANK TURN LEFT INTO STATION PLAZA STREET TURN LEFT INTO GERMSBOK TURN RIGHT INTO NIRVANA DR PROCEED STRAIGHT TURN LEFT INTO LENASIA LINK N12 WEST INTO TURN RIGHT INTO R558 KRUGERSDORP TURN LEFT INTO R558 RANDFONTEIN PROCEED STRAIGHT PASS PROTEA GLEN EXT GLEN 12 &13 TURN RIGHT INTO MAIN ENTRANCE .
- 7.1.1.2 LENASIA TAXI RANK (Origin), FOCHVILLE MAIN TAXI RANK (Destination) -GPCOJ(STS)7452(10021P1001FX10122256)FROM LENZ TO STATION PLAZA STREET INTO GERMSBOK STREET TURN RIGHT TO NIRVANA DRIVE TO LENASIA LINK TURN LEFT INTO N12 WEST PROCEED STRAIGHT INTO FOCHVILLE CROSS TURN LEFT PROCEED TO PRESIDENT STREET INTO CIRCLE OPPOSITE ZENEX GARAGE AND SHELL GARAGE INTO KOKOSI TAXI RANK AND RETURN BACK TO LENASIA STATION
- 7.1.1.2 BARAGWANATH HOSPITAL MAIN TAXI RANK (Origin), FOCHVILLE MAIN TAXI RANK (Destination) -GPCOJ(STS)7451(1001S36001HD10122237)FROM BARA TURN RIGHT INTO OLD POTCH ROAD PROCEED STRAIGHT INTO LENASIA LINK TURN LEFT INTO N12 WEST PASS ZUURBEKOM PASS LEBANON MINES TURN LEFT INTO CROSS ROAD FOCHVILLE AND CARLTONVILLE ROAD TURN RIGHT TO PRESIDENT STREET INTO

CIRCLE OPPOSITE ZENNEX GARAGE AND SHELL GARAGE INTO KOKOSI TAXI RANK. RETURN BACK

- 7.1.1.2 Protea Glen (Doornkop / Soweto) (Origin), ORANGE FARM TAXI RANK (Destination) -GPCOJ(STS)7450(12057R1001YY00122229)FROM THUBELISHA TO MINI CLINIC INTO R558 KRUGERSDORP TURN LEFT PROCEED STRAIGHT INTO N12 EAST OFF RAMP ON KLIPSPRUIT VALLEY CROSS NIRVANA DR EAST R554 PASS LENMED CLINIC INTO GRASMERE INTERSECTION FINE TOWN TURN LEFT AND TURN RIGHT INTO GOLDEN HIGHWAY R553 PASS MAGSON MANOR PASS MNTANI MINI MARKET TURN LEFT INTO ORANGE FARM EXT2 PASS SKHUMBUZO HIGH SCHOOL AND TURN LEFT INTO THE TAXI RANK.
- 7.1.1.2 Klipspruit Ext 2 (Francis & Adams Ave) (Origin), JOHANNESBURG METRO MALL TAXI RANK (Destination) -GPCOJ(STS)7449(1000501001RW00122228)FROM KLIPSRUIT TURN RIGHT INTO KLIP VALLELY RD TURN LEFT INTO MOROKA NANCEFIELD RD CROO THE RAILWAY LINE INTO PIMVOLLE TURN LEFT INTO MBABISA DR PROCEED STRAIGHT INTO OLD POTCH RD TURN LEFT INTO POTCH RD PASS BARAGWANATH HOSPITAL INTO N12 EAST PASS BOOYSEN OFF RAMP PROCEED STRAIGHT INTO SELBY OFF RAMP INTO VILLAGE MAIN STREET TURN LEFT INTO SAURE STREET AND TURN RIGHT PRESIDENT STREET UP TO END STREET AND TURN LEFT INTO JEPPE STREET PROCEED STRAIGHT INTO SAUER STREET TURN RIGHT INTO SAURE TURN LEFT INTO GWIGWI MRWEBI STREET INTO METRO MALL TAXI RANK AND RETURN BACK TO (FRED CLARK) KLIPSRUIT EXT 2.
- 7.1.1.2 LENASIA TAXI RANK (Origin), Protea Glen (Doornkop / Soweto) (Destination) -GPCOJ(STS)7448(10021P12057R0012226)FROM STATION PLAZA STREET TURN LEFT INTO GERMSBOK STREET TURN RIGHT INTO NIRVANA DR TURN LEFT INTO LENASIA LINK AND TURN LEFT INTO N12 WEST PROCEED STRAIGHT AND TURN RIGHT INTO R558 KRUGERSDORP RD TURN RIGHT INTO UBAMBO GLEN EXT 1-8TURN LEFT INTO WILD CHESTNUT STREET INTO PROTEA BLVD STREET CROSS R558 INTO PROTEA GLEN EXT 11, 12, 13 AND 16.RETURN BACK.
- 7.1.1.2 BARAGWANATH HOSPITAL MAIN TAXI RANK (Origin), LERATONG TAXI RANK (Destination) -GPCOJ(STS)7447(1001S31001ZN00122150)FROM BARA TURN RIGHT INTO OLD POTCH RD PROCEED STRAIGHT TO INTO PROTEA GARDENS AND TURN RIGHT INTO ALKHINE STREET PROCEED STRAIGHT INTO MDLALOSE STREET AND TURN LEFT INTO PROTEA GLEN EXT 2 ON PROTEA BLVD STREET INTO R558 KRUGERSDORP PROCEED STRAIGHT CROSS MAIN REEF RD INTO LERATONG HOSPITAL TAXI RANK AND RETURN BACK
- 7.1.1.2 KLIPTOWN TAXI RANK (Origin), Nancefield (Ennerdale / Orange Farm) (Destination) -GPCOJ(STS)7446(10020S12058C00122146)FROM KLIPTOWN TURN RIGHT INTO KLIPTOWN RD AND TURN RIGHT INTO MDJADJI STREET PROCEED STRAIGHT INTO SOWETO COLLEGE CROSS OLD POTCH RD INTO MBAMRISA RD INTO LOEMBE STREET TURN RIGHT INTO TSOLO STREET PROCEED STRAIGHT AND CROSS RIVER INTO RAILWAY CROSS AND RETURN BACK TO KLIPTOWN
- 7.1.1.3 KLIPTOWN TAXI RANK (Origin), Protea Glen (Doornkop / Soweto) (Destination) -GPCOJ(STS)7445(10020S12057R00122143)TURN RIGHT AT KLIPTOWN AND TURN LEFT TO MDJADJI STREET TO MNITAMBO STREET TURN LEFT INTO MBOLEKWA STREET TURN LEFT INTO MAVISAUKELA INTO VIKE STREET TURN LEFT INTO MHLABA STREET TURN RIGHT INTO WISANI PROCEED TO KALINDE CROSS POTCH RD INTO ALKHINE PROCEED STRAIGHT PASSSAPS PROTEA MDLALOSE STREET TURN RIGHT AND TURN LEFT RADEBE STREET PROCEED INTO LETSATSI STREET STRAIGHT INTO NALEDI EXT PASS NALEDI STATION SOUTH CROSS THE BRIDGE INTO PROTEA GLEN EXT 1 TURN RIGHT INTO TOKTLOGO DAY CARE PASS THUBELISHA INTO MINI CLINIC AT GREEN VILLEGE AND RETURN BACK THE SAME ROUTE TO KLIPTOWN.
- 7.1.1.3 Naledi Station (Nkadimeng st) (Origin), Protea Glen (Doornkop / Soweto) (Destination) -GPCOJ(STS)7444(10004612057R00122137)FROM NALEDI STATION TURN RIGHT INTO LETSATSI STREET TURN LEFT TO PROTE GLEN AT TOKOLOGO TURN RIGHT TO GREEN VILLAGE .ALTERNATIVELY TURN LEFT TO PROTEA GLEN EXT 1-2, 3, 4
- 7.1.1.3 Protea (Doornkop / Soweto) (Origin), Protea (Doornkop / Soweto) (Destination) -GPCOJ(STS)7443(12057X12057X00122136)FROM THE TAXI RANK INTO OLD POTCH RD TURN LEFT INTO ALKHINE STREET INTO NDABA DR TURN RIGHT INTO MDLALOSE STREET TURN LEFT INTO RADEBE DR JOIN LETSATSI STREET PROCEED TO NALEDI EXT 2RETURN JOURNEY SAME ROUTE .ALTERNATIVELY ROUTE FROM MDLALOSE STREET TURN LEFT AND PROCEED TO CASBAN TURN LEFT INTO PROTEA GLEN EXT 1-8 OR TURN RIGHT TO WILD CHESTNUT CROSS IMPALA RD TO PRETEA GLEN EXT 11, 12, 13 AND GREEN VILLAGE VIA IMPALA RD.RETURN BACK.
- 7.1.1.3 Mofolo-Central (Diepkloof / Meadowlands) (Origin), ORANGE FARM TAXI RANK (Destination) -GPCOJ(STS)74442(12058O1001YY00122135)FROM CROSS RD INTO RODEPOORT RD TURN RIGHT INTO OLD 62

POTCH PROCEED TO MOROKA SAPS PASS BP MANGALANI GARAGE TO PROTEA GARDENS MALL TURN LEFT INTO LENASIA LINK TURN LEFT INTO NIVANA RD PROCEED TO FRUIT EN VAGE TURN RIGHT INTO KLIPSPRUIT VALLEY PASS LENMED CLINIC TO LENASIA SOUTH TURN ITO R553 GOLDEN HIGHWAY TURN RIGHT AND PROCEED STRAIGHT TO ORANGE FARM TAXI RANK. RETURN BACK

- 7.1.1.3 LENASIA TAXI RANK (Origin), LERATONG TAXI RANK (Destination) -GPCOJ(STS)7441(10021P1001ZN00122134)FROM LENASIA TAXI RANK INTO STATION PLAZA STREET TURN LEFT INTO GEMSOBOK STREET TURN RIGHT INTO NIVANA RD PROCEED TO BP GARAGE AND TURN LEFT INTO LENASIA LINK TURN LEFT AND N12 HIGHWAY TURN RIGHT AT WATER WORK AND JOIN IMPALA RD R558 PASS PROTEA GLEN EXT 11 PASS GREEN VILLAGE PROCEED AND CROSSMAIN REEF RD TURN LEFT INTO LERATONG TAXI RANK RETURN JOURNEY SAME ROUTE.
- 7.1.1.3 BARAGWANATH HOSPITAL MAIN TAXI RANK (Origin), Klipspruit Ext 2 (Francis & Adams Ave) (Destination) -GPCOJ(STS)7440(1001S310005000122133)FROM BREE STREET MALL TURN LEFT INTO GWIGWI MRWEBI STREET TURN RIGHT NTEMI PILISO STREET TURN LEFT INTO CARR STREET PROCEED TO M1 WEST ON RAMP TURN INTO M2 SOUTH PROCEED TO N12 HIGHWAY OFF RAMP AT OLD POTCH RD ANG TURN RIGHT AND PROCEED TO BARA TAXI RANK PAS ORLAND GARAGE TO KLIPSPRUIT TURN RIGHT INTO MOKOENA STRJOIN MOROKA NANCEFIELD RD PASS NANCEFIELD HOSTEL TURN LEFT INTO KLIPSPRUIT VALLEY RD AND TURN LEFT INTO KLIPSPRUIT EXT 2 (FRED CLARK).
- 7.1.1.3 BARAGWANATH HOSPITAL MAIN TAXI RANK (Origin), Protea Glen (Doornkop / Soweto) (Destination) -GPCOJ(STS)7439(1001S312057R00122129)FROM BARA TURN RIGHT INTO OLD POTCH RD PROCEED TO CHIAWELO AND PROTEA NORTH PASS PROTEA GLEN INTO IMPALA RD TURN RIGHT INTO R 559 PASS WATER WORKS INTO GLEN RIGDE AND EXT 9.RETURN BACK
- 7.1.1.3 KLIPTOWN TAXI RANK (Origin), Emdeni (Doornkop / Soweto) (Destination) -GPCOJ(STS)7433(10020S12057U00122081)FROM KLIPTOWN TAXI RANK TURN RIGHT TO KLIPVALLEY RD TURN RIGHT INTO MODJADJI STREET PROCEED TO PIMVILLE CLINIK AND TURN LEFT CONTINUE TO KENNY"S BRICKS (BLUE FLAME) TURN LEFT INTO OLD POTCH RD PROCEED TO ROODEPORT RD AND TURN RIGHT PROCEED TO CROSS RD AND TURN LEFT INTO PHELA STREET JOIN BARAGWANATH TO EMDENI TERMINUS.ALTINATIVE ROUTE FROM KLIPTOWN TAXI RANK TURN RIGHT INTO KLIPVALLEY RD PROCEED STRAIGHT TO OLD POTCH RD AND TURN LEFT JOIN THE MAIN ROUTE.
- 7.1.1.3 LENASIA TAXI RANK (Origin), Mofolo-Central (Diepkloof / Meadowlands) (Destination) -GPCOJ(STS)7432(10021P12058000122078)STATION PLAA TURN LEFT GERMSBOK TURN RIGHT INTO NIRVANA TURN LEFT INTO LENASIA LINK CROSS N12 INTO OLD POTCH RD TURN RIGHT POTCH RD PROCEED STRAIGHT INTO ROODEPOORT RD TURN LEFT AND PROCEED STRAIGHT TO PHERA ROADD AT CROSS ROAD C.W.J.
- 7.1.1.3 Baragwanath Hospital Main Taxi Rank (old Potchefstroom Road) (Origin), Green Village (Shenza St) (Destination) -GPCOJ(STS)7431(10008210003Z00122075)FROM BARA TURN RIGHT INTO OLD POTCH STRAIGHT TO CHIAWELO AND TURN INTO TSIAND STREET TO TSITHUTHUNE STREET INTO KUNENE STREET AND TURN RIGHT NDABA DRIVE TURN RIGHT INTO MDLALOSE DR TURN LEFT INTO RADEBE DR PROCEED STRAIGHT INTO LETSATSI STREET PROCEED STRAIGHT INTO PROTEA STRAIGHT TO NALEDI EXT 2 CROSS THE BRIGE INTO PROTEA GLEN AND TURN RIGHT AT TOKOLOGO DAY CARE CENTER.
- 7.1.1.4 FANANI temporary allocated Taxi Rank @ c/o/ Potchefstroom Main Rd. and Sibasa Street in Chiawelo) (O, UNCLE TOMS HALL TAXI RANK (Destination) - GPCOJ(STS)7423(1001YA10022M00121956)FROM FANANANI GREEN CHURCH TAXI RANK TURN LEFT INTO POTCH RD TURN LEFT INTO NTULI STREET TURN RIGHT INTO VUNDLA DR TURN RIGHT INTO PHERA STREET PROCEED TO CROSS RD TURN LEFT INTO ROODPOORT RD TURN LEFT INTO MACHABA STREET TURN RIGHT INTO MAHALEFELA RD PROCEED TO PELA STREET PASS HECTOR PERTERSON MUSEUM PARK TO HOME AFFAIRS DEPARTMENT. RETURN
- 7.1.1.4 BARAGWANATH HOSPITAL MAIN TAXI RANK (Origin), RANDFONTEIN MAIN TAXI RANK (Destination) -GPCOJ(STS)7417(1001S312057Q00121847)FROM BARA TAXI RANK TURN RIGHT INTO POTCH RD PROCEED STRAIGHT INTO LENASIA LINK TURN RIGHT INTO N12 WEST TURN RIGHT INTO R558 AND LEFT ONTO R559 PROCEED STRAIGHT INTO TOEKOMSRUS AND MOHLAKENG INTO MAIN REEF RD TOWARDS RANDFONTEIN TAXI RANK.

- 7.1.1.4 BARAGWANATH HOSPITAL MAIN TAXI RANK (Origin), BEKKERSDAL MAIN TAXI RANK (WESTONARIA) (Destination) - GPCOJ(STS)7516(1001S310001410121844)TURN RIGHT INTO POTCH RD AND PROCEED STRAIGHT INTO LENASIA LINK TURN RIGHT INTO N12 WEST PROCEED STRAIGHT PASS CALTEX GARAGE MOROKA BY PASS TURN RIGHT INTO BEKKERSDAL ONR28 WEST RAND A.H. INTO BEKKERSDAL TAXI RANK.
- 7.1.1.4 BARAGWANATH HOSPITAL MAIN TAXI RANK (Origin), Zuurbekom (Westonaria) (Destination) -GPCOJ(STS)7415(1001S310001410121843)TURN RIGHT INTO POTCH RD AND PROCEED STRAIGHT INTO LENASIA LINK TURN LEFT INTO N12 WEST TURN RIGHT ON N12 WEST PROCEED STRAIGHT TURN RIGHT INTO CALTEX GARAGE AT ZUURBERKOM AT 2ND AVE TO MODISE CHURCH, FROM MODISE CHURCH CROSS N12 INTO 5TH STREET TO SHEMBHE CHURCH.
- 7.1.1.4 KLIPTOWN TAXI RANK (Origin), JOHANNESBURG METRO MALL TAXI RANK (Destination) -GPCOJ(STS)7424(10020S1001RW00121958)FROM KLIPTOWN TAXI MALL INTO KLIPVALLEY RD TO TRAFFIC CIRCLE INTO MODJADJI RD AND JOIN MOOKA RD TO OLD POCTH .ALTERNATIVELY TURN RIGHT INTO MAROBADIPELE STREET PASS DR KHOZA PASS ST PETERS CHURCH INTO MODJADJI STREET TO OLD POTCH RD TO CHIRS HANI BARAGWANATH TO N12 HIGHWAY JOIN NALEDI, MERAFE, PROTEA NORTH AND SOUTH AND PROTEA GLEN ALL EXT TO VON BRANDIS POLLY STREET AND BREE STREET TAXI MALL AND RETURN BACK JOURNEY.
- 7.1.1.4 Chiawelo (Doornkop / Soweto) (Origin), BARAGWANATH HOSPITAL MAIN TAXI RANK (Destination) -GPCOJ(STS)7425(1205871001S300121968)FROM ALKHINE STREET TO CHIAWELO EXT 4/5 VIA CHIAWELO POST OFFICE INTO MBOLEKWA STREET TURN RIGHT INTO MASHONGOLORO STREET TO KLIPTOWN STATION WEST VIA PIMVILLE CIRCLE TO MODJADJI STREET PIMVILLE AND JOIN MOROLA STREET TO OLD POTCH RD INTO BARA TAXI RANK.
- 7.1.1.4 BARAGWANATH HOSPITAL MAIN TAXI RANK (Origin), Emdeni (Doornkop / Soweto) (Destination) -GPCOJ(STS)7426(1001S312057U00121970)BARA TAXI RANK TURN RIGHT INTO OLD POTCH PROCEED AND TURN RIGHT INTO ROODEPOORT RD AND TURN LEFT INTO PHERA STREET JOIN SIBIS STREET .MALIZA DR TURN LEFT INTO MOFOKENG STREET TURN RIGHT MPHAHLELE STREET TURN LEFT INTO MAISANE STREET TURN RIGHT INTO KOMA RD TURN LEFT INTO LEGWALE STREET PROCEED STRAIGHT INTO EMDENI BUS TERMINUS .ALTERNATIVELY FROM OLD POTCH TURN INTO SAFA SIMBA STADIUM PROCEED MOROKA NANCEFIELD RD JOIN PHERA STREET AT CROSS RD TO EMDENI TERMINUS.
- 7.1.1.4 BARAGWANATH HOSPITAL MAIN TAXI RANK (Origin), Merafe Station (Next to Mapetla Bottle Store) (Destination) -GPCOJ(STS)7427(1001S310004D00121971)FROM BARA TURN RIGHT INTO OLD POTCH RD PROCEED STRAIGHT TO ZENEX (ESSO) GARAGE TURN RIGHT INTO MABALANE STREET TO MERAFE STATION.RETURN BACK.
- 7.1.1.4 BARAGWANATH HOSPITAL MAIN TAXI RANK (Origin), KLIPTOWN TAXI RANK (Destination) -GPCOJ(STS)7428(1001S310020S00121972)TURN RIGHT INTO OLD POTCH RD TURN LEFT INTO MOROLA STREET PROCEED INTO MODJADJI STREET INTO KLIPTOWN RD INTO KLIPTOWN TAXI MALL .ALTERNATIVELY TURN LEFT INTO MAROSADILEPE STREET PASS ROMA CHURCH PASS DR KHOA AND BACK TO MDJADJI STREET TO KLIPTOWN TAXI MALL.
- 7.1.1.4 BARAGWANATH HOSPITAL MAIN TAXI RANK (Origin), LENASIA MAIN TAXI RANK (Destination) -GPCOJ(STS)7429(1001S31001SA00121973)7429 FROM BARA TURN RIGHT INTO OLD POTCH PRCEED STRAIGHT INTO PROTEA GARDENS MALL TURN LEFT INTO LENASIA LINK TURN RIGHT NIVARNA DR PROCEED GERMSBOK STREET TURN RIGHT INTO STATION PLAZA STREET .ALTERNATIVELY FROM LENASIA LINK PROCEED INTO ROSE AVE TURN RIGHT INTO STATION PLAZA STREET TO THE TAXI RANK.RETURN BACK
- 7.1.1.5 BARAGWANATH HOSPITAL MAIN TAXI RANK (Origin), Chiawelo (Doornkop / Soweto) (Destination) -GPCOJ(STS)7430(1001S312058700121994)FROM BARA TURN RIGHT INTO OLD POTCH RD PROCEED STRAIGHT TO CHIAWELO TURN RIGHT INTO TSIANDA STREET TSITHUTHUNI STREET INTO KUNENE TO TURN RIGHT INTO NDABA DR TURN INTO MDLALOSE DR TURN LEFT INTO RADEBE DR PROCEED STRAIGHT INTO LETSATSI STREET PROCEED STRAIGHT TO NALEDI EXT 2.
- 7.1.1.5 BARAGWANATH HOSPITAL MAIN TAXI RANK (Origin), CARLETONVILLE MAIN TAXI RANK (Destination) -GPCOJ(STS)7414(1001S310000M10119528)FROM BARAGWANATH HOSPITAL TAXI RANK, LOAD, TURN RIGHT INTO POTCH AND PROCEED STRAIGHT INTO LENASIA LINK TURN LEFT INTO N12 WEST PROCEED STRAIGHT TOWARDS CARLTONVILLE DIRECTION TURN RIGHT INTO CARLTONVILLE RD PROCEED STRAIGHT INTO CARTONVILLE TAXI RANK. DROP OFF AND LOAD

RETURN USING SAME ROUTE

- 7.1.1.5 JOHANNESBURG VON BRANDIS TEMPORARY ALLOCATED TAXI RANK (Origin), Merafe Station (Next to Mapetla Bottle Store) (Destination) - GPCOJ(STS)7406(1001LH10004D00119519)TURN RIGHT INTO ANDERSON STREET.TURN LEFT INTO ELLOF STREET PROCEED TO ELOFF EXT TURN RIGHT INTO STOTT STREET TURN RIGHT INTO M1 WEST ON RAMP TO M2 SOUTH TO N12 HIGHWAY OFF RAMP INTO OLD POTCH RD TURN RIGHT AND PROCEED TO MERAFI STATION TAXI RANK.
- 7.1.1.5 Naledi Ext 2 (Naledi Ext 2) (Origin), LENASIA TAXI RANK (Destination) -GPCOJ(STS)7413(10003V10021P00119527)FROM NALEDI EXTENSION 2 TAXI RANK, PROCEED INTO LETSATSI STREET, PROCEED INTO RADEBE DRIVE, TURN RIGHT INTO MDLALOSE TURN LEFT INTO NDABA DR INTO ALKHINE STREET .TURN RIGHT INTO OLD POTCH RD TURN LEFT INTO LENASIA LINK TURN RIGHT INTO NIVARNA STREET TURN LEFT INTO ROSE AVE TURN RIGHT STATION PLAZA STREET INTO THE TAXI RANK .ALTERNATIVELY ROUTE FROM NIVARNA DR TO FLAMINGO STREET TURN RIGHT INTO ROSE AVE TURN RIGHT INTO STATION PLAZA STREET INTO THE TAXI RANK. DROP OFF AND LOAD
- 7.1.1.5 Zola Office (Bendile) (Origin), LENASIA TAXI RANK (Destination) GPCOJ(STS)7412(10004P10021P00119526)FROM ZOLA OFFICE TAXI RANK, LOAD, TURN RIGHT INTO JABAVU RD JOIN MAPHANGO STREET TURN LEFT INTO BOLANI RD TURN RIGHT INTO KOMA RD .TURN RIGHT INTO KHAMA STREET TURN LEFT INTO MABALANE STREET TURN RIGHT INTO KOMATI STREET TURN RIGHT INTO OLD POTCH RD PROCEED TO LENASIA LINK CROSS N12 HIGH WAY TURN RIGHT INTO NIVARNA RD TURN LEFT INTO ROSE AVE TURN RIGHT INTO STATION PLAZA INTO THE TAXI RANK. DROP OFF AND LOAD
- 7.1.1.5 KLIPTOWN TAXI RANK (Origin), LENASIA TAXI RANK (Destination) -GPCOJ(STS)7411(10020S10021P00119525)FROM KLIPTOWN TAXI RANK TURN RIGHT INTO KLIPVALLEY RD TURN LEFT AND CROSS RAILWAY BRIDGE CROSS KLIPRIVER TURN LEFT INTO MNTAMBO STREET .PROCEED TO MHLABA TURN LEFT INTO MBOLEKWA TURN LEFT INTO NEMATSWERAME INTO TSHARITSE STREET, TURN LEFT MAVISAUKELA STREET INTO VIKE STREET TURN RIGHT MHLABA TURN LEFT INTO WISANI STREET PROCEED TO KALINDE STREET AND TURN LEFT INTO OLD POTCH RD PROCEED AND TURN LEFT INTO LENASIA LINK TURN RIGHT INTO NIVARNA DR TURN LEFT INTO GEMSBOK STREET TURN RIGHT STATION PLAZA INTO THE TAXI RANK. ALTERNATIVELY FROM NIVARNA INTERSESSION INTO FLAMINGO RD TURN RIGHT INTO ROSE AVE CROSS GEMSBOK TURN RIGHT INTO STATION PLAZA STREET INTO LENASIA TAXI RANK. DROP OFF AND LOAD
- 7.1.1.5 KLIPTOWN TAXI RANK (Origin), Zola Office (Bendile) (Destination) -GPCOJ(STS)7410(10020S10004P00119523)FROM KLIPTOWN TAXI RANK TURN RIGHT INTO KLIPVALLEY RD TURN LEFT AND CROSS RAILWAY LINE THEN CROSS KLIPRIVER INTO MTAMBO STREET TURN RIGHT NGOASE STREET TURN RIGHT INTO MBOLEKWA STREET TO POTCH RD TURN RIGHT INTO MABALANE STREET PROCEED UP TO MERAFE STATION. PROCEED INTO KHAMA STREET TURN LEFT INTO KOMA STREET PROCEED AND TURN LEFT INTO BOLANI RD TURN RIGHT INTO NTSUNYAMA STREET INTO JABAVU RD UP TO MAHOLWANE RD AT ZOLA OFFICE TAXI RANK. DROP OFF AND LOAD.
- 7.1.1.5 KLIPTOWN TAXI RANK (Origin), Merafe Station (Next to Mapetla Bottle Store) (Destination) -GPCOJ(STS)7409(10020S10004D00119522)FROM KLIPTOWN TAXI RANK TURN RIGHT INTO KLIPVALLEY RD TURN LEFT AND CROSS RAILWAY LINE THEN CROSS KLIPRIVER INTO MTAMBO STREET TURN RIGHT NGOASE STREET TURN RIGHT INTO MBOLEKWA STREET TO POTCH RD TURN RIGHT INTO MABALANE STREET PROCEED UP TO MERAFE STATION. DROP OFF AND LOAD.

1) AOGPGP0114744 2) TSC MADONSELA 7603225749088 3	3) 10635 A PHAKATHI STREET, ORLANDO WEST, SOWETO, 1804 PHEFENI WESCOL TAXI ASSOCIATION
4) LGPGP0166338 Transfer of OL6)	5) 1 x 13 (Seating) Gazette Number: GPG110 (09 Apr 2014)

- 7.1.) Proposed List of Routes
- 7.1.1.) Minibus taxi-type service
- 7.1.1.1. PHEFENI TAXI RANK (Origin), RAND PARK (Destination) GPCOJ(PWTA)6503(1001VK1001VO00056105)Start BICKLEY STREET (c/o BICKLEY St and TSHIDZOMBA St), Turn Right NDLOVU STREET, Turn Right ODENDAAL STREET, Turn Right HEKROODT CIRCLE, Turn Right ODENDAAL STREET, Turn Right VINCENT STREET, Continue MODISE STREET, Continue SOWETO HIGHWAY, Turn Left MAIN ROAD, Continue NEW CANADA ROAD, Continue COMMANDO ROAD, Continue FUEL ROAD, Continue HARMONY STREET, Turn Left MAIN ROAD, Continue EIGHTH STREET, Turn Right LONG ROAD, Continue FIFTH STREET, Continue MILNER AVENUE, Turn Left BEYERS NAUDE DRIVE, End (c/o BEYERS NAUDE Dr and WILSON St)
- 7.1.1.2. CORONATION (Origin), ROBERTSVILLE TAXI RANK (LEA GLEN) (Destination) -GPCOJ(PWTA)6511(1001VV1001VQ00056131)Start PERTH ROAD (c/o PERTH Rd and UNKOWN Rd), Continue HARMONY STREET, Continue FUEL ROAD, Continue COMMANDO ROAD, Turn Right MAIN REEF ROAD, Turn Left

SHAFT STREET, Backtrack SHAFT STREET, Turn Left MAIN REEF ROAD, Turn Left GRANVILLE AVENUE, End (c/o GRANVILLE Av and YARON Av)

RETURN ROUTE

Start GRANVILLE AVENUE (c/o GRANVILLE Av and YARON Av), Turn Right MAIN REEF ROAD, Turn Right SHAFT STREET, Backtrack SHAFT STREET, Turn Right MAIN REEF ROAD, Turn Left COMMANDO ROAD, Continue FUEL ROAD, Continue HARMONY STREET, Continue PERTH ROAD, End (c/o PERTH Rd and UNKOWN Rd), Direction Street, Start BICKLEY STREET (c/o BICKLEY St and TSHIDZOMBA St), Turn Left TWALA STREET

7.1.1.3. PHEFENI TAXI RANK (Origin), MZIMHLOPHE STATION (Destination) -

GPCOJ(PWTA)6509(1001VK1001VU00056130)Start BICKLEY STREET (c/o BICKLEY St and TSHIDZOMBA St), Turn Right NDLOVU STREET, Turn Right ODENDAAL STREET, Turn Left HEKROODT CIRCLE, Turn Left ODENDAAL STREET, Turn Right VINCENT STREET, Continue MODISE STREET, Turn Right CARR STREET, Turn Left MOHALE STREET, End (c/o MOHALE St and POOE St)

RETURN ROUTE

Start MOHALE STREET (c/o MOHALE St and POOE St), Turn Right CARR STREET, Turn Left MABASOTHO STREET, Continue MPINGA STREET, Turn Left HENNESSY STREET, Continue RAMUSHU STREET, Continue MARITSELA STREET, Turn Right BICKLEY STREET, End (c/o BICKLEY St and TSHIDZOMBA St)

7.1.1.4. PHEFENI TAXI RANK (Origin), Orlando Stadium (Orlando Stadium) (Destination) -

GPCOJ(PWTA)6508(1001VK10008A00056129)Start BICKLEY STREET (c/o BICKLEY St and TSHIDZOMBA St), Turn Right NDLOVU STREET, Turn Right ODENDAAL STREET, Turn Left HEKROODT CIRCLE, Turn Left ODENDAAL STREET, Turn Right VINCENT STREET, Continue MODISE STREET, Turn Right HENNESSY STREET, Turn Left OLIVER STREET, Turn Left MOPHIRING STREET, Turn Right MOLELEKI STREET, Turn Left MARTHA LOUW STREET, Turn Left MOOKI STREET, End (c/o MOOKI St and SOWETO HIGHWAY)

RETURN ROUTE

Start MOOKI STREET (c/o MOOKI St and SOWETO HIGHWAY), Turn Right MARTHA LOUW STREET, Turn Right MOLELEKI STREET, Turn Left MOPHIRING STREET, Turn Right OLIVER STREET, Turn Right HENNESSY STREET, Turn Left MODISE STREET, Continue VINCENT STREET, Turn Left ODENDAAL STREET, Turn Left HEKROODT CIRCLE, Turn Left ODENDAAL STREET, Turn Left NDLOVU STREET, Turn Left BICKLEY STREET, End (c/o BICKLEY St and TSHIDZOMBA St)

7.1.1.5. PHEFENI TAXI RANK (Origin), AUCKLAND PARK (Destination) - GPCOJ(PWTA)6507(1001VK1001VS00056128)Start BICKLEY STREET (c/o BICKLEY St and TSHIDZOMBA St), Turn Right NDLOVU STREET, Turn Right ODENDAAL STREET, Turn Left HEKROODT CIRCLE, Turn Left ODENDAAL STREET, Turn Right VINCENT STREET, Continue MODISE STREET, Continue SOWETO HIGHWAY, Turn Left MAIN ROAD, Continue NEW CANADA ROAD, Continue COMMANDO ROAD, Continue FUEL ROAD, Continue HARMONY STREET, Continue PERTH ROAD, Continue KINGS WAY, Continue STANLEY AVENUE, Continue STANLEY ROAD, Turn Left BARRY HERTZOG AVENUE, End BARRY HERTZOG AVENUE

RETURN ROUTE

Start BARRY HERTZOG AVENUE, Turn Right STANLEY ROAD, Continue STANLEY AVENUE, Continue STANLEY STREET, Turn Right ANNET ROAD, Continue KINGS WAY, Continue PERTH ROAD, Continue HARMONY STREET, Continue FUEL ROAD, Continue COMMANDO ROAD, Continue NEW CANADA ROAD, Continue MAIN ROAD, Turn Right SOWETO HIGHWAY, Continue MODISE STREET, Continue VINCENT STREET, Turn Left ODENDAAL STREET, Turn Left HEKROODT CIRCLE, Turn Left ODENDAAL STREET, Turn Left NDLOVU STREET, Turn Left BICKLEY STREET, End (c/o BICKLEY St and TSHIDZOMBA St)

7.1.1.6. PHEFENI TAXI RANK (Origin), CROESUS TAXI RANK (Destination) -GPCOJ(PWTA)6506(1001VK1001VR00056127)Start BICKLEY STREET (c/o BICKLEY St and TSHIDZOMBA St), Turn Right NDLOVU STREET, Turn Right ODENDAAL STREET, Turn Left HEKROODT CIRCLE, Turn Left ODENDAAL STREET, Turn Right VINCENT STREET, Continue MODISE STREET, Continue SOWETO HIGHWAY, Turn Left MAIN ROAD, Continue NEW CANADA ROAD, Continue COMMANDO ROAD, Turn Right MARAISBURG ROAD, End (c/o MARAISBURG Rd and KELVIN St)

7.1.1.7. PHEFENI TAXI RANK (Origin), ROBERTSVILLE TAXI RANK (LEA GLEN) (Destination) -GPCOJ(PWTA)6505(1001VK1001VQ00056126)Start BICKLEY STREET (c/o BICKLEY St and TSHIDZOMBA St), Turn Right NDLOVU STREET, Turn Right ODENDAAL STREET, Turn Left HEKROODT CIRCLE, Turn Left ODENDAAL STREET, Turn Right VINCENT STREET, Continue MODISE STREET, Continue SOWETO HIGHWAY, Turn Left MAIN ROAD, Continue NEW CANADA ROAD, Turn Left MAIN REEF ROAD, Turn Left SHAFT STREET, Backtrack SHAFT STREET, Turn Left MAIN REEF ROAD, Turn Left GRANVILLE AVENUE, End (c/o GRANVILLE Av and YARON Av)

7.1.1.8. PHEFENI TAXI RANK (Origin), JORISSEN TAXI RANK (Destination) -

GPC0J(PWTA)6504.A1(1001/VK1001VP00056125)Start BICKLEY STREET (c/o BICKLEY St and TSHIDZOMBA St), Turn Right NDLOVU STREET, Turn Right ODENDAAL STREET, Turn Left HEKROODT CIRCLE, Turn Left ODENDAAL STREET, Turn Right VINCENT STREET, Continue MODISE STREET, Turn Right HENNESSY STREET, Turn Left OLIVER STREET, Turn Left MOPHIRING STREET, Turn Right MOLELEKI STREET, Turn Left MARTHA LOUW STREET, Turn Left MOOKI STREET, Continue MAIN ROAD, Continue NEW CANADA ROAD, Continue COMMANDO ROAD, Continue FUEL ROAD, Continue HARMONY STREET, Turn Right PORTLAND AVENUE, Turn Left COLLINS STREET, Continue FULHAM ROAD, Continue CAROLINE STREET, Continue EIGHTH STREET, Continue ENOCH SONTONGA AVENUE, Continue JORISSEN STREET, End (c/o JORISSEN St and DE BEER St) RETURN ROUTE

Start DE BEER STREET (c/o DE BEER St and JORRISON St), Turn Right DE KORTE STREET, Continue ENOCH SONTONGA AVENUE, Continue EIGHTH STREET, Continue CAROLINE STREET, Turn Left SYMONS ROAD, Turn Right COLLINS STREET, Turn Right WIMBLEDON ROAD, Turn Left CAROLINE STREET, Continue FULHAM ROAD, Continue COLLINS STREET, Turn Right PORTLAND AVENUE, Turn Left HARMONY STREET, Continue FUEL ROAD, Continue COMMANDO ROAD, Continue NEW CANADA ROAD, Continue MAIN ROAD, Continue MOOKI STREET, Turn Right MARTHA LOUW STREET, Turn Right MOLELEKI STREET, Turn Left MOPHIRING STREET, Turn Right OLIVER STREET, Turn Right HENNESSY STREET, Turn Left MODISE STREET, Continue VINCENT STREET, Turn Left ODENDAAL STREET, Turn Left HEKROODT CIRCLE, Turn Left ODENDAAL STREET, Turn Left NDLOVU STREET, Turn Left BICKLEY STREET, End (c/o BICKLEY St and TSHIDZOMBA St)

7.1.1.9. PHEFENI TAXI RANK (Origin), JORISSEN TAXI RANK (Destination) -

GPCOJ(PWTA)6504(1001VK1001VP00056124)Start BICKLEY STREET (c/o BICKLEY St and TSHIDZOMBA St), Turn Right NDLOVU STREET, Turn Right ODENDAAL STREET, Turn Left HEKROODT CIRCLE, Turn Left ODENDAAL STREET, Turn Right VINCENT STREET, Continue MODISE STREET, Turn Right HENNESSY STREET, Turn Left OLIVER STREET, Turn Left MOPHIRING STREET, Turn Right MOLELEKI STREET, Turn Left MARTHA LOUW STREET, Turn Left MOOKI STREET, Continue MAIN ROAD, Continue NEW CANADA ROAD, Continue COMMANDO ROAD, Continue FUEL ROAD, Continue HARMONY STREET, Turn Right PORTLAND AVENUE, Turn Left COLLINS STREET, Continue FULHAM ROAD, Continue CAROLINE STREET, Continue EIGHTH STREET, Continue ENOCH SONTONGA AVENUE, Continue JORISSEN STREET, End (c/o JORISSEN St and DE BEER St)

RETURN ROUTE

Start DE BEER STREET (c/o DE BEER St and JORRISON St), Turn Right DE KORTE STREET, Continue ENOCH SONTONGA AVENUE, Continue EIGHTH STREET, Continue CAROLINE STREET, Turn Left SYMONS ROAD, Turn Right COLLINS STREET, Turn Right WIMBLEDON ROAD, Turn Left CAROLINE STREET, Continue FULHAM ROAD, Continue COLLINS STREET, Turn Right PORTLAND AVENUE, Turn Left HARMONY STREET, Continue FUEL ROAD, Continue COMMANDO ROAD, Continue NEW CANADA ROAD, Continue MAIN ROAD, Continue MOOKI STREET, Turn Right MARTHA LOUW STREET, Turn Right MOLELEKI STREET, Turn Left MOPHIRING STREET, Turn Right OLIVER STREET, Turn Right HENNESSY STREET, Turn Left MODISE STREET, Continue VINCENT STREET, Turn Left ODENDAAL STREET, Turn Left HEKROODT CIRCLE, Turn Left ODENDAAL STREET, Turn Left NDLOVU STREET, Turn Left BICKLEY STREET, End (c/o BICKLEY St and TSHIDZOMBA St)

- 7.1.1.1 PHEFENI TAXI RANK (Origin), RAND PARK (Destination) GPCOJ(PWTA)6503.A1(1001VK1001VO00056123)F Start BICKLEY STREET (c/o BICKLEY St and TSHIDZOMBA St), Turn Right NDLOVU STREET, Turn Right ODENDAAL STREET, Turn Left HEKROODT CIRCLE, Turn Left ODENDAAL STREET, Turn Right VINCENT STREET, Continue MODISE STREET, Turn Right HENNESSY STREET, Turn Left OLIVER STREET, Turn Left MOPHIRING STREET, Turn Right MOLELEKI STREET, Turn Left MARTHA LOUW STREET, Turn Left MOOKI STREET, Continue MAIN ROAD, Continue NEW CANADA ROAD, Continue COMMANDO ROAD, Continue FUEL ROAD, Continue HARMONY STREET, Turn Left MAIN ROAD, Continue EIGHTH STREET, Turn Right LONG ROAD, Continue FIFTH STREET, Continue MILNER AVENUE, Turn Left BEYERS NAUDE DRIVE, End (c/o BEYERS NAUDE Dr and WILSON St)
- 7.1.1.1 PHEFENI TAXI RANK (Origin), BOSMONT STATION TAXI RANK (Destination) -GPCOJ(PWTA)6501(1001VK1001VL00056094)Start BICKLEY STREET (c/o BICKLEY St and TSHIDZOMBA St), Turn Right NDLOVU STREET, Turn Right ODENDAAL STREET, Turn Left HEKROODT CIRCLE, Turn Left ODENDAAL STREET, Turn Right VINCENT STREET, Continue MODISE STREET, Continue SOWETO HIGHWAY, Turn Left MAIN ROAD, Continue NEW CANADA ROAD, Continue COMMANDO ROAD, Turn Left MARAISBURG ROAD, Turn Right DENNEBOOM AVENUE, Continue SEDERBERG AVENUE, Continue DENNEBOOM AVENUE, Turn Right MOEPEL STREET, End (c/o MOEPEL St and TAFELBERG Av)
- 7.1.1.1 PHEFENI TAXI RANK (Origin), BOSMONT STATION TAXI RANK (Destination) -GPCOJ(PWTA)6501.A1(1001VK1001VL00056097)Start BICKLEY STREET (c/o BICKLEY St and TSHIDZOMBA St), Turn Right NDLOVU STREET, Turn Right ODENDAAL STREET, Turn Left HEKROODT CIRCLE, Turn Left ODENDAAL STREET, Turn Right VINCENT STREET, Continue MODISE STREET, Turn Right HENNESSY STREET, Turn Left OLIVER STREET, Turn Left MOPHIRING STREET, Turn Right NKWANCA STREET, Turn Left ARMITAGE STREET, Turn Right NKWANCA STREET, Turn Left MARTHA LOUW STREET, Turn Left MOOKI STREET, Continue MAIN ROAD, Continue NEW CANADA ROAD, Continue COMMANDO ROAD, Continue FUEL ROAD, Turn Left HAMILTON

STREET, Turn Left CHARLES STREET, Turn Right BANFIELD ROAD, End (c/o BANFIELD Rd and FACTORY St)

RETURN ROUTE

Start BANFIELD ROAD (c/o BANFIELD Rd and FACTORY Rd), Turn Left CHARLES STREET, Turn Right HAMILTON STREET, Turn Right FUEL ROAD, Continue COMMANDO ROAD, Continue NEW CANADA ROAD, Continue MAIN ROAD, Continue MOOKI STREET, Turn Right MARTHA LOUW STREET, Turn Right NKWANCA STREET, Turn Left ARMITAGE STREET, Turn Right NKWANCA STREET, Turn Left MOPHIRING STREET, Turn Right OLIVER STREET, Turn Right HENNESSY STREET, Turn Left MODISE STREET, Continue VINCENT STREET, Turn Left ODENDAAL STREET, Turn Left HEKROODT CIRCLE, Turn Left ODENDAAL STREET, Turn Left NDLOVU STREET, Turn Left BICKLEY STREET, End BICKLEY STREET (c/o BICKLEY St and TSHIDZOMBA St)

7.1.1.1 PHEFENI TAXI RANK (Origin), NEWLANDS TAXI RANK (Destination) -

GPCOJ(PWTA)6502(1001VK1001VN00056102)Start BICKLEY STREET (c/o BICKLEY St and TSHIDZOMBA St), Turn Right NDLOVU STREET, Turn Right ODENDAAL STREET, Turn Left HEKROODT CIRCLE, Turn Left ODENDAAL STREET, Turn Right VINCENT STREET, Continue MODISE STREET, Continue SOWETO HIGHWAY, Turn Left MAIN ROAD, Continue NEW CANADA ROAD, Continue COMMANDO ROAD, Continue FUEL ROAD, Continue HARMONY STREET, Continue PERTH ROAD, End (c/o PERTH Rd and UNKNOWN St)

RETURN ROUTE

Start PERTH ROAD (c/o PERTH Rd and UNKNOWN St), Continue HARMONY STREET, Continue FUEL ROAD, Continue COMMANDO ROAD, Continue NEW CANADA ROAD, Continue MAIN ROAD, Turn Right SOWETO HIGHWAY, Continue MODISE STREET, Continue VINCENT STREET, Turn Left ODENDAAL STREET, Turn Left HEKROODT CIRCLE, Turn Left ODENDAAL STREET, Turn Left NDLOVU STREET, Turn Left BICKLEY STREET, End (c/o BICKLEY St and TSHIDZOMBA St)

7.1.1.1 PHEFENI TAXI RANK (Origin), NEWLANDS TAXI RANK (Destination) -

GPCOJ(PWTA)6502.A1(1001/VK1001VN00056103)Start BICKLEY STREET (c/o BICKLEY St and TSHIDZOMBA St), Turn Right NDLOVU STREET, Turn Right ODENDAAL STREET, Turn Left HEKROODT CIRCLE, Turn Left ODENDAAL STREET, Turn Right VINCENT STREET, Continue MODISE STREET, Turn Right HENNESSY STREET, Turn Left OLIVER STREET, Turn Left MOPHIRING STREET, Turn Right MOLELEKI STREET, Turn Left MARTHA LOUW STREET, Turn Left MOOKI STREET, Continue MAIN ROAD, Continue NEW CANADA ROAD, Continue COMMANDO ROAD, Continue FUEL ROAD, Continue HARMONY STREET, Turn Left MAIN ROAD, Turn Right MILLAR STREET, Turn Right EDWARD ROAD, Turn Left GOOD STREET, Backtrack GOOD STREET, Turn Right EDWARD ROAD, Turn Left MILLAR STREET, Turn Right MAIN ROAD, Turn Left ERIC STREET, Turn Left STEYTLER ROAD, Turn Left DOWLING AVENUE, End (c/o DOWLING Av and MACMILLAN St)

RETURN ROUTE

Start DOWLING AVENUE (c/o DOWLING Av and MACMILLAN St), Turn Right STEYTLER ROAD, Turn Right ERIC STREET, Turn Right MAIN ROAD, Turn Left MILLAR STREET, Turn Right EDWARD ROAD, Turn Left GOOD STREET, Backtrack GOOD STREET, Turn Right EDWARD ROAD, Turn Left MILLAR STREET, Turn Left MAIN ROAD, Turn Right HARMONY STREET, Continue FUEL ROAD, Continue COMMANDO ROAD, Continue NEW CANADA ROAD, Continue MAIN ROAD, Continue MOOKI STREET, Turn Right MARTHA LOUW STREET, Turn Right MOLELEKI STREET, Turn Left MOPHIRING STREET, Turn Right OLIVER STREET, Turn Right HENNESSY STREET, Turn Left MODISE STREET, Continue VINCENT STREET, Turn Left ODENDAAL STREET, Turn Left MCDISE STREET, Turn Left NDLOVU STREET, Turn Left BICKLEY STREET, End (c/o BICKLEY St and TSHIDZOMBA St)

- 1) AOGPGP0114286 2) MG MPANENG 8209045619086 0
- 4) LGPGP0121226 Transfer of OL

- 3) 154A ALIKEN ROAD, EDENGLEN, EDENVALE, 1609 LETHABONG TAXI ASSOCIATION
- 5) 1 x 15 (Seating)
 - Gazette Number: GPG110 (09 Apr 2014)

.

6)

- 7.1.) Proposed List of Routes
- 7.1.1.) Minibus taxi-type service
- 7.1.1.1. EDENVALE EASTLEIGH COMMUTERS TAXI RANK (Origin), TEMBISA ESIVANABAQCA BUS STOP TEMPORARY ALLOCATED TAXI RANK (Destination) - GPEMMLETA1502(10009Y1205LZ00051675)FROM EDENVALE EASTLEIGH COMMUTERS TAXI RANK LOAD, PROCEED AND JOIN EDENDALE ROAD PROCEED AND TURN LEFT INTO PALLISER STREET, PROCEED TURN RIGHT INTO TERRACE ROAD, PROCEED AND TURN LEFT INTO BETSHANA ROAD PROCEED AND JOIN LAURIE ROAD DROP AND LOAD, TURN RIGHT INTO R25, PROCEED AND TURN LEFT INTO ZUURFONTEIN ROAD, PROCEED STRAIGHT AND JOIN ANDREW MAPHETHU ROAD AND DROP OFF, TURN RIGHT AND PASS TEMBISA THITENG TAXI RANK DROP OFF, TURN RIGHT INTO BENJAMEN NTLHANE DRIVE DROP OFF, TURN LEFT INTO SEPHANIA MATHEBULA DRIVE DROP OFF, PROCEED STRIAGHT INTO ESIVANABAQCA BUS STOP TEMPORARY ALLOCATED TAXI RANK, DROP OFF AND LOAD RETURN BACK THE SAME ROUTE TO EDENVALE EASTLEIGH COMMUTERS TAXI RANK.
- 7.1.1.2. EDENVALE EDENMALL TAXI RANK (Origin), TEMBISA ESIVANABAQCA BUS STOP TEMPORARY ALLOCATED TAXI RANK (Destination) - GPEMMLETA1503(10009Y1205LZ00051677)FROM EDENVALE EDENMALL TAXI RANK LOAD, PROCEED AND JOIN VOORTREKKER AVENUE PROCEED AND TURN RIGHT INTO HEDRICK POTGIETER STREET, PROCEED AND JOIN ENDENDALE ROAD, PROCEED AND TURN LEFT INTO PALLISER ROAD, PROCEED AND TURN RIGHT INTO TERRECE ROAD PROCEED TURN LEFT INTO BETSHCHANA PROCEED AND JOIN LAURIE ROAD DROP AND LOAD, TURN RIGHT INTO R25, PROCEED AND TURN LEFT INTO ZUURFONTEIN ROAD, PROCEED STRAIGHT AND JOIN ANDREW MAPHETHU ROAD AND DROP OFF, TURN RIGHT AND PASS TEMBISA THITENG TAXI RANK DROP OFF, TURN RIGHT INTO BENJAMEN NTLHANE DRIVE DROP OFF, TURN LEFT INTO SEPHANIA MATHEBULA DRIVE DROP OFF, PROCEED STRIAGHT INTO ESIVANABAQCA BUS STOP TEMPORARY ALLOCATED TAXI RANK, DROP OFF AND LOAD RETURN BACK THE SAME ROUTE TO EDENDALE MALL TAXI RANK.
- 7.1.1.3. EDENVALE BETSCHANA TAXI RANK (Origin), TEMBISA ESIVANABAQCA BUS STOP TEMPORARY ALLOCATED TAXI RANK (Destination) - GPEMMLETA1504(10009Y1205LZ00051678)FROM EDENVALE BETSCHANA TAXI RANK LOAD, PROCEED AND JOIN BETSCHANA ROAD, PROCEED AND JOIN LAURIE ROAD, DROP AND LOAD, TURN RIGHT INTO R25, PROCEED AND TURN LEFT INTO ZUURFONTEIN ROAD, PROCEED STRAIGHT AND JOIN ANDREW MAPHETHU ROAD AND DROP OFF, TURN RIGHT AND PASS TEMBISA THITENG TAXI RANK DROP OFF, TURN RIGHT INTO BENJAMEN NTLHANE DRIVE DROP OFF, TURN LEFT INTO SEPHANIA MATHEBULA DRIVE DROP OFF, PROCEED STRIAGHT INTO ESIVANABAQCA BUS STOP TEMPORARY ALLOCATED TAXI RANK, DROP OFF AND LOAD RETURN BACK THE SAME ROUTE TO EDENVALE BETSCHANA TAXI RANK.
- 7.1.1.4. EDENVALE JABULA TAXI RANK (Origin), TEMBISA ESIVANABAQCA BUS STOP TEMPORARY ALLOCATED TAXI RANK (Destination) - GPEMMLETA1505(10009Y1205LZ00051680)FROM EDENVALE JABULA TAXI RANK LOAD, PROCEED AND JOIN VAN RIEBEECK AVENUE PROCEED AND TURN RIGHT INTO TERRECE ROAD PROCEED AND TURN LEFT INTO BETSCHANA ROAD PROCEED AND JOIN LAURIE ROAD, DROP AND LOAD, TURN RIGHT INTO R25, PROCEED AND TURN LEFT INTO ZUURFONTEIN ROAD, PROCEED STRAIGHT AND JOIN ANDREW MAPHETHU ROAD AND DROP OFF, TURN RIGHT AND PASS TEMBISA THITENG TAXI RANK DROP OFF, TURN RIGHT INTO BENJAMEN NTLHANE DRIVE DROP OFF, TURN LEFT INTO SEPHANIA MATHEBULA DRIVE DROP OFF, PROCEED STRIAGHT INTO ESIVANABAQCA BUS STOP TEMPORARY ALLOCATED TAXI RANK, DROP OFF AND LOAD RETURN BACK THE SAME ROUTE TO EDENVALE JABULA TAXI RANK.
- 7.1.1.5. EDENVALE EASTLEIGH COMMUTERS TAXI RANK (Origin), TEMBISA SWAZI INN TAXI RANK (Destination) -GPEMMLETA1506(10009Y1205LZ00051683)FROM EDENVALE EASTLEIGH COMMUTERS TAXI RANK LOAD, PROCEED AND JOIN EDENDALE ROAD PROCEED AND TURN LEFT INTO PALLISER STREET, PROCEED TURN RIGHT INTO TERRACE ROAD, PROCEED AND TURN LEFT INTO BETSHANA ROAD PROCEED AND JOIN LAURIE ROAD DROP AND LOAD, TURN RIGHT INTO R25, PROCEED AND TURN LEFT INTO ZUURFONTEIN ROAD, PROCEED STRAIGHT AND JOIN ANDREW MAPHETHU ROAD AND DROP OFF, TURN LEFT INTO JOHN NKADIMENG DROP OFF, TURN RIGHT INTO MAMASHIANOKE DRIVE DROP OFF, TURN LEFT INTO JOHN NYANGA DRIVE DROP OFF, PROCEED STRAIGHT INTO TEMBISA SWAZI INN TAXI RANK DROP OFF AND LOAD, RETURN BACK THE SAME ROUTE TO EDENVALE EASTLEIGH COMMUTERS TAXI RANK.
- 7.1.1.6. EDENVALE EDENMALL TAXI RANK (Origin), TEMBISA SWAZI INN TAXI RANK (Destination) -GPEMMLETA1507(10009Y1205LZ00051686)FROM EDENVAL EDENMALL TAXI RANK LOAD, PROCEED AND JOIN VOORTREKKER AVENUE PROCEED AND TURN RIGHT INTO HEDRICK POTGIETER STREET, PROCEED AND JOIN ENDENDALE ROAD, PROCEED AND TURN LEFT INTO PALLISER ROAD, PROCEED AND TURN RIGHT INTO TERRECE ROAD PROCEED TURN LEFT INTO BETSHCHANA PROCEED AND JOIN LAURIE ROAD DROP AND

LOAD, TURN RIGHT INTO R25, PROCEED AND TURN LEFT INTO ZUURFONTEIN ROAD, PROCEED STRAIGHT AND JOIN ANDREW MAPHETHU ROAD AND DROP OFF, TURN LEFT INTO JOHN NKADIMENG DROP OFF, TURN RIGHT INTO MAMASHIANOKE DRIVE DROP OFF, TURN LEFT INTO JOHN NYANGA DRIVE DROP OFF, PROCEED STRAIGHT INTO TEMBISA SWAZI INN TAXI RANK DROP OFF AND LOAD, RETURN BACK THE SAME ROUTE TO EDENVALE EDENMALL TAXI RANK.

- 7.1.1.7. EDENVALE BETSCHANA TAXI RANK (Origin), TEMBISA SWAZI INN TAXI RANK (Destination) -GPEMMLETA1508(10009Y1205LZ00051689)FROM EDENVALE BETSHCHANA TAXI RANK LOAD, PROCEED AND JOIN BETSCHANA ROAD, PROCEED AND JOIN LAURIE ROAD, DROP AND LOAD, TURN RIGHT INTO R25, PROCEED AND TURN LEFT INTO ZUURFONTEIN ROAD, PROCEED STRAIGHT AND JOIN ANDREW MAPHETHU ROAD AND DROP OFF, TURN LEFT INTO JOHN NKADIMENG DROP OFF, TURN RIGHT INTO MAMASHIANOKE DRIVE DROP OFF, TURN LEFT INTO JOHN NYANGA DRIVE DROP OFF, PROCEED STRAIGHT INTO TEMBISA SWAZI INN TAXI RANK DROP OFF AND LOAD, RETURN BACK THE SAME ROUTE TO EDENVALE BETSCHANA TAXI RANK.
- 7.1.1.8. EDENVALE JABULA TAXI RANK (Origin), TEMBISA SWAZI INN TAXI RANK (Destination) -GPEMMLETA1509(10009Y1205LZ00051694)FROM EDENVALE JABULA TAXI RANK LOAD, PROCEED AND JOIN VAN RIEBEECK AVENUE PROCEED AND TURN RIGHT INTO TERRECE ROAD PROCEED AND TURN LEFT INTO BETSCHANA ROAD PROCEED AND JOIN LAURIE ROAD, DROP AND LOAD, TURN RIGHT INTO R25, PROCEED AND TURN LEFT INTO ZUURFONTEIN ROAD, PROCEED STRAIGHT AND JOIN ANDREW MAPHETHU ROAD AND DROP OFF, TURN LEFT INTO JOHN NKADIMENG DROP OFF, TURN RIGHT INTO MAMASHIANOKE DRIVE DROP OFF, TURN LEFT INTO JOHN NYANGA DRIVE DROP OFF, PROCEED STRAIGHT INTO TEMBISA SWAZI INN TAXI RANK DROP OFF AND LOAD, RETURN BACK THE SAME ROUTE TO EDENVALE JABULA TAXI RANK.
- 7.1.1.9. EDENVALE EDENMALL TAXI RANK (Origin), TEMBISA THITENG TAXI RANK (Destination) -GPEMMLETA1510(10009Y1205LZ00051697)FROM EDENVALE EASTLEIGH COMMUTERS TAXI RANK LOAD, PROCEED AND JOIN EDENDALE ROAD PROCEED AND TURN LEFT INTO PALLISER STREET, PROCEED TURN RIGHT INTO TERRACE ROAD, PROCEED AND TURN LEFT INTO BETSHANA ROAD PROCEED AND JOIN LAURIE ROAD DROP AND LOAD, TURN RIGHT INTO R25, PROCEED AND TURN LEFT INTO ZUURFONTEIN ROAD, PROCEED STRAIGHT AND JOIN ANDREW MAPHETHU ROAD AND DROP OFF, TURN RIGHT INTO TEMBISA THITENG TAXI RANK, DROP OFF AND LOAD RETURN BACK THE SAME ROUTE TO EDENVALE EASTLEIGH COMMUTERS TAXI RANK.
- 7.1.1.1 EDENVALE EDENMALL TAXI RANK (Origin), TEMBISA THITENG TAXI RANK (Destination) -GPEMMLETA1511(10009Y1205LZ00051699)FROM EDENMALL TAXI RANK LOAD, PROCEED AND JOIN VOORTREKKER AVENUE PROCEED AND TURN RIGHT INTO HEDRICK POTGIETER STREET, PROCEED AND JOIN ENDENDALE ROAD, PROCEED AND TURN LEFT INTO PALLISER ROAD, PROCEED AND TURN RIGHT INTO TERRECE ROAD PROCEED TURN LEFT INTO BETSHCHANA PROCEED AND JOIN LAURIE ROAD DROP AND LOAD TURN RIGHT INTO R25, PROCEED AND TURN LEFT INTO ZUURFONTEIN ROAD, PROCEED STRAIGHT AND JOIN ANDREW MAPHETHU ROAD AND DROP OFF, TURN RIGHT INTO TEMBISA THITENG TAXI RANK, DROP OFF AND LOAD RETURN BACK THE SAME ROUTE TO EDENVALE EDENMALL TAXI RANK.
- 7.1.1.1 EDENVALE BETSCHANA TAXI RANK (Origin), TEMBISA THITENG TAXI RANK (Destination) -GPEMMLETA1512(10009Y1205LZ00051701)FROM EDENVALE BETSCHANA TAXI RANK LOAD, PROCEED AND JOIN BETSCHANA ROAD, PROCEED AND JOIN LAURIE ROAD, DROP AND LOAD, TURN RIGHT INTO R25, PROCEED AND TURN LEFT INTO ZUURFONTEIN ROAD, PROCEED STRAIGHT AND JOIN ANDREW MAPHETHU ROAD AND DROP OFF, TURN RIGHT INTO TEMBISA THITENG TAXI RANK, DROP OFF AND LOAD RETURN BACK THE SAME ROUTE TO EDENVALE BETSCHANA TAXI RANK.
- 7.1.1.1 EDENVALE JABULA TAXI RANK (Origin), TEMBISA THITENG TAXI RANK (Destination) -GPEMMLETA1513(10009Y1205LZ00051703)FROM EDENVALE JABULA TAXI RANK LOAD, PROCEED AND JOIN VAN RIEBEECK AVENUE PROCEED AND TURN RIGHT INTO TERRECE ROAD PROCEED AND TURN LEFT INTO BETSCHANA ROAD PROCEED AND JOIN LAURIE ROAD, DROP AND LOAD, TURN RIGHT INTO R25, PROCEED AND TURN LEFT INTO ZUURFONTEIN ROAD, PROCEED STRAIGHT AND JOIN ANDREW MAPHETHU ROAD AND DROP OFF, TURN RIGHT INTO TEMBISA THITENG TAXI RANK, DROP OFF AND LOAD RETURN BACK THE SAME ROUTE TO EDENVALE JABULA TAXI RANK.
- 7.1.1.1 (LETHABONG) EDENVALE EASTLEIGH COMMUTERS TAXI RANK (Origin), GERMISTON MAIN TAXI RANK (Destination) - GPEMMLETA1514(10009Y1000HU00051705)FROM (LETHABONG) EDENVALE EASTLEIGH COMMUTERS TAXI RANK LOAD, TURN LEFT INTO MAIN ROAD, PROCEED AND JOIN HORWOOD ROAD TURN LEFT INTO VAN RIEBEECK AVENUE, PROCEED AND JOIN SHAMROCK ROAD DROP OFF AND LOAD, PROCEED AND TURN RIGHT INTO JOHAN ROAD DROP OFF, PROCEED AND JOIN VICTORIA ROAD DROP OFF, TURN LEFT INTO KNOX STREET DROP OFF, TURN RIGHT INTO RAILWAY STREET ALONG THE ROUTE DROP OFF AND LOAD, AND TURN RIGHT INTO GERMISTON TAXI RANK DROP OFF AND LOAD, RETURN BACK THE SAME

ROUTE TO (LETHABONG) EASTLEIGH COMMUTERS TAXI RANK.

- 7.1.1.1 EDENVALE EDENMALL TAXI RANK (Origin), GERMISTON MAIN TAXI RANK (Destination) -GPEMMLETA1515(10009Y1000HU00051707)FROM EDENMALL TAXI RANK LOAD, PROCEED STRAIGHT INTO, VAN RIEBEECK AVENUE, PROCEED AND JOIN SHAMROCK ROAD, DROP OFF LOAD PROCEED AND TURN RIGHT INTO JOHAN ROAD DROP OFF LOAD, PROCEED AND JOIN VICTORIA ROAD DROP OFF, TURN LEFT INTO KNOX STREET DROP OFF, TURN RIGHT INTO RAILWAY STREET DROP OFF AND LOAD, AND TURN RIGHT INTO GERMISTON TAXI RANK DROP OFF AND LOAD, RETURN BACK THE SAME ROUTE TO EDENMALL TAXI RANK.
- 7.1.1.1 EDENVALE EASTLEIGH COMMUTERS TAXI RANK (Origin), PHOMOLONG TAXI RANK (Destination) -GPEMMLETA1520(10009Y1000J600051709)FROM EDENVALE EASTLEIGH COMMUTERS TAXI RANK LOAD, PROCEED AND JOIN EDENDALE ROAD PROCEED AND TURN LEFT INTO PALLISER STREET, PROCEED TURN RIGHT INTO TERRACE ROAD, PROCEED AND TURN LEFT INTO BETSHANA ROAD PROCEED AND JOIN LAURIE ROAD DROP OFF AND LOAD, TURN RIGHT INTO R25, PROCEED AND TURN LEFT INTO ZUURFONTEIN ROAD, PROCEED STRAIGHT, TURN LEFT INTO ALLENDALE ROAD DROP OFF, TURN RIGHT INTO MADUNA STREET DROP OFF PROCEED AND TURN RIGHT INTO PHOMOLONG TAXI RANK DROP OFF AND LOAD.

IN RETURN: FROM PHOLOMOLONG TAXI RANK TURN RIGHT INTO SONGO ROAD, TURN RIGHT INTO ZUURFONTEIN ROAD, TURN LEFT INTO R25 PROCEED AND TURN LEFT INTO LEONDALE ROAD DROP OFF PROCEED AND JOIN BESTCHANA ROAD DROP OFF, TURN RIGHT INTO TERRACE ROAD DROP OFF, TURN LEFT INTO PALLISER ROAD DROP OFF, TURN RIGHT INTO EDENDALE ROAD DROP OFF PROCEED AND JOIN HENDRICK POTGIETER STREET DROP OFF, TURN LEFT INTO VOORTREKKER AVENUE ALONG THE ROUTE DROP OFF AND TURN RIGHT INTO EDENVALE EASTLEIGH COMMUTERS TAXI RANK.

- 7.1.1.1 EDENVALE EDENMALL TAXI RANK (Origin), PHOMOLONG TAXI RANK (Destination) -GPEMMLETA1521(10009Y1000J600051710)FROM EDENVALE EDENMALL TAXI RANK LOAD, PROCEED AND JOIN EDENDALE ROAD PROCEED AND TURN LEFT INTO PALLISER STREET, PROCEED TURN RIGHT INTO TERRACE ROAD, PROCEED AND TURN LEFT INTO BETSHANA ROAD PROCEED AND JOIN LAURIE ROAD DROP AND LOAD, TURN RIGHT INTO R25, PROCEED AND TURN LEFT INTO ZUURFONTEIN ROAD, PROCEED STRAIGHT, TURN LEFT INTO ALLENDALE ROAD DROP OFF, TURN RIGHT INTO MADUNA STREET DROP OFF PROCEED AND TURN RIGHT INTO PHOMOLONG TAXI RANK DROP OFF AND LOAD. IN RETURN: FROM PHOLOMOLONG TAXI RANK TURN RIGHT INTO SONGO ROAD, TURN RIGHT INTO ZUURFONTEIN ROAD, TURN LEFT INTO R25 PROCEED AND TURN LEFT INTO LEONDALE ROAD DROP OFF PROCEED AND JOIN BESTCHANA ROAD DROP OFF, TURN RIGHT INTO TERRACE ROAD DROP OFF, TURN LEFT INTO PALLISER ROAD DROP OFF, TURN RIGHT INTO EDENDALE ROAD DROP OFF, TURN LEFT INTO PALLISER ROAD DROP OFF, TURN RIGHT INTO EDENDALE ROAD DROP OFF PROCEED AND JOIN HENDRICK POTGIETER STREET DROP OFF, TURN LEFT INTO VOORTREKKER AVENUE ALONG THE ROUTE DROP OFF AND TURN RIGHT INTO EDENVALE EDENDALE MALL TAXI RANK.
- 7.1.1.1 EDENVALE BETSCHANA TAXI RANK (Origin), PHOMOLONG TAXI RANK (Destination) -GPEMMLETA1522(10009Y1000J600051711)FROM BETSCHANA TAXI RANK LOAD, PROCEED AND JOIN VOORTREKKER AVENUE PROCEED AND TURN RIGHT INTO HEDRICK POTGIETER STREET, PROCEED AND JOIN ENDENDALE ROAD, PROCEED AND TURN LEFT INTO PALLISER ROAD, PROCEED AND TURN RIGHT INTO TERRECE ROAD PROCEED TURN LEFT INTO BETSHCHANA PROCEED AND JOIN LAURIE ROAD DROP AND LOAD, TURN RIGHT INTO R25, PROCEED AND TURN LEFT INTO ZUURFONTEIN ROAD, PROCEED STRAIGHT, TURN LEFT INTO ALLENDALE ROAD DROP OFF, TURN RIGHT INTO MADUNA STREET DROP OFF PROCEED AND TURN RIGHT INTO PHOMOLONG TAXI RANK DROP OFF AND LOAD.
 IN RETURN: FROM PHOLOMOLONG TAXI RANK TURN RIGHT INTO SONGO ROAD, TURN RIGHT INTO ZUURFONTEIN ROAD, TURN LEFT INTO R25 PROCEED AND TURN LEFT INTO LEONDALE ROAD DROP OFF PROCEED AND JOIN BESTCHANA ROAD DROP OFF, TURN RIGHT INTO TERRACE ROAD DROP OFF, TURN LEFT INTO PALLISER ROAD DROP OFF, TURN RIGHT INTO TERRACE ROAD DROP OFF, TURN LEFT INTO PALLISER ROAD DROP OFF, TURN RIGHT INTO TERRACE ROAD DROP OFF, TURN LEFT INTO PALLISER ROAD DROP OFF, TURN RIGHT INTO EDENDALE ROAD DROP OFF PROCEED AND JOIN HENDRICK POTGIETER STREET DROP OFF, TURN LEFT INTO VOORTREKKER AVENUE ALONG THE ROUTE DROP OFF AND TURN RIGHT INTO EDENVALE BETSCHANA TAXI RANK.

7.1.1.1 EDENVALE JABULA TAXI RANK (Origin), PHOMOLONG TAXI RANK (Destination) -GPEMMLETA1523(10009Y1000J600051712)FROM EDENVALE JABULA TAXI RANK LOAD, PROCEED AND JOIN VAN RIEBEECK AVENUE PROCEED AND TURN RIGHT INTO TERRECE ROAD PROCEED AND TURN LEFT INTO BETSCHANA ROAD PROCEED AND JOIN LAURIE ROAD, DROP AND LOAD, TURN RIGHT INTO R25, PROCEED AND TURN LEFT INTO ZUURFONTEIN ROAD, PROCEED STRAIGHT, TURN LEFT INTO ALLENDALE ROAD DROP OFF, TURN RIGHT INTO MADUNA STREET DROP OFF PROCEED AND TURN RIGHT INTO PHOMOLONG TAXI RANK DROP OFF AND LOAD. IN RETURN: FROM PHOMOLONG TAXI RANK TURN RIGHT INTO SONGO ROAD, TURN RIGHT INTO ZUURFONTEIN ROAD, TURN LEFT INTO R25 PROCEED AND TURN LEFT INTO LEONDALE ROAD DROP OFF PROCEED AND JOIN BESTCHANA ROAD DROP OFF, TURN RIGHT INTO TERRACE ROAD DROP OFF, TURN LEFT INTO PALLISER ROAD DROP OFF, TURN RIGHT INTO EDENDALE ROAD DROP OFF PROCEED AND JOIN

HENDRICK POTGIETER STREET DROP OFF, TURN LEFT INTO VOORTREKKER AVENUE ALONG THE ROUTE

DROP OFF AND TURN RIGHT INTO EDENVALE JABULA TAXI RANK.

- 7.1.1.1 TEMBISA THITENG TAXI RANK (Origin), GERMISTON MAIN TAXI RANK (Destination) -GPEMMLETA1524(1205LZ1000HW00051713)FROM TEMBISA THITENG TAXI RANK LOAD, PROCEED STRAIGHT AND JOIN ANDREW MAPHETHU DRIVE, PROCEED STRAIGHT AND JOIN ZUURFONTEIN ROAD ALONG THE ROUTE DROP OFF AND LOAD, PROCEED STRAIGHT AND JOIN ISANDO ROAD, TURN RIGHT INTO BRABAZON ROAD AND TURN LEFT INTO SHELTON ROAD AND TURN RIGHT INTO HERMAN ROAD ALONG THE ROUTE DROP OFF AND LOAD, PROCEED AND TURN LEFT INTO VAN RIEBEECK AVENUE PROCEED AND JOIN SHAMROCK STREET DROP OFF AND LOAD, TURN RIGHT INTO JOHAN RISSIK STREET DROP OFF, TURN LEFT INTO VICTORIA STREET DROP OFF, TURN LEFT INTO KNOX STREET DROP OFF, TURN RIGHT INTO RAILWAY STREET DROP OFF, TURN LEFT INTO GERMISTON TAXI RANK DROP OFF AND LOAD. RETURN BACK THE SAME ROUTE TO TEMBISA THITENG TAXI RANK.
- 7.1.1.2 TEMBISA THITENG TAXI RANK (Origin), MEADOWDALE HYPERAMA SHOPPING CENTRE TAXI RANK (Destination) - GPEMMLETA1525(1205LZ1000HW00051714)FROM TEMBISA THITENG TAXI RANK LOAD, TURN LEFT INTO ANDREW MAPHETHU STREET, PROCEED AND JOIN ZUURFONTEIN ROAD DROP OFF AND LOAD, PROCEED AND JOIN ISANDO ROAD TURN RIGHT INTO ELECTRON ROAD, PROCEED INTO HERMAN STREET DROP OFF PROCEED STRAIGHT INTO MEADOWDALE HYPERAMA SHOPPING CENTRE TAXI RANK DROP OFF AND LOAD RETURN BACK THE SAME ROUTE TO TEMBISA THITENG TAXI RANK.
- 7.1.1.2 TEMBISA THITENG TAXI RANK (Origin), MODDERFONTEIN TAXI RANK (Destination) -GPEMMLETA1526(1000J61203EF00051715)FROM TEMBISA THITENG TAXI RANK LOAD, TURN LEFT INTO ANDREW MAPHETHU STREET PROCEED AND JOIN ZUURFONTEIN ROAD DROP OFF AND LOAD, TURN LEFT INTO R25, TURN RIGHT INTO VALLEY ROAD DROP OFF AND LOAD, PROCEED AND JOIN ANZWERY ROAD DROP OFF AND LOAD, PROCEED AND JOIN CENTENARY ROAD DROP OFF AND LOAD, PROCEED AND JOIN JOHANNESBURG ROAD DROP OFF AND LOAD, TURN RIGHT INTO HEREFORD ROAD DROP OFF AND LOAD, TURN LEFT INTO LONG MEADOW BLVD, PROCEED TURN LEFT INTO MODDERFONTEIN ROAD R25, PROCEED AND TURN LEFT INTO JOHANNESBURG ROAD, PROCEED AND JOIN CENTENARY ROAD TURN LEFT INTO HIGH STREET PROCEED AND TURN LEFT INTO, AND JOIN VELD STREET PROCEED STRAIGHT INTO MODDERFONTEIN TAXI RANK DROP OFF AND LOAD, RETURN BACK THE SAME ROUTE TO TEMBISA THITENG TAXI RANK.
- 7.1.1.2 PHOMOLONG TAXI RANK (Origin), MODDERFONTEIN TAXI RANK (Destination) -GPEMMLETA1526A1(1000J61203EF00051716)FROM PHOMOLONG TAXI RANK LOAD, TURN LEFT INTO ANDREW MAPHETHU STREET PROCEED AND JOIN ZUURFONTEIN ROAD DROP OFF AND LOAD, TURN LEFT INTO R25, TURN RIGHT INTO VALLEY ROAD DROP OFF AND LOAD, PROCEED AND JOIN ANZWERY ROAD DROP OFF AND LOAD, PROCEED AND JOIN CENTENARY ROAD DROP OFF AND LOAD, PROCEED AND JOIN JOHANNESBURG ROAD DROP OFF AND LOAD, TURN RIGHT INTO HEREFORD ROAD DROP OFF AND LOAD, TURN LEFT INTO LONG MEADOW BLVD, PROCEED TURN LEFT INTO MODDERFONTEIN ROAD R25, PROCEED AND TURN LEFT INTO JOHANNESBURG ROAD, PROCEED AND JOIN CENTENARY ROAD TURN LEFT INTO HIGH STREET PROCEED AND TURN LEFT INTO, AND JOIN VELD STREET PROCEED STRAIGHT INTO MODDERFONTEIN TAXI RANK DROP OFF AND LOAD, RETURN BACK THE SAME ROUTE TO PHOMOLONG TAXI RANK.
- 7.1.1.2 (LETHABONG) EDENVALE EASTLEIGH COMMUTERS TAXI RANK (Origin), IVORY PARK EXTENSION 2 (EMTHONJENI TAXI RANK) EXTENSION 3 KOPANONG TAXI RANK (Destination) -GPEMMLETA1527(10009Y1205LX10051717)FROM EDENVALE EASTLEIGH COMMUTERS TAXI RANK LOAD, PROCEED AND JOIN EDENDALE ROAD PROCEED AND TURN LEFT INTO PALLISER STREET, PROCEED TURN RIGHT INTO TERRACE ROAD, PROCEED AND TURN LEFT INTO BETSHANA ROAD PROCEED AND JOIN LAURIE ROAD DROP OFF AND LOAD, TURN RIGHT INTO R25 PROCEED AND TURN LEFT INTO ZUURFONTEIN ROAD DROP OFF AND LOAD, TURN LEFT INTO ALLENDALE ROAD DROP OFF AND LOAD, PROCEED AND TURN RIGHT INTO REPUBLIC ROAD DROP OFF AND LOAD, PROCEED STRAIGHT AND JOIN MODDERFONTEIN ROAD DROP OFF AND LOAD, PROCEED AND JOIN FALCONPATREL ROAD DROP OFF AND LOAD PROCEED STRAIGHT INTO IVORY PARK EXTENSION 3 KOPANONG TAXI RANK DROP OFF AND LOAD, RETURN BACK THE SAME ROUTE UNTIL MODDERFONTEIN ROAD, TURN LEFT INTO ANGEL FISH DRIVE DROP OFF AND LOAD, RETURN BACK THE SAME ROUTE TO ALL THESE DEPARTURE POINTS.
- 7.1.1.2 EDENVALE EDENMALL TAXI RANK (Origin), IVORY PARK EXTENSION 2 (EMTHONJENI TAXI RANK) EXTENSION 3 KOPANONG TAXI RANK (Destination) GPEMMLETA1528(10009Y1000JK10051718)FROM EDENVALE EDENMALL TAXI RANK LOAD, PROCEED AND JOIN EDENDALE ROAD PROCEED AND TURN LEFT INTO PALLISER STREET, PROCEED TURN RIGHT INTO TERRACE ROAD, PROCEED AND TURN LEFT INTO BETSHANA ROAD PROCEED AND JOIN LAURIE ROAD DROP AND LOAD, TURN RIGHT INTO R25 PROCEED AND TURN LEFT INTO ZUURFONTEIN ROAD DROP OFF AND LOAD, TURN LEFT INTO ALLENDALE ROAD DROP OFF AND LOAD, PROCEED AND TURN RIGHT INTO REPUBLIC ROAD DROP OFF AND LOAD, PROCEED STRAIGHT AND JOIN MODDERFONTEIN ROAD DROP OFF AND LOAD, PROCEED AND JOIN FALCONPATREL ROAD DROP OFF AND LOAD, RETURN BACK THE SAME ROUTE UNTIL MODDERFONTEIN ROAD, TURN LEFT INTO ANGEL FISH DRIVE DROP OFF AND LOAD, RETURN BACK THE SAME ROUTE UNTIL MODDERFONTEIN ROAD, TAXI RANK DROP OFF AND LOAD, PROCEED STRAIGHT INTO IVORY PARK EXTENSION 2 EMTHONJENI TAXI RANK DROP OFF AND LOAD, RETURN BACK THE SAME ROUTE TO EDENVALE EDENMALL TAXI RANK.

- 7.1.1.2 EDENVALE BETSCHANA TAXI RANK (Origin), IVORY PARK EXTENSION 2 (EMTHONJENI TAXI RANK) EXTENSION 3 KOPANONG TAXI RANK (Destination) GPEMM(LETA)1529(10009Y1000JJ10051719)FROM BETSCHANA TAXI RANK LOAD, PROCEED AND JOIN VOORTREKKER AVENUE PROCEED AND TURN RIGHT INTO HEDRICK POTGIETER STREET, PROCEED AND JOIN ENDENDALE ROAD, PROCEED AND TURN LEFT INTO PALLISER ROAD, PROCEED AND TURN RIGHT INTO TERRECE ROAD PROCEED TURN LEFT INTO BETSHCHANA PROCEED AND JOIN LAURIE ROAD DROP AND LOAD, TURN RIGHT INTO R25 PROCEED AND TURN LEFT INTO ZUURFONTEIN ROAD DROP OFF AND LOAD, TURN LEFT INTO ALLENDALE ROAD DROP OFF AND LOAD, PROCEED AND TURN RIGHT INTO REPUBLIC ROAD DROP OFF AND LOAD, PROCEED STRAIGHT AND JOIN MODDERFONTEIN ROAD DROP OFF AND LOAD, PROCEED AND JOIN FALCONPATREL ROAD DROP OFF AND LOAD, RETURN BACK THE SAME ROUTE UNTIL MODDERFONTEIN ROAD, TURN LEFT INTO ANGEL FISH DRIVE DROP OFF AND LOAD, RETURN BACK THE SAME ROUTE UNTIL MODDERFONTEIN ROAD, TURN LEFT INTO ANGEL FISH DRIVE DROP OFF AND LOAD, RETURN BACK THE SAME ROUTE UNTIL MODDERFONTEIN ROAD, TURN LEFT INTO ANGEL FISH DRIVE DROP OFF AND LOAD, RETURN BACK THE SAME ROUTE UNTIL MODDERFONTEIN ROAD, TURN LEFT INTO ANGEL FISH DRIVE DROP OFF AND LOAD, RETURN BACK THE SAME ROUTE UNTIL MODDERFONTEIN ROAD, TURN LEFT INTO ANGEL FISH DRIVE DROP OFF AND LOAD, RETURN BACK THE SAME ROUTE UNTIL MODDERFONTEIN ROAD, TURN LEFT INTO ANGEL FISH DRIVE DROP OFF AND LOAD, RETURN BACK THE SAME ROUTE UNTIL MODDERFONTEIN ROAD, TURN LEFT INTO ANGEL FISH DRIVE DROP OFF AND LOAD, RETURN BACK THE SAME ROUTE UNTIL MODDERFONTEIN ROAD, TURN LEFT INTO ANGEL FISH DRIVE DROP OFF AND LOAD, RETURN BACK THE SAME ROUTE UNTIL MODDERFONTEIN ROAD, TURN LEFT INTO ANGEL FISH DRIVE DROP OFF AND LOAD, RETURN BACK THE SAME ROUTE TO EDENVALE BETSCHANA TAXI RANK.
- 7.1.1.2 EDENVALE JABULA TAXI RANK (Origin), IVORY PARK EXTENSION 2 (EMTHONJENI TAXI RANK) EXTENSION 3 KOPANONG TAXI RANK (Destination) GPEMMLETA1530(10009Y1000JJ10051720)FROM EDENVALE JABULA TAXI RANK LOAD, PROCEED AND JOIN VAN RIEBEECK AVENUE PROCEED AND TURN RIGHT INTO TERRECE ROAD PROCEED AND TURN LEFT INTO BETSCHANA ROAD PROCEED AND JOIN LAURIE ROAD, DROP AND LOAD, TURN RIGHT INTO R25 PROCEED AND TURN LEFT INTO ZUURFONTEIN ROAD DROP OFF AND LOAD, TURN LEFT INTO ALLENDALE ROAD DROP OFF AND LOAD, PROCEED AND TURN RIGHT INTO REPUBLIC ROAD DROP OFF AND LOAD, PROCEED STRAIGHT AND JOIN MODDERFONTEIN ROAD DROP OFF AND LOAD, PROCEED AND JOIN FALCONPATREL ROAD DROP OFF AND LOAD PROCEED STRAIGHT INTO IVORY PARK EXTENSION 3 KOPANONG TAXI RANK DROP OFF AND LOAD, AND RETURN BACK THE SAME ROUTE UNTIL MODDERFONTEIN ROAD, TURN LEFT INTO ANGEL FISH DRIVE DROP OFF AND LOAD, PROCEED STRAIGHT INTO IVORY PARK EXTENSION 2 EMTHONJENI TAXI RANK DROP OFF AND LOAD, RETURN BACK THE SAME ROUTE TO EDENVALE JABULA TAXI RANK.
- 7.1.1.2 BETSCHANA TAXI RANK (Origin), GERMISTON MAIN TAXI RANK (Destination) -GPEMMLETA1516(1001MO1001MM00051721)FROM BETSCHANA TAXI RANK LOAD, PROCEED STRAIGHT INTO TERRACE ROAD, TURN LEFT INTO PALLISER ROAD PROCEED AND JOIN HORWOOD ROAD TURN LEFT INTO VAN RIEBEECK AVENUE, PROCEED AND JOIN SHAMROCK ROAD, ALONG THE ROUTE DROP OFF AND LOAD, PROCEED AND TURN RIGHT INTO JOHAN ROAD DROP OFF AND LOAD, PROCEED AND JOIN VICTORIA ROAD DROP OFF, TURN LEFT INTO KNOX STREET DROP OFF, TURN RIGHT INTO RAILWAY STREET ALONG THE ROUTE DROP OFF, AND TURN RIGHT INTO GERMISTON TAXI RANK DROP OFF AND LOAD, RETURN BACK THE SAME ROUTE TO BETSCHANA TAXI RANK.
- 7.1.1.2 TSAKA TAXI RANK (Origin), GERMISTON MAIN TAXI RANK (Destination) -GPEMMLETA1517(1001MP1001MM00051722)FROM TSAKA TAXI RANK LOAD, PROCEED STRAIGHT INTO TERRACE ROAD, TURN LEFT INTO PALLISER ROAD PROCEED AND JOIN HORWOOD ROAD TURN LEFT INTO VAN RIEBEECK AVENUE, PROCEED AND JOIN SHAMROCK ROAD, ALONG THE ROUTE DROP OFF, PROCEED AND TURN RIGHT INTO JOHAN ROAD DROP OFF, PROCEED AND JOIN VICTORIA ROAD DROP OFF, TURN LEFT INTO KNOX STREET DROP OFF, TURN RIGHT INTO RAILWAY STREET ALONG THE ROUTE DROP OFF AND LOAD, AND TURN RIGHT INTO GERMISTON TAXI RANK DROP OFF AND LOAD, RETURN BACK THE SAME ROUTE TO TSAKA TAXI RANK.
- 7.1.1.2 (SEBENZA INDUSTRIAL AREA) BETSCHANA TAXI RANK (Origin), JOHANNESBURG KRUIS STREET TEMPORARY ALLOCATED TAXI RANK (Destination) - GPEMM(LETA)1518(1001MQ1001ME10051723)FROM (SEBENZA INDUSTRIAL AREA) BETSCHANA LOAD, TURN RIGHT INTO TERRACE ROAD AND TURN LEFT INTO PALLISER STREET, PROCEED AND TURN RIGHT HOMESTIS ROAD, TURN LEFT INTO VAN RIEBEECK AVENUE, TURN RIGHT INTO R25 PROCEED AND JOIN KITCHNER AVENUE, PASS BEZUIDENHOUT STREET, PASS JEPPE POLICE STATION, PROCEED AND JOIN COMMISSIONER STREET DROP OFF, TURN RIGHT INTO TROYE STREET, TURN LEFT INTO PRITCHARD STREET, ALONG THE ROUTE DROP OFF PROCEED STRAIGHT AND TURN LEFT INTO KRUIS STREET TEMPORARY ALLOCATED TAXI RANK DROP OFF AND LOAD. IN RETURN: FROM KRUIS STREET TEMPORARY ALLOCATED TAXI RANK, TURN LEFT INTO MARKET STREET PROCEED STRAIGHT AND PASS JEPPE POLICE STATION, PROCEED AND JOIN KITCHNER AVENUE PROCEED AND JOIN R25 PROCEED STRAIGHT TURN LEFT INTO VAN RIEBEECK AVENUE PROCEED AND TURN RIGHT INTO HOMESTEAD PROCEED AND TURN LEFT INTO HARRIS ROAD, PROCEED STRAIGHT INTO BETSCHANA TAXI RANK.
- 7.1.1.3 (SEBENZA INDUSTRIAL AREA) TSAKA TAXI RANK (Origin), JOHANNESBURG KRUIS STREET TEMPORARY ALLOCATED TAXI RANK (Destination) - GPEMMLETA1519(1001MR1001ME10051724)FROM (SEBENZA INDUSTRIAL AREA) TSAKA TAXI RANK LOAD, TURN RIGHT INTO TERRACE ROAD AND TURN LEFT INTO PALLISER STREET, PROCEED AND TURN RIGHT HOMESTIS ROAD, TURN LEFT INTO VAN RIEBEECK AVENUE, TURN RIGHT INTO R25 PROCEED AND JOIN KITCHNER AVENUE, PASS BEZUIDENHOUT STREET, PASS JEPPE POLICE STATION, PROCEED AND JOIN COMMISSIONER STREET DROP OFF, TURN RIGHT INTO TROYE STREET, TURN LEFT INTO PRITCHARD STREET, ALONG THE ROUTE DROP OFF PROCEED STRAIGHT AND TURN LEFT INTO KRUIS STREET TEMPORARY ALLOCATED TAXI RANK, TURN LEFT INTO MARKET STREET

PROCEED STRAIGHT AND PASS JEPPE POLICE STATION, PROCEED AND JOIN KITCHNER AVENUE PROCEED AND JOIN R25 PROCEED STRAIGHT TURN LEFT INTO VAN RIEBEECK AVENUE PROCEED AND TURN RIGHT INTO HOMESTEAD PROCEED AND TURN LEFT INTO HARRIS ROAD, PROCEED STRAIGHT INTO BETSHANA TAXI RANK.

7.1.1.3 EDENVALE EASTLEIGH COMMUTERS TAXI RANK (Origin), JOHANNESBURG KRUIS STREET TEMPORARY ALLOCATED TAXI RANK (Destination) - GPEMMLETA1501(10009Y1001KS10051674)FROM EDENVALE EASTLEIGH COMMUTERS TAXI RANK LOAD, TURN RIGHT INTO HENDRICK POTGIETER STREET PROCEED INTO VAN RIEBEECK AVENUE, TURN RIGHT INTO R25 PROCEED STRAIGHT, PROCEED AND JOIN KITCHENER AVENUE AND DROP OFF, PROCEED AND PASS JEPPE POLICE STATION DROP OFF, PROCEED STRAIGHT INTO COMMISSIONER STREET DROP OFF, TURN RIGHT INTO TROYE STREET DROP OFF, PROCEED AND TURN LEFT INTO PRITCHARD STREET PROCEED AND TURN LEFT INTO KRUIS STREET TEMPORARY ALLOCATED TAXI RANK DROP OFF AND LOAD. IN RETURN: FROM KRUIS STREET TEMPORARY ALLOCATED TAXI RANK, TURN LEFT INTO MARKET STREET PROCEED AND PASS JEPPE POLICE STATION PROCEED AND JOIN KITCHNER AVENU PROCEED AND JOIN R25, PROCEED STRAIGHT AND TURN LEFT INTO VAN RIEBEECK AVENUE PROCEED AND TURN RIGHT INTO HOMESTEAD ROAD PROCEED AND TURN LEFT INTO MAIN ROAD PROCEED STRAIGHT INTO EASTGHLEIGH TAXI RANK.

1) AOGPGP0114286 2) MG MPANENG 8209045619086	3) 154A ALIKEN ROAD, EDENGLEN, EDENVALE, 1609
1	LETHABONG TAXI ASSOCIATION
4) LGPGP0121232 Transfer of OL	5) 1 x 15 (Seating)
6)	Gazette Number: GPG110 (09 Apr 2014)

7.1.) Proposed List of Routes

7.1.1.) Minibus taxi-type service

- 7.1.1.1. EDENVALE EDENMALL TAXI RANK (Origin), TEMBISA THITENG TAXI RANK (Destination) -GPEMMLETA1511(10009Y1205LZ00051699)FROM EDENMALL TAXI RANK LOAD, PROCEED AND JOIN VOORTREKKER AVENUE PROCEED AND TURN RIGHT INTO HEDRICK POTGIETER STREET, PROCEED AND JOIN ENDENDALE ROAD, PROCEED AND TURN LEFT INTO PALLISER ROAD, PROCEED AND TURN RIGHT INTO TERRECE ROAD PROCEED TURN LEFT INTO BETSHCHANA PROCEED AND JOIN LAURIE ROAD DROP AND LOAD TURN RIGHT INTO R25, PROCEED AND TURN LEFT INTO ZUURFONTEIN ROAD, PROCEED STRAIGHT AND JOIN ANDREW MAPHETHU ROAD AND DROP OFF, TURN RIGHT INTO TEMBISA THITENG TAXI RANK, DROP OFF AND LOAD RETURN BACK THE SAME ROUTE TO EDENVALE EDENMALL TAXI RANK.
- 7.1.1.2. EDENVALE EDENMALL TAXI RANK (Origin), TEMBISA THITENG TAXI RANK (Destination) -GPEMMLETA1510(10009Y1205LZ00051697)FROM EDENVALE EASTLEIGH COMMUTERS TAXI RANK LOAD, PROCEED AND JOIN EDENDALE ROAD PROCEED AND TURN LEFT INTO PALLISER STREET, PROCEED TURN RIGHT INTO TERRACE ROAD, PROCEED AND TURN LEFT INTO BETSHANA ROAD PROCEED AND JOIN LAURIE ROAD DROP AND LOAD, TURN RIGHT INTO R25, PROCEED AND TURN LEFT INTO ZUURFONTEIN ROAD, PROCEED STRAIGHT AND JOIN ANDREW MAPHETHU ROAD AND DROP OFF, TURN RIGHT INTO TEMBISA THITENG TAXI RANK, DROP OFF AND LOAD RETURN BACK THE SAME ROUTE TO EDENVALE EASTLEIGH COMMUTERS TAXI RANK.
- 7.1.1.3. EDENVALE JABULA TAXI RANK (Origin), TEMBISA SWAZI INN TAXI RANK (Destination) -GPEMMLETA1509(10009Y1205LZ00051694)FROM EDENVALE JABULA TAXI RANK LOAD, PROCEED AND JOIN VAN RIEBEECK AVENUE PROCEED AND TURN RIGHT INTO TERRECE ROAD PROCEED AND TURN LEFT INTO BETSCHANA ROAD PROCEED AND JOIN LAURIE ROAD, DROP AND LOAD, TURN RIGHT INTO R25, PROCEED AND TURN LEFT INTO ZUURFONTEIN ROAD, PROCEED STRAIGHT AND JOIN ANDREW MAPHETHU ROAD AND DROP OFF, TURN LEFT INTO JOHN NKADIMENG DROP OFF, TURN RIGHT INTO MAMASHIANOKE DRIVE DROP OFF, TURN LEFT INTO JOHN NYANGA DRIVE DROP OFF, PROCEED STRAIGHT INTO TEMBISA SWAZI INN TAXI RANK DROP OFF AND LOAD, RETURN BACK THE SAME ROUTE TO EDENVALE JABULA TAXI RANK.
- 7.1.1.4. EDENVALE BETSCHANA TAXI RANK (Origin), TEMBISA SWAZI INN TAXI RANK (Destination) -GPEMMLETA1508(10009Y1205LZ00051689)FROM EDENVALE BETSHCHANA TAXI RANK LOAD, PROCEED AND JOIN BETSCHANA ROAD, PROCEED AND JOIN LAURIE ROAD, DROP AND LOAD, TURN RIGHT INTO R25, PROCEED AND TURN LEFT INTO ZUURFONTEIN ROAD, PROCEED STRAIGHT AND JOIN ANDREW MAPHETHU ROAD AND DROP OFF, TURN LEFT INTO JOHN NKADIMENG DROP OFF, TURN RIGHT INTO MAMASHIANOKE DRIVE DROP OFF, TURN LEFT INTO JOHN NYANGA DRIVE DROP OFF, PROCEED STRAIGHT INTO TEMBISA SWAZI INN TAXI RANK DROP OFF AND LOAD, RETURN BACK THE SAME ROUTE TO EDENVALE BETSCHANA TAXI RANK.

- 7.1.1.5. EDENVALE EDENMALL TAXI RANK (Origin), TEMBISA SWAZI INN TAXI RANK (Destination) -GPEMMLETA1507(10009Y1205LZ00051686)FROM EDENVAL EDENMALL TAXI RANK LOAD, PROCEED AND JOIN VOORTREKKER AVENUE PROCEED AND TURN RIGHT INTO HEDRICK POTGIETER STREET, PROCEED AND JOIN ENDENDALE ROAD, PROCEED AND TURN LEFT INTO PALLISER ROAD, PROCEED AND TURN RIGHT INTO TERRECE ROAD PROCEED TURN LEFT INTO BETSHCHANA PROCEED AND JOIN LAURIE ROAD DROP AND LOAD, TURN RIGHT INTO R25, PROCEED AND TURN LEFT INTO ZUURFONTEIN ROAD, PROCEED STRAIGHT AND JOIN ANDREW MAPHETHU ROAD AND DROP OFF, TURN LEFT INTO JOHN NKADIMENG DROP OFF, TURN RIGHT INTO MAMASHIANOKE DRIVE DROP OFF, TURN LEFT INTO JOHN NYANGA DRIVE DROP OFF, PROCEED STRAIGHT INTO TEMBISA SWAZI INN TAXI RANK DROP OFF AND LOAD, RETURN BACK THE SAME ROUTE TO EDENVALE EDENMALL TAXI RANK.
- 7.1.1.6. EDENVALE EASTLEIGH COMMUTERS TAXI RANK (Origin), TEMBISA SWAZI INN TAXI RANK (Destination) -GPEMMLETA1506(10009Y1205LZ00051683)FROM EDENVALE EASTLEIGH COMMUTERS TAXI RANK LOAD, PROCEED AND JOIN EDENDALE ROAD PROCEED AND TURN LEFT INTO PALLISER STREET, PROCEED TURN RIGHT INTO TERRACE ROAD, PROCEED AND TURN LEFT INTO BETSHANA ROAD PROCEED AND JOIN LAURIE ROAD DROP AND LOAD, TURN RIGHT INTO R25, PROCEED AND TURN LEFT INTO ZUURFONTEIN ROAD, PROCEED STRAIGHT AND JOIN ANDREW MAPHETHU ROAD AND DROP OFF, TURN LEFT INTO JOHN NKADIMENG DROP OFF, TURN RIGHT INTO MAMASHIANOKE DRIVE DROP OFF, TURN LEFT INTO JOHN NYANGA DRIVE DROP OFF, PROCEED STRAIGHT INTO TEMBISA SWAZI INN TAXI RANK DROP OFF AND LOAD, RETURN BACK THE SAME ROUTE TO EDENVALE EASTLEIGH COMMUTERS TAXI RANK.
- 7.1.1.7. EDENVALE JABULA TAXI RANK (Origin), TEMBISA ESIVANABAQCA BUS STOP TEMPORARY ALLOCATED TAXI RANK (Destination) - GPEMMLETA1505(10009Y1205LZ00051680)FROM EDENVALE JABULA TAXI RANK LOAD, PROCEED AND JOIN VAN RIEBEECK AVENUE PROCEED AND TURN RIGHT INTO TERRECE ROAD PROCEED AND TURN LEFT INTO BETSCHANA ROAD PROCEED AND JOIN LAURIE ROAD, DROP AND LOAD, TURN RIGHT INTO R25, PROCEED AND TURN LEFT INTO ZUURFONTEIN ROAD, PROCEED STRAIGHT AND JOIN ANDREW MAPHETHU ROAD AND DROP OFF, TURN RIGHT AND PASS TEMBISA THITENG TAXI RANK DROP OFF, TURN RIGHT INTO BENJAMEN NTLHANE DRIVE DROP OFF, TURN LEFT INTO SEPHANIA MATHEBULA DRIVE DROP OFF, PROCEED STRIAGHT INTO ESIVANABAQCA BUS STOP TEMPORARY ALLOCATED TAXI RANK, DROP OFF AND LOAD RETURN BACK THE SAME ROUTE TO EDENVALE JABULA TAXI RANK.
- 7.1.1.8. EDENVALE BETSCHANA TAXI RANK (Origin), TEMBISA ESIVANABAQCA BUS STOP TEMPORARY ALLOCATED TAXI RANK (Destination) - GPEMMLETA1504(10009Y1205LZ00051678)FROM EDENVALE BETSCHANA TAXI RANK LOAD, PROCEED AND JOIN BETSCHANA ROAD, PROCEED AND JOIN LAURIE ROAD, DROP AND LOAD, TURN RIGHT INTO R25, PROCEED AND TURN LEFT INTO ZUURFONTEIN ROAD, PROCEED STRAIGHT AND JOIN ANDREW MAPHETHU ROAD AND DROP OFF, TURN RIGHT AND PASS TEMBISA THITENG TAXI RANK DROP OFF, TURN RIGHT INTO BENJAMEN NTLHANE DRIVE DROP OFF, TURN LEFT INTO SEPHANIA MATHEBULA DRIVE DROP OFF, PROCEED STRIAGHT INTO ESIVANABAQCA BUS STOP TEMPORARY ALLOCATED TAXI RANK, DROP OFF AND LOAD RETURN BACK THE SAME ROUTE TO EDENVALE BETSCHANA TAXI RANK.
- 7.1.1.9. EDENVALE EDENMALL TAXI RANK (Origin), TEMBISA ESIVANABAQCA BUS STOP TEMPORARY ALLOCATED TAXI RANK (Destination) - GPEMMLETA1503(10009Y1205LZ00051677)FROM EDENVALE EDENMALL TAXI RANK LOAD, PROCEED AND JOIN VOORTREKKER AVENUE PROCEED AND TURN RIGHT INTO HEDRICK POTGIETER STREET, PROCEED AND JOIN ENDENDALE ROAD, PROCEED AND TURN LEFT INTO PALLISER ROAD, PROCEED AND TURN RIGHT INTO TERRECE ROAD PROCEED TURN LEFT INTO BETSHCHANA PROCEED AND JOIN LAURIE ROAD DROP AND LOAD, TURN RIGHT INTO R25, PROCEED AND TURN LEFT INTO ZUURFONTEIN ROAD, PROCEED STRAIGHT AND JOIN ANDREW MAPHETHU ROAD AND DROP OFF, TURN RIGHT AND PASS TEMBISA THITENG TAXI RANK DROP OFF, TURN RIGHT INTO BENJAMEN NTLHANE DRIVE DROP OFF, TURN LEFT INTO SEPHANIA MATHEBULA DRIVE DROP OFF, PROCEED STRIAGHT INTO ESIVANABAQCA BUS STOP TEMPORARY ALLOCATED TAXI RANK, DROP OFF AND LOAD RETURN BACK THE SAME ROUTE TO EDENDALE MALL TAXI RANK.
- 7.1.1.1 EDENVALE EASTLEIGH COMMUTERS TAXI RANK (Origin), TEMBISA ESIVANABAQCA BUS STOP TEMPORARY ALLOCATED TAXI RANK (Destination) - GPEMMLETA1502(10009Y1205LZ00051675)FROM EDENVALE EASTLEIGH COMMUTERS TAXI RANK LOAD, PROCEED AND JOIN EDENDALE ROAD PROCEED AND TURN LEFT INTO PALLISER STREET, PROCEED TURN RIGHT INTO TERRACE ROAD, PROCEED AND TURN LEFT INTO BETSHANA ROAD PROCEED AND JOIN LAURIE ROAD DROP AND LOAD, TURN RIGHT INTO R25, PROCEED AND TURN LEFT INTO ZUURFONTEIN ROAD, PROCEED STRAIGHT AND JOIN ANDREW MAPHETHU ROAD AND DROP OFF, TURN RIGHT AND PASS TEMBISA THITENG TAXI RANK DROP OFF, TURN RIGHT INTO BENJAMEN NTLHANE DRIVE DROP OFF, TURN LEFT INTO SEPHANIA MATHEBULA DRIVE DROP OFF, PROCEED STRIAGHT INTO ESIVANABAQCA BUS STOP TEMPORARY ALLOCATED TAXI RANK, DROP OFF AND LOAD RETURN BACK THE SAME ROUTE TO EDENVALE EASTLEIGH COMMUTERS TAXI RANK.
- 7.1.1.1 EDENVALE EASTLEIGH COMMUTERS TAXI RANK (Origin), JOHANNESBURG KRUIS STREET TEMPORARY

ALLOCATED TAXI RANK (Destination) - GPEMMLETA1501(10009Y1001KS10051674)FROM EDENVALE EASTLEIGH COMMUTERS TAXI RANK LOAD, TURN RIGHT INTO HENDRICK POTGIETER STREET PROCEED INTO VAN RIEBEECK AVENUE, TURN RIGHT INTO R25 PROCEED STRAIGHT, PROCEED AND JOIN KITCHENER AVENUE AND DROP OFF, PROCEED AND PASS JEPPE POLICE STATION DROP OFF, PROCEED STRAIGHT INTO COMMISSIONER STREET DROP OFF, TURN RIGHT INTO TROYE STREET DROP OFF, PROCEED AND TURN LEFT INTO PRITCHARD STREET PROCEED AND TURN LEFT INTO KRUIS STREET TEMPORARY ALLOCATED TAXI RANK DROP OFF AND LOAD.

IN RETURN: FROM KRUIS STREET TEMPORARY ALLOCATED TAXI RANK, TURN LEFT INTO MARKET STREET PROCEED AND PASS JEPPE POLICE STATION PROCEED AND JOIN KITCHNER AVENU PROCEED AND JOIN R25, PROCEED STRAIGHT AND TURN LEFT INTO VAN RIEBEECK AVENUE PROCEED AND TURN RIGHT INTO HOMESTEAD ROAD PROCEED AND TURN LEFT INTO MAIN ROAD PROCEED STRAIGHT INTO EASTGHLEIGH TAXI RANK.

- 7.1.1.1 (SEBENZA INDUSTRIAL AREA) TSAKA TAXI RANK (Origin), JOHANNESBURG KRUIS STREET TEMPORARY ALLOCATED TAXI RANK (Destination) - GPEMMLETA1519(1001MR1001ME10051724)FROM (SEBENZA INDUSTRIAL AREA) TSAKA TAXI RANK LOAD, TURN RIGHT INTO TERRACE ROAD AND TURN LEFT INTO PALLISER STREET, PROCEED AND TURN RIGHT HOMESTIS ROAD, TURN LEFT INTO VAN RIEBEECK AVENUE, TURN RIGHT INTO R25 PROCEED AND JOIN KITCHNER AVENUE, PASS BEZUIDENHOUT STREET, PASS JEPPE POLICE STATION, PROCEED AND JOIN COMMISSIONER STREET DROP OFF, TURN RIGHT INTO TROYE STREET, TURN LEFT INTO PRITCHARD STREET, ALONG THE ROUTE DROP OFF PROCEED STRAIGHT AND TURN LEFT INTO KRUIS STREET TEMPORARY ALLOCATED TAXI RANK DROP OFF AND LOAD. IN RETURN: FROM KRUIS STREET TEMPORARY ALLOCATED TAXI RANK, TURN LEFT INTO MARKET STREET PROCEED STRAIGHT AND PASS JEPPE POLICE STATION, PROCEED AND JOIN KITCHNER AVENUE PROCEED AND JOIN R25 PROCEED STRAIGHT TURN LEFT INTO VAN RIEBEECK AVENUE PROCEED AND JOIN R25 PROCEED AND TURN LEFT INTO HARRIS ROAD, PROCEED STRAIGHT INTO BETSHANA TAXI RANK.
- 7.1.1.1 (SEBENZA INDUSTRIAL AREA) BETSCHANA TAXI RANK (Origin), JOHANNESBURG KRUIS STREET TEMPORARY ALLOCATED TAXI RANK (Destination) - GPEMM(LETA)1518(1001MQ1001ME10051723)FROM (SEBENZA INDUSTRIAL AREA) BETSCHANA LOAD, TURN RIGHT INTO TERRACE ROAD AND TURN LEFT INTO PALLISER STREET, PROCEED AND TURN RIGHT HOMESTIS ROAD, TURN LEFT INTO VAN RIEBEECK AVENUE, TURN RIGHT INTO R25 PROCEED AND JOIN KITCHNER AVENUE, PASS BEZUIDENHOUT STREET, PASS JEPPE POLICE STATION, PROCEED AND JOIN COMMISSIONER STREET DROP OFF, TURN RIGHT INTO TROYE STREET, TURN LEFT INTO PRITCHARD STREET, ALONG THE ROUTE DROP OFF, PROCEED STRAIGHT AND TURN LEFT INTO KRUIS STREET TEMPORARY ALLOCATED TAXI RANK DROP OFF AND LOAD. IN RETURN: FROM KRUIS STREET TEMPORARY ALLOCATED TAXI RANK, TURN LEFT INTO MARKET STREET PROCEED STRAIGHT AND PASS JEPPE POLICE STATION, PROCEED AND JOIN KITCHNER AVENUE PROCEED AND JOIN R25 PROCEED STRAIGHT TURN LEFT INTO VAN RIEBEECK AVENUE PROCEED AND TURN RIGHT INTO HOMESTEAD PROCEED AND TURN LEFT INTO HARRIS ROAD, PROCEED STRAIGHT INTO BETSCHANA TAXI RANK.
- 7.1.1.1 TSAKA TAXI RANK (Origin), GERMISTON MAIN TAXI RANK (Destination) -GPEMMLETA1517(1001MP1001MM00051722)FROM TSAKA TAXI RANK LOAD, PROCEED STRAIGHT INTO TERRACE ROAD, TURN LEFT INTO PALLISER ROAD PROCEED AND JOIN HORWOOD ROAD TURN LEFT INTO VAN RIEBEECK AVENUE, PROCEED AND JOIN SHAMROCK ROAD, ALONG THE ROUTE DROP OFF, PROCEED AND TURN RIGHT INTO JOHAN ROAD DROP OFF, PROCEED AND JOIN VICTORIA ROAD DROP OFF, TURN LEFT INTO KNOX STREET DROP OFF, TURN RIGHT INTO RAILWAY STREET ALONG THE ROUTE DROP OFF AND LOAD, AND TURN RIGHT INTO GERMISTON TAXI RANK DROP OFF AND LOAD, RETURN BACK THE SAME ROUTE TO TSAKA TAXI RANK.
- 7.1.1.1 BETSCHANA TAXI RANK (Origin), GERMISTON MAIN TAXI RANK (Destination) -GPEMMLETA1516(1001MO1001MM00051721)FROM BETSCHANA TAXI RANK LOAD, PROCEED STRAIGHT INTO TERRACE ROAD, TURN LEFT INTO PALLISER ROAD PROCEED AND JOIN HORWOOD ROAD TURN LEFT INTO VAN RIEBEECK AVENUE, PROCEED AND JOIN SHAMROCK ROAD, ALONG THE ROUTE DROP OFF AND LOAD, PROCEED AND TURN RIGHT INTO JOHAN ROAD DROP OFF AND LOAD, PROCEED AND JOIN VICTORIA ROAD DROP OFF, TURN LEFT INTO KNOX STREET DROP OFF, TURN RIGHT INTO RAILWAY STREET ALONG THE ROUTE DROP OFF, AND TURN RIGHT INTO GERMISTON TAXI RANK DROP OFF AND LOAD, RETURN BACK THE SAME ROUTE TO BETSCHANA TAXI RANK.
- 7.1.1.1 EDENVALE JABULA TAXI RANK (Origin), IVORY PARK EXTENSION 2 (EMTHONJENI TAXI RANK) EXTENSION 3 KOPANONG TAXI RANK (Destination) - GPEMMLETA1530(10009Y1000JJ10051720)FROM EDENVALE JABULA TAXI RANK LOAD, PROCEED AND JOIN VAN RIEBEECK AVENUE PROCEED AND TURN RIGHT INTO TERRECE ROAD PROCEED AND TURN LEFT INTO BETSCHANA ROAD PROCEED AND JOIN LAURIE ROAD, DROP AND LOAD, TURN RIGHT INTO R25 PROCEED AND TURN LEFT INTO ZUURFONTEIN ROAD DROP OFF AND LOAD, TURN LEFT INTO ALLENDALE ROAD DROP OFF AND LOAD, PROCEED AND TURN RIGHT INTO REPUBLIC ROAD DROP OFF AND LOAD, PROCEED STRAIGHT AND JOIN MODDERFONTEIN ROAD DROP OFF AND LOAD, PROCEED

AND JOIN FALCONPATREL ROAD DROP OFF AND LOAD PROCEED STRAIGHT INTO IVORY PARK EXTENISON 3 KOPANONG TAXI RANK DROP OFF AND LOAD, AND RETURN BACK THE SAME ROUTE UNTIL MODDERFONTEIN ROAD, TURN LEFT INTO ANGEL FISH DRIVE DROP OFF AND LOAD, PROCEED STRAIGHT INTO IVORY PARK EXTENSION 2 EMTHONJENI TAXI RANK DROP OFF AND LOAD, RETURN BACK THE SAME ROUTE TO EDENVALE JABULA TAXI RANK.

- 7.1.1.1 EDENVALE BETSCHANA TAXI RANK (Origin), IVORY PARK EXTENSION 2 (EMTHONJENI TAXI RANK) EXTENSION 3 KOPANONG TAXI RANK (Destination) - GPEMM(LETA)1529(10009Y1000JJ10051719)FROM BETSCHANA TAXI RANK LOAD, PROCEED AND JOIN VOORTREKKER AVENUE PROCEED AND TURN RIGHT INTO HEDRICK POTGIETER STREET, PROCEED AND JOIN ENDENDALE ROAD, PROCEED AND TURN LEFT INTO PALLISER ROAD, PROCEED AND TURN RIGHT INTO TERRECE ROAD PROCEED TURN LEFT INTO BETSHCHANA PROCEED AND JOIN LAURIE ROAD DROP AND LOAD, TURN RIGHT INTO R25 PROCEED AND TURN LEFT INTO ZUURFONTEIN ROAD DROP OFF AND LOAD, TURN LEFT INTO ALLENDALE ROAD DROP OFF AND LOAD, PROCEED AND TURN RIGHT INTO REPUBLIC ROAD DROP OFF AND LOAD, PROCEED STRAIGHT AND JOIN MODDERFONTEIN ROAD DROP OFF AND LOAD, PROCEED AND JOIN FALCONPATREL ROAD DROP OFF AND LOAD PROCEED STRAIGHT INTO IVORY PARK EXTENISON 3 KOPANONG TAXI RANK DROP OFF AND LOAD, RETURN BACK THE SAME ROUTE UNTIL MODDERFONTEIN ROAD, TURN LEFT INTO ANGEL FISH DRIVE DROP OFF AND LOAD, PROCEED STRAIGHT INTO IVORY PARK EXTENSION 2 EMTHONJENI TAXI RANK DROP OFF AND LOAD, RETURN BACK THE SAME ROUTE TO EDENVALE BETSCHANA TAXI RANK.
- 7.1.1.1 EDENVALE EDENMALL TAXI RANK (Origin), IVORY PARK EXTENSION 2 (EMTHONJENI TAXI RANK) EXTENSION 3 KOPANONG TAXI RANK (Destination) - GPEMMLETA1528(10009Y1000JK10051718)FROM EDENVALE EDENMALL TAXI RANK LOAD, PROCEED AND JOIN EDENDALE ROAD PROCEED AND TURN LEFT INTO PALLISER STREET, PROCEED TURN RIGHT INTO TERRACE ROAD, PROCEED AND TURN LEFT INTO BETSHANA ROAD PROCEED AND JOIN LAURIE ROAD DROP AND LOAD, TURN RIGHT INTO R25 PROCEED AND TURN LEFT INTO ZUURFONTEIN ROAD DROP OFF AND LOAD, TURN LEFT INTO ALLENDALE ROAD DROP OFF AND LOAD, PROCEED AND TURN RIGHT INTO REPUBLIC ROAD DROP OFF AND LOAD, PROCEED STRAIGHT AND JOIN MODDERFONTEIN ROAD DROP OFF AND LOAD, PROCEED AND JOIN FALCONPATREL ROAD DROP OFF AND LOAD PROCEED STRAIGHT INTO IVORY PARK EXTENSION 3 KOPANONG TAXI RANK DROP OFF AND LOAD, RETURN BACK THE SAME ROUTE UNTIL MODDERFONTEIN ROAD, TURN LEFT INTO ANGEL FISH DRIVE DROP OFF AND LOAD, PROCEED STRAIGHT INTO IVORY PARK EXTENSION 2 EMTHONJENI TAXI RANK DROP OFF AND LOAD, RETURN BACK THE SAME ROUTE TO EDENVALE EDENMALL TAXI RANK.
- 7.1.1.1 (LETHABONG) EDENVALE EASTLEIGH COMMUTERS TAXI RANK (Origin), IVORY PARK EXTENSION 2 (EMTHONJENI TAXI RANK) EXTENSION 3 KOPANONG TAXI RANK (Destination) -GPEMMLETA1527(10009Y1205LX10051717)FROM EDENVALE EASTLEIGH COMMUTERS TAXI RANK LOAD, PROCEED AND JOIN EDENDALE ROAD PROCEED AND TURN LEFT INTO PALLISER STREET, PROCEED TURN RIGHT INTO TERRACE ROAD, PROCEED AND TURN LEFT INTO BETSHANA ROAD PROCEED AND JOIN LAURIE ROAD DROP OFF AND LOAD, TURN RIGHT INTO R25 PROCEED AND TURN LEFT INTO ZUURFONTEIN ROAD DROP OFF AND LOAD, TURN LEFT INTO ALLENDALE ROAD DROP OFF AND LOAD, PROCEED AND TURN RIGHT INTO REPUBLIC ROAD DROP OFF AND LOAD, PROCEED STRAIGHT AND JOIN MODDERFONTEIN ROAD DROP OFF AND LOAD, PROCEED AND JOIN FALCONPATREL ROAD DROP OFF AND LOAD PROCEED STRAIGHT INTO IVORY PARK EXTENSION 3 KOPANONG TAXI RANK DROP OFF AND LOAD, RETURN BACK THE SAME ROUTE UNTIL MODDERFONTEIN ROAD, TURN LEFT INTO ANGEL FISH DRIVE DROP OFF AND LOAD, RETURN BACK THE SAME ROUTE TO ALL THESE DEPARTURE POINTS.
- 7.1.1.2 PHOMOLONG TAXI RANK (Origin), MODDERFONTEIN TAXI RANK (Destination) -GPEMMLETA1526A1(1000J61203EF00051716)FROM PHOMOLONG TAXI RANK LOAD, TURN LEFT INTO ANDREW MAPHETHU STREET PROCEED AND JOIN ZUURFONTEIN ROAD DROP OFF AND LOAD, TURN LEFT INTO R25, TURN RIGHT INTO VALLEY ROAD DROP OFF AND LOAD, PROCEED AND JOIN ANZWERY ROAD DROP OFF AND LOAD, PROCEED AND JOIN CENTENARY ROAD DROP OFF AND LOAD, PROCEED AND JOIN JOHANNESBURG ROAD DROP OFF AND LOAD, TURN RIGHT INTO HEREFORD ROAD DROP OFF AND LOAD, TURN LEFT INTO LONG MEADOW BLVD, PROCEED TURN LEFT INTO MODDERFONTEIN ROAD R25, PROCEED AND TURN LEFT INTO JOHANNESBURG ROAD, PROCEED AND JOIN CENTENARY ROAD TURN LEFT INTO HIGH STREET PROCEED AND TURN LEFT INTO, AND JOIN VELD STREET PROCEED STRAIGHT INTO MODDERFONTEIN TAXI RANK DROP OFF AND LOAD, RETURN BACK THE SAME ROUTE TO PHOMOLONG TAXI RANK.
- 7.1.1.2 TEMBISA THITENG TAXI RANK (Origin), MODDERFONTEIN TAXI RANK (Destination) -GPEMMLETA1526(1000J61203EF00051715)FROM TEMBISA THITENG TAXI RANK LOAD, TURN LEFT INTO ANDREW MAPHETHU STREET PROCEED AND JOIN ZUURFONTEIN ROAD DROP OFF AND LOAD, TURN LEFT INTO R25, TURN RIGHT INTO VALLEY ROAD DROP OFF AND LOAD, PROCEED AND JOIN ANZWERY ROAD DROP OFF AND LOAD, PROCEED AND JOIN CENTENARY ROAD DROP OFF AND LOAD, PROCEED AND JOIN JOHANNESBURG ROAD DROP OFF AND LOAD, TURN RIGHT INTO HEREFORD ROAD DROP OFF AND LOAD, TURN LEFT INTO LONG MEADOW BLVD, PROCEED TURN LEFT INTO MODDERFONTEIN ROAD R25, PROCEED AND TURN LEFT INTO JOHANNESBURG ROAD, PROCEED AND JOIN CENTENARY ROAD TURN LEFT INTO HIGH STREET PROCEED AND TURN LEFT INTO, AND JOIN VELD STREET PROCEED STRAIGHT INTO MODDERFONTEIN TAXI RANK DROP OFF AND LOAD, RETURN BACK THE SAME ROUTE TO TEMBISA THITENG TAXI RANK.

- 7.1.1.2 TEMBISA THITENG TAXI RANK (Origin), MEADOWDALE HYPERAMA SHOPPING CENTRE TAXI RANK (Destination) - GPEMMLETA1525(1205LZ1000HW00051714)FROM TEMBISA THITENG TAXI RANK LOAD, TURN LEFT INTO ANDREW MAPHETHU STREET, PROCEED AND JOIN ZUURFONTEIN ROAD DROP OFF AND LOAD, PROCEED AND JOIN ISANDO ROAD TURN RIGHT INTO ELECTRON ROAD, PROCEED INTO HERMAN STREET DROP OFF PROCEED STRAIGHT INTO MEADOWDALE HYPERAMA SHOPPING CENTRE TAXI RANK DROP OFF AND LOAD RETURN BACK THE SAME ROUTE TO TEMBISA THITENG TAXI RANK.
- 7.1.1.2 TEMBISA THITENG TAXI RANK (Origin), GERMISTON MAIN TAXI RANK (Destination) -GPEMMLETA1524(1205LZ1000HW00051713)FROM TEMBISA THITENG TAXI RANK LOAD, PROCEED STRAIGHT AND JOIN ANDREW MAPHETHU DRIVE, PROCEED STRAIGHT AND JOIN ZUURFONTEIN ROAD ALONG THE ROUTE DROP OFF AND LOAD, PROCEED STRAIGHT AND JOIN ISANDO ROAD, TURN RIGHT INTO BRABAZON ROAD AND TURN LEFT INTO SHELTON ROAD AND TURN RIGHT INTO HERMAN ROAD ALONG THE ROUTE DROP OFF AND LOAD, PROCEED AND TURN LEFT INTO VAN RIEBEECK AVENUE PROCEED AND JOIN SHAMROCK STREET DROP OFF AND LOAD, TURN RIGHT INTO JOHAN RISSIK STREET DROP OFF, TURN LEFT INTO VICTORIA STREET DROP OFF, TURN LEFT INTO KNOX STREET DROP OFF, TURN RIGHT INTO RAILWAY STREET DROP OFF, TURN LEFT INTO GERMISTON TAXI RANK DROP OFF AND LOAD. RETURN BACK THE SAME ROUTE TO TEMBISA THITENG TAXI RANK.
- 7.1.1.2 EDENVALE JABULA TAXI RANK (Origin), PHOMOLONG TAXI RANK (Destination) -GPEMMLETA1523(10009Y1000J600051712)FROM EDENVALE JABULA TAXI RANK LOAD, PROCEED AND JOIN VAN RIEBEECK AVENUE PROCEED AND TURN RIGHT INTO TERRECE ROAD PROCEED AND TURN LEFT INTO BETSCHANA ROAD PROCEED AND JOIN LAURIE ROAD, DROP AND LOAD, TURN RIGHT INTO R25, PROCEED AND TURN LEFT INTO ZUURFONTEIN ROAD, PROCEED STRAIGHT, TURN LEFT INTO ALLENDALE ROAD DROP OFF, TURN RIGHT INTO MADUNA STREET DROP OFF PROCEED AND TURN RIGHT INTO PHOMOLONG TAXI RANK DROP OFF AND LOAD.
 IN RETURN: FROM PHOMOLONG TAXI RANK TURN RIGHT INTO SONGO ROAD, TURN RIGHT INTO ZUURFONTEIN ROAD, TURN LEFT INTO R25 PROCEED AND TURN LEFT INTO LEONDALE ROAD DROP OFF PROCEED AND JOIN BESTCHANA ROAD DROP OFF, TURN RIGHT INTO TERRACE ROAD DROP OFF, TURN LEFT INTO PALLISER ROAD DROP OFF, TURN RIGHT INTO EDENDALE ROAD DROP OFF PROCEED AND JOIN HENDRICK POTGIETER STREET DROP OFF, TURN LEFT INTO VOORTREKKER AVENUE ALONG THE ROUTE DROP OFF AND TURN RIGHT INTO EDENVALE JABULA TAXI RANK.
- 7.1.1.2 EDENVALE BETSCHANA TAXI RANK (Origin), PHOMOLONG TAXI RANK (Destination) -GPEMMLETA1522(10009Y1000J600051711)FROM BETSCHANA TAXI RANK LOAD, PROCEED AND JOIN VOORTREKKER AVENUE PROCEED AND TURN RIGHT INTO HEDRICK POTGIETER STREET, PROCEED AND JOIN ENDENDALE ROAD, PROCEED AND TURN LEFT INTO PALLISER ROAD, PROCEED AND TURN RIGHT INTO TERRECE ROAD PROCEED TURN LEFT INTO BETSHCHANA PROCEED AND JOIN LAURIE ROAD DROP AND LOAD, TURN RIGHT INTO R25, PROCEED AND TURN LEFT INTO ZUURFONTEIN ROAD, PROCEED STRAIGHT, TURN LEFT INTO ALLENDALE ROAD DROP OFF, TURN RIGHT INTO MADUNA STREET DROP OFF PROCEED AND TURN RIGHT INTO PHOMOLONG TAXI RANK DROP OFF AND LOAD. IN RETURN: FROM PHOLOMOLONG TAXI RANK TURN RIGHT INTO SONGO ROAD, TURN RIGHT INTO ZUURFONTEIN ROAD, TURN LEFT INTO R25 PROCEED AND TURN LEFT INTO LEONDALE ROAD DROP OFF PROCEED AND JOIN BESTCHANA ROAD DROP OFF, TURN RIGHT INTO TERRACE ROAD DROP OFF, TURN LEFT INTO PALLISER ROAD DROP OFF, TURN RIGHT INTO TERRACE ROAD DROP OFF, TURN LEFT INTO PALLISER ROAD DROP OFF, TURN RIGHT INTO TERRACE ROAD DROP OFF, TURN LEFT INTO PALLISER ROAD DROP OFF, TURN RIGHT INTO EDENDALE ROAD DROP OFF PROCEED AND JOIN HENDRICK POTGIETER STREET DROP OFF, TURN LEFT INTO VOORTREKKER AVENUE ALONG THE ROUTE DROP OFF AND TURN RIGHT INTO EDENVALE BETSCHANA TAXI RANK.
- 7.1.1.2 EDENVALE EDENMALL TAXI RANK (Origin), PHOMOLONG TAXI RANK (Destination) -GPEMMLETA1521(10009Y1000J600051710)FROM EDENVALE EDENMALL TAXI RANK LOAD, PROCEED AND JOIN EDENDALE ROAD PROCEED AND TURN LEFT INTO PALLISER STREET, PROCEED TURN RIGHT INTO TERRACE ROAD, PROCEED AND TURN LEFT INTO BETSHANA ROAD PROCEED AND JOIN LAURIE ROAD DROP AND LOAD, TURN RIGHT INTO R25, PROCEED AND TURN LEFT INTO ZUURFONTEIN ROAD, PROCEED STRAIGHT, TURN LEFT INTO ALLENDALE ROAD DROP OFF, TURN RIGHT INTO MADUNA STREET DROP OFF PROCEED AND TURN RIGHT INTO PHOMOLONG TAXI RANK DROP OFF AND LOAD. IN RETURN: FROM PHOLOMOLONG TAXI RANK TURN RIGHT INTO SONGO ROAD, TURN RIGHT INTO ZUURFONTEIN ROAD, TURN LEFT INTO R25 PROCEED AND TURN LEFT INTO LEONDALE ROAD DROP OFF PROCEED AND JOIN BESTCHANA ROAD DROP OFF, TURN RIGHT INTO TERRACE ROAD DROP OFF, TURN LEFT INTO PALLISER ROAD DROP OFF, TURN RIGHT INTO EDENDALE ROAD DROP OFF, TURN LEFT INTO PALLISER ROAD DROP OFF, TURN RIGHT INTO EDENDALE ROAD DROP OFF PROCEED AND JOIN HENDRICK POTGIETER STREET DROP OFF, TURN LEFT INTO VOORTREKKER AVENUE ALONG THE ROUTE DROP OFF AND TURN RIGHT INTO EDENVALE EDENDALE MALL TAXI RANK.
- 7.1.1.2 EDENVALE EASTLEIGH COMMUTERS TAXI RANK (Origin), PHOMOLONG TAXI RANK (Destination) -GPEMMLETA1520(10009Y1000J600051709)FROM EDENVALE EASTLEIGH COMMUTERS TAXI RANK LOAD, PROCEED AND JOIN EDENDALE ROAD PROCEED AND TURN LEFT INTO PALLISER STREET, PROCEED TURN RIGHT INTO TERRACE ROAD, PROCEED AND TURN LEFT INTO BETSHANA ROAD PROCEED AND JOIN LAURIE ROAD DROP OFF AND LOAD, TURN RIGHT INTO R25, PROCEED AND TURN LEFT INTO ZUURFONTEIN ROAD, PROCEED STRAIGHT, TURN LEFT INTO ALLENDALE ROAD DROP OFF, TURN RIGHT INTO MADUNA STREET

DROP OFF PROCEED AND TURN RIGHT INTO PHOMOLONG TAXI RANK DROP OFF AND LOAD.

IN RETURN: FROM PHOLOMOLONG TAXI RANK TURN RIGHT INTO SONGO ROAD, TURN RIGHT INTO ZUURFONTEIN ROAD, TURN LEFT INTO R25 PROCEED AND TURN LEFT INTO LEONDALE ROAD DROP OFF PROCEED AND JOIN BESTCHANA ROAD DROP OFF, TURN RIGHT INTO TERRACE ROAD DROP OFF, TURN LEFT INTO PALLISER ROAD DROP OFF, TURN RIGHT INTO EDENDALE ROAD DROP OFF PROCEED AND JOIN HENDRICK POTGIETER STREET DROP OFF, TURN LEFT INTO VOORTREKKER AVENUE ALONG THE ROUTE DROP OFF AND TURN RIGHT INTO EDENVALE EASTLEIGH COMMUTERS TAXI RANK.

- 7.1.1.2 EDENVALE EDENMALL TAXI RANK (Origin), GERMISTON MAIN TAXI RANK (Destination) -GPEMMLETA1515(10009Y1000HU00051707)FROM EDENMALL TAXI RANK LOAD, PROCEED STRAIGHT INTO, VAN RIEBEECK AVENUE, PROCEED AND JOIN SHAMROCK ROAD, DROP OFF LOAD PROCEED AND TURN RIGHT INTO JOHAN ROAD DROP OFF LOAD, PROCEED AND JOIN VICTORIA ROAD DROP OFF, TURN LEFT INTO KNOX STREET DROP OFF, TURN RIGHT INTO RAILWAY STREET DROP OFF AND LOAD, AND TURN RIGHT INTO GERMISTON TAXI RANK DROP OFF AND LOAD, RETURN BACK THE SAME ROUTE TO EDENMALL TAXI RANK.
- 7.1.1.2 (LETHABONG) EDENVALE EASTLEIGH COMMUTERS TAXI RANK (Origin), GERMISTON MAIN TAXI RANK (Destination) - GPEMMLETA1514(10009Y1000HU00051705)FROM (LETHABONG) EDENVALE EASTLEIGH COMMUTERS TAXI RANK LOAD, TURN LEFT INTO MAIN ROAD, PROCEED AND JOIN HORWOOD ROAD TURN LEFT INTO VAN RIEBEECK AVENUE, PROCEED AND JOIN SHAMROCK ROAD DROP OFF AND LOAD, PROCEED AND TURN RIGHT INTO JOHAN ROAD DROP OFF, PROCEED AND JOIN VICTORIA ROAD DROP OFF, TURN LEFT INTO KNOX STREET DROP OFF, TURN RIGHT INTO RAILWAY STREET ALONG THE ROUTE DROP OFF AND LOAD, AND TURN RIGHT INTO GERMISTON TAXI RANK DROP OFF AND LOAD, RETURN BACK THE SAME ROUTE TO (LETHABONG) EASTLEIGH COMMUTERS TAXI RANK.
- 7.1.1.3 EDENVALE JABULA TAXI RANK (Origin), TEMBISA THITENG TAXI RANK (Destination) -GPEMMLETA1513(10009Y1205LZ00051703)FROM EDENVALE JABULA TAXI RANK LOAD, PROCEED AND JOIN VAN RIEBEECK AVENUE PROCEED AND TURN RIGHT INTO TERRECE ROAD PROCEED AND TURN LEFT INTO BETSCHANA ROAD PROCEED AND JOIN LAURIE ROAD, DROP AND LOAD, TURN RIGHT INTO R25, PROCEED AND TURN LEFT INTO ZUURFONTEIN ROAD, PROCEED STRAIGHT AND JOIN ANDREW MAPHETHU ROAD AND DROP OFF, TURN RIGHT INTO TEMBISA THITENG TAXI RANK, DROP OFF AND LOAD RETURN BACK THE SAME ROUTE TO EDENVALE JABULA TAXI RANK.
- 7.1.1.3 EDENVALE BETSCHANA TAXI RANK (Origin), TEMBISA THITENG TAXI RANK (Destination) -GPEMMLETA1512(10009Y1205LZ00051701)FROM EDENVALE BETSCHANA TAXI RANK LOAD, PROCEED AND JOIN BETSCHANA ROAD, PROCEED AND JOIN LAURIE ROAD, DROP AND LOAD, TURN RIGHT INTO R25, PROCEED AND TURN LEFT INTO ZUURFONTEIN ROAD, PROCEED STRAIGHT AND JOIN ANDREW MAPHETHU ROAD AND DROP OFF, TURN RIGHT INTO TEMBISA THITENG TAXI RANK, DROP OFF AND LOAD RETURN BACK THE SAME ROUTE TO EDENVALE BETSCHANA TAXI RANK.
- 1) AOGPGP0114286 2) MG MPANENG 8209045619086 3) 154A ALIKEN ROAD, EDENGLEN, EDENVALE, 1609 2 LETHABONG TAXI ASSOCIATION

4) LGPGP0121230 Transfer of OL

- 6)
- 7.1.) Proposed List of Routes
- 7.1.1.) Minibus taxi-type service
- 7.1.1.1. EDENVALE EDENMALL TAXI RANK (Origin), TEMBISA SWAZI INN TAXI RANK (Destination) -GPEMMLETA1507(10009Y1205LZ00051686)FROM EDENVAL EDENMALL TAXI RANK LOAD, PROCEED AND JOIN VOORTREKKER AVENUE PROCEED AND TURN RIGHT INTO HEDRICK POTGIETER STREET, PROCEED AND JOIN ENDENDALE ROAD, PROCEED AND TURN LEFT INTO PALLISER ROAD, PROCEED AND TURN RIGHT INTO TERRECE ROAD PROCEED TURN LEFT INTO BETSHCHANA PROCEED AND JOIN LAURIE ROAD DROP AND LOAD, TURN RIGHT INTO R25, PROCEED AND TURN LEFT INTO ZUURFONTEIN ROAD, PROCEED STRAIGHT AND JOIN ANDREW MAPHETHU ROAD AND DROP OFF, TURN LEFT INTO JOHN NKADIMENG DROP OFF, TURN RIGHT INTO MAMASHIANOKE DRIVE DROP OFF, TURN LEFT INTO JOHN NYANGA DRIVE DROP OFF, PROCEED STRAIGHT INTO TEMBISA SWAZI INN TAXI RANK DROP OFF AND LOAD, RETURN BACK THE SAME ROUTE TO EDENVALE EDENMALL TAXI RANK.

5) 1 x 15 (Seating)

Gazette Number: GPG110 (09 Apr 2014)

7.1.1.2. EDENVALE EASTLEIGH COMMUTERS TAXI RANK (Origin), TEMBISA SWAZI INN TAXI RANK (Destination) -GPEMMLETA1506(10009Y1205LZ00051683)FROM EDENVALE EASTLEIGH COMMUTERS TAXI RANK LOAD, PROCEED AND JOIN EDENDALE ROAD PROCEED AND TURN LEFT INTO PALLISER STREET, PROCEED TURN RIGHT INTO TERRACE ROAD, PROCEED AND TURN LEFT INTO BETSHANA ROAD PROCEED AND JOIN LAURIE

ROAD DROP AND LOAD, TURN RIGHT INTO R25, PROCEED AND TURN LEFT INTO ZUURFONTEIN ROAD, PROCEED STRAIGHT AND JOIN ANDREW MAPHETHU ROAD AND DROP OFF, TURN LEFT INTO JOHN NKADIMENG DROP OFF, TURN RIGHT INTO MAMASHIANOKE DRIVE DROP OFF, TURN LEFT INTO JOHN NYANGA DRIVE DROP OFF, PROCEED STRAIGHT INTO TEMBISA SWAZI INN TAXI RANK DROP OFF AND LOAD, RETURN BACK THE SAME ROUTE TO EDENVALE EASTLEIGH COMMUTERS TAXI RANK.

- 7.1.1.3. EDENVALE JABULA TAXI RANK (Origin), TEMBISA ESIVANABAQCA BUS STOP TEMPORARY ALLOCATED TAXI RANK (Destination) - GPEMMLETA1505(10009Y1205LZ00051680)FROM EDENVALE JABULA TAXI RANK LOAD, PROCEED AND JOIN VAN RIEBEECK AVENUE PROCEED AND TURN RIGHT INTO TERRECE ROAD PROCEED AND TURN LEFT INTO BETSCHANA ROAD PROCEED AND JOIN LAURIE ROAD, DROP AND LOAD, TURN RIGHT INTO R25, PROCEED AND TURN LEFT INTO ZUURFONTEIN ROAD, PROCEED STRAIGHT AND JOIN ANDREW MAPHETHU ROAD AND DROP OFF, TURN RIGHT AND PASS TEMBISA THITENG TAXI RANK DROP OFF, TURN RIGHT INTO BENJAMEN NTLHANE DRIVE DROP OFF, TURN LEFT INTO SEPHANIA MATHEBULA DRIVE DROP OFF, PROCEED STRIAGHT INTO ESIVANABAQCA BUS STOP TEMPORARY ALLOCATED TAXI RANK, DROP OFF AND LOAD RETURN BACK THE SAME ROUTE TO EDENVALE JABULA TAXI RANK.
- 7.1.1.4. EDENVALE BETSCHANA TAXI RANK (Origin), TEMBISA ESIVANABAQCA BUS STOP TEMPORARY ALLOCATED TAXI RANK (Destination) - GPEMMLETA1504(10009Y1205LZ00051678)FROM EDENVALE BETSCHANA TAXI RANK LOAD, PROCEED AND JOIN BETSCHANA ROAD, PROCEED AND JOIN LAURIE ROAD, DROP AND LOAD, TURN RIGHT INTO R25, PROCEED AND TURN LEFT INTO ZUURFONTEIN ROAD, PROCEED STRAIGHT AND JOIN ANDREW MAPHETHU ROAD AND DROP OFF, TURN RIGHT AND PASS TEMBISA THITENG TAXI RANK DROP OFF, TURN RIGHT INTO BENJAMEN NTLHANE DRIVE DROP OFF, TURN LEFT INTO SEPHANIA MATHEBULA DRIVE DROP OFF, PROCEED STRIAGHT INTO ESIVANABAQCA BUS STOP TEMPORARY ALLOCATED TAXI RANK, DROP OFF AND LOAD RETURN BACK THE SAME ROUTE TO EDENVALE BETSCHANA TAXI RANK.
- 7.1.1.5. EDENVALE EDENMALL TAXI RANK (Origin), TEMBISA ESIVANABAQCA BUS STOP TEMPORARY ALLOCATED TAXI RANK (Destination) - GPEMMLETA1503(10009Y1205LZ00051677)FROM EDENVALE EDENMALL TAXI RANK LOAD, PROCEED AND JOIN VOORTREKKER AVENUE PROCEED AND TURN RIGHT INTO HEDRICK POTGIETER STREET, PROCEED AND JOIN ENDENDALE ROAD, PROCEED AND TURN LEFT INTO PALLISER ROAD, PROCEED AND TURN RIGHT INTO TERRECE ROAD PROCEED TURN LEFT INTO BETSHCHANA PROCEED AND JOIN LAURIE ROAD DROP AND LOAD, TURN RIGHT INTO R25, PROCEED AND TURN LEFT INTO ZUURFONTEIN ROAD, PROCEED STRAIGHT AND JOIN ANDREW MAPHETHU ROAD AND DROP OFF, TURN RIGHT AND PASS TEMBISA THITENG TAXI RANK DROP OFF, TURN RIGHT INTO BENJAMEN NTLHANE DRIVE DROP OFF, TURN LEFT INTO SEPHANIA MATHEBULA DRIVE DROP OFF, PROCEED STRIAGHT INTO ESIVANABAQCA BUS STOP TEMPORARY ALLOCATED TAXI RANK, DROP OFF AND LOAD RETURN BACK THE SAME ROUTE TO EDENDALE MALL TAXI RANK.
- 7.1.1.6. EDENVALE EASTLEIGH COMMUTERS TAXI RANK (Origin), TEMBISA ESIVANABAQCA BUS STOP TEMPORARY ALLOCATED TAXI RANK (Destination) - GPEMMLETA1502(10009Y1205LZ00051675)FROM EDENVALE EASTLEIGH COMMUTERS TAXI RANK LOAD, PROCEED AND JOIN EDENDALE ROAD PROCEED AND TURN LEFT INTO PALLISER STREET, PROCEED TURN RIGHT INTO TERRACE ROAD, PROCEED AND TURN LEFT INTO BETSHANA ROAD PROCEED AND JOIN LAURIE ROAD DROP AND LOAD, TURN RIGHT INTO R25, PROCEED AND TURN LEFT INTO ZUURFONTEIN ROAD, PROCEED STRAIGHT AND JOIN ANDREW MAPHETHU ROAD AND DROP OFF, TURN RIGHT AND PASS TEMBISA THITENG TAXI RANK DROP OFF, TURN RIGHT INTO BENJAMEN NTLHANE DRIVE DROP OFF, TURN LEFT INTO SEPHANIA MATHEBULA DRIVE DROP OFF, PROCEED STRIAGHT INTO ESIVANABAQCA BUS STOP TEMPORARY ALLOCATED TAXI RANK, DROP OFF AND LOAD RETURN BACK THE SAME ROUTE TO EDENVALE EASTLEIGH COMMUTERS TAXI RANK.
- 7.1.1.7. EDENVALE EASTLEIGH COMMUTERS TAXI RANK (Origin), JOHANNESBURG KRUIS STREET TEMPORARY ALLOCATED TAXI RANK (Destination) - GPEMMLETA1501(10009Y1001KS10051674)FROM EDENVALE EASTLEIGH COMMUTERS TAXI RANK LOAD, TURN RIGHT INTO HENDRICK POTGIETER STREET PROCEED INTO VAN RIEBEECK AVENUE, TURN RIGHT INTO R25 PROCEED STRAIGHT, PROCEED AND JOIN KITCHENER AVENUE AND DROP OFF, PROCEED AND PASS JEPPE POLICE STATION DROP OFF, PROCEED STRAIGHT INTO COMMISSIONER STREET DROP OFF, TURN RIGHT INTO TROYE STREET DROP OFF, PROCEED AND TURN LEFT INTO PRITCHARD STREET PROCEED AND TURN LEFT INTO KRUIS STREET TEMPORARY ALLOCATED TAXI RANK DROP OFF AND LOAD. IN RETURN: FROM KRUIS STREET TEMPORARY ALLOCATED TAXI RANK, TURN LEFT INTO MARKET STREET PROCEED AND PASS JEPPE POLICE STATION PROCEED AND JOIN KITCHNER AVENU PROCEED AND JOIN PROCEED STRAIGHT AND TURN LEFT INTO VAN BEREFEK AVENU PROCEED AND JOIN
 - PROCEED AND PASS JEPPE POLICE STATION PROCEED AND JOIN KITCHNER AVENU PROCEED AND JOIN R25, PROCEED STRAIGHT AND TURN LEFT INTO VAN RIEBEECK AVENUE PROCEED AND TURN RIGHT INTO HOMESTEAD ROAD PROCEED AND TURN LEFT INTO MAIN ROAD PROCEED STRAIGHT INTO EASTGHLEIGH TAXI RANK.
- 7.1.1.8. EDENVALE BETSCHANA TAXI RANK (Origin), TEMBISA SWAZI INN TAXI RANK (Destination) -GPEMMLETA1508(10009Y1205LZ00051689)FROM EDENVALE BETSHCHANA TAXI RANK LOAD, PROCEED AND

JOIN BETSCHANA ROAD, PROCEED AND JOIN LAURIE ROAD, DROP AND LOAD, TURN RIGHT INTO R25, PROCEED AND TURN LEFT INTO ZUURFONTEIN ROAD, PROCEED STRAIGHT AND JOIN ANDREW MAPHETHU ROAD AND DROP OFF, TURN LEFT INTO JOHN NKADIMENG DROP OFF, TURN RIGHT INTO MAMASHIANOKE DRIVE DROP OFF, TURN LEFT INTO JOHN NYANGA DRIVE DROP OFF, PROCEED STRAIGHT INTO TEMBISA SWAZI INN TAXI RANK DROP OFF AND LOAD, RETURN BACK THE SAME ROUTE TO EDENVALE BETSCHANA TAXI RANK.

- 7.1.1.9. EDENVALE JABULA TAXI RANK (Origin), TEMBISA SWAZI INN TAXI RANK (Destination) -GPEMMLETA1509(10009Y1205LZ00051694)FROM EDENVALE JABULA TAXI RANK LOAD, PROCEED AND JOIN VAN RIEBEECK AVENUE PROCEED AND TURN RIGHT INTO TERRECE ROAD PROCEED AND TURN LEFT INTO BETSCHANA ROAD PROCEED AND JOIN LAURIE ROAD, DROP AND LOAD, TURN RIGHT INTO R25, PROCEED AND TURN LEFT INTO ZUURFONTEIN ROAD, PROCEED STRAIGHT AND JOIN ANDREW MAPHETHU ROAD AND DROP OFF, TURN LEFT INTO JOHN NKADIMENG DROP OFF, TURN RIGHT INTO MAMASHIANOKE DRIVE DROP OFF, TURN LEFT INTO JOHN NYANGA DRIVE DROP OFF, PROCEED STRAIGHT INTO TEMBISA SWAZI INN TAXI RANK DROP OFF AND LOAD, RETURN BACK THE SAME ROUTE TO EDENVALE JABULA TAXI RANK.
- 7.1.1.1 EDENVALE EDENMALL TAXI RANK (Origin), TEMBISA THITENG TAXI RANK (Destination) -GPEMMLETA1510(10009Y1205LZ00051697)FROM EDENVALE EASTLEIGH COMMUTERS TAXI RANK LOAD, PROCEED AND JOIN EDENDALE ROAD PROCEED AND TURN LEFT INTO PALLISER STREET, PROCEED TURN RIGHT INTO TERRACE ROAD, PROCEED AND TURN LEFT INTO BETSHANA ROAD PROCEED AND JOIN LAURIE ROAD DROP AND LOAD, TURN RIGHT INTO R25, PROCEED AND TURN LEFT INTO ZUURFONTEIN ROAD, PROCEED STRAIGHT AND JOIN ANDREW MAPHETHU ROAD AND DROP OFF, TURN RIGHT INTO TEMBISA THITENG TAXI RANK, DROP OFF AND LOAD RETURN BACK THE SAME ROUTE TO EDENVALE EASTLEIGH COMMUTERS TAXI RANK.
- 7.1.1.1 EDENVALE EDENMALL TAXI RANK (Origin), TEMBISA THITENG TAXI RANK (Destination) -GPEMMLETA1511(10009Y1205LZ00051699)FROM EDENMALL TAXI RANK LOAD, PROCEED AND JOIN VOORTREKKER AVENUE PROCEED AND TURN RIGHT INTO HEDRICK POTGIETER STREET, PROCEED AND JOIN ENDENDALE ROAD, PROCEED AND TURN LEFT INTO PALLISER ROAD, PROCEED AND TURN RIGHT INTO TERRECE ROAD PROCEED TURN LEFT INTO BETSHCHANA PROCEED AND JOIN LAURIE ROAD DROP AND LOAD TURN RIGHT INTO R25, PROCEED AND TURN LEFT INTO ZUURFONTEIN ROAD, PROCEED STRAIGHT AND JOIN ANDREW MAPHETHU ROAD AND DROP OFF, TURN RIGHT INTO TEMBISA THITENG TAXI RANK, DROP OFF AND LOAD RETURN BACK THE SAME ROUTE TO EDENVALE EDENMALL TAXI RANK.
- 7.1.1.1 EDENVALE BETSCHANA TAXI RANK (Origin), TEMBISA THITENG TAXI RANK (Destination) -GPEMMLETA1512(10009Y1205LZ00051701)FROM EDENVALE BETSCHANA TAXI RANK LOAD, PROCEED AND JOIN BETSCHANA ROAD, PROCEED AND JOIN LAURIE ROAD, DROP AND LOAD, TURN RIGHT INTO R25, PROCEED AND TURN LEFT INTO ZUURFONTEIN ROAD, PROCEED STRAIGHT AND JOIN ANDREW MAPHETHU ROAD AND DROP OFF, TURN RIGHT INTO TEMBISA THITENG TAXI RANK, DROP OFF AND LOAD RETURN BACK THE SAME ROUTE TO EDENVALE BETSCHANA TAXI RANK.
- 7.1.1.1 EDENVALE JABULA TAXI RANK (Origin), TEMBISA THITENG TAXI RANK (Destination) -GPEMMLETA1513(10009Y1205LZ00051703)FROM EDENVALE JABULA TAXI RANK LOAD, PROCEED AND JOIN VAN RIEBEECK AVENUE PROCEED AND TURN RIGHT INTO TERRECE ROAD PROCEED AND TURN LEFT INTO BETSCHANA ROAD PROCEED AND JOIN LAURIE ROAD, DROP AND LOAD, TURN RIGHT INTO R25, PROCEED AND TURN LEFT INTO ZUURFONTEIN ROAD, PROCEED STRAIGHT AND JOIN ANDREW MAPHETHU ROAD AND DROP OFF, TURN RIGHT INTO TEMBISA THITENG TAXI RANK, DROP OFF AND LOAD RETURN BACK THE SAME ROUTE TO EDENVALE JABULA TAXI RANK.
- 7.1.1.1 (LETHABONG) EDENVALE EASTLEIGH COMMUTERS TAXI RANK (Origin), GERMISTON MAIN TAXI RANK (Destination) - GPEMMLETA1514(10009Y1000HU00051705)FROM (LETHABONG) EDENVALE EASTLEIGH COMMUTERS TAXI RANK LOAD, TURN LEFT INTO MAIN ROAD, PROCEED AND JOIN HORWOOD ROAD TURN LEFT INTO VAN RIEBEECK AVENUE, PROCEED AND JOIN SHAMROCK ROAD DROP OFF AND LOAD, PROCEED AND TURN RIGHT INTO JOHAN ROAD DROP OFF, PROCEED AND JOIN VICTORIA ROAD DROP OFF, TURN LEFT INTO KNOX STREET DROP OFF, TURN RIGHT INTO RAILWAY STREET ALONG THE ROUTE DROP OFF AND LOAD, AND TURN RIGHT INTO GERMISTON TAXI RANK DROP OFF AND LOAD, RETURN BACK THE SAME ROUTE TO (LETHABONG) EASTLEIGH COMMUTERS TAXI RANK.
- 7.1.1.1 EDENVALE EDENMALL TAXI RANK (Origin), GERMISTON MAIN TAXI RANK (Destination) -GPEMMLETA1515(10009Y1000HU00051707)FROM EDENMALL TAXI RANK LOAD, PROCEED STRAIGHT INTO, VAN RIEBEECK AVENUE, PROCEED AND JOIN SHAMROCK ROAD, DROP OFF LOAD PROCEED AND TURN RIGHT INTO JOHAN ROAD DROP OFF LOAD, PROCEED AND JOIN VICTORIA ROAD DROP OFF, TURN LEFT INTO KNOX STREET DROP OFF, TURN RIGHT INTO RAILWAY STREET DROP OFF AND LOAD, AND TURN RIGHT INTO GERMISTON TAXI RANK DROP OFF AND LOAD, RETURN BACK THE SAME ROUTE TO EDENMALL TAXI RANK.

7.1.1.1 EDENVALE EASTLEIGH COMMUTERS TAXI RANK (Origin), PHOMOLONG TAXI RANK (Destination) -GPEMMLETA1520(10009Y1000J600051709)FROM EDENVALE EASTLEIGH COMMUTERS TAXI RANK LOAD, PROCEED AND JOIN EDENDALE ROAD PROCEED AND TURN LEFT INTO PALLISER STREET, PROCEED TURN RIGHT INTO TERRACE ROAD, PROCEED AND TURN LEFT INTO BETSHANA ROAD PROCEED AND JOIN LAURIE ROAD DROP OFF AND LOAD, TURN RIGHT INTO R25, PROCEED AND TURN LEFT INTO ZUURFONTEIN ROAD, PROCEED STRAIGHT, TURN LEFT INTO ALLENDALE ROAD DROP OFF, TURN RIGHT INTO MADUNA STREET DROP OFF PROCEED AND TURN RIGHT INTO PHOMOLONG TAXI RANK DROP OFF AND LOAD.

IN RETURN: FROM PHOLOMOLONG TAXI RANK TURN RIGHT INTO SONGO ROAD, TURN RIGHT INTO ZUURFONTEIN ROAD, TURN LEFT INTO R25 PROCEED AND TURN LEFT INTO LEONDALE ROAD DROP OFF PROCEED AND JOIN BESTCHANA ROAD DROP OFF, TURN RIGHT INTO TERRACE ROAD DROP OFF, TURN LEFT INTO PALLISER ROAD DROP OFF, TURN RIGHT INTO EDENDALE ROAD DROP OFF PROCEED AND JOIN HENDRICK POTGIETER STREET DROP OFF, TURN LEFT INTO VOORTREKKER AVENUE ALONG THE ROUTE DROP OFF AND TURN RIGHT INTO EDENVALE EASTLEIGH COMMUTERS TAXI RANK.

7.1.1.1 EDENVALE EDENMALL TAXI RANK (Origin), PHOMOLONG TAXI RANK (Destination) -

GPEMMLETA1521(10009Y1000J600051710)FROM EDENVALE EDENMALL TAXI RANK LOAD, PROCEED AND JOIN EDENDALE ROAD PROCEED AND TURN LEFT INTO PALLISER STREET, PROCEED TURN RIGHT INTO TERRACE ROAD, PROCEED AND TURN LEFT INTO BETSHANA ROAD PROCEED AND JOIN LAURIE ROAD DROP AND LOAD, TURN RIGHT INTO R25, PROCEED AND TURN LEFT INTO ZUURFONTEIN ROAD, PROCEED STRAIGHT, TURN LEFT INTO ALLENDALE ROAD DROP OFF, TURN RIGHT INTO MADUNA STREET DROP OFF PROCEED AND TURN RIGHT INTO PHOMOLONG TAXI RANK DROP OFF AND LOAD. IN RETURN: FROM PHOLOMOLONG TAXI RANK TURN RIGHT INTO SONGO ROAD, TURN RIGHT INTO ZUURFONTEIN ROAD, TURN LEFT INTO R25 PROCEED AND TURN LEFT INTO LEONDALE ROAD DROP OFF PROCEED AND JOIN BESTCHANA ROAD DROP OFF, TURN RIGHT INTO TERRACE ROAD DROP OFF, TURN LEFT INTO PALLISER ROAD DROP OFF, TURN RIGHT INTO EDENDALE ROAD DROP OFF, TURN LEFT INTO PALLISER ROAD DROP OFF, TURN RIGHT INTO EDENDALE ROAD DROP OFF PROCEED AND JOIN HENDRICK POTGIETER STREET DROP OFF, TURN LEFT INTO VOORTREKKER AVENUE ALONG THE ROUTE DROP OFF AND TURN RIGHT INTO EDENVALE EDENDALE MALL TAXI RANK.

7.1.1.1 EDENVALE BETSCHANA TAXI RANK (Origin), PHOMOLONG TAXI RANK (Destination) -GPEMMLETA1522(10009Y1000J600051711)FROM BETSCHANA TAXI RANK LOAD, PROCEED AND JOIN VOORTREKKER AVENUE PROCEED AND TURN RIGHT INTO HEDRICK POTGIETER STREET, PROCEED AND JOIN ENDENDALE ROAD, PROCEED AND TURN LEFT INTO PALLISER ROAD, PROCEED AND TURN RIGHT INTO TERRECE ROAD PROCEED TURN LEFT INTO BETSHCHANA PROCEED AND JOIN LAURIE ROAD DROP AND LOAD, TURN RIGHT INTO R25, PROCEED AND TURN LEFT INTO ZUURFONTEIN ROAD, PROCEED STRAIGHT, TURN LEFT INTO ALLENDALE ROAD DROP OFF, TURN RIGHT INTO MADUNA STREET DROP OFF PROCEED AND TURN RIGHT INTO PHOMOLONG TAXI RANK DROP OFF AND LOAD. IN RETURN: FROM PHOLOMOLONG TAXI RANK TURN RIGHT INTO SONGO ROAD, TURN RIGHT INTO ZUURFONTEIN ROAD, TURN LEFT INTO R25 PROCEED AND TURN LEFT INTO LEONDALE ROAD DROP OFF PROCEED AND JOIN BESTCHANA ROAD DROP OFF, TURN RIGHT INTO TERRACE ROAD DROP OFF, TURN LEFT INTO PALLISER ROAD DROP OFF, TURN RIGHT INTO TERRACE ROAD DROP OFF, TURN LEFT INTO PALLISER ROAD DROP OFF, TURN RIGHT INTO TERRACE ROAD DROP OFF, TURN LEFT INTO PALLISER ROAD DROP OFF, TURN RIGHT INTO DEONDALE ROAD DROP OFF, TURN LEFT INTO PALLISER ROAD DROP OFF, TURN RIGHT INTO DEONDALE ROAD DROP OFF, TURN LEFT INTO PALLISER ROAD DROP OFF, TURN LEFT INTO VOORTREKKER AVENUE ALONG THE ROUTE DROP OFF AND TURN RIGHT INTO EDENVALE BETSCHANA TAXI RANK.

7.1.1.1 EDENVALE JABULA TAXI RANK (Origin), PHOMOLONG TAXI RANK (Destination) -GPEMMLETA1523(10009Y1000J600051712)FROM EDENVALE JABULA TAXI RANK LOAD, PROCEED AND JOIN VAN RIEBEECK AVENUE PROCEED AND TURN RIGHT INTO TERRECE ROAD PROCEED AND TURN LEFT INTO BETSCHANA ROAD PROCEED AND JOIN LAURIE ROAD, DROP AND LOAD, TURN RIGHT INTO R25, PROCEED AND TURN LEFT INTO ZUURFONTEIN ROAD, PROCEED STRAIGHT, TURN LEFT INTO ALLENDALE ROAD DROP OFF, TURN RIGHT INTO MADUNA STREET DROP OFF PROCEED AND TURN RIGHT INTO PHOMOLONG TAXI RANK DROP OFF AND LOAD.
IN RETURN: FROM PHOMOLONG TAXI RANK TURN RIGHT INTO SONGO ROAD, TURN RIGHT INTO ZUURFONTEIN ROAD, TURN LEFT INTO R25 PROCEED AND TURN LEFT INTO LEONDALE ROAD DROP OFF PROCEED AND JOIN BESTCHANA ROAD DROP OFF, TURN RIGHT INTO TERRACE ROAD DROP OFF, TURN LEFT INTO PALLISER ROAD DROP OFF, TURN RIGHT INTO EDENDALE ROAD DROP OFF PROCEED AND JOIN HENDRICK POTGIETER STREET DROP OFF, TURN LEFT INTO VOORTREKKER AVENUE ALONG THE ROUTE DROP OFF AND TURN RIGHT INTO EDENVALE JABULA TAXI RANK.

7.1.1.2 TEMBISA THITENG TAXI RANK (Origin), GERMISTON MAIN TAXI RANK (Destination) -

GPEMMLETA1524(1205LZ1000HW00051713)FROM TEMBISA THITENG TAXI RANK LOAD, PROCEED STRAIGHT AND JOIN ANDREW MAPHETHU DRIVE, PROCEED STRAIGHT AND JOIN ZUURFONTEIN ROAD ALONG THE ROUTE DROP OFF AND LOAD, PROCEED STRAIGHT AND JOIN ISANDO ROAD, TURN RIGHT INTO BRABAZON ROAD AND TURN LEFT INTO SHELTON ROAD AND TURN RIGHT INTO HERMAN ROAD ALONG THE ROUTE DROP OFF AND LOAD, PROCEED AND TURN LEFT INTO VAN RIEBEECK AVENUE PROCEED AND JOIN SHAMROCK STREET DROP OFF AND LOAD, TURN RIGHT INTO JOHAN RISSIK STREET DROP OFF, TURN LEFT INTO VICTORIA STREET DROP OFF, TURN LEFT INTO KNOX STREET DROP OFF, TURN RIGHT INTO RAILWAY STREET DROP OFF, TURN LEFT INTO GERMISTON TAXI RANK DROP OFF AND LOAD. RETURN BACK THE

SAME ROUTE TO TEMBISA THITENG TAXI RANK.

- 7.1.1.2 TEMBISA THITENG TAXI RANK (Origin), MEADOWDALE HYPERAMA SHOPPING CENTRE TAXI RANK (Destination) - GPEMMLETA1525(1205LZ1000HW00051714)FROM TEMBISA THITENG TAXI RANK LOAD, TURN LEFT INTO ANDREW MAPHETHU STREET, PROCEED AND JOIN ZUURFONTEIN ROAD DROP OFF AND LOAD, PROCEED AND JOIN ISANDO ROAD TURN RIGHT INTO ELECTRON ROAD, PROCEED INTO HERMAN STREET DROP OFF PROCEED STRAIGHT INTO MEADOWDALE HYPERAMA SHOPPING CENTRE TAXI RANK DROP OFF AND LOAD RETURN BACK THE SAME ROUTE TO TEMBISA THITENG TAXI RANK.
- 7.1.1.2 TEMBISA THITENG TAXI RANK (Origin), MODDERFONTEIN TAXI RANK (Destination) -GPEMMLETA1526(1000J61203EF00051715)FROM TEMBISA THITENG TAXI RANK LOAD, TURN LEFT INTO ANDREW MAPHETHU STREET PROCEED AND JOIN ZUURFONTEIN ROAD DROP OFF AND LOAD, TURN LEFT INTO R25, TURN RIGHT INTO VALLEY ROAD DROP OFF AND LOAD, PROCEED AND JOIN ANZWERY ROAD DROP OFF AND LOAD, PROCEED AND JOIN CENTENARY ROAD DROP OFF AND LOAD, PROCEED AND JOIN JOHANNESBURG ROAD DROP OFF AND LOAD, TURN RIGHT INTO HEREFORD ROAD DROP OFF AND LOAD, TURN LEFT INTO LONG MEADOW BLVD, PROCEED TURN LEFT INTO MODDERFONTEIN ROAD R25, PROCEED AND TURN LEFT INTO JOHANNESBURG ROAD, PROCEED AND JOIN CENTENARY ROAD TURN LEFT INTO HEREF INTO MODDERFONTEIN ROAD R25, PROCEED AND TURN LEFT INTO JOHANNESBURG ROAD, PROCEED AND JOIN CENTENARY ROAD TURN LEFT INTO HIGH STREET PROCEED AND TURN LEFT INTO, AND JOIN VELD STREET PROCEED STRAIGHT INTO MODDERFONTEIN TAXI RANK DROP OFF AND LOAD, RETURN BACK THE SAME ROUTE TO TEMBISA THITENG TAXI RANK.
- 7.1.1.2 PHOMOLONG TAXI RANK (Origin), MODDERFONTEIN TAXI RANK (Destination) -GPEMMLETA1526A1(1000J61203EF00051716)FROM PHOMOLONG TAXI RANK LOAD, TURN LEFT INTO ANDREW MAPHETHU STREET PROCEED AND JOIN ZUURFONTEIN ROAD DROP OFF AND LOAD, TURN LEFT INTO R25, TURN RIGHT INTO VALLEY ROAD DROP OFF AND LOAD, PROCEED AND JOIN ANZWERY ROAD DROP OFF AND LOAD, PROCEED AND JOIN CENTENARY ROAD DROP OFF AND LOAD, PROCEED AND JOIN JOHANNESBURG ROAD DROP OFF AND LOAD, TURN RIGHT INTO HEREFORD ROAD DROP OFF AND LOAD, TURN LEFT INTO LONG MEADOW BLVD, PROCEED TURN LEFT INTO MODDERFONTEIN ROAD R25, PROCEED AND TURN LEFT INTO JOHANNESBURG ROAD, PROCEED AND JOIN CENTENARY ROAD TURN LEFT INTO HIGH STREET PROCEED AND TURN LEFT INTO, AND JOIN VELD STREET PROCEED STRAIGHT INTO MODDERFONTEIN TAXI RANK DROP OFF AND LOAD, RETURN BACK THE SAME ROUTE TO PHOMOLONG TAXI RANK.
- 7.1.1.2 (LETHABONG) EDENVALE EASTLEIGH COMMUTERS TAXI RANK (Origin), IVORY PARK EXTENSION 2 (EMTHONJENI TAXI RANK) EXTENSION 3 KOPANONG TAXI RANK (Destination) -GPEMMLETA1527(10009Y1205LX10051717)FROM EDENVALE EASTLEIGH COMMUTERS TAXI RANK LOAD, PROCEED AND JOIN EDENDALE ROAD PROCEED AND TURN LEFT INTO PALLISER STREET, PROCEED TURN RIGHT INTO TERRACE ROAD, PROCEED AND TURN LEFT INTO BETSHANA ROAD PROCEED AND JOIN LAURIE ROAD DROP OFF AND LOAD, TURN RIGHT INTO R25 PROCEED AND TURN LEFT INTO ZUURFONTEIN ROAD DROP OFF AND LOAD, TURN LEFT INTO ALLENDALE ROAD DROP OFF AND LOAD, PROCEED AND TURN RIGHT INTO REPUBLIC ROAD DROP OFF AND LOAD, PROCEED STRAIGHT AND JOIN MODDERFONTEIN ROAD DROP OFF AND LOAD, PROCEED AND JOIN FALCONPATREL ROAD DROP OFF AND LOAD PROCEED STRAIGHT INTO IVORY PARK EXTENISON 3 KOPANONG TAXI RANK DROP OFF AND LOAD, RETURN BACK THE SAME ROUTE UNTIL MODDERFONTEIN ROAD, TURN LEFT INTO ANGEL FISH DRIVE DROP OFF AND LOAD, PROCEED STRAIGHT INTO IVORY PARK EXTENSION 2 EMTHONJENI TAXI RANK DROP OFF AND LOAD, RETURN BACK THE SAME ROUTE TO ALL THESE DEPARTURE POINTS.
- 7.1.1.2 EDENVALE EDENMALL TAXI RANK (Origin), IVORY PARK EXTENSION 2 (EMTHONJENI TAXI RANK) EXTENSION 3 KOPANONG TAXI RANK (Destination) - GPEMMLETA1528(10009Y1000JK10051718)FROM EDENVALE EDENMALL TAXI RANK LOAD, PROCEED AND JOIN EDENDALE ROAD PROCEED AND TURN LEFT INTO PALLISER STREET, PROCEED TURN RIGHT INTO TERRACE ROAD, PROCEED AND TURN LEFT INTO BETSHANA ROAD PROCEED AND JOIN LAURIE ROAD DROP AND LOAD, TURN RIGHT INTO R25 PROCEED AND TURN LEFT INTO ZUURFONTEIN ROAD DROP OFF AND LOAD, TURN LEFT INTO ALLENDALE ROAD DROP OFF AND LOAD, PROCEED AND TURN RIGHT INTO REPUBLIC ROAD DROP OFF AND LOAD, PROCEED STRAIGHT AND JOIN MODDERFONTEIN ROAD DROP OFF AND LOAD, PROCEED AND JOIN FALCONPATREL ROAD DROP OFF AND LOAD PROCEED STRAIGHT INTO IVORY PARK EXTENSION 3 KOPANONG TAXI RANK DROP OFF AND LOAD, RETURN BACK THE SAME ROUTE UNTIL MODDERFONTEIN ROAD, TURN LEFT INTO ANGEL FISH DRIVE DROP OFF AND LOAD, PROCEED STRAIGHT INTO IVORY PARK EXTENSION 2 EMTHONJENI TAXI RANK DROP OFF AND LOAD, RETURN BACK THE SAME ROUTE TO EDENVALE EDENMALL TAXI RANK.
- 7.1.1.2 EDENVALE BETSCHANA TAXI RANK (Origin), IVORY PARK EXTENSION 2 (EMTHONJENI TAXI RANK) EXTENSION 3 KOPANONG TAXI RANK (Destination) - GPEMM(LETA)1529(10009Y1000JJ10051719)FROM BETSCHANA TAXI RANK LOAD, PROCEED AND JOIN VOORTREKKER AVENUE PROCEED AND TURN RIGHT INTO HEDRICK POTGIETER STREET, PROCEED AND JOIN ENDENDALE ROAD, PROCEED AND TURN LEFT INTO PALLISER ROAD, PROCEED AND TURN RIGHT INTO TERRECE ROAD PROCEED TURN LEFT INTO BETSCHANA PROCEED AND JOIN LAURIE ROAD DROP AND LOAD, TURN RIGHT INTO R25 PROCEED AND TURN LEFT INTO ZUURFONTEIN ROAD DROP OFF AND LOAD, TURN LEFT INTO ALLENDALE ROAD DROP OFF AND LOAD, PROCEED AND TURN RIGHT INTO REPUBLIC ROAD DROP OFF AND LOAD, PROCEED STRAIGHT AND JOIN MODDERFONTEIN ROAD DROP OFF AND LOAD, PROCEED AND JOIN FALCONPATREL ROAD DROP OFF AND 15

LOAD PROCEED STRAIGHT INTO IVORY PARK EXTENISON 3 KOPANONG TAXI RANK DROP OFF AND LOAD, RETURN BACK THE SAME ROUTE UNTIL MODDERFONTEIN ROAD, TURN LEFT INTO ANGEL FISH DRIVE DROP OFF AND LOAD, PROCEED STRAIGHT INTO IVORY PARK EXTENSION 2 EMTHONJENI TAXI RANK DROP OFF AND LOAD, RETURN BACK THE SAME ROUTE TO EDENVALE BETSCHANA TAXI RANK.

- 7.1.1.2 EDENVALE JABULA TAXI RANK (Origin), IVORY PARK EXTENSION 2 (EMTHONJENI TAXI RANK) EXTENSION 3 KOPANONG TAXI RANK (Destination) - GPEMMLETA1530(10009Y1000JJ10051720)FROM EDENVALE JABULA TAXI RANK LOAD, PROCEED AND JOIN VAN RIEBEECK AVENUE PROCEED AND TURN RIGHT INTO TERRECE ROAD PROCEED AND TURN LEFT INTO BETSCHANA ROAD PROCEED AND JOIN LAURIE ROAD, DROP AND LOAD, TURN RIGHT INTO R25 PROCEED AND TURN LEFT INTO ZUURFONTEIN ROAD DROP OFF AND LOAD, TURN LEFT INTO ALLENDALE ROAD DROP OFF AND LOAD, PROCEED AND TURN RIGHT INTO REPUBLIC ROAD DROP OFF AND LOAD, PROCEED STRAIGHT AND JOIN MODDERFONTEIN ROAD DROP OFF AND LOAD, PROCEED AND JOIN FALCONPATREL ROAD DROP OFF AND LOAD PROCEED STRAIGHT INTO IVORY PARK EXTENSION 3 KOPANONG TAXI RANK DROP OFF AND LOAD,AND RETURN BACK THE SAME ROUTE UNTIL MODDERFONTEIN ROAD, TURN LEFT INTO ANGEL FISH DRIVE DROP OFF AND LOAD, PROCEED STRAIGHT INTO IVORY PARK EXTENSION 2 EMTHONJENI TAXI RANK DROP OFF AND LOAD, RETURN BACK THE SAME ROUTE TO EDENVALE JABULA TAXI RANK.
- 7.1.1.2 BETSCHANA TAXI RANK (Origin), GERMISTON MAIN TAXI RANK (Destination) -GPEMMLETA1516(1001MO1001MM00051721)FROM BETSCHANA TAXI RANK LOAD, PROCEED STRAIGHT INTO TERRACE ROAD, TURN LEFT INTO PALLISER ROAD PROCEED AND JOIN HORWOOD ROAD TURN LEFT INTO VAN RIEBEECK AVENUE, PROCEED AND JOIN SHAMROCK ROAD, ALONG THE ROUTE DROP OFF AND LOAD, PROCEED AND TURN RIGHT INTO JOHAN ROAD DROP OFF AND LOAD, PROCEED AND JOIN VICTORIA ROAD DROP OFF, TURN LEFT INTO KNOX STREET DROP OFF, TURN RIGHT INTO RAILWAY STREET ALONG THE ROUTE DROP OFF, AND TURN RIGHT INTO GERMISTON TAXI RANK DROP OFF AND LOAD, RETURN BACK THE SAME ROUTE TO BETSCHANA TAXI RANK.
- 7.1.1.2 TSAKA TAXI RANK (Origin), GERMISTON MAIN TAXI RANK (Destination) -GPEMMLETA1517(1001MP1001MM00051722)FROM TSAKA TAXI RANK LOAD, PROCEED STRAIGHT INTO TERRACE ROAD, TURN LEFT INTO PALLISER ROAD PROCEED AND JOIN HORWOOD ROAD TURN LEFT INTO VAN RIEBEECK AVENUE, PROCEED AND JOIN SHAMROCK ROAD, ALONG THE ROUTE DROP OFF, PROCEED AND TURN RIGHT INTO JOHAN ROAD DROP OFF, PROCEED AND JOIN VICTORIA ROAD DROP OFF, TURN LEFT INTO KNOX STREET DROP OFF, TURN RIGHT INTO RAILWAY STREET ALONG THE ROUTE DROP OFF AND LOAD, AND TURN RIGHT INTO GERMISTON TAXI RANK DROP OFF AND LOAD, RETURN BACK THE SAME ROUTE TO TSAKA TAXI RANK.
- 7.1.1.3 (SEBENZA INDUSTRIAL AREA) BETSCHANA TAXI RANK (Origin), JOHANNESBURG KRUIS STREET TEMPORARY ALLOCATED TAXI RANK (Destination) - GPEMM(LETA)1518(1001MQ1001ME10051723)FROM (SEBENZA INDUSTRIAL AREA) BETSCHANA LOAD, TURN RIGHT INTO TERRACE ROAD AND TURN LEFT INTO PALLISER STREET, PROCEED AND TURN RIGHT HOMESTIS ROAD, TURN LEFT INTO VAN RIEBEECK AVENUE, TURN RIGHT INTO R25 PROCEED AND JOIN KITCHNER AVENUE, PASS BEZUIDENHOUT STREET, PASS JEPPE POLICE STATION, PROCEED AND JOIN COMMISSIONER STREET DROP OFF, TURN RIGHT INTO TROYE STREET, TURN LEFT INTO PRITCHARD STREET, ALONG THE ROUTE DROP OFF PROCEED STRAIGHT AND TURN LEFT INTO KRUIS STREET TEMPORARY ALLOCATED TAXI RANK DROP OFF AND LOAD. IN RETURN: FROM KRUIS STREET TEMPORARY ALLOCATED TAXI RANK, TURN LEFT INTO MARKET STREET PROCEED STRAIGHT AND PASS JEPPE POLICE STATION, PROCEED AND JOIN KITCHNER AVENUE PROCEED AND JOIN R25 PROCEED STRAIGHT TURN LEFT INTO VAN RIEBEECK AVENUE PROCEED AND TURN RIGHT INTO HOMESTEAD PROCEED AND TURN LEFT INTO HARRIS ROAD, PROCEED STRAIGHT INTO BETSCHANA TAXI RANK.
- 7.1.1.3 (SEBENZA INDUSTRIAL AREA) TSAKA TAXI RANK (Origin), JOHANNESBURG KRUIS STREET TEMPORARY ALLOCATED TAXI RANK (Destination) - GPEMMLETA1519(1001MR1001ME10051724)FROM (SEBENZA INDUSTRIAL AREA) TSAKA TAXI RANK LOAD, TURN RIGHT INTO TERRACE ROAD AND TURN LEFT INTO PALLISER STREET, PROCEED AND TURN RIGHT HOMESTIS ROAD, TURN LEFT INTO VAN RIEBEECK AVENUE, TURN RIGHT INTO R25 PROCEED AND JOIN KITCHNER AVENUE, PASS BEZUIDENHOUT STREET, PASS JEPPE POLICE STATION, PROCEED AND JOIN COMMISSIONER STREET DROP OFF, TURN RIGHT INTO TROYE STREET, TURN LEFT INTO PRITCHARD STREET, ALONG THE ROUTE DROP OFF PROCEED STRAIGHT AND TURN LEFT INTO KRUIS STREET TEMPORARY ALLOCATED TAXI RANK DROP OFF AND LOAD. IN RETURN: FROM KRUIS STREET TEMPORARY ALLOCATED TAXI RANK, TURN LEFT INTO MARKET STREET PROCEED STRAIGHT AND PASS JEPPE POLICE STATION, PROCEED AND JOIN KITCHNER AVENUE PROCEED AND JOIN R25 PROCEED STRAIGHT TURN LEFT INTO VAN RIEBEECK AVENUE PROCEED AND TURN RIGHT INTO HOMESTEAD PROCEED AND TURN LEFT INTO HARRIS ROAD, PROCEED STRAIGHT INTO BETSHANA TAXI RANK.

1) AOGPGP0114313 2) GD JACKSON 7303040072085

3) 26 MARLBOROUGH AVE, BUSHKOPPIES,

5) 1 x 15 (Seating) Gazette Number:

ELDORADOPARK, 1813 JOHANNESBURG SOUTHERN SUBURBS TRANSPORT SERVICES

GPG110 (09 Apr 2014)

0

4) LGPGP0120078 Transfer of OL

6)

7.1.) Proposed List of Routes

7.1.1.) Minibus taxi-type service

7.1.1.1. VLAKFONTEIN TAXI RANK (Origin), SOUTHGATE MALL TAXI RANK (Destination) -GPCOJ(JSSTA)4025(10020R1001YK00058553)FROM VLAKFONTEIN TAXI RANK, LOAD, TURN RIGHT INTO GOLDEN HIGHWAY, PROCEED AND PASS ELDORADO PARK, DEVLAND, VIKING AND TURN RIGHT INTO COLUMBINE AVENUE, TURN LEFT INTO SOUTHGATE MALL TAXI RANK, DROP OFF AND LOAD.

RETURN USING SAME ROUTE

FROM VLAKFONTEIN TURN RIGHT INTO GOLDEN HIGHWAY, PROCEED INTO JAN DE NECKER, TURN RIGHT INTO HEFER ROAD, PROCEED INTO NATURENA, TURN LEFT INTO MALTA ROAD, TURN RIGHT INTO JAN DE NECKER ROAD, TURN LEFT INTO FLORA STREET, TURN RIGHT INTO MAIN ROAD, TURN RIGHT INTO COLUMBINE ROAD, TURN LEFT INTO SOUTHGATE.

7.1.1.2. NATURENA TAXI RANK/ SUNCITY (Origin), DOORNFONTEIN INFORMAL TAXI RANK (Destination) -GPCOJ(JSSTA)4024(10022D10022600056784)FROM NATURENA TAXI RANK, LOAD, TURN RIGHT INTO JAN DE NECKER STREET, RIGHT INTO MAIN RAOD, PROCEED ONTO RIFLE RANGE ROAD, TURN LEFT ONTO SHAKEPEARE ROAD, PROCEED ONTO NORTHERN PARKWAY ROAD PROCEED PASS GOLD REEF CITY , PROCEED ONTO ALEMEIN STREET, TURN LEFT ONTO LANDSBROUGH ROAD, TURN RIGHT ONTO BOOYSENS ROAD, PROCEED ONTO SAUER STREET, TURN RIGHT ONTO BREE STREET UNTIL DOORNFONTEIN TAXI RANK

RETURN TRIP THE SAME

- 7.1.1.3. BUSHKOPPIES ELDORADO PARK (Origin), JOHANNESBURG BRAAMFONTEIN (Destination) -GPCOJ(JSSTA)4023(10022B10022C00056782)FROM BUSHKOPPIES TAXI RANK ON THE CORNER OF STOCKWELL AND PALMERSTON STREET, PROCEED ON STEVE WEG, THROUGH BUSHKOPPIES ESTATES, TURNING LEFT INTO MALBOROUGH STREET, JOINING CONCORDE ROAD, TURNING RIGHT ONTO CONCORDE ROAD, JOINING MAIN ROAD, TURN RIGHT, PROCEED UP TO GOLDEN HIGHWAY PROCEED AND JOIN N1 NORTH, PROCEED AND JOIN N12 EAST, PROCEED AND JOIN M1 NORTH, PROCEED AND TURN LEFT INTO BOOYSENS ROAD, PROCEED INTO SAUER STREET, PROCEED AND ENTER JOHANNESBURG METRO MALL TAXI RANK, DROP OFF AND LOAD.
- 7.1.1.4. SOUTHGATE SHOPPING CENTER TAXI RANK (Origin), CORRONATIONVILLE TAXI RANK (Destination) -GPCOJ(JSSTA)4022(10022710022A00056780)EXIT SOUTHGATE ONTO RIFLE RANGE ROAD TURNING RIGHT, PROCEED TURNING LEFT ONTO NASREC ROAD, PROCEED PAST FNB STADIUM, PROCEED STRIGHT UP TO MAIN REEF ROAD, TURN LEFT ON MAIN REEF ROAD, TURN RIGHT AT LINK ROAD, PROCEED TO NEWCLARE ROAD, PROCEEDING ON PRICE STREET, TURN RIGHT INTO FUEL ROAD, TURN RIGHT INTO OUDSHORING STREET AT THE TAXI RANK.

RETURN TRIP THE SAME.

7.1.1.5. KLIPTOWN (WALTER SISULU SQUARE TAXI RANK) / ELDORADO PARK (Origin), LENASIA TAXI RANK (Destination) - GPCOJ(JSSTA)4003(10021G10021P00056754)FROM KLIPTON WALTER SISULU SQUARE TAXI RANK, LOAD, PROCEED INTO MAIN ROAD, TURN RIGHT INTO BRIDGE ROAD, TURN LEFT INTO FUSCIA ROAD, TURN RIGHT INTO KLIPSPRUIT VALLEY ROAD, TURN RIGHT INTO NIRVANA DRIVE, TURN LEFT INTO LENASIA DRIVE, TURN LEFT INTO ROSE AVENUE, TURN RIGHT INTO ELAND STREET, TURN RIGHT INTO ANEMONE AVENUE, PROCEED AND ENTER LENASIA TAXI RANK, (CNR ANEMONE AVENUE AND GEMSBOK STREET), DROP OFF AND LOAD.

RETURN USING SAME ROUTE

7.1.1.6. SOUTHGATE MALL TAXI RANK (Origin), ELDORADO PARK EXTENSION 5 TAXI RANK / KLIPTOWN TAXI RANK / NATURENA (Destination) - GPCOJ(JSSTA)4004(1001YK10021I00056756)FROM SOUTHGATE MALL TAXI RANK, LOAD, PROCEED AND TURN RIGHT INTO COLUMBINE AVENUE, TURN LEFT INTO MAIN ROAD, TURN LEFT INTO FLORA STREET, TURN RIGHT INTO JAN DE NECKER AVENUE, TURN LEFT INTO MALTA ROAD, TURN RIGHT INTO HEFER STREET, TURN LEFT INTO NICOL AVENUE, TURN RIGHT INTO HEFER STREET, PROCEED AND TURN LEFT INTO MALTA ROAD, TURN LEFT INTO HEFER STREET, PROCEED AND TURN LEFT INTO ROAD FROM VEREENIGING, TURN LEFT INTO JAN DE NECKER AVENUE, PROCEED INTO HOOF ROAD, PROCEED AND ENTER ELDORADO PARK EXT. 5 TAXI RANK, DROP OFF AND LOAD.

RETURN USING SAME ROUTE

7.1.1.7. SOUTHGATE MALL TAXI RANK (Origin), ELDORADO PARK EXTENSION 5 TAXI RANK / KLIPTOWN TAXI RANK / NATURENA (Destination) - GPOCJ(JSSTA)4004.A1(1001YK10021I00056757)FROM SOUTHGATE MALL TAXI RANK, LOAD, PROCEED AND TURN RIGHT INTO COLUMBINE AVENUE, PROCEED AND LEFT INTO GOLDEN HIGHWAY, TURN RIGHT INTO HOOF ROAD, PROCEED AND ENTER ELDORADO PARK EXT. 5 TAXI RANK, DROP OFF AND LOAD.

RETURN BACK USING SAME ROUTE

7.1.1.8. SOUTHGATE MALL TAXI RANK (Origin), ENNERDALE 1ST AGAAT TAXI RANK (Destination) -GPOCJ(JSSTA)4005(1001YK10021J00056760)FROM SOUTHGATE MALL TAXI RANK, LOAD, TURN LEFT INTO RIFLE RANGE ROAD, PROCEED AND TURN RIGHT INTO COLUMBINE AVENUE, TURN LEFT INTO GOLDEN HIGHWAY, TURN RIGHT INTO R557, TURN RIGHT INTO JAMES STREET, TURN LEFT INTO CARINA ROAD, TURN LEFT INTO POSEIDON STREET, PROCEED AND TURN LEFT INTO PERCY STREET, TURN RIGHT INTO SEVENTH AVENUE, TURN LEFT INTO UNKNOWN STREET, PROCEED INTO OLIVEN STREET, PROCEED INTO GEORGE STREET, TURN LEFT INTO MIMETIET STREET, PROCEED AND ENTER AGAAT ROAD ENNERDALE TAXI RANK, DROP OFF AND LOAD.

RETURN USING SAME ROUTE

7.1.1.9. KLIPTOWN STATION TAXI RANK (Origin), KLIPTOWN INDUSTRY TAXI RANK (Destination) -GPOCJ(JSSTA)4006(10021K10021L00056762)FROM KLIPTOWN STATION TAXI RANK, LOAD, PROCEED INTO STOCKWELL AVENUE, TURN LEFT INTO EAST ROAD, TURN LEFT INTO KIMBERLEY AVENUE, TURN LEFT INTO CAVENDISH ROAD, TURN RIGHT INTO STOCKWELL AVENUE, DROP OFF AND LOAD,

RETURN BACK USING SAME ROUTE

7.1.1.1 KLIPSPRUIT WEST SHOPPING CENTER TAXI RANK (Origin), JOHANNESBURG/ NATURENA / DOORNFONTEIN/ SOUTHGATE (Destination) - GPOCJ(JSSTA)4007(10021M10021N00056763)FROM KLIPSPRUIT WEST SHOPPING CENTER TAXI RANK, LOAD, PROCEED INTO ST. ETIENNE STREET, TURN LEFT INTO KLIPSPRUIT VALLEY ROAD, PROCEED INTO MAIN ROAD, PROCEED INTO HOOF ROAD, PROCEED INTO JAN DE NECKER DRIVE, TURN RIGHT INTO ROAD FROM VEREENIGING, TURN RIGHT INTO UNKNOWN STREET, PROCEED INTO HEFER STREET, TURN LEFT INTO NICOL AVENUE, TURN RIGHT INTO HEFER STREET, TURN LEFT INTO MALTER STREET, TURN RIGHT INTO JAN DE NECKER AVENUE, TURN LEFT INTO FLORA STREET, TURN RIGHT INTO MAIN ROAD, PROCEED INTO RIFLE RANGE ROAD, TURN LEFT INTO SHAKESPEARE AVENUE, TURN RIGHT INTO ALWEN WEST ROAD, PROCEED INTO DORADO ROAD, TURN RIGHT INTO NORTHERN PARKWAY ROAD, PROCEED INTO ALAMEIN ROAD, TURN LEFT INTO LANDSBOROUGH STREET, TURN RIGHT INTO BOOYSENS ROAD, PROCEED INTO SUARE STREET, PROCEED AND ENTER JOHANNESBURG METRO MALL TAXI RANK, DROP OFF AND LOAD.

RETURN USING SAME ROUTE

7.1.1.1 KLIPSPRUIT WEST SHOPPING CENTER TAXI RANK (Origin), JOHANNESBURG METRO MALL TAXI RANK (Destination) - GPOCJ(JSSTA)4007.A1(10021M1001RW00056764)FROM KLIPSPRUIT WEST SHOPPING CENTER TAXI RANK, LOAD, PROCEED INTO ST. ETIENNE STREET, TURN LEFT INTO KLIPSPRUIT VALLEY ROAD, TURN LEFT INTO FUSCIA ROAD, TURN RIGHT INTO BRIDGE ROAD, TURN LEFT INTO MAIN ROAD, TURN RIGHT INTO UNION AVENUE, PROCEED AND TURN LEFT INTO GOLDEN HIGHWAY, PROCEED AND JOIN N1 NORTH, PROCEED AND JOIN N12 EAST, PROCEED AND JOIN M1 NORTH, PROCEED AND TURN LEFT INTO SAUER STREET, PROCEED AND ENTER JOHANNESBURG METRO MALL TAXI RANK, DROP OFF AND LOAD.

RETURN USING SAME ROUTE

7.1.1.1 FREEDOM PARK (SHOPRITE) TAXI RANK (Origin), LENASIA TAXI RANK (Destination) -GPOCJ(JSSTA)4008(10021010021P00056765)FREEDOM PARK SHOPRITE TAXI RANK, LOAD, PROCEED INTO JAN DE NECKER DRIVE, PROCEED INTO HOOF ROAD, TURN LEFT INTO CONCORDE ROAD, PROCEED INTO CAVENDISH ROAD, TURN RIGHT INTO KIMBERLEY AVENUE, TURN RIGHT INTO EAST ROAD, TURN LEFT INTO MAIN ROAD, PROCEED INTO KLIPSPRUIT VALLEY ROAD, TIRN RIGHT INTO NIRVANA DRIVE, TURN LEFT INTO LENASIA DRIVE, TURN LEFT INTO ROSE AVENUE, TURN RIGHT INTO ELAND STREET, TURN LEFT INTO ANEMONE AVENUE, PROCEED AND ENTER LENASIA TAXI RANK. (CNR ANEMONE AVENUE AND GEMSBOK STREET)

RETURN USING SAME ROUTE

7.1.1.1 SOUTHGATE MALL TAXI RANK (Origin), JOHANNESBURG DOORNFONTEIN TAXI RANK/ BRAAMFONTEIN/ COMMISSIONER STREET TAXI RANK (Destination) - GPOCJ(JSSTA)4009(1001YK10021T00056766)FROM SOUTHGATE MALL TAXI RANK, LOAD, TURN RIGHT INTO RIFLE RANGE ROAD, TURN LEFT INTO SHAKESPEARE AV EVENUE, TURN RIGHT INTO ALWEN WEST ROAD, PROCEED INTO DORADO AVENUE, TURN RIGHT INTO NORTHERN PARK WAY, PROCEED INTO ALAMEIN ROAD, TURN LEFT INTO LANDSBOROUGH STREET, TURN RIGHT INTO BOOYSENS ROAD, PROCEED INTO SAUER STREET, TURN RIGHT INTO BOOYSENS ROAD, PROCEED INTO SAUER STREET, TURN RIGHT INTO BOOYSENS ROAD, PROCEED INTO ROCKY STREET, PROCEED INTO ERROR STREET, TURN LEFT INTO END STREET, TURN RIGHT INTO ROCKY STREET, PROCEED INTO ERROR STREET, TURN RIGHT INTO STAIB STREET, PROCEED AND ENTER DOORNFONTEIN TAXI RANK, (CNR STAIB STREET AND ANGLE STREET), DROP OFF AND LOAD.

RETURN USING SAME ROUTE

7.1.1.1 ZAKARIA PARK TAXI RANK (Origin), JOHANNESBURG METRO MALL TAXI RANK (Destination) -GPOCJ(JSSTA)4010(10021U1001RW00056767)FROM ZAKARIA PARK TAXI RANK, LOAD, PROCEED INTO TUMERIC AVENUE, PROCEED INTO CHILLE STREET, TURN RIGHT INTO GOLDEN HIGHWAY, TURN RIGHT INTO JAN DE NECKER DRIVE, PROCEED INTO OLD VEREENIGING ROAD, TURN RIGHT INTO GOLDEN HIGHWAY, TURN RIGHT INTO COLUMBINE AVENUE, TURN LEFT INTO M1 NORTH, PROCEED AND TURN LEFT INTO BOOYSENS ROAD, PROCEED INTO SAUER STREET, PROCEED AND ENTER JOHANNESBURG METRO MALL TAXI RANK, DROP OFF AND LOAD

RETURN USING SAME ROUTE

7.1.1.1 FREEDOM PARK TAXI RANK (Origin), ORANGE FARM BLUE TAXI RANK (Destination) -GPOCJ(JSSTA)4011(10021V10021H00056768)FREEDOM PARK SHOPRITE TAXI RANK, LOAD, PROCEED INTO JAN DE NECKER DRIVE, PROCEED INTO HOOF ROAD, TURN LEFT INTO CONCORDE ROAD, PROCEED INTO CAVENDISH ROAD, PROCEED AND TURN RIGHT INTO GOLDEN HIGHWAY, TURN LEFT INTO UNKNOWN STREET, PROCEED AND ENTER ORANGE FARM BLUE TAXI RANK. DROP OFF AND LOAD

RETURN ROUTE

FROM ORANGE FARM BLUE TAXI RANK, LOAD, TURN RIGHT INTO UNKNOWN STREET, TURN RIGHT INTO GOLDEN HIGHWAY, TURN LEFT INTO UNKNOWN ROAD, PROCEED INTO CAVENDISH ROAD, PROCEED AND TURN RIGHT INTO HOOF ROAD, PROCEED INTO JAN DE NECKER DRIVE, PROCEED AND ENTER FREEDOM PARK TAXI RANK, DROP OFF AND LOAD.

7.1.1.1 KLIPTOWN POST OFFICE WALTER SISULU SQUARE TAXI RANK / ELDORADO PARK (Origin), FREEDOM PARK KLIPTOWN TAXI RANK / NATURENA (Destination) - GPOCJ(JSSTA)4012(10021W10021X00056769)FROM KLIPTOWN WALTER SISULU SQUARE TAXI RANK, LOAD, PROCEED INTO UNION AVENUE, TURN RIGHT INTO MILNERTON STREET, TURN LEFT INTO MAPELABERG ROAD, TURN LEFT INTO WITTERBERG AVENUE, TURN RIGHT INTO UNION AVENUE, TURN LEFT INTO GOLDEN HIGHWAY, TURN LEFT INTO JAN DE NECKER DRIVE, TURN LEFT INTO PARKWAY DRIVE, PROCEED INTO CONVENYOR ROAD, TURN RIGHT INTO FURNACE STREET, TURN RIGHT INTO FOUNDRY STREET, TURN RIGHT INTO PARKWAY DRIVE, TURN RIGHT INTO FOUNDRY STREET, TURN RIGHT INTO PARKWAY DRIVE, TURN RIGHT INTO FOUNDRY STREET, TURN RIGHT INTO PARKWAY DRIVE, TURN RIGHT INTO CONVERYOR ROAD, PROCEED INTO PARKWAY DRIVE, TURN RIGHT INTO JAN DE NECKER DRIVE, PROCEED INTO HOOF ROAD, TURN LEFT INTO CONCORDE ROAD, PROCEED INTO CAVENDISH ROAD, TURN RIGHT INTO KIMBERLEY AVENUE, TURN RIGHT INTO EAST ROAD, PROCEED INTO BOUNDARY ROAD, PROCEED AND ENTER FREEDOM PARK KLIPTOWN TAXI RANK, DROP OFF AND LOAD.

RETURN USING SAME ROUTE

7.1.1.1 SLOVO PARK TAXI RANK / ELDORADO PARK (Origin), JOHANNESBURG METRO MALL TAXI RANK / BRAAMFONTEIN (Destination) - GPCOJ(JSSTA)4013(10021Y10021Z00056770)FROM SLOVO PARK TAXI RANK, LOAD, PROCEED INTO STOCKWELL AVENUE, TURN LEFT INTO CONCORDE TURN RIGHT INTO HOOF ROAD, GOLDEN HIGHWAY, PROCEED AND JOIN M1 NORTH, PROCEED AND TURN LEFT INTO BOOYSENS ROAD, PROCEED STRAIGHT INTO SAUER STREET, PROCEED AND ENTER JOHANNESBURG METRO MALL TAXI RANK, DROP OFF AND LOAD

RETURN ROUTE

FROM JOHANNESBURG METRO MALL TAXI RANK, LOAD, PROCEED AND TURN RIGHT INTO PIM STREET, TURN RIGHT INTO SIMMONDS STREET, TURN RIGHT INTO ANDERSON STREET, TURN LEFT INTO SAUER STREET, PROCEED INTO BOOYSENS ROAD, PROCEED INTO KIMBERLEY ROAD, PROCEED INTO M1 NORTH, PROCEED INTO GOLDEN HIGHWAY, TURN RIGHT INTO HOOF ROAD, TURN LEFT INTO CONCORDE ROAD, TURN RIGHT INTO STOCKWELL AVENUE, PROCEED AND ENTER SLOVO PARK TAXI RANK, DROP OFF AND LOAD.

7.1.1.1 KLIPTOWN TAXI RANK / ELDORADO PARK (Origin), TO NASREC FNB SOCCER STADIUM/ ORMONDE VIEW / AEROTON (Destination) - GPCOJ(JSSTA)4014(10022010022100056771)FROM KLIPTOWN/ ELDORADO PARK TAXI

RANK, LOAD, PROCEED ON TO UNION ROAD. TURN LEFT INTO THE GOLDEN HIGHWAY AND PROCEED ON THE R553 JOINING ADCOCK INGHAM AND TURN RIGHT JOINING NASREC ROAD. PROCEED LEFT DOWN NASREC ROAD PASSING THE EXIBITION CENTRE AND TURN LEFT INTO NASREC.

RETURN ON SAME ROUTE

7.1.1.1 KLIPTOWN TAXI RANK / ELDORADO PARK (Origin), TO EDGARDALE TAXI RANK (Destination) -GPCOJ(JSSTA)4015(10022010022200056772)PROCEED ON THE N1 NORTH TAKE ROODEPOORT TURN OFF LEFT AND JOINS IN TO MAIN REEF ROAD TURN INTO PRESS STREET JOIN UP WITH LOKOMOTIVE STREET TURN LEFT FROM LOKOMOTIVE STREET TURN LEFT INTO HOOP STREET LEADING UP TO EDGARDALE.

RETURN ON SAME ROUTE.

7.1.1.2 KLIPTOWN TAXI RANK / ELDORADO PARK (Origin), TO VLAKFONTEIN TAXI RANK (Destination) -GPCOJ(JSSTA)4016(10022010022300056773)FROM KLIPTOWN TAXI RANK PROCEED TO UNION ROAD AT KLIPTOWN POST OFFICE. AT POST OFFICE TURN RIGHT INTO BOUNDRY ROAD PROCEED DOWN TO NANCEFIELD INDUSTRIAL AREA JOINING THE GOLDEN HIGHWAY. AT GOLDEN HIGHWAY TURN RIGHT AND PROCEED TO EIKENHOF FOURWAY STOP. AT FOURWAY STOP AT EIKENHOF PROCEED ON THE GOLDEN HIGHWAY UP TO ZACHARIA PARK. AT ZACHARIA PARK FILLING STATION (CALTEX) TURN LEFT OFF THE GOLDEN HIGHWAY ONTO TUMARIC DRIVE. DRIVE STRAIGHT AND TURN RIGHT ONTO CLOVE DRIVE PROCEED STRAIGHT AND TURN RIGHT IN BORAGE STREET. DRIVES ALONG THE ROAD UNTIL BY THE T-JUNCTION TURN LEFT INTO VLAKFONTEIN. NEXT TO JUNCTION TURN LEFT INTO THE NEXT INTERSECTION AT THE TERMINAL.

RETURN TRIP THE SAME

- 7.1.1.2 KLIPSPRUIT WEST TAXI RANK (Origin), BRAAMFONTEIN INFORMAL TAXI RANK (Destination) -GPCOJ(JSSTA)4017(10022410022500056774)FROM KLIPSPRUIT WEST SHOPPING CENTER TAXI RANK, LOAD, PROCEED INTO ST.ETTIENNE STREET, TURN LEFT INTO KLIPSPRUIT VALLEY ROAD, PROCEED INTO MAIN ROAD, PROCEED INTO HOOF ROAD, PROCEED INTO JAN DE NECKER DRIVE, TURN RIGHT INTO ROAD FROM VEREENIGING, TURN RIGHT INTO UNKNOWN STREET, PROCEED INTO HEFER STREET, TURN LEFT INTO NICOL AVENUE, TURN RIGHT INTO HEFER STREET, TURN LEFT INOT MALTA STREET, TURN RIGHT INTO JAN DER NECKER AVENUE, TURN LEFT INTO FLORA STREET, TURN RIGHT INTO MAIN ROAD, PROCEED INTO RIFLE RANGE ROAD, TURN LEFT INTO SHAKESPEARE AVENUE, TURN RIGHT INTO ALWEN WEST STREET, PROCEED INTO DORADO ROAD, TURN RIGHT INTO NORTHERN PARKWAY ROAD, PROCEED INTO ALEMIEN ROAD, TURN RIGHT INTO LANDSBROUGH STREET, TURN RIGHT INTO BE RISSIK STREET, LEFT TO BRAAMFONTEIN AND LEFT INTO BE STREET - IN BREE STREET TURN RIGHT INTO BE RISSIK STREET, LEFT TO BRAAMFONTEIN AND LEFT INTO DE KORTE UNTIL STATION ROAD, TURNING LEFT AT STATION ROAD AND RIGHT INTO WOLMARANS AND RIGHT ONTO THE M1 SOUTH ON RAMP RETURN TRIP.
- 7.1.1.2 FREEDOM PARK TAXI RANK (Origin), DOORNFONTEIN INFORMAL TAXI RANK (Destination) -GPCOJ(JSSTA)4018(10021V10022600056775)FROM FREEDOM PARK OLD VEREENIN\GING ROAD INTO GOLDEN HIGHWAY PASS (SUNCITY) DIEPLKOOF PRISON VIA MEREDALE MAIN ROAD INTO SOUTHGATE VIA RIFLE RANGE , LEFT INTO SHAKESPEARE, INTO ALWEN WEST PASS WITPOS AND GOLD REEF CITY, SOUTHDALE SHOPPING CENTRE, BOOYSENS ROAD VIA SELBY INTO SAUER STREET, RIGHT INTO BREE STREET, PROCEED TO DOORNFONTEIN.

ALTERNATIVELY FROM BREE STREET, TURN LEFT INTO RISSIK STREET, TURN LEFT INTO DE KORTE STREET, PROCEED TO BRAAMFONTEIN, DROP OFF AND LOAD.

- 7.1.1.2 SOUTHGATE SHOPPING CENTER TAXI RANK (Origin), ELDORADO PARK/ KLIPTOWN TAXI RANK (Destination) -GPCOJ(JSSTA)4019(10022710022800056776)FROM SOUTHGATE VIA NATURENA ONTO MAIN ROAD TO 2 ALTERNATIVE TURNS. STRAIGHT WITH MAIN ROAD OR RIGHT INTO COLUMBINE, LEFT ONTO GOLDEN HIGHWAY, DOWN MAIN ROAD, LEFT AT FLORA STREET, INTO NATURENA, THROUGH TO OLD VEREENIGING ROAD, TO FREEDOM PARK ACROSS GOLDEN HIGHWAY, INTO MAIN ROAD, INTO EXTENSION AND KLIPSPRUIT WEST, GOLDEN HIGHWAY, PAS DEVLAND, TURN RIGHT AT UNION ROAD TO ELDORADO EXTENSION 2, 6, 7, PROCEED TO KLIPTOWN AND KLIPSPRUIT WEST, DROP OFF AND LOAD.
- 7.1.1.2 KLIPSPRUIT WEST TAXI RANK (Origin), SOUTHGATE SHOPPING CENTER TAXI RANK (Destination) -GPCOJ(JSSTA)4020(10022410022700056778)FROM KLIPSPRUIT WEST SHOPPING CENTRE VIA UNION ROAD, ST. ETTIENE STREET VIA FUSCHIA ROAD, INTO BRIDGE STREET VIA KLIPTOWN POST OFFICE, UNION ROAD ONTO GOLDEN HIGHWAY TURN LEFT INTO GOLDEN HIGHWAY, PASS DEVELAND, DIEPKLOOF PRISON, PROCEED TO SOUTHGATE MALL, DROP OFF AND LOAD.

7.1.1.2 ELDORADO PARK/ KLIPTOWN TAXI RANK (Origin), JOHANNESBURG / DOORNFONTEIN/ BRAAMFONTEIN (Destination) - GPCOJ(JSSTA)4021(10022810022900056779)FROM EXTENSION 9 KLIPSPRUIT WEST, EXECTRA INTO MAIN ROAD, CROSSING GOLDEN HIGHWAY INTO FREEDOM PARK ALONG OLD VEREENIGING ROAD. RIGHT INTO NATURENA EXTENSION VIA FLORA STREET, STRIAGHT INTO SUNCITY DIEPKLOOF PRISON, INTO MAIN ROAD TO SOUTHGATE SHOPPING CENTRE, INTO RIFLE RANGE ROAD, LEFT INTO SHAKSPEARE VIA WITSPOS, GOLD REEF CITY INTO SOUTHDALE SHOPPING CENTRE, LEFT INTO LANDSBOROUGH STREET, INTO BOOYSENS ROAD, TO SELBY INTO SAUER STREET, RIGHT INTO BREE STREET, PROCEED TO DOORNFONTEIN.

ALTERNATIVELY FROM BREE STREET, TURN LEFT INTO RISSIK STREET, TURN LEFT INTO DE KORTE STREET, PROCEED TO BRAAMFONTEIN, DROP OFF AND LOAD.

7.1.1.2 KLIPTOWN (WALTER SISULU SQUARE TAXI RANK) / ELDORADO PARK (Origin), ORANGE FARM BLUE TAXI RANK (Destination) - GPCOJ(JSSTA)4002(10021G10021H00056753)FROM KLPTOWN WALTER SISULU SQUARE TAXI RANK, LOAD, PROCEED INTO MAIN ROAD, TURN RIGHT INTO BRIDGE ROAD, TURN LEFT INTO FUSCHIA ROAD, TURN RIGHT INTO KLIPSPRUIT VALLEY ROAD, PROCEED INTO R558, TURN LEFT INTO R557, TURN RIGHT INTO GOLDEN HIGHWAY, TURN LEFT INTO UNKNOWN STREET, PROCEED AND ENTER ORANGE FARM BLUE TAXI RANK, DROP OFF AND LOAD.

RETURNING USING SAME ROUTE:

7.1.1.2 ELDORADO PARK EXT 9 TAXI RANK / KLIPTOWN TAXI RANK (Origin), JOHANNESBURG DOORNFONTEIN TAXI RANK (Destination) - GPCOJ(JSSTA)4001(10021E10021F00056752)FROM ELDORADO PARK EXTENSION 9 TAXI RANK, LOAD, PROCEED INTO ST.VINCENT STREET, TURN LET INTO EAST ROAD, PROCEED INTO BOUNDARY ROAD, TURN RIGHT INTO UNION AVENUE, TURN RIGHT INTO BUCKINGHAM AVENUE, TURN LEFT INTO ANYESBURY AVENUE, TURN RIGHT INTO SYD MOLENA STREET, TURN LEFT INTO GEORGE ELLIOT AVENUE, PROCEED AND TURN LEFT INTO CAVENDISH STREET, TURN RIGHT INTO UNION AVENUE, TURN RIGHT INTO MILNERTON STREET, TURN LEFT INTO MAPELABERG ROAD, TUN LEFT INTO WITTEBERG AVENUE, TURN RIGHT INTO UNION AVENUE, TURN LEFT INTO GOLDEN HIGHWAY, TURN RIGHT INTO MAIN ROAD, TURN RIGHT INTO COLUMBINE AVENUE, TURN LEFT INTO MINORTH, PROCEED AND RETURN LEFT INTO CROWNWOOD ROAD, TURN RIGHT INTO NORTHERN PARKWAY ROAD, PROCEED INTO ALEMEIN ROAD, TURN LEFT INTO LANDBROUGH STREET, TURN RIGHT INTO BOOYSENS ROAD, PROCEED INTO SAUER STREET, TURN RIGHT INTO BREE STREET, TURN LEFT INTO END STREET, TURN RIGHT INTO NORCKY STREET, TURN RIGHT INTO BREE STREET, TURN LEFT INTO END STREET, TURN RIGHT INTO ROCKY STREET, TURN RIGHT INTO BREE STREET, TURN RIGHT INTO STAIB STREET, PROCEED AND ENTER DOORNFONTEIN TAXI RANK, (CNR. STAIB AND ANGLE STREET)

RETURN ROUTE:

FROM DOORNFONTEIN TAXI RANK, LOAD PROCEED INTO ANGLE STREET, TURN RIGHT INTO VAN BEEK STREET, TURN LEFT INTO ERROR STREET, TURN LEFT INTO HEIDELBERG STREET, PROCEED AND JOIN M2 WEST, PROCEED AND JOIN GOLDEN HIHGWAY, TURN RIGHT INTO UNION AVENUE, TURN LEFT INTO WITTEBERG AVENUE, TURN RIGHT INTO MAPELBERG ROAD, TURN RIGHT INTO MILNERTON STREET, TURN LEFT INTO UNION AVENUE, TURN LEFT INTO BOUNDARY ROAD, PROCEED INTO EAST ROAD, TURN RIGHT INTO ST. VINCENT STREET, PROCEED AND ENTER ELDORADO PARK EXT 9 TAXI RANK, DROP OFF AND LOAD.

1) AOGPGP0114325 2) DM MAKGALE 660728067	1088 3) PO BOX 149, JERICHO, ALEXANDRA, 0189
3	ALEXANDRA TAXI ASSOCIATION
 4) LGPGP018642 Transfer of OL 6) 	5) 1 x 15 (Seating) Gazette Number: GPG110 (09 Apr 2014)

- 7.1.) Proposed List of Routes
- 7.1.1.) Minibus taxi-type service
- 7.1.1.1. JOHANNESBURG PARK CENTRAL TAXI RANK/JACK MINCER (Origin), CENTURION TAXI RANK (Destination) -GPCOJATA0310(1001KS1001KT10051459)FROM JOHANNESBURG PARK CENTRAL TAXI RANK, LEFT INTO TWIST STREET,TURN RIGHT CLARENDON PLACE, PROCEED INTO LOUIS BOTHA AVENUE, LEFT INTO HOUGHTON DRIVE, PROCEED TO JOE SLOVO DRIVE PROCEED INTO N1 NORTH, RIGHT INTO OLIFANTSFONTEIN OFF RAMP, LEFT INTO OLD PRETORIA ROAD, RIGHT BRAKFONTEIN ROAD, PROCEED INTO HIGHVELD CBD AREA, BACK INTO OLD PRETORIA ROAD, BACK INTO OLD JOHANESSBURG ROAD,RIGHT INTO ROOIHUIS KRAAL AVE INTO THE SHOPPING COMPLEX, BACK INTO OLD JOHANNESBURG ROAD R101, RIGHT INTO SAREL BAAND STREET, M25,PROCEED VICKI DRIVE (CICULAR), SAREL STREET (M25),RIGHT INTO OLD JOHANESSBURG ROAD, (R101), RIGHT INTO LENCHEN AVENUE, NORTH, SUID STREET, TO CENTURION EXISTING TAXI RANK AND RETURN VIA THE SAME ROUTE.
- 7.1.1.2. MIDRAND MAIN TAXI RANK @ HALFWAY HOUSE (Origin), BELLE OMBRE BUS AND TAXI TERMINUS (Destination) GPCOJATA0307(1001KN1001KK10051469)FROM MIDRAND MAIN TAXI RANK, TURN RIGHT INTO MAIN STREET,

TURN RIGHT INTO PRETORIA MAIN ROAD, TURN RIGHT INTO BRAKFONTEIN ROAD, PROCEED TO HIGHVELD CBD AREA, BACK INTO OLD JOHANNESBURG ROAD, TURN RIGHT INTO ROOIHUISKRAAL INTO THE SHOPPING COMPLEX, BACK INTO OLD JOHANNESBURG ROAD, VIA VALHALLA, PROCEED TO VOORTREKKER HOOGTE, INTO POTGIETER STREET, INTO BELLE OMBRE TAXI AND BUS TERMINALS. RETURN JOURNEY INTO SCHUBART STREET INTO THE SAME ROUTE DESCRIBED ABOVE.

7.1.1.3. SANDTON MAIN TAXI RANK @ 5TH STREET (Origin), BELLE OMBRE BUS AND TAXI TERMINUS (Destination) -GPCOJATA0311(1001KU1001KK10051472)FROM SANDTON MAIN TAXI RANK AT 5TH STREET, INTO KATHRINE STREET TURN RIGHT INTO MARLBORO DRIVE, TURN LEFT INTO N1 NORTH PROCEED INTO POTGIETER STREET, INTO BELLE OMBRE TAXI AND BUS AND TERMINALS.

RETURN JOURNEY : INTO SCHUBART AND INTO N1 NO SOUTH, TURN LEFT INTO ROODEPOORT HIGHWAY, TURN LEFT INTO RIVONIA OFF-RAMP INTO RIVONIA ROAD VIA RIVONIA MORNING SIDE , TURN RIGHT INTO SANDTON TAXI RANK.

- 7.1.1.4. ALEXANDRA MAIN TAXI RANK @ 15TH AVENUE (Origin), BELLE OMBRE BUS AND TAXI TERMINUS (Destination) -GPCOJATA0302(1001KI1001KK10051487)FROM ALEXANDRA MAIN TAXI RANK AT 15TH AVENUE, TURN RIGHT INTO ROOSEVELDT STREET, INTO WATT STREET, VIA PAN AFRICA TAXI RANK, BACK INTO WATT STREET, TURN LEFT INTO MAIN PRETORIA ROAD VIA HALFWAY HOUSE, INTO OLD JOHANESSBURG ROAD VIA VALHALLA, VIA VOORTREKKER HOOGTE INTO POTGIETER STREET, TURN RIGHT INTO SCHUBART STREET, INTO BELLE OMBRE BUS AND TAXI TERMINUS, RETURN VIA SCHUBART STREET, TURN RIGHT INTO STRUBEN STREET, TURN RIGHT INTO POTGIETER STREET AND RETURN VIA THE SAME ROUTE IN REVERSE.
- 7.1.1.5. MIDRAND MAIN TAXI RANK @ HALFWAY HOUSE (Origin), CENTURION TAXI RANK (Destination) -GPCOJATA0305(1001KN1001KT10051455)FROM HALFWAY TAXI RANK, RIGHT INTO OLD PRETORIA MAIN ROAD , RIGHT INTO BRAKFONTEIN ROAD, BACK INTO OLD JOHANNESBURG ROAD (R101), RIGHT INTO ROOIHUISKRAAL AVENUE INTO SHOPPING CENTRE , BACK INTO OLD JOHANNESBURG ROAD, RIGHT INTO SAREL BAARD STREET (M25), DROP OFF AND PICK UP AT VICKI DRIVE (CICULAR), BACK INTO SAREL STREET (M25), RIGHT INTO OLD JOHANNESBURG ROAD (R101), RIGHT INTO LENCHEN-AVENUE, PROCCED INTO LENCHEN-AVENUE NORTH, PROCEED INTO SUID STREET, LEFT INTO THE BUS AND TAXI TERMINAL IN CENTURION AND RETURN VIA THE SAME ROUTE IN REVERSE.

1) AOGPGP0114528 2) CS TUKANE 5809250475083 4	3) 268 VICTORIA ROAD, LOMBARDY EAST, JOHANNESBURG, 2090 ALEXANDRA RANDBURG MIDRAND SANDTON LOCAL AND LONG DISTANCE TAXI ASSOCIATION
4) LGPGP0134323 Transfer of OL6)	5) 1 x 21 (Seating) Gazette Number: GPG110 (09 Apr 2014)

7.1.) Proposed List of Routes

- 7.1.1.) Minibus taxi-type service
- 7.1.1.1. ALEXANDRA MAIN TAXI RANK @ 15TH AVENUE (Origin), Sunnnghill (Midrand / Ivory Park) (Destination) -GPCOJ(ARMSTA)0201(1205IE1205J700138574)FROM 15TH AVENUE TAXI RANK IN ALEXANDRA LOAD, TURN LEFT INTO ROOSEVELDT STREET, TURN RIGHT INTO 16TH AVENUE, TURN LEFT INTO LONDON ROAD, TURN LEFT INTO N3, PROCEED STRAIGHT INTO WESTERN BYPASS, TURN RIGHT INTO RIVONIA ROAD, PROCEED STRAIGHT INTO LINKS ROAD, TURN RIGHT INTOI NAIVASHA ROAD, PROCEED STRAIGHT INTO SUNNINGHILL SHOPPING CENTRE TAXI RANK DROP OFF AND LOAD AND BACK THE SAME ROUT TO 15TH AVENUE TAXI RANK.
- 7.1.1.2. ALEXANDRA MAIN TAXI RANK @ 15TH AVENUE (Origin), Leeukop Prison (M71 Highway) (Destination) -GPCOJ(ARMSTA)0208 (1001KI1000GL00138619)ALEXANDRA 15TH AVENUE TAXI RANK LEEUKOP PRISON TEMPORARY ALLOCATED TAXI RANK FROM 15TH AVENUE TAXI RANK IN ALEXANDRA LOAD, TURN RIGHT INTO ROOSEVELDT, TURN LEFT INTO 13TH AVENUE,TURN RIGHT INTO LONDON ROAD,TURN RIGHT INTO OLD PRETORIA ROAD,TURN LEFT INTO MARLBORO DRIVE ,TURN RIGHT INTO BOWLING ROAD,TURN LEFT INTO SOUTH STREET,TURN RIGHT INTO RIVONIA ROAD,TURN RIGHT INTO OUTSPAN ,TURN RIGHT INTO BALLY CLARE DRIVE,TURN RIGHT INTO COLERAINE DRIVE,TURN LEFT INTO SUMMIT ROAD,TURN RIGHT INTO DOVENSHIRE AVENUE,TURN RIGHT INTO CAMBRIDGE ROAD,PROCED STRAIGHT INTO UMHLANGA AVENUE,TURN LEFT INTO UMKOMAAZ STREET,TURN RIGHT INTO ISIPINGO STREET, TURN RIGHT INTO DROP OFF AND LOAD AND RETURN BACK SAME ROUTE TO 15TH AVENUE TAXI RANK (JOINT VENTURE-ATA)

- 7.1.1.3. ALEXANDRA MAIN TAXI RANK @ 15TH AVENUE (Origin), Sunnghill (Midrand / Ivory Park) (Destination) -GPCOJ(ARMSTA)0201 A1(1205IE1205J700138584)FROM 15TH AVENUE TAXI RANK IN ALEXANDRA LOAD, TURN LEFT INTO ROOSEVELDT STREET, TURN RIGHT INTO 16TH AVENUE, TURN LEFT INTO LONDON ROAD, TURN LEFT INTO N3, TURN LEFT INTO DE VILLIERS GRAAF MOTORWAY, TURN RIGHT INTO WOODMEAD DRIVE, TURN LEFT INTO MAXWELL DRIVE, PROCEED STRAIGHT INTO SPITFIRE STREET, TURN LEFT INTO TUDOR STREET, TURN RIGHT INTO LINGERETT AVENUE, TURN LEFT INTO TANA ROAD, TURN LEFT INTO NAIVASHA STREET, DROP OFF AND LOAD AT PICK UP POINT AT CORNER MALINDI ROAD AND NAIVASHA ROAD, TURN RIGHT INTO SUNNINGHILL SHOPPING CENTRE DROP OFF AND LOAD AND RETURN BACK SAME ROUTE TO 15TH AVENUE TAXI RANK.
- 7.1.1.4. Pan Africa (Third & Second) (Origin), Sunnghill (Midrand / Ivory Park) (Destination) -GPCOJ(ARMSTA)0201A3(1000HL1205J700138583) ALEXANDRA PAN AFRICAN TAXI RANK SUNNINGHILL SHOPPING CENTRE TEMPORARY ALLOCATED TAXI RANK FROM ALEXANDRA PAN AFRICAN TAXI RANK LOAD, TURN LEFT INTO 3rd STREET,TURN RIGHT INTO WATT STREET,TURN RIGHT INTO OLD PRETORIA ROAD,TURN LEFT INTO WOODMEAD DRIVE, TURN LEFT INTO MAXWELL DRIVE,PROCEED STRAIGHT INTO SPITFIRE STREET,TURN LEFT INTO TUDOR STREET,TURN RIGHT INTO LINGERETT AVENUE,TURN LEFT INTO TANA ROAD INTO SUNNINGHILL SHOPPING CENTRE DROP OFF AND LOAD AND RETURN BACK SAME ROUTE TO PAN AFRICAN TAXI RANK.
- 7.1.1.5. ALEXANDRA PAN AFRICA TAXI RANK (Origin), Sunnnghill (Midrand / Ivory Park) (Destination) -GPCOJ(ARMSTA)0201A1(1001NM1205J700138575) ALEXANDRA PAN AFRICAN TAXI RANK SUNNINGHILL SHOPPING CENTRE TEMPORARY ALLOCATED TAXI RANK FROM ALEXANDRA PAN AFRICAN TAXI RANK LOAD, TURN LEFT INTO 3rd STREET, TURN RIGHT INTO WATT STREET,TURN RIGHT INTO OLD PRETORIA ROAD,TURN LEFT INTO MARLBORO DRIVE,TURN RIGHT INTO BOWLING AVENUE,PROCEED STRAIGHT INTO NANYUKI ROAD,TURN LEFT INTO TANA ROAD,PROCEED INTO SUNNING HILL SHOPPING CENTRE TEMPORARY ALLOCATED TAXI RANK AND RETURN BACK THE SAME ROUTE TO ALEXANDRA PAN AFRICAN TAXI RANK.
- 7.1.1.6. WOODMEAD (R55) (Woodmead) (Origin), SANDTON TAXI RANK (Destination) GPCOJ(ARMSTA)0256 (136IJF1001NO00138826)WOODMEAD TEMPORARY ALLOCATED TAXI RANK(Cnr. WOODLANDS DRIVE AND WOODMEAD DRIVE) SANDTON TAXI RANK FROM WOODMEAD TEMPORARY ALLOCATED TAXI RANK(Cnr. WOODLANDS DRIVE WOODMEAD DRIVE),LOAD,TURN RIGHT INTO WOODLANDS DRIVE,TURN RIGHT INTO KELVIN DRIVE,TURN LEF TINTO RIVONIA ROAD,PROCEED STRAIGHT AND TURN RIGHT INTO GREYSTON

WOODLANDS DRIVE WOODMEAD DRIVE), LOAD, TURN RIGHT INTO WOODLANDS DRIVE, TURN RIGHT INTO KELVIN DRIVE, TURN LEF TINTO RIVONIA ROAD, PROCEED STRAIGHT AND TURN RIGHT INTO GREYSTON DRIVE, TURN LEF TINTO WEST STREET, TURN RIGHT INTO SANDTON TAXI RANK DROP OFF AND LOAD AND RETRUN BACK SAME ROUTE.

- 7.1.1.7. ALEXANDRA MAIN TAXI RANK @ 15TH AVENUE (Origin), LIMBRO PARK TEMPORARY ALLOCATED TAXI RANK (Destination) - GPCOJ(ARMSTA)0234 (1001KI1001NR00138733)FROM 15TH AVENUE, TURN LEFT INTO ROOSEVELDT, TURN RIGHT INTO LOMBARD ROAD, TURN LEFT INTO SOUTH AFRICA, TURN LEFT INTO AFRICA CRESCENT, INTO SOUTH AFRICA BLVD, TURN LEFT INTO ALGERIA DRIVE, TURN RIGHT INTO LOMBARDY ROAD, TURN RIGHT INTO FAR EAST BANK, TURN RIGHT INTO MARLBORO DRIVE, TURN LEFT INTO STAR SHEFFIELD DRIVE, TURN LEFT INTO BUSSINESS CENTRE, INTO LIMBRO PARK TEMPORARY ALLOCATED TAXI RANK DROP OFF AND LOAD AND RETURN BACK SAME ROUTE TO 15TH AVENUE TAXI RANK. (JOINT VENTURE –ATA)
- 7.1.1.8. ALEXANDRA MAIN TAXI RANK @ 15TH AVENUE (Origin), HELEN (Buccleugh) (Destination) -GPCOJ(ARMSTA)0212(1001KI136IIH00138623)FROM 15TH AVENUE TAXI RANK IN ALEXANDRA LOAD, TURN LEFT INTO ROOSEVELD STREET, TURN LEFT INTO LOMBARDY ROAD,TURN RIGHT INTO FAR EAST DRIVE,PROCEED STRAIGHT INTO CORNER NORTH WAY AND OLDENSWAY DROP OFF AND LOAD ,TURN RIGHT INTO OLD PRETORIA ROAD,TURN RIGHT INTO GIBSON DRIVE WEST ,TURN LEFT INTO BUCCLEUGH DRIVE,TURN LEFT INTO MARGARET AVENUE,TURN LEFT INTO HELEN STREET DROP OFF AND LOAD.

RETURN ROUTE :TURN LEFT INTO ALLISSON AVENUE, TURN RIGHT INTO BUCCLEUCH DRIVE, AND RETURN BACK SAME ROUTE TO 15TH AVENUE TAXI RANK.

7.1.1.9. ALEXANDRA PAN AFRICA TAXI RANK (Origin), HELEN (Buccleugh) (Destination) -GPCOJ(ARMSTA)0212A1(1001NM136IIH00138622)FROM ALEXANDRA PAN AFRICAN TAXI RANK LOAD, TURN LEFT NTO 3RD STREET, TURN RIGHT INTO WATT STREET, TURN RIGHT INTO OLD PRETORIA ROAD, PROCEED STRAIGHT INTO CORNER NORTHWAY AND OLD PRETORIA ROAD DROP OFF AND LOAD, PROCEED STRAIGHT AND TURN RIGHT INTO GIBSON DRIVE WEST, TURN LEFT INTO BUCCLEUCH RYLAAN, TURN LEFT INTO MARGARET AVENUE, TURN LEFT INTO HELEN STREET, DROP OFF AND LOAD, INTO BUCCLEUCH TEMPORARY ALLOCATED TAXI RANK AND RETURN BACK SAME ROUTE TO ALEXANDRA PAN AFRICAN TAXI RANK.

- 7.1.1.1 ALEXANDRA MAIN TAXI RANK @ 15TH AVENUE (Origin), Leeukop Prison (M71 Highway) (Destination) -GPCOJ(ARMSTA)0209(1001KI1000GL00138621)FROM 15TH AVENUE TAXI RANK IN ALEXANDRA LOAD, TURN RIGHT INTO ROOSEVELDT, TURN LEFT INTO 13TH AVENUE,TURN RIGHT INTO LONDON ROAD,TURN RIGHT INTO OLD PRETORIA ROAD,TURN LEFT INTO MARLBORO DRIVE, TURN RIGHT INTO BOWLING ROAD,TURN LEFT INTO SOUTH STREET,TURN RIGHT INTO RIVONIA ROAD,TURN LEFT INTO WITKOPPEN ROAD,TURN RIGHT INTO UMHLANGA AVENUE,TURN LEFT INTO UMKOMAAS STREET,TURN RIGHT INTO ISIPINGO ROAD,TURN RIGHT INTO LEEUKOP STAIRS DROP OFF AND LOAD AND RETURN BACK SAME ROUTE TO 15TH AVENUE TAXI RANK. (JOINT VENTURE –ATA)
- 7.1.1.1 ALEXANDRA PAN AFRICA TAXI RANK (Origin), Leeukop Prison (M71 Highway) (Destination) -GPCOJ(ARMSTA)0208A1(1001NM1000GL00138620)FROM ALEXANDRA PAN AFRICAN TAXI RANK LOAD, TURN LEFT INTO 3RD STREET, TURN RIGHT INTO WATT STREET, TURN RIGHT INTO OLD PRETORIA ROAD., TURN LEFT INTO MARLBORO DRIVE, TURN RIGHT INTO BOWLING, TURN LEFT INTO SOUTH ROAD, TURN RIGHT INTO RIVONIA ROAD, TURN LEFT INTO WITKOPPEN STREET, TURN RIGHT INTO MAIN ROAD(R55), INTO LEEUWKOP PRISON TEMPORARY ALLOCATED TAXI RANK DROP OFF AND LOAD AND RETURN BACK SAME ROUTE TO PAN AFRICAN TAXI RANK.

(JOINT VENTURE - ATA)

1) AOGPGP0114528 2) J MAHLANGU 6602165469088 7	3) 5 KROKODIL STREET, NORKEM PARK EXT 4, KEMPTON PARK, 1618 KEMPTON PARK TAXI ASSOCIATION
4) LGPGP0111666 Transfer of OL	5) 1 x 15 (Seating)
6)	Gazette Number: GPG110 (09 Apr 2014)

7.1.) Proposed List of Routes

7.1.1.) Minibus taxi-type service

- 7.1.1.1. KEMPTON PARK MAIN TAXI RANK (Origin), TEMBISA HOSPITAL TAXI RANK(MAIN LINE) (Destination) -GPEMMKPTA1402(1001N71001SE00054670)FROM KEMPTON PARK MAIN TAXI RANK LOAD, TURN LEFT INTO PRETORIA ROAD PROCEED AND TURN LEFT INTO C.R SWART, PROCEED STRAIGHT AND JOIN ZUURFONTEIN ROAD ALONG THE ROUTE DROP OFF AND LOAD, PROCEED STRAIGHT AND JOIN ANDREW MAPHETHU DRIVE DROP OFF AND LOAD, PROCEED ON ANDREW MAPHETHU ALONG THE ROUTE PASS THE FOLLOWING PLACES: MTHAMBEKA, SANGWENI, THITENG, LEKANENG, MPHO, ISIVANA, ISIZIBA, ENDULWENI ALONG THE ROUTE DROP OFF AND LOAD, PROCEED AND TURN RIGHT INTO HLAHLANDLELA STREET DROP OFF PROCEED AND TURN RIGHT INTO SAM MOLELE STREET DROP OFF, PROCEED AND TURN RIGHT INTO BRIAN MAZIBUKO DRIVE DROP OFF, PROCEED STRAIGHT UNTIL T-JUNCTION TURN RIGHT INTO REV RTJ NAMANE DRIVE DROP OFF AND LOAD, PROCEED TURN LEFT INTO RUTH FIRST STREET DROP OFF AND LOAD, PROCEED TURN RIGHT INTO ZEPH MOTHOPENG STREET DROP OFF AND LOAD, PROCEED AND JOIN GRIFFITHS MXENGE STREET DROP OFF AND LOAD, PROCEED AND TURN RIGHT INTO FLINT MAZIBUKO STREET DROP OFF AND LOAD, PROCEED INTO TEMBISA HOSPITAL TAXI RANK AT CORNER FLINT MAZIBUKO STREET AND SAMORA MACHEL STREET DROP OFF AND LOAD. IN RETURN: FROM TEMBISA HOSPITAL TAXI RANK AT CORNER FLINT MAZIBUKO AND SAMORA MACHEL STREET, TURN RIGHT INTO REV RTJ NAMANE AND RETURN BACK THE SAME ROUTE TO KEMPTON PARK MAIN TAXI RANK.
- 7.1.1.2. KEMPTON PARK MAIN TAXI RANK (Origin), MIDRAND MAIN TAXI RANK (Destination) -GPEMMKPTA1411(1001N71001KO10054671)FROM KEMPTON PARK MAIN TAXI RANK LOAWD TURN RIGHT INTO KRAAYENBRINK TURN LEFT INTO PRETORIA OLD TURN LEFT INTO C.R.SWART PROCEED STRAIGHT IN TO ZUURFONTEIN TURN LEFT INTO ALLANDALE ROAD TURN RIGHT INTO R101 TURN LEFT INTO SUTȚIE ROAD PROCEED STRAGHT TO JOIN JAMES STREET TURN RIGHT INTO OLD PRETORIA ROAD DROP OFF AND LOAQD PROCEED STRAIGHT AND TURN RIGHT INTO SOUTH STREET AND TURN LEFT INTO MARKET STREET TO MIDRAND TAXI RANK RETURN BACK SAME ROUTE.
- 7.1.1.3. TEMBISA HOSPITAL TAXI RANK(MAIN LINE) (Origin), SPARTAN INDUSTRIAL AREA CORNER FITTER AND GREEN ROAD (Destination) - GPEMMKPTA1408(1001SE1001TL00054672)FROM TEMBISA HOSPITAL LOAD TURN RIGHT INTO SAMORA MARCHEL TURN RIGHT INTO REVEREND NAMANI (3 OPTIONS) MAINLINE, STRAGHT LINE & RABASOTHO LINE TURN LEFT AND RIGHT INTO ANDREW MAPHETHO DRIVE PROCEED AND JOIN ZUURFONTEIN ROAD TURN RIGHT INTO PLEIN STREET DROP OF AND LOAD TURN LEFT INTO LOVATO STREET TURN RIGHT INTO FOREMAN DROP OFF AND LOAD TURN LEFT INTO VUURSLAG STREET DROP OFF AND LOAD BACK INTO FOREMAN PROCEED UNTIL JOIN PLEIN ROAD DROP OFF AND LOAD TURN RIGHT INTO CHESTNUT STREET DROP OFF AND LOAD OR PROCEED TO NEWTON STREET DROP OFF AND LOAD

OR TURN INTO KELVIN ROAD DROP OFF AND LOADS TO JOIN CORNER FITTER ROAD AND CHESTNUT DROP OFF AND LOAD.

- 7.1.1.4. TEMBISA HOSPITAL TAXI RANK(MAIN LINE) (Origin), ELANDSFONTEIN TEMPORARY ALLOCATED TAXI RANK (Destination) - GPEMMKPTA1415(1001SE1001TO00054673)FROM TEMBISA HOSPITAL LOAD TURN RIGHT INTO SAMORA MARCHEL TURN RIGHT INTO REVEREND NAMANI (3 OPTIONS) MAINLINE, STRAGHT LINE & RABASOTHO LINE TURN LEFT, OR RIGHT OR STRAIGHT INTO ANDREW MAPHETHO DRIVE PROCEED AND JOIN ZUURFONTEIN ROAD TO JOIN ISANDO ROAD PROCEED STRAIGHT DROP OFF AND LOAD TURN LEFT INTO DIESEL STREET TURN RIGHT INTO HATTINGH STREET PROCEED STRAIGHT INTO PROCEED STRAIGHT INTO CORNER KRAFT AND AMBER STREET ALONG THE ROUTE DROP OFF AND LOAD AND RETURN SAME ROUTE.
- 7.1.1.5. TEMBISA HOSPITAL TAXI RANK(MAIN LINE) (Origin), CROYDON TAXI RANK (Destination) -GPEMMKPTA1418A1(1001SE1001TQ00054674)FROM TEMBISA HOSPITAL LOAD TURN RIGHT INTO SAMORA MARCHEL TURN RIGHT INTO REVEREND NAMANI (3 OPTIONS) MAINLINE, STRAGHT LINE & RABASOTHO LINE TURN LEFT,OR TURN RIGHT OR PROCEED STRAIGHT INTO ANDREW MAPHETHO DRIVE PROCEED AND JOIN ZUURFONTEIN ROAD TO JOIN ISANDO ROAD TURN RIGHT INTO SERENA STREET DROP OFF AND LOAD ALONG THE ROUTE,TURN RIGHT INTO JACOB LOOTS PROCEED STRAIGHT INTO MAJOR MILLER, MAKE A U-TURN RETURN SAME ROUTE TILL TURN RIGHT INTO ISANDO ROAD TURN RIGHT INTO BRABAZON TO JOIN CROYDON TAXI RANK DROP OFF AND LOAD AND RETURN BACK SAME ROUTE TO TEMBISA HOSPITAL TAXI RANK.
- 7.1.1.6. TEMBISA HOSPITAL TAXI RANK(MAIN LINE) (Origin), ISANDO CROWN CORK TAXI RANK (Destination) -GPEMMKPTA1409(1001SE1001TM00054675)FROM TEMBISA HOSPITAL LOAD TURN RIGHT INTO SAMORA MARCHEL TURN RIGHT INTO REVEREND NAMANI (3 OPTIONS) MAINLINE, STRAIGHT LINE & RABASOTHO LINE TURN LEFT, OR RIGHT OR STRAIGHT INTO ANDREW MAPHETHO DRIVE PROCEED AND JOIN ZUURFONTEIN ROAD TO JOIN ISANDO ROAD TURN LEFT INTO BREWERY STREET TURN RIGHT INTO MONTEER STREET DROP OFF AND LOAD TURN RIGHT INTO FONDARY ROAD DROP OFF AND LOAD TO CROWNCORK ISANDO TAXI RANK AND RETURN BACK SAME ROUTE.
- 7.1.1.7. TEMBISA HOSPITAL TAXI RANK(MAIN LINE) (Origin), CROYDON TAXI RANK (Destination) -GPEMMKPTA1418(1001SE1001TQ00054676)FROM TEMBISA HOSPITAL LOAD TURN RIGHT INTO SAMORA MARCHEL TURN RIGHT INTO REVEREND NAMANI (3 OPTIONS) MAINLINE, STRAIGHT LINE & RABASOTHO LINE TURN LEFT, OR RIGHT OR STRAIGHT INTO ANDREW MAPHETHO DRIVE PROCEED AND JOIN ZUURFONTEIN ROAD TO JOIN ISANDO ROAD TURN RIGHT INTO BRABAZON INTO CROYDON TAXI RANK DDROP OFF AND LOAD AND RETURN SAME ROUTE TO TEMBISA HOSPITAL TAXI RANK.
- 7.1.1.8. KEMPTON PARK HOLDING AREA TEMPORARY ALLOCATED TAXI RANK (Origin), GERMISTON MAIN TAXI RANK (Destination) GPEMMKPTA1407(1001TJ1001MM00054677)kempKEMPTON PARK HOLDING AREA TEMPORARY ALLOCATED TAXI RANK LOAD TURN RIGHT INTO PRETOTRIA ROAD PROCEED STRAIGHT TO JOIN YORK STREET PROCEED STRAIGHT TO JET PARK ROAD DROP OFF AND LOAD ALONG THE ROUTE TURN RIGHT INTO NORTH REEF, TURN LEFT INTO KRAFT STREET PROCEED STRAIGHT TO ACACIA STREET PROCEED STRAIGHT TO HOMESTEAD STREET TURN RIGHT INTO MAIN REEF ROAD DROP OFF AND LOAD ALONG THE ROUTE TURN LEFT INTO STANLEY STREET DROP OFF AND LOAD ALONG THE ROUTE TURN RIGHT INTO KESWICK ROAD PROCEED STRAIGHT TO JOIN VICTORIA ROAD TURN LEFT INTO JACK STREET PROCEED STRAIGHT TO PARK, TURN RIGHT INTO RAILWAY STREET TURN LEFT INTO PLANTATION ROAD TURN RIGHT INTO THE GERMISTON MAIN TAXI RANK.
- 7.1.1.9. KEMPTON PARK MAIN TAXI RANK (Origin), PHOMOLONG TAXI RANK (Destination) -GPEMMKPTA1406(1001N71001MS00054678)KEMPTON PARK MAIN TAXI RANK LOAD TURN LEFT INTO PRETORIA ROAD PROCEED STRAIGHT AND TURN RIGHT INTO C.R. SWART DRIVE, TO JOIN ZUURFONTEIN ROAD ALONG THE ROUTE DROP OFF AND LOAD PROCEED STRAIGHT TO ANDREW MAPHETO ALONG THE ROUTE DROP OFF AND LOAD ,TURN LEFT INTO S.M. SONGO ROAD DROP OFF AND LOAD ALONG THE ROUTE , TURN LEFT INTO MADUNA DRIVE , TURN RIGHT INTO EDWARD AVENUE TURN LEFT TO PHOMOLONG TAXI RANK RETURN BACK TURN RIGHT INOT EDWARD ROAD TURN RIGHT INTO MADUNA, TURN LEFT INTO S.M.SONGO ,TURN RIGHT INTO ANDREW MAPHETHO TO KEMPTON PARK MAIN TAXI RANK.
- 7.1.1.1 KEMPTON PARK HOLDING AREA TEMPORARY ALLOCATED TAXI RANK (Origin), POMONA CORNER HIGH STREET AND THOMAS STREET TEMPORARY ALLOCATED TAXI RANK (Destination) -GPEMMKPTA1410(1001TJ1001TR00054650)FROM KEMPTON PARK HOLDING TEMPORARY ALLOCATED TAXI RANK LOAD TURN RIGHT INTO PRETORIA ROAD TURN LEFT INTO PARK STREET TURN RUGHT LANGENHOVEN STREET TURN LEFT INTO ALBATROS PROCEED STRAIGHT TO POMONA ROAD DROP OFF AND LOAD PROCEED STRAIGHT TO 3RD AVENUE PROCEED STRAIGHT TO ELM ROAD TURN RIGHT INTO GLEN GORIE STREET PROCEED TO BENONI TURN RIGHT INTO QUEENSBERY STREET DROP OFF AND LOAD, PROCEED AND TURN LEFT AT THOMAS DROP OFF AND LOAD TURN RIGHT OR LEFT INTO HIGH ROAD DROP OFF AND LOAD PROCEED ON LEFT ON HIGH ROAD TURN RIGHT INTO GREAT NORTH TURN LEFT INTO POMONA ROAD TO JOIN ALBATROS TURN RIGHT CIPRESS STREET AND TURN LEFT TO JOIN PARK STREET OR TURN RIGHT INTO GLADIATOR AND TURN LEFT TO JOIN PARK TURN RIGHT AT PRETORUIS STREET AND LEFT INTO KEMPTON PARK HOLDING AREA.

- 7.1.1.1 KEMPTON PARK HOLDING AREA TEMPORARY ALLOCATED TAXI RANK (Origin), DAVEYTON SQUARE TAXI RANK (Destination) - GPEMMKPTA1416(1001TJ1001TP00054651)FROM KEMPTON PARK HOLDING AREA TEMPORARY ALLOCATED TAXI RANK LOAD TURN RIGHT INTO PRETORIA ROAD TURN LEFT INTO PARKS ROAD (3 OPTIONS) GLADIATOR, CYPRESS AND LANGENHOVEN TURN RIGHT INTO ALBATROS PROCEED STRAIGHT INTO POMONA ROAD PROCEED TO 3RD AVENUE PROCEED STRAIGHT INTO ELM ROAD PROCEED STRAIGHT INTO BIRCH ROAD TURN LEFT INTO ZESFONTEIN ROAD TURN RIGHT INTO GELDENHUIS ROAD TURN RIGHT INTO KERK STREET TURN LEFT INTO LURIE STREET PROCEED STRAIGHT TO JOIN TURTON PROCEED STRAIGHT TO ESSELEN TURN RIGHT INTO EMBUSWENI TO JOIN DAVEYTON SQUARE TAXI RANK DROP OFF AND LOAD, AND RETURN BACK SAME ROUTE TO ISANDO/CROWN CORK TAXI RANK AT FOUNDARY ROAD.
- 7.1.1.1 KEMPTON PARK HOLDING AREA TEMPORARY ALLOCATED TAXI RANK (Origin), ALEXANDRA (WYNBERG) CORNER 4TH STREET AND NORTH STREET (Destination) - GPEMMKPTA1414(1001TJ1001TT10054652)FROM KEMPTON PARK HOLDING AREA TEMPORARY ALLOCATED TAXI RANK LOAD TURN RIGHT INTO PRETORIA TURN RIGHT INTO PLEIN ST6REET TURN RIGHT INTO ZUURFONTEIN ROAD LEFT INTO PARKLAND ROAD LEFT INTO MODDERFONTEIN PROCEED STRAIGHTDROP OFF AND LOAD RIGHT INTO WORDS WORTH PROCEED TO MAIN ROAD PROCEED STRAIGHT INTO CUNNING ROAD DROP OFF AND LOAD PROCEDE STRAIGHT TURN LEFT INTO WYNBERG/ LONDON ROAD PROCEED STRAIGHT TO ARKWRIGHT TURN RIGHT INTO 3RD STREET TURN L EFT DROP OFF AND LOAD AND TURN RIGHT INTO 4TH STREET PROCEED TO ALEXANDRA (WYNBERG) CORNER 4TH STREET AND NORTH STREET.

ALTERNATIVE ROUTE:

FROM CUNNING ROAD PROCEED STRAIGHT TO 13TH AVENUE DROP OFFR AND LOAD TURN LEFT INTO ROOSEVELDT DROP OFF ALONG THE ROUTE , TURN RIGHT INTO 1ST AVENUE TURN LEFT INTO 2ND STREET TURN LEFT AND TURN RIGHT INTO 4TH STREET AT THE TAXI RANK DROP OFF AND LOAD RETURN SAME ROUTE.

- 7.1.1.1 KEMPTON PARK HOLDING AREA TEMPORARY ALLOCATED TAXI RANK (Origin), BRAKPAN TAXI RANK (Destination) GPEMMKPTA1413(1001TJ10010700054653)FROM KEMPTON PARK HOLDING AREA TEMPORARY ALLOCATED TAXI RANK LOAD TURN LEFT INTO PRETORIA ROAD ,TURN RIGHT INTO CENTRAL AVENUE JOIN VOORTREKKER STREET JOIN R21 PROCEED STRAIGHT TO JOIN N2 TURN LEFT INTO N12 PROCEED STRAIGHT TURN RIGHT INTO SNAKE ROAD,TURN LEFT INTO M46 ROAD PROCEED STRAIGHT DROP OFF AND LOAD ALONG THE ROUTE TURN LEFT INTO BRAKPAN ROAD PROCEED STRAIGHT TO STATION ROAD DROP OFF AND LOAD AT BRAKPAN TAXI RANK AND RETURN BACK SAME ROUTE.
- 7.1.1.1 KEMPTON PARK HOLDING AREA TEMPORARY ALLOCATED TAXI RANK (Origin), BOKSBURG DUNSWART TAXI RANK (Destination) - GPEMMKPTA1412(1001TJ1001TN00054654)FROM KEMPTON PARK HOLDING AREA TEMPORARY ALLOCATED TAXI RANK LOAD TURN LEFT INTO PRETORIA ROAD TURN RIGHT INTO CENTRAL AVENUE TO JOIN VOORTREKKER ROAD, JOIN R21 PROCEED STRAIGHT TO JOIN RIETFONTEIN DROP OFF AND LOAD AT EAST RAND MALL PROCEED STRAIGHT AND DROP OFF ALONG THE ROAD TURN LEFT INTO CARSON STREET TO JOIN MAIN REEF ROAD INTO THE DUNSWART TAXI RANK , RETURN ON R21 TURN LEFT INTO GRIFFITHS STREET DROP OFF TURN RIGHT INTO PRETORIA ROAD DROP OFF PROCEED TO YORK STREET PROCEED STRAIGHT TO PRETORIA ROAD TURN LEFT INTO A HOLDING AREA .
- 7.1.1.1 KEMPTON PARK HOLDING AREA TEMPORARY ALLOCATED TAXI RANK (Origin), BOKSBURG DUNSWART TAXI RANK (Destination) - GPEMMKPTA1412A1(1001TJ1001TN00054655)FROM KEMPTON PARK HOLDING AREA TEMPORARY ALLOCATED TAXI RANK LOAD TURN RIGHT INTO PRETORIA ROAD TURN LEFT INTO PARK STREET, TURN RIGHT INTO GLADIATOR STREET/ CYPRESS/ LANGENHOVEN STREET TURN RIGHT INTO ALBATROS STREET DROP OFF AND LOAD ALONG THE ROUTE PROCEED STRAIGHT AND TURN AND RIGHT INTO GREAT NORTH TURN RIGHT INTO ATLAS ROAD DROP OFF AND LOAD PROCEED STRAIGHT AND TURN LEFT AND RIGHT INTO MAIN REEF ROAD INTO DUNSWART DROP OFF AND LOAD.
- 7.1.1.1 KEMPTON PARK HOLDING AREA TEMPORARY ALLOCATED TAXI RANK (Origin), JOHANNESBURG CORNER DE VILLIERS STREET AND CLAIM STREET TEMPORARY ALLOCATED TAXI RANK (Destination) -GPEMMKPTA1404A1(1001TJ1001TS10054656)FROM KEMPTON PARK HOLDING AREA TEMPORARY ALLOCATED TAXI RANK LOAD, TURN LEFT INTO PRETORIA ROAD, PROCEED AND TURN RIGHT CENTRAL AVENUE, PROCEED AND JOIN VOORTREKKER ROAD, PROCEED AND TURN RIGHT INTO R21, PROCEED STRAIGHT AND JOIN R24, PROCEED AND JOIN N12, PROCEED AND JOIN BROADWAY ROAD DROP OFF, PROCEED AND JOIN KITCHENER AVENUE DROP OFF, PROCEED AND JOIN BEZEDUINHOUT ROAD DROP OFF, PROCEED AND JOIN COMMISSIONER STREET DROP OFF, AND TURN RIGHT INTO TROYE STREET DROP OFF, PROCEED AND JOIN TWIST STREET DROP OFF, TURN RIGHT INTO NOORD STREET DROP OFF, TURN RIGHT INTO JOHANNESBURG CORNER DE VILLIERS STREET AND CLAIM STREET TEMPORARY ALLOCATED TAXI RANK DROP OFF AND LOAD.

RETURN: FROM JOHANNESBURG CORNER DE VILLIERS STREET AND CLAIM STREET TEMPORARY ALLOCATED TAXI RANK, PROCEED AND INTO CLAIM STREET AND TURN LEFT INTO MARKET STREET, RETURN BACK THE SAME ROUTE UNTIL R24, TURN LEFT INTO BARBARA ROAD, TURN BARBARA ZONE ROAD

DROP OFF AND LOAD, PROCEED AND JOIN ANDRE GREYVENSTEIN STREET DROP OFF AND LOAD, TURN LEFT INTO YORK STREET DROP OFF AND LOAD PROCEED AND JOIN PRETORIA ROAD DROP OFF AND LOAD, TURN LEFT INTO KEMPTON PARK HOLDING AREA TEMPORARY ALLOCATED TAXI RANK.

- 7.1.1.1 KEMPTON PARK HOLDING AREA TEMPORARY ALLOCATED TAXI RANK (Origin), IMPALA TEMPORARY ALLOCATED TAXI RANK (Destination) - GPEMMKPTA1405(1001TJ1001TK00054657)FROM KEMPTON PARK HOLDING AREA TEMPORARY ALLOCATED TAXI RANK LOAD, TURN LEFT INTO PRETORIA ROAD, PROCEED AND TURN RIGHT CENTRAL AVENUE, PROCEED AND JOIN VOORTREKKER ROAD, PROCEED AND TURN LEFT TO JOIN R21, PROCEED STRAIGHT AND TURN LEFT AND TURN RIGHT INTO ATLAS ROAD DROP OFF AND LOAD,TURN RIGHT AND PROCEED STRAIGHT AND TURN RIGHT INTO BONAERO DRIVE, TURN RIGHT AND MAKE A U- TURN , DROP OFF AND LOAD AT SAFAIR FACTORY TURN RIGHT AT JMB HERTZOG PROCEED STRAIGHT AND JOIN TEMPEL HOF SOUTH AND TURN RIGHT INTO ALTLAS TURN RIGHT INTO DENEL AVIATION ,TURN RIGHT INTO ATLAS ROAD ,TURN LEFT INTO FINCH ROAD DROP OFF AND LOAD ,TURN RIGHT INTO REIER ROAD DROP OFF AND LOAD, PROCEED TO JOIN MERCURY STREET, TURN RIGHT INTO ATLAS DROP OFF AND LOAD AT IMPALA TEMPORARY ALLOCATED TAXI RANK RETURN BACK TO JOIN ATLAS ROAD,TURN RIGHT AND JOIN ALBATROS TURN RIGHT CIPRESS STREET AND TURN LEFT TO JOIN PARK STREET OR TURN RIGHT INTO GLADIATOR AND TURN LEFT TO JOIN PARK TURN RIGHT AT PRETORUIS STREET AND LEFT INTO KEMPTON PARK HOLDING AREA TEMPORARY ALLOCATED.
- 7.1.1.1 ISANDO CROWN CORK TAXI RANK (Origin), KEMPTON PARK HOLDING AREA TEMPORARY ALLOCATED TAXI RANK (Destination) - GPEMMKPTA1417(1001TM1001TJ00054658)FROM KEMPTON PARK HOLDING AREA TEMPORARY ALLOCATED TAXI RANK LOAD, TURN LEFT INTO PRETORIA ROAD, PROCEED AND TURN RIGHT CENTRAL AVENUE, PROCEED AND JOIN VOORTREKKER ROAD, PROCEED AND TURN RIGHT INTO R21, PROCEED STRAIGHT AND JOIN R24, PROCEED AND JOIN N12, PROCEED AND JOIN BROADWAY ROAD DROP OFF, PROCEED AND JOIN KITCHENER AVENUE DROP OFF, PROCEED AND JOIN BEZEDUINHOUT ROAD DROP OFF, PROCEED AND JOIN COMMISSIONER STREET DROP OFF, AND TURN RIGHT INTO TROYE STREET DROP OFF, PROCEED AND JOIN TWIST STREET DROP OFF, TURN RIGHT INTO NOORD STREET DROP OFF, TURN RIGHT INTO JOHANNESBURG CORNER DE VILLIERS STREET AND CLAIM STREET TEMPORARY ALLOCATED TAXI RANK DROP OFF AND LOAD.

RETURN: FROM JOHANNESBURG CORNER DE VILLIERS STREET AND CLAIM STREET TEMPORARY ALLOCATED TAXI RANK, PROCEED AND INTO CLAIM STREET AND TURN LEFT INTO MARKET STREET,

RETURN BACK THE SAME ROUTE UNTIL R24, TURN LEFT INTO BARBARA ROAD, TURN BARBARA ZONE ROAD DROP OFF AND LOAD, PROCEED AND JOIN ANDRE GREYVENSTEIN STREET DROP OFF AND LOAD, TURN LEFT INTO YORK STREET DROP OFF AND LOAD PROCEED AND JOIN PRETORIA ROAD DROP OFF AND LOAD, TURN LEFT INTO KEMPTON PARK HOLDING AREA TEMPORARY ALLOCATED TAXI RANK.

7.1.1.1 KEMPTON PARK HOLDING AREA TEMPORARY ALLOCATED TAXI RANK (Origin), JOHANNESBURG CORNER DE VILLIERS STREET AND CLAIM STREET TEMPORARY ALLOCATED TAXI RANK (Destination) -GPEMMKPTA1404(1001TJ1001TS10054659)FROM KEMPTON PARK HOLDING AREA TEMPORARY ALLOCATED TAXI RANK LOAD, TURN LEFT INTO PRETORIA ROAD, PROCEED AND TURN RIGHT CENTRAL ROAD, PROCEED AND JOIN VOORTREKKER ROAD, PROCEED AND TURN RIGHT INTO R21, PROCEED STRAIGHT AND JOIN R24, PROCEED AND JOIN N12, PROCEED AND JOIN BROADWAY ROAD DROP OFF, PROCEED AND JOIN KITCHENER AVENUE DROP OFF, PROCEED AND JOIN BEZEDUINHOUT ROAD DROP OFF, PROCEED AND JOIN COMMISSIONER STREET DROP OFF, AND TURN RIGHT INTO TROYE STREET DROP OFF, PROCEED AND JOIN TWIST STREET DROP OFF, TURN RIGHT INTO NOORD STREET DROP OFF, TURN RIGHT INTO JOHANNESBURG CORNER DE VILLIERS STREET AND CLAIM STREET TEMPORARY ALLOCATED TAXI RANK DROP OFF AND LOAD.

IN RETURN: FROM JOHANNESBURG CORNER DE VILLIERS STREET AND CLAIM STREET TEMPORARY ALLOCATED TAXI RANK, PROCEED AND INTO CLAIM STREET AND TURN LEFT INTO MARKET STREET, RETURN BACK THE SAME ROUTE TO KEMPTON PARK HOLDING AREA TEMPORARY ALLOCATED TAXI RANK.

7.1.1.2 KEMPTON PARK MAIN TAXI RANK (Origin), TEMBISA HOSPITAL TAXI RANK(MAIN LINE) (Destination) -GPEMMKPTA1402A1(1001N71001SE00054660)FROM KEMPTON PARK MAIN TAXI RANK LOAD, INTO KRAAYENBRINK STREET, TURN LEFT INTO PRETORIA ROAD, PROCEED ALONG THE ROUTE DROP OFF AND LOAD, PROCEED STRAIGHT AND TURN LEFT INTO TEMBISA NEW ROAD ALONG THE ROUTE DROP OFF AND LOAD, PROCEED AND JOIN RUTH FIRST DROP OFF AND LOAD, TURN RIGHT INTO ZEPH MOTHOPENG ALONG THE ROUTE DROP OFF AND LOAD, PROCEED AND JOIN GRIFFITHS MXENGE STREET DROP OFF AND LOAD, PROCEED AND JOIN GRIFFITHS MXENGE STREET DROP OFF AND LOAD, PROCEED AND TURN RIGHT INTO FLINT MAZIBUKO STREET DROP OFF AND LOAD, PROCEED INTO TEMBISA HOSPITAL TAXI RANK AT CORNER FLINT MAZIBUKO STREET DROP OFF AND LOAD.

RETURN ROUTE : FROM TEMBISA HOSPITAL TAXI RANK AT CORNER FLINT MAZIBUKO AND SAMORA MACHEL STREET, JOIN SAMORA MACHEL, TURN RIGHT INTO REV RTJ NAMANE STREET ALONG THE ROUTE DROP OFF AND LOAD, RETURN BACK THE SAME ROUTE TO KEMPTON PARK MAIN TAXI RANK.

7.1.1.2 KEMPTON PARK MAIN TAXI RANK (Origin), RABIE RIDGE TAXI RANK (Destination) -GPEMMKPTA1401(1001N71001TI00054669)FROM KEMPTON PARK MAIN TAXI RANK LOAD, TURN LEFT INTO

PRETORIA ROAD PROCEED AND TURN LEFT INTO C.R SWART, PROCEED STRAIGHT AND JOIN ZUURFONTEIN ROAD ALONG THE ROUTE DROP OFF AND LOAD, PROCEED STRAIGHT AND TURN LEFT INTO MODDERFONTEIN ROAD DROP OFF, PROCEED AND TURN RIGHT INTO RIETDUIKER ROAD DROP OFF, TURN LEFT KRAAI STREET DROP OFF, TURN LEFT INTO RABIE RIDGE TAXI RANK, DROP OFF AND LOAD RETURN BACK THE SAME ROUTE TO KEMPTON PARK MAIN TAXI RANK.

1) AOGPGP0114535 2) MM RAMONYAI 6006040439086	3) 2002 DLAMINI, EXTENTION 2, MOROKA, 1818
1	ALEXANDRA TAXI ASSOCIATION
4) LGPGP0166792 Transfer of OL6)	5) 1 x 15 (Seating) Gazette Number: GPG110 (09 Apr 2014)

7.1.) Proposed List of Routes

7.1.1.) Minibus taxi-type service

- 7.1.1.1. JOHANNESBURG PARK CENTRAL TAXI RANK/JACK MINCER (Origin), LIMBRO PARK BUSINESS CENTRE TEMPORARY ALLOCATED TAXI RANK (Destination) - GPCOJATA0332(1001KS1001KW00051456)FROM JCK MINCER PARK CENTRAL TAXI RANK, TURN LEFT INTO TWIST, TURN RIGHT INTO CLARANDON PLACE, PROCEED INTO LOUI BOTHA AVE, TURN RIGHT INTO HATHON STREET, TURNLEFT INTO JOSEPH STREET, TURN RIGHT INTO ATHOL, TURN LEFT INTO JHB ROAD, TURN LEFT MODDERFONTEIN ROAD, TURN LEFT WORDSWORTH STREET, TURN RIGHT INTO SHAKESPEAR STREET,
- 7.1.1.2. JOHANNESBURG PARK CENTRAL TAXI RANK/JACK MINCER (Origin), RANDBURG MAIN TAXI RANK @ HOMESTEAD ROAD (Destination) - GPCOJATA0325(1001KS1001L700051457)FROM JOHANNESBURG PARK CENTRAL TAXI RANK, LEFT INTO TWIST STREET PROCEED INTO EMPIRE ROAD, RIGHT INTO JAN SMUTS AVENUE, LEFT INTO RANDBURG TAXI RANK (OFF-LOAD), BACK INTO JAN SMUTS, RIGHT INTO HENDRICK VERWOERD DRIVE, LEFT INTO HOMESTEAD TAXI RANK (OFF-LOAD), BACK INTO HENDRICK VERWOERD INTO MAIN ROAD, TURN LEFT INTO WILLIAM NICOL, INTO SLOWNS SHOPPING CENTRE, BACK INTO WILLIAM NICOL, RIGHT INTO PETER PLACE, INTO HOMESTEAD TAXI RANK. RETURN WITH THE SAME ROUTE AS ABOVE
- 7.1.1.3. JOHANNESBURG PARK CENTRAL TAXI RANK/JACK MINCER (Origin), SANDTON MAIN TAXI RANK @ 5TH STREET (Destination) - GPCOJATA0328(1001KS1001KU00051467)FROM JOHANNESBURG PARK CENTRAL TAXI RANK/ JACK MINCER, TURN LEFT INTO TWIST, TURN RIGHT INTO CLARENDEN PLACE, PROCEED TO LOUIS BOTHA AVENUE, LEFT INTO HOUGHTON DRIVE INTO JOE SLOVO DRIVE, TURN RIGHT INTO NEWTON ROAD, TURN LEFT WEST STREET, PROCEED STRAIGHT INTO CENTRAL STREET. TURN RIGHT INTO PRETORIA STREET VIA OAKLANDS, LEFT INTO KRUGER STREET, TURN LEFT INTO ATHOL OAKLANDS ROADS VIA BERNAM, TURN LEFT INTO CENTRAL AVENUE, TURN RIGHT INTO RIVONIA ROAD. LEFT INTO SANDTON TAXI RANK, BACK INTO RIVONIA ROAD, TURN LEFT INTO GRAYSTON DRIVE, TURN RIGHT INTO 11TH STREET IN BENMORE. VIA PARKMORE BUS AND TAXI TERMINAL, PROCEED TO PARKMORE GARDERNS, TURN RIGHT INTO OLYMPIA AVENUE, PROCEED INTO COLERAINE DRIVE TURN LEFT INTO BALLYCLARE DRIVE, RIGHT INTO RIVER CLUB SHOPPING CETRE, LFET INTO COLERAINE DRIVE, TURN LEFT INTO SUMMIT DRIVE INTO RIVERSIDE SHOPING CENTRE, BACK INTO BRYNSTON DRIVE, BACK INTO SUMMIT DRIVE VIA MORNING SHOPPING CENTRE, PROCEED TO MORNING SIDE MANOR, BACK INTO RIVONIA ROAD, RIGHT INTO RIVONIA BOULERVARD, LEFT INTO 12TH STREET, PETER VALE BACK INTO RIVONIA ROAD, LEFT INTO WITKOPEN, R564, LEFT INTO CAMBRIDGE BUSINESS PARK, INTO CAMBRIDGE ROAD INTO PETER VALE, TURN RIGHT INTO PAULSHOF PROCEED TO UMHLANGA AVENUE, LEFT INTO WITKOPEN ROAD(R564), LEFT INTO RIVONIA ROAD, PROCEED TO LEEUKOP GOLF COURSE RETURN TO LEEUKOP ROAD INTO THE SHOPPING CENTER, INTO RIVONIA ROAD, LEFT INTO WITKOPEN, LEFT INTO NANYUKI ROAD INT SUNNINGHILL BUSINNES PARK, BACK INTO NANYUKI ROAD INTO BOLLING AVENUE, INTO GALOR MANOR, RIGHT INTO GALOR MANOR SHOPPING CENTER, BACK INTO BOLLING ROAD, STRAIGHT INTO KRAMER VILLE CBD AREA, PROCEED TO CATHRINE STREET, INTO 5TH STREET TAXI RANK IN SANDTON.
- 7.1.1.4. ALEXANDRA MAIN TAXI RANK @ 15TH AVENUE (Origin), RANDBURG MAIN TAXI RANK @ HOMESTEAD AND HENDRICK VERWOERD DRIVE (Destination) - GPCOJATA0330(1001KI1001LA00051474)FROM 15TH AVENUE TAXI RANK, TURN RIGHT INTO ROOSEVELT, TURN RIGHT WATT STREET, INTO PAN AFRICA TAXI RANK, LEFT INTO 3RD STREET, RIGHT INTO WATT, LEFT INTO MAIN PRETORIA ROAD, TURN RIGHT ARKWRIGHT ROAD, PROCEED INTO KATHRINE STREET, PROCEED TO GRAYSTON DRIVE, TURN RIGHT INTO SANDTON DRIVE, TURN RIGHT INTO WILLIAM NICO, TURN LEFT REPUBLIC ROAD, TURN RIGHT JAN SMUTS AVENUE, LEFT INTO RANDBURG MALL TAXI RANK(OFF-LOAD & PICK- UP), LEFT INTO JAN SMUTS AVENUE, RIGHT INTO HENDRICK VERWOERD DRIVE, LEFT INTO HOMESTEAD TAXI RANK

RETURN: TURN LEFT INTO HENDRIK VERWORED DRIVE, RIGHT INTO PETER PLACE, LEFT INTO THE SHOPPING CENTER, RETURN TO HENDRIK VERWOERD DRIVE, LEFT INTO JAN SMUTS, RIGHT INTO RANBURG MALL TAXI RANK, PICK-UP, TRAVEL BACK WITH THE SAME ROUTE AS ABOVE.

7.1.1.5. ALEXANDRA MAIN TAXI RANK @ 15TH AVENUE (Origin), JOHANNESBURG TEMPORARY ALLOCATED TAXI RANK @ CNR ALBERT & DELVERS STREET (Destination) - GPCOJATA0324(1001KI1001L600051484)FROM ALEXANDRA MAIN TAXI RANK AT 15TH AVENUE, RIGHT INTO ROOSEVELDT STREET, RIGHT INTO WATT STREET INTO PAN AFRICA TAXI RANK, LEFT INTO 3RD STREET, RIGHT INTO WATT STREET, LEFT INTO MAIN PRETORIA ROAD, PROCEED TO LOUIS BOTHA AVENUE, PROCEED TO CLARENDON PLACE, PROCEED TO KLEIN STREET, PROCEED INTO VON WILLIEGH STREET, LEFT INTO JOHANNESBURG TEMPOARY ALLOCATED TAXI RANK @ CORNER OF ALBERT AND DELVERS STREET).

RETURN JOURNEY, WITH THE SAME ROUTE UP TO PAN AFRICA TAXI RANK, LEFT INTO 2ND STREET, PROCEED TO SELBOURNE STREET, LEFT INTO 12TH AVENUE, RIGHT INTO SELBOURNE NORTH, RIGHT INTO 15TH AVENUE, LEFT INTO SELBOURNE, RIGHT INTO 18TH AVENUE, LEFT INTO ROOSEVELDT VIA EASTBANK, FAR EASTBANK, RIGHT INTO FAR EASTBANK DRIVE, LEFT INTO SOUTH AFRICA CRESCENT IN TSUTSUMANI VILLAGE, BACK USING SAME ROUTE TO 15TH AVENUE TAXI RANK.

7.1.1.6. JOHANNESBURG JACK MINCER TAXI RANK (Origin), QUEENS (Parktown Estate) (Destination) -GPCOJATA0341(1001YI135KIH00058476)FROM JOHANNESBURG PARK CENTRAL / JACK MINCER TAXI RANK, LOAD, TURN RIGHT INTO TWIST STREET, TURN LEFT INTO CLARENDON PLACE, TURN LEFT INTO BOUNDARY ROAD, TURN LEFT INTO RIDGE ROAD, TURN RIGHT INTO YORK STREET, PROCEED INTO JUBILEE STREET, TURN RIGHT INTO QUEENS STREET, PROCEED TO JOHANNESBURG HOSPITAL TAXI RANK, DROP OFF AND LOAD.

RETURN ROUTE

FROM JOHANNEBSURG HOSPITAL TAXI RANK, LOAD, TURN LEFT INTO JUBILEE STREET, PROCEED AND TURN LEFT INTO RIDGE ROAD, TURN RIGHT INTO BOUNDARY ROAD, TURN RIGHT INTO WILLIES ROAD, TURN LEFT INTO CLAIM STREET, TURN RIGHT INTO PLEIN STREET, PROCEED INTO JOHANNESBURG PARK CENTRAL TAXI RANK, DROP OFF AND LOAD.

7.1.1.7. ALEXANDRA MAIN TAXI RANK @ 15TH AVENUE (Origin), DOORNFONEIN BUS AND TAXI TERMINALS (RANK) (Destination) - GPCOJATA0314(1001KI1001KX00051488)FROM ALEXANDRA MAIN TAXI RANK AT 15TH AVENUE, TURN RIGHT INTO ROOSEVELDT, RIGHT INTO WATT STREET, PROCEED TO PAN AFRICA TAXI RANK TURN LEFT INTO 3RD STREET, TURN RIGHT INTO WATT STREET, TURN LEFT INTO MAIN PRETORIA ROAD PROCEED INTO LOUIS BOTHA AVENUE, TURN LEFT INTO JOE SLOVO DRIVE, LEFT INTO ST ANDREWS STREET, TURN RIGHT INTO BUS AND TAXI TERMINALS IN DOORFONTEIN.

RETURN JOURNEY: TURN RIGHT INTO CHARLES STREET, BACK INTO JOE SLOVO, RETURN JOUNEY AS DESCRIBED ABOVE IN REVERSE.

- 7.1.1.8. JOHANNESBURG PARK CENTRAL TAXI RANK/JACK MINCER (Origin), LIMBRO PARK BUSINESS CENTRE TEMPORARY ALLOCATED TAXI RANK (Destination) - GPCOJATA0313(1001KS1001KW00051462)FROM JOHANNESBURG PARK CENTRAL TAXI RANK, TURN RIGHT INTO TWIST, CLAREDON PLACE, LOUIS BOTHA AVENUE, RIGHT INTO DUNNATOR, HATHORN, LEFT VILJOEN, JOSEPH AVENUE, ATHOL, JOHANESSBURG ROAD. LEFT INTO 2ND STREET, CORLET DRIVE, VAN DER LINDE, CANNING ROAD, MAIN ROAD, SHAKESPEARE ROAD, RIGHT VICTORIA ROAD, LEFT INTO SHERDIDAN ROAD, RIGHT INTO LONDON ROAD, LEFT INTO 1ST ROAD, LEFT INTO 2ND AVENUE, RIGHT INTO 3RD ROAD, LEFT INTO MALBORO ROAD, RIGHT INTO LIMBRO PARK BUSINESS CENTRE TEMPORARY ALLOCATED TAXI RANK AND RETURN WITH THE SAME ROUTE IN REVERSE.
- 7.1.1.9. JOHANNESBURG PARK CENTRAL TAXI RANK/JACK MINCER (Origin), BRYANSTON TEMPORARY ALLOCATED TAXI RANK (Destination) - GPCOJATA0317(1001KS1001L000051461)FROM JOHANNESBURG PARK CENTRAL TAXI RANK, TURN LEFT INTO TWIST STREET, INTO EMPIRE ROAD, RIGHT INTO JAN SMUTS AVENUE, RIGHT INTO WILLIAM NICOL HIGHWAY, INTO BRYANSTON SHOPPING CENTRE TEMPORARY ALLOCATED TAXI RANK AT CORNER HOBART ROAD AND WILLIAM NICOL HIGHWAY.

RETURN: INTO WILLIAM NICOL, VIA SILOWNS BACK INT WILLIAM NICOL, INTO JAN SMUTS, LEFT INTO EMPIRE, RIGHT INTO CLAIM STREET, AND RIGHT INTO PLEIN STREET INTO PARK CENTRAL.

1) AOGPGP0114698 2) WM RATIBA 6208245310084	3) 419 KAKONGO STREET, LEBOENG SECTION,
9	TEMBISA, 1632 KEMPTON PARK TAXI
	ASSOCIATION
4) LGPGP0114234 Transfer of OL	5) 1 x 15 (Seating)

Gazette Number: GPG110 (09 Apr 2014)

7.1.) Proposed List of Routes

6)

- 7.1.1.) Minibus taxi-type service
- 7.1.1.1. TEMBISA HOSPITAL TAXI RANK(MAIN LINE) (Origin), ELANDSFONTEIN TEMPORARY ALLOCATED TAXI RANK (Destination) - GPEMMKPTA1415(1001SE1001TO00054673)FROM TEMBISA HOSPITAL LOAD TURN RIGHT INTO SAMORA MARCHEL TURN RIGHT INTO REVEREND NAMANI (3 OPTIONS) MAINLINE, STRAGHT LINE & RABASOTHO LINE TURN LEFT, OR RIGHT OR STRAIGHT INTO ANDREW MAPHETHO DRIVE PROCEED AND JOIN ZUURFONTEIN ROAD TO JOIN ISANDO ROAD PROCEED STRAIGHT DROP OFF AND LOAD TURN LEFT INTO DIESEL STREET TURN RIGHT INTO HATTINGH STREET PROCEED STRAIGHT INTO PROCEED STRAIGHT INTO CORNER KRAFT AND AMBER STREET ALONG THE ROUTE DROP OFF AND LOAD AND RETURN SAME ROUTE.
- 7.1.1.2. TEMBISA HOSPITAL TAXI RANK(MAIN LINE) (Origin), CROYDON TAXI RANK (Destination) -GPEMMKPTA1418A1(1001SE1001TQ00054674)FROM TEMBISA HOSPITAL LOAD TURN RIGHT INTO SAMORA MARCHEL TURN RIGHT INTO REVEREND NAMANI (3 OPTIONS) MAINLINE, STRAGHT LINE & RABASOTHO LINE TURN LEFT,OR TURN RIGHT OR PROCEED STRAIGHT INTO ANDREW MAPHETHO DRIVE PROCEED AND JOIN ZUURFONTEIN ROAD TO JOIN ISANDO ROAD TURN RIGHT INTO SERENA STREET DROP OFF AND LOAD ALONG THE ROUTE,TURN RIGHT INTO JACOB LOOTS PROCEED STRAIGHT INTO MAJOR MILLER, MAKE A U-TURN RETURN SAME ROUTE TILL TURN RIGHT INTO ISANDO ROAD TURN RIGHT INTO BRABAZON TO JOIN CROYDON TAXI RANK DROP OFF AND LOAD AND RETURN BACK SAME ROUTE TO TEMBISA HOSPITAL TAXI RANK.
- 7.1.1.3. TEMBISA HOSPITAL TAXI RANK(MAIN LINE) (Origin), ISANDO CROWN CORK TAXI RANK (Destination) -GPEMMKPTA1409(1001SE1001TM00054675)FROM TEMBISA HOSPITAL LOAD TURN RIGHT INTO SAMORA MARCHEL TURN RIGHT INTO REVEREND NAMANI (3 OPTIONS) MAINLINE, STRAIGHT LINE & RABASOTHO LINE TURN LEFT, OR RIGHT OR STRAIGHT INTO ANDREW MAPHETHO DRIVE PROCEED AND JOIN ZUURFONTEIN ROAD TO JOIN ISANDO ROAD TURN LEFT INTO BREWERY STREET TURN RIGHT INTO MONTEER STREET DROP OFF AND LOAD TURN RIGHT INTO FONDARY ROAD DROP OFF AND LOAD TO CROWNCORK ISANDO TAXI RANK AND RETURN BACK SAME ROUTE.
- 7.1.1.4. TEMBISA HOSPITAL TAXI RANK(MAIN LINE) (Origin), CROYDON TAXI RANK (Destination) -GPEMMKPTA1418(1001SE1001TQ00054676)FROM TEMBISA HOSPITAL LOAD TURN RIGHT INTO SAMORA MARCHEL TURN RIGHT INTO REVEREND NAMANI (3 OPTIONS) MAINLINE, STRAIGHT LINE & RABASOTHO LINE TURN LEFT, OR RIGHT OR STRAIGHT INTO ANDREW MAPHETHO DRIVE PROCEED AND JOIN ZUURFONTEIN ROAD TO JOIN ISANDO ROAD TURN RIGHT INTO BRABAZON INTO CROYDON TAXI RANK DDROP OFF AND LOAD AND RETURN SAME ROUTE TO TEMBISA HOSPITAL TAXI RANK.
- 7.1.1.5. KEMPTON PARK HOLDING AREA TEMPORARY ALLOCATED TAXI RANK (Origin), GERMISTON MAIN TAXI RANK (Destination) GPEMMKPTA1407(1001TJ1001MM00054677)kempKEMPTON PARK HOLDING AREA TEMPORARY ALLOCATED TAXI RANK LOAD TURN RIGHT INTO PRETOTRIA ROAD PROCEED STRAIGHT TO JOIN YORK STREET PROCEED STRAIGHT TO JET PARK ROAD DROP OFF AND LOAD ALONG THE ROUTE TURN RIGHT INTO NORTH REEF, TURN LEFT INTO KRAFT STREET PROCEED STRAIGHT TO ACACIA STREET PROCEED STRAIGHT TO HOMESTEAD STREET TURN RIGHT INTO MAIN REEF ROAD DROP OFF AND LOAD ALONG THE ROUTE TURN LEFT INTO STANLEY STREET DROP OFF AND LOAD ALONG THE ROUTE TURN RIGHT INTO STANLEY STREET DROP OFF AND LOAD ALONG THE ROUTE TURN RIGHT INTO KESWICK ROAD PROCEED STRAIGHT TO JOIN VICTORIA ROAD TURN LEFT INTO JACK STREET PROCEED STRAIGHT TO PARK, TURN RIGHT INTO RAILWAY STREET TURN LEFT INTO PLANTATION ROAD TURN RIGHT INTO THE GERMISTON MAIN TAXI RANK.
- 7.1.1.6. KEMPTON PARK MAIN TAXI RANK (Origin), PHOMOLONG TAXI RANK (Destination) -GPEMMKPTA1406(1001N71001MS00054678)KEMPTON PARK MAIN TAXI RANK LOAD TURN LEFT INTO PRETORIA ROAD PROCEED STRAIGHT AND TURN RIGHT INTO C.R. SWART DRIVE, TO JOIN ZUURFONTEIN ROAD ALONG THE ROUTE DROP OFF AND LOAD PROCEED STRAIGHT TO ANDREW MAPHETO ALONG THE ROUTE DROP OFF AND LOAD ,TURN LEFT INTO S.M. SONGO ROAD DROP OFF AND LOAD ALONG THE ROUTE , TURN LEFT INTO MADUNA DRIVE , TURN RIGHT INTO EDWARD AVENUE TURN LEFT TO PHOMOLONG TAXI RANK RETURN BACK TURN RIGHT INOT EDWARD ROAD TURN RIGHT INTO MADUNA, TURN LEFT INTO S.M.SONGO ,TURN RIGHT INTO ANDREW MAPHETHO TO KEMPTON PARK MAIN TAXI RANK.
- 7.1.1.7. KEMPTON PARK HOLDING AREA TEMPORARY ALLOCATED TAXI RANK (Origin), POMONA CORNER HIGH STREET AND THOMAS STREET TEMPORARY ALLOCATED TAXI RANK (Destination) -GPEMMKPTA1410(1001TJ1001TR00054650)FROM KEMPTON PARK HOLDING TEMPORARY ALLOCATED TAXI RANK LOAD TURN RIGHT INTO PRETORIA ROAD TURN LEFT INTO PARK STREET TURN RUGHT LANGENHOVEN STREET TURN LEFT INTO ALBATROS PROCEED STRAIGHT TO POMONA ROAD DROP OFF AND LOAD PROCEED STRAIGHT TO 3RD AVENUE PROCEED STRAIGHT TO ELM ROAD TURN RIGHT INTO GLEN GORIE STREET PROCEED TO BENONI TURN RIGHT INTO QUEENSBERY STREET DROP OFF AND LOAD, PROCEED AND TURN LEFT AT THOMAS DROP OFF AND LOAD TURN RIGHT OR LEFT INTO HIGH ROAD DROP OFF AND LOAD PROCEED ON LEFT ON HIGH ROAD TURN RIGHT INTO GREAT NORTH TURN LEFT INTO POMONA ROAD TO JOIN ALBATROS TURN RIGHT CIPRESS STREET AND TURN LEFT TO JOIN PARK STREET

OR TURN RIGHT INTO GLADIATOR AND TURN LEFT TO JOIN PARK TURN RIGHT AT PRETORUIS STREET AND LEFT INTO KEMPTON PARK HOLDING AREA.

- 7.1.1.8. KEMPTON PARK HOLDING AREA TEMPORARY ALLOCATED TAXI RANK (Origin), DAVEYTON SQUARE TAXI RANK (Destination) - GPEMMKPTA1416(1001TJ1001TP00054651)FROM KEMPTON PARK HOLDING AREA TEMPORARY ALLOCATED TAXI RANK LOAD TURN RIGHT INTO PRETORIA ROAD TURN LEFT INTO PARKS ROAD (3 OPTIONS) GLADIATOR, CYPRESS AND LANGENHOVEN TURN RIGHT INTO ALBATROS PROCEED STRAIGHT INTO POMONA ROAD PROCEED TO 3RD AVENUE PROCEED STRAIGHT INTO ELM ROAD PROCEED STRAIGHT INTO BIRCH ROAD TURN LEFT INTO ZESFONTEIN ROAD TURN RIGHT INTO GELDENHUIS ROAD TURN RIGHT INTO KERK STREET TURN LEFT INTO LURIE STREET PROCEED STRAIGHT TO JOIN TURTON PROCEED STRAIGHT TO ESSELEN TURN RIGHT INTO EMBUSWENI TO JOIN DAVEYTON SQUARE TAXI RANK DROP OFF AND LOAD, AND RETURN BACK SAME ROUTE TO ISANDO/CROWN CORK TAXI RANK AT FOUNDARY ROAD.
- 7.1.1.9. KEMPTON PARK HOLDING AREA TEMPORARY ALLOCATED TAXI RANK (Origin), ALEXANDRA (WYNBERG) CORNER 4TH STREET AND NORTH STREET (Destination) - GPEMMKPTA1414(1001TJ1001TT10054652)FROM KEMPTON PARK HOLDING AREA TEMPORARY ALLOCATED TAXI RANK LOAD TURN RIGHT INTO PRETORIA TURN RIGHT INTO PLEIN ST6REET TURN RIGHT INTO ZUURFONTEIN ROAD LEFT INTO PARKLAND ROAD LEFT INTO MODDERFONTEIN PROCEED STRAIGHTDROP OFF AND LOAD RIGHT INTO WORDS WORTH PROCEED TO MAIN ROAD PROCEED STRAIGHT INTO CUNNING ROAD DROP OFF AND LOAD PROCEDE STRAIGHT TURN LEFT INTO WYNBERG/ LONDON ROAD PROCEED STRAIGHT TO ARKWRIGHT TURN RIGHT INTO 3RD STREET TURN L EFT DROP OFF AND LOAD AND TURN RIGHT INTO 4TH STREET PROCEED TO ALEXANDRA (WYNBERG) CORNER 4TH STREET AND NORTH STREET.

ALTERNATIVE ROUTE:

FROM CUNNING ROAD PROCEED STRAIGHT TO 13TH AVENUE DROP OFFR AND LOAD TURN LEFT INTO ROOSEVELDT DROP OFF ALONG THE ROUTE, TURN RIGHT INTO 1ST AVENUE TURN LEFT INTO 2ND STREET TURN LEFT AND TURN RIGHT INTO 4TH STREET AT THE TAXI RANK DROP OFF AND LOAD RETURN SAME ROUTE.

- 7.1.1.1 KEMPTON PARK HOLDING AREA TEMPORARY ALLOCATED TAXI RANK (Origin), BRAKPAN TAXI RANK (Destination) - GPEMMKPTA1413(1001TJ1001O700054653)FROM KEMPTON PARK HOLDING AREA TEMPORARY ALLOCATED TAXI RANK LOAD TURN LEFT INTO PRETORIA ROAD ,TURN RIGHT INTO CENTRAL AVENUE JOIN VOORTREKKER STREET JOIN R21 PROCEED STRAIGHT TO JOIN N2 TURN LEFT INTO N12 PROCEED STRAIGHT TURN RIGHT INTO SNAKE ROAD,TURN LEFT INTO M46 ROAD PROCEED STRAIGHT DROP OFF AND LOAD ALONG THE ROUTE TURN LEFT INTO BRAKPAN ROAD PROCEED STRAIGHT TO STATION ROAD DROP OFF AND LOAD AT BRAKPAN TAXI RANK AND RETURN BACK SAME ROUTE.
- 7.1.1.1 KEMPTON PARK HOLDING AREA TEMPORARY ALLOCATED TAXI RANK (Origin), BOKSBURG DUNSWART TAXI RANK (Destination) - GPEMMKPTA1412(1001TJ1001TN00054654)FROM KEMPTON PARK HOLDING AREA TEMPORARY ALLOCATED TAXI RANK LOAD TURN LEFT INTO PRETORIA ROAD TURN RIGHT INTO CENTRAL AVENUE TO JOIN VOORTREKKER ROAD, JOIN R21 PROCEED STRAIGHT TO JOIN RIETFONTEIN DROP OFF AND LOAD AT EAST RAND MALL PROCEED STRAIGHT AND DROP OFF ALONG THE ROAD TURN LEFT INTO CARSON STREET TO JOIN MAIN REEF ROAD INTO THE DUNSWART TAXI RANK , RETURN ON R21 TURN LEFT INTO GRIFFITHS STREET DROP OFF TURN RIGHT INTO PRETORIA ROAD DROP OFF PROCEED TO YORK STREET PROCEED STRAIGHT TO PRETORIA ROAD TURN LEFT INTO A HOLDING AREA.
- 7.1.1.1 KEMPTON PARK HOLDING AREA TEMPORARY ALLOCATED TAXI RANK (Origin), BOKSBURG DUNSWART TAXI RANK (Destination) - GPEMMKPTA1412A1(1001TJ1001TN00054655)FROM KEMPTON PARK HOLDING AREA TEMPORARY ALLOCATED TAXI RANK LOAD TURN RIGHT INTO PRETORIA ROAD TURN LEFT INTO PARK STREET, TURN RIGHT INTO GLADIATOR STREET/ CYPRESS/ LANGENHOVEN STREET TURN RIGHT INTO ALBATROS STREET DROP OFF AND LOAD ALONG THE ROUTE PROCEED STRAIGHT AND TURN AND RIGHT INTO GREAT NORTH TURN RIGHT INTO ATLAS ROAD DROP OFF AND LOAD PROCEED STRAIGHT AND TURN LEFT AND RIGHT INTO MAIN REEF ROAD INTO DUNSWART DROP OFF AND LOAD.
- 7.1.1.1 KEMPTON PARK HOLDING AREA TEMPORARY ALLOCATED TAXI RANK (Origin), JOHANNESBURG CORNER DE VILLIERS STREET AND CLAIM STREET TEMPORARY ALLOCATED TAXI RANK (Destination) GPEMMKPTA1404A1(1001TJ1001TS10054656)FROM KEMPTON PARK HOLDING AREA TEMPORARY ALLOCATED TAXI RANK LOAD, TURN LEFT INTO PRETORIA ROAD, PROCEED AND TURN RIGHT CENTRAL AVENUE, PROCEED AND JOIN VOORTREKKER ROAD, PROCEED AND TURN RIGHT INTO R21, PROCEED STRAIGHT AND JOIN R24, PROCEED AND JOIN N12, PROCEED AND JOIN BROADWAY ROAD DROP OFF, PROCEED AND JOIN KITCHENER AVENUE DROP OFF, PROCEED AND JOIN BEZEDUINHOUT ROAD DROP OFF, PROCEED AND JOIN COMMISSIONER STREET DROP OFF, AND TURN RIGHT INTO TROYE STREET DROP OFF, PROCEED AND JOIN TWIST STREET DROP OFF, TURN RIGHT INTO NOORD STREET DROP OFF, TURN RIGHT INTO JOHANNESBURG CORNER DE VILLIERS STREET AND CLAIM STREET TEMPORARY ALLOCATED TAXI RANK DROP OFF AND LOAD.

RETURN: FROM JOHANNESBURG CORNER DE VILLIERS STREET AND CLAIM STREET TEMPORARY

ALLOCATED TAXI RANK, PROCEED AND INTO CLAIM STREET AND TURN LEFT INTO MARKET STREET, RETURN BACK THE SAME ROUTE UNTIL R24, TURN LEFT INTO BARBARA ROAD, TURN BARBARA ZONE ROAD DROP OFF AND LOAD, PROCEED AND JOIN ANDRE GREYVENSTEIN STREET DROP OFF AND LOAD, TURN LEFT INTO YORK STREET DROP OFF AND LOAD PROCEED AND JOIN PRETORIA ROAD DROP OFF AND LOAD, TURN LEFT INTO KEMPTON PARK HOLDING AREA TEMPORARY ALLOCATED TAXI RANK.

- 7.1.1.1 KEMPTON PARK HOLDING AREA TEMPORARY ALLOCATED TAXI RANK (Origin), IMPALA TEMPORARY ALLOCATED TAXI RANK (Destination) - GPEMMKPTA1405(1001TJ1001TK00054657)FROM KEMPTON PARK HOLDING AREA TEMPORARY ALLOCATED TAXI RANK LOAD, TURN LEFT INTO PRETORIA ROAD, PROCEED AND TURN RIGHT CENTRAL AVENUE, PROCEED AND JOIN VOORTREKKER ROAD, PROCEED AND TURN LEFT TO JOIN R21, PROCEED STRAIGHT AND TURN LEFT AND TURN RIGHT INTO ATLAS ROAD DROP OFF AND LOAD,TURN RIGHT AND PROCEED STRAIGHT AND TURN RIGHT INTO BONAERO DRIVE, TURN RIGHT AND MAKE A U- TURN, DROP OFF AND LOAD AT SAFAIR FACTORY TURN RIGHT AT JMB HERTZOG PROCEED STRAIGHT AND JOIN TEMPEL HOF SOUTH AND TURN RIGHT INTO ALLAS TURN RIGHT INTO DENEL AVIATION ,TURN RIGHT INTO ATLAS ROAD, TURN LEFT INTO FINCH ROAD DROP OFF AND LOAD, TURN RIGHT INTO REIER ROAD DROP OFF AND LOAD, PROCEED TO JOIN MERCURY STREET, TURN RIGHT INTO ATLAS DROP OFF AND LOAD AT IMPALA TEMPORARY ALLOCATED TAXI RANK RETURN BACK TO JOIN ATLAS ROAD,TURN RIGHT AND JOIN ALBATROS TURN RIGHT CIPRESS STREET AND TURN LEFT TO JOIN PARK STREET OR TURN RIGHT INTO GLADIATOR AND TURN LEFT TO JOIN PARK TURN RIGHT AT PRETORUIS STREET AND LEFT INTO KEMPTON PARK HOLDING AREA TEMPORARY ALLOCATED.
- 7.1.1.1 ISANDO CROWN CORK TAXI RANK (Origin), KEMPTON PARK HOLDING AREA TEMPORARY ALLOCATED TAXI RANK (Destination) - GPEMMKPTA1417(1001TM1001TJ00054658)FROM KEMPTON PARK HOLDING AREA TEMPORARY ALLOCATED TAXI RANK LOAD, TURN LEFT INTO PRETORIA ROAD, PROCEED AND TURN RIGHT CENTRAL AVENUE, PROCEED AND JOIN VOORTREKKER ROAD, PROCEED AND TURN RIGHT INTO R21, PROCEED STRAIGHT AND JOIN R24, PROCEED AND JOIN N12, PROCEED AND JOIN BROADWAY ROAD DROP OFF, PROCEED AND JOIN KITCHENER AVENUE DROP OFF, PROCEED AND JOIN BEZEDUINHOUT ROAD DROP OFF, PROCEED AND JOIN COMMISSIONER STREET DROP OFF, AND TURN RIGHT INTO TROYE STREET DROP OFF, PROCEED AND JOIN TWIST STREET DROP OFF, TURN RIGHT INTO NOORD STREET DROP OFF, TURN RIGHT INTO JOHANNESBURG CORNER DE VILLIERS STREET AND CLAIM STREET TEMPORARY ALLOCATED TAXI RANK DROP OFF AND LOAD.

RETURN: FROM JOHANNESBURG CORNER DE VILLIERS STREET AND CLAIM STREET TEMPORARY ALLOCATED TAXI RANK, PROCEED AND INTO CLAIM STREET AND TURN LEFT INTO MARKET STREET,

RETURN BACK THE SAME ROUTE UNTIL R24, TURN LEFT INTO BARBARA ROAD, TURN BARBARA ZONE ROAD DROP OFF AND LOAD, PROCEED AND JOIN ANDRE GREYVENSTEIN STREET DROP OFF AND LOAD, TURN LEFT INTO YORK STREET DROP OFF AND LOAD PROCEED AND JOIN PRETORIA ROAD DROP OFF AND LOAD, TURN LEFT INTO KEMPTON PARK HOLDING AREA TEMPORARY ALLOCATED TAXI RANK.

7.1.1.1 KEMPTON PARK HOLDING AREA TEMPORARY ALLOCATED TAXI RANK (Origin), JOHANNESBURG CORNER DE VILLIERS STREET AND CLAIM STREET TEMPORARY ALLOCATED TAXI RANK (Destination) -GPEMMKPTA1404(1001TJ1001TS10054659)FROM KEMPTON PARK HOLDING AREA TEMPORARY ALLOCATED TAXI RANK LOAD, TURN LEFT INTO PRETORIA ROAD, PROCEED AND TURN RIGHT CENTRAL ROAD, PROCEED AND JOIN VOORTREKKER ROAD, PROCEED AND TURN RIGHT INTO R21, PROCEED STRAIGHT AND JOIN R24, PROCEED AND JOIN N12, PROCEED AND JOIN BROADWAY ROAD DROP OFF, PROCEED AND JOIN KITCHENER AVENUE DROP OFF, PROCEED AND JOIN BEZEDUINHOUT ROAD DROP OFF, PROCEED AND JOIN COMMISSIONER STREET DROP OFF, AND TURN RIGHT INTO TROYE STREET DROP OFF, PROCEED AND JOIN TWIST STREET DROP OFF, TURN RIGHT INTO NOORD STREET DROP OFF, TURN RIGHT INTO JOHANNESBURG CORNER DE VILLIERS STREET AND CLAIM STREET TEMPORARY ALLOCATED TAXI RANK DROP OFF AND LOAD.

IN RETURN: FROM JOHANNESBURG CORNER DE VILLIERS STREET AND CLAIM STREET TEMPORARY ALLOCATED TAXI RANK, PROCEED AND INTO CLAIM STREET AND TURN LEFT INTO MARKET STREET, RETURN BACK THE SAME ROUTE TO KEMPTON PARK HOLDING AREA TEMPORARY ALLOCATED TAXI RANK.

7.1.1.1 KEMPTON PARK MAIN TAXI RANK (Origin), TEMBISA HOSPITAL TAXI RANK(MAIN LINE) (Destination) -GPEMMKPTA1402A1(1001N71001SE00054660)FROM KEMPTON PARK MAIN TAXI RANK LOAD, INTO KRAAYENBRINK STREET, TURN LEFT INTO PRETORIA ROAD, PROCEED ALONG THE ROUTE DROP OFF AND LOAD, PROCEED STRAIGHT AND TURN LEFT INTO TEMBISA NEW ROAD ALONG THE ROUTE DROP OFF AND LOAD, PROCEED AND JOIN RUTH FIRST DROP OFF AND LOAD, TURN RIGHT INTO ZEPH MOTHOPENG ALONG THE ROUTE DROP OFF AND LOAD, PROCEED AND JOIN GRIFFITHS MXENGE STREET DROP OFF AND LOAD, PROCEED AND JOIN GRIFFITHS MXENGE STREET DROP OFF AND LOAD, PROCEED AND TURN RIGHT INTO FLINT MAZIBUKO STREET DROP OFF AND LOAD, PROCEED INTO TEMBISA HOSPITAL TAXI RANK AT CORNER FLINT MAZIBUKO STREET DROP OFF AND LOAD.

RETURN ROUTE : FROM TEMBISA HOSPITAL TAXI RANK AT CORNER FLINT MAZIBUKO AND SAMORA MACHEL STREET, JOIN SAMORA MACHEL, TURN RIGHT INTO REV RTJ NAMANE STREET ALONG THE ROUTE DROP OFF AND LOAD, RETURN BACK THE SAME ROUTE TO KEMPTON PARK MAIN TAXI RANK.

- 7.1.1.1 KEMPTON PARK MAIN TAXI RANK (Origin), RABIE RIDGE TAXI RANK (Destination) -GPEMMKPTA1401(1001N71001TI00054669)FROM KEMPTON PARK MAIN TAXI RANK LOAD, TURN LEFT INTO PRETORIA ROAD PROCEED AND TURN LEFT INTO C.R SWART, PROCEED STRAIGHT AND JOIN ZUURFONTEIN ROAD ALONG THE ROUTE DROP OFF AND LOAD, PROCEED STRAIGHT AND TURN LEFT INTO MODDERFONTEIN ROAD DROP OFF, PROCEED AND TURN RIGHT INTO RIETDUIKER ROAD DROP OFF, TURN LEFT KRAAI STREET DROP OFF. TURN LEFT INTO RABIE RIDGE TAXI RANK, DROP OFF AND LOAD RETURN BACK THE SAME ROUTE TO KEMPTON PARK MAIN TAXI RANK.
- 7.1.1.1 KEMPTON PARK MAIN TAXI RANK (Origin), TEMBISA HOSPITAL TAXI RANK(MAIN LINE) (Destination) -GPEMMKPTA1402(1001N71001SE00054670)FROM KEMPTON PARK MAIN TAXI RANK LOAD, TURN LEFT INTO PRETORIA ROAD PROCEED AND TURN LEFT INTO C.R SWART, PROCEED STRAIGHT AND JOIN ZUURFONTEIN ROAD ALONG THE ROUTE DROP OFF AND LOAD, PROCEED STRAIGHT AND JOIN ANDREW MAPHETHU DRIVE DROP OFF AND LOAD, PROCEED ON ANDREW MAPHETHU ALONG THE ROUTE PASS THE FOLLOWING PLACES: MTHAMBEKA, SANGWENI, THITENG, LEKANENG, MPHO, ISIVANA, ISIZIBA, ENDULWENI ALONG THE ROUTE DROP OFF AND LOAD, PROCEED AND TURN RIGHT INTO HLAHLANDLELA STREET DROP OFF. PROCEED AND TURN RIGHT INTO SAM MOLELE STREET DROP OFF, PROCEED AND TURN RIGHT INTO BRIAN MAZIBUKO DRIVE DROP OFF, PROCEED STRAIGHT UNTIL T-JUNCTION TURN RIGHT INTO REV RTJ NAMANE DRIVE DROP OFF AND LOAD, PROCEED TURN LEFT INTO RUTH FIRST STREET DROP OFF AND LOAD, PROCEED TURN RIGHT INTO ZEPH MOTHOPENG STREET DROP OFF AND LOAD, PROCEED AND JOIN GRIFFITHS MXENGE STREET DROP OFF AND LOAD. PROCEED AND TURN RIGHT INTO FLINT MAZIBUKO STREET DROP OFF AND LOAD, PROCEED INTO TEMBISA HOSPITAL TAXI RANK AT CORNER FLINT MAZIBUKO STREET AND SAMORA MACHEL STREET DROP OFF AND LOAD. IN RETURN: FROM TEMBISA HOSPITAL TAXI RANK AT CORNER FLINT MAZIBUKO AND SAMORA MACHEL STREET, TURN RIGHT INTO REV RTJ NAMANE AND RETURN BACK THE SAME ROUTE TO KEMPTON PARK MAIN TAXI RANK.
- 7.1.1.2 KEMPTON PARK MAIN TAXI RANK (Origin), MIDRAND MAIN TAXI RANK (Destination) -GPEMMKPTA1411(1001N71001KO10054671)FROM KEMPTON PARK MAIN TAXI RANK LOAWD TURN RIGHT INTO KRAAYENBRINK TURN LEFT INTO PRETORIA OLD TURN LEFT INTO C.R. SWART PROCEED STRAIGHT IN TO ZUURFONTEIN TURN LEFT INTO ALLANDALE ROAD TURN RIGHT INTO R101 TURN LEFT INTO SUTTIE ROAD PROCEED STRAGHT TO JOIN JAMES STREET TURN RIGHT INTO OLD PRETORIA ROAD DROP OFF AND LOAQD PROCEED STRAIGHT AND TURN RIGHT INTO SOUTH STREET AND TURN LEFT INTO MARKET STREET TO MIDRAND TAXI RANK RETURN BACK SAME ROUTE.
- 7.1.1.2 TEMBISA HOSPITAL TAXI RANK(MAIN LINE) (Origin), SPARTAN INDUSTRIAL AREA CORNER FITTER AND GREEN ROAD (Destination) - GPEMMKPTA1408(1001SE1001TL00054672)FROM TEMBISA HOSPITAL LOAD TURN RIGHT INTO SAMORA MARCHEL TURN RIGHT INTO REVEREND NAMANI (3 OPTIONS) MAINLINE, STRAGHT LINE & RABASOTHO LINE TURN LEFT AND RIGHT INTO ANDREW MAPHETHO DRIVE PROCEED AND JOIN ZUURFONTEIN ROAD TURN RIGHT INTO PLEIN STREET DROP OF AND LOAD TURN LEFT INTO LOVATO STREET TURN RIGHT INTO FOREMAN DROP OFF AND LOAD TURN LEFT INTO VUURSLAG STREET DROP OFF AND LOAD BACK INTO FOREMAN PROCEED UNTIL JOIN PLEIN ROAD DROP OFF AND LOAD TURN RIGHT INTO CHESTNUT STREET DROP OFF AND LOAD OR PROCEED TO NEWTON STREET DROP OFF AND LOAD OR TURN INTO KELVIN ROAD DROP OFF AND LOADS TO JOIN CORNER FITTER ROAD AND CHESTNUT DROP OFF AND LOAD.
- 1) AOGPGP0199744 2) M.T MAHASHA 5904035435088

4) LGPGP0121352 Transfer of OL

3) 2764 PHASE 2, TSEPISONG, ROODEPOORT, 1724 DOBSONVILLE ROODERPOORT LERATONG JOHANNESBURG TAXI ASSOCIATION 5) 1 x 13 (Seating) Gazette Number: GPG110 (09 Apr 2014)

6)

7.1.) Proposed List of Routes

7.1.1.) Minibus taxi-type service

7.1.1.1. Dobsonville (Doornkop / Soweto) (Origin), WESTGATE SHOPPING MALL MAIN TAXI RANK (Destination) -GPCOJ(DRLJTA)1121.A1(1205851001GC00119220)FROM SUNRISE CORNER SURISE STREET AND NEWLINK ROAD TEMPORARY ALLOCATED TAXI RANK, TURN LEFT INTO SUNRISE STREET TURN LEFT INTO ELEPHANT STREET, TURN RIGHT INTO AZALEA ROAD, LEFT INTO MAIN ROAD, PROCEED INTO HOPEWELL STREET, RIGHT INTO ADCOCK ROAD, TURN RIGHT INTO JOE SLOVO BOULEVARD, DROP OFF AND LOAD. ALTERNATIVELY RIGHT INTO CHRIS HANI AVENUE, PROCEED INTO SOUTH ROODEPOORT MINE, OFFLOAD AND LOAD, LEFT INTO ADCOCK ROAD, LEFT INTO TSHEPISONG WEST (EBUMNANDINI), DROP OFF AND LOAD, RIGHT INTO ALBERT LUTHULI, DROP OFF AND LOAD, RIGHT INTO HARRY GWALA ROAD, DROP OFF AND LOAD, PROCEED INTO TSHEPISONG PHASE SIX, DROP OFF AND LOAD, TURN LEFT INTO ADCOCK ROAD, PROCEED STRAIGHT INTO CHAMDOR ROAD, TURN RIGHT INTO THORNTON STREET, TURN LEFT INTO SEEHOFF AVENUE, TURN RIGHT INTO VAN LILLE STREET, TURN LEFT INTO TREZONA AVENUE, TURN RIGHT INTO PAYNE STREET, TURN LEFT MAGRAAF AVENUE, TURN LEFT GENERAL PIENAAR AVENUE, TURN RIGHT

INTO MAIN REEF ROAD, TURN LEFT INTO WELGESPRUIT ROAD, TURN RIGHT INTO BONNY DOONE STREET, PROCEED INTO WESTGATE SHOPPING CENTER.

RETURN USING SAME ROUTE

7.1.1.2. Dobsonville (Doornkop / Soweto) (Origin), WESTGATE SHOPPING MALL MAIN TAXI RANK (Destination) -GPCOJ(DRLJTA)1121(1205851001GC00119219)FROM SUNRISE CORNER SUNRISE STREET AND NEWLINK ROAD TEMPORARY ALLOCATED TAXI RANK, TURN LEFT INTO SUNRISE STREET, TURN LEFT INTO ELEPHANT STREET, TURN RIGHT INTO AZALEA ROAD, LEFT INTO MAIN ROAD, PROCEED INTO HOPEWELL STREET, RIGHT INTO ADCOCK ROAD, TURN RIGHT INTO JOE SLOVO BOULEVARD, DROP OFF AND LOAD, ALTERNATIVELY RIGHT INTO CHRIS HANI AVENUE, PROCEED INTO SOUTH ROODEPOORT MINE, LEFT INTO ADCOCK ROAD, LEFT INTO TSHEPISONG WEST (EBUMNANDINI), DROP OFF AND LOAD, TURN RIGHT INTO ALBERT LUTHULI, DROP OFF AND LOAD, RIGHT INTO HARRY GWALA, DROP OFF AND LOAD, PROCEED INTO TSHEPISONG PHASE SIX, DROP OFF AND LOAD, TURN LEFT INTO ADCOCK ROAD, TURN RIGHT INTO RANDFONTEIN ROAD, TURN LEFT INT CORLET DRIVE, TURN RIGHT INTO PRORESS ROAD, TURN LEFT INTO MAIN REEF ROAD, TURN RIGHT INTO WILGESPRUIT ROAD, TURN RIGHT INTO BONNY DOONE STREET, PROCEED INTO WESTGATE SHOPPING CENTER.

RETURN USING SAME ROUTE

7.1.1.3. Dobsonville Shopping Centre (Roodepoort Rd) (Origin), TSHEPISONG TEMPORARY ALLOCATED TAXI RANK (Destination) - GPCOJ(DRLJTA)1112.A1(1000D21001GN10058610)FROM DOBSONVILLE SHOPPING COMPLEX TAXI RANK, LOAD, TURN RIGHT INTO ROODEPOORT ROAD, TURN RIGHT INTO LUTHULI STREET, TURN RIGHT INTO TAU STREET, TURN LEFT INTO MOEPENG STREET, TURN RIGHT INTO MOKONYANE STREET, TURN RIGHT INTO MAKHOBA STREET, TURN RIGHT INTO DOCTOR MATSIKE STREET, TURN RIGHT INTO SEKOBOTSANE STREET, TURN RIGHT INTO MOHAJANE STREET, LEFT INTO 56TH STREET, ALTERNATIVELY TURN LEFT INTO 72ND STREET, LEFT INTO 56TH STREET, RIGHT AT MAYIBUYE SCHOOL, RIGHT TOWARDS (DOORNKOOP EXT 4)BAMBAYI, LEFT INTO AZALEA STREET, PROCEED INTO NICE STREET, LEFT INTO ELEPHANT STREET, PROCEED INTO RATANANG STREET, LEFT INTO SUNRISE STREET, RIGHT INTO LINK ROAD, RIGHT INTO ADCOCK ROAD, LEFT INTO HOPEWELL ROAD, TURN RIGHT INTO JOE SLOVO BOULEVARD, ALTERNATIVELY RIGHT INTO ADCOCK ROAD, LEFT INTO SOUTH ROODEPOORT MINE, LEFT INTO ADCOCK ROAD, LEFT INTO SOUTH ROODEPOORT MINE, LEFT INTO ADCOCK ROAD, LEFT INTO SOUTH ROODEPOORT MINE, LEFT INTO ADCOCK ROAD, LEFT INTO SOUTH ROODEPOORT MINE, LEFT INTO ADCOCK ROAD, LEFT INTO HOPEWELL ROAD, TURN RIGHT INTO ALBERT LUTHULI, RIGHT INTO HARRY GWALA, PROCEED INTO PHASE SIX, PROCEED INTO TSHEPISONG PHASE SEVEN.

RETURN USING THE SAME ROUTE.

7.1.1.4. Dobsonville Shopping Centre (Roodepoort Rd) (Origin), TSHEPISONG TEMPORARY ALLOCATED TAXI RANK (Destination) - GPCOJ(DRLJTA)1112(1000D21001GN10058609)FROM DOBSONVILLE SHOPPING COMPLEX TAXI RANK, LOAD, TURN RIGHT INTO ROODEPOORT ROAD, TURN LEFT INTO LUTHULI STREET, TURN RIGHT VUZANE STREET, TURN RIGHT INTO MATLALA STREET, TURN RIGHT INTO MAIN ROAD, TURN LEFT INTO KWEZI DRIVE, OFFLOAD AND LOAD AT KWEZI STATION, TURN RIGHT INTO KOMA ROAD, TURN RIGHT INTO ROODEPOORT ROAD, TURN LEFT INTO ZIKALI STREET, TURN RIGHT INTO NENE STREET, TURN RIGHT INTO SIFUBA STREET, PROCEED STRAIGHT INTO MKHONTLANA STREET, TURN RIGHT INTO MOHAJANE STREET, TURN LEFT INTO JACA STREET, TURN RIGHT INTO MAIMANE STREET, TURN LEFT INTO MBALO STREET, TURN RIGHT INTO ZEMBE STREET, TURN LEFT INTO MAIN STREET, TURN RIGHT INTO ADCOCK STREET, TURN LEFT INTO TSHEPISONG PHASE 1 (EBUMNANDINI), TURN RIGHT INTO ALBERT LUTHULI STREET, TURN RIGHT INTO HERRY GWALA STREET, PROCEED TO TSHEPISONG PHASE SEVEN, OFFLOAD AND LOAD.

RETURN USING SAME ROUTE

7.1.1.5. Tshepo Themba (Braamfisher) (Origin), DOBSONVILLE LOCAL (GREENVILLAGE CLINIC TAXI RANK) (Destination) -GPCOJ(DRLJTA)1111.A2(1000D41001ZO00058607)1111.A2 FROM TSHEPO TEMBA CORNER ROODEPOORT ROAD AND FREEDOM DRIVE TEMPORARY ALLOCATED TAXI RANK, TURN RIGHT INTO FREEDOM DRIVE, PROCEED INTO UBUNYE DRIVE, TURN RIGHT INTO MARUPING BOULEVARD, DROP OFF AND LOAD, TURN LEFT INTO EXTENSION 8, DROP OFF AND LOAD, TURN BACK INTO MARUPING BOULEVARD, TURN RIGHT INTO MARUPING BOULEVARD, TURN LEFT INTO UBUNYE DRIVE, PROCEED INTO UBUNYE DRIVE, PROCEED INTO FREEDOM DRIVE, TURN RIGHT INTO ROODEPOORT ROAD, TURN RIGHT JONAS MOABI STREET, TURN LEFT INTO MPEPHETHO STREET, TURN RIGHT INTO LEKGETHO STREET, PROCEED INTO DOCTOR MATSIKE STREET, TURN RIGHT INTO SEKOBOTSANE STREET, TURN RIGHT INTO MOHAJANE STREET, LEFT INTO 56TH STREET, ALTERNATIVELY TURN LEFT INTO 72ND STREET, LEFT INTO 56TH STREET, RIGHT AT MAYIBUYE SCHOOL, RIGHT TOWARDS (DOORNKOOP EXT 4) BAMBAYI, LEFT INTO AZALEA STREET, PROCEED INTO NICE STREET, LEFT INTO ELEPHANT STREET, PROCEED INTO RATANANG STREET, LEFT INTO SUNRISE STREET, RIGHT INTO LINK ROAD, RIGHT INTO ADCOCK ROAD, LEFT INTO HOPEWELL ROAD, TURN RIGHT INTO JOE SLOVO BOULEVARD, ALTERNATIVELY RIGHT INT CHRIS HANI AVENUE, PROCEED INTO SOUTH ROODEPOORT MINE, LEFT INTO ADCOCK ROAD, LEFT INTO TSHEPISONG WEST (EBUMNANDINI), RIGHT INTO ALBERT LUTHULI, RIGHT INTO HARRY GWALA, PROCEED INTO PHASE SIX, PROCEED INTO TSHEPISONG PHASE SEVEN.

RETURN USING THE SAME ROUTE.

7.1.1.6. Doornkop (Doornkop / Soweto) (Origin), Johannesburg Taxi Rank (Destination) -

GPCOJ(DRLJTA)1120.A1(1205821000Z300119217)FROM DOORNKOP EXTENSION 1, BLUE CORNER SHOPPING CENTER (DOORNKOP MINE COOKE SHAFT 3), TURN LEFT INTO R559 MAIN ROAD, TURN LEFT INTO FLOWER ROAD, TURN RIGHT INTO ADCOCK ROAD, TURN LEFT INTO MILKPLUM ROAD, PROCEED INTO DOORNKOP EXTENSION 2, DROP OFF AND LOAD, TURN LEFT INTO SUNRISE STREET, PROCEED INTO SUNRISE, DROP OFF AND LOAD, TURN LEFT INTO ELEPHANT ROAD, PROCEED INTO GREEN VILLAGE, DROP OFF AND LOAD, TURN RIGHT INTO AZALEA ROAD, PROCEED INTO BAMBAYI DOORNKOP EXTENSTION 4, DROP OFF AND LOAD, TURN LEFT AT MAYIBUYE SCHOOL, PROCEED INTO THULANI SETTLEMENT, TURN LEFT OR RIGHT INTO 56TH STREET, PROCEED AND TURN RIGHT INTO MOHAJANE DRIVE, ALTERNATIVELY TURN LEFT INTO 56TH STREET, TURN RIGHT INTO 72ND STREET, PROCEED AND TURN RIGHT INTO MOHAJANE DRIVE, TURN LEFT INTO SEKOBOTSANE STREET, STRAIGHT INTO DOCTOR MATSEKE DRIVE, CONTINUE INTO LEKGETHO STREET, TURN LEFT INTO MPHEPHETHO DRIVE, TURN RIGHT INTO TAU STREET, TURN LEFT INTO LUTHULI STREET, TURN LEFT INTO ROODEPOORT ROAD, RIGHT INTO MAIN REEF ROAD, PROCEED INTO MARKET STREET, LEFT INTO NTEMI PILISO STREET, ALTERNATIVELY PROCEED AND TURN LEFT INTO SAUER STREET, PROCEED AND TURN LEFT INTO BREE STREET, TURN LEFT INTO KLEIN STREET, PROCEED INTO KING GEORGE, ALTERNATIVELY TURN LEFT INTO TWIST, TURN LEFT INTO WOLMARANS STREET, OFFLOAD AND LOAD, TURN LEFT IN HARRISON STREET, TURN RIGHT INTO JEPPE STREET, TURN RIGHT INTO SAUER, TURN LEFT INTO PIM STREET, PROCEED INTO METRO MALL TAXI RANK, OFFLOAD AND LOAD.

RETURN ROUTE

FROM JOHANNESBURG METRO MALL TAXI RANK, TURN LEFT INTO PIM STREET, TURN RIGHT INTO MARGARET MCINGANA STREET, TURN LEFT INTO CARR STREET, TURN LEFT INTO MARLHEBE STREET, TURN RIGHT INTO BREE STREET, PROCEED INTO QUEEN STREET, TURN LEFT INTO BATTERY STREET, CONTINUE BACK ON SAME ROUTE AS USED ON FORWARD JOURNEY.

7.1.1.7. Doornkop (Doornkop / Soweto) (Origin), Johannesburg Taxi Rank (Destination) -

GPCOJ(DRLJTA)1120(1205821000Z300119216)FROM DOORNKOP EXTENSION 1, BLUE CORNER SHOPPING CENTER (DOORNKOP MINE COOKE SHAFT 3), TURN LEFT INTO R559 MAIN ROAD, TURN LEFT INTO FLOWER ROAD, TURN LEFT INTO ADCOCK ROAD, TURN LEFT INTO HOPEWELL ROAD, TURN RIGHT INTO JOE SLOVO BOULEVARD, DROP OFF AND LOAD, ALTERNATIVELY RIGHT INT CHRIS HANI AVENUE, PROCEED INTO SOUTH ROODEPOORT MINE, LEFT INTO ADCOCK ROAD, LEFT INTO TSHEPISONG WEST (EBUMNANDINI), DROP OFF AND LOAD, RIGHT INTO ALBERT LUTHULI, DROP OFF AND LOAD, RIGHT INTO HARRY GWALA, DROP OFF AND LOAD, RIGHT INTO ALBERT LUTHULI, DROP OFF AND LOAD, RIGHT INTO HARRY GWALA, DROP OFF AND LOAD, RIGHT INTO ALBERT LUTHULI, DROP OFF AND LOAD, TURN LEFT INTO ADCOCK ROAD, TURN RIGHT INTO RANDFONTEIN ROAD, PROCEED INTO MAIN REEF ROAD, PROCEED INTO MARKET STREET, LEFT INTO NTEMI PILISO STREET, ALTERNATIVELY PROCEED AND TURN LEFT INTO SAUER STREET, PROCEED AND TURN LEFT INTO BREE STREET, TURN LEFT INTO KLEIN STREET, PROCEED INTO KING GEORGE, ALTERNATIVELY TURN LEFT INTO TWIST, TURN LEFT INTO WOLMARANS STREET, OFFLOAD AND LOAD, TURN LEFT IN HARRISON STREET, TURN RIGHT INTO JEPPE STREET, TURN RIGHT INTO SAUER, TURN LEFT INTO PIM STREET, PROCEED INTO METRO MALL TAXI RANK, OFFLOAD AND LOAD.

RETURN ROUTE:

FROM JOHANNESBURG METRO MALL TAXI RANK, TURN LEFT INTO PIM STREET, TURN RIGHT INTO MARGARET MCINGANA STREET, TURN LEFT INTO CARR STREET, TURN LEFT INTO MARLHEBE STREET, TURN RIGHT INTO BREE STREET, PROCEED INTO QUEEN STREET, TURN LEFT INTO BATTERY STREET, CONTINUE BACK ON SAME ROUTE AS USED ON FORWARD JOURNEY

7.1.1.8. Doornkop (Doornkop / Soweto) (Origin), MARAISBURG STATION TAXI RANK (Destination) -GPCOJ(DRLJTA)1119.A1(1205821001RZ00119215)FROM DOORNKOP EXTENSION 1, BLUE CORNER SHOPPING CENTER (DOORNKOP MINE COOKE SHAFT 3), TURN LEFT INTO R559 MAIN ROAD, TURN LEFT INTO FLOWER ROAD, TURN RIGHT INTO ADCOCK ROAD, TURN LEFT INTO MILKPLUM ROAD, PROCEED INTO DOORNKOP EXTENSION 2, DROP OFF AND LOAD, TURN LEFT INTO SUNRISE STREET, PROCEED INTO SUNRISE, DROP OFF AND LOAD, TURN LEFT INTO ELEPHANT ROAD, PROCEED INTO GREEN VILLAGE, DROP OFF AND LOAD RIGHT INTO AZALEA ROAD, LEFT INTO MAIN ROAD, RIGHT INTO IMPALA ROAD, RIGHT INTO RANDFONTEIN ROAD, PROCEED INTO VLAKFONTEIN, DROP OFF AND LOAD, PROCEED STRAIGHT INTO MAIN REEF ROAD, TURN LEFT INTO HEBBARD ROAD, TURN RIGHT INTO KATROL AVENUE, TURN RIGHT INTO SIFON STREET, PROCEED INTO ROBERTSVILLE, PROCEED INTO ANVIL ROAD, TURN LEFT INTO NADINE STREET, TURN RIGHT INTO MAUD STREET, TURN LEFT INTO 10TH STREET, TURN LEFT INTO 8TH STREET, PROCEED STRAIGHT INTO MARAISBURG STATION TAXI RANK DROP OFF AND LOAD

RETURN USING SAME ROUTE

7.1.1.9. Doornkop (Doornkop / Soweto) (Origin), MARAISBURG STATION TAXI RANK (Destination) -GPCOJ(DRLJTA)1119(1205821001RZ00119214)FROM DOORNKOP EXTENSION 1, BLUE CORNER SHOPPING CENTER (DOORNKOP MINE COOKE SHAFT 3), TURN LEFT INTO R559 MAIN ROAD, TURN LEFT INTO FLOWER ROAD, TURN LEFT INTO ADCOCK ROAD, TURN LEFT INTO HOPEWELL ROAD, TURN RIGHT INTO JOE SLOVO BOULEVARD, DROP OFF AND LOAD, ALTERNATIVELY RIGHT INT CHRIS HANI AVENUE, PROCEED INTO SOUTH ROODEPOORT MINE, LEFT INTO ADCOCK ROAD, LEFT INTO TSHEPISONG WEST (EBUMNANDINI), DROP OFF AND LOAD, RIGHT INTO ALBERT LUTHULI, DROP OFF AND LOAD, RIGHT INTO HARRY GWALA, DROP OFF AND LOAD, PROCEED INTO TSHEPISONG PHASE SIX, DROP OFF AND LOAD, TURN LEFT INTO ADCOCK ROAD, TURN RIGHT INTO RANDFONTEIN ROAD, TURN LEFT INTO CORLET ROAD, TURN RIGHT INTO MAIN REEF ROAD, PROCEED INTO HOOFD STREET, TURN LEFT INTO 4TH STREET, TURN RIGHT INTO 5TH STREET, PROCEED INTO GOLDMAN STREET, PROCEED UNIFIED, DROP OFF AND LOAD, PROCEED INTO FLORIDA, DROP OFF AND LOAD, PROCEED INTO SHAMROCK ROAD, PROCEED INTO MARAISBURG, DROP OFF AND LOAD, TURN LEFT INTO 9TH STREET, TURN LEFT INTO 8TH AVENUE, PROCEED INTO MARAISBURG STATION, DROP OFF AND LOAD.

RETURN USING SAME ROUTE

7.1.1.1 WESTGATE SHOPPING MALL MAIN TAXI RANK (Origin), LERATONG TAXI RANK (Destination) -GPCOJ(DRLJTA)1118.A2(1001GC1001ZN00119213)ROM WESTGATE SHOPPING CENTRE TAXI RANK, TURN RIGHT INTO BONNY DOONE STREET, PROCEED INTO PRESIDENT STREET, TURN RIGHT INTO C.R. SWART, TURN RIGHT INTO WILROPARK SHOPPING CENTER, TURN LEFT INTO C.R.SWART ROAD, TURN RIGHT INTO ONDEKKERS STREET, TURN LEFT INTO CORLET ROAD, TURN RIGHT INTO MAIN REEF ROAD, TURN LEFT INTO TREZONA STREET, TURN RIGHT INTO RANDFONTEIN ROAD, TURN RIGHT INTO ADCOCK ROAD, TURN LEFT INTO LERATONG HOSPITAL TAXI RANK.

RETURN USING SAME ROUTE

7.1.1.1 WESTGATE SHOPPING MALL MAIN TAXI RANK (Origin), LERATONG TAXI RANK (Destination) -GPCOJ(DRLJTA)1118.A1(1001GC1001ZN00119212)FROM WESTGATE SHOPPING CENTRE TAXI RANK, TURN LEFT INTO WILGE SPRUIT ROAD, TURN RIGHT INTO MAIN REEF ROAD, LEFT GENERAL PIENAAR AVENUE, TURN RIGHT INTO MCGRATH AVENUE, PROCEED AND TURN LEFT INTO PICK N PAY, OFFLOAD AND LOAD, RETURN TO MCGRATH AVENUE AND TURN LEFT, TURN RIGHT INTO VAN LILL STREET, TURN LEFT INTO SEEDHOFF AVENUE, TURN RIGHT INTO THORNTON STREET, TURN LEFT CHAMDOR ROAD, PROCEED INTO ADCOCK ROAD, TURN LEFT INTO LERATONG HOSPITAL TAXI RANK.

RETURN USING SAME ROUTE

7.1.1.1 WESTGATE SHOPPING MALL MAIN TAXI RANK (Origin), LERATONG TAXI RANK (Destination) -GPCOJ(DRLJTA)1118(1001GC1001ZN00119211)FROM WESTGATE SHOPPING CENTRE TAXI RANK, TURN LEFT INTO WILGESPRUIT ROAD, LEFT MAIN REEF ROAD, TURN RIGHT INTO PROGRESS ROAD, LEFT INTO CORLET AVENUE, TURN RIGHT INTO RANDFONTEIN ROAD, TURN RIGHT INTO ADCOCK ROAD, TURN LEFT INTO LERATONG HOSPITAL TAXI RANK.

RETURN USING SAME ROUTE.

7.1.1.1 Strubensvalley (Roodepoort) (Origin), JOHANNESBURG METRO MALL TAXI RANK (Destination) -GPCOJ(DRLJTA)1117.A1(1205ES1001RW00119210)START (C/O HENDRIK POTGIETER ROAD AND PETER RD), TURN LEFT INTO HENDRIEK POTGIETER ROAD, TURN LEFT INTO NICK DIEDERIK STREET, PROCEED INTO PAUL KRUGER ROAD, TURN RIGHT INTO JOHN VOSTER ROAD, TURN RIGHT INTO J.G. STRIJDOM STREET, TURN RIGHT CONELIUS ROAD, TURN LEFT ALBERT STREET, CONTINUE STAMPERBOOM STREET, TURN LEFT CONSTANTIA BOULEVARD, TURN LEFT WILLIAM NICOL ROAD, CONTINUE FOURTEENTH AVENUE, SHARP RIGHT SENTINAL AVENUE, TURN LEFT HOGSBACK ROAD, CONTINUE LANGE STREET, TURN RIGHT GORDON ROAD, TURN LEFT HENDRIK POTGIETER ROAD, TURN LEFT ONTDEKKERS ROAD, CONTINUE MAIN ROAD, CONTINUE PORTLAND AVENUE, CONTINUE HIGH STREET, CONTINUE BARTLETT ROAD, CONTINUE SEVENTEENTH STREET, CONTINUE SMIT STREET, TURN RIGHT KING GEORGE STREET, CONTINUE KLEIN STREET, CONTINUE VON WEILLIGH STREET, TURN RIGHT JEPPE STREET, TURN RIGHT SAUER STREET, END (PIM ST AND SAUER ST)

RETURN ROUTE

START (C/O PIM STREET AND SAUER ST), TURN RIGHT SIMMONDS STREET, TURN LEFT BREE STREET, TURN LEFT KING GEORGE STREET, TURN LEFT WOLMARANS STREET, CONTINUE VILJOEN STREET, CONTINUE SMIT STREET, CONTINUE SEVENTEENTH STREET, CONTINUE ON SAME ROUTE AS USED ON FORWARD JOURNEY BACK TO STRUBENS VALLEY

7.1.1.1 Strubensvalley (Roodepoort) (Origin), JOHANNESBURG METRO MALL TAXI RANK (Destination) -GPCOJ(DRLJTA)1117(1205ES1001RW00119209)START (C/O HENDRIK POTGIETER ROAD AND PETER RD), TURN LEFT HENDRIEK POTGIETER ROAD, TURN LEFT JIM FOUCHE ROAD, TURN RIGHT J G STRIJDOM ROAD, TURN RIGHT BRAKDORING AVENUE, TURN RIGHT ROOISERING STREET, TURN LEFT ALBERT STREET, CONTINUE STAMPERBOOM STREET, TURN LEFT CONSTANTIA BOULEVARD, TURN LEFT WILLIAM NICOL ROAD, CONTINUE FOURTEENTH AVENUE, SHARP RIGHT SENTINAL AVENUE, TURN LEFT HOGSBACK ROAD, CONTINUE LANGE STREET, TURN RIGHT GORDON ROAD, TURN LEFT HENDRIK POTGIETER ROAD, TURN LEFT ONTDEKKERS ROAD, CONTINUE MAIN ROAD, CONTINUE PORTLAND AVENUE, CONTINUE HIGH STREET, CONTINUE BARTLETT ROAD, CONTINUE SEVENTEENTH STREET, CONTINUE SMIT STREET, TURN RIGHT KING GEORGE STREET, CONTINUE KLEIN STREET, CONTINUE VON WEILLIGH STREET, TURN RIGHT JEPPE STREET, TURN RIGHT SAUER STREET, END (PIM ST AND SAUER ST)

RETURN ROUTE

START (C/O PIM STREET AND SAUER ST), TURN RIGHT SIMMONDS STREET, TURN LEFT BREE STREET, TURN LEFT KING GEORGE STREET, TURN LEFT WOLMARANS STREET, CONTINUE VILJOEN STREET, CONTINUE SMIT STREET, CONTINUE SEVENTEENTH STREET, CONTINUE BARTLETT ROAD, CONTINUE HIGH STREET, CONTINUE PORTLAND AVENUE, CONTINUE MAIN ROAD, CONTINUE ONTDEKKERS ROAD, TURN RIGHT HENDRIK POTGIETER ROAD, TURN RIGHT GORDON ROAD, TURN LEFT LANGE STREET, CONTINUE HIGH STREET, HENDRIK POTGIETER ROAD, TURN RIGHT GORDON ROAD, TURN LEFT FOURTEENTH AVENUE, CONTINUE WILLIAM NICOL ROAD, BACKTRACK WILLIAM NICOL ROAD, TURN LEFT CONSTANTIA BOULEVARD, TURN RIGHT STAMPERBOOM STREET, CONTINUE ALBERT STREET, TURN RIGHT ROOISERING STREET, TURN LEFT BRAKDORING AVENUE, TURN LEFT J G STRIJDOM ROAD, TURN LEFT JIM FOUCHE ROAD, TURN RIGHT HENDRIK POTGIETER ROAD, END (C/O HENDRIK POTGIETER RD AND PETER RD)

7.1.1.1 Roodekrans (Roodepoort) (Origin), JOHANNESBURG METRO MALL TAXI RANK (Destination) -GPCOJ(DRLJTA)1116.A1(1205VQ1001RW00119208)FROM ROODEKRANS NOORDHEUWER SHOPPING CENTER, TURN RIGHT INTO ROBERT BROOM STREET, PROCEED INTO WILGEROOD ROAD, TURN LEFT INTO C.R. SWARTS, TURN LEFT INTO DORIN ROAD, TURN RIGHT INTO HENDRIEK POTGIETER ROAD, LEFT NIC DIEDERICHS STREET, INTO PAUL KRUGER, RIGHT JOHN VORSTER STREET, RIGHT J.G STRIJOOM STREET, RIGHT COMELIUS STREET, LEFT ALBERT STREET, LEFT HENDRICK POTGIETER ROAD, LEFT ONDEKKERS ROAD, RIGHT INTO NEW CLARE STREET INTO DEVILLE STREET INTO PAARLSHOOP STREET, INTO CENTRAL STREET, INTO MAIN STREET, INTO MARKET STREET, LEFT INTO WEST STREET, OR LEFT INTO SAUER STREET, RIGHT INTO BREE STREET, LEFT INTO KING GEORGE STREET, OR LEFT INTO SAUER STREET, RIGHT INTO BREE STREET, LEFT INTO KING GEORGE STREET, OR LEFT INTO KLEIN STREET, OR LEFT INTO TWIST STREET, LEFT INTO WOLMARANS STREET, LEFT INTO KING GEORGE TAXI RANK, LEFT INTO WOLMARANS STREET, LEFT INTO MALL TAXI RANK. GOING BACK FROM, LEFT INTO PIM STREET, RIGHT INTO PIM STREET, LEFT INTO MALL TAXI RANK. GOING BACK FROM, LEFT INTO PIM STREET, RIGHT INTO MARGARET MCINGANA, LEFT INTO CARR STREET, LEFT INTO MARLHEBE STREET, RIGHT INTO BREE STREET, INTO QUEENS STREET, LEFT INTO BATTERY STREET, RIGHT INTO CORRIDOR STREET, INTO BELLONA, RIGHT INTO DEVILLE STREET AND GOING ALL THE WAY BACK SAME TO TOWN.

RETURN:

FROM METRO MALL TAXI RANK, LOAD, TURN LEFT INTO PIM STREET, TURN RIGHT INTO MARGERET SINGANA, LEFT INTO CARR STREET, TURN LEFT INTO MARLHEBE STREET, RIGHT INTO BREE STREET, PRIOCEED INTO QUEEN STREET, TURN LEFT INTO BATTERY STREET, TURN RIGH INTO CORRINDOR STREET, PROCEED INTO BELONA STREET, TURN RIGHT INTO DEVILLE STREET, CONTINUE THE SAME WAY BACK

WITHIN THIS RUOTE THERE ARE PICK-UP & DROP-OFF POINTS WHICH ARE ALSO USED AS STARTING POINTS DURING PICK HOURS. THOSE ARE THE FOLLOWING POINTS: PRINCESS SHOPPING CENTRE; WESTGATE SHOPPING CENTRE; HORISON VIEW SHOPPING CENTRE; WITPOORTJIE STATION; WITPOORTJIE ENGEN FILLING STATION; WITPOORTJIE PICK 'N PAY; AZAADVILLE; WITPOORTJIE SHOPPING CENTRE; LERATONG TAXI RANK; VLAKFONTEIN TAXI RANK; KAGISO EXT 12; COR GEBA & SUNPIPER STREET; EBUMNANDINI

7.1.1.1 Roodekrans (Roodepoort) (Origin), JOHANNESBURG METRO MALL TAXI RANK (Destination) -GPCOJ(DRLJTA)1116(1205VQ1001RW00119207)FROM ROODEKRANS NOORDHEUWER SHOPPING CENTER, TURN RIGHT INTO ROBERT BROOM STREET,PROCEED INTO WILGEROOD ROAD, TURN RIGHT INTO C.R. SWARTS, TURN LEFT INTO ONTDEKKERS ROAD, PROCEED INTO NEWCLERE STREET, PROCEED INTO DE VILLE STREET, PROCEED PAARLSHOOP ROAD, PROCEED INTO CENTRAL ROAD, PROCEED INTO MAIN ROAD, PROCEED INTO MARKET STREET, LEFT INTO NTEMI PILISO STREET, ALTERNATIVELY PROCEED AND TURN LEFT INTO SAUER STREET, PROCEED AND TURN LEFT INTO BREE STREET, TURN LEFT INTO KLEIN STREET, PROCEED INTO KING GEORGE, ALTERNATIVELY TURN LEFT INTO TWIST, TURN LEFT INTO WOLMARANS STREET, OFFLOAD AND LOAD, TURN LEFT IN HARRISON STREET, TURN RIGHT INTO JEPPE STREET, TURN RIGHT INTO SAUER, TURN LEFT INTO PIM STREET, PROCEED INTO MALL TAXI RANK, OFFLOAD AND LOAD.

RETURN:

FROM METRO MALL TAXI RANK, LOAD, TURN LEFT INTO PIM STREET, TURN RIGHT INTO MARGERET SINGANA, LEFT INTO CARR STREET, TURN LEFT INTO MARLHEBE STREET, RIGHT INTO BREE STREET, PRIOCEED INTO QUEEN STREET, TURN LEFT INTO BATTERY STREET, TURN RIGH INTO CORRINDOR STREET, PROCEED INTO BELONA STREET, TURN RIGHT INTO DEVILLE STREET, CONTINUE THE SAME WAY BACK.

7.1.1.1 Tshepo Themba (Braamfisher) (Origin), JOHANNESBURG METRO MALL TAXI RANK (Destination) -GPCOJ(DRLJTA)1111.A1(1000D41001RW00058605)FROM TSHEPO TEMBA CORNER ROODEPOORT ROAD AND BRAAMFISCHER EXTENSION ROAD TEMPORARY ALLOCATED TAXI RANK, TURN RIGHT INTO ROODEPOORT ROAD, RIGHT INTO MAIN ROAD, PROCEED INTO KGAME ROAD, RIGHT INTO MOHAJANE STREET, LEFT INTO 56TH STREET, ALTERNATIVELY TURN LEFT INTO 72ND STREET, LEFT INTO 56TH STREET, RIGHT AT MAYIBUYE SCHOOL, RIGHT TOWARDS (DOORNKOOP EXT 4) BAMBAYI, LEFT INTO AZALEA STREET, PROCEED INTO NICE STREET, LEFT INTO ELEPHANT STREET, PROCEED INTO RATANANG STREET, LEFT INTO SUNRISE STREET, RIGHT INTO LINK ROAD, RIGHT INTO ADCOCK ROAD,LEFT INTO HOPEWELL ROAD, TURN RIGHT INTO JOE SLOVO BOULEVARD, ALTERNATIVELY RIGHT INT CHRIS HANI AVENUE, PROCEED INTO SOUTH ROODEPOORT MINE, LEFT INTO ADCOCK ROAD, LEFT INTO TSHEPISONG WEST (EBU MNANDINI), RIGHT INTO ALBERT LUTHULI, RIGHT INTO HARRY GWALA, PROCEED INTO PHASE SIX, PROCEED INTO TSHEPISONG PHASE SEVEN.

RETURN USING THE SAME ROUTE

7.1.1.1 Tshepo Themba (Braamfisher) (Origin), DOBSONVILLE LOCAL (GREENVILLAGE CLINIC TAXI RANK) (Destination) -GPCOJ(DRLJTA)1111(1000D41001ZO00058604)FROM TSHEPO TEMBA CORNER ROODEPOORT ROAD AND FREEDOM DRIVE, TURN RIGHT INTO FREEDOM DRIVE, TURN LEFT INTO AMANDLA BOULEVARD, PROCEED INTO JUPITER ROAD, PROCEED INTO UBUNYE DRIVE WEST, PROCEED INTO UBUNYE DRIVE, PROCEED BACK INTO FREEDOM DRIVE, TURN RIGHT INTO ROODEPOORT ROAD, TURN LEFT MASERU, TURN RIGHT INTO FORBES STREET, TURN RIGHT INTO VAN ONSELEN ROAD, TURN LEFT INTO ROODEPOORT ROAD, TURN LEFT INTO KWEZI DRIVE, OFFLOAD AND LOAD AT KWEZI STATION, TURN RIGHT INTO KOMA ROAD, TURN RIGHT INTO ROODEPOORT ROAD, TURN LEFT INTO ZIKALI STREET, TURN RIGHT INTO NENE STREET, TURN RIGHT INTO SIFUBA STREET, PROCEED STRAIGHT INTO MKHONTLANA STREET, TURN RIGHT INTO MOHAJANE STREET, TURN LEFT INTO JACA STREET, TURN RIGHT INTO MAIMANE STREET, TURN LEFT INTO MALO STREET, TURN RIGHT INTO ZEMBE STREET, TURN RIGHT INTO MAIMANE STREET, TURN LEFT INTO ADCOCK STREET, TURN RIGHT INTO ZEMBE STREET, TURN LEFT INTO MAIN STREET, TURN RIGHT INTO ADCOCK STREET, TURN LEFT INTO TSHEPISONG PHASE 1 (EBUMNANDINI), TURN RIGHT INTO ALBERT LUTHULI STREET, TURN RIGHT INTO HERRY GWALA STREET, PROCEED TO TSHEPISONG PHASE SEVEN, OFFLOAD AND LOAD.

RETURN USING SAME ROUTE

7.1.1.1 FLORIDA (CHECKERS TAXI RANK) (Origin), JOHANNESBURG METRO MALL TAXI RANK (Destination) -GPCOJ(DRLJTA)1110.A2(1001ZS1001RW00058601)START WILLIAM NICOL ROAD AND JOSEPH LISTER ST)LOAD, TURN LEFT ONTDEKKERS ROAD, TURN RIGHT BARRY HERTZOG DRIVE, TURN RIGHT LOUIS BOTHA DRIVE, TURN LEFT GOLF CLUB TERRACE, PROCEED INTO WESTLAKE STREET, TURN LEFT INTO HAMBURG STREET, PROCEED INTO KATHLEEN STREET, PROCEED INTO LOLA STREET, PROCEED INTO MAUD STREET, PROCEED INTO NINTH STREET, TURN LEFT TENTH STREET, CONTINUE MARAISBURG ROAD, TURN RIGHT NEWCLARE ROAD, CONTINUE DEVILLE STREET, CONTINUE PAARLSHOOP ROAD, CONTINUE CENTRAL AVENUE, CONTINUE MAIN ROAD, CONTINUE MARKET STREET, TURN LEFT WEST STREET, TURN RIGHT BREE STREET, TURN LEFT KING GEORGE STREET, TURN LEFT WOLMARANS STREET, TURN LEFT HARRISON STREET, TURN RIGHT JEPPE STREET, TURN RIGHT SAUER STREET, END (C/O SAUER ST AND PIM ST) JOHANNESBURG METRO MALL TAXI RANK.

RETURN ROUTE

START PIM STREET (C/O SAUER ST AND PIM ST)LOAD, TURN RIGHT BEZUIDENHOUT STREET, TURN LEFT CARR STREET, TURN LEFT MALHERBE STREET, TURN RIGHT BREE STREET, CONTINUE QUEENS ROAD, PROCEED ON SAME ROUTE AS USED ON FORWARD TRIP BACK TO FLORIDA.

7.1.1.2 FLORIDA (CHECKERS TAXI RANK) (Origin), JOHANNESBURG METRO MALL TAXI RANK (Destination) -GPCOJ(DRLJTA)1110.A1(1001ZS1001RW00058600)START WILLIAM NICOL ROAD AND JOSEPH LISTER ST)LOAD, TURN LEFT ONTDEKKERS ROAD, TURN RIGHT BARRY HERTZOG DRIVE, TURN RIGHT LOUIS BOTHA DRIVE, TURN LEFT GOLF CLUB TERRACE, TURN LEFT HULL STREET WEEST, PROCEED INTO RUTH STREET, TURN RIGH INTO NATALIE STREET, TURN LEFT INTO MAUD STREET, PROCEED INTO NINTH STREET, TURN LEFT TENTH STREET, CONTINUE MARAISBURG ROAD, TURN RIGHT NEWCLARE ROAD, CONTINUE DEVILLE STREET, CONTINUE PAARLSHOOP ROAD, CONTINUE CENTRAL AVENUE, CONTINUE MAIN ROAD, CONTINUE MARKET STREET, TURN LEFT WEST STREET, TURN RIGHT BREE STREET, TURN LEFT KING GEORGE STREET, TURN LEFT WOLMARANS STREET, TURN LEFT HARRISON STREET, TURN RIGHT JEPPE STREET, TURN RIGHT SAUER STREET, END (C/O SAUER ST AND PIM ST) JOHANNESBURG METRO MALL TAXI RANK.

RETURN ROUTE

START PIM STREET (C/O SAUER ST AND PIM ST)LOAD, TURN RIGHT BEZUIDENHOUT STREET, TURN LEFT CARR STREET, TURN LEFT MALHERBE STREET, TURN RIGHT BREE STREET, CONTINUE QUEENS ROAD, PROCEED ON SAME ROUTE AS USED ON FORWARD TRIP BACK TO FLORIDA.

7.1.1.2 FLORIDA (CHECKERS TAXI RANK) (Origin), JOHANNESBURG METRO MALL TAXI RANK (Destination) -GPCOJ(DRLJTA)1110(1001ZS1001RW00058599)START WILLIAM NICOL ROAD AND JOSEPH LISTER ST)LOAD, TURN LEFT ONTDEKKERS ROAD, TURN RIGHT BARRY HERTZOG DRIVE, TURN RIGHT LOUIS BOTHA DRIVE, TURN LEFT GOLF CLUB TERRACE, TURN LEFT GOLDMAN STREET, TURN RIGHT THIRD AVENUE, TURN LEFT DAN STREET, TURN RIGHT SIXTH AVENUE, TURN LEFT RAIL STREET, CONTINUE SHAMROCK STREET, TURN RIGHT DU PLESSIS STREET, TURN LEFT NINTH STREET, TURN LEFT TENTH STREET, CONTINUE MARAISBURG ROAD, TURN RIGHT NEWCLARE ROAD, CONTINUE DEVILLE STREET, CONTINUE PAARLSHOOP ROAD, CONTINUE CENTRAL AVENUE, CONTINUE MAIN ROAD, CONTINUE MARKET STREET, TURN LEFT WEST STREET, TURN RIGHT BREE STREET, TURN LEFT KING GEORGE STREET, TURN LEFT WOLMARANS STREET, TURN LEFT HARRISON STREET, TURN RIGHT JEPPE STREET, TURN RIGHT SAUER STREET, END (C/O SAUER ST AND PIM ST) JOHANNESBURG METRO MALL TAXI RANK.

RETURN ROUTE

START PIM STREET (C/O SAUER ST AND PIM ST)LOAD, TURN RIGHT BEZUIDENHOUT STREET, TURN LEFT CARR STREET, TURN LEFT MALHERBE STREET, TURN RIGHT BREE STREET, CONTINUE QUEENS ROAD, TURN LEFT BATTERY STREET, TURN RIGHT THIRD AVENUE, CONTINUE THE CORRIDOR, TURN LEFT BELLONA ROAD, TURN LEFT ST JEROME AVENUE, TURN LEFT PAARLSHOOP, SHARP RIGHT PAARLSHOOP ROAD, CONTINUE DEVILLE STREET, CONTINUE NEWCLARE ROAD, TURN LEFT MARAISBURG ROAD, CONTINUE TENTH STREET, TURN RIGHT DU PLESSIS STREET, TURN LEFT SHAMROCK STREET, CONTINUE GOLDMAN STREET, TURN LEFT FOURTH AVENUE, TURN LEFT DAN STREET, BACKTRACK DAN STREET, TURN RIGHT THIRD AVENUE, CONTINUE BARRY HERTZOG DRIVE, TURN LEFT ONTDEKKERS ROAD, TURN RIGHT WILLIAM NICOL ROAD, END (C/O WILLIAM NICOL RD AND JOSEPH LISTER ST)OFFLOAD

7.1.1.2 DOBSONVILLE (ISLAND) TAXI RANK) (Origin), LERATONG TAXI RANK (Destination) -

GPCOJ(DRLJTA)1109.A2(1001ZD1001ZN00058598)START MAIN (C/O ZEMBE ST AND MAIN)LOAD, TURN LEFT INTO MAIN ROAD, TURN RIGHT AZALEA STREET, PROCEED STRAIGHT INTO BAMBAYI DOORNKOP EXT 4, TURN LEFT AT MAYIBUYE SCHOOL, PROCEED INTO THULANI SETTLEMENT, TURN LEFT OR RIGHT INTO 56TH STREET, PROCEED AND TURN RIGHT INTO MOHAJANE DRIVE, ALTERNATIVELY TURN LEFT INTO 56TH STREET, TURN RIGHT INTO 72ND STREET, PROCEED AND TURN RIGHT INTO MOHAJANE DRIVE, TURN LEFT INTO STREE SEKOBOTSANE STREET, STRAIGHT INTO DOCTOR MATSEKE DRIVE, CONTINUE INTO LEKGETHO STREET, TURN LEFT INTO MPHEPHETHO DRIVE, TURN RIGHT INTO TAU STREET, TURN LEFT INTO LUTHULI STREET, TURN LEFT INTO ROODEPOORT ROAD, TURN LEFT RANDFONTEIN (R41) ROAD, CONTINUE MILES STOKER, TURN LIEFT INTO ROODEPOORT ROAD, TURN LEFT INTO BURGER STREET, TURN RIGHT INTO MOI STREET, TURN LEFT INTO STREET, PROCEED INTO LEFT INTO BURGER STREET, TURN RIGHT INTO VAN WYK STREET, TURN RIGHT INTO ETHEL STREET, TURN LEFT INTO BURGER STREET, TURN RIGHT INTO VAN WYK STREET, TURN RIGHT INTO TROY STREET TURN RIGHT INTO NICK TOOMY BOULEVARD, TURN LEFT INTO PROGRESS ROAD, TURN LEFT INTO CORLET AVENUE, TURN LEFT INTO RANDFONTEIN ROAD, TURN RIGHT INTO ADCOCK ROAD, PROCEED AND TURN RIGHT INTO LERATONG HOSPITAL TAXI RANK

RETURN USING SAME ROUTE

7.1.1.2 DOBSONVILLE (ISLAND) TAXI RANK) (Origin), LERATONG TAXI RANK (Destination) -GPCOJ(DRLJTA)1109.A1(1001ZD1001ZN00058597)1109.A1 START MAIN (C/O ZEMBE ST AND MAIN)LOAD, TURN LEFT INTO MAIN ROAD, TURN RIGHT INTO ADCOCK ROAD, TURN LEFT TOWARDS TSHEPISONG PHASE 1 (EBUMNANDINI), TURN RIGHT INTO LUTHULI ROAD, TURN RIGHT INTO HENRY GWALA STREET, TURN LEFT INTO ADCOCK PROCEED AND TURN LEFT INTO LERATONG HOSPITAL TAXI RANK.

RETURN USING SAME ROUTE

7.1.1.2 DOBSONVILLE (ISLAND) TAXI RANK) (Origin), LERATONG TAXI RANK (Destination) -GPCOJ(DRLJTA)1109(1001ZD1001ZN00058596)START ZEMBE STREET (C/O ZEMBE ST AND MAIN)LOAD, TURN LEFT MBALO STREET, TURN RIGHT MAIMANE STREET, TURN LEFT JACA STREET, TURN LEFT MOHAJANE STREET, TURN RIGHT KGAME STREET, CONTINUE STEVE KGANE STREET, CONTINUE MAIN STREET, TURN LEFT ROODEPOORT ROAD, TURN LEFT INTO FREEDOM DRIVE, TURN LEFT INTO AMANDLA BOULEVARD, PROCEED INTO JUPITER ROAD, PROCEED INTO UBUNYE WEST DRIVE, TURN LEFT INTO MARUPING BOULEVARD, TURN RIGHT AT MATJEKE HARDWARE, TURN LEFT INTO UNITY BOULEVARD, TURN LEFT INTO MATHEWS GONIWE ROAD, TURN RIGHT INTO DURBAN DEEP ROAD, TURN LEFT AT MINE HOSPITAL, PASS DURBAN DEEP PRIMARY SCHOOL, PROCEED INTO ENOCH SONTONGA, TURN RIGHT INTO MATHEWS GONIWE ROAD, LEFT RANDFONTEIN (R41) ROAD, CONTINUE MILES STOKER, CONTINUE DUMAT STREET, TURN LEFT HOOFD STREET, TURN LEFT STATION STREET, CONTINUE BERLANDINA STREET, TURN RIGHT LIEBENBERG STREET, TURN LEFT HERBERT STREET, CONTINUE MINNAAR STREET, TURN LEFT MANUEL STREET, TURN LEFT FEARICK STREET, TURN RIGHT INTO MATDEN (R41) ROAD, TURN RIGHT INTO ADCOCK ROAD, TURN RIGHT INTO MATDEN (R41)

RETURN USING SAME ROUTE

7.1.1.2 Doornkop (Doornkop / Soweto) (Origin), WESTGATE SHOPPING MALL MAIN TAXI RANK (Destination) -GPCOJ(DRLJTA)1108.A2(1205821001GC00058595)FROM DOORNKOP EXTENSION 1, BLUE CORNER SHOPPING CENTER (DOORNKOP MINE), TURN LEFT INTO R559 MAIN ROAD, TURN LEFT INTO FLOWER ROAD, TURN LEFT INTO ADCOCK, TURN LEFT INTO LERATONG HOSPITAL, OFFLOAD AND LOAD, RETURN BACK AND TURN LEFT INTO ADCOCK ROAD, TURN RIGHT INTO THORNTON ROAD, TURN LEFT INTO SEEHOFF AVENUE, TURN LEFT INTO MCGRATH AVENUE, OFFLOAD AND LOAD AT PICK N PAY, PROCEED INTO GENERAL PIENAAR AVENUE, TURN RIGHT INTO MAIN REEF ROAD, TURN LEFT INTO CORLET AVENUE, TURN RIGHT INTO ONDEKKERS ROAD, TURN RIGHT INTO C.R. SWART, TURN LEFT INTO BONNIE DOONE STREET, TURN LEFT INTO VAN SANTEN, TURN LEFT INTO WEBBER STREET, TURN LEFT INTO DOUGLAS STREET, PROCEED INTO WESTGATE SHOPPING CENTER.

RETURN USING SAME ROUTE

7.1.1.2 Doornkop (Doornkop / Soweto) (Origin), WESTGATE SHOPPING MALL MAIN TAXI RANK (Destination) -GPCOJ(DRLJTA)1108.A1(1205821001GC00058594)FROM DOORNKOP EXTENSION 1, BLUE CORNER SHOPPING CENTER (DOORNKOP MINE COOKE SHAFT 3), TURN LEFT INTO R559 MAIN ROAD, TURN LEFT INTO FLOWER ROAD, TURN LEFT INTO ADCOCK ROAD, TURN RIGHT INTO MAIN ROAD, TURN LEFT AZALEA ROAD, PROCEED STRAIGHT INTO BAMBAYI DOORNKOP EXT 4, TURN LEFT AT MAYIBUYE SCHOOL, PROCEED INTO THULANI SETTLEMENT, TURN LEFT OR RIGHT INTO 56TH STREET, PROCEED AND TURN RIGHT INTO MOHAJANE DRIVE, ALTERNATIVELY TURN LEFT INTO 56TH STREET, TURN RIGHT INTO 72ND STREET, PROCEED AND TURN RIGHT INTO MOHAJANE DRIVE, TURN LEFT INTO STREE SEKOBOTSANE STREET, STRAIGHT INTO DOCTOR MATSEKE DRIVE, CONTINUE INTO LEKGETHO STREET, TURN LEFT INTO MPHEPHETHO DRIVE, TURN RIGHT INTO TAU STREET, TURN LEFT INTO LUTHULI STREET, TURN LEFT INTO ROODEPOORT ROAD, TURN LEFT RANDFONTEIN (R41) ROAD, CONTINUE MILES STOKER, TURN RIGHT DUMAT STREET TURN RIGHT INTO MOOI STREET, TURN LEFT INTO STATION STREET, OFFLOAD AT ROODEPOORT STATION, TURN RIGHT INTO MAIN REEF ROAD, TURN RIGHT INTO NYWERHEID, TURN LEFT INTO AMSTERDAM STREET, PROCEED INTO SONOP STREET, TURN LEFT INTO ONDEKKER STREET, TURN LEFT INTO C.R. SWART, TURN LEFT INTO BONNIE DOONE STREET, TURN LEFT INTO VAN SANTEN, TURN LEFT INTO WEBBER STREET, TURN LEFT INTO DOUGLAS STREET, PROCEED INTO WESTGATE SHOPPING CENTER.

RETURN USING SAME ROUTE

7.1.1.2 Doornkop (Doornkop / Soweto) (Origin), WESTGATE SHOPPING MALL MAIN TAXI RANK (Destination) -GPCOJ(DRLJTA)1108(1205821001GC00058593)FROM DOORNKOP EXTENSION 1, DOORNKOP MINE), TURN LEFT INTO R559 MAIN ROAD, TURN LEFT INTO FLOWER ROAD, TURN LEFT INTO ADCOCK ROAD, TURN RIGHT INTO MAIN ROAD, TURN LEFT MBALO STREET, TURN RIGHT MAIMANE STREET, TURN LEFT JACA STREET, TURN LEFT MOHAJANE STREET, TURN RIGHT KGAME STREET, CONTINUE STEVE KGAME STREET, CONTINUE MAIN ROAD, TURN LEFT ROODEPOORT ROAD, TURN LEFT INTO FREEDOM DRIVE, TURN LEFT INTO AMANDLA BOULEVARD PROCEED INTO JUPITER ROAD, TURN RIGHT INTO MARUPING BOULEVARD, DROP OFF AND LOAD, PROCEED AND TURN RIGHT INTO MATHEWS GONIWE ROAD, DROP OFF AND LOAD, TURN LEFT INTO DURBAN DEEP ROAD, TURN RIGHT RANDFONTEIN (R41) ROAD, TURN LEFT INTO MILES STOKER, TURN RIGHT DUMAT STREET, TURN RIGHT INTO MAIN REEF, TURN RIGHT INTO MOOI STREET, TURN LEFT INTO STATION STREET, OFFLOAD AT ROODEPOORT STATION, TURN RIGHT INTO MAIN REEF ROAD, TURN RIGHT INTO NYWERHEID, TURN LEFT INTO AMSTERDAM STREET, PROCEED INTO SONOP STREET, TURN LEFT INTO VAN SANTEN STREETN TURN RIGHT INTO WEBBER STREET, TURN LEFT INTO WESTGATE SHOPPING CENTER.

RETURN USING SAME ROUTE

- 7.1.1.2 DOBSONVILLE (T-JUNCTION RANK) (Origin), JOHANNESBURG (JEPPE & POLLY TAXI RANK) (Destination) -GPCOJ(DRLJTA)1107.A1(1001ZQ1001ZL00058592)START VUZANE STREET C/O MATLALA ST AND VUZANE ST)LOAD, TURN RIGHT LUTHULI STREET, TURN RIGHT ROODEPOORT ROAD, CONTINUE DOBSONVILLE ROAD, TURN RIGHT MAIN REEF ROAD, CONTINUE MARKET TURN OFF, CONTINUE MARKET STREET, TURN RIGHT ALBRECHT STREET, TURN LEFT COMMISSIONER STREET, TURN RIGHT JOHN PAGE DRIVE, TURN RIGHT MAIN STREET, TURN RIGHT KRUGER STREET, TURN LEFT COMMISSIONER STREET, TURN LEFT BEREA ROAD, TURN RIGHT MAIN STREET, TURN RIGHT NUGGET STREET, TURN RIGHT MARKET STREET, TURN LEFT END STREET, TURN LEFT JEPPE STREET, END (C/O JEPPE ST AND POLLY ST)
- 7.1.1.2 DOBSONVILLE (T-JUNCTION RANK) (Origin), JOHANNESBURG (JEPPE & POLLY TAXI RANK) (Destination) -GPCOJ(DRLJTA)1107(1001ZQ1001ZL00058591)START MATLALA STREET (C/O MATLALA ST AND VUZANE ST)LOAD, TURN LEFT MEKGWE STREET, TURN RIGHT VUZANE STREET, TURN LEFT LUTHULI STREET, TURN RIGHT ROODEPOORT ROAD, TURN LEFT INTO FREEDOM ROAD, PROCEED INTO UBUNYE DRIVE, TURN LEFT INTO ZAMALEK APULA AVENUE, DROP OFF AND LOAD, PROCEED INTO UBUNYE DRIVE SOUTH, PROCEED INTO UBUNYE DRIVE WEST, PROCEED INTO UBUNYE DRIVE, TURN LEFT INTO UNITY BOULEVARD, DROP OFF AND LOAD, TURN RIGHT INTO RANDFONTEIN ROAD, PROCEED INTO MAIN REEF ROAD, TURN LEFT LINK ROAD, TURN RIGHT NEWCLARE ROAD, CONTINUE DEVILLE STREET, CONTINUE PAARLSHOOP ROAD, CONTINUE PAARLSHOOP, TURN LEFT ST JEROME AVENUE, TURN RIGHT BELLONA ROAD, TURN RIGHT HIGH STREET, CONTINUE BARTLETT ROAD, CONTINUE SEVENTEENTH STREET, CONTINUE SMIT STREET, TURN LEFT STATION STREET, TURN RIGHT SMIT SERVICE ROAD, TURN LEFT BERTHA ROAD, TURN RIGHT JUTA STREET, TURN RIGHT QUEEN ELIZABETH, CONTINUE SIMMONDS STREET, TURN LEFT BREE STREET, TURN LEFT END STREET, TURN RIGHT ROCKEY STREET, CONTINUE ERROR STREET, TURN RIGHT SIVEWRIGHT AVENUE, TURN RIGHT CHARLES STREET, CONTINUE BOSELEY STREET, TURN RIGHT END STREET, TURN LEFT END STREET, END (C/O JEPPE ST AND POLLY ST)OFFLOAD
- 7.1.1.3 Doornkop (Doornkop / Soweto) (Origin), Johannesburg Taxi Rank (Destination) -GPCOJ(DRLJTA)1106.A2(1205821000Z300058590)FROM DOORNKOP EXTENSION 1,CORNER SUNRISE STREET AND NEWLINK ROAD, LEFT INTO SUNRISE STREET, TURN LEFT INTO ELEPHANT ROAD, RIGHT INTO AZALEA ROAD, LEFT INTO MAIN ROAD, RIGHT INTO IMPALA ROAD, RIGHT INTO RANDFONTEIN ROAD, PROCEED STRAIGHT INTO MAIN REEF ROAD, TURN RIGHT GRANVILLE AVENUE, TURN LEFT MINERVA AVENUE, TURN RIGHT WINZE DRIVE, TURN RIGHT SMELT AVENUE, BACKTRACK SMELT AVENUE, TURN RIGHT SINKLIENE AVENUE, TURN LEFT WINZE DRIVE, TURN RIGHT MALACITE AVENUE, TURN LEFT KLINKER AVENUE, TURN LEFT PROSPECT DRIVE, TURN RIGHT WINZE DRIVE, CONTINUE NADINE STREET, TURN RIGHT ANVIL ROAD, TURN LEFT DOMKRAG STREET, TURN RIGHT BEITEL ROAD, TURN RIGHT ROAD, TURN LEFT MAIN REEF ROAD, TURN LEFT COMMANDO ROAD, TURN RIGHT MARAISBURG ROAD, TURN LEFT MAIN REFT ROAD, TURN LEFT CONTINUE DEVILLE STREET, CONTINUE PAARLSHOOP ROAD, CONTINUE CENTRAL AVENUE, CONTINUE MAIN ROAD, CONTINUE MARKET STREET, TURN LEFT END STREET, TURN LEFT JEPPE STREET, END (C/O JEPPE ST AND JOUBERT ST)OFFLOAD.

RETURN ROUTE START JEPPE STREET (C/O JEPPE ST AND JOUBERT ST)LOAD, TURN LEFT SIMMONDS STREET, TURN RIGHT

COMMISSIONER STREET, CONTINUE MAIN REEF ROAD, TURN LEFT DOBSONVILLE ROAD, CONTINUE ROODEPOORT ROAD, TURN RIGHT LUTHULI STREET, TURN RIGHT TAU STREET, TURN LEFT STREET, TURN RIGHT STEVE KGANE STREET, CONTINUE KGAME STREET, END (C/O KGAME ST AND MOHAJANE ST)

7.1.1.3 Doornkop (Doornkop / Soweto) (Origin), Johannesburg Taxi Rank (Destination) -

GPCOJ(DRLJTA)1106.A1(1205821000Z300058589)FROM DOORNKOP EXTENSION 1, CORNER SUNRISE STREET AND NEWLINK KOAD, LEFT INTO SUNRISE STREET, TURN LEFT INTO ELEPHANT ROAD, RIGHT INTO AZALEA ROAD, PROCEED STRAIGHT INTO BAMBAYI DOORNKOP EXT 4. TURN LEFT AT MAYIBUYE SCHOOL, PROCEED INTO THULANI SETTLEMENT, TURN LEFT OR RIGHT INTO 56TH STREET, PROCEED AND TURN RIGHT INTO MOHAJANE DRIVE, ALTERNATIVELY TURN LEFT INTO 56TH STREET, TURN RIGHT INTO 72ND STREET, PROCEED AND TURN RIGHT INTO MOHAJANE DRIVE TURN LEFT INTO KGAME STREET, TURN LEFT STREET, TURN RIGHT TAU STREET, TURN LEFT LUTHULI STREET, TURN LEFT ROODEPOORT ROAD, CONTINUE DOBSONVILLE ROAD, TURN RIGHT MAIN REEF ROAD, TURN RIGHT GRANVILLE AVENUE, TURN LEFT MINERVA AVENUE, TURN RIGHT WINZE DRIVE, TURN RIGHT SMELT AVENUE, BACKTRACK SMELT AVENUE, TURN RIGHT SINKLIENE AVENUE, TURN LEFT WINZE DRIVE, TURN RIGHT MALACITE AVENUE, TURN LEFT KLINKER AVENUE, TURN LEFT PROSPECT DRIVE, TURN RIGHT WINZE DRIVE, CONTINUE NADINE STREET, TURN RIGHT ANVIL ROAD, TURN LEFT DOMKRAG STREET, TURN RIGHT BEITEL ROAD, TURN RIGHT ROBERT ROAD, TURN LEFT MAIN REEF ROAD, TURN LEFT COMMANDO ROAD, TURN RIGHT MARAISBURG ROAD, TURN LEFT KELVIN STREET. TURN RIGHT NEWCLARE ROAD, CONTINUE DEVILLE STREET, CONTINUE PAARLSHOOP ROAD CONTINUE CENTRAL AVENUE, CONTINUE MAIN ROAD, CONTINUE MARKET STREET, TURN LEFT END STREET, TURN LEFT JEPPE STREET, END (C/O JEPPE ST AND JOUBERT ST)OFFLOAD.

RETURN ROUTE

START JEPPE STREET (C/O JEPPE ST AND JOUBERT ST)LOAD, TURN LEFT SIMMONDS STREET, TURN RIGHT COMMISSIONER STREET, CONTINUE MAIN REEF ROAD, TURN LEFT DOBSONVILLE ROAD, CONTINUE ROODEPOORT ROAD, TURN RIGHT LUTHULI STREET, TURN RIGHT TAU STREET, TURN LEFT STREET, TURN RIGHT STEVE KGANE STREET, CONTINUE KGAME STREET, END (C/O KGAME ST AND MOHAJANE

7.1.1.3 Doornkop (Doornkop / Soweto) (Origin), Johannesburg Taxi Rank (Destination) -GPCOJ(DRLJTA)1106(1205821000Z300058588)FROM DOORNKOP EXTENSION 1,CORNER SUNRISE STREET AND NEWLINK ROAD, LEFT INTO SUNRISE STREET, TURN LEFT INTO ELEPHANT ROAD, RIGHT INTO AZALEA ROAD, RIGHT INTO MAIN ROAD, TURN RIGHT INTO MAIMANE ROAD, TURN LEFT INTO JACA ROAD, TURN LEFT INTO MOHAJANE ROAD, TURN RIGHT INTO KGAME STREET, TURN LEFT STREET, TURN RIGHT TAU STREET, TURN LEFT LUTHULI STREET, TURN LEFT ROODEPOORT ROAD, CONTINUE DOBSONVILLE ROAD, TURN RIGHT MAIN REEF ROAD, TURN RIGHT GRANVILLE AVENUE, TURN LEFT MINERVA AVENUE, TURN RIGHT WINZE DRIVE, TURN RIGHT SMELT AVENUE, BACKTRACK SMELT AVENUE, TURN RIGHT SINKLIENE AVENUE, TURN LEFT WINZE DRIVE, TURN RIGHT MALACITE AVENUE, TURN LEFT KLINKER AVENUE, TURN LEFT PROSPECT DRIVE, TURN RIGHT WINZE DRIVE, CONTINUE NADINE STREET, TURN RIGHT ANVIL ROAD, TURN LEFT DOMKRAG STREET, TURN RIGHT BEITEL ROAD, TURN RIGHT ROAD, TURN LEFT MAIN REEF ROAD, TURN LEFT COMMANDO ROAD, TURN RIGHT MARAISBURG ROAD, TURN LEFT KELVIN STREET, TURN RIGHT NEWCLARE ROAD, CONTINUE DEVILLE STREET, CONTINUE PAARLSHOOP ROAD, CONTINUE CENTRAL AVENUE, CONTINUE MAIN ROAD, CONTINUE MARKET STREET, TURN LEFT END STREET, TURN LEFT JEPPE STREET, END (C/O JEPPE ST AND JOUBERT ST)OFFLOAD.

RETURN ROUTE


START JEPPE STREET (C/O JEPPE ST AND JOUBERT ST)LOAD, TURN LEFT SIMMONDS STREET, TURN RIGHT COMMISSIONER STREET, CONTINUE MAIN REEF ROAD, TURN LEFT DOBSONVILLE ROAD, CONTINUE ROODEPOORT ROAD, TURN RIGHT LUTHULI STREET, TURN RIGHT TAU STREET, TURN LEFT STREET, TURN RIGHT STEVE KGANE STREET, CONTINUE KGAME STREET, END (C/O KGAME ST AND MOHAJANE ST)

7.1.1.3 DOBSONVILLE (NDINGILIZI TAXI RANK) (Origin), MARAISBURG STATION TAXI RANK (Destination) -GPCOJ(DRLJTA)1105(1001ZR1001RZ00058587)START ROODEPOORT ROAD (C/O ROODEPOORT RD AND MAIN)LOAD, CONTINUE ROODEPOORT ROAD, TURN LEFT RANDFONTEIN (R41) ROAD, TURN RIGHT ROODE ROAD, TURN LEFT INTO LYON ROAD, TURN RIGHT HAMBERG ROAD, TURN LEFT GOWING STREET, TURN LEFT HAMMAN STREET, TURN RIGHT ELOFF STREET, TURN RIGHT BREE STREET, TURN RIGHT WANDEL STREET, TURN LEFT SKINNER STREET, TURN LEFT POTGIETER ROAD, TURN RIGHT EIDER ROAD, TURN LEFT EGRET STREET, TURN LEFT DUIKER STREET, TURN LEFT TEAL STREET, TURN RIGHT EIDER ROAD, TURN RIGHT CYGNET STREET, TURN LEFT WESTLAKE ROAD, TURN RIGHT HULL STREET, TURN LEFT FIRST AVENUE, TURN RIGHT HULL STREET, CONTINUE RUTH STREET, TURN RIGHT NATALIE STREET, TURN LEFT MAUD STREET, CONTINUE NINTH STREET, TURN LEFT EIGHTH AVENUE, END (C/O EIGHTH AV AND SEVENTH ST)OFFLOAD.

RETURN USING SAME ROUTE

7.1.1.3 DOBSONVILLE (ISLAND) TAXI RANK) (Origin), FLORIDA GLEN THE BERG CENTRE (Destination) -GPCOJ(DRLJTA)1104.A2(1001ZD1001ZI00058586)START JACA STREET (C/O MOHAJANE ST AND JACA ST)LOAD, TURN RIGHT KAIMANE STREET, TURN LEFT MAIN, TURN RIGHT R558 ROAD, CONTINUE ADCOCK (R558) STREET, CONTINUE ADCOCK STREET, CONTINUE CHAMDOR ROAD, TURN RIGHT THORNTON STREET, TURN LEFT SEEHOFF AVENUE, TURN RIGHT IMPALA ROAD, TURN RIGHT VAN LILL STREET, TURN LEFT TREZONA AVENUE, TURN RIGHT MAIN REEF ROAD, CONTINUE HOOFD STREET, CONTINUE HAMBERG ROAD, CONTINUE

CONTINUES ON PAGE 322—PART 3	
------------------------------	--



KATHLEEN STREET, TURN LEFT NINTH AVENUE, TURN RIGHT DIE OU PAD ROAD, CONTINUE ONTDEKKERS ROAD, TURN LEFT HENDRIK POTGIETER ROAD, TURN RIGHT GORDON ROAD, TURN LEFT INTO BERGBRON ROAD, PROCEED INTO FLORIDA GLEN SPAR SHOPPING COMPLEX TAXI RANK.

RETURN USING SAME ROUTE

7.1.1.3 DOBSONVILLE (ISLAND) TAXI RANK) (Origin), FLORIDA GLEN THE BERG CENTRE (Destination) -GPCOJ(DRLJTA)1104.A1(1001ZD1001ZI00058585)FROM DOBSONVILLE ISLAND TAXI RANK (C/O ZEMBE ST AND MAIN RD)LOAD, TURN LEFT MBALO STREET, TURN RIGHT MAIMANE STREET, TURN LEFT JACA STREET, TURN LEFT MOHAJANE STREET, TURN RIGHT KGAME STREET, CONTINUE STEVE KGAME STREET, CONTINUE MAIN ROAD, TURN LEFT ROODEPOORT ROAD,, TURN RIGHT INTO MAIN REEF ROAD, TURN LEFT INTO WESTLAKE ROAD, PROCEED INTO GOLF CLUB TERRACES ROAD, TURN RIGHT INTO ONDERKKERS ROAD, TURN LEFT INTO WILLIAM NICOL DRIVE, PROCEED STRAIGHT INTO 14TH AVENUE, TURN RIGHT INTO SENTINEL AVENUE, PROCEED INTO HOGBRUG ROAD, PROCEED INTO LANGE AVENUE, TURN LEFT INTO GORDON ROAD, BERGBRON ROAD, PROCEED INTO FLORIDA GLEN SPAR SHOPPING CENTER

RETURN USING SAME ROUTE

7.1.1.3 DOBSONVILLE (ISLAND) TAXI RANK) (Origin), FLORIDA GLEN THE BERG CENTRE (Destination) -GPCOJ(DRLJTA)1104(1001ZD1001ZI00058584)FROM DOBSONVILLE ISLAND TAXI RANK (C/O ZEMBE ST AND MAIN RD)LOAD, TURN LEFT MBALO STREET, TURN RIGHT MAIMANE STREET, TURN LEFT JACA STREET, TURN LEFT MOHAJANE STREET, TURN RIGHT KGAME STREET, CONTINUE STEVE KGAME STREET, CONTINUE MAIN ROAD, TURN LEFT ROODEPOORT ROAD, TURN LEFT RANDFONTEIN (R41) ROAD, TURN RIGHT INTO ROODE ROAD, TURN LEFT LYONE ROAD, TURN RIGHT INTO HAMBERG ROAD, TURN LEFT INTO WESTLAKE ROAD, TURN RIGHT INTO GOLDMAN ROAD, TURN LEFT INTO NINETH AVENUE, TURN RIGHT INTO EENDRACH ROAD, PROCEED INTO BACON ROAD, PROCEED INTO GORDON ROAD, TURN LEFT INTO BERGBRON ROAD, PROCEED INTO FLORIDA GLEN SPAR SHOPPING COMPLEX TAXI RANK.

RETURN USING SAME ROUTE

7.1.1.3 DOBSONVILLE (ISLAND) TAXI RANK) (Origin), SPAR (HONEYDEW TAXI RANK) (Destination) -GPCOJ(DRLJTA)1103.A1(1001ZD1001ZG00058583)FROM DOBSONVILLE ISLAND TAXI RANK, (C/O MAIN AND ZEMBE ST), TURN RIGHT R558 ROAD, CONTINUE ADCOCK (R558) STREET, CONTINUE ADCOCK STREET, CONTINUE CHAMDOR ROAD, CONTINUE FREDERICK COOPER ROAD, TURN RIGHT BARRATT ROAD, TURN RIGHT ONTDEKKERS ROAD, TURN LEFT INTO CORLET ROAD, TURN LEFT INTO PLUTO, TURN RIGHT INTO DE FRIES ROAD, TURN RIGHT INTO AFFINIS, TURN LEFT INTO NBOOM STREET, TURN RIGHT INTO STOKROOS AVENUE, PROCEED INTO SERRIESA STREET, TURN RIGHT INTO ANALIES ROAD, TURN RIGHT INTO WILGEROOD ROAD, TURN LEFT CHRISTIAAN DE WET ROAD, TURN LEFT MAIN (M5) ROAD, TURN LEFT PETER ROAD, TURN LEFT HENDRIK POTGIETER ROAD, TURN LEFT NIC DIEDERICHS ROAD, CONTINUE PAUL KRUGER AVENUE, TURN LEFT CHRISTIAAN DE WET ROAD, END (CLO BLUEBERRY RD AND MAIN RD)OFFLOAD.

RETURN USING SAME ROUTE

7.1.1.3 DOBSONVILLE (ISLAND) TAXI RANK) (Origin), SPAR (HONEYDEW TAXI RANK) (Destination) -GPCOJ(DRLJTA)1103(1001ZD1001ZG00058582)1103 START ZEMBE STREET (C/O ZEMBE ST AND MAIN), TURN LEFT MBALO STREET, TURN RIGHT MAIMANE STREET, TURN LEFT JACA STREET, TURN LEFT MOHAJANE STREET, TURN RIGHT KGAME STREET, CONTINUE STEVE KGAME STREET, CONTINUE MAIN STREET, TURN LEFT ROODEPOORT ROAD, CONTINUE DOBSONVILLE ROAD, TURN RIGHT MAIN REEF ROAD, TURN LEFT WESTLAKE ROAD, CONTINUE GOLF CLUB TERRACE, TURN RIGHT DAVID STREET, TURN LEFT REINETTE DRIVE, TURN RIGHT GOLF CLUB TERRACE, CONTINUE J G STRIJDOM ROAD, TURN RIGHT JIM FOUCHE ROAD, TURN LEFT BEYERS NAUDE DRIVE, TURN LEFT JOHN VORSTER ROAD, TURN RIGHT PAUL KRUGER AVENUE, TURN LEFT CHRISTIAAN DE WET ROAD, TURN LEFT MAIN (M5) ROAD, END (CLO BLUEBERRY RD AND MAIN RD)OFFLOAD.

RETURN USING SAME ROUTE

7.1.1.3 DOBSONVILLE (ISLAND) TAXI RANK) (Origin), HONEYDEW (Destination) -

GPCOJ(DRLJTA)1102.A1(1001ZD1001ZF00058581)FROM DOBSONVILLE ISLAND TAXI RANK, (C/O MAIN AND ZEMBE ST), TURN RIGHT R558 ROAD, CONTINUE ADCOCK (R558) STREET, CONTINUE ADCOCK STREET, CONTINUE CHAMDOR ROAD, CONTINUE FREDERICK COOPER ROAD, TURN RIGHT BARRATT ROAD, TURN RIGHT ONTDEKKERS ROAD, TURN LEFT INTO CORLET ROAD, TURN LEFT INTO PLUTO, TURN RIGHT INTO DE FRIES ROAD, TURN RIGHT INTO AFFINIS, TURN LEFT INTO NBOOM STREET, TURN RIGHT INTO STOKROOS AVENUE, PROCEED INTO SERRIESA STREET, TURN RIGHT INTO ANALIES ROAD, TURN RIGHT INTO WILGEROOD ROAD, TURN LEFT CHRISTIAAN DE WET ROAD, TURN LEFT MAIN (M5) ROAD, TURN LEFT PETER ROAD, TURN LEFT HENDRIK POTGIETER ROAD, TURN LEFT NIC DIEDERICHS ROAD, CONTINUE PAUL KRUGER AVENUE, TURN LEFT CHRISTIAAN DE WET ROAD, TURN LEFT BLUEBERRY ROAD, TURN LEFT BRAAM STREET, CONTINUE YACHT STREET, TURN RIGHT INTO VLAGSKIP ROAD, TURN RIGHT RIDGE ROAD, TURN LEFT BRAAM STREET, CONTINUE JUICE STREET, END (C/O JUICE ST AND BOUNDARY RD)OFFLOAD.

RETURN USING SAME ROUTE

- 7.1.1.4 DOBSONVILLE (ISLAND) TAXI RANK) (Origin), HONEYDEW (Destination) -
 - GPCOJ(DRLJTA)1102(1001ZD1001ZF00058579)FROM DOBSONVILLE ISLAND TAXI RANK (C/O MAIN AND ZEMBE ST) LOAD, TURN RIGHT MAIMANE STREET, TURN LEFT JACA STREET, TURN LEFT MOHAJANE STREET, TURN RIGHT KGAME STREET, TURN RIGHT MOKOKO STREET, CONTINUE MOKOKO STREET, CONTINUE SIFUBA STREET, TURN RIGHT NENE STREET, TURN LEFT SHOMAYELI STREET, TURN LEFT ROODEPOORT ROAD, CONTINUE DOBSONVILLE ROAD, TURN LEFT RANDFONTEIN (R41) ROAD, CONTINUE MILES STOKER, TURN RIGHT DUMAT STREET, CONTINUE FOURTH STREET, TURN LEFT FIFTH AVENUE, TURN RIGHT SIXTH STREET, CONTINUE KONIG AVENUE, TURN RIGHT JUDD STREET, TURN LEFT MOUTON ROAD, TURN RIGHT ONTDEKKERS ROAD, TURN LEFT CHRISTIAAN DE WET ROAD, CONTINUE CHRISTIAAN DE WET ROAD, CONTINUE CHRISTIAAN DE WET ROAD, TURN LEFT MAIN (M5) ROAD, TURN LEFT PETER ROAD, TURN LEFT HENDRIK POTGIETER ROAD, TURN LEFT NIC DIEDERICHS ROAD, CONTINUE FAULK KUGER AVENUE, TURN LEFT CHRISTIAAN DE WET ROAD, TURN LEFT NIC DIEDERRY ROAD, CONTINUE BLUEBERRY ROAD, CONTINUE BLUEBERRY ROAD, TURN LEFT BRAAM STREET, TURN LEFT YACHT STREET, TURN RIGHT INTO VLAGSKIP ROAD, TURN RIGHT RIDGE ROAD, TURN LEFT BRAAM STREET, CONTINUE JUICE STREET, END (C/O JUICE ST AND BOUNDARY ST) OFFLOAD.

RETURN USING SAME ROUTE

7.1.1.4 DOBSONVILLE (ISLAND) TAXI RANK) (Origin), ROODEKRANS (HELDERKRUIN SHOPPING CENTRE) (Destination) -GPCOJ(DRLJTA)1101.A2(1001ZD1001ZE00058570)FROM DOBSONVILLE ISLAND TAXI RANK (C/O ZEMBE ST AND MAIN RD)LOAD, TURN LEFT MBALO STREET, TURN RIGHT MAIMANE STREET, TURN LEFT JACA STREET, TURN RIGHT INTO MOHAJANE STREET, TURN LEFT INTO MKHONTLANA ROAD, PROCEED INTO SIFUBA ROAD, RIGHT INTO NENE ROAD, LEFT INTO ZIKALI ROAD, TURN LEFT INTO ROODEPOORT ROAD, RIGHT INTO MAIN ROAD, LEFT INTO MATLALA DRIVE, TURN LEFT INTO MASERU ROAD, TURN RIGHT INTO ROODEPOORT ROAD, TURN LEFT RANDFONTEIN (R41) ROAD, CONTINUE MILES STOKER, TURN RIGHT DUMAT STREET, CONTINUE FOURTH STREET, TURN LEFT FIFTH AVENUE, TURN RIGHT INTO SIXTH STREET, PROCEED INTO KONING ROAD, TURN RIGHT INTO ANDIES BRUYN AVENUE, LEFT INTO MOUTON ROAD, TURN RIGHT INTO SWIFT ROAD, TURN RIGHT INTO ANDIES BRUYN AVENUE, LEFT INTO TOPAZ ROAD, PROCEED INTO GALENA ROAD, TURN RIGHT INTO OUKLIP, PROCEED AND TURN LEFT INTO HELDEKRUIN (WESTWAY) SHOPPING CENTER. OFFLOAD AND LOAD.

RETURN USING SAME ROUTE

7.1.1.4 DOBSONVILLE (ISLAND) TAXI RANK) (Origin), ROODEKRANS (HELDERKRUIN SHOPPING CENTRE) (Destination) -GPCOJ(DRLJTA)1101.A1(1001ZD1001ZE00058569)FROM DOBSONVILLE ISLAND TAXI RANK (C/O ZEMBE STREET AND MAIN RD) LOAD, TURN LEFT MAIN ROAD, TURN RIGHT AZALEA ROAD, PROCEED STRAIGHT INTO BAMBAYI DOORNKOP EXT 4, TURN LEFT AT MAYIBUYE SCHOOL, PROCEED INTO THULANI SETTLEMENT, TURN LEFT OR RIGHT INTO 56TH STREET, PROCEED AND TURN RIGHT INTO MOHAJANE DRIVE, ALTERNATIVELY TURN LEFT INTO 56TH STREET, TURN RIGHT INTO 72ND STREET, PROCEED AND TURN RIGHT INTO MOHAJANE DRIVE, TURN LEFT INTO SEKOBOTSANE STREET, STRAIGHT INTO DOCTOR MATSEKE DRIVE, CONTINUE INTO LEKGETHO STREET, TURN LEFT INTO MPHEPHETHO DRIVE, TURN RIGHT INTO TAU STREET, TURN LEFT INTO LUTHULI STREET, TURN LEFT INTO ROODEPOORT ROAD, TURN LEFT RANDFONTEIN (R41) ROAD, CONTINUE MILES STOKER, TURN RIGHT DUMAT STREET, CONTINUE FOURTH STREET, TURN LEFT FIFTH AVENUE, CONTINUE AMSTERDAM STREET, CONTINUE SONOP STREET, TURN RIGHT CRANE AVENUE, TURN LEFT ONTDEKKERS ROAD, TURN RIGHT RUHAMAH DRIVE, TURN LEFT MIMOSA STREET, TURN RIGHT C.R. SWART ROAD, TURN LEFT WILGEROOD ROAD, PROCEED INTO ROBERTBROOM ROAD, LEFT INTO NOORDHEUWEL SHOPPING CENTER, OFFLOAD AND LOAD, RETURN BACK AND TURN RIGHT INTO ROBERTBROOM ROAD, TURN LEFT INTO NORDEN ROAD, TURN RIGHT INTO BELL ROAD, TURN LEFT INTO ROBERTBROOM ROAD, TURN LEFT INTO WILGEROOD ROAD, PROCEED INTO BELL ROAD, TURN LEFT INTO ROBERTBROOM ROAD, TURN LEFT INTO WILGERODD ROAD, C.

RETURN BACK USING SAME ROUTE

7.1.1.4 DOBSONVILLE (ISLAND) TAXI RANK) (Origin), ROODEKRANS (HELDERKRUIN SHOPPING CENTRE) (Destination) -GPCOJ(DRLJTA)1101(1001ZD1001ZE00058568)FROM DOBSONVILLE ISLAND TAXI RANK (C/O ZEMBE ST AND MAIN RD) LOAD, TURN LEFT MBALO STREET, TURN RIGHT MAIMANE STREET, TURN LEFT JACA STREET, TURN LEFT MOHAJANE STREET, TURN RIGHT KGAME STREET, CONTINUE STEVE KGAME STREET, CONTINUE MAIN ROAD, TURN LEFT ROODEPOORT ROAD, TURN LEFT RANDFONTEIN (R41) ROAD, CONTINUE MILES STOKER, TURN RIGHT DUMAT STREET, CONTINUE FOURTH STREET, TURN LEFT FIFTH AVENUE, CONTINUE AMSTERDAM STREET, CONTINUE SONOP STREET, TURN RIGHT CRANE AVENUE, TURN LEFT ONTDEKKERS ROAD, TURN RIGHT RUHAMAH DRIVE, TURN LEFT MIMOSA STREET, TURN RIGHT C.R. SWART ROAD, TURN LEFT AZALEA AVENUE, CONTINUE MOEPEL AVENUE, TURN RIGHT AMARYLLIS DRIVE, TURN RIGHT OUKLIP ROAD, END (C/O OUKLIP RD AND BONANZA ROAD RD)HELDEKRUIN (WESTWAY) SHOPPING COMPLEX.

RETURN USING SAME ROUTE

7.1.1.4 SWANEVILLE (LUSAKA) TEMPORARY ALLOCATED TAXI RANK AT THE BEGINNING OF SAN PIPER STREET

(Origin), WESTGATE SHOPPING MALL MAIN TAXI RANK (Destination) -GPCOJ(DRLJTA)1113(1001S21001GC10058612)FROM SWANNEVILLE 1, 2, 3 TEMPORARY ALLOCATED TAXI RANK TAXI RANK, LOAD, TURN RIGHT INTO SAND PIPER ROAD, PROCEED INTO KAGISO AVENUE, PROCEED AND PASS KAGISO EXTENSION 12, TURN RIGHT INTO GEBA STREET, TURN RIGHT TO RANDFONTEIN ROAD, TURN LEFT INTO ADCOCK STREET, TURN LEFT INTO LERATONG HOSPITAL TAXI RANK, TURN RIGHT INTO ADCOCK ROAD, TURN LEFT INTO RANDFONTEIN ROAD, TURN LEFT INTO NICK TOOMEY ROAD, TURN RIGHT INTO TROY STREET, TURN RIGHT INTO MANUEL STREET, TURN LEFT INTO CAMPBELL STREET, TURN RIGHT INTO HEBEL STREET, TURN RIGHT INTO ETHEL STREET, TURN LEFT INTO VAN WYK STREET, PROCEED INTO STATION STREET, TURN LEFT INTO MAIN REEF ROAD, TURN RIGHT INTO NYWERHEID ROAD, PROCEED INTO ADDERLEY STREET, TURN LEFT INTO SONOP ROAD, TURN LEFT INTO VAN SANTEN DRIVE, TURN RIGHT INTO WEBBER AVENUE, TURN LEFT INTO DOUGLAS STREET, PROCEED INTO WESTGATE SHOPPING COMPLEX TAXI RANK.

RETURN ROUTE: SAME ROUTE BACK TO SWANNEVILLE TEMPORARY ALLOCATED TAXI RANK

7.1.1.4 SWANEVILLE (LUSAKA) TEMPORARY ALLOCATED TAXI RANK AT THE BEGINNING OF SAN PIPER STREET (Origin), JOHANNESBURG METRO MALL TAXI RANK (Destination) -

GPCOJ(DRLJTA)1115(1001S21001RW10058615)STARTING POINT: RIETVALLIE EXT 1,2,3 (SWANEVILLE) RIGHT SAN PIPER, TURN LEFT INTO RANFONTEIN ROAD, TURN RIGHT INTO PAARDEKRAAL, RIGHT HENDRIK POTGIETER ROAD, LEFT NIC DIEDERICHS STREET, INTO PAUL KRUGER, RIGHT JOHN VORSTER STREET, RIGHT J.G STRIJOOM STREET, RIGHT COMELIUS STREET, LEFT ALBERT STREET, LEFT HENDRICK POTGIETER ROAD, LEFT ONDEKKERS ROAD, RIGHT INTO NEW CLARE STREET INTO DEVILLE STREET INTO PAARLSHOOP STREET, INTO CENTRAL STREET, INTO MAIN STREET, INTO MARKET STREET, LEFT INTO WEST STREET, OR LEFT INTO SAUER STREET, RIGHT INTO BREE STREET, LEFT INTO KING GEORGE STREET, OR LEFT INTO KLEIN STREET, OR LEFT INTO TWIST STREET, LEFT INTO WOLMARANS STREET, LEFT INTO KING GEORGE TAXI RANK, LEFT INTO WOLMARANS STREET, LEFT INTO MOLMARANS STREET, LEFT INTO KING GEORGE TAXI RANK, LEFT INTO PIM STREET, LEFT INTO MARKET STREET, RIGHT INTO JEPPE STREET, RIGHT INTO SAUER, LEFT INTO PIM STREET, LEFT INTO MOLMARANS STREET, LEFT INTO KING GEORGE TAXI RANK, LEFT INTO PIM STREET, LEFT INTO METRO MALL TAXI RANK. GOING BACK FROM, LEFT INTO PIM STREET, RIGHT INTO MARGARET MCINGANA, LEFT INTO CARR STREET, LEFT INTO MARLHEBE STREET, RIGHT INTO BREE STREET, INTO MARGARET MCINGANA, LEFT INTO BATTERY STREET, RIGHT INTO CORRIDOR STREET, RIGHT INTO BREE STREET, INTO DEVILLE STREET AND GOING ALL THE WAY BACK SAME TO TOWN.

RETURN USING SAME ROUTE

WITHIN THIS RUOTE THE ARE PICK-UP & DROP-OFF POINTG WHICH ARE ALSO USED AS STARTING POINTS DURING PICK HOURS THAT ARE THE FOLLOWING POINTS: PRINCESS SHOPPING CENTRE; WESTGATE SHOPPING CENTRE; HORISON VIEW SHOPPING CENTRE; WITPOORTJIE STATION; WITPOORTJIE ENGEN FILLING STATION; WITPOORTJIE PICK `N PAY; AZAADVILLE; WITPOORTJIE SHOPPING CENTRE; LERATONG TAXI RANK; VLAKFONTEIN TAXI RANK; KAGISO EXT 12; COR GEBA & SUNPIPER STREET; EBUMNANDINI

7.1.1.4 SWANEVILLE (LUSAKA) TEMPORARY ALLOCATED TAXI RANK AT THE BEGINNING OF SAN PIPER STREET (Origin), JOHANNESBURG METRO MALL TAXI RANK (Destination) -GPCOJ(DRLJTA)1115.A1(1001S21001RW10058616)STARTING POINT: RIETVALLIE EXT 1,2,3 (SWANEVILLE) RIGHT SUNPIPER, LEFT RANFONTEIN ROAD, RIGHT PAARDEKRAAL, TURN RIGHT INTO VOORTREKKER ROAD, PROCEED INTO ONDEKKERS ROAD, RIGHT INTO NEW CLARE STREET INTO DEVILLE STREET INTO PAARLSHOOP STREET, INTO CENTRAL STREET, INTO MAIN STREET, INTO MARKET STREET, LEFT INTO WEST STREET, OR LEFT INTO SAUER STREET, RIGHT INTO BREE STREET, LEFT INTO KING GEORGE STREET, OR LEFT INTO KLEIN STREET, OR LEFT INTO TWIST STREET, LEFT INTO WOLMARANS STREET, LEFT INTO KING GEORGE TAXI RANK, LEFT INTO WOLMARANS STREET, LEFT INTO HORIZON STREET, RIGHT INTO JEPPE STREET, RIGHT INTO SAUER, LEFT INTO PIM STREET, LEFT INTO MALL TAXI RANK. GOING BACK FROM, LEFT INTO PIM STREET, RIGHT INTO MARGARET MCINGANA, LEFT INTO CARR STREET, LEFT INTO MARLHEBE STREET, RIGHT INTO BREE STREET, INTO QUEENS STREET, LEFT INTO BATTERY STREET, RIGHT INTO CORRIDOR STREET, RIGHT INTO BREE STREET, INTO QUEENS STREET, LEFT INTO BATTERY STREET, RIGHT INTO CORRIDOR STREET, INTO BELLONA, RIGHT INTO DEVILLE STREET AND GOING ALL THE WAY BACK SAME TO TOWN.

RETURN USING SAME ROUTE

WITHIN THIS RUOTE THE ARE PICK-UP & DROP-OFF POINTG WHICH ARE ALSO USED AS STARTING POINTS DURING PICK HOURS THAT ARE THE FOLLOWING POINTS: PRINCESS SHOPPING CENTRE; WESTGATE SHOPPING CENTRE; HORISON VIEW SHOPPING CENTRE; WITPOORTJIE STATION; WITPOORTJIE ENGEN FILLING STATION; WITPOORTJIE PICK 'N PAY; AZAADVILLE; WITPOORTJIE SHOPPING CENTRE; LERATONG TAXI RANK; VLAKFONTEIN TAXI RANK; KAGISO EXT 12; COR GEBA & SUNPIPER STREET; EBUMNANDINI

7.1.1.4 SWANEVILLE (LUSAKA) TEMPORARY ALLOCATED TAXI RANK AT THE BEGINNING OF SAN PIPER STREET (Origin), JOHANNESBURG METRO MALL TAXI RANK (Destination) -GPCOJ(DRLJTA)1115.A2(1001S21001RW10119206)STARTING POINT: RIETVALLIE EXT 1,2,3 (SWANEVILLE) RIGHT SANDPIPER, PROCEED INTO KAGISO AVENUE, TURN RIGHT INTO GEBA STREET, TURN RIGHT INTO RANFONTEIN ROAD, TURN LEFT INTO NICK TOOMY ROAD, TURN RIGHT INTO TROY STREET, TURN RIGHT INTO MANUEL STREET, TURN LEFT INTO CAMPBELL STREET, TURN RIGHT INTO HEBEL STREET, TURN RIGHT INTO ETHEL STREET, TURN LEFT INTO STATION STREET, TURN LEFT INTO MAIN REEF ROAD, TURN RIGHT INTO DUMAT STREET, PROCEED INTO MILESTOCK ROAD, TURN LEFT INTO RANDFONTEIN ROAD, PROCEED INTO MANI REEF ROAD, CONTINUE MARKET TURN OFF, CONTINUE MARKET STREET, TURN RIGHT ALBRECHT STREET, TURN LEFT COMMISSIONER STREET, TURN RIGHT JOHN PAGE DRIVE, TURN RIGHT MAIN STREET, TURN RIGHT KRUGER STREET, TURN LEFT COMMISSIONER STREET, TURN LEFT BEREA ROAD, TURN RIGHT MAIN STREET, TURN RIGHT NUGGET STREET, TURN RIGHT MARKET STREET, TURN LEFT END STREET, TURN LEFT JEPPE STREET, END (C/O JEPPE ST AND POLLY ST)

RETURN USING SAME ROUTE

WITHIN THIS RUOTE THE ARE PICK-UP & DROP-OFF POINTG WHICH ARE ALSO USED AS STARTING POINTS DURING PICK HOURS THAT ARE THE FOLLOWING POINTS: PRINCESS SHOPPING CENTRE; WESTGATE SHOPPING CENTRE; HORISON VIEW SHOPPING CENTRE; WITPOORTJIE STATION; WITPOORTJIE ENGEN FILLING STATION; WITPOORTJIE PICK `N PAY; AZAADVILLE; WITPOORTJIE SHOPPING CENTRE; LERATONG TAXI RANK; VLAKFONTEIN TAXI RANK; KAGISO EXT 12; COR GEBA & SUNPIPER STREET; EBUMNANDINI

7.1.1.4 SWANEVILLE (LUSAKA) TEMPORARY ALLOCATED TAXI RANK AT THE BEGINNING OF SAN PIPER STREET (Origin), WESTGATE SHOPPING MALL MAIN TAXI RANK (Destination) -GPCOJ(DRLJTA)1113.A1(1001S21001GC10058613)FROM SWANNEVILLE 1, 2, 3 TEMPORARY ALLOCATED TAXI RANK, LOAD, TURN RIGHT INTO SAND PIPER ROAD, PROCEED INTO KAGISO AVENUE, PROCEED AND PASS KAGISO EXTENSION 12, TURN RIGHT INTO GEBA STREET, TURN RIGHT TO RANDFONTEIN ROAD, TURN LEFT INTO CORLET DRIVE, TURN RIGHT INTO PROGRESS ROAD, TURN LEFT INTO MAIN REEF ROAD, TURN RIGHT INTO WILGESPRUIT ROAD, TURN RIGHT INTO WESTGATE SHOPPING COMPLEX

RETURN ROUTE: SAME ROUTE BACK TO SWANNEVILLE TEMPORARY ALLOCATED TAXI RANK

7.1.1.4 RANDFONTEIN STATION MAIN TAXI RANK (Origin), WESTGATE SHOPPING MALL MAIN TAXI RANK (Destination) -GPCOJ(DRLJTA)1114(1001G11001GC10058614)STARTING POINT: RANDFONTEIN STATIOON LEFT FEDLER STREER, RIGHT SIXTH AVE, LEFT MAIN REEF ROAD, RIGHT RANFONTEIN ROAD, LEFT INTO AZAADVILLE OR RIGHT RIETVALLIE EXT 1,2,3 (SWANEVILLE) RIGHT SAND PIPER STREET, RIGHT GEBA STREET, RIGHT RANFONTEIN ROAD, LEFT ADCOCK ROAD, LEFT LERATONT TAXI RANK, RIGHT ADCOCK ROAD, LEFT RANDFONTEIN ROAD, LEFT NICK TOOMEY, RIGHT TROY STREET, RIGHT MANNUEL STREET, LEFT CAMBELL STREET, RIGHT HEBEL STREET, RIGHT ETHEL STREET, LEFT VAN WYK STREET, STATION STREET, LEFT MAIN REEF ROAD, RIGHT & LEFT INTO SONOP STREET, LEFT INTO VAN SANLEN STREET, RIGHT INTO WEBER STREET, LEFT INTO DOUGLAS STREET, INTO WESTGATE TAXI RANK, RIGHT INTO LEWIS DRIVE, LEFT INTO WESTGATE TAXI RANK, RIGHT INTO LEWIS DRIVE, RIGHT INTO PRINCESS CROSSING TAXI RANK, RIGHT INTO LEWIS DRIVE, RIGHT INTO C.R SWART STREET, RIGHT INTO WILROGATE SHOPPING CENTRE. GOING BACK THE SAME WAY.

- 1) AOGPGP0114552 2) TJ MBIZA 5902155309083
- 4) LGPGP0133768 Change of Particulars
- 6)

- 3) 3610 TSHIAWELO, TSHIAWELO, SOWETO, 1804
 DIEPMEADOW CITY TAXI OWNERS ASSOCIATION
 5) 1 x 15 (Seating)
 - Gazette Number: CHANGE03 (14 Apr 2014)

- 7.1.) Proposed List of Routes
- 7.1.1.) Minibus taxi-type service
- 7.1.1.1. DIEPKLOOF TAXI RANK (Origin), JEPPE STATION TAXI RANK @ c/o John Page Drive and Main Street) (Destination) - GPCOJ(DCTOA)1013.A1(1001YM1001Y500121083)FROM DIEPKLOOF ZONE 2 CORNER MARTHINUS STREET AND BEN NAUDE TEMPORARY ALLOCATED TAXI RANK LOAD, TURN RIGHT INTO BEN NAUDE DRIVE, PROCEED STRAIGHT AND JOIN RAND SHOW ROAD, TURN RIGHT INTO NASREC ROAD, TURN LEFT INTO M1 EAST, TURN LEFT INTO JOE SLOVO DRIVE, PROCEED STRAIGHT AND JOIN MARKET STREET, TURN RIGHT INTO JOHN PAGE, TURN LEFT INTO JANNIE STREET INTO JEPPE STATION TAXI RANK DROP OFF AND LOAD.

RETURN ROUTE: FROM TAXI RANK, TURN LEFT INTO COMMISSIONER STREET, TURN LEFT INTO JOHN PAGE STREET, TURN RIGHT INTO ANDERSON STREET, PROCEED STRAIGHT AND TURN LEFT INTO PAT MBATHA STREET, TURN LEFT INTO BLOEMFONTEIN OFF RAMP, TURN LEFT INTO RANDSHOW, TURN RIGHT INTO BEN NAUDE DRIVE, TURN LEFT INTO MARTHINUS STREET, TURN RIGHT INTO BARAGWANATH ROAD, TURN LEFT INTO SONO ROAD, TURN RIGHT INTO RAMAPULANA STREET, TURN LEFT INTO TAXI RANK.

ALTERNATIVE RETURN ROUTE:FROM TAXI RANK, TURN INTO COMMISSIONER STREET, TURN LEFT INTO JOHN PAGE DRIVE, TURN RIGHT INTO PARK DRIVE, TURN LEFT INTO ANDERSON STREET, ON RAPM N1 SOUTH, PROCEED STRAIGHT AND OFF RAMP INTO SOWETO HIGHWAY,TURN LEFT INTO IMMINK DRIVE, TURN RIGHT INTO MARTHINUS DRIVE PROCEED STRAIGHT INTO BEN NAUDE DRIVE. TURN LEFT INTO MARTHINUS STREET, TURN RIGHT INTO BARAGWANATH ROAD, TURN LEFT INTO SONO ROAD, TURN RIGHT INTO RAMAPULANA STREET, AND TURN LEFT INTO TAXI RANK.

7.1.1.2. DIEPKLOOF TAXI RANK (Origin), JEPPE STATION TAXI RANK @ c/o John Page Drive and Main Street) (Destination) - GPCOJ(DCTOA)1013(1001YM1001Y500121082)FROM DIEPKLOOF ZONE 2 CORNER MARTHINUS STREET AND BEN NAUDE TEMPORARY ALLOCATED TAXI RANK LOAD, TURN RIGHT INTO BEN NAUDE DRIVE, PROCEED STRAIGHT AND JOIN RAND SHOW ROAD, TURN RIGHT INTO AERODROME STREET, TURN LEFT INTO ADCOCK INGRAM STREET, PROCEED STRAIGHT AND JOIN M1 EAST, OFF RAMP INTO JOE SLOVO DRIVE, PROCEED STRAIGHT AND JOIN MARKET STREET, TURN RIGHT INTO JOHN PAGE, TURN LEFT INTO JANNIE STREET INTO JEPPE STATION TAXI RANK DROP OFF AND LOAD.

RETURN ROUTE:FROM TAXI RANK TURN LEFT INTO COMMISSIONER STREET,PROCEED STRAIGHT ANDTURN LEFT INTO SIMMONDS STREET,TURN RIGHT INTO TRUMP STREET,TURN LEFT INTO WESTEX STREET, PROCEED STRAIGHT AND JOIN EARP STREET,PROCEED STRAIGHT AND JOIN OPHIR BOOYSENS ROAD, TURN RIGHT INTO SOWETO HIGHWAY, TURN LEFT INTO IMMINK ROAD, PROCEED STRAIGHT AND TURN LEFT INTO MARTHINUS SMUTS DRIVE, TURN RIGHT INTO EBEN CUYLER STREET, TURN LEFT INTO IMMINK DRIVE, TURN RIGHT INTO SONO ROAD,TURN RIGHT INTO RAMAPULANA STREET,TURN LEFT INTO BEN NAUDE DRIVE INTO TAXI RANK.

- 7.1.1.3. Beer Hall (Eben Cuyler & Immink) (Origin), JOHANNESBURG JACK MINCER TAXI RANK (Destination) -GPCOJ(DCTOA)1012(10008K1001YI00121081)START IMMINK DRIVE(C\O IMMINK DR & EBEN CUYLER DR), TURN RIGHT SOWETO HIGHWAY, CONTINUE SOWETO (M70) HIGHWAY, CONTINUE OPHIR-BOOYSENS, TURN LEFT OPHIR ROAD, CONTINUE KIMBERLEY-BOOYS, CONTINUE EARP STREET, CONTINUE WEBBER STREET, CONTINUE WESTEX STREET, TURN RIGHT TRUMP STREET, TURN LEFT WEST STREET, TURN RIGHT BREE STREET, TURN LEFT TWIST STREET, TURN LEFT PLEIN STREET, END (C/O PLEIN ST & HARRISON ST)
- 7.1.1.4. DIEPKLOOF/ BEER HALL FOURWAYS-IMMINK AND MARTHINUS TAXI RANK) (Origin), JOHANNESBURG METRO MALL TAXI RANK (Destination) - GPCOJ(DCTOA)1011(1001Z31001RW00121080)START IMMINK DRIVE (C/O IMMINK DR & EBEN CUYLER DR), TURN RIGHT SOWETO HIGHWAY, CONTINUE SOWETO (M70) HIGHWAY, CONTINUE SOWETO HIGHWAY OFF RAMP, CONTINUE SHAREWORLD ROAD, TURN LEFT NASREC ROAD, TURN RIGHT MAIN REEF ROAD, TURN LEFT HARRIS STREET, CONTINUE GOCH STREET, TURN RIGHT BREE STREET, TURN LEFT SAUER STREET, TURN LEFT PIM STREET, END (C/O PIM ST & SAUER ST)
- 7.1.1.5. Mzimhlophe (Mophiring str) (Origin), JOHANNESBURG METRO MALL TAXI RANK (Destination) -GPCOJ(DCTOA)1010(10008D1001RW00121079)START NKWANCA STREET(C/O NKWANCA ST & MOPHIRING ST), TURN LEFT ARMITAGE STREET, TURN RIGHT NKWANCA STREET, TURN LEFT MARTHA LOUW STREET, TURN LEFT KLIPSPRUIT VALLEY MAIN ROAD, TURN RIGHT SOWETO HIGHWAY, TURN LEFT MAIN ROAD, CONTINUE NEW CANADA ROAD, TURN RIGHT MAIN REEF ROAD, TURN LEFT HARRIS STREET, CONTINUE GOCH STREET, TURN RIGHT BREE STREET, TURN RIGHT MOOI STREET, TURN RIGHT JEPPE STREET, TURN RIGHT WEST STREET, TURN RIGHT PIM STREET, END (C/O PIM ST & SAUER ST).

RETURN ROUTE: START PIM STREET (C/O PIM ST & SAUER ST), TURN LEFT WEST STREET, TURN RIGHT COMMISSIONER STREET, CONTINUE MAIN REEF ROAD, TURN LEFT TREU ROAD, CONTINUE PAT MBATHA

BUS & TAXI WAY, CONTINUE SOWETO HIGHWAY, TURN LEFT KLIPSPRUIT VALLEY MAIN ROAD, TURN RIGHT MARTHA LOUW STREET, TURN RIGHT NKWANCA STREET, TURN LEFT ARMITAGE STREET, TURN RIGHT NKWANCA STREET, END (NKWANCA ST & MOPHIRING ST).

7.1.1.6. Mzimhlophe (Mophiring str) (Origin), MARSHALL - NUGGET (Destination) -

GPCOJ(DCTOA)1009(10008D1A43RC00121078)START MARTHA LOUW STREET (C/O MARTHA LOUW & NKWANCA ST), TURN LEFT KLIPSPRUIT VALLEY MAIN ROAD, TURN RIGHT SOWETO HIGHWAY, CONTINUE SOWETO (M70) HIGHWAY, CONTINUE OPHIR-BOOYSENS, TURN LEFT OPHIR ROAD, CONTINUE KIMBERLEY-BOOYS, CONTINUE EARP STREET, CONTINUE WEBBER STREET, CONTINUE WESTEX STREET, TURN RIGHT TRUMP STREET, TURN LEFT WEST STREET, TURN RIGHT BREE STREET, TURN RIGHT NUGGET STREET, END (C/O NUGGET ST & MARSHALL ST).

RETURN ROUTE: START NUGGET STREET (C/O NUGGET ST & MARSHALL ST), TURN RIGHT ANDERSON STREET, TURN LEFT SIMMONDS STREET, TURN RIGHT TRUMP STREET, TURN LEFT WESTEX STREET, CONTINUE WEBBER STREET, CONTINUE EARP STREET, TURN RIGHT OPHIR-BOOYSENS, CONTINUE SOWETO (M70) HIGHWAY, CONTINUE SOWETO HIGHWAY, TURN LEFT KLIPSPRUIT VALLEY MAIN ROAD, TURN RIGHT MARTHA LOUW STREET, END (C/O MARTHA LOUW ST & NKWANCA ST).

7.1.1.7. Sputnick Garage A (Modise Drive next spoetnik garage) (Origin), JOHANNESBURG METRO MALL TAXI RANK (Destination) - GPCOJ(DCTOA)1008.A1(10007F1001RW00121071)START MODISE STREET (C/O MODISE ST & HENNESSY ST), CONTINUE SOWETO HIGHWAY, TURN LEFT MAIN ROAD, CONTINUE NEW CANADA ROAD, TURN RIGHT MAIN REEF ROAD, TURN LEFT INTO DE VILLIERS ROAD PROCEED AND JOIN NEW CLARE ROAD, PROCEED AND JOIN PAARLSHOOP ROAD,INTO CENTRAL AVENUE,PROCEED INTO MAIN ROAD,PROCEED STRAIGHT AND JOIN MIRIAM MAKEBA STREET,PROCEED AND JOIN MARKET STREET,PROCEED TO MARKET STREET,TURN LEFT INTO NTEMI PILLISSO STREET,TURN RIGHT INTO BREE STREET,TURN LEFT INTO SAUER STREET,TURN LEFT INTO PIM STREET INTO BREE STREET METRO MALL TAXI RANK DROP OFF AND LOAD.

RETURN ROUTE:FROM TAXI RANK TURN LEFT INTO PIM STRET,TURN LEFT INTO NTEMI PILLISO STREET,TURN RIGHT INTO COMMISSIONER STREET,TURN RIGHT INTO MIRIAM MAKEBA STREET,TURN LEFT INTO MAIN STREET AND RETURN BACK SAME ROUTE TO SPUTNICK GARAGE CNR. MODISE STR.&SANDERS STR.TEMPORARY ALLOCATED TAXI RANK

7.1.1.8. Sputnick Garage A (Modise Drive next spoetnik garage) (Origin), JOHANNESBURG METRO MALL TAXI RANK (Destination) - GPCOJ(DCTOA)1008(10007F1001RW00121070)START MODISE STREET (C/O MODISE ST & HENNESSY ST), CONTINUE SOWETO HIGHWAY, TURN LEFT MAIN ROAD, CONTINUE NEW CANADA ROAD, TURN RIGHT MAIN REEF ROAD, TURN LEFT LINK ROAD, TURN RIGHT NEWCLARE ROAD, CONTINUE DEVILLE STREET, CONTINUE PAARLSHOOP ROAD, CONTINUE CENTRAL AVENUE, CONTINUE MAIN ROAD, CONTINUE MARKET STREET, TURN LEFT BEZUIDENHOUT STREET, TURN RIGHT BREE STREET, END (C/O BREE ST & WEST ST).

RETURN ROUTE: START WEST STREET (C/O OF WEST ST & BREE ST), TURN RIGHT JEPPE STREET, TURN RIGHT GOCH STREET, BACKTRACK GOCH STREET, TURN RIGHT MAIN ROAD, CONTINUE CENTRAL AVENUE, CONTINUE PAARLSHOOP ROAD, CONTINUE DEVILLE STREET, CONTINUE NEWCLARE ROAD, TURN LEFT LINK ROAD, TURN RIGHT MAIN REEF ROAD, TURN LEFT NEW CANADA ROAD, CONTINUE MAIN ROAD, TURN RIGHT SOWETO HIGHWAY, CONTINUE MODISE STREET, END (C/O MODISE ST & HENNESSY ST).

- 7.1.1.9. Killarney (Central Region) (Origin), JOHANNESBURG JACK MINCER TAXI RANK (Destination) -GPCOJ(DCTOA)1007(1205XP1001YI00121069)START HENNESSY STREET (HENNESSY ST & MPINGA ST), TURN RIGHT MODISE STREET, CONTINUE SOWETO HIGHWAY, CONTINUE SOWETO (M70) HIGHWAY, CONTINUE OPHIR-BOOYSENS, TURN LEFT OPHIR ROAD, CONTINUE KIMBERLEY-BOOYS, CONTINUE EARP STREET, CONTINUE WEBBER STREET, CONTINUE WESTEX STREET, TURN RIGHT TRUMP STREET, TURN LEFT WEST STREET, TURN RIGHT BREE STREET, TURN LEFT TWIST STREET, TURN LEFT PLEIN STREET, END (C\O PLEIN ST & HARRISON ST).
- 7.1.1.1 Dr Jivhuho (Sanders & Hekroodt) (Origin), JOHANNESBURG METRO MALL TAXI RANK (Destination) -GPCOJ(DCTOA)1006(1000771001RW00121068)START SANDERS STREET (C\O SANDERS ST & HEALD ST), TURN LEFT HEKROODT CIRCLE, TURN LEFT SANDERS STREET, CONTINUE MODISE STREET, CONTINUE SOWETO HIGHWAY, TURN LEFT MAIN ROAD, CONTINUE NEW CANADA ROAD, TURN RIGHT MAIN REEF ROAD, TURN LEFT LINK ROAD, TURN RIGHT NEWCLARE ROAD, CONTINUE DEVILLE STREET, CONTINUE PAARLSHOOP ROAD, CONTINUE CENTRAL AVENUE, TURN RIGHT PARK DRIVE, TURN LEFT MAIN REEF ROAD, TURN LEFT HARRIS STREET, CONTINUE GOCH STREET, TURN RIGHT BREE STREET, TURN RIGHT MOOI STREET, TURN RIGHT JEPPE STREET, TURN RIGHT WEST STREET, TURN RIGHT PIM STREET, END (C\O PIM ST & SAUER ST).

- 7.1.1.1 ODENDAAL (Meadowlands (Zone1-10)) (Origin), JOHANNESBURG METRO MALL TAXI RANK (Destination) -GPCOJ(DCTOA)1005(133NFY1001RW00121067)START ODENDAAL STREET (C/O ODENDAAL ST & HEKROODT CIRCLE), TURN RIGHT HEKROODT CIRCLE, TURN RIGHT SANDERS STREET, CONTINUE MODISE STREET, CONTINUE SOWETO HIGHWAY, TURN LEFT MAIN ROAD, CONTINUE NEW CANADA ROAD, TURN RIGHT MAIN REEF ROAD, TURN LEFT HARRIS STREET, CONTINUE GOCH STREET, TURN RIGHT BREE STREET, TURN RIGHT MOOI STREET, TURN RIGHT JEPPE STREET, TURN RIGHT WEST STREET, TURN RIGHT PIM STREET, END (C/O PIM ST & SAUER ST).
- 7.1.1.1 Jericho Garden (Ndlovu & Odendaal) (Origin), FARADAY TAXI RANK (Destination) -GPCOJ(DCTOA)1002(1000741001OY00121066)START ODENDAAL STREET(C/O ODENDAAL ST & NDLOVU ST), TURN RIGHT HEKROODT CIRCLE, TURN RIGHT SANDERS STREET, CONTINUE MODISE STREET, CONTINUE SOWETO HIGHWAY, CONTINUE SOWETO (M70) HIGHWAY, CONTINUE OPHIR-BOOYSENS, TURN LEFT OPHIR ROAD, CONTINUE KIMBERLEY-BOOYS, CONTINUE EARP STREET, CONTINUE WEBBER STREET, CONTINUE WESTEX STREET, TURN RIGHT TRUMP STREET, TURN LEFT WEST STREET, TURN RIGHT MARKET STREET, CONTINUE INTERCHANGE, CONTINUE COMMISSIONER STREET, TURN RIGHT JOHN PAGE DRIVE, TURN RIGHT PARK STREET, CONTINUE ANDERSON STREET, TURN LEFT ROSETTENVILLE ROAD, TURN RIGHT FARADAY STREET, END (C/O FARADAY ST & STEPHENSON ST).
- 7.1.1.1 CARR (Orlando West) (Origin), JOHANNESBURG METRO MALL TAXI RANK (Destination) -GPCOJ(DCTOA)1001(134IEQ1001RW00121065)START SOWETO HIGHWAY (C/O SOWETO HIGHWAY & CARR ST), TURN LEFT MAIN ROAD, CONTINUE NEW CANADA ROAD, TURN RIGHT MAIN REEF ROAD, TURN LEFT HARRIS STREET, CONTINUE GOCH STREET, TURN RIGHT BREE STREET, TURN RIGHT MOOI STREET, TURN RIGHT JEPPE STREET, TURN RIGHT WEST STREET, TURN RIGHT PIM STREET, END (C/O PIM ST & SAUER ST).
- 7.1.1.1 DIEPKLOOF TAXI RANK (Origin), FARADAY TAXI RANK (Destination) -GPCOJ(DCTOA)1041(1001YM1001OY00121400)START VINCENT STREET (C/O VINCENT ST & ODENDAAL ST), CONTINUE MODISE STREET, CONTINUE SOWETO HIGHWAY, CONTINUE SOWETO (M70) HIGHWAY, CONTINUE OPHIR-BOOYSENS, TURN LEFT OPHIR ROAD, CONTINUE KIMBERLEY-BOOYS, CONTINUE EARP STREET, CONTINUE WEBBER STREET, CONTINUE WESTEX STREET, TURN RIGHT TRUMP STREET, TURN LEFT WEST STREET, TURN RIGHT MARKET STREET, CONTINUE INTERCHANGE, CONTINUE COMMISSIONER STREET, TURN RIGHT JOHN PAGE DRIVE, TURN RIGHT PARK STREET, CONTINUE ANDERSON STREET, TURN LEFT ROSETTENVILLE ROAD, TURN RIGHT NEWTON STREET, END (C/O NEWTON ST & STEPHENSON ST)
- 7.1.1.1 JACK KLIPIN (Diepkloof (Zone1-6)) (Origin), SOUTHGATE SHOPPING CENTER TAXI RANK (Destination) -GPCOJ(DCTOA)1038(134W0P10022700121398)FROM JACK KLIPPEN TEMPORARY ALLOCATED TAXI RANK LOAD,TURN RIGHT INTO EBEN CUYLEY STREET,TURN LEFT INTO MARTHINUS STREET, TURN RIGHT INTO EBEN CUYLEY STREET,PROCEED STRAIGHT INTO BEERHALL TAXI RANK LOAD, PROCEED STRAIGHT AND TURN RIGHT INTO MARTHINUS STREET,TURN LEFT INTO BEN NAUDE, PROCEED STRAIGHT INTO RAND SHOW,TURN RIGHT INTO AERODROME ROAD,TURN LEFT INTO OLD POTCHEFSTROOM ROAD,PROCEED STRAIGHT INTO COLOMBINE,TURN LEFT INTO SOUTH GATE TAXI RANK DROP OFF AND LOAD

RETURN ROUTE: FROM TAXI RANK TURN LEFT INTO RIFLE RANGE ROAD, TURN RIGHT INTO COLOMBINE ROAD, PROCEED STRAIGHT INTO OLD POTCHEFSTROOM ROAD, TURN RIGHT INTO AERODROME, TURN LEFT INTO RANDSHOW, PROCEED STRAIGHT INTO BEN NAUDE, TURN RIGHT INTO MARTHINUS DRIVE, TURN LEFT INTO EBEN CUYLEY, PROCEED STRAIGHT AND TURN LEFT INTO MARTHINUS STREET, INTO SOUTH GATE TAXI RANK.

7.1.1.1 Jazzville (Molokomme & Eben Cuyler) (Origin), SOUTHGATE SHOPPING CENTER TAXI RANK (Destination) -GPCOJ(DCTOA)1037(10008J10022700121396)FROM JAZZ VALLEY TEMPORARY ALLOCATED TAXI RANK LOAD,TURN RIGHT INTO EBEN CUYLEY STREET,TURN RIGHT INTO SOWETO HIGHWAY, LOAD AT BENYA BENYA, PROCEED STRAIGHT INTO J.K. MOTORS LOAD,TURN RIGHT INTO MPHAHLALATSANE STREET, TURN LEFT INTO TEBOGO STREET,TURN RIGHT INTO IMMINK DRIVE,LOAD AT FOURWAYS TAXI RANK,TURN LEFT INTO MARTHINUS SMUTS, LOAD,TURN LFT INTO EBEN CUYLEY STREET, TURN LEFT INTO MARTHINUS STREET,PROCEED STRAIGHT INTO RANDSHOW ROAD,PROCEED STRAIGHT INTO NASREC ROAD,PROCEED STRAIGHT AND TURN RIGHT INTO RIFLE RANGE ROAD,TURN LEFT INTO COLOMBINE ROAD,TURN LEFT INTO SOUTH GATE TAXI RANK DROP OFF AND LOAD.

RETURN ROUTE :FROM TAXI RANK ,TURN RIGHT INTO RIFLE RANGE ROAD,PROCEED STRAIGHT AND TURN LEFT INTO RANDSHOW ROAD,PROCEED INTO BEN NAUDE,TURN RIGHT INTO MARTHINUS STREET OFF LOAD,PROCEED TO FOURWAY STOP ,PROCEED AND TURN RIGHT INTO EBEN CUYLEY, TURN RIGHT INTO JAZZ VALLEY TAXI RANK.

7.1.1.1 DIEPKLOOF/ BEER HALL - FOURWAYS-IMMINK AND MARTHINUS TAXI RANK) (Origin), Fordsburg (Bonanza & Main Reef) (Destination) - GPCOJ(DCTOA)1036(1001Z31000ES00121393)FROM DIEPKLOOF BEERHALL TAXI RANK LOAD,TURN LEFT INTO EBEN CUYLEY,TURN RIGHT INTO IMMINK STREET,TURN RIGHT INTO SOWETO HIGHWAY,OFF RAMP INTO SHAFT 17,TURN RIGHT INTO SHAHWORLD,TURN LEFT INTO NASREC ROAD,TURN RIGHT INTO MAIN REEF ROAD,TURN LEFT INTO PRODUCTION ROAD INDUSTRIA INTO MAKRO TEMPORARY

ALLOCATED TAXI RANK DROP OFF AND LOAD

RETURN ROUTE :FROM TAXI RANK, TURN RIGHT INTO CHURCH STREET, PROCEED STRAIGHT INTO 14TH AVENUE, INTO BIRD STREET, TURN RIGHT INT 12TH AVENUE, TURN LEFT HANOVER STREET DROP OFF AND LOAD, INTO MAIN REEF ROAD, TURN LEFT INTO NASREC ROAD, PROCEED STRAIGHT ANDTURN RIGHT INTO SHOWGROUND ROAD, INTO BEN NAUDE STREET, TURN RIGHT INTO MARTHINUS STREET, TURN LEFT INTO EBERN CUYLEY STREET INTO BER HALL TAXI RANK.

7.1.1.1 DIEPKLOOF TAXI RANK (Origin), JEPPE STATION TAXI RANK @ c/o John Page Drive and Main Street) (Destination) - GPCOJ(DCTOA)1033(1001YM1001Y500121392)START MARTHINUS SMUTS DRIVE AND BARAGWANATH ROAD, TURN RIGHT BEN NAUDE STREET, CONTINUE RAND SHOW ROAD, TURN RIGHT AERODROME ROAD, TURN LEFT ADCOCK INGRAM, CONTINUE M1 FREEWAY, CONTINUE M1 ON RAMP, CONTINUE M1 FREEWAY, CONTINUE M1 FREEWAY, CONTINUE M1 FREEWAY, CONTINUE M2 FREEWAY, CONTINUE M2 FREEWAY, CONTINUE M1 FREEWAY STREET OFF RAMP), TURN LEFT WEST STREET, CONTINUE WEST STREET, TURN RIGHT MARKET STREET, CONTINUE MARKET STREET, CONTINUE MARKET STREET, CONTINUE INTERCHANGE, CONTINUE COMMISSIONER STREET, TURN RIGHT JOHN PAGE DRIVE, TURN LEFT MAIN STREET, END (CNR MAIN AND JANIE STR

RETURN ROUTE: START JANIE STREET (CNR MAIN AND JANIE STR), TURN LEFT COMMISSIONER STREET, TURN LEFT JOHN PAGE DRIVE, TURN RIGHT PARK STREET, CONTINUE ANDERSON STREET, CONTINUE ANDERSON STREET, CONTINUE ANDERSON STREET, CONTINUE ANDERSON STREET, TURN LEFT ELOFF STREET, CONTINUE ELOFF STREET, TURN RIGHT M2 (WEST) ON RAMP, CONTINUE M2 FREEWAY, CONTINUE M2 FREEWAY, CONTINUE M1 FREEWAY, CONTINUE M1 FREEWAY, CONTINUE M1 FREEWAY, CONTINUE M1 FREEWAY, TURN LEFT M1 OFF RAMP, CONTINUE M1 FREEWAY, CONTINUE M1 OFF RAMP, TURN RIGHT NASREC ROAD, TURN LEFT ADCOCK INGRAM, TURN RIGHT AERODROME ROAD, TURN LEFT RAND SHOW ROAD, CONTINUE BEN NAUDE STREET, TURN LEFT MARTHINUS SMUTS DRIVE, CONTINUE MARTHINUS SMUTS DRIVE, END (CNR MARTHINUS SMUTS DR AND BARAGWANATH RD).

7.1.1.1 DIEPKLOOF TAXI RANK (Origin), JOHANNESBURG METRO MALL TAXI RANK (Destination) -GPCOJ(DCTOA)1032(1001YM1001RW00121391)START SOWETO HIGHWAY (C/O SOWETO HIGHWAY & MAHUBE ST), CONTINUE SOWETO (M70) HIGHWAY, CONTINUE SOWETO HIGHWAY OFF RAMP, CONTINUE SHAREWORLD ROAD, TURN LEFT NASREC ROAD, TURN RIGHT MAIN REEF ROAD, TURN LEFT HARRIS STREET, CONTINUE GOCH STREET, TURN RIGHT BREE STREET, TURN RIGHT MOOI STREET, TURN RIGHT JEPPE STREET, TURN RIGHT SAUER STREET, TURN LEFT PIM STREET, END (C/O PIM ST & SAUER ST).

RETURN ROUTE: START STEPHENSON STREET(C/O STEPHENSON ST & NEWTON ST), CONTINUE STOTT ROAD, CONTINUE TRUMP STREET, TURN LEFT WESTEX STREET, CONTINUE WEBBER STREET, CONTINUE EARP STREET, TURN RIGHT OPHIR-BOOYSENS, CONTINUE SOWETO(M70) HIGHWAY, CONTINUE SOWETO HIGHWAY, CONTINUE SOWETO HIGHWAY, END (CNR SOWETO HIGHWAY AND UNKNOWN STR)

7.1.1.2 DIEPKLOOF TAXI RANK (Origin), JOHANNESBURG JACK MINCER TAXI RANK (Destination) -GPCOJ(DCTOA)1031(1001YM1001YI00121388)START SOWETO HIGHWAY (CNR SOWETO HIGHWAY AND MAHAUBE STR), CONTINUE SOWETO HIGHWAY, CONTINUE SOWETO (M70) HIGHWAY, CONTINUE SOWETO (M70) HIGHWAY, TURN LEFT OPHIR-BOOYSENS, CONTINUE OPHIR ROAD, CONTINUE KIMBERLEY-BOOYS, CONTINUE EARP STREET, CONTINUE WEBBER STREET, CONTINUE WESTEX STREET, TURN RIGHT TRUMP STREET, TURN LEFT WEST STREET, CONTINUE WEST STREET, TURN RIGHT BREE STREET, TURN LEFT TWIST STREET, END (CNR TWIST AND PLEIN STREET)

RETURN ROUTE: START TWIST STREET (CNR TWIST AND PLEIN STREET), TURN RIGHT DE VILLIERS STREET, TURN RIGHT CLAIM STREET, CONTINUE MOOI STREET, TURN RIGHT JEPPE STREET, CONTINUE JEPPE STREET, TURN LEFT SIMMONDS STREET, TURN RIGHT TRUMP STREET, TURN LEFT WESTEX STREET, CONTINUE WEBBER STREET, CONTINUE EARP STREET, CONTINUE EARP STREET, TURN RIGHT OPHIR-BOOYSENS, CONTINUE SOWETO (M70) HIGHWAY, CONTINUE SOWETO HIGHWAY, CONTINUE SOWETO HIGHWAY, END SOWETO HIGHWAY (CNR SOWETO HIGHWAY AND MAHAUBE STR).

7.1.1.2 DIEPKLOOF TAXI RANK (Origin), FARADAY TAXI RANK (Destination) -

GPCOJ(DCTOA)1030(1001YM1001OY00121387)START SOWETO HIGHWAY(C/O SOWETO HIGHWAY & UNKNOWN STR), CONTINUE SOWETO (M70) HIGHWAY, CONTINUE OPHIR-BOOYSENS, TURN LEFT OPHIR ROAD, CONTINUE KIMBERLEY-BOOYS, CONTINUE EARP STREET, TURN RIGHT JOHN STREET, TURN LEFT LOVEDAY STREET, TURN RIGHT WEBBER STREET, TURN LEFT ELOFF STREET, TURN RIGHT STEPHENSON STREET, END (C/O STEPHENSON ST & FARADAY ST).

RETURN ROUTE: START STEPHENSON STREET (C/O STEPHENSON ST & NEWTON ST), CONTINUE STOTT ROAD, CONTINUE TRUMP STREET, TURN LEFT WESTEX STREET, CONTINUE WEBBER STREET, CONTINUE EARP STREET, TURN RIGHT OPHIR-BOOYSENS, CONTINUE SOWETO(M70) HIGHWAY, CONTINUE SOWETO

HIGHWAY, END (C/O SOWETO HIGHWAY & UNKNOWN ST):

7.1.1.2 DIEPKLOOF TAXI RANK (Origin), JOHANNESBURG METRO MALL TAXI RANK (Destination) -GPCOJ(DCTOA)1029(1001YM1001RW00121386)START SOWETO HIGHWAY (C/O SOWETO HIGHWAY & UNKNOWN ST), CONTINUE SOWETO (M70) HIGHWAY, CONTINUE SOWETO HIGHWAY OFF RAMP, CONTINUE SHAREWORLD ROAD, TURN LEFT NASREC ROAD, TURN RIGHT MAIN REEF ROAD, TURN LEFT HARRIS STREET, CONTINUE GOCH STREET, TURN RIGHT BREE STREET, TURN RIGHT MOOI STREET, TURN RIGHT JEPPE STREET, TURN RIGHT SAUER STREET, TURN LEFT PIM STREET, END (C/O PIM ST & SAUER ST).

RETURN ROUTE: START PIM STREET (C/O PIM ST & SAUER ST), TURN RIGHT SIMMONDS STREET, TURN LEFT BREE STREET, TURN RIGHT MOOI STREET, TURN RIGHT JEPPE STREET, TURN LEFT GOCH STREET, CONTINUE HARRIS STREET, TURN RIGHT MAIN REEF ROAD, CONTINUE MAIN REEF ROAD, CONTINUE MAIN REEF ROAD, TURN LEFT NASREC ROAD, CONTINUE NASREC ROAD, TURN RIGHT BOOYSENS RESERVE ROAD, TURN LEFT FNB 3, TURN RIGHT SOWETO HIGHWAY ON RAMP, CONTINUE SOWETO(M70) HIGHWAY, CONTINUE SOWETO HIGHWAY, END (C/O SOWETO HIGHWAY & UNKNOWN ST).

7.1.1.2 DIEPKLOOF TAXI RANK (Origin), JOHANNESBURG JACK MINCER TAXI RANK (Destination) -GPCOJ(DCTOA)1028(1001YM1001YI00121385)START MOSHOESHOE STREET (C/O MOSHOESHOE ST & EBEN CUYLER DR), TURN RIGHT SOWETO HIGHWAY, CONTINUE SOWETO (M70) HIGHWAY, CONTINUE OPHIR-BOOYSENS, TURN LEFT OPHIR ROAD, CONTINUE KIMBERLEY-BOOYS, CONTINUE EARP STREET, CONTINUE WEBBER STREET, CONTINUE WESTEX STREET, TURN RIGHT TRUMP STREET, TURN LEFT WEST STREET, TURN RIGHT BREE STREET, TURN LEFT TWIST STREET, TURN LEFT PLEIN STREET, END (C/O PLEIN ST & RISSIK ST).

RETURN ROUTE: START HARRISON STREET (CNR HARRISON AND PLEIN STR), TURN LEFT BREE STREET, TURN RIGHT MOOI STREET, TURN RIGHT JEPPE STREET, TURN LEFT SIMMONDS STREET, TURN RIGHT TRUMP STREET, CONTINUE TRUMP STREET, TURN LEFT WESTEX STREET, CONTINUE WEBBER STREET, CONTINUE EARP STREET, CONTINUE EARP STREET, TURN RIGHT OPHIR-BOOYSENS, CONTINUE SOWETO(M70) HIGHWAY, CONTINUE SOWETO HIGHWAY, CONTINUE SOWETO HIGHWAY, CONTINUE SOWETO HIGHWAY, END (C/O SOWETO HIGHWAY & MOSHOESHOE ST)

7.1.1.2 DIEPKLOOF TAXI RANK (Origin), JEPPE STATION TAXI RANK @ c/o John Page Drive and Main Street) (Destination) - GPCOJ(DCTOA)1027(1001YM1001Y500121382)START MOSHOESHOE STREET (C/O MOSHOESHOE ST & EBEN CUYLER DR), TURN RIGHT SOWETO HIGHWAY, CONTINUE SOWETO (M70) HIGHWAY, CONTINUE OPHIR-BOOYSENS, TURN LEFT OPHIR ROAD, CONTINUE KIMBERLEY-BOOYS, CONTINUE EARP STREET, CONTINUE WEBBER STREET, CONTINUE WESTEX STREET, TURN RIGHT TRUMP STREET, TURN LEFT WEST STREET, TURN RIGHT MARKET STREET, CONTINUE INTERCHANGE, CONTINUE COMMISSIONER STREET, TURN RIGHT JOHN PAGE DRIVE, TURN LEFT MAIN STREET, END (C/O MAIN.

RETURN ROUTE: START JANIE STREET (CNR JANIE AND MAIN STR), TURN LEFT COMMISSIONER STREET, TURN LEFT JOHN PAGE DRIVE, CONTINUE JOHN PAGE DRIVE, TURN RIGHT PARK STREET, CONTINUE ANDERSON STREET, TURN LEFT WEST STREET, CONTINUE USSHER STREET, TURN RIGHT TRUMP STREET, TURN LEFT WESTEX STREET, CONTINUE WEBBER STREET, CONTINUE EARP STREET, TURN RIGHT OPHIR-BOOYSENS, CONTINUE SOWETO(M70) HIGHWAY, CONTINUE SOWETO HIGHWAY, TURN LEFT MOSHOESHOE STREET, END (C/O MOSHOESHOE ST & EBEN CUYLER DR)

7.1.1.2 DIEPKLOOF TAXI RANK (Origin), FARADAY TAXI RANK (Destination) -GPCOJ(DCTOA)1026.A1(1001YM1001OY00121380)START EBEN CUYLER DRIVE AND MARTHINUS SMUTS DRIVE, TURN RIGHT IMMINK DRIVE, TURN RIGHT SOWETO HIGHWAY, CONTINUE SOWETO (M70) HIGHWAY, CONTINUE OPHIR-BOOYSENS, TURN LEFT OPHIR ROAD, CONTINUE KIMBERLEY-BOOYS, CONTINUE EARP STREET, CONTINUE WEBBER STREET, TURN LEFT ELOFF STREET, TURN RIGHT STEPHENSON STREET, END (C/O STEPHENSON ST & FARADAY ST).

RETURN ROUTE: START STEPHENSON STREET(C/O STEPHENSON ST & NEWTON ST), CONTINUE STOTT ROAD, CONTINUE TRUMP STREET, TURN LEFT WESTEX STREET, CONTINUE WEBBER STREET, CONTINUE EARP STREET, TURN RIGHT OPHIR-BOOYSENS, CONTINUE SOWETO(M70) HIGHWAY, CONTINUE SOWETO HIGHWAY, CONTINUE SOWETO HIGHWAY, END (CNR SOWETO HIGHWAY AND UNKNOWN STR)

7.1.1.2 DIEPKLOOF TAXI RANK (Origin), FARADAY TAXI RANK (Destination) -GPCOJ(DCTOA)1026(1001YM1001OY00121379)START EBEN CUYLER DRIVE AND MARTHINUS SMUTS DRIVE, TURN RIGHT IMMINK DRIVE, TURN RIGHT SOWETO HIGHWAY, CONTINUE SOWETO (M70) HIGHWAY, CONTINUE OPHIR-BOOYSENS, TURN LEFT OPHIR ROAD, CONTINUE KIMBERLEY-BOOYS, CONTINUE EARP STREET, TURN RIGHT JOHN STREET, TURN LEFT LOVEDAY STREET, TURN RIGHT WEBBER STREET, TURN LEFT ELOFF STREET, TURN RIGHT STEPHENSON STREET, END (C/O STEPHENSON ST & FARADAY ST)

- 7.1.1.2 DIEPKLOOF TAXI RANK (Origin), JOHANNESBURG JACK MINCER TAXI RANK (Destination) -GPCOJ(DCTOA)1025(1001YM1001YI00121378)1025 START MARTHINUS SMUTS DRIVE AND EBEN CUYLER DRIVE, TURN RIGHT IMMINK DRIVE, TURN RIGHT SOWETO HIGHWAY, CONTINUE SOWETO (M70) HIGHWAY, CONTINUE OPHIR-BOOYSENS, TURN LEFT OPHIR ROAD, CONTINUE KIMBERLEY-BOOYS, CONTINUE EARP STREET, CONTINUE WEBBER STREET, CONTINUE WESTEX STREET, TURN RIGHT TRUMP STREET, TURN LEFT WEST STREET, TURN RIGHT BREE STREET, TURN LEFT TWIST STREET, TURN LEFT PLEIN STREET, END (C/O PLEIN ST & HARRISON ST).
- 7.1.1.2 DIEPKLOOF TAXI RANK (Origin), JEPPE STATION TAXI RANK @ c/o John Page Drive and Main Street) (Destination) - GPCOJ(DCTOA)1024(1001YM1001Y500121375)START MARTHINUS SMUTS DRIVE AND EBEN CUYLER DRIVE, TURN LEFT BEN NAUDE STREET, CONTINUE RAND SHOW ROAD, TURN RIGHT AERODROME ROAD, TURN LEFT ADCOCK INGRAM, CONTINUE M1 FREEWAY, CONTINUE M1 ON RAMP, CONTINUE M1 FREEWAY, TURN LEFT M2 (WEST) OFF RAMP, TURN LEFT M2 FREEWAY, SHARP RIGHT MAIN REEF ROAD, CONTINUE MARKET TURN OFF, CONTINUE MARKET STREET, CONTINUE INTERCHANGE, CONTINUE COMMISSIONER STREET, TURN RIGHT JOHN PAGE DRIVE, TURN LEFT MAIN STREET, END (C/O MAIN ST & JANIE ST)
- 7.1.1.2 DIEPKLOOF TAXI RANK (Origin), JOHANNESBURG METRO MALL TAXI RANK (Destination) -GPCOJ(DCTOA)1023(1001YM1001RW00121372)START KREPE STREET, TURN LEFT IMMINK DRIVE, TURN RIGHT SOWETO HIGHWAY, CONTINUE SOWETO (M70) HIGHWAY, CONTINUE SOWETO HIGHWAY OFF RAMP, CONTINUE SHAREWORLD ROAD, TURN LEFT NASREC ROAD, TURN RIGHT MAIN REEF ROAD, TURN LEFT HARRIS STREET, CONTINUE GOCH STREET, TURN RIGHT BREE STREET, TURN RIGHT MOOI STREET, TURN RIGHT JEPPE STREET, TURN RIGHT WEST STREET, TURN RIGHT PIM STREET, END (C/O PIM ST & SAUER ST)
- 7.1.1.3 DIEPKLOOF TAXI RANK (Origin), FARADAY TAXI RANK (Destination) -GPCOJ(DCTOA)1022(1001YM1001OY00121368)START RAMPAPULANE STREET (C/O RAMPAPULANE ST & SEGOTSANE ST), TURN RIGHT MASUPHA STREET, TURN LEFT IMMINK DRIVE, TURN RIGHT SOWETO HIGHWAY, CONTINUE SOWETO (M70) HIGHWAY, CONTINUE OPHIR-BOOYSENS, TURN LEFT OPHIR ROAD, CONTINUE KIMBERLEY-BOOYS, CONTINUE EARP STREET, TURN RIGHT JOHN STREET, TURN LEFT LOVEDAY STREET, TURN RIGHT WEBBER STREET, TURN LEFT ELOFF STREET, TURN RIGHT STEPHENSON STREET, END (C/O STEPHENSON ST & FARADAY ST).
- 7.1.1.3 DIEPKLOOF TAXI RANK (Origin), JOHANNESBURG METRO MALL TAXI RANK (Destination) -GPCOJ(DCTOA)1021(1001YM1001RW00121366)START RAMPAPULANE STREET (C/O RAMPAPULANE ST & SEGOTSANE ST), TURN RIGHT MASUPHA STREET, TURN LEFT IMMINK DRIVE, TURN RIGHT SOWETO HIGHWAY, CONTINUE SOWETO (M70) HIGHWAY, CONTINUE SOWETO HIGHWAY OFF RAMP, CONTINUE SHAREWORLD ROAD, TURN LEFT NASREC ROAD, TURN RIGHT MAIN REEF ROAD, TURN LEFT HARRIS STREET, CONTINUE GOCH STREET, TURN RIGHT BREE STREET, TURN RIGHT MOOI STREET, TURN RIGHT JEPPE STREET, TURN RIGHT WEST STREET, TURN RIGHT PIM STREET, END (C/O PIM ST & SAUER ST).

RETURN ROUTE: START PIM STREET (C/O PIM ST & SAUER ST), TURN LEFT WEST STREET, CONTINUE USSHER STREET, TURN RIGHT TRUMP STREET, TURN LEFT WESTEX STREET, CONTINUE WEBBER STREET, CONTINUE EARP STREET, TURN RIGHT OPHIR-BOOYSENS, CONTINUE SOWETO(M70) HIGHWAY, TURN LEFT SOWETO HIGHWAY OFF RAMP, TURN LEFT FNB 3, TURN RIGHT BOOYSENS RESERVE ROAD, TURN RIGHT NASREC ROAD, TURN RIGHT RAND SHOW ROAD, CONTINUE BEN NAUDE STREET, TURN LEFT IMMINK DRIVE, CONTINUE DIEPENAAR STREET, TURN RIGHT SONO STREET, CONTINUE SEGOTSANE STREET, END (C/O SEGOTSANE ST & RAMPAPULANE ST)

7.1.1.3 DIEPKLOOF TAXI RANK (Origin), JOHANNESBURG JACK MINCER TAXI RANK (Destination) -GPCOJ(DCTOA)1015(1001YM1001YI00121085)FROM DIEPKLOOF ZONE 2 CORNER MARTINUS STREET AND BEN NAUDE TEMPORARY ALLOCATED TAXI RANK LOAD, TURN LEFT INTO IMMINK DRIVE, TURN RIGHT INTO SOWETO HIGHWAY, PROCEED STRAIGHT INTO OPHIR BOOYSENS ROAD, TURN LEFT INTO OPHIOR ROAD, PROCEED STRAIGHT INTO EARP STREET, PROCEED STRAIGHT INTO WESTEX, TURN LEFT INTO NTEMI PILLISO STREET, TURN RIGHT INTO BREE STREET, TURN LEFT INTO SAUER STREET, TURN LEFT INTO PIM STREET, TURN LEFT INTO METRO MALL TAXI RANK DROP OFF AND LOAD.

RETURN ROUTE: FROM METRO MALL TAXI RANK, TURN LEFT INTO PIM STREET, TURN LEFT INTO NTEMI PILLISO STREET, TURN RIGHT INTO COMMISSIONER STREET, PROCEED STRAIGHT INTO MAIN REEF ROAD, TURN RIGHT INTO TREU STREET, TURN RIGHT INTO PAT MBATHA DRIVE, TURN RIGHT INTO SOWETO HIGHWAY, TURN LEFT INTO BLOEMFONTEIN OFF RAMP, TURN LEFT INTO RANDSHOW, TURN RIGHT INTO BEN NAUDE DRIVE, TURN LEFT INTO MARTHINUS STREET, TURN RIGHT INTO BARAGWANATH ROAD, TURN LEFT INTO SONO ROAD, TURN RIGHT INTO RAMAPULANA STREET, TURN LEFT INTO TAXI RANK.

7.1.1.3 DIEPKLOOF TAXI RANK (Origin), JOHANNESBURG JACK MINCER TAXI RANK (Destination) -

GPCOJ(DCTOA)1014(1001YM1001YI00121084)FROM DIEPKLOOF ZONE 2 CORNER MARTINUS STREET AND BEN NAUDE TEMPORARY ALLOCATED TAXI RANK LOAD, TURN LEFT INTO IMMINK DRIVE, TURN RIGHT INTO SOWETO HIGHWAY, PROCEED STRAIGHT INTO OPHIR BOOYSENS ROAD, TURN LEFT INTO OPHIR ROAD, PROCEED STRAIGHT INTO EARP STREET, PROCEED STRAIGHT INTO WESTEX, TURN LEFT INTO NTEMI PILLISO STREET, TURN RIGHT INTO BREE STREET, TURN LEFT INTO SAUER STREET, TURN LEFT INTO PIM STREET, TURN RIGHT INTO BREE STREET, PROCEED STRAIGHT AND TURN LEFT INTO TWIST STREET, TURN LEFT INTO PLEIN STREET, TURN RIGHT INTO JACK MINCER TAXI RANK DROP OFF AND LOAD.

RETURN ROUTE :FROM JACK MINCER TAXI RANK,TURN LEFT INTO PLEIN STREET, TURN RIGHT INTO CLAIM STREET, PROCEED STRAIGHT INTO MOOI STREET, TURN RIGHT INTO JEPPE STREET, PROCEED STRAIGHT AND TURN LEFT INTO SIMMONDS STREET, TURN RIGHT INTO ANDERSON STREET, TURN LEFT INTO PAT MBATHA DRIVE, TURN RIGHT INTO SOWETO HIGHWAY, TURN LEFT INTO BLOEMFONTEIN OFF RAMP, TURN LEFT INTO RANDSHOW, TURN RIGHT INTO BEN NAUDE DRIVE, TURN LEFT INTO MARTHINUS STREET, TURN RIGHT INTO BARAGWANATH ROAD,TURN LEFT INTO SONO ROAD,TURN RIGHT INTO RAMAPULANA STREET,TURN LEFT INTO TAXI RANK.

ALTERNATIVE RETURN ROUTE: FROM TAXI RANK TURN LEFT INTO PLEIN STREET, TURN RIGHT INTO CLAIM STREET, PROCEED STRAIGHT INTO MOOI STREET, TURN RIGHT INTO M1 SOUTH, OFFRAMP INTO SOWETO HIGHWAY, TURN LEFT INTO BLOEMFONTEIN OFF RAMP, TURN LEFT INTO RANDSHOW, TURN RIGHT INTO BEN NAUDE DRIVE, TURN LEFT INTO MARTHINUS STREET, TURN RIGHT INTO BARAGWANATH ROAD, TURN LEFT INTO SONO ROAD, TURN RIGHT INTO RAMAPULANA STREET, TURN LEFT INTO TAXI RANK.

7.1.1.3 DIEPKLOOF TAXI RANK (Origin), JEPPE STATION TAXI RANK @ c/o John Page Drive and Main Street) (Destination) - GPCOJ(DCTOA)1020(1001YM1001Y500121364)START RAMPAPULANE STREET (C/O RAMPAPULANE ST & SEGOTSANE ST), TURN RIGHT MASUPHA STREET, TURN LEFT IMMINK DRIVE, TURN RIGHT SOWETO HIGHWAY, CONTINUE SOWETO (M70) HIGHWAY, CONTINUE OPHIR-BOOYSENS, TURN LEFT OPHIR ROAD, CONTINUE KIMBERLEY-BOOYS, CONTINUE EARP STREET, CONTINUE WEBBER STREET, CONTINUE WESTEX STREET, TURN RIGHT TRUMP STREET, TURN LEFT WEST STREET, TURN RIGHT MARKET STREET, CONTINUE INTERCHANGE, CONTINUE COMMISSIONER STREET, TURN RIGHT JOHN PAGE DRIVE, TURN LEFT MAIN STREET, END (C/O MAIN ST & JANIE ST).

RETURN ROUTE: START MAIN STREET (CNR MAIN AND JANIE STR), TURN LEFT COMMISIONER STR, TURN LEFT JOHN PAGE DRIVE, TURN RIGHT PARK STREET, CONTINUE PARK STREET, CONTINUE ANDERSON STREET, TURN LEFT WEST STREET, CONTINUE USSHER STREET, TURN RIGHT TRUMP STREET, TURN LEFT WESTEX STREET, CONTINUE WEBBER STREET, CONTINUE EARP STREET, CONTINUE EARP STREET, TURN RIGHT OPHIR-BOOYSENS, CONTINUE SOWETO(M70) HIGHWAY, CONTINUE SOWETO HIGHWAY, TURN LEFT IMMINK DRIVE, CONTINUE IMMINK DRIVE, TURN RIGHT MASUPHA STREET, TURN LEFT RAMPAPULANE STREET, END (CNR SEGOTSANE AND RAMPAPULANE STR)

- 7.1.1.3 DIEPKLOOF TAXI RANK (Origin), FARADAY TAXI RANK (Destination) -GPCOJ(DCTOA)1019(1001YM1001OY00121137)START BEN NAUDE STREET (C/O BEN NAUDE ST & MARTHINUS SMUTS ST), TURN RIGHT IMMINK DRIVE, TURN RIGHT SOWETO HIGHWAY, CONTINUE SOWETO (M70) HIGHWAY, CONTINUE OPHIR-BOOYSENS, TURN LEFT OPHIR ROAD, CONTINUE KIMBERLEY-BOOYS, CONTINUE EARP STREET, CONTINUE WEBBER STREET, TURN LEFT ELOFF STREET, TURN RIGHT STEPHENSON STREET, END (C/O STEPHENSON ST & FARADAY ST).
- 7.1.1.3 DIEPKLOOF TAXI RANK (Origin), JOHANNESBURG METRO MALL TAXI RANK (Destination) -GPCOJ(DCTOA)1018(1001YM1001RW00121088)START BEN NAUDE STREET (C/O BEN NAUDE ST & IMMINK DR), CONTINUE RAND SHOW ROAD, TURN LEFT NASREC ROAD, TURN RIGHT MAIN REEF ROAD, TURN LEFT HARRIS STREET, CONTINUE GOCH STREET, TURN RIGHT BREE STREET, TURN RIGHT MOOI STREET, TURN RIGHT JEPPE STREET, TURN RIGHT SAUER STREET, TURN LEFT PIM STREET, END (CNR PIM AND SAUER STR).

RETURN ROUTE: START PIM STREET(C/O PIM ST & SAUER ST), TURN LEFT WEST STREET, CONTINUE USSHER STREET, TURN RIGHT TRUMP STREET, TURN LEFT WESTEX STREET, CONTINUE WEBBER STREET, CONTINUE EARP STREET, TURN RIGHT OPHIR-BOOYSENS, CONTINUE SOWETO(M70) HIGHWAY, TURN LEFT SOWETO HIGHWAY OFF RAMP, TURN LEFT FNB 3, TURN RIGHT BOOYSENS RESERVE ROAD, TURN RIGHT NASREC ROAD, TURN RIGHT RAND SHOW ROAD, CONTINUE BEN NAUDE STREET, END (C/O BEN NAUDE ST & IMMINK DR).

7.1.1.3 DIEPKLOOF TAXI RANK (Origin), JOHANNESBURG JACK MINCER TAXI RANK (Destination) -GPCOJ(DCTOA)1017(1001YM1001YI00121087)START BEN NAUDE STREET (CNR BEN NAUDE STR AND IMMINK STR), CONTINUE RAND SHOW ROAD, TURN RIGHT AERODROME ROAD, TURN LEFT ADCOCK INGRAM, CONTINUE M1 FREEWAY, CONTINUE M1 ON RAMP, CONTINUE M1 FREEWAY, CONTINUE M1 FREEWAY, CONTINUE M1 FREEWAY, CONTINUE M1 FREEWAY, CONTINUE M2 FREEWAY, CONTINUE M1 FREEWAY (WEST STR OFF RAMP), TURN LEFT WEST STREET, CONTINUE WEST STREET, CONTINUE WEST STREET, TURN

RIGHT BREE STREET, CONTINUE BREE STREET, CONTINUE BREE STREET, TURN LEFT TWIST STREET, TURN LEFT PLEIN STREET, CONTINUE PLEIN STREET, END (C/O PLEIN ST & HARRISON ST).

RETURN ROUTE: START PLEIN STREET (CNR RISSIK AND PLEIN STR), TURN LEFT LOVEDAY STREET, TURN LEFT BREE STREET, TURN RIGHT MOOI STREET, TURN RIGHT M2 (W) ON RAMP, CONTINUE M2 FREEWAY, CONTINUE M2 FREEWAY, CONTINUE M2 FREEWAY, CONTINUE M1 FREEWAY, CONTINUE M1 FREEWAY, CONTINUE M1 OFF RAMP, TURN RIGHT NASREC ROAD, TURN LEFT RAND SHOW ROAD, CONTINUE BEN NAUDE STREET, END (C\O BEN NAUDE ST & IMMINK DR).

7.1.1.3 DIEPKLOOF TAXI RANK (Origin), FARADAY TAXI RANK (Destination) -

GPCOJ(DCTOA)1016(1001YM1001OY00121086)FROM DIEPKLOOF ZONE 2 CORNER MARTHINUS STREET AND BEN NAUDE TEMPORARY ALLOCATED TAXI RANK LOAD, TURN LEFT INTO IMMINK STREET, TURN RIGHT INTO SOWETO FREEWAY, OFF RAMP AND TURN LEFT INTO BOOYSENS RESERVE ROAD, TURN LEFT INTO MAIN STREET, TURN RIGHT INTO OPHIR BOOYSENS ROAD, TURN LEFT INTO OPHIR ROAD,PROCEED STRAIGHT INTO EARP STREET,PROCEED STRAIGHT AND JOIN WERBER STREET, TURN RIGHT INTO JOHN STREET, PROCEED STRAIGHT INTO LOVEDAY STREET SOUTH,TURN RIGHT INTO WERBER STREET, TURN LEFT INTO ELOFF EXTENSION,TURN RIGHT INTO STEPHEN STREET, INTO STOTT STREET,TURN LEFT INTO FARADAY TAXI RANK DROP OFF AND LOAD.

RETURN ROUTE: FROM FARADAY TAXI RANK, TURN RIGHT INTO STOTT STREET, PROCEED STRAIGHT INTO VILLAGE STREET, PROCEED STRAIGHT INTO TRUMP STREET, TURN LEFT INTO WESTEX, PROCEED STRAIGHT INTO TRUMP STREET, TURN LEFT INTO WESTEX, PROCEED STRAIGHT INTO CARP ROAD, PROCEED STRAIGHT AND JOIN OPHIR ROAD, TURN RIGHT INTO OPHIR BOOYSENS ROAD, INTO SOWETO HIGWAY, TURN LEFT INTO IMMINK ROAD, PROCEED STRAIGHT AND TURN LEFT INTO MARTHINUS SMUTS DRIVE, TURN RIGHT INTO EBEN CUYLER STREET, TURN LEFT INTO IMMINK DRIVE, TURN RIGHT INTO SONO ROAD, TURN RIGHT INTO RAMAPULANA STREET, TURN LEFT INTO BEN NAUDE DRIVE INTO TAXI RANK.

1) AOGPGP0114758 2) AV MTHIMKHULU 5903035627082 4 3) 1918 PHINDANI STREET SILUMA VIEW, DIKOLE EXT 1, KATLEHONG, 1431 KATLEHONG PEOPLES TAXI ASSOCIATION
 5) 3 x 13 (Seating)
 Gazette Number: CHANGE03 (14 Apr 2014)

4) LGPGP0117736 Change of Particulars

6)

- 7.1.) Proposed List of Routes
- 7.1.1.) Minibus taxi-type service
- 7.1.1.1. GERMISTON STATION MAIN TAXI RANK (Origin), Spruitview (Germiston) (Destination) -GPEMM(KAPTA)1305(1001N31205C300137292)FROM GERMISTON PARK RANK LOAD AND PROCEED TO JACK STREET, KAHAN ROAD INTO M2, TURN LEFT INTO N3 SOUTH, TURN LEFT INTO LEONDALE ROAD TO PHUMULA DROP AND LOAD AT A TEMPORALY ALLOCATED RANK AND COME BACK WITH SAME ROAD TO SPRUITVIEW JOIN BRIECKFIELD ROAD, TURN RIGHT INTO O.P.J.SILUMA STREET, RIGHT INTO O.A.D. MAGAGULA CRESENT, U-TURNAND PROCEED WITH MAGAGULA, TURN LEFT INTO MOAGI STREET INTO SPRUITVIEW RETURN TO SPRUITVIEW SHOPPING CENTRE TAXI RANK DROP AND LOAD AND RETURN BACK SAME ROUTE TO GEMISTON PARK TAXI RANK.
- 7.1.1.2. KATLEHONG KAPTA TAXI RANK (Origin), NGUZA (Vosloorus) (Stopping Point 1), NGUZA (Vosloorus) (Destination) -GPEMM(KAPTA)1328A2(10010F1351CF00137297)FROM ENOCH SONTONGA TAXI RANK LOAD, TURN LEFT INTO SONTONGA ROAD, TURN LEFT INTO M7, TURN LEFT INTO KAUNDA ROAD, PROCEED STRAIGHT INTO MERCURY STREET, TURN RIGHT INTO MAHOADISA STREET DROP OFF AND LOAD, PROCEED TO NGANU ROAD DROP OFF AND LOAD, TURN LEFT INTO MAGODISA STREET, PROCEED TO NGUZA STREET TEMP0RARY ALLOCATED TAXI RANK DROP OFF AND LOAD AND RETURN BACK SAME ROUTE TO KATHLEHONG HOSPITAL T AXI RANK.
- 7.1.1.3. KGOTSO TEMPORARY ALLOCATED TAXI RANK (KATLEHONG) (Origin), GERMISTON STATION MAIN TAXI RANK (Destination) GPEMM(KAPTA)1301A2(1352C11001N300137447)FROM KWESINI TEMPORARY ALLOCATED TAXI RANK LOAD,PROCEED STRAIGHT INTO MASAKHANE STREET DROP OFF AND LOAD,PROCEED STRAIGHT INTO BLACK REEF ROAD,PROCEED STRAIGHT INTO WITS RIFLES DRIVE DROP OFF AND LOAD,PROCEED STRAGHT INTO RUSSEL ROAD DROP OFF AND LOAD,PROCEED STRAIGHT INTO JOUBERT STREET DROP OFF AND LOAD,TURN LEFT INTO MEYER STREET DROP OFF AND LOAD,TURN RIGHT INTO PARK STREET DROP OFF AND LOAD,TURN RIGHT INTO RAILWAY STREET DROP OFF AND LOAD,TURN LEFT INTO PLANTATION ROAD DROP OFF INTO GERMISTON STATION TAXI RANK DROP OFF AND LOAD.

RETURN ROUTE: FROM THE TAXI RANK TURN RIGHT INTO PLANTATION ROAD, TURN RIGHT INTO RAND

ROAD,TURN LEFT INTO PARK ROAD,TURN LEFT INTO VICTORIA STREET,TURN RIGHT INTO GEORGE STREET,TURN LEFT INTO JOUBERT STREET AND RETURN BACK SAME ROUTE TO NATALSPRUIT HOSPITAL TAXI RANK.

ALTERNATIVE RETURN ROUTE: FROM THE TAXI RANK TURN RIGHT INTO PLANTATION ROAD, TURN LEFT INTO RAILWAY STREET, TURN RIGHT INTO OOSTHUIZEN STREET OR LINTON JONES STREET, PROCEED STRAIGHT AND JOIN POWER STREET, TURN LEFT INTO JOUBERT STREET AND RETURN BACK SAME ROUTE TO NATALSPRUIT HOSPITAL TAXI RANK.

- 7.1.1.4. Katlehong & Tokoza (Germiston) (Origin), KATLEHONG KAPTA TAXI RANK (Destination) -GPEMM(KAPTA)1333(1205B01001OF00137453)FROM MAGAGULA HEIGHTS TAXI RANK INTO S. RINGANE STREET, TURN LEFT INTO M7(K146), TURN RIGHT INTO PALMRIDGE AVENUE THROUGH KWANELE TOWNSHIP, TURN LEFT INTO VENUS STREET, TURN RIGHT INTO KGOTSO STREET DROP/LOAD, TURN LEFT INTO NATALSPRUIT TAXI RANK DROP OFF AND LOAD AND RETURN BACK SAME ROUTE.
- 7.1.1.5. GERMISTON STATION MAIN TAXI RANK (Origin), Palmridge (Germiston) (Destination) -GPEMM(KAPTA)1318(1001N31205AW00137326)FROM GERMISTON STATION TAXI RANK, INTO PLANTATION STREET TURN RIGHT INTO RAND ROAD TURN LEFT INTO PARK ROAD JOIN JACK STREET, PROCEED STRAIGHT INTO KAHAN ROAD INTO M2 FREEWAY, TURN LEFT INTO N3 SOUTH JOIN N12 WEST, TURN LEFT INTO R26 TO VEREENIGING.TURN LEFT INTO M7 ROAD.PROVINCIAL ROAD, TURN RIGHT INTO OLD RIETFONTEIN ROAD TURN RIGHT INTO PALMRIDGE ROAD TURN LEFT INTO CELTIS ROAD,TURN RIGHT INTO MQANDANE STREET AND TURN LEFT INTO A TEMPORALY ALLOCATED TAXI RANK AT EMAGANDAGANDENI.RETURN SAME ROUTE WITH PICK UP AND DROP OFFS BACK TO GERMISTON STATION TAXI RANK.
- 7.1.1.6. GERMISTON STATION MAIN TAXI RANK (Origin), Rondebult (Germiston) (Destination) -GPEMM(KAPTA)1310A1(1001N31205CT00137320)FROM GERMISTON STATION TAXI RANK LOAD, TURN LEFT INTO RAILWAY STREET, TURN RIGHT INTO LINTON JONES STREET, TURN LEFT INTO VICTORIA ROAD PROCEED STRAIGHT INTO ELSBURG ROAD DROP OFF AND LOAD, TURN LEFT INTO VOORTREKKER ROAD DROP OFF AND LOAD, TURN LEFT INTO DRUG STREET DROP OFF AND LOAD, TURN RIGHT INTO HEIDELBURG ROAD DROP OFF AND LOAD, TURN RIGHT INTO VAN DYK ROAD DROP OFF AND LOAD, TURN LEFT INTO LEONDALE ROAD DROP OFF AND LOAD, OR TURN LEFT INTO HEIDELBURG ROAD DROP OFF AND LOAD PROCEED STRAIGHT INTO RONDEBULT, TURN LET INTO GRAPEFRUIT STREET, PROCEED STRAIGHT INTO PHELINDABA STREET, TURN RIGHT INTO HIBISCUS STREET INTO RONDEBULT TEMPORARY ALLOCATED TAXI RANK DROP OFF AND LOAD, AND RETURN BACK SAME ROUTE TO GERMISTON STATION TAXI RANK.
- 7.1.1.7. GERMISTON STATION MAIN TAXI RANK (Origin), Rondebult (Germiston) (Destination) -GPEMM(KAPTA)1310(1001N31205CT00137316)FROM GERMISTON STATION TAXI RANK LOAD, TURN LEFT INTO RAILWAY STREET, TURN RIGHT IMNO LINTON JONES STREET, TURN LEFT INTO VICTORIA ROAD ,PROCEED STRAIGHT INTO ELSBURG ROAD DROP OFF AND LOAD, TURN LEFT INTO VOORTREKKER ROAD DROP OFF AND LOAD, TURN LEFT INTO DRUG STREET DROP OFF AND LOAD, TURN RIGHT INTO HEIDELBURG ROAD DROP OFF AND LOAD,PROCEED STRAIGHT INTO VEGIELAND DROP OFF AND LOAD, TURN RIGHT INTO SOUTH BOUNDARY, TURN LEFT INTO KAOKAO STREET,PROCEED STRAIGHT AND CROSS A LEVEL CROSSING INTO RONDEBULT TEMPORARY ALLOCATED TAXI RANK DROP OFF AND LOAD AND RETURN BACK SAME ROUTE TO GERMISTON STATION TAXI RANK.
- 7.1.1.8. GERMISTON STATION MAIN TAXI RANK (Origin), THITENG TAXI RANK (Destination) -GPEMM(KAPTA)1323(1001N31001SD00137312)FROM GERMISTON STATION TAXI RANK INTO PLANTATION STREET,TURN RIGHT INTO RAND ROAD, TURN LEFT INTO PARK ROAD JOIN JACK STREET,TURN RIGHT INTO MEYER STREET PROCEED STRAIGHT JOIN JOHAN RISSIK ROAD, TURN LEFT INTO SHAMROCK ROAD, TURN LEFT INTO CHURCHILL STREET JOIN MAIN STREET, TURN RIGHT INTO MAIN STREET JOIN GERMISTON/ EDENVALE STREET, TURN RIGHT INTO HERMAN STREET, TURN LEFT INTO SHALTON STREET, TURN RIGHT INTO SANDVALE JOIN BRABAZON ROAD, TURN LEFT TO ISANDO ROAD INTO ZUURFONTEIN ROAD PROCEED STRAIHGT TO TEMBISA SANGWENI TAXI AND RETURN.
- 7.1.1.9. Katlehong & Tokoza (Germiston) (Origin), ALBERTON DU PLESSIS TAXI RANK (Destination) -GPEMM(KAPTA)1306(1205B010010Q00137288)FROM CORNER VERNUS AND MERCURY STREET TEMPORARY ALLOCATED TAXI RANK(KATLEHONG SOUTH) LOAD,TURN LEFT INTO MERCURY STREET,PROCEED STRAIGHT INTO BRICKFIELD STREET DROP OFF AND LOAD,PROCEED STRAIGHT INTO LEONDALE ROAD,TURN LEFT INTO N3 NORTH,OFF RAMP INTO GRAY AVENUE,TURN LEFT INTO KRITZINGER ROAD,TURN LEFT INTO PIETER UYS STREET,TURN RIGHT INTO DU PLESSIS STREET,INTO ALBERTON DU PLESSIS TAXI RANK DROP OFF AND LOAD AND RETURN BACK SAME ROUTE TO CORNER VERNUS AND MERCURY STREET TEMPORARY ALLOCATED TAXI RANK(KATLEHONG SOUTH)
- 7.1.1.1 KATLEHONG KAPTA TAXI RANK (Origin), R543 (Piet Retief) (Destination) -GPEMM(KAPTA)1324(1001OF1001N300137283)FROM NATALSPRUIT TAXI RANK INTO KGOTSO STREET JOIN

BLACK REEF ROAD, TURN RIGHT INTO DEKEMA ROAD, TURN LEFT INTO OSBORN ROAD, TURN RIGHT INTO SOUTH RAND FREEWAY N17 EAST PROCEED STRAIGHT TO LEANDRA, KINROSS, TRICHARD, BETHAL, ERMELO, TURN RIGHT INTO N2, SHEEPMOOR, PUANBULT, DRIEFONTEIN, ISWEPE DROP AND LOAD, TO PIET RETIEF DROP AND LOAD, TURN LEFT INTO R543 TO MAHAMBA BOARDER INTO A TEMPORALY ALLOCATED RANK AND RETURN THE SAME ROUE COME BACK SAME ROUTE.

- 7.1.1.1 JOUBERT (Germiston) (Origin), Eastrand Station (Commissioner Street) (Destination) -GPEMM(Kapta)1308(134ZOK1000BU00137305)FROM GERMISTON JOUBERT STREET TEMPORARY ALLOCATED TAXI RANK LOAD, TURN RIGHT INTO PARK ROAD, TURN LEFT INTO VICTORIA STREET AND PROCEED TO ELSBURG ROAD, TURN LEFT INTO VOORTREKKER ROAD, TURN LEFT INTO BRUG STREET PROCEED TO BOKSBURG ROAD, ENTER RAMAPHOSA STREET DROP OFF, TURN LEFT INTO ST. ANTHONY'S STREET, TURN LEFT INTO LEON FERREIRA TO EAST RAND STATION DROP OFF AND LOAD AND RETURN BACK SAME ROUTE TO GERMISTON JOUBERT STREET TEMPORARY ALLOCATED TAXI RANK.
- 7.1.1.1 KGOTSO TEMPORARY ALLOCATED TAXI RANK (KATLEHONG) (Origin), GERMISTON STATION MAIN TAXI RANK (Destination) GPEMM(KAPTA)1301A3(1351SE1001N300137441)FROM KGOTSO TEMPORARY ALLOCATED TAXI RANK LOAD,PROCEED STRAIGHT INTO MASAKHANE STREET DROP OFF AND LOAD,PROCEED STRAIGHT INTO BLACK REEF ROAD,PROCEED STRAIGHT INTO WITS RIFLES DRIVE DROP OFF AND LOAD,PROCEED STRAGHT INTO RUSSEL ROAD DROP OFF AND LOAD,PROCEED STRAIGHT INTO JOUBERT STREET DROP OFF AND LOAD,TURN LEFT INTO MEYER STREET DROP OFF AND LOAD,TURN RIGHT INTO PARK STREET DROP OFF AND LOAD,TURN RIGHT INTO RAILWAY STREET DROP OFF AND LOAD,TURN LEFT INTO RAILWAY STREET DROP OFF AND LOAD.

RETURN ROUTE: FROM THE TAXI RANK TURN RIGHT INTO PLANTATION ROAD, TURN RIGHT INTO RAND ROAD, TURN LEFT INTO PARK ROAD, TURN LEFT INTO VICTORIA STREET, TURN RIGHT INTO GEORGE STREET, TURN LEFT INTO JOUBERT STREET AND RETURN BACK SAME ROUTE TO NATALSPRUIT HOSPITAL TAXI RANK.

ALTERNATIVE RETURN ROUTE: FROM THE TAXI RANK TURN RIGHT INTO PLANTATION ROAD, TURN LEFT INTO RAILWAY STREET, TURN RIGHT INTO OOSTHUIZEN STREET OR LINTON JONES STREET, PROCEED STRAIGHT AND JOIN POWER STREET, TURN LEFT INTO JOUBERT STREET AND RETURN BACK SAME ROUTE TO NATALSPRUIT HOSPITAL TAXI RANK.

7.1.1.1 MOLELEKI EXTENTION 2 TEMPORARY ALLOCATED TAXI RANK (Origin), GERMISTON STATION MAIN TAXI RANK (Destination) - GPEMM(KAPTA)1303(1359QL1001N300137458)FROM MOLELEKI EXTENSION 2 TAXI RANK LOAD, TURN LEFT INTO KGOTSO STREET, TURN LEFT INTO MERCURY AND VERNUS STREET DROP OFF AND LOAD, PROCEED STRAIGHT INTO BIERMAN STREET, PROCEED STRAIGHT AND JOIN BRICKFIELD STREET DROP OFF AND LOAD, PROCEED STRAIGHT AND JOIN LEONDALE ROAD DROP OFF AND LOAD, PROCEED STRAIGHT AND JOIN LEONDALE ROAD DROP OFF AND LOAD, PROCEED STRAIGHT AND JOIN VERBER ROAD DROP OFF AND LOAD, PROCEED STRAIGHT AND JOIN VERBER ROAD DROP OFF AND LOAD, PROCEED STRAIGHT IN TO PRESIDENT STREET DROP OFF AND LOAD, TURN RIGHT INTO JACK STREET DROP OFF AND LOAD, PROCEED STRAIGHT AND JOIN PARK ROAD DROP OFF AND LOAD, TURN RIGHT INTO RAILWAY STREET, TURN LEFT INTO GERMISTON STATION TAXI RANK DROP OFF AND LOAD.

RETURN ROUTE: FROM THE TAXI RANK TURN RIGHT INTO PLANTATION ROAD, TURN LEFT INTO RAILWAY STREET, TURN RIGHT INTO LINTON JONES, TURN LEFT INTO WERBER STREET, TURN RIGHT INTO OSBORN STREET, PROCEED STRAIGHT AND JOIN LEONDALE ROAD, PROCEED STRAIGHT AND JOIN BRICKFIELD STREET, STREET, TURN RIGHT INTO VERNUS STREET, TURN LEFT INTO MAMPAI STREET INTO MOLELEKI EXTENSION 2 TEMPORARY ALLOCATED TAXI RANK.

- 7.1.1.1 DONDONALD TAXI RANK (Origin), Wadeville North (Osborn Road) (Destination) -GPEMM(KAPTA)1308A1(1000HU1000B200139158)FROM GERMISTON JOURBET STREET TEMPORALY ALLOCATED TAXI RANK LOAD, TURN RIGHT INTO PARK ROAD, TURN LEFT INTO VICTORIA ROAD AND PROCEED TO ELSBURG ROAD, TURN LEFT INTO VOORTREKKER ROAD, TURN LEFT INTO BRUG STREET, TURN RIGHT INTO GERMISTON HEIDELBERG ROAD, TURN RIGHT INTO GRACELAND VILLAGE AND WADEVILLE INDUSTRIAL SITE INT A TEMPORALY ALLOCATED RANK
- 7.1.1.1 KATLEHONG KAPTA TAXI RANK (Origin), EAST RAND STATION TAXI RANK (Destination) -GPEMM(KAPTA)1319(1001OF1001O100137858)FROM NATALSPRUIT HOSPITAL TAXI RANK LOAD, JOIN KGOTSO STREET, JOIN MASAKHANE STREET, PROCEED WITH BLACK REEF ROAD, TURN RIGHT INTO DEKEMA ROAD, JOIN SAREL HATTING DROP AND LOAD, TURN LEFT INTO HIEDELBERG ROAD, TURN LEFT INTO BOKSBURG ROAD, TURN RIGHT INRO BUTCH JANTJIES STREET DROP AND LOAD, TURN LEFT INTO ELSBURG STREET, TURN LEFT INTO LEON FERREIRA STREET AND TURN LEFT INTO EAST RAND TAXI RANK AND RETURN THE SAME ROUTE.

- 7.1.1.1 NATALSPRUIT HOSPITAL TAXI RANK IN KATLEHONG (Origin), PALMRIDGE TEMPORARY ALLOCATED TAXI RANK (Destination) - GPEMM(KAPTA)1328A4(1001OF10009X00137862)FROM NATALSPRUIT HOSPITAL TAXI RANK LOAD, TURN LEFT INTO HOSPITAL STREET, TURN RIGHT INTO KGOTSO STREET DROP AND LOAD THROUGH THE FOLLOWING SECTIONS THWALA, NCALA, MAVIMBELA, RADEBE, MNGADI AND BUYAFUTHI HOSTEL, TURN LEFT INTO VENUS STREET, TURN RIGHT INTO MASAKHANE ROAD, JOIN PALMRIDGE ROAD, TURN RIGHT INTO CELTIS STREET AND TURN RIGHT INTO PALMRIDGE TAXI RANK DROP AND LOAD AND RETURN THE SAME ROUTE.
- 7.1.1.1 NATALSPRUIT HOSPITAL TAXI RANK IN KATLEHONG (Origin), GERMISTON STATION MAIN TAXI RANK (Destination) - GPEMM(KAPTA)1301(1001OF1001N300137880)FROM NATALSPRUIT HOSPITAL TAXI RANK LOAD, TURN LEFT INTO HOSPITAL STREET,TURN LEFT INTO KGOTSO STREET DROP OFF AND LOAD,PROCEED STRAIGHT INTO MASAKHANE STREET DROP OFF AND LOAD,PROCEED STRAIGHT INTO BLACK REEF ROAD, PROCEED STRAIGHT INTO WITS RIFLES DRIVE DROP OFF AND LOAD,PROCEED STRAIGHT INTO RUSSEL ROAD DROP OFF AND LOAD,PROCEED STRAIGHT INTO LAKE ROAD DROP OFF AND LOAD,PROCEED STRAIGHT INTO JOUBERT STREET DROP OFF AND LOAD,TURN LEFT INTO MEYER STREET DROP OFF AND LOAD,TURN RIGHT INTO JACK STREET DROP OFF AND LOAD,TURN RIGHT INTO RAILWAY STREET DROP OFF AND LOAD,TURN LEFT INTO PLANTATION ROAD DROP OFF INTO GERMISTON STATION TAXI RANK DROP OFF AND LOAD.

RETURN ROUTE: FROM THE TAXI RANK TURN RIGHT INTO PLANTATION ROAD, TURN RIGHT INTO RAND ROAD, TURN LEFT INTO PARK ROAD, TURN LEFT INTO VICTORIA STREET, TURN RIGHT INTO GEORGE STREET, TURN LEFT INTO JOUBERT STREET AND RETURN BACK SAME ROUTE TO NATALSPRUIT HOSPITAL TAXI RANK.

ALTERNATIVE RETURN ROUTE: FROM THE TAXI RANK TURN RIGHT INTO PLANTATION ROAD, TURN LEFT INTO RAILWAY STREET, TURN RIGHT INTO OOSTHUIZEN STREET OR LINTON JONES STREET, PROCEED STRAIGHT AND JOIN POWER STREET, TURN LEFT INTO JOUBERT STREET AND RETURN BACK SAME ROUTE TO NATALSPRUIT HOSPITAL TAXI RANK.

- 7.1.1.1 KATLEHONG KAPTA TAXI RANK (Origin), MASAKHANE (Katlehong & Tokoza) (Destination) -GPEMM(KAPTA)1328(10010F1352C100137887)FROM NATALSPRUIT HOSPITAL TAXI RANK LOAD, TURN LEFT INTO HOSPITAL STREET,TURN RIGHT INTO MASAKHANE ROAD DROP AND LOAD THROUGH THE FOLLOWING SECTIONS; THWALA, NGEMA, GOBA, NCALA, MAVIMBELA, ZUMA, RADEBE, SALI AND MNGADI AND PROCEED TO KWESINE TEMPORALY ALLOCATED RANK AND RETURN SAME ROUTE
- 7.1.1.1 NATALSPRUIT HOSPITAL TAXI RANK IN KATLEHONG (Origin), ZONE 7 / SILUMA TEMP. ALLOCATED TAXI RANK (Destination) - GPEMM(KAPTA)1328A6(1001OF134ZRN00137889)FROM NATALSPRUIT HOSPITAL TAXI RANK LOAD, TURN LEFT INTO HOSPITAL STREET,TURN RIGHT INTO SONTONGA ROAD DROP LOAD THROUGH THE FOLLOWING SECTIONS; MOTSAMAI, MOPEDI, PHAKE, PHOKO, PHADIMA, MOSELIKI, MOFOKENG, MOKOENA, MONISE, RAMOKOPI EAST,RAMOKONOPI WEST, DIKOLE, MOLELEKI, AP KHUMALO, SILUMA, KATLEHONG GARDENS,DROP AND LOAD INTO A TEMPORARY ALLOCATED TAXI RANK AND RETURN SAME ROUTE.
- 7.1.1.2 KATLEHONG KAPTA TAXI RANK (Origin), Nqutu Taxi Rank (Destination) -GPEMM(KAPTA)1325(10010F2001A010137432)FROM KATLEHONG HOSPITAL TAXI RANK LOAD, INTO KGOTSO STREET JOIN BLACK REEF ROAD, TURN LEFT INTO HEIDELBERG ROAD PICK UP POINTS AT MORENA BRIDGE RETURN WITH SAME ROAD (HEIDELBERG ROAD) ONTO N3 SOUTH FREEWAY ROAD, TURN LEFT INTO R23 BALFOUR ROAD, GREYLINGSTAD, STANDERTON, VOLKSRUST, TURN RIGHT INTO N11, TURN LEFT R34 UTRECHT ROAD PROCEED TO BLOOD RIVER, THROUGH NTABEBOMVU DROP AT KWA-GRACE PROCEED TO NQUTU TAXI RANK RETURN LOADING.
- 7.1.1.2 MOLELEKI EXTENTION 2 TEMPORARY ALLOCATED TAXI RANK (Origin), GERMISTON STATION MAIN TAXI RANK (Destination) GPEMM(KAPTA)1304(1359QL1001N300137461)FROM MOLELEKI EXTENTION 2 TAXI RANK LOAD, TURN LEFT INTO KGOTSO STREET, TURN LEFT INTO MERCURY AND VERNUS STREET DROP OFF AND LOAD, PROCEED STRAIGHT INTO BIERMAN STREET, PROCEED STRAIGHT AND JOIN BRICKFIELD STREET DROP OFF AND LOAD, PROCEED STRAIGHT AND JOIN LEONDALE ROAD DROP OFF AND LOAD, TURN LEFT INTO HEIDELBURG ROAD, TURN LEFT INTO NEDERVEEN ROAD, TURN RIGHT IN TO BLACK REEF ROAD DROP OFF LOAD, TURN RIGHT INTO DEKEMA ROAD DROP OFF AND LOAD, TURN LEFT INTO GUTHRIE STREET, TURN RIGHT INTO BLACK REEF ROAD DROP OFF LOAD, TURN LEFT INTO GUTHRIE STREET, TURN RIGHT INTO DRUG STREET DROP OFF AND LOAD, TURN LEFT INTO GUTHRIE STREET, TURN RIGHT INTO DRUG STREET DROP OFF AND LOAD, TURN LEFT INTO VOORTREKKER STREET, TURN RIGHT INTO ELSBURG ROAD, PROCEED STRAIGHT INTO SIMON BEKKER STREET DROP OFF AND LOAD, TURN LEFT INTO VOORTREKKER STREET, TURN LEFT INTO COLINWADE STREET DROP OFF AND LOAD, TURN LEFT INTO SIMON BEKKER STREET DROP OFF AND LOAD, TURN LEFT INTO LINTON JONES ROAD DROP OFF AND LOAD, TURN LEFT INTO RAILWAY STREET INTO GERMISTON STATION TAXI RANK DROP OFF AND LOAD.

RETURN ROUTE: FROM THE TAXI RANK, TURN LEFT INTO RAILWAY STREET, TURN RIGHT INTO LINTON JONES, TURN RIGHT INTO COLLINWADE STREET, AND RETURN BACK SAME ROUTE TO MOLELEKI EXTENSION 2 TEMPORARY ALLOCATED TAXI RANK.

7.1.1.2 KATLEHONG KAPTA TAXI RANK (Origin), EDENVALE EASTLEIGH COMMUTERS TAXI RANK (Destination) -GPEMM(KAPTA)1314(10010F1001MD00137463)FROM NATALSPRUIT HOSPITAL TAXI RANK LOAD, TURN LEFT INTO HOSPITAL STREET,TURN LEFT INTO KGOTSO STREET,PROCEED STRAIGHT INTO MASAKHANE STREET,PROCEED STRAIGHT INTO BLACK REEF ROAD,TURN LEFT INTO OLD HEIDELBURG ROAD,TURN RIGHT INTO N3 NORTH,PROCEED STRAIGHT AND OFF RAMP INTO VAN BUREN STREET,PROCEED STRAIGHT AND TURN LEFT INTO NORTH REEF ROAD DROP OFF AND LOAD,PROCEED STRAIGHT AND TURN LEFT INTO A.G.DE WITT STREET,PROCEED STRAIGHT INTO VAN RIEBEECK STREET DRO P OFF AND LOAD,TURN RIGHT INTO 9TH STREET,TURN RIGHT INTO ANDRIES POT GIETER STREET DROP OFF AND LOAD,PROCEED STRAIGHT AND TURN LEFT INTO EDENVALE ROAD,INTO EDENVALE EATLEIGH COMMUTERS TAXI RANK DROP OFF AND LOAD.

RETURN ROUTE:FROM TAXI RANK,TURN LEFT INTO MAIN ROAD,TURN RIGHT INTO HORWOOD STREET,TURN LEFT INTO 9TH STREET,TURN RIGHT INTO R24,PROCEED STRAIGHT INTO N3,OFF RAMP INTO OLD HEIDELBURG ROAD,TURN RIGHT INTO BLACK REEF ROAD,PROCEED STRAIGHT AND JOIN MASAKHANE STREET,PROCEED STRAIGHT INTO KGOTSO STREET,INTO NATALSPRUIT HOSPITAL TAXI RANK.

7.1.1.2 Sunriseview (Germiston) (Origin), JOHANNESBURG METRO MALL TAXI RANK (Destination) -GPEMM(KAPTA)1313A2(1205CM1001RX10137471)FROM MOLELEKI EXTENSION 2 TEMPORARY ALLOCATED TAXI RANK(KATLEHONG SOUTH)LOAD, TURN LEFT INTO KGOTSO STREET,TURN LEFT INTO MERCURY STREET,DROP OFF AND LOAD AT CORNER VERNUS STREET, PROCEED STRAIGHT AND JOIN BRICKFIELD STREET,PROCEED STRAIGHT INTO LEONDALE ROAD,PROCEED STRAIGHT INTO M2 EAST,OFF RAMP INTO RISSIK STREET DROP OFF,TURN LEFT INTO JEPPE STREET,PROCEED STRAIGHT INTO SAUER STREET DROP OFF,TURN LEFT INTO PIM STREET,INTO BREE TAXI RANK DROP OFF AND LOAD.

RETURN ROUTE:FROM BREE TAXI RANK,PROCEED STRAIGHT INTO PIM STREET,TURN LEFT INTO WEST STREET,TURN LEFT INTO BREE STREET,PROCEED STRAIGHT AND TURN LEFT INTO END ,TURN RIGHT INTO ROCKEY STREET,TURN RIGHT INTO SIVE WRIGHT STREET,PROCEED STRAIGHT INTO M2 EAST AND RETURN BACK SAME ROUTE TO SONTONGA MALL TAXI RANK. (Once operated)

- 7.1.1.2 KATLEHONG KAPTA TAXI RANK (Origin), R543 (Piet Retief) (Destination) -GPEMM(KAPTA)1324(10010F1001N300137283)FROM NATALSPRUIT TAXI RANK INTO KGOTSO STREET JOIN BLACK REEF ROAD, TURN RIGHT INTO DEKEMA ROAD, TURN LEFT INTO OSBORN ROAD, TURN RIGHT INTO SOUTH RAND FREEWAY N17 EAST PROCEED STRAIGHT TO LEANDRA, KINROSS, TRICHARD, BETHAL, ERMELO, TURN RIGHT INTO N2, SHEEPMOOR, PUANBULT, DRIEFONTEIN, ISWEPE DROP AND LOAD, TO PIET RETIEF DROP AND LOAD, TURN LEFT INTO R543 TO MAHAMBA BOARDER INTO A TEMPORALY ALLOCATED RANK AND RETURN THE SAME ROUE COME BACK SAME ROUTE.
- 7.1.1.2 Katlehong & Tokoza (Germiston) (Origin), ALBERTON DU PLESSIS TAXI RANK (Destination) -GPEMM(KAPTA)1306(1205B010010Q00137288)FROM CORNER VERNUS AND MERCURY STREET TEMPORARY ALLOCATED TAXI RANK(KATLEHONG SOUTH) LOAD,TURN LEFT INTO MERCURY STREET,PROCEED STRAIGHT INTO BRICKFIELD STREET DROP OFF AND LOAD,PROCEED STRAIGHT INTO LEONDALE ROAD,TURN LEFT INTO N3 NORTH,OFF RAMP INTO GRAY AVENUE,TURN LEFT INTO KRITZINGER ROAD,TURN LEFT INTO PIETER UYS STREET,TURN RIGHT INTO DU PLESSIS STREET,INTO ALBERTON DU PLESSIS TAXI RANK DROP OFF AND LOAD AND RETURN BACK SAME ROUTE TO CORNER VERNUS AND MERCURY STREET TEMPORARY ALLOCATED TAXI RANK(KATLEHONG SOUTH)
- 7.1.1.2 GERMISTON STATION MAIN TAXI RANK (Origin), Spruitview (Germiston) (Destination) -GPEMM(KAPTA)1305(1001N31205C300137292)FROM GERMISTON PARK RANK LOAD AND PROCEED TO JACK STREET, KAHAN ROAD INTO M2, TURN LEFT INTO N3 SOUTH, TURN LEFT INTO LEONDALE ROAD TO PHUMULA DROP AND LOAD AT A TEMPORALY ALLOCATED RANK AND COME BACK WITH SAME ROAD TO SPRUITVIEW JOIN BRIECKFIELD ROAD, TURN RIGHT INTO 0.P.J.SILUMA STREET, RIGHT INTO 0.A.D. MAGAGULA CRESENT, U-TURNAND PROCEED WITH MAGAGULA, TURN LEFT INTO MOAGI STREET INTO SPRUITVIEW RETURN TO SPRUITVIEW SHOPPING CENTRE TAXI RANK DROP AND LOAD AND RETURN BACK SAME ROUTE TO GEMISTON PARK TAXI RANK.
- 7.1.1.2 KATLEHONG KAPTA TAXI RANK (Origin), NGUZA (Vosloorus) (Stopping Point 1), NGUZA (Vosloorus) (Destination) -GPEMM(KAPTA)1328A2(1001OF1351CF00137297)FROM ENOCH SONTONGA TAXI RANK LOAD, TURN LEFT INTO SONTONGA ROAD, TURN LEFT INTO M7, TURN LEFT INTO KAUNDA ROAD, PROCEED STRAIGHT INTO MERCURY STREET, TURN RIGHT INTO MAHOADISA STREET DROP OFF AND LOAD, PROCEED TO NGANU ROAD DROP OFF AND LOAD, TURN LEFT INTO MAGODISA STREET, PROCEED TO NGUZA STREET TEMP0RARY ALLOCATED TAXI RANK DROP OFF AND LOAD AND RETURN BACK SAME ROUTE TO KATHLEHONG HOSPITAL T AXI RANK.

- 7.1.1.2 JOUBERT (Germiston) (Origin), Eastrand Station (Commissioner Street) (Destination) -GPEMM(Kapta)1308(134ZOK1000BU00137305)FROM GERMISTON JOUBERT STREET TEMPORARY ALLOCATED TAXI RANK LOAD, TURN RIGHT INTO PARK ROAD, TURN LEFT INTO VICTORIA STREET AND PROCEED TO ELSBURG ROAD, TURN LEFT INTO VOORTREKKER ROAD, TURN LEFT INTO BRUG STREET PROCEED TO BOKSBURG ROAD, ENTER RAMAPHOSA STREET DROP OFF, TURN LEFT INTO ST. ANTHONY'S STREET, TURN LEFT INTO LEON FERREIRA TO EAST RAND STATION DROP OFF AND LOAD AND RETURN BACK SAME ROUTE TO GERMISTON JOUBERT STREET TEMPORARY ALLOCATED TAXI RANK.
- 7.1.1.2 GERMISTON STATION MAIN TAXI RANK (Origin), THITENG TAXI RANK (Destination) -GPEMM(KAPTA)1323(1001N31001SD00137312)FROM GERMISTON STATION TAXI RANK INTO PLANTATION STREET, TURN RIGHT INTO RAND ROAD, TURN LEFT INTO PARK ROAD JOIN JACK STREET, TURN RIGHT INTO MEYER STREET PROCEED STRAIGHT JOIN JOHAN RISSIK ROAD, TURN LEFT INTO SHAMROCK ROAD, TURN LEFT INTO CHURCHILL STREET JOIN MAIN STREET, TURN RIGHT INTO MAIN STREET JOIN GERMISTON/ EDENVALE STREET, TURN RIGHT INTO HERMAN STREET, TURN LEFT INTO SHALTON STREET, TURN RIGHT INTO SANDVALE JOIN BRABAZON ROAD, TURN LEFT TO ISANDO ROAD INTO ZUURFONTEIN ROAD PROCEED STRAIHGT TO TEMBISA SANGWENI TAXI AND RETURN.
- 7.1.1.3 GERMISTON STATION MAIN TAXI RANK (Origin), Rondebult (Germiston) (Destination) -GPEMM(KAPTA)1310(1001N31205CT00137316)FROM GERMISTON STATION TAXI RANK LOAD, TURN LEFT INTO RAILWAY STREET, TURN RIGHT IMNO LINTON JONES STREET, TURN LEFT INTO VICTORIA ROAD ,PROCEED STRAIGHT INTO ELSBURG ROAD DROP OFF AND LOAD, TURN LEFT INTO VOORTREKKER ROAD DROP OFF AND LOAD, TURN LEFT INTO DRUG STREET DROP OFF AND LOAD, TURN RIGHT INTO HEIDELBURG ROAD DROP OFF AND LOAD,PROCEED STRAIGHT INTO VEGIELAND DROP OFF AND LOAD, TURN RIGHT INTO SOUTH BOUNDARY, TURN LEFT INTO KAOKAO STREET,PROCEED STRAIGHT AND CROSS A LEVEL CROSSING INTO RONDEBULT TEMPORARY ALLOCATED TAXI RANK DROP OFF AND LOAD AND RETURN BACK SAME ROUTE TO GERMISTON STATION TAXI RANK.
- 7.1.1.3 GERMISTON STATION MAIN TAXI RANK (Origin), Rondebult (Germiston) (Destination) -GPEMM(KAPTA)1310A1(1001N31205CT00137320)FROM GERMISTON STATION TAXI RANK LOAD, TURN LEFT INTO RAILWAY STREET, TURN RIGHT INTO LINTON JONES STREET, TURN LEFT INTO VICTORIA ROAD ,PROCEED STRAIGHT INTO ELSBURG ROAD DROP OFF AND LOAD, TURN LEFT INTO VOORTREKKER ROAD DROP OFF AND LOAD, TURN LEFT INTO DRUG STREET DROP OFF AND LOAD, TURN RIGHT INTO HEIDELBURG ROAD DROP OFF AND LOAD, TURN RIGHT INTO VAN DYK ROAD DROP OFF AND LOAD, TURN LEFT INTO LEONDALE ROAD DROP OFF AND LOAD, OR TURN LEFT INTO HEIDELBURG ROAD DROP OFF AND LOAD ,PROCEED STRAIGHT INTO RONDEBULT, TURN LET INTO HEIDELBURG ROAD DROP OFF AND LOAD ,PROCEED STRAIGHT INTO RONDEBULT, TURN LET INTO GRAPEFRUIT STREET, PROCEED STRAIGHT INTO PHELINDABA STREET, TURN RIGHT INTO HIBISCUS STREET INTO RONDEBULT TEMPORARY ALLOCATED TAXI RANK DROP OFF AND LOAD, AND RETURN BACK SAME ROUTE TO GERMISTON STATION TAXI RANK.
- 7.1.1.3 GERMISTON STATION MAIN TAXI RANK (Origin), Palmridge (Germiston) (Destination) -GPEMM(KAPTA)1318(1001N31205AW00137326)FROM GERMISTON STATION TAXI RANK, INTO PLANTATION STREET TURN RIGHT INTO RAND ROAD TURN LEFT INTO PARK ROAD JOIN JACK STREET, PROCEED STRAIGHT INTO KAHAN ROAD INTO M2 FREEWAY, TURN LEFT INTO N3 SOUTH JOIN N12 WEST, TURN LEFT INTO R26 TO VEREENIGING.TURN LEFT INTO M7 ROAD.PROVINCIAL ROAD, TURN RIGHT INTO OLD RIETFONTEIN ROAD TURN RIGHT INTO PALMRIDGE ROAD TURN LEFT INTO CELTIS ROAD,TURN RIGHT INTO MQANDANE STREET AND TURN LEFT INTO A TEMPORALY ALLOCATED TAXI RANK AT EMAGANDAGANDENI.RETURN SAME ROUTE WITH PICK UP AND DROP OFFS BACK TO GERMISTON STATION TAXI RANK.
- 7.1.1.3 PALMRIDGE TEMPORARY ALLOCATED TAXI RANK (Origin), VEREENIGING MAIN TAXI RANK (Destination) -GPEMM(KAPTA)1337(1001P21001GD10138882)FROM PALMRIDGE EXTENSION 1,2,3,4,5,6,7, AND 8 TAXI RANKS INTO MQANDANE STREET, JOIN NAMHLANJE STREET, JOIN CELTIS STREET, TURN RIGHT INTO SONTONGA ROAD,TURN LEFT INTO M7,TURN RIGHT INTO OLD VEREENIGING ROAD,TURN RIGHT INTO N12 FREEWAY, TURN LEF INTO MEYERTON OFF RAMP, DROP OFF,RETURN BACK TO N12 FREEWAY,OFF RAMP INTO VOORTREKKER ROAD, INTO VEREENIGING MAIN TAXI RANK DROP OFF AND LOAD AND RETURN BACK SAME ROUTE.

(THE OPERATION IS A JOINT VENTURE WITH MEYERTON AFRICAN TAXI ASSOCIATION).

7.1.1.3 SONTONGA TEMPORARY TAXI RANK (KATLEHONG) CNR. M7 & SONTONGA STR. (Origin), GERMISTON STATION MAIN TAXI RANK (Destination) - GPEMM(KAPTA)1301A1(134ZRN1001N300138881)FROM SONTONGA TEMPORARY ALLOCATED TAXI RANK CORNER M7 AND SONTONGA STREET,LOAD,PROCEED STRAIGHT INTO SONTONGA SHOPPING MALL LOAD,PROCEED STRAIGHT INTO KATLEHONG RECREATION CENTRE LOAD ALONG THE ROUTE,PROCEED STRAIGHT INTO MASAKHANE STREET,DROP OFF AND LOAD,PROCEED STRAIGHT INTO BLACK REEF ROAD,PROCEED STRAIGHT INTO WITS RIFLES DRIVE DROP OFF AND LOAD,PROCEED STRAIGHT INTO RUSSEL ROAD DROP OFF AND LOAD,PROCEED STRAIGHT INTO LAKE ROAD DROP OFF AND LOAD,PROCEED STRAIGHT INTO JOUBERT STREET DROP OFF AND LOAD,TURN LEFT INTO MEYER STREET DROP OFF AND LOAD,TURN RIGHT INTO PARK STREET DROP OFF AND LOAD,TURN RIGHT INTO RAILWAY STREET DROP OFF AND LOAD, TURN LEFT INTO PLANTATION ROAD DROP OFF INTO GERMISTON STATION TAXI RANK DROP OFF AND LOAD.

RETURN ROUTE: FROM THE TAXI RANK TURN RIGHT INTO PLANTATION ROAD, TURN RIGHT INTO RAND ROAD, TURN LEFT INTO PARK ROAD, TURN LEFT INTO VICTORIA STREET, TURN RIGHT INTO GEORGE STREET, TURN LEFT INTO JOUBERT STREET AND RETURN BACK SAME ROUTE TO NATALSPRUIT HOSPITAL TAXI RANK.

ALTERNATIVE RETURN ROUTE: FROM THE TAXI RANK TURN RIGHT INTO PLANTATION ROAD, TURN LEFT INTO RAILWAY STREET, TURN RIGHT INTO OOSTHUIZEN STREET OR LINTON JONES STREET, PROCEED STRAIGHT AND JOIN POWER STREET, TURN LEFT INTO JOUBERT STREET AND RETURN BACK SAME ROUTE TO NATALSPRUIT HOSPITAL TAXI RANK.

7.1.1.3 PALMRIDGE TEMPORARY ALLOCATED TAXI RANK (Origin), ALBERTON DU PLESSIS TAXI RANK (Destination) -GPEMM(KAPTA)1334(1001P210010Q00138840)FROM PALMRIDGE EXTENSION 1, 2, 3, 4, 5, 6, 7, AND 8 ANY OTHER NEW DEVELOPMENTS INTO THE FOLLOWING STREETS: UMQANDANE STREET, NAMHLANJE STREET, UMBULUZI STREET, CELTIS STREET, COMBRETUM STREET, PALMRIDGE ROAD, SONTONGA ROAD, TURN LEFT INTO M7 JOIN OLD VEREENIGING ROAD INTO OLD HEIDELBURG ROAD TURN RIGHT INTO RING ROAD WEST, PROCEED AND JOIN RING ROAD EAST, TURN RIGHT INTO DU PLESSIS STREET, TURN LEFT INTO DU PLESSIS TAXI RANK DROP OFF AND LOAD AND RETURN.

(THE OPERATION IS A JOINT VENTURE BETWEEN G.A.T.A. AND KAPTA).

- 7.1.1.3 PALMRIDGE TEMPORARY ALLOCATED TAXI RANK (Origin), HENNIE ALBERTS (Meyersdal) (Destination) -GPEMM(KAPTA)1335(1001P21355GH00138839)FROM PALMRIDGE EXTENSION 1, 2,3,4,5,6,7,8. AND TAXI RANK INTO UMQANDANE STREET, NAMHLANJE STREET, UMBULUZI STREET, CELTIS STREET, COBRETOM STREET, PALMRIDGE ROAD, TURN LEFT INTO M7. JOIN KLIPRIVIER ROAD, TURN RIGHT INTO ANDRIES ROAD, TURN LEFT INTO DEVAAL STREET, JOIN MATHILDA STREET, PROCEED TO HENNIE ALBERTS STREET, CONTINUE TO MEYERSDAL TEMPORARY ALLOCATED TAXI RANK DROP OFF AND LOAD AND RETURN BACK SAME ROUTE.
- 7.1.1.3 Natalspruit hospital (Kgotso Street) (Origin), ALEXANDRA PAN AFRICA TAXI RANK (Destination) -GPEMM(KAPTA)1330(1000AH1001NM10138883)FROM NATALSPRUIT TAXI RANK LOAD, INTO KGOTSO STREET, JOIN MASAKHANE STREET, JOIN BLACK REEF ROAD, TURN LEFT INTO HEIDELBERG ROAD, TURN RIGHT INTO N3 FREEWAY, TURN LEFT INTO MOODERFONTEIN OFF RAMP, TURN RIGHT INTO WORDS ROAD DROP LOAD NEAR EDENVALE HOSPITAL TURN LEFT INTO MAIN ROAD INTO CANNING ROAD JOIN NINTH AVENUE, TURN RIGHT INTO LOUIS BOTHA DRIVE DROP LOAD, TURN RIGHT INTO SECOND AVENUE INTO PAN AFRICAN TAXI RANK AND RETURN SAME ROUTE. (JOINT VENTURE - ATA)
- 7.1.1.3 PALMRIDGE TEMPORARY ALLOCATED TAXI RANK (Origin), NATALSPRUIT HOSPITAL TAXI RANK IN KATLEHONG (Destination) - GPEMM(KAPTA)1331(10009X1000AH00138837)FROM PALMRIDGE EXTENTION 6/7 (EMABHODINI) AT CORNER ESONTWENI STREETAND NAMHLANJE STREET, JOIN NAMHLANJE STREET, JOIN CELTIS STREET, TURN RIGHT INTO SONTONGA ROAD, TURN LEFT INTO M7 ROAD, TURN RIGHT INTO MPHIKE STREET DROP AND LOAD, VIA RAMOKONOPI WEST POLICE STATION THROUGH THE FOLLOWING SECTIONS: MONISE, MOKOENA, NDLANZI, HLONGWANE, TSOLO AND HLAHATSI DROP AND LOAD, TURN RIGHT INTO KGOTSO STREET, TURN LEFT INTO NATALSPRUIT HOSPITAL TAXI RANK DROP OFFF AND LOAD AND RETURN BACK SAME ROUTE.
- 7.1.1.3 NATALSPRUIT HOSPITAL TAXI RANK IN KATLEHONG (Origin), ZONE 4 KATLEHONG GARDENS (Destination) -GPEMM(KAPTA)1328A5(10010F134ZYQ00137848)FROM NATALSPRUIT HOSPITAL TAXI RANK LOAD TURN LEFT INTO HOSPITAL STREET, TURN RIGHT INTO MPHIKE STREET THROUGH THE FOLLOWING SECTIONS; HLAHATSI, PHAKE, TSOLO, AROUND KATLEHONG HIGH SCHOOL CIRCLE, DROP AND LOAD, HLONGWANE, MOSELIKI,NDLANZI, MOKOENA. MONISI, RAMOKONOPI WEST, POLICE STATION DROP LOAD, DIKOLE, SILUMAVIEW AND KATLEHONG GARDENS INTO A TEMPORALY ALLOCATED RANK AND RETURN THE SAME ROUTE.
- 7.1.1.4 SPRUITVIEW SHOPPING CENTRE (Origin), Eastgate Mall Rank (Bradford Weg) (Destination) -GPEMM(KAPTA)1315A1(1001US1000HQ00138104)FROM SPRUITVIEW SHOPPING MALL TAXI RANK LOAD,TURN RIGHT INTO MOAGI STREET,TURN RIGHT INTO BRICKFIELD ROAD,PROCEED STRAIGHT INTO LEONDALE ROAD,TURN RIGHT INTO N3 NORTH,PROCEED STRAIGHT AND OFF RAMP INTO VAN BUREN STREET,PROCEED STRAIGHT INTO VAN DE LINDEN ROAD,TURN LEFT INTO SMITH ROAD DROP OFF AND LOAD,TURN RIGHT INTO ANGUS STREET OR TURN LEFT INTO BRADFORD STREET,PROCEED STRAIGHT INTO EAST GATE MALL SHOPPING TAXI RANK DROP OFF AND LOAD RETURN SAME ROUTE UNTIL N3,OFF RAMP INTO LEONDALE ROAD,PROCEED STRAIGHT INTO BRICKFIELD, TURN RIGHT INTO O.J. SILUMA STREET,TURN RIGHT INTO O..A.D MAGAGULA CRESCENT,U-TURN AND PROCEED TO MAGAGULA,TURN LEFT INTO BRICKFIELD STREET,TURN RIGHT INTO MOAGI STREET INTO SPRUITVIEW SHOPPING MALL TAXI RANK DROP OFF AND LOAD.

- 7.1.1.4 ZONKIZIZWE TAXI RANK (Origin), GERMISTON STATION MAIN TAXI RANK (Destination) -GPEMM(KAPTA)1336(1001OT1001N300138101)FROM ZONKEZIZWE EXTENSION 1,2,3 TAXI RANKS THROUGH THE FOLLOWING STREETS:CHAT STREET, FIRST AVENUE STREET INTO M7(K146), TURN RIGHT INTO MERCURY STREET. PROCEED STRAIGHT TO BRICKFIELD ROAD, LEONDALE ROAD, INTO MEYER STREET AND TURN RIGHT INTO PARK ROAD, TURN RIGHT INTO RAILWAY STREET INTO GERMISTON STATION TAXI RANK DROP OFF AND LOAD AND RETURN BACK SAME ROUTE.
- 7.1.1.4 NATALSPRUIT HOSPITAL TAXI RANK IN KATLEHONG (Origin), ROETS (Vosloorus) (Destination) -GPEMM(KAPTA)1328A3(1001L51350X100139172)FROM NATALSPRUIT HOSPITAL TAXI RANK LOAD, TURN LEFT INTO HOSPITAL STREET, TURN RIGHT INTO SONTONGA STREET, TURN LEFT INTO VLAKPLAAS ROAD DROP OFF AND LOAD, PROCEED STRAIGHT INTO BARRY MARAIS DRIVE DROP OFF AND LOAD, TURN LEFT INTO MOKGAKWE STREET, TURN RIGHT INTO M.C BOTHA DRIVE, TURN LEFT INTO ROETS DRIVE DROP OFF AND LOAD, TURN LEFT TINTO NGUZA STREET TEMPORARY ALLOCATED TAXI RANK DROP OFF AND LOAD AND RETURN BACK SAME ROUTE TO KATHLEHONG HOSPITAL TAXI RANK.
- 7.1.1.4 Natalspruit hospital (Kgotso Street) (Origin), Piet Retief (Piet Retief) (Destination) -GPEMM(KAPTA)1324A1(1000AH8201I410139170)FROM NATALSPRUIT TAXI RANK INTO KGOTSO STREET JOIN BLACK REEF ROAD, TURN RIGHT INTO DEKEMA ROAD, TURN LEFT INTO OSBORN ROAD, TURN RIGHT INTO SOUTH RAND FREEWAY N17 EAST PROCEED STRAIGHT TO LEANDRA, KINROSS, TRICHARD, BETHAL, ERMELO, TURN RIGHT INTO R65 TO AMSTERDAM DROP AND LOAD, TURN RIGHT INTO R33 TURN LEFT INTO N2 TO PIET RETIEF DROP AND LOAD, AND RETURN SAME ROUTE TO KATHLEHONG HOSPITAL TAXI RANK.
- 7.1.1.4 NATALSPRUIT HOSPITAL TAXI RANK IN KATLEHONG (Origin), SUNWARD PARK PICK' PAY TEMPORARY ALLOCATED TAXI RANK (Destination) - GPEMM(KAPTA)1309(1001L510022U00139166)FROM NATALSPRUIT HOSPITAL TAXI RANK LOAD, TURN LEFT INTO HOSPITAL STREET, TURN LEFT INTO KGOTSO STREET, PROCEED STRAIGHT INTO MASAKHANE STREET DROP OFF AND LOAD, PROCEED STRAIGHT AND JOIN BLACK REEF ROAD DROP OFF AND LOAD, TURN LEFT INTO NEDERVEEN ROAD DROP OFF AND LOAD, PROCEED STRAIGHT INTO VAN DYK ROAD, DROP OFF AND LOAD, TURN LEFT INTO HEIDELBURG ROAD, TURN RIGHT INTO KINGFISHER ROAD, TURN RIGHT INTO SUNWARD PARK PICK N' PAY DROP OFF AND LOAD AND RETRUN BACK SAME ROUTE TO NATALSPRUIT HOSPITAL TAXI RANK.
- 7.1.1.4 DONDONALD TAXI RANK (Origin), Wadeville North (Osborn Road) (Destination) -GPEMM(KAPTA)1308A1(1000HU1000B200139158)FROM GERMISTON JOURBET STREET TEMPORALY ALLOCATED TAXI RANK LOAD, TURN RIGHT INTO PARK ROAD, TURN LEFT INTO VICTORIA ROAD AND PROCEED TO ELSBURG ROAD, TURN LEFT INTO VOORTREKKER ROAD, TURN LEFT INTO BRUG STREET, TURN RIGHT INTO GERMISTON HEIDELBERG ROAD, TURN RIGHT INTO GRACELAND VILLAGE AND WADEVILLE INDUSTRIAL SITE INT A TEMPORALY ALLOCATED RANK
- 7.1.1.4 Natalspruit hospital (Kgotso Street) (Origin), ALEXANDRA PAN AFRICA TAXI RANK (Destination) -GPEMM(KAPTA)1330(1000AH1001NM10138883)FROM NATALSPRUIT TAXI RANK LOAD, INTO KGOTSO STREET, JOIN MASAKHANE STREET, JOIN BLACK REEF ROAD, TURN LEFT INTO HEIDELBERG ROAD, TURN RIGHT INTO N3 FREEWAY, TURN LEFT INTO MOODERFONTEIN OFF RAMP, TURN RIGHT INTO WORDS ROAD DROP LOAD NEAR EDENVALE HOSPITAL TURN LEFT INTO MAIN ROAD INTO CANNING ROAD JOIN NINTH AVENUE, TURN RIGHT INTO LOUIS BOTHA DRIVE DROP LOAD, TURN RIGHT INTO SECOND AVENUE INTO PAN AFRICAN TAXI RANK AND RETURN SAME ROUTE. (JOINT VENTURE - ATA)
- 7.1.1.4 PALMRIDGE TEMPORARY ALLOCATED TAXI RANK (Origin), VEREENIGING MAIN TAXI RANK (Destination) -GPEMM(KAPTA)1337(1001P21001GD10138882)FROM PALMRIDGE EXTENSION 1,2,3,4,5,6,7, AND 8 TAXI RANKS INTO MQANDANE STREET, JOIN NAMHLANJE STREET, JOIN CELTIS STREET, TURN RIGHT INTO SONTONGA ROAD,TURN LEFT INTO M7,TURN RIGHT INTO OLD VEREENIGING ROAD,TURN RIGHT INTO N12 FREEWAY, TURN LEF INTO MEYERTON OFF RAMP, DROP OFF,RETURN BACK TO N12 FREEWAY,OFF RAMP INTO VOORTREKKER ROAD, INTO VEREENIGING MAIN TAXI RANK DROP OFF AND LOAD AND RETURN BACK SAME ROUTE.

(THE OPERATION IS A JOINT VENTURE WITH MEYERTON AFRICAN TAXI ASSOCIATION).

7.1.1.4 SONTONGA TEMPORARY TAXI RANK (KATLEHONG) CNR. M7 & SONTONGA STR. (Origin), GERMISTON STATION MAIN TAXI RANK (Destination) - GPEMM(KAPTA)1301A1(134ZRN1001N300138881)FROM SONTONGA TEMPORARY ALLOCATED TAXI RANK CORNER M7 AND SONTONGA STREET,LOAD,PROCEED STRAIGHT INTO SONTONGA SHOPPING MALL LOAD,PROCEED STRAIGHT INTO KATLEHONG RECREATION CENTRE LOAD ALONG THE ROUTE,PROCEED STRAIGHT INTO MASAKHANE STREET,DROP OFF AND LOAD,PROCEED STRAIGHT INTO BLACK REEF ROAD,PROCEED STRAIGHT INTO WITS RIFLES DRIVE DROP OFF AND

LOAD, PROCEED STRAGHT INTO RUSSEL ROAD DROP OFF AND LOAD, PROCEED STRAIGHT INTO LAKE ROAD DROP OFF AND LOAD, PROCEED STRAIGHT INTO JOUBERT STREET DROP OFF AND LOAD, TURN LEFT INTO MEYER STREET DROP OFF AND LOAD, TURN RIGHT INTO PARK STREET DROP OFF AND LOAD, TURN RIGHT INTO RAILWAY STREET DROP OFF AND LOAD, TURN LEFT INTO PLANTATION ROAD DROP OFF INTO GERMISTON STATION TAXI RANK DROP OFF AND LOAD.

RETURN ROUTE: FROM THE TAXI RANK TURN RIGHT INTO PLANTATION ROAD, TURN RIGHT INTO RAND ROAD, TURN LEFT INTO PARK ROAD, TURN LEFT INTO VICTORIA STREET, TURN RIGHT INTO GEORGE STREET, TURN LEFT INTO JOUBERT STREET AND RETURN BACK SAME ROUTE TO NATALSPRUIT HOSPITAL TAXI RANK.

ALTERNATIVE RETURN ROUTE: FROM THE TAXI RANK TURN RIGHT INTO PLANTATION ROAD, TURN LEFT INTO RAILWAY STREET, TURN RIGHT INTO OOSTHUIZEN STREET OR LINTON JONES STREET, PROCEED STRAIGHT AND JOIN POWER STREET, TURN LEFT INTO JOUBERT STREET AND RETURN BACK SAME ROUTE TO NATALSPRUIT HOSPITAL TAXI RANK.

7.1.1.4 PALMRIDGE TEMPORARY ALLOCATED TAXI RANK (Origin), ALBERTON DU PLESSIS TAXI RANK (Destination) -GPEMM(KAPTA)1334(1001P210010Q00138840)FROM PALMRIDGE EXTENSION 1, 2, 3, 4, 5, 6, 7, AND 8 ANY OTHER NEW DEVELOPMENTS INTO THE FOLLOWING STREETS: UMQANDANE STREET, NAMHLANJE STREET, UMBULUZI STREET, CELTIS STREET, COMBRETUM STREET, PALMRIDGE ROAD, SONTONGA ROAD, TURN LEFT INTO M7 JOIN OLD VEREENIGING ROAD INTO OLD HEIDELBURG ROAD TURN RIGHT INTO RING ROAD WEST, PROCEED AND JOIN RING ROAD EAST, TURN RIGHT INTO DU PLESSIS STREET, TURN LEFT INTO DU PLESSIS TAXI RANK DROP OFF AND LOAD AND RETURN.

(THE OPERATION IS A JOINT VENTURE BETWEEN G.A.T.A. AND KAPTA).

- 7.1.1.5 PALMRIDGE TEMPORARY ALLOCATED TAXI RANK (Origin), HENNIE ALBERTS (Meyersdal) (Destination) -GPEMM(KAPTA)1335(1001P21355GH00138839)FROM PALMRIDGE EXTENSION 1, 2,3,4,5,6,7,8. AND TAXI RANK INTO UMQANDANE STREET, NAMHLANJE STREET, UMBULUZI STREET, CELTIS STREET, COBRETOM STREET, PALMRIDGE ROAD, TURN LEFT INTO M7. JOIN KLIPRIVIER ROAD, TURN RIGHT INTO ANDRIES ROAD, TURN LEFT INTO DEVAAL STREET, JOIN MATHILDA STREET, PROCEED TO HENNIE ALBERTS STREET, CONTINUE TO MEYERSDAL TEMPORARY ALLOCATED TAXI RANK DROP OFF AND LOAD AND RETURN BACK SAME ROUTE.
- 7.1.1.5 PALMRIDGE TEMPORARY ALLOCATED TAXI RANK (Origin), NATALSPRUIT HOSPITAL TAXI RANK IN KATLEHONG (Destination) - GPEMM(KAPTA)1331A1(1001P21001L500138838)FROM PALMRIDGE EXTENTION 6 AT CORNER UMQANDANE AND SONTONGA TAXI RANK TURN LEFT INTO UMQANDANE STREET, TURN LEFT INTO UDENGE STREET, TURN LEFT INTO UMBULUZI STREET, TURN RIGHT INTO SEFOKOBELEA STREET, TURN LEFT INTO CELTIS STREET, TURN RIGHT INTO COMPRETUM DRIVE, TURN RIGHT INTO CELTIS STREET, TURN LEFT INTO PALMRIDGE ROAD, JOIN MASAKHANE ROAD, TURN LEFT INTO VENUS STREET, TURN RIGHT INTO KGOTSO STREET DROP/LOAD, TURN LEFT INTO NATALSPRUIT HOSPITAL TAXI RANK DROP AND LOAD RETURN SAME ROUTE.
- 7.1.1.5 PALMRIDGE TEMPORARY ALLOCATED TAXI RANK (Origin), NATALSPRUIT HOSPITAL TAXI RANK IN KATLEHONG (Destination) - GPEMM(KAPTA)1331(10009X1000AH00138837)FROM PALMRIDGE EXTENTION 6/7 (EMABHODINI) AT CORNER ESONTWENI STREETAND NAMHLANJE STREET, JOIN NAMHLANJE STREET, JOIN CELTIS STREET, TURN RIGHT INTO SONTONGA ROAD, TURN LEFT INTO M7 ROAD, TURN RIGHT INTO MPHIKE STREET DROP AND LOAD, VIA RAMOKONOPI WEST POLICE STATION THROUGH THE FOLLOWING SECTIONS: MONISE, MOKOENA, NDLANZI, HLONGWANE, TSOLO AND HLAHATSI DROP AND LOAD, TURN RIGHT INTO KGOTSO STREET, TURN LEFT INTO NATALSPRUIT HOSPITAL TAXI RANK DROP OFFF AND LOAD AND RETURN BACK SAME ROUTE.
- 7.1.1.5 SONTONGA TEMPORARY TAXI RANK (KATLEHONG) CNR. M7 & SONTONGA STR. (Origin), ELS PARK TEMP. ALLOCATEDTAXI RANK (Destination) - GPEMM(KAPTA)1309A1(13502710022U00138108)FROM SONTONGA STREET TEMPORARY ALLOCATED TAXI RANK CORNER M7 AND SONTONGA STREET LOAD, TURN LEFT INTO HOSPITAL STREET, TURN LEFT INTO KGOTSO STREET, PROCEED STRAIGHT INTO MASAKHANE STREET WITH DROP OFFS AND PICK UPS, PROCEED STRAIGHT AND JOIN BLACK REEF ROADTURN LEFT AT NEDERVEEN ROAD DROP OFF AND PICK UP, PROCEED STRAIGHT INTO VAN DYK ROAD, DROP OFF AND PICK UP, TURN LEFT INTO HIEDELBURG ROAD, TURN RIGHT INTO KING FISHER ROAD, TURN RIGHT INTO SUNWARD PARK PICK N' PAY DROP OFF AND LOAD AND RETURN THE SAME ROUTETO NATAL SPRUIT HOSPITAL TAXI RANK.
- 7.1.1.5 SPRUITVIEW SHOPPING CENTRE (Origin), Eastgate Mall Rank (Bradford Weg) (Destination) -GPEMM(KAPTA)1315A1(1001US1000HQ00138104)FROM SPRUITVIEW SHOPPING MALL TAXI RANK LOAD, TURN RIGHT INTO MOAGI STREET, TURN RIGHT INTO BRICKFIELD ROAD, PROCEED STRAIGHT INTO LEONDALE ROAD, TURN RIGHT INTO N3 NORTH, PROCEED STRAIGHT AND OFF RAMP INTO VAN BUREN STREET, PROCEED STRAIGHT INTO VAN DE LINDEN ROAD, TURN LEFT INTO SMITH ROAD DROP OFF AND LOAD, TURN RIGHT INTO ANGUS STREET OR TURN LEFT INTO BRADFORD STREET, PROCEED STRAIGHT INTO 16

EAST GATE MALL SHOPPING TAXI RANK DROP OFF AND LOAD RETURN SAME ROUTE UNTIL N3,OFF RAMP INTO LEONDALE ROAD,PROCEED STRAIGHT INTO BRICKFIELD ,TURN RIGHT INTO O.J. SILUMA STREET,TURN RIGHT INTO O..A.D MAGAGULA CRESCENT,U-TURN AND PROCEED TO MAGAGULA,TURN LEFT INTO BRICKFIELD STREET,TURN RIGHT INTO MOAGI STREET INTO SPRUITVIEW SHOPPING MALL TAXI RANK DROP OFF AND LOAD.

- 7.1.1.5 ZONKIZIZWE TAXI RANK (Origin), GERMISTON STATION MAIN TAXI RANK (Destination) -GPEMM(KAPTA)1336(1001OT1001N300138101)FROM ZONKEZIZWE EXTENSION 1,2,3 TAXI RANKS THROUGH THE FOLLOWING STREETS:CHAT STREET, FIRST AVENUE STREET INTO M7(K146), TURN RIGHT INTO MERCURY STREET. PROCEED STRAIGHT TO BRICKFIELD ROAD, LEONDALE ROAD, INTO MEYER STREET AND TURN RIGHT INTO PARK ROAD, TURN RIGHT INTO RAILWAY STREET INTO GERMISTON STATION TAXI RANK DROP OFF AND LOAD AND RETURN BACK SAME ROUTE.
- 7.1.1.5 MOLELEKI EXTENTION 2 TEMPORARY ALLOCATED TAXI RANK (Origin), GERMISTON STATION MAIN TAXI RANK (Destination) - GPEMM(KAPTA)1303(1359QL1001N300137458)FROM MOLELEKI EXTENSION 2 TAXI RANK LOAD,TURN LEFT INTO KGOTSO STREET,TURN LEFT INTO MERCURY AND VERNUS STREET DROP OFF AND LOAD,PROCEED STRAIGHT INTO BIERMAN STREET,PROCEED STRAIGHT AND JOIN BRICKFIELD STREET DROP OFF AND LOAD,PROCEED STRAIGHT AND JOIN LEONDALE ROAD DROP OFF AND LOAD,PROCEED STRAIGHT AND JOIN OSBORN ROAD,PROCEED STRAIGHT ANDN JOIN WERBER ROAD DROP OFF AND LOAD, PROCEED STRAIGHT IN TO PRESIDENT STREET DROP OFF AND LOAD,TURN RIGHT INTO JACK STREET DROP OFF AND LOAD,PROCEED STRAIGHT AND JOIN PARK ROAD DROP OFF AND LOAD, TURN RIGHT INTO RAILWAY STREET,TURN LEFT INTO GERMISTON STATION TAXI RANK DROP OFF AND LOAD.

RETURN ROUTE: FROM THE TAXI RANK TURN RIGHT INTO PLANTATION ROAD, TURN LEFT INTO RAILWAY STREET, TURN RIGHT INTO LINTON JONES, TURN LEFT INTO WERBER STREET, TURN RIGHT INTO OSBORN STREET, PROCEED STRAIGHT AND JOIN LEONDALE ROAD, PROCEED STRAIGHT AND JOIN BRICKFIELD STREET, STREET, TURN RIGHT INTO VERNUS STREET, TURN LEFT INTO MAMPAI STREET INTO MOLELEKI EXTENSION 2 TEMPORARY ALLOCATED TAXI RANK.

- 7.1.1.5 Katlehong & Tokoza (Germiston) (Origin), KATLEHONG KAPTA TAXI RANK (Destination) -GPEMM(KAPTA)1333(1205B01001OF00137453)FROM MAGAGULA HEIGHTS TAXI RANK INTO S. RINGANE STREET, TURN LEFT INTO M7(K146), TURN RIGHT INTO PALMRIDGE AVENUE THROUGH KWANELE TOWNSHIP, TURN LEFT INTO VENUS STREET, TURN RIGHT INTO KGOTSO STREET DROP/LOAD, TURN LEFT INTO NATALSPRUIT TAXI RANK DROP OFF AND LOAD AND RETURN BACK SAME ROUTE.
- 7.1.1.5 KATLEHONG KAPTA TAXI RANK (Origin), Nqutu Taxi Rank (Destination) -GPEMM(KAPTA)1325(10010F2001A010137432)FROM KATLEHONG HOSPITAL TAXI RANK LOAD, INTO KGOTSO STREET JOIN BLACK REEF ROAD, TURN LEFT INTO HEIDELBERG ROAD PICK UP POINTS AT MORENA BRIDGE RETURN WITH SAME ROAD (HEIDELBERG ROAD) ONTO N3 SOUTH FREEWAY ROAD, TURN LEFT INTO R23 BALFOUR ROAD, GREYLINGSTAD, STANDERTON, VOLKSRUST, TURN RIGHT INTO N11, TURN LEFT R34 UTRECHT ROAD PROCEED TO BLOOD RIVER, THROUGH NTABEBOMVU DROP AT KWA-GRACE PROCEED TO NQUTU TAXI RANK RETURN LOADING.
- 7.1.1.5 GERMISTON STATION MAIN TAXI RANK (Origin), Rondebult (Germiston) (Destination) -GPEMM(KAPTA)1310(1001N31205CT00137316)FROM GERMISTON STATION TAXI RANK LOAD, TURN LEFT INTO RAILWAY STREET, TURN RIGHT IMNO LINTON JONES STREET, TURN LEFT INTO VICTORIA ROAD, PROCEED STRAIGHT INTO ELSBURG ROAD DROP OFF AND LOAD, TURN LEFT INTO VOORTREKKER ROAD DROP OFF AND LOAD, TURN LEFT INTO DRUG STREET DROP OFF AND LOAD, TURN RIGHT INTO HEIDELBURG ROAD DROP OFF AND LOAD, PROCEED STRAIGHT INTO VEGIELAND DROP OFF AND LOAD, TURN RIGHT INTO SOUTH BOUNDARY, TURN LEFT INTO KAOKAO STREET, PROCEED STRAIGHT AND CROSS A LEVEL CROSSING INTO RONDEBULT TEMPORARY ALLOCATED TAXI RANK DROP OFF AND LOAD AND RETURN BACK SAME ROUTE TO GERMISTON STATION TAXI RANK.
- 7.1.1.6 GERMISTON STATION MAIN TAXI RANK (Origin), THITENG TAXI RANK (Destination) -GPEMM(KAPTA)1323(1001N31001SD00137312)FROM GERMISTON STATION TAXI RANK INTO PLANTATION STREET, TURN RIGHT INTO RAND ROAD, TURN LEFT INTO PARK ROAD JOIN JACK STREET, TURN RIGHT INTO MEYER STREET PROCEED STRAIGHT JOIN JOHAN RISSIK ROAD, TURN LEFT INTO SHAMROCK ROAD, TURN LEFT INTO CHURCHILL STREET JOIN MAIN STREET, TURN RIGHT INTO MAIN STREET JOIN GERMISTON/ EDENVALE STREET, TURN RIGHT INTO HERMAN STREET, TURN LEFT INTO SHALTON STREET, TURN RIGHT INTO SANDVALE JOIN BRABAZON ROAD, TURN LEFT TO ISANDO ROAD INTO ZUURFONTEIN ROAD PROCEED STRAIHGT TO TEMBISA SANGWENI TAXI AND RETURN.
- 7.1.1.6 KATLEHONG KAPTA TAXI RANK (Origin), NGUZA (Vosloorus) (Stopping Point 1), NGUZA (Vosloorus) (Destination) -GPEMM(KAPTA)1328A2(1001OF1351CF00137297)FROM ENOCH SONTONGA TAXI RANK LOAD, TURN LEFT INTO

SONTONGA ROAD, TURN LEFT INTO M7, TURN LEFT INTO KAUNDA ROAD, PROCEED STRAIGHT INTO MERCURY STREET, TURN RIGHT INTO MAHOADISA STREET DROP OFF AND LOAD, PROCEED TO NGANU ROAD DROP OFF AND LOAD, TURN LEFT INTO MAGODISA STREET, PROCEED TO NGUZA STREET TEMPORARY ALLOCATED TAXI RANK DROP OFF AND LOAD AND RETURN BACK SAME ROUTE TO KATHLEHONG HOSPITAL T AXI RANK.

- 7.1.1.6 GERMISTON STATION MAIN TAXI RANK (Origin), Spruitview (Germiston) (Destination) -GPEMM(KAPTA)1305(1001N31205C300137292)FROM GERMISTON PARK RANK LOAD AND PROCEED TO JACK STREET, KAHAN ROAD INTO M2, TURN LEFT INTO N3 SOUTH, TURN LEFT INTO LEONDALE ROAD TO PHUMULA DROP AND LOAD AT A TEMPORALY ALLOCATED RANK AND COME BACK WITH SAME ROAD TO SPRUITVIEW JOIN BRIECKFIELD ROAD, TURN RIGHT INTO O.P.J.SILUMA STREET, RIGHT INTO O.A.D. MAGAGULA CRESENT, U-TURNAND PROCEED WITH MAGAGULA, TURN LEFT INTO MOAGI STREET INTO SPRUITVIEW RETURN TO SPRUITVIEW SHOPPING CENTRE TAXI RANK DROP AND LOAD AND RETURN BACK SAME ROUTE TO GEMISTON PARK TAXI RANK.
- 7.1.1.6 Katlehong & Tokoza (Germiston) (Origin), ALBERTON DU PLESSIS TAXI RANK (Destination) -GPEMM(KAPTA)1306(1205B010010Q00137288)FROM CORNER VERNUS AND MERCURY STREET TEMPORARY ALLOCATED TAXI RANK(KATLEHONG SOUTH) LOAD, TURN LEFT INTO MERCURY STREET, PROCEED STRAIGHT INTO BRICKFIELD STREET DROP OFF AND LOAD, PROCEED STRAIGHT INTO LEONDALE ROAD, TURN LEFT INTO N3 NORTH, OFF RAMP INTO GRAY AVENUE, TURN LEFT INTO KRITZINGER ROAD, TURN LEFT INTO PIETER UYS STREET, TURN RIGHT INTO DU PLESSIS STREET, INTO ALBERTON DU PLESSIS TAXI RANK DROP OFF AND LOAD AND RETURN BACK SAME ROUTE TO CORNER VERNUS AND MERCURY STREET TEMPORARY ALLOCATED TAXI RANK(KATLEHONG SOUTH)
- 7.1.1.6 KATLEHONG KAPTA TAXI RANK (Origin), R543 (Piet Retief) (Destination) -GPEMM(KAPTA)1324(10010F1001N300137283)FROM NATALSPRUIT TAXI RANK INTO KGOTSO STREET JOIN BLACK REEF ROAD, TURN RIGHT INTO DEKEMA ROAD, TURN LEFT INTO OSBORN ROAD, TURN RIGHT INTO SOUTH RAND FREEWAY N17 EAST PROCEED STRAIGHT TO LEANDRA, KINROSS, TRICHARD, BETHAL, ERMELO, TURN RIGHT INTO N2, SHEEPMOOR, PUANBULT, DRIEFONTEIN, ISWEPE DROP AND LOAD, TO PIET RETIEF DROP AND LOAD, TURN LEFT INTO R543 TO MAHAMBA BOARDER INTO A TEMPORALY ALLOCATED RANK AND RETURN THE SAME ROUE COME BACK SAME ROUTE.
- 7.1.1.6 ZONKIZIZWE EXTENTION 2 (SUNRISE) TEMPORARY ALLOCATED TAXI RANK (Origin), GERMISTON STATION MAIN TAXI RANK (Destination) - GPEMM*KAPTA)1303A1(1000B31001N300138079)FROM ZONKIZIZWE EXTENSION 2(SUNRISE) TEMPORARY ALLOCATED TAXI RANK LOAD,PROCEED STRAIGHT INTO KHOTSO STREET,TURN LEFT INTO MERCURY STREET AND VERNUS STREET DROP OFF AND LOAD,PROCEED STRAIGHT INTO BIERMAN STREET,PROCEED STRAIGHT AND JOIN BRICKFIELD ROAD,PROCEED STRAIGHT AND JOIN LEONDALE ROAD DROP OFF AND LOAD,PROCEED STRAIGHT AND JOIN OSBORN ROAD DROP OFF AND LOAD,TURN RIGHT INTO OLIVIER ROAD,PROCEED STRAIGHT INTO VOORTREKKER STREET,TURN LEFT INTO ELSBURG ROAD DROP OFF AND LOAD,PROCEED STRAIGHT INTO MEYER STREET DROP OFF AND LOAD,TURN RIGHT INTO JACK STREET DROP OFF AND LOAD,PROCEED STRAIGHT AND JOIN PARK,TURN RIGHT INTO RAILWAY STREET TURN LEFT INTO GERMISTON STATION TAXI RANK DROP OFF AND LOAD.

RETURN ROUTE: FROM THE TAXI RANK TURN RIGHT INTO PLANTATION ROAD, TURN LEFT INTO RAILWAY STREET, TURN RIGHT INTO LINTON JONES, TURN LEFT INTO VICTORIA STREET, TURN LEFT INTO ELSBURG AND RETURN BACK THE SAME ROUTE TO KATLEHONG HOSPITAL TAXI RANK.

- 7.1.1.6 GERMISTON STATION MAIN TAXI RANK (Origin), Palmridge (Germiston) (Destination) -GPEMM(KAPTA)1318A1(1001N31205AW00137421)FROM GERMISTON STATION TAXI RANK, INTO PLANTATION STREET TURN RIGHT INTO RAND ROAD TURN LEFT INTO PARK ROAD JOIN JACK STREET, PROCEED STRAIGHT INTO KAHAN ROAD INTO M2 FREEWAY, TURN LEFT INTO N3 SOUTH JOIN N12 WEST, TURN LEFT INTO R26 TO VEREENIGING.TURN LEFT INTO M7 ROAD, TURN RIGHT INTO SONTONGA ROAD, TURN LEFT INTO CELTIS STREET, PROCEED STRAIGHT AND JOIN NAMHLANJE STREET, INTO SONWABO TEMPORARY ALLOCATED TAXI RANK.
- 7.1.1.6 GERMISTON STATION MAIN TAXI RANK (Origin), TSAKA TAXI RANK (Destination) -GPEMM(KAPTA)1321(1001N31001MP00137429)FROM GERMISTON TAXI RANK INTO PLANTATION ROAD, TURN RIGHT INTO RAND STREET, TURN LEFT INTO PARK ROAD JOIN JACK STREET, TURN RIGHT INTO MEYER STREET JOIN JOHAN RISSIK ROAD, TURN LEFT INTO SHAMROCK ROAD, TURN RIGHT INTO CHURCHILL ROAD JOIN MAIN ROAD, TURN RIGHT INTO GERMISTON ROAD, TURN RIGHT INTO HERMAN STREET R24 INDUSTRIAL AREA IN MEADOWDALE DROP AND LOAD, TURN LEFT INTO SHELTON AVENUE JOIN HARRIS ROAD, TURN RIGHT INTO VENDA ROAD, DROP OFF ALONG THE ROAD IN SEBENZA INDUSTRIES, TURN LEFT BUWBES STREET, TURN LEFT INTO TERRACE ROAD AND RIGHT INTO TSAKA TAXI RANK AND RETURN SAME ROUTE.

7.1.1.6 Natalspruit hospital (Kgotso Street) (Origin), GERMISTON STATION MAIN TAXI RANK (Destination) -GPEMM(KAPTA)1302(1000AH1001N300138893)FROM NATALSPRUIT HOSPITAL TAXI RANK LOAD, TURN LEFT INTO HOSPITAL STREET, TURN LEFT INTO KGOTSO STREET DROP OFF AND LOAD, PROCEED STRAIGHT INTO MASAKHANE STREET DROP OFF AND LOAD, PROCEED STRAIGHT INTO BLACK REEF ROAD, PROCEED STRAIGHT INTO WITS RIFLES DRIVE DROP OFF AND LOAD, PROCEED STRAGHT INTO RUSSEL ROAD DROP OFF AND LOAD, PROCEED STRAIGHT INTO LAKE ROAD DROP OFF AND LOAD, PROCEED STRAIGHT INTO JOUBERT STREET DROP OFF AND LOAD, TURN LEFT INTO MEYER STREET DROP OFF AND LOAD, TURN RIGHT INTO JACK STREET DROP OFF AND LOAD, TURN RIGHT INTO RAILWAY STREET DROP OFF AND LOAD, TURN LEFT INTO PLANTATION ROAD DROP OFF INTO GERMISTON STATION TAXI RANK DROP OFF AND LOAD.

RETURN ROUTE: FROM THE TAXI RANK TURN RIGHT INTO PLANTATION ROAD, TURN RIGHT INTO RAND ROAD, TURN LEFT INTO PARK ROAD, TURN LEFT INTO VICTORIA STREET, TURN RIGHT INTO GEORGE STREET, TURN LEFT INTO JOUBERT STREET AND RETURN BACK SAME ROUTE TO NATALSPRUIT HOSPITAL TAXI RANK.

- 7.1.1.6 Palmridge (Celtis Street & Palmridge Road) (Origin), JOHANNESBURG METRO MALL TAXI RANK (Destination) -GPEMM(KAPTA)1338(10009X1001RX10138836)FROM PALMRIDGE EXTENTION 6/7 (EMABHODINI) AT CORNER ESONTWENI STREETAND NAMHLANJE STREET, JOIN NAMHLANJE STREET, JOIN CELTIS STREET, TURN RIGHT INTO SONTONGA ROAD, TURN RIGHT INTO M7(K146) TO JOIN N12 NORTH TO STEELDALE. JOIN OLD HEIDELBURG ROAD VIA MARKET INTO M2 WEST. OFF INTO RISSIK ROAD, TURN LEFT INTO JEPPE STREET, TURN RIGHT AT WEST STREET INTO METRO MALL TAXI RANK DROP OFF AND LOAD. (JOINT VENTURE BETWEEN K.A.P.T.A. AND FARADAY TAXI ASSOCIATION). Operated by gata
- 7.1.1.7 Zonkesizwe (Zonkesizwe) (Origin), Natalspruit Station (Natalspruit Station) (Destination) -GPEMM(KAPTA)1332A1(1000A21000AL00138833)FROM ZONKIZIZWE EXTENSION 1, 2 AND 3 TAXI RANKS INTO FIRST AVENUE, JOIN CHAT STREET, TURRN RIGHT INTO MERCURY STREET, TURN LEFT INTO VENUS STREET, TURN RIGHT INTO SONTONGA ROAD, TURN RIGHT INTO HOSPITAL STREET TO NATALSPRUIT TAXI RANK DROP AND/ OR PROCEED WITH KGOTSO STREET, TURN LEFT INTO TSHABALALA STREET THROUGH MANDELA SECTION TO A TEMPORALY ALLOCATED TAXI RANK AT NATALSPRUIT STATION WITH INTERMEDIATE PICK UPS AND DROP OFFS AND RETURN SAME ROUTE.
- 7.1.1.7 Natalspruit hospital (Kgotso Street) (Origin), OAKMORE STATION TAXI RANK (Destination) -GPEMM(KAPTA)1327(1000AH1001K400138832)FROM NATALSPRUIT TAXI RANK INTO KGOTSO STREET JOIN BLACK REEF ROAD, TURN LEFT HEIDELBERG ROAD, TUN RIGHT INTO N3 NORTH FREEWAY, TURN RIGHT INTO N12 FREEWAY, AND TURN LEFT INTO R24 FREEWAY. TURN LEFT INTO BARBARA ROAD, TURN RIGHT INTO BARBAZON ROAD JOIN ANDRE GREYVENSTEIN ROAD, TURN LEFT INTO PREATORIA ROAD PROCEED THROUGH KEMPTON PARK ALONG PRETORIA ROAD M57, TURN LEFT INTO SAM MOLELE DRIVE SOUTH, TURN RIGHT INTO SAM MOLELE DRIVE EAST, TURN RIGHT INTO BRIAN MAZIBUKO DRIVE EAST AND TURN RIGHT INTO OAKMOOR STATION AND RETURN.
- 7.1.1.7 NATALSPRUIT HOSPITAL TAXI RANK IN KATLEHONG (Origin), ELANDSFONTEIN STATION TAXI RANK (Destination) - GPEMM(KAPTA)1316(10010F1000IP00137856)FROM NATALSPRUIT HOSPITAL TAXI RANK LOAD, IO KGOTSO STREET, BLACK REEF ROAD, PROCEED THROUGH DINWIDDLE INTO WITS RIFLES DRIVE INTO RUSSEL ROAD INTO LAKE ROAD, PROCEED INTO JOUBERT STREET, TURN LEFT AT PRESIDENT STREET, TURN LEFT INTO JOHAN RISSIK ROAD DROP AND LOAD, JOIN MAY DEE STREET, JOIN SHAMROCK TURN RIGHT INTO PRETORIA ROAD JOIN KRAFT STREET AND TURN LEFRT INTO ELANDSFONTEIN TAXI RANK DROP AND LOAD RETURN THE SAME ROUTE.
- 7.1.1.7 NATALSPRUIT HOSPITAL TAXI RANK IN KATLEHONG (Origin), SUNWARD PARK PICK' PAY TEMPORARY ALLOCATED TAXI RANK (Destination) - GPEMM(KAPTA)1309(1001L510022U00139166)FROM NATALSPRUIT HOSPITAL TAXI RANK LOAD, TURN LEFT INTO HOSPITAL STREET, TURN LEFT INTO KGOTSO STREET, PROCEED STRAIGHT INTO MASAKHANE STREET DROP OFF AND LOAD, PROCEED STRAIGHT AND JOIN BLACK REEF ROAD DROP OFF AND LOAD, TURN LEFT INTO NEDERVEEN ROAD DROP OFF AND LOAD, PROCEED STRAIGHT INTO VAN DYK ROAD, DROP OFF AND LOAD, TURN LEFT INTO HEIDELBURG ROAD, TURN RIGHT INTO KINGFISHER ROAD, TURN RIGHT INTO SUNWARD PARK PICK N' PAY DROP OFF AND LOAD AND RETRUN BACK SAME ROUTE TO NATALSPRUIT HOSPITAL TAXI RANK.
- 7.1.1.7 NATALSPRUIT HOSPITAL TAXI RANK IN KATLEHONG (Origin), ROETS (Vosloorus) (Destination) -GPEMM(KAPTA)1328A3(1001L51350X100139172)FROM NATALSPRUIT HOSPITAL TAXI RANK LOAD, TURN LEFT INTO HOSPITAL STREET, TURN RIGHT INTO SONTONGA STREET, TURN LEFT INTO VLAKPLAAS ROAD DROP OFF AND LOAD, PROCEED STRAIGHT INTO BARRY MARAIS DRIVE DROP OFF AND LOAD, TURN LEFT INTO MOKGAKWE STREET, TURN RIGHT INTO M.C BOTHA DRIVE, TURN LEFT INTO ROETS DRIVE DROP OFF AND

LOAD, TURN LEF TINTO NGUZA STREET TEMPORARY ALLOCATED TAXI RANK DROP OFF AND LOAD AND RETURN BACK SAME ROUTE TO KATHLEHONG HOSPITAL TAXI RANK.

- 7.1.1.7 Natalspruit hospital (Kgotso Street) (Origin), Piet Retief (Piet Retief) (Destination) -GPEMM(KAPTA)1324A1(1000AH8201I410139170)FROM NATALSPRUIT TAXI RANK INTO KGOTSO STREET JOIN BLACK REEF ROAD, TURN RIGHT INTO DEKEMA ROAD, TURN LEFT INTO OSBORN ROAD, TURN RIGHT INTO SOUTH RAND FREEWAY N17 EAST PROCEED STRAIGHT TO LEANDRA, KINROSS, TRICHARD, BETHAL, ERMELO, TURN RIGHT INTO R65 TO AMSTERDAM DROP AND LOAD, TURN RIGHT INTO R33 TURN LEFT INTO N2 TO PIET RETIEF DROP AND LOAD, AND RETURN SAME ROUTE TO KATHLEHONG HOSPITAL TAXI RANK.
- 7.1.1.7 ZONKIZIZWE EXTENTION 2 (SUNRISE) TEMPORARY ALLOCATED TAXI RANK (Origin), GERMISTON STATION MAIN TAXI RANK (Destination) - GPEMM(KAPTA)1304A1(1000B31001N300138073)FROM ZONKIZIZWE EXTENSION 2(SUNRISE) TEMPORARY ALLOCATED TAXI RANK LOAD,PROCEED STRAIGHT INTO KHOTSO STREET,TURN RIGHT INTO MERCURY STREET AND VERNUS STREET DROP OFF AND LOAD,PROCEED STRAIGHT INTO BIERMAN STREET,PROCEED STRAIGHT AND JOIN BRICKFIELD STREET DROP OFF AND LOAD,PROCEED STRAIGHT AND JOIN LEONDALE ROAD DROP OFF AND LOAD,TURN LEFT INTO HEIDELBURG ROAD,TURN LEFT INTO NEDERVEEN ROAD,TURN RIGHT IN TO BLACK REEF ROAD DROP OFF LOAD,TURN RIGHT INTO DEKEMA ROAD DROP OFF AND LOAD,TURN LEFT INTO SHEFFIELD STREET DROP OFF AND LOAD,TURN LEFT INTO GUTHRIE STREET,TURN RIGHT INTO DRUG STREET DROP OFF AND LOAD,TURN LEFT INTO STREET,TURN RIGHT INTO ELSBURG ROAD,PROCEED STRAIGHT INTO SIMON BEKKER STREET DROP OFF AND LOAD,TURN LEFT INTO COLINWADE STREET DROP OFF AND LOAD ALONG THE ROUTE,TURN LEFT INTO LINTON JONES ROAD DROP OFF AND LOAD,TURN LEFT INTO STREET DROP OFF AND LOAD,TURN LEFT INTO COLINWADE STREET DROP OFF AND LOAD ALONG THE ROUTE,TURN LEFT INTO LINTON JONES ROAD DROP OFF AND LOAD,TURN LEFT INTO STREET DROP OFF AND LOAD,TURN LEFT INTO COLINWADE STREET DROP OFF AND LOAD ALONG THE ROUTE,TURN LEFT INTO LINTON JONES ROAD DROP OFF AND LOAD,TURN LEFT INTO STREET DROP OFF AND LOAD,TURN LEFT INTO COLINWADE STREET DROP OFF AND LOAD ALONG THE ROUTE,TURN LEFT INTO LINTON JONES ROAD DROP OFF AND LOAD,TURN LEFT INTO RAILWAY STREET INTO GERMISTON STATION TAXI RANK DROP OFF AND LOAD.

RETURN ROUTE: FROM THE TAXI RANK, TURN LEFT INTO RAILWAY STREET, TURN RIGHT INTO LINTON JONES, TURN RIGHT INTO COLLINWADE STREET, AND RETURN BACK SAME ROUTE TO MOLELEKI EXTENSION 2 TEMPORARY ALLOCATED TAXI RANK.

- 7.1.1.7 NATALSPRUIT HOSPITAL TAXI RANK IN KATLEHONG (Origin), MAIN REEF (Primrose) (Destination) -GPEMM(KAPTA)1311(10010F136FX700137842)FROM NATALSPRUIT HOSPITAL TAXI RANK LOAD, TURN LEFT INTO KGOTSO STREET, PROCEED STRAIGHT INTO MASAKHANE STREET PROCEED STRAIGHT INTO BLACK REEF ROAD,PROCEED STRAIGHT INTO WITS RIFLES DRIVE,PROCEED STRAIGHT INTO RUSSEL ROAD,TURN LEFT INTO RAND AIRPORT ROAD DROP OFF AND LOAD,TURN RIGHT INTO POWER STREET DROP OFF AND LOAD,TURN LEFT INTO LAKE ROAD DROP OFF AND LOAD,PROCEED STRAIGHT INTO REFINERY ROAD,TURN LEFT INTO BARLOW STREET,DROP OFF AND LOAD,PROCEED STRAIGHT INTO REFINERY ROAD,TURN LEFT INTO BARLOW STREET,DROP OFF AND LOAD,PROCEED STRAIGHT INTO NASMITH AVENUE DROP OFF AND LOAD,PROCEED STRAIGHT INTO JUPITER STREET, TURN RIGHT INTO LOWER GERMISTON ROAD DROP OFF AND LOAD,TURN LEFT INTO MAIN REEF ROAD DROP OFF AND LOAD,TURN RIGHT INTO CLEVELAND ROAD DRO OFF ADN LOAD,TURN RIGHT INTO JULES STREET,PROCEED STRAIGHT INTO GELDENHUIS ROAD,PROCEED STRAIGHT INTO CYDONIA ROAD DROP OFF AND LOAD,RETURN BACK SAME ROUTE UNTIL MAIN REEF ROAD TEMPORARY ALLOCATED TAXI RANK DROP OFF AND LOAD AND RETURN BACK SAME ROUTE TO NATALSPSRUIT HOSPITAL TAXI RANK.
- 7.1.1.7 SONTONGA TEMPORARY TAXI RANK (KATLEHONG) CNR. M7 & SONTONGA STR. (Origin), ELS PARK TEMP. ALLOCATEDTAXI RANK (Destination) - GPEMM(KAPTA)1309A1(13502710022U00138108)FROM SONTONGA STREET TEMPORARY ALLOCATED TAXI RANK CORNER M7 AND SONTONGA STREET LOAD, TURN LEFT INTO HOSPITAL STREET, TURN LEFT INTO KGOTSO STREET, PROCEED STRAIGHT INTO MASAKHANE STREET WITH DROP OFFS AND PICK UPS , PROCEED STRAIGHT AND JOIN BLACK REEF ROADTURN LEFT AT NEDERVEEN ROAD DROP OFF AND PICK UP , PROCEED STRAIGHT INTO VAN DYK ROAD , DROP OFF AND PICK UP, TURN LEFT INTO HIEDELBURG ROAD, TURN RIGHT INTO KING FISHER ROAD, TURN RIGHT INTO SUNWARD PARK PICK N' PAY DROP OFF AND LOAD AND RETURN THE SAME ROUTETO NATAL SPRUIT HOSPITAL TAXI RANK.
- 7.1.1.7 NATALSPRUIT HOSPITAL TAXI RANK IN KATLEHONG (Origin), NGUZA (Vosloorus) (Destination) -GPEMM(KAPTA)1328A1(1001L51351CF00138831)FROM NATALSPRUIT HOSPITAL TAXI RANK LOAD, TURN LEFT INTO HOSPITAL STREET, TURN RIGHT INTO SONTONGA STREET, TURN LEFT INTO VLAKPLAAS ROAD DROP OFF AND LOAD, PROCEED STRAIGHT AND JOIN BARRY MARAIS ROAD, TURN LEFT INTO MOKGAKO STREET, TURN LEFT INTO HATTINGH DRIVE, TURN LEFT INTO M.C. BOTHA DRIVE DROP OFF AND LOAD, TURN LEFT INTO SAM SEKOATI STREET DROP OFF AND LOAD, PROCEED STRAIGHT AND TURN LEFT INTO SITHOHIMELA STREET DEROP OFF AND LOAD, TURN RIGHT INTO NGUZA STREET TEMPORARY ALLOCATED TAXI RANK DROP OFF AND LOAD AND RETURN BACK SAME ROUTE TO KATHLEHONG HOSPITAL TAXI RANK.
- 7.1.1.8 NATALSPRUIT HOSPITAL TAXI RANK IN KATLEHONG (Origin), LEONDALE (Spruitview) (Destination) -GPEMM(KAPTA)1328A7(1001L51350ZG00138830)FROM NATALSPRUIT HOSPITAL TAXI RANK LOAD, TURN LEFT INTO HOSPITAL STREET, TURN RIGHT INTO SONTONGA ROAD DROP LOAD THROUGH THE FOLLOWING SECTIONS; MOTSAMAI, MOPEDI, PHAKE, PHOKO, PHADIMA, TURN LEFT INTO VLAKPLAAS ROAD, TURN LEFT 20

INTO BRICKFIELD ROAD, TURN LEFT INTO TSAKA STREET, TURN RIGHT INTO O.A.D. MAGAGULA STREET, PROCEED STRAIGHT WITH MAGAGULA DROP OFF AND LOAD TO SPRUITVIEW GARDENS U-TURN AND TURN LEFT INTO O.P.J. SILUMA DRIVE PROCEED AND JOIN MOAGI STREET, PROCEED STRAIGHT INTO LEONDALE SHOPPING COMPLEX DROP OFF AND LOAD, TURN RIGHT NTO BRICKFIELD ROAD, JOIN LEONDALE ROAD, DROP OFF AND LOAD, TURN RIGHT INTO NOLUTANDO STREET, DROP AND LOAD, PROCEED TO MARBLETON INTO A TEMPORARY ALLOCATED TAXI RANK DROP OFF AND LOAD AND RETURN BACK SAME ROUTE TO KATLEHONG HOSPITAL TAXI RANK.

7.1.1.8 Sunrise(Katlehong) (Sunrise(Katlehong)) (Origin), JOHANNESBURG METRO MALL TAXI RANK (Destination) -GPEMM(KAPTA)1313A1(1000B31001RW10138093)FROM ZONKIZIZWE EXT.2 TEMPORARY ALLOCATED TAXI RANK(SUNRISE) LOAD, PROCEED STRAIGHT AND JOIN KGOTSO STREET, TURN RIGHT INTO MERCURY STREET DROP OFF AND LOAD CORNER MERCURY AND VERNUS STREET, PROCEED STRAIGHT AND JOIN BRICKFIELD STREET, PROCEED STRAIGHT INTO LEONDALE ROAD, PROCEED STRAIGHT INTO M2 EAST, OFF RAMP INTO RISSIK STREET DROP OFF, TURN LEFT INTO JEPPE STREET, PROCEED STRAIGHT INTO SAUER STREET DROP OFF, TURN LEFT INTO PIM STREET, INTO BREE TAXI RANK DROP OFF AND LOAD.

RETURN ROUTE:FROM BREE TAXI RANK,PROCEED STRAIGHT INTO PIM STREET,TURN LEFT INTO WEST STREET,TURN LEFT INTO BREE STREET,PROCEED STRAIGHT AND TURN LEFT INTO END ,TURN RIGHT INTO ROCKEY STREET,TURN RIGHT INTO SIVE WRIGHT STREET,PROCEED STRAIGHT INTO M2 EAST AND RETURN BACK SAME ROUTE TO SONTONGA MALL TAXI RANK.

- 7.1.1.8 NATALSPRUIT HOSPITAL TAXI RANK IN KATLEHONG (Origin), DUDUZA BLUEGUM VIEW TEMPORARY ALLOCATED TAXI RANK (Destination) - GPEMM(KAPTA)1317(10010F10010800137829)FROM NATALSPRUIT HOSPITAL TAXI RANK LOAD, TURN LEFT INTO HOSPITAL ROAD, AND TURN RIGHT INTO SONTONGA ROAD, TURN LEFT INTO THUTONG STREET, TURN LEFT INTO BIERMAN ROAD, PROCEED STRAIGHT AND JOIN SEFOLO STREET, AND PROCEED STRAIGHT AND RIGHT INTO MOKGAKO STREET, TURN LEFT INTO M.C. BOTHA STREET DROP OFF AND LOAD AT LESEDI SHOPPING CENTRE AND TURN RIGHT INTO BARRY MARAIS ROAD, TURN RIGHT INTO GOLD SPOT TEMPORARY ALLOCATED TAXI RANK DROP OFF AND LOAD, TURN LEFT INTO BARRY MARAIS ROAD, TURN RIGHT INTO R103 PROCEED STRAIGHT AND TURN RIGHT INTO DIANA ROAD, PROCEED AND TURN RIGHT INTO R550 ALBERTON ROAD, TURN LEFT INTO SONNERSTRAAL STREET,INTO DUDUZA BLUE GUM VIEW TEMPORARY ALLOCATED TAXI RANK DROP OFF AND LOAD AND RETURN BACK SAME ROUTE TO NATALSPRUIT HOSPITAL TAXI RANK.
- 7.1.1.8 MPHIKE STREET TEMPORARY TAXI RANK (KATLEHONG) (Origin), GERMISTON STATION MAIN TAXI RANK (Destination) - GPEMM(KAPTA)1301.A4(1352C11001N300139601)FROM MPHIKE TEMPORARY ALLOCATED TAXI RANK LOAD,TURN LEFT INTO SONTONGA STREET LOAD,TURN RIGHT INTO MASAKHANE STREET,DROP OFF AND LOAD,PROCEED STRAIGHT INTO BLACK REEF ROAD,PROCEED STRAIGHT INTO WITS RIFLES DRIVE DROP OFF AND LOAD,PROCEED STRAIGHT INTO RUSSEL ROAD DROP OFF AND LOAD,PROCEED STRAIGHT INTO LAKE ROAD DROP OFF AND LOAD DROP OFF AND LOAD,PROCEED STRAIGHT INTO JOUBERT STREET DROP OFF AND LOAD,TURN LEFT INTO MEYER STREET DROP OFF AND LOAD,TURN RIGHT INTO PARK STREET DROP OFF AND LOAD,TURN RIGHT INTO RAILWAY STREET DROP OFF AND LOAD,TURN LEFT INTO PLANTATION ROAD DROP OFF INTO GERMISTON STATION TAXI RANK DROP OFF AND LOAD.

RETURN ROUTE: FROM THE TAXI RANK TURN RIGHT INTO PLANTATION ROAD, TURN RIGHT INTO RAND ROAD, TURN LEFT INTO PARK ROAD, TURN LEFT INTO VICTORIA STREET, TURN RIGHT INTO GEORGE STREET, TURN LEFT INTO JOUBERT STREET AND RETURN BACK SAME ROUTE TO NATALSPRUIT HOSPITAL TAXI RANK.

ALTERNATIVE RETURN ROUTE: FROM THE TAXI RANK TURN RIGHT INTO PLANTATION ROAD, TURN LEFT INTO RAILWAY STREET, TURN RIGHT INTO OOSTHUIZEN STREET OR LINTON JONES STREET, PROCEED STRAIGHT AND JOIN POWER STREET, TURN LEFT INTO JOUBERT STREET AND RETURN BACK SAME ROUTE TO NATALSPRUIT HOSPITAL TAXI RANK.

7.1.1.8 Natalspruit hospital (Kgotso Street) (Origin), GERMISTON STATION MAIN TAXI RANK (Destination) -GPEMM(KAPTA)1302(1000AH1001N300138893)FROM NATALSPRUIT HOSPITAL TAXI RANK LOAD, TURN LEFT INTO HOSPITAL STREET, TURN LEFT INTO KGOTSO STREET DROP OFF AND LOAD, PROCEED STRAIGHT INTO MASAKHANE STREET DROP OFF AND LOAD, PROCEED STRAIGHT INTO BLACK REEF ROAD, PROCEED STRAIGHT INTO WITS RIFLES DRIVE DROP OFF AND LOAD, PROCEED STRAGHT INTO RUSSEL ROAD DROP OFF AND LOAD, PROCEED STRAIGHT INTO LAKE ROAD DROP OFF AND LOAD, PROCEED STRAIGHT INTO JOUBERT STREET DROP OFF AND LOAD, TURN LEFT INTO MEYER STREET DROP OFF AND LOAD, TURN RIGHT INTO JACK STREET DROP OFF AND LOAD, TURN RIGHT INTO RAILWAY STREET DROP OFF AND LOAD, TURN LEFT INTO PLANTATION ROAD DROP OFF INTO GERMISTON STATION TAXI RANK DROP OFF AND LOAD.

RETURN ROUTE: FROM THE TAXI RANK TURN RIGHT INTO PLANTATION ROAD, TURN RIGHT INTO RAND ROAD, TURN LEFT INTO PARK ROAD, TURN LEFT INTO VICTORIA STREET, TURN RIGHT INTO GEORGE STREET, TURN LEFT INTO JOUBERT STREET AND RETURN BACK SAME ROUTE TO NATALSPRUIT HOSPITAL TAXI RANK.

- 7.1.1.8 Palmridge (Celtis Street & Palmridge Road) (Origin), JOHANNESBURG METRO MALL TAXI RANK (Destination) -GPEMM(KAPTA)1338(10009X1001RX10138836)FROM PALMRIDGE EXTENTION 6/7 (EMABHODINI) AT CORNER ESONTWENI STREETAND NAMHLANJE STREET, JOIN NAMHLANJE STREET, JOIN CELTIS STREET, TURN RIGHT INTO SONTONGA ROAD, TURN RIGHT INTO M7(K146) TO JOIN N12 NORTH TO STEELDALE. JOIN OLD HEIDELBURG ROAD VIA MARKET INTO M2 WEST. OFF INTO RISSIK ROAD, TURN LEFT INTO JEPPE STREET, TURN RIGHT AT WEST STREET INTO METRO MALL TAXI RANK DROP OFF AND LOAD. (JOINT VENTURE BETWEEN K.A.P.T.A. AND FARADAY TAXI ASSOCIATION). Operated by gata
- 7.1.1.8 Zonkesizwe (Zonkesizwe) (Origin), Natalspruit Station (Natalspruit Station) (Destination) -GPEMM(KAPTA)1332A1(1000A21000AL00138833)FROM ZONKIZIZWE EXTENSION 1, 2 AND 3 TAXI RANKS INTO FIRST AVENUE, JOIN CHAT STREET, TURRN RIGHT INTO MERCURY STREET, TURN LEFT INTO VENUS STREET, TURN RIGHT INTO SONTONGA ROAD, TURN RIGHT INTO HOSPITAL STREET TO NATALSPRUIT TAXI RANK DROP AND/ OR PROCEED WITH KGOTSO STREET, TURN LEFT INTO TSHABALALA STREET THROUGH MANDELA SECTION TO A TEMPORALY ALLOCATED TAXI RANK AT NATALSPRUIT STATION WITH INTERMEDIATE PICK UPS AND DROP OFFS AND RETURN SAME ROUTE.
- 7.1.1.8 Natalspruit hospital (Kgotso Street) (Origin), OAKMORE STATION TAXI RANK (Destination) -GPEMM(KAPTA)1327(1000AH1001K400138832)FROM NATALSPRUIT TAXI RANK INTO KGOTSO STREET JOIN BLACK REEF ROAD, TURN LEFT HEIDELBERG ROAD, TUN RIGHT INTO N3 NORTH FREEWAY, TURN RIGHT INTO N12 FREEWAY, AND TURN LEFT INTO R24 FREEWAY. TURN LEFT INTO BARBARA ROAD, TURN RIGHT INTO BARBAZON ROAD JOIN ANDRE GREYVENSTEIN ROAD, TURN LEFT INTO PREATORIA ROAD PROCEED THROUGH KEMPTON PARK ALONG PRETORIA ROAD M57, TURN LEFT INTO SAM MOLELE DRIVE SOUTH, TURN RIGHT INTO SAM MOLELE DRIVE EAST, TURN RIGHT INTO BRIAN MAZIBUKO DRIVE EAST AND TURN RIGHT INTO OAKMOOR STATION AND RETURN.
- 7.1.1.8 NATALSPRUIT HOSPITAL TAXI RANK IN KATLEHONG (Origin), NGUZA (Vosloorus) (Destination) -GPEMM(KAPTA)1328A1(1001L51351CF00138831)FROM NATALSPRUIT HOSPITAL TAXI RANK LOAD, TURN LEFT INTO HOSPITAL STREET, TURN RIGHT INTO SONTONGA STREET, TURN LEFT INTO VLAKPLAAS ROAD DROP OFF AND LOAD, PROCEED STRAIGHT AND JOIN BARRY MARAIS ROAD, TURN LEFT INTO MOKGAKO STREET, TURN LEFT INTO HATTINGH DRIVE, TURN LEFT INTO M.C. BOTHA DRIVE DROP OFF AND LOAD, TURN LEFT INTO SAM SEKOATI STREET DROP OFF AND LOAD, PROCEED STRAIGHT AND TURN LEFT INTO SITHOHIMELA STREET DEROP OFF AND LOAD, TURN RIGHT INTO NGUZA STREET TEMPORARY ALLOCATED TAXI RANK DROP OFF AND LOAD AND RETURN BACK SAME ROUTE TO KATHLEHONG HOSPITAL TAXI RANK.
- 7.1.1.8 NATALSPRUIT HOSPITAL TAXI RANK IN KATLEHONG (Origin), LEONDALE (Spruitview) (Destination) -GPEMM(KAPTA)1328A7(1001L51350ZG00138830)FROM NATALSPRUIT HOSPITAL TAXI RANK LOAD, TURN LEFT INTO HOSPITAL STREET, TURN RIGHT INTO SONTONGA ROAD DROP LOAD THROUGH THE FOLLOWING SECTIONS; MOTSAMAI, MOPEDI, PHAKE, PHOKO, PHADIMA, TURN LEFT INTO VLAKPLAAS ROAD, TURN LEFT INTO BRICKFIELD ROAD, TURN LEFT INTO TSAKA STREET, TURN RIGHT INTO O.A.D. MAGAGULA STREET, PROCEED STRAIGHT WITH MAGAGULA DROP OFF AND LOAD TO SPRUITVIEW GARDENS U-TURN AND TURN LEFT INTO O.P.J. SILUMA DRIVE PROCEED AND JOIN MOAGI STREET, PROCEED STRAIGHT INTO LEONDALE SHOPPING COMPLEX DROP OFF AND LOAD,TURN RIGHT NTO BRICKFIELD ROAD, JOIN LEONDALE ROAD,DROP OFF AND LOAD, TURN RIGHT INTO NOLUTANDO STREET, DROP AND LOAD, PROCEED TO MARBLETON INTO A TEMPORARY ALLOCATED TAXI RANK DROP OFF AND LOAD AND RETURN BACK SAME ROUTE TO KATLEHONG HOSPITAL TAXI RANK.
- 7.1.1.9 Sunrise(Katlehong) (Sunrise(Katlehong)) (Origin), JOHANNESBURG METRO MALL TAXI RANK (Destination) -GPEMM(KAPTA)1313A1(1000B31001RW10138093)FROM ZONKIZIZWE EXT.2 TEMPORARY ALLOCATED TAXI RANK(SUNRISE) LOAD, PROCEED STRAIGHT AND JOIN KGOTSO STREET,TURN RIGHT INTO MERCURY STREET DROP OFF AND LOAD CORNER MERCURY AND VERNUS STREET,PROCEED STRAIGHT AND JOIN BRICKFIELD STREET,PROCEED STRAIGHT INTO LEONDALE ROAD,PROCEED STRAIGHT INTO M2 EAST,OFF RAMP INTO RISSIK STREET DROP OFF,TURN LEFT INTO JEPPE STREET,PROCEED STRAIGHT INTO SAUER STREET DROP OFF,TURN LEFT INTO PIM STREET,INTO BREE TAXI RANK DROP OFF AND LOAD.

RETURN ROUTE:FROM BREE TAXI RANK,PROCEED STRAIGHT INTO PIM STREET,TURN LEFT INTO WEST STREET,TURN LEFT INTO BREE STREET,PROCEED STRAIGHT AND TURN LEFT INTO END ,TURN RIGHT INTO ROCKEY STREET,TURN RIGHT INTO SIVE WRIGHT STREET,PROCEED STRAIGHT INTO M2 EAST AND RETURN BACK SAME ROUTE TO SONTONGA MALL TAXI RANK.

7.1.1.9 Zonkesizwe (Zonkesizwe) (Origin), Natalspruit Station (Natalspruit Station) (Destination) -GPEMM(KAPTA)1332(1000A21000AL00138085)FROM ZONKIZIZWE EXTENSION 1, 2 AND 3 TAXI RANKS INTO

FIRST AVENUE, JOIN CHAT STREET, TURRN RIGHT INTO MERCURY STREET, TURN LEFT INTO VENUS STREET, TURN RIGHT INTO SONTONGA ROAD, TURN RIGHT INTO HOSPITAL STREET TO NATALSPRUIT TAXI RANK DROP AND/ OR PROCEED WITH KGOTSO STREET, TURN LEFT INTO TSHABALALA STREET THROUGH MANDELA SECTION TO A TEMPORALY ALLOCATED TAXI RANK AT NATALSPRUIT STATION WITH INTERMEDIATE PICK UPS AND DROP OFFS AND RETURN SAME ROUTE.

7.1.1.9 ZONKIZIZWE EXTENTION 2 (SUNRISE) TEMPORARY ALLOCATED TAXI RANK (Origin), GERMISTON STATION MAIN TAXI RANK (Destination) - GPEMM(KAPTA)1307(1000B31001N300138081)FROM ZONKIZIZWE EXTENSION 2 (SUNRISE) KATLEHONG SOUTH LOAD,TURN RIGHT INTO MERCURY STREET DROP OFF AND LOAD CORNER OF VERNUS STREET AND MERCURY STREET,PROCEED STRAIGHT INTO BRICKFIELD STREET,TURN LEFT INTO N3,OFF RAMP INTO M2 EAST,TURN LEFT INTO REFINERY STREET,TURN LEFT INTO SHALAND STREET DROP OFF AND LOAD,RETURN BACK TO REFINERY STREET,TURN LEFT INTO JACK STREET,PROCEED STRAIGHT INTO PARK STREET,TURN RIGHT INTO RAILWAY STREET,TURN RIGHT INTO PLANTATION STREET INTO GERMISTON STATION TAXI RANK DROP OFF AND LOAD.

RETURN ROUTE: FROM THE TAXI RANK TURN RIGHT INTO PLANTATION ROAD, TURN RIGHT INTO RAND ROAD, TURN LEFT INTO PARK ROAD, PROCEED STRAIGHT INTO JACK STREET, PROCEED STRAIGHT INTO M2 WEST, PROCED STRAIGHT INTO N3 SOUTH AND RETURN BACK SAME ROUTE TO ZONKIZIZWE EXTENSION 2 (SUNRISE)KATLEHONG SOUTH.

7.1.1.9 ZONKIZIZWE EXTENTION 2 (SUNRISE) TEMPORARY ALLOCATED TAXI RANK (Origin), GERMISTON STATION MAIN TAXI RANK (Destination) - GPEMM*KAPTA)1303A1(1000B31001N300138079)FROM ZONKIZIZWE EXTENSION 2(SUNRISE) TEMPORARY ALLOCATED TAXI RANK LOAD,PROCEED STRAIGHT INTO KHOTSO STREET,TURN LEFT INTO MERCURY STREET AND VERNUS STREET DROP OFF AND LOAD,PROCEED STRAIGHT INTO BIERMAN STREET,PROCEED STRAIGHT AND JOIN BRICKFIELD ROAD,PROCEED STRAIGHT AND JOIN LEONDALE ROAD DROP OFF AND LOAD,PROCEED STRAIGHT AND JOIN OSBORN ROAD DROP OFF AND LOAD,TURN RIGHT INTO OLIVIER ROAD,PROCEED STRAIGHT INTO VOORTREKKER STREET,TURN LEFT INTO ELSBURG ROAD DROP OFF AND LOAD,PROCEED STRAIGHT INTO MEYER STREET DROP OFF AND LOAD,TURN RIGHT INTO JACK STREET DROP OFF AND LOAD,PROCEED STRAIGHT AND JOIN PARK,TURN RIGHT INTO RAILWAY STREET TURN LEFT INTO GERMISTON STATION TAXI RANK DROP OFF AND LOAD.

RETURN ROUTE: FROM THE TAXI RANK TURN RIGHT INTO PLANTATION ROAD, TURN LEFT INTO RAILWAY STREET, TURN RIGHT INTO LINTON JONES, TURN LEFT INTO VICTORIA STREET, TURN LEFT INTO ELSBURG AND RETURN BACK THE SAME ROUTE TO KATLEHONG HOSPITAL TAXI RANK.

7.1.1.9 ZONKIZIZWE EXTENTION 2 (SUNRISE) TEMPORARY ALLOCATED TAXI RANK (Origin), GERMISTON STATION MAIN TAXI RANK (Destination) - GPEMM(KAPTA)1304A1(1000B31001N300138073)FROM ZONKIZIZWE EXTENSION 2(SUNRISE) TEMPORARY ALLOCATED TAXI RANK LOAD,PROCEED STRAIGHT INTO KHOTSO STREET,TURN RIGHT INTO MERCURY STREET AND VERNUS STREET DROP OFF AND LOAD,PROCEED STRAIGHT INTO BIERMAN STREET,PROCEED STRAIGHT AND JOIN BRICKFIELD STREET DROP OFF AND LOAD,PROCEED STRAIGHT AND JOIN LEONDALE ROAD DROP OFF AND LOAD,TURN LEFT INTO HEIDELBURG ROAD,TURN LEFT INTO NEDERVEEN ROAD,TURN RIGHT IN TO BLACK REEF ROAD DROP OFF LOAD,TURN RIGHT INTO DEKEMA ROAD DROP OFF AND LOAD,TURN LEFT INTO SHEFFIELD STREET DROP OFF AND LOAD,TURN LEFT INTO GUTHRIE STREET,TURN RIGHT INTO DRUG STREET DROP OFF AND LOAD,TURN LEFT INTO STREET,TURN RIGHT INTO ELSBURG ROAD,PROCEED STRAIGHT INTO SIMON BEKKER STREET DROP OFF AND LOAD,TURN LEFT INTO COLINWADE STREET DROP OFF AND LOAD ALONG THE ROUTE,TURN LEFT INTO LINTON JONES ROAD DROP OFF AND LOAD,TURN LEFT INTO RAILWAY STREET INTO GERMISTON STATION TAXI RANK DROP OFF AND LOAD.

RETURN ROUTE: FROM THE TAXI RANK, TURN LEFT INTO RAILWAY STREET, TURN RIGHT INTO LINTON JONES, TURN RIGHT INTO COLLINWADE STREET, AND RETURN BACK SAME ROUTE TO MOLELEKI EXTENSION 2 TEMPORARY ALLOCATED TAXI RANK.

- 7.1.1.9 NATALSPRUIT HOSPITAL TAXI RANK IN KATLEHONG (Origin), ZONE 7 / SILUMA TEMP. ALLOCATED TAXI RANK (Destination) - GPEMM(KAPTA)1328A6(1001OF134ZRN00137889)FROM NATALSPRUIT HOSPITAL TAXI RANK LOAD, TURN LEFT INTO HOSPITAL STREET, TURN RIGHT INTO SONTONGA ROAD DROP LOAD THROUGH THE FOLLOWING SECTIONS; MOTSAMAI, MOPEDI, PHAKE, PHOKO, PHADIMA, MOSELIKI, MOFOKENG, MOKOENA, MONISE, RAMOKOPI EAST, RAMOKONOPI WEST, DIKOLE, MOLELEKI, AP KHUMALO, SILUMA, KATLEHONG GARDENS, DROP AND LOAD INTO A TEMPORARY ALLOCATED TAXI RANK AND RETURN SAME ROUTE.
- 7.1.1.9 KATLEHONG KAPTA TAXI RANK (Origin), MASAKHANE (Katlehong & Tokoza) (Destination) -GPEMM(KAPTA)1328(10010F1352C100137887)FROM NATALSPRUIT HOSPITAL TAXI RANK LOAD, TURN LEFT INTO HOSPITAL STREET, TURN RIGHT INTO MASAKHANE ROAD DROP AND LOAD THROUGH THE FOLLOWING SECTIONS; THWALA, NGEMA, GOBA, NCALA, MAVIMBELA, ZUMA, RADEBE, SALI AND MNGADI AND PROCEED TO KWESINE TEMPORALY ALLOCATED RANK AND RETURN SAME ROUTE

7.1.1.9 NATALSPRUIT HOSPITAL TAXI RANK IN KATLEHONG (Origin), GERMISTON STATION MAIN TAXI RANK (Destination) - GPEMM(KAPTA)1301(10010F1001N300137880)FROM NATALSPRUIT HOSPITAL TAXI RANK LOAD, TURN LEFT INTO HOSPITAL STREET, TURN LEFT INTO KGOTSO STREET DROP OFF AND LOAD,PROCEED STRAIGHT INTO MASAKHANE STREET DROP OFF AND LOAD,PROCEED STRAIGHT INTO BLACK REEF ROAD, PROCEED STRAIGHT INTO WITS RIFLES DRIVE DROP OFF AND LOAD,PROCEED STRAGHT INTO RUSSEL ROAD DROP OFF AND LOAD,PROCEED STRAIGHT INTO RUSSEL STRAIGHT INTO JOUBERT STREET DROP OFF AND LOAD,TURN LEFT INTO MEYER STREET DROP OFF AND LOAD,TURN RIGHT INTO JACK STREET DROP OFF AND LOAD,TURN RIGHT INTO RAILWAY STREET DROP OFF AND LOAD,TURN LEFT INTO PLANTATION ROAD DROP OFF INTO GERMISTON STATION TAXI RANK DROP OFF AND LOAD.

RETURN ROUTE: FROM THE TAXI RANK TURN RIGHT INTO PLANTATION ROAD, TURN RIGHT INTO RAND ROAD, TURN LEFT INTO PARK ROAD, TURN LEFT INTO VICTORIA STREET, TURN RIGHT INTO GEORGE STREET, TURN LEFT INTO JOUBERT STREET AND RETURN BACK SAME ROUTE TO NATALSPRUIT HOSPITAL TAXI RANK.

ALTERNATIVE RETURN ROUTE: FROM THE TAXI RANK TURN RIGHT INTO PLANTATION ROAD, TURN LEFT INTO RAILWAY STREET, TURN RIGHT INTO OOSTHUIZEN STREET OR LINTON JONES STREET, PROCEED STRAIGHT AND JOIN POWER STREET, TURN LEFT INTO JOUBERT STREET AND RETURN BACK SAME ROUTE TO NATALSPRUIT HOSPITAL TAXI RANK.

- 7.1.1.9 NATALSPRUIT HOSPITAL TAXI RANK IN KATLEHONG (Origin), PALMRIDGE TEMPORARY ALLOCATED TAXI RANK (Destination) - GPEMM(KAPTA)1328A4(1001OF10009X00137862)FROM NATALSPRUIT HOSPITAL TAXI RANK LOAD, TURN LEFT INTO HOSPITAL STREET, TURN RIGHT INTO KGOTSO STREET DROP AND LOAD THROUGH THE FOLLOWING SECTIONS THWALA, NCALA, MAVIMBELA, RADEBE, MNGADI AND BUYAFUTHI HOSTEL, TURN LEFT INTO VENUS STREET, TURN RIGHT INTO MASAKHANE ROAD, JOIN PALMRIDGE ROAD, TURN RIGHT INTO CELTIS STREET AND TURN RIGHT INTO PALMRIDGE TAXI RANK DROP AND LOAD AND RETURN THE SAME ROUTE.
- 7.1.1.9 KATLEHONG KAPTA TAXI RANK (Origin), EAST RAND STATION TAXI RANK (Destination) -GPEMM(KAPTA)1319(1001OF10010100137858)FROM NATALSPRUIT HOSPITAL TAXI RANK LOAD, JOIN KGOTSO STREET, JOIN MASAKHANE STREET, PROCEED WITH BLACK REEF ROAD, TURN RIGHT INTO DEKEMA ROAD, JOIN SAREL HATTING DROP AND LOAD, TURN LEFT INTO HIEDELBERG ROAD, TURN LEFT INTO BOKSBURG ROAD, TURN RIGHT INRO BUTCH JANTJIES STREET DROP AND LOAD, TURN LEFT INTO ELSBURG STREET, TURN LEFT INTO LEON FERREIRA STREET AND TURN LEFT INTO EAST RAND TAXI RANK AND RETURN THE SAME ROUTE.
- 7.1.1.1 NATALSPRUIT HOSPITAL TAXI RANK IN KATLEHONG (Origin), ELANDSFONTEIN STATION TAXI RANK (Destination) - GPEMM(KAPTA)1316(1001OF1000IP00137856)FROM NATALSPRUIT HOSPITAL TAXI RANK LOAD, IO KGOTSO STREET, BLACK REEF ROAD, PROCEED THROUGH DINWIDDLE INTO WITS RIFLES DRIVE INTO RUSSEL ROAD INTO LAKE ROAD, PROCEED INTO JOUBERT STREET, TURN LEFT AT PRESIDENT STREET, TURN LEFT INTO JOHAN RISSIK ROAD DROP AND LOAD, JOIN MAY DEE STREET, JOIN SHAMROCK TURN RIGHT INTO PRETORIA ROAD JOIN KRAFT STREET AND TURN LEFRT INTO ELANDSFONTEIN TAXI RANK DROP AND LOAD RETURN THE SAME ROUTE.
- 7.1.1.1 NATALSPRUIT HOSPITAL TAXI RANK IN KATLEHONG (Origin), ZONE 4 KATLEHONG GARDENS (Destination) -GPEMM(KAPTA)1328A5(10010F134ZYQ00137848)FROM NATALSPRUIT HOSPITAL TAXI RANK LOAD TURN LEFT INTO HOSPITAL STREET, TURN RIGHT INTO MPHIKE STREET THROUGH THE FOLLOWING SECTIONS; HLAHATSI, PHAKE, TSOLO, AROUND KATLEHONG HIGH SCHOOL CIRCLE, DROP AND LOAD, HLONGWANE, MOSELIKI,NDLANZI, MOKOENA. MONISI, RAMOKONOPI WEST, POLICE STATION DROP LOAD, DIKOLE, SILUMAVIEW AND KATLEHONG GARDENS INTO A TEMPORALY ALLOCATED RANK AND RETURN THE SAME ROUTE.
- 7.1.1.1 NATALSPRUIT HOSPITAL TAXI RANK IN KATLEHONG (Origin), MAIN REEF (Primrose) (Destination) -GPEMM(KAPTA)1311(10010F136FX700137842)FROM NATALSPRUIT HOSPITAL TAXI RANK LOAD, TURN LEFT INTO KGOTSO STREET, PROCEED STRAIGHT INTO MASAKHANE STREET PROCEED STRAIGHT INTO BLACK REEF ROAD,PROCEED STRAIGHT INTO WITS RIFLES DRIVE,PROCEED STRAIGHT INTO RUSSEL ROAD,TURN LEFT INTO RAND AIRPORT ROAD DROP OFF AND LOAD,TURN RIGHT INTO POWER STREET DROP OFF AND LOAD,TURN LEFT INTO LAKE ROAD DROP OFF AND LOAD,PROCEED STRAIGHT INTO REFINERY ROAD,TURN LEFT INTO BARLOW STREET,DROP OFF AND LOAD,PROCEED STRAIGHT INTO NASMITH AVENUE DROP OFF AND LOAD,PROCEED STRAIGHT INTO JUPITER STREET, TURN RIGHT INTO LOWER GERMISTON ROAD DROP OFF AND LOAD,TURN LEFT INTO MAIN REEF ROAD DROP OFF AND LOAD,TURN RIGHT INTO CLEVELAND ROAD OFF ADN LOAD,TURN RIGHT INTO JULES STREET,PROCEED STRAIGHT INTO GELDENHUIS ROAD,PROCEED STRAIGHT INTO CYDONIA ROAD DROP OFF AND LOAD,RETURN BACK SAME ROUTE UNTIL MAIN REEF ROAD TEMPORARY ALLOCATED TAXI RANK DROP OFF AND LOAD AND RETURN BACK SAME ROUTE TO NATALSPSRUIT HOSPITAL TAXI RANK.

- 7.1.1.1 KATLEHONG KAPTA TAXI RANK (Origin), MAJOLA TAXI RANK(KWA THEMA) (Destination) -GPEMM(KAPTA)1312A1(1001OF1000OL00137837)FROM NATALSPRUIT HOSPITAL TAXI RANK LOAD, TURN INTO KGOTSO STREET PROCEED STRAIGHT INTO MASAKHANE STREET,,PROCEED STRAIGHT INTO BLACK REEF ROAD,TURN LEFT INTO NEDERVEEN ROAD,TURN LEFT INTO HEIDELBERG ROAD,TURN LEFT INTO VAN DYK ROAD DROP OFF AND LOAD,PROCEED STRAIGHT INTO NORTH BOUNDARY ROAD DROP OFF AND LOAD,PROCEED STRAIGHT INTO BRAKPAN ROAD DROP OFF AND LOAD,PROCEED STRAIGHT AND JOIN SPRINGS ROAD,TURN RIGHT INTO KWA THEMA ROAD,PROCEED STRAIGHT INTO MAJOLA TAXI RANK DROP OFF AND LOAD AND RETURN BACK SAME ROUTE TO NATALSPRUIT HOSPITAL TAXI RANK.
- 7.1.1.1 KATLEHONG KAPTA TAXI RANK (Origin), SPRINGS MAIN TAXI RANK (Destination) -GPEMM(KAPTA)1312(1001OF1001OG00137832)FROM NATALSPRUIT HOSPITAL TAXI RANK LOAD, TURN INTO KGOTSO STREET PROCEED STRAIGHT INTO MASAKHANE STREET,,PROCEED STRAIGHT INTO BLACK REEF ROAD,TURN LEFT INTO NEDERVEEN ROAD,TURN LEFT INTO HEIDELBERG ROAD,TURN LEFT INTO VAN DYK ROAD DROP OFF AND LOAD,PROCEED STRAIGHT INTO NORTH BOUNDARY ROAD DROP OFF AND LOAD,PROCEED STRAIGHT INTO BRAKPAN ROAD DROP OFF AND LOAD,PROCEED STRAIGHT INTO CARNIVAL CITY TAXI RANK DROP OFF AND LOAD,PROCEED STRAIGHT AND JOIN SPRINGS ROAD,TURN LEFT INTO INDUSTRIA STREET,TURN RIGHT INTO SOUTH MAIN REEF ROAD,TURN LEFT INTO 1ST STREET,INTO SPRINGS MAIN TAXI RANK DROP OFF AND LOAD AND RETURN BACK SAME ROUTE TO NATALSPRUIT HOSPITAL TAXI RANK.
- 7.1.1.1 NATALSPRUIT HOSPITAL TAXI RANK IN KATLEHONG (Origin), DUDUZA BLUEGUM VIEW TEMPORARY ALLOCATED TAXI RANK (Destination) - GPEMM(KAPTA)1317(10010F10010800137829)FROM NATALSPRUIT HOSPITAL TAXI RANK LOAD, TURN LEFT INTO HOSPITAL ROAD, AND TURN RIGHT INTO SONTONGA ROAD, TURN LEFT INTO THUTONG STREET,TURN LEFT INTO BIERMAN ROAD, PROCEED STRAIGHT AND JOIN SEFOLO STREET, AND PROCEED STRAIGHT AND RIGHT INTO MOKGAKO STREET, TURN LEFT INTO M.C. BOTHA STREET DROP OFF AND LOAD AT LESEDI SHOPPING CENTRE AND TURN RIGHT INTO BARRY MARAIS ROAD, TURN RIGHT INTO GOLD SPOT TEMPORARY ALLOCATED TAXI RANK DROP OFF AND LOAD,TURN LEFT INTO BARRY MARAIS ROAD, TURN RIGHT INTO R103 PROCEED STRAIGHT AND TURN RIGHT INTO DIANA ROAD, PROCEED AND TURN RIGHT INTO R550 ALBERTON ROAD,TURN LEFT INTO SONNERSTRAAL STREET,INTO DUDUZA BLUE GUM VIEW TEMPORARY ALLOCATED TAXI RANK DROP OFF AND LOAD AND RETURN BACK SAME ROUTE TO NATALSPRUIT HOSPITAL TAXI RANK.
- 7.1.1.1 Sunriseview (Germiston) (Origin), JOHANNESBURG METRO MALL TAXI RANK (Destination) -GPEMM(KAPTA)1313A2(1205CM1001RX10137471)FROM MOLELEKI EXTENSION 2 TEMPORARY ALLOCATED TAXI RANK(KATLEHONG SOUTH)LOAD, TURN LEFT INTO KGOTSO STREET,TURN LEFT INTO MERCURY STREET,DROP OFF AND LOAD AT CORNER VERNUS STREET, PROCEED STRAIGHT AND JOIN BRICKFIELD STREET,PROCEED STRAIGHT INTO LEONDALE ROAD,PROCEED STRAIGHT INTO M2 EAST,OFF RAMP INTO RISSIK STREET DROP OFF,TURN LEFT INTO JEPPE STREET,PROCEED STRAIGHT INTO SAUER STREET DROP OFF,TURN LEFT INTO PIM STREET,INTO BREE TAXI RANK DROP OFF AND LOAD.

RETURN ROUTE:FROM BREE TAXI RANK,PROCEED STRAIGHT INTO PIM STREET,TURN LEFT INTO WEST STREET,TURN LEFT INTO BREE STREET,PROCEED STRAIGHT AND TURN LEFT INTO END ,TURN RIGHT INTO ROCKEY STREET,TURN RIGHT INTO SIVE WRIGHT STREET,PROCEED STRAIGHT INTO M2 EAST AND RETURN BACK SAME ROUTE TO SONTONGA MALL TAXI RANK. (Once operated)

7.1.1.1 KATLEHONG KAPTA TAXI RANK (Origin), EDENVALE EASTLEIGH COMMUTERS TAXI RANK (Destination) -GPEMM(KAPTA)1314(10010F1001MD00137463)FROM NATALSPRUIT HOSPITAL TAXI RANK LOAD, TURN LEFT INTO HOSPITAL STREET,TURN LEFT INTO KGOTSO STREET,PROCEED STRAIGHT INTO MASAKHANE STREET,PROCEED STRAIGHT INTO BLACK REEF ROAD,TURN LEFT INTO OLD HEIDELBURG ROAD,TURN RIGHT INTO N3 NORTH,PROCEED STRAIGHT AND OFF RAMP INTO VAN BUREN STREET,PROCEED STRAIGHT AND TURN LEFT INTO NORTH REEF ROAD DROP OFF AND LOAD,PROCEED STRAIGHT AND TURN LEFT INTO A.G.DE WITT STREET,PROCEED STRAIGHT INTO VAN RIEBEECK STREET DROP OFF AND LOAD,TURN RIGHT INTO 9TH STREET,TURN RIGHT INTO ANDRIES POT GIETER STREET DROP OFF AND LOAD,PROCEED STRAIGHT AND TURN LEFT INTO EDENVALE ROAD,INTO EDENVALE EATLEIGH COMMUTERS TAXI RANK DROP OFF AND LOAD.

RETURN ROUTE:FROM TAXI RANK,TURN LEFT INTO MAIN ROAD,TURN RIGHT INTO HORWOOD STREET,TURN LEFT INTO 9TH STREET,TURN RIGHT INTO R24,PROCEED STRAIGHT INTO N3,OFF RAMP INTO OLD HEIDELBURG ROAD,TURN RIGHT INTO BLACK REEF ROAD,PROCEED STRAIGHT AND JOIN MASAKHANE STREET,PROCEED STRAIGHT INTO KGOTSO STREET,INTO NATALSPRUIT HOSPITAL TAXI RANK.

7.1.1.1 MOLELEKI EXTENTION 2 TEMPORARY ALLOCATED TAXI RANK (Origin), GERMISTON STATION MAIN TAXI RANK (Destination) - GPEMM(KAPTA)1304(1359QL1001N300137461)FROM MOLELEKI EXTENTION 2 TAXI RANK

LOAD, TURN LEFT INTO KGOTSO STREET, TURN LEFT INTO MERCURY AND VERNUS STREET DROP OFF AND LOAD, PROCEED STRAIGHT INTO BIERMAN STREET, PROCEED STRAIGHT AND JOIN BRICKFIELD STREET DROP OFF AND LOAD, PROCEED STRAIGHT AND JOIN LEONDALE ROAD DROP OFF AND LOAD, TURN LEFT INTO HEIDELBURG ROAD, TURN LEFT INTO NEDERVEEN ROAD, TURN RIGHT IN TO BLACK REEF ROAD DROP OFF LOAD, TURN RIGHT INTO DEKEMA ROAD DROP OFF AND LOAD, TURN LEFT INTO SHEFFIELD STREET DROP OFF AND LOAD, TURN LEFT INTO GUTHRIE STREET, TURN RIGHT INTO DRUG STREET DROP OFF AND LOAD, TURN LEFT INTO VOORTREKKER STREET, TURN RIGHT INTO ELSBURG ROAD, PROCEED STRAIGHT INTO SIMON BEKKER STREET DROP OFF AND LOAD, TURN LEFT INTO COLINWADE STREET DROP OFF AND LOAD ALONG THE ROUTE, TURN LEFT INTO LINTON JONES ROAD DROP OFF AND LOAD, TURN LEFT INTO RAILWAY STREET INTO GERMISTON STATION TAXI RANK DROP OFF AND LOAD.

RETURN ROUTE: FROM THE TAXI RANK, TURN LEFT INTO RAILWAY STREET, TURN RIGHT INTO LINTON JONES, TURN RIGHT INTO COLLINWADE STREET, AND RETURN BACK SAME ROUTE TO MOLELEKI EXTENSION 2 TEMPORARY ALLOCATED TAXI RANK.

7.1.1.1 KGOTSO TEMPORARY ALLOCATED TAXI RANK (KATLEHONG) (Origin), GERMISTON STATION MAIN TAXI RANK (Destination) - GPEMM(KAPTA)1301A2(1352C11001N300137447)FROM KWESINI TEMPORARY ALLOCATED TAXI RANK LOAD,PROCEED STRAIGHT INTO MASAKHANE STREET DROP OFF AND LOAD,PROCEED STRAIGHT INTO BLACK REEF ROAD,PROCEED STRAIGHT INTO WITS RIFLES DRIVE DROP OFF AND LOAD,PROCEED STRAGHT INTO RUSSEL ROAD DROP OFF AND LOAD,PROCEED STRAIGHT INTO JOUBERT STREET DROP OFF AND LOAD,TURN LEFT INTO MEYER STREET DROP OFF AND LOAD,TURN RIGHT INTO PARK STREET DROP OFF AND LOAD,TURN RIGHT INTO RAILWAY STREET DROP OFF AND LOAD,TURN LEFT INTO RAILWAY STREET DROP OFF AND LOAD.

RETURN ROUTE: FROM THE TAXI RANK TURN RIGHT INTO PLANTATION ROAD, TURN RIGHT INTO RAND ROAD, TURN LEFT INTO PARK ROAD, TURN LEFT INTO VICTORIA STREET, TURN RIGHT INTO GEORGE STREET, TURN LEFT INTO JOUBERT STREET AND RETURN BACK SAME ROUTE TO NATALSPRUIT HOSPITAL TAXI RANK.

ALTERNATIVE RETURN ROUTE: FROM THE TAXI RANK TURN RIGHT INTO PLANTATION ROAD, TURN LEFT INTO RAILWAY STREET, TURN RIGHT INTO OOSTHUIZEN STREET OR LINTON JONES STREET, PROCEED STRAIGHT AND JOIN POWER STREET, TURN LEFT INTO JOUBERT STREET AND RETURN BACK SAME ROUTE TO NATALSPRUIT HOSPITAL TAXI RANK.

7.1.1.1 KGOTSO TEMPORARY ALLOCATED TAXI RANK (KATLEHONG) (Origin), GERMISTON STATION MAIN TAXI RANK (Destination) - GPEMM(KAPTA)1301A3(1351SE1001N300137441)FROM KGOTSO TEMPORARY ALLOCATED TAXI RANK LOAD,PROCEED STRAIGHT INTO MASAKHANE STREET DROP OFF AND LOAD,PROCEED STRAIGHT INTO BLACK REEF ROAD,PROCEED STRAIGHT INTO WITS RIFLES DRIVE DROP OFF AND LOAD,PROCEED STRAGHT INTO RUSSEL ROAD DROP OFF AND LOAD,PROCEED STRAIGHT INTO LOAD,PROCEED STRAIGHT INTO RUSSEL ROAD DROP OFF AND LOAD,PROCEED STRAIGHT INTO JOUBERT STREET DROP OFF AND LOAD,TURN LEFT INTO MEYER STREET DROP OFF AND LOAD,TURN RIGHT INTO PARK STREET DROP OFF AND LOAD,TURN RIGHT INTO RAILWAY STREET DROP OFF AND LOAD,TURN LEFT INTO RAILWAY STREET DROP OFF AND LOAD.

RETURN ROUTE: FROM THE TAXI RANK TURN RIGHT INTO PLANTATION ROAD, TURN RIGHT INTO RAND ROAD, TURN LEFT INTO PARK ROAD, TURN LEFT INTO VICTORIA STREET, TURN RIGHT INTO GEORGE STREET, TURN LEFT INTO JOUBERT STREET AND RETURN BACK SAME ROUTE TO NATALSPRUIT HOSPITAL TAXI RANK.

ALTERNATIVE RETURN ROUTE: FROM THE TAXI RANK TURN RIGHT INTO PLANTATION ROAD, TURN LEFT INTO RAILWAY STREET, TURN RIGHT INTO OOSTHUIZEN STREET OR LINTON JONES STREET, PROCEED STRAIGHT AND JOIN POWER STREET, TURN LEFT INTO JOUBERT STREET AND RETURN BACK SAME ROUTE TO NATALSPRUIT HOSPITAL TAXI RANK.

- 7.1.1.1 GERMISTON STATION MAIN TAXI RANK (Origin), TSAKA TAXI RANK (Destination) -GPEMM(KAPTA)1321(1001N31001MP00137429)FROM GERMISTON TAXI RANK INTO PLANTATION ROAD, TURN RIGHT INTO RAND STREET, TURN LEFT INTO PARK ROAD JOIN JACK STREET, TURN RIGHT INTO MEYER STREET JOIN JOHAN RISSIK ROAD, TURN LEFT INTO SHAMROCK ROAD, TURN RIGHT INTO CHURCHILL ROAD JOIN MAIN ROAD, TURN RIGHT INTO GERMISTON ROAD, TURN RIGHT INTO HERMAN STREET R24 INDUSTRIAL AREA IN MEADOWDALE DROP AND LOAD, TURN LEFT INTO SHELTON AVENUE JOIN HARRIS ROAD, TURN RIGHT INTO VENDA ROAD, DROP OFF ALONG THE ROAD IN SEBENZA INDUSTRIES, TURN LEFT BUWBES STREET, TURN LEFT INTO TERRACE ROAD AND RIGHT INTO TSAKA TAXI RANK AND RETURN SAME ROUTE.
- 7.1.1.1 GERMISTON STATION MAIN TAXI RANK (Origin), Palmridge (Germiston) (Destination) -GPEMM(KAPTA)1318A1(1001N31205AW00137421)FROM GERMISTON STATION TAXI RANK, INTO PLANTATION STREET TURN RIGHT INTO RAND ROAD TURN LEFT INTO PARK ROAD JOIN JACK STREET, PROCEED

STRAIGHT INTO KAHAN ROAD INTO M2 FREEWAY, TURN LEFT INTO N3 SOUTH JOIN N12 WEST, TURN LEFT INTO R26 TO VEREENIGING.TURN LEFT INTO M7 ROAD, TURN RIGHT INTO SONTONGA ROAD, TURN LEFT INTO CELTIS STREET, PROCEED STRAIGHT AND JOIN NAMHLANJE STREET, INTO SONWABO TEMPORARY ALLOCATED TAXI RANK.

- 7.1.1.1 GERMISTON STATION MAIN TAXI RANK (Origin), Palmridge (Germiston) (Destination) -GPEMM(KAPTA)1318(1001N31205AW00137326)FROM GERMISTON STATION TAXI RANK, INTO PLANTATION STREET TURN RIGHT INTO RAND ROAD TURN LEFT INTO PARK ROAD JOIN JACK STREET, PROCEED STRAIGHT INTO KAHAN ROAD INTO M2 FREEWAY, TURN LEFT INTO N3 SOUTH JOIN N12 WEST, TURN LEFT INTO R26 TO VEREENIGING.TURN LEFT INTO M7 ROAD.PROVINCIAL ROAD, TURN RIGHT INTO OLD RIETFONTEIN ROAD TURN RIGHT INTO PALMRIDGE ROAD TURN LEFT INTO CELTIS ROAD, TURN RIGHT INTO MQANDANE STREET AND TURN LEFT INTO A TEMPORALY ALLOCATED TAXI RANK AT EMAGANDAGANDENI.RETURN SAME ROUTE WITH PICK UP AND DROP OFFS BACK TO GERMISTON STATION TAXI RANK.
- 7.1.1.1 GERMISTON STATION MAIN TAXI RANK (Origin), Rondebult (Germiston) (Destination) -GPEMM(KAPTA)1310A1(1001N31205CT00137320)FROM GERMISTON STATION TAXI RANK LOAD, TURN LEFT INTO RAILWAY STREET, TURN RIGHT INTO LINTON JONES STREET, TURN LEFT INTO VICTORIA ROAD ,PROCEED STRAIGHT INTO ELSBURG ROAD DROP OFF AND LOAD, TURN LEFT INTO VOORTREKKER ROAD DROP OFF AND LOAD, TURN LEFT INTO DRUG STREET DROP OFF AND LOAD, TURN RIGHT INTO HEIDELBURG ROAD DROP OFF AND LOAD, TURN RIGHT INTO VAN DYK ROAD DROP OFF AND LOAD, TURN LEFT INTO LEONDALE ROAD DROP OFF AND LOAD, OR TURN LEFT INTO HEIDELBURG ROAD DROP OFF AND LOAD ,PROCEED STRAIGHT INTO RONDEBULT, TURN LEFT INTO HEIDELBURG ROAD DROP OFF AND LOAD ,PROCEED STRAIGHT INTO RONDEBULT, TURN LET INTO GRAPEFRUIT STREET, PROCEED STRAIGHT INTO PHELINDABA STREET, TURN RIGHT INTO HIBISCUS STREET INTO RONDEBULT TEMPORARY ALLOCATED TAXI RANK DROP OFF AND LOAD, AND RETURN BACK SAME ROUTE TO GERMISTON STATION TAXI RANK.
- 7.1.1.1 KATLEHONG KAPTA TAXI RANK (Origin), SPRINGS MAIN TAXI RANK (Destination) -GPEMM(KAPTA)1312(10010F10010G00137832)FROM NATALSPRUIT HOSPITAL TAXI RANK LOAD, TURN INTO KGOTSO STREET PROCEED STRAIGHT INTO MASAKHANE STREET, PROCEED STRAIGHT INTO BLACK REEF ROAD,TURN LEFT INTO NEDERVEEN ROAD,TURN LEFT INTO HEIDELBERG ROAD,TURN LEFT INTO VAN DYK ROAD DROP OFF AND LOAD,PROCEED STRAIGHT INTO NORTH BOUNDARY ROAD DROP OFF AND LOAD,PROCEED STRAIGHT INTO BRAKPAN ROAD DROP OFF AND LOAD,PROCEED STRAIGHT INTO CARNIVAL CITY TAXI RANK DROP OFF AND LOAD,PROCEED STRAIGHT AND JOIN SPRINGS ROAD,TURN LEFT INTO INDUSTRIA STREET,TURN RIGHT INTO SOUTH MAIN REEF ROAD,TURN LEFT INTO 1ST STREET,INTO SPRINGS MAIN TAXI RANK DROP OFF AND LOAD AND RETURN BACK SAME ROUTE TO NATALSPRUIT HOSPITAL TAXI RANK.
- 7.1.1.1 KATLEHONG KAPTA TAXI RANK (Origin), MAJOLA TAXI RANK(KWA THEMA) (Destination) -GPEMM(KAPTA)1312A1(1001OF1000OL00137837)FROM NATALSPRUIT HOSPITAL TAXI RANK LOAD, TURN INTO KGOTSO STREET PROCEED STRAIGHT INTO MASAKHANE STREET, PROCEED STRAIGHT INTO BLACK REEF ROAD,TURN LEFT INTO NEDERVEEN ROAD,TURN LEFT INTO HEIDELBERG ROAD,TURN LEFT INTO VAN DYK ROAD DROP OFF AND LOAD,PROCEED STRAIGHT INTO NORTH BOUNDARY ROAD DROP OFF AND LOAD,PROCEED STRAIGHT INTO BRAKPAN ROAD DROP OFF AND LOAD,PROCEED STRAIGHT AND JOIN SPRINGS ROAD,TURN RIGHT INTO KWA THEMA ROAD,PROCEED STRAIGHT INTO MAJOLA TAXI RANK DROP OFF AND LOAD AND RETURN BACK SAME ROUTE TO NATALSPRUIT HOSPITAL TAXI RANK.
- 7.1.1.1 ZONKIZIZWE EXTENTION 2 (SUNRISE) TEMPORARY ALLOCATED TAXI RANK (Origin), GERMISTON STATION MAIN TAXI RANK (Destination) - GPEMM(KAPTA)1307(1000B31001N300138081)FROM ZONKIZIZWE EXTENSION 2 (SUNRISE) KATLEHONG SOUTH LOAD, TURN RIGHT INTO MERCURY STREET DROP OFF AND LOAD CORNER OF VERNUS STREET AND MERCURY STREET,PROCEED STRAIGHT INTO BRICKFIELD STREET,TURN LEFT INTO N3,OFF RAMP INTO M2 EAST,TURN LEFT INTO REFINERY STREET,TURN LEFT INTO SHALAND STREET DROP OFF AND LOAD,RETURN BACK TO REFINERY STREET,TURN LEFT INTO JACK STREET,PROCEED STRAIGHT INTO PARK STREET,TURN RIGHT INTO RAILWAY STREET,TURN RIGHT INTO PLANTATION STREET INTO GERMISTON STATION TAXI RANK DROP OFF AND LOAD.

RETURN ROUTE: FROM THE TAXI RANK TURN RIGHT INTO PLANTATION ROAD, TURN RIGHT INTO RAND ROAD, TURN LEFT INTO PARK ROAD, PROCEED STRAIGHT INTO JACK STREET, PROCEED STRAIGHT INTO M2 WEST, PROCED STRAIGHT INTO N3 SOUTH AND RETURN BACK SAME ROUTE TO ZONKIZIZWE EXTENSION 2 (SUNRISE)KATLEHONG SOUTH.

7.1.1.1 Zonkesizwe (Zonkesizwe) (Origin), Natalspruit Station (Natalspruit Station) (Destination) -GPEMM(KAPTA)1332(1000A21000AL00138085)FROM ZONKIZIZWE EXTENSION 1, 2 AND 3 TAXI RANKS INTO FIRST AVENUE, JOIN CHAT STREET, TURRN RIGHT INTO MERCURY STREET, TURN LEFT INTO VENUS STREET, TURN RIGHT INTO SONTONGA ROAD, TURN RIGHT INTO HOSPITAL STREET TO NATALSPRUIT TAXI 27 RANK DROP AND/ OR PROCEED WITH KGOTSO STREET, TURN LEFT INTO TSHABALALA STREET THROUGH MANDELA SECTION TO A TEMPORALY ALLOCATED TAXI RANK AT NATALSPRUIT STATION WITH INTERMEDIATE PICK UPS AND DROP OFFS AND RETURN SAME ROUTE.

7.1.1.1 MPHIKE STREET TEMPORARY TAXI RANK (KATLEHONG) (Origin), GERMISTON STATION MAIN TAXI RANK (Destination) - GPEMM(KAPTA)1301.A4(1352C11001N300139601)FROM MPHIKE TEMPORARY ALLOCATED TAXI RANK LOAD, TURN LEFT INTO SONTONGA STREET LOAD, TURN RIGHT INTO MASAKHANE STREET, DROP OFF AND LOAD, PROCEED STRAIGHT INTO BLACK REEF ROAD, PROCEED STRAIGHT INTO WITS RIFLES DRIVE DROP OFF AND LOAD, PROCEED STRAIGHT INTO RUSSEL ROAD DROP OFF AND LOAD, PROCEED STRAIGHT INTO LAKE ROAD DROP OFF AND LOAD DROP OFF AND LOAD, PROCEED STRAIGHT INTO JOUBERT STREET DROP OFF AND LOAD, TURN LEFT INTO MEYER STREET DROP OFF AND LOAD, TURN RIGHT INTO PARK STREET DROP OFF AND LOAD, TURN RIGHT INTO RAILWAY STREET DROP OFF AND LOAD, TURN LEFT INTO PLANTATION ROAD DROP OFF INTO GERMISTON STATION TAXI RANK DROP OFF AND LOAD.

RETURN ROUTE: FROM THE TAXI RANK TURN RIGHT INTO PLANTATION ROAD, TURN RIGHT INTO RAND ROAD, TURN LEFT INTO PARK ROAD, TURN LEFT INTO VICTORIA STREET, TURN RIGHT INTO GEORGE STREET, TURN LEFT INTO JOUBERT STREET AND RETURN BACK SAME ROUTE TO NATALSPRUIT HOSPITAL TAXI RANK.

ALTERNATIVE RETURN ROUTE: FROM THE TAXI RANK TURN RIGHT INTO PLANTATION ROAD, TURN LEFT INTO RAILWAY STREET, TURN RIGHT INTO OOSTHUIZEN STREET OR LINTON JONES STREET, PROCEED STRAIGHT AND JOIN POWER STREET, TURN LEFT INTO JOUBERT STREET AND RETURN BACK SAME ROUTE TO NATALSPRUIT HOSPITAL TAXI RANK.

- 7.1.1.1 PALMRIDGE TEMPORARY ALLOCATED TAXI RANK (Origin), NATALSPRUIT HOSPITAL TAXI RANK IN KATLEHONG (Destination) - GPEMM(KAPTA)1331A1(1001P21001L500138838)FROM PALMRIDGE EXTENTION 6 AT CORNER UMQANDANE AND SONTONGA TAXI RANK TURN LEFT INTO UMQANDANE STREET, TURN LEFT INTO UDENGE STREET, TURN LEFT INTO UMBULUZI STREET, TURN RIGHT INTO SEFOKOBELEA STREET, TURN LEFT INTO CELTIS STREET, TURN RIGHT INTO COMPRETUM DRIVE, TURN RIGHT INTO CELTIS STREET, TURN LEFT INTO PALMRIDGE ROAD, JOIN MASAKHANE ROAD, TURN LEFT INTO VENUS STREET, TURN RIGHT INTO KGOTSO STREET DROP/LOAD, TURN LEFT INTO NATALSPRUIT HOSPITAL TAXI RANK DROP AND LOAD RETURN SAME ROUTE.
- 7.1.1.1 NATALSPRUIT HOSPITAL TAXI RANK IN KATLEHONG (Origin), Natalspruit, Station (Natalspruit Station) (Destination) -GPEMM(KAPTA)1328A8(1001L51000AL00147788)KATLEHONG/ NATALSPRUIT HOSPITAL TAXI RANK (LOCAL OPERATIONS) FROM NATALSPRUIT TAXI RANK LOAD, TURN LEFT INTO HOSPITAL STREET, TURN LEFT INTO KGOTSO STREET DROP AND LOAD THROUGH THE FOLLOWING SECTIONS; SKHOSANA, MAPHANGA, CREDI,AND NHLAPHO, TURN LEFT INTO TSHABALALA STREET THROUGH MANDELA SECTION TO A TEMPORALY ALLOCATED TAXI RANK AT NATALSPRUIT STATION
- 7.1.1.1 JOUBERT (Germiston) (Origin), Eastrand Station (Commissioner Street) (Destination) -GPEMM(Kapta)1308(134ZOK1000BU00137305)FROM GERMISTON JOUBERT STREET TEMPORARY ALLOCATED TAXI RANK LOAD, TURN RIGHT INTO PARK ROAD, TURN LEFT INTO VICTORIA STREET AND PROCEED TO ELSBURG ROAD, TURN LEFT INTO VOORTREKKER ROAD, TURN LEFT INTO BRUG STREET PROCEED TO BOKSBURG ROAD, ENTER RAMAPHOSA STREET DROP OFF, TURN LEFT INTO ST. ANTHONY'S STREET, TURN LEFT INTO LEON FERREIRA TO EAST RAND STATION DROP OFF AND LOAD AND RETURN BACK SAME ROUTE TO GERMISTON JOUBERT STREET TEMPORARY ALLOCATED TAXI RANK.
- 7.1.1.1 GERMISTON STATION MAIN TAXI RANK (Origin), Palmridge (Germiston) (Destination) -GPEMM(KAPTA)1318A1(1001N31205AW00137421)FROM GERMISTON STATION TAXI RANK, INTO PLANTATION STREET TURN RIGHT INTO RAND ROAD TURN LEFT INTO PARK ROAD JOIN JACK STREET, PROCEED STRAIGHT INTO KAHAN ROAD INTO M2 FREEWAY, TURN LEFT INTO N3 SOUTH JOIN N12 WEST, TURN LEFT INTO R26 TO VEREENIGING.TURN LEFT INTO M7 ROAD, TURN RIGHT INTO SONTONGA ROAD, TURN LEFT INTO CELTIS STREET, PROCEED STRAIGHT AND JOIN NAMHLANJE STREET, INTO SONWABO TEMPORARY ALLOCATED TAXI RANK.
- 7.1.1.1 GERMISTON STATION MAIN TAXI RANK (Origin), TSAKA TAXI RANK (Destination) -GPEMM(KAPTA)1321(1001N31001MP00137429)FROM GERMISTON TAXI RANK INTO PLANTATION ROAD, TURN RIGHT INTO RAND STREET, TURN LEFT INTO PARK ROAD JOIN JACK STREET, TURN RIGHT INTO MEYER STREET JOIN JOHAN RISSIK ROAD, TURN LEFT INTO SHAMROCK ROAD, TURN RIGHT INTO CHURCHILL ROAD JOIN MAIN ROAD, TURN RIGHT INTO GERMISTON ROAD, TURN RIGHT INTO HERMAN STREET R24 INDUSTRIAL AREA IN MEADOWDALE DROP AND LOAD, TURN LEFT INTO SHELTON AVENUE JOIN HARRIS ROAD, TURN RIGHT INTO VENDA ROAD, DROP OFF ALONG THE ROAD IN SEBENZA INDUSTRIES, TURN LEFT BUWBES STREET, TURN LEFT INTO TERRACE ROAD AND RIGHT INTO TSAKA TAXI RANK AND RETURN SAME

ROUTE.

- 7.1.1.1 KATLEHONG KAPTA TAXI RANK (Origin), Nqutu Taxi Rank (Destination) -GPEMM(KAPTA)1325(10010F2001A010137432)FROM KATLEHONG HOSPITAL TAXI RANK LOAD, INTO KGOTSO STREET JOIN BLACK REEF ROAD, TURN LEFT INTO HEIDELBERG ROAD PICK UP POINTS AT MORENA BRIDGE RETURN WITH SAME ROAD (HEIDELBERG ROAD) ONTO N3 SOUTH FREEWAY ROAD, TURN LEFT INTO R23 BALFOUR ROAD, GREYLINGSTAD, STANDERTON, VOLKSRUST, TURN RIGHT INTO N11, TURN LEFT R34 UTRECHT ROAD PROCEED TO BLOOD RIVER, THROUGH NTABEBOMVU DROP AT KWA-GRACE PROCEED TO NQUTU TAXI RANK RETURN LOADING.
- 7.1.1.1 KGOTSO TEMPORARY ALLOCATED TAXI RANK (KATLEHONG) (Origin), GERMISTON STATION MAIN TAXI RANK (Destination) GPEMM(KAPTA)1301A3(1351SE1001N300137441)FROM KGOTSO TEMPORARY ALLOCATED TAXI RANK LOAD,PROCEED STRAIGHT INTO MASAKHANE STREET DROP OFF AND LOAD,PROCEED STRAIGHT INTO BLACK REEF ROAD,PROCEED STRAIGHT INTO WITS RIFLES DRIVE DROP OFF AND LOAD,PROCEED STRAGHT INTO RUSSEL ROAD DROP OFF AND LOAD,PROCEED STRAIGHT INTO JOUBERT STREET DROP OFF AND LOAD,TURN LEFT INTO MEYER STREET DROP OFF AND LOAD,TURN RIGHT INTO PARK STREET DROP OFF AND LOAD,TURN RIGHT INTO RAILWAY STREET DROP OFF AND LOAD,TURN LEFT INTO RAILWAY STREET DROP OFF AND LOAD.

RETURN ROUTE: FROM THE TAXI RANK TURN RIGHT INTO PLANTATION ROAD, TURN RIGHT INTO RAND ROAD, TURN LEFT INTO PARK ROAD, TURN LEFT INTO VICTORIA STREET, TURN RIGHT INTO GEORGE STREET, TURN LEFT INTO JOUBERT STREET AND RETURN BACK SAME ROUTE TO NATALSPRUIT HOSPITAL TAXI RANK.

ALTERNATIVE RETURN ROUTE: FROM THE TAXI RANK TURN RIGHT INTO PLANTATION ROAD, TURN LEFT INTO RAILWAY STREET, TURN RIGHT INTO OOSTHUIZEN STREET OR LINTON JONES STREET, PROCEED STRAIGHT AND JOIN POWER STREET, TURN LEFT INTO JOUBERT STREET AND RETURN BACK SAME ROUTE TO NATALSPRUIT HOSPITAL TAXI RANK.

7.1.1.1 KGOTSO TEMPORARY ALLOCATED TAXI RANK (KATLEHONG) (Origin), GERMISTON STATION MAIN TAXI RANK (Destination) - GPEMM(KAPTA)1301A2(1352C11001N300137447)FROM KWESINI TEMPORARY ALLOCATED TAXI RANK LOAD,PROCEED STRAIGHT INTO MASAKHANE STREET DROP OFF AND LOAD,PROCEED STRAIGHT INTO BLACK REEF ROAD,PROCEED STRAIGHT INTO WITS RIFLES DRIVE DROP OFF AND LOAD,PROCEED STRAIGHT INTO RUSSEL ROAD DROP OFF AND LOAD,PROCEED STRAIGHT INTO JOUBERT STREET DROP OFF AND LOAD,TURN LEFT INTO MEYER STREET DROP OFF AND LOAD,TURN RIGHT INTO PARK STREET DROP OFF AND LOAD,TURN RIGHT INTO RAILWAY STREET DROP OFF AND LOAD,TURN LEFT INTO PLANTATION ROAD DROP OFF INTO GERMISTON STATION TAXI RANK DROP OFF AND LOAD.

RETURN ROUTE: FROM THE TAXI RANK TURN RIGHT INTO PLANTATION ROAD, TURN RIGHT INTO RAND ROAD, TURN LEFT INTO PARK ROAD, TURN LEFT INTO VICTORIA STREET, TURN RIGHT INTO GEORGE STREET, TURN LEFT INTO JOUBERT STREET AND RETURN BACK SAME ROUTE TO NATALSPRUIT HOSPITAL TAXI RANK.

ALTERNATIVE RETURN ROUTE: FROM THE TAXI RANK TURN RIGHT INTO PLANTATION ROAD, TURN LEFT INTO RAILWAY STREET, TURN RIGHT INTO OOSTHUIZEN STREET OR LINTON JONES STREET, PROCEED STRAIGHT AND JOIN POWER STREET, TURN LEFT INTO JOUBERT STREET AND RETURN BACK SAME ROUTE TO NATALSPRUIT HOSPITAL TAXI RANK.

- 7.1.1.1 Natalspruit hospital (Kgotso Street) (Origin), OAKMORE STATION TAXI RANK (Destination) -GPEMM(KAPTA)1327(1000AH1001K400138832)FROM NATALSPRUIT TAXI RANK INTO KGOTSO STREET JOIN BLACK REEF ROAD, TURN LEFT HEIDELBERG ROAD, TUN RIGHT INTO N3 NORTH FREEWAY, TURN RIGHT INTO N12 FREEWAY, AND TURN LEFT INTO R24 FREEWAY. TURN LEFT INTO BARBARA ROAD, TURN RIGHT INTO BARBAZON ROAD JOIN ANDRE GREYVENSTEIN ROAD, TURN LEFT INTO PREATORIA ROAD PROCEED THROUGH KEMPTON PARK ALONG PRETORIA ROAD M57, TURN LEFT INTO SAM MOLELE DRIVE SOUTH, TURN RIGHT INTO SAM MOLELE DRIVE EAST, TURN RIGHT INTO BRIAN MAZIBUKO DRIVE EAST AND TURN RIGHT INTO OAKMOOR STATION AND RETURN.
- 7.1.1.1 Zonkesizwe (Zonkesizwe) (Origin), Natalspruit Station (Natalspruit Station) (Destination) -GPEMM(KAPTA)1332A1(1000A21000AL00138833)FROM ZONKIZIZWE EXTENSION 1, 2 AND 3 TAXI RANKS INTO FIRST AVENUE, JOIN CHAT STREET, TURRN RIGHT INTO MERCURY STREET, TURN LEFT INTO VENUS STREET, TURN RIGHT INTO SONTONGA ROAD, TURN RIGHT INTO HOSPITAL STREET TO NATALSPRUIT TAXI RANK DROP AND/ OR PROCEED WITH KGOTSO STREET, TURN LEFT INTO TSHABALALA STREET THROUGH MANDELA SECTION TO A TEMPORALY ALLOCATED TAXI RANK AT NATALSPRUIT STATION WITH INTERMEDIATE PICK UPS AND DROP OFFS AND RETURN SAME ROUTE.

- 7.1.1.1 Palmridge (Celtis Street & Palmridge Road) (Origin), JOHANNESBURG METRO MALL TAXI RANK (Destination) -GPEMM(KAPTA)1338(10009X1001RX10138836)FROM PALMRIDGE EXTENTION 6/7 (EMABHODINI) AT CORNER ESONTWENI STREETAND NAMHLANJE STREET, JOIN NAMHLANJE STREET, JOIN CELTIS STREET, TURN RIGHT INTO SONTONGA ROAD, TURN RIGHT INTO M7(K146) TO JOIN N12 NORTH TO STEELDALE. JOIN OLD HEIDELBURG ROAD VIA MARKET INTO M2 WEST. OFF INTO RISSIK ROAD, TURN LEFT INTO JEPPE STREET, TURN RIGHT AT WEST STREET INTO METRO MALL TAXI RANK DROP OFF AND LOAD. (JOINT VENTURE BETWEEN K.A.P.T.A. AND FARADAY TAXI ASSOCIATION). Operated by gata
- 7.1.1.1 PALMRIDGE TEMPORARY ALLOCATED TAXI RANK (Origin), NATALSPRUIT HOSPITAL TAXI RANK IN KATLEHONG (Destination) - GPEMM(KAPTA)1331(10009X1000AH00138837)FROM PALMRIDGE EXTENTION 6/7 (EMABHODINI) AT CORNER ESONTWENI STREETAND NAMHLANJE STREET, JOIN NAMHLANJE STREET, JOIN CELTIS STREET, TURN RIGHT INTO SONTONGA ROAD, TURN LEFT INTO M7 ROAD, TURN RIGHT INTO MPHIKE STREET DROP AND LOAD, VIA RAMOKONOPI WEST POLICE STATION THROUGH THE FOLLOWING SECTIONS: MONISE, MOKOENA, NDLANZI, HLONGWANE, TSOLO AND HLAHATSI DROP AND LOAD, TURN RIGHT INTO KGOTSO STREET, TURN LEFT INTO NATALSPRUIT HOSPITAL TAXI RANK DROP OFFF AND LOAD AND RETURN BACK SAME ROUTE.
- 7.1.1.1 PALMRIDGE TEMPORARY ALLOCATED TAXI RANK (Origin), NATALSPRUIT HOSPITAL TAXI RANK IN KATLEHONG (Destination) - GPEMM(KAPTA)1331A1(1001P21001L500138838)FROM PALMRIDGE EXTENTION 6 AT CORNER UMQANDANE AND SONTONGA TAXI RANK TURN LEFT INTO UMQANDANE STREET, TURN LEFT INTO UDENGE STREET, TURN LEFT INTO UMBULUZI STREET, TURN RIGHT INTO SEFOKOBELEA STREET, TURN LEFT INTO CELTIS STREET, TURN RIGHT INTO COMPRETUM DRIVE, TURN RIGHT INTO CELTIS STREET, TURN LEFT INTO PALMRIDGE ROAD, JOIN MASAKHANE ROAD, TURN LEFT INTO VENUS STREET, TURN RIGHT INTO KGOTSO STREET DROP/LOAD, TURN LEFT INTO NATALSPRUIT HOSPITAL TAXI RANK DROP AND LOAD RETURN SAME ROUTE.
- 7.1.1.1 PALMRIDGE TEMPORARY ALLOCATED TAXI RANK (Origin), HENNIE ALBERTS (Meyersdal) (Destination) -GPEMM(KAPTA)1335(1001P21355GH00138839)FROM PALMRIDGE EXTENSION 1, 2,3,4,5,6,7,8. AND TAXI RANK INTO UMQANDANE STREET, NAMHLANJE STREET, UMBULUZI STREET, CELTIS STREET, COBRETOM STREET, PALMRIDGE ROAD, TURN LEFT INTO M7. JOIN KLIPRIVIER ROAD, TURN RIGHT INTO ANDRIES ROAD, TURN LEFT INTO DEVAAL STREET, JOIN MATHILDA STREET, PROCEED TO HENNIE ALBERTS STREET, CONTINUE TO MEYERSDAL TEMPORARY ALLOCATED TAXI RANK DROP OFF AND LOAD AND RETURN BACK SAME ROUTE.
- 7.1.1.1 PALMRIDGE TEMPORARY ALLOCATED TAXI RANK (Origin), ALBERTON DU PLESSIS TAXI RANK (Destination) -GPEMM(KAPTA)1334(1001P210010Q00138840)FROM PALMRIDGE EXTENSION 1, 2, 3, 4, 5, 6, 7, AND 8 ANY OTHER NEW DEVELOPMENTS INTO THE FOLLOWING STREETS: UMQANDANE STREET, NAMHLANJE STREET, UMBULUZI STREET, CELTIS STREET, COMBRETUM STREET, PALMRIDGE ROAD, SONTONGA ROAD, TURN LEFT INTO M7 JOIN OLD VEREENIGING ROAD INTO OLD HEIDELBURG ROAD TURN RIGHT INTO RING ROAD WEST, PROCEED AND JOIN RING ROAD EAST, TURN RIGHT INTO DU PLESSIS STREET, TURN LEFT INTO DU PLESSIS TAXI RANK DROP OFF AND LOAD AND RETURN.

(THE OPERATION IS A JOINT VENTURE BETWEEN G.A.T.A. AND KAPTA).

7.1.1.1 SONTONGA TEMPORARY TAXI RANK (KATLEHONG) CNR. M7 & SONTONGA STR. (Origin), GERMISTON STATION MAIN TAXI RANK (Destination) - GPEMM(KAPTA)1301A1(134ZRN1001N300138881)FROM SONTONGA TEMPORARY ALLOCATED TAXI RANK CORNER M7 AND SONTONGA STREET,LOAD,PROCEED STRAIGHT INTO SONTONGA SHOPPING MALL LOAD,PROCEED STRAIGHT INTO KATLEHONG RECREATION CENTRE LOAD ALONG THE ROUTE,PROCEED STRAIGHT INTO MASAKHANE STREET,DROP OFF AND LOAD,PROCEED STRAIGHT INTO BLACK REEF ROAD,PROCEED STRAIGHT INTO WITS RIFLES DRIVE DROP OFF AND LOAD,PROCEED STRAIGHT INTO RUSSEL ROAD DROP OFF AND LOAD,PROCEED STRAIGHT INTO LAKE ROAD DROP OFF AND LOAD,PROCEED STRAIGHT INTO JOUBERT STREET DROP OFF AND LOAD,TURN LEFT INTO MEYER STREET DROP OFF AND LOAD,TURN RIGHT INTO PARK STREET DROP OFF AND LOAD,TURN RIGHT INTO RAILWAY STREET DROP OFF AND LOAD,TURN LEFT INTO GERMISTON STATION TAXI RANK DROP OFF AND LOAD.

RETURN ROUTE: FROM THE TAXI RANK TURN RIGHT INTO PLANTATION ROAD, TURN RIGHT INTO RAND ROAD, TURN LEFT INTO PARK ROAD, TURN LEFT INTO VICTORIA STREET, TURN RIGHT INTO GEORGE STREET, TURN LEFT INTO JOUBERT STREET AND RETURN BACK SAME ROUTE TO NATALSPRUIT HOSPITAL TAXI RANK.

ALTERNATIVE RETURN ROUTE: FROM THE TAXI RANK TURN RIGHT INTO PLANTATION ROAD, TURN LEFT INTO RAILWAY STREET, TURN RIGHT INTO OOSTHUIZEN STREET OR LINTON JONES STREET, PROCEED STRAIGHT AND JOIN POWER STREET, TURN LEFT INTO JOUBERT STREET AND RETURN BACK SAME ROUTE TO NATALSPRUIT HOSPITAL TAXI RANK.

7.1.1.1 PALMRIDGE TEMPORARY ALLOCATED TAXI RANK (Origin), VEREENIGING MAIN TAXI RANK (Destination) -GPEMM(KAPTA)1337(1001P21001GD10138882)FROM PALMRIDGE EXTENSION 1,2,3,4,5,6,7, AND 8 TAXI RANKS INTO MQANDANE STREET, JOIN NAMHLANJE STREET, JOIN CELTIS STREET, TURN RIGHT INTO SONTONGA ROAD,TURN LEFT INTO M7,TURN RIGHT INTO OLD VEREENIGING ROAD,TURN RIGHT INTO N12 FREEWAY, TURN LEF INTO MEYERTON OFF RAMP, DROP OFF,RETURN BACK TO N12 FREWAY,OFF RAMP INTO VOORTREKKER ROAD, INTO VEREENIGING MAIN TAXI RANK DROP OFF AND LOAD AND RETURN BACK SAME ROUTE.

(THE OPERATION IS A JOINT VENTURE WITH MEYERTON AFRICAN TAXI ASSOCIATION).

- 7.1.1.1 Natalspruit hospital (Kgotso Street) (Origin), ALEXANDRA PAN AFRICA TAXI RANK (Destination) -GPEMM(KAPTA)1330(1000AH1001NM10138883)FROM NATALSPRUIT TAXI RANK LOAD, INTO KGOTSO STREET, JOIN MASAKHANE STREET, JOIN BLACK REEF ROAD, TURN LEFT INTO HEIDELBERG ROAD, TURN RIGHT INTO N3 FREEWAY, TURN LEFT INTO MOODERFONTEIN OFF RAMP, TURN RIGHT INTO WORDS ROAD DROP LOAD NEAR EDENVALE HOSPITAL TURN LEFT INTO MAIN ROAD INTO CANNING ROAD JOIN NINTH AVENUE, TURN RIGHT INTO LOUIS BOTHA DRIVE DROP LOAD, TURN RIGHT INTO SECOND AVENUE INTO PAN AFRICAN TAXI RANK AND RETURN SAME ROUTE. (JOINT VENTURE - ATA)
- 7.1.1.1 Natalspruit hospital (Kgotso Street) (Origin), GERMISTON STATION MAIN TAXI RANK (Destination) -GPEMM(KAPTA)1302(1000AH1001N300138893)FROM NATALSPRUIT HOSPITAL TAXI RANK LOAD, TURN LEFT INTO HOSPITAL STREET, TURN LEFT INTO KGOTSO STREET DROP OFF AND LOAD, PROCEED STRAIGHT INTO MASAKHANE STREET DROP OFF AND LOAD, PROCEED STRAIGHT INTO BLACK REEF ROAD, PROCEED STRAIGHT INTO WITS RIFLES DRIVE DROP OFF AND LOAD, PROCEED STRAGHT INTO RUSSEL ROAD DROP OFF AND LOAD, PROCEED STRAIGHT INTO LAKE ROAD DROP OFF AND LOAD, PROCEED STRAIGHT INTO JOUBERT STREET DROP OFF AND LOAD, TURN LEFT INTO MEYER STREET DROP OFF AND LOAD, TURN RIGHT INTO JACK STREET DROP OFF AND LOAD, TURN RIGHT INTO RAILWAY STREET DROP OFF AND LOAD, TURN LEFT INTO PLANTATION ROAD DROP OFF INTO GERMISTON STATION TAXI RANK DROP OFF AND LOAD.

RETURN ROUTE: FROM THE TAXI RANK TURN RIGHT INTO PLANTATION ROAD, TURN RIGHT INTO RAND ROAD, TURN LEFT INTO PARK ROAD, TURN LEFT INTO VICTORIA STREET, TURN RIGHT INTO GEORGE STREET, TURN LEFT INTO JOUBERT STREET AND RETURN BACK SAME ROUTE TO NATALSPRUIT HOSPITAL TAXI RANK.

- 7.1.1.1 DONDONALD TAXI RANK (Origin), Wadeville North (Osborn Road) (Destination) -GPEMM(KAPTA)1308A1(1000HU1000B200139158)FROM GERMISTON JOURBET STREET TEMPORALY ALLOCATED TAXI RANK LOAD, TURN RIGHT INTO PARK ROAD, TURN LEFT INTO VICTORIA ROAD AND PROCEED TO ELSBURG ROAD, TURN LEFT INTO VOORTREKKER ROAD, TURN LEFT INTO BRUG STREET, TURN RIGHT INTO GERMISTON HEIDELBERG ROAD, TURN RIGHT INTO GRACELAND VILLAGE AND WADEVILLE INDUSTRIAL SITE INT A TEMPORALY ALLOCATED RANK
- 7.1.1.1 NATALSPRUIT HOSPITAL TAXI RANK IN KATLEHONG (Origin), SUNWARD PARK PICK' PAY TEMPORARY ALLOCATED TAXI RANK (Destination) - GPEMM(KAPTA)1309(1001L510022U00139166)FROM NATALSPRUIT HOSPITAL TAXI RANK LOAD, TURN LEFT INTO HOSPITAL STREET, TURN LEFT INTO KGOTSO STREET, PROCEED STRAIGHT INTO MASAKHANE STREET DROP OFF AND LOAD, PROCEED STRAIGHT AND JOIN BLACK REEF ROAD DROP OFF AND LOAD, TURN LEFT INTO NEDERVEEN ROAD DROP OFF AND LOAD, PROCEED STRAIGHT INTO VAN DYK ROAD, DROP OFF AND LOAD, TURN LEFT INTO HEIDELBURG ROAD, TURN RIGHT INTO KINGFISHER ROAD, TURN RIGHT INTO SUNWARD PARK PICK N' PAY DROP OFF AND LOAD AND RETRUN BACK SAME ROUTE TO NATALSPRUIT HOSPITAL TAXI RANK.
- 7.1.1.1 Natalspruit hospital (Kgotso Street) (Origin), Piet Retief (Piet Retief) (Destination) -GPEMM(KAPTA)1324A1(1000AH8201I410139170)FROM NATALSPRUIT TAXI RANK INTO KGOTSO STREET JOIN BLACK REEF ROAD, TURN RIGHT INTO DEKEMA ROAD, TURN LEFT INTO OSBORN ROAD, TURN RIGHT INTO SOUTH RAND FREEWAY N17 EAST PROCEED STRAIGHT TO LEANDRA, KINROSS, TRICHARD, BETHAL, ERMELO, TURN RIGHT INTO R65 TO AMSTERDAM DROP AND LOAD, TURN RIGHT INTO R33 TURN LEFT INTO N2 TO PIET RETIEF DROP AND LOAD, AND RETURN SAME ROUTE TO KATHLEHONG HOSPITAL TAXI RANK.
- 7.1.1.1 NATALSPRUIT HOSPITAL TAXI RANK IN KATLEHONG (Origin), ROETS (Vosloorus) (Destination) -GPEMM(KAPTA)1328A3(1001L51350X100139172)FROM NATALSPRUIT HOSPITAL TAXI RANK LOAD, TURN LEFT INTO HOSPITAL STREET, TURN RIGHT INTO SONTONGA STREET, TURN LEFT INTO VLAKPLAAS ROAD DROP OFF AND LOAD, PROCEED STRAIGHT INTO BARRY MARAIS DRIVE DROP OFF AND LOAD, TURN LEFT INTO MOKGAKWE STREET, TURN RIGHT INTO M.C BOTHA DRIVE, TURN LEFT INTO ROETS DRIVE DROP OFF AND LOAD, TURN LEFT INTO M.C BOTHA DRIVE, TURN LEFT INTO ROETS DRIVE DROP OFF AND LOAD, TURN LEFT INTO NGUZA STREET TEMPORARY ALLOCATED TAXI RANK DROP OFF AND LOAD AND RETURN BACK SAME ROUTE TO KATHLEHONG HOSPITAL TAXI RANK.

7.1.1.1 MPHIKE STREET TEMPORARY TAXI RANK (KATLEHONG) (Origin), GERMISTON STATION MAIN TAXI RANK (Destination) - GPEMM(KAPTA)1301.A4(1352C11001N300139601)FROM MPHIKE TEMPORARY ALLOCATED TAXI RANK LOAD, TURN LEFT INTO SONTONGA STREET LOAD, TURN RIGHT INTO MASAKHANE STREET, DROP OFF AND LOAD, PROCEED STRAIGHT INTO BLACK REEF ROAD, PROCEED STRAIGHT INTO WITS RIFLES DRIVE DROP OFF AND LOAD, PROCEED STRAIGHT INTO RUSSEL ROAD DROP OFF AND LOAD, PROCEED STRAIGHT INTO LAKE ROAD DROP OFF AND LOAD DROP OFF AND LOAD, PROCEED STRAIGHT INTO JOUBERT STREET DROP OFF AND LOAD, TURN LEFT INTO MEYER STREET DROP OFF AND LOAD, TURN RIGHT INTO PARK STREET DROP OFF AND LOAD, TURN RIGHT INTO RAILWAY STREET DROP OFF AND LOAD, TURN LEFT INTO PLANTATION ROAD DROP OFF INTO GERMISTON STATION TAXI RANK DROP OFF AND LOAD.

RETURN ROUTE: FROM THE TAXI RANK TURN RIGHT INTO PLANTATION ROAD, TURN RIGHT INTO RAND ROAD, TURN LEFT INTO PARK ROAD, TURN LEFT INTO VICTORIA STREET, TURN RIGHT INTO GEORGE STREET, TURN LEFT INTO JOUBERT STREET AND RETURN BACK SAME ROUTE TO NATALSPRUIT HOSPITAL TAXI RANK.

ALTERNATIVE RETURN ROUTE: FROM THE TAXI RANK TURN RIGHT INTO PLANTATION ROAD, TURN LEFT INTO RAILWAY STREET, TURN RIGHT INTO OOSTHUIZEN STREET OR LINTON JONES STREET, PROCEED STRAIGHT AND JOIN POWER STREET, TURN LEFT INTO JOUBERT STREET AND RETURN BACK SAME ROUTE TO NATALSPRUIT HOSPITAL TAXI RANK.

- 7.1.1.1 Katlehong & Tokoza (Germiston) (Origin), KATLEHONG KAPTA TAXI RANK (Destination) -GPEMM(KAPTA)1333(1205B01001OF00137453)FROM MAGAGULA HEIGHTS TAXI RANK INTO S. RINGANE STREET, TURN LEFT INTO M7(K146), TURN RIGHT INTO PALMRIDGE AVENUE THROUGH KWANELE TOWNSHIP, TURN LEFT INTO VENUS STREET, TURN RIGHT INTO KGOTSO STREET DROP/LOAD, TURN LEFT INTO NATALSPRUIT TAXI RANK DROP OFF AND LOAD AND RETURN BACK SAME ROUTE.
- 7.1.1.1 MOLELEKI EXTENTION 2 TEMPORARY ALLOCATED TAXI RANK (Origin), GERMISTON STATION MAIN TAXI RANK (Destination) GPEMM(KAPTA)1303(1359QL1001N300137458)FROM MOLELEKI EXTENSION 2 TAXI RANK LOAD, TURN LEFT INTO KGOTSO STREET, TURN LEFT INTO MERCURY AND VERNUS STREET DROP OFF AND LOAD, PROCEED STRAIGHT INTO BIERMAN STREET, PROCEED STRAIGHT AND JOIN BRICKFIELD STREET DROP OFF AND LOAD, PROCEED STRAIGHT AND JOIN LEONDALE ROAD DROP OFF AND LOAD, PROCEED STRAIGHT AND JOIN VERBER ROAD DROP OFF AND LOAD, PROCEED STRAIGHT AND JOIN VERBER ROAD DROP OFF AND LOAD, PROCEED STRAIGHT IN TO PRESIDENT STREET DROP OFF AND LOAD, TURN RIGHT INTO JACK STREET DROP OFF AND LOAD, PROCEED STRAIGHT AND JOIN PARK ROAD DROP OFF AND LOAD, TURN RIGHT INTO ACK STREET DROP OFF AND LOAD, TURN RIGHT INTO STATION STATION STATION TAXI RANK DROP OFF AND LOAD.

RETURN ROUTE: FROM THE TAXI RANK TURN RIGHT INTO PLANTATION ROAD, TURN LEFT INTO RAILWAY STREET, TURN RIGHT INTO LINTON JONES, TURN LEFT INTO WERBER STREET, TURN RIGHT INTO OSBORN STREET, PROCEED STRAIGHT AND JOIN LEONDALE ROAD, PROCEED STRAIGHT AND JOIN BRICKFIELD STREET, STREET, TURN RIGHT INTO VERNUS STREET, TURN LEFT INTO MAMPAI STREET INTO MOLELEKI EXTENSION 2 TEMPORARY ALLOCATED TAXI RANK.

7.1.1.1 MOLELEKI EXTENTION 2 TEMPORARY ALLOCATED TAXI RANK (Origin), GERMISTON STATION MAIN TAXI RANK (Destination) - GPEMM(KAPTA)1304(1359QL1001N300137461)FROM MOLELEKI EXTENTION 2 TAXI RANK LOAD, TURN LEFT INTO KGOTSO STREET, TURN LEFT INTO MERCURY AND VERNUS STREET DROP OFF AND LOAD, PROCEED STRAIGHT INTO BIERMAN STREET, PROCEED STRAIGHT AND JOIN BRICKFIELD STREET DROP OFF AND LOAD, PROCEED STRAIGHT AND JOIN LEONDALE ROAD DROP OFF AND LOAD, TURN LEFT INTO HEIDELBURG ROAD, TURN LEFT INTO NEDERVEEN ROAD, TURN RIGHT IN TO BLACK REEF ROAD DROP OFF LOAD, TURN RIGHT INTO DEKEMA ROAD DROP OFF AND LOAD, TURN RIGHT INTO BLACK REEF ROAD DROP OFF LOAD, TURN RIGHT INTO DEKEMA ROAD DROP OFF AND LOAD, TURN LEFT INTO GUTHRIE STREET, TURN RIGHT INTO DRUG STREET DROP OFF AND LOAD, TURN LEFT INTO GUTHRIE STREET, TURN RIGHT INTO DRUG STREET DROP OFF AND LOAD, TURN LEFT INTO VOORTREKKER STREET, TURN RIGHT INTO ELSBURG ROAD, PROCEED STRAIGHT INTO SIMON BEKKER STREET DROP OFF AND LOAD, TURN LEFT INTO VOORTREKKER STREET, TURN LEFT INTO COLINWADE STREET DROP OFF AND LOAD ALONG THE ROUTE, TURN LEFT INTO LINTON JONES ROAD DROP OFF AND LOAD, TURN LEFT INTO RAILWAY STREET INTO GERMISTON STATION TAXI RANK DROP OFF AND LOAD.

RETURN ROUTE: FROM THE TAXI RANK, TURN LEFT INTO RAILWAY STREET, TURN RIGHT INTO LINTON JONES, TURN RIGHT INTO COLLINWADE STREET, AND RETURN BACK SAME ROUTE TO MOLELEKI EXTENSION 2 TEMPORARY ALLOCATED TAXI RANK.

7.1.1.1 KATLEHONG KAPTA TAXI RANK (Origin), EDENVALE EASTLEIGH COMMUTERS TAXI RANK (Destination) -GPEMM(KAPTA)1314(10010F1001MD00137463)FROM NATALSPRUIT HOSPITAL TAXI RANK LOAD, TURN LEFT INTO HOSPITAL STREET,TURN LEFT INTO KGOTSO STREET,PROCEED STRAIGHT INTO MASAKHANE STREET,PROCEED STRAIGHT INTO BLACK REEF ROAD,TURN LEFT INTO OLD HEIDELBURG ROAD,TURN RIGHT INTO N3 NORTH,PROCEED STRAIGHT AND OFF RAMP INTO VAN BUREN STREET,PROCEED STRAIGHT AND TURN LEFT INTO NORTH REEF ROAD DROP OFF AND LOAD,PROCEED STRAIGHT AND TURN LEFT INTO A.G.DE WITT STREET,PROCEED STRAIGHT INTO VAN RIEBEECK STREET DRO P OFF AND LOAD,TURN RIGHT INTO 9TH STREET, TURN RIGHT INTO ANDRIES POT GIETER STREET DROP OFF AND LOAD, PROCEED STRAIGHT AND TURN LEFT INTO EDENVALE ROAD, INTO EDENVALE EATLEIGH COMMUTERS TAXI RANK DROP OFF AND LOAD.

RETURN ROUTE:FROM TAXI RANK,TURN LEFT INTO MAIN ROAD,TURN RIGHT INTO HORWOOD STREET,TURN LEFT INTO 9TH STREET,TURN RIGHT INTO R24,PROCEED STRAIGHT INTO N3,OFF RAMP INTO OLD HEIDELBURG ROAD,TURN RIGHT INTO BLACK REEF ROAD,PROCEED STRAIGHT AND JOIN MASAKHANE STREET,PROCEED STRAIGHT INTO KGOTSO STREET,INTO NATALSPRUIT HOSPITAL TAXI RANK.

7.1.1.1 Sunriseview (Germiston) (Origin), JOHANNESBURG METRO MALL TAXI RANK (Destination) -GPEMM(KAPTA)1313A2(1205CM1001RX10137471)FROM MOLELEKI EXTENSION 2 TEMPORARY ALLOCATED TAXI RANK(KATLEHONG SOUTH)LOAD, TURN LEFT INTO KGOTSO STREET,TURN LEFT INTO MERCURY STREET,DROP OFF AND LOAD AT CORNER VERNUS STREET, PROCEED STRAIGHT AND JOIN BRICKFIELD STREET,PROCEED STRAIGHT INTO LEONDALE ROAD,PROCEED STRAIGHT INTO M2 EAST,OFF RAMP INTO RISSIK STREET DROP OFF,TURN LEFT INTO JEPPE STREET,PROCEED STRAIGHT INTO SAUER STREET DROP OFF,TURN LEFT INTO PIM STREET,INTO BREE TAXI RANK DROP OFF AND LOAD.

RETURN ROUTE:FROM BREE TAXI RANK,PROCEED STRAIGHT INTO PIM STREET,TURN LEFT INTO WEST STREET,TURN LEFT INTO BREE STREET,PROCEED STRAIGHT AND TURN LEFT INTO END ,TURN RIGHT INTO ROCKEY STREET,TURN RIGHT INTO SIVE WRIGHT STREET,PROCEED STRAIGHT INTO M2 EAST AND RETURN BACK SAME ROUTE TO SONTONGA MALL TAXI RANK. (Once operated)

- 7.1.1.1 NATALSPRUIT HOSPITAL TAXI RANK IN KATLEHONG (Origin), DUDUZA BLUEGUM VIEW TEMPORARY ALLOCATED TAXI RANK (Destination) - GPEMM(KAPTA)1317(10010F10010800137829)FROM NATALSPRUIT HOSPITAL TAXI RANK LOAD, TURN LEFT INTO HOSPITAL ROAD, AND TURN RIGHT INTO SONTONGA ROAD, TURN LEFT INTO THUTONG STREET, TURN LEFT INTO BIERMAN ROAD, PROCEED STRAIGHT AND JOIN SEFOLO STREET, AND PROCEED STRAIGHT AND RIGHT INTO MOKGAKO STREET, TURN LEFT INTO M.C. BOTHA STREET DROP OFF AND LOAD AT LESEDI SHOPPING CENTRE AND TURN RIGHT INTO BARRY MARAIS ROAD, TURN RIGHT INTO GOLD SPOT TEMPORARY ALLOCATED TAXI RANK DROP OFF AND LOAD, TURN LEFT INTO BARRY MARAIS ROAD, TURN RIGHT INTO R103 PROCEED STRAIGHT AND TURN RIGHT INTO DIANA ROAD, PROCEED AND TURN RIGHT INTO R550 ALBERTON ROAD,TURN LEFT INTO SONNERSTRAAL STREET,INTO DUDUZA BLUE GUM VIEW TEMPORARY ALLOCATED TAXI RANK DROP OFF AND LOAD AND RETURN BACK SAME ROUTE TO NATALSPRUIT HOSPITAL TAXI RANK.
- 7.1.1.1 KATLEHONG KAPTA TAXI RANK (Origin), SPRINGS MAIN TAXI RANK (Destination) -GPEMM(KAPTA)1312(1001OF1001OG00137832)FROM NATALSPRUIT HOSPITAL TAXI RANK LOAD, TURN INTO KGOTSO STREET PROCEED STRAIGHT INTO MASAKHANE STREET,,PROCEED STRAIGHT INTO BLACK REEF ROAD,TURN LEFT INTO NEDERVEEN ROAD,TURN LEFT INTO HEIDELBERG ROAD,TURN LEFT INTO VAN DYK ROAD DROP OFF AND LOAD,PROCEED STRAIGHT INTO NORTH BOUNDARY ROAD DROP OFF AND LOAD,PROCEED STRAIGHT INTO BRAKPAN ROAD DROP OFF AND LOAD,PROCEED STRAIGHT INTO CARNIVAL CITY TAXI RANK DROP OFF AND LOAD,PROCEED STRAIGHT AND JOIN SPRINGS ROAD,TURN LEFT INTO INDUSTRIA STREET,TURN RIGHT INTO SOUTH MAIN REEF ROAD,TURN LEFT INTO 1ST STREET,INTO SPRINGS MAIN TAXI RANK DROP OFF AND LOAD AND RETURN BACK SAME ROUTE TO NATALSPRUIT HOSPITAL TAXI RANK.
- 7.1.1.1 KATLEHONG KAPTA TAXI RANK (Origin), MAJOLA TAXI RANK(KWA THEMA) (Destination) -GPEMM(KAPTA)1312A1(1001OF1000OL00137837)FROM NATALSPRUIT HOSPITAL TAXI RANK LOAD, TURN INTO KGOTSO STREET PROCEED STRAIGHT INTO MASAKHANE STREET, PROCEED STRAIGHT INTO BLACK REEF ROAD,TURN LEFT INTO NEDERVEEN ROAD,TURN LEFT INTO HEIDELBERG ROAD,TURN LEFT INTO VAN DYK ROAD DROP OFF AND LOAD,PROCEED STRAIGHT INTO NORTH BOUNDARY ROAD DROP OFF AND LOAD,PROCEED STRAIGHT INTO BRAKPAN ROAD DROP OFF AND LOAD,PROCEED STRAIGHT AND JOIN SPRINGS ROAD,TURN RIGHT INTO KWA THEMA ROAD,PROCEED STRAIGHT INTO MAJOLA TAXI RANK DROP OFF AND LOAD AND RETURN BACK SAME ROUTE TO NATALSPRUIT HOSPITAL TAXI RANK.
- 7.1.1.1 NATALSPRUIT HOSPITAL TAXI RANK IN KATLEHONG (Origin), MAIN REEF (Primrose) (Destination) -GPEMM(KAPTA)1311(10010F136FX700137842)FROM NATALSPRUIT HOSPITAL TAXI RANK LOAD, TURN LEFT INTO KGOTSO STREET, PROCEED STRAIGHT INTO MASAKHANE STREET PROCEED STRAIGHT INTO BLACK REEF ROAD,PROCEED STRAIGHT INTO WITS RIFLES DRIVE,PROCEED STRAIGHT INTO RUSSEL ROAD,TURN LEFT INTO RAND AIRPORT ROAD DROP OFF AND LOAD,TURN RIGHT INTO POWER STREET DROP OFF AND LOAD,TURN LEFT INTO LAKE ROAD DROP OFF AND LOAD,PROCEED STRAIGHT INTO REFINERY ROAD,TURN LEFT INTO BARLOW STREET,DROP OFF AND LOAD,PROCEED STRAIGHT INTO REFINERY ROAD,TURN LEFT INTO BARLOW STREET,DROP OFF AND LOAD,PROCEED STRAIGHT INTO NASMITH AVENUE DROP OFF AND LOAD,PROCEED STRAIGHT INTO JUPITER STREET, TURN RIGHT INTO LOWER GERMISTON ROAD DROP OFF AND LOAD,TURN LEFT INTO MAIN REEF ROAD DROP OFF AND LOAD,TURN RIGHT INTO CLEVELAND ROAD DRO OFF ADN LOAD,TURN RIGHT INTO JULES STREET,PROCEED STRAIGHT INTO GELDENHUIS

ROAD, PROCEED STRAIGHT INTO CYDONIA ROAD DROP OFF AND LOAD, RETURN BACK SAME ROUTE UNTIL MAIN REEF ROAD TEMPORARY ALLOCATED TAXI RANK DROP OFF AND LOAD AND RETURN BACK SAME ROUTE TO NATALSPSRUIT HOSPITAL TAXI RANK.

- 7.1.1.1 NATALSPRUIT HOSPITAL TAXI RANK IN KATLEHONG (Origin), ZONE 4 KATLEHONG GARDENS (Destination) -GPEMM(KAPTA)1328A5(10010F134ZYQ00137848)FROM NATALSPRUIT HOSPITAL TAXI RANK LOAD TURN LEFT INTO HOSPITAL STREET, TURN RIGHT INTO MPHIKE STREET THROUGH THE FOLLOWING SECTIONS; HLAHATSI, PHAKE, TSOLO, AROUND KATLEHONG HIGH SCHOOL CIRCLE, DROP AND LOAD, HLONGWANE, MOSELIKI,NDLANZI, MOKOENA. MONISI, RAMOKONOPI WEST, POLICE STATION DROP LOAD, DIKOLE, SILUMAVIEW AND KATLEHONG GARDENS INTO A TEMPORALY ALLOCATED RANK AND RETURN THE SAME ROUTE.
- 7.1.1.1 NATALSPRUIT HOSPITAL TAXI RANK IN KATLEHONG (Origin), ELANDSFONTEIN STATION TAXI RANK (Destination) - GPEMM(KAPTA)1316(10010F1000IP00137856)FROM NATALSPRUIT HOSPITAL TAXI RANK LOAD, IO KGOTSO STREET, BLACK REEF ROAD, PROCEED THROUGH DINWIDDLE INTO WITS RIFLES DRIVE INTO RUSSEL ROAD INTO LAKE ROAD, PROCEED INTO JOUBERT STREET, TURN LEFT AT PRESIDENT STREET, TURN LEFT INTO JOHAN RISSIK ROAD DROP AND LOAD, JOIN MAY DEE STREET, JOIN SHAMROCK TURN RIGHT INTO PRETORIA ROAD JOIN KRAFT STREET AND TURN LEFRT INTO ELANDSFONTEIN TAXI RANK DROP AND LOAD RETURN THE SAME ROUTE.
- 7.1.1.1 KATLEHONG KAPTA TAXI RANK (Origin), EAST RAND STATION TAXI RANK (Destination) -GPEMM(KAPTA)1319(1001OF10010100137858)FROM NATALSPRUIT HOSPITAL TAXI RANK LOAD, JOIN KGOTSO STREET, JOIN MASAKHANE STREET, PROCEED WITH BLACK REEF ROAD, TURN RIGHT INTO DEKEMA ROAD, JOIN SAREL HATTING DROP AND LOAD, TURN LEFT INTO HIEDELBERG ROAD, TURN LEFT INTO BOKSBURG ROAD, TURN RIGHT INRO BUTCH JANTJIES STREET DROP AND LOAD, TURN LEFT INTO ELSBURG STREET, TURN LEFT INTO LEON FERREIRA STREET AND TURN LEFT INTO EAST RAND TAXI RANK AND RETURN THE SAME ROUTE.
- 7.1.1.1 NATALSPRUIT HOSPITAL TAXI RANK IN KATLEHONG (Origin), PALMRIDGE TEMPORARY ALLOCATED TAXI RANK (Destination) - GPEMM(KAPTA)1328A4(1001OF10009X00137862)FROM NATALSPRUIT HOSPITAL TAXI RANK LOAD, TURN LEFT INTO HOSPITAL STREET, TURN RIGHT INTO KGOTSO STREET DROP AND LOAD THROUGH THE FOLLOWING SECTIONS THWALA, NCALA, MAVIMBELA, RADEBE, MNGADI AND BUYAFUTHI HOSTEL, TURN LEFT INTO VENUS STREET, TURN RIGHT INTO MASAKHANE ROAD, JOIN PALMRIDGE ROAD, TURN RIGHT INTO CELTIS STREET AND TURN RIGHT INTO PALMRIDGE TAXI RANK DROP AND LOAD AND RETURN THE SAME ROUTE.
- 7.1.1.1 NATALSPRUIT HOSPITAL TAXI RANK IN KATLEHONG (Origin), GERMISTON STATION MAIN TAXI RANK (Destination) - GPEMM(KAPTA)1301(1001OF1001N300137880)FROM NATALSPRUIT HOSPITAL TAXI RANK LOAD, TURN LEFT INTO HOSPITAL STREET,TURN LEFT INTO KGOTSO STREET DROP OFF AND LOAD,PROCEED STRAIGHT INTO MASAKHANE STREET DROP OFF AND LOAD,PROCEED STRAIGHT INTO BLACK REEF ROAD, PROCEED STRAIGHT INTO WITS RIFLES DRIVE DROP OFF AND LOAD,PROCEED STRAGHT INTO RUSSEL ROAD DROP OFF AND LOAD,PROCEED STRAIGHT INTO RUSSEL STRAIGHT INTO JOUBERT STREET DROP OFF AND LOAD,TURN LEFT INTO MEYER STREET DROP OFF AND LOAD,TURN RIGHT INTO JACK STREET DROP OFF AND LOAD,TURN RIGHT INTO RAILWAY STREET DROP OFF AND LOAD,TURN LEFT INTO PLANTATION ROAD DROP OFF INTO GERMISTON STATION TAXI RANK DROP OFF AND LOAD.

RETURN ROUTE: FROM THE TAXI RANK TURN RIGHT INTO PLANTATION ROAD, TURN RIGHT INTO RAND ROAD, TURN LEFT INTO PARK ROAD, TURN LEFT INTO VICTORIA STREET, TURN RIGHT INTO GEORGE STREET, TURN LEFT INTO JOUBERT STREET AND RETURN BACK SAME ROUTE TO NATALSPRUIT HOSPITAL TAXI RANK.

ALTERNATIVE RETURN ROUTE: FROM THE TAXI RANK TURN RIGHT INTO PLANTATION ROAD, TURN LEFT INTO RAILWAY STREET, TURN RIGHT INTO OOSTHUIZEN STREET OR LINTON JONES STREET, PROCEED STRAIGHT AND JOIN POWER STREET, TURN LEFT INTO JOUBERT STREET AND RETURN BACK SAME ROUTE TO NATALSPRUIT HOSPITAL TAXI RANK.

- 7.1.1.1 KATLEHONG KAPTA TAXI RANK (Origin), MASAKHANE (Katlehong & Tokoza) (Destination) -GPEMM(KAPTA)1328(10010F1352C100137887)FROM NATALSPRUIT HOSPITAL TAXI RANK LOAD, TURN LEFT INTO HOSPITAL STREET, TURN RIGHT INTO MASAKHANE ROAD DROP AND LOAD THROUGH THE FOLLOWING SECTIONS; THWALA, NGEMA, GOBA, NCALA, MAVIMBELA, ZUMA, RADEBE, SALI AND MNGADI AND PROCEED TO KWESINE TEMPORALY ALLOCATED RANK AND RETURN SAME ROUTE
- 7.1.1.1 NATALSPRUIT HOSPITAL TAXI RANK IN KATLEHONG (Origin), ZONE 7 / SILUMA TEMP. ALLOCATED TAXI RANK (Destination) - GPEMM(KAPTA)1328A6(1001OF134ZRN00137889)FROM NATALSPRUIT HOSPITAL TAXI RANK LOAD, TURN LEFT INTO HOSPITAL STREET, TURN RIGHT INTO SONTONGA ROAD DROP LOAD THROUGH THE FOLLOWING SECTIONS; MOTSAMAI, MOPEDI, PHAKE, PHOKO, PHADIMA, MOSELIKI, MOFOKENG, MOKOENA,

MONISE, RAMOKOPI EAST, RAMOKONOPI WEST, DIKOLE, MOLELEKI, AP KHUMALO, SILUMA, KATLEHONG GARDENS, DROP AND LOAD INTO A TEMPORARY ALLOCATED TAXI RANK AND RETURN SAME ROUTE.

7.1.1.1 ZONKIZIZWE EXTENTION 2 (SUNRISE) TEMPORARY ALLOCATED TAXI RANK (Origin), GERMISTON STATION MAIN TAXI RANK (Destination) - GPEMM(KAPTA)1304A1(1000B31001N300138073)FROM ZONKIZIZWE EXTENSION 2(SUNRISE) TEMPORARY ALLOCATED TAXI RANK LOAD,PROCEED STRAIGHT INTO KHOTSO STREET,TURN RIGHT INTO MERCURY STREET AND VERNUS STREET DROP OFF AND LOAD,PROCEED STRAIGHT INTO BIERMAN STREET,PROCEED STRAIGHT AND JOIN BRICKFIELD STREET DROP OFF AND LOAD,PROCEED STRAIGHT AND JOIN LEONDALE ROAD DROP OFF AND LOAD,TURN LEFT INTO HEIDELBURG ROAD,TURN LEFT INTO NEDERVEEN ROAD,TURN RIGHT IN TO BLACK REEF ROAD DROP OFF LOAD,TURN RIGHT INTO DEKEMA ROAD DROP OFF AND LOAD,TURN LEFT INTO SHEFFIELD STREET DROP OFF AND LOAD,TURN LEFT INTO GUTHRIE STREET,TURN RIGHT INTO DRUG STREET DROP OFF AND LOAD,TURN LEFT INTO VOORTREKKER STREET,TURN RIGHT INTO ELSBURG ROAD,PROCEED STRAIGHT INTO SIMON BEKKER STREET DROP OFF AND LOAD,TURN LEFT INTO COLINWADE STREET DROP OFF AND LOAD ALONG THE ROUTE,TURN LEFT INTO LINTON JONES ROAD DROP OFF AND LOAD,TURN LEFT INTO MANN RIGHT INTO COLINWADE STREET DROP OFF AND LOAD ALONG THE ROUTE,TURN LEFT INTO LINTON JONES ROAD DROP OFF AND LOAD,TURN LEFT INTO STREET DROP OFF AND LOAD STREET DROP OFF AND LOAD,TURN LEFT INTO COLINWADE STREET DROP OFF AND LOAD ALONG THE ROUTE,TURN LEFT INTO LINTON JONES ROAD DROP OFF AND LOAD,TURN LEFT INTO STREET DROP OFF AND LOAD,TURN LEFT INTO COLINWADE STREET DROP OFF AND LOAD ALONG THE ROUTE,TURN LEFT INTO LINTON JONES ROAD DROP OFF AND LOAD.

RETURN ROUTE: FROM THE TAXI RANK, TURN LEFT INTO RAILWAY STREET, TURN RIGHT INTO LINTON JONES, TURN RIGHT INTO COLLINWADE STREET, AND RETURN BACK SAME ROUTE TO MOLELEKI EXTENSION 2 TEMPORARY ALLOCATED TAXI RANK.

7.1.1.1 ZONKIZIZWE EXTENTION 2 (SUNRISE) TEMPORARY ALLOCATED TAXI RANK (Origin), GERMISTON STATION MAIN TAXI RANK (Destination) - GPEMM*KAPTA)1303A1(1000B31001N300138079)FROM ZONKIZIZWE EXTENSION 2(SUNRISE) TEMPORARY ALLOCATED TAXI RANK LOAD,PROCEED STRAIGHT INTO KHOTSO STREET,TURN LEFT INTO MERCURY STREET AND VERNUS STREET DROP OFF AND LOAD,PROCEED STRAIGHT INTO BIERMAN STREET,PROCEED STRAIGHT AND JOIN BRICKFIELD ROAD,PROCEED STRAIGHT AND JOIN LEONDALE ROAD DROP OFF AND LOAD,PROCEED STRAIGHT AND JOIN OSBORN ROAD DROP OFF AND LOAD,TURN RIGHT INTO OLIVIER ROAD,PROCEED STRAIGHT INTO VOORTREKKER STREET,TURN LEFT INTO ELSBURG ROAD DROP OFF AND LOAD,PROCEED STRAIGHT INTO MEYER STREET DROP OFF AND LOAD,TURN RIGHT INTO JACK STREET DROP OFF AND LOAD,PROCEED STRAIGHT AND JOIN PARK,TURN RIGHT INTO RAILWAY STREET TURN LEFT INTO GERMISTON STATION TAXI RANK DROP OFF AND LOAD.

RETURN ROUTE: FROM THE TAXI RANK TURN RIGHT INTO PLANTATION ROAD, TURN LEFT INTO RAILWAY STREET, TURN RIGHT INTO LINTON JONES, TURN LEFT INTO VICTORIA STREET, TURN LEFT INTO ELSBURG AND RETURN BACK THE SAME ROUTE TO KATLEHONG HOSPITAL TAXI RANK.

7.1.1.1 ZONKIZIZWE EXTENTION 2 (SUNRISE) TEMPORARY ALLOCATED TAXI RANK (Origin), GERMISTON STATION MAIN TAXI RANK (Destination) - GPEMM(KAPTA)1307(1000B31001N300138081)FROM ZONKIZIZWE EXTENSION 2 (SUNRISE) KATLEHONG SOUTH LOAD,TURN RIGHT INTO MERCURY STREET DROP OFF AND LOAD CORNER OF VERNUS STREET AND MERCURY STREET,PROCEED STRAIGHT INTO BRICKFIELD STREET,TURN LEFT INTO N3,OFF RAMP INTO M2 EAST,TURN LEFT INTO REFINERY STREET,TURN LEFT INTO SHALAND STREET DROP OFF AND LOAD,RETURN BACK TO REFINERY STREET,TURN LEFT INTO JACK STREET,PROCEED STRAIGHT INTO PARK STREET,TURN RIGHT INTO RAILWAY STREET,TURN RIGHT INTO PLANTATION STREET INTO GERMISTON STATION TAXI RANK DROP OFF AND LOAD.

RETURN ROUTE: FROM THE TAXI RANK TURN RIGHT INTO PLANTATION ROAD, TURN RIGHT INTO RAND ROAD, TURN LEFT INTO PARK ROAD, PROCEED STRAIGHT INTO JACK STREET, PROCEED STRAIGHT INTO M2 WEST, PROCED STRAIGHT INTO N3 SOUTH AND RETURN BACK SAME ROUTE TO ZONKIZIZWE EXTENSION 2 (SUNRISE)KATLEHONG SOUTH.

- 7.1.1.1 Zonkesizwe (Zonkesizwe) (Origin), Natalspruit Station (Natalspruit Station) (Destination) -GPEMM(KAPTA)1332(1000A21000AL00138085)FROM ZONKIZIZWE EXTENSION 1, 2 AND 3 TAXI RANKS INTO FIRST AVENUE, JOIN CHAT STREET, TURRN RIGHT INTO MERCURY STREET, TURN LEFT INTO VENUS STREET, TURN RIGHT INTO SONTONGA ROAD, TURN RIGHT INTO HOSPITAL STREET TO NATALSPRUIT TAXI RANK DROP AND/ OR PROCEED WITH KGOTSO STREET, TURN LEFT INTO TSHABALALA STREET THROUGH MANDELA SECTION TO A TEMPORALY ALLOCATED TAXI RANK AT NATALSPRUIT STATION WITH INTERMEDIATE PICK UPS AND DROP OFFS AND RETURN SAME ROUTE.
- 7.1.1.1 Sunrise(Katlehong) (Sunrise(Katlehong)) (Origin), JOHANNESBURG METRO MALL TAXI RANK (Destination) -GPEMM(KAPTA)1313A1(1000B31001RW10138093)FROM ZONKIZIZWE EXT.2 TEMPORARY ALLOCATED TAXI RANK(SUNRISE) LOAD, PROCEED STRAIGHT AND JOIN KGOTSO STREET,TURN RIGHT INTO MERCURY STREET DROP OFF AND LOAD CORNER MERCURY AND VERNUS STREET,PROCEED STRAIGHT AND JOIN BRICKFIELD STREET,PROCEED STRAIGHT INTO LEONDALE ROAD,PROCEED STRAIGHT INTO M2 EAST,OFF RAMP INTO RISSIK STREET DROP OFF,TURN LEFT INTO JEPPE STREET,PROCEED STRAIGHT INTO SAUER STREET DROP OFF,TURN LEFT INTO PIM STREET,INTO BREE TAXI RANK DROP OFF AND LOAD.

RETURN ROUTE:FROM BREE TAXI RANK,PROCEED STRAIGHT INTO PIM STREET,TURN LEFT INTO WEST STREET,TURN LEFT INTO BREE STREET,PROCEED STRAIGHT AND TURN LEFT INTO END ,TURN RIGHT INTO ROCKEY STREET,TURN RIGHT INTO SIVE WRIGHT STREET,PROCEED STRAIGHT INTO M2 EAST AND RETURN BACK SAME ROUTE TO SONTONGA MALL TAXI RANK.

- 7.1.1.1 ZONKIZIZWE TAXI RANK (Origin), GERMISTON STATION MAIN TAXI RANK (Destination) -GPEMM(KAPTA)1336(1001OT1001N300138101)FROM ZONKEZIZWE EXTENSION 1,2,3 TAXI RANKS THROUGH THE FOLLOWING STREETS:CHAT STREET, FIRST AVENUE STREET INTO M7(K146), TURN RIGHT INTO MERCURY STREET. PROCEED STRAIGHT TO BRICKFIELD ROAD, LEONDALE ROAD, INTO MEYER STREET AND TURN RIGHT INTO PARK ROAD, TURN RIGHT INTO RAILWAY STREET INTO GERMISTON STATION TAXI RANK DROP OFF AND LOAD AND RETURN BACK SAME ROUTE.
- 7.1.1.1 SPRUITVIEW SHOPPING CENTRE (Origin), Eastgate Mall Rank (Bradford Weg) (Destination) -GPEMM(KAPTA)1315A1(1001US1000HQ00138104)FROM SPRUITVIEW SHOPPING MALL TAXI RANK LOAD,TURN RIGHT INTO MOAGI STREET,TURN RIGHT INTO BRICKFIELD ROAD,PROCEED STRAIGHT INTO LEONDALE ROAD,TURN RIGHT INTO N3 NORTH,PROCEED STRAIGHT AND OFF RAMP INTO VAN BUREN STREET,PROCEED STRAIGHT INTO VAN DE LINDEN ROAD,TURN LEFT INTO SMITH ROAD DROP OFF AND LOAD,TURN RIGHT INTO ANGUS STREET OR TURN LEFT INTO BRADFORD STREET,PROCEED STRAIGHT INTO EAST GATE MALL SHOPPING TAXI RANK DROP OFF AND LOAD RETURN SAME ROUTE UNTIL N3,OFF RAMP INTO LEONDALE ROAD,PROCEED STRAIGHT INTO BRICKFIELD ,TURN RIGHT INTO O.J. SILUMA STREET,TURN RIGHT INTO O..A.D MAGAGULA CRESCENT,U-TURN AND PROCEED TO MAGAGULA,TURN LEFT INTO BRICKFIELD STREET,TURN RIGHT INTO MOAGI STREET INTO SPRUITVIEW SHOPPING MALL TAXI RANK DROP OFF AND LOAD.
- 7.1.1.1 SONTONGA TEMPORARY TAXI RANK (KATLEHONG) CNR. M7 & SONTONGA STR. (Origin), ELS PARK TEMP. ALLOCATEDTAXI RANK (Destination) - GPEMM(KAPTA)1309A1(13502710022U00138108)FROM SONTONGA STREET TEMPORARY ALLOCATED TAXI RANK CORNER M7 AND SONTONGA STREET LOAD, TURN LEFT INTO HOSPITAL STREET, TURN LEFT INTO KGOTSO STREET, PROCEED STRAIGHT INTO MASAKHANE STREET WITH DROP OFFS AND PICK UPS , PROCEED STRAIGHT AND JOIN BLACK REEF ROADTURN LEFT AT NEDERVEEN ROAD DROP OFF AND PICK UP , PROCEED STRAIGHT INTO VAN DYK ROAD , DROP OFF AND PICK UP, TURN LEFT INTO HIEDELBURG ROAD, TURN RIGHT INTO KING FISHER ROAD, TURN RIGHT INTO SUNWARD PARK PICK N' PAY DROP OFF AND LOAD AND RETURN THE SAME ROUTETO NATAL SPRUIT HOSPITAL TAXI RANK.
- 7.1.1.1 NATALSPRUIT HOSPITAL TAXI RANK IN KATLEHONG (Origin), LEONDALE (Spruitview) (Destination) -GPEMM(KAPTA)1328A7(1001L51350ZG00138830)FROM NATALSPRUIT HOSPITAL TAXI RANK LOAD, TURN LEFT INTO HOSPITAL STREET, TURN RIGHT INTO SONTONGA ROAD DROP LOAD THROUGH THE FOLLOWING SECTIONS; MOTSAMAI, MOPEDI, PHAKE, PHOKO, PHADIMA, TURN LEFT INTO VLAKPLAAS ROAD, TURN LEFT INTO BRICKFIELD ROAD, TURN LEFT INTO TSAKA STREET, TURN RIGHT INTO O.A.D. MAGAGULA STREET, PROCEED STRAIGHT WITH MAGAGULA DROP OFF AND LOAD TO SPRUITVIEW GARDENS U-TURN AND TURN LEFT INTO O.P.J. SILUMA DRIVE PROCEED AND JOIN MOAGI STREET, PROCEED STRAIGHT INTO LEONDALE SHOPPING COMPLEX DROP OFF AND LOAD,TURN RIGHT NTO BRICKFIELD ROAD, JOIN LEONDALE ROAD,DROP OFF AND LOAD, TURN RIGHT INTO NOLUTANDO STREET, DROP AND LOAD, PROCEED TO MARBLETON INTO A TEMPORARY ALLOCATED TAXI RANK DROP OFF AND LOAD AND RETURN BACK SAME ROUTE TO KATLEHONG HOSPITAL TAXI RANK.
- 7.1.1.1 NATALSPRUIT HOSPITAL TAXI RANK IN KATLEHONG (Origin), NGUZA (Vosloorus) (Destination) -GPEMM(KAPTA)1328A1(1001L51351CF00138831)FROM NATALSPRUIT HOSPITAL TAXI RANK LOAD, TURN LEFT INTO HOSPITAL STREET, TURN RIGHT INTO SONTONGA STREET, TURN LEFT INTO VLAKPLAAS ROAD DROP OFF AND LOAD, PROCEED STRAIGHT AND JOIN BARRY MARAIS ROAD, TURN LEFT INTO MOKGAKO STREET, TURN LEFT INTO HATTINGH DRIVE, TURN LEFT INTO M.C. BOTHA DRIVE DROP OFF AND LOAD, TURN LEFT INTO SAM SEKOATI STREET DROP OFF AND LOAD, PROCEED STRAIGHT AND TURN LEFT INTO SITHOHIMELA STREET DEROP OFF AND LOAD, TURN RIGHT INTO NGUZA STREET TEMPORARY ALLOCATED TAXI RANK DROP OFF AND LOAD AND RETURN BACK SAME ROUTE TO KATHLEHONG HOSPITAL TAXI RANK.

GOODWOOD

Address to which representations must be submitted: The Secretary, Local Road Transportation Board, Private Bag X8, Goodwood, 7460, and the respective applicant.

Adres waarheen vertoë gerig moet word: Die Sekretaris, Plaaslike Padvervoerraad, Privaat Sak X8, Goodwood, 7460, en die betrokke applikant.

Full particulars in respect of each application are open to inspection at the Local Road Transportation Board's Office, 5 Magnolia, Valencia Park, 1201.

Volle besonderhede ten opsigte van elke aansoek lê ter insae by die Plaaslike Padvervoerraad se Kantoor, Magnolia 5, Valencia Park, 1201.

FROM/VAN: 2014/05/16	TO/TOT: 2014/05/16
FROM/VAN: 2014/05/16	TO/TOT: 2014/05/16

This gazette is also available free online at www.gpwonline.co.za

OP.8284132. (2) MAARMAN JAN J ID NO 6103175052089. (3) DISTRIK: PIKETBERG. POSADRES: SINA STRAAT 25, EENDEKUIL, EENDEKUIL, 7335. (4) NUWE AANSOEK. (5) 1 X 15 PASSASIERS. (6) DIE VERVOER VAN ANDER. (7) MAGTIGING: LEARNERS _____ THE CONVEYANCE OF LEARNERS FROM THEIR RESIDENCES SITUATED IN EENDEKUIL TO THEIR RESPECTIVE SCHOOL EENDEKUIL PRIMARY AND RETURN ALONG THE SAME ROUTE . TIME TABLE ______ PICK UP MORNING 07H30 PICK UP AFTERNOON 12H30 DROP OFF MORNING 07H45 - 08H00 DROP OFF AFTERNOON 12H45 - 13H00 OP.8284284. (2) WES-KAAP BUSDIENS ID NO 200918223023. (3) DISTRICT: CAPE TOWN. POSTAL ADDRESS: P O BOX 626, VREDENBURG, VREDENBURG, 7380. (4) NEW APPLICATION. (5) 1 X 65 PASSENGERS. (6) THE CONVEYANCE OF OTHER. (7) AUTHORITY: LEARNERS. _____ THE CONVEYANCE OF LEARNERS OF CURRO PRIVATE SCHOOL, EJ MALGRATE PRIMARY SCHOOL, HP WILLIAMS PRIMARY SCHOOL, HOPEFIELD HIGH SCHOOL, TOPOLINO PRIVATE SCHOOL, VREDENBURG HIGH SCHOOL, AND WESTON HIGH SCHOOL FROM THEIR RESIDENCES TO THEIR RESPECTIVE SCHOOLS AND RETURN ALONG THE SAME ROUTE. TIME TABLE _____ MORNING 06H20 - 08H00 AFTERNOON 13H40 - 16H00 LEARNERS CONVEYANCE OF LEARNERS STUDENTS OF WEST COAST COLLEGE FROM THEIR RESIDENCES TO THEIR PREMISES AT THE COLLEGE AND RETURN ALONG THE SAME ROUTE . CONTRACT PERIOD : FROM 01/01/2014 - 31/12/2016 CHARTER _____ WITH PICK UP POINTS IN THE WESTERN CAPE TO POINTS WITHIN THE REPUBLIC OF SOUTH AFRICA AND RETURN ALONG THE SAME ROUTE. TOURIST _____ WITH PICK UP POINTS IN THE WESTERN CAPE TO POINTS WITHIN THE REPUBLIC OF SOUTH AFRICA AND RETURN ALONG THE SAME ROUTE. STAFF _____ THE CONVEYANCE OF STAFF FROM THEIR RESIDENCES SITAUTED IN VREDENBURG, SALDANHA AND SANDY POINT TO THEIR PLACE OF EMPLOYMENT WHICH IS GENERAL POST OFFICE STAFF, ORANGEVIS JOINT VENTURE AND WEST POINT PROCESSORS. STAFF _____ THE CONVEYANCE OF STAFF FROM THEIR RESIDENCES IN VREDENBURG, LAAIPLEK AND LAINGVILLE TO THE FACTORY OCEANA BRANDS LIMITED IN STOMPNEUSBAY AND RETURN ALONG THE SAME ROUTE. CONTRACTS VALID FROM 01/01/2014 - 31/12/2016 STAFF -----THE CONVEYNACE OF STAFF (PERSONAL) FROM THEIR RESIDENCES IN VREDENBURG,

SALDANHA AND PICK UP POINTS AS FAR AS VREDENDAL, PAPENDORP, DORINGBAAI, LUTZVILLE AND EBENHAESAR TO RAILWAY LINE'S SITES WESTERN CAPE AREA FROM RESIDENCES TO WHERE SERVICE IS NEEDED TO RAILWAY LINE'S (SITES) FOR UPGRADING OF RAILWAY LINE'S IN WESTERN CAPE. CONTRACT PERIOD 01/01/2014 - 31/12/2016 COMBINE TIME TABLE _____ 03H00 FACTORY (STOMPNEUSBAY) TO LAINGVILLE 05H00 SALDANHA WEST POINT FACTORY 05H00 ORANJEVIS FACTORY (SANDY POINT) LAINGVILLE 05H00 DORINGBAAI AMASONDO RAILWAY SITE VREDENDAL 05H00 LUTZVILLE AMASONDO RAILWAY SITE VREDENDAL 05H00 PAPENDORP AMASONDO RAILWAY SITE VREDENDAL 05H00 EBENHEASAR AMASONDO RAILWAY SITE VREDENDAL 05H30 VREDENBURG TO FACTORY (STOMPNEUSBAY) 05H45 VREDENBURG WEST POINT FACTORY 06H00 LAINGVILLE TO FACTORY (STOMPNEUSBAY) 06H00 LAAIPLEK/VELDDRIF TO FACTORY (STOMPNEUSBAY) 06H00 STOMPNEUSBAAI ORANJEVIS FACTORY (SANDY POINT) LAINGVILLE 06H00 ORANJEVIS FACTORY (SANDY POINT) STOMPNEUSBAAI 06H00 VREDENDAL AMASONDONDO RAILWAY SITE VREDENDAL 06H30 LAIGNVILLE ORANJEVIS FACTORY (SANDY POINT) 06H30 SALDANHA PORTNET/SALKOR TERMINUS SALDANAH 07H00 WEST POINT FACTORY VREDENBURG & SALDANHA 07H10 ORANJEVIS FACTORY (SANDY POINT) LAIGNVILLE 07H15 FACTORY (STOMPNEUSBAY) TO LAINGVILLE 07H15 FACTORY (STOMPNEUSBAY) TO LAAIPLEK/VELDDRIF 07H15 FACTORY (STOMPNEUSBAY) TO VREDENBURG 14H00 LAIGNVILLE TO FACTORY (STOMNEUSBAY) 14H30 FACTORY (STOMNEUSBAY) TO LAIGNVILLE 14H30 LAINGVILLE ORANJEVIS FACTORY (SANDY POINT) 15H00 AMASONDO RAILWAY SITE VREDENDAL DORINGBAAI 15H00 AMASONDO RAILWAY SITE VREDENDAL LUTZVILLE 15H00 AMASONDO RAILWAY SITE VREDENDAL PAPENDORP 15H00 AMASONDO RAILWAY SITE VREDENDAL VREDENDAL 15H00 AMASONDO RAILWAY SITE VREDENDAL EBENHEASAR 15H10 LAINGVILLE ORANJEVIS FACTORY (SANDY POINT) 15H15 FACTORY (STOMPNEUSBAY) TO LAINGVILLE) 16H00 LAINGVILLE TO FACTORY (STOMPNEUSBAY) 17H00 SALDANHA WEST POINT FACTORY 17H00 WEST POINT FACTORY VREDENBURG & SALDANHA 17H00 ORANJEVIS FACTORY (SANDY POINT) LAIGNVILLE 17H00 PORTNET/SALKOR TERMINUS SALDANAH VREDENBURG 17H00 PORTNET SALKOR TERMINUS SALDANHA SALDANHA 17H15 FACTORY (STOMPNEUSBAY) TO LAINGVILLE 17H30 VREDENBURG TO FACTORY (STOMPNEUSBAY) 17H45 VREDENBURG WEST POINT FACTORY 18H00 LAINGVILLE TO FACTORY (STOMPNEUSBAY) 18H00 LAAIPLEK/VELDDRIF TO FACTORY (STOMPNEUSBAY) 18H00 STOMPNEUSBAAI ORANJEVIS FACTORY (SANDY POINT) 18H00 ORANJEVIS FACTORY (SANDY POINT) LAIGNVILLE 18H00 ORANJEVIS FACTORY (SANDY POINT) STOMPNEUSBAAI 18H00 RAILWAY SITE VREDENDAL DORINGBAAI 18H00 RAILWAY SITE VREDENDAL LUTZVILLE 18H00 RAILWAY SITE VREDENDAL PAPENDORP 18H00 RAILWAY SITE VREDENDAL VREDENDAL 18H00 RAILWAY SITE VREDENDAL EBENHEASAR

OP.8284287. (2) WES-KAAP BUSDIENS ID NO 200918223023. (3) DISTRICT: VREDENBURG. POSTAL ADDRESS: P O BOX 626, VREDENBURG, VREDENBURG, 7380. (4) ADDITIONAL AUTHORITY, PERMIT NO. 1806190/0 FROM WES-KAAP BUSDIENS (45 X PASSENGERS, DISTRICT: VREDENBURG). (5) 1 X 45 PASSENGERS. (6) THE CONVEYANCE OF OTHER. (7) AUTHORITY: Permit No. 1806190/0 EXISTING _____ CONVEYANCE OF STAFF _____ DETAILED ROUTE IS VIEWABLE @ THE VANGATE SHARED SERVICE CENTRE, PROVINCIAL REGULATORY ENTITY, C/O BOSDUIF AND VOLSTRUIS STREET, ATHLONE. ADDITIONAL AUTHORITY _____ SEE ROUTE AS PER APPLICATION NUMBER:8284284 OP.8284288. (2) WES-KAAP BUSDIENS ID NO 200918223023. (3) DISTRICT: VREDENBURG. POSTAL ADDRESS: P O BOX 626, VREDENBURG, VREDENBURG, 7380. (4) NEW APPLICATION. (5) 1 X 65 PASSENGERS. (6) THE CONVEYANCE OF OTHER. (7) AUTHORITY: SEE ROUTE AS PER APPLICATION NUMBER:8284284 OP.8284289. (2) WES-KAAP BUSDIENS ID NO 200918223023. (3) DISTRICT: VREDENBURG. POSTAL ADDRESS: P O BOX 626, VREDENBURG, VREDENBURG, 7380. (4) ADDITIONAL AUTHORITY, PERMIT NO. 1806193/0 FROM WES-KAAP BUSDIENS (65 X PASSENGERS, DISTRICT: VREDENBURG). (5) 1 X 65 PASSENGERS. (6) THE CONVEYANCE OF OTHER. (7) AUTHORITY: Permit No. 1806193/0 EXISTING _ _ _ _ _ _ _ _ _ CONVEYANCE OF EMPLOYEES DETAILED ROUTE IS VIEWABLE @ THE VANGATE SHARED SERVICE CENTRE, PROVINCIAL REGULATORY ENTITY, C/O BOSDUIF AND VOLSTRUIS STREET, ATHLONE. ADDITIONAL AUTHORITY _____ SEE ROUTE AS PER APPLICATION NUMBER:8284284 OP.8284290. (2) WES-KAAP BUSDIENS ID NO 200918223023. (3) DISTRICT: XALANGA. POSTAL ADDRESS: P O BOX 626, VREDENBURG, VREDENBURG, 7380. (4) ADDITIONAL AUTHORITY, PERMIT NO. 1802565/0 FROM WES-KAAP BUSDIENS (55 X PASSENGERS, DISTRICT: XALANGA). (5) 1 X 55 PASSENGERS. (6) THE CONVEYANCE OF OTHER. (7) AUTHORITY: Permit No. 1802565/0 CHARTER SERVICE _____ FROM PICK UP IN WESTERN CAPE TO RSA AND RETURN. ADDITIONAL AUTHORITY ------SEE ROUTE AS PER APPLICATION NUMBER:8284284 OP.8284292. (2) WES-KAAP BUSDIENS ID NO 200918223023. (3) DISTRICT: VREDENBURG. POSTAL ADDRESS: P O BOX 626, VREDENBURG, VREDENBURG, 7380. (4) NEW APPLICATION. (5) 1 X 65 PASSENGERS. (6) THE CONVEYANCE OF

PERSONS ON A PARTICULAR BUS ROUTE. (7) AUTHORITY: SEE ROUTE AS PER APPLICATION NUMBER:8284284 OP.8284293. (2) WES-KAAP BUSDIENS ID NO 200918223023. (3) DISTRICT: CAPE TOWN. POSTAL ADDRESS: P O BOX 626, VREDENBURG, VREDENBURG, 7380. (4) NEW APPLICATION. (5) 1 X 65 PASSENGERS. (6) THE CONVEYANCE OF PERSONS ON A PARTICULAR BUS ROUTE. (7) AUTHORITY: SEE ROUTE AS PER APPLICATION NUMBER: 8284284 OP.8284294. (2) WES-KAAP BUSDIENS ID NO 200918223023. (3) DISTRICT: VREDENBURG. POSTAL ADDRESS: P O BOX 626, VREDENBURG, VREDENBURG, 7380. (4) NEW APPLICATION. (5) 1 X 65 PASSENGERS. (6) THE CONVEYANCE OF OTHER. (7) AUTHORITY: SEE ROUTE AS PER APPLICATION NUMBER:8284284 OP.8284300. (2) KRIGE JAN ID NO 7203045589085. (3) DISTRICT: KNYSNA. POSTAL ADDRESS: 18 SEEPERDJIE STRAAT, HORNLEE WESS, KNYSNA, 6570. (4) ADDITIONAL AUTHORITY, PERMIT NO. 401454/4 FROM KRIGE JAN (15 X PASSENGERS, DISTRICT: KNYSNA). (5) 1 X 15 PASSENGERS. (6) THE CONVEYANCE OF TAXI PASSENGERS. (7) AUTHORITY: Permit No. 401454/4 EXISTING AUTHORITY MINIBUS TAXI SERVICE _____ DETAILED ROUTE IS @ THE VANGATE SHARED SERVICE CENTRE, PROVINCIAL REGULATORY ENTITY, C/O BOSDUIF AND VOLSTRUIS STREET, ATHLONE. ADDITIONAL AUTHORITY ------P86 KNYSNA SANLAM TAXI RANK - PORT ELIZABETH _____ FROM SANLAM TAXI RANK IN KNYSNA TURN LEFT TO N2 VIA PLETTENBERG BAY VIA HUMANSDORP VIA JEFFREYS BAY PROCEED TO PORT ELIZABETH TURN LEFT TO STRUANDALE ROAD TO DAKU ROAD TO NJOLI SQUARE TAXI RANK DROP OFF AND RETURN. P83 KNYSNA SANLAM TAXI RANK - QUEENSTOWN FROM SANLAM TAXI RANK IN KNYSNA JOIN N2 PASS PLETTENBERG BAY PASS HUMANSDORP PASS JEFFREYS BAY PASS PORT ELIOZABETH PASS GRAHAMSTOWN PASS FORT BEAUFORT PASS SEYMOUR PASS WHITTLESEA PROCEED TO QUEENSTOWN TAXI RANK DROPP OFF AND RETURN. P85 KNYSNA SANLAM TAXI RANK - UMTATA _____ FROM SANLAM TAXI RANK IN KNYSNA TURN LEFT JOIN N2 PASS PLETTENBERG BAY PASS HUMANSDORP PASS JEFFREYS BAY PASS PORT ELIZABETH PASS GRAHAMSTOWN PASS FORT BEAUFORT PASS CATH CART PASS COFIMVABA PASS ENGCOBO PROCEED TO UMTATA TAXI RANK DROP OFF AND RETURN. P82 KNYSNA SANLAM TAXI RANK - KEISKAMAHOEK _____ FROM SANLAM TAXI RANK IN KNYSNA TURN LEFT JOIN N2 PASS PLETTENBERG BAY PASS HUMANSDORP PASS JEFFREYS BAY PASS PORT ELIZABETH PASS GRAHAMSTOWN PASS FORT BEAUFORT PASS ALICE PASS MIDDLEDRIFT PASS DEBENEK TURN LEFT PASS NTABAKANDODA PROCEED TO KEISKAMAHOEK TAXI RANK DROP OFF AND RETURN. P84 KNYSNA SANLAM TAXI RANK - LUSIKISIKI _____ FROM SANLAM TAXI RANK IN KNYSNA TURN LEFT TO JOIN N2 VIA PLETTENBERG BAY VIA HUMANSDORP VIA JEFFREYS BAY VIA PORT ELIZABETH VIA GRAHAMSTOWN VIA PEDDIE VIA KING WILLIAMS TOWN VIA KOMGA VIA BUTTERWORTH VIA IDUTYWA VIA UMTATA VIA LIBODE VIA PORT ST. JOHNS PROCEED TO LUSIKISIKI TAXI RANK DROP OFF.

P81 KNYSNA SANLAM TAXI RANK - EAST LONDON

FROM SANLAM TAXI RANK IN KNYSNA JOIN N2 VIA PLETTENBERG BAY VIA HUMANSDORP VIA PORT ELIZABETH VIA PORT ALFRED PROCEED TO EAST LONDON TAXI RANK DROP OFF AND RETURN. T88 KNYSNA SANLAM TAXI RANK - KHAYELITSHA _____ FROM SANLAM TAXI RANK IN KNYSNA TURN LEFT JOIN N2 VIA SEDGEFIELD VIA WILDERNESS VIA GEORGE VIA MOSSELBAY VIA ALBERTINIA VIA RIVERSDALE VIA SWELLENDAM VIA RIVIERSONDEREND VIA SOMERSET WEST AND PROCEED TO KHAYALITSHA TAXI RANK, SITE B, DROP OFF AND RETURN. OP.8284303. (2) SAMPSON RUSSEL RONALD CIPRION RRC ID NO 6807175303082. (3) DISTRICT: SWELLENDAM. POSTAL ADDRESS: MILNERSTRAAT, BONNIEVALE, 6730. (4) NEW APPLICATION. (5) 1 X 32 PASSENGERS. (6) THE CONVEYANCE OF OTHER. (7) AUTHORITY: SCHOLAR _____ THE CONVEYANCE OF LEARNERS FROM THEIR RESIDENCES SITUATED IN HAPPY VALLEY AND MOUNTAIN VIEW IN BONNIEVALE TO THEIR RESPECTIVE SCHOOLS IN GELUKSHOOP, BONNIEVALE AND DE VILLIERS PRIMARY SCHOOL IN ROBERTSON AND RETURN. TIME TABLE _____ MORNING 06H30 - 08H00 AFTERNOON 12H00 - 16H00 STAFF THE CONVEYANCE OF EMPLOYEES FROM THEIR RESIDENCES SITUATED IN BONNIEVALE TO THEIR RESPECTIVE WORKPLACE AT LANGEBERG, ASHTON FOODS AND MOOIVALLEY IN ASHTON, ROBERTSON AND BONNIEVALE AND RETURN. TIME TABLE _____ MORNING 05H00 - 09H00 AFTERNOON 13H00 - 16H00 EVENING 21H00 - 22H30 OP.8284304. (2) SAMPSON RUSSEL RONALD CIPRION RRC ID NO 6807175303082. (3) DISTRICT: SWELLENDAM. POSTAL ADDRESS: MILNERSTRAAT, BONNIEVALE, 6730. (4) NEW APPLICATION. (5) 1 X 32 PASSENGERS. (6) THE CONVEYANCE OF OTHER. (7) AUTHORITY: SCHOLAR TRANSPORT _____ CONVEYANCE OF LEARNERS FROM THEIR RESIDENCE SITUATED IN HAPPY VALLEY, MOUNTAIN VIEW AND ROBERTSON TO THEIR RESPECTIVE SCHOOLS GELUKSHOOP PRIMARY AND DE VILLIERS PRIMARY AND RETURN ALONG THE SAME ROUTE. TIMETABLE _____ MORNING 06H30 - 08H00 AFTERNOON 12H00 - 16H00 STAFF TRANSPORT _____ CONVEYANCE OF EMPLOYEES FROM THEIR RESIDENCE SITUATED IN BONNIEVALE (MOUNTAIN VIEW AND HAPPY VALLEY) TO THEIR RESPECTIVE WORKPLACES LANGEBERG AND ASHTON FOODS, MOOIVALLEY DAIRY AND RETURN. TIMETABLE MORNING 05H00 - 09H00 AFTERNOON 13H00 - 16H00

EVENING 21H00 - 22H30 OP.8284308. (2) HOORN JOHN DONOVAN JD ID NO 6109055169083. (3) DISTRICT: BELLVILLE. POSTAL ADDRESS: 23 HOP STREET, SCOTTSVILLE, KRAAIFONTEIN, 7570. (4) NEW APPLICATION. (5) 1 X 10 PASSENGERS. (6) THE CONVEYANCE OF OTHER. (7) AUTHORITY: CHARTER _____ FROM PICK UP POINTS WITHIN A RADIUS OF 35 KILOMETRES FROM PLACE OF BUSINESS SITUATED AT NO 23 HOP STREET, SCOTTSVILLE, KRAAIFONTEIN TO POINTS WITHIN THE REPUBLIC OF SOUTH AFRICA AND RETURN. SCHOLAR _____ THE CONVEYANCE OF LEARNERS FROM THEIR PLACES OF RESIDENCES TO ARISTEA PRIMARY, BERNADINO HEIGHTS HIGH AND FANIE THERON PRIMARY AND RETURN. TIME TABLE _____ MORNING 06H00 - 08H30 AFTERNOON 12H30 - 16H30 OP.8284309. (2) HOORN JOHN DONOVAN JD ID NO 6109055169083. (3) DISTRICT: BELLVILLE. POSTAL ADDRESS: 23 HOP STREET, SCOTTSVILLE, KRAAIFONTEIN, 7570. (4) NEW APPLICATION. (5) 1 X 15 PASSENGERS. (6) THE CONVEYANCE OF OTHER. (7) AUTHORITY: CHARTER SERVICE _____ FROM PICK UP POINTS SITUATED WITHIN 35KM FROM PLACE OF BUSINESS SITUATED AT 23 HOP STREET, SCOTTSVILLE, KRAAIFONTEIN TO POINTS WITHIN THE REPUBLIC OF SOUTH AFRICA AND RETURN. SCHOLAR SERVICE -----CONVEYANCE OF LEARNERS FROM THEIR PLACE OF RESIDENCES TO THEIR RESPECTIVE SCHOOLS NAMELY ARISTEA PRIMARY, BERNADINO HEIGHTS HIGH SCHOOL AND FANIE THERON PRIMARY SCHOOL AND RETURN. TIME TABLE _____ PICK UP : 06:00AM PICK UP : 12:30PM DROP OFF : 08:30AM DROP OFF : 16:30PM OP.8284310. (2) INTERCAB ID NO 200814378623. (3) DISTRICT: CAPE TOWN. POSTAL ADDRESS: 35A ARNOLD SREET, OBSERVATORY, 7925, 7925. (4) NEW APPLICATION. (5) 1 X 4 PASSENGERS. (6) THE CONVEYANCE OF OTHER. (7) AUTHORITY: CHARTER _____ FROM PICK UP POINTS WITHIN A RADIUS OF 50 KILOMETRES FROM PLACE OF BUSINESS SITUATED AT NO 35A ARNOLD STREET, OBSERVATORY TO POINTS WITHIN THE REPUBLIC OF SOUTH AFRICA AND RETURN. OP.8284313. (2) INTERCAB ID NO 200814378623. (3) DISTRICT: CAPE TOWN. POSTAL ADDRESS: 35A ARNOLD SREET, OBSERVATORY, 7925, 7925. (4) NEW APPLICATION. (5) 1 X 4 PASSENGERS. (6) THE CONVEYANCE OF OTHER. (7) AUTHORITY: CHARTER _____ FROM PICK UP POINTS WITHIN A RADIUS OF 50 KILOMETRES FROM PLACE OF BUSINESS SITUATED AT NO 35A ARNOLD STREET, OBSERVATORY TO POINTS WITHIN THE REPUBLIC OF SOUTH AFRICA AND RETURN.

OP.8284315. (2) INTERCAB ID NO 200814378623. (3) DISTRICT: CAPE TOWN. POSTAL ADDRESS: 35A ARNOLD SREET, OBSERVATORY, 7925, 7925. (4) NEW APPLICATION. (5) 1 X 4 PASSENGERS. (6) THE CONVEYANCE OF OTHER. (7) AUTHORITY: CHARTER _____ FROM PICK UP POINTS WITHIN A RADIUS OF 50 KILOMETRES FROM PLACE OF BUSINESS SITUATED AT 35A ARNOLD STREET, OBSERVATORY TO POINTS WITHIN THE REPUBLIC OF SOUTH AFRICA AND RETURN. OP.8284316. (2) INTERCAB ID NO 200814378623. (3) DISTRICT: CAPE TOWN. POSTAL ADDRESS: 35A ARNOLD SREET, OBSERVATORY, 7925, 7925. (4) NEW APPLICATION. (5) 1 X 4 PASSENGERS. (6) THE CONVEYANCE OF OTHER. (7) AUTHORITY: CHARTER FROM PICK UP POINTS WITHIN A RADIUS OF 50 KILOMETRES FROM PLACE OF BUSINESS SITUATED AT 35A ARNOLD STREET, OBSERVATORY TO POINTS WITHIN THE REPUBLIC OF SOUTH AFRICA AND RETURN. OP.8284317. (2) INTERCAB ID NO 200814378623. (3) DISTRICT: CAPE TOWN. POSTAL ADDRESS: 35A ARNOLD SREET, OBSERVATORY, 7925, 7925. (4) NEW APPLICATION. (5) 1 X 4 PASSENGERS. (6) THE CONVEYANCE OF OTHER. (7) AUTHORITY: CHARTER ____ FROM PICK UP POINTS WITHIN A RADIUS OF 50 KILOMETRES FROM PLACE OF BUSINESS SITUATED AT 35A ARNOLD STREET, OBSERVATORY, CAPE TOWN TO POINTS WITHIN THE REPUBLIC OF SOUTH AFRICA AND RETURN. OP.8284321. (2) ROUTE SIX TRANSPORT SERVICE ID NO 201209511007. (3) DISTRICT: WYNBERG. POSTAL ADDRESS: ADMINISTRATION BLOCK B, NORTHERN TERMINAL, M/PLAIN, 7785 C/O ROUTE SIX TAXI ASS 19 ETOSHA STREET, PORTLANDS, MITCHELL'S PLAIN, 7785. (4) NEW APPLICATION. (5) 1 X 15 PASSENGERS. (6) THE CONVEYANCE OF TAXI PASSENGERS. (7) AUTHORITY: S63 MITCHELL'S PLAIN - VANGATE MALL _____ FROM MITCHELL'S PLAIN STATION TRANSPORT INTERCHANGE SITUATED BETWEEN 1ST AVENUE AND ALPHA STREET, RIGHT INTO ALPHA STREET, LEFT INTO 10TH AVENUE, RIGHT INTO CHARLIE STREET, LEFT INTO AZ BERMAN DRIVE, LEFT INTO THE R300, RIGHT INTO VANGUARD DRIVE, LEFT INTO VANGATE MALL MINIBUS TAXI TERMINUS AND RETURN. S64 MITCHELL'S PLAIN - VANGATE MALL ------FROM MITCHELL'S PLAIN STATION TRANSPORT INTERCHANGE SITUATED BETWEEN 1ST AVENUE AND ALPHA STREET, RIGHT INTO ALPHA STREET, LEFT INTO 10TH AVENUE, RIGHT INTO CHARLIE STREET, LEFT INTO AZ BERMAN DRIVE, LEFT INTO WESTPOORT DRIVE, RIGHT INTO MERRYDALE ROAD, RIGHT INTO LAVENDER ROAD, RIGHT INTO EISLEBEN ROAD, LEFT INTO HIGHLANDS DRIVE, RIGHT INTO VANGUARD DRIVE, PROCEED ALONG VANGUARD DRIVE, LEFT INTO VANGATE MALL TO VANGATE MALL MINIBUS TAXI TERMINUS AND RETURN. S65 MITCHELL'S PLAIN - VANGATE MALL (VIA CROSS ROADS) _____ FROM MITCHELLS'S PLAIN STATION TRANSPORT INTERCHANGE SITUATED BETWEEN 1ST

AVENUE AND ALPHA STREET, RIGHT INTO ALPHA STREET, LEFT INTO 10TH AVENUE, RIGHT INTO CHARLIE STREET, LEFT INTO AZ BERMAN DRIVE, LEFT INTO WESPOORT DRIVE, RIGHT INTO MERRYDALE ROAD, LEFT INTO LAVENDER ROAD, RIGHT INTO EISLEBEN ROAD, PROCEED STRAIGHT ALONG EISLEBEN ROAD WHICH BECOMES NEW EISLEBEN ROAD, RIGHT INTO BORCHARDS QUARRY ROAD, LEFT ONTO N2 PROCEED ALONG THE N2, LEFT ONTO VANGUARD DRIVE, OFF-RAMP, LEFT INTO VANGUARD DRIVE, LEFT INTO VANGATE MALL TO VANGATE MALL MINIBUS TAXI TERMINUS AND RETURN.

OP.8284322. (2) ROUTE SIX TRANSPORT SERVICE ID NO 201209511007. (3) DISTRICT: WYNBERG. POSTAL ADDRESS: ADMINISTRATION BLOCK B, NORTHERN TERMINAL, M/PLAIN, 7785 C/O ROUTE SIX TAXI ASS 19 ETOSHA STREET, PORTLANDS, MITCHELL'S PLAIN, 7785. (4) NEW APPLICATION. (5) 1 X 15 PASSENGERS. (6) THE CONVEYANCE OF TAXI PASSENGERS. (7) AUTHORITY: S63.MITCHELL'S PLAIN - VANGATE MALL

FROM MITCHELL'S PLAIN STATION TRANSPORT INTERCHANGE SITUATED BETWEEN 1ST AVENUE AND ALPHA STREET, RIGHT INTO ALPHA STREET, LEFT INTO 10TH AVENUE, RIGHT INTO CHARLIE STREET, LEFT INTO AZ BERMAN DRIVE, LEFT INTO THE R300, RIGHT INTO VANGUARD DRIVE, LEFT INTO VANGATE MALL MINIBUS TAXI TERMINUS AND RETURN.

S64.MITCHELL'S PLAIN - VANGATE MALL

FROM MITCHELL'S PLAIN STATION TRANSPORT INTERCHANGE SITUATED BETWEEN 1ST AVENUE AND ALPHA STREET, RIGHT INTO ALPHA STREET, LEFT INTO 10TH AVENUE, RIGHT INTO CHARLIE STREET, LEFT INTO AZ BERMAN DRIVE, LEFT INTO WESTPOORT DRIVE, RIGHT INTO MERRYDALE ROAD, RIGHT INTO LAVENDER ROAD, RIGHT INTO EISLEBEN ROAD, LEFT INTO HIGHLANDS DRIVE, RIGHT INTO VANGUARD DRIVE, PROCEED ALONG VANGUARD DRIVE, LEFT INTO VANGATE MALL TO VANGATE MALL MINIBUS TAXI TERMINUS AND RETURN.

S65.MITCHELL'S PLAIN - VANGATE MALL (VIA CROSS ROADS)

FROM MITCHELLS'S PLAIN STATION TRANSPORT INTERCHANGE SITUATED BETWEEN 1ST AVENUE AND ALPHA STREET, RIGHT INTO ALPHA STREET, LEFT INTO 10TH AVENUE, RIGHT INTO CHARLIE STREET, LEFT INTO AZ BERMAN DRIVE, LEFT INTO WESPOORT DRIVE, RIGHT INTO MERRYDALE ROAD, LEFT INTO LAVENDER ROAD, RIGHT INTO EISLEBEN ROAD, PROCEED STRAIGHT ALONG EISLEBEN ROAD WHICH BECOMES NEW EISLEBEN ROAD, RIGHT INTO BORCHARDS QUARRY ROAD, LEFT ONTO N2 PROCEED ALONG THE N2, LEFT ONTO VANGUARD DRIVE, OFF-RAMP, LEFT INTO VANGUARD DRIVE, LEFT INTO VANGATE MALL TO VANGATE MALL MINIBUS TAXI TERMINUS AND RETURN.

OP.8284323. (2) ROUTE SIX TRANSPORT SERVICE ID NO 201209511007. (3) DISTRICT: WYNBERG. POSTAL ADDRESS: ADMINISTRATION BLOCK B, NORTHERN TERMINAL, M/PLAIN, 7785 C/O ROUTE SIX TAXI ASS 19 ETOSHA STREET, PORTLANDS, MITCHELL'S PLAIN, 7785. (4) NEW APPLICATION. (5) 1 X 15 PASSENGERS. (6) THE CONVEYANCE OF TAXI PASSENGERS. (7) AUTHORITY: S63 MITCHELL'S PLAIN - VANGATE MALL

FROM MITCHELL'S PLAIN STATION TRANSPORT INTERCHANGE SITUATED BETWEEN 1ST AVENUE AND ALPHASSTREET, RIGHT INTO ALPHA STREET, LEFT INTO 10TH AVENUE, RIGHT INTO CHARLIE STREET, LEFT INTO A Z BERMAN DRIVE, PROCEED ALONG A Z BERMAN DRIVE, LEFT INTO R300 RIGHT INTO VANGUARD DRIVE PROCEED STRAIGHT ALONG VANGUARD DRIVE, LEFT INTO VANGATE MALL TO VANGATE MALL MINIBUS TAXI TERMINUS AND RETURN.

S64 MITCHELL'S PLAIN - VANGATE MALL

FROM MITCHELL'S PLAIN STATION TRANSPORT INTERCHANGE SITUATED BETWEEN 1ST AVENUE AND ALPHA STREET, RIGHT INTO ALPHA STREET, LEFT INTO 10TH AVENUE, RIGHT INTO CHARLIE STREET, LEFT INTO A Z BERMAN DRIVE, LEFT WESPOORT DRIVE, RIGHT INTO MERRYDALE ROAD, RIGHT INTO LAVENDER ROAD, RIGHT INTO EISLEBEN ROAD, LEFT INTO HIGHLANDS DRIVE, RIGHT INTO VANGUARD DRIVE, PROCEED ALONG VANGUARD DRIVE LEFT INTO VANGATE MALL TO VANGATE MALL MINIBUS TAXI TERMINUS AND RETURN.

S65 MITCHELL'S PLAIN - VANGATE MALL (VIA CROSS ROADS, N2)

FROM MITCHELL'S PLAIN STATION TRANSPORT INTERCHANGE SIUATED BETWEEN 1ST AVENUE AND ALPHA STREET RIGHT INTO ALPHA STREET, LEFT INTO 10TH AVENUE RIGHT INTO CHARLIE STREET, LEFT INTO A Z BERMAN DRIVE, LEFT INTO WESPOORT DRIVE, RIGHT INTO MERRYDALE ROAD, LEFT INTO LAVENDER ROAD, RIGHT INTO EISLEBEN ROAD PROCEED STRAIGHT ALONG EISLEBEN ROAD WHICH BECOMES NEW EISLEBEN ROAD, RIGHT INTO BORCHERDS QUARRY ROAD, LEFT ONTO N2 PROCEED ALONG THE N2, LEFT ONTO VANGUARD DRIVE OFF-RAMP LEFT INTO VANGUARD DRIVE, LEFT INTO VANGATE MALL TO VANGATE MALL MINIBUS TAXI TERMINUS AND RETURN.

OP.8284325. (2) ROUTE SIX TRANSPORT SERVICE ID NO 201209511007. (3) DISTRICT: WYNBERG. POSTAL ADDRESS: ADMINISTRATION BLOCK B, NORTHERN TERMINAL, M/PLAIN, 7785 C/O ROUTE SIX TAXI ASS 19 ETOSHA STREET, PORTLANDS, MITCHELL'S PLAIN, 7785. (4) NEW APPLICATION. (5) 1 X 15 PASSENGERS. (6) THE CONVEYANCE OF TAXI PASSENGERS. (7) AUTHORITY: S63.MITCHELL'S PLAIN - VANGATE MALL

FROM MITCHELL'S PLAIN STATION TRANSPORT INTERCHANGE SITUATED BETWEEN 1ST AVENUE AND ALPHA STREET, RIGHT INTO ALPHA STREET, LEFT INTO 10TH AVENUE, RIGHT INTO CHARLIE STREET, LEFT INTO AZ BERMAN DRIVE, LEFT INTO THE R300, RIGHT INTO VANGUARD DRIVE, LEFT INTO VANGATE MALL MINIBUS TAXI TERMINUS AND RETURN.

S64.MITCHELL'S PLAIN - VANGATE MALL

FROM MITCHELL'S PLAIN STATION TRANSPORT INTERCHANGE SITUATED BETWEEN 1ST AVENUE AND ALPHA STREET, RIGHT INTO ALPHA STREET, LEFT INTO 10TH AVENUE, RIGHT INTO CHARLIE STREET, LEFT INTO AZ BERMAN DRIVE, LEFT INTO WESTPOORT DRIVE, RIGHT INTO MERRYDALE ROAD, RIGHT INTO LAVENDER ROAD, RIGHT INTO EISLEBEN ROAD, LEFT INTO HIGHLANDS DRIVE, RIGHT INTO VANGUARD DRIVE, PROCEED ALONG VANGUARD DRIVE, LEFT INTO VANGATE MALL TO VANGATE MALL MINIBUS TAXI TERMINUS AND RETURN.

S65.MITCHELL'S PLAIN - VANGATE MALL (VIA CROSS ROADS)

FROM MITCHELLS'S PLAIN STATION TRANSPORT INTERCHANGE SITUATED BETWEEN 1ST AVENUE AND ALPHA STREET, RIGHT INTO ALPHA STREET, LEFT INTO 10TH AVENUE, RIGHT INTO CHARLIE STREET, LEFT INTO AZ BERMAN DRIVE, LEFT INTO WESPOORT DRIVE, RIGHT INTO MERRYDALE ROAD, LEFT INTO LAVENDER ROAD, RIGHT INTO EISLEBEN ROAD, PROCEED STRAIGHT ALONG EISLEBEN ROAD WHICH BECOMES NEW EISLEBEN ROAD, RIGHT INTO BORCHARDS QUARRY ROAD, LEFT ONTO N2 PROCEED ALONG THE N2, LEFT ONTO VANGUARD DRIVE, OFF-RAMP, LEFT INTO VANGUARD DRIVE, LEFT INTO VANGATE MALL TO VANGATE MALL MINIBUS TAXI TERMINUS AND

OP.8284335. (2) BOAST GORDAN DESMOND GD ID NO 6302085088080. (3) DISTRICT: MALMESBURY. POSTAL ADDRESS: PO BOX 684, MILNERTON, MILNERTON, 7435. (4) NEW APPLICATION. (5) 1 X 8 PASSENGERS. (6) THE CONVEYANCE OF TOURISTS. (7) AUTHORITY: TOURIST

RETURN.

FROM PICK UP POINTS WITHIN A RADIUS OF 35 KILOMETERS FROM PLACE OF BUSINESS SITUATED AT 8 PEAR LIMPET LANE, MELKBOSSTRAND TO POINTS WITHIN THE WESTERN CAPE AND RETURN ALONG THE SAME ROUTE.

OP.8284336. (2) DUMILE COLLIN C ID NO 7002165467084. (3) DISTRICT: WYNBERG. POSTAL ADDRESS: 6 DURRELL STREET, MANDALAY, MITCHELLS PLAIN, 7785 C/O BLOSSOM DYAKOPU 9630 DYAKALASHE STREET, LOWER CROSS ROADS, PHILLIPI, 7785. (4) ADDITIONAL AUTHORITY, PERMIT NO. 1758829/3 FROM DUMILE COLLIN C (15 X PASSENGERS, DISTRICT: WYNBERG). (5) 1 X 15 PASSENGERS. (6) THE CONVEYANCE OF TAXI PASSENGERS. (7) AUTHORITY: Permit No. 1758829/3

EXISTING AUTHORITY

DETAILED ROUTE IS VIEWABLE @ THE VANGATE SHARED SERVICE CENTRE, PROVINCIAL REGULATORY ENTITY, C/O BOSDUIF AND VOLSTRUIS STREET, ATHLONE. ADDITIONAL AUTHORITY

K36 GUGULETU - KILLARNEY

FROM EYONA TAXI RANK, RIGHT INTO NY1, LEFT INTO KLIPFONTEIN ROAD, RIGHT INTO DUINEFONTEIN ROAD, LEFT INTO N2, RIGHT INTO VANGUARD DRIVE, RIGHT INTO VIKING WAY, LEFT INTO SHOWGROUND AVENUE AND DROP-OFF, BACK TO SHOWGROUND AVENUE, RIGHT INTO VIKING WAY, RIGHT INTO VANGUARD DRIVE, JOIN AND CONTINUE WITH N7, LEFT BOSMANSDAMWEG, LEFT INTO CENTURY AVENUE AND DROP-OFF AT RATANGA JUNCTION, RETURN BACK TO CENTURY AVENUE JOIN AND PROCEED WITH MONTAGUE DRIVE, RIGHT AT KOEBERG ROAD, LEFT INTO BLAAUWBERG, PROCEED ALONG MARINE DRIVE TO MELKBOSSTRAND, PROCEED OVER THE R27, WEST COAST ROAD TO N7, RIGHT INTO N7, ALONG N7 TO POTSDAM ROAD, RIGHT INTO POTSDAM ROAD, ALONG POTSDAM ROAD TO TAXI RANK AT KILLARNEY AND RETURN FROM KILLARNEY RIGHT KOEBERG ROAD, LEFT PLATTEKLOOF ROAD, RIGHT N7 CONTINUE AND JOIN VANGUARD DRIVE, LEFT N2, LEFT DUINEFONTEIN, RIGHT NY1, LEFT NY108, RIGHT NY6, LEFT NY5, RIGHT NY78, RIGHT INTO NY3A, RIGHT INTO NY1, RIGHT INTO EYONA RANK.

C16 GUGULETU - CAPE TOWN

FROM EYONA TAXI RANK AT GUGULETU, RIGHT INTO NY1, LEFT INTO KLIPFONTEIN ROAD, RIGHT INTO DUINEFONTEIN ROAD, LEFT INTO N2 WHICH BECOMES SETTLERS WAY, ALONG EASTERN BOULEVARD, LEFT INTO OSWALD PIROW ROAD, RIGHT TO TOP DECK CAPE TOWN RAILWAY STATION AND RETURN ALONG THE SAME ROUTE. M74 GUGULETHU - MOWBRAY

FROM TAXI RANK AT EYONA, RIGHT INTO NY1, LEFT INTO KLIPFONTEIN ROAD, ALONG KLIPFONTEIN ROAD WHICH BECOMES DURBAN ROAD INTO PETERS ROAD AT THE EASTERN SIDE OF MOWBRAY AND RETURN.

C15 GUGULETHU - SEA POINT

FROM EYONA TAXI RANK AT GUGULETHU, RIGHT INTO NY1, LEFT INTO NY3, LEFT INTO NY78, BACK INTO NY3, LEFT INTO NY1, LEFT INTO NY75, RIGHT INTO NY72, RIGHT INTO LANSDOWNE ROAD, RIGHT INTO DUINEFONTEIN ROAD, LEFT INTO N2 WHICH BECOMES SETTLERS WAY, ALONG EASTERN BOULEVARD, LEFT INTO OSWALD PIROW ROAD,RIGHT TO DROP-OFF AT TOP DECK CAPE TOWN RAILWAY STATION, LEFT INTO OSWALD PIROW ROAD, LEFT INTO HERTZOG BOULEVARD, LEFT INTO HEERENGRACHT, RIGHT INTO HANS STRYDOM AVENUE, LEFT INTO BUITENGRACHT STREET, RIGHT INTO SOMERSET ROAD, ALONG SOMERSET ROAD WHICH BECOMES MAIN ROAD TO REGENT STREET SEA POINT (DROP-OFF ONLY) AND RETURN ALONG THE SAME ROUTE SUBJECT TO THE CONDITION THAT ON THE RETURN TRIP PASSENGERS MAY ONLY BE PICKED UP AT TOP DECK CAPE TOWN RAILWAY STATION. P65 GUGULETHU - ATHLONE

FROM GUGULETHU EYONA TAXI RANK, RIGHT INTO NY1, LEFT INTO NY108, WHICH BECOMES KLIPFONTEIN ROAD, TURN RIGHT INTO DOBSON STREET, INTO ATHLONE AND RETURN THE SAME ROUTE.

Q44 GUGULETHU - MUTUAL

FROM EYONA TAXI RANK, TURN LEFT INTO NY3, TURN LEFT INTO NY78, TURN INTO NY5, TURN RIGHT INTO NY6 TURN LEFT INTO NY108 WHICH BECOMES KLIPFONTEIN ROAD, TURN RIGHT INTO DUINEFONTEIN ROAD, TURN LEFT INTO N2, TURN LEFT INTO VANGUARD DRIVE TURN-OFF AND RIGHT INTO LEFT INTO VANGUARD DRIVE, TURN LEFT INTO GUNNER CIRCLE TURN LEFT INTO VIKING WAY WHICH BECOMES PINELANDS M16 PINELANDS TURN RIGHT INTO MUTUAL WAY AND INTO MUTUAL TAXI RANK FROM MUTUAL TAXI RANK TURN RIGHT INTO JAN SMUTS DRIVE, TURN LEFT INTO M16 PINELANDS WHICH BECOMES VIKING WAY TURN RIGHT INTO GUNNERS CIRCLE TURN RIGHT INTO VANGUARD DRIVE TURN LEFT INTO N2 TURN LEFT INTO M10 BELLVILLE WHICH BECOMES MODDERDAM ROAD TURN RIGHT INTO NY1 TURN LEFT INTO NY18 TURN RIGHT INTO NY3 TURN LEFT INTO NY1 TURN RIGHT INTO MY78 TURN RIGHT INTO NY3 TURN LEFT INTO NY1 TURN RIGHT INTO GUGULETHU TAXI RANK.

6 GUGULETHU - SEA POINT

FROM EYONA TAXI RANK AT GUGULETU, RIGHT INTO NY 1, LEFT INTO NY 3, LEFT INTO NY 78, BACK INTO NY 3, LEFT INTO NY 1, LEFT INTO NY 75, RIGHT INTO NY72, RIGHT INTO LANSDOWNE ROAD, RIGHT INTO DUINEFONTEIN ROAD, LEFT INTO SETTLERS WAY, ALONG EASTERN BOULEVARD, LEFT INTO OSWALD PIROW ROAD, RIGHT TO DROP -OFF AT TOP DECK CAPE TOWN RAILWAY STATION, LEFT INTO OSWALD PIROW ROAD, LEFT INTO HERTZOG BOULEVARD, LEFT INTO HEERENGRACHT, RIGHT INTO STRAND STREET, RIGHT INTO CHIAPPINI STREET, LEFT INTO SOMERSET ROAD, ALONG SOMERSET ROAD WHICH BECOMES MAIN ROAD TO REGENT STREET SEA POINT (DROP-OFF ONLY) AND RETURN ALONG THE SAME ROUTE SUBJECT TO THE CONDITION THAT PASSENGERS MAY ONLY BE PICKED UP ON THE RETURN JOURNEY AT TOP DECK CAPE TOWN RAILWAY STATION. G90 GUGULETU - EAST LONDON

FROM GUGULETU, EYONA, RIGHT INTO NY1, RIGHT INTO NY108, LEFT INTO NTLANGANISO ROAD, RIGHT INTO THE N2, LEFT INTO THE R300, RIGHT INTO THE N1 TO BEAUFORT WEST, TURN ONTO R61 TO ABERDEEN, THEN PROCEED ALONG N9, THROUGH GRAAFF-REINET TO N9/R61, TURN-OFF, PROCEED ALONG R61 TO CRADOCK. AT CRADOCK TURN ONTO N10 AND PROCEED ALONG N10 TOWARDS COOKHOUSE, THEN TURN ONTO R63 PASSING THROUGH BEDFORD, ADELAIDE, FORT BEAUFORT, ALICE, KING WILLIAMS TOWN, PROCEED ALONG ALEXANDER ROAD WHICH BECOMES N2, CONTINUE ALONG N2 TO THE AMALINDA OFF-RAMP, TURN-OFF ONTO THE AMALINDA OFF-RAMP TO THE STOP STREET, TURN RIGHT INTO VOORTREKKER ROAD AND PROCEED ALONG VOORTREKKERROAD WHICH BECOMES AMALINDA MAIN ROAD TO THE FRERE HOSPITAL, TURN RIGHT INTO LENNOX ROAD TO THE 4 WAY STOP AT THE ORIENTAL PLAZA, PROCEED THROUGH THE 4 WAY STOP ALONG MILNER ROAD TO THE STOP STREET, TURN RIGHT INTO ST JOHN'S ROAD TO THE ROBOT, THEN TURN LEFT INTO NORTH WEST EXPRESS WAY, WHICH BECOMES BUFFALO STREET, TURN INTO EAST LONDON TAXI CITY RANK AND RETURN ALONG THE SAME ROUTE. K79 GUGULETHU - KEISKAMMAHOEK

FROM EYONA TAXI RANK AT GUGULETHU RIGHT INTO NY1, LEFT INTO KLIPFONTEIN ROAD, RIGHT INTO DUINEFONTEIN ROAD, RIGHT INTO N2 ALONG N2 LEFT INTO R300 ALONG R300 TO N1 TOWARDS PAARL, ALONG N1 TO BEAUFORT WEST INTO DONKIN STREET, RIGHT INTO R61 ALONG R61 TO ABERDEEN, GRAAFF REINET, RIGHT INTO SOMERSET EAST INTO FORT BEAUFORT, ALICE LEFT TO KEISKAMMAHOEK AND RETURN. F95 GUGULETU - UMTATA

FROM EYONA TAXI RANK IN GUGULETU, RIGHT INTO NY1, LEFT INTO KLIPFONTEIN ROAD, RIGHT INTO DUINEFONTEIN ROAD, RIGHT ONTO N2, ALONG N2, LEFT ONTO R300, ALONG R300 TO NI TOWARDS PAARL ALONG N1 TO BEAUFORT WEST INTO DONKIN STREET, RIGHT INTO R61 TO ABERDEEN, LEFT ONTO R57 ALONG R57 TO

QUEENSTOWN INTO R61 ALONG R61 TO TAXI RANK IN UMTATA AND RETURN ALONG THE SAME ROUTE. OP.8284353. (2) RAUTENBACH SONJA LOUISE SL ID NO 6907140219080. (3) DISTRICT: PAARL. POSTAL ADDRESS: 64 MAGNOLI STREET, KLEIN NEDERBURG, PAARL, 7646. (4) NEW APPLICATION. (5) 1 X 7 PASSENGERS. (6) THE CONVEYANCE OF OTHER. (7) AUTHORITY: SCHOLARS _____ THE CONVEYANCE OF LEARNERS FROM RESIDENCE SITUATED IN MAGNOLIA, NEDERBURG, MOUNTAIN VIEW, RIVERSIDE, CHARLESTON HILL TO RESPECTED SCHOOLS WILLIAM LLOYD PRIMARY, PAARLZIGH PRIMARY, NEW ORLEANS SECONDARY, AL-AZHAR ALONG THE SAME ROUTE. TIMETABLE _____ MORNING: 06H30 - 08H30 AFTERNOON: 12H30 - 16H00 OP.8284354. (2) ARTHUR JOHN WYNGAARD AJ AJ ID NO 5606155080087. (3) DISTRICT: EERSTE RIVER. POSTAL ADDRESS: 85 LAURIMER STREET, EERSTERIVER, CAPE TOWN, 7100. (4) NEW APPLICATION. (5) 1 X 16 PASSENGERS. (6) THE CONVEYANCE OF OTHER. (7) AUTHORITY: SCHOLARS _____ FROM PLACE OF RESIDENCE SITUATED AT EERSTE RIVER, BLUE DOWNS AND KUILSRIVER TO LITTLE LIGHT HOUSE DAY CARE CENTRE AND RETURN. TIMETABLE _____ MORNING:04H45 - 06H30 AFTERNOON: 15H00 -18H30 RETURN ROUTE _____ MORNING: 06H30 - 08H30 AFTERNOON: 18H00 - 18H30 OP.8284370. (2) WIWI SIKELE VICTOR SV ID NO 6402035491085. (3) DISTRICT: WYNBERG. POSTAL ADDRESS: 4949 MANDELA STREET, VILLAGE 4, PHILLIPPI, 7785. (4) NEW APPLICATION. (5) 1 X 16 PASSENGERS. (6) THE CONVEYANCE OF TAXI PASSENGERS. (7) AUTHORITY: N65.PHILIPPI - ATHLONE STATION FROM PHILLIPI STATION TAXI RANK: LEFT INTO INGULUBE STREET, LEFT INTO LANSDOWNE ROAD, RIGHT INTO DUINEFONTEIN ROAD, LEFT INTO KLIPFONTEIN ROAD, ALONG KLIPFONTEIN ROAD, UNTIL LEFT INTO OLD KLIPFONTEIN ROAD TO THE TAXI RANK IN ATHLONE AND RETURN ALONG THE SAME ROUTE. N66.PHILIPPI - MOWBRAY -------FROM PHILLIPI STATION TAXI RANK: LEFT INTO INGULUBE STREET, LEFT INTO LANSDOWNE ROAD, RIGHT INTO DUINEFONTEIN ROAD, LEFT INTO KLIPFONTEIN ROAD, ALONG KLIPFONTEIN ROAD UNTIL IT BECOMES DURBAN ROAD TO TAXI RANK AT THE EASTERN SIDE OF MOWBRAY RAILWAY STATION MOWBRAY AND RETURN ALONG THE SAME ROUTE. N67.PHILIPPI - CAPE TOWN FROM PHILLIPI STATION TAXI RANK: LEFT INTO INGULUBE STREET, LEFT INTO LANSDOWNE ROAD, RIGHT INTO DUINEFONTEIN ROAD, LEFT N2 ALONG N2 SETTLERS WAY LEFT INTO OSWALD PIROW ROAD, RIGHT INTO TOP DECK CAPE TOWN RAILWAY

STATION AND RETURN ALONG THE SAME ROUTE.

N68.PHILIPPI - KILLARNEY

FROM PHILLIPI STATION TAXI RANK: LEFT INTO INGULUBE STREET, LEFT INTO LANSDOWNE ROAD, RIGHT INTO DUINEFONTEIN ROAD, LEFT ONTO R12, RIGHT INTO VANGUARD DRIVE, LEFT AT OFF RAMP TO BOSMANSDAM ROAD, PROCEED ALONG BOSMANSDAM ROAD, RIGHT INTO MONTAGUE DRIVE, RIGHT AT KOEBERG ROAD, LEFT INTO BLAAUWBERG ROAD, RIGHT INTO MARINE DRIVE TO BLUE PETER HOTEL, BLAAUWBERG, PROCEED ALONG MARINE DRIVE TO MELKBOSSTRAND, PROCEED OVER THE R27, WEST COAST ROAD, TO N7, RIGHT INTO N7 TO POTSDAM ROAD TO TAXI RANK KILLARNEY AND RETURN ALONG THE SAME ROUTE.

OP.8284382. (2) SOMAGACA NKOSENTSHA N ID NO 8009125730088. (3) DISTRICT: WYNBERG. POSTAL ADDRESS: 21779 HUGH MASEKELA CRESCENT, MANDELA PARK, KHAYELITSHA, 7784. (4) NEW APPLICATION. (5) 1 X 10 PASSENGERS. (6) THE CONVEYANCE OF OTHER. (7) AUTHORITY: STAFF

THE CONVEYANCE OF STAFF FROM THEIR WORK PLACE NO.252 ALBERT ROAD, THE LOCAL GRILL, WOODSTOCK TO THEIR RESIDENCES, CAPE TOWN, MAITLAND, OBSERVATORY, LANGA, NYANGA, PHILLIPI, DELFT, KHAYELITSHA AND RETURN. TIMETABLE

EVENING: 22H45 - 01H00

OP.8284387. (2) JONKERS BONITA ELLEN BONTHEL BEB ID NO 7507050208088. (3) DISTRICT: VREDENBURG. POSTAL ADDRESS: 12 ANEMONE STREET, LOUWVILLE, VREDENBURG, 7380. (4) NEW APPLICATION. (5) 1 X 10 PASSENGERS. (6) THE CONVEYANCE OF OTHER. (7) AUTHORITY: SCHOLARS THE CONVEYANCE OF LEARNERS FROM THEIR RESIDENCE SITUATED IN VREDENBURG TO THEIR RESPECTIVE SCHOOLS NAMELY VREDENBURG PRIMARY AND RETURN ALONG THE SAME ROUTE. TIMETABLE _____ MORNING: 06H00 - 07H45 AFTERNOON: 13H00 - 16H00 OP.8284393. (2) DAVIDS BERTRAM CHARLES BC ID NO 6412165238081. (3) DISTRICT: KUILSRIVIER. POSTAL ADDRESS: 22 ASTER STREET, SAREPTA, KUILSRIVER, 7580. (4) NEW APPLICATION. (5) 1 X 12 PASSENGERS. (6) THE CONVEYANCE OF OTHER. (7) AUTHORITY: SCHOLARS _____ THE CONVEYANCE OF LEARNERS FROM THEIR RESIDENCE SITUATED IN SAREPTA HIGHBURY, KALKFONTEIN, JAGTERSHOIF, DIE PAN, KUILSRIVER (DORPLAND LANGVERWAGHT TO THEIR RESPECTIVE SCHOOLS: ROUXVALLE, SONEIKE, IRISTA SAREPTA PRIMARY, KUILSRIVER PRIMARY SCHOOL, VROLIKE VINKIES EDUCARE, KIDS HAVEN EDUCARE AND RETURN. TIMETABLE _____ MORNING:06H00 - 08H00

AFTERNOON: 12H00 - 18H00

OP.8284406. (2) ARRIVE IN STYLE AND SHUTTLE SERVICES ID NO 201002092123. (3) DISTRICT: GANYESA. POSTAL ADDRESS: PO BOX 1019, KRAAIFONTEIN,

KRAAIFONTEIN, 7570. (4) NEW APPLICATION. (5) 1 X 22 PASSENGERS. (6) THE CONVEYANCE OF OTHER. (7) AUTHORITY: CHARTER _____ FROM PICK UP POINTS WITHIN A RADIUS OF 50 KILOMETRES FROM PLACE OF BUSINESS SITUATED AT 822 LIBERTY GRANDE, GOODWOOD TO POINTS WITHIN THE REPUBLIC OF SOUTH AFRICA AND RETURN. TOURIST _____ FROM PICK UP POINTS WITHIN A RADIUS OF 50 KILOMETRES FROM PLACE OF BUSINESS SITUATED AT 822 LIBERTY GRANDE, GOODWOOD TO POINTS WITHIN THE REPUBLIC OF SOUTH AFRICA AND RETURN. OP.8284410. (2) HENDRICKS MOGAMAT NUR MN ID NO 8112225223085. (3) DISTRICT: CAPE TOWN. POSTAL ADDRESS: 41 D ALEXANDER ROAD, CLAREMONT, CAPE TOWN, 7780. (4) NEW APPLICATION. (5) 1 X 5 PASSENGERS. (6) THE CONVEYANCE OF OTHER. (7) AUTHORITY: CHARTER ____ FROM PICK UP POINTS WITHIN A RADIUS OF 35 KILOMETRES FROM PLACE OF BUSINESS SITUATED AT 410 ALEXANDER ROAD, RONDEBOSCH EAST, CAPE TOWN TO POINTS WITHIN THE WESTERN CAPE AND RETURN. OP.8284413. (2) NGCATU ZANEMVULA Z ID NO 5301075433083. (3) DISTRICT: GEORGE. POSTAL ADDRESS: P.O.BOX 3198, GEORGE INDUSTRIA, 6536. (4) ADDITIONAL AUTHORITY, PERMIT NO. 504287/11 FROM NGCATU ZANEMVULA Z (13 X PASSENGERS, DISTRICT: GEORGE). (5) 1 X 13 PASSENGERS. (6) THE CONVEYANCE OF TAXI PASSENGERS. (7) AUTHORITY: Permit No. 504287/11 EXISTING AUTHORITY _____ 880 THEMBALETHU - GEORGE _____ FROM POINTS WITHIN THE SUBURB OF THEMBALETHU ALONG SANDKRAAL ROAD, LEFT INTO NGCAKANI STREET, RIGHT INTO SANDKRAAL ROAD, LEFT TO NEW EXTENSION WITHOUT STREET NAMES, LEFT INTO SANDKRAAL ROAD, INTO ALBERT STREET, RIGHT INTO CRADOCK STREET, RIGHT INTO TAXI RANK INTO CRADOCK STREET GEORGE AND RETURN ALONG THE SAME ROUTE SUBJECT TO CONDITION THAT NO PASSENGERS ARE PICK UP ALONG SANDKRAAL ROAD. 971 THEMBALETHU - GEORGE _____ FROM TAXI RANK IN THEMBALETHU VIA SANDKRAAL ROAD, INTO ALBERT STREET, RIGHT INTO CRADDOCK STREET TO TAXI RANK IN CRADDOCK STREET GEORGE AND RETURN ALONG THE SAME ROUTE. CHARTER SERVICE _____ FROM THEMBALETHU TO POINTS SITUATED WITHIN A RADIUS OF 800KM AND RETURN SUBJECT TO THE CONDITION THAT THIS AUTHORITY IS ONLY FOR FRIDAYS, SATURDAYS, SUNDAYS AND PUBLIC HOLIDAYS. CHARTER SERVICE _____ FROM PICK UP POINTS IN GEORGE TO POINTS WITHIN THE R.S.A AND RETURN. WORKERS IN THE EMPLOYMENT OF KING GEORGE PROTEA HOTEL _____ WORKERS IN THE EMPLOYMENT OF KING GEORGE PROTEA HOTEL, FROM TEIR PLACES OF RESIDENCE WITHIN THE MUNICIPAL AREA OF GEORGE TO KING GEORGE PROTEA HOTEL AND RETURN.

WORKERS IN THE EMPLOYMENT OF NEW PLANT NURSERY _____ WORKERS IN THE EMPLOYMENT OF NEW PLANT NERSERY FROM THEIR PLACES OF RESIDENCE WITHIN THE MUNICIPAL AREA OF GEORGE, TO NEW PLANT NERSERY VICTORIA BAY (GEORGE) AND REURN. WORKERS IN THE EMPLOYMENT OF FANCOURT _____ GRANTED CONYEYANCE OF EMPLOYEES IN THE EMPLOYMENT OF FANCOURT FROM THEIR PLACE OF RESIDENTS TO THEIR PLACE OF EMPLOYMENT AT FANCOURT AND RETURN AS PER TIME. WORKERS / STAFF STAFF EMPLOYED BY VIEWS HOTEL FROM THEIR PLACE OF RESIDENCE WITHIN THE GEORGE MUNICIPAL AREA TO THEIR PLACE OF WORK IN THE GEORGE MUNICIPAL AREA AND RETURN. TIMETABLE: _____ AS PER CONTRACT AGREEMENT. ADDITIONAL AUTHORITY _____ WORKERS / STAFF _____ THE CONVEYANCE OF HYATT REGENCY OUBAAI AND SPA STAFF FROM THEIR RESIDENCE WITHIN THE GEORGE MUNICIPAL AREA TO THEIR PLACE OF EMPLOYMENT AT REGENCY OUBAAI AND SPA AND RETURN. TIME TABLE _____ SEASON (PERIOD TO BE SPECIFIED BY THE EMPLOYER) 05H00 - 14H00 08H00 - 17H00 11H00 - 20H00 14H00 - 23H00 23H00 - 07H00 OUT OF SEASON (PERIOD TO BE SPECIFIED BY THE EMPLOYER) 06H00 - 15H00 08H00 - 17H00 10н00 - 19н00 14H00 - 23H00 23H00 - 07H00 OP.8284414. (2) NGCATU ZANEMVULA Z ID NO 5301075433083. (3) DISTRICT: GEORGE. POSTAL ADDRESS: P.O.BOX 3198, GEORGE INDUSTRIA, 6536. (4) ADDITIONAL AUTHORITY, PERMIT NO. 504286/5 FROM NGCATU ZANEMVULA Z (21 X PASSENGERS, DISTRICT: GEORGE). (5) 1 X 21 PASSENGERS. (6) THE CONVEYANCE OF TAXI PASSENGERS. (7) AUTHORITY: Permit No. 504286/5 EXISTING AUTHORITY -------CHARTER SERVICE _____ FROM THEMBALETHU TO POINTS SITUATED WITHIN A RADIUS OF 800 KM AND RETURN. CHARTER SERVICE ------WITH PICK UP POINTS WITHIN GEORGE TO POINTS WITHIN THE REPUBLIC OF SOUTH AFRICA AND RETURN. CONVEYANCE OF STAFF _____ IN THE EMPLOYMENT OF KING GEORGE PROTEA HOTEL & NEW PLANT NURSERY FROM

THEIR RESIDENCES TO THE PREMISES OF THE ABOVE ESTABLISHMENTS AND RETURN. IN TERMS OF A TIMETABLE. CONVEYANCE OF PASSENGERS _____ EMPLOYEES IN THE EMPLOYMENT OF LOERIE PARK AND DENNE OORD FROM 07H15 TO 08H30.FROM THEMBALETHU IN SANDKRAAL ROAD, RIGHT INTO PIENAAR STREET, RIGHT ONTO FOTHERINGHAM STREET INTO ST MARY'S STREET, LEFT INTO MILLER STREET, INTO MISSION STREET TO THE DISTRICT MUNICIPALITY, LEFT INTO KNYSNA ROAD, RIGHT INTO EERSTE STREET, LEFT INTO MEYER STREET, RIGHT INTO MITCHELL STREET, LEFT INTO STOCKENSTROM, RIGHT INTO WELLINGTON STREET, RIGHT INTO AGSTE LAAN LEFT INTO DASSIE STREET, IN DENNE OORD. WHERE THE BUS MOVES OVER TO CALEDON STREET RIGHT INTO CAMPHERDRIFT WAY LEFT INTO ARBOUR WAY, RIGHT INTO PLANTASIE STREET AND RETURN. ADDITIONAL AUTHORITY WORKERS / STAFF _____ THE CONVEYANCE OF HYATT REGENCY OUBAAI AND SPA STAFF FROM THEIR RESIDENCE WITHIN THE GEORGE MUNICIPAL AREA TO THEIR PLACE OF EMPLOYMENT AT HYATT REGENCY OUBAAI AND SPA AND RETURN. TIME TABLE _____ SEASON (PERIOD TO BE SPECIFIED BY THE EMPLOYER) 05H00 - 14H0008H00 - 17H00 11H00 - 20H00 14H00 - 23H00 23H00 - 07H00 OUT OF SEASON (PERIOD TO BE SPECIFIED BY THE EMPLOYER) 06H00 - 15H00 08H00 - 17H00 10н00 - 19н00 14H00 - 23H00 23H00 - 07H00 OP.8284415. (2) NGCATU ZANEMVULA Z ID NO 5301075433083. (3) DISTRICT: CAPE TOWN. POSTAL ADDRESS: P.O.BOX 3198, GEORGE INDUSTRIA, 6536. (4) ADDITIONAL AUTHORITY, PERMIT NO. 1815977/0 FROM NGCATU ZANEMVULA Z (22 X PASSENGERS, DISTRICT: CAPE TOWN). (5) 1 X 22 PASSENGERS. (6) THE CONVEYANCE OF OTHER. (7) AUTHORITY: Permit No. 1815977/0 EXISTING AUTHORITY -----STAFF _____ STAFF EMPLOYED BY VIEWS HOTEL, KING GEORGE HOTEL AND NEW PLANT NURSERY FROM THEIR PLACE OF RESIDENCE WITHIN THE GEORGE MUNICIPAL AREA TO THEIR PLACE OF WORK IN THE GEORGE MUNICIPAL AREA AND RETURN. TIMETABLE: _ _ _ _ _ _ _ _ _ _ _ _ _ _ _ AS PER CONTRACT AGREEMENT. CHARTER SERVICE:-_____ FROM POINTS WITH A RADIUS OF 20KM FROM THE PLACE OF BUSINESS SITUATED AT 1194 INKWENKEZI, ZONE 4, THEMBALETHU, GEORGE TO POINTS WITHIN THE REPUBLIC OF SOUTH AFRICA AND RETURN. ADDITIONAL AUTHORITY _____

WORKERS / STAFF _____ THE CONVEYANCE OF HYATT REGENCY OUBAAI AND SPA STAFF FROM THEIR RESIDENCE WITHIN THE GEORGE MUNICIPAL AREA TO THEIR PLACE OF EMPLOYMENT AT HYATT REGENCY OUBAAI AND SPA AND RETURN. TIME TABLE SEASON (PERIOD TO BE SPECIFIED BY THE EMPLOYER) 05H00 - 14H00 08H00 - 17H00 11H00 - 20H00 14H00 - 23H00 23H00 - 07H00 OUT OF SEASON (PERIOD TO BE SPECIFIED BY THE EMPLOYER) 06H00 - 15H00 08H00 - 17H00 10н00 - 19н00 14H00 - 23H00 23H00 - 07H00 OP.8284429. (2) CAPE MEANDER TOURS AND TRANSFERS CC ID NO 200811233523. (3) DISTRICT: CAPE TOWN. POSTAL ADDRESS: 61 HEATHERLEY ROAD, LANSDOWNE, CAPE TOWN, 7764. (4) NEW APPLICATION. (5) 1 X 8 PASSENGERS. (6) THE CONVEYANCE OF OTHER. (7) AUTHORITY: TOURIST _____ FROM PICK UP POINTS WITHIN A RADIUS OF 20 KILOMETRES FROM POINTS OF BUSINESS SITUATED AT 61 HEATHERLEY ROAD, LANDSDOWNE TO POINTS WITHIN THE WESTERN CAPE AND RETURN. OP.8284431. (2) RED CARPET ADVERTISING (PTY) LTD ID NO 201113607907. (3) DISTRICT: CAPE TOWN. POSTAL ADDRESS: P O BOX 575, RONDEBOSCH, CAPE TOWN, 7701. (4) NEW APPLICATION. (5) 1 X 8 PASSENGERS. (6) THE CONVEYANCE OF OTHER. (7) AUTHORITY: TOURIST _____ FROM PICK UP POINTS WITHIN A RADIUS OF 50 KILOMETRES FROM PLACE OF BUSINESS SITUATED IN CAPE TOWN TO POINTS WITHIN THE REPUBLIC OF SOUTH AFRICA AND RETURN. OP.8284458. (2) GAHL CUPIDO C C ID NO 6001125204083. (3) DISTRICT: DZANANI. POSTAL ADDRESS: 1686 ANKER STREET, LUTZVILLE WES, 8165. (4) NEW APPLICATION. (5) 1 X 5 PASSENGERS. (6) THE CONVEYANCE OF TAXI PASSENGERS. (7) AUTHORITY: LUTZVILLE WEST - LUTZVILLE ------FROM TAXI RANK AT LUTZVILLE WEST IN KOKERBOOM STREET RIGHT ONTO R362 FROM R362 PROCEED TO FARMS ALONG THE R362 AND RETURN TO THE R362 WHICH BECOMES STASIE ROAD RIGHT INTO MATZIKAMA ROAD INTO LUTZVILLE SUBURB PROCEED TO TAXI RANK BEHIND THE CHEMIST AND RETURN ALONG THE SAME ROUTE. LUTZVILLE - VREDENDAL _____ FROM TAXI RANK AT LUTZVILLE WEST IN KOKERBOOM STREET RIGHT ONTO R362 RIGHT ONTO R363 WHICH BECOMES KERK STREET IN VREDENDAL LEFT AT ROBOT IN VOORTREKKER ROAD LEFT INTO LOOP STREET RIGHT INTO WATERKANT STREET PROCEED TO TAXI RANK AND RETURN ALONG THE SAME ROUTE. LUTZVILLE WEST - STRANDFONTEIN

FROM TAXI RANK AT LUTZVILLE INTO KOKERBOOM STREET LEFT ONTO R362 PROCEED TO INTERSECTION IN STRANDFONTEIN RIGHT INTO STRANDFONTEIN ROAD PROCEED TO MUNICIPALITY OFFICE AND RETURN ALONG THE SAME ROUTE.

OP.8284459. (2) JACOBS KAREL CORNEELS KC KC ID NO 7306155127081. (3) DISTRICT: DZANANI. POSTAL ADDRESS: 1254 JAKARANDA STREET, LUTZVILLE, 8165. (4) NEW APPLICATION. (5) 1 X 15 PASSENGERS. (6) THE CONVEYANCE OF OTHER. (7) AUTHORITY: F33.LUTZVILLE - VREDENDAL

FROM TAXI RANK IN LUTZVILLE POSTOFFICE IN LUTZVILLE [LOAD], LEFT INTO MATSIKAMASTREET, RIGHT INTO STATIONWAY, RIGHT ONTO R363, INTO KERKSTREET VREDENDAL, LEFT INTO VOORTREKKERSTREET, RIGHT INTO LOOPSTREET UNTIL TAXI RANK IN VREDENDAL AND RETURN ALONG THE SAME ROUTE. N6.LUTZVILLE - CAPE TOWN

FROM PICK UP POINT AT STATIONWAY,LUTZVILLE ALONG WITH R363 TO KERK STREET,VREDENDAL,LEFT INTO VOORTREKKER WAY,RIGHT INTO LOOOP STREET TO TAXI RANK AND RETURN TO THE OPPOSITE DIRECTION TO VOORTREKKER STREET,ALONG WITH R27,RIGHT ONTO THE N7 TO POINTS WITHIN THE CAPE TOWM MUNICIPAL AREA AND RETURN ALONG THE OPPOSITE DIRECTION. CHARTER

FROM PICK UP POINTS FROM PLACE OF BUSINESS SITUATED AT 1254 JAKARANDA STREET,LUTZVILLE TO PLACES WITHIN THE REPUBLIC OF SOUTH AFRICA AND RETURN.

OP.8284460. (2) STEVENS DANFRED LANDRU DL DL ID NO 7702135176083. (3) DISTRICT: VREDENDAL. POSTAL ADDRESS: 3 JANUARIE STREET, DORINGBAAI, 8151. (4) NEW APPLICATION. (5) 1 X 14 PASSENGERS. (6) THE CONVEYANCE OF TAXI PASSENGERS. (7) AUTHORITY: J31.DOORNBAY - VREDENDAL

FROM DOORNBAY, MAASBANKER STREET, RIGHT INTO KERK STREET, IN THE DIRECTION OF STRANDFONTEIN(R363)TO DROP OFF AND PICK UP POINTS BETWEEN FARMS ONTO R363, LEFT INTO VOORTREKKER WAY, RIGHT INTO LOOP STREET, RIGHT INTO WATERKANT STREET, LEFT TO TAXI RANK IN VREDENDAL AND RETURN ALONG THE SAME ROUTE.

OP.8284464. (2) LAS EDWIN HEIN EH ID NO 7205075183085. (3) DISTRICT: CAPE TOWN. POSTAL ADDRESS: 19 PARRING STREET, MONTAGU, 6720 C/O MR B I MISKEY 6 TIERHOUT STREET, BLOMMENDAL, BELLVILLE, 7530. (4) NEW APPLICATION. (5) 1 X 14 PASSENGERS. (6) THE CONVEYANCE OF OTHER. (7) AUTHORITY: CHARTER

FROM POINTS SITUATED WITHIN THE MAGISTERIAL AREA OF MONTAGUE TO POINTS SITUATED WITHIN THE BOUNDARIES OF THE REPUBLIC OF SOUTH AFRICA AND RETURN.

OP.8284471. (2) DAILY TOUR AND INVESTMENT PTY LTD ID NO 201316509907. (3) DISTRICT: CAPE TOWN. POSTAL ADDRESS: NEWLANDS, CAPE TOWN, CAPE TOWN, 7700. (4) NEW APPLICATION. (5) 1 X 26 PASSENGERS. (6) THE CONVEYANCE OF OTHER. (7) AUTHORITY: TOURIST

FROM PICK UP POINTS WITHIN A RADIUS OF 35 KILOMETRES FROM PLACE OF BUSINESS SITUATED AT 59 DEAN STREET, NEWLANDS, CAPE TOWN TO POINTS WITHIN THE REPUBLIC OF SOUTH AFRICA AND RETURN. OP.8284472. (2) DAILY TOUR AND INVESTMENT PTY LTD ID NO 201316509907. (3) DISTRICT: CAPE TOWN. POSTAL ADDRESS: NEWLANDS, CAPE TOWN, CAPE TOWN, 7700. (4) NEW APPLICATION. (5) 1 X 26 PASSENGERS. (6) THE CONVEYANCE OF OWN EMPLOYEES. (7) AUTHORITY: CHARTER SERVICE

FROM PICK UP POINTS WITHIN A RADIUS OF 35KM FROM PLACE OF BUSINESS SITUATED AT 59 DEAN STREET, NEWLANDS, CAPE TOWN TO POINTS WITHIN THE REPUBLIC OF SOUTH AFRICA AND RETURN ALONG THE SAME ROUTE.

OP.8284485. (2) TSHIMBALANGA-KABAMBI FLORY F ID NO 7306305916185. (3) DISTRICT: CAPE TOWN. POSTAL ADDRESS: PO BOX 6877, ROGGEBAAI, CAPE TOWN, 8012. (4) NEW APPLICATION. (5) 1 X 5 PASSENGERS. (6) THE CONVEYANCE OF OTHER. (7) AUTHORITY: CHARTER ------FROM PICK UP POINTS WITHIN A RADIUS OF 35 KILOMETRES FROM PLACE OF BUSINESS SITUATED AT 18 MOUNT NELSON ROAD, SEA POINT TO POINTS WITHIN THE WESTERN CAPE AND RETURN. COURTESY SEERVICE ------FROM PICK UP POINTS WITHIN A RADIUS OF 35 KILOMETRES FROM PLACE OF BUSINESS SITUATED AT 18 MOUNT NELSON ROAD, SEA POINT TO POINTS WITHIN THE WESTERN CAPE AND RETURN.

This gazette is also available free online at www.gpwonline.co.za

NOTICE – CHANGE OF TELEPHONE NUMBERS: GOVERNMENT PRINTING WORKS

As the mandated government security printer, providing world class security products and services, Government Printing Works has adopted some of the highly innovative technologies to best serve its customers and stakeholders. In line with this task, Government Printing Works has implemented a new telephony system to ensure most effective communication and accessibility. As a result of this development, our telephone numbers will change with effect from 3 February 2014, starting with the Pretoria offices.

The new numbers are as follows:

Switchboard :	012 748 6001/6002	
Advertising :	012 748 6205/6206/6207/6208/6209/6210/6211/6212	
 Publications Enquiries : 012 748 6052/6053/6058 GeneralEnquiries@gpw.gov.za 		
Maps	: 012 748 6061/6065 <u>BookShop@gpw.gov.za</u>	
Debtors	: 012 748 6060/6056/6064 PublicationsDebtors@gpw.gov.za	
Subscription : 012 748 6054/6055/6057 Subscriptions@gpw.gov.za		
SCM :	012 748 6380/6373/6218	
Debtors :	012 748 6236/6242	
Creditors 4	012 748 6246/6274	
Please consult our website at www.gpwonline.co.za for more contact details.		
	Advertising : Publications Enquirie Maps Debtors Subscripti SCM : Debtors : Creditors :	

The numbers for our provincial offices in Polokwane, East London and Mmabatho will not change at this stage.

Printed by and obtainable from the Government Printer, Bosman Street, Private Bag X85, Pretoria, 0001 Publications: Tel: (012) 748 6052, 748 6053, 748 6058 Advertisements: Tel: (012) 748 6205, 748 6208, 748 6209, 748 6210, 748 6211 Subscriptions: Tel: (012) 748 6054, 748 6055, 748 6057 Gedruk deur en verkrygbaar by die Staatsdrukker, Bosmanstraat, Privaatsak X85, Pretoria, 0001 Publikasies: Tel: (012) 748 6052, 748 6053, 748 6058 Advertensies: Tel: (012) 748 6205, 748 6209, 748 6210, 748 6211 Subskripsies: Tel: (012) 748 6054, 748 6205, 748 6209, 748 6210, 748 6211 Subskripsies: Tel: (012) 748 6054, 748 6055, 748 6057

This gazette is also available free online at www.gpwonline.co.za