

IMPORTANT Information from Government Printing Works

Dear Valued Customers,

Government Printing Works has implemented rules for completing and submitting the electronic Adobe Forms when you, the customer, submits your notice request.

Please take note of these guidelines when completing your form.

GPW Business Rules

1. No hand written notices will be accepted for processing, this includes Adobe forms which have been completed by hand.



- Notices can only be submitted in Adobe electronic form format to the email submission address <u>submit.egazette@gpw.gov.za</u>. This means that any notice submissions not on an Adobe electronic form that are submitted to this mailbox will be <u>rejected</u>. National or Provincial gazette notices, where the Z95 or Z95Prov must be an Adobe form but the notice content (body) will be an attachment.
- 3. Notices brought into GPW by "walk-in" customers on electronic media can only be submitted in Adobe electronic form format. This means that any notice submissions not on an Adobe electronic form that are submitted by the customer on electronic media will be <u>rejected</u>. National or Provincial gazette notices, where the Z95 or Z95Prov must be an Adobe form but the notice content (body) will be an attachment.
- 4. All customers who walk in to GPW that wish to submit a notice that is not on an electronic Adobe form will be routed to the Contact Centre where the customer will be taken through the completion of the form by a GPW representative. Where a customer walks into GPW with a stack of hard copy notices delivered by a messenger on behalf of a newspaper the messenger must be referred back to the sender as the submission does not adhere to the submission rules.
- 5. All notice submissions that do not comply with point 2 will be charged full price for the notice submission.
- 6. The current cut-off of all Gazette's remains unchanged for all channels. (Refer to the GPW website for submission deadlines <u>www.gpwonline.co.za</u>)
- Incorrectly completed forms and notices submitted in the wrong format will be rejected to the customer to be corrected and resubmitted. Assistance will be available through the Contact Centre should help be required when completing the forms. (012-748 6200 or email <u>info.egazette@gpw.gov.za</u>)
- 8. All re-submissions by customers will be subject to the above cut-off times.
- 9. All submissions and re-submissions that miss the cut-off will be rejected to the customer to be submitted with a new publication date.
- 10. Information on forms will be taken as the primary source of the notice to be published. Any instructions that are on the email body or covering letter that contradicts the notice form content will be ignored.

You are therefore advised that effective from **Monday**, **18 May 2015** should you not comply with our new rules of engagement, all notice requests will be rejected by our new system.

Furthermore, the fax number **012- 748 6030** will also be <u>discontinued</u> from this date and customers will only be able to submit notice requests through the email address <u>submit.egazette@gpw.gov.za</u>.











DO use the new Adobe Forms for your notice request.

These new forms can be found on our website: www.gpwonline.co.za under the Gazette Services page.

DO attach documents separately in your email to GPW. (In other words, your email should have an Adobe Form plus proof of payment – 2 separate attachments – where notice content is applicable, it should also be a 3rd separate attachment)

DO specify your requested publication date.

DO send us the electronic Adobe form. (There is no need to print and scan it).



DON'T submit request as a single PDF containing all other documents, i.e. form, proof of payment & notice content, it will be **FAILED** by our new system.

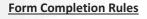
DON'T print and scan the electronic Adobe form.

DON'T send queries or RFQ's to the submit.egazette mailbox.

DON'T send bad quality documents to GPW. (Check that documents are clear and can be read)

No.	Rule Description	Explanation/example
1.	All forms must be completed in the chosen language.	GPW does not take responsibility for translation of notice content.
2.	All forms must be completed in sentence case, i.e. No fields should be completed in all uppercase.	e.g. "The company is called XYZ Production Works"
3.	No single line text fields should end with any punctuation, unless the last word is an abbreviation.	e.g. "Pty Ltd.", e.g. Do not end an address field, company name, etc. with a period (.) comma (,) etc.
4.	Multi line fields should not have additional hard returns at the end of lines or the field itself.	 This causes unwanted line breaks in the final output, e.g. <u>Do not</u> type as: 43 Bloubokrand Street Putsonderwater 1923 Text should be entered as: 43 Bloubokrand Street, Putsonderwater, 1923
5.	Grid fields (Used for dates, ID Numbers, Telephone No., etc.)	 Date fields are verified against format CCYY-MM-DD Time fields are verified against format HH:MM Telephone/Fax Numbers are not verified and allow for any of the following formats limited to 13 characters: including brackets, hyphens, and spaces 0123679089 (012) 3679089 (012)367-9089
6.	Copy/Paste from other documents/text editors into the text blocks on forms.	 Avoid using this option as it carries the original formatting, i.e. font type, size, line spacing, etc. Do not include company letterheads, logos, headers, footers, etc. in text block fields.

Important?









4 No. 38964

No. F	Rule Description	Explanation/example
7. F f f T	Rich text fields (fields that allow for text formatting)	 Font type should remain as Arial Font size should remain unchanged at 9pt Line spacing should remain at the default of 1.0 The following formatting is allowed: Bold Italic Underline Subscript Do not use tabs and bullets, or repeated spaces in lieu of tabs and indents Text justification is allowed: Left Right Center Full Do not use additional hard or soft returns at the end of line/paragraphs. The paragraph breaks are automatically applied by the output software Allow the text to wrap automatically to the next line only use single hard return to indicate the next paragraph Numbered lists are allowed, but no special formatting is applied. It maintain the standard paragraph styling of the gazette, i.e. first line is indented.



You can find the **new electronic** Adobe Forms on the website <u>www.gpwonline.co.za</u> under the Gazette Services page.

For any **queries** or **quotations**, please contact the **eGazette Contact Centre** on 012-748 6200 or email info.egazette@gpw.gov.za

Disclaimer

Government Printing Works does not accept responsibility for notice requests submitted through the discontinued channels as well as for the quality and accuracy of information, or incorrectly captured information and will not amend information supplied.

GPW will not be held responsible for notices not published due to non-compliance and/or late submission.



DISCLAIMER:

Government Printing Works reserves the right to apply the 25% discount to all Legal and Liquor notices that comply with the business rules for notice submissions for publication in gazettes.

National, Provincial, Road Carrier Permits and Tender notices will pay the price as published in the Government Gazettes.

For any information, please contact the eGazette Contact Centre on 012-748 6200 or email *info.egazette@gpw.gov.za*

CONTENTS	INHOUD					
No.	Page No.	Gazette No.	No.		ladsy No.	Koerant No.
Transport, Department of			Vervoer, Departement van			
Cross Border Road Transport Agency Applications for permits:	<i>י</i> :		Oorgrenspa permitte:	dvervoeragentskap aansoek-		
Menlyn	6	38964	Menlyn		6	38964
Applications concerning Operating Licences:			Aansoeke a	aangaande Bedryfslisensies:		
Johannesburg Goodwood	13 422		Johannesbu Goodwood	urg	13 422	38964 38964

CROSS-BORDER ROAD TRANSPORT AGENCY

APPLICATIONS FOR PERMITS

Particulars in respect of applications for permits as submitted to the Cross-Border Road Transport Agency, indicating, firstly, the reference number, and then-

- (i) the name of the applicant and the name of the applicant's representative, if applicable;
- (ii) the country of departure, destination and, where applicable, transit;
- (iii) the applicant's postal address or, in the case of a representative applying on behalf of the applicant, the representative's postal address;
- (iv) the number and type of vehicles, including the carrying capacity of each vehicle; and
- (v) a full route description

Particulars concerning any existing authorization of the applicant must be available for scrutiny at the offices of the Agency.

In terms of the regulation 3 of the Cross-Border Road Transport Regulations, 1998, if any interested party wants to object to an application being granted, he or she has to do so by putting the reasons therefor in writing and handing over five copies thereof personally, or by posting them by registered post, to the Regulatory Committee, and so handing over or posting one copy thereof to the applicant or his or her representative, within 21 days of the publication in the Gazette.

MENLYN

Address to which representations must be submitted:

The Chief Executive Officer, PO Box 560, Menlyn, 0063 and the respective applicant.

Full particulars in respect of each applicant are open to inspection at the Regulatory Committee, Glen Manor Office Block, Building No 3, Frikkie de Beer Street, Menlyn, Pretoria, 0063.

O.P. 752860(2) NDLOVU NP I.N. 7605030431083(3) Regions: Republic of South Africa/Zimbabwe (4) C/O BOKSBURG CROSS BORDER TAXI ASSOCIATION KIMAX BUILDING 69 MARKET STREET 1ST FLOOR 2 BOKSBURG 1460(5) **New Permit**(6) 1 x 16 passenger Micro-bus(7) Taxi Passengers and their personal effects from Market Street Taxi Rank in Boksburg, onto the R21, onto the N1 pass Pretoria, Hammanskraal, Modimolle, Mookgophong and Polokwane, onto the N1 pass Makhado and Musina through the RSA/Zimbabwe Border at Beit Bridge border post pass West Nicholson, Bawu, Gwanda and proceed to Gweru with Harare road passing Mbebesi and Shangani to Kudzanayi Long distance Terminus in Gweru Zimbabwe. Return via the same route in reverse. Subject to the condition that on the forward journey passengers will only be picked up from Market Street Taxi Rank in Boksburg and set down at Kudzanayi Long distance Terminus in Gweru Zimbabwe and that on the return journey passengers will only be picked up from Kudzanayi Long distance Terminus in Gweru Zimbabwe and set down at Market Street Taxi Rank in Boksburg. No intermediate passengers may be conveyed on route.

O.P. 753216(2) MOLOI MB I.N. 8107035830087(3) Regions: Republic of South Africa/Lesotho (4) C/O MPHATLALATSANE TAXI ASSOCIATION PO BOX 1456 BETHLEHEM 9700(5) **New Permit** (6) 1 x 14 passenger Micro bus (7) Route 1: Bethlehem: Taxi passengers and their personal effects from Corner of Mauele/Grey and Murray Street, into commission Street, onto the R26 pass Fourisburg, onto the R711 Terans to Caledonspoort to Butha Buthe Taxi Rank in Lesotho to offload and onload. Return via the same route. Route 2: Bethlehem: through Fouriesburg, onto the R26 pass Ficksburg to Maputsoe Taxi Rank in Lesotho to offload and onload. Return via the same route. Route 3: Bethlehem: onto the R26 pass Ficksburg and Ladybrand to Maseru Bridge to Maseru Taxi Rank in Lesotho to offload and onload. Return via the same route. Route 4: Bethlehem: onto the R26, into Hobhouse through Wepener to Van Rooyen gate Border Post to offload and onload. Return via the same route. Route 5: Bethlehem: Through Fouriesburg, onto the R26, onto the R711 pass Clarense to Caledoonspoort to Butha-Buthe in Lesotho to onload and offload pass Bethlehem , into Muller Street, into hospital Wegns pass Harrismith, onto the N3 pass Petermaritzburg to Durban to offload and onload. Return via the same route. Route 6: Bethlehem: Through Fourisburg, onto the R26, onto the R711 pass Clerens to Caledonspoort to Butha Buthe Taxi Rank in Lesotho to offload and onload pass Bethlehem, into Muller Street, onto the R26 pass Rietz, onto the R714 pass Warden, onto the N3 pass Vrede to Standerton onroad to Secunda to onload and offload. Return via the same route.

O.P. 753230(2) RAPHATA S P I.N. 6308086129088(3) Regions: Republic of South Africa/Mozambique (4)C/O RUSTENBURG-SWAZILAND-MOZAMBIQUE TAXI ASSOCIATION P O BOX 979 RUSTENBURG 0300(5) **New Permit**(6)3 x 17 passenger Micro bus(7) Taxi Passengers and their personal effects from Mogwase Taxi Rank in Rustenburg left onto Station Road, left onto President Avenue, Mabelapodi, Sun Village onto R556, left onto N4, right onto N1, left onto N4 pass Bronkhorstspruit, Witbank, Middelburg, Watervalboven, Ngodwana, Nelspruit, Kaapmuiden, Malelane, Hectorspruit and Komatipoort to the through the RSA/Mozambique border at Lebombo/Ressano Garcia border post, and proceed onto EN4, pass Maputo, Marraquene, Manhica, Palmeira, Macia, Xai-Xai, Nhamvila, Nhamvila, Marombene, Madendere, Zandemela, Zavala, Inharrime, Nhaokovonko, Maxixe, Marombene to Massinga Taxi Rank in Mozambique. Subject to the condition that on the forward journey passengers may only be picked up from Mogwase Taxi Rank in Rustenburg and set down at Massinga Taxi Rank, Rustenburg. No intermediate passengers may be conveyed on the route.

O.P. 753356(2) THOKA RS I.N. 6306160593088(3) Regions: Republic of South Africa/Zimbabwe (4) C/O MUSINA METER TAXI ASSOCIATION P O BOX 739 MUSINA 0900(5) **New Permit** (6) 1 x 5 passenger Motorcar (7) Meter Taxi Passengers and their personal effects from Musina Town, Old AutoZone Building in Limpopo Laan in Musina, onto the N1 to the RSA/Zimbabwe Border at Beit Bridge Border Post and drop passengers at Templehof. Return via the same route in reverse. Subject to the condition that on the forward journey passengers may only be picked up from Old AutoZone Building in Limpopo Laan in Musina and set down at Templehof and that on the return journey passengers may only be picked up from Templehof and set down at Old AutoZone Building in Limpopo Laan in Musina. Templehof Taxi Rank must only be used as a drop off and pick up point. No intermediate passengers may be conveyed on the route.

O.P. 753378(2) USSICO V A I.N. 7411255982185(3) Regions: Republic of South Africa/Mozambique (4) C/O BOKSBURG CROSS BORDER TAXI ASSOCIATION KIMAX BUILDING 69 MARKET STREET 1ST FLOOR 2 BOKSBURG 1460(5) New Permit(6) 1 x 16 passenger Micro bus(7) Taxi Passengers and their personal effects from the Market Street Taxi Rank in Boksburg onto the R21 connect with N4 pass Benoni, Springs Delmas, Ogies, join N4 Witbank, continue with the N4 pass Middelburg, Hectorspruit, Komatipoort through the RSA/Mozambique border at Lebombo/Ressano Garcia border post, continue onto the EN4 pass Ressano Garcia, Matola onto Brigada Montada then EN1 pass Macia ,Xai-Xai Taxi Rank and return via the same route in reverse. Subject to the condition that on the forward journey passengers will be picked up from Market Street Taxi Rank and set down at Xai-XaiTaxi Rank and that on the return journey passengers may be conveyed on the route.

O.P. 753396(2) MUHATE CRF I.N. 40242DDM20001(3) Regions: Republic of South Africa/Mozambique (4) C/O BOKSBURG CROSS BORDER TAXI ASSOCIATION KIMAX BUILDING 69 MARKET STREET 1ST FLOOR 2 BOKSBURG 1460(5) **New Permit**(6) 1 x 14 passenger Micro bus(7) Taxi passengers and their personal effects from the Market Street Taxi Rank, Boksburg onto the R21, onto the N12 pass Benoni, Springs, Delmas, Ogies, join the N4 at Witbank, pass Middleburg, Belfast, Machadodorp,

Waterval Boven, Ngodwana, Nelspruit, Kaapmuiden, Malelane, Hectospriut and Komatipoort to the RSA/Mozambique Border at Lebombo/Ressano Garcia Border Post continue onto the EN4 pass Matola and Maputo, onto the EN1 pass Macia and Xai-Xai to Massinga Taxi Rank in Mozambique. Return via the same route in reverse. Subject to the condition that on the forward journey passengers may only be picked up from Market Taxi Rank, Boksburg and set down at Massinga Taxi Rank, Mozambique and that on the return journey passengers may only be picked up from Market Street Taxi Rank, boksburg. No intermediate passengers may be conveyed on the route.

O.P. 753595(2) NTHUSE AMOS MODISE TRANSPORT CC I.N. 200300648323(3) Regions: Republic of South Africa/Botswana (4) C/O LENGANENG TAXI ASSOCIATION 526 CONSTANTIA BUILDING CNR ANDRIES AND SCHOEMAN STREE PRETORIA 0002(5) New Permit(6) 1 x 33 passenger Midi-Bus(7) Taxi Passengers and their personal effects from Belle Ombre Taxi Rank, Pretoria into Boom Street, Soutpansbergweg, left into CR Swart Street, right at the round about into Stormvoëlweg onto the N1 North to the Kransfontein Toll Gate, turn left onto the R33 pass Modimolle, Vaalwater and Ellisras to the RSA/Botswana Border at Martin's Drift/Stockpoort Border Post to Palapye Taxi Rank in Botswana Return via the same route in reverse. Subject to the condition that on the forward journey passengers may only be picked up from Belle Ombre Taxi Rank and set down at Palapye Taxi Rank in Botswana and that on the return journey passengers may be picked up from Palapye Taxi Rank in Botswana and set down at Belle Ombre Taxi Rank, Pretoria.

O.P. 753835(2) MADAMALALA AT I.N. 6005255733084(3) Regions: Republic of South Africa/Zimbabwe (4) C/O MUSINA METER TAXI ASSOCIATION P O BOX 739 MUSINA Musina 0900(5) **New Permit** (6) 1 x 5 passenger Motorcar (7) Taxi Passengers and their personal effects from Musina Town, Old Auto Zone Building in Limpopo Laan in Musina, onto the N1 to the RSA/Zimbabwe Border at Beit Bridge Border Post and drop passengers at Templehof. Return via the same route in reverse. Subject to the condition that on the forward journey passengers may only be picked up from Old AutoZone Building in Limpopo Laan in Musina and set down at Templehof and that on the return journey passengers may only be picked up from Templehof and set down at Old AutoZone Building in Limpopo Laan in Musina. Templehof Taxi Rank must only be used as a drop off and pick up point. No intermediate passengers may be conveyed on the route.

O.P. 753847(2) NETSHAMAVU NV I.N. 9112200445082(3) Regions: Republic of South Africa/Zimbabwe (4) C/O MUSINA METER TAXI ASSOCIATION P O BOX 739 MUSINA Musina 0900(5) **New Permit** (6) 1 x 5 passenger Motorcar (7) Taxi Passengers and their personal effects from Musina Town, Old AutoZone Building in Limpopo Laan in Musina, onto the N1 to the RSA/Zimbabwe Border at Beit Bridge Border Post and drop passengers at Templehof. Return via the same route in reverse. Subject to the condition that on the forward journey passengers may only be picked up from Old AutoZone Building in Limpopo Laan in Musina and set down at Templehof and that on the return journey passengers may only be picked up from Templehof and set down at Old AutoZone Building in Limpopo Laan in Musina. Templehof Taxi Rank must only be used as a drop off and pick up point. No intermediate passengers may be conveyed on the route.

O.P. 753855(2) LOURENS M A I.N. 6507185168083 T/A WAGON TRAILS(3) Regions: Republic of South Africa Tourism (4) PO BOX 2008 EDENVALE 1610(5) New Permit(6) 1 x 26 passenger M3 Midi-bus (24-34 Passengers)(7) Tourists and their personal effects from: SOUTH AFRICA-SWAZILAND Tourists and their personal effects from points within South Africa to points within Swaziland through the RSA/Swaziland border at (see list below); and/or tourists from points within Swaziland to points within South Africa through the Swaziland/RSA border at (see border points list below): South Africa/Swaziland: Mananga Border Gate/Mananga Border Gate Jeppe's Reef/Matsamo Josefsdal/Bulembu Oshoek/Ngwenya Waverley/Lunatsi Nerston/Sandlane Houtkop Bothashoop/Gege Onverwacht/Salitje Mahamba/Mahamba Emahlathini/Sicunusa Golela/Lavumisa SWAZILAND - MOZAMBIQUE Tourists and their personal effects from points within Swaziland to points within Mozambique through the Swaziland/Mozambique border at border post (see list below); and/or tourists and their personal effects from points within Mozambique to points within Swaziland through the Mozambique/Swaziland border at (see border post list below): Swaziland/Mozambique: Lomahasha/Namaacha Mhlumeni/Goba Fronteira MOZAMBIQUE-MALAWI Tourists and their personal effects from points within Mozambique to points within Malawi through the Mozambique/Malawi border at (see border post list below); and/or tourists and their personal effects from points within Malawi to points within Mozambique through the Malawi/Mozambique border at (see border post list below); Mozambique/Malawi: Ulongwe/Dedza Zobue/Mwanza Milange/Mulanje Mandimba/Chiponde MOZAMBIQUE-ZIMBABWE Tourists and their personal effects from points within Mozambique to points within Zimbabwe through the Mozambique/Zimbabwe border at (see border post list below); and/or tourists and their personal effects from points within Zimbabwe to points within Mozambique through the Mozambique/Zimbabwe border at (see border post. list below):Mozambique/Zimbabwe Chicualacuala/Sango Espungabera/Mount Selinda Machipanda/Forbes-Mutare Rotanda/Cashel Cochemane/Nyamapanda Mukumbura/Mukumbura Zomba/Kanyemba SOUTH AFRICA-MOZAMBIQUE Tourists and their personal effects from points within South Africa to points within Mozambique through the RSA/Mozambique border at (see border post list below); and/or tourists and their personal effects from points within Mozambique to points within South Africa through the Mozambique/RSA border at (see border post list below): South Africa/Mozambique Lebombo/Ressano Garcia Kosi Bay (Tourist use only) Giriyondo (Tourist use only) Pafuri (Tourist use only) SOUTH AFRICA-ZIMBABWE Tourists and their personal effects from points within South Africa to points within Zimbabwe through the RSA/Zimbabwe border at (see border post list below); and/or tourists and their personal effects from points within Zimbabwe to points within South Africa through the Zimbabwe/RSA

No. 38964 9

border at (see border post list below): South Africa/Zimbabwe Beit Bridge/Beit Bridge **ZIMBABWE-ZAMBIA** Tourists and their personal effects from points within Zimbabwe to points within Zambia through the Zimbabwe/Zambia border at (see border post list below); and/or tourists and their personal effects from points within Zambia to points within Zimbabwe through the Zambia/Zimbabwe border at (see border post list below): Zimbabwe/Zambia Victoria Falls/Livingstone Kariba/Kariba Chirundu/Chirundu ZAMBIA-MALAWI Tourists and their personal effects from points within Zambia to points within Malawi through the Zambia/Malawi border at (see border post list below); and/or tourists and their personal effects from points within Malawi to points within Zambia through the Malawi/Zambia border at (see border post list below): Zambia/Malawi Chipata/Mchinga Chitipa;/Nyika Plateau ZIMBABWE-BOTSWANA Tourists and their personal effects from points within Zimbabwe to points within Botswana through the Zimbabwe/Botswana border at (see border post list below); and/or tourists and their personal effects from points within Botswana to points within Zimbabwe through the Botswana/ Zimbabwe border at (see border post list below): Zimbabwe/Botswana: Kazungula/Kazungula Road Pandamatenga/Pandamatenga Plumtree/Ramokgwebana SOUTH AFRICA-BOTSWANA Tourists and their personal effects from points within South Africa to points within Botswana through the RSA/Botswana border at (see border post list below); and/or tourists and their personal effects from points within Botswana to points within South Africa through the Botswana/RSA border at (see border post list below): South Africa/Botswana: Boshoek Bray Derdepoort/Sikwane Gemsbok Groblersbrug/Martin's Drift Kopfontein/Tlokweng Makgobistad McCarthysrust Middelputs Makopong Platjan/Baine's Drift Pontdrift/Mashatu Ramatlabama/Ramatlabama Skilpadshek/Pioneer Gate Stockpoort/Parr's Halt Swartkoppiesfontein/Ramotswa Zanzibar BOTSWANA-ZAMBIA Tourists and their personal effects from points within Botswana to points within Zambia through the Botswana/Zambia border at (see border post list below); and/or tourists and their personal effects from points within Zambia to points within Botswana through the Mozambique/RSA border at (see border post list below): Botswana/Zambia: Kazungula Ferry/Kazungula Ferry BOTSWANA-NAMIBIA Tourists and their personal effects from points within Botswana to points within Namibia through the Botswana/Namibia border at (see border post list below); and/or tourists and their personal effects from points within Namibia to points within Botswana through the Namibia/Botswana border at (see border post list below): Botswana/Namibia: Ngoma Bridge/Ngoma Shakawe/Muhembo Buitepos/Mamuno NAMIBIA-ZAMBIA Tourists and their personal effects from points within Namibia to points within Zambia through the Namibia/Zambia border at (see border post list below); and/or tourists and their personal effects from points within Zambia to points within Namibia through the Zambia/Namibia border at (see border post list below): Namibia/Zambia: Katima Mulilo/Sesheke SOUTH AFRICA-NAMIBIA Tourists and their personal effects from points within South Africa to points within Namibia through the RSA/Namibia border at (see border post list below); and/or tourists and their personal effects from points within Namibia to points within South Africa through the Namibia/RSA border at (see border post list below): South Africa/Namibia Klein Menasse/Rietfontein Nakop/Ariamsvlei Noenieput Onseepkans/Velloorsdrift Vioolsdrift/Noordoewer Mata-Mata (Tourist use only)/Welverdiend Sendelingsdrif (Tourist use only)/Sendelingsdrif SOUTH AFRICA-LESOTHO Tourists and their personal effects from points within South Africa to points within Lesotho through the RSA/Lesotho border at (see border post list below); and/or Tourists and their personal effects from points within Lesotho to points within South Africa through the Lesotho/RSA border at (see border post list below): South Africa/Lesotho: Caledonspoort/Caledonspoort Ficksburg Bridge/Maputsoe Makhaleen Bridge/Makhaleen Bridge Maseru Bridge/Maseru Bridge Monantsa's Pass/Monantsa's Pass Ongeluksnek/Ongeluksnek Peka Bridge/Peka Bridge Qacha's Nek/Qacha's Nek Ramatseliso's Gate/Ramatseliso's Gate Sani Pass Sepapu's Gate/Sepapu's Gate Bushman's Nek/Nkonkoana Tele Bridge/Tele Bridge Van Rooyen's Gate/Mafeteng General Conditions: Any tour conducted in terms of this permit and route description must start and/or end within the Republic of South Africa.

O.P. 753870(2) IRJANNA INVESTMENTS CC I.N. 200916933123 (3) Regions: Republic of South Africa/Zimbabwe (4) PO BOX 30880 IRJANNA INVESTMENT BRAAMFONTIEN 2017(5) **New Permit**(6) 2 x 67 passenger BUS-SEMI-LUXURY(Above 30 Passengers)(7) Bus passengers and their personal effects from Fleet Africa Cross Border Bus Rank in Main Street, left onto Risk, left onto Wolmarans which becomes Vincent Street, that becomes Smith Street, right onto the M1, Freeway pass Sandton, Midrand, Centurion, Pretoria, Bela-Bela, Mookgopong, Mokopane, Polokwane, Makhado, Mussina to the RSA/Zimbabwe Border at Beit Bridge Border Post to Bubi, Mwenezi, Ngundu, Masvingo, Mvuma, Chivhu, Beatrice, Simon Mazordze, left onto Rotten Row, right onto R. Mugabe, left 5th Street, right into Road Port Station Harare. Return via the same route. Notwithstanding the time table set out in this permit, the holder hereof shall be entitled to depart from the departure and arrival times recorded in such time table by a period of up to 2 hours due to unforeseen circumstances beyond the holder's control, including delays at border posts, delays caused by road maintenance/construction en route and by accidents whereby the free flow of traffic is impede; provided that the above grace period shall not apply to the commencement time at the starting point of the route concerned. Forward Time Table Details

Category Time Dist (km) Place Description

D07:000JOHANNESBURGFLEETAFRICACROSSBORDERA12:00533BEITBRIDGEBORDERBEITBRIDGE (RSA SIDE)D13:000BEITBRIDGEBEITBRIDGE (RSA SIDE)

A	14:00	1	BEITBRIDGE BORDER	BEITBRIDGE (ZIM SIDE)		
D	15:00	0	BEITBRIDGE BORDER	BEITBRIDGE (ZIM SIDE)		
A	20:30	583	HARARE ROADPORT			
Return Time Table Details Category Time Dist (km) Place Description						
D	10:00	0	HARARE ROADPORT			
А	16:00	533	BEITBRIDGE BORDER	BEITBRIDGE (ZIM SIDE)		
D	17:00	0	BEITBRIDGE BORDER	BEITBRIDGE (ZIM SIDE)		
А	18:00	1	BEITBRIDGE BORDER	BEITBRIDGE (RSA SIDE)		
D	19:00	0	BEITBRIDGE BORDER	BEITBRIDGE (RSA SIDE)		
А	03:00	583	JOHANNESBURG FLEET A	AFRICA CROSS BORDER		

O.P. 753958(2) KITHIZA TRADING I.N. 200516440523(3) Regions: Republic of South Africa/Mozambique (4) C/O N4 CROSS BORDER TAXI ASSOCIATION P O BOX 5131 EMALAHLENI 1039(5) **New Permit**(6) 1 x 14 passenger Micro bus(7) Taxi passengers and their personal effects from Witbank Taxi Rank, Diederik Street into Oliver Tambo Street onto the N4 pass Middelburg, Belfast Machadodorp, Nelspruit, Malelane and Komatipoort to the RSA/Mozambique Border at Lebombo Border Post onto the EN4 pass Maputo onto the N1 pass Manhica, Macia, Chibuto, Chokwe, Xai-Xai,Zandamela, Inharrime, Maxixe to Massinga Taxi Rank. Return via the same route in reverse. Subject to the condition that on the forward journey passengers may only be picked up at Witbank Taxi Rank in Diederik Street and set down at Massinga Taxi Rank and on the return journey passengers may be picked up only at Massinga Taxi Rank and set down at Witbank Taxi Rank in Diederik Street. No intermediate passengers may be conveyed on the route.

O.P. 754104(2) SIMELANE GP I.N. 8404060654080(3) Regions: Republic of South Africa/Mozambique (4) C/O BOKSBURG CROSS BORDER TAXI ASSOCIATION KIMAX BUILDING 69 MARKET STREET 1ST FLOOR 2 BOKSBURG 1460(5) **New Permit**(6) 1 x 23 passenger Midi-Bus(7) Taxi Passengers and their personal effects from the Market Street Taxi Rank in Boksburg onto the R21 connect with N4 pass Benoni, Springs Delmas, Ogies, join N4 Witbank, continue with the N4 pass Middelburg, Hectorspruit, Komatipoort through the RSA/Mozambique border at Lebombo/Ressano Garcia border post, continue onto the EN4 pass Ressano Garcia, Matola onto Brigada Montada then EN1 pass Macia, Xai-Xai,Zandamela, Zavala, Nhaokovonko, Maxixe, Morumbene, Massinga proceed into Inguana-nyafenga,Mavadza,Chelene,Pambara Rio Save Machaze, into Moshungue Taxi Rank. Return via the same route reverse. Subject to the condition that on the forward journey passengers will only be picked up at Market Street Rank and set down at Moshungue Taxi Rank on the return journey passengers may be picked up from Moshungue Taxi Rank and set down at Market Street Rank. No intermediate passengers to be conveyed.

O.P. 754105(2)MASWANGANE HR I.N. 7610045806089(3) Regions: Republic of South Africa/Mozambique (4) C/O BOKSBURG CROSS BORDER TAXI ASSOCIATION KIMAX BUILDING 69 MARKET STREET 1ST FLOOR 2 BOKSBURG 1460(5) **New Permit**(6)1 x 22 passenger Midi-Bus(7) Taxi Passengers and their personal effects from the Market Street Taxi Rank in Boksburg onto the R21 connect with N4 pass Benoni, Springs Delmas, Ogies, join N4 Witbank, continue with the N4 pass Middelburg, Hectorspruit, Komatipoort through the RSA/Mozambique border at Lebombo/Ressano Garcia border post, continue onto the EN4 pass Ressano Garcia, Matola onto Brigada Montada then EN1 pass Macia ,Xai-Xai,Zandamela, Zavala, Nhaokovonko, Maxixe, Morumbene, Massinga proceed into Inguana-nyafenga,Mavadza,Chelene,Pambara Rio Save Machaze, into Moshungue Taxi Rank. Return via the same route reverse. Subject to the condition that on the forward journey passengers will only be picked up at Market Street Rank and set down at Moshungue Taxi Rank on the return journey passengers to be conveyed.

O.P. 754106(2) SIBEKO JM I.N. 5104175423081(3) Regions: Republic of South Africa/Lesotho (4) C/O SIZWE INTERNATIONAL TRANSPORT ASSOCIATION P O BOX 3440 BRITS 0250(5) **New Permit**(6) 1 x 23 passenger Midi-Bus(7) Taxi Passengers and their personal effects from Brits Taxi Rank onto the R511, right onto an unknown road pass Schoemansville, turn right proceed to Diepsloot, turn left to Olifantsfontein, right onto the N1, onto the N3, onto the R59 Vereeniging pass Sasolburg onto the R42, left onto the R57 pass Heilbron, Petrus Steyn, right onto the R707 pass Lindley, Senekal, left onto the N5, right onto the R70 via Rosendal, onto the R26 to the RSA/Lesotho Border at the Ficksburg/Maputsoe Border Post to Maputsoe Taxi Rank. Return via the same route. **Alternative Route** : Taxi Passengers and their personal effects from Brits Taxi Rank onto the R511, right onto an unknown road pass Schoemansville, turn right proceed to Diepsloot, turn left to Olifantsfontein, right onto the R57 pass Heilbron, Petrus Steyn, right onto the R510 via Rosendal, onto the R510 via the same route. **Alternative Route** : Taxi Passengers and their personal effects from Brits Taxi Rank onto the R511, right onto an unknown road pass Schoemansville, turn right proceed to Diepsloot, turn left to Olifantsfontein, right onto the R57 pass Heilbron, Petrus Steyn, right onto the R59 vereeniging pass Sasolburg onto the R42, left onto the R57 pass Heilbron, Petrus Steyn, right onto the R707 pass Lindley, onto the R59 pass Senekal onto the R707 pass Marquard onto the R708

pass Clocolan, Ladybrand onto the N8 to the RSA/Lesotho Border at the Maseru Bridge Border Post to Maseru Taxi Rank. Return via the same route in reverse.

O.P. 754108(2) GUJAMO EJ I.N. 7202028405087(3) Regions: Republic of South Africa/Mozambique (4) C/O SIZWE INTERNATIONAL TRANSPORT ASSOCIATION P O BOX 3440 BRITS 0250(5) New Permit(6) 1 x 23 passenger Midi-Bus(7) Taxi Passengers and their personal effects from Brits Taxi Rank onto N1, and proceed onto N14/N4 pass Bronkhorstspruit, Witbank, Middelburg, Belfast. Machadodorp, Watervalboven, Ngodwana, Nelspruit, Malelane Kaapmuiden, Hectorspruit and Komatipoort to the RSA/Mozambique border at Lebombo/Ressano Garcia border post onto EN4 into EN1 pass Marraquene, Manhica, Palmeira, Macia, Chibuto, Chokwe, Xai-Xai, Nhamavilla, Madendere, Zandameli, Sebhuka, Mavhila, Zavala, Inharrime, Nhaokovonko, Inhambane, Maxixe, Morrumbene to Massinga Taxi Rank in Mozambique. Return via the same route in reverse. Subject to the condition that on the forward journey passengers may be picked up only from Brits Taxi Rank and set down at Mssinga Taxi Rank and that on the return journey passengers may be picked up from MassingaTaxi Rank and set down at Brits Taxi Rank. No intermediate passengers may be conveyed on the route.

O.P. 754422(2) SIMELANE GP I.N. 8404060654080(3) Regions: Republic of South Africa/Mozambique (4) C/O BOKSBURG CROSS BORDER TAXI ASSOCIATION KIMAX BUILDING 69 MARKET STREET 1ST FLOOR 2 BOKSBURG 1460(5) New Permit(6) 2 x 23 passenger Midi-Bus(7) Taxi Passengers and their personal effects from the Market Street Taxi Rank in Boksburg onto the R21 connect with N4 pass Benoni, Springs Delmas, Ogies, join N4 Witbank, continue with the N4 pass Middelburg, Hectorspruit, Komatipoort through the RSA/Mozambique border at Lebombo/Ressano Garcia border post, continue onto the EN4 pass Ressano Garcia, Matola onto Brigada Montada then EN1 pass Macia, Xai-Xai,Zandamela, Zavala, Nhaokovonko, Maxixe, Morumbene, Massinga proceed into Inguananyafenga,Mavadza,Chelene,Pambara Rio Save Machaze, into Moshungue Taxi Rank. Return via the same route reverse. Subject to the condition that on the forward journey passengers will only be picked up at Market Street Rank and set down at Moshungue Taxi Rank on the return journey passengers may be picked up from Moshungue Taxi Rank and set down at Market Street Rank. No intermediate passengers to be conveyed.

APPLICATIONS CONCERNING OPERATING LICENCES

Particulars in respect of applications concerning operating licences and permits (as submitted to the respective Provincial Regulatory Entities/Operating Licensing Boards or the National Public Transport Regulator) indicating, firstly, the reference number, and then—

- (a) the name of the applicant;
- (b) the place where the applicant conducts his/her/its business or wishes to conduct such business, as well as his/her/its postal address;
- (c) the nature of the application, that is whether it is an application for-
 - (i) the granting of an operating licence;
 - (ii) the granting of additional authority;
 - (iii) the amendment of a route;
 - (iv) the amendment of a time-table;
 - (v) the amendment of tariffs;
 - (vi) the transfer of an operating licence or permit;
 - (vii) the change of the name of the undertaking concerned;
 - (viii) an additional vehicle with existing authorisation; or,
 - (ix) the conversion of a permit to an operating licence (conversion from radius/area based permit to route specific operating licence in case of a minibus taxi-type or scheduled service);

as well as, in the case of an application contemplated in (ii) to (ix)-

- (x) the number of the operating licence or permit concerned.
- (d) the number and type of the vehicle or vehicles, including the passenger carrying capacity of the vehicle or vehicles involved in the application;
- (e) the nature of the public transport or proposed public transport; and
- (f) the points between or the route or routes along or the area or areas within which the public transport is conducted or the proposed public transport is to be conducted,

where any of (a) to (f) above are applicable, are published below in terms of section 59 of the National Land Transport Act, 2009 (Act No. 5 of 2009).

In terms of regulation 17 (4) of the National Land Transport Regulations, 2009, written representations supporting or opposing these applications must be lodged by hand with, or sent by registered post, electronic mail (e-mail) or fax to, the Provincial Regulatory Entity/Operating Licensing Board concerned/Public Transport Regulatory Entity, in quadruplicate and lodged by hand with, or sent by registered post, e-mail or fax to, the applicant at his/her/its advertised address [see (b) above], in single copy, within 21 (twenty-one) days from the date of this publication.

AANSOEKE AANGAANDE BEDRYFSLISENSIES

Besonderhede ten opsigte van aansoeke om bedryfslisensies en permitte (soos by die onderskeie Provinsiale Reguleringsentiteite/Bedryfslisensierade of die Nasionale Openbare Vervoerreguleerder), met aanduiding van, eerstens die verwysingsnommer, en dan-

- (a) die naam van die aansoeker;
- (b) die plek waar die aansoeker sy/haar besigheid dryf of wil dryf, asook sy/haar posadres;
- (c) die aard van die aansoek, dit wil sê of dit 'n aansoek is om-
 - (i) die toestaan van 'n bedryfslisensie;
 - (ii) die toestaan van bykomende magtiging;
 - (iii) die wysiging van 'n roete;

- (iv) die wysiging van 'n tydtafel;
- (v) die wysiging van tariewe;
- (vi) die oordrag van 'n bedryfslisensie of permit;
- (vii) die verandering van die naam van die betrokke onderneming;
- (viii) 'n bykomende voertuig met bestaande magtiging; of
- (ix) die omskakeling van 'n permit in 'n bedryfslisensie (omskakeling van radius/gebiedgebaseerde permit na roetespesifieke bedryfslisensie in die geval van 'n minibus taxitipe of geskeduleerde diens);

asook in die geval van 'n aansoek in (ii) tot (ix) bedoel-

- (x) die nommer van die betrokke bedryfslisensie of permit;
- (d) die getal en tipe voertuig of voertuie, met inbegrip van die passasierdravermoë van die voertuig of voertuie wat by die aansoek betrokke is;
- (e) die aard van die openbare vervoer of voorgenome openbare vervoer; en,
- (f) die punte waartussen, die roete of roetes waaroor, of die gebied of geiede waarbinne die openbare vervoer of voorgestelde openbare vervoer onderneem word of staan te word,

waar enige van (a) tot (f) hierbo van toepassing is, word ingevolge artikel 59 van die Wet op Nasionale Landvervoer, 2009 (Wet No. 5 van 2009), hieronder gepubliseer.

Ingevolge regulasie 17 (4) van die Nasionale Landvervoerregulasies, 2009, moet skriftelike vertoë ter ondersteuning of bestryding van hierdie aansoeke, binne 21 (een-en-twintig) dae vanaf die datum van hierdie publikasie, in viervoud, óf per hand ingedien word by, óf per geregistreerde pos gestuur word aan, die betrokke Provinsiale Reguleringsentiteit/Bedryfslisensieraad of die Nasionale Openbare Vervoerreguleerder en in enkelvoud óf per hand ingedien word óf per geregistreerde pos gestuur word aan die aansoeker by sy gepubliseerde adres [kyk (b) hierbo].

JOHANNESBURG

Address to which representations must be submitted: The Secretary, Local Road Transportation Board, Private Bag X12, Johannesburg, 2000, and the respective applicant.

Adres waarheen vertoë gerig moet word: Die Sekretaris, Plaaslike Padvervoerraad, Privaat Sak X12, Johannesburg, 2000, en die betrokke applikant.

Full particulars in respect of each application are open to inspection at the Local Road Transportation Board's office.

Volle besonderhede ten opsigte van elke aansoek lê ter insae by die Plaaslike Padvervoerraad se kantoor.

from/van	0	2015/05/28	to/tot	0	2015/05/28
from/van	8 8	B220	to/tot	•	B220

OP.8390056. (2) MOLAMU RM ID NO 3911070231084. POSTAL ADDRESS: 28 HLABANE STREET, SPRINGS, KWATHEMA, 1575. (4) TRANSFER OF PERMIT, PERMIT NO. 7075083/0 FROM MOLAMU RJ (15 X PASSENGERS, DISTRICT: SPRINGS). (7) AUTHORITY AS IN LAST MENTIONED PERMIT(S).

OP.8397476. (2) RANTSO MP ID NO 6506035587088. POSTAL ADDRESS: 3453 EXTENTION 6, BOPHELONG, BOPHELONG, 1911. (4) TRANSFER OF PERMIT, PERMI NO. 7078026/2 FROM MLILO EN (4 X PASSENGERS, DISTRICT: XALANGA). (7) AUTHORITY AS IN LAST MENTIONED PERMIT(S). PERMIT

OP.8401867. (2) NOTHO INVESTMENTS CC ID NO 200600827023. (3) DISTRICT JOHANNESBURG. POSTAL ADDRESS: 201B FORESTELL CENTRE CNR, LOUIS BOTHA AVENUE 10TH STREET, ORANGE GROVE, JOHANNESBURG, 2192. (4) NEW APPLICATION. (5) 1 X 4 PASSENGERS. (6) THE CONVEYANCE OF TAXI PASSENGERS. (7) (3) DISTRICT: **AUTHORITY:**

THE CONVEYANCE OF A METERED TAXI SERVICE: NATIONAL ROUTE CODE:

BOARD ROUTE CODE: 8954788 DESTINATION: TO ANY WHERE IN THE REPUBLIC OF SOUTH AFRICA. (THIS MUST BE IN ACCORDANCE WITH APPLICATION MADE BEFORE THE GAUTENG PROVINCIAL REGULATORY ENTITY.

ENTITY. ORIGIN: THE OPERATOR ISALLOWED TO PICK UP FROM ALICE LANE NEXT TO SANDTON CONVENTION IN SANDTON. DESCRIPTION: MY STAND FOR HIRE AT A RANK AS DEFINED ABOVE AND IS AVAILABLE TIME TABLE :NOT APPLICABLE SERVICE CONDITIONS IMPOSED BY THE GAUTENG PROVINCIAL ENTITY: 1. THIS OPERATING LICENSE IS SUBJECT TO ALL PROVISIONS OF THE NATIONALLAND TRANSPORT ACT 05 OF 2009, THE NATIONAL LAND TRANSPORT REGULATIONS OF2009, THE REGULATIONS OF GAUTENG PUBLIC TRANSPORT REGULATORY ENTITY OF 2011,NATIONAL ROAD TRAFFIC ACT 93 OF 1996, REGULATIONS IN TERMS OF THE NATIONAL ROAD TRAFFIC ACT, 1996 AND ALL THE BY -LAWS RELEVANT TO THE LOCAL AUTHORITIES WHERE THE OPERATOR OPERATES. 2. A VALID CERTIFICATE OF FITNESS (COF) MUST BE SUBMITTED TO THE GAUTENG PROVINCIAL REGULATORY ENTITY, ON AN ANNUAL BASIS THAT IS, ONE YEAR FROM DATE OF ISSUE.

PROVINCIAL REGULATORY ENTITY, ON AN ANNUAL BASIS THAT IS, ONE YEAR FROM DATE OF ISSUE. 3. THE DISTINGUISHING MARK ISSUED WITH THE OPERATING LICENCE MUST BE DISPLAYED ON THE VEHICLE AT ALL TIMES IN THE MANNER PRESCRIBED 4.6. THE OPERATOR ALLOWED TO OPERATE A PUBLIC TRANSPORT SERVICE BY MEANS OF MOTOR VEHICLE IS DESIGNED, OR LAWFULLY ADAPTED, IN COMPLIANCE WITH THE NATIONAL ROAD TRAFFIC ACT, (ACT93 OF 1996), TO CARRY FEWER THAN (05) SEATED PERSONS, INCLUDING THE DRIVER, WHERE THAT VEHICLE: (A) IS AVAILABLE FOR HIRE BY HAILING, BY TELEPHONE OR OTHERWISE; (B) MAY STAND FOR HIRE AT A RANK AS DEFINED ABOVE; AND (C) IS EQUIPPED WITH A SEALED METER CALIBRATED TO THE SPECIFIC VEHICLE IN USE, IN GOOD WORKING ORDER, FOR THE PURPOSE OF DETERMINING THE FARE PAYABLE 7. METERED TAXIS MAY LEAVE THEIR DEFINED AREAS OF OPERATING IF: > THEY CARRY THE SAME PASSENGERS TO AND FROM THEIR DESTINATIONS OF OR IF > THE TAXI RETURNS EMPTY.

> THEY CARRY THE SAME PASSENGERS TO AND FROM THEIR DESTINATIONS OF OR IF
> THE TAXI RETURNS EMPTY.
8. THE VEHICLE MUST BE MARKED IN THE PRESCRIBED MANNER.
9.THE VEHICLE THAT WAS APPROVED FOR THE OPERATIONS SHALL NOT BE ALTERED WITHOUT THE GAUTENG PROVINCIAL REGULATORY ENTITYS APPROVAL.
10.A METERET TAXI MAY BE OPERATED AT A FARE NOT DETERMINED BY THE METER IF THE FARE FOR THE PARTICULAR JOURNEY IS AGREED BEFORE THE JOURNEY BEGINS .
9.THE AUTHORITY AND CONDITIONS CONTAINED HEREIN MY BE REVEIWED AT ANY TIME NOTE: THESE CONDITIONS MUST BE DISPLAYED WITHIN THE VEHICLE AT ALL TIMES
9. THE VEHICLE THAT WAS APPROVED FOR THE OPERATIONS MAY NOT BE ALTERED WITHOUT BOARD'S APPROVAL.
10. A METERED TAXI MAY BE OPERATED AT A FARE DETEREMINED BY THE METER IF

WITHOUT BOARD'S APPROVAL. 10. A METERED TAXI MAY BE OPERATED AT A FARE DETEREMINED BY THE METER IF THE FARE FOR THE PARTICULAR JOURNEY IS AGREED BEFORE THE JOURNEY BEGINS. 11. THE AUTHORITIES AND CONDITIONS CONTAINED HEREIN MAY BE REVIEWED AT ANY TIME.

THESE CONDITIONS MUST BE DISPLAYED WITHIN THE VEHICLE NOTE:

OP.8401991. (2) MANYELO MO ID NO 4605035263088. (3) DISTRICT: JOHANNESBURG. POSTAL ADDRESS: P O BOX 1797, HALFWAY HOUSE, 1685. (4) NEW APPLICATION. (5) 1 X 4 PASSENGERS. (6) THE CONVEYANCE OF TAXI PASSENGERS. (7) AUTHORITY: THE CONVEYANCE OF A METERED TAXI SERVICE: NATIONAL ROUTE CODE: 0066150 BOARD ROUTE CODE: 8966150 DESTINATION: TO ANY WHERE IN THE REPUBLIC OF SOUTH AFRICA. (THIS MUST BE IN ACCORDANCE WITH APPLICATION MADE BEFORE THE GAUTENG PROVINCIAL REGULATORY ENTITY. ORIGIN: THE OPERATOR ISALLOWED TO PICK UP FROM PRETORIA ROAD & CENTRAL AVENUE PARK CBD IN EKURHULENI METRO DESCRIPTION: MY STAND FOR HIRE AT A RANK AS DEFINED ABOVE AND IS AVAILABLE TIME TABLE :NOT APPLICABLE

SERVICE CONDITIONS IMPOSED BY THE GAUTENG PROVINCIAL ENTITY: 1. THIS OPERATING LICENSE IS SUBJECT TO ALL PROVISIONS OF THE NATIONALLAND TRANSPORT ACT 05 OF 2009, THE NATIONAL LAND TRANSPORT REGULATIONS OF2009 ,THE REGULATIONS OF GAUTENG PUBLIC TRANSPORT REGULATORY ENTITY OF 2011,NATIONAL ROAD TRAFFIC ACT 93 OF 1996, REGULATIONS IN TERMS OF THE NATIONAL ROAD TRAFFIC ACT,1996 AND ALL THE BY -LAWS RELEVANT TO THE LOCAL AUTHORITIES WHERE THE OPERATOR OPERATES. 2. A VALID CERTIFICATE OF FITNESS (COF) MUST BE SUBMITTED TO THE GAUTENG PROVINCIAL REGULATORY ENTITY,ON AN ANNUAL BASIS THAT IS,ONE YEAR FROM DATE OF ISSUE.

PROVINCIAL REGULATORY ENTITY, ON AN ANNUAL BASIS THAT IS, ONE YEAR FROM DATE OF ISSUE. 3. THE DISTINGUISHING MARK ISSUED WITH THE OPERATING LICENCE MUST BE DISPLAYED ON THE VEHICLE AT ALL TIMES IN THE MANNER PRESCRIBED 4.6. THE OPERATOR ALLOWED TO OPERATE A PUBLIC TRANSPORT SERVICE BY MEANS OF MOTOR VEHICLE IS DESIGNED, OR LAWFULLY ADAPTED, IN COMPLIANCE WITH THE NATIONAL ROAD TRAFFIC ACT, (ACT93 OF 1996), TO CARRY FEWER THAN (05) SEATED PERSONS, INCLUDING THE DRIVER, WHERE THAT VEHICLE: (A) IS AVAILABLE FOR HIRE BY HAILING, BY TELEPHONE OR OTHERWISE; (B) MAY STAND FOR HIRE AT A RANK AS DEFINED ABOVE; AND (C) IS EQUIPPED WITH A SEALED METER CALIBRATED TO THE SPECIFIC VEHICLE IN USE, IN GOOD WORKING ORDER, FOR THE PURPOSE OF DETERMINING THE FARE PAYABLE 7. METERED TAXIS MAY LEAVE THEIR DEFINED AREAS OF OPERATING IF: > THEY CARRY THE SAME PASSENGERS TO AND FROM THEIR DESTINATIONS OF OR IF > THE TAXI RETURNS EMPTY.

> THEY CARRY THE SAME PASSENGERS TO AND FROM THEIR DESTINATIONS OF OR IF
> THE TAXI RETURNS EMPTY.
8. THE VEHICLE MUST BE MARKED IN THE PRESCRIBED MANNER.
9. THE VEHICLE THAT WAS APPROVED FOR THE OPERATIONS SHALL NOT BE ALTERED WITHOUT THE GAUTENG PROVINCIAL REGULATORY ENTITYS APPROVAL.
10. A METERET TAXI MAY BE OPERATED AT A FARE NOT DETERMINED BY THE METER IF THE FARE FOR THE PARTICULAR JOURNEY IS AGREED BEFORE THE JOURNEY BEGINS .
9. THE AUTHORITY AND CONDITIONS CONTAINED HEREIN MY BE REVEIWED AT ANY TIME NOTE: THESE CONDITIONS MUST BE DISPLAYED WITHIN THE VEHICLE AT ALL TIMES 9. THE VEHICLE THAT WAS APPROVED FOR THE OPERATIONS MAY NOT BE ALTERED WITHOUT BOARD'S APPROVAL.
10. A METERED TAXI MAY BE OPERATED AT A FARE DETEREMINED BY THE METER IF THE FARE FOR THE PARTICULAR JOURNEY IS AGREED BEFORE THE JOURNEY BEGINS.
11. THE AUTHORITIES AND CONDITIONS CONTAINED HEREIN MAY BE REVIEWED AT ANY TIME.

TIME

THESE CONDITIONS MUST BE DISPLAYED WITHIN THE VEHICLE NOTE:

OP.8401993. (2) MANYELO MO ID NO 4605035263088. (3) DISTRICT: JOHANNESBURG. POSTAL ADDRESS: P O BOX 1797, HALFWAY HOUSE, 1685. (4) NEW APPLICATION. (5) 1 X 4 PASSENGERS. (6) THE CONVEYANCE OF TAXI PASSENGERS. (7) AUTHORITY: THE CONVEYANCE OF A METERED TAXI SERVICE: NATIONAL ROUTE CODE:

BOARD ROUTE CODE: 8966150 DESTINATION: TO ANY WHERE

DESTINATION: TO ANY WHERE IN THE REPUBLIC OF SOUTH AFRICA. (THIS MUST BE IN ACCORDANCE WITH APPLICATION MADE BEFORE THE GAUTENG PROVINCIAL REGULATORY ENTITY

ENTITY. ORIGIN: THE OPERATOR ISALLOWED TO PICK UP FROM PRETORIA ROAD & CENTRAL AVENUE PARK CBD IN EKURHULENI METRO DESCRIPTION: MY STAND FOR HIRE AT A RANK AS DEFINED ABOVE AND IS AVAILABLE TIME TABLE :NOT APPLICABLE SERVICE CONDITIONS IMPOSED BY THE GAUTENG PROVINCIAL ENTITY: 1. THIS OPERATING LICENSE IS SUBJECT TO ALL PROVISIONS OF THE NATIONALLAND TRANSPORT ACT 05 OF 2009, THE NATIONAL LAND TRANSPORT REGULATIONS OF2009 , THE REGULATIONS OF GAUTENG PUBLIC TRANSPORT REGULATORY ENTITY OF 2011, NATIONAL ROAD TRAFFIC ACT 93 OF 1996 , REGULATIONS IN TERMS OF THE NATIONAL ROAD TRAFFIC ACT, 1996 AND ALL THE BY -LAWS RELEVANT TO THE LOCAL AUTHORITIES WHERE THE OPERATOR OPERATES. 2. A VALID CERTIFICATE OF FITNESS (COF) MUST BE SUBMITTED TO THE GAUTENG PROVINCIAL REGULATORY ENTITY, ON AN ANNUAL BASIS THAT IS, ONE YEAR FROM DATE OF ISSUE.

OF ISSUE

OF ISSUE. 3. THE DISTINGUISHING MARK ISSUED WITH THE OPERATING LICENCE MUST BE DISPLAYED ON THE VEHICLE AT ALL TIMES IN THE MANNER PRESCRIBED 4.6. THE OPERATOR ALLOWED TO OPERATE A PUBLIC TRANSPORT SERVICE BY MEANS OF MOTOR VEHICLE IS DESIGNED, OR LAWFULLY ADAPTED, IN COMPLIANCE WITH THE NATIONAL ROAD TRAFFIC ACT, (ACT93 OF 1996), TO CARRY FEWER THAN (05) SEATED PERSONS, INCLUDING THE DRIVER, WHERE THAT VEHICLE: (A) IS AVAILABLE FOR HIRE BY HAILING, BY TELEPHONE OR OTHERWISE; (B) MAY STAND FOR HIRE AT A RANK AS DEFINED ABOVE; AND (C) IS EQUIPPED WITH A SEALED METER CALIBRATED TO THE SPECIFIC VEHICLE IN USE, IN GOOD WORKING ORDER, FOR THE PURPOSE OF DETERMINING THE FARE PAYABLE 7. METERED TAXIS MAY LEAVE THEIR DEFINED AREAS OF OPERATING IF: > THEY CARRY THE SAME PASSENGERS TO AND FROM THEIR DESTINATIONS OF OR IF > THE TAXI RETURNS EMPTY.

> THEY CARRY THE SAME PASSENGERS TO AND FROM THEIR DESITIVATIONS OF OR > THE TAXI RETURNS EMPTY. 8. THE VEHICLE MUST BE MARKED IN THE PRESCRIBED MANNER. 9.THE VEHICLE THAT WAS APPROVED FOR THE OPERATIONS SHALL NOT BE ALTERED WITHOUT THE GAUTENG PROVINCIAL REGULATORY ENTITYS APPROVAL.

10.A METERET TAXI MAY BE OPERATED AT A FARE NOT DETERMINED BY THE METER IF THE FARE FOR THE PARTICULAR JOURNEY IS AGREED BEFORE THE JOURNEY BEGINS. 9.THE AUTHORITY AND CONDITIONS CONTAINED HEREIN MY BE REVEIWED AT ANY TIME NOTE: THESE CONDITIONS MUST BE DISPLAYED WITHIN THE VEHICLE AT ALL TIMES 9. THE VEHICLE THAT WAS APPROVED FOR THE OPERATIONS MAY NOT BE ALTERED WITHOUT BOARD'S APPROVAL. 10. A METERED TAXI MAY BE OPERATED AT A FARE DETEREMINED BY THE METER IF THE FARE FOR THE PARTICULAR JOURNEY IS AGREED BEFORE THE JOURNEY BEGINS. 11. THE AUTHORITIES AND CONDITIONS CONTAINED HEREIN MAY BE REVIEWED AT ANY TIME.

TIME.

THESE CONDITIONS MUST BE DISPLAYED WITHIN THE VEHICLE NOTE:

OP.8402012. (2) MARAKA TM ID NO 8204275583086. (3) DISTRICT: JOHANNESBURG. POSTAL ADDRESS: 8303 MOLDAVIA STREET, COSMO CITY, RANDBURG, 2188. (4) NEW APPLICATION. (5) 1 X 4 PASSENGERS. (6) THE CONVEYANCE OF TAXI PASSENGERS. (7) AUTHORITY: THE CONVEYANCE OF A METERED TAXI SERVICE: NATIONAL ROUTE CODE: BOARD ROUTE CODE:

BOARD ROUTE CODE: 8965207 DESTINATION: TO ANY WHERE IN THE REPUBLIC OF SOUTH AFRICA. (THIS MUST BE IN ACCORDANCE WITH APPLICATION MADE BEFORE THE GAUTENG PROVINCIAL REGULATORY ENTITY.

ENTITY. ORIGIN: THE OPERATOR ISALLOWED TO PICK UP FROM ANYWHERE IN BRAAMFONTEIN CNR JORISSON AND STATION STREET TAXI RANK IN GAUTENG PROVINCE AT RANKING DESCRIPTION: MY STAND FOR HIRE AT A RANK AS DEFINED ABOVE AND IS AVAILABLE TIME TABLE :NOT APPLICABLE SERVICE CONDITIONS IMPOSED BY THE GAUTENG PROVINCIAL ENTITY: 1. THIS OPERATING LICENSE IS SUBJECT TO ALL PROVISIONS OF THE NATIONALLAND TRANSPORT ACT 05 OF 2009, THE NATIONAL LAND TRANSPORT REGULATIONS OF2009 , THE REGULATIONS OF GAUTENG PUBLIC TRANSPORT REGULATORY ENTITY OF 2011,NATIONAL ROAD TRAFFIC ACT 93 OF 1996 , REGULATIONS IN TERMS OF THE NATIONAL ROAD TRAFFIC ACT,1996 AND ALL THE BY -LAWS RELEVANT TO THE LOCAL AUTHORITIES WHERE THE OPERATOR OPERATES. 2. A VALID CERTIFICATE OF FITNESS (COF) MUST BE SUBMITTED TO THE GAUTENG PROVINCIAL REGULATORY ENTITY, ON AN ANNUAL BASIS THAT IS, ONE YEAR FROM DATE OF ISSUE.

PROVINCIAL REGULATORY ENTITY, ON AN ANNUAL BASIS THAT IS, ONE YEAR FROM DATE OF ISSUE.
3. THE DISTINGUISHING MARK ISSUED WITH THE OPERATING LICENCE MUST BE DISPLAYED ON THE VEHICLE AT ALL TIMES IN THE MANNER PRESCRIBED
4.6. THE OPERATOR ALLOWED TO OPERATE A PUBLIC TRANSPORT SERVICE BY MEANS OF MOTOR VEHICLE IS DESIGNED, OR LAWFULLY ADAPTED, IN COMPLIANCE WITH THE NATIONAL ROAD TRAFFIC ACT, (ACT93 OF 1996), TO CARRY FEWER THAN (05) SEATED PERSONS, INCLUDING THE DRIVER, WHERE THAT VEHICLE:
(A) IS AVAILABLE FOR HIRE BY HAILING, BY TELEPHONE OR OTHERWISE;
(B) MAY STAND FOR HIRE AT A RANK AS DEFINED ABOVE; AND
(C) IS EQUIPPED WITH A SEALED METER CALIBRATED TO THE SPECIFIC VEHICLE IN USE, IN GOOD WORKING ORDER, FOR THE PURPOSE OF DETERMINING THE FARE PAYABLE
7. METERED TAXIS MAY LEAVE THEIR DEFINED AREAS OF OPERATING IF:
> THEY CARRY THE SAME PASSENGERS TO AND FROM THEIR DESTINATIONS OF OR IF

> THEY CARRY THE SAME PASSENGERS TO AND FROM THEIR DESTINATIONS OF OR IF
> THE TAXI RETURNS EMPTY.
8. THE VEHICLE MUST BE MARKED IN THE PRESCRIBED MANNER.
9.THE VEHICLE THAT WAS APPROVED FOR THE OPERATIONS SHALL NOT BE ALTERED
WITHOUT THE GAUTENG PROVINCIAL REGULATORY ENTITYS APPROVAL.
10.A METERET TAXI MAY BE OPERATED AT A FARE NOT DETERMINED BY THE METER IF
THE FARE FOR THE PARTICULAR JOURNEY IS AGREED BEFORE THE JOURNEY BEGINS .
9.THE AUTHORITY AND CONDITIONS CONTAINED HEREIN MY BE REVEIWED AT ANY TIME
NOTE: THESE CONDITIONS MUST BE DISPLAYED WITHIN THE VEHICLE AT ALL TIMES
9. THE VEHICLE THAT WAS APPROVED FOR THE OPERATIONS MAY NOT BE ALTERED
WITHOUT BOARD'S APPROVAL.
10. A METERED TAXI MAY BE OPERATED AT A FARE DETEREMINED BY THE METER IF
THE FARE FOR THE PARTICULAR JOURNEY IS AGREED BEFORE THE JOURNEY BEGINS.
11. THE AUTHORITIES AND CONDITIONS CONTAINED HEREIN MAY BE REVIEWED AT ANY

TIME.

THESE CONDITIONS MUST BE DISPLAYED WITHIN THE VEHICLE NOTE:

OP.8402016. (2) RAMOROKA KS ID NO 8306285564087. (3) DISTRICT: JOHANNESBURG. POSTAL ADDRESS: 8490 KIEV CRESCENT EXTENTION 7, COSMO CITY, RANDBURG, 2194. (4) NEW APPLICATION. (5) 1 X 4 PASSENGERS. (6) THE CONVEYANCE OF TAXI PASSENGERS. (7) AUTHORITY: THE CONVEYANCE OF A METERED TAXI SERVICE: NATIONAL ROUTE CODE: POADD ROUTE CODE: BOARD ROUTE CODE: 8965121 DESTINATION: TO ANY WHERE IN THE REPUBLIC OF SOUTH AFRICA.(THIS MUST BE IN ACCORDANCE WITH APPLICATION MADE BEFORE THE GAUTENG PROVINCIAL REGULATORY ENTITY. ORIGIN: THE OPERATOR ISALLOWED TO PICK UP FROM ANYWHERE IN JHB USE CORNER RISSIK STREET AND COMMISSIONRT IN GAUTENG PROVINCE DESCRIPTION: MY STAND FOR HIRE AT A RANK AS DEFINED ABOVE AND IS AVAILABLE TIME TABLE :NOT APPLICABLE

SERVICE CONDITIONS IMPOSED BY THE GAUTENG PROVINCIAL ENTITY: 1. THIS OPERATING LICENSE IS SUBJECT TO ALL PROVISIONS OF THE NATIONALLAND TRANSPORT ACT 05 OF 2009, THE NATIONAL LAND TRANSPORT REGULATIONS OF2009 ,THE REGULATIONS OF GAUTENG PUBLIC TRANSPORT REGULATORY ENTITY OF 2011,NATIONAL ROAD TRAFFIC ACT 93 OF 1996, REGULATIONS IN TERMS OF THE NATIONAL ROAD TRAFFIC ACT, 1996 AND ALL THE BY -LAWS RELEVANT TO THE LOCAL AUTHORITIES WHERE THE OPERATOR OPERATES. 2. A VALID CERTIFICATE OF FITNESS (COF) MUST BE SUBMITTED TO THE GAUTENG PROVINCIAL REGULATORY ENTITY,ON AN ANNUAL BASIS THAT IS,ONE YEAR FROM DATE OF ISSUE. OF ISSUE OF ISSUE. 3. THE DISTINGUISHING MARK ISSUED WITH THE OPERATING LICENCE MUST BE DISPLAYED ON THE VEHICLE AT ALL TIMES IN THE MANNER PRESCRIBED 4.6. THE OPERATOR ALLOWED TO OPERATE A PUBLIC TRANSPORT SERVICE BY MEANS OF MOTOR VEHICLE IS DESIGNED, OR LAWFULLY ADAPTED, IN COMPLIANCE WITH THE NATIONAL ROAD TRAFFIC ACT, (ACT93 OF 1996), TO CARRY FEWER THAN (05) SEATED PERSONS, INCLUDING THE DRIVER, WHERE THAT VEHICLE: (A) IS AVAILABLE FOR HIRE BY HAILING, BY TELEPHONE OR OTHERWISE; (B) MAY STAND FOR HIRE AT A RANK AS DEFINED ABOVE; AND (C) IS EQUIPPED WITH A SEALED METER CALIBRATED TO THE SPECIFIC VEHICLE IN USE, IN GOOD WORKING ORDER, FOR THE PURPOSE OF DETERMINING THE FARE PAYABLE 7. METERED TAXIS MAY LEAVE THEIR DEFINED AREAS OF OPERATING IF: > THEY CARRY THE SAME PASSENGERS TO AND FROM THEIR DESTINATIONS OF OR IF > THE TAXI RETURNS EMPTY. > THE TAXI RETURNS EMPTY. 8. THE VEHICLE MUST BE MARKED IN THE PRESCRIBED MANNER. 8. THE VEHICLE MUST BE MARKED IN THE PRESCRIBED MANNER. 9.THE VEHICLE THAT WAS APPROVED FOR THE OPERATIONS SHALL NOT BE ALTERED WITHOUT THE GAUTENG PROVINCIAL REGULATORY ENTITYS APPROVAL. 10.A METERET TAXI MAY BE OPERATED AT A FARE NOT DETERMINED BY THE METER IF THE FARE FOR THE PARTICULAR JOURNEY IS AGREED BEFORE THE JOURNEY BEGINS. 9.THE AUTHORITY AND CONDITIONS CONTAINED HEREIN MY BE REVEIWED AT ANY TIME NOTE: THESE CONDITIONS MUST BE DISPLAYED WITHIN THE VEHICLE AT ALL TIMES 9. THE VEHICLE THAT WAS APPROVED FOR THE OPERATIONS MAY NOT BE ALTERED WITHOUT BOARD'S APPROVAL. 10. A METERED TAXI MAY BE OPERATED AT A FARE DETEREMINED BY THE METER IF THE FARE FOR THE PARTICULAR JOURNEY IS AGREED BEFORE THE JOURNEY BEGINS. 11. THE AUTHORITIES AND CONDITIONS CONTAINED HEREIN MAY BE REVIEWED AT ANY TIME. TIME. THESE CONDITIONS MUST BE DISPLAYED WITHIN THE VEHICLE NOTE: OP.8402017. (2) DAVID BUS SERVICES (PTY) LTD ID NO 201206840407. POSTAL ADDRESS: 316 FARM OLIFANTSVLEY, R554 LENASIA RD, ELKENHOF, 1820. (4) TRANSFER OF PERMIT, PERMIT NO. 7049665/3 FROM MOOLLAS TRANSPORT CC T/A ELDO COACHES (57 X PASSENGERS, DISTRICT: JOHANNESBURG). (7) AUTHORITY AS IN LAST MENTIONED PERMIT(S). OP.8402020. (2) MODUPI SS ID NO 5909185278089. (3) DISTRICT: JOHANNESBURG. POSTAL ADDRESS: 45 JASSAT ROAD, GERMITSTON, JOHANNESBURG 1401. (4) NEW APPLICATION. (5) 1 X 4 PASSENGERS. (6) THE CONVEYANCE OF JOHANNESBURG, TAXI PASSENGERS. (7) AUTHORITY: FFG OP.8402022. (2) NAHENG MNG ID NO 8301101555088. (3) DISTRICT: JOHANNESBURG. POSTAL ADDRESS: NO 4 PRITCHARD STREET, 1409 THE FRANKLIN, JOHANNESBURG, 2001. (4) NEW APPLICATION. (5) 1 X 4 PASSENGERS. (6) THE CONVEYANCE OF TAXI PASSENGERS. (7) AUTHORITY: THE CONVEYANCE OF A METERED TAXI SERVICE: NATIONAL ROUTE CODE: BOARD ROUTE CODE: 8965121 BOARD ROUTE CODE: 8965121 DESTINATION: TO ANY WHERE IN THE REPUBLIC OF SOUTH AFRICA. (THIS MUST BE IN ACCORDANCE WITH APPLICATION MADE BEFORE THE GAUTENG PROVINCIAL REGULATORY ENTITY. ORIGIN: THE OPERATOR ISALLOWED TO PICK UP FROM ANYWHERE IN JHB USE CORNER RISSIK STREET AND COMMISSIONRT IN GAUTENG PROVINCE DESCRIPTION: MY STAND FOR HIRE AT A RANK AS DEFINED ABOVE AND IS AVAILABLE TIME TABLE : NOT APPLICABLE SERVICE CONDITIONS IMPOSED BY THE GAUTENG PROVINCIAL ENTITY: 1. THIS OPERATING LICENSE IS SUBJECT TO ALL PROVISIONS OF THE NATIONALLAND TRANSPORT ACT 05 OF 2009, THE NATIONAL LAND TRANSPORT REGULATIONS OF2009 , THE REGULATIONS OF GAUTENG PUBLIC TRANSPORT REGULATORY ENTITY OF 2011, NATIONAL ROAD TRAFFIC ACT 93 OF 1996 , REGULATIONS IN TERMS OF THE NATIONAL ROAD TRAFFIC ACT, 1996 AND ALL THE BY -LAWS RELEVANT TO THE LOCAL AUTHORITIES WHERE THE OPERATOR OPERATES. 2. A VALID CERTIFICATE OF FITNESS (COF) MUST BE SUBMITTED TO THE GAUTENG PROVINCIAL REGULATORY ENTITY, ON AN ANNUAL BASIS THAT IS, ONE YEAR FROM DATE OF ISSUE. ENTITY. OF ISSUE. 3. THE DISTINGUISHING MARK ISSUED WITH THE OPERATING LICENCE MUST BE DISPLAYED ON THE VEHICLE AT ALL TIMES IN THE MANNER PRESCRIBED 4.6. THE OPERATOR ALLOWED TO OPERATE A PUBLIC TRANSPORT SERVICE BY MEANS OF MOTOR VEHICLE IS DESIGNED, OR LAWFULLY ADAPTED, IN COMPLIANCE WITH THE

NATIONAL ROAD TRAFFIC ACT, (ACT93 OF 1996), TO CARRY FEWER THAN (05) SEATED PERSONS, INCLUDING THE DRIVER, WHERE THAT VEHICLE: (A) IS AVAILABLE FOR HIRE BY HAILING, BY TELEPHONE OR OTHERWISE; (B) MAY STAND FOR HIRE AT A RANK AS DEFINED ABOVE; AND (C) IS EQUIPPED WITH A SEALED METER CALIBRATED TO THE SPECIFIC VEHICLE IN USE, IN GOOD WORKING ORDER, FOR THE PURPOSE OF DETERMINING THE FARE PAYABLE 7. METERED TAXIS MAY LEAVE THEIR DEFINED AREAS OF OPERATING IF: > THEY CARRY THE SAME PASSENGERS TO AND FROM THEIR DESTINATIONS OF OR IF

> THEY CARRY THE SAME PASSENGERS TO AND FROM THEIR DESTINATIONS OF OR IF
> THE TAXI RETURNS EMPTY.
8. THE VEHICLE MUST BE MARKED IN THE PRESCRIBED MANNER.
9. THE VEHICLE THAT WAS APPROVED FOR THE OPERATIONS SHALL NOT BE ALTERED
WITHOUT THE GAUTENG PROVINCIAL REGULATORY ENTITYS APPROVAL.
10.A METERET TAXI MAY BE OPERATED AT A FARE NOT DETERMINED BY THE METER IF
THE FARE FOR THE PARTICULAR JOURNEY IS AGREED BEFORE THE JOURNEY BEGINS .
9. THE AUTHORITY AND CONDITIONS CONTAINED HEREIN MY BE REVEIWED AT ANY TIME
NOTE: THESE CONDITIONS MUST BE DISPLAYED WITHIN THE VEHICLE AT ALL TIMES
9. THE VEHICLE THAT WAS APPROVED FOR THE OPERATIONS MAY NOT BE ALTERED
WITHOUT BOARD'S APPROVAL.

10. A METERED TAXI MAY BE OPERATED AT A FARE DETEREMINED BY THE METER IF THE FARE FOR THE PARTICULAR JOURNEY IS AGREED BEFORE THE JOURNEY BEGINS. 11. THE AUTHORITIES AND CONDITIONS CONTAINED HEREIN MAY BE REVIEWED AT ANY TIME.

NOTE: THESE CONDITIONS MUST BE DISPLAYED WITHIN THE VEHICLE

OP.8402053. (2) PILLAY H ID NO 8506295154080. (3) DISTRICT: JOHANNESBURG. POSTAL ADDRESS: 99 VOORTREKKER AVENUE, FLAT 304 VILLA ROBERTO, EDENVALE, 1609. (4) NEW APPLICATION. (5) 1 X 6 PASSENGERS. (6) THE CONVEYANCE OF TAXI PASSENGERS. (7) AUTHORITY: THE CONVEYANCE OF A METERED TAXI SERVICE: NATIONAL ROUTE CODE: BOARD ROUTE CODE: 8965207 DESTINATION: TO ANY WHERE IN THE REPUBLIC OF SOUTH AFRICA. (THIS MUST BE IN ACCORDANCE WITH APPLICATION MADE BEFORE THE GAUTENG PROVINCIAL REGULATORY ENTITY.

ENTITY

ENTITY. ORIGIN: THE OPERATOR ISALLOWED TO PICK UP FROM ANYWHERE IN BRAAMFONTEIN CNR JORISSON AND STATION STREET TAXI RANK IN GAUTENG PROVINCE AT RANKING DESCRIPTION: MY STAND FOR HIRE AT A RANK AS DEFINED ABOVE AND IS AVAILABLE TIME TABLE :NOT APPLICABLE SERVICE CONDITIONS IMPOSED BY THE GAUTENG PROVINCIAL ENTITY: 1. THIS OPERATING LICENSE IS SUBJECT TO ALL PROVISIONS OF THE NATIONALLAND TRANSPORT ACT 05 OF 2009, THE NATIONAL LAND TRANSPORT REGULATIONS OF2009 , THE REGULATIONS OF GAUTENG PUBLIC TRANSPORT REGULATORY ENTITY OF 2011, NATIONAL ROAD TRAFFIC ACT 93 OF 1996 , REGULATIONS IN TERMS OF THE NATIONAL ROAD TRAFFIC ACT, 1996 AND ALL THE BY -LAWS RELEVANT TO THE LOCAL AUTHORITIES WHERE THE OPERATOR OPERATES. 2. A VALID CERTIFICATE OF FITNESS (COF) MUST BE SUBMITTED TO THE GAUTENG PROVINCIAL REGULATORY ENTITY, ON AN ANNUAL BASIS THAT IS, ONE YEAR FROM DATE OF ISSUE.

A VALID CERTIFICATE OF FITNESS (COF) MUST BE SUBMITTED TO THE GAUTENG PROVINCIAL REGULATORY ENTITY, ON AN ANNUAL BASIS THAT IS, ONE YEAR FROM DATE OF ISSUE.
 THE DISTINGUISHING MARK ISSUED WITH THE OPERATING LICENCE MUST BE DISPLAYED ON THE VEHICLE AT ALL TIMES IN THE MANNER PRESCRIBED
 4.6. THE OPERATOR ALLOWED TO OPERATE A PUBLIC TRANSPORT SERVICE BY MEANS OF MOTOR VEHICLE IS DESIGNED, OR LAWFULLY ADAPTED, IN COMPLIANCE WITH THE NATIONAL ROAD TRAFFIC ACT, (ACT93 OF 1996), TO CARRY FEWER THAN (05) SEATED PERSONS, INCLUDING THE DRIVER, WHERE THAT VEHICLE:
 (A) IS AVAILABLE FOR HIRE BY HAILING, BY TELEPHONE OR OTHERWISE;
 (B) MAY STAND FOR HIRE AT A RANK AS DEFINED ABOVE; AND
 (C) IS EQUIPPED WITH A SEALED METER CALIBRATED TO THE SPECIFIC VEHICLE IN USE, IN GOOD WORKING ORDER, FOR THE PURPOSE OF DETERMINING THE FARE PAYABLE
 THETRED TAXIS MAY LEAVE THEIR DEFINED AREAS OF OPERATING IF: > THEY CARRY THE SAME PASSENGERS TO AND FROM THEIR DESTINATIONS OF OR IF
 THE VEHICLE HUST BE MARKED IN THE PRESCRIBED MANNER.
 THE VEHICLE HUST BE MARKED IN THE PRESCRIBED MANNER.
 THE VEHICLE THAT WAS APPROVED FOR THE OPERATIONS SHALL NOT BE ALTERED WITHOUT THE GAUTENG PROVINCIAL REGULATORY ENTITYS APPROVAL.
 A METERET TAXI MAY BE OPERATED AT A FARE NOT DETERMINED BY THE METER IF THE FARE FOR THE PARTICULAR JOURNEY IS AGREED BEFORE THE JOURNEY BEGINS .
 THE VHICLE THAT WAS APPROVED FOR THE OPERATIONS MAY NOT BE ALTERED WITHOUT THE GAUTENG PROVINCIAL REGULATORY ENTITYS APPROVAL.
 A METERET TAXI MAY BE OPERATED AT A FARE NOT DETERMINED BY THE METER IF THE FARE FOR THE PARTICULAR JOURNEY IS AGREED BEFORE THE JOURNEY BEGINS .
 THE VEHICLE HAT WAS APPROVED FOR THE OPERATIONS MAY NOT BE ALTERED WITHOUT BOAD'S APPROVAL.
 A METERED TAXI MAY BE OPERATED AT A FARE DETERMINED BY THE METER IF THE FARE FOR THE DAPPROVAL.

10. A METERED TAXI MAY BE OPERATED AT A FARE DETEREMINED BY THE METER IF THE FARE FOR THE PARTICULAR JOURNEY IS AGREED BEFORE THE JOURNEY BEGINS. 11. THE AUTHORITIES AND CONDITIONS CONTAINED HEREIN MAY BE REVIEWED AT ANY TIME.

THESE CONDITIONS MUST BE DISPLAYED WITHIN THE VEHICLE NOTE:

OP.8402055. (2) MAPHALALA BL ID NO 7406265426082. (3) DISTRICT: JOHANNESBURG. POSTAL ADDRESS: 2801 EMDENI EXT., KWA XUMA, SOWETO, 1868.

(4) NEW APPLICATION. (5) 1 X 4 PASSENGERS. (6) THE CONVEYANCE OF TAXI PASSENGERS. (7) AUTHORITY: THE CONVEYANCE OF A METERED TAXI SERVICE: NATIONAL ROUTE CODE: BOARD ROUTE CODE: 8954788
DESTINATION: TO ANY WHERE IN THE REPUBLIC OF SOUTH AFRICA. (THIS MUST BE IN ACCORDANCE WITH APPLICATION MADE BEFORE THE GAUTENG PROVINCIAL REGULATORY ENTITY ENTITY ORIGIN: THE OPERATOR ISALLOWED TO PICK UP FROM ANYWHERE IN JHB USE CORNER HARISON & COMMIISSIONER STREET TAXI RANK IN GAUTENG PROVINCE AT RANKING DESCRIPTION: MY STAND FOR HIRE AT A RANK AS DEFINED ABOVE AND IS AVAILABLE TIME TABLE : NOT APPLICABLE TIME TABLE :NOT APPLICABLE SERVICE CONDITIONS IMPOSED BY THE GAUTENG PROVINCIAL ENTITY: 1. THIS OPERATING LICENSE IS SUBJECT TO ALL PROVISIONS OF THE NATIONALLAND TRANSPORT ACT 05 OF 2009, THE NATIONAL LAND TRANSPORT REGULATIONS OF2009, THE REGULATIONS OF GAUTENG PUBLIC TRANSPORT REGULATORY ENTITY OF 2011,NATIONAL ROAD TRAFFIC ACT 93 OF 1996, REGULATIONS IN TERMS OF THE NATIONAL ROAD TRAFFIC ACT, 1996 AND ALL THE BY -LAWS RELEVANT TO THE LOCAL AUTHORITIES WHERE THE OPERATOR OPERATES. 2. A VALID CERTIFICATE OF FITNESS (COF) MUST BE SUBMITTED TO THE GAUTENG PROVINCIAL REGULATORY ENTITY, ON AN ANNUAL BASIS THAT IS, ONE YEAR FROM DATE OF TSSUE. 2. A VALID CERTIFICATE OF FITNESS (COF) MUSI DE SUDMITIED TO INCOMPATE PROVINCIAL REGULATORY ENTITY, ON AN ANNUAL BASIS THAT IS, ONE YEAR FROM DATE OF ISSUE.
3. THE DISTINGUISHING MARK ISSUED WITH THE OPERATING LICENCE MUST BE DISPLAYED ON THE VEHICLE AT ALL TIMES IN THE MANNER PRESCRIBED
4.6. THE OPERATOR ALLOWED TO OPERATE A PUBLIC TRANSPORT SERVICE BY MEANS OF MOTOR VEHICLE IS DESIGNED, OR LAWFULLY ADAPTED, IN COMPLIANCE WITH THE NATIONAL ROAD TRAFFIC ACT, (ACT93 OF 1996), TO CARRY FEWER THAN (05) SEATED PERSONS, INCLUDING THE DRIVER, WHERE THAT VEHICLE:
(A) IS AVAILABLE FOR HIRE BY HAILING, BY TELEPHONE OR OTHERWISE;
(B) MAY STAND FOR HIRE AT A RANK AS DEFINED ABOVE; AND
(C) IS EQUIPPED WITH A SEALED METER CALIBRATED TO THE SPECIFIC VEHICLE IN USE, IN GOOD WORKING ORDER, FOR THE PURPOSE OF DETERMINING THE FARE PAYABLE
7. METERED TAXIS MAY LEAVE THEIR DEFINED AREAS OF OPERATING IF:
> THEY CARRY THE SAME PASSENGERS TO AND FROM THEIR DESTINATIONS OF OR IF
> THE VEHICLE MUST BE MARKED IN THE PRESCRIBED MANNER.
9. THE VEHICLE MAST BE MARKED IN THE PRESCRIBED MANNER.
9. THE VEHICLE THAT WAS APPROVED FOR THE OPERATIONS SHALL NOT BE ALTERED WITHOUT THE GAUTENG PROVINCIAL REGULATORY ENTITYS APPROVAL.
10. A METERET TAXI MAY BE OPERATED AT A FARE NOT DETERMINED BY THE METER IF THE FARE FOR THE PARTICULAR JOURNEY IS AGREED BEFORE THE JOURNEY BEGINS .
9. THE VEHICLE THAT WAS APPROVED FOR THE OPERATIONS MAY NOT BE ALTERED WITHOUT THE SAME PARTICULAR JOURNEY IS AGREED BEFORE THE JOURNEY BEGINS .
9. THE VEHICLE THAT WAS APPROVED FOR THE OPERATIONS MAY NOT BE ALTERED WITHOUT BOADITY AND CONDITIONS CONTAINED HEREIN MY BE REVEIWED AT ANY TIME NOTE: THESE CONDITIONS MUST BE DISPLAYED WITHIN THE VEHICLE AT ALL TIMES
9. THE VEHICLE THAT WAS APPROVED FOR THE OPERATIONS MAY NOT BE ALTERED WITHOUT BOADD'S APPROVAL. 10. A METERED TAXI MAY BE OPERATED AT A FARE DETEREMINED BY THE METER IF THE FARE FOR THE PARTICULAR JOURNEY IS AGREED BEFORE THE JOURNEY BEGINS. 11. THE AUTHORITIES AND CONDITIONS CONTAINED HEREIN MAY BE REVIEWED AT ANY TIME. THESE CONDITIONS MUST BE DISPLAYED WITHIN THE VEHICLE NOTE: OP.8402063. (2) DIGAME D ID NO 8602141121082. (3) DISTRICT: JOHANNESBURG. POSTAL ADDRESS: 4328 KALINDE STREET, EXT 4, CHIAWELO, 1 (4) NEW APPLICATION. (5) 1 X 4 PASSENGERS. (6) THE CONVEYANCE OF TAXI 1818. (4) NEW APPLICATION. (5) I X 4 PASSENGERS. (6) THE CONVETANCE OF TAXI PASSENGERS. (7) AUTHORITY: THE CONVEYANCE OF A METERED TAXI SERVICE: NATIONAL ROUTE CODE: BOARD ROUTE CODE: BOARD ROUTE CODE: 8954945 DESTINATION: TO ANY WHERE IN THE REPUBLIC OF SOUTH AFRICA. (THIS MUST BE IN ACCORDANCE WITH APPLICATION MADE BEFORE THE GAUTENG PROVINCIAL REGULATORY ENTITY. ORIGIN: THE OPERATOR ISALLOWED TO PICK UP FROM ANYWHERE IN JHB USE CORNER KRUIS STREET ATCARLTON CENTRECORNER COMMISIONER AND KRUIS GAUTENG PROVINCE DESCRIPTION: MY STAND FOR HIRE AT A RANK AS DEFINED ABOVE AND IS AVAILABLE TIME TABLE :NOT APPLICABLE SERVICE CONDITIONS IMPOSED BY THE GAUTENG PROVINCIAL ENTITY: 1. THIS OPERATING LICENSE IS SUBJECT TO ALL PROVISIONS OF THE NATIONALLAND TRANSPORT ACT 05 OF 2009, THE NATIONAL LAND TRANSPORT REGULATIONS OF2009 , THE REGULATIONS OF GAUTENG PUBLIC TRANSPORT REGULATORY ENTITY OF 2011, NATIONAL ROAD TRAFFIC ACT 93 OF 1996 , REGULATIONS IN TERMS OF THE NATIONAL ROAD TRAFFIC ACT, 1996 AND ALL THE BY -LAWS RELEVANT TO THE LOCAL AUTHORITIES WHERE THE OPERATOR OPERATES. 2. A VALID CERTIFICATE OF FITNESS (COF) MUST BE SUBMITTED TO THE GAUTENG PROVINCIAL REGULATORY ENTITY, ON AN ANNUAL BASIS THAT IS, ONE YEAR FROM DATE OF ISSUE. ENTITY OF ISSUE. 3. THE DISTINGUISHING MARK ISSUED WITH THE OPERATING LICENCE MUST BE
 DISPLAYED ON THE VEHICLE AT ALL TIMES IN THE MANNER PRESCRIBED
 4.6. THE OPERATOR ALLOWED TO OPERATE A PUBLIC TRANSPORT SERVICE BY MEANS OF MOTOR VEHICLE IS DESIGNED, OR LAWFULLY ADAPTED, IN COMPLIANCE WITH THE

NATIONAL ROAD TRAFFIC ACT, (ACT93 OF 1996), TO CARRY FEWER THAN (05) SEATED PERSONS, INCLUDING THE DRIVER, WHERE THAT VEHICLE: (A) IS AVAILABLE FOR HIRE BY HAILING, BY TELEPHONE OR OTHERWISE; (B) MAY STAND FOR HIRE AT A RANK AS DEFINED ABOVE; AND (C) IS EQUIPPED WITH A SEALED METER CALIBRATED TO THE SPECIFIC VEHICLE IN USE, IN GOOD WORKING ORDER, FOR THE PURPOSE OF DETERMINING THE FARE PAYABLE 7. METERED TAXIS MAY LEAVE THEIR DEFINED AREAS OF OPERATING IF: > THEY CARRY THE SAME PASSENGERS TO AND FROM THEIR DESTINATIONS OF OR IF > THE TAXI RETURNS EMPTY. > THEY CARRY THE SAME PASSENGERS TO AND FROM THEIR DESIGNATIONS OF ON > THE TAXI RETURNS EMPTY. 8. THE VEHICLE MUST BE MARKED IN THE PRESCRIBED MANNER. 9.THE VEHICLE THAT WAS APPROVED FOR THE OPERATIONS SHALL NOT BE ALTERED WITHOUT THE GAUTENG PROVINCIAL REGULATORY ENTITYS APPROVAL. WITHOUT THE GAUTENG PROVINCIAL REGULATORY ENTITYS APPROVAL. 10.A METERET TAXI MAY BE OPERATED AT A FARE NOT DETERMINED BY THE METER IF THE FARE FOR THE PARTICULAR JOURNEY IS AGREED BEFORE THE JOURNEY BEGINS . 9.THE AUTHORITY AND CONDITIONS CONTAINED HEREIN MY BE REVEIWED AT ANY TIME NOTE: THESE CONDITIONS MUST BE DISPLAYED WITHIN THE VEHICLE AT ALL TIMES 9. THE VEHICLE THAT WAS APPROVED FOR THE OPERATIONS MAY NOT BE ALTERED WITHOUT BOARD'S APPROVAL. 10. A METERED TAXI MAY BE OPERATED AT A FARE DETEREMINED BY THE METER IF THE FARE FOR THE PARTICULAR JOURNEY IS AGREED BEFORE THE JOURNEY BEGINS. 11. THE AUTHORITIES AND CONDITIONS CONTAINED HEREIN MAY BE REVIEWED AT ANY TIME. NOTE: THESE CONDITIONS MUST BE DISPLAYED WITHIN THE VEHICLE STATION PROCEED TO LEYDS STREET AND TURN RIGHT INTO HARRISON STREET AND TURN LEFT INTO WOLMARANS STREET. PROCEED TO JOIN THE M1 SOUTH VIA THE SMIT STREET ON RAMP TO THE JOIN M1 SOUTH THAT CHANGE TO THE N1 TO KROONVAAL, PROCEED WITH N1 TO KROONSTAD ULTRA CITY. PROCEED WITH THE N1 TOWARDS BLOEMFONTEIN AL TERNATIVE ROUTE: FROM KROONSTAD ULTRA CITY PROCEED WITH THE N1 (SOUTH), TURN OFF AT THE R34 TO WELKOM. FROM WELKOM PROCEED WITH THE R30 VIA VIRGINIA, THEUNISSEN, AND BRANDFORT TO BLOEMFONTEIN. ENTER BLOEMFONTEIN VIA NELSON MANDELA DRIVE AND PROCEED TO TURN RIGHT TO PARFITT AVENUE PROCEED TO TURN LEFT AT HORAK STREET AND THEREAFTER TO TURN RIGHT INTO BETOGER STREET TO THE BLOEMFONTEIN TOURISM CENTRE.PROCEED TO TURN LEFT INTO PARK ROAD TO TURN RIGHT INTO PRESIDENT BOSHOF STREET AND THE N1 TO COLESBERG, CONTINUE WITH N8 TO NOUPOORT, CONTINUE WITH N8 TO MIDDELBURG, CONTINUE VIA N10 TO CRADOCK AND COOKHOUSE, CONTINUE WITH N10 AND JOIN N2 TO PORT ELIZABETH. RETURN ROUTE: VIA THE SAME ROUTE, IN THE OPPOSITE DIRECTION. AL TERNATIVE ROUTE: TURN OFF AT THE R34 AND JOIN N2 TO PORT ELIZABETH. RETURN ROUTE: VIA THE SAME ROUTE, IN THE OPPOSITE DIRECTION. ROUTE NO. 4: PRETORIA TO EAST LONDON (VIA QUEENSTOWN) PRETORIA STATION VIA PAUL KRUGER STREET TO ANDRIES STREET, FROM HERE PROCEEDS TO EEUFEES ROAD AND TURN RIGHT TO THE ON RAMP TO THE BEN SCHOEMAN MOTORWAY TOWARDS MIDRAND. PROCEED TO THE MIDRAND STAR STOP. PROCEED WITH THE M1 TO THE SMIT STREET OFF RAMP AND TURN LEFT INTO SMIT STREET AND PROCEED UNTIL TURNING RIGHT INTO HARRISON STREET AND PROCEED TO TURN LEFT AT LEYDS STREET TO JOHANNESBURG PARK STATION.FROM JOHANNESBURG PARK STATION PROCEED TO LEYDS STREET AND TURN RIGHT INTO HARRISON STREET AND TURN LEFT INTO WOLMARANS STREET. PROCEED TO JOIN THE M1 SOUTH VIA THE SMIT STREET ON RAMP TO THE JOIN M1 SOUTH THAT CHANGE TO THE N1 TO KROONVAAL, PROCEED WITH N1 TO KROONSTAD ULTRA CITY. PROCEED WITH THE N1 (SOUTH). TURN OFF AT THE R34 N1 TO KROONSTAD ULTRA CITY. PROCEED WITH THE N1 TOWARDS BLOEMFONTEIN. AL TERNATIVE ROUTE: FROM KROONSTAD ULTRA CITY PROCEED WITH THE N1 (SOUTH), TURN OFF AT THE R34 TO WELKOM. FROM WELKOM PROCEED WITH THE R30 VIA VIRGINIA, THEUNISSEN, AND BRANDFORT TO BLOEMFONTEIN. ENTER BLOEMFONTEIN VIA NELSON MANDELA DRIVE AND PROCEED TO TURN RIGHT TO PARFITT AVENUE PROCEED TO TURN LEFT AT HORAK STREET AND THEREAFTER TO TURN RIGHT INTO BETOGER STREET TO THE BLOEMFONTEIN TOURISM CENTRE. PROCEED TO TURN LEFT INTO PARK ROAD TO TURN RIGHT INTO PRESIDENT BOSHOF STREET AND JOIN THE N1. PROCEED TO AND JOIN THE N6 TO QUEENSTOWN, VIA REDDERSBURG, SMITHFIELD, ROUXVILLE, ALIWAL NORTH AND JAMESTOWN . AT QUEENSTOWN PROCEED NITO CATHCART ROAD, TURN LEFT INTO ROBINSON ROAD, TURN LEFT INTO SHEPSTONE ROAD TO QUEENSTOWN STATION. FROM QUEENSTOWN STATION PROCEED VIA N6 TO CATHCART, STUTTERHEIM, KING WILLIAMS TOWN AND EAST LONDON. RETURN ROUTE: VIA THE SAME ROUTE, IN THE OPPOSITE DIRECTION. ROUTE 5: PRETORIA TO EAST LONDON (VIA FORT BEAUFORT) PRETORIA STATION VIA PAUL KRUGER STREET TO ANDRIES STREET, FROM HERE PROCEEDS TO EEUFEES ROAD AND TURN RIGHT TO THE ON RAMP TO THE BEN SCHOEMAN MOTORWAY TOWARDS MIDRAND. PROCEED TO THE MIDRAND STAR STOP. PROCEED WITH THE M1 TO THE SMIT STREET OF RAMP AND TURN LEFT INTO STREET AND PROCEED UNTIL TURNING RIGHT INTO HARRISON STREET AND PROCEED TO TURN LEFT AT LEYDS STREET TO JOHANNESBURG PARK STATION. FROM JOHANNESBURG PARK STATION PROCEED TO LEYDS STREET AND TURN RIGHT INTO MARISON STREET AND AND TURN LEFT INTO WOLMARANS STREET. PROCEED TO JOIN THE M1 SOUTH VIA THE SMIT STREET ON RAMP TO THE JOIN M1 SOUTH THAT CHANGE TO THE N1 TO KROONVAAL, PROCEED WITH N1 TO KROONSTAD ULTRA CITY. PROCEED WITH THE N1 TOWARDS BLOEMFONTEIN. AL TERNATIVE ROUTE: AL TERNATIVE ROUTE:

No. 38964 **21**

FROM KROONSTAD ULTRA CITY PROCEED WITH THE N1 (SOUTH), TURN OFF AT THE R34 TO WELKOM. FROM WELKOM PROCEED WITH THE R30 VIA VIRGINIA, THEUNISSEN, AND BRANDFORT TO BLOEMFONTEIN. ENTER BLOEMFONTEIN VIA NELSON MANDELA DRIVE AND PROCEED TO TURN RIGHT TO PARFITT AVENUE PROCEED TO TURN LEFT AT HORAK STREET AND THEREAFTER TO TURN RIGHT INTO BETOGER STREET TO THE BLOEMFONTEIN TOURISM CENTRE. PROCEED TO TURN LEFT INTO PARK ROAD TO TURN RIGHT INTO PRESIDENT BOSHOF STREET AND JOIN THE N1. PROCEED TO AND JOIN THE N6 TO QUEENSTOWN, VIA REDDERSBURG, SMITHFIELD, ROUVVILLE, ALIWAL NORTH AND JAMESTOWN. AT QUEENSTOWN PROCEED INTO CATHCART ROAD, TURN LEFT INTO ROBINSON ROAD, TURN LEFT INTO SHEPSTONE ROAD TO QUEENSTOWN STATION. FROM QUEENSTOWN STATION PROCEED AND TURN RIGHT INTO QUEENS DRIVE AND TURN LEFT INTO SHEPSTONE ROAD AND RIGHT INTO ROBERTSON ROAD AND RIGHT INTO CATHCART ROAD AND LEFT INTO VOORTREKKER ROAD. TURN LEFT AT JUNCTION AND PROCEED ON THE R67 TO WHITTLEBEA, THROUGH SEMMOUR, TO FORT BEAUFORT BUS RANK AND TO ALICE UNIVERSITY OF FORT HARE, CONTINUE VIA R63 TO KING WILLIAMS TOWN AND CONTINUE SIZE TO LEAST LONDON. RETURN ROUTE: VIA THE SAME ROUTE, IN THE OPPOSITE DIRECTION. ROUTE 6: PRETORIA TO BLOEMFONTEIN (VIA KROONSTAD) PRETORIA STATION VIA PAUL KRUGER STREET TO ANDRIES STREET, FROM HERE PROCEEDS TO EEUFEES ROAD AND TURN RIGHT TO THE ON RAMP TO THE BEN SCHOEMAN RN ROUTE: VIA THE SAME ROUTE, IN THE OPPOSITE DIRECTION. ROUTE SINT STREET OF FRAMP AND TURN RIGHT NOT HARRISON STREET AND PROCEED TO LEYDS STREET TO JOHANNESSURG PARK STATION, FROM JOHANNESBURG PARK STATION PROCEED TO LEYDS STREET. AND TURN RIGHT INTO HARRISON STREET AND PROCEED TO LEYDS STREET TO JOHANNESSURG PARK STATION. FROM JOHANNESBURG PARK STATION PROCEED TO LEYDS STREET AND TURN RIGHT INTO HARRISON STREET AND PROCEED TO LEYDS STREET TO JOHANNE STATET. AND PROCEED TO TURN LEFT INTO WOLMARANS STREET. PROCEED TO JOIN THE MISSON STREET AND PROCEED TO LEYDS STREET TO JOHANNE STATEST TO JOIN THE MISSON STREET AND PROCEED TO LEYDS STREET TO THE PROCEED TO JOI PROCEED TO TURN RIGHT TO PARFITT AVENUE PROCEED TO TURN LEFT AT HORAK STREET AND THEREAFTER TO TURN RIGHT INTO BETOGER STREET TO THE BLOEMFONTEIN TOURISM CENTRE. RETURN ROUTE: VIA THE SAME ROUTE, IN THE OPPOSITE DIRECTION. ROUTE 7: PRETORIA TO BLOEMFONTEIN (VIA KLERKSDORP) PRETORIA STATION VIA PAUL KRUGER STREET TO ANDRIES STREET, FROM HERE PROCEEDS TO EEUFEES ROAD AND TURN RIGHT TO THE ON RAMP TO THE BEN SCHOEMAN MOTORWAY TOWARDS MIDRAND. PROCEED TO THE MIDRAND STAR STOP. PROCEED WITH THE M1 TO THE SMIT STREET OFF RAMP AND TURN LEFT INTO SMIT STREET AND PROCEED UNTIL TURNING RIGHT INTO HARRISON STREET AND PROCEED TO TURN LEFT AT LEYDS STREET TO JOHANNESBURG PARK STATION. FROM JOHANNESBURG PARK STATION PROCEED TO LEYDS STREET AND TURN RIGHT INTO HARRISON STREET AND TURN LEFT INTO WOLMARANS STREET.PROCEED TO JOIN THE M1 SOUTH VIA THE SMIT STREET ON RAMP TO THE JOIN M1 SOUTH, CONTINUE UNTIL N12, CONTINUE WITH N12 TO POTCHEFSTROOM, AT JENNY'S, CONTINUE VIA N12 TO STILFONTEIN, CONTINUE VIA N12 TO KLERKSDORP AND STOP AT FLAMWOOD WALK, CONTINUE VIA R30 TO ORKNEY, CONTINUE VIA R30 TO BOTHAVILLE, CONTINUE VIA R30 TO WELKOM, FROM WELKOM CINTINUE WITH THE R30 VIA VIRGINIA, THEUNISSEN , AND BRANDFORT TO BLOEMFONTEIN.ENTER BLOEMFONTEIN VIA NELSON MANDELA DRIVE AND PROCEED TO TURN RIGHT TO PARFITT AVENUE PROCEED TO TURN LEFT AT HORAK STREET AND THEREAFTER TO TURN RIGHT INTO BETOGER STREET TO THE BLOEMFONTEIN TOURISM CENTRE. THEREAFTER TO TURN RIGHT INTO BETOGER STREET TO THE BLOEMFONTEIN TOURISM CENTRE. RETURN ROUTE: VIA THE SAME ROUTE, IN THE OPPOSITE DIRECTION. ROUTE 8: PRETORIA TO KNYSNA (VIA BLOEMFONTEIN) PRETORIA STATION VIA PAUL KRUGER STREET TO ANDRIES STREET, FROM HERE PROCEEDS TO EEUFEES ROAD AND TURN RIGHT TO THE ON RAMP TO THE BEN SCHOEMAN MOTORWAY TOWARDS MIDRAND. PROCEED TO THE MIDRAND STAR STOP. PROCEED WITH THE M1 TO THE SMIT STREET OF RAMP AND TURN LEFT INTO SMIT STREET AND PROCEED UNTIL TURNING RIGHT INTO HARRISON STREET AND PROCEED TO TURN LEFT AT LEYDS STREET TO JOHANNESBURG PARK STATION. FROM JOHANNESBURG PARK STATION PROCEED TO LEYDS STREET. PROCEED TO JOIN THE M1 SOUTH VIA THE SMIT STREET ON RAMP TO THE JOIN M1 SOUTH, CONTINUE UNTIL N12, CONTINUE WITH N12 TO POTCHEFSTROM, STOP AT JENNY'S. PROCEED WITH M12 TO KLERKSDORP AND STOP AT FLAMWOOD WALK. PROCEED ON N12 TO WOLMARANSSTAD, STOP AT TOTAL GARAGE.PROCEED ON N12 TO BLOEMHOF, STOP AT EXCEL TOPSTOP. PROCEED ON N12 TO WARRENTON, STOP AT BURGER MOTORS. PROCEED WITH M12 TO KIMBERLY SHELL ULTRA CITY.PROCEED N12 TO KIMBERLEY, STOP AT INFORMATION CENTRE BUS PARKING. ROUTE 9: PRETORIA KNYSNA (VIA KIMBERELY) PRETORIA STATION VIA PAUL KRUGER STREET TO ANDRIES STREET, FROM HERE PROCEEDS TO EEUFEES ROAD AND TURN RIGHT TO THE ON RAMP TO THE BEN SCHOEMAN MOTORWAY TOWARDS MIDRAND. PROCEED TO THE MIDRAND STAR STOP. PROCEED WITH THE M1 TO THE SMIT STREET OFF RAMP AND TURN RIGHT TO THE ON RAMP TO THE BEN SCHOEMAN MOTORWAY TOWARDS MIDRAND. PROCEED TO THE MIDRAND STREET, FROM HERE PROCEEDS TO EEUFEES ROAD AND TURN RIGHT TO THE ON RAMP TO THE BEN SCHOEMAN MOTORWAY TOWARDS MIDRAND. PROCEED TO THE MIDRAND STAR STOP. PROCEED WITH THE M1 TO THE SMIT STREET OFF RAMP AND TURN LEFT INTO SMIT STREET AND PROCEED TO LEYDS STREET OFF RAMP AND TURN LEFT INTO SMIT STREET AND PROCEED TO LEYDS STREET OFF RAMP AND TURN LEFT INTO SMIT STREET AND PROCEED TO LEYDS STREET AND TURN RIGHT INTO HARRISON STREET AND PROCEED TO LEYDS STREET AND TURN RIGHT INTO HARRISON STREET AND CENTRE

<page-header>22 N. 0.3894 24 N. 0.3895 25 N. 0.3895 26 N. 0.3895 27 N. 0.3895 28 N. 0.3955 2

STREET TO JOHANNESBURG PARK STATION. FROM JOHANNESBURG PARK STATION PROCEED TO LEYDS STREET AND TURN RIGHT INTO HARRISON STREET AND TURN LEFT INTO WOLMARANS STREET. PROCEED TO JOIN THE M1 SOUTH VIA THE SMIT STREET ON RAMP TO THE JOIN M1, CONTINUE WITH M1,UNTIL IT JOINS N3, CONTINUE VIA N17 TO BRAKPAN, CONTINUE TO SPRINGS, CONTINUE VIA N17 TO LEANDRA, SECUNDA, BETHAL, ERMELO, CONTINUE VIA N11 TO VOLKSRUST, CONTINUE VIA N11 TO NEWCASTLE, CONTINUE VIA N11 LADYSMITH, CONTINUE VIA N11 TILL JOINS N3, CONTINUE TO ESCOURT, CONTINUE VIA N3 TO PIETERMARITZBURG, CONTINUE INTO PIETERMARITZBURG VIA CHARTTERTON ROAD AND TURN RIGHT AT VICTORIA STREET AND LEFT AT COMMERCIAL ROAD VIA THE PREMIER CALTEX GARAGE. FROM HERE PROCEED UNTIL THE ROAD CHANGES INTO DURBAN ROAD AND PROCEED TO N3, CONTINUE VIA N3 TO DURBAN. FitteEndAgTT25ENGC VIA CHARTSENTON FOAD AND TYNN NIGHT AT VICTORIA STREET AND LEFT AT COMMERCIAL RADA VIA THE PREMIER CALTER GARAGE. FROM HERE PROCEED UNTIL THE ROAD CHANGES INTO DURBAN ROAD AND PROCEED TO N3. CONTINUE VIA N3 TO DURBAN. PROCEEDS TO ESTORIA TO SUTTEMPORTH (VIA)) FROCESSIG TO ESTORES ROAD AND TURN RIGHT TO THE ON RAMP TO THE SEN SCHORAN MCTORWAY TOWARDS HIDRAND, FROCEED TO THE MIDRAND STAR STOP. PROCEMD WITH HERE AND TO ESTORES ROAD AND TURN RIGHT TO THE ON RAMP TO THE SEN SCHORAN MCTORWAY TOWARDS HIDRAND, FROCEED TO THE MIDRAND STAR STOP. PROCEMD WITH HER MI. TO THE SMIT STREET OF RAMP AND TURN LEFT INTO SMIT STREET AND FROCESSIG TO ESTORES ROAD AND TURN RIGHT TINTO SMIT STREET AND TURN LEFT INTO WOLMARANS STREET. PROCEED TO JOIN THE MILSOUTH VIA THE SMIT STATION PROCEED FOR OTHER SCHORA AND RIGHT TINTO SMITSEN STREET AND TURN LEFT INTO WOLMARANS STREET. PROCEED TO JOIN THE MILSOUTH VIA THE SMIT STATION PROCEED FOR OTHER SCHORA AND RIGHT TINTO SMITSEN THE MAIN STREET AND TURN LEFT INTO WOLMARANS STREET. AND TURN RIGHT TINTO SMITSEN THE MAIN AND TOT TIME AND TO MARANS STREET. PROCEED TO JOIN THE MILSOUTH VIA THE SMIT INTO NEAR TO THE SMITS AND TURN LEFT INTO SMITSEN RAMINER CALTER GARAG - FROM HERE PROCEED UNTO ITTERMENTING VIA THE SCHORA AND FOR THE MAIN TURN TO UNEAR AND TO THE SMITSEN THE COMMENCIAL ROAD VIA THE PROVINCE CALTER GARAG - FROM HERE PROCEED UNTO ITTERMENTING VIA THE SCHORA AND FORCE TO THE KINNER VIA THE SAME TURN AND FOR THE RESO VIA LUCE TO THE NA THE SCHORA OVER THE REAL AND. LEFT INTO FIRST RAMA TO THE ALL AND TURN THE STATION VIA AND AND FROM HERE PROCEED TO JUNT THE AND TO THE X, TURN THAT STATION VIA AND AND FROM HERE PROCEED TO THE NA AND TO THE SCHORA OVER THE REAL AND THAN AND AND FORMED TO ANDREES STREET. AND THAN THE SOLO JUNCTION THE SMITS STREET TO ANDRETES STREET. TO ANDRETES STREET AND THAN THE STATION FILL TH TO THE SAME AND THAN AND FOR THE SCHORA AND TO THE X, TURN THE STATION VIA NT ANTION PARA CALTER PROCEED TO ANDRE STREET AND THAN STATION THE SAME AND T TO DURBAN.

AND TO THE T-JUNCTION AND TURN RIGHT TOWARDS KOKSTAD. IN KOKSTAD PROCEED OVER THE RAILWAY LINES AND TURN LEFT INTO FIRST ROAD AND PROCEED TO THE TRAIN STATION. FROM KOKSTAD THE ROUTE SPLITS INTO:
(A) TO UMTATA: FROM KOKSTAD PROCEED TO THE N2 AND TURN RIGHT TO UMTATA STATION VIA MT. AYLIFF, MT.FRERE, QUMBU TO TSOLO. AT THE TSOLO JUNCTION, TURN RIGHT TOWARDS TSOLO. FROM TSOLO RETURN TO THE N2, TURN RIGHT AT THE JUNCTION AND PROCEED TO UMTATA. EXTENSION: FROM UMTATA PROCEED WITHE THE R61 TO PORT ST. JOHNS AND RETURN.

RETURN

RETURN.
(B) TO LUSIKISIKI: FROM KOKSTAD PROCEED TO THE N2,TURN RIGHT AND PROCEED FOR ABOUT 15KM. TURN LEFT AT BROOKS NEK AND PROCEED VIA MUGUSHENI AND FLAGSTAFF TO LUSIKISIKI.
(C) TO MATATIELE AND/OR MT FLETCHER: FROM KOKSTAD PROCEED WITH THE R56 TO MATATIELE AND MT. FLETCHER.
RETURN ROUTE: VIA THE SAME ROUTE, IN THE OPPOSITE DIRECTION.
ROUTE 17: PRETORIA TO IDUTYWA (VIA N1)
PRETORIA STATION VIA PAUL KRUGER STREET TO ANDRIES STREET, FROM HERE PROCEED TO EEUFEES ROAD AND TURN RIGHT TO THE RAMP TO THE BEN SCHOEMAN MOTORWAY TOWARDS MIDRAND. PROCEED TO THE MIDRAND STAR STOP. PROCEED WITH THE M1 TO TO THE SMIT STREET OFF RAMP AND TURN LEFT INTO SMIT STREET AND PROCEED UNTIL TURNING RIGHT INTO HARRISON STREET AND PROCEED TO TURN LEFT AT LEYDS STREET TO JOHANNESBURG PARK STATION. FROM JOHANNESBURG PARK STATION PROCEED TO LEYDS STREET AND TURN RIGHT INTO HARRISON STREET AND TURN LEFT INTO WOLMARANS STREET. PROCEED TO JOIN THE M1 SOUTH VIA THE SMIT STREET ON RAMP TO THE JOIN M1 SOUTH THAT CHANGE TO THE N1 TO KROONVAAL, PROCEED WITH N1 TO KROONSTAD ULTRA CITY. FROM KROONSTAD PROCEED WITH THE N1 TO BLOEMFONTEIN. ALTERNATIVE ROUTE: ALTERNATIVE ROUTE

FROM KROONSTAD ULTRA CITY PROCEED WITH THE N1 (SOUTH), TURN OFF AT THE R34

FROM KROONSTAD ULTRA CITY PROCEED WITH THE N1 (SOUTH), TURN OFF AT THE R34 TO WELKOM. FROM WELKOM PROCEED WITH THE R30 VIA VIRGINIA, THEUNISSEN, AND BRANDFORT TO BLOEMFONTE IN.ENTER BLOEMFONTEIN VIA NELSON MANDELA DRIVE AND PROCEED TO TURN RIGHT INTO PARFITT AVENUE, TURN LEFT INTO ATT HORAK STREET AND TURN AND TURN RIGHT INTO BETOGER STREET TO THE BLOEMFONTEIN TOURISM CENTRE. PROCEED WITH BETOGER STREET, TURN LEFT INTO PARK ROAD, TURN RIGHT INTO PRESIDENT BOSHOF STREET (R706) AND PROCEED TO JOIN THE N1 (SOUTH). PROCEED TO AND JOIN THE N6 TO QUEENSTOWN, VIA REDDERSBURG, SMITHFIELD, ROUXVILLE, ALIWAL NORTH AND JAMESTOWN. AT QUEENSTOWN PROCEED INTO CATHCART ROAD, TURN LEFT INTO ROBINSON ROAD, TURN LEFT INTO SHEPSTONE ROAD TO QUEENSTOWN STATION. FROM QUEENSTOWN STATION PROCEED AND TURN INTO QUEENS DRIVE, TURN RIGHT INTO GRIFFITHS ROAD, TURN LEFT INTO CATHCART ROAD (N6), PROCEED UNTIL 15KM OUTSIDE QUEENSTOWN AND TURN LEFT ONTO THE R61 TOWARDS UMTATA. FROM HERE THE ROUTE SPLITS INTO: (A) TO UMTATA: FROM HERE PROCEED VIA QAMATA, COFIMVABA, NABOKWE, ENGCOBO AND COGHLAN TO UMTATA.

15kM OUTSIDE QUEENSTOWN AND TURN LEFT ONTO THE R61 TOWARDS UMTATA. FROM HERE THE ROUTE SPLITS INTO:
(A) TO UMTATA: FROM HERE PROCEED VIA QAMATA, COFINVABA, NABOKWE, ENGCOBO AND COGHLAN TO UMTATA.
(B) EXTENSION: FROM UMTATA PROCEED WITH THE R61 TO PORT ST. JOHNS AND RETURN TO UMTATA.
(C) TO IDUTYWA: FROM HERE PROCEED VIA QAMATA, COFINVABA, TSOMO AND NQAMAKWE TO JOIN THE N2 TOWARDS BUTTERWORTH AND IDUTWYA.
(D) TO MQUANDULI: FROM HERE PROCEED VIA QAMATA, COFINVABA, TSOMO AND NQAMAKWE TO JOIN THE N2 TOWARDS BUTTERWORTH AND IDUTWYA TO MQANDULI.
RETURN ROUTE: VIA THE SAME ROUTE; IN THE OPPOSITE DIRECTION.
ROUTE 18: PRETORIA TO CAPE TOWN (VIA BLOEMFONTEIN)
FORWARD ROUTE: VIA RETURN ROUTE ROUTE RUTRE, IN OPOSITE DIRECTION.
RETURN ROUTE: CAPE TOWN STATION TURN RIGHT INTO OLD MARIME ROAD, TURN LEFT INTO CIVIC ROAD. RIGHT INTO HERTZOG BOUKLEVARD, LEFT INTO OSMALD PIROW,
PROCEEDS ON THE N1 TO BELLVILLE. TUM LEFT ON DURBAN ROAD OFF-RAMP. TURN
LEFT INTO MISPEL ROAD (BELLVILLE STOP). FROM HERE RETURN TO THE N1 TILL
EXIT 55. CONTINUE ON R45 MAIN ROAD, TURN RIGHT INTO HARDFORD ROAD, THAN
LEFT INTO STATION ROAD (STOPPING POINT PAARL STATION). FROM HERE FROCEED
RIGHT INTO LOUWSLANE ROAD.PROCEED OVER STOP UNTIL R45 MAIN ROAD. TUM LEFT
IN LAINSBURG TURN LEFT INTO WARDSCHEW EST. ENTER BEAUFORT WEST AND TURN RIGHT INTO STATION ROAD SEARGE (STOPPING POINT). PROCEED ON NI TO LAINGSBURG.
IN LAINSBURG TURN LEFT INTO SHELL ULTRA CITY (STOPPING POINT). PROCEED BACK TO NI TOWARDS BEAUFORT WEST. ENTER BEAUFORT WEST AND TURN RIGHT INTO TOTAL GARAGE (STOPPING POINT). PROCEED WITH NI TO TRICHMOND. ENTER SISTERS (STOPPING POINT). PROCEED WITH NI TO RICHMOND. ENTER COLESBERG, TURN RIGHT INTO STARSTOP KAROO GARAGE
(STOPPING POINT). BACK TO NI AND PROCEED TO HANOVER. ENTER HANOVER TURN RIGHT INTO CALTEX SERVICE STATION (STOPPING POINT). PROCEED WITH NI TO STATE WAY AND PROCEED TO MINORS PRETORIUS S

TAKE EDENVILLE OFF-RAMP TO KROONSTAD ULTRA CITY (STOPPING POINT). PROCEED WITH N1 TO JOHANNESBURG.TAKE SMITH STREET OFF-RAMP. PROCEED DOWN SMITH STREET, TURN LEFT AT ROBOT. PROCEED TO SECOND ROBOT AND TURN RIGHT INTO WOLMARAN STREET. PROCEED DOWN STREET , TURN LEFT AT ROBOT. PROCEED TO SECOND ROBOT AND TURN RIGHT INTO WOLMARAN STREET. PROCEED DOWN WOLMARAN STREET TO JOHANNESBURG PARK CITY STATION (STOPPING POINT). TURN RIGHT BACK INTO SMITH STREET. TAKE OFF-RAMP BACK TO N1. PROCEED WITH N1 TO PRETORIA. STOPPING POINT AT STATION. ROUTE 19: PRETORIA TO CAPE TOWN (VIA KIMBERELY) FORWARD ROUTE: VIA RETURN ROUTE ROUTE, IN OPPOSITE DIRECTION. RETURN ROUTE: CAPE TOWN CAPE TOWN STATION TURN RIGHT INTO OLD MARINE ROAD, TURN LEFT INTO CIVIC ROAD. RIGHT INTO HERIZOG BOUKLEVARD, LEFT INTO OSWALD PIROW, PROCEEDS ON THE N1 TO BELLVILLE. TOM LEFT ON DURBAN ROAD OFF-RAMP. TURN LEFT INTO MISPEL ROAD (BELLVILLE STOP). FROM HERE RETURN TO THE N1 TILL EXIT 55. CONTINUE ON RA5 MAIN ROAD, TURN RIGHT INTO HARDFORD ROAD, TURN LEFT INTO MISPEL ROAD (BELLVILLE STOP). FROM HERE RETURN TO THE N1 TILL EXIT 55. CONTINUE ON RA5 MAIN ROAD, TURN RIGHT INTO HARDFORD ROAD, TURN LEFT INTO KASSENCE ON ALCONDUCTION. ROAD (STOPPING POINT). ROCEED ON N1 TO TIME STATION. FROCKED TO N1 TO WORCESTER. TURN INTO ULTRA CITY WORCESTER (STOPPING POINT). PROCEED BACK TO N1 TOWARDSTOUWS RIVER. IN TOUNS RIVER TUM LEFT INTO KOK KYK MOTORS GRAAGE (STOPPING POINT). PROCEED ON N1 TO LAINGSBURG. IN LAINOSBURG TURN LEFT INTO SHELL ULTRA CITY (STOPPING POINT). PROCEED BACK TO N1 TOWARDS BELFORT WEST. ENTER BEAUFORT WEST AND TURN RIGHT INTO KOK KYK MOTORS GRAAGE (STOPPING POINT). PROCEED ON N1 TO LAINGSBURG IN LAINOSBURG TURN LEFT INTO SHELL ULTRA CITY (STOPPING POINT). RIGHT INTO SHELL ULTRA CITY IN HERE SISTERS. TURN INTO SHELL ULTRA CITY IN TO HERE SISTERS. TURN INTO SHELL ULTRA CITY IN THEE SISTERS (STOPPING POINT). PROCEED WINH N1 TO THREE SISTERS. TURN INTO SHELL ULTRA CITY IN PROCEED ON N12 TO WARRENTON AND STOP AT CALTEX GRAAGE (STOPPING POINT). PROCEED ON N12 TO WARRENTON AND STOP AT CALTEX GRAAGE (STOPPING POINT). PROCEED ON N12 TO WARRENTON AND STOP AT CALTEX GROPPING POINT). PROCEED ON N12 TO WARRENTON ENTER WARRENTON AND STOP AT EURGER MOTORS (STOPPING POINT). PROCEED PROCEED DOWN WOLMARAN STREET TO (A) ALTERNATIVE ROUTE: GERMISTON, JOHANNESBURG, CONTINUE AS PER ROUTE.
 (B) ALTERNATIVE ROUTE: OAKMOOR, GERMISTON, JOHANNESBURG CONTINUE AS PER ROUTE (C) ALTERNATIVE ROUTE: RUSTENBURG, (ALTERNATIVE RUSTENBURG (C) ALTERNATIVE ROUTE: RUSTENBURG, (ALTERNATIVE RUSTENBURG
MINES), JOHANNESBURG, CONTINUE AS PER ROUTE.
(D) ALTERNATIVE ROUTE: CARLTONVILLE MINES (ALTERNATIVE WESTERN AREA MINES), CARLENTONVILLE, OBELHOLZER, WESTONARIA, KRUGERSDORP, LUIPAARDSVLEI, ROODEPOORT, JOHANNESBURG CONTINUE AS PER ROUTE.
PROCEED TO LEYDS STREET AND TURN RIGHT INTO HARRISON STREET AND TURN LEFT INTO WOLMARANS STREET. PROCEED TO JOIN THE M1 SOUTH VIA THE SMIT STREET ON RAMP TO THE JOIN M1 SOUTH THAT CHANGE TO THE N1 TO KROONVAAL, PROCEED WITH N1 TO KROONSTAD ULTRA CITY. FROM KROONSTAD PROCEED WITH THE N1 TO BLOEMEONTEIN BLOEMFONTEIN FROM KROONSTAD ULTRA CITY PROCEED WITH THE N1 (SOUTH), TURN OFF AT THE R34 TO WELKOM. FROM TO WELKOM. FROM WELKOM PROCEED WITH THE R30 VIA VIRGINIA, THEUNISSEN, AND BRANDFORT TO BLOEMFONTE IN.ENTER BLOEMFONTEIN VIA NELSON MANDELA DRIVE AND PROCEED TO TURN RIGHT INTO PARFITT AVENUE, TURN LEFT INTO ATT HORAK STREET AND TURN RIGHT INTO BETOGER STREET TO THE BLOEMFONTEIN TOURISM CENTRE. PROCEED WITH BETOGER STREET, TURN LEFT INTO PARK ROAD, TURN RIGHT INTO PRESIDENT BOSHOF STREET (R706) AND PROCEED TO JOIN THE N1 (SOUTH). PROCEED TO AND JOIN THE N6 TO QUEENSTOWN, VIA REDDERSBURG, SMITHFIELD,ROUXVILLE, ALIWAL NORTH AND JAMESTOWN . AT QUEENSTOWN PROCEED INTO CATHCART ROAD, TURN LEFT INTO ROBINSON ROAD, TURN LEFT INTO SHEPSTONE ROAD TO QUEENSTOWN STATION. FROM QUEENSTOWN STATION PROCEED AND TURN INTO QUEENS DRIVE, TURN RIGHT INTO GRIFFITHS ROAD, TURN LEFT INTO CATHCART ROAD (N6), PROCEED UNTIL 15KM OUTSIDE QUEENSTOWN AND TURN LEFT ONTO THE R61 TOWARDS UMTATA. FROM HERE THE ROUTE SPLITS INTO: (A) TO UMTATA: FROM HERE PROCEED VIA QAMATA, COFIMVABA, NOBOKWE, NGCOBO, (A) TO UMTATA: FROM HERE PROCEED VIA QAMATA, COFIMVABA, NOBOKWE, NGCOBO,

- AND COGHLAN TO UMTATA. (B) EXTENSION: FROM UMTATA PROCEED WITH THE R61 TO PORT ST. JOHNS AND RETURN TO UMTATA.
- (C) TO IDUTYWA: FROM HERE PROCEED VIA QAMATA, COFIMVABA, TSOMO AND

NQAMAKWE TO JOIN THE N2 TOWARDS BUTTERWORTH AND IDUTWYA. (D) TO MQUANDULI: FROM HERE PROCEED VIA QAMATA,COFIMVABA,TSOMO AND NQAMAKWE TO JOIN THE N2 TOWARDS BUTTERWORTH AND IDUTWYA TO MQANDULI. ROUTE 21: JOHANNESBURG TO QUEENSTOWN (VIA N1)

ROUTE 21: JOHANNESBURG TO QUEENSTOWN (VIA NI) JOHANNEBURG PARK STATION A) ALTERNATIVE ROUTE: GERMISTON, JOHANNESBURG, CONTINUE AS PER ROUTE. B) ALTERNATIVE ROUTE: OAKMOOR, GERMISTON, JOHANNESBUR, CONTINUE AS PER DOUTE: ROUTE

ROUTE. PROCEED TO LEYDS STREET AND TURN RIGHT INTO HARRISON STREET AND TURN LEFT INTO WOLMARANS STREET. PROCEED TO JOIN THE M1 SOUTH VIA THE SMIT STREET ON RAMP TO THE JOIN M1 SOUTH THAT CHANGE TO THE N1 TO KROONVAAL, PROCEED WITH N1 TO KROONSTAD ULTRA CITY. PROCEED WITH THE N1 TOWARDS BLOEMFONTEIN. ALTERNATIVE ROUTE:

ALTERNATIVE ROOTE: FROM KROONSTAD ULTRA CITY PROCEED WITH THE N1 (SOUTH), TURN OFF AT THE R34 TO WELKOM. FROM WELKOM PROCEED WITH THE R30 VIA VIRGINIA, THEUNISSEN, AND BRANDFORT TO BLOEMFONTEIN.

BRANDFORT TO BLOEMFONTEIN. ENTER BLOEMFONTEIN VIA NELSON MANDELA DRIVE AND PROCEED TO TURN RIGHT TO PARFITT AVENUE PROCEED TO TURN LEFT AT HORAK STREET AND THEREAFTER TO TURN RIGHT INTO BETOGER STREET TO THE BLOEMFONTEIN TOURISM CENTRE. PROCEED TO TURN LEFT INTO PARK ROAD TO TURN RIGHT INTO PRESIDENT BOSHOF STREET AND JOIN THE N1. PROCEED TO AND JOIN THE N6 TO QUEENSTOWN, VIA REDDERSBURG, SMITHFIELD,ROUXVILLE, ALIWAL NORTH AND JAMESTOWN . AT QUEENSTOWN PROCEED INTO CATHCART ROAD, TURN LEFT INTO ROBINSON ROAD, TURN LEFT INTO SHEPSTONE ROAD TO QUEENSTOWN STATION DETUDN DOUTE. VIA THE SAME DOUTE IN THE ORDOSITE DIRECTION

- RETURN ROUTE: VIA THE SAME ROUTE, IN THE OPPOSITE DIRECTION. ROUTE 22: FROM JOHANNESBUR TO LADYGREY JOHANNESBURG PARK STATION A) ALTERNATIVE ROUTE: GERMISTON, JOHANNESBURG, CONTINUE AS PER ROUTE. B) ALTERNATIVE ROUTE: OAKMOOR, GERMISTON, JOHANNESBURG, CONTINUE AS PER ROUTE.

ROUTE. PROCEED TO LEYDS STREET AND TURN RIGHT INTO HARRISON STREET AND TURN LEFT INTO WOLMARANS STREET. PROCEED TO JOIN THE M1 SOUTH VIA THE SMIT STREET ON RAMP TO THE JOIN M1, CONTINUE WITH M1 WHICH CHANGE TO R82 TO VEREENIGING, AL TERNATIVE ROUTE: FROM VEREENIGING CONTINUE VIA R42 TO N1, CONTINUE VIA N1 TO KROONSTAD ULTRA CITY, CONTINUE VIA N1/R76 TO STEUNSRUS, CONTINUE VIA R720/R70 TO SENEKAL, CONTINUE AS PER ROUTE, CONTINUE VIA R82/R57 TO HEILBRON, CONTINUE VIA R57 TO PETRUS STEYN, CONTINUE VIA R707 TO LINDLEY, CONTINUE VIA R707 TILL IT JOINS N5 TO SENEKAL, CONTINUE VIA R707 TO MARQUARD, CONTINUE VIA R708 TO CLOCOLAN, CONTINUE VIA R26 TO LADY BRAND, CONTINUE VIA R26/N8/R26 TO HOBHOUSE, CONTINUE VIA R26 TO WEPENER, CONTINUE VIA R26/R726 TO ZASTRON, CONTINUE R726 TO DONDOLA, WALAZA, CONTINUE VIA R726/R392 TO STERKSPRUIT, CONTINUE ON R392 VIA SILINDENE, BAMBO, MACFARLANE, MEYI, BLUEGUMS TO HERCHELL, CONTINUE VIA R392/R58, TAKE BRUMMER STREET INTO LADY GREY. RETURN ROUTE: VIA THE SAME ROUTE, IN THE OPPOSITE DIRECTION ROUTE 23: JOHANNESBURG TO STERKSPRUIT JOHANNESBURG PARK STATION JOHANNESBURG PARK STATION

A) ALTERNATIVE ROUTE: GERMISTON, JOHANNESBURG, CONTINUE AS PER ROUTE. B) ALTERNATIVE ROUTE: OAKMOOR, GERMISTON, JOHANNESBURG, CONTINUE AS PER ROUTE.

PROCEED TO LEYDS STREET AND TURN RIGHT INTO HARRISON STREET AND TURN LEFT INTO WOLMARANS STREET. PROCEED TO JOIN THE M1 SOUTH VIA THE SMIT STREET O RAMP TO THE JOIN M1, CONTINUE WITH M1 WHICH CHANGE TO R82 TO VEREENIGING, ON

RAMP TO THE JOIN M1, CONTINUE WITH M1 WHICH CHANGE TO R82 TO VEREENIGING, AL TERNATIVE ROUTE: FROM VEREENIGING CONTINUE VIA R42 TO N1, CONTINUE VIA N1 TO KROONSTAD ULTRA CITY, CONTINUE VIA N1/R76 TO STEUNSRUS, CONTINUE VIA R720/R70 TO SENEKAL, CONTINUE AS PER ROUTE, CONTINUE VIA R82/R57 TO HEILBRON, CONTINUE VIA R57 TO PETRUS STEYN, CONTINUE VIA R707 TO LINDLEY, CONTINUE VIA R707 TILL IT JOINS N5 TO SENEKAL, CONTINUE VIA R707 TO LINDLEY, CONTINUE VIA R707 TILL IT JOINS N5 TO SENEKAL, CONTINUE VIA R707 TO MARQUARD, CONTINUE VIA R708 TO CLOCOLAN, CONTINUE VIA R26 TO LADY BRAND, CONTINUE VIA R26/N8/R26 TO HOBHOUSE, CONTINUE VIA R26 TO WEPENER, CONTINUE VIA R26/R726 TO ZASTRON, CONTINUE R726 TO DONDOLA, WALAZA, CONTINUE VIA R726/R392 TO STERKSPRUIT. ROUTE 24: JOHANNEBURG TO MTHATA (VIA TUGELA) JOHANNEBURG PARK STATION

JOHANNEBURG PARK STATION A) ALTERNATIVE ROUTE: GERMISTON, JOHANNESBURG, CONTINUE AS PER ROUTE. B) ALTERNATIVE ROUTE: OAKMOOR, GERMISTON, JOHANNESBURG, CONTINUE AS PER ROUTE

C) ALTERNATIVE ROUTE: RUSTENBUIRG, (ALTERNATIVE RUSTENBURG

C) ALTERNATIVE ROUTE: RUSTENBUIRG, (ALTERNATIVE RUSTENBURG MINES), JOHANNESBURG, CONTINUE AS PER ROUTE. D) ALTERNATIVE ROUTE: CARLETONVILLE MINES(ALTERNATIVE WESTERNORIA MINES), CARLTONVILLE, OBELHOLZER, WESTONARIA, KRUGERSDORP, LUIPAARDSVLEI, ROODEPOORT, JOHANNESBURG CONTINUE AS PER ROUTE. PROCEED TO TO LEYDS STREET AND TURN RIGHT INTO HARRISON STREET AND TURN LEFT INTO WOLMARANS STREET. PROCEED TO JOIN THE M1 SOUTH VIA THE SMIT STREET ON RAMP TO THE JOIN THE N3 TOWARDS PIETERMARITZBURG VIA VILLIERS, , WARDEN, HARRISMITH AND MONTROSE. PROCEED INTO PIETERMARITZBURG VIA CHARTTERTON ROAD AND TURN RIGHT AT VICTORIA STREET AND LEFT AT COMMERCIAL

ROAD VIA THE PREMIER CALTEX GARAGE. FROM HERE PROCEED UNTIL THE ROAD CHANGES INTO DURBAN ROAD AND TURN RIGHT TO JOIN ALEXANDRA ROAD AND PROCEED WITH THE R56 VIA LXOPO TO THE MZIMKULU TAXI RANK. FROM HERE PROCEED TO JOIN THE N2 AND TO THE T-JUNCTION AND TURN RIGHT TOWARDS KOKSTAD. IN KOKSTAD PROCEED OVER THE RAILWAY LINES AND TURN RIGHT TOWARDS KOKSTAD. IN KOKSTAD PROCEED OVER THE RAILWAY LINES AND TURN LEFT INTO FIRST ROAD AND PROCEED TO THE TRAIN STATION. FROM KOKSTAD THE ROUTE SPLITS INTO: A) TO UMTATA: FROM KOKSTAD PROCEED TO THE N2 AND TURN RIGHT TO UMTATA STATION VIA MT. AYLIFF,MT.FREE AND QUMBU TO TSOLO. AT THE TSOLO JUNCTION, TURN RIGHT TOWARDS TSOLO. FROM TSOLO RETURN TO THE N2, TURN RIGHT AT THE JUCTION AND PROCEED TO UMTATA. EXTENSION: FROM UMTATA PROCEED WITH THE R61 TO PORT ST.JOHNS AND RETURN. B) TO LUSIKISIKI: FROM KOKSTAD PROCEED TO THE N2. TURN RIGHT AND PROCEED FOR ABOUT 15KM. TURN LEFT AT BROOKS NEK AND PROCEED VIA MUGUSHENI AND FLAGSTAFF TO LUSIKISIKI. C) TO MATATIELE AND/OR MT. FLETCHER: FROM KOKSTAD PROCEED WITH THE R56 TO MATATIELE AND MT. FLETCHER. RETURN ROUTE: VIA THE SAME ROUTE,IN THE OPPOSITE DIRECTION. ROUTE 25: JOHANNESBURG TO MT.FREE (VIA TUGELA) JOHANNESBURG PARK STATION

 A) ALTERNATIVE ROUTE: GERMISTON, JOHANNESBURG, CONTINUE AS PER ROUTE.
 B) ALTERNATIVE ROUTE: OAKMOOR, GERMISTON, JOHANNESBURG, CONTINUE AS PER ROUTE

C) ALTERNATIVE ROUTE: RUSTENBURG, (RUSTENBURG MINES), JOHANNESBURG, CONTINUE AS PER ROUTE. ALTERNATIVE ROUTE: CARLETONVILLE MINES(WESTERN AREA

D)

D) ALTERNATIVE ROUTE: CARLETONVILLE MINES (WESTERN AREA MINES), CARLETONVILLE, OBERHOLZER, WESTONARIA, KRUGERSDORP<LUIPAARDSVLEI, ROODE POORT, JOHANNESBURG CONTINUE AS PER ROUTE. PROCEED TO TO LEYDS STREET AND TURN RIGHT INTO HARRISON STREET AND TURN LEFT INTO WOLMARANS STREET. PROCEED TO JOIN THE M1 SOUTH VIA THE SMIT STREET ON RAMP TO THE JOIN THE N3 TOWARDS PIETERMARITZBURG VIA VILLIERS, WARDEN, HARRISMITH AND MONTROSE. PROCEED INTO PIETERMARITZBURG VIA CHARTTERTON ROAD AND TURN RIGHT AT VICTORIA STREET AND LEFT AT COMMERCIAL ROAD VIA THE PREMIER CALTEX GARAGE. FROM HERE PROCEED UNTIL THE ROAD CHANGES INTO DURBAN ROAD AND TURN RIGHT TO JOIN ALEXANDRA ROAD AND PROCEED WITH THE R56 VIA LXOPO TO THE MZIMKULU TAXI RANK. FROM HERE PROCEED TO JOIN THE N2 AND TO THE T-JUNCTION AND TURN RIGHT TOWARDS KOKSTAD. IN KOKSTAD PROCEED OVER THE RAILWAY LINES AND TURN LEFT INTO FIRST ROAD AND PROCEED TO THE TRAIN STATION. FROM KOKSTAD PROCEED TO THE N2 AND TURN RIGHT TO MT FRERE, CONTINUE VIA N2 TO MT. AYLIFF AND , MT. FREE.

FRERE .

RETURN ROUTE: VIA THE SAME ROUTE, IN THE OPPOSITE DIRECTION. ROUTE 26: FROM JOHANNESBURG TO NGCOBO (VIA N1) JOHANNESBURG PARK STATION A) ALTERNATIVE ROUTE: GERMISTON, JOHANNESBURG, CONTINUE AS PER ROUTE. B) ALTERANTIVE ROUTE: OAKMOOR, GERMISTON, JOHANNESBURG, CONTINUE AS PER ROUTE.

C) ALTERNATIVE ROUTE: RUSTENBURG(ALTERNATIVE RUSTENBURG MINES), JOHANNESBU RG, CONTINUE AS PER ROUTE. D) ALTERNATIVE ROUTE: CARLTONVILLE MINES (ALTERNATIVE WESTERN AREA MINES),

D) ALTERNATIVE ROUTE: CARLTONVILLE MINES (ALTERNATIVE WESTERN AREA MINES), CARLETONVILLE, OBELHOLZER, WESTONARIA, KRUGERSDORP, LUIPAARDSVLEI, ROODEPOORT, JOHANNESBURG, CONTINUE AS PER ROUTE. PROCEED TO LEYDS STREET AND TURN RIGHT INTO HARRISON STREET AND TURN LEFT INTO WOLMARANS STREET. PROCEED TO JOIN THE M1 SOUTH VIA THE SMIT STREET ON RAMP TO THE JOIN M1 SOUTH THAT CHANGE TO THE N1 TO KROONVAAL, PROCEED WITH N1 TO KROONSTAD ULTRA CITY. FROM KROONSTAD PROCEED WITH THE N1 TO BLOEMFONTEIN. ALTERNATIVE ROUTE.

ALTERNATIVE ROUTE: FROM KROONSTAD ULTRA CITY PROCEED WITH THE N1 (SOUTH), TURN OFF AT THE R34

FROM KROONSTAD ULTRA CITY PROCEED WITH THE N1 (SOUTH), TURN OFF AT THE R34 TO WELKOM. FROM WELKOM PROCEED WITH THE R30 VIA VIRGINIA, THEUNISSEN, AND BRANDFORT TO BLOEMFONTE IN. ENTER BLOEMFONTEIN VIA NELSON MANDELA DRIVE AND PROCEED TO TURN RIGHT INTO PARFITT AVENUE, TURN LEFT INTO ATT HORAK STREET AND TURN RIGHT INTO BETOGER STREET TO THE BLOEMFONTEIN TOURISM CENTRE. PROCEED WITH BETOGER STREET, TURN LEFT INTO PARK ROAD, TURN RIGHT INTO PRESIDENT BOSHOF STREET (R706) AND PROCEED TO JOIN THE N1 (SOUTH). PROCEED TO AND JOIN THE N6 TO QUEENSTOWN, VIA REDDERSBURG, SMITHFIELD, ROUXVILLE, ALIWAL NORTH AND JAMESTOWN . AT QUEENSTOWN PROCEED INTO CATHCART ROAD, TURN LEFT INTO ROBINSON ROAD, TURN LEFT INTO SHEPSTONE ROAD TO QUEENSTOWN STATION. FROM QUEENSTOWN STATION PROCEED AND TURN INTO QUEENS DRIVE, TURN RIGHT INTO GRIFFITHS ROAD, TURN LEFT INTO CATHCART ROAD (N6), PROCEED UNTIL 15KM OUTSIDE QUEENSTOWN AND TURN LEFT ONTO THE R61 TOWARDS UMTATA. FROM HERE PROCEED VIA QAMATA, COFIMVABA, NABOKWE TO ENGCOBO. RETURN ROUTE: VIA THE SAME ROUTE, IN THE OPPOSITE DIRECTION. RN ROUTE: VIA THE SAME ROUTE, IN THE OPPOSITE DIRECTION. RN ROUTE: VIA THE SAME ROUTE, IN THE OPPOSITE DIRECTION. NI) JOHANNESBURG PARK STATION PROCEED TO LEYDS STREET AND TURN RIGHT INTO HARRISON STREET AND TURN LEFT INTO WOLMARANS STREET. PROCEED TO JOIN THE M1 SOUTH VIA THE SMIT STREET ON RAMP TO THE JOIN M1 SOUTH THAT CHANGE TO THE N1 TO KROONVAAL, PROCEED WITH

N1 TO KROONSTAD ULTRA CITY. PROCEED WITH THE N1 TOWARDS BLOEMFONTEIN. AL TERNATIVE ROUTE: FROM KROONSTAD ULTRA CITY PROCEED WITH THE N1 (SOUTH), TURN OFF AT THE R34 TO WELKOM. FROM WELKOM PROCEED WITH THE R30 VIA VIRGINIA, THEUNISSEN, AND BRANDFORT TO BLOEMFONTEIN. ENTER BLOEMFONTEIN VIA NELSON MANDELA DRIVE AND PROCEED TO TURN RIGHT TO PARFITT AVENUE PROCEED TO TURN LEFT AT HORAK STREET AND THEREAFTER TO TURN RIGHT INTO BETOGER STREET TO THE BLOEMFONTEIN TOURISM CENTRE. PROCEED TO TO TURN LEFT INTO PARK ROAD TO TURN RIGHT INTO PRESIDENT BOSHOF STREET AND JOIN THE N1. PROCEED TO AND JOIN THE N6 TO QUEENSTOWN, VIA REDDERSBURG, SMITHFIELD, ROUXVILLE, ALIWAL NORTH AND JAMESTOWN . AT QUEENSTOWN PROCEED INTO CATHCART ROAD, TURN LEFT INTO ROBINSON ROAD, TURN LEFT INTO SHEPSTONE ROAD TO QUEENSTOWN STATION. FROM QUEENSTOWN STATION PROCEED AND TURN RIGHT INTO QUEENS DRIVE AND TURN LEFT INTO SHEPSTONE ROAD AND RIGHT INTO ROBERTSON ROAD AND RIGHT INTO CATHCART ROAD AND LEFT INTO VOORTREKKER ROAD. TURN LEFT AT JUNCTION AND PROCEED ON THE R67 TO WHITTLESEA, THROUGH SEYMOUR, TO FORT BEAUFORT BUS RANK AND TO ALICE UNIVERSITY OF FORT HARE, CONTINUE VIA R63 TO KING WILLIAMS TOWN (ALTERNATIVE PEDDIE). RETURN ROUTE: VIA THE SAME ROUTE, IN THE OPPOSITE DIRECTION. VAAL TO KING WILLIAMS TOWN/PEDDIE (VIA NI) VAAL (MASIZA, SEBOKENG, BOIFATONG, VEREENIGING, SASOLBURG) PROCEED NI TO KROONVAAL, PROCEED WITH NI TO KROONSTAD ULTRA CITY. PROCEED WITH THE N1 TOWARDS BLOEMFONTEIN. ALTERNATIVE ROUTE: FROM KROONSTAD ULTRA CITY BEOCEED WITH THE N1 TOWARDS BLOEMFONTEIN. ALTERNATIVE ROUTE: N1 TO KROONSTAD ULTRA CITY. PROCEED WITH THE N1 TOWARDS BLOEMFONTEIN. ALTERNATIVE ROUTE: FROM KROONSTAD ULTRA CITY PROCEED WITH THE N1 (SOUTH) , TURN OFF AT THE TO WELKOM. FROM WELKOM PROCEED WITH THE R30 VIA VIRGINIA, THEUNISSEN , BRANDFORT TO BLOEMFONTEIN. , TURN OFF AT THE R34 AND TO WELKOM. FROM WELKOM PROCEED WITH THE R30 VIA VIRGINIA, THEUNISSEN , AND BRANDFORT TO BLOEMFONTEIN. ENTER BLOEMFONTEIN VIA NELSON MANDELA DRIVE AND PROCEED TO TURN RIGHT TO PARFITT AVENUE PROCEED TO TURN LEFT AT HORAK STREET AND THEREAFTER TO TURN RIGHT INTO BETOGER STREET TO THE BLOEMFONTEIN TOURISM CENTRE. PROCEED TO TURN LEFT INTO PARK ROAD TO TURN RIGHT INTO PRESIDENT BOSHOF STREET AND JOIN THE N1. PROCEED TO AND JOIN THE N6 TO QUEENSTOWN, VIA REDDERSBURG, SMITHFIELD, ROUXVILLE, ALIWAL NORTH AND JAMESTOWN . AT QUEENSTOWN PROCEED INTO CATHCART ROAD, TURN LEFT INTO ROBINSON ROAD, TURN LEFT INTO SHEPSTONE ROAD TO QUEENSTOWN STATION. FROM QUEENSTOWN STATION PROCEED AND TURN RIGHT INTO QUEENS DRIVE AND TURN LEFT INTO SHEPSTONE ROAD AND RIGHT INTO ROBERTSON ROAD AND RIGHT INTO CATHCART ROAD AND LEFT INTO VOORTREKKER ROAD. TURN LEFT AT JUNCTION AND PROCEED ON THE R67 TO WHITTLESEA, THROUGH SEYMOUR, TO FORT BEAUFORT BUS RANK AND TO ALICE UNIVERSITY OF FORT HARE, CONTINUE VIA R63 TO KING WILLIAMS TOWN (ALTERNATIVE PEDDIE). RETURN ROUTE: VIA THE SAME ROUTE, IN THE OPPOSITE DIRECTION. ALTERNATIVE ROUTE: FROM JOHANNESBURG PARK STATION PROCEED TO LEYDS STREET AND TURN RIGHT INTO HARRISON STREET AND TURN LEFT INTO WOLMARANS STREET. PROCEED TO JOIN THE M1 SOUTH VIA THE SMIT STREET ON RAMP TO THE JOIN M1, CONTINUE WITH M1 WHICH CHANGE TO R82 TO VAAL, CONTINUE AS PER ABOVE ROUTE. ROUTE 28: FROM VAAL TO IDUTYWA (VIA N1) VAAL (MASIZA, SEBOKENG, BOIPATONG, VEREENIGING, SASOLBURG) PROCEED N1 TO KROONVAAL, PROCEED WITH N1 TO KROONSTAD ULTRA CITY. PROCEED WITH THE N1 TOWARDS BLOEMFONTEIN. TOWARDS BLOEMFONTEIN. ALTERNATIVE ROUTE: FROM KROONSTAD ULTRA CITY PROCEED WITH THE N1 (SOUTH), TURN OFF AT THE R34 TO WELKOM. FROM WELKOM. FROM WELKOM PROCEED WITH THE R30 VIA VIRGINIA, THEUNISSEN, AND BRANDFORT TO BLOEMFONTE IN.ENTER BLOEMFONTEIN VIA NELSON MANDELA DRIVE AND PROCEED TO TURN RIGHT INTO PARFITT AVENUE, TURN LEFT INTO ATT HORAK STREET AND TURN RIGHT INTO BETOGER STREET TO THE BLOEMFONTEIN TOURISM CENTRE. PROCEED WITH BETOGER STREET, TURN LEFT INTO PARK ROAD, TURN RIGHT INTO PRESIDENT BOSHOF STREET (R706) AND PROCEED TO JOIN THE N1 (SOUTH). PROCEED TO AND JOIN THE N6 TO QUEENSTOWN, VIA REDDERSBURG, SMITHFIELD, ROUXVILLE, ALIWAL NORTH AND JAMESTOWN . AT QUEENSTOWN PROCEED INTO CATHCART ROAD TO QUEENSTOWN STATION. FROM QUENSTOWN STATION REFT INTO SHEPSTONE ROAD TO QUEENSTOWN STATION. FROM QUENSTOWN STATION PROCEED AND TURN INTO QUEENS DRIVE, TURN RIGHT INTO GRIFFITHS ROAD, TURN LEFT INTO CATHCART ROAD TO QUEENSTOWN STATION. FROM QUENSTOWN SALD ULTRN LEFT INTO CATHCART ROAD TO MUTATA, CONTINUE VIA N2 TOWARDS BUTTERWORTH, AND LUTWN LEFT ONTO THE R61 TOWARDS UMTATA, CONTINUE VIA N2 TOWARDS BUTTERWORTH, AND LUTWN LEFT ONTO THE R61 TOWARDS UMTATA, CONTINUE VIA N2 TOWARDS BUTTERWORTH, AND DHANNESBURG PARK STATION PROCEED TO LEYDS STREET. PROCEED TO JOIN THE M1 SOUTH VIA THE SMIT STREET ON RAMP TO THE JOIN M1, CONTINUE WITH M1 WHICH CHANGE TO R82 TO VAAL, CONTINUE AS PER ABOVE ROUTE. ROUTE 30: FROM VAAL TO MTHATA (VIA N3) VAAL (MASIZA, SEBORENG, BOIPATONG, VEREENIGING, SASOLBURG), CONTINUE TO R54 AND THEN TILL IT JOINS N3, TOWARDS PIETERMARITZBURG VIA VIA VILLIERS, WARDEN, HARRISMITH AND MONTROSE. PROCEED INTO PIETERMARITZBURG VIA VIA VILLIERS, WARDEN, HARRISMITH AND MONTROSE. PROCEED INTO PIETERMARITZBURG VIA VIA VILLIERS, WARDEN, HARRISMITH AND MONTROSE. PROCEED INTO PIETERMARITZBURG VIA VIA VILLIERS, WARDEN, HARRISMITH AND MONTROSE. PROCEED INTO PIETERMARITZBURG VIA VIA VILLIERS, WARDEN, HARRISMITH AND MONTROSE. PROCEED INTO PIETERMARITZBURG VIA VIA VILLIERS, WARDEN, HARRISMITH AND MONTROSE. PROCEED INTO PIETERMARITZBURG V ALTERNATIVE ROUTE: FROM KROONSTAD ULTRA CITY PROCEED WITH THE N1 (SOUTH), TURN OFF AT THE R34

No. 38964 **29**

THE N2 AND TO THE T-JUNCTION AND TURN RIGHT TOWARDS KOKSTAD. IN KOKSTAD PROCEED OVER THE RAILWAY LINES AND TURN LEFT INTO FIRST ROAD AND PROCEED TO THE TRAIN STATION. FROM KOKSTAD PROCEED TO THE N2 AND TURN RIGHT TO UMTATA VIA MT. AYLIFF, MT. FRERE, AND QUMBU TO TSOLO. AT THE TSOLO JUNCTION, TURN RIGHT TOWARDS TSOLO. FROM TSOLO RETURN TO THE N2, TURN RIGHT AT THE JUNTION AND PROCEED TO UMTATA. AND PROCEED TO UMTATA. EXTENSI ON:FROM UMTATA PROCEED WITH THE R61 TO PORT ST. JOHNS AND RETURN. RETURN ROUTE: VIA THE SAME ROUTE, IN THE OPPOSITE DIRECTION. ALTERNATIVE ROUTE: FROM JOHANNESBURG PARK STATION PROCEED TO LEYDS STREET AND TURN RIGHT INTO HARRISON STREET AND TURN LEFT INTO WOLMARANS STREET. PROCEED TO JOIN THE MI SOUTH VIA THE SMIT STREET ON RAMP TO THE JOIN MI, CONTINUE WITH M1 WHICH CHANGE TO R82 TO VAAL, CONTINUE AS PER ABOVE ROUTE. RN ROUTE: VIA THE SAME ROUTE, IN THE OPPOSITE DIRECTION. VAAL (MASIZA, SEBOKENG, BOIPATONG, VEREENIGING, SASOLBURG), CONTINUE TO R54 AND THEN TILL IT JOINS N3, TOWARDS PIETERMARITZBURG VIA VIA VILLIERS, WARDEN, HARRISMITH AND MONTROSE. PROCEED INTO PIETERMARITZBURG VIA CHARTTERTON ROAD AND TURN RIGHT AT VICTORIA STREET AND LEFT AT COMMERCIAL ROAD VIA THE PREMIER CALTEX GARAGE. FROM HERE PROCEED UNTIL THE ROAD CHANGES INTO DURBAN ROAD AND TURN RIGHT TO JOIN ALEXANDRA ROAD AND PROCEED WITH THE R56 VIA LXOPO TO THE MZIMKULU TAXI RANK. FROM HERE PROCEED TO JOIN THE N2 AND TO THE T-JUNCTION AND TURN RIGHT TOWARDS KOKSTAD. IN KOKSTAD PROCEED OVER THE RAILWAY LINES AND TURN LEFT INTO FIRST ROAD AND PROCEED TO THE TRAIN STATION. FROM KOKSTAD PROCEED TO THE N2. TURN RIGHT AND PROCEED TO THE TRAIN STATION. FROM KOKSTAD PROCEED TO THE N2. TURN RIGHT AND PROCEED TO THE TRAIN STATION. FROM KOKSTAD PROCEED TO THE N2. TURN RIGHT AND PROCEED TO THE TRAIN STATION. FROM KOKSTAD PROCEED TO THE N2. TURN RIGHT AND PROCEED TO THE TRAIN STATION. FROM KOKSTAD PROCEED TO THE N2. TURN RIGHT AND PROCEED TO THE TRAIN STATION. FROM KOKSTAD PROCEED TO THE N2. TURN RIGHT AND PROCEED TO THE TRAIN STATION. FROM KOKSTAD PROCEED TO THE N2. TURN RIGHT AND PROCEED TO THE TRAIN STATION. FROM KOKSTAD PROCEED TO THE N2. TURN RIGHT AND PROCEED TO THE TRAIN STATION. FROM KOKSTAD PROCEED TO THE N2. TURN RIGHT AND PROCEED TO THE TRAIN STATION. FROM KOKSTAD PROCEED TO THE N2. TURN RIGHT AND PROCEED TO THE TRAIN STATION. FROM KOKSTAD PROCEED TO THE N2. TURN RIGHT AND PROCEED TO THE T FLAGSTAFF TO LUSIKISIKI. RETURN ROUTE: VIA THE SAME ROUTE, IN THE OPPOSITE DIRECTION. ALTERNATIVE ROUTE: FROM JOHANNESBURG PARK STATION PROCEED TO LEYDS STREET AND TURN RIGHT INTO HARRISON STREET AND TURN LEFT INTO WOLMARANS STREET. PROCEED TO JOIN THE M1 SOUTH VIA THE SMIT STREET ON RAMP TO THE JOIN M1, CONTINUE WITH M1 WHICH CHANGE TO R82 TO VAAL, CONTINUE AS PER ABOVE ROUTE. ROUTE 32: FROM VAAL TO MATATIELE/MT. FLETCHER (VIA N3) VAAL (MASIZA, SEBOKENG, BOIPATONG, VEREENIGING, SASOLBURG), CONTINUE TO R54 AND THEN TILL IT JOINS N3, TOWARDS PIETERMARITZBURG VIA VIA VILLIERS, WARDEN, HARRISMITH AND MONTROSE. PROCEED INTO PIETERMARITZBURG VIA CHARTTERTON ROAD AND TURN RIGHT AT VICTORIA STREET AND LEFT AT COMMERCIAL ROAD VIA THE PREMIER CALTEX GARAGE.FROM HERE PROCEED UNTIL THE ROAD CHANGES INTO DURBAN ROAD AND TURN RIGHT TO JOIN ALEXANDRA ROAD AND PROCEED WITH THE R56 VIA LXOPO TO THE MZIMKULU TAXI RANK. FROM HERE PROCEED TO JOIN THE N2 AND TO THE T-JUNCTION AND TURN RIGHT TOWARDS KOKSTAD. IN KOKSTAD PROCEED OVER THE RAILWAY LINES AND TURN LEFT INTO FIRST ROAD AND PROCEED TO THE TRAIN STATION FROM KOKSTAD PROCEED WITH THE R56 TO MATATIELE AND MT FLETCHER. FLETCHER FLETCHER. RETURN ROUTE: VIA THE SAME ROUTE, IN THE OPPOSITE DIRECTION. ALTERNATIVE ROUTE: FROM JOHANNESBURG PARK STATION PROCEED TO LEYDS STREET AND TURN RIGHT INTO HARRISON STREET AND TURN LEFT INTO WOLMARANS STREET. PROCEED TO JOIN THE M1 SOUTH VIA THE SMIT STREET ON RAMP TO THE JOIN M1, CONTINUE WITH M1 WHICH CHANGE TO R82 TO VAAL, CONTINUE AS PER ABOVE ROUTE. ROUTE 33: FROM VAAL TO NGCOBO (VIA N1) VAAL (MASIZA, SEBOKENG, BOIPATONG, VEREENIGING, SASOLBURG) PROCEED N1 TO KROONVAAL, PROCEED WITH N1 TO KROONSTAD ULTRA CITY. PROCEED WITH THE N1 TOWARDS BLOEMFONTEIN. TOWARDS BLOEMFONTEIN. ALTERNATIVE ROUTE: FROM KROONSTAD ULTRA CITY PROCEED WITH THE N1 (SOUTH), TURN OFF AT THE R34 FROM KROONSTAD ULTRA CITY PROCEED WITH THE N1 (SOUTH), TURN OFF AT THE R34 TO WELKOM. FROM WELKOM. FROM MELKOM PROCEED WITH THE R30 VIA VIRGINIA, THEUNISSEN, AND BRANDFORT TO BLOEMFONTE IN.ENTER BLOEMFONTEIN VIA NELSON MANDELA DRIVE AND PROCEED TO TURN RIGHT INTO PARFITT AVENUE, TURN LEFT INTO ATT HORAK STREET AND TURN RIGHT INTO BETOGER STREET TO THE BLOEMFONTEIN TOURISM CENTRE. PROCEED WITH BETOGER STREET, TURN LEFT INTO PARK ROAD, TURN RIGHT INTO PRESIDENT BOSHOF STREET (R706) AND PROCEED TO JOIN THE N1 (SOUTH). PROCEED TO AND JOIN THE N6 TO QUEENSTOWN, VIA REDDERSBURG, SMITHFIELD, ROUXVILLE, ALIWAL NORTH AND JAMESTOWN. AT QUEENSTOWN PROCEED INTO CATHCART ROAD, TURN LEFT INTO ROBINSON ROAD, TURN LEFT INTO SHEPSTONE ROAD TO QUEENSTOWN STATION. FROM QUEENSTOWN STATION PROCEED AND TURN INTO QUEENS DRIVE, TURN RIGHT INTO GRIFFITHS ROAD, TURN LEFT INTO CATHCART ROAD (N6), PROCEED UNTIL 15KM OUTSIDE QUEENSTOWN AND TURN LEFT ONTO THE R61 TOWARDS UMTATA. FROM HERE PROCEED VIA QAMATA, COFIMVABA, NOBOKWE TO ENGCOBO. RETURN ROUTE: VIA THE SAME ROUTE, IN THE OPPOSITE DIRECTION. ALTERNATIVE ROUTE: FROM JOHANNESBURG PARK STATION PROCEED TO LEYDS STREET AND TURN RIGHT INTO HARRISON STREET AND TURN LEFT INTO WOLMARANS STREET. PROCEED TO JOIN THE M1 SOUTH VIA THE SMIT STREET ON RAMP TO THE JOIN M1, CONTINUE WITH M1 WHICH CHANGE TO R82 TO VAAL, CONTINUE AS PER ABOVE ROUTE. ROUTE 34: FROM RUSTENBURG TO IDUTYWA/MQUANDULI (VIA N1) RUSTENBURG, RUSTENBURG MINES (ENTHABENI, RASIMANI, IMPALA, WONDERKOP, BLESKOP, MARIKANA). FROM HERE PROCEED VIA THE JABULA- AND BOITEKONG INFORMAL SETTLEMENTS TO ZINNIAVILLE LOADING POINT. FROM ZINNIAVILLE LOAD POINT TURN LEFT INTO SONNEBLOM STREET. PROCEED AND TURN LEFT INTO MOLEN STREET. AT T-JUNCTION TURN LEFT INTO BOSH STREET. PROCEED AND TURN LEFT TO WELKOM. FROM

INTO FATIMA BAYAT STREET AND TURN RIGHT ONTO THE OLD JOHANNESBURG ROAD (R24). PROCEED WITH THE R24 TO THE DERBY TURN-OFF AND TURN RIGHT ONTO THE R30 TOWARDS KLERKSDORP TRAIN STATION. FROM HERE PROCEED AND JOIN MARGARETHA PRINSLOO STREET AND TURN LEFT INTO CHURCH STREET.PROCEED TO JOIN THE R30 TOWARDS BOTHAVILLE, ALLANRIDGE AND ODENDAALSRUS. JOIN THE R34 TOWARDS WELKOM . FROM WELKOM PROCEED WITH THE R30 VIA VIRGINIA . THEUNISSEN. AND BRANDFORT TO BLOEMFONTEIN . ENTER BLOEMFONTEIN VIA NELSON MANDELA DRIVE AND PROCEED TO TURN RIGHT TO HARVEY AVENUE PROCEED TO BLOEMFONTEIN TRAIN STATION. FROM HERE PROCEED TO TURN LEFT INTO HANGER ROAD TO TURN LEFT INTO VOORTREKKER STREET AND JOIN THE N1. PROCEED AND JOIN THE N6 TO QUEENSTOWN, VIA REDDERSBURG , SMITHFIELD, ROUXVILLE, ALIWAL NORTH AND JAMESTOWN . AT QUEENSTOWN PROCEED INTO CATHCART ROAD AND TURN LEFT INTO ROBERTSON ROAD AND LEFT AGAIN INTO SHEPSTONE ROAD AND PROCEEDS UNTIL QUEENSTOWN-STATION . FROM HERE PROCEED AND TURN INTO QUEENS DRIVE AND TURN RIGHT INTO GRIFFITH ROAD AND LEFT INTO CATHCART ROAD AND PROCEED UNTIL15KM OUTSIDE QUEENSTOWN TO TURN ON THE R61 TOWARDS TO LDUTYWA VIA QAMATA, COFIMVABA, TSOMO AND NQAMAKWE TO JOIN THE N2 TOWARDS BUTTERWORTH, AND LDUTWYA. FROM HERE PROCEED TO MURANDULI. TÕ MQUANDULI. AND RETURN. AND KETURN. RETURN ROUTE: VIA THE SAME ROUTE, IN THE OPPOSITE DIRECTION. ROUTE 37: JOHANNESBURG TO PHUTHADICHABA (WITIESHOEK) FROM JOHANNESBURG PARK STATION PROCEED TO LEYDS STREET AND TURN RIGHT INTO HARRISON STREET AND TURN LEFT INTO WOLMARANS STREET. PROCEED TO JOIN THE M1 SOUTH VIA THE SMIT STREET ON RAMP TO THE JOIN M1, CONTINUE WITH M1 WHICH CHANGE TO R82 TO VAAL (MASIZA, SEBOKENG, BOIPATONG, VEREENIGING, SASOLBURG) A) ALTERNATIVE ROUTE: SPRINGS, DAVEYTON, BENONI, GERMISTON, KATLEHONG, NATAL-SPRUIT, ANGUS, KLIPRIVIER, VEREENIGING, UP TO SASOLBURG, CONTINUE AS PER ROUTE

ROUTE.

B) ALTERNATIVE ROUTE: OAKMOOR GERMISTON, JOHANNESBURG CONTINUE AS PER B) ALTERNATIVE ROUTE: CARLOOK GENELSION, CONTINUES CONTINUE AD TER ROUTE.
C) ALTERNATIVE ROUTE: ROODEPOORT, KRUGERSDORP, LUIPAARDSVLEI, OBELHOLZER, CARLETONVILLE, WESTONARIA, VEREENIGING, VILJOENSDRIFT, UP TO SASOLBURG, CONTINUE AS PER ROUTE.
FROM SASOLBURG, CONTINUE VIA R57 TO PETRUS STEYN, CONTINUE VIA R57 TO HEILBRON, CONTINUE VIA R57 TO PETRUS STEYN, CONTINUE VIA R57 TO REITZ, CONTINUE VIA R26 TO BETHLEHEM, CONTINUE VIA N5 TO KESTELL, CONTINUE VIA R57 TO WITSIESHOEK AND PUTHADIJABA.
RETURN ROUTE: VIA THE SAME ROUTE, IN THE OPPOSITE DIRECTION.
ROUTE 38: FROM JOHANNESBURG TO MTUBATUBA
FROM JOHANNESBURG PARK STATION PROCEED TO LEYDS STREET AND TURN RIGHT INTO HARRISON STREET AND TURN LEFT INTO WOLMARANS STREET. PROCEED TO JOIN THE M1 SOUTH VIA THE SMIT STREET ON RAMP TO THE JOIN M1, CONTINUE WITH M2 WHICH BECOMES JACK STREET TO GERMISTON, CONTINUE TO N3, CONTINUE VIA N17 TO SPRINGS, CONTINUE VIA N17 TO LEANDRA, SECUNDA, BETHAL, ERMELO, CONTINUE VIA N2 TO PIET RETIEF, CONTINUE VIA N2 TO PONGOLA, CONTINUE VIA N2 TO MKUZE, CONTINUE VIA N2 TO HLUHLUWE, CONTINUE VIA N2 TO MTUBATUBA.
ALTERNATIVE ROUTE: CARLETONVILLE, WESTONARIA, OBERHOLZER, KRUGERSDORP, LUIPAARDSVLEI, ROODEPOORT, UP TO JOHANNESBURG, CONTINUE AS PER ABOVE ROUTE. ROUTE ROUTE ROUTE. RETURN ROUTE: VIA THE SAME ROUTE, IN THE OPPOSITE DIRECTION. ROUTE 39:FROM JOHANNESBURG TO NONGOMA FROM JOHANNESBURG PARK STATION PROCEED TO LEYDS STREET AND TURN RIGHT INTO HARRISON STREET AND TURN LEFT INTO WOLMARANS STREET. PROCEED TO JOIN THE M1 SOUTH VIA THE SMIT STREET ON RAMP TO THE JOIN M1, CONTINUE WITH M2 WHICH BECOMES JACK STREET TO GERMISTON, CONTINUE TO N3, CONTINUE VIA N17 TO SPRINGS, CONTINUE VIA R51/R23 TO STANDERTON, CONTINUE VIA R23 TO VOLKSRUST, CONTINUE VIA N11/R34/R33 TO VRYHEID, CONTINUE VIA R34/R66 TO ULUNDI, CONTINUE VIA R66 TO MAHLABATINI, CONTINUE VIA R66 TO NONGOMA. ALTERNATIVE ROUTE: CARLETONVILLE, WESTONARIA, OBERHOLZER, KRUGERSDORP, LUIPAARDSVLEI, ROODEPOORT, UP TO JOHANNESBURG, CONTINUE AS PER ABOVE ROUTE. ROUTE ROUTE. RETURN ROUTE: VIA THE SAME ROUTE, IN THE OPPOSITE DIRECTION. ROUTE 40: JOHANNESBURG TO EMANGUZE FROM JOHANNESBURG PARK STATION PROCEED TO LEYDS STREET AND TURN RIGHT INTO HARRISON STREET AND TURN LEFT INTO WOLMARANS STREET. PROCEED TO JOIN THE M1 SOUTH VIA THE SMIT STREET ON RAMP TO THE JOIN M1, CONTINUE WITH M2 WHICH BECOMES JACK STREET TO GERMISTON, CONTINUE TO N3, CONTINUE VIA N17 TO SPRINGS, CONTINUE VIA N17 TO LEANDRA, SECUNDA, BETHAL, ERMELO, CONTINUE VIA N2 TO PIET RETIEF, CONTINUE VIA N2 TO PONGOLA, CONTINUE VIA N2 TO MKUZE, CONTINUE VIA P2-9/P522-1 TO JOSINI, CONTINUE VIA P449,P444,P22/3,P522-2 TO EMANGUZE EMANGUZE ALTERNATIVE ROUTE: CARLETONVILLE, WESTONARIA, OBERHOLZER, KRUGERSDORP, LUIPAARDSVLEI, ROODEPOORT, UP TO JOHANNESBURG, CONTINUE AS PER ABOVE ROUTE. RETURN ROUTE: VIA THE SAME ROUTE, IN THE OPPOSITE DIRECTION. CONDITIONS AND RESTRICTIONS: CONDITIONS AND RESTRICTIONS:
1. ON THE FORWARD JOURNEY: ONLY PASSENGERS DESTINED FOR POINTS OUTSIDE OF THIS RADIUS MAY BE CONVEYED ON AUTOPAX'S AUTHORIZED ROUTES.
2. ON THE RETURN JOURNEY: ONLY PASSENGERS WHO HAVE COME FROM POINTS BEYOND THIS RADIUS ON AUTOPAX'S AUTHORIZED ROUTES MAY BE CONVEYED. NO INTERMEDIATE PASSENGERS MAY BE CONVEYED.
3. CO-ORDINATION WHEN ANY ROUTE THAT IS PART THE SAME OR HAS THE SAME TER-MUNICIPAL MINUS.
4. ISSUED SUBJECT TO CERTAIN CONDITION AND RESTRICTIONS AS PER APPROVED ROUTES. CAN BE CHANGED FROM TIME TO TIME DUE TO OPERATIONAL REQUIREMENTS SUBJECT TO CONDITIONS FOR LOCAL AUTHORITIES.
5. DEVIATION FROM ANY APPROVED ROUTES WHEN THE FOLLOWING IS APPLICABLE: -A) TEMPORARY CLOSURE OR OBSTRUCTION OF A ROUE WHICH PROHIBITS CONVEYANCE OF PASSENERS ON THIS ROUTE.
B) WHEN CONDITIONS WARRANTS IT TO DEVIATE DUE TO THE ENDANGERMENT OF VEHICLE OR PASSENGERS.
C) WHEN INSTRUCTED BY THE LOCAL AUTHORITY.
6. INTERCHANGEABLE FOR ALL VEHICLES ON APPROVED ROUTES, TIMETABLES AND WHERE RESCTRICTIONS ARE APPLICABLE.
7. DUPLICATION OF CURRENT ROUTES AS AND WHEN NEEDED. MINUS KESCTRICTIONS ARE APPLICABLE. 7. DUPLICATION OF CURRENT ROUTES AS AND WHEN NEEDED. 8. TIMETABLES AS AND WHEN REQUIRED ON ALL APPROVED ROUTES. 9. TRANSPORTATION OF PASSENGERS, LUGGAGE AND PARCELS AND MAIL BETWEEN TWO POINTS WITHIN A RADIUS OF 50KM ON ANY TWO OR MORE JOINT ROAD TRANSPORTA-TION ROUTES OF AUTOPAX TO WHICH A ROAD TRANSPORTATION PERMIT HAS BEEN ISSUED WITH THE RESTRICTION THAT CONVEYANCE WILL ONLY TAKE PLACE. ANNEXURE 2. AUTOPAX PASSENGED CEDUICES (DEW) TRANSPORTATION AUTOPAX PASSENGER SERVICES (PTY) LTD(TRADING AS TRANSLUX AND (CITY-TO-CITY) A SUBSIDARY OF PRASA: 1. CONVEYANCE OF PASSENGERS FROM ANY RAILWAY STATION OR SIDING OR SCENE OF ACCIDENT TO OTHE RAILWAY STATION OR SIDING IN THE LIMPOPO PROVINCE, KWAZULU-NATAL, GAUTENG PROVINCE, MPUMALANGA PROVINCE, WESTERN CAPE

PROVINCE, NORTHERN CAPE PROVINCE, FREE STATE PROVINCE, NORTHWEST PROVINCE, EASTERN CAPE PROVINCE IF SUCH PASSENGERS ARE ONLY PICKED UP OR LET DOWN AT A RAILWAY STATION, SIDING OR SCENE OF ACCIDENT, (INCLUDING SKUKUZA). 2. CONVEYANCE OF PASSENGERS AND THEIR LUGGAGE BETWEEN O.R. TAMBO INTERNATIONAL AIRPORT AND JOHANNESBURG, GERMISTON AND TSHWANE METROS. 3. CONVEYANCE OF PASSENGER FROM STATION TO STATION WHEN A TRAIN SERVICE FAILED **B. RESTRICTIONS**: 4. SPECIAL TRIPS AS AND WHEN REQUIRED OVER EXISTING ROUTES ON CONDITION THAT NO LOCAL PASSENGERS WERE CONVEYED BETWEEN POINTS WITHIN THE MUNICIPAL BOUNDARIES OF JOHANNESBURG, KRUGERSDORP, SPRINGS AND BRAKPAN. 5. DUPLICATION OF SERVICES AS AND WHEN REQUIRED (OVER ALL EXISTING ROUTES). 6. TIMETABLES AS AND WHEN REQUIRED OVER ALL EXISTING ROUTES HELD AT THE GAUTENG PROVINCIAL REGULATORY ENTITY. OP.8402064. (2) KIRILOV ATANANSOV P ID NO 5711155284083. (3) DISTR JOHANNESBURG. POSTAL ADDRESS: P.O. BOX 2307, PINEGOWRIE, PINEGOWRIE, 2123. (4) NEW APPLICATION. (5) 1 X 4 PASSENGERS. (6) THE CONVEYANCE OF TAXI PASSENGERS. (7) AUTHORITY: THE CONVEYANCE OF A METERED TAXI SERVICE: NATIONAL ROUTE CODE: BOARD ROUTE CODE: (3) DISTRICT: BOARD ROUTE CODE: 8954788 DESTINATION: TO ANY WHERE IN THE REPUBLIC OF SOUTH AFRICA. (THIS MUST BE IN ACCORDANCE WITH APPLICATION MADE BEFORE THE GAUTENG PROVINCIAL REGULATORY ENTITY. ORIGIN: THE OPERATOR ISALLOWED TO PICK UP FROM ANYWHERE IN JHB USE CORNER HARISON & COMMIISSIONER STREET TAXI RANK IN GAUTENG PROVINCE AT RANKING DESCRIPTION: MY STAND FOR HIRE AT A RANK AS DEFINED ABOVE AND IS AVAILABLE TIME TABLE :NOT APPLICABLE SERVICE CONDITIONS IMPOSED BY THE GAUTENG PROVINCIAL ENTITY: 1. THIS OPERATING LICENSE IS SUBJECT TO ALL PROVISIONS OF THE NATIONALLAND TRANSPORT ACT 05 OF 2009, THE NATIONAL LAND TRANSPORT REGULATIONS OF2009 , THE REGULATIONS OF GAUTENG PUBLIC TRANSPORT REGULATORY ENTITY OF 2011, NATIONAL ROAD TRAFFIC ACT 93 OF 1996, REGULATIONS IN TERMS OF THE NATIONAL ROAD TRAFFIC ACT, 1996 AND ALL THE BY -LAWS RELEVANT TO THE LOCAL AUTHORITIES WHERE THE OPERATOR OPERATES. 2. A VALID CERTIFICATE OF FITNESS (COF) MUST BE SUBMITTED TO THE GAUTENG PROVINCIAL REGULATORY ENTITY, ON AN ANNUAL BASIS THAT IS, ONE YEAR FROM DATE OF ISSUE. ENTITY OF ISSUE. OF ISSUE. 3. THE DISTINGUISHING MARK ISSUED WITH THE OPERATING LICENCE MUST BE DISPLAYED ON THE VEHICLE AT ALL TIMES IN THE MANNER PRESCRIBED 4.6. THE OPERATOR ALLOWED TO OPERATE A PUBLIC TRANSPORT SERVICE BY MEANS OF MOTOR VEHICLE IS DESIGNED, OR LAWFULLY ADAPTED, IN COMPLIANCE WITH THE NATIONAL ROAD TRAFFIC ACT, (ACT93 OF 1996), TO CARRY FEWER THAN (05) SEATED PERSONS, INCLUDING THE DRIVER, WHERE THAT VEHICLE: (A) IS AVAILABLE FOR HIRE BY HAILING, BY TELEPHONE OR OTHERWISE; (B) MAY STAND FOR HIRE AT A RANK AS DEFINED ABOVE; AND (C) IS EQUIPPED WITH A SEALED METER CALIBRATED TO THE SPECIFIC VEHICLE IN USE, IN GOOD WORKING ORDER, FOR THE PURPOSE OF DETERMINING THE FARE PAYABLE 7. METERED TAXIS MAY LEAVE THEIR DEFINED AREAS OF OPERATING IF: > THEY CARRY THE SAME PASSENGERS TO AND FROM THEIR DESTINATIONS OF OR IF > THE TAXI RETURNS EMPTY. > THEY CARRY THE SAME PASSENGERS TO AND FROM THEIR DESTINATIONS OF OR IF
> THE TAXI RETURNS EMPTY.
8. THE VEHICLE MUST BE MARKED IN THE PRESCRIBED MANNER.
9. THE VEHICLE THAT WAS APPROVED FOR THE OPERATIONS SHALL NOT BE ALTERED
WITHOUT THE GAUTENG PROVINCIAL REGULATORY ENTITYS APPROVAL.
10. A METERET TAXI MAY BE OPERATED AT A FARE NOT DETERMINED BY THE METER IF
THE FARE FOR THE PARTICULAR JOURNEY IS AGREED BEFORE THE JOURNEY BEGINS .
9. THE AUTHORITY AND CONDITIONS CONTAINED HEREIN MY BE REVEIWED AT ANY TIME
NOTE: THESE CONDITIONS MUST BE DISPLAYED WITHIN THE VEHICLE AT ALL TIMES
9. THE VEHICLE THAT WAS APPROVED FOR THE OPERATIONS MAY NOT BE ALTERED
WITHOUT BOARD'S APPROVAL.
10. A METERED TAXI MAY BE OPERATED AT A FARE DETEREMINED BY THE METER IF
THE FARE FOR THE PARTICULAR JOURNEY IS AGREED BEFORE THE JOURNEY BEGINS.
11. THE AUTHORITIES AND CONDITIONS CONTAINED HEREIN MAY BE REVIEWED AT ANY TIME. TIME. THESE CONDITIONS MUST BE DISPLAYED WITHIN THE VEHICLE NOTE: OP.8402065. (2) TYCEL (PTY) LTD ID NO 201222237207. (3) DISTRICT: JOHANNESBURG. POSTAL ADDRESS: 147 CHIANTI LIFESTYLE ESTATE, LEEUWKOP ROAD, SUNNINGHILL, 2157. (4) NEW APPLICATION. (5) 1 X 4 PASSENGERS. (6) THE CONVEYANCE OF TAXI PASSENGERS. (7) AUTHORITY: THE CONVEYANCE OF A METERED TAXI SERVICE: NATIONAL ROUTE CODE: DODDE DOLLAGE BOARD ROUTE CODE: 8954945 DESTINATION: TO ANY WHERE IN THE REPUBLIC OF SOUTH AFRICA. (THIS MUST BE IN ACCORDANCE WITH APPLICATION MADE BEFORE THE GAUTENG PROVINCIAL REGULATORY ENTITY ORIGIN: THE OPERATOR ISALLOWED TO PICK UP FROM ANYWHERE IN JHB USE CORNER

KRUIS STREET ATCARLTON CENTRECORNER COMMISIONER AND KRUIS GAUTENG PROVINCE DESCRIPTION:MY STAND FOR HIRE AT A RANK AS DEFINED ABOVE AND IS AVAILABLE TIME TABLE :NOT APPLICABLE SERVICE CONDITIONS IMPOSED BY THE GAUTENG PROVINCIAL ENTITY: 1. THIS OPERATING LICENSE IS SUBJECT TO ALL PROVISIONS OF THE NATIONALLAND TRANSPORT ACT 05 OF 2009, THE NATIONAL LAND TRANSPORT REGULATIONS OF2009 , THE REGULATIONS OF GAUTENG PUBLIC TRANSPORT REGULATORY ENTITY OF 2011, NATIONAL ROAD TRAFFIC ACT 93 OF 1996 , REGULATIONS IN TERMS OF THE NATIONAL ROAD TRAFFIC ACT, 1996 AND ALL THE BY -LAWS RELEVANT TO THE LOCAL AUTHORITIES WHERE THE OPERATOR OPERATES. 2. A VALID CERTIFICATE OF FITNESS (COF) MUST BE SUBMITTED TO THE GAUTENG PROVINCIAL REGULATORY ENTITY, ON AN ANNUAL BASIS THAT IS, ONE YEAR FROM DATE OF ISSUE.

A VALID CERTIFICATE OF FITNESS (COF) MUST BE SUBMITTED TO THE GAUTENG PROVINCIAL REGULATORY ENTITY, ON AN ANNUAL BASIS THAT IS, ONE YEAR FROM DATE OF ISSUE.
 THE DISTINGUISHING MARK ISSUED WITH THE OPERATING LICENCE MUST BE DISPLAYED ON THE VEHICLE AT ALL TIMES IN THE MANNER PRESCRIBED 4.6. THE OPERATOR ALLOWED TO OPERATE A PUBLIC TRANSPORT SERVICE BY MEANS OF MOTOR VEHICLE IS DESIGNED, OR LAWFULLY ADAPTED, IN COMPLIANCE WITH THE NATIONAL ROAD TRAFFIC ACT, (ACT93 OF 1996), TO CARRY FEWER THAN (05) SEATED PERSONS, INCLUDING THE DRIVER, WHERE THAT VEHICLE:
 (A) IS AVAILABLE FOR HIRE BY HAILING, BY TELEPHONE OR OTHERWISE;
 (B) MAY STAND FOR HIRE AT A RANK AS DEFINED ABOVE; AND
 (C) IS EQUIPPED WITH A SEALED METER CALIBRATED TO THE SPECIFIC VEHICLE IN USE, IN GOOD WORKING ORDER, FOR THE PURPOSE OF DETERMINING THE FARE PAYABLE 7. METERED TAXIS MAY LEAVE THEIR DEFINED AREAS OF OPERATING IF: > THEY CARRY THE SAME PASSENGERS TO AND FROM THEIR DESTINATIONS OF OR IF > THEY CARRY THE SAME PASSENGERS TO AND FROM THEIR DESTINATIONS OF OR IF
 THE VEHICLE THAT WAS APPROVED FOR THE OPERATIONS SHALL NOT BE ALTERED WITHOUT THE GAUTENG PROVINCIAL REGULATORY ENTITYS APPROVAL.
 (A METERET TAXI MAY BE OPERATED AT A FARE NOT DETERMINED BY THE METER IF THE FARE FOR THE PARTICULAR JOURNEY IS AGREED BEFORE THE JOURNEY BEGINS .
 9. THE VUHNCITY AND CONDITIONS CONTAINED HEREIN MY BE REVEIWED AT ANY TIME NOTE: THESE CONDITIONS MUST BE DISPLAYED WITHIN THE VEHICLE AT ALL TIMES 9. THE VEHICLE THAT WAS APPROVED FOR THE OPERATIONS MAY NOT BE ALTERED WITHOUT BOARD'S APPROVAL.
 10. A METERET TAXI MAY BE OPERATED AT A FARE DETERMINED BY THE METER IF THE FARE FOR THE PARTICULAR JOURNEY IS AGREED BEFORE THE JOURNEY BEGINS .
 9. THE VEHICLE THAT WAS APPROVED FOR THE OPERATIONS MAY NOT BE ALTERED WITHOUT BOARD'S APPROVAL.
 10. A METERER TAXI MAY BE OPERATED AT A FARE DETEREMINED BY THE METER IF THE FADE FOR THE DAPTYCUL

10. A METERED TAXI MAY BE OPERATED AT A FARE DETEREMINED BY THE METER IF THE FARE FOR THE PARTICULAR JOURNEY IS AGREED BEFORE THE JOURNEY BEGINS. 11. THE AUTHORITIES AND CONDITIONS CONTAINED HEREIN MAY BE REVIEWED AT ANY TIME.

NOTE: THESE CONDITIONS MUST BE DISPLAYED WITHIN THE VEHICLE

OP.8402066. (2) MOFOKENG DD ID NO 7704066004086. (3) DISTI JOHANNESBURG. POSTAL ADDRESS: 33 JOUBERT STREET, VEREENIGING, VEREENIGING, 1935. (4) NEW APPLICATION. (5) 1 X 4 PASSENGERS. CONVEYANCE OF TAXI PASSENGERS. (7) AUTHORITY: THE CONVEYANCE OF A METERED TAXI SERVICE: NATIONAL ROUTE CODE: BOARD ROUTE CODE: DISTRICT: (6) THE BOARD ROUTE CODE: 8966190 DESTINATION: TO ANY WHERE IN THE REPUBLIC OF SOUTH AFRICA. (THIS MUST BE IN ACCORDANCE WITH APPLICATION MADE BEFORE THE GAUTENG PROVINCIAL REGULATORY ENTITY. ORIGIN: THE OPERATOR ISALLOWED TO PICK UP FROM HOLDINGBAY MARKPARK VOORTREKKER STREER VEREERIGING G DESCRIPTION: MY STAND FOR HIRE AT A RANK AS DEFINED ABOVE AND IS AVAILABLE TIME TABLE : NOT APPLICABLE SERVICE CONDITIONS IMPOSED BY THE GAUTENG PROVINCIAL ENTITY: 1. THIS OPERATING LICENSE IS SUBJECT TO ALL PROVISIONS OF THE NATIONALLAND TRANSPORT ACT 05 OF 2009, THE NATIONAL LAND TRANSPORT REGULATIONS OF2009 , THE REGULATIONS OF GAUTENG PUBLIC TRANSPORT REGULATORY ENTITY OF 2011, NATIONAL ROAD TRAFFIC ACT 93 OF 1996 , REGULATIONS IN TERMS OF THE NATIONAL ROAD TRAFFIC ACT, 1996 AND ALL THE BY -LAWS RELEVANT TO THE LOCAL AUTHORITIES WHERE THE OPERATOR OPERATES. 2. A VALID CERTIFICATE OF FITNESS (COF) MUST BE SUBMITTED TO THE GAUTENG PROVINCIAL REGULATORY ENTITY, ON AN ANNUAL BASIS THAT IS, ONE YEAR FROM DATE OF ISSUE. ENTITY. PROVINCIAL REGULATORY ENTITY, ON AN ANNUAL BASIS THAT IS, ONE YEAR FROM DATE OF ISSUE. 3. THE DISTINGUISHING MARK ISSUED WITH THE OPERATING LICENCE MUST BE DISPLAYED ON THE VEHICLE AT ALL TIMES IN THE MANNER PRESCRIBED 4.6. THE OPERATOR ALLOWED TO OPERATE A PUBLIC TRANSPORT SERVICE BY MEANS OF MOTOR VEHICLE IS DESIGNED, OR LAWFULLY ADAPTED, IN COMPLIANCE WITH THE NATIONAL ROAD TRAFFIC ACT, (ACT93 OF 1996), TO CARRY FEWER THAN (05) SEATED PERSONS, INCLUDING THE DRIVER, WHERE THAT VEHICLE: (A) IS AVAILABLE FOR HIRE BY HAILING, BY TELEPHONE OR OTHERWISE; (B) MAY STAND FOR HIRE AT A RANK AS DEFINED ABOVE; AND (C) IS EQUIPPED WITH A SEALED METER CALIBRATED TO THE SPECIFIC VEHICLE IN USE, IN GOOD WORKING ORDER, FOR THE PURPOSE OF DETERMINING THE FARE PAYABLE 7. METERED TAXIS MAY LEAVE THEIR DEFINED AREAS OF OPERATING IF: > THEY CARRY THE SAME PASSENGERS TO AND FROM THEIR DESTINATIONS OF OR IF > THE TAXI RETURNS EMPTY.

8. THE VEHICLE MUST BE MARKED IN THE PRESCRIBED MANNER.
9. THE VEHICLE THAT WAS APPROVED FOR THE OPERATIONS SHALL NOT BE ALTERED WITHOUT THE GAUTENG PROVINCIAL REGULATORY ENTITYS APPROVAL.
10.A METERET TAXI MAY BE OPERATED AT A FARE NOT DETERMINED BY THE METER IF THE FARE FOR THE PARTICULAR JOURNEY IS AGREED BEFORE THE JOURNEY BEGINS .
9. THE AUTHORITY AND CONDITIONS CONTAINED HEREIN MY BE REVEIWED AT ANY TIME NOTE: THESE CONDITIONS MUST BE DISPLAYED WITHIN THE VEHICLE AT ALL TIMES
9. THE VEHICLE THAT WAS APPROVED FOR THE OPERATIONS MAY NOT BE ALTERED WITHOUT BOARD'S APPROVAL.
10. A METERED TAXI MAY BE OPERATED AT A FARE DETEREMINED BY THE METER IF THE FARE FOR THE PARTICULAR JOURNEY IS AGREED BEFORE THE JOURNEY BEGINS.
11. THE AUTHORITIES AND CONDITIONS CONTAINED HEREIN MAY BE REVIEWED AT ANY TIME. TIME. NOTE: THESE CONDITIONS MUST BE DISPLAYED WITHIN THE VEHICLE OP.8402069. (2) MSHUBI FE ID NO 6606295607087. (3) DISTRICT: JOHANNESBURG. POSTAL ADDRESS: 249 MAKHURA DR, DIEPKLOOF ZONE 4 EXT 10, SOWETO, 1862. (4) NEW APPLICATION. (5) 1 X 8 PASSENGERS. (6) THE CONVEYANCE OF TAXI PASSENGERS. (7) AUTHORITY: THE CONVEYANCE OF A METERED TAXI SERVICE: NATIONAL ROUTE CODE: BOARD ROUTE CODE: 8965121 BOARD ROUTE CODE: 8965121 DESTINATION: TO ANY WHERE DESTINATION: TO ANY WHERE IN THE REPUBLIC OF SOUTH AFRICA. (THIS MUST BE IN ACCORDANCE WITH APPLICATION MADE BEFORE THE GAUTENG PROVINCIAL REGULATORY ENTITY. ORIGIN: THE OPERATOR ISALLOWED TO PICK UP FROM ANYWHERE IN JHB USE CORNER RISSIK STREET AND COMMISSIONRT IN GAUTENG PROVINCE DESCRIPTION: MY STAND FOR HIRE AT A RANK AS DEFINED ABOVE AND IS AVAILABLE TIME TABLE :NOT APPLICABLE SERVICE CONDITIONS IMPOSED BY THE GAUTENG PROVINCIAL ENTITY: 1. THIS OPERATING LICENSE IS SUBJECT TO ALL PROVISIONS OF THE NATIONALLAND TRANSPORT ACT 05 OF 2009, THE NATIONAL LAND TRANSPORT REGULATIONS OF2009 , THE REGULATIONS OF GAUTENG PUBLIC TRANSPORT REGULATORY ENTITY OF 2011, NATIONAL ROAD TRAFFIC ACT 93 OF 1996 , REGULATIONS IN TERMS OF THE NATIONAL ROAD TRAFFIC ACT, 1996 AND ALL THE BY -LAWS RELEVANT TO THE LOCAL AUTHORITIES WHERE THE OPERATOR OPERATES. 2. A VALID CERTIFICATE OF FITNESS (COF) MUST BE SUBMITTED TO THE GAUTENG PROVINCIAL REGULATORY ENTITY, ON AN ANNUAL BASIS THAT IS, ONE YEAR FROM DATE OF ISSUE. ENTITY OF ISSUE. OF ISSUE. 3. THE DISTINGUISHING MARK ISSUED WITH THE OPERATING LICENCE MUST BE DISPLAYED ON THE VEHICLE AT ALL TIMES IN THE MANNER PRESCRIBED 4.6. THE OPERATOR ALLOWED TO OPERATE A PUBLIC TRANSPORT SERVICE BY MEANS OF MOTOR VEHICLE IS DESIGNED, OR LAWFULLY ADAPTED, IN COMPLIANCE WITH THE NATIONAL ROAD TRAFFIC ACT, (ACT93 OF 1996), TO CARRY FEWER THAN (05) SEATED PERSONS, INCLUDING THE DRIVER, WHERE THAT VEHICLE: (A) IS AVAILABLE FOR HIRE BY HAILING, BY TELEPHONE OR OTHERWISE; (B) MAY STAND FOR HIRE AT A RANK AS DEFINED ABOVE; AND (C) IS EQUIPPED WITH A SEALED METER CALIBRATED TO THE SPECIFIC VEHICLE IN USE, IN GOOD WORKING ORDER, FOR THE PURPOSE OF DETERMINING THE FARE PAYABLE 7. METERED TAXIS MAY LEAVE THEIR DEFINED AREAS OF OPERATING IF: > THEY CARRY THE SAME PASSENGERS TO AND FROM THEIR DESTINATIONS OF OR IF > THE TAXI RETURNS EMPTY. > THEY CARRY THE SAME PASSENGERS TO AND FROM THEIR DESTINATIONS OF OR IF
> THE TAXI RETURNS EMPTY.
8. THE VEHICLE MUST BE MARKED IN THE PRESCRIBED MANNER.
9. THE VEHICLE THAT WAS APPROVED FOR THE OPERATIONS SHALL NOT BE ALTERED WITHOUT THE GAUTENG PROVINCIAL REGULATORY ENTITYS APPROVAL.
10. A METERET TAXI MAY BE OPERATED AT A FARE NOT DETERMINED BY THE METER IF THE FARE FOR THE PARTICULAR JOURNEY IS AGREED BEFORE THE JOURNEY BEGINS .
9. THE AUTHORITY AND CONDITIONS CONTAINED HEREIN MY BE REVEIWED AT ANY TIME NOTE: THESE CONDITIONS MUST BE DISPLAYED WITHIN THE VEHICLE AT ALL TIMES
9. THE VEHICLE THAT WAS APPROVED FOR THE OPERATIONS MAY NOT BE ALTERED WITHOUT BOARD'S APPROVAL.
10. A METERED TAXI MAY BE OPERATED AT A FARE DETEREMINED BY THE METER IF THE FARE FOR THE PARTICULAR JOURNEY IS AGREED BEFORE THE JOURNEY BEGINS.
11. THE AUTHORITIES AND CONDITIONS CONTAINED HEREIN MAY BE REVIEWED AT ANY TIME. TIME THESE CONDITIONS MUST BE DISPLAYED WITHIN THE VEHICLE NOTE: OP.8402070. (2) SIMELANE JM ID NO 6601255387085. (3) DISTRICT: JOHANNESBURG. POSTAL ADDRESS: 11044 ORLANDO WEST EXT, P.O. ORLANDO SOWETO, 1804. (4) NEW APPLICATION. (5) 1 X 4 PASSENGERS. (6) THE CONVEYANCE OF TAXI PASSENGERS. (7) AUTHORITY: THE CONVEYANCE OF A METERED TAXI SERVICE: NATIONAL ROUTE CODE: POADD ROUTE CODE: ORLANDO, BOARD ROUTE CODE: 8954788 DESTINATION: TO ANY WHERE IN THE REPUBLIC OF SOUTH AFRICA. (THIS MUST BE IN ACCORDANCE WITH APPLICATION MADE BEFORE THE GAUTENG PROVINCIAL REGULATORY ENTITY ORIGIN: THE OPERATOR ISALLOWED TO PICK UP FROM ANYWHERE IN JHB USE CORNER

HARISON & COMMIISSIONER STREET TAXI RANK IN GAUTENG PROVINCE AT RANKING DESCRIPTION:MY STAND FOR HIRE AT A RANK AS DEFINED ABOVE AND IS AVAILABLE TIME TABLE :NOT APPLICABLE SERVICE CONDITIONS IMPOSED BY THE GAUTENG PROVINCIAL ENTITY: 1. THIS OPERATING LICENSE IS SUBJECT TO ALL PROVISIONS OF THE NATIONALLAND TRANSPORT ACT 05 OF 2009, THE NATIONAL LAND TRANSPORT REGULATIONS OF2009 ,THE REGULATIONS OF GAUTENG PUBLIC TRANSPORT REGULATORY ENTITY OF 2011,NATIONAL ROAD TRAFFIC ACT 93 OF 1996, REGULATIONS IN TERMS OF THE NATIONAL ROAD TRAFFIC ACT, 1996 AND ALL THE BY -LAWS RELEVANT TO THE LOCAL AUTHORITIES WHERE THE OPERATOR OPERATES. 2. A VALID CERTIFICATE OF FITNESS (COF) MUST BE SUBMITTED TO THE GAUTENG PROVINCIAL REGULATORY ENTITY,ON AN ANNUAL BASIS THAT IS,ONE YEAR FROM DATE OF ISSUE.

A VALID CERTIFICATE OF FITNESS (COF) MUST BE SUBMITTED TO THE GAUTENG PROVINCIAL REGULATORY ENTITY, ON AN ANNUAL BASIS THAT IS, ONE YEAR FROM DATE OF ISSUE.
 THE DISTINGUISHING MARK ISSUED WITH THE OPERATING LICENCE MUST BE DISPLAYED ON THE VEHICLE AT ALL TIMES IN THE MANNER PRESCRIBED
 A. THE OPERATOR ALLOWED TO OPERATE A PUBLIC TRANSPORT SERVICE BY MEANS OF MOTOR VEHICLE IS DESIGNED, OR LAWFULLY ADAPTED, IN COMPLIANCE WITH THE NATIONAL ROAD TRAFFIC ACT, (ACT93 OF 1996), TO CARRY FEWER THAN (05) SEATED PERSONS, INCLUDING THE DRIVER, WHERE THAT VEHICLE:
 (A) IS AVAILABLE FOR HIRE BY HAILING, BY TELEPHONE OR OTHERWISE;
 (B) MAY STAND FOR HIRE AT A RANK AS DEFINED ABOVE; AND
 (C) IS EQUIPPED WITH A SEALED METER CALIBRATED TO THE SPECIFIC VEHICLE IN USE, IN GOOD WORKING ORDER, FOR THE PURPOSE OF DETERMINING THE FARE PAYABLE
 THEY CARRY THE SAME PASSENGERS TO AND FROM THEIR DESTINATIONS OF OR IF
 THEY CARRY THE SAME PASSENGERS TO AND FROM THEIR DESTINATIONS OF OR IF
 THE VEHICLE MUST BE MARKED IN THE PRESCRIBED MANNER.
 THE VEHICLE MUST BE MARKED IN THE PRESCRIBED MANNER.
 THE VEHICLE MUST BE OPERATED AT A FARE NOT DETERMINED BY THE METER IF
 THE FARE FOR THE PARTICULAR JOURNEY IS AGREED BEFORE THE JOURNEY BEGINS .
 THE VEHICLE THAT WAS APPROVED FOR THE OPERATIONS SHALL NOT BE ALTERED
 MITHOUT THE GAUTENCY REQUINTIONS MUST BE DISPLAYED WITHIN THE VEHICLE AT ALL TIMES
 THE VEHICLE THAT WAS APPROVED FOR THE OPERATIONS SHALL NOT BE ALTERED
 THE VEHICLE THAT WAS APPROVED FOR THE OPERATIONS SHALL NOT BE ALTERED
 THE VEHICLE THAT WAS APPROVED FOR THE OPERATIONS SHALL NOT BE ALTERED
 THE VEHICLE THAT WAS APPROVED FOR THE OPERATIONS SHALL NOT BE ALTERED
 THE VEHICLE THAT WAS APPROVED FOR THE OPERATION BE REVEIWED AT ANY TIME
 NOTE: THESE CONDITIONS MUST BE DISPLAYED WITHIN THE VEHICLE A

TIME.

NOTE: THESE CONDITIONS MUST BE DISPLAYED WITHIN THE VEHICLE

OP.8402071. (2) SEKALI M ID NO 6707195415082. POSTAL ADDRESS: 116 THEBEYAPELO STREET, TLADI, SOWETO, 0000. (4) TRANSFER OF PERMIT, PERMIT NO. 7077858/0 FROM SEKALI EXPRESS SERVICES (PTY) LTD (22 X PASSENGERS, DISTRICT: JOHANNESBURG). (7) AUTHORITY AS IN LAST MENTIONED PERMIT(S).

OP.8402072. (2) DAVID BUS SERVICES (PTY) LTD ID NO 201206840407. POSTAL ADDRESS: 316 FARM OLIFANTSVLEY, R554 LENASIA RD, ELKENHOF, 1820. (4) TRANSFER OF PERMIT, PERMIT NO. 180024/0 FROM MOOLLAS TRANSPORT CC T/A ELDO COACHES (65 X PASSENGERS, DISTRICT: JOHANNESBURG). (7) AUTHORITY AS IN LAST MENTIONED PERMIT(S).

OP.8402073. (2) DAVID BUS SERVICES (PTY) LTD ID NO 201206840407. POSTAL ADDRESS: 316 FARM OLIFANTSVLEY, R554 LENASIA RD, ELKENHOF, 1820. (4) TRANSFER OF PERMIT, PERMIT NO. 175059/0 FROM MOOLLAS TRANSPORT CC T/A ELDO COACHES (65 X PASSENGERS, DISTRICT: JOHANNESBURG). (7) AUTHORITY AS IN LAST MENTIONED PERMIT(S).

OP.8402074. (2) SITHOLE SI ID NO 7612015414084. (3) DISTRICT: JOHANNESBURG. POSTAL ADDRESS: 390 PLAYFAIR STREET, VANDERBIJLPARK, VANDERBIJLPARK, 1911. (4) NEW APPLICATION. (5) 1 X 4 PASSENGERS. (CONVEYANCE OF TAXI PASSENGERS. (7) AUTHORITY: THE CONVEYANCE OF A METERED TAXI SERVICE: NATIONAL ROUTE CODE: DODD POURE CODE: (6) THE BOARD ROUTE CODE: 8966187 DESTINATION: TO ANY WHERE IN THE REPUBLIC OF SOUTH AFRICA. (THIS MUST BE IN ACCORDANCE WITH APPLICATION MADE BEFORE THE GAUTENG PROVINCIAL REGULATORY ENTITY. ORIGIN: THE OPERATOR ISALLOWED TO PICK UP FROMDF MALAN IN VEREENIGING AT SEDIBENG AT SEDIBENG DESCRIPTION:MY STAND FOR HIRE AT A RANK AS DEFINED ABOVE AND IS AVAILABLE TIME TABLE :NOT APPLICABLE SERVICE CONDITIONS IMPOSED BY THE GAUTENG PROVINCIAL ENTITY: 1. THIS OPERATING LICENSE IS SUBJECT TO ALL PROVISIONS OF THE NATIONALLAND TRANSPORT ACT 05 OF 2009, THE NATIONAL LAND TRANSPORT REGULATIONS OF2009 ,THE REGULATIONS OF GAUTENG PUBLIC TRANSPORT REGULATORY ENTITY OF 2011, NATIONAL ROAD TRAFFIC ACT 93 OF 1996, REGULATIONS IN TERMS OF THE NATIONAL ROAD TRAFFIC ACT, 1996 AND ALL THE BY -LAWS RELEVANT TO THE LOCAL

AUTHORITIES WHERE THE OPERATOR OPERATES. 2. A VALID CERTIFICATE OF FITNESS (COF) MUST BE SUBMITTED TO THE GAUTENG PROVINCIAL REGULATORY ENTITY, ON AN ANNUAL BASIS THAT IS, ONE YEAR FROM DATE PROVINCIAL REGULATORY ENTITY, ON AN ANNUAL BASIS THAT IS, ONE YEAR FROM DATE OF ISSUE. 3. THE DISTINGUISHING MARK ISSUED WITH THE OPERATING LICENCE MUST BE DISPLAYED ON THE VEHICLE AT ALL TIMES IN THE MANNER PRESCRIBED 4.6. THE OPERATOR ALLOWED TO OPERATE A PUBLIC TRANSPORT SERVICE BY MEANS OF MOTOR VEHICLE IS DESIGNED, OR LAWFULLY ADAPTED, IN COMPLIANCE WITH THE NATIONAL ROAD TRAFFIC ACT, (ACT93 OF 1996), TO CARRY FEWER THAN (05) SEATED PERSONS, INCLUDING THE DRIVER, WHERE THAT VEHICLE: (A) IS AVAILABLE FOR HIRE BY HAILING, BY TELEPHONE OR OTHERWISE; (B) MAY STAND FOR HIRE AT A RANK AS DEFINED ABOVE; AND (C) IS EQUIPPED WITH A SEALED METER CALIBRATED TO THE SPECIFIC VEHICLE IN USE, IN GOOD WORKING ORDER, FOR THE PURPOSE OF DETERMINING THE FARE PAYABLE 7. METERED TAXIS MAY LEAVE THEIR DEFINED AREAS OF OPERATING IF: > THEY CARRY THE SAME PASSENGERS TO AND FROM THEIR DESTINATIONS OF OR IF > THE TAXI RETURNS EMPTY. 8. THE VEHICLE HUST BE MARKED IN THE PRESCRIBED MANNER. 9. THE VEHICLE THAT WAS APPROVED FOR THE OPERATIONS SHALL NOT BE ALTERED WITHOUT THE GAUTENG PROVINCIAL REGULATORY ENTITYS APPROVAL. 10.A METERET TAXI MAY BE OPERATED AT A FARE NOT DETERMINED BY THE METER IF THE FARE FOR THE PARTICULAR JOURNEY IS AGREED BEFORE THE JOURNEY BEGINS. 9. THE AUTHORITY AND CONDITIONS CONTAINED HEREIN MY BE REVEIWED AT ANY TIME NOTE: THESE CONDITIONS MUST BE DISPLAYED WITHIN THE VEHICLE AT ALL TIMES 9. THE VEHICLE THAT WAS APPROVED FOR THE OPERATIONS MAY NOT BE ALTERED WITHOUT BOARD'S APPROVAL. 10. A METERED TAXI MAY BE OPERATED AT A FARE DEFORE THE JOURNEY BEGINS. 9. THE VEHICLE THAT WAS APPROVED FOR THE OPERATIONS MAY NOT BE ALTERED WITHOUT BOARD'S APPROVAL. 10. A METERED TAXI MAY BE OPERATED AT A FARE DEFEREMINED BY THE METER IF THE FARE FOR THE PARTICULAR JOURNEY IS AGREED BEFORE THE JOURNEY BEGINS. 11. THE AUTHORITIES AND CONDITIONS CONTAINED HEREIN MAY BE REVIEWED AT ANY TIME NOTE: THESE CONDITIONS MUST BE DISPLAYED WITHIN THE VEHICLE AT ALL TIMES 11. THE AUTHORITIES AND CONDITIONS CONT OF ISSUE TIME. THESE CONDITIONS MUST BE DISPLAYED WITHIN THE VEHICLE NOTE: OP.8402077. (2) MAKAMU MM ID NO 6507060661087. (3) DISTRICT: JOHANNESBURG. POSTAL ADDRESS: 3889 BOTSWANA ROAD, TSWELOPELE SECTION, TEMBISA, 1632. (4) NEW APPLICATION. (5) 1 X 7 PASSENGERS. (6) THE CONVEYANCE OF TAXI PASSENGERS. (7) AUTHORITY: THE CONVEYANCE OF A METERED TAXI SERVICE: NATIONAL ROUTE CODE: BOARD ROUTE CODE: 8955053 DESTINATION: TO ANY WHERE IN THE REPUBLIC OF SOUTH AFRICA. (THIS MUST BE IN ACCORDANCE WITH APPLICATION MADE BEFORE THE GAUTENG PROVINCIAL REGULATORY ENTITY. ORIGIN: THE OPERATOR ISALLOWED TO PICK UP SHALL USE O.RTAMBO INTERNATIONAL AIRPORT IN THE GAUTENG PROVINCE AS THE RANKING/PARKING/HOLDING FACILITY DESCRIPTION: MY STAND FOR HIRE AT A RANK AS DEFINED ABOVE AND IS AVAILABLE TIME TABLE : NOT APPLICABLE TIME TABLE :NOT APPLICABLE SERVICE CONDITIONS IMPOSED BY THE GAUTENG PROVINCIAL ENTITY: 1. THIS OPERATING LICENSE IS SUBJECT TO ALL PROVISIONS OF THE NATIONALLAND TRANSPORT ACT 05 OF 2009, THE NATIONAL LAND TRANSPORT REGULATIONS OF2009, THE REGULATIONS OF GAUTENG PUBLIC TRANSPORT REGULATORY ENTITY OF 2011, NATIONAL ROAD TRAFFIC ACT 93 OF 1996, REGULATIONS IN TERMS OF THE NATIONAL ROAD TRAFFIC ACT, 1996 AND ALL THE BY -LAWS RELEVANT TO THE LOCAL AUTHORITIES WHERE THE OPERATOR OPERATES. 2. A VALID CERTIFICATE OF FITNESS (COF) MUST BE SUBMITTED TO THE GAUTENG PROVINCIAL REGULATORY ENTITY, ON AN ANNUAL BASIS THAT IS, ONE YEAR FROM DATE OF TSSUE. OF ISSUE. OF ISSUE. 3. THE DISTINGUISHING MARK ISSUED WITH THE OPERATING LICENCE MUST BE DISPLAYED ON THE VEHICLE AT ALL TIMES IN THE MANNER PRESCRIBED 4.6. THE OPERATOR ALLOWED TO OPERATE A PUBLIC TRANSPORT SERVICE BY MEANS OF MOTOR VEHICLE IS DESIGNED, OR LAWFULLY ADAPTED, IN COMPLIANCE WITH THE NATIONAL ROAD TRAFFIC ACT, (ACT93 OF 1996), TO CARRY FEWER THAN (05) SEATED PERSONS, INCLUDING THE DRIVER, WHERE THAT VEHICLE: (A) IS AVAILABLE FOR HIRE BY HAILING, BY TELEPHONE OR OTHERWISE; (B) MAY STAND FOR HIRE AT A RANK AS DEFINED ABOVE; AND (C) IS EQUIPPED WITH A SEALED METER CALIBRATED TO THE SPECIFIC VEHICLE IN USE, IN GOOD WORKING ORDER, FOR THE PURPOSE OF DETERMINING THE FARE PAYABLE 7. METERED TAXIS MAY LEAVE THEIR DEFINED AREAS OF OPERATING IF: > THEY CARRY THE SAME PASSENGERS TO AND FROM THEIR DESTINATIONS OF OR IF > THE TAXI RETURNS EMPTY. > THEY CARRY THE SAME PASSENGERS TO AND FROM THEIR DESTINATIONS OF OR IF
 > THE TAXI RETURNS EMPTY.
 8. THE VEHICLE MUST BE MARKED IN THE PRESCRIBED MANNER.
 9.THE VEHICLE THAT WAS APPROVED FOR THE OPERATIONS SHALL NOT BE ALTERED
 WITHOUT THE GAUTENG PROVINCIAL REGULATORY ENTITYS APPROVAL.
 10.A METERET TAXI MAY BE OPERATED AT A FARE NOT DETERMINED BY THE METER IF
 THE FARE FOR THE PARTICULAR JOURNEY IS AGREED BEFORE THE JOURNEY BEGINS .
 9.THE AUTHORITY AND CONDITIONS CONTAINED HEREIN MY BE REVEIWED AT ANY TIME
 NOTE: THESE CONDITIONS MUST BE DISPLAYED WITHIN THE VEHICLE AT ALL TIMES
 9. THE VEHICLE THAT WAS APPROVED FOR THE OPERATIONS MAY NOT BE ALTERED

10. A METERED TAXI MAY BE OPERATED AT A FARE DETEREMINED BY THE METER IF THE FARE FOR THE PARTICULAR JOURNEY IS AGREED BEFORE THE JOURNEY BEGINS. 11. THE AUTHORITIES AND CONDITIONS CONTAINED HEREIN MAY BE REVIEWED AT ANY TIME. THESE CONDITIONS MUST BE DISPLAYED WITHIN THE VEHICLE NOTE: OP.8402078. (2) MATSEBATLELA NP ID NO 8110295429087. (3) DISTRICT: JOHANNESBURG. POSTAL ADDRESS: 484 LEYOS STREET, 401 AVRIL, SUNNYSIDE, 0002. (4) NEW APPLICATION. (5) 1 X 4 PASSENGERS. (6) THE CONVEYANCE OF TAXI PASSENGERS. (7) AUTHORITY: THE CONVEYANCE OF A METERED TAXI SERVICE: NATIONAL ROUTE CODE: BOARD ROUTE CODE: 8965207 DESTINATION: TO ANY WHERE IN THE REPUBLIC OF SOUTH AFRICA. (THIS MUST BE IN ACCORDANCE WITH APPLICATION MADE BEFORE THE GAUTENG PROVINCIAL REGULATORY ENTITY ENTITY. ORIGIN: THE OPERATOR ISALLOWED TO PICK UP FROM ANYWHERE IN BRAAMFONTEIN CNR JORISSON AND STATION STREET TAXI RANK IN GAUTENG PROVINCE AT RANKING DESCRIPTION: MY STAND FOR HIRE AT A RANK AS DEFINED ABOVE AND IS AVAILABLE TIME TABLE :NOT APPLICABLE TIME TABLE :NOT APPLICABLE SERVICE CONDITIONS IMPOSED BY THE GAUTENG PROVINCIAL ENTITY: 1. THIS OPERATING LICENSE IS SUBJECT TO ALL PROVISIONS OF THE NATIONALLAND TRANSPORT ACT 05 OF 2009, THE NATIONAL LAND TRANSPORT REGULATIONS OF2009 ,THE REGULATIONS OF GAUTENG PUBLIC TRANSPORT REGULATORY ENTITY OF 2011,NATIONAL ROAD TRAFFIC ACT 93 OF 1996, REGULATIONS IN TERMS OF THE NATIONAL ROAD TRAFFIC ACT, 1996 AND ALL THE BY -LAWS RELEVANT TO THE LOCAL AUTHORITIES WHERE THE OPERATOR OPERATES. 2. A VALID CERTIFICATE OF FITNESS (COF) MUST BE SUBMITTED TO THE GAUTENG PROVINCIAL REGULATORY ENTITY,ON AN ANNUAL BASIS THAT IS,ONE YEAR FROM DATE OF ISSUE. PROVINCIAL REGULATORY ENTITY, ON AN ANNUAL DADID THAT 10,000 OF ISSUE. 3. THE DISTINGUISHING MARK ISSUED WITH THE OPERATING LICENCE MUST BE DISPLAYED ON THE VEHICLE AT ALL TIMES IN THE MANNER PRESCRIBED 4.6. THE OPERATOR ALLOWED TO OPERATE A PUBLIC TRANSPORT SERVICE BY MEANS OF MOTOR VEHICLE IS DESIGNED, OR LAWFULLY ADAPTED, IN COMPLIANCE WITH THE NATIONAL ROAD TRAFFIC ACT, (ACT93 OF 1996), TO CARRY FEWER THAN (05) SEATED PERSONS, INCLUDING THE DRIVER, WHERE THAT VEHICLE: (A) IS AVAILABLE FOR HIRE BY HAILING, BY TELEPHONE OR OTHERWISE; (B) MAY STAND FOR HIRE AT A RANK AS DEFINED ABOVE; AND (C) IS EQUIPPED WITH A SEALED METER CALIBRATED TO THE SPECIFIC VEHICLE IN USE, IN GOOD WORKING ORDER, FOR THE PURPOSE OF DETERMINING THE FARE PAYABLE 7. METERED TAXIS MAY LEAVE THEIR DEFINED AREAS OF OPERATING IF: > THEY CARRY THE SAME PASSENGERS TO AND FROM THEIR DESTINATIONS OF OR IF > THE TAXI RETURNS EMPTY. THE VEHICLE MUST BE MARKED IN THE PRESCRIBED MANNER. 8. 8. THE VEHICLE MUST BE MARKED IN THE PRESCRIBED MANNER. 9.THE VEHICLE THAT WAS APPROVED FOR THE OPERATIONS SHALL NOT BE ALTERED WITHOUT THE GAUTENG PROVINCIAL REGULATORY ENTITYS APPROVAL. 10.A METERET TAXI MAY BE OPERATED AT A FARE NOT DETERMINED BY THE METER IF THE FARE FOR THE PARTICULAR JOURNEY IS AGREED BEFORE THE JOURNEY BEGINS. 9.THE AUTHORITY AND CONDITIONS CONTAINED HEREIN MY BE REVEIWED AT ANY TIME NOTE: THESE CONDITIONS MUST BE DISPLAYED WITHIN THE VEHICLE AT ALL TIMES 9. THE VEHICLE THAT WAS APPROVED FOR THE OPERATIONS MAY NOT BE ALTERED WITHOUT BOARD'S APPROVAL. 10. A METERED TAXI MAY BE OPERATED AT A FARE DETEREMINED BY THE METER IF THE FARE FOR THE PARTICULAR JOURNEY IS AGREED BEFORE THE JOURNEY BEGINS. 11. THE AUTHORITIES AND CONDITIONS CONTAINED HEREIN MAY BE REVIEWED AT ANY TIME. TIME. THESE CONDITIONS MUST BE DISPLAYED WITHIN THE VEHICLE NOTE: OP.8402079. (2) ZENANI Z ID NO 8312256323081. (3) DISTRICT: JOHANNESBURG. POSTAL ADDRESS: 199 JEPPE STREET, 62 MORAY HOUSE, JOHANNESBURG, 2001. (4) NEW APPLICATION. (5) 1 X 4 PASSENGERS. (6) THE CONVEYANCE OF TAXI PASSENGERS. (7) AUTHORITY: THE CONVEYANCE OF A METERED TAXI SERVICE: NATIONAL ROUTE CODE: POARD POUTE CODE: BOARD ROUTE CODE: 8965121 DESTINATION: TO ANY WHERE IN THE REPUBLIC OF SOUTH AFRICA. (THIS MUST BE IN ACCORDANCE WITH APPLICATION MADE BEFORE THE GAUTENG PROVINCIAL REGULATORY ENTITY. ENTITY. ORIGIN: THE OPERATOR ISALLOWED TO PICK UP FROM ANYWHERE IN JHB USE CORNER RISSIK STREET AND COMMISSIONRT IN GAUTENG PROVINCE DESCRIPTION: MY STAND FOR HIRE AT A RANK AS DEFINED ABOVE AND IS AVAILABLE TIME TABLE :NOT APPLICABLE SERVICE CONDITIONS IMPOSED BY THE GAUTENG PROVINCIAL ENTITY: 1. THIS OPERATING LICENSE IS SUBJECT TO ALL PROVISIONS OF THE NATIONALLAND TRANSPORT ACT 05 OF 2009, THE NATIONAL LAND TRANSPORT REGULATIONS OF2009 ,THE REGULATIONS OF GAUTENG PUBLIC TRANSPORT REGULATORY ENTITY OF 2011, NATIONAL ROAD TRAFFIC ACT 93 OF 1996, REGULATIONS IN TERMS OF THE NATIONAL ROAD TRAFFIC ACT, 1996 AND ALL THE BY -LAWS RELEVANT TO THE LOCAL

AUTHORITIES WHERE THE OPERATOR OPERATES. 2. A VALID CERTIFICATE OF FITNESS (COF) MUST BE SUBMITTED TO THE GAUTENG PROVINCIAL REGULATORY ENTITY, ON AN ANNUAL BASIS THAT IS, ONE YEAR FROM DATE OF ISSUE. 3. THE DISTINGUISHING MARK ISSUED WITH THE OPERATING LICENCE MUST BE DISPLAYED ON THE VEHICLE AT ALL TIMES IN THE MANNER PRESCRIBED 4.6. THE OPERATOR ALLOWED TO OPERATE A PUBLIC TRANSPORT SERVICE BY MEANS OF MOTOR VEHICLE IS DESIGNED, OR LAWFULLY ADAPTED, IN COMPLIANCE WITH THE NATIONAL ROAD TRAFFIC ACT, (ACT93 OF 1996), TO CARRY FEWER THAN (05) SEATED PERSONS, INCLUDING THE DRIVER, WHERE THAT VEHICLE: (A) IS AVAILABLE FOR HIRE BY HAILING, BY TELEPHONE OR OTHERWISE; (B) MAY STAND FOR HIRE AT A RANK AS DEFINED ABOVE; AND (C) IS EQUIPPED WITH A SEALED METER CALIBRATED TO THE SPECIFIC VEHICLE IN USE, IN GOOD WORKING ORDER, FOR THE PURPOSE OF DETERMINING THE FARE PAYABLE 7. METERED TAXIS MAY LEAVE THEIR DEFINED AREAS OF OPERATING IF: > THEY CARRY THE SAME PASSENGERS TO AND FROM THEIR DESTINATIONS OF OR IF > THE VEHICLE MUST BE MARKED IN THE PRESCRIBED MANNER. 9. THE VEHICLE THAT WAS APPROVED FOR THE OPERATIONS SHALL NOT BE ALTERED WITHOUT THE GAUTENG PROVINCIAL REGULATORY ENTITYS APPROVAL. 10.A METERET TAXI MAY BE OPERATED AT A FARE NOT DETERMINED BY THE METER IF OF ISSUE. WITHOUT THE GAUTENG PROVINCIAL REGULATORY ENTITYS APPROVAL. 10.A METERET TAXI MAY BE OPERATED AT A FARE NOT DETERMINED BY THE METER IF THE FARE FOR THE PARTICULAR JOURNEY IS AGREED BEFORE THE JOURNEY BEGINS . 9.THE AUTHORITY AND CONDITIONS CONTAINED HEREIN MY BE REVEIWED AT ANY TIME NOTE: THESE CONDITIONS MUST BE DISPLAYED WITHIN THE VEHICLE AT ALL TIMES 9. THE VEHICLE THAT WAS APPROVED FOR THE OPERATIONS MAY NOT BE ALTERED WITHOUT BOARD'S APPROVAL. 10. A METERED TAXI MAY BE OPERATED AT A FARE DETEREMINED BY THE METER IF THE FARE FOR THE PARTICULAR JOURNEY IS AGREED BEFORE THE JOURNEY BEGINS. 11. THE AUTHORITIES AND CONDITIONS CONTAINED HEREIN MAY BE REVIEWED AT ANY TIME. TIME. THESE CONDITIONS MUST BE DISPLAYED WITHIN THE VEHICLE NOTE: OP.8402080. (2) MPHUTHI J ID NO 6407165542086. (3) DISTRICT: JOHANNESBURG. POSTAL ADDRESS: 4039 GRACELAND, EVATON WEST, EVATON WEST, 1984. (4) NEW APPLICATION. (5) 1 X 4 PASSENGERS. (6) THE CONVEYANCE OF TAXI PASSENGERS. (7) AUTHORITY: THE CONVEYANCE OF A METERED TAXI SERVICE: NATIONAL ROUTE CODE: BOARD POUTE CODE: 8054720 BOARD ROUTE CODE: 8954788 DESTINATION: TO ANY WHERE IN THE REPUBLIC OF SOUTH AFRICA. (THIS MUST BE IN ACCORDANCE WITH APPLICATION MADE BEFORE THE GAUTENG PROVINCIAL REGULATORY ENTITY ORIGIN: THE OPERATOR ISALLOWED TO PICK UP FRO D.F MALAN STREET IN VANDERBIJLPARK SEDIBENG METRO. DESCRIPTION:MY STAND FOR HIRE AT A RANK AS DEFINED ABOVE AND IS AVAILABLE TIME TABLE :NOT APPLICABLE SERVICE CONDITIONS IMPOSED BY THE GAUTENG PROVINCIAL ENTITY: 1. THIS OPERATING LICENSE IS SUBJECT TO ALL PROVISIONS OF THE NATIONALLAND TRANSPORT ACT 05 OF 2009, THE NATIONAL LAND TRANSPORT REGULATIONS OF2009, THE REGULATIONS OF GAUTENG PUBLIC TRANSPORT REGULATORY ENTITY OF 2011, NATIONAL ROAD TRAFFIC ACT 93 OF 1996, REGULATIONS IN TERMS OF THE NATIONAL ROAD TRAFFIC ACT, 1996 AND ALL THE BY -LAWS RELEVANT TO THE LOCAL AUTHORITIES WHERE THE OPERATOR OPERATES. 2. A VALID CERTIFICATE OF FITNESS (COF) MUST BE SUBMITTED TO THE GAUTENG PROVINCIAL REGULATORY ENTITY, ON AN ANNUAL BASIS THAT IS, ONE YEAR FROM DATE OF ISSUE. TIME TABLE :NOT APPLICABLE OF ISSUE OF ISSUE.
3. THE DISTINGUISHING MARK ISSUED WITH THE OPERATING LICENCE MUST BE DISPLAYED ON THE VEHICLE AT ALL TIMES IN THE MANNER PRESCRIBED
4.6. THE OPERATOR ALLOWED TO OPERATE A PUBLIC TRANSPORT SERVICE BY MEANS OF MOTOR VEHICLE IS DESIGNED, OR LAWFULLY ADAPTED, IN COMPLIANCE WITH THE NATIONAL ROAD TRAFFIC ACT, (ACT93 OF 1996), TO CARRY FEWER THAN (05) SEATED PERSONS, INCLUDING THE DRIVER, WHERE THAT VEHICLE:
(A) IS AVAILABLE FOR HIRE BY HAILING, BY TELEPHONE OR OTHERWISE;
(B) MAY STAND FOR HIRE AT A RANK AS DEFINED ABOVE; AND
(C) IS EQUIPPED WITH A SEALED METER CALIBRATED TO THE SPECIFIC VEHICLE IN USE, IN GOOD WORKING ORDER, FOR THE PURPOSE OF DETERMINING THE FARE PAYABLE
7. METERED TAXIS MAY LEAVE THEIR DEFINED AREAS OF OPERATING IF: > THEY CARRY THE SAME PASSENGERS TO AND FROM THEIR DESTINATIONS OF OR IF > THE TAXI RETURNS EMPTY. > THE TAAL REFORMS LEFT.
 8. THE VEHICLE MUST BE MARKED IN THE PRESCRIBED MANNER.
 9.THE VEHICLE THAT WAS APPROVED FOR THE OPERATIONS SHALL NOT BE ALTERED WITHOUT THE GAUTENG PROVINCIAL REGULATORY ENTITYS APPROVAL.
 10.A METERET TAXI MAY BE OPERATED AT A FARE NOT DETERMINED BY THE METER IF THE FARE FOR THE PARTICULAR JOURNEY IS AGREED BEFORE THE JOURNEY BEGINS .
 9.THE AUTHORITY AND CONDITIONS CONTAINED HEREIN MY BE REVEIWED AT ANY TIME NOTE: THESE CONDITIONS MUST BE DISPLAYED WITHIN THE VEHICLE AT ALL TIMES

OP.8402086. (2) ZULU TW ID NO 5102245399083. (3) DISTRICT:

JOHANNESBURG. POSTAL ADDRESS: 2413 PORTER STREET, EXT 19, NATURENA, 2095. (4) NEW APPLICATION. (5) 1 X 4 PASSENGERS. (6) THE CONVEYANCE OF TAXI PASSENGERS. (7) AUTHORITY: THE CONVEYANCE OF A METERED TAXI SERVICE: NATIONAL ROUTE CODE: BOARD ROUTE CODE: 8954788 DESTINATION: TO ANY WHERE IN THE REPUBLIC OF SOUTH AFRICA. (THIS MUST BE IN ACCORDANCE WITH APPLICATION MADE BEFORE THE GAUTENG PROVINCIAL REGULATORY ENTITY ENTITY. ORIGIN: THE OPERATOR ISALLOWED TO PICK UP FROM ANYWHERE IN JHB USE CORNER HARISON & COMMIISSIONER STREET TAXI RANK IN GAUTENG PROVINCE AT RANKING DESCRIPTION: MY STAND FOR HIRE AT A RANK AS DEFINED ABOVE AND IS AVAILABLE TIME TABLE :NOT APPLICABLE SERVICE CONDITIONS IMPOSED BY THE GAUTENG PROVINCIAL ENTITY: 1. THIS OPERATING LICENSE IS SUBJECT TO ALL PROVISIONS OF THE NATIONALLAND TRANSPORT ACT 05 OF 2009, THE NATIONAL LAND TRANSPORT REGULATIONS OF2009 , THE REGULATIONS OF GAUTENG PUBLIC TRANSPORT REGULATORY ENTITY OF 2011, NATIONAL ROAD TRAFFIC ACT 93 OF 1996 , REGULATIONS IN TERMS OF THE NATIONAL ROAD TRAFFIC ACT, 1996 AND ALL THE BY -LAWS RELEVANT TO THE LOCAL AUTHORITIES WHERE THE OPERATOR OPERATES. 2. A VALID CERTIFICATE OF FITNESS (COF) MUST BE SUBMITTED TO THE GAUTENG PROVINCIAL REGULATORY ENTITY, ON AN ANNUAL BASIS THAT IS, ONE YEAR FROM DATE OF ISSUE. ENTITY PROVINCIAL REGULATORY ENTITY, ON AN ANNUAL BASIS THAT IS, ONE YEAR FROM DATE OF ISSUE. 3. THE DISTINGUISHING MARK ISSUED WITH THE OPERATING LICENCE MUST BE DISPLAYED ON THE VEHICLE AT ALL TIMES IN THE MANNER PRESCRIBED 4.6. THE OPERATOR ALLOWED TO OPERATE A PUBLIC TRANSPORT SERVICE BY MEANS OF MOTOR VEHICLE IS DESIGNED, OR LAWFULLY ADAPTED, IN COMPLIANCE WITH THE NATIONAL ROAD TRAFFIC ACT, (ACT93 OF 1996), TO CARRY FEWER THAN (05) SEATED PERSONS, INCLUDING THE DRIVER, WHERE THAT VEHICLE: (A) IS AVAILABLE FOR HIRE BY HAILING, BY TELEPHONE OR OTHERWISE; (B) MAY STAND FOR HIRE AT A RANK AS DEFINED ABOVE; AND (C) IS EQUIPPED WITH A SEALED METER CALIBRATED TO THE SPECIFIC VEHICLE IN USE, IN GOOD WORKING ORDER, FOR THE PURPOSE OF DETERMINING THE FARE PAYABLE 7. METERED TAXIS MAY LEAVE THEIR DEFINED AREAS OF OPERATING IF: > THEY CARRY THE SAME PASSENGERS TO AND FROM THEIR DESTINATIONS OF OR IF > THE TAXI RETURNS EMPTY. > THEY CARRY THE SAME PASSENGERS TO AND FROM THEIR DESTINATIONS OF OR IF
> THE TAXI RETURNS EMPTY.
8. THE VEHICLE MUST BE MARKED IN THE PRESCRIBED MANNER.
9. THE VEHICLE THAT WAS APPROVED FOR THE OPERATIONS SHALL NOT BE ALTERED
WITHOUT THE GAUTENG PROVINCIAL REGULATORY ENTITYS APPROVAL.
10.A METERET TAXI MAY BE OPERATED AT A FARE NOT DETERMINED BY THE METER IF
THE FARE FOR THE PARTICULAR JOURNEY IS AGREED BEFORE THE JOURNEY BEGINS .
9. THE AUTHORITY AND CONDITIONS CONTAINED HEREIN MY BE REVEIWED AT ANY TIME
NOTE: THESE CONDITIONS MUST BE DISPLAYED WITHIN THE VEHICLE AT ALL TIMES
9. THE VEHICLE THAT WAS APPROVED FOR THE OPERATIONS MAY NOT BE ALTERED
WITHOUT BOARD'S APPROVAL.
10 A METERED TAXI MAY BE OPERATED AT A FARE DETEREMINED BY THE METER IF 10. A METERED TAXI MAY BE OPERATED AT A FARE DETEREMINED BY THE METER IF THE FARE FOR THE PARTICULAR JOURNEY IS AGREED BEFORE THE JOURNEY BEGINS. 11. THE AUTHORITIES AND CONDITIONS CONTAINED HEREIN MAY BE REVIEWED AT ANY TIME. NOTE: THESE CONDITIONS MUST BE DISPLAYED WITHIN THE VEHICLE OP.8402087. (2) RIKHOTSO N ID NO 7803065571085. (3) DISTRICT: JOHANNESBURG. POSTAL ADDRESS: 437 ZONE 5, MEADOWLANDS, SOWETO, 1851. (4) NEW APPLICATION. (5) 1 X 4 PASSENGERS. (6) THE CONVEYANCE OF TAXI PASSENGERS. (7) AUTHORITY: THE CONVEYANCE OF A METERED TAXI SERVICE: NATIONAL ROUTE CODE: BOARD ROUTE CODE: 8965207 DESTINATION: TO ANY WHERE IN THE REPUBLIC OF SOUTH AFRICA. (THIS MUST BE IN ACCORDANCE WITH APPLICATION MADE BEFORE THE GAUTENG PROVINCIAL REGULATORY ENTITY. ENTITY ORIGIN: THE OPERATOR ISALLOWED TO PICK UP FROM ANYWHERE IN BRAAMFONTEIN CNR JORISSON AND STATION STREET TAXI RANK IN GAUTENG PROVINCE AT RANKING DESCRIPTION: MY STAND FOR HIRE AT A RANK AS DEFINED ABOVE AND IS AVAILABLE TIME TABLE : NOT APPLICABLE TIME TABLE :NOT APPLICABLE SERVICE CONDITIONS IMPOSED BY THE GAUTENG PROVINCIAL ENTITY: 1. THIS OPERATING LICENSE IS SUBJECT TO ALL PROVISIONS OF THE NATIONALLAND TRANSPORT ACT 05 OF 2009, THE NATIONAL LAND TRANSPORT REGULATIONS OF2009 , THE REGULATIONS OF GAUTENG PUBLIC TRANSPORT REGULATORY ENTITY OF 2011, NATIONAL ROAD TRAFFIC ACT 93 OF 1996, REGULATIONS IN TERMS OF THE NATIONAL ROAD TRAFFIC ACT, 1996 AND ALL THE BY -LAWS RELEVANT TO THE LOCAL AUTHORITIES WHERE THE OPERATOR OPERATES. 2. A VALID CERTIFICATE OF FITNESS (COF) MUST BE SUBMITTED TO THE GAUTENG PROVINCIAL REGULATORY ENTITY, ON AN ANNUAL BASIS THAT IS, ONE YEAR FROM DATE OF JSUE OF ISSUE. 3. THE DISTINGUISHING MARK ISSUED WITH THE OPERATING LICENCE MUST BE DISPLAYED ON THE VEHICLE AT ALL TIMES IN THE MANNER PRESCRIBED 4.6. THE OPERATOR ALLOWED TO OPERATE A PUBLIC TRANSPORT SERVICE BY MEANS OF

MOTOR VEHICLE IS DESIGNED, OR LAWFULLY ADAPTED, IN COMPLIANCE WITH THE NATIONAL ROAD TRAFFIC ACT, (ACT93 OF 1996), TO CARRY FEWER THAN (05) SEATED PERSONS, INCLUDING THE DRIVER, WHERE THAT VEHICLE: (A) IS AVAILABLE FOR HIRE BY HAILING, BY TELEPHONE OR OTHERWISE; (B) MAY STAND FOR HIRE AT A RANK AS DEFINED ABOVE; AND (C) IS EQUIPPED WITH A SEALED METER CALIBRATED TO THE SPECIFIC VEHICLE IN USE, IN GOOD WORKING ORDER, FOR THE PURPOSE OF DETERMINING THE FARE PAYABLE 7. METERED TAXIS MAY LEAVE THEIR DEFINED AREAS OF OPERATING IF: > THEY CARRY THE SAME PASSENGERS TO AND FROM THEIR DESTINATIONS OF OR IF > THE TAXI RETURNS EMPTY. 8. THE VEHICLE MUST BE MARKED IN THE PRESCRIBED MANNER. 9.THE VEHICLE THAT WAS APPROVED FOR THE OPERATIONS SHALL NOT BE ALTERED WITHOUT THE GAUTENG PROVINCIAL REGULATORY ENTITYS APPROVAL. 9. THE VEHICLE THAT WAS APPROVED FOR THE OPERATIONS SHALL NOT BE ALTERED WITHOUT THE GAUTENG PROVINCIAL REGULATORY ENTITYS APPROVAL. 10.A METERET TAXI MAY BE OPERATED AT A FARE NOT DETERMINED BY THE METER IF THE FARE FOR THE PARTICULAR JOURNEY IS AGREED BEFORE THE JOURNEY BEGINS. 9. THE AUTHORITY AND CONDITIONS CONTAINED HEREIN MY BE REVEIWED AT ANY TIME NOTE: THESE CONDITIONS MUST BE DISPLAYED WITHIN THE VEHICLE AT ALL TIMES 9. THE VEHICLE THAT WAS APPROVED FOR THE OPERATIONS MAY NOT BE ALTERED WITHOUT BOARD'S APPROVAL. 10. A METERED TAXI MAY BE OPERATED AT A FARE DETEREMINED BY THE METER IF THE FARE FOR THE PARTICULAR JOURNEY IS AGREED BEFORE THE JOURNEY BEGINS. 11. THE AUTHORITIES AND CONDITIONS CONTAINED HEREIN MAY BE REVIEWED AT ANY TIME. OP.8402091. (2) MOLOI TM ID NO 6705315360089. (3) DISTRIC JOHANNESBURG. POSTAL ADDRESS: 10 CROWN RD, GERMISTON, 1401. (APPLICATION. (5) 1 X 4 PASSENGERS. (6) THE CONVEYANCE OF TAXI PASSENGERS. (7) AUTHORITY: THE CONVEYANCE OF A METERED TAXI SERVICE: NATIONAL ROUTE CODE: BOARD ROUTE CODE: (3) DISTRICT: (4) NEW BOARD ROUTE CODE: 8966214 DESTINATION: TO ANY WHERE IN THE REPUBLIC OF SOUTH AFRICA. (THIS MUST BE IN ACCORDANCE WITH APPLICATION MADE BEFORE THE GAUTENG PROVINCIAL REGULATORY ENTITY. ORIGIN: THE OPERATOR ISALLOWED TO PICK UP FROM GERMISTON STATION AND KNOX STREET IN GERMISTON IN EKURHULENI DESCRIPTION:MY STAND FOR HIRE AT A RANK AS DEFINED ABOVE AND IS AVAILABLE TIME TABLE :NOT APPLICABLE TIME TABLE :NOT APPLICABLE SERVICE CONDITIONS IMPOSED BY THE GAUTENG PROVINCIAL ENTITY: 1. THIS OPERATING LICENSE IS SUBJECT TO ALL PROVISIONS OF THE NATIONALLAND TRANSPORT ACT 05 OF 2009, THE NATIONAL LAND TRANSPORT REGULATIONS OF2009 ,THE REGULATIONS OF GAUTENG PUBLIC TRANSPORT REGULATORY ENTITY OF 2011,NATIONAL ROAD TRAFFIC ACT 93 OF 1996, REGULATIONS IN TERMS OF THE NATIONAL ROAD TRAFFIC ACT,1996 AND ALL THE BY -LAWS RELEVANT TO THE LOCAL AUTHORITIES WHERE THE OPERATOR OPERATES. 2. A VALID CERTIFICATE OF FITNESS (COF) MUST BE SUBMITTED TO THE GAUTENG PROVINCIAL REGULATORY ENTITY,ON AN ANNUAL BASIS THAT IS,ONE YEAR FROM DATE OF TSUE OF ISSUE OF ISSUE. 3. THE DISTINGUISHING MARK ISSUED WITH THE OPERATING LICENCE MUST BE DISPLAYED ON THE VEHICLE AT ALL TIMES IN THE MANNER PRESCRIBED 4.6. THE OPERATOR ALLOWED TO OPERATE A PUBLIC TRANSPORT SERVICE BY MEANS OF MOTOR VEHICLE IS DESIGNED, OR LAWFULLY ADAPTED, IN COMPLIANCE WITH THE NATIONAL ROAD TRAFFIC ACT, (ACT93 OF 1996), TO CARRY FEWER THAN (05) SEATED PERSONS, INCLUDING THE DRIVER, WHERE THAT VEHICLE: (A) IS AVAILABLE FOR HIRE BY HAILING, BY TELEPHONE OR OTHERWISE; (B) MAY STAND FOR HIRE AT A RANK AS DEFINED ABOVE; AND (C) IS EQUIPPED WITH A SEALED METER CALIBRATED TO THE SPECIFIC VEHICLE IN USE, IN GOOD WORKING ORDER, FOR THE PURPOSE OF DETERMINING THE FARE PAYABLE 7. METERED TAXIS MAY LEAVE THEIR DEFINED AREAS OF OPERATING IF: > THEY CARRY THE SAME PASSENGERS TO AND FROM THEIR DESTINATIONS OF OR IF > THE TAXI RETURNS EMPTY. 8. THE VEHICLE MUST BE MARKED IN THE PRESCRIBED MANNER. 8. THE VEHICLE MUST BE MARKED IN THE PRESCRIBED MANNER. 9. THE VEHICLE THAT WAS APPROVED FOR THE OPERATIONS SHALL NOT BE ALTERED WITHOUT THE GAUTENG PROVINCIAL REGULATORY ENTITYS APPROVAL. WITHOUT THE GAUTENG PROVINCIAL REGULATORY ENTITYS APPROVAL. 10.A METERET TAXI MAY BE OPERATED AT A FARE NOT DETERMINED BY THE METER IF THE FARE FOR THE PARTICULAR JOURNEY IS AGREED BEFORE THE JOURNEY BEGINS. 9.THE AUTHORITY AND CONDITIONS CONTAINED HEREIN MY BE REVEIWED AT ANY TIME NOTE: THESE CONDITIONS MUST BE DISPLAYED WITHIN THE VEHICLE AT ALL TIMES 9. THE VEHICLE THAT WAS APPROVED FOR THE OPERATIONS MAY NOT BE ALTERED WITHOUT BOARD'S APPROVAL. 10. A METERED TAXI MAY BE OPERATED AT A FARE DETEREMINED BY THE METER IF THE FARE FOR THE PARTICULAR JOURNEY IS AGREED BEFORE THE JOURNEY BEGINS. 11. THE AUTHORITIES AND CONDITIONS CONTAINED HEREIN MAY BE PEVEWED AT ANY 11. THE AUTHORITIES AND CONDITIONS CONTAINED HEREIN MAY BE REVIEWED AT ANY

TIME. NOTE: THESE CONDITIONS MUST BE DISPLAYED WITHIN THE VEHICLE

OP.8402092. (2) MOKOENA MA ID NO 6607155346089. (3) DISTRICT:

JOHANNESBURG. POSTAL ADDRESS: SHONALANGA LODGE, 29 PARK RD, GERMISTON, 1401. (4) NEW APPLICATION. (5) 1 X 4 PASSENGERS. (6) THE CONVEYANCE OF TAXI PASSENGERS. (7) AUTHORITY: THE CONVEYANCE OF A METERED TAXI SERVICE: NATIONAL ROUTE CODE: BOARD ROUTE CODE: 8966214 DESTINATION: TO ANY WHERE IN THE REPUBLIC OF SOUTH AFRICA. (THIS MUST BE IN ACCORDANCE WITH APPLICATION MADE BEFORE THE GAUTENG PROVINCIAL REGULATORY ENTITY. ENTITY. ORIGIN: THE OPERATOR ISALLOWED TO PICK UP FROM GERMISTON STATION AND KNOX STREET IN GERMISTON IN EKURHULENI DESCRIPTION: MY STAND FOR HIRE AT A RANK AS DEFINED ABOVE AND IS AVAILABLE TIME TABLE :NOT APPLICABLE SERVICE CONDITIONS IMPOSED BY THE GAUTENG PROVINCIAL ENTITY: 1. THIS OPERATING LICENSE IS SUBJECT TO ALL PROVISIONS OF THE NATIONALLAND TRANSPORT ACT 05 OF 2009, THE NATIONAL LAND TRANSPORT REGULATIONS OF2009 , THE REGULATIONS OF GAUTENG PUBLIC TRANSPORT REGULATORY ENTITY OF 2011, NATIONAL ROAD TRAFFIC ACT 93 OF 1996 , REGULATIONS IN TERMS OF THE NATIONAL ROAD TRAFFIC ACT, 1996 AND ALL THE BY -LAWS RELEVANT TO THE LOCAL AUTHORITIES WHERE THE OPERATOR OPERATES. 2. A VALID CERTIFICATE OF FITNESS (COF) MUST BE SUBMITTED TO THE GAUTENG PROVINCIAL REGULATORY ENTITY, ON AN ANNUAL BASIS THAT IS, ONE YEAR FROM DATE OF ISSUE. ENTITY OF ISSUE. 3. THE DISTINGUISHING MARK ISSUED WITH THE OPERATING LICENCE MUST BE THE DISTINGUISHING MARK ISSUED WITH THE MANNER PRESCRIBED OF ISSUE. 3. THE DISTINGUISHING MARK ISSUED WITH THE OPERATING LICENCE MUST BE DISPLAYED ON THE VEHICLE AT ALL TIMES IN THE MANNER PRESCRIBED 4.6. THE OPERATOR ALLOWED TO OPERATE A PUBLIC TRANSPORT SERVICE BY MEANS OF MOTOR VEHICLE IS DESIGNED, OR LAWFULLY ADAPTED, IN COMPLIANCE WITH THE NATIONAL ROAD TRAFFIC ACT, (ACT93 OF 1996), TO CARRY FEWER THAN (05) SEATED PERSONS, INCLUDING THE DRIVER, WHERE THAT VEHICLE: (A) IS AVAILABLE FOR HIRE BY HAILING, BY TELEPHONE OR OTHERWISE; (B) MAY STAND FOR HIRE AT A RANK AS DEFINED ABOVE; AND (C) IS EQUIPPED WITH A SEALED METER CALIBRATED TO THE SPECIFIC VEHICLE IN USE, IN GOOD WORKING ONER, FOR THE PURPOSE OF DETERMINING THE FARE PAYABLE 7. METERED TAXIS MAY LEAVE THEIR DEFINED AREAS OF OPERATING IF: > THEY CARRY THE SAME PASSENGERS TO AND FROM THEIR DESTINATIONS OF OR IF > THE VEHICLE MUST BE MARKED IN THE PRESCRIBED MANNER. 9. THE VEHICLE MUST BE MARKED IN THE PRESCRIBED MANNER. 9. THE VEHICLE MUST BE MARKED IN THE PRESCRIBED MANNER. 9. THE VEHICLE MUST BE MARKED AT A FARE NOT DETERMINED BY THE METER IF THE FARE FOR THE PARTICULAR JOURNEY IS AGREED BEFORE THE JOURNEY BEGINS . 9. THE AUTHORITY AND CONDITIONS CONTAINED HEREIN MY BE REVEIWED AT ANY TIME NOTE: THESE CONDITIONS MUST BE DISPLAYED WITHIN THE VEHICLE AT ALL TIMES 9. THE VEHICLE THAT WAS APPROVED FOR THE OPERATIONS MAY NOT BE ALTERED WITHOUT BOARD'S APPROVAL. 10. A METERED TAXI MAY BE OPERATED AT A FARE DETEREMINED BY THE METER IF THESE CONDITIONS MUST BE DISPLAYED WITHIN THE VEHICLE AT ALL TIMES 9. THE AUTHORITY AND CONDITIONS CONTAINED HEREIN MY BE REVEIWED AT ANY TIME NOTE: THESE CONDITIONS MUST BE DISPLAYED WITHIN THE VEHICLE AT ALL TIMES 9. THE AUTHORITY AND CONDITIONS CONTAINED HEREINNED BY THE METER IF THE FARE FOR THE PARTICULAR JOURNEY IS AGREED BEFORE THE JOURNEY BEGINS. 11. THE AUTHORITIES AND CONDITIONS CONTAINED HERE IN MAY BE REVIEWED AT ANY TIME NOTE: THESE CONDITIONS MUST BE DISPLAYED WITHIN THE VEHICLE AT ALL TIMES 9. THE AUTHORITIES AND CONDITIONS CONTAINED HERE THE TIME. NOTE: THESE CONDITIONS MUST BE DISPLAYED WITHIN THE VEHICLE OP.8402095. (2) MOLOI MS ID NO 6705255402081. (3) DISTRICT: JOHANNESBURG. POSTAL ADDRESS: 85 SESHOKA CERSCENT, SPRUITVIEW, GERMIST 1425. (4) NEW APPLICATION. (5) 1 X 6 PASSENGERS. (6) THE CONVEYANCE OF GERMISTON, TAXI PASSENGERS. (7) AUTHORITY: GFDF THE REGULATIONS OF GAUTENG PUBLIC TRANSPORT REGULATORY ENTITY OF 2011,NATIONAL ROAD TRAFFIC ACT 93 OF 1996, REGULATIONS IN TERMS OF THE NATIONAL ROAD TRAFFIC ACT,1996 AND ALL THE BY -LAWS RELEVANT TO THE LOCAL AUTHORITIES WHERE THE OPERATOR OPERATES. 2. A VALID CERTIFICATE OF FITNESS (COF) MUST BE SUBMITTED TO THE GAUTENG PROVINCIAL REGULATORY ENTITY,ON AN ANNUAL BASIS THAT IS,ONE YEAR FROM DATE PROVINCIAL REGULATORY ENTITY,ON AN ANNUAL BASIS THAT IS,ONE YEAR FROM DATE OF ISSUE. 3. THE DISTINGUISHING MARK ISSUED WITH THE OPERATING LICENCE MUST BE DISPLAYED ON THE VEHICLE AT ALL TIMES IN THE MANNER PRESCRIBED 4.6. THE OPERATOR ALLOWED TO OPERATE A PUBLIC TRANSPORT SERVICE BY MEANS OF MOTOR VEHICLE IS DESIGNED, OR LAWFULLY ADAPTED,IN COMPLIANCE WITH THE NATIONAL ROAD TRAFFIC ACT, (ACT93 OF 1996), TO CARRY FEWER THAN (05) SEATED PERSONS, INCLUDING THE DRIVER,WHERE THAT VEHICLE: (A) IS AVAILABLE FOR HIRE BY HAILING, BY TELEPHONE OR OTHERWISE; (B) MAY STAND FOR HIRE AT A RANK AS DEFINED ABOVE; AND (C) IS EQUIPPED WITH A SEALED METER CALIBRATED TO THE SPECIFIC VEHICLE IN USE, IN GOOD WORKING ONDER, FOR THE PURPOSE OF DETERMINING THE FARE PAYABLE 7. METERED TAXIS MAY LEAVE THEIR DEFINED AREAS OF OPERATING IF: > THEY CARRY THE SAME PASSENGERS TO AND FROM THEIR DESTINATIONS OF OR IF > THE TAXI RETURNS EMPTY. 8. THE VEHICLE MUST BE MARKED IN THE PRESCRIBED MANNER. 9.THE VEHICLE THAT WAS APPROVED FOR THE OPERATIONS SHALL NOT BE ALTERED 9. THE VEHICLE THAT WAS APPROVED FOR THE OPERATIONS SHALL NOT BE ALTERED

WITHOUT THE GAUTENG PROVINCIAL REGULATORY ENTITYS APPROVAL. 10.A METERET TAXI MAY BE OPERATED AT A FARE NOT DETERMINED BY THE METER IF THE FARE FOR THE PARTICULAR JOURNEY IS AGREED BEFORE THE JOURNEY BEGINS . 9.THE AUTHORITY AND CONDITIONS CONTAINED HEREIN MY BE REVEIWED AT ANY TIME NOTE: THESE CONDITIONS MUST BE DISPLAYED WITHIN THE VEHICLE AT ALL TIMES 9. THE VEHICLE THAT WAS APPROVED FOR THE OPERATIONS MAY NOT BE ALTERED WITHOUT BOARD'S APPROVAL. 10. A METERED TAXI MAY BE OPERATED AT A FARE DETEREMINED BY THE METER IF THE FARE FOR THE PARTICULAR JOURNEY IS AGREED BEFORE THE JOURNEY BEGINS. 11. THE AUTHORITIES AND CONDITIONS CONTAINED HEREIN MAY BE REVIEWED AT ANY TIME. TIME. THESE CONDITIONS MUST BE DISPLAYED WITHIN THE VEHICLE OP.8402096. (2) TSHABALALA MA ID NO 6609015559083. (3) DISTRICT: JOHANNESBURG. POSTAL ADDRESS: 10 GOLDEN STREET, DELVILLE, GERMISTON, 1401. (4) NEW APPLICATION. (5) 1 X 6 PASSENGERS. (6) THE CONVEYANCE OF TAXI PASSENGERS. (7) AUTHORITY: THE CONVEYANCE OF A METERED TAXI SERVICE: NATIONAL ROUTE CODE: BOARD ROUTE CODE: 8966014 NOTE: BOARD ROUTE CODE: 8966214 DESTINATION: TO ANY WHERE IN THE REPUBLIC OF SOUTH AFRICA. (THIS MUST BE IN ACCORDANCE WITH APPLICATION MADE BEFORE THE GAUTENG PROVINCIAL REGULATORY ENTITY. ORIGIN: THE OPERATOR ISALLOWED TO PICK UP FROM GERMISTON STATION AND KNOX STREET IN GERMISTON IN EKURHULENI DESCRIPTION: MY STAND FOR HIRE AT A RANK AS DEFINED ABOVE AND IS AVAILABLE TIME TABLE :NOT APPLICABLE SERVICE CONDITIONS IMPOSED BY THE GAUTENG PROVINCIAL ENTITY: 1. THIS OPERATING LICENSE IS SUBJECT TO ALL PROVISIONS OF THE NATIONALLAND TRANSPORT ACT 05 OF 2009, THE NATIONAL LAND TRANSPORT REGULATIONS OF2009, THE REGULATIONS OF GAUTENG PUBLIC TRANSPORT REGULATORY ENTITY OF 2011,NATIONAL ROAD TRAFFIC ACT 93 OF 1996, REGULATIONS IN TERMS OF THE NATIONAL ROAD TRAFFIC ACT, 1996 AND ALL THE BY -LAWS RELEVANT TO THE LOCAL AUTHORITIES WHERE THE OPERATOR OPERATES. 2. A VALID CERTIFICATE OF FITNESS (COF) MUST BE SUBMITTED TO THE GAUTENG PROVINCIAL REGULATORY ENTITY, ON AN ANNUAL BASIS THAT IS, ONE YEAR FROM DATE OF ISSUE. ENTITY OF ISSUE OF ISSUE. 3. THE DISTINGUISHING MARK ISSUED WITH THE OPERATING LICENCE MUST BE DISPLAYED ON THE VEHICLE AT ALL TIMES IN THE MANNER PRESCRIBED 4.6. THE OPERATOR ALLOWED TO OPERATE A PUBLIC TRANSPORT SERVICE BY MEANS OF MOTOR VEHICLE IS DESIGNED, OR LAWFULLY ADAPTED, IN COMPLIANCE WITH THE NATIONAL ROAD TRAFFIC ACT, (ACT93 OF 1996), TO CARRY FEWER THAN (05) SEATED PERSONS, INCLUDING THE DRIVER, WHERE THAT VEHICLE: (A) IS AVAILABLE FOR HIRE BY HAILING, BY TELEPHONE OR OTHERWISE; (B) MAY STAND FOR HIRE AT A RANK AS DEFINED ABOVE; AND (C) IS EQUIPPED WITH A SEALED METER CALIBRATED TO THE SPECIFIC VEHICLE IN USE, IN GOOD WORKING ORDER, FOR THE PURPOSE OF DETERMINING THE FARE PAYABLE 7. METERED TAXIS MAY LEAVE THEIR DEFINED AREAS OF OPERATING IF: > THEY CARRY THE SAME PASSENGERS TO AND FROM THEIR DESTINATIONS OF OR IF > THE TAXI RETURNS EMPTY. > THE TAXI RETURNS EMPTY. . THE VEHICLE MUST BE MARKED IN THE PRESCRIBED MANNER 8. THE VEHICLE MUST BE MARKED IN THE PRESCRIBED MANNER. 9.THE VEHICLE THAT WAS APPROVED FOR THE OPERATIONS SHALL NOT BE ALTERED WITHOUT THE GAUTENG PROVINCIAL REGULATORY ENTITYS APPROVAL. 10.A METERET TAXI MAY BE OPERATED AT A FARE NOT DETERMINED BY THE METER IF THE FARE FOR THE PARTICULAR JOURNEY IS AGREED BEFORE THE JOURNEY BEGINS. 9.THE AUTHORITY AND CONDITIONS CONTAINED HEREIN MY BE REVEIWED AT ANY TIME NOTE: THESE CONDITIONS MUST BE DISPLAYED WITHIN THE VEHICLE AT ALL TIMES 9. THE VEHICLE THAT WAS APPROVED FOR THE OPERATIONS MAY NOT BE ALTERED WITHOUT BOARD'S APPROVAL. 10. A METERED TAXI MAY BE OPERATED AT A FARE DETEREMINED BY THE METER IF THE FARE FOR THE PARTICULAR JOURNEY IS AGREED BEFORE THE JOURNEY BEGINS. 11. THE AUTHORITIES AND CONDITIONS CONTAINED HEREIN MAY BE REVIEWED AT ANY TIME. 8. TIME. THESE CONDITIONS MUST BE DISPLAYED WITHIN THE VEHICLE NOTE: OP.8402097. (2) TSHABALALA MA ID NO 6609015559083. (3) DISTRICT: JOHANNESBURG. POSTAL ADDRESS: 10 GOLDEN STREET, DELVILLE, GERMISTON, 1401. (4) NEW APPLICATION. (5) 1 X 6 PASSENGERS. (6) THE CONVEYANCE OF 1401. (4) NEW APPLICATION. (5) 1 A O FADD TAXI PASSENGERS. (7) AUTHORITY: THE CONVEYANCE OF A METERED TAXI SERVICE: NATIONAL ROUTE CODE: NATIONAL ROUTE CODE: BOARD ROUTE CODE: 8966214 DESTINATION: TO ANY WHERE IN THE REPUBLIC OF SOUTH AFRICA. (THIS MUST BE IN ACCORDANCE WITH APPLICATION MADE BEFORE THE GAUTENG PROVINCIAL REGULATORY ENTITY ORIGIN: THE OPERATOR ISALLOWED TO PICK UP FROM GERMISTON STATION AND KNOX STREET IN GERMISTON IN EKURHULENI DESCRIPTION: MY STAND FOR HIRE AT A RANK AS DEFINED ABOVE AND IS AVAILABLE

TIME TABLE :NOT APPLICABLE SERVICE CONDITIONS IMPOSED BY THE GAUTENG PROVINCIAL ENTITY: 1. THIS OPERATING LICENSE IS SUBJECT TO ALL PROVISIONS OF THE NATIONALLAND TRANSPORT ACT 05 OF 2009, THE NATIONAL LAND TRANSPORT REGULATIONS OF2009 ,THE REGULATIONS OF GAUTENG PUBLIC TRANSPORT REGULATORY ENTITY OF 2011,NATIONAL ROAD TRAFFIC ACT 93 OF 1996, REGULATIONS IN TERMS OF THE NATIONAL ROAD TRAFFIC ACT, 1996 AND ALL THE BY -LAWS RELEVANT TO THE LOCAL AUTHORITIES WHERE THE OPERATOR OPERATES. 2. A VALID CERTIFICATE OF FITNESS (COF) MUST BE SUBMITTED TO THE GAUTENG PROVINCIAL REGULATORY ENTITY,ON AN ANNUAL BASIS THAT IS,ONE YEAR FROM DATE OF ISSUE.

A VALID CERTIFICATE OF FITNESS (COF) MUST BE SUBMITTED TO THE GAUTENG PROVINCIAL REGULATORY ENTITY, ON AN ANNUAL BASIS THAT IS, ONE YEAR FROM DATE OF ISSUE.
 THE DISTINGUISHING MARK ISSUED WITH THE OPERATING LICENCE MUST BE DISPLAYED ON THE VEHICLE AT ALL TIMES IN THE MANNER PRESCRIBED
 A.6. THE OPERATOR ALLOWED TO OPERATE A PUBLIC TRANSPORT SERVICE BY MEANS OF MOTOR VEHICLE IS DESIGNED, OR LAWFULLY ADAPTED, IN COMPLIANCE WITH THE NATIONAL ROAD TRAFFIC ACT. (ACT93 OF 1996), TO CARRY FEWER THAN (05) SEATED PERSONS, INCLUDING THE DRIVER, WHERE THAT VEHICLE:
 (A) IS AVAILABLE FOR HIRE BY HAILING, BY TELEPHONE OR OTHERWISE;
 (B) MAY STAND FOR HIRE AT A RANK AS DEFINED ABOVE; AND
 (C) IS EQUIPPED WITH A SEALED METER CALIBRATED TO THE SPECIFIC VEHICLE IN USE, IN GOOD WORKING ORDER, FOR THE PURPOSE OF DETERMINING THE FARE PAYABLE
 THEY CARRY THE SAME PASSENGERS TO AND FROM THEIR DESTINATIONS OF OR IF
 THEY CARRY THE SAME PASSENGERS TO AND FROM THEIR DESTINATIONS OF OR IF
 THE VEHICLE MUST BE MARKED IN THE PRESCRIBED MANNER.
 THE VEHICLE MUST BE MARKED IN THE PRESCRIBED MANNER.
 THE VEHICLE MUST BE MARKED IN THE PRESCRIBED MANNER.
 THE VEHICLE MUST BE MARKED AT A FARE NOT DETERMINED BY THE METER IF
 THE FARE FOR THE PARTICULAR JOURNEY IS AGREED BEFORE THE JOURNEY BEGINS.
 THE VEHICLE THAT WAS APPROVED FOR THE OPERATIONS MAY NOT BE ALTERED
 THE FARE FOR THE PARTICULAR JOURNEY IS AGREED BEFORE THE JOURNEY BEGINS.
 A METERED TAXI MAY BE OPERATED AT A FARE NOT DETERMINED BY THE METER IF
 THE VEHICLE THAT WAS APPROVED FOR THE OPERATIONS MAY NOT BE ALTERED
 THE VEHICLE THAT WAS APPROVED FOR THE OPERATIONS MAY NOT BE ALTERED
 THE VEHICLE THAT WAS APPROVED FOR THE OPERATIONS MAY NOT BE ALTERED
 THE VEHICLE THAT WAS APPROVED FOR THE OPERATIONS MAY NOT BE ALTERED
 A METERET TAXI M

TIME.

THESE CONDITIONS MUST BE DISPLAYED WITHIN THE VEHICLE NOTE:

OP.8402099. (2) DIBA TRADING (PTY) LTD ID NO 201418084707. (3) DISTRICT: JOHANNESBURG. POSTAL ADDRESS: NO 11 MACKAY AVENUE, BLAIRGOWRIE, RANBURG, 2194. (4) NEW APPLICATION. (5) 1 X 4 PASSENGERS. (6) THE CONVEYANCE OF TAXI PASSENGERS. (7) AUTHORITY: THE CONVEYANCE OF A METERED TAXI SERVICE: NATIONAL ROUTE CODE:

BOARD ROUTE CODE: 8954788 DESTINATION: TO ANY WHERE IN THE REPUBLIC OF SOUTH AFRICA. (THIS MUST BE IN ACCORDANCE WITH APPLICATION MADE BEFORE THE GAUTENG PROVINCIAL REGULATORY ENTITY.

ENTITY. ORIGIN: THE OPERATOR ISALLOWED TO PICK UP FROM ALICE LANE NEXT TO SANDTON CONVENTION IN SANDTON. DESCRIPTION: MY STAND FOR HIRE AT A RANK AS DEFINED ABOVE AND IS AVAILABLE TIME TABLE :NOT APPLICABLE SERVICE CONDITIONS IMPOSED BY THE GAUTENG PROVINCIAL ENTITY: 1. THIS OPERATING LICENSE IS SUBJECT TO ALL PROVISIONS OF THE NATIONALLAND TRANSPORT ACT 05 OF 2009, THE NATIONAL LAND TRANSPORT REGULATIONS OF2009 , THE REGULATIONS OF GAUTENG PUBLIC TRANSPORT REGULATORY ENTITY OF 2011,NATIONAL ROAD TRAFFIC ACT 93 OF 1996 , REGULATIONS IN TERMS OF THE NATIONAL ROAD TRAFFIC ACT, 1996 AND ALL THE BY -LAWS RELEVANT TO THE LOCAL AUTHORITIES WHERE THE OPERATOR OPERATES. 2. A VALID CERTIFICATE OF FITNESS (COF) MUST BE SUBMITTED TO THE GAUTENG PROVINCIAL REGULATORY ENTITY, ON AN ANNUAL BASIS THAT IS, ONE YEAR FROM DATE OF ISSUE.

PROVINCIAL REGULATORY ENTITY, ON AN ANNUAL BASIS THAT IS, ONE YEAR FROM DATE OF ISSUE.
THE DISTINGUISHING MARK ISSUED WITH THE OPERATING LICENCE MUST BE DISPLAYED ON THE VEHICLE AT ALL TIMES IN THE MANNER PRESCRIBED
4.6. THE OPERATOR ALLOWED TO OPERATE A PUBLIC TRANSPORT SERVICE BY MEANS OF MOTOR VEHICLE IS DESIGNED, OR LAWFULLY ADAPTED, IN COMPLIANCE WITH THE NATIONAL ROAD TRAFFIC ACT, (ACT93 OF 1996), TO CARRY FEWER THAN (05) SEATED PERSONS, INCLUDING THE DRIVER, WHERE THAT VEHICLE:
(A) IS AVAILABLE FOR HIRE BY HAILING, BY TELEPHONE OR OTHERWISE;
(B) MAY STAND FOR HIRE AT A RANK AS DEFINED ABOVE; AND
(C) IS EQUIPPED WITH A SEALED METER CALIBRATED TO THE SPECIFIC VEHICLE IN USE, IN GOOD WORKING ORDER, FOR THE PURPOSE OF DETERMINING THE FARE PAYABLE
7. METERED TAXIS MAY LEAVE THEIR DEFINED AREAS OF OPERATING IF:
> THEY CARRY THE SAME PASSENGERS TO AND FROM THEIR DESTINATIONS OF OR IF
> THE VEHICLE MUST BE MARKED IN THE PRESCRIBED MANNER.
9.THE VEHICLE THAT WAS APPROVED FOR THE OPERATIONS SHALL NOT BE ALTERED

WITHOUT THE GAUTENG PROVINCIAL REGULATORY ENTITYS APPROVAL. 10.A METERET TAXI MAY BE OPERATED AT A FARE NOT DETERMINED BY THE METER IF THE FARE FOR THE PARTICULAR JOURNEY IS AGREED BEFORE THE JOURNEY BEGINS. 9.THE AUTHORITY AND CONDITIONS CONTAINED HEREIN MY BE REVEIWED AT ANY TIME NOTE: THESE CONDITIONS MUST BE DISPLAYED WITHIN THE VEHICLE AT ALL TIMES 9. THE VEHICLE THAT WAS APPROVED FOR THE OPERATIONS MAY NOT BE ALTERED WITHOUT BOARD'S APPROVAL. 10. A METERED TAXI MAY BE OPERATED AT A FARE DETERDEMINED BY THE METER TE 10. A METERED TAXI MAY BE OPERATED AT A FARE DETEREMINED BY THE METER IF THE FARE FOR THE PARTICULAR JOURNEY IS AGREED BEFORE THE JOURNEY BEGINS. 11. THE AUTHORITIES AND CONDITIONS CONTAINED HEREIN MAY BE REVIEWED AT ANY TIME. OP.8402100. (2) ORANGE CABS (PTY) LTD ID NO 201212627407. (3) DIST JOHANNESBURG. POSTAL ADDRESS: 11 MACKAY AVENUE, BLAIRGORIE, RANDBURG, 2194. (4) NEW APPLICATION. (5) 1 X 4 PASSENGERS. (6) THE CONVEYANCE OF TAXI PASSENGERS. (7) AUTHORITY: THE CONVEYANCE OF A METERED TAXI SERVICE: NATIONAL ROUTE CODE: BOARD ROUTE CODE: 8055000 (3) DISTRICT: BOARD ROUTE CODE: 8966221 DESTINATION: TO ANY WHERE IN THE REPUBLIC OF SOUTH AFRICA. (THIS MUST BE IN ACCORDANCE WITH APPLICATION MADE BEFORE THE GAUTENG PROVINCIAL REGULATORY ENTITY ORIGIN: THE OPERATOR ISALLOWED TO PICK UP FROM BOULDERS CENTRE IN MIDRAND IN JHB METRO RANKING, PARKING, HOLDING, FACILITY DESCRIPTION:MY STAND FOR HIRE AT A RANK AS DEFINED ABOVE AND IS AVAILABLE TIME TABLE :NOT APPLICABLE TIME TABLE :NOT APPLICABLE SERVICE CONDITIONS IMPOSED BY THE GAUTENG PROVINCIAL ENTITY: 1. THIS OPERATING LICENSE IS SUBJECT TO ALL PROVISIONS OF THE NATIONALLAND TRANSPORT ACT 05 OF 2009, THE NATIONAL LAND TRANSPORT REGULATIONS OF2009 ,THE REGULATIONS OF GAUTENG PUBLIC TRANSPORT REGULATORY ENTITY OF 2011,NATIONAL ROAD TRAFFIC ACT 93 OF 1996, REGULATIONS IN TERMS OF THE NATIONAL ROAD TRAFFIC ACT,1996 AND ALL THE BY -LAWS RELEVANT TO THE LOCAL AUTHORITIES WHERE THE OPERATOR OPERATES. 2. A VALID CERTIFICATE OF FITNESS (COF) MUST BE SUBMITTED TO THE GAUTENG PROVINCIAL REGULATORY ENTITY,ON AN ANNUAL BASIS THAT IS,ONE YEAR FROM DATE OF TSSUE. OF ISSUE OF ISSUE. 3. THE DISTINGUISHING MARK ISSUED WITH THE OPERATING LICENCE MUST BE DISPLAYED ON THE VEHICLE AT ALL TIMES IN THE MANNER PRESCRIBED 4.6. THE OPERATOR ALLOWED TO OPERATE A PUBLIC TRANSPORT SERVICE BY MEANS OF MOTOR VEHICLE IS DESIGNED, OR LAWFULLY ADAPTED, IN COMPLIANCE WITH THE NATIONAL ROAD TRAFFIC ACT, (ACT93 OF 1996), TO CARRY FEWER THAN (05) SEATED PERSONS, INCLUDING THE DRIVER, WHERE THAT VEHICLE: (A) IS AVAILABLE FOR HIRE BY HAILING, BY TELEPHONE OR OTHERWISE; (B) MAY STAND FOR HIRE AT A RANK AS DEFINED ABOVE; AND (C) IS EQUIPPED WITH A SEALED METER CALIBRATED TO THE SPECIFIC VEHICLE IN USE, IN GOOD WORKING ORDER, FOR THE PURPOSE OF DETERMINING THE FARE PAYABLE 7. METERED TAXIS MAY LEAVE THEIR DEFINED AREAS OF OPERATING IF: > THEY CARRY THE SAME PASSENGERS TO AND FROM THEIR DESTINATIONS OF OR IF > THE TAXI RETURNS EMPTY. 8. THE VEHICLE MUST BE MARKED IN THE PRESCRIBED MANNER. 9. THE VEHICLE THAT WAS APPROVED FOR THE OPERATIONS SHALL NOT BE ALTERED WITHOUT THE GAUTENG PROVINCIAL REGULATORY ENTITYS APPROVAL. WITHOUT THE GAUTENG PROVINCIAL REGULATORY ENTITYS APPROVAL. 10.A METERET TAXI MAY BE OPERATED AT A FARE NOT DETERMINED BY THE METER IF THE FARE FOR THE PARTICULAR JOURNEY IS AGREED BEFORE THE JOURNEY BEGINS. 9.THE AUTHORITY AND CONDITIONS CONTAINED HEREIN MY BE REVEIWED AT ANY TIME NOTE: THESE CONDITIONS MUST BE DISPLAYED WITHIN THE VEHICLE AT ALL TIMES 9. THE VEHICLE THAT WAS APPROVED FOR THE OPERATIONS MAY NOT BE ALTERED WITHOUT BOARD'S APPROVAL. 10. A METERED TAXI MAY BE OPERATED AT A FARE DETEREMINED BY THE METER IF THE FARE FOR THE PARTICULAR JOURNEY IS AGREED BEFORE THE JOURNEY BEGINS. 11. THE AUTHORITIES AND CONDITIONS CONTAINED HEREIN MAY BE REVIEWED AT ANY TIME. TIME THESE CONDITIONS MUST BE DISPLAYED WITHIN THE VEHICLE NOTE: OP.8402101. (2) MAKELANA NJ ID NO 7510110368082. (3) DISTRICT: JOHANNESBURG. POSTAL ADDRESS: 23 CORGI PLACE, NORTH RIDING, JHB, 2194. (4) NEW APPLICATION. (5) 1 X 4 PASSENGERS. (6) THE CONVEYANCE OF TAXI PASSENGERS. (7) AUTHORITY: THE CONVEYANCE OF A METERED TAXI SERVICE: NATIONAL ROUTE CODE: DONDE ROUTE CODE: BOARD ROUTE CODE: 8966217 DESTINATION: TO ANY WHERE IN THE REPUBLIC OF SOUTH AFRICA.(THIS MUST BE IN ACCORDANCE WITH APPLICATION MADE BEFORE THE GAUTENG PROVINCIAL REGULATORY ENTITY. ORIGIN: THE OPERATOR ISALLOWED TO PICK UP FROM ANYWHERE IN JHB USE CORNER MAIN STREET RANK IN JOHANNESBURGN GAUTENG PROVINCE DESCRIPTION: MY STAND FOR HIRE AT A RANK AS DEFINED ABOVE AND IS AVAILABLE

TIME TABLE :NOT APPLICABLE

TIME TABLE :NOT APPLICABLE SERVICE CONDITIONS IMPOSED BY THE GAUTENG PROVINCIAL ENTITY: 1. THIS OPERATING LICENSE IS SUBJECT TO ALL PROVISIONS OF THE NATIONALLAND TRANSPORT ACT 05 OF 2009, THE NATIONAL LAND TRANSPORT REGULATIONS OF2009 ,THE REGULATIONS OF GAUTENG PUBLIC TRANSPORT REGULATORY ENTITY OF 2011, NATIONAL ROAD TRAFFIC ACT 93 OF 1996 , REGULATIONS IN TERMS OF THE NATIONAL ROAD TRAFFIC ACT, 1996 AND ALL THE BY -LAWS RELEVANT TO THE LOCAL AUTHORITIES WHERE THE OPERATOR OPERATES. 2. A VALID CERTIFICATE OF FITNESS (COF) MUST BE SUBMITTED TO THE GAUTENG PROVINCIAL REGULATORY ENTITY, ON AN ANNUAL BASIS THAT IS, ONE YEAR FROM DATE OF JSUE

A VALID CERTIFICATE OF FITNESS (COF, MUSI BE SUBMITTED TO THE COLORD PROVINCIAL REGULATORY ENTITY, ON AN ANNUAL BASIS THAT IS, ONE YEAR FROM DATE OF ISSUE.
 THE DISTINGUISHING MARK ISSUED WITH THE OPERATING LICENCE MUST BE DISPLAYED ON THE VEHICLE AT ALL TIMES IN THE MANNER PRESCRIBED 4.6. THE OPERATOR ALLOWED TO OPERATE A PUBLIC TRANSPORT SERVICE BY MEANS OF MOTOR VEHICLE IS DESIGNED, OR LAWFULLY ADAPTED, IN COMPLIANCE WITH THE NATIONAL ROAD TRAFFIC ACT, (ACT93 OF 1996), TO CARRY FEWER THAN (05) SEATED PERSONS, INCLUDING THE DRIVER, WHERE THAT VEHICLE:
 (A) IS AVAILABLE FOR HIRE BY HAILING, BY TELEPHONE OR OTHERWISE;
 (B) MAY STAND FOR HIRE AT A RANK AS DEFINED ABOVE; AND
 (C) IS EQUIPPED WITH A SEALED METER CALIBRATED TO THE SPECIFIC VEHICLE IN USE, IN GOOD WORKING ORDER, FOR THE PURPOSE OF DETERMINING THE FARE PAYABLE
 THEY CARRY THE SAME PASSENGERS TO AND FROM THEIR DESTINATIONS OF OR IF > THEY CARRY THE SAME PASSENGERS TO AND FROM THEIR DESTINATIONS OF OR IF
 THE VEHICLE HUST BE MARKED IN THE PRESCRIBED MANNER.
 THE VEHICLE MUST BE MARKED IN THE PRESCRIBED MANNER.
 THE VEHICLE MAY BE OPERATED AT A FARE NOT DETERMINED BY THE METER IF THE FARE FOR THE PARTICULAR JOURNEY IS AGREED BEFORE THE JOURNEY BEGINS .
 THE AUTHORITY AND CONDITIONS CONTAINED HEREIN MY BE REVELWED AT ANY TIME NOTE: THESE CONDITIONS MUST BE DISPLAYED WITHIN THE VEHICLE AT ALL TIMES 9. THE VEHICLE THAT WAS APPROVED FOR THE OPERATIONS MAY NOT BE ALTERED WITHOUT BOARD'S APPROVAL.
 A METERET TAXI MAY BE OPERATED AT A FARE DETERMINED BY THE METER IF THE FARE FOR THE PARTICULAR JOURNEY IS AGREED BEFORE THE JOURNEY BEGINS .
 THE VEHICLE THAT WAS APPROVED FOR THE OPERATIONS MAY NOT BE ALTERED
 METHOUT BOARD'S APPROVAL.
 A METERET TAXI MAY BE OPERATED AT A FARE DETEREMINED BY THE METER IF THE FAPE FOR THE PARTICULAR JOURNEY IS AGREED BEFORE THE JOURNEY BEGINS.

10. A METERED TAXI MAY BE OPERATED AT A FARE DETEREMINED BY THE METER IF THE FARE FOR THE PARTICULAR JOURNEY IS AGREED BEFORE THE JOURNEY BEGINS. 11. THE AUTHORITIES AND CONDITIONS CONTAINED HEREIN MAY BE REVIEWED AT ANY TIME.

NOTE: THESE CONDITIONS MUST BE DISPLAYED WITHIN THE VEHICLE

OP.8402102. (2) MOAGA MM ID NO 5909130752089. (3) DISTRICT: JOHANNESBURG. POSTAL ADDRESS: 386 EXT 17, JUSKEI VIEW, MIDRAND, 1685. (4) NEW APPLICATION. (5) 1 X 4 PASSENGERS. (6) THE CONVEYANCE OF TAXI PASSENGERS. (7) AUTHORITY: THE CONVEYANCE OF A METERED TAXI SERVICE: NATIONAL ROUTE CODE: BOARD ROUTE CODE: 8954788 DESTINATION: TO ANY WHERE IN THE REPUBLIC OF SOUTH AFRICA. (THIS MUST BE IN ACCORDANCE WITH APPLICATION MADE BEFORE THE GAUTENG PROVINCIAL REGULATORY ENTITY.

ENTITY

ENTITY. ORIGIN: THE OPERATOR ISALLOWED TO PICK UP FROM ANYWHERE IN JHB USE CORNER HARISON & COMMIISSIONER STREET TAXI RANK IN GAUTENG PROVINCE AT RANKING DESCRIPTION: MY STAND FOR HIRE AT A RANK AS DEFINED ABOVE AND IS AVAILABLE TIME TABLE :NOT APPLICABLE SERVICE CONDITIONS IMPOSED BY THE GAUTENG PROVINCIAL ENTITY: 1. THIS OPERATING LICENSE IS SUBJECT TO ALL PROVISIONS OF THE NATIONALLAND TRANSPORT ACT 05 OF 2009, THE NATIONAL LAND TRANSPORT REGULATIONS OF2009 , THE REGULATIONS OF GAUTENG PUBLIC TRANSPORT REGULATORY ENTITY OF 2011,NATIONAL ROAD TRAFFIC ACT 93 OF 1996 , REGULATIONS IN TERMS OF THE NATIONAL ROAD TRAFFIC ACT,1996 AND ALL THE BY -LAWS RELEVANT TO THE LOCAL AUTHORITIES WHERE THE OPERATOR OPERATES. 2. A VALID CERTIFICATE OF FITNESS (COF) MUST BE SUBMITTED TO THE GAUTENG PROVINCIAL REGULATORY ENTITY, ON AN ANNUAL BASIS THAT IS, ONE YEAR FROM DATE OF ISSUE.

PROVINCIAL REGULATORY ENTITY, ON AN ANNUAL BASIS THAT IS, ONE YEAR FROM DATE OF ISSUE. 3. THE DISTINGUISHING MARK ISSUED WITH THE OPERATING LICENCE MUST BE DISPLAYED ON THE VEHICLE AT ALL TIMES IN THE MANNER PRESCRIBED 4.6. THE OPERATOR ALLOWED TO OPERATE A PUBLIC TRANSPORT SERVICE BY MEANS OF MOTOR VEHICLE IS DESIGNED, OR LAWFULLY ADAPTED, IN COMPLIANCE WITH THE NATIONAL ROAD TRAFFIC ACT, (ACT93 OF 1996), TO CARRY FEWER THAN (05) SEATED PERSONS, INCLUDING THE DRIVER, WHERE THAT VEHICLE: (A) IS AVAILABLE FOR HIRE BY HAILING, BY TELEPHONE OR OTHERWISE; (B) MAY STAND FOR HIRE AT A RANK AS DEFINED ABOVE; AND (C) IS EQUIPPED WITH A SEALED METER CALIBRATED TO THE SPECIFIC VEHICLE IN USE, IN GOOD WORKING ORDER, FOR THE PURPOSE OF DETERMINING THE FARE PAYABLE 7. METERED TAXIS MAY LEAVE THEIR DEFINED AREAS OF OPERATING IF: > THEY CARRY THE SAME PASSENGERS TO AND FROM THEIR DESTINATIONS OF OR IF > THE TAXI RETURNS EMPTY. 8. THE VEHICLE MUST BE MARKED IN THE PRESCRIBED MANNER. 9.THE VEHICLE THAT WAS APPROVED FOR THE OPERATIONS SHALL NOT BE ALTERED

WITHOUT THE GAUTENG PROVINCIAL REGULATORY ENTITYS APPROVAL. 10.A METERET TAXI MAY BE OPERATED AT A FARE NOT DETERMINED BY THE METER IF THE FARE FOR THE PARTICULAR JOURNEY IS AGREED BEFORE THE JOURNEY BEGINS. 9.THE AUTHORITY AND CONDITIONS CONTAINED HEREIN MY BE REVEIWED AT ANY TIME NOTE: THESE CONDITIONS MUST BE DISPLAYED WITHIN THE VEHICLE AT ALL TIMES 9. THE VEHICLE THAT WAS APPROVED FOR THE OPERATIONS MAY NOT BE ALTERED WITHOUT BOARD'S APPROVAL. 10. A METERED TAXI MAY BE OPERATED AT A FARE DETEREMINED BY THE METER IF THE FARE FOR THE PARTICULAR JOURNEY IS AGREED BEFORE THE JOURNEY BEGINS. 11. THE AUTHORITIES AND CONDITIONS CONTAINED HEREIN MAY BE REVIEWED AT ANY TIME. THESE CONDITIONS MUST BE DISPLAYED WITHIN THE VEHICLE NOTE: OP.8402103. (2) TOP OF AFRICA SAFARIS ID NO 200711072023. (3) DISTRICT: PRETORIA. POSTAL ADDRESS: 12787 VORNA VALLEY, MIDRAND, MIDRAND, 1686. (4) CHANGE OF PARTICULARS, PERMIT NO. 7090502/0 FROM TOP OF AFRICA SAFARIS (8 X PASSENGERS, DISTRICT: PRETORIA). (5) 1 X 8 PASSENGERS. (6) THE CONVEYANCE OF OTHER. (7) AUTHORITY: Permit No. 7090502/0 THE CONVEYANCE OF OTHER. CEDUICE Permit No. 7090502/0 THE CONVEYANCE OF: TOURIST SERVICE: NATIONAL ROUTE CODE: BOARD ROUTE CODE: 8917530 DESTINATION: TO ALL TOURIST ATTRACTIONS WITHIN THE REPUBLIC OF SOUTH BOARD ROUTE CODE: 8917530
DESTINATION: TO ALL TOURIST ATTRACTIONS WITHIN THE REPUBLIC OF SOUTH AFRICA.
ORIGIN: FROM POINTS WITHIN GAUTENG
DESCRIPTION: TOURIST AND THEIR PERSONAL EFFECTS FROM POINTS WITHIN GAUTENG TO TOURIST ATTRACTIONS WITHIN THE REPUBLIC OF SOUTH AFRICA AND RETURN.
TIME TABLES: ON PRE-ARRANGED TRIPS
SERVICE CONDITIONS IMPOSED BY THE BOARD:

THIS OPERATING LICENCE IS SUBJECT TO ALL THE RELEVANT PROVISIONS OF THE GAUTENG PUBLIC PASSENGER ROAD TRANSPORT ACT 7 OF 2001, THE GAUTENG PRESIDENCE TA 20 000, NATIONAL ROAD TRAFFIC ACT 93 OF 1996, REGULATIONS IN TERMS OF NATIONAL ROAD TRAFFIC ACT, 1996 AND ALL BY-LAWS RELEVANT TO THE LOCAL AUTHORITIES WHERE THE OPERATOR OPERATES.
A VALID CERTIFICATE OF FITNESS (COP) MUST BE SUBMITTED TO THE BOARD SUCH ACCERTIFICATE SHALL BE RE-EVALUATED ANNUALLY.
THE PERMIT HOLDER SHALL HAVE PUBLIC PASSENGER LIABILITY INSURANCE IN SUCH AMOUNTS AS DETERMINED BY THE BOARD, WHICH SHALL BE VALID FOR THE DURATION OF THE PERIOD OF THE OPERATING LICENCE AND WHICH SHALL BE VALID FOR THE DURATION OF THE VEHICLE FOR INSPECTION AT ALL TIMES. INT HE VEHICLE FOR INSPECTION AT ALL TIMES. INTHE MANNER PRESCRIBED
NO DAILY SCHEDULED SERVICES OPERATING IN ACCORDANCE WITH A TIMETABLE WILL BE UNDERTAKENEN PRESCRIBED TO INT HE SAID AUTHORITY TO ANY OTHER PRESCN.
NO DAILY SCHEDULED SERVICES OPERATING IN ACCORDANCE WITH A TIMETABLE WILL BE UNDERTAKENEN BY THE HOLDER OF THIS OPERATING LICENCE IN A GROUP AND ALL TOURIST NOT WITHSTANDING THAT THE OPERATING MARY DIFFER FOOM DISEMBAKING
WILL BE UNDERTAKEN BY DI HE GOARD THE SAME POINT NOT WITHSTANDING THAT THE, SUCH AND DISEMBARK AS GROUP AT HE SAME POINT NOT WITHSTANDING THAT THE OORIST. SUTH ANY OFTHER PERSON MUST BE REGISTERED AS A TOURIST, FURNISTIS ACT TOUR GUIDE APPROVED THE DERIST TOUR GUIDE MARKING
WILL BE REGISTERED AS A SPECIALIST TOUR GUIDE GECTION 21 OF THE TOURIST, FURNISTS ACT) TOUR GUIDE APPROVED FOR THE PERSON ACCOMPANY AFRICA. TIME. THESE CONDITIONS MUST BE DISPLAYED WITHIN THE VEHICLE NOTE: OP.8402104. (2) YIKA MM ID NO 6310130297085. (3) DISTRICT: JOHANNESBURG. POSTAL ADDRESS: 8048 STRETFORD 3, ORANGE FARM, ORANGE FA 0000. (4) NEW APPLICATION. (5) 1 X 6 PASSENGERS. (6) THE CONVEYANCE OF TAXI PASSENGERS. (7) AUTHORITY: THE CONVEYANCE OF A METERED TAXI SERVICE: NATIONAL ROUTE CODE: POADD BOUTE CODE: ORANGE FARM, BOARD ROUTE CODE: 8954788 DESTINATION: TO ANY WHERE IN THE REPUBLIC OF SOUTH AFRICA.(THIS MUST BE IN ACCORDANCE WITH APPLICATION MADE BEFORE THE GAUTENG PROVINCIAL REGULATORY ENTITY

ORIGIN: THE OPERATOR ISALLOWED TO PICK UP FROM ALICE LANE NEXT TO SANDTON

CONVENTION IN SANDTON DESCRIPTION:MY STAND FOR HIRE AT A RANK AS DEFINED ABOVE AND IS AVAILABLE TIME TABLE :NOT APPLICABLE SERVICE CONDITIONS IMPOSED BY THE GAUTENG PROVINCIAL ENTITY: 1. THIS OPERATING LICENSE IS SUBJECT TO ALL PROVISIONS OF THE NATIONALLAND TRANSPORT ACT 05 OF 2009, THE NATIONAL LAND TRANSPORT REGULATIONS OF2009 , THE REGULATIONS OF GAUTENG PUBLIC TRANSPORT REGULATORY ENTITY OF 2011,NATIONAL ROAD TRAFFIC ACT 93 OF 1996, REGULATIONS IN TERMS OF THE NATIONAL ROAD TRAFFIC ACT, 1996 AND ALL THE BY -LAWS RELEVANT TO THE LOCAL AUTHORITIES WHERE THE OPERATOR OPERATES. 2. A VALID CERTIFICATE OF FITNESS (COF) MUST BE SUBMITTED TO THE GAUTENG PROVINCIAL REGULATORY ENTITY, ON AN ANNUAL BASIS THAT IS, ONE YEAR FROM DATE OF ISSUE. A VALID CERTIFICATE OF FITNESS (COF) MUST BE SUBMITTED TO THE GAUTENG PROVINCIAL REGULATORY ENTITY, ON AN ANNUAL BASIS THAT IS, ONE YEAR FROM DATE OF ISSUE.
 THE DISTINGUISHING MARK ISSUED WITH THE OPERATING LICENCE MUST BE DISPLAYED ON THE VEHICLE AT ALL TIMES IN THE MANNER PRESCRIBED
 A.6. THE OPERATOR ALLOWED TO OPERATE A PUBLIC TRANSPORT SERVICE BY MEANS OF MOTOR VEHICLE IS DESIGNED, OR LAWFULLY ADAPTED, IN COMPLIANCE WITH THE NATIONAL ROAD TRAFFIC ACT, (ACT93 OF 1996), TO CARRY FEWER THAN (05) SEATED PERSONS, INCLUDING THE DRIVER, WHERE THAT VEHICLE:
 (A) IS AVAILABLE FOR HIRE BY HAILING, BY TELEPHONE OR OTHERWISE;
 (B) MAY STAND FOR HIRE AT A RANK AS DEFINED ABOVE; AND
 (C) IS EQUIPPED WITH A SEALED METER CALIBRATED TO THE SPECIFIC VEHICLE IN USE, IN GOOD WORKING ORDER, FOR THE PURPOSE OF DETERMINING THE FARE PAYABLE
 THEY CARRY THE SAME PASSENGERS TO AND FROM THEIR DESTINATIONS OF OR IF
 THEY CARRY THE SAME PASSENGERS TO AND FROM THEIR DESTINATIONS OF OR IF
 THE VEHICLE MUST BE MARKED IN THE PRESCRIBED MANNER.
 THE VEHICLE MUST BE MARKED IN THE PRESCRIBED MANNER.
 THE VEHICLE MUST BE MARKED IN THE PRESCRIBED MANNER.
 THE VEHICLE MUST BE MARKED IN THE PRESCRIBED MANNER.
 THE VEHICLE THAT WAS APPROVED FOR THE OPERATIONS SHALL NOT BE ALTERED WITHOUT THE GAUTENG PROVINCIAL REGULATORY ENTITYS APPROVAL.
 A METERET TAXI MAY BE OPERATED AT A FARE NOT DETERMINED BY THE METER IF THE FARE FOR THE PARTICULAR JOURNEY IS AGREED BEFORE THE JOURNEY BEGINS .
 THE VEHICLE THAT WAS APPROVED FOR THE OPERATIONS MAY NOT BE ALTERED WITHOUT BOARD'S APPROVAL.
 A METERET TAXI MAY BE OPERATED AT A FARE DETERMINED BY THE METER IF THE FARE FOR THE PARTICULAR JOURNEY IS AGREED BEFORE THE JOURNEY BEGINS .
 THE VEHICLE THAT WAS APPROVED FOR THE OPERATIONS MAY NOT BE ALTERED WITHOUT BOARD'S APPROVAL.
 A METERED TAXI MAY BE OPER TIME. THESE CONDITIONS MUST BE DISPLAYED WITHIN THE VEHICLE NOTE: OP.8402105. (2) LETLAPE FS ID NO 8108091113087. (3) DISTRICT: JOHANNESBURG. POSTAL ADDRESS: 6740 LESOTHO STREET, ZONE 5 MEADOWLANDS, SOWETO, 0000. (4) NEW APPLICATION. (5) 1 X 4 PASSENGERS. (6) THE CONVEYANCE OF TAXI PASSENGERS. (7) AUTHORITY: THE CONVEYANCE OF A METERED TAXI SERVICE: NATIONAL ROUTE CODE: BOARD ROUTE CODE: 0005007 BOARD ROUTE CODE: 8965207 DESTINATION: TO ANY WHERE IN THE REPUBLIC OF SOUTH AFRICA. (THIS MUST BE IN ACCORDANCE WITH APPLICATION MADE BEFORE THE GAUTENG PROVINCIAL REGULATORY ENTITY. ORIGIN: THE OPERATOR ISALLOWED TO PICK UP FROM ANYWHERE IN BRAAMFONTEIN CNR JORISSON AND STATION STREET TAXI RANK IN GAUTENG PROVINCE AT RANKING DESCRIPTION: MY STAND FOR HIRE AT A RANK AS DEFINED ABOVE AND IS AVAILABLE TIME TABLE :NOT APPLICABLE SERVICE CONDITIONS IMPOSED BY THE GAUTENG PROVINCIAL ENTITY: 1. THIS OPERATING LICENSE IS SUBJECT TO ALL PROVISIONS OF THE NATIONALLAND TRANSPORT ACT 05 OF 2009, THE NATIONAL LAND TRANSPORT REGULATIONS OF2009 , THE REGULATIONS OF GAUTENG PUBLIC TRANSPORT REGULATORY ENTITY OF 2011, NATIONAL ROAD TRAFFIC ACT 93 OF 1996 , REGULATIONS IN TERMS OF THE NATIONAL ROAD TRAFFIC ACT, 1996 AND ALL THE BY -LAWS RELEVANT TO THE LOCAL AUTHORITIES WHERE THE OPERATOR OPERATES. 2. A VALID CERTIFICATE OF FITNESS (COF) MUST BE SUBMITTED TO THE GAUTENG PROVINCIAL REGULATORY ENTITY, ON AN ANNUAL BASIS THAT IS, ONE YEAR FROM DATE OF ISSUE. ENTITY. OF ISSUE OF ISSUE. 3. THE DISTINGUISHING MARK ISSUED WITH THE OPERATING LICENCE MUST BE DISPLAYED ON THE VEHICLE AT ALL TIMES IN THE MANNER PRESCRIBED 4.6. THE OPERATOR ALLOWED TO OPERATE A PUBLIC TRANSPORT SERVICE BY MEANS OF MOTOR VEHICLE IS DESIGNED, OR LAWFULLY ADAPTED, IN COMPLIANCE WITH THE NATIONAL ROAD TRAFFIC ACT, (ACT93 OF 1996), TO CARRY FEWER THAN (05) SEATED PERSONS, INCLUDING THE DRIVER, WHERE THAT VEHICLE: (A) IS AVAILABLE FOR HIRE BY HAILING, BY TELEPHONE OR OTHERWISE; (B) MAY STAND FOR HIRE AT A RANK AS DEFINED ABOVE; AND (C) IS EQUIPPED WITH A SEALED METER CALIBRATED TO THE SPECIFIC VEHICLE IN USE, IN GOOD WORKING ORDER, FOR THE PURPOSE OF DETERMINING THE FARE PAYABLE 7. METERED TAXIS MAY LEAVE THEIR DEFINED AREAS OF OPERATING IF: > THEY CARRY THE SAME PASSENGERS TO AND FROM THEIR DESTINATIONS OF OR IF > THE TAXI RETURNS EMPTY.

> THE TAXI RETURNS EMPTY.

8. THE VEHICLE MUST BE MARKED IN THE PRESCRIBED MANNER. 9.THE VEHICLE THAT WAS APPROVED FOR THE OPERATIONS SHALL NOT BE ALTERED WITHOUT THE GAUTENG PROVINCIAL REGULATORY ENTITYS APPROVAL. 10.A METERET TAXI MAY BE OPERATED AT A FARE NOT DETERMINED BY THE METER IF THE FARE FOR THE PARTICULAR JOURNEY IS AGREED BEFORE THE JOURNEY BEGINS . 9.THE AUTHORITY AND CONDITIONS CONTAINED HEREIN MY BE REVEIWED AT ANY TIME NOTE: THESE CONDITIONS MUST BE DISPLAYED WITHIN THE VEHICLE AT ALL TIMES 9. THE VEHICLE THAT WAS APPROVED FOR THE OPERATIONS MAY NOT BE ALTERED WITHOUT BOARD'S APPROVAL. 10. A METERED TAXI MAY BE OPERATED AT A FARE DETEREMINED BY THE METER IF THE FARE FOR THE PARTICULAR JOURNEY IS AGREED BEFORE THE JOURNEY BEGINS. 11. THE AUTHORITIES AND CONDITIONS CONTAINED HEREIN MAY BE REVIEWED AT ANY TIME. TIME. THESE CONDITIONS MUST BE DISPLAYED WITHIN THE VEHICLE NOTE: OP.8402106. (2) RAMOKONE ME ID NO 8002245800089. (3) DISTRICT: JOHANNESBURG. POSTAL ADDRESS: EXT 20, OLIEVENHOUTBOSCH, JHB, 2000. NEW APPLICATION. (5) 1 X 4 PASSENGERS. (6) THE CONVEYANCE OF TAXI PASSENGERS. (7) AUTHORITY: THE CONVEYANCE OF A METERED TAXI SERVICE: NATIONAL ROUTE CODE: POADD ROUTE CODE: (4) BOARD ROUTE CODE: 8966231 DESTINATION: TO ANY WHERE IN THE REPUBLIC OF SOUTH AFRICA. (THIS MUST BE IN ACCORDANCE WITH APPLICATION MADE BEFORE THE GAUTENG PROVINCIAL REGULATORY ENTITY. ORIGIN: THE OPERATOR ISALLOWED TO PICK UP SHALL USE OR TAMBO INTERNATIONAL AIRPORT IN THE GAUTENG PROVINCE AS THE RANKING/PARKING/HOLDING FACILITY DESCRIPTION: MY STAND FOR HIRE AT A RANK AS DEFINED ABOVE AND IS AVAILABLE TIME TABLE :NOT APPLICABLE SERVICE CONDITIONS IMPOSED BY THE GAUTENG PROVINCIAL ENTITY: 1. THIS OPERATING LICENSE IS SUBJECT TO ALL PROVISIONS OF THE NATIONALLAND TRANSPORT ACT 05 OF 2009, THE NATIONAL LAND TRANSPORT REGULATIONS OF2009 , THE REGULATIONS OF GAUTENG PUBLIC TRANSPORT REGULATORY ENTITY OF 2011, NATIONAL ROAD TRAFFIC ACT 93 OF 1996 , REGULATIONS IN TERMS OF THE NATIONAL ROAD TRAFFIC ACT, 1996 AND ALL THE BY -LAWS RELEVANT TO THE LOCAL AUTHORITIES WHERE THE OPERATOR OPERATES. 2. A VALID CERTIFICATE OF FITNESS (COF) MUST BE SUBMITTED TO THE GAUTENG PROVINCIAL REGULATORY ENTITY, ON AN ANNUAL BASIS THAT IS, ONE YEAR FROM DATE OF ISSUE. ENTITY OF ISSUE OF ISSUE. 3. THE DISTINGUISHING MARK ISSUED WITH THE OPERATING LICENCE MUST BE DISPLAYED ON THE VEHICLE AT ALL TIMES IN THE MANNER PRESCRIBED 4.6. THE OPERATOR ALLOWED TO OPERATE A PUBLIC TRANSPORT SERVICE BY MEANS OF MOTOR VEHICLE IS DESIGNED, OR LAWFULLY ADAPTED,IN COMPLIANCE WITH THE NATIONAL ROAD TRAFFIC ACT, (ACT93 OF 1996), TO CARRY FEWER THAN (05) SEATED PERSONS, INCLUDING THE DRIVER, WHERE THAT VEHICLE: (A) IS AVAILABLE FOR HIRE BY HAILING, BY TELEPHONE OR OTHERWISE; (B) MAY STAND FOR HIRE AT A RANK AS DEFINED ABOVE; AND (C) IS EQUIPPED WITH A SEALED METER CALIBRATED TO THE SPECIFIC VEHICLE IN USE, IN GOOD WORKING ORDER, FOR THE PURPOSE OF DETERMINING THE FARE PAYABLE 7. METERED TAXIS MAY LEAVE THEIR DEFINED AREAS OF OPERATING IF: > THEY CARRY THE SAME PASSENGERS TO AND FROM THEIR DESTINATIONS OF OR IF > THE TAXI RETURNS EMPTY. THE FARE FOR THE PARTICULAR JOURNEY IS AGREED BEFORE THE JOURNEY BEGINS. 9.THE AUTHORITY AND CONDITIONS CONTAINED HEREIN MY BE REVEIWED AT ANY TIME NOTE: THESE CONDITIONS MUST BE DISPLAYED WITHIN THE VEHICLE AT ALL TIMES 9. THE VEHICLE THAT WAS APPROVED FOR THE OPERATIONS MAY NOT BE ALTERED WITHOUT BOARD'S APPROVAL. 10. A METERED TAXI MAY BE OPERATED AT A FARE DETEREMINED BY THE METER IF THE FARE FOR THE PARTICULAR JOURNEY IS AGREED BEFORE THE JOURNEY BEGINS. 11. THE AUTHORITIES AND CONDITIONS CONTAINED HEREIN MAY BE REVIEWED AT ANY TIME TIME. THESE CONDITIONS MUST BE DISPLAYED WITHIN THE VEHICLE NOTE: OP.8402107. (2) MOGANEDI PK ID NO 6411175738080. (3) DISTRICT: JOHANNESBURG. POSTAL ADDRESS: 354 EXT 2 TOKOZA, KATLEHONG, KATLEHONG, 1426. (4) NEW APPLICATION. (5) 1 X 4 PASSENGERS. (6) THE CONVEYANCE OF TAXI PASSENGERS. (7) AUTHORITY: THE CONVEYANCE OF A METERED TAXI SERVICE: NATIONAL ROUTE CODE: POAPD POURT CODE: BOARD ROUTE CODE: 8966231 DESTINATION: TO ANY WHERE IN THE REPUBLIC OF SOUTH AFRICA. (THIS MUST BE IN ACCORDANCE WITH APPLICATION MADE BEFORE THE GAUTENG PROVINCIAL REGULATORY ENTITY. ORIGIN: THE OPERATOR ISALLOWED TO PICK UP SHALL USE OR TAMBO INTERNATIONAL

AIRPORT IN THE GAUTENG PROVINCE AS THE RANKING/PARKING/HOLDING FACILITY DESCRIPTION:MY STAND FOR HIRE AT A RANK AS DEFINED ABOVE AND IS AVAILABLE TIME TABLE :NOT APPLICABLE SERVICE CONDITIONS IMPOSED BY THE GAUTENG PROVINCIAL ENTITY: 1. THIS OPERATING LICENSE IS SUBJECT TO ALL PROVISIONS OF THE NATIONALLAND TRANSPORT ACT 05 OF 2009, THE NATIONAL LAND TRANSPORT REGULATIONS OF2009 , THE REGULATIONS OF GAUTENG PUBLIC TRANSPORT REGULATORY ENTITY OF 2011, NATIONAL ROAD TRAFFIC ACT 93 OF 1996 , REGULATIONS IN TERMS OF THE NATIONAL ROAD TRAFFIC ACT, 1996 AND ALL THE BY -LAWS RELEVANT TO THE LOCAL AUTHORITIES WHERE THE OPERATOR OPERATES. 2. A VALID CERTIFICATE OF FITNESS (COF) MUST BE SUBMITTED TO THE GAUTENG PROVINCIAL REGULATORY ENTITY, ON AN ANNUAL BASIS THAT IS, ONE YEAR FROM DATE OF ISSUE. A VALID CERTIFICATE OF FITNESS (COF) MUST BE SUBMITTED TO THE GAUTENG PROVINCIAL REGULATORY ENTITY, ON AN ANNUAL BASIS THAT IS, ONE YEAR FROM DATE OF ISSUE.
 THE DISTINGUISHING MARK ISSUED WITH THE OPERATING LICENCE MUST BE DISPLAYED ON THE VEHICLE AT ALL TIMES IN THE MANNER PRESCRIBED
 A.6. THE OPERATOR ALLOWED TO OPERATE A PUBLIC TRANSPORT SERVICE BY MEANS OF MOTOR VEHICLE IS DESIGNED, OR LAWFULLY ADAPTED, IN COMPLIANCE WITH THE NATIONAL ROAD TRAFFIC ACT, (ACT93 OF 1996), TO CARRY FEWER THAN (05) SEATED PERSONS, INCLUDING THE DRIVER, WHERE THAT VEHICLE:
 (A) IS AVAILABLE FOR HIRE BY HAILING, BY TELEPHONE OR OTHERWISE;
 (B) MAY STAND FOR HIRE AT A RANK AS DEFINED ABOVE; AND
 (C) IS EQUIPPED WITH A SEALED METER CALIBRATED TO THE SPECIFIC VEHICLE IN USE, IN GOOD WORKING ORDER, FOR THE PURPOSE OF DETERMINING THE FARE PAYABLE
 METERED TAXIS MAY LEAVE THEIR DEFINED AREAS OF OPERATING IF: THE YARY THE SAME PASSENGERS TO AND FROM THEIR DESTINATIONS OF OR IF
 THE VEHICLE MUST BE MARKED IN THE PRESCRIBED MANNER.
 THE VEHICLE THAT WAS APPROVED FOR THE OPERATIONS SHALL NOT BE ALTERED WITHOUT THE GAUTENG PROVINCIAL REGULATORY ENTITYS APPROVAL.
 A METERET TAXI MAY BE OPERATED AT A FARE NOT DETERMINED BY THE METER IF THE FARE FOR THE PARTICULAR JOURNEY IS AGREED BEFORE THE JOURNEY BEGINS .
 THE AUTHORITY AND CONDITIONS CONTAINED HEREIN MY BE REVEIWED AT ANY TIME NOTE: THESE CONDITIONS MUST BE DISPLAYED WITHIN THE VEHICLE AT ALL TIMES
 THE VEHICLE THAT WAS APPROVED FOR THE OPERATIONS MAY NOT BE ALTERED
 MAT STARE FOR THE PARTICULAR JOURNEY IS AGREED BEFORE THE JOURNEY BEGINS .
 THE AUTHORITY AND CONDITIONS CONTAINED HEREIN MY BE REVIEWED AT ANY TIME
 METERET TAXI MAY BE OPERATED AT A FARE DETEREMINED BY THE METER IF THE FARE FOR THE PARTICULAR JOURNEY IS AGREED BEFORE THE JOURNEY BEGINS .
 THE VEHICLE THAT WAS APPROVED FOR THE OPERATIO NOTE: THESE CONDITIONS MUST BE DISPLAYED WITHIN THE VEHICLE OP.8402108. (2) MOTLOUNG MS ID NO 6106295408081. (3) DISTRICT: JOHANNESBURG. POSTAL ADDRESS: PO BOX 848, GEORGE TOWN, GERMISTON, 1403 (4) NEW APPLICATION. (5) 1 X 4 PASSENGERS. (6) THE CONVEYANCE OF TAXI PASSENGERS. (7) AUTHORITY: THE CONVEYANCE OF A METERED TAXI SERVICE: NATIONAL ROUTE CODE: BOARD ROUTE CODE: 1401. BOARD ROUTE CODE: 8962938 DESTINATION: TO ANY WHERE IN THE REPUBLIC OF SOUTH AFRICA. (THIS MUST BE IN ACCORDANCE WITH APPLICATION MADE BEFORE THE GAUTENG PROVINCIAL REGULATORY ENTITY. ORIGIN: THE OPERATOR ISALLOWED TO PICK UP FROM GERMINSTON TAXI RANK AND KNOX STREET EKURHULENI AS THE RANKING/PARKING/HOLDING FACILITY DESCRIPTION :MY STAND FOR HIRE AT A RANK AS DEFINED ABOVE AND IS AVAILABLE TIME TABLE :NOT APPL. TIME TABLE :NOT APPL. SERVICE CONDITIONS IMPOSED BY THE GAUTENG PROVINCIAL ENTITY: 1. THIS OPERATING LICENSE IS SUBJECT TO ALL PROVISIONS OF THE NATIONALLAND TRANSPORT ACT 05 OF 2009, THE NATIONAL LAND TRANSPORT REGULATIONS OF 2009, THE REGULATIONS OF GAUTENG PUBLIC TRANSPORT REGULATORY ENTITY OF 2011, NATIONAL ROAD TRAFFIC ACT 93 OF 1996, REGULATIONS IN TERMS OF THE NATIONAL ROAD TRAFFIC ACT, 1996 AND ALL THE BY -LAWS RELEVANT TO THE LOCAL AUTHORITIES WHERE THE OPERATOR OPERATES. 2. A VALID CERTIFICATE OF FITNESS (COF) MUST BE SUBMITTED TO THE GAUTENG PROVINCIAL REGULATORY ENTITY, ON AN ANNUAL BASIS THAT IS, ONE YEAR FROM DATE OF ISSUE. OF ISSUE. OF ISSUE. 3. THE DISTINGUISHING MARK ISSUED WITH THE OPERATING LICENCE MUST BE DISPLAYED ON THE VEHICLE AT ALL TIMES IN THE MANNER PRESCRIBED 4.6. THE OPERATOR ALLOWED TO OPERATE A PUBLIC TRANSPORT SERVICE BY MEANS OF MOTOR VEHICLE IS DESIGNED, OR LAWFULLY ADAPTED, IN COMPLIANCE WITH THE NATIONAL ROAD TRAFFIC ACT, (ACT93 OF 1996), TO CARRY FEWER THAN (05) SEATED PERSONS, INCLUDING THE DRIVER, WHERE THAT VEHICLE: (A) IS AVAILABLE FOR HIRE BY HAILING, BY TELEPHONE OR OTHERWISE; (B) MAY STAND FOR HIRE AT A RANK AS DEFINED ABOVE; AND (C) IS EQUIPPED WITH A SEALED METER CALIBRATED TO THE SPECIFIC VEHICLE IN USE, IN GOOD WORKING ORDER, FOR THE PURPOSE OF DETERMINING THE FARE PAYABLE 7. METERED TAXIS MAY LEAVE THEIR DEFINED AREAS OF OPERATING IF: > THEY CARRY THE SAME PASSENGERS TO AND FROM THEIR DESTINATIONS OF OR IF > THE TAXI RETURNS EMPTY.

> THE TAXI RETURNS EMPTY.

8. THE VEHICLE MUST BE MARKED IN THE PRESCRIBED MANNER. 9.THE VEHICLE THAT WAS APPROVED FOR THE OPERATIONS SHALL NOT BE ALTERED WITHOUT THE GAUTENG PROVINCIAL REGULATORY ENTITYS APPROVAL. WITHOUT THE GAUTENG PROVINCIAL REGULATORY ENTITYS APPROVAL. 10.A METERET TAXI MAY BE OPERATED AT A FARE NOT DETERMINED BY THE METER IF THE FARE FOR THE PARTICULAR JOURNEY IS AGREED BEFORE THE JOURNEY BEGINS. 9.THE AUTHORITY AND CONDITIONS CONTAINED HEREIN MY BE REVEIWED AT ANY TIME NOTE: THESE CONDITIONS MUST BE DISPLAYED WITHIN THE VEHICLE AT ALL TIMES 9. THE VEHICLE THAT WAS APPROVED FOR THE OPERATIONS MAY NOT BE ALTERED WITHOUT BOARD'S APPROVAL. 10. A METERED TAXI MAY BE OPERATED AT A FARE DETEREMINED BY THE METER IF THE FARE FOR THE PARTICULAR JOURNEY IS AGREED BEFORE THE JOURNEY BEGINS. 11. THE AUTHORITIES AND CONDITIONS CONTAINED HEREIN MAY BE REVIEWED AT ANY TIME. TIME. THESE CONDITIONS MUST BE DISPLAYED WITHIN THE VEHICLE NOTE: OP.8402109. (2) MADUMO RS ID NO 7103026101084. (3) DISTRICT: JOHANNESBURG. POSTAL ADDRESS: E44 ORMONDE VIEW ESTATE, NASREC ROAD, ORMONDE, 2091. (4) NEW APPLICATION. (5) 1 X 4 PASSENGERS. (6) THE CONVEYANCE OF TAXI PASSENGERS. (7) AUTHORITY: THE CONVEYANCE OF A METERED TAXI SERVICE: NATIONAL ROUTE CODE: POADD ROUTE CODE: BOARD ROUTE CODE: 8954788 DESTINATION: TO ANY WHERE IN THE REPUBLIC OF SOUTH AFRICA. (THIS MUST BE IN ACCORDANCE WITH APPLICATION MADE BEFORE THE GAUTENG PROVINCIAL REGULATORY ENTITY ORIGIN: THE OPERATOR ISALLOWED TO PICK UP FROM ANYWHERE IN JHB USE CORNER HARISON & COMMIISSIONER STREET TAXI RANK IN GAUTENG PROVINCE AT RANKING DESCRIPTION: MY STAND FOR HIRE AT A RANK AS DEFINED ABOVE AND IS AVAILABLE TIME TABLE : NOT APPLICABLE DESCRIPTION:MY STAND FOR HIRE AT A RANK AS DEFINED ABOVE AND IS AVAILABLE TIME TABLE :NOT APPLICABLE SERVICE CONDITIONS IMPOSED BY THE GAUTENG PROVINCIAL ENTITY: 1. THIS OPERATING LICENSE IS SUBJECT TO ALL PROVISIONS OF THE NATIONALLAND TRANSPORT ACT 05 OF 2009, THE NATIONAL LAND TRANSPORT REGULATIONS OF2009 ,THE REGULATIONS OF GAUTENG PUBLIC TRANSPORT REGULATORY ENTITY OF 2011,NATIONAL ROAD TRAFFIC ACT 93 OF 1996, REGULATIONS IN TERMS OF THE NATIONAL ROAD TRAFFIC ACT,1996 AND ALL THE BY -LAWS RELEVANT TO THE LOCAL AUTHORITIES WHERE THE OPERATOR OPERATES. 2. A VALID CERTIFICATE OF FITNESS (COF) MUST BE SUBMITTED TO THE GAUTENG PROVINCIAL REGULATORY ENTITY,ON AN ANNUAL BASIS THAT IS,ONE YEAR FROM DATE OF ISSUE. OF ISSUE OF ISSUE. 3. THE DISTINGUISHING MARK ISSUED WITH THE OPERATING LICENCE MUST BE DISPLAYED ON THE VEHICLE AT ALL TIMES IN THE MANNER PRESCRIBED 4.6. THE OPERATOR ALLOWED TO OPERATE A PUBLIC TRANSPORT SERVICE BY MEANS OF MOTOR VEHICLE IS DESIGNED, OR LAWFULLY ADAPTED, IN COMPLIANCE WITH THE NATIONAL ROAD TRAFFIC ACT, (ACT93 OF 1996), TO CARRY FEWER THAN (05) SEATED PERSONS, INCLUDING THE DRIVER, WHERE THAT VEHICLE: (A) IS AVAILABLE FOR HIRE BY HAILING, BY TELEPHONE OR OTHERWISE; (B) MAY STAND FOR HIRE AT A RANK AS DEFINED ABOVE; AND (C) IS EQUIPPED WITH A SEALED METER CALIBRATED TO THE SPECIFIC VEHICLE IN USE, IN GOOD WORKING ORDER, FOR THE PURPOSE OF DETERMINING THE FARE PAYABLE 7. METERED TAXIS MAY LEAVE THEIR DEFINED AREAS OF OPERATING IF: > THEY CARRY THE SAME PASSENGERS TO AND FROM THEIR DESTINATIONS OF OR IF > THE TAXI RETURNS EMPTY. > THEY CARRY THE SAME PASSENGERS TO AND FROM THEIR DESTINATIONS OF OR IF
> THE TAXI RETURNS EMPTY.
8. THE VEHICLE MUST BE MARKED IN THE PRESCRIBED MANNER.
9. THE VEHICLE THAT WAS APPROVED FOR THE OPERATIONS SHALL NOT BE ALTERED
WITHOUT THE GAUTENG PROVINCIAL REGULATORY ENTITYS APPROVAL.
10. A METERET TAXI MAY BE OPERATED AT A FARE NOT DETERMINED BY THE METER IF
THE FARE FOR THE PARTICULAR JOURNEY IS AGREED BEFORE THE JOURNEY BEGINS .
9. THE AUTHORITY AND CONDITIONS CONTAINED HEREIN MY BE REVEIWED AT ANY TIME
NOTE: THESE CONDITIONS MUST BE DISPLAYED WITHIN THE VEHICLE AT ALL TIMES
9. THE VEHICLE THAT WAS APPROVED FOR THE OPERATIONS MAY NOT BE ALTERED
WITHOUT BOARD'S APPROVAL.
10. A METERED TAXI MAY BE OPERATED AT A FARE DETEREMINED BY THE METER IF
THE FARE FOR THE PARTICULAR JOURNEY IS AGREED BEFORE THE JOURNEY BEGINS.
11. THE AUTHORITIES AND CONDITIONS CONTAINED HEREIN MAY BE REVIEWED AT ANY TIME ŤĪME. THESE CONDITIONS MUST BE DISPLAYED WITHIN THE VEHICLE NOTE: OP.8402110. (2) TLOU M ID NO 8510115712085. (3) DISTRICT: JOHANNESBURG. POSTAL ADDRESS: UNIT 34 ACORN VILLAGE, 385 KENT AVENUE, RANDBURG, 2194. (4) NEW APPLICATION. (5) 1 X 6 PASSENGERS. (6) THE CONVEYANCE OF TAXI PASSENGERS. (7) AUTHORITY: THE CONVEYANCE OF A METERED TAXI SERVICE: NATIONAL ROUTE CODE: BOARD ROUTE CODE: 2005121 BOARD ROUTE CODE: 8965121 DESTINATION: TO ANY WHERE IN THE REPUBLIC OF SOUTH AFRICA. (THIS MUST BE IN ACCORDANCE WITH APPLICATION MADE BEFORE THE GAUTENG PROVINCIAL REGULATORY ENTITY ORIGIN: THE OPERATOR ISALLOWED TO PICK UP FROM ANYWHERE IN JHB USE CORNER

RISSIK STREET AND COMMISSIONRT IN GAUTENG PROVINCE DESCRIPTION:MY STAND FOR HIRE AT A RANK AS DEFINED ABOVE AND IS AVAILABLE TIME TABLE :NOT APPLICABLE SERVICE CONDITIONS IMPOSED BY THE GAUTENG PROVINCIAL ENTITY: 1. THIS OPERATING LICENSE IS SUBJECT TO ALL PROVISIONS OF THE NATIONALLAND TRANSPORT ACT 05 OF 2009, THE NATIONAL LAND TRANSPORT REGULATIONS OF2009 ,THE REGULATIONS OF GAUTENG PUBLIC TRANSPORT REGULATORY ENTITY OF 2011,NATIONAL ROAD TRAFFIC ACT 93 OF 1996 ,REGULATIONS IN TERMS OF THE NATIONAL ROAD TRAFFIC ACT,1996 AND ALL THE BY -LAWS RELEVANT TO THE LOCAL AUTHORITIES WHERE THE OPERATOR OPERATES. 2. A VALID CERTIFICATE OF FITNESS (COF) MUST BE SUBMITTED TO THE GAUTENG PROVINCIAL REGULATORY ENTITY,ON AN ANNUAL BASIS THAT IS,ONE YEAR FROM DATE OF ISSUE. RISSIK STREET AND COMMISSIONRT IN GAUTENG PROVINCE PROVINCIAL REGULATORY ENTITY, ON AN ANNUAL BASIS THAT IS, ONE YEAR FROM DATE OF ISSUE. 3. THE DISTINGUISHING MARK ISSUED WITH THE OPERATING LICENCE MUST BE DISPLAYED ON THE VEHICLE AT ALL TIMES IN THE MANNER PRESCRIBED 4.6. THE OPERATOR ALLOWED TO OPERATE A PUBLIC TRANSPORT SERVICE BY MEANS OF MOTOR VEHICLE IS DESIGNED, OR LAWFULLY ADAPTED, IN COMPLIANCE WITH THE NATIONAL ROAD TRAFFIC ACT, (ACT93 OF 1996), TO CARRY FEWER THAN (05) SEATED PERSONS, INCLUDING THE DRIVER, WHERE THAT VEHICLE: (A) IS AVAILABLE FOR HIRE BY HAILING, BY TELEPHONE OR OTHERWISE; (B) MAY STAND FOR HIRE AT A RANK AS DEFINED ABOVE; AND (C) IS EQUIPPED WITH A SEALED METER CALIBRATED TO THE SPECIFIC VEHICLE IN USE, IN GOOD WORKING ORDER, FOR THE PURPOSE OF DETERMINING THE FARE PAYABLE 7. METERED TAXIS MAY LEAVE THEIR DEFINED AREAS OF OPERATING IF: > THEY CARRY THE SAME PASSENGERS TO AND FROM THEIR DESTINATIONS OF OR IF > THE TAXI RETURNS EMPTY. > THEY CARRY THE SAME PASSENGERS TO AND FROM THEIR DESTINATIONS OF OR IF
> THE TAXI RETURNS EMPTY.
8. THE VEHICLE MUST BE MARKED IN THE PRESCRIBED MANNER.
9.THE VEHICLE THAT WAS APPROVED FOR THE OPERATIONS SHALL NOT BE ALTERED
WITHOUT THE GAUTENG PROVINCIAL REGULATORY ENTITYS APPROVAL.
10.A METERET TAXI MAY BE OPERATED AT A FARE NOT DETERMINED BY THE METER IF
THE FARE FOR THE PARTICULAR JOURNEY IS AGREED BEFORE THE JOURNEY BEGINS .
9.THE AUTHORITY AND CONDITIONS CONTAINED HEREIN MY BE REVEIWED AT ANY TIME
NOTE: THESE CONDITIONS MUST BE DISPLAYED WITHIN THE VEHICLE AT ALL TIMES
9. THE VEHICLE THAT WAS APPROVED FOR THE OPERATIONS MAY NOT BE ALTERED
WITHOUT BOARD'S APPROVAL.
10. A METERED TAXI MAY BE OPERATED AT A FARE DETERMINED BY THE METER IF
THE FARE FOR THE PARTICULAR JOURNEY IS AGREED BEFORE THE JOURNEY BEGINS.
11. THE AUTHORITIES AND CONDITIONS CONTAINED HEREIN MAY BE REVIEWED AT ANY TIME. THESE CONDITIONS MUST BE DISPLAYED WITHIN THE VEHICLE NOTE: OP.8402111. (2) MACHETHE MC ID NO 8608145622082. (3) DISTRICT: JOHANNESBURG. POSTAL ADDRESS: 4997 TERATA STREET, WINDMILL PARK EXT 9, BOKSBURG, 1471. (4) NEW APPLICATION. (5) 1 X 4 PASSENGERS. (6) THE CONVEYANCE OF TAXI PASSENGERS. (7) AUTHORITY: THE CONVEYANCE OF A METERED TAXI SERVICE: NATIONAL ROUTE CODE: BOARD ROUTE CODE: 8954788 DESTINATION: TO ANY WHERE IN THE REPUBLIC OF SOUTH AFRICA. (THIS MUST BE IN ACCORDANCE WITH APPLICATION MADE BEFORE THE GAUTENG PROVINCIAL REGULATORY ENTITY. ORIGIN: THE OPERATOR ISALLOWED TO PICK UP FROM ANYWHERE IN JHB USE CORNER HARISON & COMMIISSIONER STREET TAXI RANK IN GAUTENG PROVINCE AT RANKING DESCRIPTION: MY STAND FOR HIRE AT A RANK AS DEFINED ABOVE AND IS AVAILABLE TIME TABLE : NOT APPLICABLE SERVICE CONDITIONS IMPOSED BY THE GAUTENG PROVINCIAL ENTITY: 1. THIS OPERATING LICENSE IS SUBJECT TO ALL PROVISIONS OF THE NATIONALLAND TRANSPORT ACT 05 OF 2009, THE NATIONAL LAND TRANSPORT REGULATIONS OF2009 , THE REGULATIONS OF GAUTENG PUBLIC TRANSPORT REGULATORY ENTITY OF 2011, NATIONAL ROAD TRAFFIC ACT 93 OF 1996 , REGULATIONS IN TERMS OF THE NATIONAL ROAD TRAFFIC ACT, 1996 AND ALL THE BY -LAWS RELEVANT TO THE LOCAL AUTHORITIES WHERE THE OPERATOR OPERATES. 2. A VALID CERTIFICATE OF FITNESS (COF) MUST BE SUBMITTED TO THE GAUTENG PROVINCIAL REGULATORY ENTITY, ON AN ANNUAL BASIS THAT IS, ONE YEAR FROM DATE OF ISSUE. ENTITY. PROVINCIAL REGULATORY ENTITY, ON AN ANNUAL BASIS THAT IS, ONE YEAR FROM DATE OF ISSUE.
3. THE DISTINGUISHING MARK ISSUED WITH THE OPERATING LICENCE MUST BE DISPLAYED ON THE VEHICLE AT ALL TIMES IN THE MANNER PRESCRIBED
4.6. THE OPERATOR ALLOWED TO OPERATE A PUBLIC TRANSPORT SERVICE BY MEANS OF MOTOR VEHICLE IS DESIGNED, OR LAWFULLY ADAPTED, IN COMPLIANCE WITH THE NATIONAL ROAD TRAFFIC ACT, (ACT93 OF 1996), TO CARRY FEWER THAN (05) SEATED PERSONS, INCLUDING THE DRIVER, WHERE THAT VEHICLE:
(A) IS AVAILABLE FOR HIRE BY HAILING, BY TELEPHONE OR OTHERWISE;
(B) MAY STAND FOR HIRE AT A RANK AS DEFINED ABOVE; AND
(C) IS EQUIPPED WITH A SEALED METER CALIBRATED TO THE SPECIFIC VEHICLE IN USE, IN GOOD WORKING ORDER, FOR THE PURPOSE OF DETERMINING THE FARE PAYABLE
7. METERED TAXIS MAY LEAVE THEIR DEFINED AREAS OF OPERATING IF:
> THEY CARRY THE SAME PASSENGERS TO AND FROM THEIR DESTINATIONS OF OR IF

THE TAXI RETURNS EMPTY.

8. THE VEHICLE MUST BE MARKED IN THE PRESCRIBED MANNER. 9.THE VEHICLE THAT WAS APPROVED FOR THE OPERATIONS SHALL NOT BE ALTERED WITHOUT THE GAUTENG PROVINCIAL REGULATORY ENTITYS APPROVAL. 10.A METERET TAXI MAY BE OPERATED AT A FARE NOT DETERMINED BY THE METER IF THE FARE FOR THE PARTICULAR JOURNEY IS AGREED BEFORE THE JOURNEY BEGINS . 9.THE AUTHORITY AND CONDITIONS CONTAINED HEREIN MY BE REVEIWED AT ANY TIME NOTE: THESE CONDITIONS MUST BE DISPLAYED WITHIN THE VEHICLE AT ALL TIMES 9. THE VEHICLE THAT WAS APPROVED FOR THE OPERATIONS MAY NOT BE ALTERED WITHOUT BOARD'S APPROVAL. 10. A METERED TAXI MAY BE OPERATED AT A FARE DETEREMINED BY THE METER IF THE FARE FOR THE PARTICULAR JOURNEY IS AGREED BEFORE THE JOURNEY BEGINS. 11. THE AUTHORITIES AND CONDITIONS CONTAINED HEREIN MAY BE REVIEWED AT ANY TIME.

TIME.

THESE CONDITIONS MUST BE DISPLAYED WITHIN THE VEHICLE NOTE:

from/van : 2015/06/29 from/van : b221 to/tot :
to/tot : 2015/06/29 b221 OP.8402020. (2) MODUPI SS ID NO 5909185278089. (3) DISTRICT: JOHANNESBURG. POSTAL ADDRESS: 45 JASSAT ROAD, GERMITSTON, JOHANNESBURG, 1401. (4) NEW APPLICATION. (5) 1 X 4 PASSENGERS. (6) THE CONVEYANCE OF TAXI PASSENGERS. (7) AUTHORITY: THE CONVEYANCE OF A METERED TAXI SERVICE: NATIONAL ROUTE CODE: BOARD POUTE CODE: 8050001 BOARD ROUTE CODE: 8959021 DESTINATION: TO ANY WHERE IN THE REPUBLIC OF SOUTH AFRICA.(THIS MUST BE IN ACCORDANCE WITH APPLICATION MADE BEFORE THE GAUTENG PROVINCIAL REGULATORY ENTITY. ORIGIN: THE OPERATOR ISALLOWED TO PICK UP FROM ANYWHERE IN JHB USE CORNER KRUIS AND MAIN STREET IN JHOHANNESBURG IN GAUTENG PROVINCE DESCRIPTION: MY STAND FOR HIRE AT A RANK AS DEFINED ABOVE AND IS AVAILABLE DESCRIPTION:MY STAND FOR HIRE AT A RANK AS DEFINED ABOVE AND IS AVAILABLE TIME TABLE :NOT APPLICABLE SERVICE CONDITIONS IMPOSED BY THE GAUTENG PROVINCIAL ENTITY: 1. THIS OPERATING LICENSE IS SUBJECT TO ALL PROVISIONS OF THE NATIONALLAND TRANSPORT ACT 05 OF 2009, THE NATIONAL LAND TRANSPORT REGULATIONS OF2009 ,THE REGULATIONS OF GAUTENG PUBLIC TRANSPORT REGULATORY ENTITY OF 2011, NATIONAL ROAD TRAFFIC ACT 93 OF 1996, REGULATIONS IN TERMS OF THE NATIONAL ROAD TRAFFIC ACT, 1996 AND ALL THE BY -LAWS RELEVANT TO THE LOCAL AUTHORITIES WHERE THE OPERATOR OPERATES. 2. A VALID CERTIFICATE OF FITNESS (COF) MUST BE SUBMITTED TO THE GAUTENG PROVINCIAL REGULATORY ENTITY, ON AN ANNUAL BASIS THAT IS, ONE YEAR FROM DATE OF ISSUE PROVINCIAL REGULATORY ENTITY, ON AN ANNUAL BASIS THAT IS, ONE YEAR FROM DATE OF ISSUE.
3. THE DISTINGUISHING MARK ISSUED WITH THE OPERATING LICENCE MUST BE DISPLAYED ON THE VEHICLE AT ALL TIMES IN THE MANNER PRESCRIBED
4.6. THE OPERATOR ALLOWED TO OPERATE A PUBLIC TRANSPORT SERVICE BY MEANS OF MOTOR VEHICLE IS DESIGNED, OR LAWFULLY ADAPTED, IN COMPLIANCE WITH THE NATIONAL ROAD TRAFFIC ACT, (ACT93 OF 1996), TO CARRY FEWER THAN (05) SEATED PERSONS, INCLUDING THE DRIVER, WHERE THAT VEHICLE:
(A) IS AVAILABLE FOR HIRE BY HAILING, BY TELEPHONE OR OTHERWISE;
(B) MAY STAND FOR HIRE AT A RANK AS DEFINED ABOVE; AND
(C) IS EQUIPPED WITH A SEALED METER CALIBRATED TO THE SPECIFIC VEHICLE IN USE, IN GOOD WORKING ORDER, FOR THE PURPOSE OF DETERMINING THE FARE PAYABLE
7. METERED TAXIS MAY LEAVE THEIR DEFINED AREAS OF OPERATING IF:
> THEY CARRY THE SAME PASSENGERS TO AND FROM THEIR DESTINATIONS OF OR IF > THE TAXI RETURNS EMPTY. > THE TAXI RETURNS EMPTY.
8. THE VEHICLE MUST BE MARKED IN THE PRESCRIBED MANNER.
9.THE VEHICLE THAT WAS APPROVED FOR THE OPERATIONS SHALL NOT BE ALTERED WITHOUT THE GAUTENG PROVINCIAL REGULATORY ENTITYS APPROVAL.
10.A METERET TAXI MAY BE OPERATED AT A FARE NOT DETERMINED BY THE METER IF THE FARE FOR THE PARTICULAR JOURNEY IS AGREED BEFORE THE JOURNEY BEGINS .
9.THE AUTHORITY AND CONDITIONS CONTAINED HEREIN MY BE REVEIWED AT ANY TIME NOTE: THESE CONDITIONS MUST BE DISPLAYED WITHIN THE VEHICLE AT ALL TIMES
9. THE VEHICLE THAT WAS APPROVED FOR THE OPERATIONS MAY NOT BE ALTERED WITHOUT BOARD'S APPROVAL.
10. A METERED TAXI MAY BE OPERATED AT A FARE DETEREMINED BY THE METER IF THE FARE FOR THE PARTICULAR JOURNEY IS AGREED BEFORE THE JOURNEY BEGINS.
11. THE AUTHORITIES AND CONDITIONS CONTAINED HEREIN MAY BE REVIEWED AT ANY TIME. TIME. NOTE: THESE CONDITIONS MUST BE DISPLAYED WITHIN THE VEHICLE OP.8402063. (2) DIGAME D ID NO 8602141121082. (3) DISTRICT: JOHANNESBURG. POSTAL ADDRESS: 4328 KALINDE STREET, EXT 4, CHIAWELO, 15 (4) NEW APPLICATION. (5) 1 X 4 PASSENGERS. (6) THE CONVEYANCE OF TAXI PASSENGERS. (7) AUTHORITY: THE CONVEYANCE OF A METERED TAXI SERVICE: NATIONAL ROUTE CODE: POADD ROUTE CODE: 1818. BOARD ROUTE CODE: 8959021 DESTINATION: TO ANY WHERE IN THE REPUBLIC OF SOUTH AFRICA. (THIS MUST BE IN ACCORDANCE WITH APPLICATION MADE BEFORE THE GAUTENG PROVINCIAL REGULATORY ENTITY. ORIGIN: THE OPERATOR ISALLOWED TO PICK UP FROM ANYWHERE IN JHB USE CORNER KRUIS AND MAIN STREET IN JHOHANNESBURG IN GAUTENG PROVINCE DESCRIPTION: MY STAND FOR HIRE AT A RANK AS DEFINED ABOVE AND IS AVAILABLE TIME TABLE : NOT APPLICABLE TIME TABLE :NOT APPLICABLE SERVICE CONDITIONS IMPOSED BY THE GAUTENG PROVINCIAL ENTITY: 1. THIS OPERATING LICENSE IS SUBJECT TO ALL PROVISIONS OF THE NATIONALLAND TRANSPORT ACT 05 OF 2009, THE NATIONAL LAND TRANSPORT REGULATIONS OF2009 ,THE REGULATIONS OF GAUTENG PUBLIC TRANSPORT REGULATORY ENTITY OF 2011,NATIONAL ROAD TRAFFIC ACT 93 OF 1996, REGULATIONS IN TERMS OF THE NATIONAL ROAD TRAFFIC ACT,1996 AND ALL THE BY -LAWS RELEVANT TO THE LOCAL AUTHORITIES WHERE THE OPERATOR OPERATES. 2. A VALID CERTIFICATE OF FITNESS (COF) MUST BE SUBMITTED TO THE GAUTENG PROVINCIAL REGULATORY ENTITY,ON AN ANNUAL BASIS THAT IS,ONE YEAR FROM DATE OF ISSUE. OF ISSUE. 3. THE DISTINGUISHING MARK ISSUED WITH THE OPERATING LICENCE MUST BE

DISPLAYED ON THE VEHICLE AT ALL TIMES IN THE MANNER PRESCRIBED 4.6. THE OPERATOR ALLOWED TO OPERATE A PUBLIC TRANSPORT SERVICE BY MEANS OF MOTOR VEHICLE IS DESIGNED, OR LAWFULLY ADAPTED, IN COMPLIANCE WITH THE NATIONAL ROAD TRAFFIC ACT, (ACT93 OF 1996), TO CARRY FEWER THAN (05) SEATED PERSONS, INCLUDING THE DRIVER, WHERE THAT VEHICLE: (A) IS AVAILABLE FOR HIRE BY HAILING, BY TELEPHONE OR OTHERWISE; (B) MAY STAND FOR HIRE AT A RANK AS DEFINED ABOVE; AND (C) IS EQUIPPED WITH A SEALED METER CALIBRATED TO THE SPECIFIC VEHICLE IN USE, IN GOOD WORKING ORDER, FOR THE PURPOSE OF DETERMINING THE FARE PAYABLE 7. METERED TAXIS MAY LEAVE THEIR DEFINED AREAS OF OPERATING IF: > THEY CARRY THE SAME PASSENGERS TO AND FROM THEIR DESTINATIONS OF OR IF

THE TAXI RETURNS EMPTY. >

8. THE VEHICLE MUST BE MARKED IN THE PRESCRIBED MANNER. 9. THE VEHICLE THAT WAS APPROVED FOR THE OPERATIONS SHALL NOT BE ALTERED 8.

9. THE VEHICLE THAT WAS APPROVED FOR THE OPERATIONS SHALL NOT BE ALTERED WITHOUT THE GAUTENG PROVINCIAL REGULATORY ENTITYS APPROVAL. 10.A METERET TAXI MAY BE OPERATED AT A FARE NOT DETERMINED BY THE METER IF THE FARE FOR THE PARTICULAR JOURNEY IS AGREED BEFORE THE JOURNEY BEGINS. 9. THE AUTHORITY AND CONDITIONS CONTAINED HEREIN MY BE REVEIWED AT ANY TIME NOTE: THESE CONDITIONS MUST BE DISPLAYED WITHIN THE VEHICLE AT ALL TIMES 9. THE VEHICLE THAT WAS APPROVED FOR THE OPERATIONS MAY NOT BE ALTERED WITHOUT BOARD'S APPROVAL.

10. A METERED TAXI MAY BE OPERATED AT A FARE DETEREMINED BY THE METER IF THE FARE FOR THE PARTICULAR JOURNEY IS AGREED BEFORE THE JOURNEY BEGINS. 11. THE AUTHORITIES AND CONDITIONS CONTAINED HEREIN MAY BE REVIEWED AT ANY TIME.

NOTE: THESE CONDITIONS MUST BE DISPLAYED WITHIN THE VEHICLE STATION PROCEED TO LEYDS STREET AND TURN RIGHT INTO HARRISON STREET AND TURN LEFT INTO WOLMARANS STREET. PROCEED TO JOIN THE M1 SOUTH VIA THE SMIT STREET ON RAMP TO THE JOIN M1 SOUTH THAT CHANGE TO THE N1 TO KROONVAAL, PROCEED WITH N1 TO KROONSTAD ULTRA CITY. PROCEED WITH THE N1 TOWARDS BLOEMFONTEIN.

AL TERNATIVE ROUTE:

FROM KROONSTAD ULTRA CITY PROCEED WITH THE N1 (SOUTH) , TURN OFF AT THI TO WELKOM. FROM WELKOM PROCEED WITH THE R30 VIA VIRGINIA, THEUNISSEN , BRANDFORT TO BLOEMFONTEIN. , TURN OFF AT THE R34 AND

TO WELKOM. FROM WELKOM PROCEED WITH THE R30 VIA VIRGINIA, THEUNISSEN, AND BRANDFORT TO BLOEMFONTEIN. ENTER BLOEMFONTEIN VIA NELSON MANDELA DRIVE AND PROCEED TO TURN RIGHT TO PARFITT AVENUE PROCEED TO TURN LEFT AT HORAK STREET AND THEREAFTER TO TURN RIGHT INTO BETOGER STREET TO THE BLOEMFONTEIN TOURISM CENTRE.PROCEED TO TURN LEFT INTO PARK ROAD TO TURN RIGHT INTO PRESIDENT BOSHOF STREET AND THE N1 TO COLESBERG, CONTINUE WITH N8 TO NOUPOORT, CONTINUE WITH N8 TO MIDDELBURG, CONTINUE VIA N10 TO CRADOCK AND COOKHOUSE, CONTINUE WITH N10 AND JOIN N2 TO PORT ELIZABETH. RETURN ROUTE: VIA THE SAME ROUTE, IN THE OPPOSITE DIRECTION. ROUTE NO. 4: PRETORIA TO EAST LONDON (VIA QUEENSTOWN) PRETORIA STATION VIA PAUL KRUGER STREET TO ANDRIES STREET, FROM HERE PROCEEDS TO EEUFEES ROAD AND TURN RIGHT TO THE ON RAMP TO THE BEN SCHOEMAN MOTORWAY TOWARDS MIDRAND. PROCEED TO THE MIDRAND STAR STOP. PROCEED WITH THE M1 TO THE SMIT STREET OFF RAMP AND TURN LEFT INTO SMIT STREET AND PROCEED UNTIL TURNING RIGHT INTO HARRISON STREET AND PROCEED TO TURN LEFT AT LEYDS STREET TO JOHANNESBURG PARK STATION.FROM JOHANNESBURG PARK STATION PROCEED TO LEYDS STREET AND TURN RIGHT INTO HARRISON STREET AND TURN LEFT INTO WOLMARANS STREET. PROCEED TO JOIN THE M1 SOUTH VIA THE SMIT STREET ON RAMP TO THE JOIN M1 SOUTH THAT CHANGE TO THE N1 TO KROONVAAL, PROCEED WITH N1 TO KROONSTAD ULTRA CITY. PROCEED WITH THE N1 TOWARDS BLOEMFONTEIN. AL TERNATIVE ROUTE: FROM KROONSTAD ULTRA CITY PROCEED WITH THE N1 TOWARDS BLOEMFONTEIN.

FROM KROONSTAD ULTRA CITY PROCEED WITH THE N1 (SOUTH), TURN OFF AT THE R34 TO WELKOM. FROM WELKOM PROCEED WITH THE R30 VIA VIRGINIA, THEUNISSEN, AND BRANDFORT TO BLOEMFONTEIN.

TO WELKOM. FROM WELKOM PROCEED WITH THE R30 VIA VIRGINIA, THEONISSEN, AND BRANDFORT TO BLOEMFONTEIN. ENTER BLOEMFONTEIN VIA NELSON MANDELA DRIVE AND PROCEED TO TURN RIGHT TO PARFITT AVENUE PROCEED TO TURN LEFT AT HORAK STREET AND THEREAFTER TO TURN RIGHT INTO BETOGER STREET TO THE BLOEMFONTEIN TOURISM CENTRE. PROCEED TO TURN LEFT INTO PARK ROAD TO TURN RIGHT INTO PRESIDENT BOSHOF STREET AND JOIN THE N1. PROCEED TO AND JOIN THE N6 TO QUEENSTOWN, VIA REDDERSBURG, SMITHFIELD,ROUXVILLE, ALIWAL NORTH AND JAMESTOWN . AT QUEENSTOWN PROCEED INTO CATHCART ROAD, TURN LEFT INTO ROBINSON ROAD, TURN LEFT INTO SHEPSTONE ROAD TO QUEENSTOWN STATION. FROM QUEENSTOWN STATION PROCEED VIA N6 TO CATHCART, STUTTERHEIM, KING WILLIAMS TOWN AND EAST LONDON. RETURN ROUTE: VIA THE SAME ROUTE, IN THE OPPOSITE DIRECTION. ROUTE 5: PRETORIA TO EAST LONDON (VIA FORT BEAUFORT) PRETORIA STATION VIA PAUL KRUGER STREET TO ANDRIES STREET, FROM HERE PROCEEDS TO EEUFEES ROAD AND TURN RIGHT TO THE ON RAMP TO THE BEN SCHOEMAN MOTORWAY TOWARDS MIDRAND. PROCEED TO THE MIDRAND STAR STOP. PROCEED WITH THE M1 TO THE SMIT STREET OFF RAMP AND TURN LEFT INTO SMIT STREET AND PROCEED UNTIL TURNING RIGHT INTO HARRISON STREET AND PROCEED TO TURN LEFT AT LEYDS STREET TO JOHANNESBURG PARK STATION. FROM JOHANNESBURG PARK STATION PROCEED TO LEYDS STREET AND TURN RIGHT INTO HARRISON STREET AND AND TURN LEFT INTO WOLMARANS STREET. PROCEED TO JOIN THE M1 SOUTH VIA THE SMIT STREET ON RAMP TO THE JOIN M1 SOUTH THAT CHANGE TO THE N1 TO

KROONVAAL, PROCEED WITH N1 TO KROONSTAD ULTRA CITY. PROCEED WITH THE N1 TOWARDS BLOEMFONTEIN. AL TERNATIVE ROUTE: FROM KROONSTAD ULTRA CITY PROCEED WITH THE N1 (SOUTH), TURN OFF AT THE R34 TO WELKOM. FROM WELKOM PROCEED WITH THE R30 VIA VIRGINIA, THEUNISSEN, AND BRANDFORT TO BLOEMFONTEIN. TURN OFF AT THE R34

TO WELKOM. FROM WELKOM PROCEED WITH THE RAY DUSTAIN, TOWN OF RAY AND RANDFORT TO BLOEMFONTEIN. BRANDFORT TO BLOEMFONTEIN. ENTER BLOEMFONTEIN VIA NELSON MANDELA DRIVE AND PROCEED TO TURN RIGHT TO PARFITT AVENUE PROCEED TO TURN LEFT AT HORAK STREET AND THEREAFTER TO TURN RIGHT INTO BETOGER STREET TO THE BLOEMFONTEIN TOURISM CENTRE. PROCEED TO TURN LEFT INTO PARK ROAD TO TURN RIGHT INTO PRESIDENT BOSHOF STREET AND JOIN THE NI. PROCEED TO AND JOIN THE N6 TO QUEENSTOWN, VIA REDDERSBURG, SMITHFIELD,ROUXVILLE, ALIWAL NORTH AND JAMESTOWN . AT QUEENSTOWN PROCEED INTO CATHCART ROAD, TURN LEFT INTO ROBINSON ROAD, TURN LEFT INTO SHEPSTONE ROAD TO QUEENSTOWN STATION. FROM QUEENSTOWN STATION PROCEED AND TURN RIGHT INTO CATHCART ROAD, TURN LEFT INTO ROBINSON ROAD AND RIGHT INTO ROBERTSON ROAD AND RIGHT INTO CATHCART ROAD AND LEFT INTO SUBPSTONE ROAD TO QUEENS DRIVE AND TURN LEFT INTO SHEPSTONE ROAD AND RIGHT INTO ROBERTSON ROAD AND RIGHT INTO CATHCART ROAD AND LEFT INTO VOORTREKKER ROAD. TURN LEFT AT JUNCTION AND PROCEED ON THE R67 TO WHITTLESEA, THROUGH SETMOUR, TO FORT BEAUFORT BUS RANK AND TO ALICE UNIVERSITY OF FORT HARE, CONTINUE VIA R63 TO KING WILLIAMS TOWN AND CONTINUE VIA N2 TO EAST LONDON. RETURN ROUTE: VIA THE SAME ROUTE, IN THE OPPOSITE DIRECTION. ROUTE: VIA THE SAME ROUTE, IN THE OPPOSITE DIRECTION. ROUTE: VIA THE SAME ROUTE, IN THE OPPOSITE DIRECTION. ROUTE: VIA THE SAME ROUTE, IN THE OPPOSITE DIRECTION. ROUTE: VIA THE SAME ROUTE, IN THE OPPOSITE DIRECTIONN STREET AND PROCEED UNTIL TURNING RIGHT INTO HARTSON STREET AND PROCEED ON THE HE SMIT STREET ON JOHANNESBURG PARK STATION. FROM JOHANNESBURG PARK STATION PROCEED TO LEYDS STREET AND TURN RIGHT INTO HARRISON STREET AND PROCEED ONTIL TURNING RIGHT INTO HARRISON STREET AND PROCEED TO TURN LEFT AT LEYDS STREET TO JOHANNESBURG PARK STATION. FROM JOHANNESBURG PARK STATION PROCEED TO LEYDS STREET. AND TURN RIGHT INTO MARANS STREET AND TURN LEFT INTO WOLMARAMS STREET. PROCEED TO JOIN THE M1 SOUTH VIA THE SMIT STREET ON RAMP TO THE JOIN M1 TOURISM CENTRE

STREET AND THEREAFTER TO TURN RIGHT INTO BEFOGER STREET TO THE BLOEMFONTEIN TOURISM CENTRE. RETURN ROUTE: VIA THE SAME ROUTE, IN THE OPPOSITE DIRECTION. ROUTE 7: PRETORIA TO BLOEMFONTEIN (VIA KLERKSDORP) PRETORIA STATION VIA PAUL KRUGER STREET TO ANDRIES STREET, FROM HERE PROCEEDS TO EEUFEES ROAD AND TURN RIGHT TO THE ON RAMP TO THE BEN SCHOEMAN MOTORWAY TOWARDS MIDRAND. PROCEED TO THE MIDRAND STAR STOP. PROCEED WITH THE M1 TO THE SMIT STREET OFF RAMP AND TURN LEFT INTO SMIT STREET AND PROCEED UNTIL TURNING RIGHT INTO HARRISON STREET AND PROCEED TO TURN LEFT AT LEYDS STREET TO JOHANNESBURG PARK STATION. FROM JOHANNESBURG PARK STATION PROCEED TO LEYDS STREET AND TURN RIGHT INTO HARRISON STREET AND TURN LEFT INTO WOLMARANS STREET.PROCEED TO JOIN THE M1 SOUTH VIA THE SMIT STREET ON RAMP TO THE JOIN M1 SOUTH, CONTINUE UNTIL N12, CONTINUE WITH N12 TO POTCHEFSTROOM, AT JENNY'S, CONTINUE VIA N12 TO STILFONTEIN, CONTINUE VIA N12 TO KLERKSDORP AND STOP AT FLAMWOOD WALK, CONTINUE VIA R30 TO ORKNEY, CONTINUE VIA R30 TO BOTHAVILLE, CONTINUE VIA R30 TO WELKOM, FROM WELKOM CINTINUE WITH THE R30 VIA VIRGINIA, THEUNISSEN , AND BRANDFORT TO BLOEMFONTEIN.ENTER BLOEMFONTEIN VIA NELSON MANDELA DRIVE AND PROCEED TO TURN RIGHT TO PARFITT AVENUE PROCEED TO TURN LEFT AT HORAK STREET AND THEREAFTER TO TURN RIGHT INTO BETOGER STREET TO THE BLOEMFONTEIN TOURISM CENTRE. CENTRE

THEREAFTER TO TURN RIGHT INTO BETOGER STREET TO THE BLOEMFONTEIN TOURISM CENTRE. RETURN ROUTE: VIA THE SAME ROUTE, IN THE OPPOSITE DIRECTION. ROUTE 8: PRETORIA TO KNYSNA (VIA BLOEMFONTEIN) PRETORIA STATION VIA PAUL KRUGER STREET TO ANDRIES STREET, FROM HERE PROCEEDS TO EEUFEES ROAD AND TURN RIGHT TO THE ON RAMP TO THE BEN SCHOEMAN MOTORWAY TOWARDS MIDRAND. PROCEED TO THE MIDRAND STAR STOP. PROCEED WITH THE M1 TO THE SMIT STREET OFF RAMP AND TURN LEFT INTO SMIT STREET AND PROCEED UNTIL TURNING RIGHT INTO HARRISON STREET AND PROCEED TO TURN LEFT AT LEYDS STREET TO JOHANNESBURG PARK STATION. FROM JOHANNESBURG PARK STATION PROCEED TO LEYDS STREET AND TURN RIGHT INTO HARRISON STREET AND TURN LEFT INTO WOLMARANS STREET. PROCEED TO JOIN THE M1 SOUTH VIA THE SMIT STREET ON RAMP TO THE JOIN M1 SOUTH, CONTINUE UNTIL N12, CONTINUE WITH N12 TO POTCHEFSTROOM, STOP AT JENNY'S. PROCEED WITH N12 TO KLERKSDORP AND STOP AT FLAMWOOD WALK. PROCEED ON N12 TO WOLMARANSSTAD, STOP AT TOTAL GARAGE.PROCEED ON N12 TO BLOEMHOF, STOP AT EXCEL TOPSTOP. PROCEED ON N12 TO WARRENTON, STOP AT BURGER MOTORS. PROCEED WITH N12 TO KIMBERLY SHELL ULTRA CITY.PROCEED ON 12 TO KIMBERLEY, STOP AT INFORMATION CENTRE BUS PARKING. ROUTE 9: PRETORIA KNYSNA (VIA KIMBERELY) PRETORIA STATION VIA PAUL KRUGER STREET TO ANDRIES STREET, FROM HERE PROCEEDS TO EEUFEES ROAD AND TURN RIGHT TO THE ON RAMP TO THE BEN SCHOEMAN MOTORWAY TOWARDS MIDRAND. PROCEED TO THE MIDRAND STAR STOP. PROCEED WITH THE M1 TO THE SMIT STREET OFF RAMP AND TURN LEFT INTO SMIT STREET AND

PROCEED UNTIL TURNING RIGHT INTO HARRISON STREET AND PROCEED TO TURN LEFT AT LEYDS STREET TO JOHANNESBURG PARK STATION. FROM JOHANNESBURG PARK STATION PROCEED TO LEYDS STREET AND TURN RIGHT INTO HARRISON STREET AND TURN LEFT INTO WOLMARANS STREET. PROCEED TO JOIN THE M1 SOUTH VIA THE SMIT STREET ON RAMP TO THE JOIN M1 SOUTH, CONTINUE UNTIL N12, CONTINUE WITH N12 TO POTCHEFSTROOM, STOP AT JENNY'S. PROCEED WITH N12 TO KLERKSDORP AND STOP AT FLAMWOOD WALK. PROCEED ON N12 TO WOLMARANSSTAD, STOP AT TOTAL GARAGE.PROCEED ON N12 TO BLOEMHOF, STOP AT EXCEL TOPSTOP. PROCEED ON N12 TO TO WARRENTON, STOP AT BURGER MOTORS. PROCEED WITH N12 TO KIMBERLY SHELL ULTRA CITY. PROCEED N12 TO KIMBERLEY,STOP AT INFORMATION CENTRE BUS PARKING. PROCEED WITH N12 TO HOPETOWN,AND STOP AT CALTEX GARAGE.TURN ONTO N12 TOWARDS VICTORIA WEST, STOP AT MIRAGE GARAGE.PROCEED WITH N1 TO THREE SISTERS, CONTINUE TO SHELL ULTRA CITY, THREE SISTERS. PROCEED BACK TO N1 TOWARDS BEAUFORT WEST, CONTINUE AND TURN RIGHT INTO TOTAL GARAGE, CONTINUE VIA N12 TO DE RUST, CONTINUE WITH N12 TO OUDSHOORN, CONTINUE WITH R328 TO MOSSEL BAY, CONTINUE WITH N2/N12 TO GEORGE, CONTINUE WITH N12/N2 TO WILDERNESS, SEDGEFIELD AND KNYSNA. RETURN ROUTE: VIA THE SAME ROUTE, IN THE OPPOSITE DIRECTION. PROCEED WITH N12 TO HOPETOWN,AND STOP AT CALTEX GARAGE.TURN ONTO N12 TOWARDS VICTORIA WEST, STOP AT MIRAGE GARAGE.PROCEED WITH N1 TO THREE SISTERS, CONTINUE TO SHELL ULTRA CITY, THREE SISTERS. PROCEED BACK TO N1 TOWARDS VICTORIA WEST, STOP AT MIRAGE GARAGE.PROCEED WITH N12/N2 TO WILDERNESS, SEDGEFIELD AND KNYSNA. RETURN ROUTE: VIA THE SAME ROUTE, IN THE OPPOSITE DIRECTION. PROCEED WITH N12 TO HOPETOWN,AND STOP AT CALTEX GARAGE.TURN ONTO N12 TOWARDS VICTORIA WEST, CONTINUE WITH N12 TO OUDSHOORN, CONTINUE WITH N328 TO MOSSEL BAY, CONTINUE WITH N2/N12 TO GEORGE, CONTINUE WITH N328 TO MOSSEL BAY, CONTINUE WITH N2/N12 TO GEORGE, CONTINUE WITH N12/N2 TO WILDERNESS, SEDGEFIELD AND KNYSNA. RETURN ROUTE: VIA THE SAME ROUTE, IN THE OPPOSITE DIRECTION. SISTERS, CONTINUE TO SHELL ULTRA CITY, THREE SISTERS, PROCEED BACK TO NI TOWARDS BEAUSORT WEST, CONTINUE ALTY, THREE SISTERS, PROCEED BACK TO NI UNA BL DO, DE ONST. CONTINUE TO DE ONST. DE DENSES, SEDERIEL AND KITH NE, MILT OF OUDSHOORN, CONTINUE VITA R328 TO MILDERNESS, SEDERFIELD AND KMYSNA. RETURN ROUTE: VIA THE SAME ROUTE, IN THE OFPOSITE DIRECTION. ROUTE 10: PRETORIA TO DURBAND, VIA VERENNIGHOJ PRETORIA STATION VIA PAUL KRUGER STREET TO ANDRIES STREET, FOM HERE FROCEEDS TO ERUFFES ROAD AND TURN RIGHT TO THE ON RAMP TO THE BEN SCHOMAN MOTORWAY TOWARDS HIDRARD, PROCEED TO THE MIDRAMD STAR STOP PROCEED WITH THE OTHER SHIT STREET OFF AGAM AND TURN RIGHT TO THE ON RAMP TO THE BEN SCHOMAN MOTORWAY TOWARDS HIDRARD, PROCEED TO THE MIDRAMD STAR STOP PROCEED WITH THE OTHER SHIT STREET OFF AGAM AND TURN RIGHT INTO SMIT STREET AND TRACETONS UNDERSTREET TO JOHANNESBURG PARK STATION FROM JOHANNESEURG PARK STATION PROCEED TO LEYDS STREET AND TURN RIGHT INTO HARRISON STREET AND TURN LEFT INTO MUMARANS STREET, PROCEED TO JOIN THE MI SOUTH VIA THE SMITTSTREET ON RAMP TO THE JOIN MI, CONTINUE WITH MI WHICH CHANGET TO RS TO VERTSANTIZEURG VIA VILLIES, WARDEN HARRISON RAMD TURN RIGHT AT VICTORIA STREET AND TURN LEFT INTO MUMARANS STREET. PROCEED TO JOIN THE MI SOUTH VIA THE SMITTSTREET UNTO RITERED UNTIL THE FOROEEDS TO SEUFFES COAD AND TURN RIGHT AT VICTORIA STREET AND LEFT AT GOND CHANNES INTO DURBAN RAMD AND FROCEED TO DS., CONTINUE IN A N3 TO FINTOWN AND DURBAN. RETURN ROTE: VII THE AMME ROUTE, IN THE OPPOSITE DIRECTION. ROUTE 11: PRETORIA TO DURBAN REGET FROETED TO THE DERSCHOCKED WITH FETORIA STATION VIA PAUL KRUGER STREET TO ANDRIES STREET, FROM HERE FROCEEDS TO SEUFFES ROAD AND TURN RIGHT TO THE ON RAMP TO THE BEN SCHOCKAN MOTORWAY TOWARDS HIDRARD, FROCEED TO THE NICHARD STARE STOP. FROCEED WITH FETORIA STATION VIA PAUL KRUGER STREET TO ANDRIES STREET, FROM HERE FROCEEDS TO SEUFFES ROAD AND TURN RIGHT TO THE ON RAMP TO THE BEN SCHOCKAN MOTORY TOWARDS HIDRARD, ROUTE, INTO HARRISTEN AND FUNCHESEN ROUTE, INTO HERE FROCEED

MOTORWAY TOWARDS MIDRAND. PROCEED TO THE MIDRAND STAR STOP.PROCEED WITH THE M1 TO THE SMIT STREET OFF RAMP AND TURN LEFT INTO SMIT STREET AND PROCEED RN ROUTE: VIA THE SAME ROUTE, IN THE OPPOSITE DIRECTION TURN LEFT AT LEYDS STREET TO JOHANNESBURG PARK STATION. FROM JOHANNESBURG PARK STATION PROCEED TO LEYDS STREET AND TURN RIGHT INTO HARRISON STREET AND TURN LEFT INTO WOLMARANS STREET. PROCEED TO JOIN THE M1 SOUTH VIA THE SMIT STREET ON RAMP TO THE JOIN M1, CONTINUE WITH M1,UNTIL IT JOINS N3, CONTINUE VIA N17 TO BRAKPAN, CONTINUE TO SPRINGS, CONTINUE VIA N17 TO LEANDRA, SECUNDA, BETHAL, ERMELO, CONTINUE VIA N11 TO VOLKSRUST, CONTINUE VIA N11 TO NEWCASTLE, CONTINUE VIA N11 LADYSMITH, CONTINUE VIA N11 TILL JOINS N3, CONTINUE TO ESCOURT, CONTINUE VIA N3 TO PIETERMARITZBURG, CONTINUE INTO PIETERMARITZBURG VIA CHARTTERTON ROAD AND TURN RIGHT AT VICTORIA STREET AND LEFT AT COMMERCIAL ROAD VIA THE PREMIER CALTEX GARAGE. FROM HERE PROCEED UNTIL THE ROAD CHANGES INTO DURBAN ROAD AND PROCEED TO N3, CONTINUE VIA N3 LEFT AT COMMERCIAL ROAD VIA THE PERMIRE CALTER CARDET FROM HERE PROCEED UNTLL THE ROAD CHANGES INTO DURBAN ROAD AND PROCEED TO N3, CONTINUE VIA N3 BOUTE 14' PRETORIA TO BULTERNORTH (VIA N3) PROCEEDS TO ERUFERS ADD AND TURN RIGHT TO THE MERET, PROM HERE PROCEEDS TO REUTERS FOAD AND TURN RIGHT TO THE MERET, PROM HERE PROCEED UNTLL TURNING RIGHT HOTO HARRISON STREET AND PROCEED TO TURN LEFT THE MI TO THE SMIT STREET OFF RAMP AND TURN LEFT INTO SMIT STREET AND PROCEED UNTLL TURNING RIGHT HOTO HARRISON STREET AND PROCEED TO TURN LEFT AT LEVIS STREET TO JOHANNESPURG PARK STATION. FROM JOHANNESBURG PARK TURN LEFT INTO WOLMARANS STREET. PROCEED TO JOHN THE MI BOUTH VIA THE SMIT STREET ON RAMP TO THE JOIN M1, CONTINUE WITH M1, CONTINUE WITH M2 UNTLL' THE MERT TON COLED INTO THE MICRANY STREET. PROCEED TO JOIN THE MI BOUTH VIA THE SMIT STREET ON RAMP TO THE JOIN M1, CONTINUE WITH M1, CONTINUE WITH M2 UNTLL' AT VICTORIES FROMET TO JOHANNESPURG PARK STREET ON RAMP TO THE JOIN M1, CONTINUE WITH M1, CONTINUE MITH M2 UNTLL' STREET ON RAMP TO THE JOIN M1, CONTINUE WITH M1, CONTINUE MITH M2 UNTLL' STREET ON RAMP TO THE JOIN M1, CONTINUE WITH M1, CONTINUE MITH M2 UNTLL' STREET ON RAMP TO THE JOIN M2 TO CONTINUE WITH M1, CONTINUE MITH M2 UNTLL' STREET ON RAMP TO THE JOIN M2 TO CONTINUE WITH M2 CONTINUE TO THE TO UNTLL'S STREET TO JOIN M2 TO CONTINUE WITH M1, CONTINUE WITH M3 UNTLL' STREET AND FORCEED INTO PIETEMAARITZBURG VIA CHARTERINO ROAD AND THE M2 TO UNTLL'S TAR TOWARDS KOKSTAD.PROCEED TO JOIN THE M2 ADD TO THE TUNNING WICHTON, TAR M1, M1, CONTINUE WITH M2 CONTON THE M2 TO THE TUNNING STREET AND FORCEED TO UNTLL'ET INTO PIETE ROAD AND THE M2 TO THE STREET STREET AND TOWARDS KOKSTAD.PROCEED TO JON THE M2 ADD TO THE M2 TO THE STREET AND TOWARDS MICHTON FIGHT TOWARDS TO THE M2 TO THE STREET STREET TOWARDS MICHTON THE STREET TO AND THE M2 TOWARDS STREET. STREET TOWARDS MICHTON THE STREET TO AND THE M2 ADD TO THE M2 ADD STREET TOWARDS MICHTON TOWARDS AND AND THE M3 ADD THE M3 ADD TOWNERS STREET. STREET AND PROCEED INTO PIETEMAARI TO DURBAN. ROUTE 14: PRETORIA TO BUTTERWORTH (VIA N3)

VIA THE PREMIER CALTEX GARAGE. FROM HERE PROCEED UNTIL THE ROAD CHANGES INTO DURBAN ROAD AND TURN RIGHT TO JOIN ALEXANDRA ROAD AND PROCEED WITH THE R56 VIA LXOPO TO THE MZIMKULU TAXI RANK. FROM HERE PROCEED TO JOIN THE N2 AND TO THE T-JUNCTION AND TURN RIGHT TOWARDS KOKSTAD. IN KOKSTAD PROCEED OVER THE RAILWAY LINES AND TURN LEFT INTO FIRST ROAD AND PROCEED TO THE TRAIN STATION. FROM KOKSTAD THE ROUTE SPLITS INTO: (A) TO UMTATA: FROM KOKSTAD PROCEED TO THE N2 AND TURN RIGHT TO UMTATA STATION VIA MT. AYLIFF,MT.FRERE,QUMBU TO TSOLO. AT THE TSOLO JUNCTION, TURN RIGHT TOWARDS TSOLO. FROM TSOLO RETURN TO THE N2,TURN RIGHT AT THE JUNCTION AND PROCEED TO UMTATA. EXTENSION: FROM UMTATA PROCEED WITHE THE R61 TO PORT ST. JOHNS AND RETURN.

- RETURN.
- (B) TO LUSIKISIKI: FROM KOKSTAD PROCEED TO THE N2, TURN RIGHT AND PROCEED FOR ABOUT 15KM. TURN LEFT AT BROOKS NEK AND PROCEED VIA MUGUSHENI AND FLAGSTAFF TO LUSIKISIKI.
- (C) TO MATATIELE AND/OR MT FLETCHER: FROM KOKSTAD PROCEED WITH THE R56 TO

(C) TO MATATIELE AND/OR MT FLETCHER: FROM KOKSTAD PROCEED WITH THE R56 TO MATATIELE AND MT. FLETCHER.
RETURN ROUTE: VIA THE SAME ROUTE, IN THE OPPOSITE DIRECTION.
ROUTE 17: PRETORIA TO IDUTYWA (VIA N1)
PRETORIA STATION VIA PAUL KRUGER STREET TO ANDRIES STREET, FROM HERE PROCEED TO EEUFEES ROAD AND TURN RIGHT TO THE RAMP TO THE BEN SCHOEMAN MOTORWAY TOWARDS MIDRAND. PROCEED TO THE MIDRAND STAR STOP. PROCEED WITH THE M1 TO TO THE SMIT STREET OFF RAMP AND TURN LEFT INTO SMIT STREET AND PROCEED UNTIL TURNING RIGHT INTO HARRISON STREET AND PROCEED TO TURN LEFT AT LEYDS STREET TO JOHANNESBURG PARK STATION. FROM JOHANNESBURG PARK STATION PROCEED TO LEYDS STREET AND TURN RIGHT INTO HARRISON STREET AND TURN LEFT INTO WOLMARANS STREET. PROCEED TO JOIN THE M1 SOUTH VIA THE SMIT STREET ON RAMP TO THE JOIN M1 SOUTH THAT CHANGE TO THE N1 TO KROONVAAL, PROCEED WITH N1 TO KROONSTAD ULTRA CITY. FROM KROONSTAD PROCEED WITH THE N1 TO BLOEMFONTEIN. ALTERNATIVE ROUTE: ALTERNATIVE ROUTE: FROM KROONSTAD ULTRA CITY PROCEED WITH THE N1 (SOUTH), TURN OFF AT THE R34

FROM KROONSTAD ULTRA CITY PROCEED WITH THE N1 (SOUTH), TURN OFF AT THE R34 TO WELKOM. FROM WELKOM PROCEED WITH THE R30 VIA VIRGINIA, THEUNISSEN, AND BRANDFORT TO BLOEMFONTE IN.ENTER BLOEMFONTEIN VIA NELSON MANDELA DRIVE AND PROCEED TO TURN RIGHT INTO PARFITT AVENUE, TURN LEFT INTO ATT HORAK STREET AND TURN AND TURN RIGHT INTO BETOGER STREET TO THE BLOEMFONTEIN TOURISM CENTRE. PROCEED WITH BETOGER STREET, TURN LEFT INTO PARK ROAD, TURN RIGHT INTO PRESIDENT BOSHOF STREET (R706) AND PROCEED TO JOIN THE N1 (SOUTH). PROCEED TO AND JOIN THE N6 TO QUEENSTOWN, VIA REDDERSBURG, SMITHFIELD, ROUXVILLE, ALIWAL NORTH AND JAMESTOWN . AT QUEENSTOWN PROCEED INTO CATHCART ROAD, TURN LEFT INTO ROBINSON ROAD, TURN LEFT INTO SHEPSTONE ROAD TO QUEENSTOWN STATION. FROM QUEENSTOWN STATION PROCEED AND TURN INTO QUEENS DRIVE, TURN RIGHT INTO GRIFFITHS ROAD, TURN LEFT INTO CATHCART ROAD (N6), PROCEED UNTIL 15KM OUTSIDE QUEENSTOWN AND TURN LEFT ONTO THE R61 TOWARDS UMTATA. FROM HERE THE ROUTE SPLITS INTO: (A) TO UMTATA: FROM HERE PROCEED VIA QAMATA, COFIMVABA, NABOKWE, ENGCOBO AND

TO UMTATA: FROM HERE PROCEED VIA QAMATA, COFIMVABA, NABOKWE, ENGCOBO AND COGHLAN TO UMTATA. (A)

(B) EXTENSION: FROM UMTATA PROCEED WITH THE R61 TO PORT ST. JOHNS AND RETURN TO UMTATA.

(B) EXTENSION: FROM UMTATA PROCEED WITH THE R61 TO PORT ST. JOHNS AND RETURN TO UMTATA.
(C) TO IDUTYWA: FROM HERE PROCEED VIA QAMATA, COFIMVABA, TSOMO AND NQAMAKWE TO JOIN THE N2 TOWARDS BUTTERWORTH AND IDUTWYA.
(D) TO MQUANDULI: FROM HERE PROCEED VIA QAMATA, COFIMVABA, TSOMO AND NQAMAKWE, JOIN THE N2 TOWARDS BUTTERWORTH AND IDUTWYA TO MQANDULI.
RETURN ROUTE: VIA THE SAME ROUTE, IN THE OPPOSITE DIRECTION.
ROUTE 18: PRETORIA TO CAPE TOWN (VIA BLOEMFONTEIN)
FORWARD ROUTE: VIA RETURN ROUTE ROUTE, IN OPPOSITE DIRECTION.
RETURN ROUTE: VIA RETURN ROUTE ROUTE, IN OPPOSITE DIRECTION.
RETURN ROUTE: VIA RETURN ROUTE ROUTE, IN OPPOSITE DIRECTION.
RETURN ROUTE: VIA RETURN ROUTE ROUTE, IN OPPOSITE DIRECTION.
RETURN ROUTE: VIA RETURN ROUTE ROUTE, IN OPOSITE DIRECTION.
RETURN ROUTE: ON ASTAION TURN RIGHT INTO OLD MARINE ROAD, TURN LEFT
INTO CIVIC ROAD. RIGHT INTO HERTZOG BOUKLEVARD, LEFT INTO OSWALD PIROW,
PROCEEDS ON THE N1 TO BELLVILLE. TUM LEFT ON DURBAN ROAD OFF-RAMP. TURN
LEFT INTO MISPEL ROAD (BELLVILLE STOP). FROM HERE RETURN TO THE N1 TILL
EXIT 55. CONTINUE ON R45 MAIN ROAD, TURN RIGHT INTO HARDFORD ROAD, THAN
LEFT INTO STATION ROAD (STOPPING POINT PAARL STATION). FROM HERE PROCEED
RIGHT INTO LOUWSLANE ROAD.PROCEED OVER STOP UNTIL R45 MAIN ROAD. TUM LEFT
AND PROCEED TO N1 TO WORCESTER. TURN INTO ULTRA CITY WORCESTER (STOPPING
POINT). PROCEED MONT LEFT INTO SHELL ULTRA CITY WORCESTER (STOPPING
POINT). PROCEED NON LEFT INTO SHALL ULTRA CITY (STOPPING POINT). PROCEED
BACK TO N1 TOWARDS BEAUFORT WEST. ENTER BEAUFORT WEST AND TURN RIGHT INTO
SHELL ULTRA CITY IN THREE SISTERS (STOPPING POINT). PROCEED WITH N1 TO
RIGHT INTO CALTEX SERVICE STATION (STOPPING POINT). PROCEED WITH N1 TO
RIGHT INTO CALTEX SERVICE STATION (STOPPING POINT). PROCEED WITH N1 TO
RIGHT INTO CALTEX SERVICE STATION RIGHT INTO SHELL U

No. 38964 59

STATE WAY AND PROCEED TO BUITEN STREET. STOP AT TRANSLUX OFFICE IN BUITEN STREET (STOPPING POINT). PROCEED TO MCBETH STREET. TURN LEFT INTO MCBETH STREET AND PROCEED WITH R710. TURN LEFT ONTO N1 AND PROCEED TO KROONSTAD. TAKE EDENVILLE OFF-RAMP TO KROONSTAD ULTRA CITY (STOPPING POINT). PROCEED WITH N1 TO JOHANNESBURG.TAKE SMITH STREET OFF-RAMP. PROCEED DOWN SMITH STREET, TURN LEFT AT ROBOT. PROCEED TO SECOND ROBOT AND TURN RIGHT INTO WOLMARAN STREET. PROCEED DOWN PROCEED DOWN WOLMARAN STREET TO JOHANNESBURG PARK CITY STATION (STOPPING POINT). TURN RIGHT BACK INTO SMITH STREET. TAKE OFF-RAMP BACK TO N1. PROCEED TO MIDRAND. STOP AT STARSTOP EGOLI GARAGE (STOPPING POINT). PROCEED WITH N1 TO PRETORIA. STOPPING POINT AT STATION. SMITH STREET. TAKE OFF-RAMP BACK TO NI. PROCEED TO MIDRAND. STOP AT STARSTOP EGOLI GARAGE (STOPPING POINT). PROCEED WITH NI TO PRETORIA.
 STOPPING POINT AT STATION.
 ROUTE 19: PRETORIA TO CAPE TOWN (VIA KIMBERELY)
 FORWARD ROUTE: CAPE TOWN CAPE TOWN (VIA KIMBERELY)
 FORWARD ROUTE: CAPE TOWN CAPE TOWN STATION TURN RIGHT INTO OLD MARINE ROAD, RETURN ROUTE: CAPE TOWN CAPE TOWN STATION TURN RIGHT INTO OLD MARINE ROAD, URN LEFT INTO CIVIC ROAD. RIGHT INTO HERIZOG BOUKLEVARD, LEFT INTO OSWALD PIROW, PROCEEDS ON THE NI TO BELLVILLE. TUM LETT ON DURBAN ROAD OFF-RAMP.
 TURN LEFT INTO MISPEL ROAD (BELVVILLE STOP). FROM HERE RETURN TO THE NI TILL EXIT 55. CONTINUE ON R45 MAIN ROAD, TURN RIGHT INTO HARDFORD ROAD, THAN LEFT INTO STATION ROAD (STOPPING POINT PAARL STATION). FROM HERE
 FROCEED RIGHT INTO LOUWSLAME ROAD, PROCEED OVER STOP UNTIL R45 MAIN ROAD.
 TUM LEFT INTO KOK KYK MOTORS GARAGE (STOPPING POINT). PROCEED ON NI TO LAINGSBURG. IN LAINGSBURG TURN LEFT INTO SHELL ULTRA CITY WORCESTER (STOPPING POINT). PROCEED BACK TO NI TOWARDSTOWS RIVER. IN TOWN STOP AT ING SATURD TO TOTAL GARAGE (STOPPING POINT). PROCEED ON NI TO LAINGSBURG. IN LAINGSBURG TURN LEFT INTO SHELL ULTRA CITY (STOPPING POINT).
 FROCEED BACK TO NI TOWARDS BEAUFORT WEST. ENTER BEAUFORT WEST AND TURN RIGHT INTO SHELL ULTRA CITY IN THREE SISTERS (STOPPING POINT). TURN ONTO NI2 TOWARDS VICTORIA WEST. IN VICTORIA WEST STOP AT MIRAGE GARAGE (STOPPING POINT). PROCEED WITH N12 TO HOPETOWN. ENTER HOPETOWN AND STOP AT CALTEX GARAGE (STOPPING POINT). PROCEED N11 TO KARRENTON AND STOP AT CALTEX GARAGE (STOPPING POINT). PROCEED NI1 TO KARRENTON AND STOP AT CALTEX GARAGE (STOPPING POINT). PROCEED NI12 TO BLOEMHOF. ENTER BLOEMHOF AND STOP AT EXCEL TOPSTOP (STOPPING POINT). PROCEED WITH N12 TO SHELL ULTRA CITY (STOPPING POINT). PROCEED NI12 TO KARRENTON ENTER MARRENTON AND STOP AT ENTRE BUS PARKING (STOPPING POINT). PROCEED ON N12 TO MOLMARANSSTAD. ENTER WOLMAR ROUTE (C) ALTERNATIVE ROUTE: RUSTENBURG, (ALTERNATIVE RUSTENBURG (), ALTERNATIVE ROUTE: CARLTONVILLE MINES (ALTERNATIVE WESTERN AREA MINES),

(D) ALTEKNATIVE ROUTE: CARLTONVILLE MINES (ALTERNATIVE WESTERN AREA MINES), CARLENTONVILLE, OBELHOLZER, WESTONARIA, KRUGERSDORP, LUIPAARDSVLEI, ROODEPOORT, JOHANNESBURG CONTINUE AS PER ROUTE.
 PROCEED TO LEYDS STREET AND TURN RIGHT INTO HARRISON STREET AND TURN LEFT INTO WOLMARANS STREET. PROCEED TO JOIN THE M1 SOUTH VIA THE SMIT STREET ON RAMP TO THE JOIN M1 SOUTH THAT CHANGE TO THE N1 TO KROONVAAL, PROCEED WITH N1 TO KROONSTAD ULTRA CITY. FROM KROONSTAD PROCEED WITH THE N1 TO BLOEMFONTEIN.
 ALTERNATIVE POUTE.

ALTERNATIVE ROUTE: FROM KROONSTAD ULTRA CITY PROCEED WITH THE N1 (SOUTH), TURN OFF AT THE R34

FROM KROONSTAD ULTRA CITY PROCEED WITH THE N1 (SOUTH), TURN OFF AT THE R34 TO WELKOM. FROM WELKOM PROCEED WITH THE R30 VIA VIRGINIA, THEUNISSEN, AND BRANDFORT TO BLOEMFONTE IN.ENTER BLOEMFONTEIN VIA NELSON MANDELA DRIVE AND PROCEED TO TURN RIGHT INTO PARFITT AVENUE, TURN LEFT INTO ATT HORAK STREET AND TURN RIGHT INTO BETOGER STREET TO THE BLOEMFONTEIN TOURISM CENTRE. PROCEED WITH BETOGER STREET, TURN LEFT INTO PARK ROAD, TURN RIGHT INTO PRESIDENT BOSHOF STREET (R706) AND PROCEED TO JOIN THE N1 (SOUTH). PROCEED TO AND JOIN THE N6 TO QUEENSTOWN, VIA REDDERSBURG, SMITHFIELD,ROUXVILLE, ALIWAL NORTH AND JAMESTOWN . AT QUEENSTOWN PROCEED INTO CATHCART ROAD, TURN LEFT INTO ROBINSON ROAD, TURN LEFT INTO SHEPSTONE ROAD TO QUEENSTOWN STATION. FROM QUEENSTOWN STATION PROCEED AND TURN INTO QUEENS DRIVE, TURN RIGHT INTO GRIFFITHS ROAD, TURN LEFT INTO CATHCART ROAD (N6), PROCEED UNTIL 15KM OUTSIDE QUEENSTOWN AND TURN LEFT ONTO THE R61 TOWARDS UMTATA. FROM HERE THE ROUTE SPLITS INTO: (A) TO UMTATA: FROM HERE PROCEED VIA QAMATA,COFIMVABA,NOBOKWE,NGCOBO, AND COGHLAN TO UMTATA.

(B) EXTENSION: FROM UMTATA PROCEED WITH THE R61 TO PORT ST. JOHNS AND RETURN TO UMTATA.

RETURN TO UMTATA. (C) TO IDUTYWA: FROM HERE PROCEED VIA QAMATA, COFIMVABA, TSOMO AND NQAMAKWE TO JOIN THE N2 TOWARDS BUTTERWORTH AND IDUTWYA. (D) TO MQUANDULI: FROM HERE PROCEED VIA QAMATA, COFIMVABA, TSOMO AND NQAMAKWE TO JOIN THE N2 TOWARDS BUTTERWORTH AND IDUTWYA TO MQANDULI. ROUTE 21: JOHANNESBURG TO QUEENSTOWN (VIA N1)

JOHANNEBURG PARK STATION A) ALTERNATIVE ROUTE: GERMISTON, JOHANNESBURG, CONTINUE AS PER ROUTE. B) ALTERNATIVE ROUTE: OAKMOOR, GERMISTON, JOHANNESBUR, CONTINUE AS PER ROUTE.

PROCEED TO LEYDS STREET AND TURN RIGHT INTO HARRISON STREET AND TURN LEFT INTO WOLMARANS STREET. PROCEED TO JOIN THE M1 SOUTH VIA THE SMIT STREET ON RAMP TO THE JOIN M1 SOUTH THAT CHANGE TO THE N1 TO KROONVAAL, PROCEED WITH N1 TO KROONSTAD ULTRA CITY. PROCEED WITH THE N1 TOWARDS BLOEMFONTEIN. PROCEED WITH ALTERNATIVE ROUTE:

FROM KROONSTAD ULTRA CITY PROCEED WITH THE N1 (SOUTH), TURN OFF AT THE R34 TO WELKOM. FROM WELKOM PROCEED WITH THE R30 VIA VIRGINIA, THEUNISSEN, AND BRANDFORT TO BLOEMFONTEIN.

BRANDFORT TO BLOEMFONTEIN. ENTER BLOEMFONTEIN VIA NELSON MANDELA DRIVE AND PROCEED TO TURN RIGHT TO PARFITT AVENUE PROCEED TO TURN LEFT AT HORAK STREET AND THEREAFTER TO TURN RIGHT INTO BETOGER STREET TO THE BLOEMFONTEIN TOURISM CENTRE. PROCEED TO TURN LEFT INTO PARK ROAD TO TURN RIGHT INTO PRESIDENT BOSHOF STREET AND JOIN THE N1. PROCEED TO AND JOIN THE N6 TO QUEENSTOWN, VIA REDDERSBURG, SMITHFIELD, ROUXVILLE, ALIWAL NORTH AND JAMESTOWN . AT QUEENSTOWN PROCEED INTO CATHCART ROAD, TURN LEFT INTO ROBINSON ROAD, TURN LEFT INTO SHEPSTONE ROAD TO QUEENSTOWN STATION RETURN ROUTE: VIA THE SAME ROUTE, IN THE OPPOSITE DIRECTION. ROUTE 22: FROM JOHANNESBUR TO LADYGREY JOHANNESBURG PARK STATION A) ALTERNATIVE ROUTE: GERMISTON, JOHANNESBURG, CONTINUE AS PER ROUTE. B) ALTERNATIVE ROUTE: OAKMOOR, GERMISTON, JOHANNESBURG, CONTINUE AS PER ROUTE.

ROUTE

ROUTE. PROCEED TO LEYDS STREET AND TURN RIGHT INTO HARRISON STREET AND TURN LEFT INTO WOLMARANS STREET. PROCEED TO JOIN THE M1 SOUTH VIA THE SMIT STREET ON RAMP TO THE JOIN M1, CONTINUE WITH M1 WHICH CHANGE TO R82 TO VEREENIGING, AL TERNATIVE ROUTE: FROM VEREENIGING CONTINUE VIA R42 TO N1, CONTINUE VIA N1 TO KROONSTAD ULTRA CITY, CONTINUE VIA N1/R76 TO STEUNSRUS, CONTINUE VIA R720/R70 TO SENEKAL, CONTINUE AS PER ROUTE, CONTINUE VIA R82/R57 TO HEILBRON, CONTINUE VIA R57 TO PETRUS STEYN, CONTINUE VIA R707 TO LINDLEY, CONTINUE VIA R707 TILL IT JOINS N5 TO SENEKAL, CONTINUE VIA R707 TO MARQUARD, CONTINUE VIA R708 TO CLOCOLAN, CONTINUE VIA R26 TO LADY BRAND, CONTINUE VIA R26/N8/R26 TO HOBHOUSE, CONTINUE VIA R26 TO WEPENER, CONTINUE VIA R26/R726 TO ZASTRON, CONTINUE R726 TO DONDOLA, WALAZA, CONTINUE VIA R726/R392 TO STERKSPRUIT, CONTINUE ON R392 VIA SILINDENE, BAMBO, MACFARLANE, MEYI, BLUEGUMS TO HERCHELL, CONTINUE VIA R392/R58, TAKE BRUMMER STREET INTO LADY GREY. RETURN ROUTE: VIA THE SAME ROUTE, IN THE OPPOSITE DIRECTION ROUTE 23: JOHANNESBURG TO STERKSPRUIT JOHANNESBURG PARK STATION

DOHANNESBURG PARK STATION A) ALTERNATIVE ROUTE: GERMISTON, JOHANNESBURG, CONTINUE AS PER ROUTE. B) ALTERNATIVE ROUTE: OAKMOOR, GERMISTON, JOHANNESBURG, CONTINUE AS PER ROUTE.

PROCEED TO LEYDS STREET AND TURN RIGHT INTO HARRISON STREET AND TURN LEFT INTO WOLMARANS STREET. PROCEED TO JOIN THE M1 SOUTH VIA THE SMIT STREET ON RAMP TO THE JOIN M1, CONTINUE WITH M1 WHICH CHANGE TO R82 TO VEREENIGING, AL TERNATIVE ROUTE:

AL TERNATIVE ROUTE: FROM VEREENIGING CONTINUE VIA R42 TO N1, CONTINUE VIA N1 TO KROONSTAD ULTRA CITY, CONTINUE VIA N1/R76 TO STEUNSRUS, CONTINUE VIA R720/R70 TO SENEKAL, CONTINUE AS PER ROUTE, CONTINUE VIA R82/R57 TO HEILBRON, CONTINUE VIA R57 TO PETRUS STEYN, CONTINUE VIA R707 TO LINDLEY, CONTINUE VIA R707 TILL IT JOINS N5 TO SENEKAL, CONTINUE VIA R707 TO MARQUARD, CONTINUE VIA R708 TO CLOCOLAN, CONTINUE VIA R26 TO LADY BRAND, CONTINUE VIA R26/N8/R26 TO HOBHOUSE, CONTINUE VIA R26 TO WEPENER, CONTINUE VIA R26/R726 TO ZASTRON, CONTINUE R726 TO DONDOLA, WALAZA, CONTINUE VIA R726/R392 TO STERKSPRUIT. ROUTE 24: JOHANNESBURG TO MTHATA (VIA TUGELA) JOHANNEBURG PARK STATION A) ALTERNATIVE ROUTE: GERMISTON, JOHANNESBURG, CONTINUE AS PER ROUTE. B) ALTERNATIVE ROUTE: OAKMOOR, GERMISTON, JOHANNESBURG, CONTINUE AS PER ROUTE.

ROUTE

ROUTE. C) ALTERNATIVE ROUTE: RUSTENBUIRG, (ALTERNATIVE RUSTENBURG MINES), JOHANNESBURG, CONTINUE AS PER ROUTE. D) ALTERNATIVE ROUTE: CARLETONVILLE MINES(ALTERNATIVE WESTERNORIA MINES), CARLTONVILLE, OBELHOLZER, WESTONARIA, KRUGERSDORP, LUIPAARDSVLEI, ROODEPOORT, JOHANNESBURG CONTINUE AS PER ROUTE. PROCEED TO TO LEYDS STREET AND TURN RIGHT INTO HARRISON STREET AND TURN LEFT INTO WOLMARANS STREET. PROCEED TO JOIN THE M1 SOUTH VIA THE SMIT

No. 38964 61

STREET ON RAMP TO THE JOIN THE N3 TOWARDS PIETERMARITZBURG VIA VILLIERS, WARDEN, HARRISMITH AND MONTROSE. PROCEED INTO PIETERMARITZBURG VIA CHARTTERTON ROAD AND TURN RIGHT AT VICTORIA STREET AND LEFT AT COMMERCIAL ROAD VIA THE PREMIER CALTEX GARAGE. FROM HERE PROCEED UNTIL THE ROAD CHANGES INTO DURBAN ROAD AND TURN RIGHT TO JOIN ALEXANDRA ROAD AND PROCEED WITH THE R56 VIA LXOPO TO THE MZIMKULU TAXI RANK. FROM HERE PROCEED TO JOIN THE N2 AND TO THE T-JUNCTION AND TURN RIGHT TOWARDS KOKSTAD. IN KOKSTAD PROCEED OVER THE RAILWAY LINES AND TURN RIGHT INTO FIRST ROAD AND PROCEED TO THE TRAIN STATION. FROM KOKSTAD THE ROUTE SPLITS INTO:
A) TO UMTATA: FROM KOKSTAD PROCEED TO THE N2 AND TURN RIGHT TO UMTATA STATION VIA MT. AYLIFF,MT.FRERE AND QUMBU TO TSOLO. AT THE TSOLO JUNCTION, TURN RIGHT TOWARDS TSOLO. FROM TSOLO RETURN TO THE N2, TURN RIGHT AT THE JUCTION AND PROCEED TO UMTATA.
EXTENSION: FROM UMTATA PROCEED WITH THE R61 TO PORT ST.JOHNS AND RETURN.
B) TO LUSIKISIKI: FROM KOKSTAD PROCEED TO THE N2. TURN RIGHT AND PROCEED FOR ABOUT 15KM. TURN LEFT AT BROOKS NEK AND PROCEED VIA MUGUSHENI AND FLAGSTAFF TO LUSIKISIKI.
C) TO MATATIELE AND/OR MT. FLETCHER.
RETURN ROUTE: VIA THE SAME ROUTE, IN THE OPPOSITE DIRECTION.
ROUTE 25: JOHANNESBURG TO MT.FRERE (VIA TUGELA)
JOHANNESBURG PARK STATION
A) ALTERNATIVE ROUTE: GERMISTON, JOHANNESBURG, CONTINUE AS PER ROUTE.
A) ALTERNATIVE ROUTE: GERMISTON, JOHANNESBURG, CONTINUE AS PER DEPD

A) ALTERNATIVE ROUTE: GERMISTON, JOHANNESBURG, CONTINUE AS PER ROUTE. B) ALTERNATIVE ROUTE: OAKMOOR, GERMISTON, JOHANNESBURG, CONTINUE AS PER ROUTE

C) ALTERNATIVE ROUTE: RUSTENBURG, (RUSTENBURG MINES), JOHANNESBURG, CONTINUE AS PER ROUTE. D) ALTERNATIVE ROUTE: CARLETONVILLE MINES(WESTERN AREA

D) ALTERNATIVE ROUTE: CALETONVILLE MINES (WESTERN AREA MINES), CARLETONVILLE, OBERHOLZER, WESTONARIA, KRUGERSDORP<LUIPAARDSVLEI, ROODE POORT, JOHANNESBURG CONTINUE AS PER ROUTE. PROCEED TO TO LEYDS STREET AND TURN RIGHT INTO HARRISON STREET AND TURN LEFT INTO WOLMARANS STREET. PROCEED TO JOIN THE M1 SOUTH VIA THE SMIT STREET ON RAMP TO THE JOIN THE N3 TOWARDS PIETERMARITZBURG VIA VILLIERS, WARDEN, HARRISMITH AND MONTROSE. PROCEED INTO PIETERMARITZBURG VIA CHARTTERTON ROAD AND TURN RIGHT AT VICTORIA STREET AND LEFT AT COMMERCIAL ROAD VIA THE PREMIER CALTEX GARAGE. FROM HERE PROCEED UNTIL THE ROAD CHANGES INTO DURBAN ROAD AND TURN RIGHT TO JOIN ALEXANDRA ROAD AND PROCEED WITH THE R56 VIA LXOPO TO THE MZIMKULU TAXI RANK. FROM HERE PROCEED TO JOIN THE N2 AND TO THE T-JUNCTION AND TURN RIGHT TOWARDS KOKSTAD. IN KOKSTAD PROCEED OVER THE RAILWAY LINES AND TURN LEFT INTO FIRST ROAD AND PROCEED TO THE TRAIN STATION. FROM KOKSTAD PROCEED TO THE N2 AND TURN RIGHT TO MT FRERE, CONTINUE VIA N2 TO MT. AYLIFF AND, MT. FRERE.

FRERE.

RETURN ROUTE: VIA THE SAME ROUTE, IN THE OPPOSITE DIRECTION. ROUTE 26: FROM JOHANNESBURG TO NGCOBO (VIA N1) JOHANNESBURG PARK STATION A) ALTERNATIVE ROUTE: GERMISTON, JOHANNESBURG, CONTINUE AS PER ROUTE. B) ALTERANTIVE ROUTE: OAKMOOR, GERMISTON, JOHANNESBURG, CONTINUE AS PER ROUTE .

RUSTENBURG (ALTERNATIVE RUSTENBURG MINES), JOHANNESBU

ROUTE. C) ALTERNATIVE ROUTE: RUSTENBURG (ALTERNATIVE ROBIENDONC RG, CONTINUE AS PER ROUTE. D) ALTERNATIVE ROUTE: CARLTONVILLE MINES (ALTERNATIVE WESTERN AREA MINES), CARLETONVILLE, OBELHOLZER, WESTONARIA, KRUGERSDORP, LUIPAARDSVLEI, ROODEPOORT, JOHANNESBURG, CONTINUE AS PER ROUTE. PROCEED TO LEYDS STREET AND TURN RIGHT INTO HARRISON STREET AND TURN LEFT INTO WOLMARANS STREET. PROCEED TO JOIN THE M1 SOUTH VIA THE SMIT STREET ON RAMP TO THE JOIN M1 SOUTH THAT CHANGE TO THE N1 TO KROONVAAL, PROCEED WITH N1 TO KROONSTAD ULTRA CITY. FROM KROONSTAD PROCEED WITH THE N1 TO BLOEMFONTEIN.

ALTERNATIVE ROUTE: FROM KROONSTAD ULTRA CITY PROCEED WITH THE N1 (SOUTH), TURN OFF AT THE R34 TO WELKOM. FROM

TO WELKOM. FROM WELKOM. FROM WELKOM PROCEED WITH THE RIGHT PROCEED WITH THE NIGHT (SOUTH), TURN OFF AT THE RIGH DIOEMFONTE IN. ENTER BLOEMFONTEIN VIA VIRGINIA, THEUNISSEN, AND BRANDFORT TO BLOEMFONTE IN. ENTER BLOEMFONTEIN VIA NELSON MANDELA DRIVE AND PROCEED TO TURN RIGHT INTO PARFITT AVENUE, TURN LEFT INTO ATT HORAK STREET AND TURN RIGHT INTO BETOGER STREET TO THE BLOEMFONTEIN TOURISM CENTRE. PROCEED WITH BETOGER STREET, TURN LEFT INTO PARK ROAD, TURN RIGHT INTO PRESIDENT BOSHOF STREET (R706) AND PROCEED TO JOIN THE NI (SOUTH). PROCEED TO AND JOIN THE N6 TO QUEENSTOWN, VIA REDDERSBURG, SMITHFIELD, ROUXVILLE, ALIWAL NORTH AND JAMESTOWN . AT QUEENSTOWN PROCEED INTO CATHCART ROAD, TURN LEFT INTO ROBINSON ROAD, TURN LEFT INTO SHEPSTONE ROAD TO QUEENSTOWN STATION. FROM QUEENSTOWN STATION PROCEED AND TURN INTO QUEENS DRIVE, TURN RIGHT INTO GRIFFITHS ROAD, TURN LEFT INTO CATHCART ROAD (N6), PROCEED UNTIL 15KM OUTSIDE QUEENSTOWN AND TURN LEFT ONTO THE R61 TOWARDS UMTATA. FROM HERE PROCEED VIA QAMATA, COFIMVABA, NABOKWE TO ENGCOBO. RETURN ROUTE: VIA THE SAME ROUTE, IN THE OPPOSITE DIRECTION. RN ROUTE: VIA THE SAME ROUTE, IN THE OPPOSITE DIRECTION. N1) JOHANNESBURG PARK STATION

PROCEED TO LEYDS STREET AND TURN RIGHT INTO HARRISON STREET AND TURN LEFT INTO WOLMARANS STREET. PROCEED TO JOIN THE M1 SOUTH VIA THE SMIT STREET ON RAMP TO THE JOIN M1 SOUTH THAT CHANGE TO THE N1 TO KROONVAAL, PROCEED WITH N1 TO KROONSTAD ULTRA CITY. PROCEED WITH THE N1 TOWARDS BLOEMFONTEIN. AL TERNATIVE ROUTE: FROM KROONSTAD ULTRA CITY PROCEED WITH THE N1 (SOUTH), TURN OFF AT THE R34 TO WELKOM. FROM WELKOM PROCEED WITH THE R30 VIA VIRGINIA, THEUNISSEN, AND BRANDFORT TO BLOEMFONTEIN. TO WELKOM. FROM WELKOM PROCEED WITH THE R30 VIA VIRGINIA, THEUNISSEN, AND BRANDFORT TO BLOEMFONTEIN. ENTER BLOEMFONTEIN VIA NELSON MANDELA DRIVE AND PROCEED TO TURN RIGHT TO PARFITT AVENUE PROCEED TO TURN LEFT AT HORAK STREET AND THEREAFTER TO TURN RIGHT INTO BETOGER STREET TO THE BLOEMFONTEIN TOURISM CENTRE. PROCEED TO TO TURN LEFT INTO PARK ROAD TO TURN RIGHT INTO PRESIDENT BOSHOF STREET AND JOIN THE N1. PROCEED TO AND JOIN THE N6 TO QUEENSTOWN, VIA REDDERSBURG, SMITHFIELD, ROUXVILLE, ALIWAL NORTH AND JAMESTOWN . AT QUEENSTOWN PROCEED INTO CATHCART ROAD, TURN LEFT INTO ROBINSON ROAD, TURN LEFT INTO SHEPSTONE ROAD TO QUEENSTOWN STATION. FROM QUEENSTOWN STATION PROCEED AND TURN RIGHT INTO QUEENS DRIVE AND TURN LEFT INTO SHEPSTONE ROAD AND RIGHT INTO ROBERTSON ROAD AND RIGHT INTO CATHCART ROAD AND LEFT INTO VOORTREKKER ROAD. TURN LEFT AT JUNCTION AND PROCEED ON THE R67 TO WHITTLESEA, THROUGH SEYMOUR, TO FORT BEAUFORT BUS RANK AND TO ALICE UNIVERSITY OF FORT HARE, CONTINUE VIA R63 TO KING WILLIAMS TOWN (ALTERNATIVE PEDDIE). RETURN ROUTE: VIA THE SAME ROUTE, IN THE OPPOSITE DIRECTION. VAAL TO KING WILLIAMS TOWN/PEDDIE (VIA NI) VAAL (MASIZA, SEBOKENG, BOIPATONG, VEREENIGING, SASOLBURG) PROCEED N1 TO KROONVAAL, PROCEED WITH N1 TO KROONSTAD ULTRA CITY. PROCEED WITH THE N1 TOWARDS BLOEMFONTEIN. ALTERNATIVE ROUTE: TOWARDS BLOEMFONTEIN. ALTERNATIVE ROUTE: FROM KROONSTAD ULTRA CITY PROCEED WITH THE N1 (SOUTH), TURN OFF AT THE R34 TO WELKOM. FROM WELKOM PROCEED WITH THE R30 VIA VIRGINIA, THEUNISSEN, AND BRANDFORT TO BLOEMFONTEIN. ENTER BLOEMFONTEIN VIA NELSON MANDELA DRIVE AND PROCEED TO TURN RIGHT TO PARFITT AVENUE PROCEED TO TURN LEFT AT HORAK STREET AND THEREAFTER TO TURN RIGHT INTO BETOGER STREET TO THE BLOEMFONTEIN TOURISM CENTRE. PROCEED TO TURN LEFT INTO PARK ROAD TO TURN RIGHT INTO PRESIDENT BOSHOF STREET AND JOIN THE NI. PROCEED TO AND JOIN THE N6 TO QUEENSTOWN, VIA REDDERSBURG, SMITHFIELD, ROUXVILLE, ALIWAL NORTH AND JAMESTOWN. AT QUEENSTOWN PROCEED INTO CATHCART ROAD, TURN LEFT INTO ROBINSON ROAD, TURN LEFT INTO SHEPSTONE ROAD TO QUEENSTOWN STATION. FROM QUEENSTOWN ROAD AND RIGHT INTO ROBERTSON ROAD AND RIGHT INTO CATHCART ROAD AND LEFT INTO VOORTREKKER ROAD. TURN LEFT AT JUNCTION AND PROCEED ON THE R67 TO WHITTLESEA, THROUGH SEYMOUR, TO FORT BEAUFORT BUS RANK AND TO ALICE UNIVERSITY OF FORT HARE, CONTINUE VIA R63 TO KING WILLIAMS TOWN (ALTERNATIVE PEDDIE). RETURN ROUTE: VIA THE SAME ROUTE, IN THE OPPOSITE DIRECTION. ALTERNATIVE ROUTE: FROM JOHANNESBURG PARK STATION PROCEED TO LEYDS STREET AND TURN RIGHT INTO HARRISON STREET AND TURN LEFT INTO WOLMARANS STREET. PROCEED TO JOIN THE M1 SOUTH VIA THE SMIT STREET ON RAMP TO THE JOIN M1, CONTINUE WITH M1 WHICH CHANGE TO R82 TO VAAL, CONTINUE AS PER ABOVE ROUTE. ROUTE 28: FROM VAAL TO IDUTYWA (VIA N1) VAAL (MASIZA, SEBOKENG, BOIPATONG, VEREENIGING, SASOLBURG) PROCEED N1 TO KROONVAAL, PROCEED WITH N1 TO KROONSTAD ULTRA CITY. PROCEED WITH THE N1 TOWARDS BLOEMFONTEIN. ALTERNATUE ROUTE: ALTERNATIVE ROUTE TOWARDS BLOEMFONTEIN. ALTERNATIVE ROUTE: FROM KROONSTAD ULTRA CITY PROCEED WITH THE N1 (SOUTH), TURN OFF AT THE R34 FROM KROONSTAD ULTRA CITY PROCEED WITH THE N1 (SOUTH), TURN OFF AT THE R34 TO WELKOM. FROM WELKOM PROCEED WITH THE R30 VIA VIRGINIA, THEUNISSEN, AND BRANDFORT TO BLOEMFONTE IN.ENTER BLOEMFONTEIN VIA NELSON MANDELA DRIVE AND PROCEED TO TURN RIGHT INTO PARFITT AVENUE, TURN LEFT INTO ATT HORAK STREET AND TURN RIGHT INTO BETOGER STREET TO THE BLOEMFONTEIN TOURISM CENTRE. PROCEED WITH BETOGER STREET, TURN LEFT INTO PARK ROAD, TURN RIGHT INTO PRESIDENT BOSHOF STREET (R706) AND PROCEED TO JOIN THE N1 (SOUTH). PROCEED TO AND JOIN THE N6 TO QUEENSTOWN, VIA REDDERSBURG, SMITHFIELD, ROUXVILLE, ALIWAL NORTH AND JAMESTOWN . AT QUEENSTOWN PROCEED INTO CATHCART ROAD, TURN LEFT INTO ROBINSON ROAD, TURN LEFT INTO SHEPSTONE ROAD TO QUEENSTOWN STATION. FROM QUEENSTOWN STATION PROCEED AND TURN INTO QUEENS DRIVE, TURN RIGHT INTO GRIFFITHS ROAD, TURN LEFT INTO CATHCART ROAD (N6), PROCEED UNTIL 15KM OUTSIDE QUEENSTOWN AND TURN LEFT ONTO THE R61 TOWARDS UMTATA, CONTINUE VIA N2 TOWARDS BUTTERWORTH, AND LDUTWYA. RETURN ROUTE: VIA THE SAME ROUTE, IN THE OPPOSITE DIRECTION. ALTERNATIVE ROUTE: FROM JOHANNESBURG PARK STATION PROCEED TO LEYDS STREET AND TURN RIGHT INTO HARRISON STREET AND TURN LEFT INTO WOLMARANS STREET. PROCEED TO JOIN THE M1 SOUTH VIA THE SMIT STREET ON RAMP TO THE JOIN M1, CONTINUE WITH M1 WHICH CHANGE TO R82 TO VAAL, CONTINUE AS PER ABOVE ROUTE. ROUTE 30: FROM VAAL TO MTHATA (VIA N3) VAAL (MASIZA, SEBOKENG, BOIPATONG, VEREENIGING, SASOLBURG), CONTINUE TO R54 AND THEN TILL IT JOINS N3, TOWARDS PIETERMARITZBURG VIA VIA VILLIERS, WARDEN, HARRISMITH AND MONTROSE. PROCEED INTO PIETERMARITZBURG VIA VIA VILLIERS, WARDEN, HARRISMITH AND MONTROSE. PROCEED INTO PIETERMARITZBURG VIA CHARTTERTON ROAD AND TURN RIGHT AT VICTORIA STREET AND LEFT AT COMMERCIAL TO WELKOM. FROM

No. 38964 **63**

ROAD VIA THE PREMIER CALTEX GARAGE. FROM HERE PROCEED UNTIL THE ROAD CHANGES INTO DURBAN ROAD AND TURN RIGHT TO JOIN ALEXANDRA ROAD AND PROCEED WITH THE R56 VIA LXOPO TO THE MZIMKULU TAXI RANK. FROM HERE PROCEED TO JOIN THE N2 AND TO THE T-JUNCTION AND TURN RIGHT TOWARDS KOKSTAD. IN KOKSTAD PROCEED OVER THE RAILWAY LINES AND TURN LEFT INTO FIRST ROAD AND PROCEED TO THE TRAIN STATION. FROM KOKSTAD PROCEED TO THE N2 AND TURN RIGHT TO UMTATA VIA MT. AYLIFF, MT. FRERE, AND QUMBU TO TSOLO. AT THE TSOLO JUNCTION, TURN RIGHT TOWARDS TSOLO. FROM TSOLO RETURN TO THE N2, TURN RIGHT AT THE JUNTION AND PROCEED TO UMTATA AND PROCEED TO UMTATA. EXTENSI ON:FROM UMTATA PROCEED WITH THE R61 TO PORT ST. JOHNS AND RETURN. RETURN ROUTE: VIA THE SAME ROUTE, IN THE OPPOSITE DIRECTION. ALTERNATIVE ROUTE: FROM JOHANNESBURG PARK STATION PROCEED TO LEYDS STREET AND TURN RIGHT INTO HARRISON STREET AND TURN LEFT INTO WOLMARANS STREET. PROCEED TO JOIN THE MI SOUTH VIA THE SMIT STREET ON RAMP TO THE JOIN MI, CONTINUE WITH M1 WHICH CHANGE TO R82 TO VAAL, CONTINUE AS PER ABOVE ROUTE. RN ROUTE: VIA THE SAME ROUTE, IN THE OPPOSITE DIRECTION. VAAL (MASIZA, SEBOKENG, BOIPATONG, VEREENIGING, SASOLBURG), CONTINUE TO R54 AND THEN TILL IT JOINS N3, TOWARDS PIETERMARITZBURG VIA VIA VILLIERS, WARDEN, HARRISMITH AND MONTROSE. PROCEED INTO PIETERMARITZBURG VIA CHARTTERTON ROAD AND TURN RIGHT AT VICTORIA STREET AND LEFT AT COMMERCIAL ROAD VIA THE PREMIER CALTEX GARAGE. FROM HERE PROCEED UNTIL THE ROAD CHANGES INTO DURBAN ROAD AND TURN RIGHT TO JOIN ALEXANDRA ROAD AND PROCEED WITH THE R56 VIA LXOPO TO THE MIMIKULU TAXI RANK. FROM HERE PROCEED TO JOIN THE N2 AND TO THE T-JUNCTION AND TURN RIGHT TOWARDS KOKSTAD. IN KOKSTAD PROCEED OVER THE RAILWAY LINES AND TURN LEFT INTO FIRST ROAD AND PROCEED TO THE TRAIN STATION. FROM KOKSTAD PROCEED TO THE N2. TURN RIGHT AND PROCEED TO THE TRAIN STATION. FROM KOKSTAD PROCEED TO THE N2. TURN RIGHT AND PROCEED TO THE TRAIN STATION. FROM KOKSTAD PROCEED TO THE N2. TURN RIGHT AND PROCEED TO THE TRAIN STATION. FROM KOKSTAD PROCEED TO THE N2. TURN RIGHT AND PROCEED TO THE TRAIN STATION. FROM KOKSTAD PROCEED TO THE N2. TURN RIGHT AND PROCEED TO THE TRAIN STATION. FROM KOKSTAD PROCEED TO THE N2. TURN RIGHT AND PROCEED TO THE TRAIN STATION. FROM KOKSTAD PROCEED TO THE N2. TURN RIGHT AND PROCEED TO THE TRAIN STATION. FROM KOKSTAD PROCEED TO THE N2. TURN RIGHT AND PROCEED TO THE TRAIN STATION. FROM KOKSTAD PROCEED TO THE N2. TURN RIGHT AND PROCEED TO THE TRAIN STATION. FROM KOKSTAD PROCEED TO THE N2. TURN RIGHT AND PROCEED TO THE TRAIN STATION. FROM KOKSTAD PROCEED TO THE N2. TURN RIGHT AND PROCEED TO THE T AND PROCEED TO UMTATA FLAGSTAFF TO LUSIKISIKI. RETURN ROUTE: VIA THE SAME ROUTE, IN THE OPPOSITE DIRECTION. ALTERNATIVE ROUTE: FROM JOHANNESBURG PARK STATION PROCEED TO LEYDS STREET AND TURN RIGHT INTO HARRISON STREET AND TURN LEFT INTO WOLMARANS STREET. PROCEED TO JOIN THE M1 SOUTH VIA THE SMIT STREET ON RAMP TO THE JOIN M1, CONTINUE WITH M1 WHICH CHANGE TO R82 TO VAAL, CONTINUE AS PER ABOVE ROUTE. ROUTE 32: FROM VAAL TO MATATIELE/MT. FLETCHER (VIA N3) VAAL (MASIZA, SEBOKENG, BOIPATONG, VEREENIGING, SASOLBURG), CONTINUE TO R54 AND THEN TILL IT JOINS N3, TOWARDS PIETERMARITZBURG VIA VIA VILLIERS, WARDEN, HARRISMITH AND MONTROSE. PROCEED INTO PIETERMARITZBURG VIA CHARTTERTON ROAD AND TURN RIGHT AT VICTORIA STREET AND LEFT AT COMMERCIAL ROAD VIA THE PREMIER CALTEX GARAGE.FROM HERE PROCEED UNTIL THE ROAD CHANGES INTO DURBAN ROAD AND TURN RIGHT TO JOIN ALEXANDRA ROAD AND PROCEED WITH THE R56 VIA LXOPO TO THE MZIMKULU TAXI RANK. FROM HERE PROCEED TO JOIN THE N2 AND TO THE T-JUNCTION AND TURN RIGHT INWARDS KOKSTAD. IN KOKSTAD PROCEED OVER THE RAILWAY LINES AND TURN LEFT INTO FIRST ROAD AND PROCEED TO THE TRAIN STATION FROM KOKSTAD PROCEED WITH THE R56 TO MATATIELE AND MT FLETCHER. FLETCHER FLETCHER. RETURN ROUTE: VIA THE SAME ROUTE, IN THE OPPOSITE DIRECTION. ALTERNATIVE ROUTE: FROM JOHANNESBURG PARK STATION PROCEED TO LEYDS STREET AND TURN RIGHT INTO HARRISON STREET AND TURN LEFT INTO WOLMARANS STREET. PROCEED TO JOIN THE M1 SOUTH VIA THE SMIT STREET ON RAMP TO THE JOIN M1, CONTINUE WITH M1 WHICH CHANGE TO R82 TO VAAL, CONTINUE AS PER ABOVE ROUTE. ROUTE 33: FROM VAAL TO NGCOBO (VIA N1) VAAL (MASIZA, SEBOKENG, BOIPATONG, VEREENIGING, SASOLBURG) PROCEED N1 TO KROONVAAL, PROCEED WITH N1 TO KROONSTAD ULTRA CITY. PROCEED WITH THE N1 TOWADDS BLOFMEONTETN TOWARDS BLOEMFONTEIN. **ALTERNATIVE ROUTE:** FROM KROONSTAD ULTRA CITY PROCEED WITH THE N1 (SOUTH), TURN OFF AT THE R34 PROM KROONSTAD ULTRA CITY PROCEED WITH THE NI (SOUTH), TURN OFF AT THE R34 TO WELKOM. FROM WELKOM PROCEED WITH THE R30 VIA VIRGINIA, THEUNISSEN, AND BRANDFORT TO BLOEMFONTE IN.ENTER BLOEMFONTEIN VIA NELSON MANDELA DRIVE AND PROCEED TO TURN RIGHT INTO PARFITT AVENUE, TURN LEFT INTO ATT HORAK STREET AND TURN RIGHT INTO BETOGER STREET TO THE BLOEMFONTEIN TOURISM CENTRE. PROCEED WITH BETOGER STREET, TURN LEFT INTO PARK ROAD, TURN RIGHT INTO PRESIDENT BOSHOF STREET (R706) AND PROCEED TO JOIN THE N1 (SOUTH). PROCEED TO AND JOIN THE N6 TO QUEENSTOWN, VIA REDDERSBURG, SMITHFIELD, ROUXVILLE, ALIWAL NORTH AND JAMESTOWN. AT QUEENSTOWN PROCEED INTO CATHCART ROAD, TURN LEFT INTO ROBINSON ROAD, TURN LEFT INTO SHEPSTONE ROAD TO QUEENSTOWN STATION. FROM QUEENSTOWN STATION PROCEED AND TURN INTO QUEENS DRIVE, TURN RIGHT INTO ROBINSON ROAD, TURN LEFT INTO CATHCART ROAD (N6), PROCEED UNTIL 15KM OUTSIDE QUEENSTOWN AND TURN LEFT ONTO THE R61 TOWARDS UMTATA. FROM HERE PROCEED VIA QAMATA, COFIMVABA, NOBOKWE TO ENGCOBO. RETURN ROUTE: VIA THE SAME ROUTE, IN THE OPPOSITE DIRECTION. ALTERNATIVE ROUTE: FROM JOHANNESBURG PARK STATION PROCEED TO LEYDS STREET AND TURN RIGHT INTO HARRISON STREET AND TURN LEFT INTO WOLMARANS STREET. PROCEED TO JOIN THE M1 SOUTH VIA THE SMIT STREET ON RAMP TO THE JOIN M1, CONTINUE WITH M1 WHICH CHANGE TO R82 TO VAAL, CONTINUE AS PER ABOVE ROUTE. ROUTE 34: FROM RUSTENBURG TO IDUTYWA/MQUANDULI (VIA N1) RUSTENBURG, RUSTENBURG MINES (ENTHABENI, RASIMANI, IMPALA, WONDERKOP, BLESKOP, MARIKANA). FROM HERE PROCEED VIA THE JABULA- AND BOITEKONG TO WELKOM. FROM

INFORMAL SETTLEMENTS TO ZINNIAVILLE LOADING POINT. FROM ZINNIAVILLE LOAD POINT TURN LEFT INTO SONNEBLOM STREET. PROCEED AND TURN LEFT INTO MOLEN STREET. AT T-JUNCTION TURN LEFT INTO BOSH STREET. PROCEED AND TURN LEFT INTO FATIMA BAYAT STREET AND TURN RIGHT ONTO THE OLD JOHANNESBURG ROAD (R24). PROCEED WITH THE R24 TO THE DERBY TURN-OFF AND TURN RIGHT ONTO THE R30 TOWARDS KLERKSDORP TRAIN STATION. FROM HERE PROCEED AND JOIN MARGARETHA PRINSLOO STREET AND TURN LEFT INTO CHURCH STREET.PROCEED TO JOIN THE R30 TOWARDS BOTHAVILLE, ALLANRIDGE AND ODENDAALSRUS. JOIN THE R34 TOWARDS WELKOM . FROM WELKOM PROCEED WITH THE R30 VIA VIRGINIA . THEUNISSEN. AND BRANDFORT TO BLOEMFONTEIN . ENTER BLOEMFONTEIN VIA NELSON MANDELA DRIVE AND PROCEED TO TURN RIGHT TO HARVEY AVENUE PROCEED TO BLOEMFONTEIN TRAIN STATION. FROM HERE PROCEED TO TURN LEFT INTO HANGER ROAD TO TURN LEFT INTO VOORTREKKER STREET AND JOIN THE N1. PROCEED AND JOIN THE N6 TO QUEENSTOWN, VIA REDDERSBURG , SMITHFIELD, ROUXVILLE, ALIWAL NORTH AND JAMESTOWN . AT QUEENSTOWN PROCEED INTO CATHCART ROAD AND TURN LEFT INTO ROBERTSON ROAD AND HERE PROCEED INTO CATHCART ROAD AND TURN RIGHT INTO GRIFFITH ROAD AND LEFT INTO SHEPSTONE ROAD AND PROCEEDS UNTIL QUEENSTOWN-STATION . FROM HERE PROCEED AND TURN INTO QUEENS DRIVE AND TURN RIGHT INTO GRIFFITH ROAD AND LEFT INTO CATHCART ROAD AND PROCEED UNTIL15KM OUTSIDE QUEENSTOWN TO TURN ON THE R61 TOWARDS TO LDUTYWA VIA QAMATA, COFIMVABA, TSOMO AND NQAMAKWE TO JOIN THE N2 TOWARDS BUTTERWORTH, AND LDUTWYA. FROM HERE PROCEED TO MQUANDULI. AND LEFT LETO CATEGRAFY ROAD AND FROCEED UNITHINGS OUTSIDE GUERNSTOWN TO NAMACHWE TO CIN THE N2 TOWARDS DUTTERWORTH, AND LOUTWALA, TGON AND NAMACHWE TO CIN THE N2 TOWARDS BUTTERWORTH, AND LOUTWALA, FROM HERE PROCEED NAMACHWE TO CIN THE N2 TOWARDS BUTTERWORTH, AND LOUTWALA, FROM HERE PROCEED NAMACHWE TO CIN THE N2 TOWARDS BUTTERWORTH, AND LOUTWALA, FROM HERE PROCEED RETURN ROUTE: VIA THE SAME ROUTE, IN THE OPPOSITE DIRECTION. ROUTE 35: RUSTENBURG TO KINGWILLIAMS TOWN/PEDDIE (VIA NI) RUSTENBURG, RUSTENBURG MINES (ENTHABENI, RASIMANI, IMPALA, WONDERKOP, BLESKOP, MARIKANA). FROM HERE PROCEED VIA THE JABULA- AND BOTTEKONG INFORMAL SETTLEMENTS TO ZINNIAVILE LOADING POINT. FROM ZINNIAVILLE LOAD POINT TURN LEFT INTO SONREBLOM STREET. PROCEED AND TURN LEFT INTO MOLEN STREET. AT T-JUNCTION TURN LEFT INTO BOSH STREET. PROCEED AND TURN LEFT INFORMAL SETTLEMENTS TO ZINNIAVILE LOADING POINT. FROM ZINNIAVILLE LOAD FORMY TO FATIMA BAYAT STREET AND TURN RIGHT ONTO THE OLD JOHANNEBLURG ROAD (24). FROCEED WITH THE R24 TO THE DEREY TURN-OFF AND TURN KIGHT ONTO THE HARGARETTA PRINSLOO STREET AND TURN RIGHT ONTO THE OLD JOHANNEBLURG ROAD (74). FROM HERE PROCEED TO TURN RIGHT ONTO AND OENDALSRUS.JOIN THE R34 TOWARDS WELKOM, FROM WELKOM PROCEED WITH THE R30 VIA VIRGNIA, THEUNISSEN , AND BRANDFORT TO BLOEMFONTEIN. ENTER BLOEMFONTEIN VIA NELSON MANDELA BRIVE AND PROCEED TO TURN RIGHT TO HARVEY AVENUS PROCEED TO JOIN THE R34 TOWARDS WELKOM, FROM WELKOM PROCEED NOTIL UND LEFT INTO HANGER ROAD TO TURN LEFT INTO VOORTREKKER STREET AND JOIN THE N1. PROCEED AND JOIN THE N6 TO QUEENSTOWN STATION, FROM HERE PROCEED INTO CATHCART ROAD AND PROCEED SUNTIL QUEENSTOWN STATION, FROM HERE PROCEED TO TURN RIGHT TO HARVEY AVENUS PROCEED AND JOIN THE N5 ATON, RADH HERE PROCEED INTO CATHCART ROAD AND PROCEED INTIL QUEENSTOWN STATION, REPON YIA REDDERSBURG, SUTHTELD, ROUVILLE, ALIMAL NORTH AND JAMESTOWN ATA QUEENSTOWN PROCEED INTO CATHCART ROAD AND PROCEED INTIL (DUENSTOWN PROCEED INTO CATACART ROAD AND PROCEED INTIL AND SAMESTOW TÕ MQUANDULI. AND RETURN AND RETURN. RETURN ROUTE: VIA THE SAME ROUTE, IN THE OPPOSITE DIRECTION. ROUTE 37: JOHANNESBURG TO PHUTHADICHABA (WITIESHOEK) FROM JOHANNESBURG PARK STATION PROCEED TO LEYDS STREET AND TURN RIGHT INTO HARRISON STREET AND TURN LEFT INTO WOLMARANS STREET. PROCEED TO JOIN THE M1 SOUTH VIA THE SMIT STREET ON RAMP TO THE JOIN M1, CONTINUE WITH M1 WHICH CHANGE TO R82 TO VAAL (MASIZA, SEBOKENG, BOIPATONG, VEREENIGING, SASOLBURG)

- A) ALTERNATIVE ROUTE: SPRINGS, DAVEYTON, BENONI, GERMISTON, KATLEHONG, NATAL-SPRUIT, ANGUS, KLIPRIVIER, VEREENIGING, UP TO SASOLBURG, CONTINUE AS PER ROUTE
- B) ALTERNATIVE ROUTE: OAKMOOR GERMISTON, JOHANNESBURG CONTINUE AS PER ROUTE
- C) ALTERNATIVE ROUTE: ROODEPOORT, KRUGERSDORP,LUIPAARDSVLEI,OBELHOLZER, CARLETONVILLE,WESTONARIA,VEREENIGING,VILJOENSDRIFT, UP TO SASOLBURG, CONTINUE AS PER ROUTE.

CONTINUE AS PER ROUTE. FROM SASOLBURG, CONTINUE VIA R57 TO COALBROOK, CONTINUE VIA R57 TO HEILBRON, CONTINUE VIA R57 TO PETRUS STEYN, CONTINUE VIA R57 TO REITZ, CONTINUE VIA R26 TO BETHLEHEM, CONTINUE VIA N5 TO KESTELL, CONTINUE VIA R57 TO WITSIESHOEK AND PUTHADIJABA. RETURN ROUTE. VIA THE SAME DOUTE TO WITSIESHOEK AND PUTHADIJABA. RETURN ROUTE: VIA THE SAME ROUTE, IN THE OPPOSITE DIRECTION. ROUTE 38: FROM JOHANNESBURG TO MTUBATUBA FROM JOHANNESBURG PARK STATION PROCEED TO LEYDS STREET AND TURN RIGHT INTO HARRISON STREET AND TURN LEFT INTO WOLMARANS STREET. PROCEED TO JOIN THE M1 SOUTH VIA THE SMIT STREET ON RAMP TO THE JOIN M1, CONTINUE WITH M2 WHICH BECOMES JACK STREET TO GERMISTON, CONTINUE TO N3, CONTINUE VIA N17 TO SPRINGS, CONTINUE VIA N17 TO LEANDRA, SECUNDA, BETHAL, ERMELO, CONTINUE VIA N2 TO PIET RETIEF, CONTINUE VIA N2 TO PONGOLA, CONTINUE VIA N2 TO MKUZE, CONTINUE VIA N2 TO HLUHLUWE, CONTINUE VIA N2 TO MTUBATUBA. ALTERNATIVE ROUTE: CARLETONVILLE, WESTONARIA, OBERHOLZER, KRUGERSDORP, LUIPAARDSVLEI, ROODEPOORT, UP TO JOHANNESBURG, CONTINUE AS PER ABOVE ROUTE. ROUTE . ROUTE. RETURN ROUTE: VIA THE SAME ROUTE, IN THE OPPOSITE DIRECTION. ROUTE 39:FROM JOHANNESBURG TO NONGOMA FROM JOHANNESBURG PARK STATION PROCEED TO LEYDS STREET AND TURN RIGHT INTO HARRISON STREET AND TURN LEFT INTO WOLMARANS STREET. PROCEED TO JOIN THE M1 SOUTH VIA THE SMIT STREET ON RAMP TO THE JOIN M1, CONTINUE WITH M2 WHICH BECOMES JACK STREET TO GERMISTON, CONTINUE TO N3, CONTINUE VIA N17 TO SPRINGS, CONTINUE VIA R51/R23 TO STANDERTON, CONTINUE VIA R23 TO VOLKSRUST, CONTINUE VIA N11/R34/R33 TO VRYHEID, CONTINUE VIA R34/R66 TO ULUNDI, CONTINUE VIA R66 TO MAHLABATINI, CONTINUE VIA R66 TO NONGOMA. ALTERNATIVE ROUTE: CARLETONVILLE, WESTONARIA, OBERHOLZER, KRUGERSDORP, LUIPAARDSVLEI, ROODEPOORT, UP TO JOHANNESBURG, CONTINUE AS PER ABOVE ROUTE. ROUTE ROUTE. RETURN ROUTE: VIA THE SAME ROUTE, IN THE OPPOSITE DIRECTION. ROUTE 40: JOHANNESBURG TO EMANGUZE FROM JOHANNESBURG PARK STATION PROCEED TO LEYDS STREET AND TURN RIGHT INTO HARRISON STREET AND TURN LEFT INTO WOLMARANS STREET. PROCEED TO JOIN THE M1 SOUTH VIA THE SMIT STREET ON RAMP TO THE JOIN M1, CONTINUE WITH M2 WHICH BECOMES JACK STREET TO GERMISTON, CONTINUE TO N3, CONTINUE VIA N17 TO SPRINGS, CONTINUE VIA N17 TO LEANDRA, SECUNDA, BETHAL, ERMELO, CONTINUE VIA N2 TO PIET RETIEF, CONTINUE VIA N2 TO PONGOLA, CONTINUE VIA N2 TO MKUZE, CONTINUE VIA P2-9/P522-1 TO JOSINI, CONTINUE VIA P449,P444,P22/3,P522-2 TO EMANGUZE EMANGUZE CARLETONVILLE, WESTONARIA, OBERHOLZER, KRUGERSDORP, DEPOORT, UP TO JOHANNESBURG, CONTINUE AS PER ABOVE ALTERNATIVE ROUTE: LUIPAARDSVLEI, ROODEPOORT, ROUTE RETURN ROUTE: VIA THE SAME ROUTE, IN THE OPPOSITE DIRECTION. CONDITIONS AND RESTRICTIONS: ON THE FORWARD JOURNEY: ONLY PASSENGERS DESTINED FOR POINTS OUTSIDE OF THIS RADIUS MAY BE CONVEYED ON AUTOPAX'S AUTHORIZED ROUTES.
 ON THE RETURN JOURNEY: ONLY PASSENGERS WHO HAVE COME FROM POINTS BEYOND THIS RADIUS ON AUTOPAX'S AUTHORIZED ROUTES MAY BE CONVEYED. NO INTERMEDIATE PASSENGERS MAY BE CONVEYED 3. CO-ORDINATION WHEN ANY ROUTE THAT IS PART THE SAME OR HAS THE SAME TER-S. CO-OKDINATION WHEN ANT ROUTE THAT IS FART THE SAME OK HAS THE SAME TEX-MINUS.
ISSUED SUBJECT TO CERTAIN CONDITION AND RESTRICTIONS AS PER APPROVED ROUTES. CAN BE CHANGED FROM TIME TO TIME DUE TO OPERATIONAL REQUIREMENTS SUBJECT TO CONDITIONS FOR LOCAL AUTHORITIES.
DEVIATION FROM ANY APPROVED ROUTES WHEN THE FOLLOWING IS APPLICABLE:-A) TEMPORARY CLOSURE OR OBSTRUCTION OF A ROUE WHICH PROHIBITS CONVEYANCE OF PASSENERS ON THIS ROUTE.
WHEN CONDITIONS WARRANTS IT TO DEVIATE DUE TO THE ENDANGERMENT OF VEHICLE OR PASSENGERS.
WHEN INSTRUCTED BY THE LOCAL AUTHORITY.
INTERCHANGEABLE FOR ALL VEHICLES ON APPROVED ROUTES, TIMETABLES AND WHERE RESCRICTIONS ARE APPLICABLE.
TUPLICATION OF CURRENT ROUTES AS AND WHEN NEEDED.
TRANSPORTATION OF PASSENGERS, LUGGAGE AND PARCELS AND MAIL BETWEEN TWO POINTS WITHIN A RADIUS OF 50KM ON ANY TWO OR MORE JOINT ROAD TRANSPORTA-TION ROUTES OF AUTOPAX TO WHICH A ROAD TRANSPORTATION PERMIT HAS BEEN ISSUED WITH THE RESTRICTION THAT CONVEYANCE WILL ONLY TAKE PLACE.
ANNEXURE 2.
AUTOPAX PASSENGER SERVICES (PTY) LTD (TRADING AS TRANSLUX AND (CITY-TO-CITY) MINUS

AUTOPAX PASSENGER SERVICES (PTY) LTD(TRADING AS TRANSLUX AND (CITY-TO-CITY) A SUBSIDARY OF PRASA:

1. CONVEYANCE OF PASSENGERS FROM ANY RAILWAY STATION OR SIDING OR SCENE OF ACCIDENT TO OTHE RAILWAY STATION OR SIDING IN THE LIMPOPO PROVINCE, KWAZULU-NATAL, GAUTENG PROVINCE, MPUMALANGA PROVINCE, WESTERN CAPE PROVINCE, NORTHERN CAPE PROVINCE, FREE STATE PROVINCE, NORTHWEST PROVINCE, EASTERN CAPE PROVINCE IF SUCH PASSENGERS ARE ONLY PICKED UP OR LET DOWN AT A RAILWAY STATION, SIDING OR SCENE OF ACCIDENT, (INCLUDING SKUKUZA). 2. CONVEYANCE OF PASSENGERS AND THEIR LUGGAGE BETWEEN O.R. TAMBO INTERNATIONAL AIRPORT AND JOHANNESBURG, GERMISTON AND TSHWANE METROS. 3. CONVEYANCE OF PASSENGER FROM STATION TO STATION WHEN A TRAIN SERVICE FAILED FAILED **B. RESTRICTIONS:** SPECIAL TRIPS AS AND WHEN REQUIRED OVER EXISTING ROUTES ON CONDITION THAT NO LOCAL PASSENGERS WERE CONVEYED BETWEEN POINTS WITHIN THE MUNICIPAL BOUNDARIES OF JOHANNESBURG, KRUGERSDORP, SPRINGS AND BRAKPAN. 5. DUPLICATION OF SERVICES AS AND WHEN REQUIRED (OVER ALL EXISTING ROUTES). 6. TIMETABLES AS AND WHEN REQUIRED OVER ALL EXISTING ROUTES HELD AT THE OP.8402075. (2) NGEMA TM ID NO 6704275728088. (3) DISTRICT: JOHANNESBURG. POSTAL ADDRESS: 6 HONEY STREET, BEREA, JOHANNESBURG, 219 (4) NEW APPLICATION. (5) 1 X 4 PASSENGERS. (6) THE CONVEYANCE OF TAXI PASSENGERS. (7) AUTHORITY: THE CONVEYANCE OF A METERED TAXI SERVICE: NATIONAL ROUTE CODE: BOARD ROUTE CODE: BOARD ROUTE CODE: 2198. BOARD ROUTE CODE: 8959021 DESTINATION: TO ANY WHERE IN THE REPUBLIC OF SOUTH AFRICA. (THIS MUST BE IN ACCORDANCE WITH APPLICATION MADE BEFORE THE GAUTENG PROVINCIAL REGULATORY ENTITY. ORIGIN: THE OPERATOR ISALLOWED TO PICK UP FROM ANYWHERE IN JHB USE CORNER KRUIS AND MAIN STREET IN JHOHANNESBURG IN GAUTENG PROVINCE DESCRIPTION: MY STAND FOR HIRE AT A RANK AS DEFINED ABOVE AND IS AVAILABLE TIME TABLE :NOT APPLICABLE SERVICE CONDITIONS IMPOSED BY THE GAUTENG PROVINCIAL ENTITY: 1. THIS OPERATING LICENSE IS SUBJECT TO ALL PROVISIONS OF THE NATIONALLAND TRANSPORT ACT 05 OF 2009, THE NATIONAL LAND TRANSPORT REGULATIONS OF2009, THE REGULATIONS OF GAUTENG PUBLIC TRANSPORT REGULATIONS OF 2009 (THE REGULATIONAL ROAD TRAFFIC ACT 93 OF 1996 , REGULATIONS IN TERMS OF THE NATIONAL ROAD TRAFFIC ACT, 1996 AND ALL THE BY -LAWS RELEVANT TO THE LOCAL AUTHORITIES WHERE THE OPERATOR OPERATES. 2. A VALID CERTIFICATE OF FITNESS (COF) MUST BE SUBMITTED TO THE GAUTENG PROVINCIAL REGULATORY ENTITY, ON AN ANNUAL BASIS THAT IS, ONE YEAR FROM DATE OF ISSUE. ENTITY. PROVINCIAL REGULATORY ENTITY, ON AN ANNUAL BASIS THAT IS, ONE YEAR FROM DATE OF ISSUE. 3. THE DISTINGUISHING MARK ISSUED WITH THE OPERATING LICENCE MUST BE DISPLAYED ON THE VEHICLE AT ALL TIMES IN THE MANNER PRESCRIBED 4.6. THE OPERATOR ALLOWED TO OPERATE A PUBLIC TRANSPORT SERVICE BY MEANS OF MOTOR VEHICLE IS DESIGNED, OR LAWFULLY ADAPTED, IN COMPLIANCE WITH THE NATIONAL ROAD TRAFFIC ACT, (ACT93 OF 1996), TO CARRY FEWER THAN (05) SEATED PERSONS, INCLUDING THE DRIVER, WHERE THAT VEHICLE: (A) IS AVAILABLE FOR HIRE BY HAILING, BY TELEPHONE OR OTHERWISE; (B) MAY STAND FOR HIRE AT A RANK AS DEFINED ABOVE; AND (C) IS EQUIPPED WITH A SEALED METER CALIBRATED TO THE SPECIFIC VEHICLE IN USE, IN GOOD WORKING ORDER, FOR THE PURPOSE OF DETERMINING THE FARE PAYABLE 7. METERED TAXIS MAY LEAVE THEIR DEFINED AREAS OF OPERATING IF: > THEY CARRY THE SAME PASSENGERS TO AND FROM THEIR DESTINATIONS OF OR IF > THE TAXI RETURNS EMPTY. > THEY CARRY THE SAME PASSENGERS TO AND FROM THEIR DESTINATIONS OF OR IF
> THE TAXI RETURNS EMPTY.
8. THE VEHICLE MUST BE MARKED IN THE PRESCRIBED MANNER.
9.THE VEHICLE THAT WAS APPROVED FOR THE OPERATIONS SHALL NOT BE ALTERED
WITHOUT THE GAUTENG PROVINCIAL REGULATORY ENTITYS APPROVAL.
10.A METERET TAXI MAY BE OPERATED AT A FARE NOT DETERMINED BY THE METER IF
THE FARE FOR THE PARTICULAR JOURNEY IS AGREED BEFORE THE JOURNEY BEGINS .
9. THE AUTHORITY AND CONDITIONS CONTAINED HEREIN MY BE REVEIWED AT ANY TIME
NOTE: THESE CONDITIONS MUST BE DISPLAYED WITHIN THE VEHICLE AT ALL TIMES
9. THE VEHICLE THAT WAS APPROVED FOR THE OPERATIONS MAY NOT BE ALTERED
WITHOUT BOARD'S APPROVAL.
10. A METERED TAXI MAY BE OPERATED AT A FARE DETEREMINED BY THE METER IF
THE FARE FOR THE PARTICULAR JOURNEY IS AGREED BEFORE THE JOURNEY BEGINS.
11. THE AUTHORITIES AND CONDITIONS CONTAINED HEREIN MAY BE REVIEWED AT ANY TIME 11. T TIME. THESE CONDITIONS MUST BE DISPLAYED WITHIN THE VEHICLE NOTE: OP.8402095. (2) MOLOI MS ID NO 6705255402081. (3) DISTRICT: JOHANNESBURG. POSTAL ADDRESS: 85 SESHOKA CERSCENT, SPRUITVIEW, GERMISTON, 1425. (4) NEW APPLICATION. (5) 1 X 6 PASSENGERS. (6) THE CONVEYANCE OF TAXI PASSENGERS. (7) AUTHORITY: THE CONVEYANCE OF A METERED TAXI SERVICE: NATIONAL ROUTE CODE: BOARD ROUTE CODE: BOARD ROUTE CODE: 8966214 DESTINATION: TO ANY WHERE IN THE REPUBLIC OF SOUTH AFRICA. (THIS MUST BE IN

ACCORDANCE WITH APPLICATION MADE BEFORE THE GAUTENG PROVINCIAL REGULATORY ENTITY ORIGIN: THE OPERATOR ISALLOWED TO PICK UP FROM GERMISTON STATION AND KNOX STREET IN GERMISTON IN EKURHULENI DESCRIPTION: MY STAND FOR HIRE AT A RANK AS DEFINED ABOVE AND IS AVAILABLE TIME TABLE : NOT APPLICABLE GENUICE CONDUCTORS IN POSCED BY THE CONTEND DOWLNGING ENTITY. TIME TABLE :NOT APPLICABLE SERVICE CONDITIONS IMPOSED BY THE GAUTENG PROVINCIAL ENTITY: 1. THIS OPERATING LICENSE IS SUBJECT TO ALL PROVISIONS OF THE NATIONALLAND TRANSPORT ACT 05 OF 2009, THE NATIONAL LAND TRANSPORT REGULATIONS OF2009 , THE REGULATIONS OF GAUTENG PUBLIC TRANSPORT REGULATORY ENTITY OF 2011, NATIONAL ROAD TRAFFIC ACT 93 OF 1996 , REGULATIONS IN TERMS OF THE NATIONAL ROAD TRAFFIC ACT, 1996 AND ALL THE BY -LAWS RELEVANT TO THE LOCAL AUTHORITIES WHERE THE OPERATOR OPERATES. 2. A VALID CERTIFICATE OF FITNESS (COF) MUST BE SUBMITTED TO THE GAUTENG PROVINCIAL REGULATORY ENTITY, ON AN ANNUAL BASIS THAT IS, ONE YEAR FROM DATE OF TSUE OF ISSUE.

OF ISSUE. 3. THE DISTINGUISHING MARK ISSUED WITH THE OPERATING LICENCE MUST BE DISPLAYED ON THE VEHICLE AT ALL TIMES IN THE MANNER PRESCRIBED 4.6. THE OPERATOR ALLOWED TO OPERATE A PUBLIC TRANSPORT SERVICE BY MEANS OF MOTOR VEHICLE IS DESIGNED, OR LAWFULLY ADAPTED, IN COMPLIANCE WITH THE NATIONAL ROAD TRAFFIC ACT, (ACT93 OF 1996), TO CARRY FEWER THAN (05) SEATED PERSONS, INCLUDING THE DRIVER, WHERE THAT VEHICLE: (A) IS AVAILABLE FOR HIRE BY HAILING, BY TELEPHONE OR OTHERWISE; (B) MAY STAND FOR HIRE AT A RANK AS DEFINED ABOVE; AND (C) IS EQUIPPED WITH A SEALED METER CALIBRATED TO THE SPECIFIC VEHICLE IN USE, IN GOOD WORKING ORDER, FOR THE PURPOSE OF DETERMINING THE FARE PAYABLE 7. METERED TAXIS MAY LEAVE THEIR DEFINED AREAS OF OPERATING IF: > THEY CARRY THE SAME PASSENGERS TO AND FROM THEIR DESTINATIONS OF OR IF > THE TAXI RETURNS EMPTY.

> THEY CARRY THE SAME PASSENGERS TO AND FROM THEIR DESTINATIONS OF OR IF
> THE TAXI RETURNS EMPTY.
8. THE VEHICLE MUST BE MARKED IN THE PRESCRIBED MANNER.
9.THE VEHICLE THAT WAS APPROVED FOR THE OPERATIONS SHALL NOT BE ALTERED
WITHOUT THE GAUTENG PROVINCIAL REGULATORY ENTITYS APPROVAL.
10.A METERET TAXI MAY BE OPERATED AT A FARE NOT DETERMINED BY THE METER IF
THE FARE FOR THE PARTICULAR JOURNEY IS AGREED BEFORE THE JOURNEY BEGINS .
9. THE AUTHORITY AND CONDITIONS CONTAINED HEREIN MY BE REVEIWED AT ANY TIME
NOTE: THESE CONDITIONS MUST BE DISPLAYED WITHIN THE VEHICLE AT ALL TIMES
9. THE VEHICLE THAT WAS APPROVED FOR THE OPERATIONS MAY NOT BE ALTERED
WITHOUT BOARD'S APPROVAL.
10. A METERED TAXI MAY BE OPERATED AT A FARE DETEREMINED BY THE METER IF
THE FARE FOR THE PARTICULAR JOURNEY IS AGREED BEFORE THE JOURNEY BEGINS.
11. THE AUTHORITIES AND CONDITIONS CONTAINED HEREIN MAY BE REVIEWED AT ANY TIME.

TIME.

THESE CONDITIONS MUST BE DISPLAYED WITHIN THE VEHICLE NOTE:

OP.8402112. (2) MCHUNU NG ID NO 8309051554084. (3) DISTRICT: JOHANNESBURG. POSTAL ADDRESS: 98 COLLINS STREET, BRIXTON, JOHANNESBURG 2092. (4) NEW APPLICATION. (5) 1 X 4 PASSENGERS. (6) THE CONVEYANCE OF TAXI PASSENGERS. (7) AUTHORITY: THE CONVEYANCE OF A METERED TAXI SERVICE: NATIONAL ROUTE CODE: DODD POUL 0054700 JOHANNESBURG,

BOARD ROUTE CODE: 8954788 DESTINATION: TO ANY WHERE IN THE REPUBLIC OF SOUTH AFRICA. (THIS MUST BE IN ACCORDANCE WITH APPLICATION MADE BEFORE THE GAUTENG PROVINCIAL REGULATORY ENTITY

ORIGIN: THE OPERATOR ISALLOWED TO PICK UP FROM ANYWHERE IN JHB USE CORNER HARISON & COMMIISSIONER STREET TAXI RANK IN GAUTENG PROVINCE AT RANKING DESCRIPTION: MY STAND FOR HIRE AT A RANK AS DEFINED ABOVE AND IS AVAILABLE

DESCRIPTION:MY STAND FOR HIRE AT A RANK AS DEFINED ABOVE AND IS AVALLABLE TIME TABLE :NOT APPLICABLE SERVICE CONDITIONS IMPOSED BY THE GAUTENG PROVINCIAL ENTITY: 1. THIS OPERATING LICENSE IS SUBJECT TO ALL PROVISIONS OF THE NATIONALLAND TRANSPORT ACT 05 OF 2009, THE NATIONAL LAND TRANSPORT REGULATIONS OF2009 ,THE REGULATIONS OF GAUTENG PUBLIC TRANSPORT REGULATORY ENTITY OF 2011,NATIONAL ROAD TRAFFIC ACT 93 OF 1996 ,REGULATIONS IN TERMS OF THE NATIONAL ROAD TRAFFIC ACT,1996 AND ALL THE BY -LAWS RELEVANT TO THE LOCAL AUTHORITIES WHERE THE OPERATOR OPERATES. 2. A VALID CERTIFICATE OF FITNESS (COF) MUST BE SUBMITTED TO THE GAUTENG PROVINCIAL REGULATORY ENTITY,ON AN ANNUAL BASIS THAT IS,ONE YEAR FROM DATE OF ISSUE.

PROVINCIAL REGULATORY ENTITY, ON AN ANNUAL BASIS THAT IS, ONE YEAR FROM DATE OF ISSUE. 3. THE DISTINGUISHING MARK ISSUED WITH THE OPERATING LICENCE MUST BE DISPLAYED ON THE VEHICLE AT ALL TIMES IN THE MANNER PRESCRIBED 4.6. THE OPERATOR ALLOWED TO OPERATE A PUBLIC TRANSPORT SERVICE BY MEANS OF MOTOR VEHICLE IS DESIGNED, OR LAWFULLY ADAPTED, IN COMPLIANCE WITH THE NATIONAL ROAD TRAFFIC ACT, (ACT93 OF 1996), TO CARRY FEWER THAN (05) SEATED PERSONS, INCLUDING THE DRIVER, WHERE THAT VEHICLE: (A) IS AVAILABLE FOR HIRE BY HAILING, BY TELEPHONE OR OTHERWISE; (B) MAY STAND FOR HIRE AT A RANK AS DEFINED ABOVE; AND (C) IS EQUIPPED WITH A SEALED METER CALIBRATED TO THE SPECIFIC VEHICLE IN USE, IN GOOD WORKING ORDER, FOR THE PURPOSE OF DETERMINING THE FARE PAYABLE

7. METERED TAXIS MAY LEAVE THEIR DEFINED AREAS OF OPERATING IF: > THEY CARRY THE SAME PASSENGERS TO AND FROM THEIR DESTINATIONS OF OR IF

> THEY CARRY THE SAME PASSENGERS TO AND FROM THEIR DESTINATIONS OF OR IF
> THE TAXI RETURNS EMPTY.
8. THE VEHICLE MUST BE MARKED IN THE PRESCRIBED MANNER.
9.THE VEHICLE THAT WAS APPROVED FOR THE OPERATIONS SHALL NOT BE ALTERED WITHOUT THE GAUTENG PROVINCIAL REGULATORY ENTITYS APPROVAL.
10.A METERET TAXI MAY BE OPERATED AT A FARE NOT DETERMINED BY THE METER IF THE FARE FOR THE PARTICULAR JOURNEY IS AGREED BEFORE THE JOURNEY BEGINS .
9.THE AUTHORITY AND CONDITIONS CONTAINED HEREIN MY BE REVEIWED AT ANY TIME NOTE: THESE CONDITIONS MUST BE DISPLAYED WITHIN THE VEHICLE AT ALL TIMES
9. THE VEHICLE THAT WAS APPROVED FOR THE OPERATIONS MAY NOT BE ALTERED WITHOUT BOARD'S APPROVAL.
10. A METERED TAXI MAY BE OPERATED AT A FARE DETEREMINED BY THE METER IF

10. A METERED TAXI MAY BE OPERATED AT A FARE DETEREMINED BY THE METER IF THE FARE FOR THE PARTICULAR JOURNEY IS AGREED BEFORE THE JOURNEY BEGINS. 11. THE AUTHORITIES AND CONDITIONS CONTAINED HEREIN MAY BE REVIEWED AT ANY TIME.

NOTE: THESE CONDITIONS MUST BE DISPLAYED WITHIN THE VEHICLE

OP.8402113. (2) MB MPEMBE SHUTTLE SERVICES (PTY) LTD ID NO 201512728907. POSTAL ADDRESS: 6785 LEFULI STREET, MARIMBA GARDEN EXT 9, VOSLOORUS, 1475. (4) TRANSFER OF PERMIT, PERMIT NO. 7088764/0 FROM M B MPEMBE SHUTTLE SERVICES CC MB (22 X PASSENGERS, DISTRICT: JOHANNESBURG). (7) AUTHORITY AS IN LAST MENTIONED PERMIT(S).

OP.8402115. (2) KUTOANE L ID NO 5010050332083. POSTAL ADDRESS: 398 MAVIMBELA STREET, P O ORLANDO EAST, SOWETO, 1804. (4) TRANSFER OF PERMIT , PERMIT NO. 7088766/0 FROM LATRL TRADING ENTERPRISE (9 X PASSENGERS, DISTRICT: JOHANNESBURG). (7) AUTHORITY AS IN LAST MENTIONED PERMIT(S).

OP.8402116. (2) JMT TOURS AND SAFARI CC ID NO 199700844823. POSTAL ADDRESS: P O BOX 722, NEWTOWN, NEWTOWN, 2113. (4) TRANSFER OF PERMIT, PERMIT NO. 7029280/2 FROM MOTSOGI J. T/A JMT TOURS & SAFARIS (18 X PASSENGERS, DISTRICT: JOHANNESBURG). (7) AUTHORITY AS IN LAST MENTIONED PERMIT(S)

OP.8402117. (2) ISONGO ELIHLE TOURS AND TRANSFERS ID NO 200816918123. (3) DISTRICT: JOHANNESBURG. POSTAL ADDRESS: 20 GLOUCESTER AVENUE, SANDRINGHAM, JHB, 2192. (4) NEW APPLICATION. (5) 1 X 4 PASSENGERS. (6) THE CONVEYANCE OF TAXI PASSENGERS. (7) AUTHORITY: THE CONVEYANCE OF A METERED TAXI SERVICE: NATIONAL ROUTE CODE: PONDE PONDE CODE: BOARD ROUTE CODE: 8965207 DESTINATION: TO ANY WHERE IN THE REPUBLIC OF SOUTH AFRICA. (THIS MUST BE IN ACCORDANCE WITH APPLICATION MADE BEFORE THE GAUTENG PROVINCIAL REGULATORY ENTITY. ORIGIN: THE OPERATOR ISALLOWED TO PICK UP FROM ANYWHERE IN BRAAMFONTEIN CNR JORISSON AND STATION STREET TAXI RANK IN GAUTENG PROVINCE AT RANKING DESCRIPTION: MY STAND FOR HIRE AT A RANK AS DEFINED ABOVE AND IS AVAILABLE TIME TABLE :NOT APPLICABLE TIME TABLE :NOT APPLICABLE SERVICE CONDITIONS IMPOSED BY THE GAUTENG PROVINCIAL ENTITY: 1. THIS OPERATING LICENSE IS SUBJECT TO ALL PROVISIONS OF THE NATIONALLAND TRANSPORT ACT 05 OF 2009, THE NATIONAL LAND TRANSPORT REGULATIONS OF2009, THE REGULATIONS OF GAUTENG PUBLIC TRANSPORT REGULATORY ENTITY OF 2011, NATIONAL ROAD TRAFFIC ACT 93 OF 1996, REGULATIONS IN TERMS OF THE NATIONAL ROAD TRAFFIC ACT, 1996 AND ALL THE BY -LAWS RELEVANT TO THE LOCAL AUTHORITIES WHERE THE OPERATOR OPERATES. 2. A VALID CERTIFICATE OF FITNESS (COF) MUST BE SUBMITTED TO THE GAUTENG PROVINCIAL REGULATORY ENTITY, ON AN ANNUAL BASIS THAT IS, ONE YEAR FROM DATE OF ISSUE. PROVINCIAL REGULATORY ENTITY, ON AN ANNUAL BASIS THAT IS, ONE YEAR FROM DATE OF ISSUE.
THE DISTINGUISHING MARK ISSUED WITH THE OPERATING LICENCE MUST BE DISPLAYED ON THE VEHICLE AT ALL TIMES IN THE MANNER PRESCRIBED
4.6. THE OPERATOR ALLOWED TO OPERATE A PUBLIC TRANSPORT SERVICE BY MEANS OF MOTOR VEHICLE IS DESIGNED, OR LAWFULLY ADAPTED, IN COMPLIANCE WITH THE NATIONAL ROAD TRAFFIC ACT, (ACT93 OF 1996), TO CARRY FEWER THAN (05) SEATED PERSONS, INCLUDING THE DRIVER, WHERE THAT VEHICLE:
(A) IS AVAILABLE FOR HIRE BY HAILING, BY TELEPHONE OR OTHERWISE;
(B) MAY STAND FOR HIRE AT A RANK AS DEFINED ABOVE; AND
(C) IS EQUIPPED WITH A SEALED METER CALIBRATED TO THE SPECIFIC VEHICLE IN USE, IN GOOD WORKING ORDER, FOR THE PURPOSE OF DETERMINING THE FARE PAYABLE
7. METERED TAXIS MAY LEAVE THEIR DEFINED AREAS OF OPERATING IF:
> THEY CARRY THE SAME PASSENGERS TO AND FROM THEIR DESTINATIONS OF OR IF
> THE VEHICLE MUST BE MARKED IN THE PRESCRIBED MANNER.
9. THE VEHICLE HAT WAS APPROVED FOR THE OPERATIONS SHALL NOT BE ALTERED
WITHOUT THE GAUTENG PROVINCIAL REGULATORY ENTITYS APPROVAL.
10.A METERET TAXI MAY BE OPERATED AT A FARE NOT DETERMINED BY THE METER IF THE FARE FOR THE PARTICULAR JOURNEY IS AGREED BEFORE THE JOURNEY BEGINS .
9. THE AUTHORITY AND CONDITIONS CONTAINED HEREIN MY BE REVEIWED AT ANY TIME OF ISSUE.

NOTE: THESE CONDITIONS MUST BE DISPLAYED WITHIN THE VEHICLE AT ALL TIMES 9. THE VEHICLE THAT WAS APPROVED FOR THE OPERATIONS MAY NOT BE ALTERED WITHOUT BOARD'S APPROVAL. 10. A METERED TAXI MAY BE OPERATED AT A FARE DETEREMINED BY THE METER IF THE FARE FOR THE PARTICULAR JOURNEY IS AGREED BEFORE THE JOURNEY BEGINS. 11. THE AUTHORITIES AND CONDITIONS CONTAINED HEREIN MAY BE REVIEWED AT ANY TIME.

THESE CONDITIONS MUST BE DISPLAYED WITHIN THE VEHICLE NOTE:

OP.8402118. (2) KEKANE JK ID NO 8401255665087. (3) DISTRICT: JOHANNESBURG. POSTAL ADDRESS: 1118 KENTUCKY CRESCENT, COSMO EXT EXT 10, 2158. (4) NEW APPLICATION. (5) 1 X 6 PASSENGERS. (6) THE CONVEYANCE OF TAXI PASSENGERS. (7) AUTHORITY: THE CONVEYANCE OF A METERED TAXI SERVICE: NATIONAL ROUTE CODE: PONDE CODE: (3) DISTRICT: T, COSMO EXT 10, COSMO

BOARD ROUTE CODE: 8965121 DESTINATION: TO ANY WHERE IN THE REPUBLIC OF SOUTH AFRICA. (THIS MUST BE IN ACCORDANCE WITH APPLICATION MADE BEFORE THE GAUTENG PROVINCIAL REGULATORY ENTITY

ORIGIN: THE OPERATOR ISALLOWED TO PICK UP FROM ANYWHERE IN JHB USE CORNER RISSIK STREET AND COMMISSIONRT IN GAUTENG PROVINCE DESCRIPTION:MY STAND FOR HIRE AT A RANK AS DEFINED ABOVE AND IS AVAILABLE TIME TABLE :NOT APPLICABLE

TIME TABLE :NOT APPLICABLE SERVICE CONDITIONS IMPOSED BY THE GAUTENG PROVINCIAL ENTITY: 1. THIS OPERATING LICENSE IS SUBJECT TO ALL PROVISIONS OF THE NATIONALLAND TRANSPORT ACT 05 OF 2009, THE NATIONAL LAND TRANSPORT REGULATIONS OF2009 ,THE REGULATIONS OF GAUTENG PUBLIC TRANSPORT REGULATORY ENTITY OF 2011,NATIONAL ROAD TRAFFIC ACT 93 OF 1996, REGULATIONS IN TERMS OF THE NATIONAL ROAD TRAFFIC ACT,1996 AND ALL THE BY -LAWS RELEVANT TO THE LOCAL AUTHORITIES WHERE THE OPERATOR OPERATES. 2. A VALID CERTIFICATE OF FITNESS (COF) MUST BE SUBMITTED TO THE GAUTENG PROVINCIAL REGULATORY ENTITY,ON AN ANNUAL BASIS THAT IS,ONE YEAR FROM DATE OF JESUE

PROVINCIAL REGULATORY ENTITY, ON AN ANNUAL BASIS THAT IS, ONE IEAR FROM DATE OF ISSUE. 3. THE DISTINGUISHING MARK ISSUED WITH THE OPERATING LICENCE MUST BE DISPLAYED ON THE VEHICLE AT ALL TIMES IN THE MANNER PRESCRIBED 4.6. THE OPERATOR ALLOWED TO OPERATE A PUBLIC TRANSPORT SERVICE BY MEANS OF MOTOR VEHICLE IS DESIGNED, OR LAWFULLY ADAPTED, IN COMPLIANCE WITH THE NATIONAL ROAD TRAFFIC ACT, (ACT93 OF 1996), TO CARRY FEWER THAN (05) SEATED PERSONS, INCLUDING THE DRIVER, WHERE THAT VEHICLE: (A) IS AVAILABLE FOR HIRE BY HAILING, BY TELEPHONE OR OTHERWISE; (B) MAY STAND FOR HIRE AT A RANK AS DEFINED ABOVE; AND (C) IS EQUIPPED WITH A SEALED METER CALIBRATED TO THE SPECIFIC VEHICLE IN USE, IN GOOD WORKING ORDER, FOR THE PURPOSE OF DETERMINING THE FARE PAYABLE 7. METERED TAXIS MAY LEAVE THEIR DEFINED AREAS OF OPERATING IF: > THEY CARRY THE SAME PASSENGERS TO AND FROM THEIR DESTINATIONS OF OR IF > THE TAXI RETURNS EMPTY.

> THEY CARRY THE SAME PASSENGERS TO AND FROM THEIR DESTINATIONS OF OR IF
> THE TAXI RETURNS EMPTY.
8. THE VEHICLE MUST BE MARKED IN THE PRESCRIBED MANNER.
9. THE VEHICLE THAT WAS APPROVED FOR THE OPERATIONS SHALL NOT BE ALTERED
WITHOUT THE GAUTENG PROVINCIAL REGULATORY ENTITYS APPROVAL.
10. A METERET TAXI MAY BE OPERATED AT A FARE NOT DETERMINED BY THE METER IF
THE FARE FOR THE PARTICULAR JOURNEY IS AGREED BEFORE THE JOURNEY BEGINS .
9. THE AUTHORITY AND CONDITIONS CONTAINED HEREIN MY BE REVEIWED AT ANY TIME
NOTE: THESE CONDITIONS MUST BE DISPLAYED WITHIN THE VEHICLE AT ALL TIMES
9. THE VEHICLE THAT WAS APPROVED FOR THE OPERATIONS MAY NOT BE ALTERED
WITHOUT BOARD'S APPROVAL.
10 A METERED TAXI MAY BE OPERATED AT A FARE DETEREMINED BY THE METER IF

10. A METERED TAXI MAY BE OPERATED AT A FARE DETEREMINED BY THE METER IF THE FARE FOR THE PARTICULAR JOURNEY IS AGREED BEFORE THE JOURNEY BEGINS. 11. THE AUTHORITIES AND CONDITIONS CONTAINED HEREIN MAY BE REVIEWED AT ANY TIME.

THESE CONDITIONS MUST BE DISPLAYED WITHIN THE VEHICLE NOTE:

OP.8402119. (2) KHOZA SM ID NO 6609035640087. (3) DISTRICT: JOHANNESBURG. POSTAL ADDRESS: 128 SPHIWE VILLAGE, DOBSONVILLE, SOWETO, 1863. (4) NEW APPLICATION. (5) 1 X 4 PASSENGERS. (6) THE CONVEYANCE OF TAXI PASSENGERS. (7) AUTHORITY: BFF

BFF THE REGULATIONS OF GAUTENG PUBLIC TRANSPORT REGULATORY ENTITY OF 2011,NATIONAL ROAD TRAFFIC ACT 93 OF 1996, REGULATIONS IN TERMS OF THE NATIONAL ROAD TRAFFIC ACT,1996 AND ALL THE BY -LAWS RELEVANT TO THE LOCAL AUTHORITIES WHERE THE OPERATOR OPERATES. 2. A VALID CERTIFICATE OF FITNESS (COF) MUST BE SUBMITTED TO THE GAUTENG PROVINCIAL REGULATORY ENTITY,ON AN ANNUAL BASIS THAT IS,ONE YEAR FROM DATE

OF ISSUE. 3. THE DISTINGUISHING MARK ISSUED WITH THE OPERATING LICENCE MUST BE

3. THE DISTINGUISHING MARK ISSUED WITH THE OPERATING DICENCE MOST BE DISPLAYED ON THE VEHICLE AT ALL TIMES IN THE MANNER PRESCRIBED 4.6. THE OPERATOR ALLOWED TO OPERATE A PUBLIC TRANSPORT SERVICE BY MEANS OF MOTOR VEHICLE IS DESIGNED, OR LAWFULLY ADAPTED, IN COMPLIANCE WITH THE NATIONAL ROAD TRAFFIC ACT, (ACT93 OF 1996), TO CARRY FEWER THAN (05) SEATED

PERSONS, INCLUDING THE DRIVER, WHERE THAT VEHICLE: (A) IS AVAILABLE FOR HIRE BY HAILING, BY TELEPHONE OR OTHERWISE; (B) MAY STAND FOR HIRE AT A RANK AS DEFINED ABOVE; AND (C) IS EQUIPPED WITH A SEALED METER CALIBRATED TO THE SPECIFIC VEHICLE IN USE, IN GOOD WORKING ORDER, FOR THE PURPOSE OF DETERMINING THE FARE PAYABLE 7. METERED TAXIS MAY LEAVE THEIR DEFINED AREAS OF OPERATING IF: > THEY CARRY THE SAME PASSENGERS TO AND FROM THEIR DESTINATIONS OF OR IF > THEY CARRY THE SAME PASSENGERS TO AND FROM THEIR DESTINATIONS OF OR IF > THE TAXI RETURNS EMPTY. 8. THE VEHICLE MUST BE MARKED IN THE PRESCRIBED MANNER. 9.THE VEHICLE THAT WAS APPROVED FOR THE OPERATIONS SHALL NOT BE ALTERED WITHOUT THE GAUTENG PROVINCIAL REGULATORY ENTITYS APPROVAL. 10.A METERET TAXI MAY BE OPERATED AT A FARE NOT DETERMINED BY THE METER IF THE FARE FOR THE PARTICULAR JOURNEY IS AGREED BEFORE THE JOURNEY BEGINS . 9.THE AUTHORITY AND CONDITIONS CONTAINED HEREIN MY BE REVEIWED AT ANY TIME NOTE: THESE CONDITIONS MUST BE DISPLAYED WITHIN THE VEHICLE AT ALL TIMES OP.8402120. (2) MIYEN TTW ID NO 8107250768087. (3) DISTRICT: JOHANNESBURG. POSTAL ADDRESS: 15 SUMMERFIELDS, THIRD ROAD HALFWAY HOUSE, MIDRAND, 1685. (4) NEW APPLICATION. (5) 1 X 4 PASSENGERS. (6) THE CONVEYANCE OF TAXI PASSENGERS. (7) AUTHORITY: THE CONVEYANCE OF A METERED TAXI SERVICE: NATIONAL ROUTE CODE: BOARD ROUTE CODE: 9954799 BOARD ROUTE CODE: 8954788 DESTINATION: TO ANY WHERE IN THE REPUBLIC OF SOUTH AFRICA. (THIS MUST BE IN ACCORDANCE WITH APPLICATION MADE BEFORE THE GAUTENG PROVINCIAL REGULATORY ENTITY. ORIGIN: THE OPERATOR ISALLOWED TO PICK UP FROM ANYWHERE IN JHB USE CORNER HARISON & COMMIISSIONER STREET TAXI RANK IN GAUTENG PROVINCE AT RANKING DESCRIPTION: MY STAND FOR HIRE AT A RANK AS DEFINED ABOVE AND IS AVAILABLE TIME TABLE :NOT APPLICABLE SERVICE CONDITIONS IMPOSED BY THE GAUTENG PROVINCIAL ENTITY: 1. THIS OPERATING LICENSE IS SUBJECT TO ALL PROVISIONS OF THE NATIONALLAND TRANSPORT ACT 05 OF 2009, THE NATIONAL LAND TRANSPORT REGULATIONS OF2009 , THE REGULATIONS OF GAUTENG PUBLIC TRANSPORT REGULATORY ENTITY OF 2011,NATIONAL ROAD TRAFFIC ACT 93 OF 1996 , REGULATIONS IN TERMS OF THE NATIONAL ROAD TRAFFIC ACT, 1996 AND ALL THE BY -LAWS RELEVANT TO THE LOCAL AUTHORITIES WHERE THE OPERATOR OPERATES. 2. A VALID CERTIFICATE OF FITNESS (COF) MUST BE SUBMITTED TO THE GAUTENG PROVINCIAL REGULATORY ENTITY, ON AN ANNUAL BASIS THAT IS, ONE YEAR FROM DATE OF ISSUE. ENTITY. OF ISSUE. 3. THE DISTINGUISHING MARK ISSUED WITH THE OPERATING LICENCE MUST BE DISPLAYED ON THE VEHICLE AT ALL TIMES IN THE MANNER PRESCRIBED 4.6. THE OPERATOR ALLOWED TO OPERATE A PUBLIC TRANSPORT SERVICE BY MEANS OF MOTOR VEHICLE IS DESIGNED, OR LAWFULLY ADAPTED, IN COMPLIANCE WITH THE NATIONAL ROAD TRAFFIC ACT, (ACT93 OF 1996), TO CARRY FEWER THAN (05) SEATED PERSONS, INCLUDING THE DRIVER, WHERE THAT VEHICLE: (A) IS AVAILABLE FOR HIRE BY HAILING, BY TELEPHONE OR OTHERWISE; (B) MAY STAND FOR HIRE AT A RANK AS DEFINED ABOVE; AND (C) IS EQUIPPED WITH A SEALED METER CALIBRATED TO THE SPECIFIC VEHICLE IN USE, IN GOOD WORKING ORDER, FOR THE PURPOSE OF DETERMINING THE FARE PAYABLE 7. METERED TAXIS MAY LEAVE THEIR DEFINED AREAS OF OPERATING IF: > THEY CARRY THE SAME PASSENGERS TO AND FROM THEIR DESTINATIONS OF OR IF > THE TAXI RETURNS EMPTY. OF ISSUE. > THE TAXI RETURNS EMPTY. 8. THE VEHICLE MUST BE MARKED IN THE PRESCRIBED MANNER. 9. THE VEHICLE THAT WAS APPROVED FOR THE OPERATIONS SHALL NOT BE ALTERED 9. THE VEHICLE THAT WAS APPROVED FOR THE OPERATIONS SHALL NOT BE ALTERED WITHOUT THE GAUTENG PROVINCIAL REGULATORY ENTITYS APPROVAL. 10.A METERET TAXI MAY BE OPERATED AT A FARE NOT DETERMINED BY THE METER IF THE FARE FOR THE PARTICULAR JOURNEY IS AGREED BEFORE THE JOURNEY BEGINS. 9. THE AUTHORITY AND CONDITIONS CONTAINED HEREIN MY BE REVEIWED AT ANY TIME NOTE: THESE CONDITIONS MUST BE DISPLAYED WITHIN THE VEHICLE AT ALL TIMES 9. THE VEHICLE THAT WAS APPROVED FOR THE OPERATIONS MAY NOT BE ALTERED WITHOUT BOARD'S APPROVAL. 10. A METERED TAXI MAY BE OPERATED AT A FARE DETEREMINED BY THE METER IF THE FARE FOR THE PARTICULAR JOURNEY IS AGREED BEFORE THE JOURNEY BEGINS. 11. THE AUTHORITIES AND CONDITIONS CONTAINED HEREIN MAY BE REVIEWED AT ANY 11. TIME. OP.8402122. (2) TSHABALALA DT ID NO 6802105598083. (3) DISTRICT: JOHANNESBURG. POSTAL ADDRESS: 1129-32 TSWELOPELE STREET, DEVLAND EXT 27, FREEDOM PARK JHB, 1813. (4) NEW APPLICATION. (5) 1 X 6 PASSENGERS. (6) THE CONVEYANCE OF TAXI PASSENGERS. (7) AUTHORITY: THE CONVEYANCE OF A METERED TAXI SERVICE: NATIONAL ROUTE CODE: BOARD ROUTE CODE: NOTE: THESE CONDITIONS MUST BE DISPLAYED WITHIN THE VEHICLE BOARD ROUTE CODE: 8956495 DESTINATION: TO ANY WHERE IN THE REPUBLIC OF SOUTH AFRICA.(THIS MUST BE IN ACCORDANCE WITH APPLICATION MADE BEFORE THE GAUTENG PROVINCIAL REGULATORY ENTITY.

ORIGIN: THE OPERATOR ISALLOWED TO PICK UP SHALL USE FROM KEMPTON PARK PARK CNR PRETORIA AND CENTRAL STREET PARANKING /PARKING/HOLDING/FACILITY DESCRIPTION: MY STAND FOR HIRE AT A RANK AS DEFINED ABOVE AND IS AVAILABLE TIME TABLE : NOT APPLICABLE SERVICE CONDITIONS IMPOSED BY THE GAUTENG PROVINCIAL ENTITY: 1. THIS OPERATING LICENSE IS SUBJECT TO ALL PROVISIONS OF THE NATIONALLAND TRANSPORT ACT 05 OF 2009, THE NATIONAL LAND TRANSPORT REGULATIONS OF2009 , THE REGULATIONS OF GAUTENG PUBLIC TRANSPORT REGULATORY ENTITY OF 2011, NATIONAL ROAD TRAFFIC ACT 93 OF 1996 , REGULATIONS IN TERMS OF THE NATIONAL ROAD TRAFFIC ACT, 1996 AND ALL THE BY -LAWS RELEVANT TO THE LOCAL AUTHORITIES WHERE THE OPERATOR OPERATES. 2. A VALID CERTIFICATE OF FITNESS (COF) MUST BE SUBMITTED TO THE GAUTENG PROVINCIAL REGULATORY ENTITY, ON AN ANNUAL BASIS THAT IS, ONE YEAR FROM DATE OF ISSUE.

OF ISSUE

OF ISSUE. 3. THE DISTINGUISHING MARK ISSUED WITH THE OPERATING LICENCE MUST BE DISPLAYED ON THE VEHICLE AT ALL TIMES IN THE MANNER PRESCRIBED 4.6. THE OPERATOR ALLOWED TO OPERATE A PUBLIC TRANSPORT SERVICE BY MEANS OF MOTOR VEHICLE IS DESIGNED, OR LAWFULLY ADAPTED, IN COMPLIANCE WITH THE NATIONAL ROAD TRAFFIC ACT, (ACT93 OF 1996), TO CARRY FEWER THAN (05) SEATED PERSONS, INCLUDING THE DRIVER, WHERE THAT VEHICLE: (A) IS AVAILABLE FOR HIRE BY HAILING, BY TELEPHONE OR OTHERWISE; (B) MAY STAND FOR HIRE AT A RANK AS DEFINED ABOVE; AND (C) IS EQUIPPED WITH A SEALED METER CALIBRATED TO THE SPECIFIC VEHICLE IN USE, IN GOOD WORKING ORDER, FOR THE PURPOSE OF DETERMINING THE FARE PAYABLE 7. METERED TAXIS MAY LEAVE THEIR DEFINED AREAS OF OPERATING IF: > THEY CARRY THE SAME PASSENGERS TO AND FROM THEIR DESTINATIONS OF OR IF > THE TAXI RETURNS EMPTY.

> THE TAXI RETURNS EMPTY

8. THE VEHICLE MUST BE MARKED IN THE PRESCRIBED MANNER.

8. THE VEHICLE MUST BE MARKED IN THE PRESCRIBED MANNER. 9.THE VEHICLE THAT WAS APPROVED FOR THE OPERATIONS SHALL NOT BE ALTERED WITHOUT THE GAUTENG PROVINCIAL REGULATORY ENTITYS APPROVAL. 10.A METERET TAXI MAY BE OPERATED AT A FARE NOT DETERMINED BY THE METER IF THE FARE FOR THE PARTICULAR JOURNEY IS AGREED BEFORE THE JOURNEY BEGINS . 9.THE AUTHORITY AND CONDITIONS CONTAINED HEREIN MY BE REVEIWED AT ANY TIME NOTE: THESE CONDITIONS MUST BE DISPLAYED WITHIN THE VEHICLE AT ALL TIMES 9. THE VEHICLE THAT WAS APPROVED FOR THE OPERATIONS MAY NOT BE ALTERED WITHOUT BOARD'S APPROVAL. 10. A METERED TAXI MAY BE OPERATED AT A FARE DETEREMINED BY THE METER IF THE FARE FOR THE PARTICULAR JOURNEY IS AGREED BEFORE THE JOURNEY BEGINS. 11. THE AUTHORITIES AND CONDITIONS CONTAINED HEREIN MAY BE REVIEWED AT ANY TIME.

TIME.

OP.8402123. (2) SIBIYA ME ID NO 5002245362083. (3) DISTRICT: JOHANNESBURG. POSTAL ADDRESS: 018 SPRINTSIELE STREET, VEREENIGING, VEREENIGING, 1939. (4) NEW APPLICATION. (5) 1 X 4 PASSENGERS. (6) THE CONVEYANCE OF TAXI PASSENGERS. (7) AUTHORITY: THE CONVEYANCE OF A METERED TAXI SERVICE: NATIONAL ROUTE CODE: BOARD ROUTE CODE: BOARD ROUTE CODE:

BOARD ROUTE CODE: 8966244 DESTINATION: TO ANY WHERE IN THE REPUBLIC OF SOUTH AFRICA. (THIS MUST BE IN ACCORDANCE WITH APPLICATION MADE BEFORE THE GAUTENG PROVINCIAL REGULATORY ENTITY.

ORIGIN: THE OPERATOR ISALLOWED TO PICK UP FROM ARROW PARK VEREENIGING N IN SEDIBEBG

IN SEDIBEBG . DESCRIPTION:MY STAND FOR HIRE AT A RANK AS DEFINED ABOVE AND IS AVAILABLE TIME TABLE :NOT APPLICABLE SERVICE CONDITIONS IMPOSED BY THE GAUTENG PROVINCIAL ENTITY: 1. THIS OPERATING LICENSE IS SUBJECT TO ALL PROVISIONS OF THE NATIONALLAND TRANSPORT ACT 05 OF 2009, THE NATIONAL LAND TRANSPORT REGULATIONS OF2009 ,THE REGULATIONS OF GAUTENG PUBLIC TRANSPORT REGULATORY ENTITY OF 2011, NATIONAL ROAD TRAFFIC ACT 93 OF 1996 ,REGULATIONS IN TERMS OF THE NATIONAL ROAD TRAFFIC ACT, 1996 AND ALL THE BY -LAWS RELEVANT TO THE LOCAL AUTHORITIES WHERE THE OPERATOR OPERATES. 2. A VALID CERTIFICATE OF FITNESS (COF) MUST BE SUBMITTED TO THE GAUTENG PROVINCIAL REGULATORY ENTITY, ON AN ANNUAL BASIS THAT IS, ONE YEAR FROM DATE OF ISSUE.

OF ISSUE.

OF ISSUE. 3. THE DISTINGUISHING MARK ISSUED WITH THE OPERATING LICENCE MUST BE DISPLAYED ON THE VEHICLE AT ALL TIMES IN THE MANNER PRESCRIBED 4.6. THE OPERATOR ALLOWED TO OPERATE A PUBLIC TRANSPORT SERVICE BY MEANS OF MOTOR VEHICLE IS DESIGNED, OR LAWFULLY ADAPTED,IN COMPLIANCE WITH THE NATIONAL ROAD TRAFFIC ACT, (ACT93 OF 1996), TO CARRY FEWER THAN (05) SEATED PERSONS, INCLUDING THE DRIVER, WHERE THAT VEHICLE: (A) IS AVAILABLE FOR HIRE BY HAILING, BY TELEPHONE OR OTHERWISE; (B) MAY STAND FOR HIRE AT A RANK AS DEFINED ABOVE; AND (C) IS EQUIPPED WITH A SEALED METER CALIBRATED TO THE SPECIFIC VEHICLE IN USE, IN GOOD WORKING ORDER, FOR THE PURPOSE OF DETERMINING THE FARE PAYABLE 7. METERED TAXIS MAY LEAVE THEIR DEFINED AREAS OF OPERATING IF: > THEY CARRY THE SAME PASSENGERS TO AND FROM THEIR DESTINATIONS OF OR IF

> THE TAXI RETURNS EMPTY.
8. THE VEHICLE MUST BE MARKED IN THE PRESCRIBED MANNER.
9.THE VEHICLE THAT WAS APPROVED FOR THE OPERATIONS SHALL NOT BE ALTERED
WITHOUT THE GAUTENG PROVINCIAL REGULATORY ENTITYS APPROVAL.
10.A METERET TAXI MAY BE OPERATED AT A FARE NOT DETERMINED BY THE METER IF
THE FARE FOR THE PARTICULAR JOURNEY IS AGREED BEFORE THE JOURNEY BEGINS.
9.THE AUTHORITY AND CONDITIONS CONTAINED HEREIN MY BE REVEIWED AT ANY TIME
NOTE: THESE CONDITIONS MUST BE DISPLAYED WITHIN THE VEHICLE AT ALL TIMES
9. THE VEHICLE THAT WAS APPROVED FOR THE OPERATIONS MAY NOT BE ALTERED
WITHOUT BOARD'S APPROVAL. 10. A METERED TAXI MAY BE OPERATED AT A FARE DETEREMINED BY THE METER IF THE FARE FOR THE PARTICULAR JOURNEY IS AGREED BEFORE THE JOURNEY BEGINS. 11. THE AUTHORITIES AND CONDITIONS CONTAINED HEREIN MAY BE REVIEWED AT ANY TIME. NOTE: THESE CONDITIONS MUST BE DISPLAYED WITHIN THE VEHICLE OP.8402124. (2) NKOSI S ID NO 6203255320081. (3) DISTRICT: JOHANNESBURG. POSTAL ADDRESS: 83 HAMMOND ROAD, DUNNOTTAR, NIGEL, 1496 (4) NEW APPLICATION. (5) 1 X 4 PASSENGERS. (6) THE CONVEYANCE OF TAXI PASSENGERS. (7) AUTHORITY: THE CONVEYANCE OF A METERED TAXI SERVICE: NATIONAL ROUTE CODE: BOARD ROUTE CODE: 8955405 1496. BOARD ROUTE CODE: 8956495 DESTINATION: TO ANY WHERE IN THE REPUBLIC OF SOUTH AFRICA. (THIS MUST BE IN ACCORDANCE WITH APPLICATION MADE BEFORE THE GAUTENG PROVINCIAL REGULATORY ENTITY. ORIGIN: THE OPERATOR ISALLOWED TO PICK UP SHALL USE FROM KEMPTON PARK PARK CNR PRETORIA AND CENTRAL STREET PARANKING /PARKING/HOLDING/FACILITY DESCRIPTION: MY STAND FOR HIRE AT A RANK AS DEFINED ABOVE AND IS AVAILABLE TIME TABLE : NOT APPLICABLE SERVICE CONDITIONS IMPOSED BY THE GAUTENG PROVINCIAL ENTITY: 1. THIS OPERATING LICENSE IS SUBJECT TO ALL PROVISIONS OF THE NATIONALLAND TRANSPORT ACT 05 OF 2009, THE NATIONAL LAND TRANSPORT REGULATIONS OF2009, THE REGULATIONS OF GAUTENG PUBLIC TRANSPORT REGULATORY ENTITY OF 2011, NATIONAL ROAD TRAFFIC ACT 93 OF 1996, REGULATIONS IN TERMS OF THE NATIONAL ROAD TRAFFIC ACT, 1996 AND ALL THE BY -LAWS RELEVANT TO THE LOCAL AUTHORITIES WHERE THE OPERATOR OPERATES. 2. A VALID CERTIFICATE OF FITNESS (COF) MUST BE SUBMITTED TO THE GAUTENG PROVINCIAL REGULATORY ENTITY, ON AN ANNUAL BASIS THAT IS, ONE YEAR FROM DATE OF ISSUE. ENTITY. PROVINCIAL REGULATORY ENTITY, ON AN ANNUAL BASIS THAT IS, ONE YEAR FROM DATE OF ISSUE. 3. THE DISTINGUISHING MARK ISSUED WITH THE OPERATING LICENCE MUST BE DISPLAYED ON THE VEHICLE AT ALL TIMES IN THE MANNER PRESCRIBED 4.6. THE OPERATOR ALLOWED TO OPERATE A PUBLIC TRANSPORT SERVICE BY MEANS OF MOTOR VEHICLE IS DESIGNED, OR LAWFULLY ADAPTED, IN COMPLIANCE WITH THE NATIONAL ROAD TRAFFIC ACT, (ACT93 OF 1996), TO CARRY FEWER THAN (05) SEATED PERSONS, INCLUDING THE DRIVER, WHERE THAT VEHICLE: (A) IS AVAILABLE FOR HIRE BY HAILING, BY TELEPHONE OR OTHERWISE; (B) MAY STAND FOR HIRE AT A RANK AS DEFINED ABOVE; AND (C) IS EQUIPPED WITH A SEALED METER CALIBRATED TO THE SPECIFIC VEHICLE IN USE, IN GOOD WORKING ORDER, FOR THE PURPOSE OF DETERMINING THE FARE PAYABLE 7. METERED TAXIS MAY LEAVE THEIR DEFINED AREAS OF OPERATING IF: > THEY CARRY THE SAME PASSENGERS TO AND FROM THEIR DESTINATIONS OF OR IF > THE TAXI RETURNS EMPTY. > THE TAXI RETURNS EMPTY. 8. THE VEHICLE MUST BE MARKED IN THE PRESCRIBED MANNER. 9.THE VEHICLE THAT WAS APPROVED FOR THE OPERATIONS SHALL NOT BE ALTERED WITHOUT THE GAUTENG PROVINCIAL REGULATORY ENTITYS APPROVAL. 10.A METERET TAXI MAY BE OPERATED AT A FARE NOT DETERMINED BY THE METER IF THE FARE FOR THE PARTICULAR JOURNEY IS AGREED BEFORE THE JOURNEY BEGINS . 9.THE AUTHORITY AND CONDITIONS CONTAINED HEREIN MY BE REVEIWED AT ANY TIME NOTE: THESE CONDITIONS MUST BE DISPLAYED WITHIN THE VEHICLE AT ALL TIMES 9. THE VEHICLE THAT WAS APPROVED FOR THE OPERATIONS MAY NOT BE ALTERED WITHOUT BOARD'S APPROVAL. 10. A METERED TAXI MAY BE OPERATED AT A FARE DETEREMINED BY THE METER IF THE FARE FOR THE PARTICULAR JOURNEY IS AGREED BEFORE THE JOURNEY BEGINS. 11. THE AUTHORITIES AND CONDITIONS CONTAINED HEREIN MAY BE REVIEWED AT ANY TIME. 8. THE VEHICLE MUST BE MARKED IN THE PRESCRIBED MANNER. TIME. THESE CONDITIONS MUST BE DISPLAYED WITHIN THE VEHICLE NOTE: OP.8402125. (2) NCUBE I ID NO 7211065963080. (3) DISTRICT: JOHANNESBURG. POSTAL ADDRESS: 402 LAKENHEATH, CNR LILY AND HIGH STREET, BEREA, 2198. (4) NEW APPLICATION. (5) 1 X 4 PASSENGERS. (6) THE CONVEYANCE OF TAXI PASSENGERS. (7) AUTHORITY: THE CONVEYANCE OF A METERED TAXI SERVICE: NATIONAL ROUTE CODE: BOARD ROUTE CODE: 9055052 BOARD ROUTE CODE: 8955053 DESTINATION: TO ANY WHERE IN THE REPUBLIC OF SOUTH AFRICA. (THIS MUST BE IN ACCORDANCE WITH APPLICATION MADE BEFORE THE GAUTENG PROVINCIAL REGULATORY ENTITY.

ORIGIN: THE OPERATOR ISALLOWED TO PICK UP SHALL USE O.RTAMBO INTERNATIONAL AIRPORT IN THE GAUTENG PROVINCE AS THE RANKING/PARKING/HOLDING FACILITY DESCRIPTION: MY STAND FOR HIRE AT A RANK AS DEFINED ABOVE AND IS AVAILABLE TIME TABLE : NOT APPLICABLE

TIME TABLE :NOT APPLICABLE SERVICE CONDITIONS IMPOSED BY THE GAUTENG PROVINCIAL ENTITY: 1. THIS OPERATING LICENSE IS SUBJECT TO ALL PROVISIONS OF THE NATIONALLAND TRANSPORT ACT 05 OF 2009, THE NATIONAL LAND TRANSPORT REGULATIONS OF2009, THE REGULATIONS OF GAUTENG PUBLIC TRANSPORT REGULATORY ENTITY OF 2011,NATIONAL ROAD TRAFFIC ACT 93 OF 1996, REGULATIONS IN TERMS OF THE NATIONAL ROAD TRAFFIC ACT,1996 AND ALL THE BY -LAWS RELEVANT TO THE LOCAL AUTHORITIES WHERE THE OPERATOR OPERATES. 2. A VALID CERTIFICATE OF FITNESS (COF) MUST BE SUBMITTED TO THE GAUTENG PROVINCIAL REGULATORY ENTITY,ON AN ANNUAL BASIS THAT IS,ONE YEAR FROM DATE OF JSSUE

A VALID CERTIFICATE OF FITNESS (COF) MUST BE SUBMITTED TO THE GAUTENG PROVINCIAL REGULATORY ENTITY, ON AN ANNUAL BASIS THAT IS, ONE YEAR FROM DATE OF ISSUE.
 THE DISTINGUISHING MARK ISSUED WITH THE OPERATING LICENCE MUST BE DISPLAYED ON THE VEHICLE AT ALL TIMES IN THE MANNER PRESCRIBED 4.6. THE OPERATOR ALLOWED TO OPERATE A PUBLIC TRANSPORT SERVICE BY MEANS OF MOTOR VEHICLE IS DESIGNED, OR LAWFULLY ADAPTED, IN COMPLIANCE WITH THE NATIONAL ROAD TRAFFIC ACT, (ACT93 OF 1996), TO CARRY FEWER THAN (05) SEATED PERSONS, INCLUDING THE DRIVER, WHERE THAT VEHICLE:
 (A) IS AVAILABLE FOR HIRE BY HAILING, BY TELEPHONE OR OTHERWISE;
 (B) MAY STAND FOR HIRE AT A RANK AS DEFINED ABOVE; AND
 (C) IS EQUIPPED WITH A SEALED METER CALIBRATED TO THE SPECIFIC VEHICLE IN USE, IN GOOD WORKING ORDER, FOR THE PURPOSE OF DETERMINING THE FARE PAYABLE 7. METERED TAXIS MAY LEAVE THEIR DEFINED ARBOVE; AND
 (C) IS EQUIPPED WITH A SEALED METER CALIBRATED TO THE SPECIFIC VEHICLE IN USE, IN GOOD WORKING ORDER, FOR THE PURPOSE OF DETERMINING THE FARE PAYABLE 7. METERED TAXIS MAY LEAVE THEIR DEFINED ARAS OF OPERATING IF: > THEY CARRY THE SAME PASSENGERS TO AND FROM THEIR DESTINATIONS OF OR IF > THEY CARRY THE SAME PASSENGERS TO AND FROM THEIR DESTINATIONS OF OR IF
 THE VEHICLE MUST BE MARKED IN THE PRESCRIBED MANNER.
 9. THE VEHICLE MUST BE MARKED IN THE PRESCRIBED MANNER.
 9. THE VEHICLE MUST BE MARKED AT A FARE NOT DETERMINED BY THE METER IF THE FARE FOR THE PARTICULAR JOURNEY IS AGREED BEFORE THE JOURNEY BEGINS .
 9. THE VEHICLE THAT WAS APPROVED FOR THE OPERATIONS MAY NOT BE ALTERED WITHOUT THOR FOR THE PARTICULAR JOURNEY IS AGREED BEFORE THE JOURNEY BEGINS .
 9. THE VEHICLE THAT WAS APPROVED FOR THE OPERATIONS MAY NOT BE ALTERED WITHOUT BOARD'S APPROVAL.
 10. A METERET TAXI MAY BE OPERATED AT A FARE DETERMINED BY THE METER IF THE FARE FOR THE PARTICULAR JOURNEY IS AGREED BEFORE THE JOURNEY BEGINS.</li

TIME.

THESE CONDITIONS MUST BE DISPLAYED WITHIN THE VEHICLE NOTE:

OP.8402126. (2) RAMABULANA PD ID NO 5301275605084. (3) DISTRIC JOHANNESBURG. POSTAL ADDRESS: 2368 DOONKOP X1, SOWETO, SOWETO, 183 NEW APPLICATION. (5) 1 X 4 PASSENGERS. (6) THE CONVEYANCE OF TAXI PASSENGERS. (7) AUTHORITY: THE CONVEYANCE OF A METERED TAXI SERVICE: NATIONAL ROUTE CODE: DODD POCE 101 DISTRICT: 1818. (4)

BOARD ROUTE CODE: 8965121 DESTINATION: TO ANY WHERE

DESTINATION: TO ANY WHERE IN THE REPUBLIC OF SOUTH AFRICA. (THIS MUST BE IN ACCORDANCE WITH APPLICATION MADE BEFORE THE GAUTENG PROVINCIAL REGULATORY ENTITY.

ENTITY. ORIGIN: THE OPERATOR ISALLOWED TO PICK UP FROM ANYWHERE IN JHB USE CORNER RISSIK STREET AND COMMISSIONRT IN GAUTENG PROVINCE DESCRIPTION: MY STAND FOR HIRE AT A RANK AS DEFINED ABOVE AND IS AVAILABLE TIME TABLE :NOT APPLICABLE SERVICE CONDITIONS IMPOSED BY THE GAUTENG PROVINCIAL ENTITY: 1. THIS OPERATING LICENSE IS SUBJECT TO ALL PROVISIONS OF THE NATIONALLAND TRANSPORT ACT 05 OF 2009, THE NATIONAL LAND TRANSPORT REGULATIONS OF2009 , THE REGULATIONS OF GAUTENG PUBLIC TRANSPORT REGULATORY ENTITY OF 2011, NATIONAL ROAD TRAFFIC ACT 93 OF 1996 , REGULATIONS IN TERMS OF THE NATIONAL ROAD TRAFFIC ACT, 1996 AND ALL THE BY -LAWS RELEVANT TO THE LOCAL AUTHORITIES WHERE THE OPERATOR OPERATES. 2. A VALID CERTIFICATE OF FITNESS (COF) MUST BE SUBMITTED TO THE GAUTENG PROVINCIAL REGULATORY ENTITY, ON AN ANNUAL BASIS THAT IS, ONE YEAR FROM DATE OF ISSUE.

OF ISSUE

OF ISSUE. 3. THE DISTINGUISHING MARK ISSUED WITH THE OPERATING LICENCE MUST BE DISPLAYED ON THE VEHICLE AT ALL TIMES IN THE MANNER PRESCRIBED 4.6. THE OPERATOR ALLOWED TO OPERATE A PUBLIC TRANSPORT SERVICE BY MEANS OF MOTOR VEHICLE IS DESIGNED, OR LAWFULLY ADAPTED, IN COMPLIANCE WITH THE NATIONAL ROAD TRAFFIC ACT, (ACT93 OF 1996), TO CARRY FEWER THAN (05) SEATED PERSONS, INCLUDING THE DRIVER, WHERE THAT VEHICLE: (A) IS AVAILABLE FOR HIRE BY HAILING, BY TELEPHONE OR OTHERWISE; (B) MAY STAND FOR HIRE AT A RANK AS DEFINED ABOVE; AND (C) IS EQUIPPED WITH A SEALED METER CALIBRATED TO THE SPECIFIC VEHICLE IN USE, IN GOOD WORKING ORDER, FOR THE PURPOSE OF DETERMINING THE FARE PAYABLE 7. METERED TAXIS MAY LEAVE THEIR DEFINED AREAS OF OPERATING IF: > THEY CARRY THE SAME PASSENGERS TO AND FROM THEIR DESTINATIONS OF OR IF

> THE TAXI RETURNS EMPTY.
8. THE VEHICLE MUST BE MARKED IN THE PRESCRIBED MANNER.
9.THE VEHICLE THAT WAS APPROVED FOR THE OPERATIONS SHALL NOT BE ALTERED
WITHOUT THE GAUTENG PROVINCIAL REGULATORY ENTITYS APPROVAL.
10.A METERET TAXI MAY BE OPERATED AT A FARE NOT DETERMINED BY THE METER IF
THE FARE FOR THE PARTICULAR JOURNEY IS AGREED BEFORE THE JOURNEY BEGINS .
9.THE AUTHORITY AND CONDITIONS CONTAINED HEREIN MY BE REVEIWED AT ANY TIME
NOTE: THESE CONDITIONS MUST BE DISPLAYED WITHIN THE VEHICLE AT ALL TIMES
9. THE VEHICLE THAT WAS APPROVED FOR THE OPERATIONS MAY NOT BE ALTERED
WITHOUT BOARD'S APPROVAL.
10 A METERED TAXI MAY BE OPERATED AT A FARE DETEREMINED BY THE METER IF 10. A METERED TAXI MAY BE OPERATED AT A FARE DETEREMINED BY THE METER IF THE FARE FOR THE PARTICULAR JOURNEY IS AGREED BEFORE THE JOURNEY BEGINS. 11. THE AUTHORITIES AND CONDITIONS CONTAINED HEREIN MAY BE REVIEWED AT ANY TIME. NOTE: THESE CONDITIONS MUST BE DISPLAYED WITHIN THE VEHICLE OP.8402127. (2) HELGAPHASE (PTY) LTD ID NO 201422500307. (3) DISTRICT: JOHANNESBURG. POSTAL ADDRESS: 3A ROBERTS ROAD, BEDFORDVIEW, BEDFORDVIEW, 2007. (4) NEW APPLICATION. (5) 1 X 6 PASSENGERS. (6) THE CONVEYANCE OF TAXI PASSENGERS. (7) AUTHORITY: GHD OP.8402128. (2) HELGAPHASE (PTY) LTD ID NO 201422500307. (3) DISTRICT: JOHANNESBURG. POSTAL ADDRESS: 3A ROBERTS ROAD, BEDFORDVIEW, BEDFORDVIEW, 2007. (4) NEW APPLICATION. (5) 1 X 6 PASSENGERS. (6) THE CONVEYANCE OF TAXI PASSENGERS. (7) AUTHORITY: THE CONVEYANCE OF A METERED TAXI SERVICE: NATIONAL ROUTE CODE: DOADD ROUTE CODE: BOARD ROUTE CODE: 8965121 DESTINATION: TO ANY WHERE IN THE REPUBLIC OF SOUTH AFRICA.(THIS MUST BE IN ACCORDANCE WITH APPLICATION MADE BEFORE THE GAUTENG PROVINCIAL REGULATORY ENTITY. ORIGIN: THE OPERATOR ISALLOWED TO PICK UP FROM ANYWHERE IN JHB USE CORNER RISSIK STREET AND COMMISSIONRT IN GAUTENG PROVINCE DESCRIPTION: MY STAND FOR HIRE AT A RANK AS DEFINED ABOVE AND IS AVAILABLE TIME TABLE :NOT APPLICABLE SERVICE CONDITIONS IMPOSED BY THE GAUTENG PROVINCIAL ENTITY: 1. THIS OPERATING LICENSE IS SUBJECT TO ALL PROVISIONS OF THE NATIONALLAND TRANSPORT ACT 05 OF 2009, THE NATIONAL LAND TRANSPORT REGULATIONS OF2009 , THE REGULATIONS OF GAUTENG PUBLIC TRANSPORT REGULATORY ENTITY OF 2011, NATIONAL ROAD TRAFFIC ACT 93 OF 1996 , REGULATIONS IN TERMS OF THE NATIONAL ROAD TRAFFIC ACT, 1996 AND ALL THE BY -LAWS RELEVANT TO THE LOCAL AUTHORITIES WHERE THE OPERATOR OPERATES. 2. A VALID CERTIFICATE OF FITNESS (COF) MUST BE SUBMITTED TO THE GAUTENG PROVINCIAL REGULATORY ENTITY, ON AN ANNUAL BASIS THAT IS, ONE YEAR FROM DATE OF ISSUE. ENTITY. OF ISSUE. 3. THE DISTINGUISHING MARK ISSUED WITH THE OPERATING LICENCE MUST BE 3. THE DISTINGUISHING MARK ISSUED WITH THE OPERATING LICENCE MUST BE DISPLAYED ON THE VEHICLE AT ALL TIMES IN THE MANNER PRESCRIBED 4.6. THE OPERATOR ALLOWED TO OPERATE A PUBLIC TRANSPORT SERVICE BY MEANS OF MOTOR VEHICLE IS DESIGNED, OR LAWFULLY ADAPTED,IN COMPLIANCE WITH THE NATIONAL ROAD TRAFFIC ACT, (ACT93 OF 1996), TO CARRY FEWER THAN (05) SEATED PERSONS, INCLUDING THE DRIVER, WHERE THAT VEHICLE: (A) IS AVAILABLE FOR HIRE BY HAILING, BY TELEPHONE OR OTHERWISE; (B) MAY STAND FOR HIRE AT A RANK AS DEFINED ABOVE; AND (C) IS EQUIPPED WITH A SEALED METER CALIBRATED TO THE SPECIFIC VEHICLE IN USE, IN GOOD WORKING ORDER, FOR THE PURPOSE OF DETERMINING THE FARE PAYABLE 7. METERED TAXIS MAY LEAVE THEIR DEFINED AREAS OF OPERATING IF: > THEY CARRY THE SAME PASSENGERS TO AND FROM THEIR DESTINATIONS OF OR IF > THE TAXI RETURNS EMPTY. > THEY CARRY THE SAME PASSENGERS TO AND FROM THEIR DESTINATIONS OF OR IF
> THE TAXI RETURNS EMPTY.
8. THE VEHICLE MUST BE MARKED IN THE PRESCRIBED MANNER.
9.THE VEHICLE THAT WAS APPROVED FOR THE OPERATIONS SHALL NOT BE ALTERED
WITHOUT THE GAUTENG PROVINCIAL REGULATORY ENTITYS APPROVAL.
10.A METERET TAXI MAY BE OPERATED AT A FARE NOT DETERMINED BY THE METER IF
THE FARE FOR THE PARTICULAR JOURNEY IS AGREED BEFORE THE JOURNEY BEGINS .
9.THE AUTHORITY AND CONDITIONS CONTAINED HEREIN MY BE REVEIWED AT ANY TIME
NOTE: THESE CONDITIONS MUST BE DISPLAYED WITHIN THE VEHICLE AT ALL TIMES
9. THE VEHICLE THAT WAS APPROVED FOR THE OPERATIONS MAY NOT BE ALTERED
WITHOUT BOARD'S APPROVAL.
10. A METERED TAXI MAY BE OPERATED AT A FARE DETEREMINED BY THE METER IF 10. A METERED TAXI MAY BE OPERATED AT A FARE DETEREMINED BY THE METER IF THE FARE FOR THE PARTICULAR JOURNEY IS AGREED BEFORE THE JOURNEY BEGINS. THE AUTHORITIES AND CONDITIONS CONTAINED HEREIN MAY BE REVIEWED AT ANY 11. TIME. THESE CONDITIONS MUST BE DISPLAYED WITHIN THE VEHICLE NOTE: (3) DISTRICT:

OP.8402129. (2) HELGAPHASE (PTY) LTD ID NO 201422500307. (3) DISTRIC JOHANNESBURG. POSTAL ADDRESS: 3A ROBERTS ROAD, BEDFORDVIEW, BEDFORDVIEW, 2007. (4) NEW APPLICATION. (5) 1 X 8 PASSENGERS. (6) THE CONVEYANCE OF TAXI PASSENGERS. (7) AUTHORITY:

No. 38964 75

THE CONVEYANCE OF A METERED TAXI SERVICE: NATIONAL ROUTE CODE: NATIONAL ROULE CODE: BOARD ROUTE CODE: 8965121 DESTINATION: TO ANY WHERE IN THE REPUBLIC OF SOUTH AFRICA. (THIS MUST BE IN ACCORDANCE WITH APPLICATION MADE BEFORE THE GAUTENG PROVINCIAL REGULATORY ENTITY. ORIGIN: THE OPERATOR ISALLOWED TO PICK UP FROM ANYWHERE IN JHB USE CORNER RISSIK STREET AND COMMISSIONRT IN GAUTENG PROVINCE DESCRIPTION: MY STAND FOR HIRE AT A RANK AS DEFINED ABOVE AND IS AVAILABLE TIME TABLE : NOT APPLICABLE TIME TABLE :NOT APPLICABLE SERVICE CONDITIONS IMPOSED BY THE GAUTENG PROVINCIAL ENTITY: 1. THIS OPERATING LICENSE IS SUBJECT TO ALL PROVISIONS OF THE NATIONALLAND TRANSPORT ACT 05 OF 2009, THE NATIONAL LAND TRANSPORT REGULATIONS OF2009 ,THE REGULATIONS OF GAUTENG PUBLIC TRANSPORT REGULATORY ENTITY OF 2011,NATIONAL ROAD TRAFFIC ACT 93 OF 1996, REGULATIONS IN TERMS OF THE NATIONAL ROAD TRAFFIC ACT,1996 AND ALL THE BY -LAWS RELEVANT TO THE LOCAL AUTHORITIES WHERE THE OPERATOR OPERATES. 2. A VALID CERTIFICATE OF FITNESS (COF) MUST BE SUBMITTED TO THE GAUTENG PROVINCIAL REGULATORY ENTITY,ON AN ANNUAL BASIS THAT IS,ONE YEAR FROM DATE OF ISSUE PROVINCIAL REGULATORY ENTITY, ON AN ANNUAL BASIS THAT IS, ONE YEAR FROM DATE OF ISSUE. 3. THE DISTINGUISHING MARK ISSUED WITH THE OPERATING LICENCE MUST BE DISPLAYED ON THE VEHICLE AT ALL TIMES IN THE MANNER PRESCRIBED 4.6. THE OPERATOR ALLOWED TO OPERATE A PUBLIC TRANSPORT SERVICE BY MEANS OF MOTOR VEHICLE IS DESIGNED, OR LAWFULLY ADAPTED, IN COMPLIANCE WITH THE NATIONAL ROAD TRAFFIC ACT, (ACT93 OF 1996), TO CARRY FEWER THAN (05) SEATED PERSONS, INCLUDING THE DRIVER, WHERE THAT VEHICLE: (A) IS AVAILABLE FOR HIRE BY HAILING, BY TELEPHONE OR OTHERWISE; (B) MAY STAND FOR HIRE AT A RANK AS DEFINED ABOVE; AND (C) IS EQUIPPED WITH A SEALED METER CALIBRATED TO THE SPECIFIC VEHICLE IN USE, IN GOOD WORKING ORDER, FOR THE PURPOSE OF DETERMINING THE FARE PAYABLE 7. METERED TAXIS MAY LEAVE THEIR DEFINED AREAS OF OPERATING IF: > THEY CARRY THE SAME PASSENGERS TO AND FROM THEIR DESTINATIONS OF OR IF > THEY CARRY THE SAME PASSENGERS TO AND FROM THEIR DESTINATIONS OF OR IF > THE VEHICLE MUST BE MARKED IN THE PRESCRIBED MANNER. 9. THE VEHICLE MUST BE MARKED IN THE PRESCRIBED MANNER. 9. THE VEHICLE MUST BE MARKED AT A FARE NOT DETERMINED BY THE METER IF THE FARE FOR THE PARTICULAR JOURNEY IS AGREED BEFORE THE JOURNEY BEGINS . 9. THE AUTHORITY AND CONDITIONS CONTAINED HEREIN MY BE REVEIWED AT ANY TIME NOTE: THESE CONDITIONS MUST BE DISPLAYED WITHIN THE VEHICLE AT ALL TIMES 9. THE VEHICLE THAT WAS APPROVED FOR THE OPERATIONS MAY NOT BE ALTERED WITHOUT BOARD'S APPROVED FOR THE OPERATIONS MAY NOT BE ALTERED WITHOUT BOARD'S APPROVED. OF ISSUE. 9. THE VEHICLE THAT WAS APPROVED FOR THE OPERATIONS MAY NOT BE ALTERED WITHOUT BOARD'S APPROVAL. 10. A METERED TAXI MAY BE OPERATED AT A FARE DETEREMINED BY THE METER IF THE FARE FOR THE PARTICULAR JOURNEY IS AGREED BEFORE THE JOURNEY BEGINS. 11. THE AUTHORITIES AND CONDITIONS CONTAINED HEREIN MAY BE REVIEWED AT ANY TIME. NOTE: THESE CONDITIONS MUST BE DISPLAYED WITHIN THE VEHICLE OP.8402130. (2) HELGAPHASE (PTY) LTD ID NO 201422500307. (3) DISTRICT: JOHANNESBURG. POSTAL ADDRESS: 3A ROBERTS ROAD, BEDFORDVIEW, BEDFORDVIEW, 2007. (4) NEW APPLICATION. (5) 1 X 4 PASSENGERS. (6) THE CONVEYANCE OF TAXI PASSENGERS. (7) AUTHORITY: THE CONVEYANCE OF A METERED TAXI SERVICE: NATIONAL ROUTE CODE: POARD ROUTE CODE: BOARD ROUTE CODE: 8965121 DESTINATION: TO ANY WHERE IN THE REPUBLIC OF SOUTH AFRICA. (THIS MUST BE IN ACCORDANCE WITH APPLICATION MADE BEFORE THE GAUTENG PROVINCIAL REGULATORY ENTITY. ORIGIN:THE OPERATOR ISALLOWED TO PICK UP FROM ANYWHERE IN JHB USE CORNER RISSIK STREET AND COMMISSIONRT IN GAUTENG PROVINCE DESCRIPTION:MY STAND FOR HIRE AT A RANK AS DEFINED ABOVE AND IS AVAILABLE TIME TABLE :NOT APPLICABLE SERVICE CONDITIONS IMPOSED BY THE GAUTENG PROVINCIAL ENTITY: 1. THIS OPERATING LICENSE IS SUBJECT TO ALL PROVISIONS OF THE NATIONALLAND TRANSPORT ACT 05 OF 2009, THE NATIONAL LAND TRANSPORT REGULATIONS OF2009 , THE REGULATIONS OF GAUTENG PUBLIC TRANSPORT REGULATORY ENTITY OF 2011,NATIONAL ROAD TRAFFIC ACT 93 OF 1996 , REGULATIONS IN TERMS OF THE NATIONAL ROAD TRAFFIC ACT,1996 AND ALL THE BY -LAWS RELEVANT TO THE LOCAL AUTHORITIES WHERE THE OPERATOR OPERATES. 2. A VALID CERTIFICATE OF FITNESS (COF) MUST BE SUBMITTED TO THE GAUTENG PROVINCIAL REGULATORY ENTITY, ON AN ANNUAL BASIS THAT IS, ONE YEAR FROM DATE OF ISSUE. ENTITY OF ISSUE. 3. THE DISTINGUISHING MARK ISSUED WITH THE OPERATING LICENCE MUST BE DISPLAYED ON THE VEHICLE AT ALL TIMES IN THE MANNER PRESCRIBED 4.6. THE OPERATOR ALLOWED TO OPERATE A PUBLIC TRANSPORT SERVICE BY MEANS OF MOTOR VEHICLE IS DESIGNED, OR LAWFULLY ADAPTED, IN COMPLIANCE WITH THE NATIONAL ROAD TRAFFIC ACT, (ACT93 OF 1996), TO CARRY FEWER THAN (05) SEATED PERSONS, INCLUDING THE DRIVER, WHERE THAT VEHICLE:

(A) IS AVAILABLE FOR HIRE BY HAILING, BY TELEPHONE OR OTHERWISE;
(B) MAY STAND FOR HIRE AT A RANK AS DEFINED ABOVE; AND
(C) IS EQUIPPED WITH A SEALED METER CALIBRATED TO THE SPECIFIC VEHICLE IN
USE, IN GOOD WORKING ORDER, FOR THE PURPOSE OF DETERMINING THE FARE PAYABLE
7. METERED TAXIS MAY LEAVE THEIR DEFINED AREAS OF OPERATING IF:
> THEY CARRY THE SAME PASSENGERS TO AND FROM THEIR DESTINATIONS OF OR IF

> THEY CARRY THE SAME PASSENGERS TO AND FROM THEIR DESTINATIONS OF OR IF > THE TAXI RETURNS EMPTY. 8. THE VEHICLE MUST BE MARKED IN THE PRESCRIBED MANNER. 9.THE VEHICLE THAT WAS APPROVED FOR THE OPERATIONS SHALL NOT BE ALTERED WITHOUT THE GAUTENG PROVINCIAL REGULATORY ENTITYS APPROVAL. 10.A METERET TAXI MAY BE OPERATED AT A FARE NOT DETERMINED BY THE METER IF THE FARE FOR THE PARTICULAR JOURNEY IS AGREED BEFORE THE JOURNEY BEGINS . 9.THE AUTHORITY AND CONDITIONS CONTAINED HEREIN MY BE REVEIWED AT ANY TIME NOTE: THESE CONDITIONS MUST BE DISPLAYED WITHIN THE VEHICLE AT ALL TIMES 9. THE VEHICLE THAT WAS APPROVED FOR THE OPERATIONS MAY NOT BE ALTERED WITHOUT BOARD'S APPROVAL. 10. A METERED TAXI MAY BE OPERATED AT A FARE DETEDEMTINED BY THE METER TE

10. A METERED TAXI MAY BE OPERATED AT A FARE DETEREMINED BY THE METER IF THE FARE FOR THE PARTICULAR JOURNEY IS AGREED BEFORE THE JOURNEY BEGINS. 11. THE AUTHORITIES AND CONDITIONS CONTAINED HEREIN MAY BE REVIEWED AT ANY TIME.

THESE CONDITIONS MUST BE DISPLAYED WITHIN THE VEHICLE NOTE:

OP.8402131. (2) MASINGA TAXIS MP ID NO 5804015671084. POSTAL ADDRESS STAND 13821, IVORY PARK, MIDRAND, 0000. (4) TRANSFER OF PERMIT, PERMIT NO. 7096251/0 FROM MASINGA MJ (15 X PASSENGERS, DISTRICT: JOHANNESBURG). (7) AUTHORITY AS IN LAST MENTIONED PERMIT(S). POSTAL ADDRESS:

OP.8402132. (2) MALATJI S ID NO 6408185662086. (3) DISTRICT: JOHANNESBURG. POSTAL ADDRESS: 2906 PHUKOJOE STREET, THOKOZA, 1426. (4) NEW APPLICATION. (5) 1 X 4 PASSENGERS. (6) THE CONVEYANCE OF TAXI PASSENGERS. (7) AUTHORITY: THE CONVEYANCE OF A METERED TAXI SERVICE: NATIONAL ROUTE CODE: BOARD ROUTE CODE: 2005000

NATIONAL ROUTE CODE: BOARD ROUTE CODE: 8965207 DESTINATION: TO ANY WHERE IN THE REPUBLIC OF SOUTH AFRICA. (THIS MUST BE IN ACCORDANCE WITH APPLICATION MADE BEFORE THE GAUTENG PROVINCIAL REGULATORY ENTITY

ENTITY. ORIGIN: THE OPERATOR ISALLOWED TO PICK UP FROM ANYWHERE IN BRAAMFONTEIN CNR JORISSON AND STATION STREET TAXI RANK IN GAUTENG PROVINCE AT RANKING DESCRIPTION: MY STAND FOR HIRE AT A RANK AS DEFINED ABOVE AND IS AVAILABLE TIME TABLE :NOT APPLICABLE SERVICE CONDITIONS IMPOSED BY THE GAUTENG PROVINCIAL ENTITY: 1. THIS OPERATING LICENSE IS SUBJECT TO ALL PROVISIONS OF THE NATIONALLAND TRANSPORT ACT 05 OF 2009, THE NATIONAL LAND TRANSPORT REGULATIONS OF2009 , THE REGULATIONS OF GAUTENG PUBLIC TRANSPORT REGULATORY ENTITY OF 2011, NATIONAL ROAD TRAFFIC ACT 93 OF 1996 , REGULATIONS IN TERMS OF THE NATIONAL ROAD TRAFFIC ACT, 1996 AND ALL THE BY -LAWS RELEVANT TO THE LOCAL AUTHORITIES WHERE THE OPERATOR OPERATES. 2. A VALID CERTIFICATE OF FITNESS (COF) MUST BE SUBMITTED TO THE GAUTENG PROVINCIAL REGULATORY ENTITY, ON AN ANNUAL BASIS THAT IS, ONE YEAR FROM DATE OF ISSUE.

OF ISSUE.

PROVINCIAL REGULATORY ENTITY, ON AN ANNUAL BASIS THAT IS, ONE YEAR FROM DATE OF ISSUE. 3. THE DISTINGUISHING MARK ISSUED WITH THE OPERATING LICENCE MUST BE DISPLAYED ON THE VEHICLE AT ALL TIMES IN THE MANNER PRESCRIBED 4.6. THE OPERATOR ALLOWED TO OPERATE A PUBLIC TRANSPORT SERVICE BY MEANS OF MOTOR VEHICLE IS DESIGNED, OR LAWFULLY ADAPTED, IN COMPLIANCE WITH THE NATIONAL ROAD TRAFFIC ACT, (ACT93 OF 1996), TO CARRY FEWER THAN (05) SEATED PERSONS, INCLUDING THE DRIVER, WHERE THAT VEHICLE: (A) IS AVAILABLE FOR HIRE BY HAILING, BY TELEPHONE OR OTHERWISE; (B) MAY STAND FOR HIRE AT A RANK AS DEFINED ABOVE; AND (C) IS EQUIPPED WITH A SEALED METER CALIBRATED TO THE SPECIFIC VEHICLE IN USE, IN GOOD WORKING ORDER, FOR THE PURPOSE OF DETERMINING THE FARE PAYABLE 7. METERED TAXIS MAY LEAVE THEIR DEFINED AREAS OF OPERATING IF: > THEY CARRY THE SAME PASSENGERS TO AND FROM THEIR DESTINATIONS OF OR IF > THEY CARRY THE SAME PASSENGERS TO AND FROM THEIR DESTINATIONS OF OR IF > THE VEHICLE MUST BE MARKED IN THE PRESCRIBED MANNER. 9. THE VEHICLE MUST BE MARKED IN THE PRESCRIBED MANNER. 9. THE VEHICLE MUST BE MARKED TO A FARE NOT DETERMINED BY THE METER IF THE FARE FOR THE PARTICULAR JOURNEY IS AGREED BEFORE THE JOURNEY BEGINS . 9. THE AUTHORITY AND CONDITIONS CONTAINED HEREIN MY BE REVEIWED AT ANY TIME NOTE: THESE CONDITIONS MUST BE DISPLAYED WITHIN THE VEHICLE AT ALL TIMES 9. THE VEHICLE THAT WAS APPROVED FOR THE OPERATIONS MAY NOT BE ALTERED WITHOUT BOARD'S APPROVAL. 10. A METERED TAXI MAY BE OPERATED AT A FARE DETERMINED BY THE METER IF HIE FARE FOR THE PARTICULAR JOURNEY IS AGREED BEFORE THE JOURNEY BEGINS . 9. THE AUTHORITY AND CONDITIONS CONTAINED HEREIN MY BE REVEIWED AT ANY TIME NOTE: THESE CONDITIONS MUST BE DISPLAYED WITHIN THE VEHICLE AT ALL TIMES 9. THE VEHICLE THAT WAS APPROVED FOR THE OPERATIONS MAY NOT BE ALTERED WITHOUT BOARD'S APPROVAL. 10. A METERED TAXI MAY BE OPERATED AT A FARE DETERMINED BY THE METER IF THE FARE FOR THE DEDETENDED AT A FARE DETERMINED BY THE METER IF

10. A METERED TAXI MAY BE OPERATED AT A FARE DETEREMINED BY THE METER IF THE FARE FOR THE PARTICULAR JOURNEY IS AGREED BEFORE THE JOURNEY BEGINS. 11. THE AUTHORITIES AND CONDITIONS CONTAINED HEREIN MAY BE REVIEWED AT ANY TIME.

THESE CONDITIONS MUST BE DISPLAYED WITHIN THE VEHICLE NOTE:

No. 38964 77

OP.8402133. (2) BOTHA M ID NO 9109280197088. (3) DISTRICT: JOHANNESBURG. POSTAL ADDRESS: CHRISTIAAN DE WET 39, VANDERBIJLPARK, VANDERBIJLPARK, 1911. (4) NEW APPLICATION. (5) 1 X 4 PASSENGERS. (6) THE CONVEYANCE OF TAXI PASSENGERS. (7) AUTHORITY: THE CONVEYANCE OF A METERED TAXI SERVICE: NATIONAL ROUTE CODE: BOARD ROUTE CODE: BOARD ROUTE CODE: 8966268 DESTINATION: TO ANY WHERE IN THE REPUBLIC OF SOUTH AFRICA. (THIS MUST BE IN ACCORDANCE WITH APPLICATION MADE BEFORE THE GAUTENG PROVINCIAL REGULATORY ENTITY. ORIGIN: THE OPERATOR ISALLOWED TO PICK UP FROM CORNER RANTENBANCH AND ORIGIN: THE OPERATOR ISALLOWED TO PICK UP FROM CORNER RANTENBANCH AND BARRAGE VANDERBIJLPARK IN SEDIBENG DESCRIPTION: MY STAND FOR HIRE AT A RANK AS DEFINED ABOVE AND IS AVAILABLE TIME TABLE :NOT APPLICABLE SERVICE CONDITIONS IMPOSED BY THE GAUTENG PROVINCIAL ENTITY: 1. THIS OPERATING LICENSE IS SUBJECT TO ALL PROVISIONS OF THE NATIONALLAND TRANSPORT ACT 05 OF 2009, THE NATIONAL LAND TRANSPORT REGULATIONS OF2009 , THE REGULATIONS OF GAUTENG PUBLIC TRANSPORT REGULATORY ENTITY OF 2011, NATIONAL ROAD TRAFFIC ACT 93 OF 1996 , REGULATIONS IN TERMS OF THE NATIONAL ROAD TRAFFIC ACT, 1996 AND ALL THE BY -LAWS RELEVANT TO THE LOCAL AUTHORITIES WHERE THE OPERATOR OPERATES. 2. A VALID CERTIFICATE OF FITNESS (COF) MUST BE SUBMITTED TO THE GAUTENG PROVINCIAL REGULATORY ENTITY, ON AN ANNUAL BASIS THAT IS, ONE YEAR FROM DATE OF ISSUE. PROVINCIAL REGULATORY ENTITY, ON AN ANNUAL BASIS THAT IS, ONE YEAR FROM DATE OF ISSUE. 3. THE DISTINGUISHING MARK ISSUED WITH THE OPERATING LICENCE MUST BE DISPLAYED ON THE VEHICLE AT ALL TIMES IN THE MANNER PRESCRIBED 4.6. THE OPERATOR ALLOWED TO OPERATE A PUBLIC TRANSPORT SERVICE BY MEANS OF MOTOR VEHICLE IS DESIGNED, OR LAWFULLY ADAPTED, IN COMPLIANCE WITH THE NATIONAL ROAD TRAFFIC ACT, (ACT93 OF 1996), TO CARRY FEWER THAN (05) SEATED PERSONS, INCLUDING THE DRIVER, WHERE THAT VEHICLE: (A) IS AVAILABLE FOR HIRE BY HAILING, BY TELEPHONE OR OTHERWISE; (B) MAY STAND FOR HIRE AT A RANK AS DEFINED ABOVE; AND (C) IS EQUIPPED WITH A SEALED METER CALIBRATED TO THE SPECIFIC VEHICLE IN USE, IN GOOD WORKING ORDER, FOR THE PURPOSE OF DETERMINING THE FARE PAYABLE 7. METERED TAXIS MAY LEAVE THEIR DEFINED AREAS OF OPERATING IF: > THEY CARRY THE SAME PASSENGERS TO AND FROM THEIR DESTINATIONS OF OR IF > THEY CARRY THE SAME PASSENGERS TO AND FROM THEIR DESTINATIONS OF OR IF > THEY CARRY THE SAME PASSENGERS TO AND FROM THEIR DESTINATIONS OF OR IF > THEY CARRY THE SAME PASSENGERS TO AND FROM THEIR DESTINATIONS OF OR IF > THE VEHICLE MUST BE MARKED IN THE PRESCRIBED MANNER. 9. THE VEHICLE MUST BE MARKED AT A FARE NOT DETERMINED BY THE METER IF THE FARE FOR THE PARTICULAR JOURNEY IS AGREED BEFORE THE JOURNEY BEGINS . 9. THE AUTHORITY AND CONDITIONS CONTAINED HEREIN MY BE REVEIWED AT ANY TIME NOTE: THESE CONDITIONS MUST BE DISPLAYED WITHIN THE VEHICLE AT ALL TIMES 9. THE VEHICLE THAT WAS APPROVED FOR THE OPERATIONS MAY NOT BE ALTERED WITHOUT BOARD'S APPROVAL. 10. A METERET TAXI WAY BE OPERATED AT A FARE DETERMINED BY THE METER IF HE VEHICLE THAT WAS APPROVED FOR THE OPERATIONS MAY NOT BE ALTERED WITHOUT BOARD'S APPROVAL. 10. A METERED TAY IN WAY BE ODEPLATED AT A FARE DETERMINED BY THE METER IF OF ISSUE. 9. THE VEHICLE THAT WAS APPROVED FOR THE OPERATIONS MAY NOT BE ALLERED WITHOUT BOARD'S APPROVAL. 10. A METERED TAXI MAY BE OPERATED AT A FARE DETEREMINED BY THE METER IF THE FARE FOR THE PARTICULAR JOURNEY IS AGREED BEFORE THE JOURNEY BEGINS. 11. THE AUTHORITIES AND CONDITIONS CONTAINED HEREIN MAY BE REVIEWED AT ANY TIME. NOTE: THESE CONDITIONS MUST BE DISPLAYED WITHIN THE VEHICLE OP.8402134. (2) TREND TRAVELS ID NO 201512910507. (3) DISTRICT: JOHANNESBURG. POSTAL ADDRESS: 144 EPSOM TERRACE, VREDE AVENUE, BRYASTON, GAUTENG, 2021. (4) NEW APPLICATION. (5) 1 X 4 PASSENGERS. (6) THE CONVEYANCE OF TAXI PASSENGERS. (7) AUTHORITY: THE CONVEYANCE OF A METERED TAXI SERVICE: NATIONAL ROUTE CODE: BOARD ROUTE CODE: 8965207 BOARD ROUTE CODE: 8965207 DESTINATION: TO ANY WHERE IN THE REPUBLIC OF SOUTH AFRICA. (THIS MUST BE IN ACCORDANCE WITH APPLICATION MADE BEFORE THE GAUTENG PROVINCIAL REGULATORY ENTITY ORIGIN: THE OPERATOR ISALLOWED TO PICK UP FROM ANYWHERE IN BRAAMFONTEIN CNR JORISSON AND STATION STREET TAXI RANK IN GAUTENG PROVINCE AT RANKING DESCRIPTION: MY STAND FOR HIRE AT A RANK AS DEFINED ABOVE AND IS AVAILABLE TIME TABLE : NOT APPLICABLE TIME TABLE :NOT APPLICABLE SERVICE CONDITIONS IMPOSED BY THE GAUTENG PROVINCIAL ENTITY: 1. THIS OPERATING LICENSE IS SUBJECT TO ALL PROVISIONS OF THE NATIONALLAND TRANSPORT ACT 05 OF 2009, THE NATIONAL LAND TRANSPORT REGULATIONS OF2009 ,THE REGULATIONS OF GAUTENG PUBLIC TRANSPORT REGULATORY ENTITY OF 2011, NATIONAL ROAD TRAFFIC ACT 93 OF 1996, REGULATIONS IN TERMS OF THE NATIONAL ROAD TRAFFIC ACT, 1996 AND ALL THE BY -LAWS RELEVANT TO THE LOCAL AUTHORITIES WHERE THE OPERATOR OPERATES. 2. A VALID CERTIFICATE OF FITNESS (COF) MUST BE SUBMITTED TO THE GAUTENG PROVINCIAL REGULATORY ENTITY, ON AN ANNUAL BASIS THAT IS, ONE YEAR FROM DATE OF JSSUE OF ISSUE. 3. THE DISTINGUISHING MARK ISSUED WITH THE OPERATING LICENCE MUST BE DISPLAYED ON THE VEHICLE AT ALL TIMES IN THE MANNER PRESCRIBED

4.6. THE OPERATOR ALLOWED TO OPERATE A PUBLIC TRANSPORT SERVICE BY MEANS OF MOTOR VEHICLE IS DESIGNED, OR LAWFULLY ADAPTED, IN COMPLIANCE WITH THE NATIONAL ROAD TRAFFIC ACT, (ACT93 OF 1996), TO CARRY FEWER THAN (05) SEATED PERSONS, INCLUDING THE DRIVER, WHERE THAT VEHICLE: PERSONS, INCLUDING THE DRIVER, WHERE THAT VEHICLE:
(A) IS AVAILABLE FOR HIRE BY HAILING, BY TELEPHONE OR OTHERWISE;
(B) MAY STAND FOR HIRE AT A RANK AS DEFINED ABOVE; AND
(C) IS EQUIPPED WITH A SEALED METER CALIBRATED TO THE SPECIFIC VEHICLE IN
USE, IN GOOD WORKING ORDER, FOR THE PURPOSE OF DETERMINING THE FARE PAYABLE
7. METERED TAXIS MAY LEAVE THEIR DEFINED AREAS OF OPERATING IF:
> THEY CARRY THE SAME PASSENGERS TO AND FROM THEIR DESTINATIONS OF OR IF > THE TAXI RETURNS EMPTY. THE VEHICLE MUST BE MARKED IN THE PRESCRIBED MANNER. 8. 9. THE VEHICLE THAT WAS APPROVED FOR THE OPERATIONS SHALL NOT BE ALTERED WITHOUT THE GAUTENG PROVINCIAL REGULATORY ENTITYS APPROVAL. 10.A METERET TAXI MAY BE OPERATED AT A FARE NOT DETERMINED BY THE METER IF THE FARE FOR THE PARTICULAR JOURNEY IS AGREED BEFORE THE JOURNEY BEGINS . 9.THE AUTHORITY AND CONDITIONS CONTAINED HEREIN MY BE REVEIWED AT ANY TIME NOTE: THESE CONDITIONS MUST BE DISPLAYED WITHIN THE VEHICLE AT ALL TIMES 9. THE VEHICLE THAT WAS APPROVED FOR THE OPERATIONS MAY NOT BE ALTERED WITHOUT BOARD'S APPROVAL. 10. A METERED TAXI MAY BE OPERATED AT A FARE DETEREMINED BY THE METER IF THE FARE FOR THE PARTICULAR JOURNEY IS AGREED BEFORE THE JOURNEY BEGINS. 11. THE AUTHORITIES AND CONDITIONS CONTAINED HEREIN MAY BE REVIEWED AT ANY TIME. NOTE: THESE CONDITIONS MUST BE DISPLAYED WITHIN THE VEHICLE OP.8402135. (2) HELGAPHASE (PTY) LTD ID NO 201422500307. (3) DISTRICT: JOHANNESBURG. POSTAL ADDRESS: 3A ROBERTS ROAD, BEDFORDVIEW, BEDFORDVIEW, 2007. (4) NEW APPLICATION. (5) 1 X 8 PASSENGERS. (6) THE CONVEYANCE OF TAXI PASSENGERS. (7) AUTHORITY: THE CONVEYANCE OF A METERED TAXI SERVICE: NATIONAL ROUTE CODE: BOARD ROUTE CODE: 8966251 DESTINATION: TO ANY WHERE IN THE REPUBLIC OF SOUTH AFRICA. (THIS MUST BE IN DESTINATION: TO ANY WHERE IN THE REPUBLIC OF SOUTH AFRICA. (THIS MUST BE IN ACCORDANCE WITH APPLICATION MADE BEFORE THE GAUTENG PROVINCIAL REGULATORY ENTITY ORIGIN: THE OPERATOR ISALLOWED TO PICK UP FROM ANYWHERE IN JHB USE CORNER RISSIK STREET AND COMMISSIONRT IN GAUTENG PROVINCE DESCRIPTION:MY STAND FOR HIRE AT A RANK AS DEFINED ABOVE AND IS AVAILABLE TIME TABLE :NOT APPLICABLE TIME TABLE :NOT APPLICABLE SERVICE CONDITIONS IMPOSED BY THE GAUTENG PROVINCIAL ENTITY: 1. THIS OPERATING LICENSE IS SUBJECT TO ALL PROVISIONS OF THE NATIONALLAND TRANSPORT ACT 05 OF 2009, THE NATIONAL LAND TRANSPORT REGULATIONS OF2009 ,THE REGULATIONS OF GAUTENG PUBLIC TRANSPORT REGULATORY ENTITY OF 2011, NATIONAL ROAD TRAFFIC ACT 93 OF 1996, REGULATIONS IN TERMS OF THE NATIONAL ROAD TRAFFIC ACT, 1996 AND ALL THE BY -LAWS RELEVANT TO THE LOCAL AUTHORITIES WHERE THE OPERATOR OPERATES. 2. A VALID CERTIFICATE OF FITNESS (COF) MUST BE SUBMITTED TO THE GAUTENG PROVINCIAL REGULATORY ENTITY, ON AN ANNUAL BASIS THAT IS, ONE YEAR FROM DATE OF ISSUE OF ISSUE. 3. THE DISTINGUISHING MARK ISSUED WITH THE OPERATING LICENCE MUST BE 3. THE DISTINGUISHING MARK ISSUED WITH THE OPERATING LICENCE MUST BE DISPLAYED ON THE VEHICLE AT ALL TIMES IN THE MANNER PRESCRIBED 4.6. THE OPERATOR ALLOWED TO OPERATE A PUBLIC TRANSPORT SERVICE BY MEANS OF MOTOR VEHICLE IS DESIGNED, OR LAWFULLY ADAPTED, IN COMPLIANCE WITH THE NATIONAL ROAD TRAFFIC ACT, (ACT93 OF 1996), TO CARRY FEWER THAN (05) SEATED PERSONS, INCLUDING THE DRIVER, WHERE THAT VEHICLE: (A) IS AVAILABLE FOR HIRE BY HAILING, BY TELEPHONE OR OTHERWISE; (B) MAY STAND FOR HIRE AT A RANK AS DEFINED ABOVE; AND (C) IS EQUIPPED WITH A SEALED METER CALIBRATED TO THE SPECIFIC VEHICLE IN USE, IN GOOD WORKING ORDER, FOR THE PURPOSE OF DETERMINING THE FARE PAYABLE 7. METERED TAXIS MAY LEAVE THEIR DEFINED AREAS OF OPERATING IF: > THEY CARRY THE SAME PASSENGERS TO AND FROM THEIR DESTINATIONS OF OR IF THEY CARRY THE SAME PASSENGERS TO AND FROM THEIR DESTINATIONS OF OR IF > > THE TAXI RETURNS EMPTY. . THE VEHICLE MUST BE MARKED IN THE PRESCRIBED MANNER. 8. 9. THE VEHICLE THAT WAS APPROVED FOR THE OPERATIONS SHALL NOT BE ALTERED WITHOUT THE GAUTENG PROVINCIAL REGULATORY ENTITYS APPROVAL. WITHOUT THE GAUTENG PROVINCIAL REGULATORY ENTITYS APPROVAL. 10.A METERET TAXI MAY BE OPERATED AT A FARE NOT DETERMINED BY THE METER IF THE FARE FOR THE PARTICULAR JOURNEY IS AGREED BEFORE THE JOURNEY BEGINS . 9.THE AUTHORITY AND CONDITIONS CONTAINED HEREIN MY BE REVEIWED AT ANY TIME NOTE: THESE CONDITIONS MUST BE DISPLAYED WITHIN THE VEHICLE AT ALL TIMES 9. THE VEHICLE THAT WAS APPROVED FOR THE OPERATIONS MAY NOT BE ALTERED WITHOUT BOARD'S APPROVAL.

10. A METERED TAXI MAY BE OPERATED AT A FARE DETEREMINED BY THE METER IF THE FARE FOR THE PARTICULAR JOURNEY IS AGREED BEFORE THE JOURNEY BEGINS. 11. THE AUTHORITIES AND CONDITIONS CONTAINED HEREIN MAY BE REVIEWED AT ANY TIME. NOTE: THESE CONDITIONS MUST BE DISPLAYED WITHIN THE VEHICLE

This gazette is also available free online at www.gpwonline.co.za

NMBTSHW31

1) AOGPGP0117130 2) GEORGE MALULEKA 6401036105082 3) 49 HLEKANI STREET, LOTUS GARDENS, PRETORIA, 0008 a 4) not available New OL 5) 1 x 8 (Seating) Gazette Number: NMBTSHW31 (25 Jun 2015) 6) 7.1.) Proposed List of Routes 7.1.1.) Educational Transport 7.1.1.1. Atteridgeville (Pretoria) (Origin), Lotus Gardens (Pretoria) (Destination) -GPBRCEDUMALULEKAK1 (1205TT1205TX00213189) THE CONVEYANCE OF EDUCATION SERVICES: NATIONAL ROUTE CODE: BOARD ROUTE CODE: GPBRCMALULEKAK1 DESTINATION: LOTUS GARDENS PRIMARY SCHOOL in TSHWANE Metropolitan Municipality. ORIGIN: From Atteridgeville and Saulsville in TSHWANE Metropolitan municipality. DESCRIPTION: The Education service is specifically for the conveyance of learners, students, pre-school children, and supervisors between places of residence (their) and Education, institutions. Time Tables: The schedules for this service is as follows: Departure times: Return times: DETAILED ROUTE DESCRIPTION: Starting point from House no 49 Hlekani Street 06h00 AM, Lotus Gardens, I proceed to Joe Modise Street passing one Stop Street to Ruth First Street going through a Traffic Circle to Citron Stret to turn left before the robot to Church Street into Seeiso Street to Moroe Street to Khoza street for first pick up learners then proceed and pass Robot to Maunde Street for second pick up of learners and pass Stop Street at Molwantwa Street, Madiba Kwena street and proceed to pick up at Magomabane Street, pass through Thlathlat and Sikhu Street, then pick up at Skhu street Robots and proceed to Ntsu Street, then Mphalane Street, and at Stop Street, you proceed to Traffic Circle to Pick up at Makhaza Street and into Masopha Stop Street to pass traffic circle into Church Street to Church Street Robot, pass another robot at Interception of Tlou Street into Citron Street to pass another Traffic Circle to Ruth First Street, proceed to pass a Stop Street into Joe Modise Street, to drop of Learners at 07h30 am at LOTUS PRIMARY SCHOOL in Lotus Gardens. In the afternoon 14h30 pick up learners and return the same route in reserve to drop off at their residential areas in Atteridegville and Saulsville, last 15h30 pm. SERVICES CONDITIONS IMPOSED BY GAUTENG PROVINCIAL REGULATORY ENTITY: 1. This operating license is subject to all relevant provisions of the National Land Transport Act 05 of 2009, the National Land Transport Regulations of 2009, the Regulations of Gauteng Public Transport Regulatory Entity of 2011, National Road Traffic Act 93 of 1996, Regulations in terms of the National Road Traffic Act, 1996 and all the by-laws relevant to the local authorities where the operator operates. 2. A valid certificate of fitness (COF) must be submitted to the Board on an annual basis, that is, one year from the date of issue. The distinguishing mark issued with the operating licence must be displayed on the vehicle at all times in the manner prescribed. 3. The operator is also allowed to transport individuals or groups of passengers (Learners and educators) to and from their educational institution on unscheduled trips that are concerned exclusively with education-related activities. 4. The holder of this operating licence must have in their vehicle, at all times, a completed passenger list reflecting the name, contact person, contact number and address of each passenger. 5. The vehicle that was approved for the operations shall not be altered without the the Gauteng Provincial Regulatory Entity approval. 6. The authority and conditions contained herein may be reviewed at any time. NOTE: THESE CONDITIONS MUST BE DISPLAYED WITHIN THE VEHICLE AT ALL TIMES. 7.1.2.) Charter service 7.1.2.1. Pretoria (Origin), Pretoria (Destination) - GPBRCCHARTER02(1100HM1100HM00210425)THE CONVEYANCE OF : CHARTER TYPE SERVICES. NATIONAL ROUTE CODE: BOARD ROUTE CODE: GPBRCCHARTER02 DESTINATION: To points with a common destination within the boundaries of the Republic of South Africa and back to points within the province of Gauteng. ORIGIN: From points situated within the Province of Gauteng. DESCRIPTION: Trips must be between points situated within the Province of Gauteng to points with a common destination within the boundaries of the Republic of South Africa and transporting the same group back to the starting points within the Province of Gauteng. TIME-TABLE: Pre-arranged trips. SERVICE CONDITIONS IMPOSED BY GAUTENG PROVINCIAL REGULATORY ENTITY : 1. This operating license is subject to all relevant provisions of the National Land Transport Act 05 of 2009, the National Land Transport Regulations of 2009, the Regulations of Gauteng Public Transport Regulatory Entity of 2011, National Road Traffic Act 93 of 1996, Regulations in terms of the National Road Traffic Act, 1996 and all the by-laws relevant to the local authority within the applicant's area of operation.

2. A valid certificate of fitness (COF) must be submitted to the Gauteng Provincial Regulatory Entity on an annual basis, that is, one year from the date of issue.

3. The vehicle that was approved for the operations shall not be altered without the approval of the Gauteng Provincial

Regulatory Entity.

4. The distinguishing mark issued with the operating licence must be displayed on the vehicle at all times in the manner prescribed.

5. This service is for the conveyance of groups of passengers on pre-arranged trips including special events with a chauffer driven vehicle.

6. A "special event" means a cultural, marriage, funerals, religious, sporting (supporters or participants), recreational event, or any entertainment, conference, exhibition or show, which is to occur or be held on a specific day or a number of specific consecutive days at a predetermined venue or venues.

5) 1 x 64 (Seating)

Gazette Number: NMBTSHW31 (25 Jun 2015)

7. The vehicle must be marked in the prescribed manner.

8. In the case of a long distance service the holder must keep in the vehicle a complete passenger list as prescribed, namely, name of passenger, contact person, contact number and address.

9. The authority and conditions contained herein may be reviewed at any time.

NOTE: THESE CONDITIONS MUST BE DISPLAYED WITHIN THE VEHICLE AT ALL TIMES.

1) AOGPGP0117141 2) P BIER BUSDIENSTE 2007/085018/23 3) PO BOX 855, PYRAMID, PRETORIA, 0120 0

4) not available New OL

6)

7.1.) Proposed List of Routes

7.1.1.) Charter service

7.1.1.1. Pretoria (Origin), Pretoria (Destination) - GPBRCCHARTER02(1100HM1100HM00210425)THE CONVEYANCE OF : CHARTER TYPE SERVICES.

NATIONAL ROUTE CODE:

BOARD ROUTE CODE:GPBRCCHARTER02

DESTINATION: To points with a common destination within the boundaries of the Republic of South Africa and back to points within the province of Gauteng.

ORIGIN: From points situated within the Province of Gauteng.

DESCRIPTION: Trips must be between points situated within the Province of Gauteng to points with a common destination within the boundaries of the Republic of South Africa and transporting the same group back to the starting points within the Province of Gauteng.

TIME-TABLE: Pre-arranged trips

SERVICE CONDITIONS IMPOSED BY GAUTENG PROVINCIAL REGULATORY ENTITY :

1. This operating license is subject to all relevant provisions of the National Land Transport Act 05 of 2009, the National Land Transport Regulations of 2009, the Regulations of Gauteng Public Transport Regulatory Entity of 2011, National Road Traffic Act 93 of 1996, Regulations in terms of the National Road Traffic Act, 1996 and all the by-laws relevant to the local authority within the applicant's area of operation.

2. A valid certificate of fitness (COF) must be submitted to the Gauteng Provincial Regulatory Entity on an annual basis, that is, one year from the date of issue.

3. The vehicle that was approved for the operations shall not be altered without the approval of the Gauteng Provincial Regulatory Entity.

4. The distinguishing mark issued with the operating licence must be displayed on the vehicle at all times in the manner prescribed.

5. This service is for the conveyance of groups of passengers on pre-arranged trips including special events with a chauffer driven vehicle.

6. A "special event" means a cultural, marriage, funerals, religious, sporting (supporters or participants), recreational event, or any entertainment, conference, exhibition or show, which is to occur or be held on a specific day or a number of specific consecutive days at a predetermined venue or venues.

7. The vehicle must be marked in the prescribed manner.

8. In the case of a long distance service the holder must keep in the vehicle a complete passenger list as prescribed, namely, name of passenger, contact person, contact number and address.

9. The authority and conditions contained herein may be reviewed at any time.

NOTE: THESE CONDITIONS MUST BE DISPLAYED WITHIN THE VEHICLE AT ALL TIMES.

1) AOGPGP0117141 2) KETLAFENYA DANIEL MACHWISA	3) 616 LEBANON, MABOPANE, TSHWANE, 0190
7 5607045766083	
4) not available New OL	5) 1 x 13 (Seating)
6)	Gazette Number: NMBTSHW31 (25 Jun 2015)

7.1.) Proposed List of Routes

7.1.1.) Educational Transport

7.1.1.1. Mabopane (Pretoria Rural) (Origin), Ga-Rankuwa Zone5 (Ga Rankuwa) (Destination) -GPBRCEDUMACHW(12062J12062100211283)The conveyance of Education service: National Route code:

Board route code:

Destination: TOKYO SEXWALE PRIMARY SCHOOL, BOIKANYO PRIMARY SCHOOL.

Origin: MABOPANE.

Description: The Education service is specifically for the conveyance of learners, students, pre-school children, and supervisors between places of residence (their) and Education, institutions.

Time Tables: The schedules for this service is as follows:

Departure times:06:00AM AND 07:25AM

Return times:14:00PM AND 16:00PM

Service conditions imposed by the Gauteng Provincial Regulatory Entity:

1. This operating license is subject to all relevant provisions of the National Land Transport Act 05 of 2009, the National Land Transport Regulations of 2009, the Regulations of Gauteng Public Transport Regulatory Entity of 2011, National Road Traffic Act 93 of 1996, Regulations in terms of the National Road Traffic Act, 1996 and all the by-laws relevant to the local authorities where the operator operates.

2. A valid certificate of fitness (COF) must be submitted to the Board on an annual basis, that is, one year from the date of issue.

3. The distinguishing mark issued with the operating licence must be displayed on the vehicle at all times in the manner prescribed.

4. The operator is also allowed to transport individuals or groups of passengers (Learners and educators) to and from their educational institution on unscheduled trips that are concerned exclusively with education-related activities.

5. The holder of this operating licence must have in their vehicle, at all times, a completed passenger list reflecting the name, contact person, contact number and address of each passenger.

6. The vehicle that was approved for the operations shall not be altered without the Gauteng Provincial Regulatory Entity approval.

7. The authority and conditions contained herein may be reviewed at any time.

NOTE: THESE CONDITIONS MUST BE DISPLAYED WITHIN THE VEHICLE AT ALL TIMES.

7.1.2.) Charter service

7.1.2.1. Pretoria (Origin), Pretoria (Destination) - GPBRCCHARTER02(1100HM1100HM00210425)THE CONVEYANCE OF : CHARTER TYPE SERVICES.

NATIONAL ROUTE CODE:

BOARD ROUTE CODE:GPBRCCHARTER02

DESTINATION: To points with a common destination within the boundaries of the Republic of South Africa and back to points within the province of Gauteng.

ORIGIN: From points situated within the Province of Gauteng.

DESCRIPTION: Trips must be between points situated within the Province of Gauteng to points with a common destination within the boundaries of the Republic of South Africa and transporting the same group back to the starting points within the Province of Gauteng.

TIME-TABLE: Pre-arranged trips.

SERVICE CONDITIONS IMPOSED BY GAUTENG PROVINCIAL REGULATORY ENTITY :

1. This operating license is subject to all relevant provisions of the National Land Transport Act 05 of 2009, the National Land Transport Regulations of 2009, the Regulations of Gauteng Public Transport Regulatory Entity of 2011, National Road Traffic Act 93 of 1996, Regulations in terms of the National Road Traffic Act, 1996 and all the by-laws relevant to the local authority within the applicant's area of operation.

2. A valid certificate of fitness (COF) must be submitted to the Gauteng Provincial Regulatory Entity on an annual basis, that is, one year from the date of issue.

3. The vehicle that was approved for the operations shall not be altered without the approval of the Gauteng Provincial Regulatory Entity.

4. The distinguishing mark issued with the operating licence must be displayed on the vehicle at all times in the manner prescribed.

5. This service is for the conveyance of groups of passengers on pre-arranged trips including special events with a chauffer driven vehicle.

6. A "special event" means a cultural, marriage, funerals, religious, sporting (supporters or participants), recreational event, or any entertainment, conference, exhibition or show, which is to occur or be held on a specific day or a number of specific consecutive days at a predetermined venue or venues.

7. The vehicle must be marked in the prescribed manner.

8. In the case of a long distance service the holder must keep in the vehicle a complete passenger list as prescribed, namely, name of passenger, contact person, contact number and address.

9. The authority and conditions contained herein may be reviewed at any time.

NOTE: THESÉ CONDITIONS MUST BE DISPLAYED WITHIN THE VEHICLE AT ALL TIMES.

1) AOGPGP0117148 2) ROBBERT BUSDIENS BK

9 2000/064556/23

4) not available New OL

6)

3) P.O BOX 48474, HERCULES, PRETORIA, 0003

5) 1 x 35 (Seating) Gazette Number: NMBTSHW31 (25 Jun 2015)

З

7.1.) Proposed List of Routes

7.1.1.) Charter service

7.1.1.1. Pretoria (Origin), Pretoria (Destination) - GPBRCCHARTER02(1100HM1100HM00210425)THE CONVEYANCE OF : CHARTER TYPE SERVICES.

NATIONAL ROUTE CODE:

BOARD ROUTE CODE:GPBRCCHARTER02

DESTINATION: To points with a common destination within the boundaries of the Republic of South Africa and back to points within the province of Gauteng.

ORIGIN: From points situated within the Province of Gauteng.

DESCRIPTION: Trips must be between points situated within the Province of Gauteng to points with a common destination within the boundaries of the Republic of South Africa and transporting the same group back to the starting points within the Province of Gauteng.

TIME-TABLE: Pre-arranged trips.

SERVICE CONDITIONS IMPOSED BY GAUTENG PROVINCIAL REGULATORY ENTITY :

1. This operating license is subject to all relevant provisions of the National Land Transport Act 05 of 2009, the National Land Transport Regulations of 2009, the Regulations of Gauteng Public Transport Regulatory Entity of 2011, National Road Traffic Act 93 of 1996, Regulations in terms of the National Road Traffic Act, 1996 and all the by-laws relevant to the local authority within the applicant's area of operation.

2. A valid certificate of fitness (COF) must be submitted to the Gauteng Provincial Regulatory Entity on an annual basis, that is, one year from the date of issue.

3. The vehicle that was approved for the operations shall not be altered without the approval of the Gauteng Provincial Regulatory Entity.

4. The distinguishing mark issued with the operating licence must be displayed on the vehicle at all times in the manner prescribed.

5. This service is for the conveyance of groups of passengers on pre-arranged trips including special events with a chauffer driven vehicle.

6. A "special event" means a cultural, marriage, funerals, religious, sporting (supporters or participants), recreational event, or any entertainment, conference, exhibition or show, which is to occur or be held on a specific day or a number of specific consecutive days at a predetermined venue or venues.

7. The vehicle must be marked in the prescribed manner.

8. In the case of a long distance service the holder must keep in the vehicle a complete passenger list as prescribed,

namely, name of passenger, contact person, contact number and address.

9. The authority and conditions contained herein may be reviewed at any time.

NOTE: THESE CONDITIONS MUST BE DISPLAYED WITHIN THE VEHICLE AT ALL TIMES.

1) AOGPGP0117149 2) HERCULES DAV	ID KRUGER 3) 133 3rd LAAN, SUNDRA, SUNDRA, 2200
6 7301225285084	
4) not available New OL	5) 1 x 68 (Seating)
6)	Gazette Number: NMBTSHW31 (25 Jun 2015)

7.1.) Proposed List of Routes

7.1.1.) Charter service

7.1.1.1. Pretoria (Origin), Pretoria (Destination) - GPBRCCHARTER02(1100HM1100HM00210425)THE CONVEYANCE OF : CHARTER TYPE SERVICES.

NATIONAL ROUTE CODE:

BOARD ROUTE CODE:GPBRCCHARTER02

DESTINATION: To points with a common destination within the boundaries of the Republic of South Africa and back to points within the province of Gauteng.

ORIGIN: From points situated within the Province of Gauteng.

DESCRIPTION: Trips must be between points situated within the Province of Gauteng to points with a common destination within the boundaries of the Republic of South Africa and transporting the same group back to the starting points within the Province of Gauteng.

TIME-TABLE: Pre-arranged trips.

SERVICE CONDITIONS IMPOSED BY GAUTENG PROVINCIAL REGULATORY ENTITY :

1. This operating license is subject to all relevant provisions of the National Land Transport Act 05 of 2009, the National Land Transport Regulations of 2009, the Regulations of Gauteng Public Transport Regulatory Entity of 2011, National Road Traffic Act 93 of 1996, Regulations in terms of the National Road Traffic Act, 1996 and all the by-laws relevant to the local authority within the applicant's area of operation.

2. A valid certificate of fitness (COF) must be submitted to the Gauteng Provincial Regulatory Entity on an annual basis, that is, one year from the date of issue.

3. The vehicle that was approved for the operations shall not be altered without the approval of the Gauteng Provincial Regulatory Entity.

4. The distinguishing mark issued with the operating licence must be displayed on the vehicle at all times in the manner prescribed.

5. This service is for the conveyance of groups of passengers on pre-arranged trips including special events with a

chauffer driven vehicle.

6. A "special event" means a cultural, marriage, funerals, religious, sporting (supporters or participants), recreational event, or any entertainment, conference, exhibition or show, which is to occur or be held on a specific day or a number of specific consecutive days at a predetermined venue or venues.

7. The vehicle must be marked in the prescribed manner.

8. In the case of a long distance service the holder must keep in the vehicle a complete passenger list as prescribed, namely, name of passenger, contact person, contact number and address.

The authority and conditions contained herein may be reviewed at any time.

NOTE: THESE CONDITIONS MUST BE DISPLAYED WITHIN THE VEHICLE AT ALL TIMES.

1) AOGPGP0117149 2) HERCULES DAVID KRUGER	3) 133 3rd LAAN, SUNDRA, SUNDRA, 2200
7 7301225285084	
4) not available New OL	5) 1 x 68 (Seating)
6)	Gazette Number: NMBTSHW31 (25 Jun 2015)

7.1.) Proposed List of Routes

7.1.1.) Charter service

7.1.1.1. Pretoria (Origin), Pretoria (Destination) - GPBRCCHARTER02(1100HM1100HM00210425)THE CONVEYANCE OF : CHARTER TYPE SERVICES.

NATIONAL ROUTE CODE:

BOARD ROUTE CODE:GPBRCCHARTER02

DESTINATION: To points with a common destination within the boundaries of the Republic of South Africa and back to points within the province of Gauteng.

ORIGIN: From points situated within the Province of Gauteng.

DESCRIPTION: Trips must be between points situated within the Province of Gauteng to points with a common destination within the boundaries of the Republic of South Africa and transporting the same group back to the starting points within the Province of Gauteng. TIME-TABLE: Pre-arranged trips.

SERVICE CONDITIONS IMPOSED BY GAUTENG PROVINCIAL REGULATORY ENTITY :

1. This operating license is subject to all relevant provisions of the National Land Transport Act 05 of 2009, the National Land Transport Regulations of 2009, the Regulations of Gauteng Public Transport Regulatory Entity of 2011, National Road Traffic Act 93 of 1996, Regulations in terms of the National Road Traffic Act, 1996 and all the by-laws relevant to the local authority within the applicant's area of operation.

2. A valid certificate of fitness (COF) must be submitted to the Gauteng Provincial Regulatory Entity on an annual basis, that is, one year from the date of issue.

3. The vehicle that was approved for the operations shall not be altered without the approval of the Gauteng Provincial Regulatory Entity.

4. The distinguishing mark issued with the operating licence must be displayed on the vehicle at all times in the manner prescribed.

5. This service is for the conveyance of groups of passengers on pre-arranged trips including special events with a chauffer driven vehicle.

6. A "special event" means a cultural, marriage, funerals, religious, sporting (supporters or participants), recreational event, or any entertainment, conference, exhibition or show, which is to occur or be held on a specific day or a number of specific consecutive days at a predetermined venue or venues.

7. The vehicle must be marked in the prescribed manner.

8. In the case of a long distance service the holder must keep in the vehicle a complete passenger list as prescribed, namely, name of passenger, contact person, contact number and address.

9. The authority and conditions contained herein may be reviewed at any time.

NOTE: THESE CONDITIONS MUST BE DISPLAYED WITHIN THE VEHICLE AT ALL TIMES.

1) AOGPGP0117 ⁻ 0	150 2) HERCULES DAVID KRUGER 7301225285084	3) 133 3rd LAAN, SUNDRA, SUNDRA, 2200
4) not available	New OL	5) 1 x 68 (Seating)
6)		Gazette Number: NMBTSHW31 (25 Jun 2015)
7.1.) Proposed Lis 7.1.1.) Charter se		
CHARTE NATION	Origin), Pretoria (Destination) - GPBRCCH/ R TYPE SERVICES. AL ROUTE CODE: ROUTE CODE:GPBRCCHARTER02	ARTER02(1100HM1100HM00210425)THE CONVEYANCE OF :

DESTINATION: To points with a common destination within the boundaries of the Republic of South Africa and back to points within the province of Gauteng.

ORIGIN: From points situated within the Province of Gauteng.

DESCRIPTION: Trips must be between points situated within the Province of Gauteng to points with a common destination within the boundaries of the Republic of South Africa and transporting the same group back to the starting points within the Province of Gauteng.

TIME-TABLE: Pre-arranged trips.

SERVICE CONDITIONS IMPOSED BY GAUTENG PROVINCIAL REGULATORY ENTITY :

1. This operating license is subject to all relevant provisions of the National Land Transport Act 05 of 2009, the National Land Transport Regulations of 2009, the Regulations of Gauteng Public Transport Regulatory Entity of 2011, National Road Traffic Act 93 of 1996, Regulations in terms of the National Road Traffic Act, 1996 and all the by-laws relevant to the local authority within the applicant's area of operation.

2. A valid certificate of fitness (COF) must be submitted to the Gauteng Provincial Regulatory Entity on an annual basis, that is, one year from the date of issue.

3. The vehicle that was approved for the operations shall not be altered without the approval of the Gauteng Provincial Regulatory Entity.

4. The distinguishing mark issued with the operating licence must be displayed on the vehicle at all times in the manner prescribed.

5. This service is for the conveyance of groups of passengers on pre-arranged trips including special events with a chauffer driven vehicle.

6. A "special event" means a cultural, marriage, funerals, religious, sporting (supporters or participants), recreational event, or any entertainment, conference, exhibition or show, which is to occur or be held on a specific day or a number of specific consecutive days at a predetermined venue or venues.

7. The vehicle must be marked in the prescribed manner.

8. In the case of a long distance service the holder must keep in the vehicle a complete passenger list as prescribed, namely, name of passenger, contact person, contact number and address.

9. The authority and conditions contained herein may be reviewed at any time.

NOTE: THESE CONDITIONS MUST BE DISPLAYED WITHIN THE VEHICLE AT ALL TIMES.

1) AOGPGP0117150	2) HERCULES DAVID KRUGER	3) 133 3rd LAAN, SUNDRA, SUNDRA, 2200	
2	7301225285084		
not available	New OL	5) 1 x 68 (Seating)	
6)		Gazette Number: NMBTSHW31 (25 Jun 2015)	

-,

7.1.) Proposed List of Routes

7.1.1.) Charter service

7.1.1.1. Pretoria (Origin), Pretoria (Destination) - GPBRCCHARTER02(1100HM1100HM00210425)THE CONVEYANCE OF : CHARTER TYPE SERVICES.

NATIONAL ROUTE CODE:

BOARD ROUTE CODE:GPBRCCHARTER02

DESTINATION: To points with a common destination within the boundaries of the Republic of South Africa and back to points within the province of Gauteng.

ORIGIN: From points situated within the Province of Gauteng.

DESCRIPTION: Trips must be between points situated within the Province of Gauteng to points with a common destination within the boundaries of the Republic of South Africa and transporting the same group back to the starting points within the Province of Gauteng.

TIME-TABLE: Pre-arranged trips.

SERVICE CONDITIONS IMPOSED BY GAUTENG PROVINCIAL REGULATORY ENTITY :

1. This operating license is subject to all relevant provisions of the National Land Transport Act 05 of 2009, the National Land Transport Regulations of 2009, the Regulations of Gauteng Public Transport Regulatory Entity of 2011, National Road Traffic Act 93 of 1996, Regulations in terms of the National Road Traffic Act, 1996 and all the by-laws relevant to the local authority within the applicant's area of operation.

2. A valid certificate of fitness (COF) must be submitted to the Gauteng Provincial Regulatory Entity on an annual basis, that is, one year from the date of issue.

3. The vehicle that was approved for the operations shall not be altered without the approval of the Gauteng Provincial Regulatory Entity.

4. The distinguishing mark issued with the operating licence must be displayed on the vehicle at all times in the manner prescribed.

5. This service is for the conveyance of groups of passengers on pre-arranged trips including special events with a chauffer driven vehicle.

6. A "special event" means a cultural, marriage, funerals, religious, sporting (supporters or participants), recreational event, or any entertainment, conference, exhibition or show, which is to occur or be held on a specific day or a number of specific consecutive days at a predetermined venue or venues.

7. The vehicle must be marked in the prescribed manner.

8. In the case of a long distance service the holder must keep in the vehicle a complete passenger list as prescribed, namely, name of passenger, contact person, contact number and address.

9. The authority and conditions contained herein may be reviewed at any time.

NOTE: THESE CONDITIONS MUST BE DISPLAYED WITHIN THE VEHICLE AT ALL TIMES.

1) AOGPGP0117151 2) KGOSHIMALA BRIAN LANGA	3) 7316 EXT 4, SOSHANGUVE EAST, PRETORIA, 0152
0 8503296014082	
4) not available New OL	5) 1 x 15 (Seating) Gazette Number: NMBTSHW31 (25 Jun 2015)
6)	Gazelle Number. Nimbronwor (25 Juli 2015)
7.1.) Proposed List of Routes7.1.1.) Charter service	
 7.1.1.1. Pretoria (Origin), Pretoria (Destination) - GPBRCCHAR CHARTER TYPE SERVICES. NATIONAL ROUTE CODE: BOARD ROUTE CODE:GPBRCCHARTER02 DESTINATION: To points with a common destination w points within the province of Gauteng. ORIGIN: From points situated within the Province of Ga DESCRIPTION: Trips must be between points situated destination within the brovince of Gauteng. TIME-TABLE: Pre-arranged trips. SERVICE CONDITIONS IMPOSED BY GAUTENG PR 1. This operating license is subject to all relevant provis Land Transport Regulations of 2009, the Regulations o Road Traffic Act 93 of 1996, Regulations in terms of the the local authority within the applicant's area of operativ 2. A valid certificate of fitness (COF) must be submitte that is, one year from the date of issue. 3. The vehicle that was approved for the operating sh Regulatory Entity. 4. The distinguishing mark issued with the operating lic prescribed. 5. This service is for the conveyance of groups of pass chauffer driven vehicle. 6. A "special event" means a cultural, marriage, funera event, or any entertainment, conference, exhibition or s specific consecutive days at a predetermined venue or 7. The vehicle must be marked in the prescribed mann. 	within the boundaries of the Republic of South Africa and back to auteng. I within the Province of Gauteng to points with a common uth Africa and transporting the same group back to the starting ROVINCIAL REGULATORY ENTITY : sions of the National Land Transport Act 05 of 2009, the National of Gauteng Public Transport Regulatory Entity of 2011, National e National Road Traffic Act, 1996 and all the by-laws relevant to on. d to the Gauteng Provincial Regulatory Entity on an annual basis, hall not be altered without the approval of the Gauteng Provincial ence must be displayed on the vehicle at all times in the manner engers on pre-arranged trips including special events with a als, religious, sporting (supporters or participants), recreational show, which is to occur or be held on a specific day or a number of venues. er. st keep in the vehicle a complete passenger list as prescribed, umber and address. pe reviewed at any time.
1) AOGPGP0117162 2) ZNA INVESTMENTS (PTY) LTD 9 2015/120932/07	3) 16 PESETA STREET, ELDOGLEN, PRETORIA, 0157
4) not available New OL	5) 1 x 4 (Seating)
6)	Gazette Number: NMBTSHW31 (25 Jun 2015)
7.1.) Proposed List of Routes7.1.1.) Charter service	
 7.1.1.1. Pretoria (Origin), Pretoria (Destination) - GPBRCCHAF CHARTER TYPE SERVICES. NATIONAL ROUTE CODE: BOARD ROUTE CODE:GPBRCCHARTER02 DESTINATION: To points with a common destination v points within the province of Gauteng. ORIGIN: From points situated within the Province of Ga DESCRIPTION: Trips must be between points situated destination within the boundaries of the Republic of So points within the Province of Gauteng. TIME-TABLE: Pre-arranged trips. SERVICE CONDITIONS IMPOSED BY GAUTENG PF 1. This operating license is subject to all relevant provis Land Transport Regulations of 2009, the Regulations of Road Traffic Act 93 of 1996, Regulations in terms of the the local authority within the applicant's area of operation 	within the boundaries of the Republic of South Africa and back to auteng. I within the Province of Gauteng to points with a common bouth Africa and transporting the same group back to the starting ROVINCIAL REGULATORY ENTITY : sions of the National Land Transport Act 05 of 2009, the National of Gauteng Public Transport Regulatory Entity of 2011, National the National Road Traffic Act, 1996 and all the by-laws relevant to

3. The vehicle that was approved for the operations shall not be altered without the approval of the Gauteng Provincial Regulatory Entity.

4. The distinguishing mark issued with the operating licence must be displayed on the vehicle at all times in the manner prescribed.

5. This service is for the conveyance of groups of passengers on pre-arranged trips including special events with a chauffer driven vehicle.

6. A "special event" means a cultural, marriage, funerals, religious, sporting (supporters or participants), recreational event, or any entertainment, conference, exhibition or show, which is to occur or be held on a specific day or a number of specific consecutive days at a predetermined venue or venues.

7. The vehicle must be marked in the prescribed manner.

8. In the case of a long distance service the holder must keep in the vehicle a complete passenger list as prescribed, namely, name of passenger, contact person, contact number and address.

9. The authority and conditions contained herein may be reviewed at any time.

NOTE: THESE CONDITIONS MUST BE DISPLAYED WITHIN THE VEHICLE AT ALL TIMES.

1) AOGPGP0117168 5	2) MARIA SIZANI NONTANJANA MOSHII 7211120434085	D8) 25 SECRETARI EQUESTRIA, 0	
	New OL	5) 1 x 4 (Seating)	
6)		Gazette Number:	NMBTSHW31 (25 Jun 2015)
7.1.) Proposed List of			
7.1.1.) Charter servic	e		
CHARTER T NATIONAL F BOARD ROU DESTINATIO Points within ORIGIN: Fro DESCRIPTIO destination w points within TIME-TABLE SERVICE CO 1. This opera Land Transp Road Traffic the local auth 2. A valid ce that is, one y 3. The vehic Regulatory E 4. The disting prescribed. 5. This servic chauffer drive 6. A "special event, or any specific cons 7. The vehicl 8. In the case namely, nam 9. The autho NOTE: THE	the province of Gauteng. m points situated within the Province of Gau DN: Trips must be between points situated within the boundaries of the Republic of Sou the Province of Gauteng. Pre-arranged trips. DNDITIONS IMPOSED BY GAUTENG PRO ting license is subject to all relevant provisi ort Regulations of 2009, the Regulations of Act 93 of 1996, Regulations in terms of the nority within the applicant's area of operation trificate of fitness (COF) must be submitted ear from the date of issue. Is that was approved for the operating license and the conveyance of groups of passe en vehicle. event'' means a cultural, marriage, funeralse the that was approved in the prescribed manner of a long distance service the holder must be of a long distance service the holder must of a long distance service the DISPLAYED V SE CONDITIONS MUST BE DISPLAYED V	thin the boundaries within the Province of th Africa and transpo- DVINCIAL REGULA ons of the National I Gauteng Public Tra National Road Traff n. to the Gauteng Pro- all not be altered with ence must be display ngers on pre-arrang s, religious, sporting now, which is to occu- venues. r. keep in the vehicle mber and address. e reviewed at any tim WITHIN THE VEHIC	of the Republic of South Africa and back to of Gauteng to points with a common orting the same group back to the starting TORY ENTITY : Land Transport Act 05 of 2009, the National insport Regulatory Entity of 2011, National fic Act, 1996 and all the by-laws relevant to vincial Regulatory Entity on an annual basis, nout the approval of the Gauteng Provincial red on the vehicle at all times in the manner ued trips including special events with a (supporters or participants), recreational ur or be held on a specific day or a number of a complete passenger list as prescribed, ne. LE AT ALL TIMES.
1) AOGPGP0117168 6	2) NICODEMUS LAZARUS TAU 5206025628080	3) 2785 BLUCK L,	, SOSHANGUVE, PRETORIA, 0152
	New OL	5) 1 x 22 (Seating))
6)		Gazette Number:	
7.1.) Proposed List of 7.1.1.) Charter service			
7.1.1.1. Pretoria (Orig	gin), Pretoria (Destination) - GPBRCCHAR	FER02(1100HM1100	0HM00210425)THE CONVEYANCE OF :
CHARTER T	YPE SERVICES.		

NATIONAL ROUTE CODE:

BOARD ROUTE CODE: GPBRCCHARTER02

DESTINATION: To points with a common destination within the boundaries of the Republic of South Africa and back to points within the province of Gauteng.

ORIGIN: From points situated within the Province of Gauteng.

DESCRIPTION: Trips must be between points situated within the Province of Gauteng to points with a common destination within the boundaries of the Republic of South Africa and transporting the same group back to the starting points within the Province of Gauteng.

TIME-TABLE: Pre-arranged trips.

SERVICE CONDITIONS IMPOSED BY GAUTENG PROVINCIAL REGULATORY ENTITY :

1. This operating license is subject to all relevant provisions of the National Land Transport Act 05 of 2009, the National Land Transport Regulations of 2009, the Regulations of Gauteng Public Transport Regulatory Entity of 2011, National Road Traffic Act 93 of 1996, Regulations in terms of the National Road Traffic Act, 1996 and all the by-laws relevant to the local authority within the applicant's area of operation.

2. A valid certificate of fitness (COF) must be submitted to the Gauteng Provincial Regulatory Entity on an annual basis, that is, one year from the date of issue.

3. The vehicle that was approved for the operations shall not be altered without the approval of the Gauteng Provincial Regulatory Entity.

4. The distinguishing mark issued with the operating licence must be displayed on the vehicle at all times in the manner prescribed.

5. This service is for the conveyance of groups of passengers on pre-arranged trips including special events with a chauffer driven vehicle.

6. A "special event" means a cultural, marriage, funerals, religious, sporting (supporters or participants), recreational event, or any entertainment, conference, exhibition or show, which is to occur or be held on a specific day or a number of specific consecutive days at a predetermined venue or venues.

7. The vehicle must be marked in the prescribed manner.

8. In the case of a long distance service the holder must keep in the vehicle a complete passenger list as prescribed, namely, name of passenger, contact person, contact number and address.

9. The authority and conditions contained herein may be reviewed at any time.

NOTE: THESE CONDITIONS MUST BE DISPLAYED WITHIN THE VEHICLE AT ALL TIMES.

3) 831 BLOUVALK STREET, ROSSLYN, PRETORIA,
0200
5) 1 x 4 (Seating)
Gazette Number: NMBTSHW31 (25 Jun 2015)

7.1.) Proposed List of Routes

7.1.1.) Charter service

7.1.1.1. Pretoria (Origin), Pretoria (Destination) - GPBRCCHARTER02(1100HM1100HM00210425)THE CONVEYANCE OF : CHARTER TYPE SERVICES.

NATIONAL ROUTE CODE: BOARD ROUTE CODE:GPBRCCHARTER02

DESTINATION: To points with a common destination within the boundaries of the Republic of South Africa and back to points within the province of Gauteng.

ORIGIN: From points situated within the Province of Gauteng.

DESCRIPTION: Trips must be between points situated within the Province of Gauteng to points with a common destination within the boundaries of the Republic of South Africa and transporting the same group back to the starting points within the Province of Gauteng.

TIME-TABLE: Pre-arranged trips.

SERVICE CONDITIONS IMPOSED BY GAUTENG PROVINCIAL REGULATORY ENTITY :

1. This operating license is subject to all relevant provisions of the National Land Transport Act 05 of 2009, the National Land Transport Regulations of 2009, the Regulations of Gauteng Public Transport Regulatory Entity of 2011, National Road Traffic Act 93 of 1996, Regulations in terms of the National Road Traffic Act, 1996 and all the by-laws relevant to the local authority within the applicant's area of operation.

2. A valid certificate of fitness (COF) must be submitted to the Gauteng Provincial Regulatory Entity on an annual basis, that is, one year from the date of issue.

3. The vehicle that was approved for the operations shall not be altered without the approval of the Gauteng Provincial Regulatory Entity.

4. The distinguishing mark issued with the operating licence must be displayed on the vehicle at all times in the manner prescribed.

5. This service is for the conveyance of groups of passengers on pre-arranged trips including special events with a chauffer driven vehicle.

6. A "special event" means a cultural, marriage, funerals, religious, sporting (supporters or participants), recreational event, or any entertainment, conference, exhibition or show, which is to occur or be held on a specific day or a number of specific consecutive days at a predetermined venue or venues.

7. The vehicle must be marked in the prescribed manner.

8. In the case of a long distance service the holder must keep in the vehicle a complete passenger list as prescribed,

namely, name of passenger, contact person, contact number and address. 9. The authority and conditions contained herein may be reviewed at any time. NOTE: THESE CONDITIONS MUST BE DISPLAYED WITHIN THE VEHICLE AT ALL TIMES.

1) AOGPGP0117141 2) P BIER BUSDIENSTE 2007/085018/23 3) PO BOX 855, PYRAMID, PRETORIA, 0120							
1 4) not available 6)	New OL	5) 1 x 59 (Seating) Gazette Number: NMBTSHW31 (25 Jun 2015)					
7.1.) Proposed List 7.1.1.) Charter ser	7.1.) Proposed List of Routes						
7.1.1.1. Pretoria (C CHARTEF NATIONAI BOARD R DESTINA points with ORIGIN: F DESCRIP destination points with TIME-TAB SERVICE 1. This op Land Tran Road Traf the local a 2. A valid that is, one 3. The vel Regulaton 4. The disi prescribed 5. This set chauffer d 6. A "spec event, or a specific cc 7. The vef 8. In the c: namely, na 9. The aut	Prigin), Pretoria (Destination) - GPBRCCHAF TYPE SERVICES. _ ROUTE CODE: OUTE CODE:GPBRCCHARTER02 FION: To points with a common destination v in the province of Gauteng. rom points situated within the Province of Ga TION: Trips must be between points situated on within the boundaries of the Republic of So in the Province of Gauteng. LE: Pre-arranged trips. CONDITIONS IMPOSED BY GAUTENG PF erating license is subject to all relevant provises sport Regulations of 2009, the Regulations of the thority within the applicant's area of operating certificate of fitness (COF) must be submitted a year from the date of issue. nicle that was approved for the operating license vice is for the conveyance of groups of pass riven vehicle. ial event'' means a cultural, marriage, funera- iny entertainment, conference, exhibition or a insecutive days at a predetermined venue or incle must be marked in the prescribed mann	A within the Province of Gauteng to points with a common both Africa and transporting the same group back to the starting ROVINCIAL REGULATORY ENTITY : sions of the National Land Transport Act 05 of 2009, the National of Gauteng Public Transport Regulatory Entity of 2011, National e National Road Traffic Act, 1996 and all the by-laws relevant to on. ad to the Gauteng Provincial Regulatory Entity on an annual basis, hall not be altered without the approval of the Gauteng Provincial cence must be displayed on the vehicle at all times in the manner rengers on pre-arranged trips including special events with a als, religious, sporting (supporters or participants), recreational show, which is to occur or be held on a specific day or a number of venues. ler. st keep in the vehicle a complete passenger list as prescribed, umber and address. be reviewed at any time.					
1) AOGPGP011710 7	68 2) ISMAIL TSAMAYA SEBOTSANE 6102035931086	3) P.O BOX 1136, MANDELA VILLAGE, HAMMANSKRAAL, 0400					
 4) not available 6) 	New OL	5) 1 x 15 (Seating) Gazette Number: NMBTSHW31 (25 Jun 2015)					
 7.1.) Proposed List 7.1.1.) Educationa 7.1.1.1 Hammans GPBRCEI NATIONA BOARD R DESTINA ORIGIN: F DESCRIP supervisor TIME TAB DEPARTU RETURN DETAILED Depart fro turn right a SAPS Poli Kanana Vi robot proc sign; make 	I Transport kraal (Hammanskraal) (Origin), Hammanskr. DUSEBOTSANE (1204R311007200213762)T L ROUTE CODE: OUTE CODE: GPBRCEDUSEBOTSANE TION: BAMBINOS DAY CARE CENTRE in H irom places of residence around HAMMANS TIONS: The Education service is specifically s between places of residence (their) and Ed LES: The schedules for this service is as foll JRE TIMES:06H00 AM - 07H00 AM TIMES:14H30 PM - 17H00 PM D ROUTE DESCRIPTION: m Block A, House no 61 Mandela Village-Ha and immediate left and proceed to Robots, cr ce Station, then pass the robots and proceed llage for first pick up learners next to the spo eed straight and pass another second robot e a right turn to Rockville Square for second	aal (Destination) - THE CONVEYANCE OF EDUCATION SERVICES: HAMMANSKRAAL area. KRAAL area. for the conveyance of learners, students, pre-school children, and ducation, institutions.					

No. 38964 91

and Temba Shopping Centre, pick up next to the School (Kgetse-ya-Tsie Middle School); proceed by returning to main road in reverse, proceed back to SAPS Police Station and pass the Bridge approaching the Robots, at the robots turn right proceed to the next robot and turn left at KFC food Store, proceed to first road on the right into RENSTOWN and drop off at BAMBINOS DAY CARE CENTRE. In the afternoon at 14h00 pick up learners and drop them at their residential areas up until 17h00 PM.

SERVICES CONDITIONS IMPOSED BY GAUTENG PROVINCIAL REGULATORY ENTITY:

1. This operating license is subject to all relevant provisions of the National Land Transport Act 05 of 2009, the National Land Transport Regulations of 2009, the Regulations of Gauteng Public Transport Regulatory Entity of 2011, National Road Traffic Act 93 of 1996, Regulations in terms of the National Road Traffic Act, 1996 and all the by-laws relevant to the local authorities where the operator operates.

2. A valid certificate of fitness (COF) must be submitted to the Board on an annual basis, that is, one year from the date of issue.

3. The distinguishing mark issued with the operating licence must be displayed on the vehicle at all times in the manner prescribed.

4. The operator is also allowed to transport individuals or groups of passengers (Learners and educators) to and from their educational institution on unscheduled trips that are concerned exclusively with education-related activities. The holder of this operating licence must have in their

5. vehicle, at all times, a completed passenger list reflecting the name, contact person, contact number and address of each passenger.

6. The vehicle that was approved for the operations shall not be altered without the the Gauteng Provincial Regulatory Entity approval.

7. The authority and conditions contained herein may be reviewed at any time.

NOTE: THESE CONDITIONS MUST BE DISPLAYED WITHIN THE VEHICLE AT ALL TIMES.

7.1.2.) Charter service

7.1.2.1. Pretoria (Origin), Pretoria (Destination) - GPBRCCHARTER02(1100HM1100HM00210425)THE CONVEYANCE OF : CHARTER TYPE SERVICES.

NATIONAL ROUTE CODE:

BOARD ROUTE CODE:GPBRCCHARTER02

DESTINATION: To points with a common destination within the boundaries of the Republic of South Africa and back to points within the province of Gauteng.

ORIGIN: From points situated within the Province of Gauteng.

DESCRIPTION: Trips must be between points situated within the Province of Gauteng to points with a common destination within the boundaries of the Republic of South Africa and transporting the same group back to the starting points within the Province of Gauteng.

TIME-TABLE: Pre-arranged trips.

SERVICE CONDITIONS IMPOSED BY GAUTENG PROVINCIAL REGULATORY ENTITY :

1. This operating license is subject to all relevant provisions of the National Land Transport Act 05 of 2009, the National Land Transport Regulations of 2009, the Regulations of Gauteng Public Transport Regulatory Entity of 2011, National Road Traffic Act 93 of 1996, Regulations in terms of the National Road Traffic Act, 1996 and all the by-laws relevant to the local authority within the applicant's area of operation.

2. A valid certificate of fitness (COF) must be submitted to the Gauteng Provincial Regulatory Entity on an annual basis, that is, one year from the date of issue.

3. The vehicle that was approved for the operations shall not be altered without the approval of the Gauteng Provincial Regulatory Entity.

4. The distinguishing mark issued with the operating licence must be displayed on the vehicle at all times in the manner prescribed.

5. This service is for the conveyance of groups of passengers on pre-arranged trips including special events with a chauffer driven vehicle.

6. A "special event" means a cultural, marriage, funerals, religious, sporting (supporters or participants), recreational event, or any entertainment, conference, exhibition or show, which is to occur or be held on a specific day or a number of specific consecutive days at a predetermined venue or venues.

7. The vehicle must be marked in the prescribed manner.

8. In the case of a long distance service the holder must keep in the vehicle a complete passenger list as prescribed, namely, name of passenger, contact person, contact number and address.

9. The authority and conditions contained herein may be reviewed at any time.

NOTE: THESE CONDITIONS MUST BE DISPLAYED WITHIN THE VEHICLE AT ALL TIMES.

1)	AOGPGP0117192	2) PATRICK GODELIE\	VE DIRK BEYERS 3)	19 ARGLYLE CO	OMPLEX, 11 MIRABLE S	STREET,
	8	7911085227081		HIGHVELD, 016	9	
4)	not available	New OL	5)	1 x 4 (Seating)		
6)			Ga	zette Number:	NMBTSHW31 (25 Jun 2	2015)

7.1.) Proposed List of Routes

7.1.1.) Tourist service

7.1.1.1. Pretoria CBD (Pretoria) (Origin), Pretoria CBD (Pretoria) (Destination) -

GPBRCTOURIST02(1205N91205N900210398)THE CONVEYANCE OF: TOURIST SERVICES.

NATIONAL ROUTE ROUTE:

BOARD ROUTE CODE: GPBRCTOURIST02

DESTINATION: To all tourist attractions within the Republic of South Africa.

ORIGIN: From points within Gauteng.

DESCRIPTION: Tourists and their personal effects from points within Gauteng to tourist attractions within the Republic of South Africa and return.

TIME-TABLE: On pre-arranged trips.

SERVICES CONDITIONS IMPOSED BY GAUTENG PROVINCIAL REGULATORY ENTITY:

This operating license is subject to all relevant provisions of the National Land Transport Act 05 of 2009, the National Land Transport Regulations of 2009, the Regulations of Gauteng Public Transport Regulatory Entity of 2011, National Road Traffic Act 93 of 1996, Regulations in terms of the National Road Traffic Act, 1996 and all the by-laws relevant to the local authorities where the operator operates.

2. A valid certificate of fitness (COF) must be submitted to the Gauteng Provincial Regulatory Entity on an annual basis, that is, one year from the date of issue,

3. The distinguishing mark issued with the operating licence must be displayed on the vehicle at all times in the manner prescribed.

4. No daily scheduled services operating in accordance with a timetable will be undertaken by the holder of this operating license in terms of this authority from any point referred to in the said authority to any other point referred to herein. 5. The same tourist shall embark and disembark at the same point of embarking not withstanding that the point of embarking may differ from the point of disembarking.

6. Tourists travel as a group and the tourists. The comprising such a group shall embark and disembark as a group at the same point of embarking not withstanding that the point of embarking may differ from the point of disembarking.

7.1.2.) Charter service

7.1.2.1. Pretoria (Origin), Pretoria (Destination) - GPBRCCHARTER02(1100HM1100HM00210425)THE CONVEYANCE OF : CHARTER TYPE SERVICES.

NATIONAL ROUTE CODE:

BOARD ROUTE CODE: GPBRCCHARTER02

DESTINATION: To points with a common destination within the boundaries of the Republic of South Africa and back to points within the province of Gauteng.

ORIGIN: From points situated within the Province of Gauteng.

DESCRIPTION: Trips must be between points situated within the Province of Gauteng to points with a common destination within the boundaries of the Republic of South Africa and transporting the same group back to the starting points within the Province of Gauteng.

TIME-TABLE: Pre-arranged trips

SERVICE CONDITIONS IMPOSED BY GAUTENG PROVINCIAL REGULATORY ENTITY :

1. This operating license is subject to all relevant provisions of the National Land Transport Act 05 of 2009, the National Land Transport Regulations of 2009, the Regulations of Gauteng Public Transport Regulatory Entity of 2011, National Road Traffic Act 93 of 1996, Regulations in terms of the National Road Traffic Act, 1996 and all the by-laws relevant to the local authority within the applicant's area of operation.

2. A valid certificate of fitness (COF) must be submitted to the Gauteng Provincial Regulatory Entity on an annual basis, that is, one year from the date of issue.

3. The vehicle that was approved for the operations shall not be altered without the approval of the Gauteng Provincial Regulatory Entity.

4. The distinguishing mark issued with the operating licence must be displayed on the vehicle at all times in the manner prescribed.

5. This service is for the conveyance of groups of passengers on pre-arranged trips including special events with a chauffer driven vehicle.

6. A "special event" means a cultural, marriage, funerals, religious, sporting (supporters or participants), recreational event, or any entertainment, conference, exhibition or show, which is to occur or be held on a specific day or a number of specific consecutive days at a predetermined venue or venues.

7. The vehicle must be marked in the prescribed manner.

8. In the case of a long distance service the holder must keep in the vehicle a complete passenger list as prescribed, namely, name of passenger, contact person, contact number and address.

9. The authority and conditions contained herein may be reviewed at any time.

NOTE: THESE CONDITIONS MUST BE DISPLAYED WITHIN THE VEHICLE AT ALL TIMES.

1)	AOGPGP0117193	2) PATRICK GODELIEVE DIRK BEYERS	3)	19 ARGLYLE C	OMPLEX, 11 MI	RABLE STREET	,
	1	7911085227081		HIGHVELD, 016	59		
4)	not available	New OL	5)	1 x 4 (Seating)			
6)			Ga	azette Number:	NMBTSHW31	(25 Jun 2015)	

7.1.) Proposed List of Routes

7.1.1.) Charter service

7.1.1.1. Pretoria (Origin), Pretoria (Destination) - GPBRCCHARTER02(1100HM1100HM00210425)THE CONVEYANCE OF :

CHARTER TYPE SERVICES.

NATIONAL ROUTE CODE:

BOARD ROUTE CODE: GPBRCCHARTER02

DESTINATION: To points with a common destination within the boundaries of the Republic of South Africa and back to points within the province of Gauteng.

ORIGIN: From points situated within the Province of Gauteng.

DESCRIPTION: Trips must be between points situated within the Province of Gauteng to points with a common

destination within the boundaries of the Republic of South Africa and transporting the same group back to the starting points within the Province of Gauteng.

TIME-TABLE: Pre-arranged trips.

SERVICE CONDITIONS IMPOSED BY GAUTENG PROVINCIAL REGULATORY ENTITY :

1. This operating license is subject to all relevant provisions of the National Land Transport Act 05 of 2009, the National Land Transport Regulations of 2009, the Regulations of Gauteng Public Transport Regulatory Entity of 2011, National Road Traffic Act 93 of 1996, Regulations in terms of the National Road Traffic Act, 1996 and all the by-laws relevant to the local authority within the applicant's area of operation.

2. A valid certificate of fitness (COF) must be submitted to the Gauteng Provincial Regulatory Entity on an annual basis, that is, one year from the date of issue.

3. The vehicle that was approved for the operations shall not be altered without the approval of the Gauteng Provincial Regulatory Entity.

4. The distinguishing mark issued with the operating licence must be displayed on the vehicle at all times in the manner prescribed.

5. This service is for the conveyance of groups of passengers on pre-arranged trips including special events with a chauffer driven vehicle.

6. A "special event" means a cultural, marriage, funerals, religious, sporting (supporters or participants), recreational event, or any entertainment, conference, exhibition or show, which is to occur or be held on a specific day or a number of specific consecutive days at a predetermined venue or venues.

7. The vehicle must be marked in the prescribed manner.

8. In the case of a long distance service the holder must keep in the vehicle a complete passenger list as prescribed, namely, name of passenger, contact person, contact number and address.

9. The authority and conditions contained herein may be reviewed at any time.

NOTE: THESE CONDITIONS MUST BE DISPLAYED WITHIN THE VEHICLE AT ALL TIMES.

1) AOGPGP0117193 2)PATRICK GODELIEVE DIRK BEYERS3)19 ARGLYLE COMPLEX, 11 MIRABLE STREET,
HIGHVELD, 016927911085227081HIGHVELD, 01694) not availableNew OL5)1 x 4 (Seating)

6)

7.1.) Proposed List of Routes

7.1.1.) Charter service

7.1.1.1. Pretoria (Origin), Pretoria (Destination) - GPBRCCHARTER02(1100HM1100HM00210425)THE CONVEYANCE OF : CHARTER TYPE SERVICES.

NATIONAL ROUTE CODE: BOARD ROUTE CODE:GPBRCCHARTER02

DESTINATION: To points with a common destination within the boundaries of the Republic of South Africa and back to points within the province of Gauteng.

Gazette Number: NMBTSHW31 (25 Jun 2015)

ORIGIN: From points situated within the Province of Gauteng.

DESCRIPTION: Trips must be between points situated within the Province of Gauteng to points with a common destination within the boundaries of the Republic of South Africa and transporting the same group back to the starting points within the Province of Gauteng.

TIME-TABLE: Pre-arranged trips.

SERVICE CONDITIONS IMPOSED BY GAUTENG PROVINCIAL REGULATORY ENTITY :

1. This operating license is subject to all relevant provisions of the National Land Transport Act 05 of 2009, the National Land Transport Regulations of 2009, the Regulations of Gauteng Public Transport Regulatory Entity of 2011, National Road Traffic Act 93 of 1996, Regulations in terms of the National Road Traffic Act, 1996 and all the by-laws relevant to the local authority within the applicant's area of operation.

2. A valid certificate of fitness (COF) must be submitted to the Gauteng Provincial Regulatory Entity on an annual basis, that is, one year from the date of issue.

3. The vehicle that was approved for the operations shall not be altered without the approval of the Gauteng Provincial Regulatory Entity.

4. The distinguishing mark issued with the operating licence must be displayed on the vehicle at all times in the manner prescribed.

5. This service is for the conveyance of groups of passengers on pre-arranged trips including special events with a chauffer driven vehicle.

6. A "special event" means a cultural, marriage, funerals, religious, sporting (supporters or participants), recreational event, or any entertainment, conference, exhibition or show, which is to occur or be held on a specific day or a number of specific consecutive days at a predetermined venue or venues.

7. The vehicle must be marked in the prescribed manner.

8. In the case of a long distance service the holder must keep in the vehicle a complete passenger list as prescribed, namely, name of passenger, contact person, contact number and address. 9. The authority and conditions contained herein may be reviewed at any time. NOTE: THESE CONDITIONS MUST BE DISPLAYED WITHIN THE VEHICLE AT ALL TIMES. 1) AOGPGP0117193 2) BALEBETSE INGRID MATHABATHE 3) 93 VLOK STREET, 10 ORIGO, SUNNYSIDE, 0002 4 8301220573087 New OL 4) not available 5) 1 x 4 (Seating) Gazette Number: NMBTSHW31 (25 Jun 2015) 6) 7.1.) Proposed List of Routes 7.1.1.) Charter service 7.1.1.1. Pretoria (Origin), Pretoria (Destination) - GPBRCCHARTER02(1100HM1100HM00210425)THE CONVEYANCE OF : CHARTER TYPE SERVICES. NATIONAL ROUTE CODE: BOARD ROUTE CODE: GPBRCCHARTER02 DESTINATION: To points with a common destination within the boundaries of the Republic of South Africa and back to points within the province of Gauteng. ORIGIN: From points situated within the Province of Gauteng. DESCRIPTION: Trips must be between points situated within the Province of Gauteng to points with a common destination within the boundaries of the Republic of South Africa and transporting the same group back to the starting points within the Province of Gauteng. TIME-TABLE: Pre-arranged trips. SERVICE CONDITIONS IMPOSED BY GAUTENG PROVINCIAL REGULATORY ENTITY : 1. This operating license is subject to all relevant provisions of the National Land Transport Act 05 of 2009, the National Land Transport Regulations of 2009, the Regulations of Gauteng Public Transport Regulatory Entity of 2011, National Road Traffic Act 93 of 1996, Regulations in terms of the National Road Traffic Act, 1996 and all the by-laws relevant to the local authority within the applicant's area of operation. 2. A valid certificate of fitness (COF) must be submitted to the Gauteng Provincial Regulatory Entity on an annual basis, that is, one year from the date of issue. 3. The vehicle that was approved for the operations shall not be altered without the approval of the Gauteng Provincial Regulatory Entity. 4. The distinguishing mark issued with the operating licence must be displayed on the vehicle at all times in the manner prescribed. 5. This service is for the conveyance of groups of passengers on pre-arranged trips including special events with a chauffer driven vehicle. 6. A "special event" means a cultural, marriage, funerals, religious, sporting (supporters or participants), recreational event, or any entertainment, conference, exhibition or show, which is to occur or be held on a specific day or a number of specific consecutive days at a predetermined venue or venues. 7. The vehicle must be marked in the prescribed manner. 8. In the case of a long distance service the holder must keep in the vehicle a complete passenger list as prescribed, namely, name of passenger, contact person, contact number and address. 9. The authority and conditions contained herein may be reviewed at any time. NOTE: THESE CONDITIONS MUST BE DISPLAYED WITHIN THE VEHICLE AT ALL TIMES. 1) AOGPGP0117195 2) MOTLHAWABOFELO INVESTMENTS23) 32 ALECTRA DRIVE, DOORNPOORT, PRETORIA, (PTY) LTD 2015/134576/07 0186 2 4) not available New OL 5) 1 x 4 (Seating) Gazette Number: NMBTSHW31 (25 Jun 2015) 6) 7.1.) Proposed List of Routes 7.1.1.) Charter service 7.1.1.1. Pretoria (Origin), Pretoria (Destination) - GPBRCCHARTER02(1100HM1100HM00210425)THE CONVEYANCE OF : CHARTER TYPE SERVICES. NATIONAL ROUTE CODE: BOARD ROUTE CODE: GPBRCCHARTER02 DESTINATION: To points with a common destination within the boundaries of the Republic of South Africa and back to points within the province of Gauteng. ORIGIN: From points situated within the Province of Gauteng.

DESCRIPTION: Trips must be between points situated within the Province of Gauteng to points with a common destination within the boundaries of the Republic of South Africa and transporting the same group back to the starting points within the Province of Gauteng. TIME-TABLE: Pre-arranged trips.

SERVICE CONDITIONS IMPOSED BY GAUTENG PROVINCIAL REGULATORY ENTITY :

1. This operating license is subject to all relevant provisions of the National Land Transport Act 05 of 2009, the National Land Transport Regulations of 2009, the Regulations of Gauteng Public Transport Regulatory Entity of 2011, National Road Traffic Act 93 of 1996, Regulations in terms of the National Road Traffic Act, 1996 and all the by-laws relevant to the local authority within the applicant's area of operation.

2. A valid certificate of fitness (COF) must be submitted to the Gauteng Provincial Regulatory Entity on an annual basis, that is, one year from the date of issue.

3. The vehicle that was approved for the operations shall not be altered without the approval of the Gauteng Provincial Regulatory Entity.

4. The distinguishing mark issued with the operating licence must be displayed on the vehicle at all times in the manner prescribed.

5. This service is for the conveyance of groups of passengers on pre-arranged trips including special events with a chauffer driven vehicle.

6. A "special event" means a cultural, marriage, funerals, religious, sporting (supporters or participants), recreational event, or any entertainment, conference, exhibition or show, which is to occur or be held on a specific day or a number of specific consecutive days at a predetermined venue or venues.

7. The vehicle must be marked in the prescribed manner.

8. In the case of a long distance service the holder must keep in the vehicle a complete passenger list as prescribed, namely, name of passenger, contact person, contact number and address.

9. The authority and conditions contained herein may be reviewed at any time.

NOTE: THESE CONDITIONS MUST BE DISPLAYED WITHIN THE VEHICLE AT ALL TIMES.

1) AOGPGP0117195	2) MOTLHAWABOFELO INVESTMENT	S237) 32 ALECTRA D	RIVE, DOORNPOORT, PRETORIA,
4	(PTY) LTD 2015/134576/07	0186	
not available	New OL	5) 1 x 4 (Seating)	
6)		Gazette Number:	NMBTSHW31 (25 Jun 2015)

7.1.) Proposed List of Routes

7.1.1.) Charter service

7.1.1.1. Pretoria (Origin), Pretoria (Destination) - GPBRCCHARTER02(1100HM1100HM00210425)THE CONVEYANCE OF : CHARTER TYPE SERVICES. NATIONAL ROUTE CODE:

BOARD ROUTE CODE: GPBRCCHARTER02

DESTINATION: To points with a common destination within the boundaries of the Republic of South Africa and back to points within the province of Gauteng.

ORIGIN: From points situated within the Province of Gauteng.

DESCRIPTION: Trips must be between points situated within the Province of Gauteng to points with a common destination within the boundaries of the Republic of South Africa and transporting the same group back to the starting points within the Province of Gauteng.

TIME-TABLE: Pre-arranged trips.

SERVICE CONDITIONS IMPOSED BY GAUTENG PROVINCIAL REGULATORY ENTITY :

1. This operating license is subject to all relevant provisions of the National Land Transport Act 05 of 2009, the National Land Transport Regulations of 2009, the Regulations of Gauteng Public Transport Regulatory Entity of 2011, National Road Traffic Act 93 of 1996, Regulations in terms of the National Road Traffic Act, 1996 and all the by-laws relevant to the local authority within the applicant's area of operation.

2. A valid certificate of fitness (COF) must be submitted to the Gauteng Provincial Regulatory Entity on an annual basis, that is, one year from the date of issue.

3. The vehicle that was approved for the operations shall not be altered without the approval of the Gauteng Provincial Regulatory Entity.

4. The distinguishing mark issued with the operating licence must be displayed on the vehicle at all times in the manner prescribed.

5. This service is for the conveyance of groups of passengers on pre-arranged trips including special events with a chauffer driven vehicle.

6. A "special event" means a cultural, marriage, funerals, religious, sporting (supporters or participants), recreational event, or any entertainment, conference, exhibition or show, which is to occur or be held on a specific day or a number of specific consecutive days at a predetermined venue or venues.

7. The vehicle must be marked in the prescribed manner.

8. In the case of a long distance service the holder must keep in the vehicle a complete passenger list as prescribed, namely, name of passenger, contact person, contact number and address.

9. The authority and conditions contained herein may be reviewed at any time.

NOTE: THESE CONDITIONS MUST BE DISPLAYED WITHIN THE VEHICLE AT ALL TIMES.

1) AOGPGP011719	2) MADITABOGA SHUTTLE CC
8	2010/165810/23
 not available 	New OL

6)

 3) 10 ORIGO FLAT 93 VLOK STREET, SUNNYSIDE, PRETORIA, 0002
 5) 1 x 4 (Seating)
 Gazette Number: NMBTSHW31 (25 Jun 2015)

IVIB I SHVV31 (25 Jun 2015

7.1.) Proposed List of Routes

7.1.1.) Charter service

7.1.1.1. Pretoria (Origin), Pretoria (Destination) - GPBRCCHARTER02(1100HM1100HM00210425)THE CONVEYANCE OF : CHARTER TYPE SERVICES.

NATIONAL ROUTE CODE:

BOARD ROUTE CODE: GPBRCCHARTER02

DESTINATION: To points with a common destination within the boundaries of the Republic of South Africa and back to points within the province of Gauteng.

ORIGIN: From points situated within the Province of Gauteng.

DESCRIPTION: Trips must be between points situated within the Province of Gauteng to points with a common destination within the boundaries of the Republic of South Africa and transporting the same group back to the starting points within the Province of Gauteng.

TIME-TABLE: Pre-arranged trips.

SERVICE CONDITIONS IMPOSED BY GAUTENG PROVINCIAL REGULATORY ENTITY :

1. This operating license is subject to all relevant provisions of the National Land Transport Act 05 of 2009, the National Land Transport Regulations of 2009, the Regulations of Gauteng Public Transport Regulatory Entity of 2011, National Road Traffic Act 93 of 1996, Regulations in terms of the National Road Traffic Act, 1996 and all the by-laws relevant to the local authority within the applicant's area of operation.

2. A valid certificate of fitness (COF) must be submitted to the Gauteng Provincial Regulatory Entity on an annual basis, that is, one year from the date of issue.

3. The vehicle that was approved for the operations shall not be altered without the approval of the Gauteng Provincial Regulatory Entity.

4. The distinguishing mark issued with the operating licence must be displayed on the vehicle at all times in the manner prescribed.

5. This service is for the conveyance of groups of passengers on pre-arranged trips including special events with a chauffer driven vehicle.

6. A "special event" means a cultural, marriage, funerals, religious, sporting (supporters or participants), recreational event, or any entertainment, conference, exhibition or show, which is to occur or be held on a specific day or a number of specific consecutive days at a predetermined venue or venues.

7. The vehicle must be marked in the prescribed manner.

8. In the case of a long distance service the holder must keep in the vehicle a complete passenger list as prescribed, namely, name of passenger, contact person, contact number and address.

The authority and conditions contained herein may be reviewed at any time.

NOTE: THESE CONDITIONS MUST BE DISPLAYED WITHIN THE VEHICLE AT ALL TIMES.

GPGWR148

1) AOGPGP0117126 2) M.P LEKGATLE 4404165136086 7

4) LGPGP0121362 Transfer of OL6)

RETURN SAME ROUTE

7.1.) Proposed List of Routes

3) 2259 MZILIKAZI STREET, MOHLAKENG, RANDFONTEIN, 1759 RANDFONTEIN TAXI OWNERS ASSOCIATION
5) 1 x 13 (Seating)

Gazette Number: GPGWR148 (24 Jun 2015)

 7.1.1.) Minibus taxi-type service
 7.1.1.1. MOHLAKENG MAIN TAXI RANK (@ Four Square shopping complex) (Origin), RANDFONTEIN STATION MAIN TAXI RANK (and Village Street Taxi Rank) (Destination) - GPWRDMRATOA1601(1001FZ1001G000050240)FROM MOHLAKENG FOUR SQUARE MAIN TAXI RANK, LOAD, TURN LEFT INTO RALERATA STREET AND PROCEED THROUGH RALERATA STREET AND TURN LEFT INTO R559, AT 4-WAY STOP TURN RIGHT INTO R28, TURN RIGHT INTO FIRST STREET, PROCEED AND TURN LEFT INTO FEDLER STREET, TURN LEFT INTO RANDFONTEIN STATION MAIN TAXI RANK, DROP OFF AND LOAD.

ALTERNATIVELY AFTER R28, PROCEED AND TURN LEFT INTO SECOND STREET, TURN RIGHT INTO VILLAGE STREET, DROP OFF AND LOAD AT VILLAGE TAXI RANK, PROCEED AND TURN LEFT INTO SUTHERLAND STREET, PROCEED AND TURN RIGHT INTO FEDLER STREET AND TURN LEFT INTO THE RANDFONTEIN STATION MAIN TAXI RANK, DROP OFF AND LOAD.

AND RETURN BACK ON THE SAME ROUTE.

7.1.1.2. MOHLAKENG MAIN TAXI RANK (@ Four Square shopping complex) (Origin), RANDFONTEIN STATION MAIN TAXI RANK (VIA AUREUS INDUSTRIAL AREA) (Destination) - GPWRDMRATOA1623(1001FZ1001GB00050245)FROM MOHLAKENG MAIN TAXI RANK AT FOUR SQUARE SHOPPING MALL, LOAD, TURN LEFT INTO RALERATA STREET, PROCEED PAST MUNICIPALITY OFFICES, PROCEED EXITING MOHLAKENG LOCATION, TURN LEFT INTO R559, PROCEED AND CROSS R28 FOURWAY-STOP, PROCEED TURN LEFT INTO DODGE STREET, PROCEED TURN LEFT INTO STEYER STREET, PROCEED TO AUREUS, PROCEED TO PANELBEATERS, DROP OFF AND LOAD, PROCEED INTO FEDLER STREET, DROP OFF AND LOAD, PROCEED TURN LEFT INTO THE RANDFONTEIN STATION MAIN TAXI RANK, DROP OFF AND LOAD

ALTERNATIVELY: FROM R559; PROCEED WITH R559 PASS DODGE STREET AND TURN RIGHT INTO BUSSING STREET DROP OFF AND LOAD, PROCEED TO AUREUS, PROCEED AND TURN RIGHT INTO MERCEDES STREET, PROCEED TURN LEFT INTO FEDLER, PROCEED AND TURN LEFT INTO RANDFONTEIN MAIN TAXI RANK, DROP OFF AND LOAD.BACK THE SAME ROUTE

7.1.1.3. RANDFONTEIN STATION MAIN TAXI RANK (Origin), CARLETONVILLE MAIN TAXI RANK (Destination) -GPWRDMRATOA1613(1001G110000M10050259)FROM RANDFONTEIN STATION MAIN TAXI RANK, LOAD, TURN RIGHT INTO STATION STREET, TURN LEFT INTO SUTHERLAND STREET, TURN RIGHT INTO FEDLER, PROCEED AND TURN RIGHT INTO MERCEDES ROAD, PROCEED AND TURN RIGHT INTO R559, PROCEED PASS FINSBURY, PROCEED PASS HIGHWAY SPAR, PROCEED PASS VLEIKOP, PROCEED AND TURN RIGHT INTO R501, PROCEED PASS BLYBANK, PROCEED AND JOIN RAILWAY STREET, PROCEED AND TURN LEFT INTO ANNAN ROAD, PROCEED AND TURN RIGHT AT FOURWAY STOP INTO ONYX DRIVE, TURN LEFT INTO CARLTONVILLE MAIN TAXI RANK, DROP OFF AND LOAD.RETURN USING SAME ROUTE

- 1) AOGPGP0117133 2) MA MAPHALALA 6301095606089
- 3) 2038 PROTEA SOUTH, P.O CHIAWELO, SOWETO, 1818 SOWETO TAXI SERVICES
- 4) LGPGP0176371 Replacement of Vehicle
- 5) 1 x 14 (Seating) Gazette Number: GPGWR148 (24 Jun 2015)

- 6)
- 7.1.) Proposed List of Routes
- 7.1.1.) Minibus taxi-type service
- 7.1.1.1. Protea Glen (Doornkop / Soweto) (Origin), ORANGE FARM TAXI RANK (Destination) -GPCOJ(STS)7450(12057R1001YY00122229)FROM THUBELISHA TO MINI CLINIC INTO R558 KRUGERSDORP TURN LEFT PROCEED STRAIGHT INTO N12 EAST OFF RAMP ON KLIPSPRUIT VALLEY CROSS NIRVANA DR EAST R554 PASS LENMED CLINIC INTO GRASMERE INTERSECTION FINE TOWN TURN LEFT AND TURN RIGHT INTO GOLDEN HIGHWAY R553 PASS MAGSON MANOR PASS MNTANI MINI MARKET TURN LEFT INTO ORANGE FARM EXT2 PASS SKHUMBUZO HIGH SCHOOL AND TURN LEFT INTO THE TAXI RANK.
- 7.1.1.2. Klipspruit Ext 2 (Francis & Adams Ave) (Origin), JOHANNESBURG METRO MALL TAXI RANK (Destination) -GPCOJ(STS)7449(1000501001RW00122228)FROM KLIPSRUIT TURN RIGHT INTO KLIP VALLELY RD TURN LEFT INTO MOROKA NANCEFIELD RD CROO THE RAILWAY LINE INTO PIMVOLLE TURN LEFT INTO MBABISA DR PROCEED STRAIGHT INTO OLD POTCH RD TURN LEFT INTO POTCH RD PASS BARAGWANATH HOSPITAL INTO N12 EAST PASS BOOYSEN OFF RAMP PROCEED STRAIGHT INTO SELBY OFF RAMP INTO VILLAGE MAIN STREET TURN LEFT INTO SAURE STREET AND TURN RIGHT PRESIDENT STREET UP TO END STREET AND TURN LEFT INTO JEPPE STREET PROCEED STRAIGHT INTO SAUER STREET TURN RIGHT INTO SAUER TURN LEFT INTO GWIGWI MRWEBI STREET INTO METRO MALL TAXI RANK AND RETURN BACK TO (FRED CLARK) KLIPSRUIT EXT 2.
- 7.1.1.3. LENASIA TAXI RANK (Origin), Protea Glen (Doornkop / Soweto) (Destination) -GPCOJ(STS)7448(10021P12057R00122226)FROM STATION PLAZA STREET TURN LEFT INTO GERMSBOK STREET TURN RIGHT INTO NIRVANA DR TURN LEFT INTO LENASIA LINK AND TURN LEFT INTO N12 WEST PROCEED STRAIGHT AND TURN RIGHT INTO R558 KRUGERSDORP RD TURN RIGHT INTO UBAMBO GLEN EXT 1-8TURN LEFT INTO WILD CHESTNUT STREET INTO PROTEA BLVD STREET CROSS R558 INTO PROTEA GLEN EXT 11, 12, 13 AND 16.RETURN BACK.
- 7.1.1.4. BARAGWANATH HOSPITAL MAIN TAXI RANK (Origin), FOCHVILLE MAIN TAXI RANK (Destination) -GPCOJ(STS)7451(1001S36001HD10122237)FROM BARA TURN RIGHT INTO OLD POTCH ROAD PROCEED STRAIGHT INTO LENASIA LINK TURN LEFT INTO N12 WEST PASS ZUURBEKOM PASS LEBANON MINES TURN LEFT INTO CROSS ROAD FOCHVILLE AND CARLTONVILLE ROAD TURN RIGHT TO PRESIDENT STREET INTO CIRCLE OPPOSITE ZENNEX GARAGE AND SHELL GARAGE INTO KOKOSI TAXI RANK. RETURN BACK
- 7.1.1.5. LENASIA TAXI RANK (Origin), FOCHVILLE MAIN TAXI RANK (Destination) -GPCOJ(STS)7452(10021P1001FX10122256)FROM LENZ TO STATION PLAZA STREET INTO GERMSBOK STREET TURN RIGHT TO NIRVANA DRIVE TO LENASIA LINK TURN LEFT INTO N12 WEST PROCEED STRAIGHT INTO FOCHVILLE CROSS TURN LEFT PROCEED TO PRESIDENT STREET INTO CIRCLE OPPOSITE ZENEX GARAGE AND SHELL GARAGE INTO KOKOSI TAXI RANK AND RETURN BACK TO LENASIA STATION
- 7.1.1.6. LENASIA TAXI RANK (Origin), Protea (Doornkop / Soweto) (Destination) -GPCOJ(STS)7454(10021P12057X00122258)FROM LENASIA TAXI RANK TURN LEFT INTO STATION PLAZA STREET TURN LEFT INTO GERMSBOK TURN RIGHT INTO NIRVANA DR PROCEED STRAIGHT TURN LEFT INTO LENASIA LINK N12 WEST INTO TURN RIGHT INTO R558 KRUGERSDORP TURN LEFT INTO R558 RANDFONTEIN PROCEED STRAIGHT PASS PROTEA GLEN EXT GLEN 12 &13 TURN RIGHT INTO MAIN ENTRANCE .
- 7.1.1.7. Bree A (Bree Street) (Origin), Chiawelo (Doornkop / Soweto) (Destination) -GPCOJ(STS)7455(1000F112058700122259)FROM BREE STREET TAXI RANK TURN LEFT INTO GWIGWI MRWEBI STREET TURN RIGHT INTO NTEMI PILISO STREET TURN LEFT INTO CARR STREET TURN RIGHT INTO MIRRAM MAKEBA STREET JOIN M2 SOUTH FREEWAY JOIN N12 WEST OFF RAMP INTO DOORNKOP MILITARY CAMP TURN RIGHT INTO OLD POTCH RD PROCEED STRAIGHT TURN LEFT INTO KLIPSPRUIT VALLEY TURN RIGHT INTO MOROLA STREET JOIN MNTAMBO STREET TURN LEFT PROCEED TO MHLABA TURN LEFT INTO MBOLEKWE TURN LEFT INTO NEMATSWERANE INTO TSHARITSE STREET LEFT MAVISAUKELA STREET INTO VIKE STREET TURN RIGHT WISANI JOIN KALINDE STREET INTO OLD POTCH RD RETURN BACK TO JOHANNESBURG C.B.D AREA.
- 7.1.1.8. POLLY (Johannesburg CBD) (Origin), Chiawelo (Doornkop / Soweto) (Destination) -GPCOJ(STS)7456(135KE512058700122260)FROM POLLY STREET TAXI RANK –FARADAY TURN LEFT INTO ANDERSON STREET TURN LEFT INTO VON WELLIGHT STREET TURN RIGHT INTO WEMMER JUBILEE RD TO ELOFF STREET TURN RIGHT INTO STOTT STREET TO M2 WEST HIGHWAY OFF RAMP INTO OLD POTCH RD

PROCEED STRAIGHT TURN RIGHT INTO KLIPSPRUIT VALLY TURN LEFT INTO MOROLA STREET JOIN MNTAMBO STREET PROCEED TO MHLABA TURN LEFT INTO MBOLEKWA TURN LEFT INTO NEMATSWERANE INTO TSHARITSE STREET TURN LEFT INTO MAVISAUKELA STREET INTO VIKE STREET TURN RIGHT INTO WISANI JOIN KALINDE STREET INTO OLD POTCH RD RETURN BACK TO J.H.B. C.BA.D AREA

- 7.1.1.9. BARAGWANATH HOSPITAL MAIN TAXI RANK (Origin), Zuurbekom (Westonaria) (Destination) -GPCOJ(STS)7415(1001S310001410121843)TURN RIGHT INTO POTCH RD AND PROCEED STRAIGHT INTO LENASIA LINK TURN LEFT INTO N12 WEST TURN RIGHT ON N12 WEST PROCEED STRAIGHT TURN RIGHT INTO CALTEX GARAGE AT ZUURBERKOM AT 2ND AVE TO MODISE CHURCH, FROM MODISE CHURCH CROSS N12 INTO 5TH STREET TO SHEMBHE CHURCH.
- 7.1.1.1 LENASIA TAXI RANK (Origin), CARLETONVILLE MAIN TAXI RANK (Destination) -GPCOJ(STS)7453(10021P60000M10122261)FROM LENASIA TAXI RANK TURN RIGHT INTO STATION PLAZA STREET TURN LEFT INTO GERMBOK STREET TURN RIGHT INTO NIRVANA DR PROCEED STRAIGHT TURN LEFT LENASIA LINK INTO N12WEST PASS ZUURBEKOM PASS LEBANON TURN RIGHT TURN RIGHT INTO CARLTONVILLE TURN RIGHT INTO WEST DREIFONTEIN MINES CROSS RAILWAY LINE CROSS MAIN STREET TURN LEFT INTO TAXI RANK.
- 7.1.1.1 VON BRANDIS STREET TEMPORARY ALLOCATED TAXI RANK (JOHANNESBURG) (Origin), CHIAWELO FANANANI (ESO RANK) (Destination) GPCOJ(STS)7457(1001FU10022I00122262)FROM VON BRANDIS STREET TURN RIGHT ITO ANDRERSON STREET TURN LEFT INTO ELOFF STREET PROCEEDSTRAIGHT TO ELOFF EXT TURN RIGHT INTO STOTT STREET TURN RIGHT INTO M1 WEST ON RAMP TO M2 SOUTH TO N12 HIGHWAY OFF RAMP INTO OLD POTCH PROCEED STRAIGHT TURN RIGHT INTO KLIPSPRUIT VALLEY TURN LEFT INTO MOROLA STREET JOIN MNTAMBO STREET PROCEED TO MHLABA TURN LEFT INTO MBOLEKWA TURN LEFT INTO VIKE STREET TURN RIGHT INTO MVISAUKELA STREET INTO VIKE STREET TURN RIGHT INTO OLD POTCH RD RETURN BACK TO JOHANNESBURG CBD.
- 7.1.1.1 KLIPTOWN TAXI RANK (Origin), Emdeni (Doornkop / Soweto) (Destination) -GPCOJ(STS)7433(10020S12057U00122081)FROM KLIPTOWN TAXI RANK TURN RIGHT TO KLIPVALLEY RD TURN RIGHT INTO MODJADJI STREET PROCEED TO PIMVILLE CLINIK AND TURN LEFT CONTINUE TO KENNY"S BRICKS (BLUE FLAME) TURN LEFT INTO OLD POTCH RD PROCEED TO ROODEPORT RD AND TURN RIGHT PROCEED TO CROSS RD AND TURN LEFT INTO PHELA STREET JOIN BARAGWANATH TO EMDENI TERMINUS.ALTINATIVE ROUTE FROM KLIPTOWN TAXI RANK TURN RIGHT INTO KLIPVALLEY RD PROCEED STRAIGHT TO OLD POTCH RD AND TURN LEFT JOIN THE MAIN ROUTE.
- 7.1.1.1 KLIPTOWN TAXI RANK (Origin), LENASIA TAXI RANK (Destination) -GPCOJ(STS)7411(10020S10021P00119525)FROM KLIPTOWN TAXI RANK TURN RIGHT INTO KLIPVALLEY RD TURN LEFT AND CROSS RAILWAY BRIDGE CROSS KLIPRIVER TURN LEFT INTO MNTAMBO STREET .PROCEED TO MHLABA TURN LEFT INTO MBOLEKWA TURN LEFT INTO NEMATSWERAME INTO TSHARITSE STREET, TURN LEFT MAVISAUKELA STREET INTO VIKE STREET TURN RIGHT MHLABA TURN LEFT INTO WISANI STREET PROCEED TO KALINDE STREET AND TURN LEFT INTO OLD POTCH RD PROCEED AND TURN LEFT INTO LENASIA LINK TURN RIGHT INTO NIVARNA DR TURN LEFT INTO GEMSBOK STREET TURN RIGHT STATION PLAZA INTO THE TAXI RANK. ALTERNATIVELY FROM NIVARNA INTERSESSION INTO FLAMINGO RD TURN RIGHT INTO ROSE AVE CROSS GEMSBOK TURN RIGHT INTO STATION PLAZA STREET INTO LENASIA TAXI RANK. DROP OFF AND LOAD
- 7.1.1.1 KLIPTOWN TAXI RANK (Origin), Zola Office (Bendile) (Destination) -GPCOJ(STS)7410(10020S10004P00119523)FROM KLIPTOWN TAXI RANK TURN RIGHT INTO KLIPVALLEY RD TURN LEFT AND CROSS RAILWAY LINE THEN CROSS KLIPRIVER INTO MTAMBO STREET TURN RIGHT NGOASE STREET TURN RIGHT INTO MBOLEKWA STREET TO POTCH RD TURN RIGHT INTO MABALANE STREET PROCEED UP TO MERAFE STATION. PROCEED INTO KHAMA STREET TURN LEFT INTO KOMA STREET PROCEED AND TURN LEFT INTO BOLANI RD TURN RIGHT INTO NTSUNYAMA STREET INTO JABAVU RD UP TO MAHOLWANE RD AT ZOLA OFFICE TAXI RANK. DROP OFF AND LOAD.
- 7.1.1.1 KLIPTOWN TAXI RANK (Origin), Merafe Station (Next to Mapetla Bottle Store) (Destination) -GPCOJ(STS)7409(10020S10004D00119522)FROM KLIPTOWN TAXI RANK TURN RIGHT INTO KLIPVALLEY RD TURN LEFT AND CROSS RAILWAY LINE THEN CROSS KLIPRIVER INTO MTAMBO STREET TURN RIGHT NGOASE STREET TURN RIGHT INTO MBOLEKWA STREET TO POTCH RD TURN RIGHT INTO MABALANE STREET PROCEED UP TO MERAFE STATION. DROP OFF AND LOAD.
- 7.1.1.1 BARAGWANATH HOSPITAL MAIN TAXI RANK (Origin), Protea Glen (Doornkop / Soweto) (Destination) -GPCOJ(STS)7408(1001S312057R00119521)Start LENASIA DRIVE (c/o LENASIA St and GEMSBOK St), Turn Left R558 ROAD, Continue ADCOCK (R558) STREET, Continue ADCOCK STREET, End (c/o ADCOCK St and R41 MAIN Rd)

RETURN ROUTE Start ADCOCK STREET (c/o ADCOCK St and R41 MAIN Rd), Continue ADCOCK (R558) STREET, Continue R558 ROAD, Turn Right LENASIA DRIVE, End (c/o LENASIA St and GEMSBOK St)

7.1.1.1 Naledi Ext 2 (Naledi Ext 2) (Origin), JOHANNESBURG METRO MALL TAXI RANK (Destination) -GPCOJ(STS)7407(10003V1001RW00119520)FROM NALEDI EXT 2 INTO LETSATSI STREET RADEBE DR TURN RIGHT INTO MDLALOSE STREET TURN LEFT INTO NDABA STREET TURN LEFT INTO KUNENE STREET PROCEED TO TSHITHUTHUNE AVE JOIN TSHIANDA STREET TURN LEFT INTO OLD POTCH RD PROCEED TO CHRIS HANI BARA HOSPITAL INTO N12 HIGHWAY TO M1 NORTH HIGHWAY PASS SELBY INTO VILLAGE MAIN TO SAUER STREET .ALTERNATIVELY OFF RAMP INTO BOOYSEN RD AND JOIN SAUER STREET TURN RIGHT INTO PRESIDENT STREET TO END STREET.

RETURN ROUTE

FROM SAUER STREET TURN RIGHT INTO BREE STREET TO END STREET TURN RIGHT INTO ROCKEY STREET CROSS SEIMENT ROAD TO ERROR STREET TURN RIGHT INTO STAIB STREET TURN RIGHT INTO VAN BEECK STREET PROCEED TO ERROR STREET TURN LEFT INTO RIVERWRIGHT AVE INTO MOSELEY STREET TURN RIGHT INTO JEPPE STREET PROCEED TO SAURER STREET AND TURN RIGHT THEN TURN LEFT INTO GWIGWI MRWEBI STREET, TURN LEFT INTO GWIGWI MRWEBI STREET TURN RIGHT INTO NTEMI PILISO STREET TURN LEFT INTO CARR STREET TURN RIGHT INTO M1 SOUTH ON RAMP STRAIGHT TO M2 SOUTH JOIN N12 WEST OFF RAMP TO OLD POTCH RD TURN RIGHT AND PROCEED TO NALEDI EXT 2 TAXI RANK.

- 7.1.1.1 JOHANNESBURG VON BRANDIS TEMPORARY ALLOCATED TAXI RANK (Origin), Merafe Station (Next to Mapetla Bottle Store) (Destination) - GPCOJ(STS)7406(1001LH10004D00119519)TURN RIGHT INTO ANDERSON STREET.TURN LEFT INTO ELLOF STREET PROCEED TO ELOFF EXT TURN RIGHT INTO STOTT STREET TURN RIGHT INTO M1 WEST ON RAMP TO M2 SOUTH TO N12 HIGHWAY OFF RAMP INTO OLD POTCH RD TURN RIGHT AND PROCEED TO MERAFI STATION TAXI RANK.
- 7.1.1.1 LENASIA TAXI RANK (Origin), Mofolo-Central (Diepkloof / Meadowlands) (Destination) -GPCOJ(STS)7432(10021P12058000122078)STATION PLAA TURN LEFT GERMSBOK TURN RIGHT INTO NIRVANA TURN LEFT INTO LENASIA LINK CROSS N12 INTO OLD POTCH RD TURN RIGHT POTCH RD PROCEED STRAIGHT INTO ROODEPOORT RD TURN LEFT AND PROCEED STRAIGHT TO PHERA ROADD AT CROSS ROAD C.W.J.
- 7.1.1.2 Baragwanath Hospital Main Taxi Rank (old Potchefstroom Road) (Origin), Green Village (Shenza St) (Destination) -GPCOJ(STS)7431(10008210003Z00122075)FROM BARA TURN RIGHT INTO OLD POTCH STRAIGHT TO CHIAWELO AND TURN INTO TSIAND STREET TO TSITHUTHUNE STREET INTO KUNENE STREET AND TURN RIGHT NDABA DRIVE TURN RIGHT INTO MDLALOSE DR TURN LEFT INTO RADEBE DR PROCEED STRAIGHT INTO LETSATSI STREET PROCEED STRAIGHT INTO PROTEA STRAIGHT TO NALEDI EXT 2 CROSS THE BRIGE INTO PROTEA GLEN AND TURN RIGHT AT TOKOLOGO DAY CARE CENTER.
- 7.1.1.2 JOHANNESBURG VON BRANDIS TEMPORARY ALLOCATED TAXI RANK (Origin), Emdeni (Doornkop / Soweto) (Destination) - GPCOJ(STS)7403(1001LH12057U00119504)FROM JOHANNESBURG VON BRANDIS TEMPORARY ALLOCATED TAXI RANK, LOAD, TURN RIGHT INTO ANDERSON STREET TURN LEFT INTO ELOFF STREET PROCEED TO ELOFF EXT TURN RIGHT INTO STOTT STREET TURN RIGHT INTO M1 WEST ON RAMP TO M2 SOUTH TO N12 HIGHWAY OFF RAMP INTO OLD POTCH TURN RIGHT AND PROCEED TO NALEDI BUS TERMINUS. DROP OFF AND LOAD.

RETURN USING SAME ROUTE

7.1.1.2 JOHANNESBURG (JEPPE & POLLY TAXI RANK) (Origin), Emdeni (Doornkop / Soweto) (Destination) -GPCOJ(STS)7402(1001ZL12057U00119503)FROM POLLY STREET TURN LEFT INTO ANDERSON STREET TURN LEFT INTO VON WEILLIGH STREET RIGHT INTO TURN WEMMER JUBILES RD TO ELOF EXT TURN RIGHT INTO STOTT STREET TO M2 SOUTH TO N12 HIGHWAY OFF RAMP INTO OLD POTCH RD AND PROCEED TO EMDENI BUS TERMINUS

RETURN USING SAME ROUTE

7.1.1.2 Emdeni (Doornkop / Soweto) (Origin), JOHANNESBURG METRO MALL TAXI RANK (Destination) -GPCOJ(STS)7401(12057U1001RW00119494)FROM EMDENI BUS TERMINUS INTO LEGWALE STREET PASS NALEDI DRIE HOEK PASS NALEDI SAPS ZENEX GARAGE TO TLADI LOCATION PASS TLADI CLINIC TO MOLETSANE PASS ENTOKOZWENI TO JABULANI FLATS TURN RIGHT INTO KOMA ROAD PASS BP GARAGE AND RAILWAY BRIDGE PASS MOLAPO AND MAPETLA LOCATION PASS ROCKVILLE AND CALTEX GARAGE PASS MOROKA SAPS TURN LEFT INTO POTCH ROAD PROCEED STRAIGHT TO CHIRIS HANI BARAGWANATH HOSPITAL TO N12 EAST HIGHWAY TO M1 NORTH HIGHWAY PASS SELBY INTO VILLAGE MAIN INTO SAURER STREET. ALTERNATIVELY BOOYSEN OFF RAMP INTO BOOYSEN ROAD AND JOIN SAURER STREET.TURN RIGHT INTO PRESIDENT STREET TO END STREET.

RETURN ROUTE FROM SAUER STREET TURN RIGHT INTO BREE STREET AND PROCEED TO END STREET TURN RIGHT TO

ROKECY STREET CROSS SIEMENT ROAD TO ERROR STREET TURN RIGHT TO STAIB STREET TURN RIGHT INTO VAN BEEK STREET PROCEED TO ERROR STREET TURN LEFT TO SIVERWRIGHT AVE INTO MOSELEY STREET TURN RIGHT INTO JEEPE STREET PROCEED TO SAURER STREET TURN LEFT INTO BREE STREET TAXI MALL. RETURN JOURNEY TURN LEFT INTO GWIGWI MRWEBI STREET TURN RIGHT INTO NTEMI PILISO STREET TURN LEFT INTO CARR STREET TURN RIGHT INTO M1 SOUTH ON RAMP STRAIGHT TO M2 SOUTH AND BACK TO NALEDI BUS TURMINUS.

- 7.1.1.2 BARAGWANATH HOSPITAL MAIN TAXI RANK (Origin), LERATONG TAXI RANK (Destination) -GPCOJ(STS)7447(1001S31001ZN00122150)FROM BARA TURN RIGHT INTO OLD POTCH RD PROCEED STRAIGHT TO INTO PROTEA GARDENS AND TURN RIGHT INTO ALKHINE STREET PROCEED STRAIGHT INTO MDLALOSE STREET AND TURN LEFT INTO PROTEA GLEN EXT 2 ON PROTEA BLVD STREET INTO R558 KRUGERSDORP PROCEED STRAIGHT CROSS MAIN REEF RD INTO LERATONG HOSPITAL TAXI RANK AND RETURN BACK
- 7.1.1.2 KLIPTOWN TAXI RANK (Origin), Nancefield (Ennerdale / Orange Farm) (Destination) -GPCOJ(STS)7446(10020S12058C00122146)FROM KLIPTOWN TURN RIGHT INTO KLIPTOWN RD AND TURN RIGHT INTO MDJADJI STREET PROCEED STRAIGHT INTO SOWETO COLLEGE CROSS OLD POTCH RD INTO MBAMRISA RD INTO LOEMBE STREET TURN RIGHT INTO TSOLO STREET PROCEED STRAIGHT AND CROSS RIVER INTO RAILWAY CROSS AND RETURN BACK TO KLIPTOWN
- 7.1.1.2 KLIPTOWN TAXI RANK (Origin), Protea Glen (Doornkop / Soweto) (Destination) -GPCOJ(STS)7445(10020S12057R00122143)TURN RIGHT AT KLIPTOWN AND TURN LEFT TO MDJADJI STREET TO MNITAMBO STREET TURN LEFT INTO MBOLEKWA STREET TURN LEFT INTO MAVISAUKELA INTO VIKE STREET TURN LEFT INTO MHLABA STREET TURN RIGHT INTO WISANI PROCEED TO KALINDE CROSS POTCH RD INTO ALKHINE PROCEED STRAIGHT PASSSAPS PROTEA MDLALOSE STREET TURN RIGHT AND TURN LEFT RADEBE STREET PROCEED INTO LETSATSI STREET STRAIGHT INTO NALEDI EXT PASS NALEDI STATION SOUTH CROSS THE BRIDGE INTO PROTEA GLEN EXT 1 TURN RIGHT INTO TOKTLOGO DAY CARE PASS THUBELISHA INTO MINI CLINIC AT GREEN VILLEGE AND RETURN BACK THE SAME ROUTE TO KLIPTOWN.
- 7.1.1.2 Naledi Station (Nkadimeng st) (Origin), Protea Glen (Doornkop / Soweto) (Destination) -GPCOJ(STS)7444(10004612057R00122137)FROM NALEDI STATION TURN RIGHT INTO LETSATSI STREET TURN LEFT TO PROTE GLEN AT TOKOLOGO TURN RIGHT TO GREEN VILLAGE .ALTERNATIVELY TURN LEFT TO PROTEA GLEN EXT 1-2, 3, 4
- 7.1.1.2 Protea (Doornkop / Soweto) (Origin), Protea (Doornkop / Soweto) (Destination) -GPCOJ(STS)7443(12057X12057X00122136)FROM THE TAXI RANK INTO OLD POTCH RD TURN LEFT INTO ALKHINE STREET INTO NDABA DR TURN RIGHT INTO MDLALOSE STREET TURN LEFT INTO RADEBE DR JOIN LETSATSI STREET PROCEED TO NALEDI EXT 2RETURN JOURNEY SAME ROUTE .ALTERNATIVELY ROUTE FROM MDLALOSE STREET TURN LEFT AND PROCEED TO CASBAN TURN LEFT INTO PROTEA GLEN EXT 1-8 OR TURN RIGHT TO WILD CHESTNUT CROSS IMPALA RD TO PRETEA GLEN EXT 11, 12, 13 AND GREEN VILLAGE VIA IMPALA RD.RETURN BACK.
- 7.1.1.2 Mofolo-Central (Diepkloof / Meadowlands) (Origin), ORANGE FARM TAXI RANK (Destination) -GPCOJ(STS)74442(12058O1001YY00122135)FROM CROSS RD INTO RODEPOORT RD TURN RIGHT INTO OLD POTCH PROCEED TO MOROKA SAPS PASS BP MANGALANI GARAGE TO PROTEA GARDENS MALL TURN LEFT INTO LENASIA LINK TURN LEFT INTO NIVANA RD PROCEED TO FRUIT EN VAGE TURN RIGHT INTO KLIPSPRUIT VALLEY PASS LENMED CLINIC TO LENASIA SOUTH TURN ITO R553 GOLDEN HIGHWAY TURN RIGHT AND PROCEED STRAIGHT TO ORANGE FARM TAXI RANK. RETURN BACK
- 7.1.1.3 LENASIA TAXI RANK (Origin), LERATONG TAXI RANK (Destination) -GPCOJ(STS)7441(10021P1001ZN00122134)FROM LENASIA TAXI RANK INTO STATION PLAZA STREET TURN LEFT INTO GEMSOBOK STREET TURN RIGHT INTO NIVANA RD PROCEED TO BP GARAGE AND TURN LEFT INTO LENASIA LINK TURN LEFT AND N12 HIGHWAY TURN RIGHT AT WATER WORK AND JOIN IMPALA RD R558 PASS PROTEA GLEN EXT 11 PASS GREEN VILLAGE PROCEED AND CROSSMAIN REEF RD TURN LEFT INTO LERATONG TAXI RANK RETURN JOURNEY SAME ROUTE.
- 7.1.1.3 BARAGWANATH HOSPITAL MAIN TAXI RANK (Origin), Klipspruit Ext 2 (Francis & Adams Ave) (Destination) -GPCOJ(STS)7440(1001S310005000122133)FROM BREE STREET MALL TURN LEFT INTO GWIGWI MRWEBI STREET TURN RIGHT NTEMI PILISO STREET TURN LEFT INTO CARR STREET PROCEED TO M1 WEST ON

RAMP TURN INTO M2 SOUTH PROCEED TO N12 HIGHWAY OFF RAMP AT OLD POTCH RD ANG TURN RIGHT AND PROCEED TO BARA TAXI RANK PAS ORLAND GARAGE TO KLIPSPRUIT TURN RIGHT INTO MOKOENA STRJOIN MOROKA NANCEFIELD RD PASS NANCEFIELD HOSTEL TURN LEFT INTO KLIPSPRUIT VALLEY RD AND TURN LEFT INTO KLIPSPRUIT EXT 2 (FRED CLARK).

- 7.1.1.3 BARAGWANATH HOSPITAL MAIN TAXI RANK (Origin), Protea Glen (Doornkop / Soweto) (Destination) -GPCOJ(STS)7439(1001S312057R00122129)FROM BARA TURN RIGHT INTO OLD POTCH RD PROCEED TO CHIAWELO AND PROTEA NORTH PASS PROTEA GLEN INTO IMPALA RD TURN RIGHT INTO R 559 PASS WATER WORKS INTO GLEN RIGDE AND EXT 9.RETURN BACK
- 7.1.1.3 HIGHGATE SHOPPING CENTRE TAXI RANK (Origin), Protea Glen (Doornkop / Soweto) (Destination) -GPCOJ(STS)7438(1001XC12057R00122087)FROM HIGHGATE TURN RIGHT INTO COMMANDO RD CROSS MAIN REEF RD, PROCEED TO NEW CANANDA RD AND TURN RIGHT INTO SOWETO HIGHWAY TURN LEFT INTO KLIPSPRUIT VALLEY RD TURN RIGHT INTO OLD POTCH RD PROCEED TO MOROKA (SAPS) AND CHIAWELO AND BP MANGALANI GARAGE TURN RIGHT INTO TSHIANDA STREET PROCEED TO TSHITHUTHUNI STREET JOIN KUNENE STREET TURN RIGHT INTO NDABA STREET TURN RIGHT INTO MDLALOSE STREET TURN LEFT INTO RADEBE DR PROCEED TO LETSATSI STREET TURN LEFT AND PROCEED TO TOKOLOGO CENTER AND TURN RIGHT EXT 11,12,13AND PROCEED TO PROTEA GLEN EXT 1,2,3.4,5,6,7 AND 8.
- 7.1.1.3 HIGHGATE SHOPPING CENTRE TAXI RANK (Origin), KLIPTOWN TAXI RANK (Destination) -GPCOJ(STS)7437(1001XC10020S00122085)FROM HIGHGATE TURN RIGHT INTO COMMANDORD CROSS MAIN REEF RD INTO NEW CANANDA RD TURN RIGHT INTO SOWETO HIGHWAY TURN LEFT INTO KLIPSPRUIT VALLEY RD PROCEED AND TURN LEFT INTO MOROKA NANCEFIELD TURN LEFT INTO OLD POTCH RD TURN RIGHT INTOMOROLA STREET PROCEED TO MODJADJI STREET, TURN LEFT INTO KLIPSPRUIT VALLEY RD TURN AT SISULU SQUARE TURN LEFT INTO KLIPTOWN TAXI RANK.
- 7.1.1.3 HIGHGATE SHOPPING CENTRE TAXI RANK (Origin), Merafe Station (Next to Mapetla Bottle Store) (Destination) -GPCOJ(STS)7436(1001XC10004D00122084)FROM HIGHGATE TURN RIGHT INTO COMMANDO DR CROSS MAIN REEF RD INTO NEW CANANDA RD PROCEED TO SOWETO HIGHWAY AND TURN RIGHT TURN LEFT INTO KLIPSPRUIT VALLEY RD PROCEED AND TURN RIGHT INTO OLD POTCH RD PASS MOROKA SAPS TURN RIGHT INTO MABALANE STREET AND PROCEED TO MERAFE STATION TAXI RANK.
- 7.1.1.3 HIGHGATE SHOPPING CENTRE TAXI RANK (Origin), Emdeni (Doornkop / Soweto) (Destination) -GPCOJ(STS)7435(1001XC12057U00122083)FROM HIGHGATE TURN RIGHT INTO COMANDO RD CROSS MAIN REEF RD INTO NEW CANANDA RD TURN RIGHT INTO SOWETO HIGHWAY TURN LEFT INTO KLIPVALLEY RD PASS NANCEFIELD HOSTEL TURN RIGHT INTO OLD POTCH RD TURN RIGHT RODEPOORT RD TURN LEFT INTOPHELA STREET JOIN THE BARA –NALEDI –EMDENI TERMINUS ROUTE. ALTERNATIVE ROUTE TURN RIGHT AT NANCEFIELD HOSTEL INTO MOROKA NANCEFIELD RD JOIN THE MAIN ROUTE IN PHELA STREET AND PROCEED TO EMDENI TERMINUS.
- 7.1.1.3 Mofolo-Central (Diepkloof / Meadowlands) (Origin), Merafe Station (Next to Mapetla Bottle Store) (Destination) -GPCOJ(STS)7434(12058O10004D00122082)FROM CROSS RD TURN RIGHT INTO RODEPOORT RD TURN RIGHT INTO OLD POTCH RD PROCEED TO ZENEX GARAGE AND TURN RIGHT INTO MABALANE STREET AND CONTINUE TO MERAFE STATION TAXI RANK.
- 7.1.1.3 BARAGWANATH HOSPITAL MAIN TAXI RANK (Origin), RANDFONTEIN MAIN TAXI RANK (Destination) -GPCOJ(STS)7417(1001S312057Q00121847)FROM BARA TAXI RANK TURN RIGHT INTO POTCH RD PROCEED STRAIGHT INTO LENASIA LINK TURN RIGHT INTO N12 WEST TURN RIGHT INTO R558 AND LEFT ONTO R559 PROCEED STRAIGHT INTO TOEKOMSRUS AND MOHLAKENG INTO MAIN REEF RD TOWARDS RANDFONTEIN TAXI RANK.
- 7.1.1.3 BARAGWANATH HOSPITAL MAIN TAXI RANK (Origin), BEKKERSDAL MAIN TAXI RANK (WESTONARIA) (Destination) - GPCOJ(STS)7516(1001S310001410121844)TURN RIGHT INTO POTCH RD AND PROCEED STRAIGHT INTO LENASIA LINK TURN RIGHT INTO N12 WEST PROCEED STRAIGHT PASS CALTEX GARAGE MOROKA BY PASS TURN RIGHT INTO BEKKERSDAL ONR28 WEST RAND A.H. INTO BEKKERSDAL TAXI RANK.
- 7.1.1.4 JOHANNESBURG (JEPPE & POLLY TAXI RANK) (Origin), Merafe Station (Next to Mapetla Bottle Store) (Destination) -GPCOJ(STS)7405(1001ZL10004D00119508)FROM JOHANNESBURG POLLY STREET TAXI RANK , LOAD TURN LEFT INTO ANDERSON STREET TURN LEFT INTO VON WELIGH STREETTURN RIGHT INTO WEMMER JUBILEE STREET TO ELLOFF STREET EXT TURN RIGHT INTO STOTT STREET TO M1 WEST ON RAMP TO M2 SOUTH TO N12 HIGHWAY OFF RAMP INTO OLD POTCH TURN RIGHT AND PROCEED TO MERAFI STATION TAXI RANK.

DROP OFF AND LOAD

RETURN USING SAME ROUTE

7.1.1.4 Merafe Station (Next to Mapetla Bottle Store) (Origin), JOHANNESBURG METRO MALL TAXI RANK (Destination) -GPCOJ(STS)7404(10004D1001RW00119505)FROM MERAFE STATION SOUTH INTO MABALANE STREET TURN LEFT INTO OLD POTCH RD TO CHRISHANI BARANGWANATH TO N12 EAST HIGHWAY TO M1 NORTH HIGHWAY PASS SELBY INTO VILLAGE MAIN INTO SAURER. ALTERNATIVELY BOOYSEN OFF RAMP INTO BOOYSEN RD AND JOIN SAUER STREET TURN RIGHT INTO PRESIDENT STREET INTO END STREET. DROP OFF AND LOAD.

RETURN ROUTE

FROM SAUER STREET TURN RIGHT BREE STREET AND PROCEED TO END STREET CROSS SIEMENT RD TO ERROR STREET TURN INTO STIAB STREET TURN RIGHT INTO VAN BEECK STREET PROCEED TO ERROR STREET TURN LEFT TO SIVERWRIGHT AVE INTO MOSELEY STREET TURN RIGHT INTO JEPPE STREET AND TURN SAUER AND TURN LEFT INTO GWIGWI MRWEBI STREET ,TURN LEFT INTO BREE STREET TAXI MALL RETURN BACK:TURN LEFT INTO GWIGWI MRWEBI STREET TURN RIGHT INTO NTEMI PILISO STREET TURN LEFT INTO CARR STREET TURN RIGHT INTO M1 SOUTH AND INTO N12 OFF RAMP INTO OLD POTCH RD STRAIGHT MERAFI STATION TAXI RANK.

7.1.1.4 BARAGWANATH HOSPITAL MAIN TAXI RANK (Origin), CARLETONVILLE MAIN TAXI RANK (Destination) -GPCOJ(STS)7414(1001S310000M10119528)FROM BARAGWANATH HOSPITAL TAXI RANK, LOAD, TURN RIGHT INTO POTCH AND PROCEED STRAIGHT INTO LENASIA LINK TURN LEFT INTO N12 WEST PROCEED STRAIGHT TOWARDS CARLTONVILLE DIRECTION TURN RIGHT INTO CARLTONVILLE RD PROCEED STRAIGHT INTO CARTONVILLE TAXI RANK. DROP OFF AND LOAD

RETURN USING SAME ROUTE

- 7.1.1.4 Naledi Ext 2 (Naledi Ext 2) (Origin), LENASIA TAXI RANK (Destination) -GPCOJ(STS)7413(10003V10021P00119527)FROM NALEDI EXTENSION 2 TAXI RANK, PROCEED INTO LETSATSI STREET, PROCEED INTO RADEBE DRIVE, TURN RIGHT INTO MDLALOSE TURN LEFT INTO NDABA DR INTO ALKHINE STREET. TURN RIGHT INTO OLD POTCH RD TURN LEFT INTO LENASIA LINK TURN RIGHT INTO NIVARNA STREET TURN LEFT INTO ROSE AVE TURN RIGHT STATION PLAZA STREET INTO THE TAXI RANK ALTERNATIVELY ROUTE FROM NIVARNA DR TO FLAMINGO STREET TURN RIGHT INTO ROSE AVE TURN RIGHT INTO STATION PLAZA STREET INTO THE TAXI RANK. DROP OFF AND LOAD
- 7.1.1.4 Zola Office (Bendile) (Origin), LENASIA TAXI RANK (Destination) GPCOJ(STS)7412(10004P10021P00119526)FROM ZOLA OFFICE TAXI RANK, LOAD, TURN RIGHT INTO JABAVU RD JOIN MAPHANGO STREET TURN LEFT INTO BOLANI RD TURN RIGHT INTO KOMA RD. TURN RIGHT INTO KHAMA STREET TURN LEFT INTO MABALANE STREET TURN RIGHT INTO KOMATI STREET TURN RIGHT INTO OLD POTCH RD PROCEED TO LENASIA LINK CROSS N12 HIGH WAY TURN RIGHT INTO NIVARNA RD TURN LEFT INTO ROSE AVE TURN RIGHT INTO STATION PLAZA INTO THE TAXI RANK. DROP OFF AND LOAD
- 7.1.1.4 BARAGWANATH HOSPITAL MAIN TAXI RANK (Origin), Merafe Station (Next to Mapetla Bottle Store) (Destination) -GPCOJ(STS)7427(1001S310004D00121971)FROM BARA TURN RIGHT INTO OLD POTCH RD PROCEED STRAIGHT TO ZENEX (ESSO) GARAGE TURN RIGHT INTO MABALANE STREET TO MERAFE STATION.RETURN BACK.
- 7.1.1.4 LENASIA MAIN TAXI RANK (Origin), Protea Glen (Doornkop / Soweto) (Destination) -GPCOJ(STS)7422(1001SA12057R00121853)FROM STATION PLAZA STREET TURN LEFT INTO GERMSBOK STREET TURN RIGHT INTO NIRVANA DR AND TURN LEFT INTO LANASIA LINK TURN LEFT INTO N12 WEST ON RAMP PROCEED STRAIGHT TURN RIGHT INTO R558 PROCEED STRAIGHT AND TURN RIGHT INTO EXT 8 PROTEA GLEN THROUGH ALL EXT 7,6,5,4,3,2 AND 1.CROSS IMPALA RD R558 TO EXT 11,12,13,14,16, PROTEA GLEN. RETURN BACK.
- 7.1.1.4 LENASIA MAIN TAXI RANK (Origin), RANDFONTEIN STATION MAIN TAXI RANK (Destination) -GPCOJ(STS)7421(1001SA1001G110121852)FROM STATION PLAZA STREET TURN LEFT INTO GERMSBOK STREET TURN RIGHT INTO NIRVANA PROCEED TO LENASIA LINK TURN LEFT TO N12 ON RAMP PROCEED STRAIGHT TURN RIGHT ON R558 AND TURN LEFT INTO R559 PROCEED STRAIGHT TOWARDS TOEKOMRUS AND MOHLAKENG AND RANDFONTEIN STATION TAXI RANK.
- 7.1.1.4 LENASIA MAIN TAXI RANK (Origin), Westonaria Mines taxi rank(Westonaria) (Destination) -GPCOJ(STS)7420(1001SA1000WN10121851)FROM STATION PLAZA STREET TURN RIGHT INTO GERMSBOK STREET .TURN RIGHT INTO NIRVANA RD TURN LEFT INTO LENASIA LINK AND TURN LEFT INTO N12 WEST ON RAMP PROCEED STRAIGHT TURN RIGHT INTO 17 SHAFT PROCEED STRAIGHT WESTONARIA / BEKKERSDAL
- 7.1.1.4 LENASIA TAXI RANK (Origin), Zuurbekom (Westonaria) (Destination) -GPCOJ(STS)7419(10021P12056V10121850)FROM STATION PLAZA STREET TURN RIGHT INTO GEMSBOK STREET TURN RIGHT INTO NIRVANA RD TURN LEFT INTO LENASIA LINK TURN LEFT INTO N12 ON RAMP

PROCEED STRAIGHT AT 2ND AVE AND TURN 2ND AVE . TO MODISE CHURCH FROM MODISE CHURCH CROSS N12 TO5TH AVE SHEMBHE CHURCH

- 7.1.1.5 BARAGWANATH HOSPITAL MAIN TAXI RANK (Origin), Protea South (Doornkop / Soweto) (Destination) -GPCOJ(STS)7418(1001S312057Q00121849)TURN RIGHT INTO OLD POTCH RD PROCEED STRAIGHT PASS MIDWAY GARAGE AND PROTEA GARDEN MALL INTO PROTEA SOUTH TURN RIGHT INTO EMPIRE ROAD.
- 7.1.1.5 BARAGWANATH HOSPITAL MAIN TAXI RANK (Origin), Emdeni (Doornkop / Soweto) (Destination) -GPCOJ(STS)7426(1001S312057U00121970)BARA TAXI RANK TURN RIGHT INTO OLD POTCH PROCEED AND TURN RIGHT INTO ROODEPOORT RD AND TURN LEFT INTO PHERA STREET JOIN SIBIS STREET .MALIZA DR TURN LEFT INTO MOFOKENG STREET TURN RIGHT MPHAHLELE STREET TURN LEFT INTO MAISANE STREET TURN RIGHT INTO KOMA RD TURN LEFT INTO LEGWALE STREET PROCEED STRAIGHT INTO EMDENI BUS TERMINUS .ALTERNATIVELY FROM OLD POTCH TURN INTO SAFA SIMBA STADIUM PROCEED MOROKA NANCEFIELD RD JOIN PHERA STREET AT CROSS RD TO EMDENI TERMINUS.
- 7.1.1.5 BARAGWANATH HOSPITAL MAIN TAXI RANK (Origin), Chiawelo (Doornkop / Soweto) (Destination) -GPCOJ(STS)7430(1001S312058700121994)FROM BARA TURN RIGHT INTO OLD POTCH RD PROCEED STRAIGHT TO CHIAWELO TURN RIGHT INTO TSIANDA STREET TSITHUTHUNI STREET INTO KUNENE TO TURN RIGHT INTO NDABA DR TURN INTO MDLALOSE DR TURN LEFT INTO RADEBE DR PROCEED STRAIGHT INTO LETSATSI STREET PROCEED STRAIGHT TO NALEDI EXT 2.
- 7.1.1.5 BARAGWANATH HOSPITAL MAIN TAXI RANK (Origin), LENASIA MAIN TAXI RANK (Destination) -GPCOJ(STS)7429(1001S31001SA00121973)7429 FROM BARA TURN RIGHT INTO OLD POTCH PRCEED STRAIGHT INTO PROTEA GARDENS MALL TURN LEFT INTO LENASIA LINK TURN RIGHT NIVARNA DR PROCEED GERMSBOK STREET TURN RIGHT INTO STATION PLAZA STREET .ALTERNATIVELY FROM LENASIA LINK PROCEED INTO ROSE AVE TURN RIGHT INTO STATION PLAZA STREET TO THE TAXI RANK.RETURN BACK
- 7.1.1.5 BARAGWANATH HOSPITAL MAIN TAXI RANK (Origin), KLIPTOWN TAXI RANK (Destination) -GPCOJ(STS)7428(1001S310020S00121972)TURN RIGHT INTO OLD POTCH RD TURN LEFT INTO MOROLA STREET PROCEED INTO MODJADJI STREET INTO KLIPTOWN RD INTO KLIPTOWN TAXI MALL .ALTERNATIVELY TURN LEFT INTO MAROSADILEPE STREET PASS ROMA CHURCH PASS DR KHOA AND BACK TO MDJADJI STREET TO KLIPTOWN TAXI MALL.
- 7.1.1.5 Chiawelo (Doornkop / Soweto) (Origin), BARAGWANATH HOSPITAL MAIN TAXI RANK (Destination) -GPCOJ(STS)7425(1205871001S300121968)FROM ALKHINE STREET TO CHIAWELO EXT 4/5 VIA CHIAWELO POST OFFICE INTO MBOLEKWA STREET TURN RIGHT INTO MASHONGOLORO STREET TO KLIPTOWN STATION WEST VIA PIMVILLE CIRCLE TO MODJADJI STREET PIMVILLE AND JOIN MOROLA STREET TO OLD POTCH RD INTO BARA TAXI RANK.
- 7.1.1.5 KLIPTOWN TAXI RANK (Origin), JOHANNESBURG METRO MALL TAXI RANK (Destination) -GPCOJ(STS)7424(10020S1001RW00121958)FROM KLIPTOWN TAXI MALL INTO KLIPVALLEY RD TO TRAFFIC CIRCLE INTO MODJADJI RD AND JOIN MOOKA RD TO OLD POCTH .ALTERNATIVELY TURN RIGHT INTO MAROBADIPELE STREET PASS DR KHOZA PASS ST PETERS CHURCH INTO MODJADJI STREET TO OLD POTCH RD TO CHIRS HANI BARAGWANATH TO N12 HIGHWAY JOIN NALEDI, MERAFE, PROTEA NORTH AND SOUTH AND PROTEA GLEN ALL EXT TO VON BRANDIS POLLY STREET AND BREE STREET TAXI MALL AND RETURN BACK JOURNEY.
- 7.1.1.5 FANANI temporary allocated Taxi Rank @ c/o/ Potchefstroom Main Rd. and Sibasa Street in Chiawelo) (O, UNCLE TOMS HALL TAXI RANK (Destination) - GPCOJ(STS)7423(1001YA10022M00121956)FROM FANANANI GREEN CHURCH TAXI RANK TURN LEFT INTO POTCH RD TURN LEFT INTO NTULI STREET TURN RIGHT INTO VUNDLA DR TURN RIGHT INTO PHERA STREET PROCEED TO CROSS RD TURN LEFT INTO ROODPOORT RD TURN LEFT INTO MACHABA STREET TURN RIGHT INTO MAHALEFELA RD PROCEED TO PELA STREET PASS HECTOR PERTERSON MUSEUM PARK TO HOME AFFAIRS DEPARTMENT. RETURN

 AOGPGP0116943 2) AZWIFARWI RAMBAU 7002155167082 3) 2472 MIKOSI STREET, CHIAWELO, SOWETO, 1862 9
 4) not available New OL 5) 1 x 15 (Seating)

6)

- 7.1.) Proposed List of Routes
- 7.1.1.) Charter service
- 7.1.1.1. Johannesburg Other (Johannesburg South) (Origin), Johannesburg Other (Johannesburg South) (Destination) GPBRCCHARTER(12059J12059J00204008)The conveyance : Charter type service.
 - National Route code:
 - Board route code:

Destination: To points with a common destination within the boundaries of the Republic of South Africa and back to points within the province of Gauteng.

Gazette Number: GPGWR148 (24 Jun 2015)

Origin: From points situated within the Province of Gauteng.

Description: Trips must be between points situated within the Province of Gauteng to points with a common destination within the boundaries of the Republic of South Africa and transporting the same group back to the starting points within the Province of Gauteng.

Time Tables: Pre-arranged trips.

Service conditions imposed by the :

1. This operating license is subject to all relevant provisions of the National Land Transport Act 05 of 2009, the National Land Transport Regulations of 2009, the Regulations of Gauteng Public Transport Regulatory Entity of 2011, National Road Traffic Act 93 of 1996, Regulations in terms of the National Road Traffic Act, 1996 and all the by-laws relevant to the local authority within the applicant's area of operation.

2. A valid certificate of fitness (COF) must be submitted to the Gauteng Provincial Regulatory Entity on an annual basis, that is, one year from the date of issue.

3. The vehicle that was approved for the operations shall not be altered without the approval of the Gauteng Provincial Regulatory Entity.

4. The distinguishing mark issued with the operating licence must be displayed on the vehicle at all times in the manner prescribed.

5. This service is for the conveyance of groups of passengers on pre-arranged trips including special events with a chauffer driven vehicle.

6. A "special event" means a cultural, marriage, funerals, religious, sporting (supporters or participants), recreational event, or any entertainment, conference, exhibition or show, which is to occur or be held on a specific day or a number of specific consecutive days at a predetermined venue or venues.

7. The vehicle must be marked in the prescribed manner.

8. In the case of a long distance service the holder must keep in the vehicle a complete passenger list as prescribed, namely, name of passenger, contact person, contact number and address.

9. The authority and conditions contained herein may be reviewed at any time.

NOTE: THESE CONDITIONS MUST BE DISPLAYED WITHIN THE VEHICLE AT ALL TIMES.

5) 1 x 15 (Seating)

- 1) AOGPGP0117036 2) BJ MQWEBA 5811025851085 7
- 3) 1201MOLOHLEGE STR, RANDFONTEIN, RANDFONTEIN, 1759 RANDFONTEIN TAXI OWNERS ASSOCIATION

Gazette Number: GPGWR148 (24 Jun 2015)

- 4) not available New OL
- 6)
- 7.1.) Proposed List of Routes
- 7.1.1.) Minibus taxi-type service
- 7.1.1.1. RANDFONTEIN MAIN TAXI RANK (Origin), Delareyville Taxi Rank(Delareyville) (Destination) GPWRDM(RATOA 1617 INP(1001H76000YW10193388)FROM RANDFONTEIN MAIN TAXI RANK LOAD, TURN RIGHT INTO STATION STREET, TURN LEFT INTO SUTHERLAND STREET, TURN LEFT INTO POLLOCK STREET, PROCEED STRAIGHT INTO 6TH STREET,PROCEED INTO LAZAAR STREET, PROCEED AND TURN RIGHT INTOM POTTER STTREET,PROCEED STRAIGHT INTO R41,ELANGSVLEI,PROCEED STRAIGHT UNTIL BRANDVLEI FOURWAY STOP TURN LEFT INTO N14, PROCEED UNTIL VENTERDORP FOURWAYSTOP, PROCEED STRAIGHT INTO COLLEN . TURN LEFT INTO BESIESVLEI PASS SUNNYSHOF,GENERAL STREET INTO DELAREYVLLE,PROCEED AND TURN RIGHT INTO DUTOIT STREET, TURN LEFT INTO VENTER STREET AMND TURN RIGHT INTO DELAREYVILLE TAXI RANKDROP OFF AND LOAD.
- 7.1.1.2. RANDFONTEIN MAIN TAXI RANK (Origin), Klerksdorp Taxi Rank(Klerksdorp) (Destination) GPWRDM(RATOA)1607 INP(1001H76000XZ10193386)FROM RANDFONTEIN MAIN TAXI RANK LOAD, TURN RIGHT INTO STATION STREET , PROCEED AND TURN LEFT INTO SECOND STREET, TURN RIGHT INTO FEDLER STREET, TURN RIGHT INTO MERCEDES ROAD, PROCEED AND TURN RIGHT INTO R559,PROCEED AND PASS FINSBURY, PROCEED STRAIGHT AND PASS VLEIKOP,PROCEED STRAIGHT AND PASS CARLETONVILLE,PASS WELFONTEIN,PROCEED STRAIGHT INTO R501, PROCEED AND PASS BOSKOP,PROCEED INTO KERK STREET,TURN RIGHT INTO VANDER WALT STREET, TURN LEFT INTO KRUGER STRREET,TURN RIGHT INTO POTGIETER STREET, PROCEED INTO N12,PROCEED AND PASS STLLFONTEIN,PROCEED INTO JOE SLOVO,TURN LEFT INTO DESMOND TUTU DRIVE,AND TURN LEFT INTO KLERKSFORP MAIN TAXI RANK.

RETURN BACK SAME ROUTE.

- 7.1.1.3. RANDFONTEIN MAIN TAXI RANK (Origin), Rustenburg Taxi Rank(Rustenburg) (Destination) GPWRDM(RATOA)1614 INP(1001H76000YJ10193385)FROM RANDFONTEIN MAIN TAXI RANK LOAD, TURN RIGHT INTO STATION STREET, TURN LEFT INTO SUTHERLAND STREET, TURN LEFT INTO POLLOCK STREET, PROCEED STRAIGHT INTO 6TH STREET,PROCEED INTO LAZAAR STREET, PROCEED AND TURN RIGHT INTO POTTER STREET,PROCEED STRAIGHT INTO R41,ELANGSVLEI,PROCEED STRAIGHT UNTIL BRANDVLEI FOURWAY STOP,PROCEED STRAIGHT AND PASS GOLDEN HARVEST,PROCEED AND TURN LEFT TO R24, PROCEED TO TARLTON, PASS MAGALIESBURG VIA MANHARRAND, PROCEED ON R24, TURN LEFT INTO VAN STADEN STREET, PROCEED AND TURN RIGHT INTO PLEIN STREET, PROCEED AND TURN LEFT INTO TO RUSTENBURG MAIN TAXI RANK, DROP OFF AND LOAD AND RETURN BACK SAME ROUTE.
- 7.1.1.4. RANDFONTEIN MAIN TAXI RANK (Origin), Taung Taxi Rank (Destination) GPWRDM(RATOA)1615 INP(1001H76000RK10193384)FROM RANDFONTEIN MAIN TAXI RANK LOAD, TURN RIGHT INTO STATION STREET, PROCEED AND TURN LEFT INTO SECOND STREET, TURN RIGHT INTO FEDLER STREET, TURN RIGHT INTO MERCEDES ROAD, PROCEED AND TURN RIGHT INTO R559,PROCEED AND PASS FINSBURY, PROCEED STRAIGHT AND PASS VLEIKOP,PROCEED STRAIGHT AND PASS CARLETONVILLE,PASS WELFONTEIN,PROCEED STRAIGHT INTO R501, PROCEED AN DPASS BOSKOP,PROCEED AINTO KERK STREET,TURN RIGHT INTO VANDERT WALT STREET, TURN LEFT INTO KRUGER STRREET ,TURN RIGHT INTO POTGIETER STREET, PROCEED INTO N12,PROCEED AND PASS STLLFONTEIN,PROCEED INTO JOE SLOVO, PROCEED STRAIGHT INTO R29 INTO WOLMARANSTAD,PROCEED AINOT BARDEN STREET, PROCEED AND TURN RIGHT INTO KRUGER STREET PROCEED INTO R504,TO SCHWEIZERENEK,PPROCEES AND ENTER INTO SSCHWEIZER STREET,TURN LEFT INTO OLIVIE3R STREET,PROCEED AND TURN RIGHT INTO R506 TO CHRISTIA,PROCEED STRAIGHT AND TUTRN RIGHT INTO MATSHENG ROAD R 372,PROCFEED AND PASS MATSHING, PASS MANTHE,TAUNG COMMUNITY HALL PROCEED STRAIGHT INTO TAUNG MAIN TAXI RANK DROP OFF AND LOAD.

RETURN BACK SAME ROUTE.

7.1.1.5. RANDFONTEIN MAIN TAXI RANK (Origin), Vryburg Town Rank(Vryburg) (Destination) - GPWRDM(RATOA)1616 INP(1001H76000Z510193383)FROM RANDFONTEIN MAIN TAXI RANK LOAD, TURN RIGHT INTO STATION STREET, TURN LEFT INTO SUTHERLAND STREET, TURN LEFT INTO POLLOCK STREET, PROCEED STRAIGHT INTO 6TH STREET,PROCEED INTO LAZAAR STREET, PROCEED AND TURN RIGHT INTOM POTTER STTREET,PROCEED STRAIGHT INTO R41,ELANGSVLEI,PROCEED STRAIGHT UNTIL BRANDVLEI FOURWAY STOP TURN LEFT INTO N14, PROCEED UNTIL VENTERDORP FOURWAYSTOP, PROCEED STRAIGHT INTO COLLEN . TURN LEFT INTO BESIESVLEI PASS SUNNYSHOF,GENERAL STREET INTO DELAREYVLLE,PROCEED AND TURN RIGHT INTO N14,PROCEED AND TURN RIGHT INTO MARKET STREE, TURN LEFT INTO MOLOPO

STREET, TURN RIGHT INTO VRYBURG MAIN TAXI RANK DROP OFF AND LOAD. RETURN BACK SAME ROUTE.

- 1) AOGPGP0117121 2) Mziwekhaya Jezile 7312075613085 3
- 4) not available New OL

- 3) 3 Begonia Street, Bekkersdal, Westonaria, 1780 CARLETONVILLE UNITED TAXI ASSOCIATION
 5) 1 x 15 (Seating)
- Gazette Number: GPGWR148 (24 Jun 2015)

7.1.) Proposed List of Routes

6)

- 7.1.1.) Minibus taxi-type service
- 7.1.1.1. CARLETONVILLE MAIN TAXI RANK (Origin), NEW INDUSTRIAL (HAWLAGE STREET TAXI RANK) (Destination) -GPWRDMCUTA0333(10000M1001EX00049952)FROM CARLTONVILLE MAIN TAXI RANK, TURN RIGHT INTO ONYX DRIVE, PROCEED INTO ARGATE STREET, TURN RIGHT INTO AGNEW ROAD, PROCEED ACROSS RAILWAY LINE, TURN LEFT INTO HAWLAGE STREET, PROCEED AND ENTER INTO INDUSTRIA AREA HAWLAGE STREET TAXI RANK,

RETURN THE SAME ROUTE

- 7.1.1.2. CARLETONVILLE MAIN TAXI RANK (Origin), DEPAN FARMS AND BRANDVLEI FARMS (Destination) -GPWRDMCUTA0329(10000M1001F100049951)FROM CARLTONVILLE MAIN TAXI RANK, TURN RIGHT ONXY DRIVE, TURN RIGHT INTO ANNAN ROAD, PROCEED INTO STATION STREET, TURN LEFT INTO VAN ZYL STREET, LOAD, TURN LEFT INTO ADA ROAD, PROCEED INTO R500, PROCEED TO DEPAN FARMS, DROP OFF AND LOAD, PROCEED PASS FOURWAY STOP, TURN RIGHT INTO KRUGERSDORP ROAD, PROCEED TO BRANDTVLEI, DROP OFF AND PICK UP AT BRANDTVLEI GARAGE, MAKE A U-TURN AND RETURN BACK THE SAME ROUTE
- 7.1.1.3. CARLETONVILLE MAIN TAXI RANK (Origin), MPONENG MINE TAXI RANK (Western Deep levels South) (Destination) -GPWRDMCUTA0324(10000M1001EZ00049950)FROM CARLTONVILLE MAIN TAXI RANK, TURN RIGHT INTO ONYX DRIVE, TURN RIGHT INTO ANNAN ROAD, PROCEED INTO R500, PROCEED TO WALMASERU SETTLEMENT, DROP OFF AND PICK UP, TURN RIGHT INTO PRIVATE ROAD AND PROCEED TO MPONENG MINE TAXI RANK AND

RETURN THE SAME ROUTE

- 7.1.1.4. CARLETONVILLE MAIN TAXI RANK (Origin), Khutsong South Taxi Rank (Khutsong South) (Destination) -GPWRDMCUTA0303A(10000M10000800049949)FROM CARLTONVILLE MAIN TAXI RANK, LOAD, TURN RIGHT INTO ONYX DRIVE, TURN LEFT INTO ANNAN ROAD, PROCEED AND TURN LEFT INTO SOUTH STREET, TURN RIGHT INTO ADA STREET, PROCEED AND TURN RIGHT INTO OBERHOLZER MAIN TAXI RANK, LOAD AND PROCEED PASS TRAFFIC DEPARTMENT AND JOIN R500, TURN LEFT INTO WELVERDIEND ROAD AND PROCEED TO WATERSEDGE GARAGE, DROP OFF, PROCEED TO LIVING GOLD, DROP OFF AND LOAD, PROCEED AND TURN LEFT INTO KHUTSONG SOUTH MAIN TAXI RANK,DROP OFF AND LOAD ALTERNATE TO ROUTE GPWRDMCUTA0303
- 7.1.1.5. CARLETONVILLE MAIN TAXI RANK (Origin), KHUTSONG EXTENSION 3 MAIN TAXI RANK (NXUMALO STREET) (Destination) - GPWRDMCUTA0331(10000M10000E00049948)FROM CARLTONVILLE MAIN TAXI RANK, LOAD, TURN RIGHT INTO ONYX DRIVE, TURN LEFT ANNAN ROAD,TURN LEFT INTO SOUTH STREET, TURN RIGHT INTO ADA STREET, PROCEED AND TURN LEFT INTO WELVERDIEND ROAD, TURN LEFT INTO KHUTSONG SOUTH MAIN TAXI RANK. DROP AND PICK UP, TURN RIGHT INTO SOMPANO STREET, PROCEED AND TURN LEFT INTO MOFOBE STREET, TURN LEFT INTO NXUMALO DRIVE, PROCEED AND TURN RIGHT INTO NZWANZWA DRIVE, TURN LEFT INTO NXUMALO DRIVE, PROCEED INTO KHUTSONG MAIN TAXI RANK ON NXUMALO STREET, DROP OFF AND LOAD,

RETURN THE SAME ROUTE

- 7.1.1.6. CARLETONVILLE MAIN TAXI RANK (Origin), WESTDRIEFONTEIN MINE TAXI RANK (Westdriefontein) (Destination) -GPWRDMCUTA0322(10000M10000Q00049947)FROM CARLETONVILLE MAIN TAXI RANK, TURN RIGHT INTO ONYX DRIVE, PROCEED INTO AGATE STREET, TURN RIGHT INTO AGNEW ROAD, TURN LEFT INTO N12, TURN RIGHT INTO PRIVATE ROAD, DROP OFF AT MARRIED COUTERS, PROCEED TO NO. 4 MINE TAXI RANK, DROP OFF AND PICK UP, RETURN THE SAME ROUTE
- 7.1.1.7. CARLETONVILLE MAIN TAXI RANK (Origin), EAST DRIEFONTEIN MINE TAXI RANK (Driefontein) (Destination) -GPWRDMCUTA0321(10000M10000P00049946)FROM CARLETONVILLE MAIN TAXI RANK,TURN RIGHT INTO ONYX DRIVE, PROCEED INTO AGATE STREET, TURN RIGHT INTO AGNEW ROAD, TURN LEFT INTO N12, PROCEED TO CEMENTATION, DROP OFF, PROCEED AND TURN RIGHT INTO LEEUWPOORT DRIVE, TURN RIGHT INTO EAST DRIEFONTEIN MINE TAXI RANK AND

BACK THE SAME ROUTE.

7.1.1.8. CARLETONVILLE MAIN TAXI RANK (Origin), WELVERDIEND MAIN TAXI RANK (on 10th Avenue) (Destination) -GPWRDMCUTA0304(10000M10000100049945)FROM CARLETONVILLE MAIN TAXI RANK, TURN RIGHT INTO

ONYX DRIVE, TURN LEFT INTO ANNAN ROAD, AND TURN LEFT INTO STATION STREET. PROCEED INTO OBERHOLZER MAIN TAXI RANK PICKUP ONLY, AND PROCEED PASS FRIENDLY SUPERMARKET, PROCEED INTO R501, PROCEED PASS WELVERDIEND POLICE STATION, OFFLOAD AND PICK UP, MAKE A U-TURN AT POLICE STATION AND REJOIN R501, TURN LEFT AND CROSS RAIL-LINE INTO 17TH AVENUE, TURN LEFT INTO 10TH AVENUE, TURN RIGHT INTO WELVERDIEND MAIN TAXI RANK AND

RETURN USING SAME ROUTE

7.1.1.9. CARLETONVILLE MAIN TAXI RANK (Origin), COROBRICKOR MAIN TAXI RANK (Destination) -GPWRDMCUTA0328(10000M1001F000049944)FROM CARLETONVILLE MAIN TAXI RANK, TURN RIGHT INTO ONYX DRIVE, PROCEED INTO AGATE STREET. TURN RIGHT INTO AGNEW ROAD, TURN LEFT INTO N12, PROCEED TO CEMENTATION, DROP OFF ONLY, PROCEED AND TURN RIGHT INTO LEEUWPOORT DRIVE, PROCEED TO LEEUWPOORT SQUATERS CAMP, PROCEED TO LEEUWPOORT MAIN TAXI RANK, DROP-PICKUP, AND REJOIN LEEUWPOORT DR. TURN RIGHT INTO N12, TURN LEFT INTO COROBRICKOR MAIN TAXI RANK

AND BACK THE SAME ROUTE

7.1.1.1 CARLETONVILLE MAIN TAXI RANK (Origin), Deelkraal Mine Taxi Rank (Deelkraal) (Destination) -GPWRDMCUTA0319(10000M10000700049935)FROM CARLETONVILLE MAIN TAXI RANK, TURN LEFT INTO ONYX DRIVE. PROCEED AND TURN RIGHT INTO N12/ R29, TURN LEFT INTO WELVERDIEND / EANDSRAND DRIVE, PROCEED AND TURN RIGHT INTO DEELKRAAL DRIVE, PROCEED AND TURN LEFT INTO DEELKRAAL VILLAGE, DROP OFF AND PICK UP AND PROCEED INTO DEELKRAAL MINE MAIN TAXI RANK DROP PICKUP

AND BACK SAME ROUTE.

7.1.1.1 CARLETONVILLE MAIN TAXI RANK (Origin), Blyvoor Mine Taxi Rank (Blyvoor Rank) (Destination) -GPWRDMCUTA0305(10000M10000C00049937)FROM CARLETONVILLE MAIN TAXI RANK, TURN LEFT, INTO ONYX DRIVE, PROCEED, TURN LEFT INTO DOLOMITE DRIVE, PROCEED AND TURN RIGHT INTO N12 / R 29, TURN LEFT INTO BLYVOOR DRIVE, TURN LEFT INTO BLYVOOR VILLAGE MAIN TAXI RANK, DROP OFF AND PICKUP, PROCEED TO NEW VILLAGE SETTLEMENT, TURN RIGHT INTO VALHALLA STREET DROP OFF AND PICK UP, PROCEED INTO 40TH AVE, PROCEED AND CURVE INTO 35TH AVENUE, PROCEED INTO NO. 2 AND NO. 3 MINE TAXI RANK DROP OFF PICKUP

AND BACK SAME ROUTE.

7.1.1.1 CARLETONVILLE MAIN TAXI RANK (Origin), Tshwane Main Taxi Rank (Bloed Street) (Destination) -GPWRDMCUTA0345(10000M1001EV10049938)FROM CARLETONVILLE MAIN TAXI RANK, TURN RIGHT INTO ONYX DRIVE, TURN LEFT INTO ANNAN ROAD, TURN LEFT INTO STATION STREET, TURN LEFT INTO TARLTON, PROCEED INTO R500 PASS TRAFFIC DEPARTMENT, PASS DE PAN SETTLEMENT, TURN RIGHT INTO N14, TURN RIGHT AT THE T-JUNCTION INTO HEKPOORT/KRUGERSDORP ROAD, TURN LEFT TO REJOIN N14, TURN LEFT AT 4 WAY- STOP AT MULDERSDRIFT GARAGE, DROP OFF ONLY PROCEED AND TURN LEFT INTO CENTURION MAIN TAXI RANK, DROP OFF ONLY, PROCEED INTO R28 AND ENTER BOSMAN STREET TURN RIGHT INTO SOUTHPANSBERG STREET AND ENTER BLOED STREET MAIN TAXI RANK DROP OFF,

RETURN: TURN LEFT INTO SCHUBBAT STREET, PROCEED TO R28, PROCEED AND RETURN BACK THE SAME ROUTE

7.1.1.1 CARLETONVILLE MAIN TAXI RANK (Origin), Baragwanath Hospital Main Taxi Rank (old Potchefstroom Road) (Destination) - GPWRDMCUTA0312(10000M10008210049939)FROM CARLETONVILLE MAIN TAXI RANK, TURN RIGHT INTO ONYX DRIVE, PROCEED INTO AGATE STREET, TURN RIGHT INTO AGNEW ROAD, TURN LEFT INTO N12 TO JOHANNESBURG, TURN LEFT INTO R68, TURN RIGHT INTO OLD POTCH RD (SOWETO), PROCEED PASS MOROKA POLICE STATION INTO BARAGWANATH HOSPITAL MAIN TAXI RANK, DROP OFF AND LOAD

AND BACK SAME ROUTE.

7.1.1.1 CARLETONVILLE MAIN TAXI RANK (Origin), Leratong Hospital Main Taxi Rank (Destination) -GPWRDMCUTA0315(10000M1000CO10049941)FROM CARLETONVILLE MAIN TAXI RANK, TURN RIGHT INTO ONYX DRIVE. PROCEED INTO AGATE STREET. TURN RIGHT INTO AGNEW ROAD, TURN LEFT INTO N12 TO JOHANNESBURG, TURN LEFT INTO R28, PROCEED PASS RANDFONTEIN INTO MAIN REEF ROAD TO KRUGERSDORP, TURN LEFT INTO MONUMENT ROAD, PROCEED INTO KRUGER STREET, TURN LEFT INTO LUIPAARD MAIN TAXI RANK DROP OFF ONLY AND PROCEED LEFT INTO PRETORIA STREET, PROCEED INTO KRUGERSDORP MAIN TAXI RANK, DROP OFF ONLY, PROCEED AND TURN RIGHT INTO R558, PROCEED INTO ADCOCK ROAD, PROCEED INTO LERATONG HOSPITAL MAIN TAXI RANK DROP AND LOAD,

BACK THE SAME ROUTE

7.1.1.1 CARLETONVILLE MAIN TAXI RANK (Origin), WESTONARIA MAIN TAXI RANK (DAVIES STREET) (Destination) -GPWRDMCUTA0338(10000M1000VO10049942)FROM CARLETONVILLE MAIN TAXI RANK, TURN RIGHT INTO ONYX DRIVE, PROCEED INTO AGATE STREET. TURN RIGHT INTO AGNEW ROAD, TURN LEFT INTO N12,

PROCEED AND TURN RIGHT INTO BLIGNAUT LAAN, PROCEED INTO VAN REEBECK STREET, TURN LEFT INTO DAVIE STREET, PROCEED AND ENTER THE WESTONARIA MAIN TAXI RANK,

RETURN THE SAME ROUTE

7.1.1.1 KHUTSONG EXTENSION 3 MAIN TAXI RANK (NXUMALO STREET) (Origin), WELVERDIEND MAIN TAXI RANK (on 10th Avenue) (Destination) - GPWRDMCUTA0336(10000E10000100049953)FROM KHUTSONG MAIN TAXI RANK ON NXUMALO STREET, TURN LEFT INTO NZWANZWA DRIVE, PROCEED AND TURN RIGHT INTO SOMPANE DRIVE, PROCEED AND TURN RIGHT INTO WEVERDIEND ROAD, DROP OFF AND LOAD, PROCEED AND TURN LEFT INTO SEVENTEETH AVENUE, TURN RIGHT INTO TENTH AVENUE, PROCEED AND ENTER THE WELVERDIEND MAIN TAXI RANK ON 10TH AVENUE,

RETURN BACK THE SAME ROUTE

7.1.1.1 KHUTSONG EXTENSION 3 MAIN TAXI RANK (NXUMALO STREET) (Origin), Carletonville Taxi Rank (EXT 7& 9) (Destination) - GPWRDMCUTA0334(10000E1001EW00049954)FROM KHUTSONG MAIN TAXI RANK ON NXUMALO STREET, TURN LEFT INTO NZWANZWA DRIVE, PROCEED AND TURN RIGHT INTO SOMPANE DRIVE, TURN LEFT INTO WELVERDIEND ROAD, PROCEED AND TURN RIGHT INTO R500, PROCEED AND TURN LEFT AFTER THE BRIDGE INTO STATION STREET, PROCEED AND TURN LEFT INTO PAUL KRUGER STREET, TURN RIGHT INTO ONYX DRIVE, TURN RIGHT INTO CORRONATION STREET, TURN LEFT INTO BLOUBERG STREET, DROP OFF AND PICK UP ALL THE WAY

AND RETURN ALONG THE SAME ROUTE

7.1.1.1 KHUTSONG EXTENSION 3 MAIN TAXI RANK (NXUMALO STREET) (Origin), Carletonville Taxi Rank (EXT 7& 9) (Destination) - GPWRDMCUTA0335(10000E1001EW00049955)FROM KHUTSONG MAIN TAXI RANK ON NXUMALO STREET, TURN LEFT INTO NZWANZWA DRIVE, PROCEED AND TURN RIGHT INTO SOMPANE DRIVE, TURN LEFT INTO WELVERDIEND ROAD, PROCEED AND TURN RIGHT INTO R500, PROCEED AND TURN LEFT AFTER THE BRIDGE INTO STATION STREET, PROCEED AND TURN LEFT INTO PAUL KRUGER STREET, TURN RIGHT INTO ONYX DRIVE, TURN RIGHT INTO CORRONATION STREET, TURN LEFT INTO BLOUBERG STREET, DROP OFF, PICK UP ALL THE WAY

ON RETURN DROP OFF AND PICK UP AT CHECKER'S STORE

AND RETURN ALONG THE SAME ROUTE

7.1.1.1 CARLETONVILLE MAIN TAXI RANK (Origin), HARMONY GOLD MINE TAXI RANK (Destination) -GPWRDMCUTA0337(10000M1001EY00049956)FROM THE CARLETONVILLE MAIN TAXI RANK, TURN LEFT INTO ONYX DRIVE. PROCEED TO CHECKERS, DROP OFF AND LOAD, PROCEED AND TURN RIGHT INTO N12 / R29, PROCEED AND TURN LEFT INTO HARMONEY DRIVE, PROCEED INTO HARMONY MINE NO.1 TAXI RANK, DROP OFF AND PICK UP, RETURN TO HARMONY DRIVE AND PROCEED TO HARMONY MINE NO. 3 TAXI RANK DROP AND PICK UP,

RETURN THE SAME ROUTE

7.1.1.2 CARLETONVILLE MAIN TAXI RANK (Origin), KHUTSONG EXTENSION 3 MAIN TAXI RANK (NXUMALO STREET) (Destination) - GPWRDMCUTA0303(10000M10000E00049932)FROM CARLETONVILLE MAIN TAXI RANK)TURN RIGHT INTO ONYX DRIVE, PROCEED INTO AGATE STR, TURN RIGHT INTO AGNEW ROAD, TURN LEFT INTO N12 TO JOHANNESBURG, TURN RIGHT INTO R558, TURN LEFT AND PROCEED ACROSS RAILWAY LINE INTO LENASIA DRIVE, ENTER LENASIA MAIN TAXI RANK DROP OFF AND PROCEED INTO NERVANE DRIVE, TURN RIGHT INTO N12, TURN LEFT INTO SOUTH GATE SHOPPING MALL MAIN TAXI RANK, DROP OFF ONLY, RETURN TO N12, PROCEED AND TURN LEFT INTO RISSIK STREET, PROCEED AND TURN RIGHT INTO DE VILLIERS STR.. PROCEED AND TURN LEFT INTO WANDERES STREET, PROCEED AND TURN LEFT INTO PARK CITY MAIN TAXI RANK DROP OFF LOAD

AND BACK SAME ROUTE.

7.1.1.2 CARLETONVILLE MAIN TAXI RANK (Origin), JOHANNESBURG PARK CITY MAIN TAXI RANK (Destination) -GPWRDM(CUTA)0313(10000M1001S010119737)FROM CARLETONVILLE MAIN TAXI RANK)TURN RIGHT INTO ONYX DRIVE, PROCEED INTO AGATE STR, TURN RIGHT INTO AGNEW ROAD, TURN LEFT INTO N12 TO JOHANNESBURG, TURN RIGHT INTO R558, TURN LEFT AND PROCEED ACROSS RAILWAY LINE INTO LENASIA DRIVE, ENTER LENASIA MAIN TAXI RANK DROP OFF AND PROCEED INTO NERVANE DRIVE, TURN RIGHT INTO N12, TURN LEFT INTO SOUTH GATE SHOPPING MALL MAIN TAXI RANK, DROP OFF ONLY, RETURN TO N12, PROCEED AND TURN LEFT INTO RISSIK STREET, PROCEED AND TURN RIGHT INTO DE VILLIERS STR... PROCEED AND TURN LEFT INTO WANDERES STREET, PROCEED AND TURN LEFT INTO PARK CITY MAIN TAXI RANK DROP OFF LOAD

AND BACK SAME ROUTE.

3) 9651 ZONE 6, PIMVILLE, SOWETO, 1809

Gazette Number: GPGWR148 (24 Jun 2015)

ASSOCIATION

5) 1 x 13 (Seating)

MEADOWLANDS DUBE NOORD TAXI OWNERS

- 1) AOGPGP0117116 2) P SELAHLE 5103025593085 3
- 4) not available New OL
- 6)
- 7.1.) Proposed List of Routes
- 7.1.1.) Minibus taxi-type service
- 7.1.1.1. DUBE STATION TAXI RANK @ c/o Kumalo Main Rd. and Xorile Street) (Origin), VAN ONSELEN (Meadowlands (Zone1-10)) (Destination) - GPCOJ(MDN)5601.A2(1001YD133N8000058514)5602.A1 FROM DUBE STATION TEMPORARY ALLOCATED TAXI RANK LOAD, TURN RIGHT INTO MKHUZE STREET, TURN LEFT INTO FORBES STREET, PROCEED STRAIGHT AND TURN LEFT INTO VAN ONSELEN ROAD ,PROCEED STRAIGHT INTO MEZODO TECHNICAL COLLEGE TEMPORARY ALLOCATED TAXI RANK(DOBSONVILLE) DROP OFF AND LOAD AND RETURN BACK SAME ROUTE TO DUBE STATION TEMPORARY ALLOCATED TAXI RANK.
- 7.1.1.2. Mzimhlophe Hostel (Modise & Fox Lake str) (Origin), VAN ONSELEN (Dobsonville) (Destination) -GPCOJ(MDN)5602(10007H133Q0Y00058515)FROM MZIMHLOPHE HOSTEL TEMPORARY ALLOCATED TAXI RANK LOAD, TURN RIGHT INTO MODISE STREET, TURN LEFT INTO SAUNDERS ROAD, TURN LEFT INTO HEKROODT CIRCLE, TURN LEFT INTO SAUNDERS ROAD DROP OFF AND LOAD, TURN RIGHT INTO FORBES ROAD DROP OFF AND LOAD, TURN LEFT INTO VINCENT ROAD, TURN RIGHT INTO MNISI STREET DROP OFF AND LOAD, TURN RIGHT INTO MATLALA STREET, TURN LEFT INTO SIBEKO STREET, TURN RIGHT INTO VUZANE STREET, PROCEED STRAIGHT INTO MEZODO TECHNICAL COLLEGE TEMPORARY ALLOCATED TAXI RANK(DOBSONVILLE) DROP OFF AND LOAD.

RETURN ROUTE: FROM MEZODO TAXI RANK, PROCEED STRAIGHT INTO VAN ONSELEN STREET, TURN LEFT INTO VINCENT ROAD, PROCEED STRAIGHT AND JOIN MODISE STREET, TURN LEFT INTO MZIMHLOPHE HOSTEL.

7.1.1.3. Mzimhlophe Hostel (Modise & Fox Lake str) (Origin), VAN ONSELEN (Dobsonville) (Destination) -GPCOJ(MDN)5602.A1(10007H133Q0Y00058516)FROM MZIMHLOPHE HOSTEL TEMPORARY ALLOCATED TAXI RANK LOAD, TURN RIGHT INTO MODISE STREET, TURN LEFT INTO SAUNDERS ROAD, TURN LEFT INTO HEKROODT CIRCLE, TURN LEFT INTO SAUNDERS ROAD DROP OFF AND LOAD, TURN RIGHT INTO FORBES ROAD DROP OFF AND LOAD, PROCEED STRAIGHT INTO VAN ONSELEN ROAD, INTO MEZODO TECHNICAL COLLEGE TEMPORARY ALLOCATED TAXI RANK DOBSONVILLE DROP OFF AND LOAD.

RETURN ROUTE: FROM MEZODO TAXI RANK, PROCEED STRAIGHT INTO VAN ONSELEN STREET, TURN LEFT INTO VINCENT ROAD, PROCEED STRAIGHT AND JOIN MODISE STREET, TURN LEFT INTO MZIMHLOPHE HOSTEL.

7.1.1.4. ROODEPOORT - VAN ONSELEN (Origin), Johannesburg Taxi Rank (Destination) -GPCOJ(MDN)5606(1A2S2D1000Z300058520)FROM MEZODO TECHNICAL COLLEGE TEMPORARY ALLOCATED TAXI RANK (DOBSONVILLE) LOAD,TURN RIGHT INTO VAN ONSELEN STREET,TURN LEFT INTO VAN ONSELEN CIRCLE DROP OFF AND LOAD,PROCEED STRAIGHT AND JOIN VAN ONSELEN STREET, PROCEED STRAIGHT AND JOIN SOWETO HIGHWAY, TURN LEFT INTO MAIN ROAD, PROCEED STRAIGHT AND JOIN NEW CANADA ROAD,TURN RIGHT INTO MAIN REEF ROAD DROP OFF AND LOAD,TURN LEFT INTO LINK ROAD,TURN RIGHT INTO NEW CLARE ROAD,PROCEED STRAIGHT AND JOIN DEVILLE ROAD,PROCEED STRAIGHT AND JOIN PAARLSHOOP ROAD DROP OFF AND LOAD,PROCEED STRIAGHT AND JOIN CENTRAL ROAD DROP OFF AND LOAD,PROCEED STRAIGHT AND JOIN MAIN ROAD DROP OFF AND LOAD,PROCEED STRAIGHT AND JOIN MARKET STREET DROP OFF AND LOAD,TURN LEFT INTO NTEMI PILISO STREET DROP OFF AND LOAD,TURN RIGHT IN TO BREE STREET DROP OFF AND LOAD,TURN LEFT INTO WANDERERS STREET DROP OFF AND LOAD,TURN RIGHT INTO PLEIN STREET,TURN LEFT INTO KLEIN STREET DROP OFF, TURN LEFT INTO THE BRIDGE TAXI RANK DROP OFF AND LOAD.

RETURN ROUTE: FROM TAXI RANK TURN LEFT INTO WANDERERS STREET, TURN RIGHT INTO DE VILIERS STREET, TURN LEFT INTO LOVEDAY STREET OR HARRISON STREET, TURN RIGHT INTO JEPPE STREET, TURN LEFT INTO MIRRIAM MAKEBA STREEET, TURN RIGHT INTO PRESIDENT STREET, TURN LEFT INTO GOCH STREET, TURN RIGHT INTO MAIN STREET AND RETURN BACK SAME ROUTE TO MEZODO TECHNICAL COLLEGE TEMPORARY ALLOCATED TAXI RANK(DOBSONVILLE).

ALTERNATIVE RETURN ROUTE: FROM THE BRIDGE TAXI RANK, TURN LEFT INTO KING GEORGE STREET, TURN LEFT INTO WOLMARANS STREET, TURN LEFT INTO BICCARD STREET, PROCEED STRAIGHT AND JOIN SIMMONDS STREET, TURN RIGHT INTO COMMISSIONER STREET, PROCEED STRAIGHT AND JOIN MAIN REEF ROAD, TURN LEFT INTO NEW CANADA STREET, TURN RIGHT INTO SOWETO HIGHWAY, TURN LEFT INTO MPINGA STREET, TURN LEFT INTO HENNIS STREET, TURN RIGHT INTO RAMU STREET, PROCEED STRAIGHT AND JOIN MLAMBO STREET, TURN LEFT INTO MABITSELA STREET, TURN RIGHT INTO BICKLEY STREET AND NDLOVU STREET INTO THE TAXI RANK, SECOND ALTERNATIVE RETURN ROUTE: FROM THE BRIDGE TAXI RANK, TURN LEFT INTO KING GEORGE STREET, TURN LEFT INTO WOLMARANS STREET, PROCEED STRAIGHT INTO M1 SOUTH, PROCEED STRAIGHT INTO M2 WEST, TURN LEFT INTO MAIN REEF ROAD DROP OFF AND LOAD, PROCEED STRAIGHT AND TURN LEFT INTO ROODEPOORT ROAD DROP OFF AND LOAD, TURN LEFT INTO MASERU STREET DROP OFF.

- 7.1.1.5. PHEFENI TAXI RANK (Origin), Croesus B (Edison & Kelvin) (Destination) -GPCOJ(MDN)5605(1001VK1000E100058519)FROM PHEFENI TAXI RANK CORNER NDLOVU AND BICKLEY ROAD LOAD, TURN LEFT INTO NDLOVU ROAD,PROCEED STRAIGHT AND TURN RIGHT INTO ODENDAAL ROAD DROP OFF AND LOAD,PROCEED STRAIGHT AND TURN RIGHT INTO HEKROODT CIRCLE DROP OFF AND LOAD, TURN RIGHT SANDERS ROAD DROP OFF AND LOAD, PROCEED STRAIGHT INTO MODISE ROAD DROP OFF AND LOAD, PROCEED STRAIGHT INTO SOWETO HIGHWAY, TURN LEFT INTO MAIN ROAD, PROCEED STRAIGHT INTO NEW CANADA ROAD DROP OFF AND LOAD, PROCEED STRAIGHT INTO COMMANDO ROAD DROP OFF AND LOAD,TURN RIGHT MARAISBURG ROAD DROP OFF AND LOAD, TURN RIGHT INTO CORNER KELVIN STREET KELVIN AND EDISON ROAD AT CROESUS TEMPORARY ALLOCATED TAXI RANK DROP OFF AND LOAD AND RETURN BACK SAME ROUTE UNTIL SOWETO HIGHWAY AND JOIN VINCENT ROAD,TURN LEFT INTO ODENDAAL ROAD,PROCEED STRAIGHT AND TURN LEFT INTO HEKROODT CIRCLE,TURN LEFT INTO ODENDAAL ROAD,TURN LEFT INTO NDLOVU ROAD INTO TAXI RANK.
- 7.1.1.6. PHEFENI TAXI RANK (Origin), HIGHGATE SHOPPING CENTRE TAXI RANK (Destination) -GPCOJ(MDN)5604(1001VK1001XC00058518)FROM PHEFENI TAXI RANK CORNER NDLOVU AND BICKLEY ROAD LOAD, TURN LEFT INTO NDLOVU ROAD,PROCEED STRAIGHT AND TURN RIGHT INTO ODENDAAL ROAD DROP OFF AND LOAD,PROCEED STRAIGHT AND TURN RIGHT INTO HEKROODT CIRCLE DROP OFF AND LOAD, TURN RIGHT SAUNDERS ROAD DROP OFF AND LOAD, PROCEED STRAIGHT INTO MODISE ROAD DROP OFF AND LOAD, PROCEED STRAIGHT INTO SOWETO HIGHWAY, TURN LEFT INTO MAIN ROAD, PROCEED STRAIGHT INTO NEW CANADA ROAD DROP OFF AND LOAD, PROCEED STRAIGHT INTO COMMANDO ROAD,TURN LEFT INTO HIGHGATE TAXI RANK DROP OFF AND LOAD AND RETURN BACK SAME ROUTE TO PHEFENI TAXI RANK CORNER NDLOVU AND BICKLEY ROAD.
- 7.1.1.7. ROODEPOORT VAN ONSELEN (Origin), BARAGWANATH HOSPITAL MAIN TAXI RANK (Destination) -GPCOJ(MDN)5603(1A2S2D1001S300058517)FROM MEZODO TECHNICAL COLLEGE TEMPORARY ALLOCATED TAXI RANK CORNER VAN ONSELEN AND ROODEPOORT ROAD LOAD, ONSELEN STREET PROCEED STRAIGHT INTO VAN ONSELEN ROAD DROP OFF AND LOAD, TURN LEFT INTO VINCENT ROAD DROP OFF AND LOAD, TURN RIGHT INTO ODENDAAL ROAD DROP OFF AND LOAD, TURN LEFT INTO HEKROODT CIRCLE DROP OFF AND LOAD, TURN LEFT INTO MARSH STREET DROP OFF AND LOAD, TURN LEFT INTO KENANG STREET, PROCEED STRAIGHT INTO HLONGWANE STREET, TURN RIGHT INOT HENNESSY STREET DROP OFF AND LOAD, TURN LEFT INTO OLIVER STREET DROP OFF AND LOAD, TURN LEFT INTO KENANG STREET DROP OFF AND LOAD, TURN RIGHT INTO HUNGWANE STREET DROP OFF AND LOAD, TURN LEFT INTO MOPHIRING STREET DROP OFF AND LOAD, TURN RIGHT INTO NKWANCA STREET DROP OFF AND LOAD, TURN LEFT INTO ARMITAGE STREET DROP OFF AND LOAD, TURN RIGHT NKWANCA STREET, TURN LEFT INTO MARTHA LOUW STREET, TURN RIGHT MOOKI STREET DROP OFF AND LOAD, TURN LEFT INTO MASUPHA STREET DROP OFF , TURN RIGHT INTO IMMINK DRIVE DROP OFF AND LOAD, PROCEED STRAIGHT AND TURN LEFT INTO "BARAGWANATH ROAD", TURN RIGHT INTO MOHLALA STREET, TURN LEFT INTO "KENTUCKY" TURN LEFT INTO CHRIS HANI BARAGWANATH HOSPITALTAXI RANK DROP OFF AND LOAD.

RETURN ROUTE: FROM TAXI RANK TURN LEFT INTO :BARAGWANATH ROAD"TURN RIGHT INTO IMMINK ROAD,PROCEED STRAIGHT INTO IMMINK DRIVE, TURN LEFT INTO EBEN CUYLER AND PROCEED INTO JACK KLIPIN PROCEED INTO MASUPHA STREET AND TURN RIGHT INTO MOOKI STREET ,TURN LEFT INTO MARTHA LOUW ,TURN RIGHT INTO NKWANCA STREET,TURN LEFT INTO MOPHIRING STREET ,TURN RIGHT INTO OLIVER STREET ,TURN RIGHT INTO HENNESSY STREET,TURN LEFT INTO HLONGWANE STREET AND PROCEED INTO KENANG STREET AND TURN RIGHT INTO MA SH STREET,TURN RIGHT INTO HEKROODT CIRCLE AND TURN RIGHT ODENDAAL STREET ,TURN LEFT INTO VINCENT ROAD ,TURN RIGHT INTO HEALD ROAD ,TURN LEFT INTO MASERU STREET ,PROCEED AND TURN LEFT AT THE WHITE CHURCH ,TURN RIGHT INTO VAN ONSELEN ROAD TO MEZODO TAXI RANK.

ALTENATIVE RETURN ROUTE: FROM TAXI RANK ,TURN LEFT INTO "BARAGWANATH ROAD",TURN RIGHT INTO IMMINK DRIVE, TURN LEFT INTO EBEN CUYLER PROCEED AND TURN LEFT INTO SOWETO HIGHWAY PROCEED STRAIGHT INTO VINCENT ROA D AND TURN RIGHT INTO HEALD ROAD ,TURN LEFT INTO MASERU STREET ,PROCEED AND TURN LEFT AT THE WHITE CHURCH ,TURN RIGHT INTO VAN ONSELEN ROAD TO MEZODO TAXI RANK .

SECOND ALTENATIVE RETURN ROUTE: FROM TAXI RANK TURN LEFT INTO :BARAGWANATH ROAD"TURN RIGHT INTO IMMINK ROAD, PROCEED STRAIGHT INTO IMMINK DRIVE, TURN LEFT INTO BEN NAUDE DRIVE, INTO JACK KLIPIN PROCEED INTO MASUPHA STREET AND TURN RIGHT INTO MOOKI STREET, TURN LEFT INTO MARTHA LOUW, TURN RIGHT INTO NKWANCA STREET, TURN LEFT INTO MOPHIRING STREET, TURN RIGHT INTO OLIVER STREET, TURN RIGHT INTO HENNESSY STREET PROCEED INTO VINCENT ROAD UNTIL MEZODO TAXI RANK.

7.1.1.8. CARR (Orlando West) (Origin), Nugget & Commissioner (Nugget & Commissioner) (Destination) -GPCOJ(MDN)5611(134IEQ1000H300058526)FROM CARR TEMPORARY ALLOCATED TAXI RANK LOAD,TURN RIGHT INTO VINCENT ROAD,PROCEED STRAIGHT INTO SOWETO HIGHWAY, PROCEED STRAIGHT AND JOIN OPHIR BOYSENS STREET, TURN LEFT INTO OPHIR STREET, PROCEED STRAIGHT AND JOIN EARP

STREET, PROCEED STRAIGHT AND JOIN WESTEX STREET, PROCEED STRAIGHT INTO NTEMI PILISO STREET, TURN RIGHT INTO MARKET STREET, TURN RIGHT INTO NUGGET STREET TEMPORARY ALLOCATED TAXI RANK DROP OFF AND LOAD.

RETURN ROUTE: FROM TEMPORARY ALLOCATED TAXI RANK, TURN LEFT INTO COMMISSIONER STREET, TURN LEFT INTO SIMMONDS STREET, TURN LEFT INTO BOOYENS ROAD, TURN RIGHT INTO HILLIARD STREET, TURN LEFT INTO EARP STREET, TURN RIGHT INTO OPHIR BOOYSENS ROAD, PROCEED STRAIGHT AND JOIN SOWETO HIGHWAY, TURN LEFT INTO CARR STREET TEMPORARY ALLOCATED TAXI RANK.

7.1.1.9. PHEFENI TAXI RANK (Origin), JOHANNESBURG METRO MALL TAXI RANK (Destination) -GPCOJ(MDN)5612(1001VK1001RW00058527)5614 FROM PHEFENI TAXI RANK CORNER NDLOVU AND BICKLEY ROAD LOAD, TURN LEFT INTO NDLOVU ROAD,PROCEED STRAIGHT AND TURN RIGHT INTO ODENDAAL ROAD DROP OFF AND LOAD,PROCEED STRAIGHT AND TURN RIGHT INTO HEKROODT CIRCLE DROP OFF AND LOAD, TURN RIGHT SANDERS ROAD DROP OFF AND LOAD, PROCEED STRAIGHT INTO MODISE ROAD DROP OFF AND LOAD, PROCEED STRAIGHT AND JOIN SOWETO FREEWAY,PROCEED STRAIGHT AND JOIN OPHIR BOYSEEN STREET,TURN LEFT INTO OPHIR STREET,PROCEED STRAIGHT INTO EARP STREET,PROCEED STRAIGHT AND JOIN WERBER,PROCEED STRAIGHT A ND JOIN WESTEX STREET,PROCEED STRAIGHT AND JOIN NTEMI PILISO STREET,TURN RIGHT INTO BREE STREET INTO METRO MALL TAXI RANK DROP OFF AND LOAD.

RETURN ROUTE: FROM METRO MALL TAXI RANK TURN LEFT INTO PIM STREET, TURN LEFT INTO NTEMI PILISO STREET, TURN RIGHT INTO ANDERSON STREET, TURN LEFT INTO PAT MBATHA STREET TURN LEFT INTO FRASER STREET, TURN RIGHT INTO SOWETO HIGHWAY, TURN LEFT INTO MPINGA STREET, TURN LEFT INTO HENNIS STREET, TURN RIGHT INTO RAMU STREET, PROCEED STRAIGHT AND JOIN MLAMBO STREET, TURN LEFT INTO MABITSELA STREET, TURN RIGHT INTO BICKLEY STREET AND NDLOVU STREET INTO THE TAXI RANK,

- 7.1.1.1 Meadowlands (Zone1-10) (Diepkloof / Meadowlands) (Origin), Booysens C (Booysens & Menz) (Destination) -GPCOJ(MDN)5613(12058T10009C00058528)FROM MANXUMALO TEMPORARY ALLOCATED TAXI RANK LOAD, PROCEED STRAIGHT AND JOIN HEKROODT CIRCLE DROP OF AND LOAD, TURN RIGHT INTO SAUNDERS ROAD DROP OFF AND LOAD, TURN RIGHT INTO MODISE ROAD DROP OFF AND LOAD, PROCEED STRAIGHT AND JOIN SOWETO HIGHWAY, TURN RIGHT INTO MERTZ STREET DROP OFF AND LOAD, TURN RIGHT INTO BOOYSENS TEMPORARY ALLOCATED TAXI RANK DROP OFF AND LOAD AND RETURN BACK SAME ROUTE TO MANXUMALO TEMPORARY ALLOCATED TAXI RANK .
- 7.1.1.1 Meadowlands (Zone1-10) (Diepkloof / Meadowlands) (Origin), END JEPPE (Destination) -GPCOJ(MDN)5614(12058T1A4P8W00058529)FROM ZONE 5 SHOPS IN NDLOVU ROAD, TURN RIGHT INTO ODENDAAL TURN RIGHT INTO HEKROODT CIRCLE, TURN RIGHT AND JOIN SAUNDERS STREET DROP OFF AND LOAD, TURN RIGHT INTO MODISE STREET DROP OFF AND LOAD, PROCEED STRAIGHT INTO SOWETO HIGHWAY, TURN LEFT INTO MAIN ROAD, DROP OFF AND LOAD, PROCEED STRAIGHT INTO NEW CANADA ROAD DROP OFF AND LOAD, TURN RIGHT INTO MAIN REEF ROAD DROP OFF AND LOAD, PROCEED STRAIGHT INTO COMMISSIONER STREET, PROCEED STRAIGHT INTO MARKET STREET, DROP OFF AND LOAD AND PROCEED AND TURN LEFT INTO END STREET AND TURN LEFT INTO JEPPE STREET DROP OFF AND LOAD TEMPORARY ALLOCATED TAXI RANK.

RETURN ROUTE :FROM JEPPE AND END TEMPORARY ALLOCATED TAXI RANK PROCEED INTO JEPPE STREET AND TURN LEFT INTO MOOI STREET AND ON RAMP INTO M2 WEST ,OFF RAMP INTO RISSIK /SELBY ,PROCEED STRAIGHT INTO TRUMP STREET,TURN LEFT INTO BOOYSENS ROAD,TURN RIGHT INTO MERTZ STREET,TURN LEFT INTO SOWETO HIGHWAY,PROCEED AND TURN LEFT INTO MABASOTHO,PROCEED INTO MPINGA AND TURN LEFT INTO HENNESSY STREET,TURN RIGHT INTO RAMU STREET ,PROCEED INTO MLAMBO STREET AND TURN LEFT INTO MABITSELA STREET AND TURN RIGHT INTO BICKLEY STREET,TURN RIGHT INTO NDLOVU DROP OFF LOAD AT ROAD TEMPORARY ALLOCATED TAXI RANK.

- 7.1.1.1 Meadowlands (Zone1-10) (Diepkloof / Meadowlands) (Origin), Fordsburg (Central Region) (Destination) -GPCOJ(MDN)5615(12058T1205G600058530)FROM MEADOWLANDS GAS HOUSE LOAD, TURN LEFT INTO VINCENT ROAD, PROCEED STRAIGHT INTO MODISE STREET, PROCEED STRAIGHT INTO SOWETO HIGHWAY, TURN LEFT INTO MAIN ROAD DROP OFF AND LOAD, PROCEED STRAIGHT INTO NEW CANADA ROAD, TURN RIGHT INTO MAIN REEF ROAD, TURN LEFT INTO PRODUCTION STREET, OR CHURCH STREET, TURN RIGHT INTO INDUSTRIAL STREET,TURN LEFT INTO CHURCH STREET, TURN RIGHT INTO CENTRAL ROAD, PROCEED STRAIGHT INTO MAIN STREET DROP OFF AND LOAD AND RETURN BACK SAME ROUTE TO GAS HOUSE TEMPORARY ALLOCATED TAXI RANK.
- 7.1.1.1 Meadowlands (Zone1-10) (Diepkloof / Meadowlands) (Origin), Johannesburg Taxi Rank (Destination) -GPCOJ(MDN)5616(12058T1000Z300058531)FROM MARKET TEMPORARY ALLOCATED TAXI RANK, TURN RIGHT INTO SHINKHOVA STREET AND TURN LEFT INTO VINCENT STREET, TURN RIGHT INTO FORBES ROAD, TURN LEFT INTO SAUNDERS ROAD DROP OFF AND LOAD, TURN RIGHT INTO HEKROODT CIRCLE, PROCEED STRAIGHT AND JOIN SAUNDERS ROAD, TURN RIGHT INTO MODISE STREET, PROCEED STRAIGHT AND JOIN SOWETO FREEWAY, PROCEED STRAIGHT AND JOIN OPHIR BOYSEEN STREET, TURN LEFT INTO OPHIR

STREET, PROCEED STRAIGHT INTO EARP STREET, PROCEED STRAIGHT AND JOIN WERBER, PROCEED STRAIGHT AND JOIN WESTEX STREET, PROCEED STRAIGHT AND JOIN NTEMI PILISO STREET, TURN RIGHT INTO BREE STREET, PROCEED AND TURN LEFT INTO KLEIN STREET DROP OFF LOAD AT THE BRIDGE TAXI RANK.

RETURN ROUTE : FROM THE BRIDGE TAXI RANK, TURN LEFT INTO KING GEORGE STREET, TURN LEFT INTO WOLMARANS STREET, TURN LEFT INTO BICCARD STREET, PROCEED STRAIGHT AND JOIN SIMMONDS STREET, TURN LEFT INTO BOOYENS ROAD, TURN RIGHT INTO HILLIARD STREET, TURN LEFT INTO EARP STREET, TURN RIGHT INTO OPHIR BOOYSENS ROAD, PROCEED STRAIGHT AND JOIN SOWETO HIGHWAY, PROCEED STRAIGHT INTO MODISE STREET, PROCEED STRAIGHT INTO SAUNDERS ROAD, TURN RIGHT INTO HEKROODT CICLE, TURN RIGHT VAN ONSELEN STREET AND LEFT INTO SHINKOVA STREET AND TURN RIGHT INTO FORBES, LEFT INTO MKHARI, LEFT INTO ZONE 10 COMMUNITY HALL, RIGHT INTO SINKHOVA INTO TEMPORARY ALLOCATED MARKET TAXI RANK AND DROP OFF AND LOAD.

7.1.1.1 Meadowlands (Zone1-10) (Diepkloof / Meadowlands) (Origin), BICCARD (Johannesburg CBD) (Destination) -GPCOJ(MDN)5617(12058T1360LE00058532)FROM MEADOWLANDS SAUNDERS TEMPORARY ALLOCATED TAXI RANK(MANXUMALO) LOAD, PROCEED STRAIGHT INTO SAUNDERS STREET DROP OFF AND LOAD, TURN RIGHT INTO HEKROODT CIRCLE, TURN RIGHT AND JOIN SAUNDERS STREET DROP OFF AND LOAD, TURN RIGHT INTO MODISE STREET DROP OFF AND LOAD, PROCEED STRAIGHT INTO SOWETO HIGHWAY, TURN LEFT INTO MAIN ROAD, DROP OFF AND LOAD, PROCEED STRAIGHT INTO NEW CANADA ROAD DROP OFF AND LOAD, TURN RIGHT INTO MAIN REEF ROAD DROP OFF AND LOAD, PROCEED STRAIGHT INTO COMMISSIONER STREET, PROCEED STRAIGHT INTO MARKET STREET, TURN LEFT INTO STRAIGHT INTO QUEEN ELIZABETH STREET, TURN RIGHT INTO LEYDS STREET, TURN LEFT INTO BICAARD STREET TEMPORARY ALLOCATED TAXI RANK DROP OFF AND LOAD.

RETURN ROUTE: FROM TAXI RANK TURN LEFT INTO LEYDS STREET, TURN RIGHT INTO HARRISON STREET, TURN RIGHT INTO ANDERSON STREET, TURN LEFT INTO SIMMONDS STREET, TURN LEFT INTO BOOYENS ROAD, TURN RIGHT INTO HILLIARD STREET, TURN LEFT INTO EARP STREET, TURN RIGHT INTO OPHIR BOOYSENS ROAD, PROCEED STRAIGHT AND JOIN SOWETO HIGHWAY, PROCEED STRAIGHT INTO MODISE STREET, PROCEED STRAIGHT INTO VINCENT ROAD, TURN RIGHT INTO HEALD STREET, TURN LEFT INTO MASERU STREET, TURN RIGHT INTO FORBES STREET, PROCEED STRAIGHT INTO SOTEBA ZONE 9 TEMPORARY ALLOCATED TAXI RANK DROP OFF AND LOAD,

- 7.1.1.1 Ndingilizi B (Matlala Drive) (Origin), JOHANNESBURG METRO MALL TAXI RANK (Destination) -GPCOJ(MDN)5607(1000611001RW00058521)FROM DOROTHY NYEMBE PARK (NDINGILIZÁ) TEMPORARY ALLOCATED TAXI RANK LOAD TURN LEFT INTO MNISI STREET, TURN LEFT INTO VINCENT STREET, TURN RIGHT INTO FORBES ROAD, TURN LEFT INTO SAUNDERS ROAD DROP OFF AND LOAD, TURN RIGHT INTO HEKROODT CIRCLE, PROCEED STRAIGHT AND JOIN SAUNDERS ROAD, TURN RIGHT INTO MODISE STREET, PROCEED STRAIGHT AND JOIN SOWETO FREEWAY, PROCEED STRAIGHT AND JOIN OPHIR BOYSEEN STREET, TURN LEFT INTO OPHIR STREET, PROCEED STRAIGHT INTO EARP STREET, PROCEED STRAIGHT AND JOIN WERBER, PROCEED STRAIGHT A ND JOIN WESTEX STREET, PROCEED STRAIGHT AND JOIN NTEMI PILISO STREET, TURN RIGHT INTO BREE STREET INTO METRO MALL TAXI RANK DROP OFF AND LOAD. RETURN ROUTE: FROM METRO MALL TAXI RANK TURN LEFT INTO PIM STREET, TURN LEFT INTO NTEMI PILISO STREET, TURN RIGHT INTO ANDERSON STREET, TURN LEFT INTO PAT MBATHA STREET TURN LEFT INTO FRASER STREET, TURN RIGHT INTO SOWETO HIGHWAY, PROCEED STRAIGHT AND TURN LEFT INTO KLIPSPRUIT VALLEY, TURN RIGHT INTO MARTHA LOUW, TURN RIGHT INTO NKWANCA STREET, TURN RIGHT INTO ARMITAGE STREET, PROCEED STRAIGHT AND JOIN MOKHELE STREET, TURN LEFT INTO MNGOMEZULU STREET, TURN RIGHT INTO NTOMBELA STREET, TURN LEFT INTO NKWANCA STREET, TURN RIGHT INTO MOPHIRING STREET, TURN RIGHT INTO OLIVER STREET, PROCEED STRAIGHT INTO RAMU STREET TEMPORARY ALLOCATED TAXI RANK DROP OFF AND LOAD.
- 7.1.1.1 Meadowlands (Zone1-10) (Diepkloof / Meadowlands) (Origin), RANDBURG TAXI RANK (Destination) -GPCOJ(MDN)5608(12058T1001NU00058522)FROM BEER HALL TEMPORARY ALLOCATED TAXI RANK(MEADOWLANDS) LOAD, TURN RIGHT INTO VAN ONSELEN STREET, PROCEED STRAIGHT INTO VINCENT STREET, PROCEED STRAIGHT AND JOIN MODISE STREET, PROCEED STRAIGHT AND JOIN SOWETO HIGHWAY ,PROCEED STRAIGHT AND JOIN N1 SOUTH, OFF RAMP INTO NASREC , AND TURN RIGHT INTO RAND SHOW ROAD, TURN RIGHT INTO N1 NORTH PROCEED AND OFF RAMP AND TURN RIGHT INTO HANS STRYDOM DRIVE DROP OFF AND LOAD, PROCEED AND TURN LEFT INTO HILL STREET AND TURN RIGHT INTO KENT STREET, TURN LEFT INTO HARLEY STREET, PROCEED STRAIGHT INTO SELKIRK STREET ,TURN LEFT INTO JAN SMUTS STREET, TURN LEFT INTO RANDBURG TAXI RANK DROP OFF AND LOAD AND RETURN BACK SAME ROUTE TO BEER HALL TEMPORARY ALLOCATED TAXI RANK,
- 7.1.1.1 Meadowlands (Zone1-10) (Diepkloof / Meadowlands) (Origin), RANDBURG TAXI RANK (Destination) -GPCOJ(MDN)5608.A1(12058T1001NU00058523)FROM BEER HALL TEMPORARY ALLOCATED TAXI RANK(MEADOWLANDS) LOAD, TURN RIGHT INTO VAN ONSELEN STREET, PROCEED STRAIGHT INTO VINCENT STREET, PROCEED STRAIGHT AND JOIN MODISE STREET, PROCEED STRAIGHT AND JOIN SOWETO HIGHWAY, TURN LEFT INTO MAIN ROAD, PROCEED STRAIGHT I NTO NEW CANADA STREET, PROCEED STRAIGHT INTO COMMANDO STREET DROP OFF AND LOAD, TURN LEFT INTO MARAISBURG ROAD DROP OFF AND LOAD, ON RAMP INTO N 1 NORTH, AND OFF RAMP INTO HANS STRYDOM DRIVE DROP OFF AND

LOAD, PROCEED STRAIGHT AND TURN LEFT INTO HILL STREET AND TURN RIGHT INTO KENT STREET DROP OFF AND LOAD, TURN LEFT INTO HARLEY STREET, PROCEED STRAIGHT INTO SELKIRK STREET, TURN LEFT INTO JAN SMUTS STREET, TURN LEFT INTO RANDBURG TAXI RANK DROP OFF AND LOAD AND RETURN BACK SAME ROUTE TO BEER HALL TEMPORARY ALLOCATED TAXI RANK ,

7.1.1.1 Fordsburg (Central Region) (Origin), Johannesburg Taxi Rank (Destination) -GPCOJ(MDN)5609(1205G61000Z300058524)FROM ORIENTAL PLAZA TEMPORARY ALLOCATED TAXI RANK AT MAIN STREET LOAD, TURN LEFT INTO GOCH STREET, TURN RIGHT INTO BREE STREET, PROCEED STRAIGHT AND TURN LEFT INTO WANDERERS STREET, TURN RIGHT INTO PLEIN STREET, TURN LEFT INTO KLEIN STREET, TURN LEFT INTO NOORD STREET AT THE BRIDGE DROP OFF AND LOAD AND RETURN BACK SAME ROUTE TO PLAZA TEMPORARY ALLOCATED TAXI RANK..

RETURN ROUTE: FROM THE BRIDGE TAXI RANK, TURN LEFT INTO KING GEORGE STREET, TURN LEFT INTO WOLMARANS STREET , PROCEED STRAIGHT INTO M1 SOUTH, PROCEED STRAIGHT INTO M2 WEST, TURN LEFT INTO MAIN REEF ROAD DROP OFF AND LOAD AT LEA GLEN, , PROCEED STRAIGHT AND TURN LEFT INTO ROODEPOORT ROAD DROP OFF AND LOAD, TURN LEFT INTO MASERU STREET DROP OFF.

7.1.1.1 HEKROODT (Meadowlands (Zone1-10)) (Origin), JEPPE STATION TAXI RANK @ c/o John Page Drive and Main Street) (Destination) - GPCOJ(MDN)5610(134TST1001Y500058525)FROM HEKROODT CIRCLE TEMPORARY ALLOCATED TAXI RANK LOAD, TURN RIGHT INTO HEKROODT ROAD, TURN RIGHT INTO MARSH ROAD, TURN LEFT INTO KENANG STREET, PROCEED STRAIGHT AND JOIN HLONGWANE STREET, TURN RIGHT INTO HENNESSY STREET, TURN LEFT INTO RAMU STREET, TURN RIGHT INTO POKA STREET, TURN LEFT INTO CARR STREET, TURN RIGHT INTO MODISE ROAD, PROCEED STRAIGHT INTO SOWETO HIGHWAY, PROCEED STRAIGHT AND JOIN OPHIR BOYSENS STREET, TURN LEFT INTO OPHIR STREET, PROCEED STRAIGHT AND JOIN EARP STREET, PROCEED STRAIGHT AND JOIN WESTEX STREET, TURN RIGHT INTO VILLAGE STREET, PROCEED STRAIGHT AND JOIN WEMMER JUBILLE STREET, TURN LEFT INTO END STREET, TURN RIGHT INTO MAIN STREET, PROCEED STRAIGHT AND TURN LEFT INTO JEPPE STATION TAXI RANK DROP OFF AND LOAD.

RETURN ROUTE:FROM THE TAXI RANK TURN LEFT INTO COMMISSIONER STREET,TURN LEFT INTO BETTY STREET,TURN RIGHT INTO PARK STREET,TURN LEFT INTO M2 WEST,OFF RAMP INTO SELBY /RISSIK STREET,PROCEED STRAIGHT INTO TRUMP STREET,TURN LEFT INTO BOOYSENS ROAD,TURN RIGHT INTO MERTZ STREET,TURN LEFT INTO SOWETO HIGHWAY,PROCEED STRAIGHT INTO MODISE STREET,PROCEED STRAIGHT INTO SAUNDERS ROAD,PROCEED STRAIGHT AND TURN LEFT INTO HEKROODT CIRCLE,TURN LEFT INTO SAUNDERS ROAD,TURN RIGHT INTO FORBES STREET,TURN LEFT INTO VINCENT STREET,TURN RIGHT INTO MNISI STREET,TURN RIGHT INTO MATLALA STREET,TURN LEFT INTO SIBEKO STREET,TURN RIGHT INTO VUZANI STREET INTO MEZODO TECHNICAL COLLEGE TEMPORARY ALLOCATED TAXI RANK.

7.1.1.2 DUBE STATION (Origin), VAN ONSELEN (Meadowlands (Zone1-10)) (Destination) -GPCOJ(MDN)5601.A1(1001YE133N8000058511)5602 FROM DUBE STATION TEMPORARY ALLOCATED TAXI RANK LOAD, TURN RIGHT INTO MKHUZE STREET, TURN LEFT INTO FORBES STREET, PROCEED STRAIGHT AND TURN RIGHT INTO HEALD STREET DROP OFF AND LOAD, PROCEED STRAIGHT AND TURN LEFT INTO MASERU STREET, PROCEED AND TURN LEFT AT THE WHITE CHURCH DROP OFF AND LOAD, TURN RIGHT INTO VAN ONSELEN ROAD TO MEZODO TAXI RANK DROP OFF AND LOAD.

RETURN ROUTE:RETURN BACK THE SAME UNTIL CORNER FORBES STREET AND ODENDAAL ROAD, TURN RIGHT INTO ODENDAAL ROAD OR PROCEED STRAIGHT INTO CORNER BICKLEY AND NDLOVU ROAD,

7.1.1.2 DUBE STATION (Origin), VAN ONSELEN (Meadowlands (Zone1-10)) (Destination) -GPCOJ(MDN)5601(1001YE133N8000058475)FROM DUBE STATION TEMPORARY ALLOCATED TAXI RANK LOAD,TURN RIGHT INTO UMKUZE STREET (CNR UMKHUZE AND BICKLEY STR), TURN LEFT FORBES STREET,PROCEED STRAIGHT AND TURN LEFT INTOVAN ONSELEN ROAD,PROCEED STRAIGHT INTO MEZODO TEMPORARY ALLOCATED TAXI RANK DROP OFF AND LOAD.

RETURN ROUTE: FROM TAXI RANK, TURN LEFT INTO VAN ONSELEN STREET CORNER VAN ONSELEN AND ROODEPOORT RD, TURN LEFT INTO BEER HALL, TURN RIGHT INTOI MASEU STREET DROP OFF AND LOAD, TURN RIGHT INTO FORBES STREET, PROCEED STRAIGHT AND JOIN VAN ONSELEN STREET, TURN LEFT INTO FORBES STREET, TURN RIGHT OINTO ODENDAAL ROAD DROP OFF AND LOAD, INTO DUBE STATION TEMPORARY ALLOCATED TAXI RANK. 5) 1 x 13 (Seating)

3) 1592 THUTHUKANI STREET, SIMUNYE LOCATION EXT 5, WESTONARIA, 1779 GREATER

WESTONARIA TRANSPORT SERVICES

Gazette Number: GPGWR148 (24 Jun 2015)

- 1) AOGPGP0117057 2) M.C MTETO 6507225742087 5
- 4) not available New OL
- 6)
- 7.1.) Proposed List of Routes
- 7.1.1.) Minibus taxi-type service
- 7.1.1.1. BEKKERSDAL MAIN TAXI RANK KHOMO-EA-HLABA (Origin), WESTONARIA MAIN TAXI RANK (EDWARD STREET) (Destination) - GPWRDMGWTS0505(1000141001GU00050392)FROM BEKKERSDAL MAIN TAXI RANK, LOAD, TURN RIGHT INTO KHOMO-EA-HLABA STREET, PROCEED AND TURN LEFT INTO R28, PROCEED AND TURN RIGHT INTO VAN DER BEIJL STREET. DROP OFF AND PICK UP, PROCEED TO GRINAKER, DROP OFF AND PICK UP, THEN TURN LEFT TO RAILWAY CROSSING, THEN TURN RIGHT INTO INDUSTRIAL AREA INTO DARFCALL STREET, PROCEED AND TURN LEFT INTO EDWARD AVENUE, PROCEED AND TURN RIGHT INTO THE WESTONARIA EDWARD STREET TAXI RANK. DROP OFF AND LOAD.

RETURN THE SAM EROUTE

ALTERNATIVELY: FROM R28, DROP OFF AT REAKAGA ROAD, PROCEED AND TURN BACK INTO EDWARD STREET, PROCEED ON EDWARD AND DROP OFF ALONG THE ROAD, PROCEED UNTIL YOU EBTER THE WESTONARION EDWARD STREET TAXI RANK

RETURN: TURN RIGHT INTO FORBES STREET, TURN LEFT INTO BOTHA STREET, TURN RIGHT INTO EDWARD STREET, AND PROCEED THROUGH THE SAME ROUTE TO BEKKERSDAL MAIN TAXI RANK.

- 7.1.1.2. WESTONARIA MAIN TAXI RANK (DAVIES STREET) (Origin), RANDFONTEIN STATION MAIN TAXI RANK (Destination) - GPWRDMGWTS0526(1001GT1001G110050407)FROM FORBES STREET TAXI RANK, LOAD, PROCEED INTO FORBES STREET, PROCEED INTO BOTHA STREET, PROCEED UP TO EDWARDS STREET, TURN RIGHT INTO R28, PROCEED TO PEZVALLEY ROAD, DROP OFF, PROCEED TO SEGAETSHO ROAD DROP OFF, PROCEED TO NGQONYELA STREET, DROP OFF, PROCEED TO FOUR-WAY STOP, DROP OFF, PROCEED TO MAIN REEF ROAD IN RANDFONTEIN, TURN LEFT INTO TWEEDE STREET, TURN RIGHT INTO VILLAGE STREET, DROP OFF, PROCEED TO SUTHERLAND STREET, TURN LEFT INTO RANDFONTEIN STATION TAXI RANK, DROP OFF AND LOAD AND RETURN THE SAME ROUTE.
- 7.1.1.3. WESTONARIA MAIN TAXI RANK (DAVIES STREET) (Origin), VENTERSPOST AND TOWNSHIP PICK UP POINT NEXT TO POST OFFICE (Destination) - GPWRDMGWTS0520(1001GU1001H100050406)FROM WESTONARIA FORBES RANK, LOAD, TURN LEFT INTO FORBES STREET, THEN LEFT INTO CONDRINGTON STREET, THEN RIGHT OVER THE RAILWAY CROSSING, PROCEED AND TURN LEFT INTO VANDERBIJL STREET, PROCEED STRAIGHT TO VENTERPOST MINE, DROP OFF AND LOAD, THEN PROCEED TO VENTERPOST TOWNSHIP, DROP OFF AND LOAD. AND RETURN THE SAME ROUTE.
- 7.1.1.4. WESTONARIA MAIN TAXI RANK (EDWARD STREET) (Origin), COOKE 3 MINE TAXI RANK (Destination) -GPWRDMGWTS0527(1001GU1001HB10050405)FROM WESTONARIA EDWARD STREET MAIN TAXI RANK, LOAD, TURN RIGHT FORBES STREET, PROCEED AND TURN LEFT INTO VAN REEBIEK STREET, TURN LEFT INTO NEPTUNUS STREET, TURN RIGHT INTO R28, TURN LEFT INTO N12, PROCEED PASS SIMUNYE EXT 4, TURN LEFT INTO COOK SECTION PRIVATE RD, PROCEED ACROSS RAILWAY LINE, PROCEED AND ENTER COOK 3 MINE TAXI RANK, DROP OFF AND LOAD. RETURN THE SAME ROUTE
- 7.1.1.5. WESTONARIA MAIN TAXI RANK (DAVIES STREET) (Origin), KLOOF MINE TAXI RANK (Destination) -GPWRDMGWTS0510(1000VO1001GX00050404)FROM WESTONARIA DAVIES STREET TAXI RANK, LOAD, TURN LEFT INTO PRESIDENT STYN STREET, TURN RIGHT INTO VAN RIEBEECK STREET, TURN RIGHT INTO JAN BLIGNAUT STREET, THEN TURN RIGHT INTO N12 LEADING TO POTCHEFSTROOM, THEN TURN LEFT INTO A PRIVATE ROAD, DROP OFF AND PICK UP, TURN LEFT INTO BURNSKLOOF DRIVE, DROP OFF NEXT TO TOTAL GARAGE, PROCEED AND TURN LEFT INTO WATERKLOOF STREET, PROCEED PASS FOURWAY STOP, TURN RIGHT INTO BLOMSKLOOF DRIVE, PROCEED AND DROP OFF AND PICK UP AT SPAR, PROCEED AND TURN RIGHT INTO BULIERSKLOOF STREET, DROP OFF, PROCEED AND TURN LEFT INTO PROTEA AVENUE, DROP OFF, TURN BACK AT PINE STREET AND RETURN ALONG PROTEA AVENUE, TURN LEFT INTO GLENHARVIE ROAD, PROCEED PASS KLOOF MINE MAIN OFFICES, PROCEED AND TURN LEFT INTO THE KLOOF OLD POST OFFICES, PROCEED AND TURN RIGHT INTO THE MINE MAIN GATE, PROCEED INTO THE MINE TAXI RANK, DROP OFF AND LOAD.RETURN THE SAME ROUTE
- 7.1.1.6. WESTONARIA MAIN TAXI RANK (DAVIES STREET) (Origin), LENASIA & BARA STATION MAIN TAXI RANK (TRADE ROUTE MALL) (Destination) GPWRDMGWTS0522(1000VO1001H300050403)FROM WESTONARIA DAVIES STREET RANK, LOAD, PROCEED INTO PRESIDENT STREET, PROCEED INTO VAN RIEBEECK STREET,

PROCEED INTO NEPUTUNUS STREET, TURN RIGHT INTO R28, THEN LEFT INTO N12, PROCEED TO ZUURBEKOM GARAGE, DROP OFF AND LOAD, PROCEED INTO R558, LEADING TO LENASIA, PROCEED OVER THE RAILWAY CROSSING, PROCEED TO TRADE ROUTE MALL MAIN RANK, DROP OFF BACK, RETURN BACK TO N12 LEADING TO JOHANNESBURG, THEN TURN LEFT INTO OLD POTCHEFSTROOM ROAD, PROCEED TO PROTEA GARDEN MALL, DROP OFF, PROCEED TO MOROKA POLICE STATION, DROP OFF ALONG THE ROAD, PROCEED TO BARAGWANATH TAXI RANK, DROP OFF AND LOAD.

AND RETURN THE SAME ROUTE

- 7.1.1.7. WESTONARIA MAIN TAXI RANK (DAVIES STREET) (Origin), ELISBURG MINE TAXI RANK (Destination) -GPWRDMGWTS0509(1000VO1001GW00050402)FROM WESTONARIA DAVIES STREET RANK, LOAD, PROCEED INTO PRESIDENT STREET, PROCEED INTO VAN RIEBEECK STREET, PROCEED INTO NEPTUNUS STREET, THEN TURN RIGHT INTO R28, PROCEED PASS FOUR WAY STOP, DROP OFF AND PICK UP ALONG R28, PROCEED INTO R28 ROAD LEADING TO VEREENIGING, THEN TURN RIGHT INTO A PRIVATE ROAD PASSING HILLSHAVEN, DROP OFF AND PICK UP, THEN PROCEED INTO D1520 ROAD, TURN LEFT INTO A PRIVATE ROAD LEADING TO ELISBURG MINE TAXI RANK. DROP OFF AND LOAD AND RETURN THE SAME ROUTE.
- 7.1.1.8. BEKKERSDAL MAIN TAXI RANK KHOMO-EA-HLABA (Origin), WESTERN AREAS MINE MAIN TAXI RANK (Destination) - GPWRDMGWTS0538(1000VO1001GV00050401)FROM BEKKERSDAL MAIN TAXI RANK, LOAD, TURN LEFT INTO KHOMO-EA-HLABA STREET, TURN LEFT INTO R28, PROCEED PAST SIMUNYE SETTLEMENT, TURN LEFT INTO N12, THEN TURN RIGHT INTO PRIVATE ROAD LEADING TO WESTERN AREAS MINE TAXI RANK, DROP OFF AND LOAD. AND RETURN THE SAME ROUTE
- 7.1.1.9. WESTONARIA MAIN TAXI RANK (DAVIES STREET) (Origin), POORTJIE MAIN TAXI RANK (Destination) -GPWRDMGWTS0515(1000VO1001H000050400)FROM WESTONARIA DAVIES STREET RANK, LOAD, PROCEED INTO PRESIDENT STREET, PROCEED INTO NEPTUNUS STREET, THEN TURN RIGHT INTO R28, PROCEED PASS FOUR WAY STOP, ALONG R28 DROP OFF, PROCEED TO ENGEN GARAGE DROP OFF AND PICK UP, PROCEED TO JACHFONTEIN, DROP OFF AND PICK UP, PROCEED AND TURN LEFT INTO A ROAD LEADING TO POORTJIE MAIN RANK, DROP OFF AND LOAD AND RETURN THE SAME ROUTE
- 7.1.1.1 BEKKERSDAL MAIN TAXI RANK KHOMO-EA-HLABA (Origin), WESTERN AREAS MINE MAIN TAXI RANK (Destination) - GPWRDMGWTS0517(1000141001GV00050391)FROM BEKKERSDAL MAIN RANK KHOMO-EA-HLABA STREET, LOAD,TURN LEFT INTO R28 PROCEED, PROCEED PAST SIMUNYE SETTLEMENT, PROCEED TO FOUR WAY STOP, DROP OFF AND LOAD THEN TURN LEFT INTO N12, THEN TURN RIGHT INTO A PRIVATE ROAD LEADING STRAIGHT TO WESTERN AREAS MINE TAXI RANK, DROP OFF AND LOAD AND RETURN THE SAME ROUTE
- 7.1.1.1 BEKKERSDAL MAIN TAXI RANK KHOMO-EA-HLABA (Origin), LENASIA & BARA MAIN TAXI RANK (STATRADE ROUTE MALL) (Destination) - GPWRDMGWTS0521(1000141001H200050390)FROM BEKKERSDAL MAIN RANK, RIGHT INTO KHOMO-EA-HLABA STREET, LOAD, THEN TURN LEFT INTO R28, THEN TURN LEFT INTO N12 LEADING TO JOHANNESBURG, THEN TURN RIGHT INTO R558 LEADING TO LENASIA, THEN TURN LEFT AND PROCEED OVER THE RAILWAY CROSSING, PROCEED TO MAIN RANK TRADE ROUTE MALL, DROP OFF, THEN BACK TO N12 LEADING TO JOHANNESBURG, THEN TURN LEFT INTO OLD POTCHEFSTROOM ROAD, STRAIGHT, PASS PROTEA GARDENS MALL, DROP OFF, PROCEED TO MOROKA POLICE STATION, DROP OFF ALONG THE ROAD, PROCEED TO PIMVILLE, DROP OFF, PROCEED TO BARAGWANATH TAXI RANK, DROP OFF AND LOAD AND RETURN THE SAME ROUTE.
- 7.1.1.1 BEKKERSDAL MAIN TAXI RANK KHOMO-EA-HLABA (Origin), COOKE 1, 2,3 & DOORNKOP MINE TAXI RANK (Destination) - GPWRDMGWTS0530(1000141001HA10050389)FROM BEKKERSDAL MAIN RANK, LOAD, TURN LEFT INTO KHOMO-EA-HLABA STREET, TURN LEFT INTO PANYA-PANYA STREET, THEN PROCEED TOWARDS THE NORTH-WEST, EXIT INTO THE ROAD BETWEEN R28 & R559, THEN TURN RIGHT INTO COOKE 2 MINE RANK, DROP OFF AND LOAD, PROCEED TO COOKE 3 MINE RANK, DROP OFF AND LOAD,PROCEED TO COOKE 1 MINE RANK, DROP OFF AND LOAD,RETURN BACK TO R559, PROCEED AND TURN LEFT INTO R558, PROCEED AND RETURN THE SAME ROUTE TO BEKKERSDAL
- 7.1.1.1 BEKKERSDAL MAIN TAXI RANK KHOMO-EA-HLABA (Origin), LERATON HOSPITAL TAXI RANK (Destination) -GPWRDMGWTS0531(1000141001H910050388)FROM BEKKERSDAL MAIN RANK, LOAD, TURN LEFT INTO KHOMO-EA-HLABA STREET, TURN LEFT INTO PANYA-PANYA STREET, PROCEED TO THE NORTH WEST EXIT, TURN RIGHT INTO THE ROAD BETWEEN R28 & R558, THEN STRAIGHT AND TURN LEFT INTO R559. THEN STRAIGHT AND PASS A FOURWAY STOP, AND LEFT INTO LERATONG HOSPITAL MAIN TAXI RANK, DROP OFF AND LOAD. AND RETURN SAME ROUTE

- 7.1.1.1 BEKKERSDAL MAIN TAXI RANK KHOMO-EA-HLABA (Origin), VENTERSPOST AND TOWNSHIP PICK UP POINT NEXT TO POST OFFICE (Destination) - GPWRDMGWTS0532(1000141001H100050387)FROM BEKKERSDAL MAIN RANK, LOAD, TURN LEFT INTO KHOMO-EA-HLABA STREET, PROCEED STRAIGHT AND PASS THE R28, TURN RIGHT INTO A ROAD LEADING TO VENTERSPOST, PROCEED AND DROP OFF AT STOP SIGN, TURN RIGHT INTO VENTERSPOST PRIVATE ROAD, PROCEED AND ENTER VENTERSPOST TOWNSHIP TEMPORARY TAXI RANK NEXT TO POST OFFICE, DROP OFF AND LOAD. RETURN BACK THE SAME ROUTE
- 7.1.1.1 BEKKERSDAL MAIN TAXI RANK KHOMO-EA-HLABA (Origin), ELISBURG MINE TAXI RANK (Destination) -GPWRDMGWTS0537(1000141001GW00050386)FROM BEKKERSDAL MAIN RANK, LOAD, TURN LEFT INTO KHOMO-EA-HLABA STREET, PROCEED AND TURN LEFT INTO R28,TURN RIGHT INTO N12, PROCEED STRAIGHT UNTIL TURNING RIGHT INTO ROAD PASSING HILLSHAVEN, TURN LEFT INTO ROAD LEADING TO ELISBURG MINE TAXI RANK, DROP OFF AND LOAD AND RETURN BACK TO BEKKERSDAL PASS WESTONARIA
- 7.1.1.1 BEKKERSDAL MAIN TAXI RANK KHOMO-EA-HLABA (Origin), CARLETONVILLE MAIN TAXI RANK (Destination) -GPWRDMGWTS0535(10001410000M10050385)FROM BEKKERSDAL MAIN RANK, LOAD, TURN LEFT INTO KHOMO-EA-HLABA STREET, PROCEED AND TURN LEFT INTO R28, PROCEED TILL FOUR-WAY STOP (JHB-POTCH), TURN RIGHT INTO N12 WEST, PROCEED AND TURN RIGHT INTO R501, PROCEED UNTIL FOUR-WAY STOP, TURN RIGHT INTO ADNEW STREET, PROCEED OVER RAILWAY LINE INTO AGATE STREET, PROCEED ACROSS ANNAN ROAD, PROCEED INTO ONXY AVENUE, THEN TURN LEFT INTO CARLETONVILLE TAXI RANK, DROP OFF AND LOAD AND BACK THE SAME ROUTE
- 7.1.1.1 BEKKERSDAL MAIN TAXI RANK KHOMO-EA-HLABA (Origin), KLOOF MINE TAXI RANK (Destination) -GWRDMGWTS0536(1000141001GX00050384)FROM BEKKERSDAL MAIN RANK, LOAD, TURN LEFT INTO KHOMO-EA-HLABA STREET, PROCEED AND TURN LEFT INTO R28, TURN RIGHT INTO N12, THEN TURN LEFT INTO ROAD PASSING GLENHARVIE, THEN TURN LEFT INTO PRIVATE ROAD LEADING STRAIGHT TO KLOOF MINE TAXI RANK, DROP OFF AND LOAD AND RETURN BACK SAME ROUTE
- 7.1.1.1 BEKKERSDAL MAIN TAXI RANK KHOMO-EA-HLABA (Origin), LIBANON MINE TAXI RANK (Destination) -GPWRDMGWTS0534(1000141001GZ00050383)FROM BEKEKRSDAL MAIN RANK, LOAD, TURN LEFT INTO KHOMO-EA-HLABA STREET, PROCEED AND TURN LEFT INTO R28, TURN RIGHT INTO VANDERBIJL STREET, TURN LEFT AND PROCEED OVER RAILWAY LINE, TURN RIGHT INTO BRIDGES STREET, THEN PROCEED STRAIGHT TO LIBANON MINE TAXI RANK, DROP OFF AND LOAD RETURN USING SAME ROUTE BACK TO BEKKERSDAL
- 7.1.1.1 BEKKERSDAL MAIN TAXI RANK KHOMO-EA-HLABA (Origin), LEEUDOORN MINE TAXI RANK (Destination) -GPWRDMGWTS0533(1000141001GY00050382)FROM BEKKERSDAL MAIN RANK, LOAD, TURN LEFT INTO KHOMO-EA-HLABA STREET, PROCEED AND TURN LEFT INTO R28, THEN TURN RIGHT INTO N12, TURN LEFT INTO PRIVATE ROAD PASSING GLENHARVIE, THEN TURN RIGHT INTO LEEUDORN MINE TAXI RANK, DROP OFF AND LOAD. AND RETURN SAME ROUTE
- 7.1.1.2 WESTONARIA MAIN TAXI RANK (DAVIES STREET) (Origin), WESTERN AREAS MINE MAIN TAXI RANK (Destination) - GPWRDMGWTS0508(1000141001GV00050381)FROM WESTONARIA DAVIES STREET RANK, LOAD, PROCEED INTO PRESIDENT STREET, PROCEED INTO VAN RIEBECK STREET, PROCEED INTO NEPTUNUS STREET, THEN TURN RIGHT INTO R28, PROCEED AND TURN LEFT INTO N12, THEN TURN RIGHT INTO A PRIVATE ROAD LEADING STRAIGHT TO WESTERN AREAS MINE TAXI RANK, DROP OFF AND LOAD AND RETURN THE SAME ROUTE.
- 7.1.1.2 BEKKERSDAL MAIN TAXI RANK KHOMO-EA-HLABA (Origin), ELISBURG MINE TAXI RANK (Destination) -GPWRDMGWTS0518(1000141001GW00050379)FROM BEKKERSDAL MAIN RANK INTO KHOMO-EA-HLABA STREET, LOAD; PROCEED TO R28 ROAD, TURN LEFT INTO R28, THEN PROCEED STRAIGHT AND CROSS THE FOUR WAY STOP, DROP OFF AND PICK UP, THEN TURN RIGHT INTO A ROAD WHICH PASSES HILLSHAVEN, THEN TURN LEFT INTO A ROAD LEADING TOWARD THE MINE AND TURN LEFT INTO A PRIVATE MINE ROAD LEADING TO ELISBURG MINE RANK AND RETURN THE SAME ROUTE
- 7.1.1.2 BEKKERSDAL MAIN TAXI RANK KHOMO-EA-HLABA (Origin), POORTJIE MAIN TAXI RANK (Destination) -GPWRDMGWTS0516(1000141001H000050380)FROM BEKKERSDAL MAIN RANK KHOMO-EA-HLABA STREET, LOAD, TURN LEFT INTO R28, PROCEED PAST SIMUNYE SETTLEMENT, PROCEED PASS FOUR WAY STOP, PROCEED ALONG R28 TO ENGEN GARAGE, DROP OFF AND PICK UP, THEN PROCEED STRAIGHT ALONG A

ROAD LEADING TO VEREENIGING THEN TURN LEFT INTO A ROAD LEADING TO POORTJIE TAXI RANK, DROP OFF AND LOAD AND RETURN THE SAME ROUTE.

- 7.1.1.2 BEKKERSDAL MAIN TAXI RANK KHOMO-EA-HLABA (Origin), CARLETONVILLE MAIN TAXI RANK (Destination) -GPWRDMGWTS0529(10001410000M10050393)FROM BEKKERSDAL TAXI RANK ON KHOMO-EA-HLABA STREET, LOAD, TURN LEFT INTO R28, PROCEED PAST SIMUNYE SETTLEMENT UNTIL FOURWAY STOP (JOHANNESBURG-POTCHEFSTROOM). TURN RIGHT INTO N12 WEST, PROCEED AND TURN RIGHT INTO R501, PROCEED TO COROBRICK, DROP OFF, PROCEED TO EAST-DRIEFONTEIN ROAD, DROP OFF, PROCEED TO WEST-DRIEFONTEIN ROAD, DROP OFF, PROCEED TO FOURWAY STOP, TURN RIGHT INTO AGNEW ROAD, PROCEED OVER RAILWAY LINE INTO AGATE STREET, PROCEED PASS ANNAN ROAD, THEN TURN INTO ONXY AVENUE, AND THEN TURN LEFT INTO CARLETONVILLE TAXI RANK, DROP OFF AND LOAD AND BACK THE SAME ROUTE
- 7.1.1.2 BEKKERSDAL MAIN TAXI RANK KHOMO-EA-HLABA (Origin), JOHANNESBURG WANDERES MAIN RANK (Destination) - GPWRDMGWTS0524(1000141001H600050394)FROM BEKKERSDAL TAXI RANK, LOAD, PROCEED INTO KHOMO-EA-HLABA STREET, PROCEED PASS BEKKERSDAL WEST CLINIC UNTIL STOP SIGN, TURN RIGHT INTO R28. AT THE FOUR-WAY STOP, TURN LEFT INTO N12, PROCEED PASS ZUURBEKOM GARAGE, DROP OFF AND PICK UP, PROCEED TO LENZ N12 ROBOT, DROP OFF ALONG THE ROAD, PROCEED PASS THE SOWETO TURN-OFF, PROCEED ON N12, TURN LEFT INTO M2 EAST AND THEN TURN INTO RISSIK STREET. TURN RIGHT INTO BREE STREET AND THEN TURN LEFT INTO WANDERERS STREET, PROCEED AND ENTER WANDERES TAXI RANK. DROP OFF AND LOAD AND BACK THE SAME ROUTE.
- 7.1.1.2 BEKKERSDAL MAIN TAXI RANK KHOMO-EA-HLABA (Origin), MACHAENENG TAXI RANK (Destination) -GPWRDMGWTS0547(1000141001H800050395)FROM BEKKERSDAL TAXI RANK, LOAD, TURN LEFT INTO KHOMO-EA-HLABA STREET, PROCEED AND TURN LEFT INTO R28 TO VEREENIGING, PROCEED AND PASS THE JHB-POTCH FOUR-WAY STOP. PROCEED ON R28 AND TURN LEFT INTO GOLDEN HIGHWAY, AND TURN RIGHT INTO EVATON. COLLECT HAWKERS FROM THE FOLLOWING ADDRESS – 293 AVENDAL RD, 276 BATES ROAD, 293 WEST ROAD, 380 AVONDAL ROAD, 277 AVONDAL RD BACK THE SAME ROUTE
- 7.1.1.2 WESTONARIA MAIN TAXI RANK (DAVIES STREET) (Origin), LEEUDOORN MINE TAXI RANK (Destination) -GPWRDMGWTS0512(1000VO1001GY00050399)FROM WESTONARIA DAVIES STREET MAIN RANK, LOAD, TURN LEFT INTO PRESIDENT STEIN STREET, PROCEED AND TURN RIGHT INTO VAN BIEBEEK STREET, TURN RIGHT INTO JAN BLIGNAUT ROAD, PROCEED AND JOIN N12 LEADING TO POTCEFSTROOM, THEN TURN LEFT INTO A PRIVATE ROAD, DROP OFF AND LOAD, PROCEED PASS GLENHARVIE, THEN TURN RIGHT INTO A PRIVATE ROAD LEADING TO LEEUDORN MINE TAXI RANK, DROP OFF AND LOAD AND RETURN THE SAME ROUTE
- 7.1.1.2 BEKKERSDAL MAIN TAXI RANK KHOMO-EA-HLABA (Origin), RANDFONTEIN STATION MAIN TAXI RANK (Destination) - GPWRDMGWTS0525(1000141001G110050398)FROM KHOMO-EA-HLABA STREET, LOAD, TURN RIGHT INTO R28 TO RANDFONTEIN, PROCEED TO PELZVALLEY ROAD, DROP OFF AND PICK UP ALONG THE ROAD, PROCEED TO SEGAETSHO ROAD, DROP OFF AND PICK UP, PROCEED TO NGQONYELA STREET, DROP OFF AND PICK UP, PROCEED TO FOUR WAY STOP, DROP OFF, PROCEED TO RANDFONTEIN MAIN REEF ROAD, TURN LEFT INTO TWEEDE STREET, AND TURN RIGHT INTO VILLAGE STREET, DROP OFF, PROCEED TO SUTHERLAND STREET, TURN LEFT AND ENTER RANDFONTEIN STATION MAIN TAXI RANK, DROP OFF AND LOAD AND RETURN SAME ROUTE.
- 7.1.1.2 WESTONARIA MAIN TAXI RANK (FORGES STREET) (Origin), RANDFONTEIN STATION MAIN TAXI RANK (Destination) - GPWRDMGWTS0501(1001GT1001G110050397)FROM WESTONARIA FORBES STREET MAIN TAXI RANK, LOAD, PROCEED INTO FORBES STREET, PROCEED INTO BOTHA STREET, PROCEED TO EDWARD STREET, PROCEED INTO R28, DROP-OFF AND LOAD NEXT TO SEGAETSHO ROAD, PROCEED TO NGQONYELA STREET, DROP -OFF AND PICK UP, PROCEED TO FOUR WAYS STOP, DROP OFF, PROCEED TO RANDFONTEIN MAIN REEF ROAD AND THEN TURN LEFT INTO TWEEDE STREET, TURN RIGHT INTO VILLAGE STREET, DROP OFF, PROCEED TO SUTHERLAND STREET, TURN RIGHT INTO RANDFONTEIN STATION MAIN TAXI RANK, DROP OFF AND LOAD. RETURN THE SAME ROUTE
- 7.1.1.2 BEKKERSDAL MAIN TAXI RANK KHOMO-EA-HLABA (Origin), KLOOF MINE TAXI RANK (Destination) -GPWRDMGWTS0519(1001H51001GX00050378)FROM BEKKERSDAL MAIN RANK INTO KHOMO-EA-HLABA STREET, LOAD, TURN LEFT INTO R28, PROCEED PAST SIMUNYE SETTLEMENT INTO FOURWAY STOP, THEN TURN RIGHT INTO N12, PROCEED TILL PROTEA, DROP OFF AND LOAD ALONG THE ROAD, PROCEED TILL LIBANON PRIVATE ROAD, DROP OFF AND PICK UP ALONG THE ROAD, PROCEED AND TURN LEFT INTO GLENHARVIE PRIVATE ROAD, PROCEED AND TURN LEFT INTO BARNSKLOOF DRIVE, DROP OFF AND PICK UP NEXT TO TOTAL GARAGE, PROCEED AND DROP OFF ALONG THE ROAD TILL STOP SIGN, THEN TURN LEFT INTO WATERSKLOOF STREET, PROCEED PASSING FOUR-WAY STOP, TURN RIGHT INTO BLOMSKLOOF STREET, DROP OFF AND PICK UP AT SPAR, PROCEED AND TURN RIGHT INTO DEVILLIERS KLOOF STREET,

DROP OFF AND PICK UP TILL T-JUNCTION, TURN LEFT INTO PROTEA STREET, PROCEED AND DROP OFF/PICK UP TILL PINE STREET AND RETURN THE SAME ROUTE, TURN LEFT INTO GLENHARVIE/KLOOF PRIVATE ROAD, PROCEED PASS KLOOF MINE OFFICES, DROP OFF AND PICK UP ALONG THE ROAD, PROCEED TO THREE WAY STOP AND TURN LEFT INTO KLOOF MINE TAXI RANK, DROP OFF AND LOAD AND BACK THE SAME ROUTE.

- 7.1.1.3 BEKKERSDAL MAIN TAXI RANK KHOMO-EA-HLABA (Origin), POORTJIE MAIN TAXI RANK (Destination) -GWRDMGWTS0539(1001H51001H000050377)FROM BEKKERSDAL KHOMO-EA-HLABA TAXI RANK, LOAD, TURN LEFT INTO KHOMO-EA-HLABA STREET, PROCEED AND TURN LEFT INTO R28, PROCEED PASS FOURWAY STOP (JHB-POTCH), PROCEED ON R28 AND ENTER POORTJIE MAIN TAXI RANK, DROP OFF AND LOAD AND BACK USING SAME ROUTE TO BEKKERSDAL VIA WESTONARIA
- 7.1.1.3 BEKKERSDAL MAIN TAXI RANK KHOMO-EA-HLABA (Origin), LIBANON MINE TAXI RANK (Destination) -GPWRDMGWTS0513(1001H51001GZ00050376)FROM BEKEKRSDAL MAIN RANK, LOAD, TURN LEFT INTO KHOMO-EA-HLABA STREET, PROCEED TO R28 ROAD, TURN LEFT INTO R28, TURN RIGHT INTO VANDERBIJL STREET, TURN LEFT AND PROCEED OVER THE RAIL-WAY CROSSING, THEN TURN RIGHT AND LEFT THEN PROCEED STRAIGHT AND TURN RIGHT INTO BRIDGES STREET, PROCEED STRAIGHT TO LIBANON MINE TAXI RANK, DROP OFF AND LOAD RETURN USING SAME ROUTE BACK TO BEKKERSDAL
- 7.1.1.3 BEKKERSDAL MAIN TAXI RANK KHOMO-EA-HLABA (Origin), LEEUDOORN MINE TAXI RANK (Destination) -GPWRDMGWTS0511(1001H51001GY00051613)FROM BEKKERSDAL MAIN TAXI RANK, LOAD, TURN RIGHT INTO KHOMO-EA-HLABA STREET, PROCEED TO R28 ROAD, TURN LEFT INTO R28, THEN TURN RIGHT INTO N12, LEADING TO POTCHEFSTROOM, THEN TURN LEFT INTO A PRIVATE ROAD, DROP OFF AND LOAD, PROCEED PASS GLENHARVIE, THEN TURN RIGHT INTO A PRIVATE ROAD LEADING TO LEEUDORN MINE TAXI RANK DROP OFF AND LOAD AND RETURN THE SAME ROUTE.
- 7.1.1.3 WESTONARIA MAIN TAXI RANK (DAVIES STREET) (Origin), LIBANON MINE TAXI RANK (Destination) -GPWRDMGWTS0514(1000VO1001GZ00051614)FROM WESTONARIA DAVIES STREET TAXI RANK, LOAD, TURN LEFT INTO PRESIDENT STYN STREET, TURN RIGHT INTO BOTHA STREET WHICH JOINS BRIDGES STREET, THEN PROCEED STRAIGHT TO LIBANON MINE TAXI RANK. DROP OFF AND LOAD. AND RETURN THE SAME ROUTE
- 7.1.1.3 WESTONARIA MAIN TAXI RANK (DAVIES STREET) (Origin), CARLETONVILLE MAIN TAXI RANK (Destination) -GPWRDMGWTS0528(1000VO10000M10051617)FROM DAVIES STREET TAXI RANK, LOAD, PROCEED INTO ALLEN STREET, TURN RIGHT INTO BOTHA STREET, TURN LEFT INTO LIBANON GOLD MINE PRIVATE ROAD, THEN TURN RIGHT INTO N12 (JOHANNESBURG-POTCHEFSTROOM ROAD), THEN TURN RIGHT INTO R501, PROCEED PASS COROBRICK, DROP OFF, PROCEED TO EAST-DRIEFONTEIN ROAD, DROP OFF, PROCEED TO WEST-DRIEFONTEIN ROAD, DROP OFF, PROCEED TO FOUR WAY STOP, TURN INTO AGNEW STREET, PROCEED OVER RAILWAY LINE INTO AGATE STREET,PROCEED PASS ANNAN ROAD, THEN TURN INTO ONYX AVENUE, THEN TURN LEFT INTO CARLETONVILLE TAXI RANK, DROP OFF AND LOAD. AND BACK SAME ROUTE.

- 1) AOGPGP0117069 2) ML MANZIE 4808070169083 5
- 3) 8695 ZWEKAZI STREET, KAGISO 2, KRUGERSDORP, 1754 KRUGERSDORP & DISTRICT TAXI UNION
 5) 1 x 13 (Seating)

Gazette Number: GPGWR148 (24 Jun 2015)

- 4) not available New OL
- 6)
- 7.1.) Proposed List of Routes
- 7.1.1.) Minibus taxi-type service
- 7.1.1.1. KRUGERSDORP MAIN TAXI RANK (LUIPAARD STREET) (Origin), MAGALIESBURG MAIN TAXI RANK (Destination) -GPWRDMKRUDITU0806(1000CF1001GK00050268)FROM LUIPAARD STREET MAIN TAXI RANK, TURN LEFT INTO LUIPAARD STREET INTO INDUSTRIA STREET, TURN LEFT INTO R24 PROCEED TO TARLTON, DROP OFF AND LOAD, PROCEED TO ORIENT, DROP OFF AND LOAD, PROCEED TO MAGALIESBURG TAXI RANK.

RETURN SAME ON ROUTE

7.1.1.2. KRUGERSDORP STATION MAIN TAXI RANK (Origin), RANDFONTEIN STATION MAIN TAXI RANK (Destination) -GPWRDMKRUDITU0803(1000CE1001G110050267)FROM KRUGERSDORP STATION TAXI RANK, TURN RIGHT INTO GEORGE NORTON STREET, TURN RIGHT INTO KRUGER STREET AND LEFT INTO MONUMENT STREET, TURN RIGHT INTO R28, DROP OFF AND LOAD AT LINDELANI, PROCEED TO ROAD HOUSE, DROP OFF AND LOAD PROCEED TO DELMAS MILLING COMPANY, DROP OFF AND LOAD, RIGHT INTO CEMETERY STREET,TURN LEFT INTO RAILWAY STREET PROCEED TO RANDFONTEIN STATION TAXI RANK AND

BACK THE SAME ROUTE TO KRUGERSDORP STATION TAXI RANK.

- 7.1.1.3. KRUGERSDORP MAIN TAXI RANK (Pretoria Street) (Origin), WESTGATE SHOPPING MALL MAIN TAXI RANK (Destination) - GPWRDMKRUDITU0813(1000CD1001GC10050266)FROM KRUGERSDORP MAIN TAXI RANK, TURN LEFT INTO PRETORIA STREET, LEFT INTO MARKET STREET, LEFT INTO R28, RIGHT INTO VOORTREKKERS STREET, PROCEED AND PASS ANTHOS CENTRE, DROP OFF AND LOAD, PROCEED TO MONUMENT MALL, DROP OFF AND LOAD, PROCEED TO WITPOORTJIE STATION, DROP OFF AND LOAD, PROCEED TO WILROGATE, DROP OFF, TURN RIGHT INTO RUHAMAH DRIVE, TURN LEFT INTO BONY-DOONE STREET, TURN LEFT INTO WESTGATE TAXI RANK AND BACK SAME ROUTE.
- 7.1.1.4. KAGISO EXT. 12 TEMPORARY ALLOCATED TAXI RANK (Origin), LUIPAARDSVLEI STATION MAIN TAXI RANK (Destination) - GPWRDMKRUDITU0801(1001GF1000CV00050265)FROM KAGISO EXT.12 TEMPORARY ALLOCATED TAXI RANK, TURN RIGHT INTO GEBA STREET, PROCEED AND PASS MAIN REEF ROAD, LOAD AND OFFLOAD, PROCEED AND TURN LEFT INTO SEBENZISA DRIVE, PROCEED AND TURN RIGHT INTO KAGISO AVENUE, PROCEED TO KAGISO 1, TURN RIGHT INTO DASTILE STREET, PROCEED AND TURN LEFT INTO AINSLIE AVENUE, PROCEED AND TURN LEFT INTO MACLEAN STREET, PROCEE AND TURN RIGHT INTO TUDOR ROAD, PROCEED AND TURN LEFT INTO STATION ROAD, PROCEED AND TURN RIGHT INTO WINSOR ROAD, PROCEED AND TURN MAIN REEF ROAD, PROCEE AND TURN RIGHT INTO WINSOR ROAD, PROCEED AND TURN MAIN REEF ROAD, PROCEE AND TURN RIGHT INTO BARRAT ROAD, PROCEED AND TURN RIGHT INTO THE LUIPAARDSVLEI STATION MAIN TAXI RANK.

DROP OFF AND PICK UP ALONG THE ROUTE.

RETURN ROUTE THE SAME UNTIL SEBENZISA DRIVE:

TURN RIGHT INTO SEBENZISA DRIVE, PROCEED TO RIVERSIDE, TURN LEFT INTO MOOROSI STREET, PROCEED AND TURN LEFT INTO THEMBA DRIVE, PROCEED AND TURN RIGHT INTO KAGISO AVENUE, PROCEED PASS KAGISO MALL, PROCEED AND PASS OLD RANDFONTEIN ROAD, PROCEED AND PASS KAGISO EXT 9, PROCEED INTO SAN PIPER STREET, PROCEED AND TURN LEFT INTO GEBA STREET, PROCEED AND TURN RIGHT INTO KAGISO EXT. 12 TEMPORARY ALLOCATED TAXI RANK

7.1.1.5. KAGISO EXT. 12 TEMPORARY ALLOCATED TAXI RANK (Origin), BOLITONIA MILL STREET DROP OFF POINT (Destination) - GPWRDMKRUDITU0811(1001GF1001GJ00050264)FROM KAGISO EXT. 12 TEMPORARY ALLOCATED TAXI RANK, TURN RIGHT INTO GEBA STREET, PROCEED AND PASS MAIN REEF ROAD, LOAD AND OFFLOAD, PROCEED AND TURN LEFT INTO SEBENZISA DRIVE, PROCEED AND TURN RIGHT INTO KAGISO AVENUE, PROCEED TO KAGISO 1, TURN RIGHT INTO DASTILE STREET, PROCEED AND TURN LEFT INTO AINSLIE AVE, PROCEED AND TURN LEFT INTO MACLEAN STREET, PROCEED AND TURN RIGHT INTO TUDOR ROAD, PROCEED AND TURN LEFT INTO STATION ROAD, PROCEED AND TURN RIGHT INTO WINSOR ROAD, PROCEED AND TURN RIGHT R28 PAARDEKRAAL ROAD, TURN LEFT LUIPAARD STREET, PROCEED AND TURN LEFT INTO MILL STREET DROP OFF POINT,

RETURN TO PRETORIA STREET MAIN TAXI RANK: USING THE FOLLOWING ROUTE: FROM MILL STREET TURN RIGHT TURN RIGHT INTO LUIPAARD STREET, PROCEED AND TURN LEFT INTO KRUGER STREET, TURN LEFT INTO PETORIA STREET, RIGHT INTO THE PRETORIA STREET MAIN RANK. 7.1.1.6. KAGISO EXT. 12 TEMPORARY ALLOCATED TAXI RANK (Origin), KRUGERSDORP KEY-WEST SHOPPING CENTER MAIN TAXI RANK (Destination) - GPWRDMKRUDITU0809(1001GF1000CG00050263)FROM KAGISO EXT. 12 TEMPORARY ALLOCATED TAXI RANK, TURN RIGHT INTO GEBA STREET, PROCEED AND PASS MAIN REEF ROAD, LOAD AND OFFLOAD, PROCEED AND TURN LEFT INTO SEBENZISA DRIVE, PROCEED AND TURN RIGHT INTO KAGISO AVENUE, PROCEED TO KAGISO 1, TURN RIGHT INTO DASTILE STREET, PROCEED AND TURN RIGHT INTO KAGISO AVENUE, PROCEED AND TURN LEFT INTO MACLEAN STREET, PROCEED AND TURN RIGHT INTO TUDOR ROAD, PROCEED AND TURN LEFT INTO MACLEAN STREET, PROCEED AND TURN RIGHT INTO TUDOR ROAD, PROCEED AND TURN LEFT INTO MAIN REEF ROAD, PROCEED AND TURN RIGHT INTO WINSOR ROAD, PROCEED AND TURN LEFT INTO MAIN REEF ROAD, PROCEED AND TURN RIGHT INTO BARRAT ROAD, TURN LEFT RESNICK STREET, PROCEED AND TURN LEFT INTO VOORTREKKER ROAD, PASS MONUMENT MALL, PROCEED AND PASS ATHOS CENTER, PROCEED INTO VILJOEN STREET, TURN RIGHT INTO CECIL KNIGHT STREET, PROCEED AND TURN RIGHT INTO RANT-EN-DAL SHOPPING COMPLEX AT CNR ROBERT BROOM DRIVE AND CECIL KNIGHT STREETS, DROP OFF, TURN LEFT AND RETURN TO CECIL KNIGHT STREET, PASS VILJOEN STREET, PROCEED AND TURN LEFT INTO KEY-WEST SHOPPING CENTER TAXI RANK.

PICK UP AND DROP OFF ALONG THE ROUTE.

7.1.1.7. KAGISO EXT. 12 TEMPORARY ALLOCATED TAXI RANK (Origin), KRUGERSDORP MAIN TAXI RANK (Pretoria Street) (Destination) - GPWRDMKRUDITU0802(1001GF1000CD00050262)FROM KAGISO EXT. 12 TEMPORARY ALLOCATED TAXI RANK, TURN RIGHT INTO GEBA STREET, PROCEED AND PASS MAIN REEF ROAD, LOAD AND OFFLOAD, PROCEED AND TURN LEFT INTO SEBENZISA DRIVE, PROCEED AND TURN RIGHT INTO KAGISO AVENUE, PROCEED TO KAGISO 1, TURN RIGHT INTO DASTILE STREET, PROCEED AND TURN LEFT INTO AINSLIE AVE, PROCEED AND TURN LEFT INTO MACLEAN STREET, PROCEED AND TURN RIGHT INTO TUDOR ROAD, PROCEED AND TURN LEFT INTO STATION ROAD, PROCEED AND TURN RIGHT INTO RET, PROCEED AND TURN STREET, TURN RIGHT INTO FOUNTAIN STREET, PROCEED AND TURN RIGHT INTO PRETORIA STREET, PROCEED AND TURN RIGHT INTO FOUNTAIN STREET, PROCEED AND TURN RIGHT INTO PRETORIA STREET, PROCEED AND TURN RIGHT INTO FOUNTAIN STREET, PROCEED AND TURN RIGHT INTO PRETORIA STREET, PROCEED AND TURN RIGHT INTO FOUNTAIN STREET, PROCEED AND TURN RIGHT INTO PRETORIA STREET, PROCEED AND TURN RIGHT INTO FOUNTAIN STREET, PROCEED AND TURN RIGHT INTO PRETORIA STREET, PROCEED AND TURN RIGHT INTO FOUNTAIN STREET, PROCEED AND TURN RIGHT INTO PRETORIA STREET, PROCEED AND TURN RIGHT INTO FOUNTAIN STREET, PROCEED AND TURN RIGHT INTO PRETORIA STREET, PROCEED AND TURN RIGHT INTO PRETORIA STREET, PROCEED AND TURN RIGHT INTO PRETORIA STREET, PROCEED AND TURN RIGHT INTO FOUNTAIN STREET, PROCEED AND TURN RIGHT INTO PRETORIA STREET, PROCEED AND TURN RIGHT INTO PRETORIA STREET, PROCEED AND TURN RIGHT INTO PRETORIA STREET, PROCEED AND ENTER THE KRUGERSDORP PRETORIA STREET MAIN TAXI RANK.

ALTENATIVE ROUTE:

FROM CNR SEBENZISA AND KAGISO DRIVE MINI RANK, TURN LEFT INTO SEBENZISA DRIVE, PROCEED AND PASS KAGISO AVENUE, PROCEED AND TURN LEFT INTO MOOROSI STREET, PROCEED AND TURN LEFT INTO THEMBA DRIVE, PROCEED AND TURN LEFT INTO KAGISO AVENUE, PROCEED AND TURN LEFT INTO OTLEGA DRIVE, PROCEED AND TURN RIGHT INTO K13, PROCEED INTO PAARDEKRAAL DRIVE R28, PROCEED AND TURN LEFT INTO LUIPAARD STREET, PROCEED AND TURN RIGHT INTO MARKET STREET, PROCEED AND TURN LEFT INTO COMMISSIONER STREET, PROCEED AND TURN RIGHT INTO FOUNTAIN STREET, PROCEED AND TURN RIGHT INTO FOUNTAIN STREET, PROCEED AND TURN RIGHT INTO PRETORIA STREET, PROCEED AND TURN RIGHT INTO FOUNTAIN STREET, PROCEED AND ENTER THE KRUGERSDORP PRETORIA STREET MAIN TAXI RANK.

- 7.1.1.8. KAGISO EXT. 12 TEMPORARY ALLOCATED TAXI RANK (Origin), MONUMENT ATHOS CENTER TEMPORARY TAXI RANK (Destination) - GPWRDMKRUDITU0815(1001GF1001GL00050261)FROM KAGISO EXT. 12 TEMPORARY ALLOCATED TAXI RANK, TURN RIGHT INTO GEBA STREET, PROCEED AND CROSS MAIN REEF ROAD, LOAD AND PROCEED AND TURN LEFT INTO SEBENZISA DRIVE, PROCEED AND TURN RIGHT INTO KAGISO AVENUE, PROCEED TO KAGISO 1, TURN RIGHT INTO DASTILE STREET, PROCEED AND TURN LEFT INTO AINSLIE AVE, PROCEED AND TURN LEFT INTO MACLEAN STREET, PROCEED AND TURN RIGHT INTO TUDOR ROAD, PROCEED AND TURN LEFT INTO STATION ROAD, PROCEED AND TURN RIGHT INTO TUDOR ROAD, PROCEED AND TURN LEFT INTO STATION ROAD, PROCEED AND TURN RIGHT INTO WINSOR ROAD, PROCEED AND TURN LEFT MAIN REEF ROAD, PROCEED AND TURN RIGHT INTO BARRAT ROAD, TURN LEFT RESNICK STREET, PROCEED AND TURN LEFT INTO VOORTREKKER ROAD, PROCEED AND TURN RIGHT INTO ATHOS CENTER TEMPORARY ALLOCATED TAXI RANK.RETURN USING SAME ROUTE.
- 7.1.1.9. KRUGERSDORP MAIN TAXI RANK (LUIPAARD STREET) (Origin), KROMDRAAI TEMPORARY ALLOCATED TAXI RANK (Destination) - GPWRDMKRUDITU0832(1000CF1001GP00050279)FROM KRUGERSDORP MAIN TAXI RANK, LOAD, TURN RIGHT INTO FOUNTAIN STREET, TURN RIGHT INTO FOURTH STREET, TURN LEFT INTO ROBERT BROOM STREET, AND TURN RIGHT INTO R563 TO STERKFONTEIN, DROP OFF AND LOAD, PROCEED AND TURN RIGHT INTO KROMDRAAI ROAD, PROCEED INTO KROMDRAAI TEMPORARY ALLOCATED TAXI RANK. DROP OFF AND LOAD. RETURN BACK USING SAME ROUTE.
- 7.1.1.1 KRUGERSDORP MAIN TAXI RANK (LUIPAARD STREET) (Origin), HEKPOORT TEMPORARY ALLOCATED TAXI RANK (Destination) - GPWRDMKRUDITU0834(1000CF1001GR00050280)FROM KRUGERSDORP MAIN TAXI RANK, LOAD, TURN RIGHT INTO FOUNTAIN STREET, TURN RIGHT INTO FOURTH STREET, TURN LEFT INTO ROBERT BROOM STREET, AND TURN RIGHT INTO R563 TO STERKFONTEIN, DROP OFF AND LOAD, PROCEED TO T-JUNCTION TURN RIGHT INTO R560, PROCEED TO SHAMBECK, DROP OFF AND LOAD, MAKE A U-TURN AND PROCEED WITH R560 TO HEKPOORT TEMPORARY ALLOCATED TAXI RANK. DROP OFF AND LOAD
- 7.1.1.1 KRUGERSDORP MAIN TAXI RANK (Pretoria Street) (Origin), TSHEPISONG TEMPORARY ALLOCATED TAXI RANK (Destination) GPWRDMKRUDITU0828(1000CD1001GN00050281)KRUGERSDORP MAIN TAXI RANK, TURN LEFT INTO PRETORIA STREET, PROCEED AND TURN RIGHT INTO PARDEKRAAL DRIVE AND LEFT INTO WINDSOR ROAD PROCEED AND TURN RIGHT INTO STATION ROAD, TURN RIGHT INTO TUDOR ROAD, LEFT INTO

MCLEAN STREET PROCEED AND TURN RIGHT INTO ADCOCK (R558), PROCEED AND TURN RIGHT INTO LERATONG MAIN TAXI RANK, DROP OFF AND TURN RIGHT INTO ADCOCK (R558), PROCEED INTO IMPALA ROAD (R558) TURN RIGHT AT THE SECOND TURN OFF INTO TSHEPISONG, DROP OFF AND LOAD, PROCEED TO EBUMNANDINI, DROP OFF AND LOAD, PROCEED AND TURN RIGHT INTO SANDPIPER STREET, LOAD AND OFF-LOAD, PROCEED TO KAGISO AVENUE, LOAD AND OFF-LOAD, TURN LEFT INTO OLD RANDFONTIEN ROAD, TURN RIGHT INTO K13, TURN LEFT INTO LIUPAARD STREET, TURN RIGHT INTO MARKET STREET, DROP OFF AT KRUGERSDORP LIBRARY, PROCEED AND TURN LEFT INTO COMMISSIONER STREET, DROP OFF AT ACKERMANS, PROCEED AND TURN RIGHT INTO FOUNTAIN STREET, DROP OFF, TURN RIGHT INTO PRETORIA STREET AND LEFT INTO KRUGERSDORP MAIN TAXI RANK.

- 7.1.1.1 KRUGERSDORP MAIN TAXI RANK (LUIPAARD STREET) (Origin), BRANDVLEI DROP OFF POINT AT RISING SUN STORE (Destination) - GPWRDMKRUDITU0831(1000CF1001GO00050282)LUIPAARD STREET MAIN TAXI RANK, TURN LEFT INTO LUIPAARDS STREET, PROCEED INTO INDUSTRIAL ROAD, PROCEED LEFT INTO R24, PROCEED TO TARLTON POST OFFICE, LOAD AND OFF LOAD, TURN LEFT INTO R41, PROCEED TO BRANDVLEI RISING SUN SUPERMARKET, DROP OFF AND LOAD, AND RETURN SAME ROUTE TO LUIPAARD STREET MAIN TAXI RANK.RETURN USING SAME ROUTE
- 7.1.1.1 KEY-WEST TEMPORARY ALLOCATRED TAXI RANK (KRUGERSDORP) (Origin), BEKKERSDAL MAIN TAXI RANK (WESTONARIA) (Destination) - GPWRDMKRUDITU0821(1001GS10001410050277)FROM KRUGERSDORP (KEY-WEST) TEMPORARY ALLOCATED TAXI RANK, TURN RIGHT PAARDEKRAAL DRIVE, TURN RIGHT INTO WINDSOR ROAD, R28, PROCEED INTO MAIN REEF ROAD, PROCEED TO RANDFONTEIN, PROCEED AND TURN LEFT INTO KGOMOYATLHABA, PROCEED TO BEKKERSDAL MAIN TAXI RANK AND BACK ON THE SAME ROUTE TO KRUGERSDORP (KEY-WEST) TEMPORARY ALLOCATED TAXI RANK. RETURN BACK THE SAME ROUTE
- 7.1.1.1 KRUGERSDORP KEY-WEST SHOPPING CENTER MAIN TAXI RANK (Origin), CARLETONVILLE MAIN TAXI RANK (Destination) GPWRDMKRUDITU0830(1000CG10000M10050276)FROM KEY-WEST TAXI RANK, TURN INTO PAARDEKRAAL AVENUE, PROCEED AND TURN RIGHT INTO WINDSOR ROAD, PROCEED INTO MAIN REEF ROAD, PROCEED AND TURN RIGHT INTO R559, PROCEED AND PASS FINSBURY, PROCEED AND PASS THE HIGHWAY SPAR, PROCEED AND PASS VLEIKOP, PROCEED AND TURN RIGHT INTO R501, PROCEED PASS BLYBANK, PROCEED AND PASS RAILWAY STREET, PROCEED AND TURN LEFT INTO ANNAN ROAD, PROCEED AND TURN RIGHT INTO ONYX, PROCEED AND TURN LEFT INTO CARLTONVILLE MAIN TAXI RANK.

RETURN USING THE SAME ROUTE

- 7.1.1.1 KRUGERSDORP MAIN TAXI RANK (LUIPAARD STREET) (Origin), MAGALIESBURG MAIN TAXI RANK (Destination) -GPWRDMKRUDITU0812(1000CF1001GK00050275)LUIPAARD STREET MAIN TAXI RANK LEFT INTO LUIPAARD STREET INTO INDUSTRIA STREET, LEFT INTO R24, PROCEED TO TARLTON, DROP OFF AND LOAD, PROCEED TO ORIENT, DROP OFF AND LOAD, PROCEED TO MAGALIESBURG MAIN TAXI RANK AND PROCEED AND TURN LEFT TO R509, RIGHT INTO THEMBALETHU STREET, PROCEED INTO BLAAUWBANK (MOGALE TOWNSHIP) DROP OFF ONLY AND LOAD ON RETURN TO THE MAGALIESBURG MAIN RANK AND RETURN THE SAME ROUTE, DROP OFF AND LOAD TO LUIPAARD STREET MAIN TAXI RANK. RETURN SAME ROUTE
- 7.1.1.1 MAIN REEF (R28) (Krugersdorp) (Origin), R375 (Mareetsane) (Destination) -GPWRDM(KRUDITU)0816(135HA8632MQD10132918)FROM LUIPAARDSVLEI (MAIN REEF ROAD) TAXI RANK LOAD, TURN RIGHT MAIN REEF ROAD ONTO R28, TURN INTO DUNCAN, TURN RIGHT INTO BOTHA. PROCEED TO R47, PASS VENTERSDORP VIA COLIGNY, AND TURN RIGHT INTO R505. PROCEED AND TURN LEFT INTO R61 WHICH BECOMES R11. PROCEED AND TURN RIGHT INTO R375. TURN LEFT ONTO GRAVEL ROAD INTO KHUNWANA AND RETURN ON THE SAME ROUTE.

7.1.1.1 KRUGERSDORP STATION MAIN TAXI RANK (Origin), Burgersfort Taxi Rank (Destination) -GPWRDM(KRUDITU)0824(1000CE5000ZA10132917)FROM KAGISO LERATONG MAIN TAXI RANK LOAD, TURN RIGHT INTO ADCOCK STREET, TURN RIGHT INTO MAIN REEF ROAD TO RANDFONTEIN, PROCEED AND TURN RIGHT INTO M13 PROCEED STRAIGHT AND JOIN R28, PROCEED STRAIGHT AND JOIN N1, OFF RAMP INTO ZAMBEZI TURN LEFT INTO MOLOTO ROAD PROCEED AND TURN RIGHT INTO DENNILTON GROBLERSDAL ROAD PROCEED STRAIGHT AND TURN LEFT INTO R25, PROCEED STRAIGHT AND PASS GROBLERSDAL, PASS MOTETEMA, PASS TAFELKOP, PROCEED TO JANE FURSE PROCEED STRAIGHT INTO BURGERSFORT TAXI RANK, DROP OFF AND LOAD

RETURN BACK THE SAME ROUTE.

FROM KRUGERSDORP MAIN TAXI RANK LOAD, PROCEED STRAIGHT INTO FOUNTAIN STREET, TURN RIGHT INTO VON BRANDIS STREET, TURN RIGHT INTO FOURTH AVENUE, TURN LEFT INTO ROBERT BROOM STREET, TURN RIGHT INTO R563, PROCEED INTO FOURWAY STOP, PROCEED AND PASS STERKFONTEIN HOSPITAL, PROCEED STRAIGHT INTO MARUPENG, PROCEED STRAIGHT INTO FESTIVE, PROCEED AND TURN LEFT INTO R560 TO BEKKERSKOOL, PROCEED STRAIGHT INTO SCHUMBURG SCHOOL, PROCEED STRAIGHT

AND PASS SKEERPOORT DROP OF AND LOAD, PROCEED AND TURN LEFT INTO R511, TURN RIGHT INTO CROCODILE ROAD, PROCEED STRAIGHT INTO BRITS MAIN TAXI RANK DROP OFF AND LOAD, AND RETURN BACK SAME ROUTE TO KRUGERSDORP MAIN TAXI RANK.

7.1.1.1 KAGISO (Kagiso Ext) (Origin), Luipaardsvlei (Krugersdorp) (Destination) -

GPWRDM(KRUDITU)0802(135EVF1204SM00132916)FROM KAGISO EXT.12 TEMPORARY ALLOCATED TAXI RANK, LOAD, TURN RIGHT INTO GEBA STREET, PROCEED AND PASS MAIN REEF ROAD, LOAD AND OFFLOAD, PROCEED AND TURN LEFT INTO SEBENZISA DRIVE, PROCEED AND TURN RIGHT INTO KAGISO AVENUE, PROCEED TO KAGISO 1, TURN RIGHT INTO DASTILE STREET, PROCEED AND TURN LEFT INTO AINSLIE AVENUE, PROCEED AND TURN LEFT INTO MACLEAN STREET, PROCEE AND TURN RIGHT INTO TUDOR ROAD, PROCEED AND TURN LEFT INTO MACLEAN STREET, PROCEE AND TURN RIGHT INTO TUDOR ROAD, PROCEED AND TURN LEFT INTO STATION ROAD, PROCEED AND TURN RIGHT INTO WINSOR ROAD, PROCEED AND TURN MAIN REEF ROAD, PROCEE AND TURN RIGHT INTO BARRAT ROAD, PROCEED AND TURN RIGHT INTO THE LUIPAARDSVLEI STATION MAIN TAXI RANK, DROP OFF AND LOAD

DROP OFF AND PICK UP ALONG THE ROUTE.

RETURN ROUTE THE SAME UNTIL SEBENZISA DRIVE:

TURN RIGHT INTO SEBENZISA DRIVE, PROCEED TO RIVERSIDE, TURN LEFT INTO MOOROSI STREET, PROCEED AND TURN LEFT INTO THEMBA DRIVE, PROCEED AND TURN RIGHT INTO KAGISO AVENUE, PROCEED PASS KAGISO MALL, PROCEED AND PASS OLD RANDFONTEIN ROAD, PROCEED AND PASS KAGISO EXT 9, PROCEED INTO SAN PIPER STREET, PROCEED AND TURN LEFT INTO GEBA STREET, PROCEED AND TURN RIGHT INTO KAGISO EXT. 12 TEMPORARY ALLOCATED TAXI RANK, DROP OFF AND LOAD.

7.1.1.1 KRUGERSDORP MAIN TAXI RANK (Pretoria Street) (Origin), MULDERSDRIFT KOEDOE CAFE TEMPORARY ALLOCATED TAXI RANK (Destination) - GPWRDMKRUDITU0804(1000CD1001GG00050272)KRUGERSDORP PRETORIA STREET TAXI RANK, TURN LEFT INTO PRETORIA STREET, LEFT INTO MARKET STREET PROCEED ONTO THE R28 KADIMA COUNTRY CLUB, DROP OFF AND LOAD, PROCEED TO CHANCLIFF, DROP OFF, PROCEED TO PINEHAVEN GARAGE, DROP OFF AND LOAD, PROCEED AND OFFRAMP AND TURN RIGHT INTO OLD PRETORIA ROAD TO MULDER'S DRIFT CBD, DROP OFF AND LOAD, PROCEED AND RIGHT INTO BEYERS NAUDE, TURN LEFT INTO OLD PRETORIA ROAD, PROCEED TO LION PARK, DROP OFF AND LOAD, PROCEED TO KUDOE CAFÉ, DROP OFF AND LOAD.

RETURN ON SAME ROUTE.

7.1.1.2 KRUGERSDORP MAIN TAXI RANK (LUIPAARD STREET) (Origin), KOSTER MAIN TAXI RANK (Destination) -GPWRDMKRUDITU0808(1000CF1001GH00050273)KRUGERSDORP STATION TAXI RANK, TURN RIGHT INTO GEORGE NORTON STREET, TURN RIGHT INTO KRUGER STREET, TURN LEFT INTO LUIPAARD STREET, PROCEED INTO INDUSTRIA STREET, PROCEEDS INTO R24 TO TARLTON PASS MAGALIESBURG, TURN LEFT INTO THE R509, PROCEED PASS DERBY, PROCEED TO KOSTER, PROCEED AND TURN RIGHT INTO TAXI RANK AND

RETURN ON SAME ROUTE DROP OFF AND LOAD ALONG THE ROUTE.

7.1.1.2 KRUGERSDORP STATION MAIN TAXI RANK (Origin), PARK CITY MAIN TAXI RANK (Johannesburg) (Destination) -GPWRDMKRUDITU0814(1000CE1000Z710050274)KRUGERSDORP STATION TAXI RANK, TURN RIGHT INTO MARKET STREET, PROCEED AND TURN RIGHT INTO LUIPAARD STREET, PROCEED INTO COMMISSIONER, TURN LEFT INTO BARRATT ROAD, PROCEED PASS LUIPAARDSVLEI STATION, PROCEED AND TURN RIGHT INTO VOORTREKKER ROAD, PROCEED INTO ONDEKKERS ROAD, PROCEED PASS WILROGATE, PROCEED PASS WESTGATE SHOPPING CENTRE, PROCEED DROP OFF AND LOAD AT HORIZON VIEW, PROCEED DROP OFF AND LOAD AT FLORIDA JUNCTION, PROCEED AND DROP OFF AND LOAD AT FLORA CENTRE, PROCEED AND PASS HENDRIK POTGIETER INTERSECTION, PROCEED TO NEWLANDS, BRIXTON, OFF-LOAD. PROCEED TO BRAAMFONTEIN INTO SMITH STREET, TURN RIGHT INTO HARRISON STREET, PROCEED AND TURN LEFT INTO DEVILLIERS STREET, PROCEED AND TURN LEFT INTO WANDERERS STREET, TURN LEFT INTO PARK CITY MAIN TAXI RANK.

RETURN ROUTE

TURN RIGHT INTO WANDERERS STREET, TURN RIGHT INTO DEVILLIERS STREET, RIGHT INTO RISSIK STREET, PROCEED AND TURN LEFT INTO WOLMARANS STREET, PROCEED TO BRAAMFONTEIN, BRIXTON, NEWLANDS, DROP OFF AND LOAD, PROCEED INTO ONDEKKERS ROAD, FLORA CENTRE, DROP OFF AND LOAD, FLORIDA JUNCTION, DROP OFF AND LOAD, HORIZON VIEW, DROP OFF AND LOAD, PROCEED TO WESTGATE SHOPPING CENTRE, DROP OFF, PROCEED TO WILROGATE, DROP OFF, PROCEED TO WITPOORTJIE STATION, DROP OFF, PROCEED AND TURN LEFT INTO BARRATT ROAD, PROCEED TO LUIPAARDSVLEI STATION, DROP OFF, PROCEED AND TURN RIGHT INTO COMMISSIONER STREET, TURN LEFT INTO LUIPAARD STREET, TURN LEFT INTO MARKET STREET AND LEFT INTO KRUGERSDORP STATION MAIN TAXI RANK. 7.1.1.2 KRUGERSDORP STATION MAIN TAXI RANK (Origin), HEUNINGKLIP TEMPORARY ALLOCATED TAXI RANK (Pineheaven Loading Area) (Destination) - GPWRDMKRUDITU0833(1000CE1001GQ00050278)FROM KRUGERSDORP MAIN TAXI RANK, LOAD, TURN LEFT INTO FOUNTAIN STREET PROCEED INTO PRETORIA STREET, TURN LEFT INTO MARKET STREET, PROCEED AND TURN LEFT INTO PAARDEKRAAL ROAD, PROCEED STRAIGHT INTO R28, PROCEED TO PINEHEAVEN, TURN INTO N14, PROCEED TO HEUNINGKLIP, DROP OFF AND LOAD, PROCEED TO KROMDRAAI, MAKE A U-TURN AND RETURN BACK TO PINEHEAVEN TEMPORARY ALLOCATED TAXI RANK.

RETURN BACK USING SAME ROUTE.

1) AOGPGP0117063 2) M.E THWALA 4307015576080

VOORTREKKER AND REDRUTH RD).

- 4) not available New OL
- 6)

TAXI ASSOCIATION 5) 1 x 15 (Seating) Gazette Number: GPGWR148 (24 Jun 2015)

3) 797 ZONE 1, PIMVILLE, SOWETO, 2001 FARADAY

- 7.1.) Proposed List of Routes
- 7.1.1.) Minibus taxi-type service
- 7.1.1.1. FARADAY TAXI RANK (Origin), SOUTHGATE SHOPPING CENTER TAXI RANK (Destination) GPCOJ(FTA)1806 A1(1001OY10022700141118)FROM FARADAY TAXI RANK (C/O STOTT AND STEPHENSON RD) LOAD, TURN LEFT INTO ELOFF STREET, PROCEED STRAIGHT INTO TURFFONTEIN ROAD, PROCEED STRAIGHT INTO STREET,GABRIEL ROAD, TURN RIGHT GANTNER STREET, TURN LEFT GERTRUIDA STREET, TURN RIGHT RIFLE RANGE ROAD, TURN LEFT UNKNOWN ROAD, END UNKNOWN ROAD(C/O RIFLE RANGE AND UNKNOWN RD).

RETURN ROUTE: START UNKNOWN ROAD (C/O RIFLE RANGE AND UNKNOWN RD), START RIFLE RANGE ROAD, TURN LEFT GERTRUIDA STREET, TURN RIGHT GANTNER STREET, TURN LEFT GABRIEL ROAD, CONTINUE HAY STREET, CONTINUE TURFFONTEIN ROAD, CONTINUE ELOFF STREET, TURN LEFT STEPHENSON STREET, END STEPHENSON STREET (C/O STOTT AND STEPHENSON RD).

7.1.1.2. FARADAY TAXI RANK (Origin), Alberton(Red Ruth) (Red Ruth Street) (Destination) -GPCOJ(FTA)1807(1001OY1000AR10141119)FROM FARADAY TAXI RANK (C/O STOTT AND STEPHSENSON RD) LOAD, TURN RIGHT INTO ELOFF STREET, TURN RIGHT FARADAY STREET, PROCEED TO M2 (E)WAY ON RAMP, STRAIGHT TO M2 FREEWAY, TURN LEFT HEIDELBERG ROAD, CONTINUE VOORTREKKER ROAD, CONTINUE SAINT AUSTELL STREET, TURN RIGHT REDRUTH STREET, END REDRUTH STREET (C/O

RETURN ROUTE: START REDRUTH STREET (C/O VOORTREKKER AND REDRUTH RD), TURN LEFT SAINT AUSTELL STREET, CONTINUE VOORTREKKER ROAD, CONTINUE HEIDELBERG ROAD, CONTINUE M2 (W) OFF RAMP, CONTINUE M2 (W)WAY ON RAMP, CONTINUE M2 FREEWAY, CONTINUE M2 (WEST) OFF RAMP, TURN RIGHT RISSIK STREET, TURN RIGHT ALBERT STREET, TURN RIGHT ELOFF STREET, TURN LEFT STEPHENSON STREET, END STEPHENSON STREET (C/O STOTT AND STEPHENSON RD).

7.1.1.3. Bassonia (Johannesburg South) (Origin), NATALSPRUIT HOSPITAL TAXI RANK IN KATLEHONG (Destination) -GPCOJ(FTA)1809(1205B91001L510141120)FROM BASSONIA TEMPORARY ALLOCATED TAXI RANK (C/O COMARO STR AND SOETDORING AV) LOAD, TURN LEFT BELLAIRS DRIVE, CONTINUE MICHELLE AVENUE, TURN RIGHT SWARTKOPPIES (R554) ROAD, TURN LEFT POTGIETER STREET, TURN RIGHT BOSWORTH STREET, CONTINUE KUMALO STREET, TURN LEFT UNKNOWN STREET, CONTINUE HOSPITAL STREET, END HOSPITAL STREET (C/O HOSPITAL AND KGOTSO STR).

RETURN ROUTE: START HOSPITAL STREET (C/O HOSPITAL AND KGOTSO STR), CONTINUE STREET, START KUMALO STREET, CONTINUE BOSWORTH STREET, START POTGIETER STREET, TURN RIGHT SWARTKOPPIES (R554) ROAD, CONTINUE SWARTKOPPIES (R554) ROAD, TURN RIGHT MICHELLE AVENUE, CONTINUE BELLAIRS DRIVE, TURN RIGHT COMARO STREET, END COMARO STREET (C/O COMARO STR AND SOETDORING AV).

7.1.1.4. Glenvista (Johannesburg South) (Origin), NATALSPRUIT HOSPITAL TAXI RANK IN KATLEHONG (Destination) -GPCOJ(FTA)1811(1205B21001L510141121)FROM GLEN MALL SHOPPING CENTRE TAXI RANK (C/O ORPEN AND LETABA ROAD)LOAD, CONTINUE BOUNDARY LANE, TURN RIGHT COMARO STREET, TURN LEFT N12 SOUTHERN BYPASS ON RAMP, CONTINUE N12 SOUTHERN BYPASS FREEWAY, TURN LEFT SYBRAND VAN NIEKERK OFF RAMP, CONTINUE N12 SOUTHERN BYPASS OFF RAMP, CONTINUE N12 SOUTHERN BYPASS ON RAMP, CONTINUE SYBRAND VAN NIEKERK ON RAMP, CONTINUE R59 FREEWAY, CONTINUE R59 FREEWAY, CONTINUE SYBRAND VAN NIEKERK OFF RAMP, CONTINUE SYBRAND VAN NIEKERK ON RAMP, CONTINUE SYBRAND VAN NIEKERK ON RAMP, CONTINUE SYBRAND VAN NIEKERK ON RAMP, TURN LEFT SWARTKOPPIES (R554) ROAD, TURN RIGHT POTGIETER STREET, CONTINUE BOSWORTH STREET, CONTINUE KUMALO STREET, TURN LEFT STREET, CONTINUE HOSPITAL STREET (C/O HOSPITAL AND KGOTSO STR).

RETURN ROUTE: START HOSPITAL STREET (C/O HOSPITAL AND KGOTSO STR), CONTINUE STREET, TURN RIGHT KUMALO STREET, CONTINUE BOSWORTH STREET, CONTINUE POTGIETER STREET, TURN LEFT SWARTKOPPIES (R554) ROAD, TURN RIGHT SYBRAND VAN NIEKERK OFF RAMP, CONTINUE R59 FREEWAY, CONTINUE R59 FREEWAY, CONTINUE R59 FREEWAY, CONTINUE SYBRAND VAN NIEKERK OFF RAMP, TURN LEFT SYBRAND VAN NIEKERK ON RAMP, CONTINUE SYBRAND VAN NIEKERK ON RAMP, CONTINUE N12 SOUTHERN BYPASS FREEWAY, CONTINUE N12 SOUTHERN BYPASS OFF RAMP, TURN RIGHT COMARO STREET, TURN LEFT BOUNDARY LANE, CONTINUE ORPEN ROAD (C/O ORPEN AND LETABA RD).

7.1.1.5. JOHANNESBURG METRO MALL TAXI RANK (Origin), NATALSPRUIT HOSPITAL TAXI RANK IN KATLEHONG (Destination) - GPCOJ(FTA)1812(1001RW1001L510141123)FROM BREE STREET METRO MALL TAXI RANK LOAD,TURN RIGHT INTO GWIGWI MORWEBI STREET,TURN RIGHT INTO SIMMONDS STREET,TURN LEFT INTO

VILLAGE MAIN ROAD, PROCEED STRAIGHT INTO M2 EAST, OFF RAMP INTO HEIDELBURG ROAD, TURN LEFT INTO SOUTH RAND ROAD, TURN LEFT INTO R59 VEREENIGING ROAD, TURN LEFT INTO SWARTKOPPIES, TURN RIGHT INTO POT GIETER ROAD, TURN RIGHT INTO BOSWOTH STREET, TURN LEFT INTO HOSPITAL STREET INTO NATALSPRUIT HOSPITAL TAXI RANK DROP OFF AND LOAD.

RETURN ROUTE: RETURN BACK SAME ROUTE UNTIL HEIDELBURG ROAD, PROCEED STRAIGHT INTO M2 EATS, OFF RAMP INTO RISSIK STREET, TURN LE INTO JEPPE STREET, TURN RIGHT INTO SAUER STREET, INTO BREE STREET METRO MALL TAXI RANK.

- 7.1.1.6. Ennerdale (Ennerdale / Orange Farm) (Origin), Lenasia (Doornkop / Soweto) (Destination) -GPCOJ(FTA)1846(1205TL12058600141342)FROM LEHAE TEMPORARY ALLOCATED TAXI RANK AT TULIT STREET LOAD, TURN LEFT INTO GOLEN HIGHWAY, TURN RIGHT INTO R554, OLD VEREENIGING, PROCEED STRAIGHT AND TURN LEFT INTO GEMSBOK STREET, PROCEED STRAIGHT INTO LENASIA TEMPORARY ALLOCATED TAXI RANK OPPOSITE VILLAGE BAKERY DROP OFF AND LOAD AND RETURN BACK SAME ROUTE TO LEHAE TEMPORARY ALLOCATED TAXI RANK.
- 7.1.1.7. NOORD (Johannesburg CBD) (Origin), NATALSPRUIT HOSPITAL TAXI RANK IN KATLEHONG (Destination) -GPCOJ(FTA)1840(135KF81001L510141351)START NOORD STREET TAXI RANK LOAD, TURN RIGHT END STREET, TURN LEFT ROCKEY STREET, CONTINUE ERROR STREET, TURN RIGHT HEIDELBERG ROAD, TURN RIGHT SOUTH RAND ROAD, TURN LEFT R59 FREEWAY, CONTINUE SYBRAND VAN NIEKERK OFF RAMP, CONTINUE SYBRAND VAN NIEKERK ON RAMP, CONTINUE R59 FREEWAY, CONTINUE SYBRAND VAN NIEKERK OFF RAMP, CONTINUE SYBRAND VAN NIEKERK ON RAMP, CONTINUE R59 FREEWAY, CONTINUE SYBRAND VAN NIEKERK ON RAMP, TURN LEFT SWARTKOPPIES (R554) ROAD, TURN RIGHT POTGIETER STREET, CONTINUE BOSWORTH STREET, CONTINUE KUMALO STREET, TURN LEFT STREET, CONTINUE HOSPITAL STREET, END HOSPITAL STREET (C/O HOSPITAL AND KGOTSO STREET).


RETURN ROUTE : START HOSPITAL STREET (C/O HOSPITAL AND KGOTSO STR), CONTINUE STREET, TURN LEFT INTO MASAKHANE STREET, PROCEED TO BLACK REEF ROAD, TURN LEF TINTO HEIDELBURG ROAD, TURN RIGHT INTO N3, TURN LEFT INTO N17 SOUTH, PROCEED TO TOLL GATE, TURN RIGHT INTO WEMMERPAN ROAD, TURN LEFT INTO ROSETTENVILLE ROAD, PROCEED STRAIGHT TO VON WILLIGH STREET, TURN RIGHT INTO BREE STREET, TURN LEFT INTO BANKET STREET , INTO NOORD STREET TAXI RANK.

- 7.1.1.8. FARADAY TAXI RANK (Origin), Zonkizizwe Proper (Germiston) (Destination) -GPCOJ(FTA)1839A1(1001OY1205AV10141352)FROM FARADAY TAXI RANK LOAD, PROCEED STRAIGHT INTO STOTT STREET, TURN RIGHT INTO ELOFF STREET, OFF RAMP INTO M2 EAST, OFF RAMP INTO HEIDELBURG DROP OFF AND LOAD, TURN RIGHT INTO SOUTH RAND ROAD, TURN LEFT INTO R59, OFF RAMP INTO KLIPRIVIER ROAD, DROP OFF AND LOAD ALONG THE ROUTE, TURN RIGHT INTO M24 H (M7), PROCEED STRAIGHT INTO ZONKIZIZWE, TURN RIGHT INTO ZONKIZIZWE TAXI RANK DROP OFF AND LOAD AND RETURN BACK SAME ROUTE TO FARADAY TAXI RANK.
- 7.1.1.9. FARADAY TAXI RANK (Origin), Zonkizizwe Proper (Germiston) (Destination) -GPCOJ(FTA)1839(1001OY1205AV10141353)FROM FARADAY TAXI RANK LOAD, PROCEED STRAIGHT INTO STOTT STREET, TURN LEFT INTO BOOYSENS ROAD, TURN LEFT INTO KLIPRIVIER ROAD, PROCEED STRAIGHT WITH KLIPRIVIER ROAD, DROP OFF AND LOAD ALONG THE ROUTE, TURN RIGHT INTO M24 H (M7), PROCEED STRAIGHT INTO ZONKIZIZWE, TURN RIGHT INTO ZONKIZIZWE TAXI RANK DROP OFF AND LOAD AND RETURN BACK SAME ROUTE TO FARADAY TAXI RANK.
- 7.1.1.1 Steeldale (B) (Southern) (Origin), BARAGWANATH HOSPITAL MAIN TAXI RANK (Destination) -GPCOJ(FTA)1831(1000AA1001S300141364)START AT STEELDALE TEMPORARY ALLOCATED TAXI RANK, CORNER LINROY AND SOUTHERN KLIPRIVIER), TURN RIGHT STEELE STREET, CONTINUE TENNYSON DRIVE, TURN RIGHT SOUTH RAND ROAD, TURN LEFT R59 FREEWAY, CONTINUE SYBRAND VAN NIEKERK OFF RAMP, CONTINUE SYBRAND VAN NIEKERK ON RAMP, SHARP LEFT N12 SOUTHERN BYPASS ON RAMP, SHARP LEFT SYBRAND VAN NIEKERK ON RAMP, CONTINUE N12 SOUTHERN BYPASS FREEWAY, CONTINUE N12 SOUTHERN BYPASS OFF RAMP, CONTINUE N12 SOUTHERN BYPASS ON RAMP, CONTINUE N12 SOUTHERN BYPASS OFF RAMP, CONTINUE N12 SOUTHERN BYPASS OFF RAMP TO OLD POTCHEF ROAD, CONTINUE OLD POTCHEFSTROOM ROAD, END OLD POTCHEFSTROOM ROAD (C/O IMMINK AND POTCHEFSTROOM RD).

RETURN ROUTE : START OLD POTCHEFSTROOM ROAD (C/O IMMINK AND POTCHEFSTROOM RD), TURN LEFT N1 OFF RAMP TO N12 OFF RAMP, CONTINUE N12 SOUTHERN BYPASS FREEWAY, CONTINUE N12 SOUTHERN BYPASS OFF RAMP, CONTINUE N12 SOUTHERN BYPASS ON RAMP, CONTINUE N12 SOUTHERN BYPASS FREEWAY, CONTINUE SYBRAND VAN NIEKERK OFF RAMP, CONTINUE SYBRAND VAN NIEKERK ON RAMP, TURN LEFT R59 FREEWAY, TURN RIGHT SOUTH RAND ROAD, TURN LEFT TENNYSON DRIVE, CONTINUE STEELE STREET, TURN LEFT SOUTHERN KLIPRIVIER, END SOUTHERN KLIPRIVIER (C/O LINROY AND

2

CONTINUES ON PAGE 130—PART 2



SOUTHERN KLIPRIVIER).

7.1.1.1 FARADAY TAXI RANK (Origin), Southgate Mall A (Colombine Ave) (Destination) -GPCOJ(FTA)1806(1001OY10008V00141115)FROM FARADAY TAXI RANK (C/O STOTT AND STEPHENSON RD)LOAD, TURN LEFT ELOFF STREET, CONTINUE TURFFONTEIN ROAD, CONTINUE HAY STREET, CONTINUE GABRIEL ROAD, TURN RIGHT GANTNER STREET, TURN LEFT GERTRUIDA STREET, TURN RIGHT RIFLE RANGE ROAD, TURN LEFT AND PROCEED STRAIGT INTO KLIPRIVIER ROAD, END AT KLIPRIVIER ROAD (C/O RIFLE RANGE AND KLIPRIVIER ROAD).

RETURN ROUTE: START KLIPRIVIER ROAD (C/O RIFLE RANGE AND KLIPRIVIER ROAD), TURN RIGHT RIFLE RANGE ROAD, TURN LEFT GERTRUIDA STREET, TURN RIGHT GANTNER STREET, TURN LEFT GABRIEL ROAD, CONTINUE HAY STREET, CONTINUE TURFFONTEIN ROAD, CONTINUE ELOFF STREET, TURN RIGHT STEPHENSON STREET, END STEPHENSON STREET (C/O STOTT AND STEPHENSON RD).

7.1.1.1 FARADAY TAXI RANK (Origin), Mulbarton (Johannesburg South) (Destination) -

GPCOJ(FTA)1805(10010Z1205B100141114)FROM FARADY TAXI RANK (CORNER STOTT AND STEPHENSON ROAD)LOAD, TURN LEFT INTO ELOFF STREET, CONTINUE TURFFONTEIN ROAD, CONTINUE INTO HAY STREET, CONTINUE GABRIEL ROAD, TURN RIGHT INTO GANTNER STREET, TURN LEFT GERTRUDA STREET, TURN RIGHT INTO RIFLE RANGE ROAD, TURN RIGHT INTO ARMANDA STREET, PROCEED STRAIGHT INTO A TRAFFIC CIRLCE DROP OFF AND LOAD, TURN LEFT INTO VORSTER AVENUE, PROCEED STRAIGHT INTO GLEN VISTA SHOPPING CENTRE DROP OFF AND LOAD, PROCEED STRAIGHT INTO TRUE NORTH ROAD, PROCEED STRAIGHT INTO CORNER NORTH STREET AND SOUTH STREET TEMPORARY ALLOCATED TAXI RANK DROP OFF AND LOAD

RETURN ROUTE: START TRUE NORTH ROAD (C/O TRUE NORTH AND SARON RD) (MULBERTON TAXI RANK), CONTINUE SNEEUBERG STREET, TURN LEFT VORSTER AVENUE, CONTINUE COLUMBINE AVENUE, TURN RIGHT N12 NORTH BOUND ROAD, CONTINUE KLIPRIVIER ON RAMP, CONTINUE KLIP RIVIER ROAD, CONTINUE N12 ON RAMP, CONTINUE N12 NORTH BOUND ROAD, TURN RIGHT RIFLE RANGE ROAD, TURN LEFT GERTRUIDA STREET, TURN RIGHT GANTNER STREET, TURN LEFT GABRIEL ROAD, CONTINUE HAY STREET, CONTINUE TURFFONTEIN ROAD, CONTINUE ELOFF STREET, TURN LEFT INTO STEPHENSON STREET INTO FARADAY TAXI RANK.

- 7.1.1.1 FARADAY TAXI RANK (Origin), Bassonia (Johannesburg South) (Destination) -GPCOJ(FTA)1804(1001OY1205B900141111)FROM FARADATY TAXI RANK LOAD, INTO ROSETTENVILLE ROAD, CONTINUE TURF ROAD, CONTINUE INTO MAIN STREET, TURN LEFT INTO VERONA STREET, TURN RIGHT INTO LANG STREET, CONTINUE OAK AVENUE, CONTINUE INTO COMARO STREET, TURN RIGHT INTO BOUNDARY STREET PROCEED STRAIGHT INTO THE GLEN SHOPPING COMPLEX DROP OFF AND LOAD, RETURN BACK TO BOUNDARY ROAD, TURN RIGHT INTO COMARO ROAD DROP OFF AND LOAD ALONG THE ROUTE, PROCEED STRAIGHT INTO WELTEVREDEN /BASSONIA TEMPORARY ALLOCATED TAXI RANK DROP OFF AND LOAD AND RETURN BACK THE SAME ROUTE TO FARADAY TAXI RANK.
- 7.1.1.1 Johannesburg Temporary allocated Taxi Rank (C/o Plein and King George Street) (Origin), NATALSPRUIT HOSPITAL TAXI RANK IN KATLEHONG (Destination) - GPCOJ(FTA)1803(1001F71001L510141109)FROM JOHANNESBURG DELVERS STREET TEMPORARY ALLOCATED TAXI RANK LOAD, TURN RIGHT INTO MARSHALL STREET, TURN RIGHT INTO END STREET, PROCEED STRAIGT INTO HEIDELBURG ROAD, TURN LEFT INTO SOUTH RAND ROAD, TURN LEFT INTO R59 VEREENIGING ROAD, TURN LEFT INTO SWARTKOPPIES, TURN RIGHT INTO POT GIETER ROAD, TURN RIGHT INTO BOOSWOTH STREET, TURN LEFT INTO HOSPITAL STREET INTO NATALSPRUIT HOSPITAL TAXI RANK DROP OFF AND LOAD AND RETURN BACK SAME ROUTE TO JOHANNESBURG DELVERS STREET TEMPORARY ALLOCATED TAXI RANK.

RETURN ROUTE: START HOSPITAL STREET (C/O HOSPITAL AND KGOTSO STREET), CONTINUE STREET, TURN RIGHT KUMALO STREET, CONTINUE BOSWORTH STREET, CONTINUE POTGIETER STREET, TURN RIGHT SWARTKOPPIES (R554) ROAD, CONTINUE HEIDELBERG (R554 R103) ROAD, CONTINUE VOORTREKKER ROAD, CONTINUE HEIDELBERG ROAD, TURN LEFT VICKERS OFF RAMP, SHARP RIGHT VICKERS ROAD, CONTINUE RUVEN ROAD, TURN LEFT MAIN REEF ROAD, CONTINUE JOHN PAGE DRIVE, (C/O JOHN PAGE DR AND FOX STREET).

7.1.1.1 JEPPE STATION TAXI RANK @ c/o John Page Drive and Main Street) (Origin), NATALSPRUIT HOSPITAL TAXI RANK IN KATLEHONG (Destination) - GPCOJ(FTA)1802(1001Y51001L510141105)FROM JOHN PAGE DRIVE (C/O JOHN PAGE DR AND FOX STR), CONTINUE MAIN REEF ROAD, TURN RIGHT RUVEN ROAD, CONTINUE VICKERS ROAD, CONTINUE HEIDELBERG ON RAMP, TURN LEFT HEIDELBERG ROAD, CONTINUE VOORTREKKER ROAD, TURN LEFT HELSTON STREET, TURN RIGHT VOORTREKKER ROAD, CONTINUE HEIDELBERG (R554 R103) ROAD, CONTINUE SWARTKOPPIES (R554) ROAD, TURN LEFT POTGIETER STREET, CONTINUE BOSWORTH STREET, CONTINUE KUMALO STREET, TURN LEFT STREET, CONTINUE HOSPITAL STREET, END (C/O HOSPITAL AND KGOTSO STR).

4

7.1.1.1 FARADAY TAXI RANK (Origin), NATALSPRUIT HOSPITAL TAXI RANK IN KATLEHONG (Destination) -GPCOJ(FTA)1801 A1(1001OY1001L510141104)FROM FARADAY TAXI RANK LOAD, TURN RIGHT INTO ELOFF STREET, TURN RIGHT FARADAY STREET, CONTINUE M2 (E) WAY ON RAMP, CONTINUE M2 FREEWAY, TURN LEFT INTO HEIDELBERG ROAD, CONTINUE VOORTREKKER ROAD, TURN LEFT INTO HELSTON STREET, TURN RIGHT VOORTREKKER ROAD, CONTINUE HEIDELBERG (R554 R103) ROAD, TURN RIGHT VEREENIGING ROAD, TURN RIGHT POTGIETER STREET, TURN LEFT INTO BOSWORTH STREET, CONTINUE INTO KUMALO STREET, TURN LEFT STREET, CONTINUE HOSPITAL STREET, END HOSPITAL STREET (C/O HOSPITAL AND KGOTSO STR).

RETURN ROUTE: START HOSPITAL STREET (C/O HOSPITAL AND KGOTSO STR), CONTINUE STREET, TURN RIGHT KUMALO STREET, CONTINUE BOSWORTH STREET, TURN RIGHT POTGIETER STREET, TURN LEFT VEREENIGING ROAD, TURN LEFT HEIDELBERG (R554 R103) ROAD, CONTINUE VOORTREKKER ROAD, CONTINUE HEIDELBERG ROAD, CONTINUE M2 (W) OFF RAMP, CONTINUE M2 (W)WAY ON RAMP, CONTINUE M2 FREEWAY, CONTINUE M2 (WEST) OFF RAMP, TURN RIGHT RISSIK STREET, TURN RIGHT ALBERT STREET, TURN RIGHT ELOFF STREET, TURN LEFT STEPHENSON STREET, END STEPHENSON STREET (C/O STOTT AND STEPHENSON RD).

7.1.1.1 FARADAY TAXI RANK (Origin), Natalspruit Hospitaal (Johannesburg South) (Destination) -GPCOJ(FTA)1801(1001OY120A1000141102)FROM FARADAY TAXI RANK LOAD, TURN RIGHT INTO ELOFF STREET, TURN RIGHT INTO FARADAY STREET, CONTINUE M2 (E)WAY ON RAMP, CONTINUE M2 FREEWAY, CONTINUE N3 EASTERN BYPASS ROAD, CONTINUE N3 EASTERN BYPASS FREEWAY, CONTINUE N3-N12 OFF RAMP, CONTINUE N12 SOUTHERN BYPASS FREEWAY, CONTINUE N12 OFF RAMP, TURN LEFT VOORTREKKER ROAD, TURN LEFT HELSTON STREET, TURN RIGHT VOORTREKKER ROAD, CONTINUE HEIDELBERG (R554 R103) ROAD, CONTINUE SWARTKOPPIES (R554) ROAD, TURN LEFT POTGIETER STREET, CONTINUE BOSWORTH STREET, CONTINUE KUMALO STREET, TURN LEFT STREET, CONTINUE HOSPITAL STREET, END (C/O HOSPITAL AND KGOTSO STR) 5) 1 x 21 (Seating)

3) P.O. BOX 1083, KEPTON PARK, KEPTON PARK,

1619 Johannesburg Tembisa Taxi Association

Gazette Number: GPGWR148 (24 Jun 2015)

- 1) AOGPGP0117079 2) TM MOHLALA 6301105500082
- 4) not available New OL
- 6)
- 7.1.) Proposed List of Routes
- 7.1.1.) Minibus taxi-type service
- 7.1.1.1 SWAZI INN TEMPORARY ALLOCATED TAXI RANK (Origin), JOHANNESBURG NOORD STREET TEMPORARY ALLOCATED TAXI RANK (Destination) - GPEMMJTTA1201(1001MJ1001M410051804)FROM SWAZI INN TEMPORARY ALLOCATED TAXI RANK LOAD TURN LEFT INTO GEORGE NYANGA STREET TURN RIGHT INTO D.M MAROKANE STREET AND JOIN REV. RTJ NAMANE TURN RIGHT INTO ANDREW MAPHETHU ROAD AND JOIN ZUURFONTEIN ROAD OFF RAMP, LEFT JOIN MODERFONTEIN ROAD R25 TURN LEFT INTO N3 PROCEED STRAIGHT INTO M2 WEST OFF RAMP INTO CLEVELAND DROP OFF AND LOAD BACK TO M2 WEST AND OFF RAMP AT DENVER DROP OFF AND LOAD BACK TO M2 WEST OFF RAMP AT GEORGECOCH DROP OFF AND LOAD BACK TO M2 WEST INTO HARROW ROAD OFF RAMP, TURN LEFT INTO ANDERSON STREET TURN RIGHT INTO TROYE STREET AND JOIN TWIST STREET ALONG THIS ROUTE FROM ANDERSON STREET UP UNTIL JOHANNESBURG NOORD STREET TEMPORARY ALLOCATED TAXI RANK DROP OFF AND LOAD RETURN THROUGH NOORD STREET TURN RIGHT INTO CLAIM STREET TURN LEFT INTO BREE STREET TURN LEFT INTO END STREET TURN RIGHT INTO CLAIM STREET TURN LEFT INTO BREE STREET TURN LEFT INTO END STREET TURN RIGHT INTO CLAIM STREET TURN LEFT INTO BREE STREET TURN LEFT INTO END STREET TURN RIGHT INTO ROCKEY STREET TURN RIGHT INTO HARROW ROAD ON RAMP INTO M2 EAST BACK THE SAME ROUTE TO SWAZI INN TEMPORARY ALLOCATED TAXI RANK.
- 7.1.1.2. SWAZI INN TEMPORARY ALLOCATED TAXI RANK (Origin), JOHANNESBURG NOORD STREET TEMPORARY ALLOCATED TAXI RANK (Destination) - GPEMMJTTA1201A1(1001MJ1001M410051805)FROM SWAZI INN TEMPORARY ALLOCATED TAXI RANK LOAD TURN LEFT INTO GEORGE NYANGA STREET TURN RIGHT INTO D.M MAROKANE STREET AND JOIN REV. RTJ NAMANE TURN RIGHT INTO ANDREW MAPHETHU ROAD AND JOIN ZUURFONTEIN ROAD PROCEED STRAIGHT AND JOIN S.M SONGO ROAD TURN RIGHT BARBARA ROAD TURN LEFT INTO ISANDO VALLEY ROAD TURN RIGHT INTO R24 OFF RAMP INTO EDENVALE DROP OFF AND LOAD PROCEEDON RAMP INTO R24 JOIN BROADWAY DROP OFF ALONG BROADWAY ROAD TURN RIGHT INTO KITCHNER ROAD PROCEED STRAIGHT INTO BEZEIDENHOUT ROAD DROP OFF AND JOIN COMMISSIONER STREET DROP OFF TURN RIGHT INTO VON WIELIGH STREET DROP OFF PROCEED STRAIGHT AND TURN IGHT INTO BREE STREET DROP OFF PROCEED STRAIGHT AND TURN LEFT INTO TWIST STREET DROP OFF PROCEED STRAIGHT AND TURN RIGHT INTO JOHANNESBURG NOORD STREET TEMPORARY ALLOCATED TAXI RANK LOAD. IN RETURN TRIP TURN RIGHT INTO CLAIM STREET PROCEED AND JOIN MOOI STREET TURN LEFT INTO MARKET STREET RETURN BACK THE SAME ROUTE TO SWAZI INN TEMPORARY ALLOCATED TAXI RANK
- 7.1.1.3. PHOMOLONG TAXI RANK (Origin), JOHANNESBURG NOORD STREET TEMPORARY ALLOCATED TAXI RANK (Destination) - GPEMMJTTA1202(1001MS1001M410051806)FROM PHOMOLONG TAXI RANK LOAD TURN LEFT INTO FREEDOM ROAD TURN LEFT INTO MODDERFONTEIN M39 STREET TURN RIGHT INTO ANDREW MAPHETHU STREET AND JOIN ZUURFONTEIN ROAD OFF RAMP, LEFT JOIN MODERFONTEIN ROAD R25 TURN LEFT INTO N3 PROCEED STRAIGHT INTO M2 WEST OFF RAMP INTO CLEVELAND DROP OFF AND LOAD BACK TO M2 WEST AND OFF RAMP AT DENVER DROP OFF AND LOAD BACK TO M2 WEST OFF RAMP AT GEORGECOCH DROP OFF AND LOAD BACK TO M2 WEST INTO HARROW ROAD OFF RAMP, TURN LEFT INTO ANDERSON STREET TURN RIGHT INTO TROYE STREET AND JOIN TWIST STREET ALONG THIS ROUTE FROM ANDERSON STREET UP UNTIL JOHANNESBURG NOORD STREET TEMPORARY ALLOCATED TAXI RANK DROP OFF AND LOAD. TURN RIGHT INTO JOHANNESBURG NOORD STREET TEMPORARY ALLOCATED TAXI RANK DROP OFF AND LOAD RETURN THROUGH NOORD STREET TURN RIGHT INTO CLAIM STREET TURN LEFT INTO BREE STREET TURN RIGHT INTO END STREET TURN RIGHT INTO ROCKY STREET TURN RIGHT INTO HARROW ROAD ON RAMP INTO M2 EAST BACK THE SAME ROUTE TO PHOMOLONG TAXI RANK.
- 7.1.1.4. PHOMOLONG TAXI RANK (Origin), JOHANNESBURG NOORD STREET TEMPORARY ALLOCATED TAXI RANK (Destination) - GPEMMJTTA1202A1(1001MS1001M410051807)FROM PHOMOLONG TAXI RANK LOAD TURN LEFT INTO TURN LEFT INT FREEDOM ROAD AND TURN LEFT INTO MODDERFONTEIN M39 TURN RIGHT INTO ANDREW MAPHETHU STREET AND JOIN ZUURFONTEIN ROAD PROCEED STRAIGHT AND JOIN S.M SONGO ROAD TURN RIGHT BARBARA ROAD TURN LEFT INTO ISANDO VALLEY ROAD TURN RIGHT INTO R24 OFF RAMP INTO EDENVALE DROP OFF AND LOAD PROCEEDON RAMP INTO R24 JOIN BROADWAY DROP OFF ALONG BROADWAY ROAD TURN RIGHT INTO KITCHNER ROAD PROCEED STRAIGHT INTO BEZEIDENHOUT ROAD DROP OFF AND JOIN COMMISSIONER STREET DROP OFF TURN RIGHT INTO VON WIELIGH STREET DROP OFF PROCEED STRAIGHT AND TURN IGHT INTO BREE STREET DROP OFF PROCEED STRAIGHT AND TURN LEFT INTO TWIST STREET DROP OFF PROCEED STRAIGHT AND TURN RIGHT INTO JOHANNESBURG NOORD STREET TEMPORARY ALLOCATED TAXI RANK LOAD. IN RETURN TRIP TURN RIGHT INTO CLAIM STREET PROCEED AND JOIN MOOI STREET TURN LEFT INTO MARKET STREET RETURN BACK THE SAME ROUTE PHOMOLONG TAXI RANK.
- 7.1.1.5. MODDERFONTEIN/LONG MEADOW/FOUNDER'S VIEW TEMPORARY ALLOCATED TAXI RANK (Origin),

JOHANNESBURG NOORD STREET TEMPORARY ALLOCATED TAXI RANK (Destination) -GPEMMJTTA1203(1001MU1001M410051808)FROM MODDERFONTEIN/LONG MEADOW/ FOUNDER'S VIEW TEMPORARY ALLOCATED TAXI RANK LOAD JOIN MODERFONTEIN ROAD R25, ON THE LEFT, OR RIGHT THEY LINK ALONG THE WAY TURN LEFT INTO N3 LINKSFIELD ROEDE JOIN R24, B OFF RAMP INTO EASTGATE SHOPPING CENTRE DROP OFF AND LOAD AND ON RAMP INTO R24 JOIN BROADWAY DROP OFF ALONG BROADWAY ROAD TURN RIGHT INTO KITCHNER ROAD PROCEED STRAIGHT INTO BEZEIDENHOUT ROAD DROP OFF AND JOIN COMMISSIONER STREET DROP OFF TURN RIGHT INTO VON WIELIGH STREET DROP OFF PROCEED STRAIGHT AND TURN IGHT INTO BREE STREET DROP OFF PROCEED STRAIGHT AND TURN LEFT INTO TWIST STREET DROP OFF PROCEED STRAIGHT AND TURN STREET TEMPORARY ALLOCATED TAXI RANK LOAD. IN RETURN TRIP TURN RIGHT INTO CLAIM STREET PROCEED AND JOIN MOOI STREET TURN LEFT INTO MARKET STREET RETURN BACK THE SAME ROUTE TO MODDERFONTEIN/LONG MEADOW/FOUNDERS VIEW TEMPORARY ALLOCATED TAXI RANK.

- 7.1.1.6. TEMBISA THITENG TAXI RANK (Origin), JOHANNESBURG NOORD STREET TEMPORARY ALLOCATED TAXI RANK (Destination) GPEMMJTTA1204(1001MK1001M410051809)FROM THITENG TAXI RANK LOAD TURN RIGHT INTO ANDREW MAPHETHU STREET AND JOIN ZUURFONTEIN ROAD PROCEED STRAIGHT AND JOIN S.M SONGO ROAD TURN RIGHT BARBARA ROAD TURN LEFT INTO ISANDO VALLEY ROAD TURN RIGHT INTO R24 OFF RAMP INTO EDENVALE DROP OFF AND LOAD PROCEED ON R24 OFF RAMP INTO EASTGATE SHOPPING CENTRE DROP OFF AND LOAD AND ON RAMP INTO R24 JOIN BROADWAY DROP OFF ALONG BROADWAY ROAD TURN RIGHT INTO KITCHNER ROAD PROCEED STRAIGHT INTO BEZEIDENHOUT ROAD DROP OFF AND JOIN COMMISSIONER STREET DROP OFF TURN RIGHT INTO VON WIELIGH STREET DROP OFF PROCEED STRAIGHT AND TURN LEFT INTO TWIST STREET DROP OFF PROCEED STRAIGHT AND TURN LEFT INTO TWIST STREET DROP OFF PROCEED STRAIGHT AND TURN RIGHT INTO BEEEI TEMPORARY ALLOCATED TAXI RANK LOAD. IN RETURN TRIP TURN RIGHT INTO CLAIM STREET PROCEED AND JOIN MOOI STREET TURN LEFT INTO MARKET STREET RETURN BACK THE SAME ROUTE TO THITENG TAXI RANK.
- 7.1.1.7. TEMBISA THITENG TAXI RANK (Origin), JOHANNESBURG NOORD STREET TEMPORARY ALLOCATED TAXI RANK (Destination) - GPEMMJTTA1204A1(1001MK1001M410051810)FROM THITENG TAXI RANK LOAD TURN LEFT INTO ANDREW MAPHETHU ROAD JOIN MODERFONTEIN ROAD R25, ON THE LEFT, OR RIGHT THEY LINK ALONG THE WAY TURN LEFT INTO N3 LINKSFIELD ROAD OFF RAMP M2 WEST OFF RAMP INTO CLEVELAND DROP OFF AND LOAD BACK TO M2 WEST AND OFF RAMP AT DENVER DROP OFF AND LOAD BACK TO M2 WEST OFF RAMP AT GEORGECOCH DROP OFF AND LOAD BACK TO M2 WEST INTO HARROW ROAD OFF RAMP, TURN LEFT INTO ANDERSON STREET TURN RIGHT INTO TROYE STREET AND JOIN TWIST STREET ALONG THIS ROUTE FROM ANDERSON STREET UP UNTIL JOHANNESBURG NOORD STREET TEMPORARY ALLOCATED TAXI RANK DROP OFF AND LOAD. TURN RIGHT INTO JOHANNESBURG NOORD STREET TEMPORARY ALLOCATED TAXI RANK DROP OFF AND LOAD RETURN THROUGH NOORD STREET TURN RIGHT INTO CLAIM STREET TURN LEFT INTO BREE STREET TURN LEFT INTO END STREET TURN RIGHT INTO CLAIM
- 7.1.1.8. OR TAMBO INTERNATIONAL AIRPORT TEMPORARY ALLOCATED TAXI RANK (Origin), JOHANNESBURG NOORD STREET TEMPORARY ALLOCATED TAXI RANK (Destination) GPEMMJTTA1205(1001K61001M410051811)FROM JOHANNESBURG INTERNATIONAL AIRPORT TEMPORARY ALLOCATED TAXI RANK LOAD JOIN R21 PROCEED STRAIGHT TO R24 OFF RAMP INTO EDENVALE DROP OFF AND LOAD PROCEED ON R24 OFF RAMP INTO EASTGATE SHOPPING CENTRE DROP OFF AND LOAD AND ON RAMP INTO R24 JOIN BROADWAY DROP OFF ALONG BROADWAY ROAD TURN RIGHT INTO KITCHNER ROAD PROCEED STRAIGHT INTO BEZEIDENHOUT ROAD DROP OFF AND JOIN COMMISSIONER STREET DROP OFF TURN RIGHT INTO VON WIELIGH STREET DROP OFF PROCEED STRAIGHT AND TURN IGHT INTO BREE STREET DROP OFF PROCEED STRAIGHT AND TURN IGHT INTO BREE STREET DROP OFF PROCEED STRAIGHT AND TURN STREET DROP OFF PROCEED STRAIGHT AND TURN IGHT INTO BREE STREET DROP OFF PROCEED STRAIGHT AND TURN STREET DROP OFF PROCEED STRAIGHT AND TURN LEFT INTO TWIST STREET DROP OFF PROCEED STRAIGHT AND TURN STREET DROP OFF PROCEED STRAIGHT AND TURN IGHT INTO STREET TURN LEFT INTO MARKET STREET RETURN BACK THE SAME NOORD STREET TEMPORARY ALLOCATED TAXI RANK LOAD. IN RETURN TRIP TURN RIGHT INTO CLAIM STREET PROCEED AND JOIN MOOI STREET TURN LEFT INTO MARKET STREET RETURN BACK THE SAME ROUTE TO JOHANNESBURG INTERNATIONAL AIRPORT TAXI RANK.
- 7.1.1.9. OR TAMBO INTERNATIONAL AIRPORT TEMPORARY ALLOCATED TAXI RANK (Origin), JOHANNESBURG NOORD STREET TEMPORARY ALLOCATED TAXI RANK (Destination) -GPEMMJTTA1205A1(1001K61001M410051812)FROM JOHANNESBURG INTERNATIONAL AIRPORT TEMPORARY ALLOCATED TAXI RANK LOAD JOIN R21 PROCEED STRAIGHT TO R24 OFF RAMP INTO EDENVALE DROP OFF AND LOAD PROCEED ON R24 OFF RAMP LEFT INTO N3 PROCEED STRAIGHT INTO M2 WEST OFF RAMP INTO CLEVELAND DROP OFF AND LOAD BACK TO M2 WEST AND OFF RAMP AT DENVER DROP OFF AND LOAD BACK TO M2 WEST OFF RAMP AT GEORGECOCH DROP OFF AND LOAD BACK TO M2 WEST INTO HARROW ROAD OFF RAMP, TURN LEFT INTO ANDERSON STREET TURN RIGHT INTO TROYE STREET AND JOIN TWIST STREET ALONG THIS ROUTE FROM ANDERSON STREET UP UNTIL JOHANNESBURG NOORD STREET TEMPORARY ALLOCATED TAXI RANK DROP OFF AND LOAD RETURN THROUGH NOORD STREET TURN RIGHT INTO CLAIM STREET TURN LEFT INTO BREE STREET TURN LEFT INTO END STREET TURN RIGHT INTO GREEN STREET TURN RIGHT INTO HARROW ROAD ON RAMP INTO CLAIM STREET TURN RIGHT INTO HARROW ROAD ON RAMP INTO CLAIM STREET TURN RIGHT INTO BREE STREET TURN LEFT INTO REMPORARY ALLOCATED TAXI RANK DROP OFF AND LOAD RETURN THROUGH NOORD STREET TURN RIGHT INTO CLAIM STREET TURN LEFT INTO BREE STREET TURN LEFT INTO END STREET TURN RIGHT INTO GREEN STREET TURN RIGHT INTO HARROW ROAD ON RAMP INTO M2 EAST BACK THE SAME ROUTE TO JOHANNESBURG INTERNATIONAL AIRPORT TEMPORARY ALLOCATED TAXI RANK.

- 7.1.1.1 ISANDO TEMPORARY ALLOCATED TAXI RANK (Origin), JOHANNESBURG NOORD STREET TEMPORARY ALLOCATED TAXI RANK (Destination) - GPEMMJTTA1206(1205KP1001M410051813)FROM ISANDO TEMPORARY ALLOCATED TAXI RANK LOAD TURN LEFT INTO FOUNDRY STREET PROCEED STRAIGHT TURN RIGHT INTO BARBARA ZON ROAD TURN LEFT INTO R24 OFF RAMP INTO EDENVALE DROP OFF AND LOAD PROCEED ON R24 OFF RAMP LEFT INTO N3 PROCEED STRAIGHT INTO M2 WEST OFF RAMP INTO CLEVELAND DROP OFF AND LOAD BACK TO M2 WEST AND OFF RAMP AT DENVER DROP OFF AND LOAD BACK TO M2 WEST OFF RAMP AT GEORGECOCH DROP OFF AND LOAD BACK TO M2 WEST INTO HARROW ROAD OFF RAMP, TURN LEFT INTO ANDERSON STREET TURN RIGHT INTO TROYE STREET AND JOIN TWIST STREET ALONG THIS ROUTE FROM ANDERSON STREET UP UNTIL JOHANNESBURG NOORD STREET TEMPORARY ALLOCATED TAXI RANK DROP OFF AND LOAD. TURN RIGHT INTO JOHANNESBURG NOORD STREET TEMPORARY ALLOCATED TAXI RANK DROP OFF AND LOAD RETURN THROUGH NOORD STREET TURN RIGHT INTO CLAIM STREET TURN LEFT INTO BREE STREET TURN LEFT INTO END STREET TURN RIGHT INTO CLAIM STREET TURN LEFT INTO BREE STREET TURN LEFT INTO END STREET TURN RIGHT INTO GREEN STREET TURN RIGHT INTO HARROW ROAD ON RAMP INTO M2 EAST BACK THE SAME ROUTE TO ISANDO TEMPORARY ALLOCATED TAXI RANK.
- 7.1.1.1 ISANDO TEMPORARY ALLOCATED TAXI RANK (Origin), JOHANNESBURG NOORD STREET TEMPORARY ALLOCATED TAXI RANK (Destination) - GPEMMJTTA1206A1(1205KP1001M410051814)FROM ISANDO TEMPORARY ALLOCATED TAXI RANK LOAD TURN LEFT INTO FOUNDRY STREET PROCEED STRAIGHT TURN RIGHT BARBARA ZON ROAD TURN LEFT INTO HERMAN ROAD PROCEED STRAIGHT AND TURN LEFT INTO KUSHKES STREET DROP OFF AND LOAD AND BACK TO HERMAN ROAD TURN LEFT INTO GERMISTON ROAD DROP OFF AND LOAD TURN RIGHT AND JOIN N12 (JOHANNESBURG) PROCEED STRAIGHT AND JOIN R24 OFF RAMP INTO EASTGATE SHOPPING CENTRE DROP OFF AND LOAD AND ON RAMP INTO R24 JOIN BROADWAY DROP OFF ALONG BROADWAY ROAD TURN RIGHT INTO KITCHNER ROAD PROCEED STRAIGHT INTO BEZEIDENHOUT ROAD DROP OFF AND JOIN COMMISSIONER STREET DROP OFF TURN RIGHT INTO VON WIELIGH STREET DROP OFF PROCEED STRAIGHT AND TURN RIGHT INTO BREE STREET DROP OFF PROCEED STRAIGHT AND TURN LEFT INTO TWIST STREET DROP OFF PROCEED STRAIGHT AND TURN RIGHT INTO JOHANNESBURG NOORD STREET TEMPORARY ALLOCATED TAXI RANK LOAD. IN RETURN TRIP TURN RIGHT INTO CLAIM STREET PROCEED AND JOIN MOOI STREET TURN LEFT INTO MARKET STREET RETURN BACK THE SAME ROUTE TO ISANDO TEMPORARY ALLOCATED TAXI RANK.
- 7.1.1.1 ISANDO TEMPORARY ALLOCATED TAXI RANK (Origin), JOHANNESBURG NOORD STREET TEMPORARY ALLOCATED TAXI RANK (Destination) - GPEMMJTTA1206A2(1205KP1001M410051815)FROM ISANDO TEMPORARY ALLOCATED TAXI RANK LOAD TURN LEFT INTO FOUNDRY STREET PROCEED STRAIGHT TURN RIGHT INTO BARBARA ZON ROAD TURN LEFT INTO HERMAN ROAD PROCEED STRAIGHT AND TURN LEFT INTO KUSHKES STREET DROP OFF AND LOAD AND BACK TO HERMAN ROAD TURN RIGHT INTO GERMISTON ROAD DROP OFF AND LOAD TURN LEFT AND JOIN R24 OFF RAMP INTO EASTGATE SHOPPING CENTRE DROP OFF AND LOAD AND ON RAMP INTO R24 JOIN BROADWAY DROP OFF ALONG BROADWAY ROAD TURN RIGHT INTO KITCHNER ROAD PROCEED STRAIGHT INTO BEZEIDENHOUT ROAD DROP OFF AND JOIN COMMISSIONER STREET DROP OFF TURN RIGHT INTO VON WIELIGH STREET DROP OFF PROCEED STRAIGHT AND TURN RIGHT INTO BREE STREET DROP OFF PROCEED STRAIGHT AND TURN LEFT INTO TWIST STREET DROP OFF PROCEED STRAIGHT AND TURN RIGHT INTO JOHANNESBURG NOORD STREET TEMPORARY ALLOCATED TAXI RANK LOAD. IN RETURN TRIP TURN RIGHT INTO CLAIM STREET PROCEED AND JOIN MOOI STREET TURN LEFT INTO MARKET STREET RETURN BACK THE SAME ROUTE TO ISANDO TEMPORARY ALLOCATED TAXI RANK.
- 7.1.1.1 KEMPTON PARK TEMPORARY ALLOCATED TAXI RANK(HOLDING BAY) (Origin), JOHANNESBURG NOORD STREET TEMPORARY ALLOCATED TAXI RANK (Destination) - GPEMMJTTA1207(1205KP1001M410051816)FROM KEMPTON PARK TEMPORARY ALLOCATED TAXI RANK LOAD (HOLDING AREA) TURN LEFT INTO PRETORIA ROAD, TURN RIGHT INTO CENTRAL ROAD, TURN RIGHT INTO R21, PROCEED STRAIGHT INTO R24, OFF RAMP INTO EDENVALE DROP OFF AND LOAD PROCEED ON R24 OFF RAMP INTO EASTGATE SHOPPING CENTRE DROP OFF AND LOAD AND ON RAMP INTO R24 JOIN BROADWAY DROP OFF ALONG BROADWAY ROAD TURN RIGHT INTO KITCHNER ROAD PROCEED STRAIGHT INTO BEZEIDENHOUT ROAD DROP OFF AND JOIN COMMISSIONER STREET DROP OFF TURN RIGHT INTO VON WIELIGH STREET DROP OFF PROCEED STRAIGHT AND TURN IGHT INTO BREE STREET DROP OFF PROCEED STRAIGHT AND TURN LEFT INTO TWIST STREET DROP OFF PROCEED STRAIGHT AND TURN RIGHT INTO JOHANNESBURG NOORD STREET TEMPORARY ALLOCATED TAXI RANK LOAD. IN RETURN TRIP TURN RIGHT INTO CLAIM STREET PROCEED AND JOIN MOOI STREET TURN LEFT INTO MARKET STREET RETURN BACK THE SAME ROUTE TO KEMPTON PARK TEMPORARY ALLOCATED (HOLDING AREA).
- 7.1.1.1 KEMPTON PARK TEMPORARY ALLOCATED TAXI RANK(HOLDING BAY) (Origin), JOHANNESBURG NOORD STREET TEMPORARY ALLOCATED TAXI RANK (Destination) -GPEMMJTTA1207A1(1001K61001M410051817)FROM KEMPTON PARK TEMPORARY ALLOCATED TAXI RANK LOAD (HOLDING AREA) TURN LEFT INTO PRETORIA ROAD ,TURN RIGHT INTO CENTRAL ROAD, TURN RIGHT INTO R21, PROCEED STRAIGHT INTOR24 OFF RAMP LEFT INTO N3 PROCEED STRAIGHT INTO M2 WEST OFF

RAMP INTO CLEVELAND DROP OFF AND LOAD BACK TO M2 WEST AND OFF RAMP AT DENVER DROP OFF AND LOAD BACK TO M2 WEST OFF RAMP AT GEORGECOCH DROP OFF AND LOAD BACK TO M2 WEST INTO HARROW ROAD OFF RAMP, TURN LEFT INTO ANDERSON STREET TURN RIGHT INTO TROYE STREET AND JOIN TWIST STREET ALONG THIS ROUTE FROM ANDERSON STREET UP UNTIL JOHANNESBURG NOORD STREET TEMPORARY ALLOCATED TAXI RANK DROP OFF AND LOAD. TURN RIGHT INTO JOHANNESBURG NOORD STREET TURN RIGHT INTO CLAIM STREET TURN ALLOCATED TAXI RANK DROP OFF AND LOAD RETURN THROUGH NOORD STREET TURN RIGHT INTO CLAIM STREET TURN LEFT INTO BREE STREET TURN LEFT INTO END STREET TURN RIGHT INTO ROCKEY STREET TURN RIGHT INTO HARROW ROAD ON RAMP INTO M2 EAST BACK THE SAME ROUTE TO KEMPTON PARK TEMPORARY ALLOCATED TAXI RANK (HOLDING BAY)

- 7.1.1.1 MEADOWDALE KUSHKES STREET TEMPORARY ALLOCATED TAXI RANK (Origin), JOHANNESBURG NOORD STREET TEMPORARY ALLOCATED TAXI RANK (Destination) - GPEMMJTTA1209(1001MT1001M410051818)FROM MEADOWDALE KUSHKES STREET TEMPORARY ALLOCATED TAXI RANK LOAD TURN LEFT INTO HERMAN ROAD PROCEED STRAIGHT TURN RIGHT AND JOIN GERMISTON ROAD DROP OFF AND LOAD AND TURN LEFT AND JOIN R24 OFF RAMP INTO EASTGATE SHOPPING CENTRE DROP OFF AND LOAD AND ON RAMP INTO R24 JOIN BROADWAY DROP OFF ALONG BROADWAY ROAD TURN RIGHT INTO KITCHNER ROAD PROCEED STRAIGHT INTO BEZEIDENHOUT ROAD DROP OFF AND JOIN COMMISSIONER STREET DROP OFF TURN RIGHT INTO VON WIELIGH STREET DROP OFF PROCEED STRAIGHT AND TURN RIGHT INTO BREE STREET DROP OFF PROCEED STRAIGHT AND TURN LEFT INTO TWIST STREET DROP OFF PROCEED STRAIGHT AND TURN RIGHT INTO JOHANNESBURG NOORD STREET TEMPORARY ALLOCATED TAXI RANK LOAD. IN RETURN TRIP TURN RIGHT INTO CLAIM STREET PROCEED AND JOIN MOOI STREET TURN LEFT INTO MARKET STREET RETURN BACK THE SAME ROUTE TO MEADOWDALE KUSHKES TEMPORARY ALLOCATED TAXI RANK.
- 7.1.1.1 MEADOWDALE KUSHKES STREET TEMPORARY ALLOCATED TAXI RANK (Origin), JOHANNESBURG NOORD STREET TEMPORARY ALLOCATED TAXI RANK (Destination) GPEMMJTTA1208(1001MT1001M410051819)FROM MEADOWDALE KUSHKES STREET TEMPORARY ALLOCATED TAXI RANK LOAD TURN LEFT INTO HERMAN ROAD PROCEED STRAIGHT TURN LEFT AND JOIN GERMISTON ROAD TURN RIGHT AND JOIN N12 (JOHANNESBURG) PROCEED STRAIGHT AND JOIN R24 OFF RAMP INTO EASTGATE SHOPPING CENTRE DROP OFF AND LOAD AND ON RAMP INTO R24 JOIN BROADWAY DROP OFF ALONG BROADWAY ROAD TURN RIGHT INTO KITCHNER ROAD PROCEED STRAIGHT INTO BEZEIDENHOUT ROAD DROP OFF AND JOIN COMMISSIONER STREET DROP OFF TURN RIGHT INTO VON WIELIGH STREET DROP OFF PROCEED STRAIGHT AND TURN RIGHT INTO BREE STREET DROP OFF PROCEED STRAIGHT AND TURN LEFT INTO TWIST STREET DROP OFF PROCEED STRAIGHT AND TURN RIGHT INTO BREE STREET DROP OFF PROCEED STRAIGHT AND TURN LEFT INTO TWIST STREET DROP OFF PROCEED STRAIGHT AND TURN RIGHT INTO BREE STREET DROP OFF PROCEED STRAIGHT AND TURN STREET PROCEED AND JOIN MOOI STREET TURN LOAD. IN RETURN TRIP TURN RIGHT INTO CLAIM STREET PROCEED AND JOIN MOOI STREET TURN LEFT INTO MARKET STREET RETURN BACK THE SAME ROUTE TO MEADOWDALE KUSHKES TEMPORARY ALLOCATED TAXI RANK.
- 7.1.1.1 EDENVALE TAXI RANK (Origin), JOHANNESBURG NOORD STREET TEMPORARY ALLOCATED TAXI RANK (Destination) - GPEMMJTTA1210(1001MI1001M410051820)FROM EDENVALE TAXI RANK LOAD PROCCE STRAIGHT INTO JAN VAN JASVELDT CURVE INTO ANDRIES PRETORIUS ROAD,PROCEED STRAIGHT INTO VAN RIEBECK AVENUE ,TURN RIGHT INTO R24, OFF RAMP INTO EDENVALE DROP OFF AND LOAD PROCEED ON R24 OFF RAMP INTO EASTGATE SHOPPING CENTRE DROP OFF AND LOAD AND ON RAMP INTO R24 JOIN BROADWAY DROP OFF ALONG BROADWAY ROAD TURN RIGHT INTO KITCHENER ROAD PROCEED STRAIGHT INTO BEZUIDENHOUT ROAD DROP OFF AND JOIN COMMISSIONER STREET DROP OFF TURN RIGHT INTO VON WIELIGH STREET DROP OFF PROCEED STRAIGHT AND TURN RIGHT INTO BREE STREET DROP OFF PROCEED STRAIGHT AND TURN LEFT INTO TWIST STREET DROP OFF PROCEED STRAIGHT AND TURN RIGHT INTO JOHANNESBURG NOORD STREET TEMPORARY ALLOCATED TAXI RANK LOAD. RETURN TRIP: TURN RIGHT INTO CLAIM STREET PROCEED AND JOIN MOOI STREET TURN LEFT INTO MARKET STREET RETURN BACK THE SAME ROUTE TO EDENVALE TAXI RANK.

5) 1 x 13 (Seating)

3) 422 ALBERT DICKINS STREET, ELDORADO PARK, JOHANNESBURG, 1811 JOHANNESBURG

SOUTHERN SUBURBS TRANSPORT SERVICES

Gazette Number: GPGWR148 (24 Jun 2015)

- 1) AOGPGP0117178 2) C AGAR 5309190100081 8
- 4) LGPGP0123547 Transfer of OL
- 6)
- 7.1.) Proposed List of Routes
- 7.1.1.) Minibus taxi-type service
- 7.1.1.1. NATURENA TAXI RANK/ SUNCITY (Origin), DOORNFONTEIN INFORMAL TAXI RANK (Destination) -GPCOJ(JSSTA)4024(10022D10022600056784)FROM NATURENA TAXI RANK, LOAD, TURN RIGHT INTO JAN DE NECKER STREET, RIGHT INTO MAIN RAOD, PROCEED ONTO RIFLE RANGE ROAD, TURN LEFT ONTO SHAKEPEARE ROAD, PROCEED ONTO NORTHERN PARKWAY ROAD PROCEED PASS GOLD REEF CITY , PROCEED ONTO ALEMEIN STREET, TURN LEFT ONTO LANDSBROUGH ROAD, TURN RIGHT ONTO BOOYSENS ROAD, PROCEED ONTO SAUER STREET, TURN RIGHT ONTO BREE STREET UNTIL DOORNFONTEIN TAXI RANK

RETURN TRIP THE SAME

7.1.1.2. ZAKARIA PARK TAXI RANK (Origin), JOHANNESBURG METRO MALL TAXI RANK (Destination) -GPOCJ(JSSTA)4010(10021U1001RW00056767)FROM ZAKARIA PARK TAXI RANK, LOAD, PROCEED INTO TUMERIC AVENUE, PROCEED INTO CHILLE STREET, TURN RIGHT INTO GOLDEN HIGHWAY, TURN RIGHT INTO JAN DE NECKER DRIVE, PROCEED INTO OLD VEREENIGING ROAD, TURN RIGHT INTO GOLDEN HIGHWAY, TURN RIGHT INTO COLUMBINE AVENUE, TURN LEFT INTO M1 NORTH, PROCEED AND TURN LEFT INTO BOOYSENS ROAD, PROCEED INTO SAUER STREET, PROCEED AND ENTER JOHANNESBURG METRO MALL TAXI RANK, DROP OFF AND LOAD

RETURN USING SAME ROUTE

7.1.1.3. SOUTHGATE MALL TAXI RANK (Origin), JOHANNESBURG DOORNFONTEIN TAXI RANK/ BRAAMFONTEIN/ COMMISSIONER STREET TAXI RANK (Destination) - GPOCJ(JSSTA)4009(1001YK10021T00056766)FROM SOUTHGATE MALL TAXI RANK, LOAD, TURN RIGHT INTO RIFLE RANGE ROAD, TURN LEFT INTO SHAKESPEARE AV EVENUE, TURN RIGHT INTO ALWEN WEST ROAD, PROCEED INTO DORADO AVENUE, TURN RIGHT INTO NORTHERN PARK WAY, PROCEED INTO ALAMEIN ROAD, TURN LEFT INTO LANDSBOROUGH STREET, TURN RIGHT INTO BOOYSENS ROAD, PROCEED INTO SAUER STREET, TURN RIGHT INTO BORS ROAD, PROCEED INTO SAUER STREET, TURN RIGHT INTO BORS ROAD, PROCEED INTO ROCKY STREET, TURN RIGHT INTO BREE STREET, TURN LEFT INTO END STREET, TURN RIGHT INTO ROCKY STREET, PROCEED INTO ERROR STREET, TURN RIGHT INTO STAIB STREET, PROCEED AND ENTER DOORNFONTEIN TAXI RANK, (CNR STAIB STREET AND ANGLE STREET), DROP OFF AND LOAD.

RETURN USING SAME ROUTE

7.1.1.4. FREEDOM PARK (SHOPRITE) TAXI RANK (Origin), LENASIA TAXI RANK (Destination) -GPOCJ(JSSTA)4008(10021010021P00056765)FREEDOM PARK SHOPRITE TAXI RANK, LOAD, PROCEED INTO JAN DE NECKER DRIVE, PROCEED INTO HOOF ROAD, TURN LEFT INTO CONCORDE ROAD, PROCEED INTO CAVENDISH ROAD, TURN RIGHT INTO KIMBERLEY AVENUE, TURN RIGHT INTO EAST ROAD, TURN LEFT INTO MAIN ROAD, PROCEED INTO KLIPSPRUIT VALLEY ROAD, TIRN RIGHT INTO NIRVANA DRIVE, TURN LEFT INTO LENASIA DRIVE, TURN LEFT INTO ROSE AVENUE, TURN RIGHT INTO ELAND STREET, TURN LEFT INTO ANEMONE AVENUE, PROCEED AND ENTER LENASIA TAXI RANK. (CNR ANEMONE AVENUE AND GEMSBOK STREET)

RETURN USING SAME ROUTE

7.1.1.5. KLIPSPRUIT WEST SHOPPING CENTER TAXI RANK (Origin), JOHANNESBURG METRO MALL TAXI RANK (Destination) - GPOCJ(JSSTA)4007.A1(10021M1001RW00056764)FROM KLIPSPRUIT WEST SHOPPING CENTER TAXI RANK, LOAD, PROCEED INTO ST. ETIENNE STREET, TURN LEFT INTO KLIPSPRUIT VALLEY ROAD, TURN LEFT INTO FUSCIA ROAD, TURN RIGHT INTO BRIDGE ROAD, TURN LEFT INTO MAIN ROAD, TURN RIGHT INTO UNION AVENUE, PROCEED AND TURN LEFT INTO GOLDEN HIGHWAY, PROCEED AND JOIN N1 NORTH, PROCEED AND JOIN N12 EAST, PROCEED AND JOIN M1 NORTH, PROCEED AND TURN LEFT INTO BOOYSENS ROAD, PROCEED INTO SAUER STREET, PROCEED AND ENTER JOHANNESBURG METRO MALL TAXI RANK, DROP OFF AND LOAD.

RETURN USING SAME ROUTE

7.1.1.6. KLIPSPRUIT WEST SHOPPING CENTER TAXI RANK (Origin), JOHANNESBURG/ NATURENA / DOORNFONTEIN/ SOUTHGATE (Destination) - GPOCJ(JSSTA)4007(10021M10021N00056763)FROM KLIPSPRUIT WEST SHOPPING CENTER TAXI RANK, LOAD, PROCEED INTO ST. ETIENNE STREET, TURN LEFT INTO KLIPSPRUIT VALLEY

ROAD, PROCEED INTO MAIN ROAD, PROCEED INTO HOOF ROAD, PROCEED INTO JAN DE NECKER DRIVE, TURN RIGHT INTO ROAD FROM VEREENIGING, TURN RIGHT INTO UNKNOWN STREET, PROCEED INTO HEFER STREET, TURN LEFT INTO NICOL AVENUE, TURN RIGHT INTO HEFER STREET, TURN LEFT INTO MALTER STREET, TURN RIGHT INTO JAN DE NECKER AVENUE, TURN LEFT INTO FLORA STREET, TURN RIGHT INTO MAIN ROAD, PROCEED INTO RIFLE RANGE ROAD, TURN LEFT INTO SHAKESPEARE AVENUE, TURN RIGHT INTO ALWEN WEST ROAD, PROCEED INTO DORADO ROAD, TURN RIGHT INTO NORTHERN PARKWAY ROAD, PROCEED INTO ALAMEIN ROAD, TURN LEFT INTO LANDSBOROUGH STREET, TURN RIGHT INTO BOOYSENS ROAD, PROCEED INTO SUAER STREET, PROCEED AND ENTER JOHANNESBURG METRO MALL TAXI RANK, DROP OFF AND LOAD.

RETURN USING SAME ROUTE

7.1.1.7. KLIPTOWN STATION TAXI RANK (Origin), KLIPTOWN INDUSTRY TAXI RANK (Destination) -GPOCJ(JSSTA)4006(10021K10021L00056762)FROM KLIPTOWN STATION TAXI RANK, LOAD, PROCEED INTO STOCKWELL AVENUE, TURN LEFT INTO EAST ROAD, TURN LEFT INTO KIMBERLEY AVENUE, TURN LEFT INTO CAVENDISH ROAD, TURN RIGHT INTO STOCKWELL AVENUE, DROP OFF AND LOAD,

RETURN BACK USING SAME ROUTE

7.1.1.8. SOUTHGATE MALL TAXI RANK (Origin), ENNERDALE 1ST AGAAT TAXI RANK (Destination) -GPOCJ(JSSTA)4005(1001YK10021J00056760)FROM SOUTHGATE MALL TAXI RANK, LOAD,TURN LEFT INTO RIFLE RANGE ROAD, PROCEED AND TURN RIGHT INTO COLUMBINE AVENUE, TURN LEFT INTO GOLDEN HIGHWAY, TURN RIGHT INTO R557, TURN RIGHT INTO JAMES STREET, TURN LEFT INTO CARINA ROAD, TURN LEFT INTO POSEIDON STREET, PROCEED AND TURN LEFT INTO PERCY STREET, TURN RIGHT INTO SEVENTH AVENUE, TURN LEFT INTO UNKNOWN STREET, PROCEED INTO OLIVEN STREET, PROCEED INTO GEORGE STREET, TURN LEFT INTO MIMETIET STREET, PROCEED AND ENTER AGAAT ROAD ENNERDALE TAXI RANK, DROP OFF AND LOAD.

RETURN USING SAME ROUTE

7.1.1.9. SOUTHGATE MALL TAXI RANK (Origin), ELDORADO PARK EXTENSION 5 TAXI RANK / KLIPTOWN TAXI RANK / NATURENA (Destination) - GPOCJ(JSSTA)4004.A1(1001YK10021I00056757)FROM SOUTHGATE MALL TAXI RANK, LOAD, PROCEED AND TURN RIGHT INTO COLUMBINE AVENUE, PROCEED AND LEFT INTO GOLDEN HIGHWAY, TURN RIGHT INTO HOOF ROAD, PROCEED AND ENTER ELDORADO PARK EXT. 5 TAXI RANK, DROP OFF AND LOAD.

RETURN BACK USING SAME ROUTE

7.1.1.1 SOUTHGATE MALL TAXI RANK (Origin), ELDORADO PARK EXTENSION 5 TAXI RANK / KLIPTOWN TAXI RANK / NATURENA (Destination) - GPCOJ(JSSTA)4004(1001YK10021I00056756)FROM SOUTHGATE MALL TAXI RANK, LOAD, PROCEED AND TURN RIGHT INTO COLUMBINE AVENUE, TURN LEFT INTO MAIN ROAD, TURN LEFT INTO FLORA STREET, TURN RIGHT INTO JAN DE NECKER AVENUE, TURN LEFT INTO MALTA ROAD, TURN RIGHT INTO HEFER STREET, TURN LEFT INTO NICOL AVENUE, TURN RIGHT INTO HEFER STREET, PROCEED AND TURN LEFT INTO NICOL AVENUE, TURN RIGHT INTO HEFER STREET, PROCEED AND TURN LEFT INTO ROAD FROM VEREENIGING, TURN LEFT INTO JAN DE NECKER AVENUE, PROCEED INTO HOOF ROAD, PROCEED AND ENTER ELDORADO PARK EXT. 5 TAXI RANK, DROP OFF AND LOAD.

RETURN USING SAME ROUTE

7.1.1.1 KLIPTOWN (WALTER SISULU SQUARE TAXI RANK) / ELDORADO PARK (Origin), LENASIA TAXI RANK (Destination) - GPCOJ(JSSTA)4003(10021G10021P00056754)FROM KLIPTON WALTER SISULU SQUARE TAXI RANK, LOAD, PROCEED INTO MAIN ROAD, TURN RIGHT INTO BRIDGE ROAD, TURN LEFT INTO FUSCIA ROAD, TURN RIGHT INTO KLIPSPRUIT VALLEY ROAD, TURN RIGHT INTO NIRVANA DRIVE, TURN LEFT INTO LENASIA DRIVE, TURN LEFT INTO ROSE AVENUE, TURN RIGHT INTO ELAND STREET, TURN RIGHT INTO ANEMONE AVENUE, PROCEED AND ENTER LENASIA TAXI RANK, (CNR ANEMONE AVENUE AND GEMSBOK STREET), DROP OFF AND LOAD.

RETURN USING SAME ROUTE

7.1.1.1 KLIPTOWN (WALTER SISULU SQUARE TAXI RANK) / ELDORADO PARK (Origin), ORANGE FARM BLUE TAXI RANK (Destination) - GPCOJ(JSSTA)4002(10021G10021H00056753)FROM KLPTOWN WALTER SISULU SQUARE TAXI RANK, LOAD, PROCEED INTO MAIN ROAD, TURN RIGHT INTO BRIDGE ROAD, TURN LEFT INTO FUSCHIA ROAD, TURN RIGHT INTO KLIPSPRUIT VALLEY ROAD, PROCEED INTO R558, TURN LEFT INTO R557, TURN RIGHT INTO GOLDEN HIGHWAY, TURN LEFT INTO UNKNOWN STREET, PROCEED AND ENTER ORANGE FARM BLUE TAXI RANK, DROP OFF AND LOAD.

RETURNING USING SAME ROUTE:

7.1.1.1 ELDORADO PARK EXT 9 TAXI RANK / KLIPTOWN TAXI RANK (Origin), JOHANNESBURG DOORNFONTEIN TAXI RANK (Destination) - GPCOJ(JSSTA)4001(10021E10021F00056752)FROM ELDORADO PARK EXTENSION 9 TAXI RANK, LOAD, PROCEED INTO ST.VINCENT STREET, TURN LET INTO EAST ROAD, PROCEED INTO BOUNDARY ROAD, TURN RIGHT INTO UNION AVENUE, TURN RIGHT INTO BUCKINGHAM AVENUE, TURN LEFT INTO ANYESBURY AVENUE, TURN RIGHT INTO SYD MOLENA STREET, TURN LEFT INTO GEORGE ELLIOT AVENUE, PROCEED AND TURN LEFT INTO CAVENDISH STREET, TURN RIGHT INTO UNION AVENUE, TURN RIGHT INTO MILNERTON STREET, TURN LEFT INTO MAPELABERG ROAD, TUN LEFT INTO WITTEBERG AVENUE, TURN RIGHT INTO UNION AVENUE, TURN LEFT INTO GOLDEN HIGHWAY, TURN RIGHT INTO MAIN ROAD, TURN RIGHT INTO COLUMBINE AVENUE, TURN LEFT INTO M1 NORTH, PROCEED AND RETURN LEFT INTO CROWNWOOD ROAD, TURN RIGHT INTO NORTHERN PARKWAY ROAD, PROCEED INTO ALEMEIN ROAD, TURN LEFT INTO LANDBROUGH STREET, TURN RIGHT INTO BOOYSENS ROAD, PROCEED INTO ALEMEIN ROAD, TURN LEFT INTO LANDBROUGH STREET, TURN RIGHT INTO BOOYSENS ROAD, PROCEED INTO SAUER STREET, TURN RIGHT INTO BREE STREET, TURN RIGHT INTO BOOYSENS ROAD, PROCEED INTO SAUER STREET, TURN RIGHT INTO BREES STREET, TURN RIGHT INTO STAIB STREET, PROCEED AND ENTER DOORNFONTEIN TAXI RANK, (CNR. STAIB AND ANGLE STREET)

RETURN ROUTE:

FROM DOORNFONTEIN TAXI RANK, LOAD PROCEED INTO ANGLE STREET, TURN RIGHT INTO VAN BEEK STREET, TURN LEFT INTO ERROR STREET, TURN LEFT INTO HEIDELBERG STREET, PROCEED AND JOIN M2 WEST, PROCEED AND JOIN GOLDEN HIHGWAY, TURN RIGHT INTO UNION AVENUE, TURN LEFT INTO WITTEBERG AVENUE, TURN RIGHT INTO MAPELBERG ROAD, TURN RIGHT INTO MILNERTON STREET, TURN LEFT INTO UNION AVENUE, TURN LEFT INTO BOUNDARY ROAD, PROCEED INTO EAST ROAD, TURN RIGHT INTO ST. VINCENT STREET, PROCEED AND ENTER ELDORADO PARK EXT 9 TAXI RANK, DROP OFF AND LOAD.

7.1.1.1 KLIPTOWN TAXI RANK / ELDORADO PARK (Origin), TO VLAKFONTEIN TAXI RANK (Destination) -GPCOJ(JSSTA)4016(10022010022300056773)FROM KLIPTOWN TAXI RANK PROCEED TO UNION ROAD AT KLIPTOWN POST OFFICE. AT POST OFFICE TURN RIGHT INTO BOUNDRY ROAD PROCEED DOWN TO NANCEFIELD INDUSTRIAL AREA JOINING THE GOLDEN HIGHWAY. AT GOLDEN HIGHWAY TURN RIGHT AND PROCEED TO EIKENHOF FOURWAY STOP. AT FOURWAY STOP AT EIKENHOF PROCEED ON THE GOLDEN HIGHWAY UP TO ZACHARIA PARK. AT ZACHARIA PARK FILLING STATION (CALTEX) TURN LEFT OFF THE GOLDEN HIGHWAY ONTO TUMARIC DRIVE. DRIVE STRAIGHT AND TURN RIGHT ONTO CLOVE DRIVE PROCEED STRAIGHT AND TURN RIGHT IN BORAGE STREET. DRIVES ALONG THE ROAD UNTIL BY THE T-JUNCTION TURN LEFT INTO VLAKFONTEIN. NEXT TO JUNCTION TURN LEFT INTO THE NEXT INTERSECTION AT THE TERMINAL.

RETURN TRIP THE SAME

7.1.1.1 KLIPTOWN TAXI RANK / ELDORADO PARK (Origin), TO EDGARDALE TAXI RANK (Destination) -GPCOJ(JSSTA)4015(10022010022200056772)PROCEED ON THE N1 NORTH TAKE ROODEPOORT TURN OFF LEFT AND JOINS IN TO MAIN REEF ROAD TURN INTO PRESS STREET JOIN UP WITH LOKOMOTIVE STREET TURN LEFT FROM LOKOMOTIVE STREET TURN LEFT INTO HOOP STREET LEADING UP TO EDGARDALE.

RETURN ON SAME ROUTE.

7.1.1.1 KLIPTOWN TAXI RANK / ELDORADO PARK (Origin), TO NASREC FNB SOCCER STADIUM/ ORMONDE VIEW / AEROTON (Destination) - GPCOJ(JSSTA)4014(10022010022100056771)FROM KLIPTOWN/ ELDORADO PARK TAXI RANK, LOAD, PROCEED ON TO UNION ROAD. TURN LEFT INTO THE GOLDEN HIGHWAY AND PROCEED ON THE R553 JOINING ADCOCK INGHAM AND TURN RIGHT JOINING NASREC ROAD. PROCEED LEFT DOWN NASREC ROAD PASSING THE EXIBITION CENTRE AND TURN LEFT INTO NASREC.

RETURN ON SAME ROUTE

7.1.1.1 SLOVO PARK TAXI RANK / ELDORADO PARK (Origin), JOHANNESBURG METRO MALL TAXI RANK / BRAAMFONTEIN (Destination) - GPCOJ(JSSTA)4013(10021Y10021Z00056770)FROM SLOVO PARK TAXI RANK, LOAD, PROCEED INTO STOCKWELL AVENUE, TURN LEFT INTO CONCORDE TURN RIGHT INTO HOOF ROAD, GOLDEN HIGHWAY, PROCEED AND JOIN M1 NORTH, PROCEED AND TURN LEFT INTO BOOYSENS ROAD, PROCEED STRAIGHT INTO SAUER STREET, PROCEED AND ENTER JOHANNESBURG METRO MALL TAXI RANK, DROP OFF AND LOAD

RETURN ROUTE

FROM JOHANNESBURG METRO MALL TAXI RANK, LOAD, PROCEED AND TURN RIGHT INTO PIM STREET, TURN RIGHT INTO SIMMONDS STREET, TURN RIGHT INTO ANDERSON STREET, TURN LEFT INTO SAUER STREET, PROCEED INTO BOOYSENS ROAD, PROCEED INTO KIMBERLEY ROAD, PROCEED INTO M1 NORTH, PROCEED INTO GOLDEN HIGHWAY, TURN RIGHT INTO HOOF ROAD, TURN LEFT INTO CONCORDE ROAD, TURN RIGHT INTO STOCKWELL AVENUE, PROCEED AND ENTER SLOVO PARK TAXI RANK, DROP OFF AND LOAD. 7.1.1.1 KLIPTOWN POST OFFICE WALTER SISULU SQUARE TAXI RANK / ELDORADO PARK (Origin), FREEDOM PARK KLIPTOWN TAXI RANK / NATURENA (Destination) - GPOCJ(JSSTA)4012(10021W10021X00056769)FROM KLIPTOWN WALTER SISULU SQUARE TAXI RANK, LOAD, PROCEED INTO UNION AVENUE, TURN RIGHT INTO MILNERTON STREET, TURN LEFT INTO MAPELABERG ROAD, TURN LEFT INTO VITTERBERG AVENUE, TURN RIGHT INTO UNION AVENUE, TURN LEFT INTO GOLDEN HIGHWAY, TURN LEFT INTO JAN DE NECKER DRIVE, TURN LEFT INTO PARKWAY DRIVE, PROCEED INTO CONVENYOR ROAD, TURN RIGHT INTO FURNACE STREET, TURN RIGHT INTO FOUNDRY STREET, TURN RIGHT INTO CONVERYOR ROAD, PROCEED INTO FOUNDRY DRIVE, PROCEED INTO CONVENDENTO PARKWAY DRIVE, TURN RIGHT INTO FOUNDRY STREET, TURN RIGHT INTO CONCORDE ROAD, PROCEED INTO CONCORDE ROAD, PROCEED INTO CAVENDISH ROAD, TURN RIGHT INTO KIMBERLEY AVENUE, TURN RIGHT INTO EAST ROAD, PROCEED INTO CAVENDARY ROAD, PROCEED INTO BOUNDARY ROAD, PROCEED AND ENTER FREEDOM PARK KLIPTOWN TAXI RANK, DROP OFF AND LOAD.

RETURN USING SAME ROUTE

7.1.1.1 FREEDOM PARK TAXI RANK (Origin), ORANGE FARM BLUE TAXI RANK (Destination) -GPOCJ(JSSTA)4011(10021V10021H00056768)FREEDOM PARK SHOPRITE TAXI RANK, LOAD, PROCEED INTO JAN DE NECKER DRIVE, PROCEED INTO HOOF ROAD, TURN LEFT INTO CONCORDE ROAD, PROCEED INTO CAVENDISH ROAD, PROCEED AND TURN RIGHT INTO GOLDEN HIGHWAY, TURN LEFT INTO UNKNOWN STREET, PROCEED AND ENTER ORANGE FARM BLUE TAXI RANK. DROP OFF AND LOAD

RETURN ROUTE

FROM ORANGE FARM BLUE TAXI RANK, LOAD, TURN RIGHT INTO UNKNOWN STREET, TURN RIGHT INTO GOLDEN HIGHWAY, TURN LEFT INTO UNKNOWN ROAD, PROCEED INTO CAVENDISH ROAD, PROCEED AND TURN RIGHT INTO HOOF ROAD, PROCEED INTO JAN DE NECKER DRIVE, PROCEED AND ENTER FREEDOM PARK TAXI RANK, DROP OFF AND LOAD.

- 7.1.1.2 KLIPSPRUIT WEST TAXI RANK (Origin), BRAAMFONTEIN INFORMAL TAXI RANK (Destination) -GPCOJ(JSSTA)4017(10022410022500056774)FROM KLIPSPRUIT WEST SHOPPING CENTER TAXI RANK, LOAD, PROCEED INTO ST.ETTIENNE STREET, TURN LEFT INTO KLIPSPRUIT VALLEY ROAD, PROCEED INTO MAIN ROAD, PROCEED INTO HOOF ROAD, PROCEED INTO JAN DE NECKER DRIVE, TURN RIGHT INTO ROAD FROM VEREENIGING, TURN RIGHT INTO UNKNOWN STREET, PROCEED INTO HEFER STREET, TURN LEFT INTO NICOL AVENUE, TURN RIGHT INTO HEFER STREET, TURN LEFT INOT MALTA STREET, TURN RIGHT INTO JAN DER NECKER AVENUE, TURN LEFT INTO FLORA STREET, TURN RIGHT INTO MAIN ROAD, PROCEED INTO RIFLE RANGE ROAD, TURN LEFT INTO SHAKESPEARE AVENUE, TURN RIGHT INTO ALWEN WEST STREET, PROCEED INTO DORADO ROAD, TURN RIGHT INTO NORTHERN PARKWAY ROAD, PROCEED INTO ALEMIEN ROAD, TURN RIGHT INTO LANDSBROUGH STREET, TURN RIGHT INTO BE RISSIK STREET, LEFT TO BRAAMFONTEIN AND LEFT INTO BE STREET – IN BREE STREET TURN RIGHT INTO BE RISSIK STREET, LEFT TO BRAAMFONTEIN AND RIGHT ONTO THE M1 SOUTH ON RAMP RETURN TRIP.
- 7.1.1.2 BUSHKOPPIES ELDORADO PARK (Origin), JOHANNESBURG BRAAMFONTEIN (Destination) -GPCOJ(JSSTA)4023(10022B10022C00056782)FROM BUSHKOPPIES TAXI RANK ON THE CORNER OF STOCKWELL AND PALMERSTON STREET, PROCEED ON STEVE WEG, THROUGH BUSHKOPPIES ESTATES, TURNING LEFT INTO MALBOROUGH STREET, JOINING CONCORDE ROAD, TURNING RIGHT ONTO CONCORDE ROAD, JOINING MAIN ROAD, TURN RIGHT, PROCEED UP TO GOLDEN HIGHWAY PROCEED AND JOIN N1 NORTH, PROCEED AND JOIN N12 EAST, PROCEED AND JOIN M1 NORTH, PROCEED AND TURN LEFT INTO BOOYSENS ROAD, PROCEED INTO SAUER STREET, PROCEED AND ENTER JOHANNESBURG METRO MALL TAXI RANK, DROP OFF AND LOAD.
- 7.1.1.2 SOUTHGATE SHOPPING CENTER TAXI RANK (Origin), CORRONATIONVILLE TAXI RANK (Destination) -GPCOJ(JSSTA)4022(10022710022A00056780)EXIT SOUTHGATE ONTO RIFLE RANGE ROAD TURNING RIGHT, PROCEED TURNING LEFT ONTO NASREC ROAD, PROCEED PAST FNB STADIUM, PROCEED STRIGHT UP TO MAIN REEF ROAD, TURN LEFT ON MAIN REEF ROAD, TURN RIGHT AT LINK ROAD, PROCEED TO NEWCLARE ROAD, PROCEEDING ON PRICE STREET, TURN RIGHT INTO FUEL ROAD, TURN RIGHT INTO OUDSHORING STREET AT THE TAXI RANK.

RETURN TRIP THE SAME.

7.1.1.2 ELDORADO PARK/ KLIPTOWN TAXI RANK (Origin), JOHANNESBURG / DOORNFONTEIN/ BRAAMFONTEIN (Destination) - GPCOJ(JSSTA)4021(10022810022900056779)FROM EXTENSION 9 KLIPSPRUIT WEST, EXECTRA INTO MAIN ROAD, CROSSING GOLDEN HIGHWAY INTO FREEDOM PARK ALONG OLD VEREENIGING ROAD. RIGHT INTO NATURENA EXTENSION VIA FLORA STREET, STRIAGHT INTO SUNCITY DIEPKLOOF PRISON, INTO MAIN ROAD TO SOUTHGATE SHOPPING CENTRE, INTO RIFLE RANGE ROAD, LEFT INTO SHAKSPEARE VIA

WITSPOS, GOLD REEF CITY INTO SOUTHDALE SHOPPING CENTRE, LEFT INTO LANDSBOROUGH STREET, INTO BOOYSENS ROAD, TO SELBY INTO SAUER STREET, RIGHT INTO BREE STREET, PROCEED TO DOORNFONTEIN.

ALTERNATIVELY FROM BREE STREET, TURN LEFT INTO RISSIK STREET, TURN LEFT INTO DE KORTE STREET, PROCEED TO BRAAMFONTEIN, DROP OFF AND LOAD.

- 7.1.1.2 KLIPSPRUIT WEST TAXI RANK (Origin), SOUTHGATE SHOPPING CENTER TAXI RANK (Destination) -GPCOJ(JSSTA)4020(10022410022700056778)FROM KLIPSPRUIT WEST SHOPPING CENTRE VIA UNION ROAD, ST. ETTIENE STREET VIA FUSCHIA ROAD, INTO BRIDGE STREET VIA KLIPTOWN POST OFFICE, UNION ROAD ONTO GOLDEN HIGHWAY TURN LEFT INTO GOLDEN HIGHWAY, PASS DEVELAND, DIEPKLOOF PRISON, PROCEED TO SOUTHGATE MALL, DROP OFF AND LOAD.
- 7.1.1.2 SOUTHGATE SHOPPING CENTER TAXI RANK (Origin), ELDORADO PARK/ KLIPTOWN TAXI RANK (Destination) -GPCOJ(JSSTA)4019(10022710022800056776)FROM SOUTHGATE VIA NATURENA ONTO MAIN ROAD TO 2 ALTERNATIVE TURNS. STRAIGHT WITH MAIN ROAD OR RIGHT INTO COLUMBINE, LEFT ONTO GOLDEN HIGHWAY, DOWN MAIN ROAD, LEFT AT FLORA STREET, INTO NATURENA, THROUGH TO OLD VEREENIGING ROAD, TO FREEDOM PARK ACROSS GOLDEN HIGHWAY, INTO MAIN ROAD, INTO EXTENSION AND KLIPSPRUIT WEST, GOLDEN HIGHWAY, PAS DEVLAND, TURN RIGHT AT UNION ROAD TO ELDORADO EXTENSION 2, 6, 7, PROCEED TO KLIPTOWN AND KLIPSPRUIT WEST, DROP OFF AND LOAD.
- 7.1.1.2 FREEDOM PARK TAXI RANK (Origin), DOORNFONTEIN INFORMAL TAXI RANK (Destination) -GPCOJ(JSSTA)4018(10021V10022600056775)FROM FREEDOM PARK OLD VEREENIN\GING ROAD INTO GOLDEN HIGHWAY PASS (SUNCITY) DIEPLKOOF PRISON VIA MEREDALE MAIN ROAD INTO SOUTHGATE VIA RIFLE RANGE, LEFT INTO SHAKESPEARE, INTO ALWEN WEST PASS WITPOS AND GOLD REEF CITY, SOUTHDALE SHOPPING CENTRE, BOOYSENS ROAD VIA SELBY INTO SAUER STREET, RIGHT INTO BREE STREET, PROCEED TO DOORNFONTEIN.

ALTERNATIVELY FROM BREE STREET, TURN LEFT INTO RISSIK STREET, TURN LEFT INTO DE KORTE STREET, PROCEED TO BRAAMFONTEIN, DROP OFF AND LOAD.

7.1.1.2 VLAKFONTEIN TAXI RANK (Origin), SOUTHGATE MALL TAXI RANK (Destination) -GPCOJ(JSSTA)4025(10020R1001YK00058553)FROM VLAKFONTEIN TAXI RANK, LOAD, TURN RIGHT INTO GOLDEN HIGHWAY, PROCEED AND PASS ELDORADO PARK, DEVLAND, VIKING AND TURN RIGHT INTO COLUMBINE AVENUE, TURN LEFT INTO SOUTHGATE MALL TAXI RANK, DROP OFF AND LOAD.

RETURN USING SAME ROUTE

FROM VLAKFONTEIN TURN RIGHT INTO GOLDEN HIGHWAY, PROCEED INTO JAN DE NECKER, TURN RIGHT INTO HEFER ROAD, PROCEED INTO NATURENA, TURN LEFT INTO MALTA ROAD, TURN RIGHT INTO JAN DE NECKER ROAD, TURN LEFT INTO FLORA STREET, TURN RIGHT INTO MAIN ROAD, TURN RIGHT INTO COLUMBINE ROAD, TURN LEFT INTO SOUTHGATE.

1

 AOGPGP0117196 2) SIBUSISO TSHABALALA 8306245938082 25 BANGOR ROAD, RIDGWAY, JOHANNESBURG, 9 2091 			
4) not available	New OL	5) 1 x 4 (Seating)	
6)		Gazette Number:	GPGWR148 (24 Jun 2015)
7.1.) Proposed List of Routes7.1.1.) Charter service			
 7.1.1.) Charter service 7.1.1.1. Johannesburg Other (Johannesburg South) (Origin), Johannesburg Other (Johannesburg South) (Destination) - GPBRCCHARTER(12059J12059J00204008)The conveyance : Charter type service. National Route code: Board route code: Destination: To points with a common destination within the boundaries of the Republic of South Africa and back to points within the province of Gauteng. Origin: From points situated within the Province of Gauteng Description: Trips must be between points situated within the Province of Gauteng to points with a common destination within the boundaries of the Republic of South Africa and back to points within the broundaries of the Republic of South Africa and transporting the same group back to the starting points within the Province of Gauteng. Time Tables: Pre-arranged trips. Service conditions imposed by the : This operating license is subject to all relevant provisions of the National Land Transport Act 05 of 2009, the National Land Transport Regulators of 2009, the Regulations of Gauteng Public Transport Regulatory Entity of 2011, National Road Traffic Act 93 of 1996, Regulations in terms of the National Road Traffic Act, 1996 and all the by-laws relevant to the local authority within the applicant's area of operation. A valid certificate of fitness (COF) must be submitted to the Gauteng Provincial Regulatory Entity on an annual basis, that is, one year from the date of issue. The vehicle that was approved for the operating licence must be displayed on the vehicle at all times in the manner prescribed. This service is for the conveyance of groups of passengers on pre-arranged trips including special events with a chauffer driven vehicle. A "special event" means a cultural, marriage, funerals, religious, sporting (supporters or participants), recreational event, or an unmber of specific consecutive days at a predetermined venue or show, which is to occur or be held on a specific day or a number of s			

7. The vehicle must be marked in the prescribed manner.

8. In the case of a long distance service the holder must keep in the vehicle a complete passenger list as prescribed, namely, name of passenger, contact person, contact number and address.
 9. The authority and conditions contained herein may be reviewed at any time.
 NOTE: THESE CONDITIONS MUST BE DISPLAYED WITHIN THE VEHICLE AT ALL TIMES.

ELDORADO, 1811 JOHANNESBURG SOUTHERN

- 1) AOGPGP0116905 2) W.P VAN DER HAAR 4807115124087 3) 18 SWARTKOP STR EXT 2, ELDORADO PARK, 5
- SUBURBS TRANSPORT SERVICES 4) not available New OL 5) 1 x 15 (Seating) Gazette Number: GPGWR148 (24 Jun 2015)
- 6)
- 7.1.) Proposed List of Routes
- 7.1.1.) Minibus taxi-type service
- 7.1.1.1. FREEDOM PARK TAXI RANK (Origin), DOORNFONTEIN INFORMAL TAXI RANK (Destination) -GPCOJ(JSSTA)4018(10021V10022600056775)FROM FREEDOM PARK OLD VEREENIN/GING ROAD INTO GOLDEN HIGHWAY PASS (SUNCITY) DIEPLKOOF PRÍSON VIA MEREDALE MAIN ROAD INTO SOUTHGATE VIA RIFLE RANGE, LEFT INTO SHAKESPEARE, INTO ALWEN WEST PASS WITPOS AND GOLD REEF CITY, SOUTHDALE SHOPPING CENTRE, BOOYSENS ROAD VIA SELBY INTO SAUER STREET, RIGHT INTO BREE STREET, PROCEED TO DOORNEONTEIN

ALTERNATIVELY FROM BREE STREET, TURN LEFT INTO RISSIK STREET, TURN LEFT INTO DE KORTE STREET, PROCEED TO BRAAMFONTEIN, DROP OFF AND LOAD.

- 7.1.1.2. SOUTHGATE SHOPPING CENTER TAXI RANK (Origin), ELDORADO PARK/ KLIPTOWN TAXI RANK (Destination) -GPCOJ(JSSTA)4019(10022710022800056776)FROM SOUTHGATE VIA NATURENA ONTO MAIN ROAD TO 2 ALTERNATIVE TURNS. STRAIGHT WITH MAIN ROAD OR RIGHT INTO COLUMBINE, LEFT ONTO GOLDEN HIGHWAY, DOWN MAIN ROAD, LEFT AT FLORA STREET, INTO NATURENA, THROUGH TO OLD VEREENIGING ROAD, TO FREEDOM PARK ACROSS GOLDEN HIGHWAY, INTO MAIN ROAD, INTO EXTENSION AND KLIPSPRUIT WEST, GOLDEN HIGHWAY, PAS DEVLAND, TURN RIGHT AT UNION ROAD TO ELDORADO EXTENSION 2, 6, 7, PROCEED TO KLIPTOWN AND KLIPSPRUIT WEST, DROP OFF AND LOAD.
- 7.1.1.3. KLIPSPRUIT WEST TAXI RANK (Origin), SOUTHGATE SHOPPING CENTER TAXI RANK (Destination) -GPCOJ(JSSTA)4020(10022410022700056778)FROM KLIPSPRUIT WEST SHOPPING CENTRE VIA UNION ROAD, ST. ETTIENE STREET VIA FUSCHIA ROAD, INTO BRIDGE STREET VIA KLIPTOWN POST OFFICE, UNION ROAD ONTO GOLDEN HIGHWAY TURN LEFT INTO GOLDEN HIGHWAY, PASS DEVELAND, DIEPKLOOF PRISON, PROCEED TO SOUTHGATE MALL, DROP OFF AND LOAD.
- 7.1.1.4. ELDORADO PARK/ KLIPTOWN TAXI RANK (Origin), JOHANNESBURG / DOORNFONTEIN/ BRAAMFONTEIN (Destination) - GPCOJ(JSSTA)4021(10022810022900056779)FROM EXTENSION 9 KLIPSPRUIT WEST, EXECTRA INTO MAIN ROAD, CROSSING GOLDEN HIGHWAY INTO FREEDOM PARK ALONG OLD VEREENIGING ROAD. RIGHT INTO NATURENA EXTENSION VIA FLORA STREET, STRIAGHT INTO SUNCITY DIEPKLOOF PRISON, INTO MAIN ROAD TO SOUTHGATE SHOPPING CENTRE, INTO RIFLE RANGE ROAD, LEFT INTO SHAKSPEARE VIA WITSPOS, GOLD REEF CITY INTO SOUTHDALE SHOPPING CENTRE, LEFT INTO LANDSBOROUGH STREET, INTO BOOYSENS ROAD, TO SELBY INTO SAUER STREET, RIGHT INTO BREE STREET, PROCEED TO DOORNFONTEIN.

ALTERNATIVELY FROM BREE STREET, TURN LEFT INTO RISSIK STREET, TURN LEFT INTO DE KORTE STREET, PROCEED TO BRAAMFONTEIN, DROP OFF AND LOAD.

7.1.1.5. SOUTHGATE SHOPPING CENTER TAXI RANK (Origin), CORRONATIONVILLE TAXI RANK (Destination) -GPCOJ(JSSTA)4022(10022710022A00056780)EXIT SOUTHGATE ONTO RIFLE RANGE ROAD TURNING RIGHT. PROCEED TURNING LEFT ONTO NASREC ROAD, PROCEED PAST FNB STADIUM, PROCEED STRIGHT UP TO MAIN REEF ROAD, TURN LEFT ON MAIN REEF ROAD, TURN RIGHT AT LINK ROAD, PROCEED TO NEWCLARE ROAD, PROCEEDING ON PRICE STREET, TURN RIGHT INTO FUEL ROAD, TURN RIGHT INTO OUDSHORING STREET AT THE TAXI RANK.

RETURN TRIP THE SAME.

7.1.1.6. BUSHKOPPIES ELDORADO PARK (Origin), JOHANNESBURG BRAAMFONTEIN (Destination) -GPCOJ(JSSTA)4023(10022B10022C00056782)FROM BUSHKOPPIES TAXI RANK ON THE CORNER OF STOCKWELL AND PALMERSTON STREET, PROCEED ON STEVE WEG, THROUGH BUSHKOPPIES ESTATES TURNING LEFT INTO MALBOROUGH STREET, JOINING CONCORDE ROAD, TURNING RIGHT ONTO CONCORDE ROAD, JOINING MAIN ROAD, TURN RIGHT, PROCEED UP TO GOLDEN HIGHWAY PROCEED AND JOIN N1 NORTH, PROCEED AND JOIN N12 EAST, PROCEED AND JOIN M1 NORTH, PROCEED AND TURN LEFT INTO BOOYSENS ROAD, PROCEED INTO SAUER STREET, PROCEED AND ENTER JOHANNESBURG METRO MALL TAXI RANK, DROP OFF AND LOAD.

7.1.1.7. KLIPTOWN POST OFFICE WALTER SISULU SQUARE TAXI RANK / ELDORADO PARK (Origin), FREEDOM PARK

KLIPTOWN TAXI RANK / NATURENA (Destination) - GPOCJ(JSSTA)4012(10021W10021X00056769)FROM KLIPTOWN WALTER SISULU SQUARE TAXI RANK, LOAD, PROCEED INTO UNION AVENUE, TURN RIGHT INTO MILNERTON STREET, TURN LEFT INTO MAPELABERG ROAD, TURN LEFT INTO WITTERBERG AVENUE, TURN RIGHT INTO UNION AVENUE, TURN LEFT INTO GOLDEN HIGHWAY, TURN LEFT INTO JAN DE NECKER DRIVE, TURN LEFT INTO PARKWAY DRIVE, PROCEED INTO CONVENYOR ROAD, TURN RIGHT INTO FURNACE STREET, TURN RIGHT INTO FOUNDRY STREET, TURN RIGHT INTO AAMBEELD STREET, TURN RIGHT INTO FUSIE STREET, TURN RIGHT INTO CONVERYOR ROAD, PROCEED INTO CONCORDE ROAD, PROCEED INTO JAN DE NECKER DRIVE, PROCEED INTO HOOF ROAD, TURN LEFT INTO CONCORDE ROAD, PROCEED INTO CAVENDISH ROAD, TURN RIGHT INTO KIMBERLEY AVENUE, TURN RIGHT INTO EAST ROAD, PROCEED INTO BOUNDARY ROAD, PROCEED AND ENTER FREEDOM PARK KLIPTOWN TAXI RANK, DROP OFF AND LOAD.

RETURN USING SAME ROUTE

7.1.1.8. FREEDOM PARK TAXI RANK (Origin), ORANGE FARM BLUE TAXI RANK (Destination) -GPOCJ(JSSTA)4011(10021V10021H00056768)FREEDOM PARK SHOPRITE TAXI RANK, LOAD, PROCEED INTO JAN DE NECKER DRIVE, PROCEED INTO HOOF ROAD, TURN LEFT INTO CONCORDE ROAD, PROCEED INTO CAVENDISH ROAD, PROCEED AND TURN RIGHT INTO GOLDEN HIGHWAY, TURN LEFT INTO UNKNOWN STREET, PROCEED AND ENTER ORANGE FARM BLUE TAXI RANK. DROP OFF AND LOAD

RETURN ROUTE

FROM ORANGE FARM BLUE TAXI RANK, LOAD, TURN RIGHT INTO UNKNOWN STREET, TURN RIGHT INTO GOLDEN HIGHWAY, TURN LEFT INTO UNKNOWN ROAD, PROCEED INTO CAVENDISH ROAD, PROCEED AND TURN RIGHT INTO HOOF ROAD, PROCEED INTO JAN DE NECKER DRIVE, PROCEED AND ENTER FREEDOM PARK TAXI RANK, DROP OFF AND LOAD.

7.1.1.9. ZAKARIA PARK TAXI RANK (Origin), JOHANNESBURG METRO MALL TAXI RANK (Destination) -GPOCJ(JSSTA)4010(10021U1001RW00056767)FROM ZAKARIA PARK TAXI RANK, LOAD, PROCEED INTO TUMERIC AVENUE, PROCEED INTO CHILLE STREET, TURN RIGHT INTO GOLDEN HIGHWAY, TURN RIGHT INTO JAN DE NECKER DRIVE, PROCEED INTO OLD VEREENIGING ROAD, TURN RIGHT INTO GOLDEN HIGHWAY, TURN RIGHT INTO COLUMBINE AVENUE, TURN LEFT INTO M1 NORTH, PROCEED AND TURN LEFT INTO BOOYSENS ROAD, PROCEED INTO SAUER STREET, PROCEED AND ENTER JOHANNESBURG METRO MALL TAXI RANK, DROP OFF AND LOAD

RETURN USING SAME ROUTE

7.1.1.1 SOUTHGATE MALL TAXI RANK (Origin), JOHANNESBURG DOORNFONTEIN TAXI RANK/ BRAAMFONTEIN/ COMMISSIONER STREET TAXI RANK (Destination) - GPOCJ(JSSTA)4009(1001YK10021T00056766)FROM SOUTHGATE MALL TAXI RANK, LOAD, TURN RIGHT INTO RIFLE RANGE ROAD, TURN LEFT INTO SHAKESPEARE AV EVENUE, TURN RIGHT INTO ALWEN WEST ROAD, PROCEED INTO DORADO AVENUE, TURN RIGHT INTO NORTHERN PARK WAY, PROCEED INTO ALAMEIN ROAD, TURN LEFT INTO LANDSBOROUGH STREET, TURN RIGHT INTO BOOYSENS ROAD, PROCEED INTO SAUER STREET, TURN RIGHT INTO BREE STREET, TURN LEFT INTO BOD STREET, TURN RIGHT INTO ROCKY STREET, PROCEED INTO ERROR STREET, TURN RIGHT INTO STAIB STREET, PROCEED AND ENTER DOORNFONTEIN TAXI RANK, (CNR STAIB STREET AND ANGLE STREET), DROP OFF AND LOAD.

RETURN USING SAME ROUTE

7.1.1.1 FREEDOM PARK (SHOPRITE) TAXI RANK (Origin), LENASIA TAXI RANK (Destination) -GPOCJ(JSSTA)4008(10021010021P00056765)FREEDOM PARK SHOPRITE TAXI RANK, LOAD, PROCEED INTO JAN DE NECKER DRIVE, PROCEED INTO HOOF ROAD, TURN LEFT INTO CONCORDE ROAD, PROCEED INTO CAVENDISH ROAD, TURN RIGHT INTO KIMBERLEY AVENUE, TURN RIGHT INTO EAST ROAD, TURN LEFT INTO MAIN ROAD, PROCEED INTO KLIPSPRUIT VALLEY ROAD, TIRN RIGHT INTO NIRVANA DRIVE, TURN LEFT INTO LENASIA DRIVE, TURN LEFT INTO ROSE AVENUE, TURN RIGHT INTO ELAND STREET, TURN LEFT INTO ANEMONE AVENUE, PROCEED AND ENTER LENASIA TAXI RANK. (CNR ANEMONE AVENUE AND GEMSBOK STREET)

RETURN USING SAME ROUTE

7.1.1.1 KLIPSPRUIT WEST SHOPPING CENTER TAXI RANK (Origin), JOHANNESBURG METRO MALL TAXI RANK (Destination) - GPOCJ(JSSTA)4007.A1(10021M1001RW00056764)FROM KLIPSPRUIT WEST SHOPPING CENTER TAXI RANK, LOAD, PROCEED INTO ST. ETIENNE STREET, TURN LEFT INTO KLIPSPRUIT VALLEY ROAD, TURN LEFT INTO FUSCIA ROAD, TURN RIGHT INTO BRIDGE ROAD, TURN LEFT INTO MAIN ROAD, TURN RIGHT INTO UNION AVENUE, PROCEED AND TURN LEFT INTO GOLDEN HIGHWAY, PROCEED AND JOIN N1 NORTH, PROCEED AND JOIN N12 EAST, PROCEED AND JOIN M1 NORTH, PROCEED AND TURN LEFT INTO BOOYSENS ROAD, PROCEED INTO SAUER STREET, PROCEED AND ENTER JOHANNESBURG METRO MALL TAXI RANK,

DROP OFF AND LOAD.

RETURN USING SAME ROUTE

7.1.1.1 KLIPSPRUIT WEST SHOPPING CENTER TAXI RANK (Origin), JOHANNESBURG/ NATURENA / DOORNFONTEIN/ SOUTHGATE (Destination) - GPOCJ(JSSTA)4007(10021M10021N00056763)FROM KLIPSPRUIT WEST SHOPPING CENTER TAXI RANK, LOAD, PROCEED INTO ST. ETIENNE STREET, TURN LEFT INTO KLIPSPRUIT VALLEY ROAD, PROCEED INTO MAIN ROAD, PROCEED INTO HOOF ROAD, PROCEED INTO JAN DE NECKER DRIVE, TURN RIGHT INTO ROAD FROM VEREENIGING, TURN RIGHT INTO UNKNOWN STREET, PROCEED INTO HEFER STREET, TURN LEFT INTO NICOL AVENUE, TURN RIGHT INTO HEFER STREET, TURN LEFT INTO MALTER STREET, TURN RIGHT INTO JAN DE NECKER AVENUE, TURN LEFT INTO FLORA STREET, TURN RIGHT INTO MAIN ROAD, PROCEED INTO RIFLE RANGE ROAD, TURN LEFT INTO SHAKESPEARE AVENUE, TURN RIGHT INTO ALWEN WEST ROAD, PROCEED INTO DORADO ROAD, TURN RIGHT INTO NORTHERN PARKWAY ROAD, PROCEED INTO ALAMEIN ROAD, TURN LEFT INTO LANDSBOROUGH STREET, TURN RIGHT INTO BOOYSENS ROAD, PROCEED INTO SUAER STREET, PROCEED AND ENTER JOHANNESBURG METRO MALL TAXI RANK, DROP OFF AND LOAD.

RETURN USING SAME ROUTE

7.1.1.1 KLIPTOWN STATION TAXI RANK (Origin), KLIPTOWN INDUSTRY TAXI RANK (Destination) -GPOCJ(JSSTA)4006(10021K10021L00056762)FROM KLIPTOWN STATION TAXI RANK, LOAD, PROCEED INTO STOCKWELL AVENUE, TURN LEFT INTO EAST ROAD, TURN LEFT INTO KIMBERLEY AVENUE, TURN LEFT INTO CAVENDISH ROAD, TURN RIGHT INTO STOCKWELL AVENUE, DROP OFF AND LOAD,

RETURN BACK USING SAME ROUTE

7.1.1.1 SOUTHGATE MALL TAXI RANK (Origin), ENNERDALE 1ST AGAAT TAXI RANK (Destination) -GPOCJ(JSSTA)4005(1001YK10021J00056760)FROM SOUTHGATE MALL TAXI RANK, LOAD, TURN LEFT INTO RIFLE RANGE ROAD, PROCEED AND TURN RIGHT INTO COLUMBINE AVENUE, TURN LEFT INTO GOLDEN HIGHWAY, TURN RIGHT INTO R557, TURN RIGHT INTO JAMES STREET, TURN LEFT INTO CARINA ROAD, TURN LEFT INTO POSEIDON STREET, PROCEED AND TURN LEFT INTO PERCY STREET, TURN RIGHT INTO SEVENTH AVENUE, TURN LEFT INTO UNKNOWN STREET, PROCEED INTO OLIVEN STREET, PROCEED INTO GEORGE STREET, TURN LEFT INTO MIMETIET STREET, PROCEED AND ENTER AGAAT ROAD ENNERDALE TAXI RANK, DROP OFF AND LOAD.

RETURN USING SAME ROUTE

7.1.1.1 SOUTHGATE MALL TAXI RANK (Origin), ELDORADO PARK EXTENSION 5 TAXI RANK / KLIPTOWN TAXI RANK / NATURENA (Destination) - GPOCJ(JSSTA)4004.A1(1001YK10021I00056757)FROM SOUTHGATE MALL TAXI RANK, LOAD, PROCEED AND TURN RIGHT INTO COLUMBINE AVENUE, PROCEED AND LEFT INTO GOLDEN HIGHWAY, TURN RIGHT INTO HOOF ROAD, PROCEED AND ENTER ELDORADO PARK EXT. 5 TAXI RANK, DROP OFF AND LOAD.

RETURN BACK USING SAME ROUTE

7.1.1.1 SOUTHGATE MALL TAXI RANK (Origin), ELDORADO PARK EXTENSION 5 TAXI RANK / KLIPTOWN TAXI RANK / NATURENA (Destination) - GPCOJ(JSSTA)4004(1001YK10021I00056756)FROM SOUTHGATE MALL TAXI RANK, LOAD, PROCEED AND TURN RIGHT INTO COLUMBINE AVENUE, TURN LEFT INTO MAIN ROAD, TURN LEFT INTO FLORA STREET, TURN RIGHT INTO JAN DE NECKER AVENUE, TURN LEFT INTO MALTA ROAD, TURN RIGHT INTO HEFER STREET, TURN LEFT INTO NICOL AVENUE, TURN RIGHT INTO HEFER STREET, PROCEED AND TURN LEFT INTO NICOL AVENUE, TURN RIGHT INTO HEFER STREET, PROCEED AND TURN LEFT INTO ROAD FROM VEREENIGING, TURN LEFT INTO JAN DE NECKER AVENUE, PROCEED INTO HOOF ROAD, PROCEED AND ENTER ELDORADO PARK EXT. 5 TAXI RANK, DROP OFF AND LOAD.

RETURN USING SAME ROUTE

7.1.1.1 KLIPTOWN (WALTER SISULU SQUARE TAXI RANK) / ELDORADO PARK (Origin), LENASIA TAXI RANK (Destination) - GPCOJ(JSSTA)4003(10021G10021P00056754)FROM KLIPTON WALTER SISULU SQUARE TAXI RANK, LOAD, PROCEED INTO MAIN ROAD, TURN RIGHT INTO BRIDGE ROAD, TURN LEFT INTO FUSCIA ROAD, TURN RIGHT INTO KLIPSPRUIT VALLEY ROAD, TURN RIGHT INTO NIRVANA DRIVE, TURN LEFT INTO LENASIA DRIVE, TURN LEFT INTO ROSE AVENUE, TURN RIGHT INTO ELAND STREET, TURN RIGHT INTO ANEMONE AVENUE, PROCEED AND ENTER LENASIA TAXI RANK, (CNR ANEMONE AVENUE AND GEMSBOK STREET), DROP OFF AND LOAD.

RETURN USING SAME ROUTE

7.1.1.1 KLIPTOWN (WALTER SISULU SQUARE TAXI RANK) / ELDORADO PARK (Origin), ORANGE FARM BLUE TAXI RANK (Destination) - GPCOJ(JSSTA)4002(10021G10021H00056753)FROM KLPTOWN WALTER SISULU SQUARE TAXI RANK, LOAD, PROCEED INTO MAIN ROAD, TURN RIGHT INTO BRIDGE ROAD, TURN LEFT INTO FUSCHIA ROAD, TURN RIGHT INTO KLIPSPRUIT VALLEY ROAD, PROCEED INTO R558, TURN LEFT INTO R557, TURN RIGHT INTO GOLDEN HIGHWAY, TURN LEFT INTO UNKNOWN STREET, PROCEED AND ENTER ORANGE FARM BLUE TAXI RANK, DROP OFF AND LOAD.

RETURNING USING SAME ROUTE:

7.1.1.2 ELDORADO PARK EXT 9 TAXI RANK / KLIPTOWN TAXI RANK (Origin), JOHANNESBURG DOORNFONTEIN TAXI RANK (Destination) - GPCOJ(JSSTA)4001(10021E10021F00056752)FROM ELDORADO PARK EXTENSION 9 TAXI RANK, LOAD, PROCEED INTO ST. VINCENT STREET, TURN LET INTO EAST ROAD, PROCEED INTO BOUNDARY ROAD, TURN RIGHT INTO UNION AVENUE, TURN RIGHT INTO BUCKINGHAM AVENUE, TURN LEFT INTO ANYESBURY AVENUE, TURN RIGHT INTO SYD MOLENA STREET, TURN LEFT INTO GEORGE ELLIOT AVENUE, PROCEED AND TURN LEFT INTO CAVENDISH STREET, TURN RIGHT INTO UNION AVENUE, TURN RIGHT INTO MILNERTON STREET, TURN LEFT INTO MAPELABERG ROAD, TUN LEFT INTO WITTEBERG AVENUE, TURN RIGHT INTO UNION AVENUE, TURN LEFT INTO GOLDEN HIGHWAY, TURN RIGHT INTO MAIN ROAD, TURN RIGHT INTO COLUMBINE AVENUE, TURN LEFT INTO M1 NORTH, PROCEED AND RETURN LEFT INTO CROWNWOOD ROAD, TURN RIGHT INTO NORTHERN PARKWAY ROAD, PROCEED INTO ALEMEIN ROAD, TURN LEFT INTO LANDBROUGH STREET, TURN RIGHT INTO BOOYSENS ROAD, PROCEED INTO ALEMEIN ROAD, TURN LEFT INTO LANDBROUGH STREET, TURN RIGHT INTO BOOYSENS ROAD, PROCEED INTO SAUER STREET, TURN RIGHT INTO BREE STREET, TURN RIGHT INTO END STREET, TURN RIGHT INTO BALER STREET, TURN RIGHT INTO BREE STREET, TURN RIGHT INTO STAIB STREET, PROCEED AND ENTER DOORNFONTEIN TAXI RANK, (CNR. STAIB AND ANGLE STREET)

RETURN ROUTE:

FROM DOORNFONTEIN TAXI RANK, LOAD PROCEED INTO ANGLE STREET, TURN RIGHT INTO VAN BEEK STREET, TURN LEFT INTO ERROR STREET, TURN LEFT INTO HEIDELBERG STREET, PROCEED AND JOIN M2 WEST, PROCEED AND JOIN GOLDEN HIHGWAY, TURN RIGHT INTO UNION AVENUE, TURN LEFT INTO WITTEBERG AVENUE, TURN RIGHT INTO MAPELBERG ROAD, TURN RIGHT INTO MILNERTON STREET, TURN LEFT INTO UNION AVENUE, TURN LEFT INTO BOUNDARY ROAD, PROCEED INTO EAST ROAD, TURN RIGHT INTO ST. VINCENT STREET, PROCEED AND ENTER ELDORADO PARK EXT 9 TAXI RANK, DROP OFF AND LOAD.

7.1.1.2 NATURENA TAXI RANK/ SUNCITY (Origin), DOORNFONTEIN INFORMAL TAXI RANK (Destination) -GPCOJ(JSSTA)4024(10022D10022600056784)FROM NATURENA TAXI RANK, LOAD, TURN RIGHT INTO JAN DE NECKER STREET, RIGHT INTO MAIN RAOD, PROCEED ONTO RIFLE RANGE ROAD, TURN LEFT ONTO SHAKEPEARE ROAD, PROCEED ONTO NORTHERN PARKWAY ROAD PROCEED PASS GOLD REEF CITY , PROCEED ONTO ALEMEIN STREET, TURN LEFT ONTO LANDSBROUGH ROAD, TURN RIGHT ONTO BOOYSENS ROAD, PROCEED ONTO SAUER STREET, TURN RIGHT ONTO BREE STREET UNTIL DOORNFONTEIN TAXI RANK

RETURN TRIP THE SAME

7.1.1.2 VLAKFONTEIN TAXI RANK (Origin), SOUTHGATE MALL TAXI RANK (Destination) -GPCOJ(JSSTA)4025(10020R1001YK00058553)FROM VLAKFONTEIN TAXI RANK, LOAD, TURN RIGHT INTO GOLDEN HIGHWAY, PROCEED AND PASS ELDORADO PARK, DEVLAND, VIKING AND TURN RIGHT INTO COLUMBINE AVENUE, TURN LEFT INTO SOUTHGATE MALL TAXI RANK, DROP OFF AND LOAD.

RETURN USING SAME ROUTE

FROM VLAKFONTEIN TURN RIGHT INTO GOLDEN HIGHWAY, PROCEED INTO JAN DE NECKER, TURN RIGHT INTO HEFER ROAD, PROCEED INTO NATURENA, TURN LEFT INTO MALTA ROAD, TURN RIGHT INTO JAN DE NECKER ROAD, TURN LEFT INTO FLORA STREET, TURN RIGHT INTO MAIN ROAD, TURN RIGHT INTO COLUMBINE ROAD, TURN LEFT INTO SOUTHGATE.

- 7.1.1.2 KLIPSPRUIT WEST TAXI RANK (Origin), BRAAMFONTEIN INFORMAL TAXI RANK (Destination) -
 - GPCOJ(JSSTA)4017(10022410022500056774)FROM KLIPSPRUIT WEST SHOPPING CENTER TAXI RANK, LOAD, PROCEED INTO ST.ETTIENNE STREET, TURN LEFT INTO KLIPSPRUIT VALLEY ROAD, PROCEED INTO MAIN ROAD, PROCEED INTO HOOF ROAD, PROCEED INTO JAN DE NECKER DRIVE, TURN RIGHT INTO ROAD FROM VEREENIGING, TURN RIGHT INTO UNKNOWN STREET, PROCEED INTO HEFER STREET, TURN RIGHT INTO ROAD FROM NICOL AVENUE, TURN RIGHT INTO HEFER STREET, TURN LEFT INOT MALTA STREET, TURN RIGHT INTO JAN DER NECKER AVENUE, TURN LEFT INTO FLORA STREET, TURN RIGHT INTO MAIN ROAD, PROCEED INTO RIFLE RANGE ROAD, TURN LEFT INTO SHAKESPEARE AVENUE, TURN RIGHT INTO ALWEN WEST STREET, PROCEED INTO DORADO ROAD, TURN RIGHT INTO NORTHERN PARKWAY ROAD, PROCEED INTO ALEMIEN ROAD, TURN RIGHT INTO LANDSBROUGH STREET, TURN RIGHT INTO BE RISSIK STREET, LEFT TO SAUER STREET RIGHT INTO DE KORTE UNTIL STATION ROAD, TURNING LEFT AT STATION ROAD AND RIGHT INTO WOLMARANS AND RIGHT ONTO THE M1 SOUTH ON RAMP RETURN TRIP.

7.1.1.2 KLIPTOWN TAXI RANK / ELDORADO PARK (Origin), TO VLAKFONTEIN TAXI RANK (Destination) -GPCOJ(JSSTA)4016(10022010022300056773)FROM KLIPTOWN TAXI RANK PROCEED TO UNION ROAD AT KLIPTOWN POST OFFICE. AT POST OFFICE TURN RIGHT INTO BOUNDRY ROAD PROCEED DOWN TO NANCEFIELD INDUSTRIAL AREA JOINING THE GOLDEN HIGHWAY. AT GOLDEN HIGHWAY TURN RIGHT AND PROCEED TO EIKENHOF FOURWAY STOP. AT FOURWAY STOP AT EIKENHOF PROCEED ON THE GOLDEN HIGHWAY UP TO ZACHARIA PARK. AT ZACHARIA PARK FILLING STATION (CALTEX) TURN LEFT OFF THE GOLDEN HIGHWAY ONTO TUMARIC DRIVE. DRIVE STRAIGHT AND TURN RIGHT ONTO CLOVE DRIVE PROCEED STRAIGHT AND TURN RIGHT IN BORAGE STREET. DRIVES ALONG THE ROAD UNTIL BY THE T-JUNCTION TURN LEFT INTO VLAKFONTEIN. NEXT TO JUNCTION TURN LEFT INTO THE NEXT INTERSECTION AT THE TERMINAL.

RETURN TRIP THE SAME

7.1.1.2 KLIPTOWN TAXI RANK / ELDORADO PARK (Origin), TO EDGARDALE TAXI RANK (Destination) -GPCOJ(JSSTA)4015(10022010022200056772)PROCEED ON THE N1 NORTH TAKE ROODEPOORT TURN OFF LEFT AND JOINS IN TO MAIN REEF ROAD TURN INTO PRESS STREET JOIN UP WITH LOKOMOTIVE STREET TURN LEFT FROM LOKOMOTIVE STREET TURN LEFT INTO HOOP STREET LEADING UP TO EDGARDALE.

RETURN ON SAME ROUTE.

7.1.1.2 KLIPTOWN TAXI RANK / ELDORADO PARK (Origin), TO NASREC FNB SOCCER STADIUM/ ORMONDE VIEW / AEROTON (Destination) - GPCOJ(JSSTA)4014(10022010022100056771)FROM KLIPTOWN/ ELDORADO PARK TAXI RANK, LOAD, PROCEED ON TO UNION ROAD. TURN LEFT INTO THE GOLDEN HIGHWAY AND PROCEED ON THE R553 JOINING ADCOCK INGHAM AND TURN RIGHT JOINING NASREC ROAD. PROCEED LEFT DOWN NASREC ROAD PASSING THE EXIBITION CENTRE AND TURN LEFT INTO NASREC.

RETURN ON SAME ROUTE

7.1.1.2 SLOVO PARK TAXI RANK / ELDORADO PARK (Origin), JOHANNESBURG METRO MALL TAXI RANK / BRAAMFONTEIN (Destination) - GPCOJ(JSSTA)4013(10021Y10021Z00056770)FROM SLOVO PARK TAXI RANK, LOAD, PROCEED INTO STOCKWELL AVENUE, TURN LEFT INTO CONCORDE TURN RIGHT INTO HOOF ROAD, GOLDEN HIGHWAY, PROCEED AND JOIN M1 NORTH, PROCEED AND TURN LEFT INTO BOOYSENS ROAD, PROCEED STRAIGHT INTO SAUER STREET, PROCEED AND ENTER JOHANNESBURG METRO MALL TAXI RANK, DROP OFF AND LOAD

RETURN ROUTE

FROM JOHANNESBURG METRO MALL TAXI RANK, LOAD, PROCEED AND TURN RIGHT INTO PIM STREET, TURN RIGHT INTO SIMMONDS STREET, TURN RIGHT INTO ANDERSON STREET, TURN LEFT INTO SAUER STREET, PROCEED INTO BOOYSENS ROAD, PROCEED INTO KIMBERLEY ROAD, PROCEED INTO M1 NORTH, PROCEED INTO GOLDEN HIGHWAY, TURN RIGHT INTO HOOF ROAD, TURN LEFT INTO CONCORDE ROAD, TURN RIGHT INTO STOCKWELL AVENUE, PROCEED AND ENTER SLOVO PARK TAXI RANK, DROP OFF AND LOAD.

- 1) AOGPGP0116949 2) KP MOFOKENG 4908275591089 8
- 4) not available New OL

3) 355 ZONE 6, EXTENTION 5, SEBOKENG, 1982 MEYERTON AFRICAN TAXI ASSOCIATION
5) 1 x 13 (Seating)
Gazette Number: GPGWR148 (24 Jun 2015)

- 6)
- 7.1.) Proposed List of Routes
- 7.1.1.) Minibus taxi-type service
- 7.1.1.1. SEBOKENG (MOTLALEPULA TAXI RANK) (Origin), MEYERTON (MAIN TAXI RANK) (Destination) -GPSDMMATA0907(1001HX1001J400050929)FROM SEBOKENG MOTLALEPULA TAXI RANK LOAD TURN RIGHT INTO MOSHOESHOE STREET PROCEED AT MASOHENG POST OFFICE DROP OFF AND LOAD TURN RIGHT INTO HOUTKOP WEG AND TURN LEFT INTO LEBOHANG MAHATA STREET DROP OFF AND LOAD. DROP OFF AND LOAD AT KWAGGASTROOM STATION PROCEED AND DROP OFF AND LOAD AT EATONSIDE STATION ALONG EASTERN BY-PASS DROP OFF AND LOAD JOIN SEBE STREET DROP OFF AND LOAD TURN RIGHT UNION ROAD JOIN ROSE ROAD ALONG THE ROUTE DROP OFF AND LOAD TURN RIGHT JOHANNESBURG-VEREENIGING ROAD DROP OFF AND LOAD TURN RIGHT MAD DROP OFF AND LOAD TURN RIGHT INTO GALLOWAY STREET (BUS TERMINUS) DROP OFF AND LOAD BACK TO GALLOWAY STREET TURN LEFT TO DIENSLAAN ROAD TURN RIGHT FENTON STREET TURN LEFT BOET KRUGER ROAD NOORD TURN LEFT MEYER STREET TURN LEFT INTO MEYERTON MAIN TAXI RANK DROP OFF AND LOAD RETURN BACK THE SAME ROUTE TO SEBOKENG MOTLALEPULA TAXI RANK.
- 7.1.1.2. RESIDENSIA TEMPORARY ALLOCATED TAXI RANK (Origin), WALKERVILLE TEMPORARY ALLOCATED TAXI RANK (Destination) - GPSDMMATA0908(1001HT1001J400050932)FROM RESIDENSIA TEMPORARY ALLOCATED TAXI RANK LOAD TURN LEFT INTO UNION ROAD JOIN ROSE ROAD ALONG THE ROUTE DROP OFF AND LOAD TURN RIGHT JOHANNESBURG-VEREENIGING ROAD TURN LEFT INTO FOURTH STREET INTO WALKERVILLE TEMPORARY ALLOCATED TAXI RANK DROP OFF AND LOAD RETURN BACK THE SAME ROUTE TO RESIDENSIA TEMPORARY ALLOCATED TAXI RANK.
- 7.1.1.3. EVATON NORTH TEMPORARY ALLOCATED TAXI RANK (Origin), WALKERVILLE TEMPORARY ALLOCATED TAXI RANK (Destination) - GPSDMMATA0908A(10002A1001J400050933)FROM EVATON NORTH TEMPORARY ALLOCATED TAXI RANK LOAD TURN RIGHT INTO WELGEVONDEN ROAD ALONG THE ROUTE DROP OFF AND LOAD, LOAD AT LAKESIDE ESTATE PROCEED TURN LEFT AND JOIN ROSE ROAD ALONG THE ROUTE DROP OFF AND LOAD TURN LEFTRIGHT INTO JOHANNESBURG-VEREENIGING ROAD TURN RIGHT FOURTH STREET INTO WALKERVILLE TEMPORARY ALLOCATED TAXI RANK DROP OFF AND LOAD RETURN BACK THE SAME ROUTE TO EVATON NORTH TEMPORARY ALLOCATED TAXI RANK.
- 7.1.1.4. SEBOKENG (MOTLALEPULA TAXI RANK) (Origin), MEYERTON (MAIN TAXI RANK) (Destination) -GPSDMMATA0906(1001HV1001J400050927)FROM SEBOKENG MOTLALEPULA TAXI RANK LOAD TURN RIGHT INTO MOSHOESHOE STREET PROCEED AT MASOHENG POST OFFICE DROP OFF AND LOAD TURN LEFT PASS COMMUNITY HALL DROP OFF AND LOAD PROCEED TO GOBI'S TWALA TURN RIGHT AND PROCEED TURN RIGHT AND PROCEED PASS BOTEBOTSEBO HIGH SCHOOL TURN LEFT AND TURN RIGHT AND LEFT PROCEED STRIAGHT THROUGH ZONE 13 TURN RIGHT AT THE CLINIC AND JOIN LEROTHODI STREET TURN LEFT INTO HLABULA STREET TURN RIGHT INTO MANGOPE STREET TURN LEFT INTO MOSHOESHOE ROAD AND TURN RIGHT INTO WISSELS MOTA STREET JOIN VILAKAZI STREET PASS THROUGH ZONE 8 AND JOIN SELBOURNE STREET PROCEED AND JOIN JOHAN VAN DER MERWE STREET TURN LEFT INTO SEBE STREET TURN RIGHT INTO UNION ROAD AND JOIN ROSE ROAD ALONG THE ROUTE DROP OFF AND LOAD TURN RIGHT JOHANNESBURG-VEREENIGING ROAD DROP OFF AND LOAD TURN LEFT WEILBACH ROAD JOHAN LE ROUX ROAD DROP OFF AND LOAD TURN RIGHT INTO GALLOWAY STREET (BUS TERMINUS) DROP OFF AND LOAD BACK TO GALLOWAY STREET TURN LEFT TO DIENSLAAN ROAD TURN RIGHT FENTON STREET TURN LEFT BOET KRUGER ROAD NOORD TURN LEFT MEYER STREET TURN LEFT INTO MEYERTON MAIN TAXI RANK DROP OFF AND LOAD RETURN BACK THE SAME ROUTE TO SEBOKENG MOTLALEPULA TAXI RANK.
- 7.1.1.5. EVATON MAIN TAXI RANK(BUS TERMINUS) (Origin), MEYERTON (MAIN TAXI RANK) (Destination) -GPSDMMATA0905A(10017T1001J400050926)FROM EVATON MAIN TAXI RANK (BUS TERMINUS) LOAD TURN RIGHT AND TURN INTO MOSHOESHOE ROAD TURN RIGHT INTO EASTERN ROAD ALONG THE ROUTE DROP OFF AND LOAD JOIN UNION ROAD DROP OFF AND LOAD AND TURN LEFT INTO UNION ROAD DROP OFF AND LOAD AT RESIDENSIA TEMPORARY ALLOCATED TAXI RANK DROP OFF AND LOAD JOIN ROSE ROAD ALONG THE ROUTE DROP OFF AND LOAD TURN RIGHT JOHANNESBURG-VEREENIGING ROAD DROP OFF AND LOAD TURN LEFT WEILBACH ROAD JOHAN LE ROUX ROAD DROP OFF AND LOAD TURN RIGHT INTO GALLOWAY STREET (BUS TERMINUS) DROP OFF AND LOAD BACK TO GALLOWAY STREET TURN LEFT TO DIENSLAAN ROAD TURN RIGHT FENTON STREET TURN LEFT BOET KRUGER ROAD NOORD TURN LEFT MEYER STREET TURN LEFT INTO MEYERTON MAIN TAXI RANK DROP OFF AND LOAD RETURN BACK THE SAME ROUTE TO EVATON MAIN (BUS TERMINUS) TAXI RANK.
- 7.1.1.6. EVATON MAIN TAXI RANK(BUS TERMINUS) (Origin), MEYERTON (MAIN TAXI RANK) (Destination) -GPSDMMATA0905(10017T1001J400050924)FROM EVATON MAIN TAXI RANK (BUS TERMINUS) LOAD TURN LEFT

INTO ADAMS ROAD TURN LEFT INTO UNION ROAD JOIN ROSE ROAD ALONG THE ROUTE DROP OFF AND LOAD TURN RIGHT JOHANNESBURG-VEREENIGING ROAD DROP OFF AND LOAD TURN LEFT WEILBACH ROAD JOHAN LE ROUX ROAD DROP OFF AND LOAD TURN RIGHT INTO GALLOWAY STREET (BUS TERMINUS) DROP OFF AND LOAD BACK TO GALLOWAY STREET TURN LEFT TO DIENSLAAN ROAD TURN RIGHT FENTON STREET TURN LEFT BOET KRUGER ROAD NOORD TURN LEFT MEYER STREET TURN LEFT INTO MEYERTON MAIN TAXI RANK DROP OFF AND LOAD RETURN BACK THE SAME ROUTE TO EVATON MAIN (BUS TERMINUS) TAXI RANK.

- 7.1.1.7. RESIDENSIA TEMPORARY ALLOCATED TAXI RANK (Origin), Tsakane (Brakpan) (Destination) -GPSDMMATA0904(1001HT1205PO10050922)RESIDENSIA TEMPORARY ALLOCATED TAXI RANK LOAD TURN RIGHT INTO EASTERN BY-PASS ROAD TURN RIGHT INTO UNION ROAD JOIN ROSE ROAD AND TURN RIGHT INTO JOHANNESBURG-VEREENIGING ROAD TURN LEFT INTO WEILBACH ROAD JOHAN LE ROUX ROAD AND TURN LEFT TO MEYER STREET TURN RIGHT TO BOET KRUGER AND TURN RIGHT TO MEYERTON MAIN TAXI RANK LOAD TURN LEFT TO BOET KRUGER TURN LEFT TO MEYER STREET TURN RIGHT TO ROSE ROAD TURN RIGHT TO GELUKSDAL ROAD TURN RIGHT TO TWELF ROAD TURN LEFT TO ROAD STREET TURN RIGHT TO GELUKSDAL ROAD TURN RIGHT TO TWELF ROAD TURN LEFT TO NDABA STREET TURN LEFT TO PHOLOSONG HOSPITAL TAXI AND TURN LEFT TO NDABA STREET AND TURN LEFT TO BLACK HEATH ROAD TURN LEFT TO TSAKANE MAJOLA TAXI RANK DROP OFF AND LOAD RETURN BACK THE SAME ROUTE RESIDENSIA TEMPORARY ALLOCATED TAXI RANK.
- 7.1.1.8. MEYERTON (MAIN TAXI RANK) (Origin), HENLEY ON KLIP(ZOZAYI TEMPORARY ALLOCATED TAXI RANK) (Destination) - GPSDMMATA0901(1001J41001J400050917)FROM MERYERTON MAIN TAXI RANK LOAD TURN RIGHT INTO MEYER STREET TURN RIGHT MITCHELL STREET TURN LEFT INTO VERWOED WEG AND JOIN R551 TURN LEFT INTO D1576 EWELME ROAD DROP OFF AND LOAD AT ZOZAYI (SHOPPING COMPLEX) TEMPORARY ALLOCATED TAXI RANK PROCEED TURN LEFT INTO CLEVE ROAD DROP OFF AND LOAD AT GOLF PARK DROP OFF AND LOAD PROCEED TO HENLY ON KLIP ZOZAYI TEMPORARY ALLOCATED TAXI RANK DROP OFF AND LOAD AND RETURN BACK THE SAME ROUTE TO MEYERTON MAIN TAXI RANK.
- 7.1.1.9. PALM SPRINGS TEMPORARY ALLOCATED TAXI RANK (Origin), MEYERTON (MAIN TAXI RANK) (Destination) -GPSDMMATA0902(1000211001J400050918)FROM PALM SPRINGS TEMPORARY ALLOCATED TAXI RANK LOAD, TURN RIGHT HAMILTON ROAD TURN LEFT INTO MOLEKO STREET TURN LEFT STERLING ROAD TURN RIGHT WELGEVONDEN ROAD TURN LEFT INTO THE TAXI RANK EXTENSION 10 LOAD AND TURN LEFT WELGEVONDEN ROAD ALONG THE ROUTE DROP OFF AND LOAD TURN LEFT INTO DE DEUR ROAD ROSE ROAD TURN RIGHT INTO JOHANNESURG VEREENIGING ROAD TURN LEFT INTO MEYERTON ROAD JOHAN LE ROUX ROAD TURN RIGHT GALLOWAY STREET (BUS TERMINUS) DROP OFF AND LOAD RETURN BACK TO GALLOWAY STREET TURN LEFT TO DIENSLAAN ROAD TURN RIGHT FENTON STREET TURN LEFT BOET KRUGER ROAD NOORD TUN LEFT MEYER STREET TURN LEFT INTO MEYERTON MAIN TAXI RANK DROP OFF AND LOAD RETURN BACK THE SAME ROUTE TO PALMSPRINGS TEMPORARY ALLOCATED TAXI RANK.
- 7.1.1.1 BOITUMELO TEMPORARY ALLOCATED TAX RANK (Origin), MEYERTON (MAIN TAXI RANK) (Destination) -GPSDMMATA0903(1001J41001J400050920)FROM BOITUMELO TEMPORARY ALLOCATED TAXI RANK LOAD TURN LEFT INTO NELSON MANDELA ROAD TURN LEFT INTO R553 GOLDEN HIGHWAY TURN RIGHT INTO MOSHOESHOE STREET DROP OFF AND LOAD TURN LEFT INTO FRANK CHIKANE STREET TURN RIGHT INTO SELBOURNE ROAD DROP OFF AND LOAD TURN LEFT INTO EASTERN BY-PASS TURN RIGHT INTO UNION ROAD ALONG THE ROUTE DROP OFF AND LOAD JOIN ROSE ROAD AND TURN RIGHT INTO JOHANNESBURG VEREENIGING ROAD TURN LEFT INTO WEILBACH ROAD DROP OFF AND LOAD JOHAN LE ROUX ROAD TURN RIGHT GALLOWAY STREET (BUS TERMINUS) DROP OFF AND LOAD RETURN BACK TO GALLOWAY STREET TURN LEFT TO DIENSLAAN ROAD TURN RIGHT FENTON STREET TURN LEFT BOET KRUGER ROAD TURN LEFT MEYER STREET TURN LEFT INTO MEYERTON MAIN TAXI RANK DROP OFF AND LOAD RETURN BACK THE SAME ROUTE TO BOITUMELO TEMPORARY ALLOCATED TAXI RANK.

- 1) AOGPGP0116763 2) SA MADUNA 6902095413085 1
- 3) 21402 ZONE 14, SEBOKENG, SEDIBENG, 1983 VAAL WITWATERSRAND TAXI ASSOCIATION

4) not available New OL

5) 1 x 15 (Seating) Gazette Number: GPGWR148 (24 Jun 2015)

- 6)
- 7.1.) Proposed List of Routes
- 7.1.1.) Minibus taxi-type service
- 7.1.1.1 VEREENIGING TAXIDO JUCTION TAXI RANK (Origin), THOKOZA LETSOHO SHOPPING CENTRE TEMPORARY ALLOCATED TAXI RANK (Destination) - GPSDMVWTA1910(1001I31000AG10051424)FROM VEREENIGING TAXIDO JUNCTION TAXI RANK LOAD TURN RIGHT INTO UNION ROAD TURN LEFT INTO DE VILLIERS STREET TURN RIGHT INTO VOORTREKKER STREET JOIN JOHANNESBURG ROAD R82 ON- RAMP INTO R59, OFF RAMP INTO KLIPREVIER WEG TURN LEFT INTO R550 HEIDELBERG ROAD TURN LEFT INTO ALRODE ROAD PROCEED STRAIGHT PASS TOKOZA STATION TURN LEFT INTO KHUMALO STREET TURN LEFT INTO HOSPITAL ROAD AND TURN RIGHT INTO TOKOZA LETSOHO SHOPPING CENTRE TEMPORARY ALLOCATED TAXI RANK DROP OFF AND LOAD RETURN BACK THE SAME ROUTE TO VEREENIGING TAXIDO JUNCTION TAXI RANK.
- 7.1.1.2. VEREENIGING TAXIDO JUCTION TAXI RANK (Origin), PRETORIA BOSMAN STATION TAXI RANK (Destination) -GPSDMVWTA1907(1001HW1001K110051423)FROM VEREENIGING TAXIDO JUNCTION TAXI RANK LOAD TURN RIGHT INTO UNION ROAD TURN LEFT INTO DE VILLIERS STREET TURN RIGHT INTO VOORTREKKER STREET JOIN JOHANNESBURG R82 PROCEED STRAIGHT CORNER ROSE AVENUE AND R82 DROP OFF AND LOAD AT WALKERVILLE DROP OFF AT JACKSONS FARM DROP OFF PROCEED STRAIGHT TURN LEFT INTO SOUTH-GATE MALL DROP OFF AND JOIN M1, OFF RAMP INTO M2 EAST AND OFF RAMP LEFT INTO RISSIK STREET PROCEED AND TURN RIGHT INTO PLEIN STREET TURN RIGHT INTO WANDERERS STREET DROP OFF AND LOAD TURN RIGHT INTO JEPPE STREET PROCEED STRAIGHT DOWN AND TURN LEFT INTO WEST STREET AND TURN RIGHT INTO JOHANNESBURG WESTGATE TAXI RANK DROP OFF AND LOAD AND RETURN BACK AND TURN RIGHT INTO HALL STREET TURN RIGHT INTO TRUMP STREET TURN RIGHT INTO SELBY TURN LEFT INTO M1 SOUTH AND JOIN R82 BACK THE SAME ROUTE TO VEREENIGING TAXIDO JUNCTION TAXI RANK PLATFORM 34 & 35.
- 7.1.1.3. RESIDENSIA TEMPORARY ALLOCATED TAXI RANK (Origin), BEVERLEY HILLS TEMPORARY ALOOCATED TAXI RANK (Destination) - GPSDMVWTA1915(1001HT1001JJ00051422)FROM RESIDENSIA TEMPORARY TAXI RANK LOAD JOIN SEBE STREET TURN LEFT INTO RESIDENSIA RAILWAY STATION TURN LEFT INTO SEBE STREET TURN LEFT INTO JOHAN VAN DER MERWE STREET DROP OFF AND LOAD PROCEED STRAIGHT JOIN SELBOURNE STREET TURN RIGHT INTO MOSHOESHOE ROAD DROP OFF AND LOAD PROCEED STRAIGHT TO MACHAENENG SHOPPING COMPLEX DROP OFF AND LOAD PROCEED STRAIGHT TURN LEFT INTO EASTERN ROAD CORNER EASTERN ROAD & R553 (BEVERLY HILLS SHOPPING COMPLEX) DROP OFF AND LOAD RETURN BACK THE SAME ROUTE TO RESIDENSIA TEMPORARY ALLOCATED TAXI RANK.
- 7.1.1.4. RESIDENSIA STATION TEMPORARY ALLOCATED TAXI RANK (Origin), PALM SPRINGS TEMPORARY ALLOCATED TAXI RANK (Destination) - GPSDMVWTA1912(1001JK1001J800051421)FROM RESIDENSIA TEMPORARY ALLOCATED TAXI RANK TURN LEFT INTO EASTERN BY-PASS DROP OFF AND LOAD TURN LEFT INTO WELGEVONDEN ROAD CORNER WELGEVONDEN AND LAKESIDE DROP OFF AND LOAD PROCEED STRAIGHT ON WELGEVONDEN ROAD AT CORNER WELGEVONDEN AND EVATON NORTH DROP OFF AND LOAD TURN LEFT INTO EAGLE ROAD TURN RIGHT INTO FALCON ROAD TURN LEFT INTO PALMSPRINGS TEMPORARY ALLOCATED TAXI RANK DROP OFF AND LOAD AND RETURN BACK THE SAME ROUTE TO RESIDENSIA TEMPORARY ALLOCATED TAXI RANK.
- 7.1.1.5. RESIDENSIA STATION TEMPORARY ALLOCATED TAXI RANK (Origin), LENASIA STATION MAIN TAXI RANK (Destination) - GPSDMVWTA1916(1001JK1001HJ10051420)FROM RESIDENSIA TEMPORARY ALLOCATED TAXI RANK LOAD TURN LEFT INTO EASTERN BY-PASS ROAD ALONG THE ROUTE DROP OFF AND LOAD TURN LEFT INTO WOLGEVONDEN ROAD DROP OFF AND LOAD PROCEED STRAIGHT AND JOIN R553 GOLDEN HIGHWAY CORNER WOLGEVONDEL & R553 DROP OFF AND LOAD TURN RIGHT INTO GOLDEN HIGHWAY R553 PROCEED STRAIGHT ALONG R553 TURN LEFT INTO R558 PROCEED STRAIGHT TURN RIGHT INTO R558 PROCEED STRAIGHT TURN LEFT INTO P10 AND TURN RIGHT INTO R554 ALONG THE ROUTE DROP OFF AND LOAD UP UNTIL TURN RIGHT INTO LENASIA TEMPORARY ALLOCATED TAXI RANK DROP OFF AND LOAD RETURN BACK THE SAME ROUTE TO BOITUMELO TEMPORARY ALLOCATED TAXI RANK.
- 7.1.1.6. MOTLALEPULA TAXI RANK (Origin), JOHANNESBURG WESGATE TAXI RANK (Destination) -GPSDMVWTA1902A2(1001JC1001GC10051256)FROM MOTLALEPULA TAXI RANK LOAD TURN LEFT AT MOSOHENG POST OFFICE ALONG THE ROUTE TILL GOBIZ TWALA DROP OFF AND LOAD, TURN RIGHT PASS BOTEBO –TSEBO HIGH SCHOOL TURN LEFT INTO ZONE 14 CORNER ZONE 14 & 13 TURN RIGHT PROCEED STRAIGHT AND TURN LEFT INTO MOSHOESHOE ROAD, AT THE CORNER OF 13 & 10 DROP OFF AND LOAD ALONG THE ROUTE DROP OFF AND LOAD, PROCEED STRAIGHT AND TURN LEFT INTO SABELO PHAMA

STREET DROP OFF AND LOAD, TURN RIGHT INTO GOLDEN HIGHWAY R553 AND TURN LEFT INTO R54 OFF RAMP INTO N1 SOUTH PROCEED STRAIGHT PASS GRASMERE TOLL PLAZA PASS SOUTH-GATE MALL INTO M1 NORTH OFF RAMP INTO BOOYSENS ROAD JOIN SAUER STREET DROP OFF TURN RIGHT INTO BREE STREET PROCEED STRAIGHT TURN LEFT INTO KING GEORGE STREET DROP OFF TURN LEFT INTO WOLMARANS STREET AND TURN LEFT INTO WANDERERS STREET DROP OFF AND LOAD PROCEED STRAIGHT AND TURN RIGHT INTO JEPPE STREET PROCEED STRAIGHT AND TURN LEFT INTO WEST STREET AND TURN RIGHT INTO JOHANNESBURG WESTGATE TAXI RANK DROP OFF AND LOAD AND RETURN BACK THE SAME ROUTE TO MOTLALEPULA TAXI RANK.

- 7.1.1.7. MOTLALEPULA TAXI RANK (Origin), JOHANNESBURG WESGATE TAXI RANK (Destination) -GPSDMVWTA1902(1001JC1001GC10051255)FROM MASENKENG ZONE 7 TEMPORARY ALLOCATED TAXI RANK LOAD TURN LEFT INTO SELBOURNE STREET, TURN RIGHT INTO MOSHOESHOE ROAD TURN LEFT INTO EASTERN ROAD TURN RIGHT INTO GOLDEN HIGHWAY R553 DROP OFF AND LOAD. ALONG THE ROUTE DROP OFF AND LOAD UNTIL EVATON WEST, GRACELAND DROP OFF ORANGE FARM DROP OFF DRIEZIEK DROP OFF TURN RIGHT INTO MEYERTON ROAD DROP OFF, TURN LEFT INTO R82 JOHANNESBURG ROAD AT JACKSONS PARK DROP OFF PROCEED STRAIGHT TILL TURN LEFT INTO SOUTH-GATE MALL DROP OFF JOIN M1 NORTH OFF RAMP AT M2 CITY BY-PASS SELBY DROP OFF TURN LEFT INTO SAUER STREET TURN RIGHT INTO PLEIN STREET TURN RIGHT INTO WANDERERS STREET DROP OFF AND LOAD TURN RIGHT INTO JEPPE STREET PROCEED STRAIGHT DOWN AND TURN LEFT INTO WEST STREEET AND TURN RIGHT INTO JOHANNESBURG WESTGATE TAXI RANK DROP OFF AND LOAD AND RETURN BACK AND TURN RIGHT INTO HALL STREET TURN RIGHT INTO TRUMP STREET TURN RIGHT INTO SELBY TURN LEFT INTO M1 SOUTH AND JOIN R82 BACK THE SAME ROUTE TO MASENKENG ZONE 7 TEMPORARY ALLOCATED TAXI RANK.
- 7.1.1.8. VEREENIGING TAXIDO JUNCTION TAXI RANK PLATFORM 34 & 35 (Origin), JOHANNESBURG WESGATE TAXI RANK (Destination) - GPSDMVWTA1906(1001I21001L610051431)FROM VEREENIGING TAXIDO JUNCTION TAXI RANK LOAD TURN RIGHT INTO UNION ROAD TURN LEFT INTO DE VILLIERS STREET TURN RIGHT INTO VOORTREKKER STREET JOIN JOHANNESBURG R82 PROCEED STRAIGHT, CORNER ROSE AVENUE AND R82 DROP-OFF AND LOAD AT WALKERVILLE DROP-OFF AT JACKSONS FARM DROP-OFF PROCEED STRAIGHT TURN LEFT INTO SOUTH-GATE MALL DROP-OFF AND JOIN M1, OFF RAMP INTO M2 EAST AND OFF-RAMP LEFT INTO RISSIK STREET, PROCEED AND TURN RIGHT INTO PLEIN STREET, TURN RIGHT INTO WANDERERS STREET DROP-OFF AND LOAD TURN RIGHT INTO JEPPE STREET PROCEED STRAIGHT DOWN AND TURN LEFT INTO WEST STREET AND TURN RIGHT INTO JOHANNESBURG WESTGATE TAXI RANK DROP-OFF AND LOAD AND RETURN BACK AND TURN RIGHT INTO HALL STREET TURN RIGHT INTO RUMP STREET TURN RIGHT INTO SELBY TURN LEFT INTO M1 SOUTH AND JOIN R82 BACK THE SAME ROUTE TO VEREENIGING TAXIDO JUNCTION TAXI RANK PLATFORM 34& 35
- 7.1.1.9. VEREENIGING TAXIDO JUNCTION TAXI RANK PLARFORM 37 (Origin), DONDONALD TAXI RANK (Destination) -GPSDMVWTA1908(1001GD1000HU10051429)FROM VEREENIGING TAXIDO JUNCTION TAXI RANK LOAD TURN RIGHT INTO UNION ROAD TURN LEFT INTO DE VILLIERS STREET TURN RIGHT INTO VOORTREKKER STREET JOIN JOHANNESBURG R82 ON- RAMP INTO R59, OFF RAMP ON N12 AND ON-RAMP ON N3 PRETORIA OFF RAMP AT N12 AND JOIN ALBANY STREET AND TURN RIGHT INTO AND TURN LEFT INTO PARK STREET PROCEED STRAIGHT TURN RIGHT INTO RAILWAY STREET AND TURN LEFT INTO GERMISTON RAILWAY STATION TAXI RANK DROP OFF AND LOAD RETURN BACK THE SAME ROUTE TO VEREENIGING TAXIDO JUNCTION TAXI RANK PLATFORM 37.
- 7.1.1.1 VEREENIGING TAXIDO JUCTION TAXI RANK (Origin), BENONI STATION TAXI RANK (Destination) -GPSDMVWTA1909(1001I31000P110051428)FROM VEREENIGING TAXIDO JUNCTION TAXI RANK LOAD TURN RIGHT INTO UNION ROAD TURN LEFT INTO DE VILLIERS STREET TURN RIGHT INTO VOORTREKKER STREET JOIN JOHANNESBURG R82 ON- RAMP INTO R59, OFF RAMP INTO KLIPREVIER WEG TURN LEFT INTO R550 HEIDELBERG ROAD PROCEED STRAIGHT CORNER RIETFONTEIN WEG AND HEIDELBERG ROAD DROP OFF AND LOAD PROCEED AND TURN LEFT INTO BENONI ROAD JOIN ATLAS ROAD PASS APEX, TURN LEFT INTO BENONI RAILWAY STATION TAXI RANK DROP OFF AND PROCEED JOIN LINTON-JONES STREET DROP OFF IN BOKSBURG AND RETURN BACK TO BENONI RAILWAY STATION TAXI RANK LOAD AND RETURN BACK THE SAME ROUTE TO VEREENIGING TAXIDO JUNCTION TAXI RANK.
- 7.1.1.1 MUTHIHOUSE TEMPORARY ALLOCATED TAXI RANK (Origin), PALM SPRINGS TEMPORARY ALLOCATED TAXI RANK (Destination) - GPSDMVWTA1911A(10001Z1001J800051416)FROM MUTHIHOUSE TEMPORARY ALLOCATED TAXI RANK LOAD TURN RIGHT INTO HAMILTON ROAD ALONG THE ROUTE DROP OFF AND LOAD PROCEED STRAIGHT TURN RIGHT INTO EAGLE STREET AND TURN LEFT INTO VOLGEWONDEN ROAD AND TURN RIGHT INTO FALCON ROAD AND TURN RIGHT INTO PALMSPRINGS TEMPORARY ALLOCATED TAXI RANK DROP OFF AND LOAD RETURN BACK THE SAME ROUTE TO MUTHIHOUSE TEMPORARY ALLOCATED TAXI RANK.
- 7.1.1.1 PALM SPRINGS TEMPORARY ALLOCATED TAXI RANK (Origin), POORTJIE MAIN TAXI RANK (Destination) -GPSDMVWTA1919(1001J81001H010051417)FROM PALM SPRINGS TEMPORARY ALLOCATED TAXI RANK LOAD TURN LEFT INTO FULCON STREET AND TURN LEFT INTO WOLGEVONDEL ROAD TURN LEFT INTO GOLDEN HIGHWAY R553 ALONG THE ROUTE DROP OFF AND LOAD TURN RIGHT INTO R25 RANDFONTEIN ROAD ALONG

THE ROUTE DROP OFF AND LOAD TURN RIGHT INTO POORTJIE TAXI RANK DROP OFF AND LOAD AND RETURN BACK THE SAME ROUTE TO PALM SPRINGS TEMPORARY ALLOCATED TAXI RANK.

- 7.1.1.1 PALM SPRINGS TEMPORARY ALLOCATED TAXI RANK (Origin), JOHANNESBURG VON BRANDIS TEMPORARY ALLOCATED TAXI RANK (Destination) - GPSDMVWTA1903(1001J81001L610051418)FROM PALMSPRINGS TEMPORARY ALLOCATED TAXI RANK LOAD TURN RIGHT INTO VOLGEWONDEN ROAD ALONG THE ROUTE PICK UP PROCEED STRAIGHT TURN LEFT INTO ROSE AVENUE VIA YRONSIDE AND DEBONIAR PARK DROP OFF AND LOAD TURN LEFT INTO R82 PROCEED STRAIGHT AND DROP OFF AND LOAD UNTIL RANDVAAL(LEFT TURN- OFF) AT WALKERVILLE DROP OFF, JACKSONS FARM DROP OFF PROCEED TURN LEFT INTO SOUTH-GATE MALL DROP OFF INTO M1 NORTH OFF RAMP AT M2 CITY BY-PASS SELBY DROP OFF TURN LEFT INTO SAUER STREET DROP OFF TURN RIGHT INTO BREE STREET PROCEED STRAIGHT TURN RIGHT INTO KRUIS STREET DROP OFF TURN RIGHT INTO JEPPE STREET AND TURN LEFT INTO VON BRANDIS TEMPORARY ALLOCATED TAXI RANK DROP OFF AND LOAD AND RETURN BACK THE SAME ROUTE TO PALM SPRINGS TEMPORARY ALLOCATED TAXI RANK.
- 7.1.1.1 PALM SPRINGS TEMPORARY ALLOCATED TAXI RANK (Origin), BARAGWANATH MAIN TAXI RANK (JOHANNESBURG) (Destination) - GPSDMVWTA1905(1001J81001GE10051419)FROM PALMSPRINGS TEMPORARY ALLOCATED TAXI RANK LOAD TURN LEFT INTO VOLGEWONDEN ROAD TURN RIGHT INTO GOLDEN HIGHWAY R553, PASS ORANGE FARM DROP OFF DRIEZIEK DROP OFF ENNERDALE DROP OFF ZAKARIA PARK DROP OFF LEHAE DROP OFF ELDORADO PARK DROP OFF TURN LEFT AT DEVELAND DROP OFF PASS AND TURN LEFT INTO EAST STREET DROP OFF UP TO POWER PARK GATE, AND TURN RIGHT TO OLD POTCHEFSTROOM ROAD AND TURN LEFT INTO CHRIS HANI BARAGWANATH HOSPITAL TAXI RANK DROP OFF AND LOAD, AND RETURN BACK THE SAME ROUTE TO PALM SPRINGS TEMPORARY ALLOCATED TAXI RANK.
- 7.1.1.1 MASENKENG ZONE 7 TEMPORARY ALLOCATED TAXI RANK (Origin), BARAGWANATH MAIN TAXI RANK (JOHANNESBURG) (Destination) - GPSDMVWTA1901(1001JL10008210051251)FROM MASENKENG ZONE 7 TEMPORARY ALLOCATED TAXI RANK LOAD TURN LEFT INTO SELBOURNE STREET, TURN RIGHT INTO MOSHOESHOE ROAD TURN LEFT INTO EASTERN ROAD TURN RIGHT INTO GOLDEN HIGHWAY R553 DROP OFF AND LOAD. ALONG THE ROUTE DROP OFF AND LOAD UNTIL EVATON WEST, GRACELAND DROP OFF ORANGE FARM DROP OFF DRIEZIEK DROP OFF ENNERDALE DROP OFF ZAKARIA PARK DROP OFF LEHAE DROP OFF ELDORADO PARK DROP OFF TURN LEFT AT DEVELAND DROP OFF PASS AND TURN LEFT INTO EAST STREET DROP OFF UP TO POWER PARK GATE, AND TURN RIGHT TO OLD POTCHEFSTROOM ROAD AND TURN LEFT INTO CHRIS HANI BARAGWANATH HOSPITAL TAXI RANK DROP OFF AND LOAD, AND RETURN BACK THE SAME ROUTE TO MASENKENG ZONE 7 TEMPORARY ALLOCATED TAXI RANK.
- 7.1.1.1 EVATON WEST EXT 11 (TEMPORARY ALLOCATED TAXI RANK) (Origin), WESTGATE SHOPPING MALL MAIN TAXI RANK (Destination) - GPSDMVWTA1918(1001IP1001GC10051250)FROM EVATON WEST TEMPORARY ALLOCATED TAXI RANK LOAD TURN LEFT INTO R553 GOLDEN HIGHWAY, GRACELAND DROP OFF ORANGE FARM DROP OFF DRIEZIEK DROP OFF TURN RIGHT INTO MEYERTON ROAD DROP OFF, TURN LEFT INTO R82 JOHANNESBURG ROAD AT JACKSONS PARK DROP OFF PROCEED STRAIGHT TILL TURN LEFT INTO SOUTH-GATE MALL DROP OFF JOIN M1 NORTH OFF RAMP AT M2 CITY BY-PASS SELBY DROP OFF TURN LEFT INTO SAUER STREET TURN RIGHT INTO PLEIN STREET TURN RIGHT INTO WANDERERS STREET DROP OFF AND LOAD TURN RIGHT INTO JEPPE STREET PROCEED STRAIGHT DOWN AND TURN LEFT INTO WEST STREEET AND TURN RIGHT INTO JOHANNESBURG WESTGATE TAXI RANK DROP OFF AND LOAD AND RETURN BACK AND TURN RIGHT INTO HALL STREET TURN RIGHT INTO TRUMP STREET TURN RIGHT INTO SELBY TURN LEFT INTO M1 SOUTH AND JOIN R82 BACK THE SAME ROUTE TO EVATON WEST TEMPORARY ALLOCATED TAXI RANK.
- 7.1.1.1 EVATON TEMPORARY ALLOCATED TAXI RANK (Origin), RUSTERVAAL TEMPORARY ALLOCATED TAXI RANK (Destination) - GPSDMVWTA1917(1001ID1001JN10051249)FROM EVATON TERMINUS TEMPORARY ALLOCATED TAXI RANK LOAD TURN LEFT JOIN ADAMS ROAD ALONG THE ROUTE DROP OFF AND LOAD PROCEE STRAIGHT TURN RIGHT INTO UNION ROAD PROCEED STRAIGHT TURN LEFT INTO UNION ROAD DROP OFF AND LOAD JOIN ROSE AVENUE ALONG THE ROUTE DROP OFF AND LOAD PROCEED STRAIGHT AND TURN RIGHT INTO R82 OLD JOHANNESBURG ROAD TURN LEFT INTO IQBAL STREET DROP OFF AND LOAD TURN LEFT INTO BILLAL STREET CORNER BILLAL STREET & PRAKASH STREET DROP OFF AND LOAD TURN LEFT INTO SONNERBLOM STREET TURN RIGHT INTO SEDER STREET TURN LEFT INTO TULP STREET TURN RIGHT INTO SONNERBLOM STREET DROP OFF AND LOAD AT CORNER SONNERBLOM STREET & KIAT STREET (RUSTERVAAL TEMPORARY ALLOCATED TAXI RANK RETURN BACK THE SAME ROUTE TO EVATON TERMINUS TEMPORARY ALLOCATED TAXI RANK.
- 7.1.1.1 PALM SPRINGS TEMPORARY ALLOCATED TAXI RANK (Origin), JOHANNESBURG VON BRANDIS TEMPORARY ALLOCATED TAXI RANK (Destination) - GPSDMVWTA1903A(1001J81001KS10051425)FROM PALMSPRINGS TEMPORARY ALLOCATED TAXI RANK LOAD TURN LEFT TO VOLGEVONDEN ROAD TURN RIGHT INTO R553 GOLDEN HIGHWAY, PASS ORANGE FARM DROP OFF DRIEZIEK DROP OFF, TURN RIGHT INTO MEYERTON ROAD DROP OFF, TURN LEFT INTO R82 JOHANNESBURG ROAD AT JACKSONS DROP OFF PROCEED STRAIGHT TILL TURN LEFT INTO SOUTH-GATE MALL DROP OFF JOIN M1 NORTH OFF RAMP INTO BOOYSENS

ROAD JOIN SAUER STREET DROP OFF TURN RIGHT INTO BREE STREET PROCEED STRAIGHT TURN RIGHT INTO KRUIS STREET DROP OFF TURN RIGHT INTO JEPPE STREET AND TURN LEFT INTO VON BRANDIS TEMPORARY ALLOCATED TAXI RANK DROP OFF AND LOAD AND RETURN BACK THE SAME ROUTE TO MOTLALEPULA TAXI RANK.

- 7.1.1.1 PALM SPRINGS TEMPORARY ALLOCATED TAXI RANK (Origin), VEREENIGING TAXIDO JUNCTION PLATFORM 41 & 42 (Destination) - GPSDMVWTA1904(1001J81001IN00051427)FROM PALMSPRINGS TEMPORARY ALLOCATED TAXI RANK LOAD TURN RIGHT INTO VOLGEWONDEN ROAD PROCEED STRAIGHT AND TURN LEFT INTO ROSE AVENUE ALONG THE ROUTE DROP OFF AND LOAD AND TURN RIGHT INTO R82 JOHANNESBURG ROAD DROP OFF AND LOAD AT CORNER R82 AND ROSE AVENUE DROP OFF AND LOAD PROCEED STRAIGHTALONG R82 DROP OFF AND LOAD AT CORNER MEYERTON ROAD AND R82 PROCEED STRAIGHT DROP OFF AND LOAD PROCEED STRAIGHT DROP OFF AND LOAD AT CORNER VAN DER MERWE STREET AND R82 PROCEED STRAIGHT DROP OFF AND LOAD AT IQBAL STREET AND R82 PROCEED STRAIGHT DROP OFF AND LOAD AT CORNER SONNERBLOM AND R82 AT DAMFONTEIN FRUIT MARKET DROP OFF AND LOAD PROCEED STRAIGHT ALONG R82 AT WALDRIFT DROP OFF AND LOAD AT CORNER BERIL ROAD AND R82 P DROP OFF AND LOAD AT CORNER ZEA AVENUE AND R82 DROP OFF AND LOAD AT CORNER PHEONIX AND R82 PROCEED DROP OFF AND LOAD AT CORNER RING ROAD AND R82 PROCEED DROP OFF AND LOAD AT CORNER HOUTKOP ROAD AND R82 DROP OFF AND LOAD AT FARRADAY STREET AND R82 DROP OFF AND LOAD AT CORNER GENERAL SMUTS ROAD AND R82 DROP OFF AND LOAD PROCEED STRAIGHT ALONG VOORTREKKER STREET TURN LEFT INTO UNION STREET TURN LEFT INTO TAXIDO JUNCTION TAXI RANK PLATFORM 41 & 42 LOAD AND RETURN THE SAME ROUTE TO PALMSPRINGS TEMPORARY ALLOCATED TAXI RANK.
- 7.1.1.2 MUTHIHOUSE TEMPORARY ALLOCATED TAXI RANK (Origin), PALM SPRINGS TEMPORARY ALLOCATED TAXI RANK (Destination) - GPSDMVWTA1911(10001Z1001J800051415)FROM MUTHIHOUSE TEMPORARY ALLOCATED TAXI RANK LOAD TURN RIGHT INTO HAMILTON ROAD ALONG THE ROUTE DROP OFF AND LOAD PROCEED STRAIGHT TURN LEFT INTO EAGLE STREET TURN RIGHT INTO CHESTNUT STREET TURN RIGHT INTO PALM STREET TURN LEFT TO FALCON STREET AND TURN LEFT INTO PALM SPRINGS TEMPORARY ALLOCATED TAXI RANK RETURN THE SAME ROUTE TO MUTHIHOUSE TEMPORARY ALLOCATED TAXI RANK.
- 7.1.1.2 MUTHIHOUSE TEMPORARY ALLOCATED TAXI RANK (Origin), EVATON NORTH (CORNER WELGEVONDEL ROAD & RABOTAPI ROAD) TEMPORARY ALLOCATED TAXI RANK (Destination) -GPSDMVWTA1914(10001Z1001JE00051414)FROM MUTHI HOUSE TEMPORARY ALLOCATED TAXI RANK LOAD TURN RIGHT INTO ADAMS ROAD ALONG THE ROUTE DROP OFF AND LOAD TURN LEFT INTO CRADOCK ROAD AT RABOTAPI GARAGE DROP OFF AND LOAD TURN LEFT INTO STEERLING ROAD DROP OFF AND LOAD JOIN RABOTAPI ROAD EVATON NORTH ALONG THE ROUTE DROP OFF AND LOAD AT CORNER WELGEVONDEL ROAD & RABOTAPI ROAD TEMPORARY ALLOCATED TAXI RANK IN EVATON NORTH DROP OFF AND LOAD RETURN BACK THE SAME ROUTE TO MUTHI HOUSE TEMPORARY ALLOCATED TAXI RANK.
- 7.1.1.2 MOTLALEPULA TAXI RANK (Origin), JOHANNESBURG WESGATE TAXI RANK (Destination) -GPSDMVWTA1902A1(1001JC1001GC10051254)FROM MOTLALEPULA TAXI RANK LOAD TURN LEFT AT MOSOHENG POST OFFICE ALONG THE ROUTE TILL GOBIZ TWALA DROP OFF AND LOAD, TURN RIGHT PASS BOTEBO –TSEBO HIGH SCHOOL TURN LEFT INTO ZONE 14 CORNER ZONE 14 & 13 TURN RIGHT PROCEED STRAIGHT AND TURN LEFT INTO MOSHOESHOE ROAD, AT THE CORNER OF 13 & 10 DROP OFF AND LOAD ALONG THE ROUTE DROP OFF AND LOAD, PROCEED STRAIGHT AND TURN LEFT INTO SABELO PHAMA STREET DROP OFF AND LOAD, TURN RIGHT INTO GOLDEN HIGHWAY R553 AND TURN LEFT INTO R54 OFF RAMP INTO N1 SOUTH PROCEED STRAIGHT PASS GRASMERE TOLL PLAZA PASS SOUTH-GATE MALL INTO M1 NORTH OFF RAMP AT M2_CITY BY-PASS SELBY DROP OFF TURN LEFT INTO SAUER STREET DROP OFF TURN RIGHT INTO BREE STREET PROCEED STRAIGHT TURN LEFT INTO KING GEORGE STREET DROP OFF TURN LEFT INTO WOLMARANS STREET AND TURN LEFT INTO WANDERERS STREET DROP OFF AND LOAD PROCEED STRAIGHT AND TURN RIGHT INTO JEPPE STREET PROCEED STRAIGHT AND TURN LEFT INTO WEST STREET AND TURN RIGHT INTO JOHANNESBURG WESTGATE TAXI RANK DROP OFF AND LOAD AND RETURN BACK THE SAME ROUTE TO MOTLALEPULA TAXI RANK.
- 7.1.1.2 MASENKENG ZONE 7 TEMPORARY ALLOCATED TAXI RANK (Origin), WESTGATE SHOPPING MALL MAIN TAXI RANK (Destination) - GPSDMVWTA1913A(1001JL1001GC10051252)FROM MASENKENG ZONE 7 TEMPORARY ALLOCATED TAXI RANK LOAD TURN LEFT INTO SELBOURNE STREET, JOIN JOHAN VAN DER MERWE STREET TURN LEFT INTO SEBE STREET AND TURN RIGHT INTO ROSE AVENUE TURN LEFT INTO R82 JOHANNESBURG ROAD AT WALKERVILLE DROP OFF PROCEED AT JACKSONS PARK DROP OFF PROCEED STRAIGHT TILL TURN LEFT INTO SOUTH-GATE MALL DROP OFF JOIN M1 NORTH OFF RAMP INTO BOOYSENS ROAD JOIN SAUER STREET TURN RIGHT INTO PLEIN STREET TURN RIGHT INTO WAND ERRES STREET DROP OFF AND LOAD TURN RIGHT INTO JEPPE STREET PROCEED STRAIGHT DOWN AND TURN LEFT INTO WEST STREET AND TURN RIGHT INTO JOHANNESBURG WESTGATE TAXI RANK DROP OFF AND LOAD AND RETURN BACK AND TURN RIGHT INTO HALL STREET TURN RIGHT INTO TRUMP STREET TURN RIGHT INTO SELBY STREET TURN LEFT INTO M1 SOUTH AND JOIN R82 BACK THE SAME ROUTE TO MASENKENG ZONE 7 TEMPORARY

ALLOCATED TAXI RANK.

7.1.1.2 MASENKENG ZONE 7 TEMPORARY ALLOCATED TAXI RANK (Origin), WESTGATE SHOPPING MALL MAIN TAXI RANK (Destination) - GPSDMVWTA1913(1001JL1001GC10051253)FROM MASENKENG ZONE 7 TEMPORARY ALLOCATED TAXI RANK LOAD TURN LEFT INTO SELBOURNE STREET, TURN RIGHT INTO MOSHOESHOE ROAD TURN LEFT INTO EASTERN ROAD TURN RIGHT INTO GOLDEN HIGHWAY R553 DROP OFF AND LOAD. ALONG THE ROUTE DROP OFF AND LOAD UNTIL EVATON WEST, GRACELAND DROP OFF ORANGE FARM DROP OFF DRIEZIEK DROP OFF TURN RIGHT INTO MEYERTON ROAD DROP OFF, TURN LEFT INTO R82 JOHANNESBURG ROAD AT JACKSONS PARK DROP OFF PROCEED STRAIGHT TILL TURN LEFT INTO SOUTH-GATE MALL DROP OFF JOIN M1 NORTH OFF RAMP AT M2 CITY BY-PASS SELBY DROP OFF TURN LEFT INTO SAUER STREET TURN RIGHT INTO PLEIN STREET TURN RIGHT INTO WANDERERS STREET DROP OFF AND LOAD TURN RIGHT INTO JEPPE STREET PROCEED STRAIGHT DOWN AND TURN LEFT INTO WEST STREET AND TURN RIGHT INTO JOHANNESBURG WESTGATE TAXI RANK DROP OFF AND LOAD AND RETURN BACK AND TURN RIGHT INTO HALL STREET TURN RIGHT INTO TRUMP STREET TURN RIGHT INTO SELBY TURN LEFT INTO M1 SOUTH AND JOIN R82 BACK THE SAME ROUTE TO MASENKENG ZONE 7 TEMPORARY ALLOCATED TAXI RANK.

- 1) AOGPGP0116895 2) S.L.P BERENG 4905275626089 2
- 3) 4032 SEME STR, MOHLAKENG STR, RANDFONTEIN, 1760 RANDFONTEIN TAXI OWNERS ASSOCIATION
 5) 1 x 13 (Seating)

Gazette Number: GPGWR148 (24 Jun 2015)

- 4) not available New OL
- 6)

7.1.) Proposed List of Routes

7.1.1.) Minibus taxi-type service

- 7.1.1.1. MOHLAKENG MAIN TAXI RANK (@ Four Square shopping complex) (Origin), COOKE 1,2 & 3 MINE MINI TAXI RANK (Destination) - GPWRDMRATOA1622(1001FZ1001G800050248)FROM MOHLAKENG MAIN TAXI RANK AT FOURSQUARE SHOPPING MALL, LOAD, TURN RIGHT INTO RALERATA STREET, PROCEED PASS MUNICIPALITY OFFICES, PROCEED EXITING MOHLAKENG TOWNSHIP, TURN RIGHT INTO ZUURBEKOM ROAD, PROCEED PASS TOEKOMSRUS, PROCEED PASS MOHLAKENG EXTENSION SEVEN, PROCEED TURN RIGHT INTO COOKE 1 MINI TAXI RANK, DROP OFF AND LOAD, AND TURN BACK TO ZUURBEKOM ROAD, TURN RIGHT INTO ZUURBEKOM ROAD, PROCEED TURN RIGHT INTO R28 (WESTONARIA ROAD), PROCEED AND TURN LEFT INTO COOKE 2 MINI TAXI RANK, DROP OFF AND LOAD, PROCEED TO COOKE 3 MINI TAXI RANK, DROP OFF AND LOAD.BACK SAME ROUTE.
- 7.1.1.2. MOHLAKENG MAIN TAXI RANK (@ Four Square shopping complex) (Origin), RANDFONTEIN STATION MAIN TAXI RANK (VIA AUREUS INDUSTRIAL AREA) (Destination) - GPWRDMRATOA1623(1001FZ1001GB00050245)FROM MOHLAKENG MAIN TAXI RANK AT FOUR SQUARE SHOPPING MALL, LOAD, TURN LEFT INTO RALERATA STREET, PROCEED PAST MUNICIPALITY OFFICES, PROCEED EXITING MOHLAKENG LOCATION, TURN LEFT INTO R559, PROCEED AND CROSS R28 FOURWAY-STOP, PROCEED TURN LEFT INTO DODGE STREET, PROCEED TURN LEFT INTO STEYER STREET, PROCEED TO AUREUS, PROCEED TO PANELBEATERS, DROP OFF AND LOAD, PROCEED INTO FEDLER STREET, DROP OFF AND LOAD, PROCEED TURN LEFT INTO THE RANDFONTEIN STATION MAIN TAXI RANK, DROP OFF AND LOAD

ALTERNATIVELY: FROM R559; PROCEED WITH R559 PASS DODGE STREET AND TURN RIGHT INTO BUSSING STREET DROP OFF AND LOAD, PROCEED TO AUREUS, PROCEED AND TURN RIGHT INTO MERCEDES STREET, PROCEED TURN LEFT INTO FEDLER, PROCEED AND TURN LEFT INTO RANDFONTEIN MAIN TAXI RANK, DROP OFF AND LOAD.BACK THE SAME ROUTE

7.1.1.3. RANDFONTEIN STATION MAIN TAXI RANK (Origin), RIETVLEI EXT 1 & 2 TAXI RANK (Destination) -GPWRDMRATOA1605(1001G11001G400050237)REITVLEI 1 FROM RANDFONTEIN STATION MAIN TAXI RANK, LOAD, TURN LEFT INTO RAILWAY STREET, TURN RIGHT INTO 9TH STREET, TURN LEFT INTO MAIN REEF ROAD, TURN RIGHT INTO R41 ROAD, PROCEED PASS REITVALLEI EXT 2&3, TURN RIGHT INTO SAN PIPER, PROCEED AND TURN LEFT INTO SWANNEVILL MAIN TAXI RANK, DROP OFF AND LOAD. RETURN USING THE SAME ROUTE. REITVLEI 2 FROM RANDFONTEIN STATION MAIN TAXI RANK, LOAD TURN LEFT INTO RAILWAY STREET, TURN RIGHT INTO 9TH STREET, TURN LEFT INTO MAIN REEF ROAD, TURN RIGHT INTO RAILWAY STREET, TURN RIGHT INTO 9TH STREET, TURN LEFT INTO MAIN REEF ROAD, TURN RIGHT INTO R41 ROAD, PROCEED AND TURN RIGHT INTO BASHAAD AVENUE, DROP OFF, TURN RIGHT INTO THIRD AVENUE, DROP OFF, PROCEED AND TURN LEFT INTO REITVALEI MAIN TAXI RANK, DROP OFF AND LOAD BACK THE SAME ROUTE.

- 7.1.1.4. MOHLAKENG MAIN TAXI RANK (@ Four Square shopping complex) (Origin), GREENHILLS/ RANDGATE MAIN TAXI RANK (Destination) - GPWRDMRATOA1624(1001FZ1001G900050244)FROM MOHLAKENG MAIN TAXI RANK AT FOURSQUARE SHOPPING MALL, LOAD, TURN LEFT INTO RALERATA STREET, PROCEED AND EXIT MOHLAKENG TOWNSHIP, TURN LEFT INTO R559, PROCEED AND TURN LEFT INTO R28 PROCEED AND JOIN MAIN REEF ROAD, PROCEED AND PASS RANDFONTEIN TOWN, PROCEED TO CENTRAL SHOPPING COMPLEX, DROP OFF AND LOAD, PROCEED TO DELMAS MILLING COMPNY, DROP OFF AND LOAD, TURN LEFT INTO CEMETARY ROAD, PROCEED AND TURN RIGHT INTO NOORD STREET, PROCEED OVER THE BRIDGE, PASS HOMESTEAD AVENUE, PROCEED AND TURN LEFT INTO GREENHILL AVENUE, DROP OFF AND LOAD, PROCEED TO GREENHILLS MAIN TAXI RANK, DROP OFF AND LOAD, PROCEED AND TURN RIGHT INTO STEGMAN STREET, DROP OFF AND LOAD, PROCEED AND TURN LEFT INTO UNIE STREET, PROCEED TO RANGRATE SPAR, DROP OFF AND LOAD, TURN LEFT INTO LAZAR STREET, PROCEED TO RANGRATE SPAR, DROP OFF AND LOAD, TURN LEFT INTO LAZAR STREET, PROCEED AND TURN RIGHT INTO TUBBS STREET, PROCEED AND TURN RIGHT INTO SUTHERLAND, PROCEED AND TURN RIGHT FEDLER STREET, TURN LEFT INTO RANDFONTEIN STATION MAIN TAXI RANK. RETURN BACK USING SAME ROUTE
- 7.1.1.5. MOHLAKENG MAIN TAXI RANK (@ Four Square shopping complex) (Origin), KRUGERSDORP STATION MAIN TAXI RANK (Destination) - GPWRDMRATOA1627(1001FZ1001GA10050242)FROM MOHLAKENG FOUR SQUARE MAIN TAXI RANK, LOAD, TURN LEFT INTO RALERATA STREET, PROCEED AND TURN LEFT INTO R559, PROCEED TO FOURWAY STOP, TURN RIGHT INTO R28, PROCEED AND TURN LEFT INTO FIRST STREET, PROCEED TO

T-JUNCTION, TURN RIGHT INTO FEDLER STREET, PROCEED INTO RAILWAY STREET, PROCEED TO DELMAS 3-WAY STOP, TURN LEFT INTO R28, PROCEED PASS UNCLE HARRY'S ROADHOUSE, PROCEED PASS ROBENSON STATION, PROCEED MILLSIDE STATION, DROP OFF AND LOAD, PROCEED TO WESTRAND MINE, DROP OFF AND LOAD, TURN LEFT INTO MONUMENT STREET, PROCEED AND TURN RIGHT INTO STATION STREET, DROP OFF AND LOAD, PROCEED AND TURN LEFT INTO KRUGERSDORP STATION MAIN TAXI RANK, PROCEED AND TURN LEFT INTO MARKET STREET, PROCEED AND TURN LEFT INTO COMMISSIONER STREET, PROCEED TO ACKERMANS STORE DROP OFF, PROCEED AND TURN LEFT INTO MONUMENT STREET, PROCEED TO KRUGERSDORP STATION MAIN TAXI RANK, DROP OFF AND LOAD.

RETURN ON SAME ROUTE

7.1.1.6. MOHLAKENG MAIN TAXI RANK (@ Four Square shopping complex) (Origin), RANDFONTEIN STATION MAIN TAXI RANK (and Village Street Taxi Rank) (Destination) - GPWRDMRATOA1601(1001FZ1001G000050240)FROM MOHLAKENG FOUR SQUARE MAIN TAXI RANK, LOAD, TURN LEFT INTO RALERATA STREET AND PROCEED THROUGH RALERATA STREET AND TURN LEFT INTO R559, AT 4-WAY STOP TURN RIGHT INTO R28, TURN RIGHT INTO FIRST STREET, PROCEED AND TURN LEFT INTO FEDLER STREET, TURN LEFT INTO RANDFONTEIN STATION MAIN TAXI RANK, DROP OFF AND LOAD. RETURN SAME ROUTE

ALTERNATIVELY AFTER R28, PROCEED AND TURN LEFT INTO SECOND STREET, TURN RIGHT INTO VILLAGE STREET, DROP OFF AND LOAD AT VILLAGE TAXI RANK, PROCEED AND TURN LEFT INTO SUTHERLAND STREET, PROCEED AND TURN RIGHT INTO FEDLER STREET AND TURN LEFT INTO THE RANDFONTEIN STATION MAIN TAXI RANK, DROP OFF AND LOAD.

AND RETURN BACK ON THE SAME ROUTE.

7.1.1.7. RANDFONTEIN STATION MAIN TAXI RANK (Origin), PARK CITY MAIN TAXI RANK (Johannesburg) (Destination) -GPWRDMRATOA1604(1001G11000Z710050239)DEPARTURE FROM RANDFONTEIN STATION MAIN TAXI RANK, LOAD, TURN LEFT INTO RAILWAY STREET, PROCEED AND TURN RIGHT INTO NINETH STREET PROCEED AND TURN LEFT INTO R28 (MAIN REEF ROAD) UP TO THE ROBOTS, TURN RIGHT INTO R41, PROCEED AND PASS RIETVALLEI, PROCEED PASS LERATONG FOUR-WAY STOP, PROCEED PASS WITPOORTJIE, PROCEED PASS ROODEPOORT, PROCEED PASS ROBERTVILLE DROP OFF, PROCEED HIGHGATE DROP OFF, PROCEED PASS CRISIS STATION DROP OFF, PROCEED PASS LANGLAAGTE STATION, PROCEED PASS FORDSBURG, DROP OFF, PROCEED INTO MARKET STREET, PROCEED PASS WEST STREET DROP OFF, PROCEED PASS SOUR STREET, PROCEED PASS TO LOVEDAY STREET DROP OFF, PROCEED TO RISSIK STREET, DROP OFF, PROCEED TO KERK STREET DROP OFF, PROCEED AND TURN RIGHT INTO DE VILILERS, TURN LEFT INTO WANDERERS MAIN TAXI RANK, DROP OFF AND LOAD.

RETURN FROM PARK CITY TAXI RANK, TURN LEFT INTO WANDERERS STREET LEFT INTO WOLMARANS, PROCEED AND JOIN SMITH STREET, PROCEED AND JOIN M2 WEST, PROCEED TO MAIN REEF ROAD IN ROODEPOORT, PROCEED TO R41 UP TO RANDFONTEIN MAIN REEF ROAD, TURN LEFT INTO R28, TURN RIGHT INTO 8TH STREET TURN LEFT INTO RAILWAY STREET, TURN RIGHT INTO RANDFONTEIN MAIN TAXI RANK.

- 7.1.1.8. RANDFONTEIN STATION MAIN TAXI RANK (Origin), BRANDVLEI MINI TEMPORARY ALLOCATED TAXI RANK (Destination) GPWRDMRATOA1609(1001G11001G600050258)FROM RANDFONTEIN STATION MAIN TAXI RANK, LOAD, TURN RIGHT INTO STATION STREET, TURN LEFT INTO SUTHERLAND STREET, PROCEED TURN LEFT INTO POLLOCK STREET, PROCEED INTO 6TH STREET, PROCEED, TURN RIGHT INTO UNIE STREET IN RANDGATE, DROP OFF AND LOAD, PROCEED TURN LEFT INTO STEGMAN, PROCEED TURN RIGHT INTO BOTHA, PROCEED JOIN R41 PAST MASTER SHOPPING COMPLEX, DROP OFF AND LOAD, PROCEED PAST SUNGATE, DROP OFF AND LOAD, PROCEED PAST ELANDSVLEI DROP OFF AND LOAD, PROCEED PAST RAND RIDGE DROP OFF AND LOAD, PROCEED UP TO FOURWAY STOP, PROCEED PASS BRADVLEI TEMPORARY ALLOCATED TAXI RANK AND TURN LEFT INTO N14, DROP OFF AND LOAD, PROCEED TURN LEFT TO VOLSTRUISE R41, PROCEED PAST BOTHA FARM DROP OFF AND LOAD, RETURN TO BRANVLEI TEMPORARY ALLOCATED TAXI RANK, DROP OFF AND LOAD AND BACK SAME ROUTE TO RANDFONTEIN STATION MAIN TAXI RANK
- 7.1.1.9. RANDFONTEIN STATION MAIN TAXI RANK (Origin), CARLETONVILLE MAIN TAXI RANK (Destination) -GPWRDMRATOA1613(1001G110000M10050259)FROM RANDFONTEIN STATION MAIN TAXI RANK, LOAD, TURN RIGHT INTO STATION STREET, TURN LEFT INTO SUTHERLAND STREET, TURN RIGHT INTO FEDLER, PROCEED AND TURN RIGHT INTO MERCEDES ROAD, PROCEED AND TURN RIGHT INTO R559, PROCEED PASS FINSBURY, PROCEED PASS HIGHWAY SPAR, PROCEED PASS VLEIKOP, PROCEED AND TURN RIGHT INTO R501, PROCEED PASS BLYBANK, PROCEED AND JOIN RAILWAY STREET, PROCEED AND TURN LEFT INTO ANNAN ROAD, PROCEED AND TURN RIGHT AT FOURWAY STOP INTO ONYX DRIVE, TURN LEFT INTO CARLTONVILLE MAIN TAXI RANK, DROP OFF AND LOAD.RETURN USING SAME ROUTE

7.1.1.1 RANDFONTEIN STATION MAIN TAXI RANK (Origin), BARAGWANATH MAIN TAXI RANK (JOHANNESBURG) (Destination) - GPWRDMRATOA1620(1001G11001GE10050260)FROM RANDFONTEIN STATION MAIN TAXI RANK, LOAD, TURN RIGHT INTO STATION STREET, TURN LEFT INTO SUTHERLAND, PROCEED AND TURN RIGHT INTO R28, PROCEED AND TURN LEFT INTO R559, PROCEED AND TURN LEFT INTO ROODEPOORT ROAD, PROCEED UNTIL T-JUNCTION, TURN RIGHT INTO R558, PROCEED TO PROTEA GLEN, DROP OFF, PROCEED AND TURN LEFT INTO REDCURREN STREET, DROP OFF, PROCEED INTO NDABA ROAD, PROCEED TO T-JUNCTION, DROP OFF, TURN LEFT INTO OLD POSCHEFSTROOM ROAD, PROCEED AND TURN LEFT INTO BARAGWANATH MAIN TAXI RANK, DROP OFF AND LOAD.

RETURN BACK USING SAME ROUTE.

7.1.1.1 MOHLAKENG MINI TAXI RANK (Origin), LERATONG HOSPITAL MAIN TAXI RANK (Destination) -GPWRDMRATOA1603(1001G31001FB10050249)FROM MOHLAKENG MINI RANK AT RALERATA STREET, LOAD, PROCEED TO RALERATA STREET, TURN LEFT INTO R559 AND AT 4-WAY STOP TURN RIGHT INTO R28, PROCEED TO MAIN REEF ROAD, TURN RIGHT INTO LISTER STREET, DROP OFF AND LOAD AT SIR ALBERT HOSPITAL, PROCEED TO BHONGWENI VILLAGE, DROP OFF AND LOAD, PROCEED AND TURN RIGHT INTO OLD MAIN REEF ROAD, PROCEED TO AZAADVILLE, DROP OFF AND LOAD, PROCEED PASS POWER STATION, DROP OFF AND LOAD AT KAGISO MALL, PROCEED, PROCEED UNTILL T-JUNCTION, TURN RIGHT INTO GEBA ROAD, PROCEED TO THE ROBOTS, DROP OFF AND LOAD, TURN LEFT INTO MAIN REEF ROAD. PROCEED AND TURN LEFT INTO ADCOCK ROAD, PROCEED AND TURN LEFT INTO LERATONG HOSPITAL MAIN TAXI RANK, DROP OFF AND LOAD.

AND BACK THE SAME ROUTE

ALTERNATIVELY FROM MAIN REEF ROAD, PROCEED PASS LISTER STREET, PROCEED AND TURN RIGHT INTO OLD MAIN REEF ROAD AT UNCLE HARRY'S, PROCEED TO AZAADVILLE, DROP OFF AND LOAD, PROCEED PASS POWER STATION, DROP OFF AND LOAD AT KAGISO MALL, PROCEED, PROCEED UNTILL T-JUNCTION, TURN RIGHT INTO GEBA ROAD, PROCEED TO THE ROBOTS, DROP OFF AND LOAD, TURN LEFT INTO MAIN REEF ROAD. PROCEED AND TURN LEFT INTO ADCOCK ROAD, PROCEED AND TURN LEFT INTO LERATONG HOSPITAL MAIN TAXI RANK, DROP OFF AND LOAD. AND BACK THE SAME ROUTE

AFTER 8:30 AM: DEPARTURE COMMENSES FROM RANDFONTEIN STATION MAIN TAXI RANK AS FOLLOWS: TURN LEFT INTO RAILWAY STREET, PROCEED AND TURN LEFT INTO MAIN REEF ROAD. PROCEED AND TURN RIGHT INTO OLD MAIN REEF, PROCEED TO AZAADVILLE, DROP OFF AND LOAD, PROCEED PASS POWER STATION, DROP OFF AND LOAD AT KAGISO MALL, PROCEED, PROCEED UNTILL T-JUNCTION, TURN RIGHT INTO GEBA ROAD, PROCEED TO THE ROBOTS, DROP OFF AND LOAD, TURN LEFT INTO MAIN REEF ROAD. PROCEED AND TURN LEFT INTO ADCOCK ROAD, PROCEED AND TURN LEFT INTO LERATONG HOSPITAL MAIN TAXI RANK, DROP OFF AND LOAD AND BACK THE SAME ROUTE

- 7.1.1.1 RANDFONTEIN STATION MAIN TAXI RANK (Origin), KRUGERSDORP STATION MAIN TAXI RANK (Destination) -GPWRDMRATOA1619(1001G11001GA10050250)FROM RANDFONTEIN STATION MAIN TAXI RANK, LOAD, TURN LEFT INTO RAILWAY STREET, PROCEED TO DELMAS 3-WAY STOP, TURN LEFT INTO R28 PASS UNCLE HARRY'S ROADHOUSE, DROP OFF AND LOAD, PROCEED TO ROBENSON STATION, DROP OFF AND LOAD, PROCEED TO MILLSIDE, DROP OFF AND LOAD, PROCEED TO WESTRAND MINE, DROP OFF AND LOAD, PROCEED AND TURN LEFT INTO MONUMENT STREET, PROCEED AND TURN RIGHT INTO STATION STREET, PROCEED TO KRUGERSDORP STATION RANK, PROCEED AND TURN LEFT INTO MARKET STREET, DROP OFF, PROCEED AND TURN LEFT INTO COMMISSIONER, PROCEED TO ACKERMANS STORE, DROP OFF, PROCEED AND TURN LEFT INTO MONUMENT STREET, PROCEED AND ENTER THE KRUGERSDORP STATION MAIN TAXI RANK, DROP OFF AND LOAD. BACK THE SAME ROUTE
- 7.1.1.1 RANDFONTEIN STATION MAIN TAXI RANK (Origin), WESTGATE SHOPPING MALL MAIN TAXI RANK (Destination) -GPWRDMRATOA1602(1001G11001GC10050251)FROM RANDFONTEIN STATION MAIN TAXI RANK, LOAD, TURN LEFT INTO RAILWAY STREET, TURN LEFT INTO MAIN REEF ROAD R28 AND PROCEED UNTIL ROBOTS, PROCEED AND JOIN WINDSOR ROAD, PROCEED AND TURN RIGHT INTO MAIN REEF ROAD TO ROODEPOORT, TURN LEFT INTO WILGESPRUIT ROAD, TURN RIGHT INTO WESTGATE SHOPPING COMPLEX AND TURN RIGHT AGAIN INTO THE WESTGATE MALL MAIN TAXI RANK, DROP OFF AND LOAD.RETURN USING SAME ROUTE
- 7.1.1.1 RANDFONTEIN STATION MAIN TAXI RANK (Origin), FINSBURY TEMPORARY ALLOCATED TAXI RANK (Destination) - GPWRDMRATOA1612(1001G11001G700050253)FROM RANDFONTEIN STATION MAIN TAXI RANK, LOAD, TURN RIGHT INTO STATION STREET, PROCEED AND TURN LEFT INTO 2ND STREET, PROCEED AND TURN RIGHT INTO FEDLER STREET, PROCEED AND TURN RIGHT INTO MERCEDES ROAD, PROCEED AND TURN RIGHT INTO R559, PROCEED UNTIL FOURWAY-STOP, TURN RIGHT KOPER STREET, TURN LEFT INTO AMATOLA STREET, DROP OFF AND LOAD, PROCEED AND TURN RIGHT INTO BLOUBERG STREET, DROP OFF AND LOAD, PROCEED AND TURN LEFT INTO HEXRIVIER, DROP OFF AND LOAD, PROCEED AND TURN RIGHT INTO

DRAKENSBURG STREET, DROP OFF AND LOAD, PROCEED TO MARK STREET PASS FINSBURY TAXI RANK, DROP OFF AND LOAD, PROCEED AND TURN LEFT INTO PEACEHEAVEN TAXI RANK, DROP OFF AND LOAD, TURN RIGHT AND JOIN MARK STREET, PROCEED AND TURN RIGHT INTO STATION STREET, DROP OFF AND LOAD, PROCEED AND TURN LEFT INTO R559, PROCEED PASS HIGHWAY SPAR, DROP OFF AND LOAD, PROCEED TO VLEIKOP, DROP OFF AND LOAD, PROCEED UNTILL MARTINS FUNERAL PARLOUR. RETURN BACK THE SAME ROUTE, THROUGH FINSBURY TEMPORARY ALLOCATED TAXI RANK AND BACK TO RANDFONTEIN STATION MAIN TAXI RANK.

7.1.1.1 RANDFONTEIN STATION MAIN TAXI RANK (Origin), WESTONARIA MAIN TAXI RANK (DAVIES STREET) (Destination) - GPWRDMRATOA1618(1001G11000VO10050255)FROM RANDFONTEIN STATION MAIN TAXI RANK, LOAD, TURN RIGHT INTO STATION STREET, PROCEED AND TURN LEFT INTO SUTHERLAND STREET, PROCEED AND TURN RIGHT INTO MAIN REEF ROAD PROCEED EXITING RANDFONTEIN TOWN, PROCEED PASS MOHLAKENG, PROCEED PASS DONALDSON DAM, PROCEED PASS BEKKERSDAL ROAD, PROCEED AND TURN RIGHT INTO EDWARD STREET, DROP OFF, PROCEED TO FOURWAY STOP, DROP OFF, PROCEED PASS FOURWAY STOP, PROCEED INTO EDWARD STREET AND ENTER WESTONARIA MAIN TAXI RANK, DROP OFF AND LOAD.

RETURN ROUTE:

TURN RIGHT INTO FORBES STREET, TURN LEFT INTO BOTHA STREET, TURN RIGHT INTO EDWARDS, AND PROCEED ON SAME ROUTE AS ON FORWARD TRIP FROM HERE ONWARDS.

- 7.1.1.1 RANDFONTEIN MAIN TAXI RANK (Origin), LENASIA MAIN TAXI RANK (JOHANNESBURG) (Destination) -GPWRDMRATOA1606(1001G51001FY10050256)FROM RANDFONTEIN STATION MAIN TAXI RANK, LOAD, TURN RIGHT INTO STATION STREET, TURN LEFT INTO SUTHERLAND STREET, PROCEED AND TURN RIGHT INTO R28, PROCEED AND TURN LEFT INTO R559, PROCEED AND TURN RIGHT INTO R558, PROCEED AND TURN LEFT INTO LENASIA ROAD, PROCEED AND CROSS RAILWAY LINE, PROCEED AND TURN RIGHT INTO LENASIA DRIVE, DROP OFF, PROCEED AND TURN LEFT INTO ROSE AVENUE, DROP OFF, TURN LEFT INTO LENASIA MAIN TAXI RANK. DROP OFF AND LOAD.RETURN SAME ROUTE
- 7.1.1.1 RANDFONTEIN STATION MAIN TAXI RANK (Origin), VEREENIGING MAIN TAXI RANK (Destination) -GPWRDMRATOA1611(1001G11001GD10050257)FROM RANDFONTEIN STATION MAIN TAXI RANK, LOAD, TURN RIGHT INTO STATION STREET, TURN LEFT INTO SUTHERLAND STREET, PROCEED AND TURN RIGHT INTO R28, PROCEED PASS MOHLAKENG TOWNSHIP, PROCEED PASS WESTONARIA, PROCEED PASS POORTJIE, PROCEED UNTIL T-JUNCTION, TURN RIGHT INTO GOLDEN HIGHWAY, TURN LEFT INTO MOSHOESHOE STREET IMMEDIATELY TURN RIGHT INTO ADAM ROAD, DROP OFF AND LOAD, PROCEED STRAIGHT TO SEBOKENG ZONE 14, DROP OFF AND LOAD, PROCEED TO VEREENIGING MAIN TAXI RANK ON BASE 24, DROP OFF AND LOAD.RETURN BACK WITH SAME ROUTE.

- 1) AOGPGP0116875 2) AJ INGUANE 7302135654088
- 3) 16807 KARRIEBER STREET, KAGISO EXT 12, MOGALE CITY, 1754 Lusaka United Taxi Association
 5) 1 x 15 (Seating)

- 6)
- 4) not available New OL

Gazette Number: GPGWR148 (24 Jun 2015)

- 7.1.) Proposed List of Routes
- 7.1.1.) Minibus taxi-type service
- 7.1.1.1 SWANNEVILLE MAIN TAXI RANK (LUSAKA) (Origin), WESTGATE COMPLEX MAIN TAXI RANK (Destination) -GPWRDMLUTA1206(1001HF1001HH00050513)FROM SWANNEVILLE (LUSAKA) MAIN TAXI RANK, LOAD, TURN RIGHT INTO SAN PIPER ROAD, PROCEED INTO KAGISO AVENUE, PROCEED AND PASS KAGISO EXTENSION 12, TURN RIGHT INTO GEBA STREET, TURN RIGHT TO MAIN REEF ROAD, TURN LEFT INTO ADCOCK STREET, PROCEED TO CHAMDOR, TURN RIGHT INTO MAIN ROAD, PROCEED TO WITPOORTJIE, OFFLOAD; PROCEED INTO MAIN ROAD TO HORIZON STATION, OFFLOAD; PROCEED ON MAIN ROAD, PROCEED TO WILGESPRUIT DRIVE, DROP OFF, PROCEED TO BONNE-DOONE DRIVE, DROP OFF AND PROCEED INTO WESTGATE SHOPPING COMPLEX MAIN TAXI RANK, DROP OFF AND LOAD RETURN ROUTE: SAME ROUTE BACK TO SWANNEVILLE (LUSAKA) MAIN TAXI RANK

7.1.1.2. SWANNEVILLE MAIN TAXI RANK (LUSAKA) (Origin), KAGISO MAIN TAXI RANK (SONOP GARAGE) (Destination) -GPWRDMLUTA1204(1001HF1001F900050511)FROM SWANNEVILLE(LUSAKA) MAIN TAXI RANK, LOAD, TURN RIGHT INTO SAN PIPER ROAD, PROCEED INTO KAGISO AVENUE, PROCEED AND PASS KAGISO EXTENSION 12, EXTENSION 14 AND EXTENSION 9, PROCEED INTO KAGISO AVENUE, PROCEED AND TURN AROUND AT NEW SHOP SUPERMARKET, PROCEED TO KAGISO AVENUE, TURN LEFT INTO KAGISO (SONOP GARAGE) MAIN TAXI RANK, DROP OFF AND LOAD. RETURN ROUTE AS FOLLOWS:

TURN RIGHT INTO KAGISO AVENUE, PROCEED TO EXTENSION 9,14,12; PROCEED TO SAN PIPER STREET, TURN LEFT INTO SWANNEVILLE (LUSAKA) MAIN TAXI RANK

ON RETURN TRIPS THEY PICK UP PASSENGERS FROM KAGISO MALL AND BEYOND.

7.1.1.3. SWANNEVILLE MAIN TAXI RANK (LUSAKA) (Origin), KRUGERSDORP MAIN TAXI RANK (Pretoria Street) (Destination) - GPWRDMLUTA1201(1001HF1000CD00050510)FROM SWANNEVILLE(LUSAKA) MAIN TAXI RANK, LOAD, TURN RIGHT INTO SAN PIPER ROAD, PROCEED INTO KAGISO AVENUE, PROCEED AND PASS KAGISO EXT12, EXT14, AND EXT 9, TURN LEFT INTO OLD RANDFONTEIN ROAD, PASS KAGISO EXTENSION 6, TURN RIGHT INTO K13, PASS KAGISO EXTENSION 8, PROCEED TO PERDEKRAAL ROAD, TURN LEFT INTO COMMISSIONER STREET, DROP OFF AT BUS STOP OPPOSITE FIRE STATION IN KRUGERDORP, PROCEED INTO COMMISSIONER STREET, DROP OFF AT ACKERMANS STORE DROP OFF POINT, PROCEED INTO COMMISSIONER STREET, TURN RIGHT INTO FOUNTAIN STREET, DROP OFF AT DROP OFF POINT NEXT TO TRAFFIC DEPARTMENT, PROCEED INTO FOUNTAIN STREET, TURN RIGHT INTO PRETORIA STREET INTO KRUGERSDORP PRETORIA STREET MAIN TAXI RANK, DROP OFF; PROCEED INTO PRETORIA STREET, TURN LEFT INTO MARKET STREET, TURN LEFT INTO R28, TURN LEFT INTO KEYWEST SHOPPING MALL, DROP OFF.

RETURN TRIP TO THE KRUGERSDORP PRETORIA STREET MAIN TAXI RANK FROM KEY-WEST MALL TURN RIGHT INTO R28, TURN RIGHT INTO MARKET STREET, TURN RIGHT INTO PRETORIA STREET INTO KRUGERSDORP PRETORIA STREET MAIN TAXI RANK

RETURN TRIP TO SWANNEVILLE LUSAKA MAIN TAXI RANK: LOAD, TURN LEFT INTO PRETORIA STREET, PROCEED INTO FOUNTAIN STREET, TURN LEFT INTO COMMISSIONER STREET, TURN RIGHT INTO PERDEKRAAL STREET, PROCEED INTO K13, PASS KAGISO EXTENSION 8, TURN LEFT INTO OLD RANDFONTEIN ROAD, TURN RIGHT INTO KAGISO AVENUE, DROP OFF AT EXTENSION 9, 14, 12; PROCEED AND TURN LEFT INTO SAN PIPER STREET, TURN LEFT INTO SWANNEVILLE (LUSAKA) MAIN TAXI RANK.

- 7.1.1.4. SWANNEVILLE MAIN TAXI RANK (LUSAKA) (Origin), CHAMDOR TEMPORARY ALLOCATED TAXI RANK (@ JACKOB STREET) (Destination) - GPWRDMLUTA1202(1001HF1001HG00050509)FROM SWANNEVILLE MAIN TAXI RANK, LOAD TURN RIGHT INTO SAN PIPER STREET, PROCEED TO KAGISO EXT 12, DROP OFF, TURN RIGHT INTO GEBA STREET, PROCEED TO KAGISO EXTENSION 6, DROP OFF, PROCEED TO KAGISO EAST PARK, DROP OFF, PROCEED TO KAGISO TSAKANI, DROP OFF, TURN LEFT INTO JACOB STREET, TURN RIGHT INTO CHAMDOR (TEMPORARY ALLOCATED TAXI RANK) AT JACOB STREET, DROP OFF AND LOAD.BACK THE SAME ROUTE TO SWANNEVILLE MAIN TAXI RANK
- 7.1.1.5. SWANNEVILLE MAIN TAXI RANK (LUSAKA) (Origin), LERATONG HOSPITAL MAIN TAXI RANK (Destination) -GPWRDMLUTA1203(1001HF1001FB00050487)FROM SWANNEVILLE (LUSAKA) MAIN TAXI RANK, LOAD, TURN RIGHT INTO SAN PIPER STREET, PROCEED TO KAGISO EXT 12, DROP OFF, TURN RIGHT INTO GEBA STREET, PROCEED AND TURN RIGHT INTO MAIN REEF ROAD, TURN LEFT INTO ADCOCK ROAD AND TURN LEFT INTO LERATONG HOSPITAL MAIN TAXI RANK, DROP OFF AND LOAD AND BACK THE SAME ROUTE TO SWANNEVILLE (LUSAKA) MAIN TAXI RANK. ON RETURN TRIP THE DROP POINTS ARE PICK UP POINTS.

7.1.1.6. SWANNEVILLE MAIN TAXI RANK (LUSAKA) (Origin), LUIPAARDSVLEI STATION MAIN TAXI RANK (Destination) -GPWRDMLUTA1205(1001HF1000CV00050486)FROM SWANNEVILLE (LUSAKA) MAIN TAXI RANK, LOAD, TURN RIGHT INTO SAN PIPER ROAD, PROCEED INTO KAGISO AVENUE, PROCEED AND PASS KAGISO EXTENSION 12, TURN RIGHT INTO GEBA STREET, PROCEED TO CHAMDOR AND TURN RIGHT INTO FRANSEN STREET, TURN RIGHT INTO MACLEAN STREET, TURN LEFT INTO ADCOCK ROAD, TURN LEFT INTO BARRAT ROAD, TURN LEFT AGAIN INTO LUIPARRDSVLEI STATION MAIN TAXI RANK, DROP OFF AND LOAD.RETURN ROUTE: SAME ROUTE BACK TO SWANNEVILLE (LUSAKA) MAIN TAXI RANK 3) 168 KHOMOEAHLABA STREET, BEKKERSDAL,

Gazette Number: GPGWR148 (24 Jun 2015)

TRANSPORT SERVICES

5) 1 x 14 (Seating)

WESTONARIA, 1780 GREATER WESTONARIA

- 1) AOGPGP0116780 2) G D LUMBELA 6208055055183 4
- 4) not available New OL
- 6)
- 7.1.) Proposed List of Routes
- 7.1.1.) Minibus taxi-type service
- 7.1.1.1. WESTONARIA MAIN TAXI RANK (FORGES STREET) (Origin), RANDFONTEIN STATION MAIN TAXI RANK (Destination) - GPWRDMGWTS0501(1001GT1001G110050397)FROM WESTONARIA FORBES STREET MAIN TAXI RANK, LOAD, PROCEED INTO FORBES STREET, PROCEED INTO BOTHA STREET, PROCEED TO EDWARD STREET, PROCEED INTO R28, DROP-OFF AND LOAD NEXT TO SEGAETSHO ROAD, PROCEED TO NGQONYELA STREET, DROP -OFF AND PICK UP, PROCEED TO FOUR WAYS STOP, DROP OFF, PROCEED TO RANDFONTEIN MAIN REEF ROAD AND THEN TURN LEFT INTO TWEEDE STREET, TURN RIGHT INTO VILLAGE STREET, DROP OFF, PROCEED TO SUTHERLAND STREET, TURN RIGHT INTO RANDFONTEIN STATION MAIN TAXI RANK, DROP OFF AND LOAD. RETURN THE SAME ROUTE
- 7.1.1.2. BEKKERSDAL MAIN TAXI RANK KHOMO-EA-HLABA (Origin), MACHAENENG TAXI RANK (Destination) -GPWRDMGWTS0547(1000141001H800050395)FROM BEKKERSDAL TAXI RANK, LOAD, TURN LEFT INTO KHOMO-EA-HLABA STREET, PROCEED AND TURN LEFT INTO R28 TO VEREENIGING, PROCEED AND PASS THE JHB-POTCH FOUR-WAY STOP. PROCEED ON R28 AND TURN LEFT INTO GOLDEN HIGHWAY, AND TURN RIGHT INTO EVATON. COLLECT HAWKERS FROM THE FOLLOWING ADDRESS – 293 AVENDAL RD, 276 BATES ROAD, 293 WEST ROAD, 380 AVONDAL ROAD, 277 AVONDAL RD BACK THE SAME ROUTE
- 7.1.1.3. BEKKERSDAL MAIN TAXI RANK KHOMO-EA-HLABA (Origin), JOHANNESBURG WANDERES MAIN RANK (Destination) - GPWRDMGWTS0524(1000141001H600050394)FROM BEKKERSDAL TAXI RANK, LOAD, PROCEED INTO KHOMO-EA-HLABA STREET, PROCEED PASS BEKKERSDAL WEST CLINIC UNTIL STOP SIGN, TURN RIGHT INTO R28. AT THE FOUR-WAY STOP, TURN LEFT INTO N12, PROCEED PASS ZUURBEKOM GARAGE, DROP OFF AND PICK UP, PROCEED TO LENZ N12 ROBOT, DROP OFF ALONG THE ROAD, PROCEED PASS THE SOWETO TURN-OFF, PROCEED ON N12, TURN LEFT INTO M2 EAST AND THEN TURN INTO RISSIK STREET. TURN RIGHT INTO BREE STREET AND THEN TURN LEFT INTO WANDERERS STREET, PROCEED AND ENTER WANDERES TAXI RANK. DROP OFF AND LOAD AND BACK THE SAME ROUTE.
- 7.1.1.4. BEKKERSDAL MAIN TAXI RANK KHOMO-EA-HLABA (Origin), CARLETONVILLE MAIN TAXI RANK (Destination) -GPWRDMGWTS0529(10001410000M10050393)FROM BEKKERSDAL TAXI RANK ON KHOMO-EA-HLABA STREET, LOAD, TURN LEFT INTO R28, PROCEED PAST SIMUNYE SETTLEMENT UNTIL FOURWAY STOP (JOHANNESBURG-POTCHEFSTROOM). TURN RIGHT INTO N12 WEST, PROCEED AND TURN RIGHT INTO R501, PROCEED TO COROBRICK, DROP OFF, PROCEED TO EAST-DRIEFONTEIN ROAD, DROP OFF, PROCEED TO WEST-DRIEFONTEIN ROAD, DROP OFF, PROCEED TO FOURWAY STOP, TURN RIGHT INTO AGNEW ROAD, PROCEED OVER RAILWAY LINE INTO AGATE STREET, PROCEED PASS ANNAN ROAD, THEN TURN INTO ONXY AVENUE, AND THEN TURN LEFT INTO CARLETONVILLE TAXI RANK, DROP OFF AND LOAD AND BACK THE SAME ROUTE
- 7.1.1.5. BEKKERSDAL MAIN TAXI RANK KHOMO-EA-HLABA (Origin), WESTONARIA MAIN TAXI RANK (EDWARD STREET) (Destination) - GPWRDMGWTS0505(1000141001GU00050392)FROM BEKKERSDAL MAIN TAXI RANK, LOAD, TURN RIGHT INTO KHOMO-EA-HLABA STREET, PROCEED AND TURN LEFT INTO R28, PROCEED AND TURN RIGHT INTO VAN DER BEIJL STREET. DROP OFF AND PICK UP, PROCEED TO GRINAKER, DROP OFF AND PICK UP, THEN TURN LEFT TO RAILWAY CROSSING, THEN TURN RIGHT INTO INDUSTRIAL AREA INTO DARFCALL STREET, PROCEED AND TURN LEFT INTO EDWARD AVENUE, PROCEED AND TURN RIGHT INTO THE WESTONARIA EDWARD STREET TAXI RANK. DROP OFF AND LOAD.

RETURN THE SAM EROUTE

ALTERNATIVELY: FROM R28, DROP OFF AT REAKAGA ROAD, PROCEED AND TURN BACK INTO EDWARD STREET, PROCEED ON EDWARD AND DROP OFF ALONG THE ROAD, PROCEED UNTIL YOU EBTER THE WESTONARION EDWARD STREET TAXI RANK

RETURN: TURN RIGHT INTO FORBES STREET, TURN LEFT INTO BOTHA STREET, TURN RIGHT INTO EDWARD STREET, AND PROCEED THROUGH THE SAME ROUTE TO BEKKERSDAL MAIN TAXI RANK.

7.1.1.6. WESTONARIA MAIN TAXI RANK (DAVIES STREET) (Origin), RANDFONTEIN STATION MAIN TAXI RANK (Destination) - GPWRDMGWTS0526(1001GT1001G110050407)FROM FORBES STREET TAXI RANK, LOAD, PROCEED INTO FORBES STREET, PROCEED INTO BOTHA STREET, PROCEED UP TO EDWARDS STREET, TURN RIGHT INTO R28, PROCEED TO PEZVALLEY ROAD, DROP OFF, PROCEED TO SEGAETSHO ROAD DROP OFF, PROCEED TO NGQONYELA STREET, DROP OFF, PROCEED TO FOUR-WAY STOP, DROP OFF, PROCEED

TO MAIN REEF ROAD IN RANDFONTEIN, TURN LEFT INTO TWEEDE STREET, TURN RIGHT INTO VILLAGE STREET, DROP OFF, PROCEED TO SUTHERLAND STREET, TURN LEFT INTO RANDFONTEIN STATION TAXI RANK, DROP OFF AND LOAD AND RETURN THE SAME ROUTE.

- 7.1.1.7. WESTONARIA MAIN TAXI RANK (DAVIES STREET) (Origin), VENTERSPOST AND TOWNSHIP PICK UP POINT NEXT TO POST OFFICE (Destination) - GPWRDMGWTS0520(1001GU1001H100050406)FROM WESTONARIA FORBES RANK, LOAD, TURN LEFT INTO FORBES STREET, THEN LEFT INTO CONDRINGTON STREET, THEN RIGHT OVER THE RAILWAY CROSSING, PROCEED AND TURN LEFT INTO VANDERBIJL STREET, PROCEED STRAIGHT TO VENTERPOST MINE, DROP OFF AND LOAD, THEN PROCEED TO VENTERPOST TOWNSHIP, DROP OFF AND LOAD. AND RETURN THE SAME ROUTE.
- 7.1.1.8. WESTONARIA MAIN TAXI RANK (EDWARD STREET) (Origin), COOKE 3 MINE TAXI RANK (Destination) -GPWRDMGWTS0527(1001GU1001HB10050405)FROM WESTONARIA EDWARD STREET MAIN TAXI RANK, LOAD, TURN RIGHT FORBES STREET, PROCEED AND TURN LEFT INTO VAN REEBIEK STREET, TURN LEFT INTO NEPTUNUS STREET, TURN RIGHT INTO R28, TURN LEFT INTO N12, PROCEED PASS SIMUNYE EXT 4, TURN LEFT INTO COOK SECTION PRIVATE RD, PROCEED ACROSS RAILWAY LINE, PROCEED AND ENTER COOK 3 MINE TAXI RANK, DROP OFF AND LOAD. RETURN THE SAME ROUTE
- 7.1.1.9. WESTONARIA MAIN TAXI RANK (DAVIES STREET) (Origin), KLOOF MINE TAXI RANK (Destination) -GPWRDMGWTS0510(1000VO1001GX00050404)FROM WESTONARIA DAVIES STREET TAXI RANK, LOAD, TURN LEFT INTO PRESIDENT STYN STREET, TURN RIGHT INTO VAN RIEBEECK STREET, TURN RIGHT INTO JAN BLIGNAUT STREET, THEN TURN RIGHT INTO N12 LEADING TO POTCHEFSTROOM, THEN TURN LEFT INTO A PRIVATE ROAD, DROP OFF AND PICK UP, TURN LEFT INTO BURNSKLOOF DRIVE, DROP OFF NEXT TO TOTAL GARAGE, PROCEED AND TURN LEFT INTO WATERKLOOF STREET, PROCEED PASS FOURWAY STOP, TURN RIGHT INTO BLOMSKLOOF DRIVE, PROCEED AND DROP OFF AND PICK UP AT SPAR, PROCEED AND TURN RIGHT INTO BLOMSKLOOF STREET, DROP OFF, PROCEED AND TURN LEFT INTO PROTEA AVENUE, DROP OFF, TURN BACK AT PINE STREET AND RETURN ALONG PROTEA AVENUE, TURN LEFT INTO GLENHARVIE ROAD, PROCEED PASS KLOOF MINE MAIN OFFICES, PROCEED AND TURN LEFT TO THE KLOOF OLD POST OFFICES, PROCEED AND TURN RIGHT INTO THE MINE MAIN GATE, PROCEED INTO THE MINE TAXI RANK, DROP OFF AND LOAD.RETURN THE SAME ROUTE
- 7.1.1.1 WESTONARIA MAIN TAXI RANK (DAVIES STREET) (Origin), LENASIA & BARA STATION MAIN TAXI RANK (TRADE ROUTE MALL) (Destination) GPWRDMGWTS0522(1000VO1001H300050403)FROM WESTONARIA DAVIES STREET RANK, LOAD, PROCEED INTO PRESIDENT STREET, PROCEED INTO VAN RIEBEECK STREET, PROCEED INTO NEPUTUNUS STREET, TURN RIGHT INTO R28, THEN LEFT INTO N12, PROCEED TO ZUURBEKOM GARAGE, DROP OFF AND LOAD, PROCEED INTO R558, LEADING TO LENASIA, PROCEED OVER THE RAILWAY CROSSING, PROCEED TO TRADE ROUTE MALL MAIN RANK, DROP OFF BACK, RETURN BACK TO N12 LEADING TO JOHANNESBURG, THEN TURN LEFT INTO OLD POTCHEFSTROOM ROAD, PROCEED TO PROTEA GARDEN MALL, DROP OFF, PROCEED TO MOROKA POLICE STATION, DROP OFF ALONG THE ROAD, PROCEED TO PIMVILLE, DROP OFF ALONG THE ROAD , PROCEED TO BARAGWANATH TAXI RANK, DROP OFF AND LOAD. AND RETURN THE SAME ROUTE
- 7.1.1.1 WESTONARIA MAIN TAXI RANK (DAVIES STREET) (Origin), ELISBURG MINE TAXI RANK (Destination) -GPWRDMGWTS0509(1000VO1001GW00050402)FROM WESTONARIA DAVIES STREET RANK, LOAD, PROCEED INTO PRESIDENT STREET, PROCEED INTO VAN RIEBEECK STREET, PROCEED INTO NEPTUNUS STREET, THEN TURN RIGHT INTO R28, PROCEED PASS FOUR WAY STOP, DROP OFF AND PICK UP ALONG R28, PROCEED INTO R28 ROAD LEADING TO VEREENIGING, THEN TURN RIGHT INTO A PRIVATE ROAD PASSING HILLSHAVEN, DROP OFF AND PICK UP, THEN PROCEED INTO D1520 ROAD, TURN LEFT INTO A PRIVATE ROAD LEADING TO ELISBURG MINE TAXI RANK. DROP OFF AND LOAD AND RETURN THE SAME ROUTE.
- 7.1.1.1 BEKKERSDAL MAIN TAXI RANK KHOMO-EA-HLABA (Origin), WESTERN AREAS MINE MAIN TAXI RANK (Destination) - GPWRDMGWTS0538(1000VO1001GV00050401)FROM BEKKERSDAL MAIN TAXI RANK, LOAD, TURN LEFT INTO KHOMO-EA-HLABA STREET, TURN LEFT INTO R28, PROCEED PAST SIMUNYE SETTLEMENT, TURN LEFT INTO N12, THEN TURN RIGHT INTO PRIVATE ROAD LEADING TO WESTERN AREAS MINE TAXI RANK, DROP OFF AND LOAD. AND RETURN THE SAME ROUTE
- 7.1.1.1 WESTONARIA MAIN TAXI RANK (DAVIES STREET) (Origin), POORTJIE MAIN TAXI RANK (Destination) -GPWRDMGWTS0515(1000VO1001H000050400)FROM WESTONARIA DAVIES STREET RANK, LOAD, PROCEED INTO PRESIDENT STREET, PROCEED INTO NEPTUNUS STREET, THEN TURN RIGHT INTO R28, PROCEED PASS FOUR WAY STOP, ALONG R28 DROP OFF, PROCEED TO ENGEN GARAGE DROP OFF AND PICK UP, PROCEED

TO JACHFONTEIN, DROP OFF AND PICK UP, PROCEED AND TURN LEFT INTO A ROAD LEADING TO POORTJIE MAIN RANK, DROP OFF AND LOAD AND RETURN THE SAME ROUTE

- 7.1.1.1 BEKKERSDAL MAIN TAXI RANK KHOMO-EA-HLABA (Origin), WESTERN AREAS MINE MAIN TAXI RANK (Destination) - GPWRDMGWTS0517(1000141001GV00050391)FROM BEKKERSDAL MAIN RANK KHOMO-EA-HLABA STREET, LOAD,TURN LEFT INTO R28 PROCEED, PROCEED PAST SIMUNYE SETTLEMENT, PROCEED TO FOUR WAY STOP, DROP OFF AND LOAD THEN TURN LEFT INTO N12, THEN TURN RIGHT INTO A PRIVATE ROAD LEADING STRAIGHT TO WESTERN AREAS MINE TAXI RANK, DROP OFF AND LOAD AND RETURN THE SAME ROUTE
- 7.1.1.1 BEKKERSDAL MAIN TAXI RANK KHOMO-EA-HLABA (Origin), LENASIA & BARA MAIN TAXI RANK (STATRADE ROUTE MALL) (Destination) - GPWRDMGWTS0521(1000141001H200050390)FROM BEKKERSDAL MAIN RANK, RIGHT INTO KHOMO-EA-HLABA STREET, LOAD, THEN TURN LEFT INTO R28, THEN TURN LEFT INTO N12 LEADING TO JOHANNESBURG, THEN TURN RIGHT INTO R558 LEADING TO LENASIA, THEN TURN LEFT AND PROCEED OVER THE RAILWAY CROSSING, PROCEED TO MAIN RANK TRADE ROUTE MALL, DROP OFF, THEN BACK TO N12 LEADING TO JOHANNESBURG, THEN TURN LEFT INTO OLD POTCHEFSTROOM ROAD, STRAIGHT, PASS PROTEA GARDENS MALL, DROP OFF, PROCEED TO MOROKA POLICE STATION, DROP OFF ALONG THE ROAD, PROCEED TO PIMVILLE, DROP OFF, PROCEED TO BARAGWANATH TAXI RANK, DROP OFF AND LOAD AND RETURN THE SAME ROUTE.
- 7.1.1.1 BEKKERSDAL MAIN TAXI RANK KHOMO-EA-HLABA (Origin), COOKE 1, 2,3 & DOORNKOP MINE TAXI RANK (Destination) - GPWRDMGWTS0530(1000141001HA10050389)FROM BEKKERSDAL MAIN RANK, LOAD, TURN LEFT INTO KHOMO-EA-HLABA STREET, TURN LEFT INTO PANYA-PANYA STREET, THEN PROCEED TOWARDS THE NORTH-WEST, EXIT INTO THE ROAD BETWEEN R28 & R559, THEN TURN RIGHT INTO COOKE 2 MINE RANK, DROP OFF AND LOAD, PROCEED TO COOKE 3 MINE RANK, DROP OFF AND LOAD,PROCEED TO COOKE 1 MINE RANK, DROP OFF AND LOAD,RETURN BACK TO R559, PROCEED AND TURN LEFT INTO R558, PROCEED AND RETURN THE SAME ROUTE TO BEKKERSDAL
- 7.1.1.1 BEKKERSDAL MAIN TAXI RANK KHOMO-EA-HLABA (Origin), LERATON HOSPITAL TAXI RANK (Destination) -GPWRDMGWTS0531(1000141001H910050388)FROM BEKKERSDAL MAIN RANK, LOAD, TURN LEFT INTO KHOMO-EA-HLABA STREET, TURN LEFT INTO PANYA-PANYA STREET, PROCEED TO THE NORTH WEST EXIT, TURN RIGHT INTO THE ROAD BETWEEN R28 & R558, THEN STRAIGHT AND TURN LEFT INTO R559. THEN STRAIGHT AND PASS A FOURWAY STOP, AND LEFT INTO LERATONG HOSPITAL MAIN TAXI RANK, DROP OFF AND LOAD. AND RETURN SAME ROUTE
- 7.1.1.1 BEKKERSDAL MAIN TAXI RANK KHOMO-EA-HLABA (Origin), VENTERSPOST AND TOWNSHIP PICK UP POINT NEXT TO POST OFFICE (Destination) - GPWRDMGWTS0532(1000141001H100050387)FROM BEKKERSDAL MAIN RANK, LOAD, TURN LEFT INTO KHOMO-EA-HLABA STREET, PROCEED STRAIGHT AND PASS THE R28, TURN RIGHT INTO A ROAD LEADING TO VENTERSPOST, PROCEED AND DROP OFF AT STOP SIGN, TURN RIGHT INTO VENTERSPOST PRIVATE ROAD, PROCEED AND ENTER VENTERSPOST TOWNSHIP TEMPORARY TAXI RANK NEXT TO POST OFFICE, DROP OFF AND LOAD. RETURN BACK THE SAME ROUTE
- 7.1.1.1 BEKKERSDAL MAIN TAXI RANK KHOMO-EA-HLABA (Origin), ELISBURG MINE TAXI RANK (Destination) -GPWRDMGWTS0537(1000141001GW00050386)FROM BEKKERSDAL MAIN RANK, LOAD, TURN LEFT INTO KHOMO-EA-HLABA STREET, PROCEED AND TURN LEFT INTO R28,TURN RIGHT INTO N12, PROCEED STRAIGHT UNTIL TURNING RIGHT INTO ROAD PASSING HILLSHAVEN, TURN LEFT INTO ROAD LEADING TO ELISBURG MINE TAXI RANK, DROP OFF AND LOAD AND RETURN BACK TO BEKKERSDAL PASS WESTONARIA
- 7.1.1.2 BEKKERSDAL MAIN TAXI RANK KHOMO-EA-HLABA (Origin), CARLETONVILLE MAIN TAXI RANK (Destination) -GPWRDMGWTS0535(10001410000M10050385)FROM BEKKERSDAL MAIN RANK, LOAD, TURN LEFT INTO KHOMO-EA-HLABA STREET, PROCEED AND TURN LEFT INTO R28, PROCEED TILL FOUR-WAY STOP (JHB-POTCH), TURN RIGHT INTO N12 WEST, PROCEED AND TURN RIGHT INTO R501, PROCEED UNTIL FOUR-WAY STOP, TURN RIGHT INTO ADNEW STREET, PROCEED OVER RAILWAY LINE INTO AGATE STREET, PROCEED ACROSS ANNAN ROAD, PROCEED INTO ONXY AVENUE, THEN TURN LEFT INTO CARLETONVILLE TAXI RANK, DROP OFF AND LOAD AND BACK THE SAME ROUTE
- 7.1.1.2 BEKKERSDAL MAIN TAXI RANK KHOMO-EA-HLABA (Origin), KLOOF MINE TAXI RANK (Destination) -GWRDMGWTS0536(1000141001GX00050384)FROM BEKKERSDAL MAIN RANK, LOAD, TURN LEFT INTO KHOMO-EA-HLABA STREET, PROCEED AND TURN LEFT INTO R28, TURN RIGHT INTO N12, THEN TURN LEFT INTO ROAD PASSING GLENHARVIE, THEN TURN LEFT INTO PRIVATE ROAD LEADING STRAIGHT TO KLOOF

MINE TAXI RANK, DROP OFF AND LOAD AND RETURN BACK SAME ROUTE

- 7.1.1.2 BEKKERSDAL MAIN TAXI RANK KHOMO-EA-HLABA (Origin), LIBANON MINE TAXI RANK (Destination) -GPWRDMGWTS0534(1000141001GZ00050383)FROM BEKEKRSDAL MAIN RANK, LOAD, TURN LEFT INTO KHOMO-EA-HLABA STREET, PROCEED AND TURN LEFT INTO R28, TURN RIGHT INTO VANDERBIJL STREET, TURN LEFT AND PROCEED OVER RAILWAY LINE, TURN RIGHT INTO BRIDGES STREET, THEN PROCEED STRAIGHT TO LIBANON MINE TAXI RANK, DROP OFF AND LOAD RETURN USING SAME ROUTE BACK TO BEKKERSDAL
- 7.1.1.2 BEKKERSDAL MAIN TAXI RANK KHOMO-EA-HLABA (Origin), LEEUDOORN MINE TAXI RANK (Destination) -GPWRDMGWTS0533(1000141001GY00050382)FROM BEKKERSDAL MAIN RANK, LOAD, TURN LEFT INTO KHOMO-EA-HLABA STREET, PROCEED AND TURN LEFT INTO R28, THEN TURN RIGHT INTO N12, TURN LEFT INTO PRIVATE ROAD PASSING GLENHARVIE, THEN TURN RIGHT INTO LEEUDORN MINE TAXI RANK, DROP OFF AND LOAD. AND RETURN SAME ROUTE
- 7.1.1.2 WESTONARIA MAIN TAXI RANK (DAVIES STREET) (Origin), WESTERN AREAS MINE MAIN TAXI RANK (Destination) - GPWRDMGWTS0508(1000141001GV00050381)FROM WESTONARIA DAVIES STREET RANK, LOAD, PROCEED INTO PRESIDENT STREET, PROCEED INTO VAN RIEBECK STREET, PROCEED INTO NEPTUNUS STREET, THEN TURN RIGHT INTO R28, PROCEED AND TURN LEFT INTO N12, THEN TURN RIGHT INTO A PRIVATE ROAD LEADING STRAIGHT TO WESTERN AREAS MINE TAXI RANK, DROP OFF AND LOAD AND RETURN THE SAME ROUTE.
- 7.1.1.2 BEKKERSDAL MAIN TAXI RANK KHOMO-EA-HLABA (Origin), ELISBURG MINE TAXI RANK (Destination) -GPWRDMGWTS0518(1000141001GW00050379)FROM BEKKERSDAL MAIN RANK INTO KHOMO-EA-HLABA STREET, LOAD; PROCEED TO R28 ROAD, TURN LEFT INTO R28, THEN PROCEED STRAIGHT AND CROSS THE FOUR WAY STOP, DROP OFF AND PICK UP, THEN TURN RIGHT INTO A ROAD WHICH PASSES HILLSHAVEN, THEN TURN LEFT INTO A ROAD LEADING TOWARD THE MINE AND TURN LEFT INTO A PRIVATE MINE ROAD LEADING TO ELISBURG MINE RANK AND RETURN THE SAME ROUTE
- 7.1.1.2 BEKKERSDAL MAIN TAXI RANK KHOMO-EA-HLABA (Origin), POORTJIE MAIN TAXI RANK (Destination) -GPWRDMGWTS0516(1000141001H000050380)FROM BEKKERSDAL MAIN RANK KHOMO-EA-HLABA STREET, LOAD, TURN LEFT INTO R28, PROCEED PAST SIMUNYE SETTLEMENT, PROCEED PASS FOUR WAY STOP, PROCEED ALONG R28 TO ENGEN GARAGE, DROP OFF AND PICK UP, THEN PROCEED STRAIGHT ALONG A ROAD LEADING TO VEREENIGING THEN TURN LEFT INTO A ROAD LEADING TO POORTJIE TAXI RANK, DROP OFF AND LOAD AND RETURN THE SAME ROUTE.
- 7.1.1.2 WESTONARIA MAIN TAXI RANK (DAVIES STREET) (Origin), LEEUDOORN MINE TAXI RANK (Destination) -GPWRDMGWTS0512(1000VO1001GY00050399)FROM WESTONARIA DAVIES STREET MAIN RANK, LOAD, TURN LEFT INTO PRESIDENT STEIN STREET, PROCEED AND TURN RIGHT INTO VAN BIEBEEK STREET, TURN RIGHT INTO JAN BLIGNAUT ROAD, PROCEED AND JOIN N12 LEADING TO POTCEFSTROOM, THEN TURN LEFT INTO A PRIVATE ROAD, DROP OFF AND LOAD, PROCEED PASS GLENHARVIE, THEN TURN RIGHT INTO A PRIVATE ROAD LEADING TO LEEUDORN MINE TAXI RANK, DROP OFF AND LOAD AND RETURN THE SAME ROUTE
- 7.1.1.2 BEKKERSDAL MAIN TAXI RANK KHOMO-EA-HLABA (Origin), RANDFONTEIN STATION MAIN TAXI RANK (Destination) - GPWRDMGWTS0525(1000141001G110050398)FROM KHOMO-EA-HLABA STREET, LOAD, TURN RIGHT INTO R28 TO RANDFONTEIN, PROCEED TO PELZVALLEY ROAD, DROP OFF AND PICK UP ALONG THE ROAD, PROCEED TO SEGAETSHO ROAD, DROP OFF AND PICK UP, PROCEED TO NGQONYELA STREET, DROP OFF AND PICK UP, PROCEED TO FOUR WAY STOP, DROP OFF, PROCEED TO RANDFONTEIN MAIN REEF ROAD, TURN LEFT INTO TWEEDE STREET, AND TURN RIGHT INTO VILLAGE STREET, DROP OFF, PROCEED TO SUTHERLAND STREET, TURN LEFT AND ENTER RANDFONTEIN STATION MAIN TAXI RANK, DROP OFF AND LOAD AND RETURN SAME ROUTE.
- 7.1.1.2 BEKKERSDAL MAIN TAXI RANK KHOMO-EA-HLABA (Origin), KLOOF MINE TAXI RANK (Destination) -GPWRDMGWTS0519(1001H51001GX00050378)FROM BEKKERSDAL MAIN RANK INTO KHOMO-EA-HLABA STREET, LOAD, TURN LEFT INTO R28, PROCEED PAST SIMUNYE SETTLEMENT INTO FOURWAY STOP, THEN TURN RIGHT INTO N12, PROCEED TILL PROTEA, DROP OFF AND LOAD ALONG THE ROAD, PROCEED TILL LIBANON PRIVATE ROAD, DROP OFF AND PICK UP ALONG THE ROAD, PROCEED AND TURN LEFT INTO GLENHARVIE PRIVATE ROAD, PROCEED AND TURN LEFT INTO BARNSKLOOF DRIVE, DROP OFF AND PICK UP NEXT TO TOTAL GARAGE, PROCEED AND DROP OFF ALONG THE ROAD TILL STOP SIGN, THEN TURN LEFT INTO WATERSKLOOF STREET, PROCEED PASSING FOUR-WAY STOP, TURN RIGHT INTO BLOMSKLOOF STREET, DROP OFF AND PICK UP AT SPAR, PROCEED AND TURN RIGHT INTO DEVILLIERS KLOOF STREET,

DROP OFF AND PICK UP TILL T-JUNCTION, TURN LEFT INTO PROTEA STREET, PROCEED AND DROP OFF/PICK UP TILL PINE STREET AND RETURN THE SAME ROUTE, TURN LEFT INTO GLENHARVIE/KLOOF PRIVATE ROAD, PROCEED PASS KLOOF MINE OFFICES, DROP OFF AND PICK UP ALONG THE ROAD, PROCEED TO THREE WAY STOP AND TURN LEFT INTO KLOOF MINE TAXI RANK, DROP OFF AND LOAD AND BACK THE SAME ROUTE.

- 7.1.1.3 BEKKERSDAL MAIN TAXI RANK KHOMO-EA-HLABA (Origin), POORTJIE MAIN TAXI RANK (Destination) -GWRDMGWTS0539(1001H51001H000050377)FROM BEKKERSDAL KHOMO-EA-HLABA TAXI RANK, LOAD, TURN LEFT INTO KHOMO-EA-HLABA STREET, PROCEED AND TURN LEFT INTO R28, PROCEED PASS FOURWAY STOP (JHB-POTCH), PROCEED ON R28 AND ENTER POORTJIE MAIN TAXI RANK, DROP OFF AND LOAD AND BACK USING SAME ROUTE TO BEKKERSDAL VIA WESTONARIA
- 7.1.1.3 BEKKERSDAL MAIN TAXI RANK KHOMO-EA-HLABA (Origin), LIBANON MINE TAXI RANK (Destination) -GPWRDMGWTS0513(1001H51001GZ00050376)FROM BEKEKRSDAL MAIN RANK, LOAD, TURN LEFT INTO KHOMO-EA-HLABA STREET, PROCEED TO R28 ROAD,TURN LEFT INTO R28, TURN RIGHT INTO VANDERBIJL STREET, TURN LEFT AND PROCEED OVER THE RAIL-WAY CROSSING,THEN TURN RIGHT AND LEFT THEN PROCEED STRAIGHT AND TURN RIGHT INTO BRIDGES STREET, PROCEED STRAIGHT TO LIBANON MINE TAXI RANK, DROP OFF AND LOAD RETURN USING SAME ROUTE BACK TO BEKKERSDAL
- 7.1.1.3 WESTONARIA MAIN TAXI RANK (DAVIES STREET) (Origin), CARLETONVILLE MAIN TAXI RANK (Destination) -GPWRDMGWTS0528(1000VO10000M10051617)FROM DAVIES STREET TAXI RANK, LOAD, PROCEED INTO ALLEN STREET, TURN RIGHT INTO BOTHA STREET, TURN LEFT INTO LIBANON GOLD MINE PRIVATE ROAD, THEN TURN RIGHT INTO N12 (JOHANNESBURG-POTCHEFSTROOM ROAD), THEN TURN RIGHT INTO R501, PROCEED PASS COROBRICK, DROP OFF, PROCEED TO EAST-DRIEFONTEIN ROAD, DROP OFF, PROCEED TO WEST-DRIEFONTEIN ROAD, DROP OFF, PROCEED TO FOUR WAY STOP, TURN INTO AGNEW STREET, PROCEED OVER RAILWAY LINE INTO AGATE STREET,PROCEED PASS ANNAN ROAD, THEN TURN INTO ONYX AVENUE, THEN TURN LEFT INTO CARLETONVILLE TAXI RANK, DROP OFF AND LOAD. AND BACK SAME ROUTE.
- 7.1.1.3 WESTONARIA MAIN TAXI RANK (DAVIES STREET) (Origin), LIBANON MINE TAXI RANK (Destination) -GPWRDMGWTS0514(1000VO1001GZ00051614)FROM WESTONARIA DAVIES STREET TAXI RANK, LOAD, TURN LEFT INTO PRESIDENT STYN STREET, TURN RIGHT INTO BOTHA STREET WHICH JOINS BRIDGES STREET, THEN PROCEED STRAIGHT TO LIBANON MINE TAXI RANK. DROP OFF AND LOAD. AND RETURN THE SAME ROUTE
- 7.1.1.3 BEKKERSDAL MAIN TAXI RANK KHOMO-EA-HLABA (Origin), LEEUDOORN MINE TAXI RANK (Destination) -GPWRDMGWTS0511(1001H51001GY00051613)FROM BEKKERSDAL MAIN TAXI RANK, LOAD, TURN RIGHT INTO KHOMO-EA-HLABA STREET, PROCEED TO R28 ROAD, TURN LEFT INTO R28, THEN TURN RIGHT INTO N12, LEADING TO POTCHEFSTROOM, THEN TURN LEFT INTO A PRIVATE ROAD, DROP OFF AND LOAD, PROCEED PASS GLENHARVIE, THEN TURN RIGHT INTO A PRIVATE ROAD LEADING TO LEEUDORN MINE TAXI RANK DROP OFF AND LOAD AND RETURN THE SAME ROUTE.

5) 1 x 13 (Seating)

Gazette Number: GPGWR148 (24 Jun 2015)

- 1) AOGPGP0116781 2) N.E NETSHITOMBONI 5301095528086 3) 301 SWANIVILLE EXT 1, KRUGERSDORP, 6 KRUGERSDORP, 1739 GREATER KRUGERSDORP TAXI ASSOCIATION
- 4) not available New OL

6)

7.1.) Proposed List of Routes

7.1.1.) Minibus taxi-type service

- 7.1.1.1. KAGISO MAIN TAXI RANK (SONOP GARAGE) (Origin), LERATONG HOSPITAL MAIN TAXI RANK (Destination) -GPWRDMGKTA0410(1001F91001FB00050140)FROM KAGISO SONOP MAIN TAXI RANK, LOAD, TURN RIGHT INTO SEBENZISA STREET, TURN LEFT INTO MOOROSI, TURN LEFT INTO THEMBA STREET, AND TURN LEFT INTO KAGISO AVENUE, AND TURN RIGHT INTO SEBENZISA STREET, AND TURN LEFT INTO GEBA STREET, AND TURN RIGHT INTO JACOB STREET, AND TURN RIGHT INTO ADCOCK STREET, AND ENTER THE LERATONG HOSPITAL MAIN TAXI RANK, DROP OFF AND LOAD AND RETURN USING SAME ROUTE.
- 7.1.1.2. Leratong Hospital Main Taxi Rank (Origin), CHAMDOR DROP OFF AND PICK UP POINT AT FRANSEN STREET (Destination) - GPWRDMGKTA0412(1000CO1001FD00050139)FROM LERATONG HOSPITAL MAIN TAXI RANK, LOAD, TURN LEFT INTO ADCOCK STREET, TURN LEFT INTO MCLEAN STREET, PROCEED AND TURN LEFT INTO FRANSEN STREET, TURN LEFT INTO JACOB STREET AND TURN RIGHT INTO ADCOCK AVENUE, PROCEED AND TURN RIGHT INTO LERATONG HOSPITAL MAIN TAXI RANK.DROP OFF AND PICK UP ALONG THE ROUTE
- 7.1.1.3. Leratong Hospital Main Taxi Rank (Origin), WITPOORTJIE SHOPPING CENTER MAIN TAXI RANK (Destination) -GPWRDMGKTA0420(1000CO1001FI00050138)FROM LERATONG HOSPITAL MAIN TAXI RANK, LOAD, TURN LEFT INTO ADCOCK STREET, TURN RIGHT INTO SHANNON STREET, TURN LEFT INTO BELL STREET, TURN RIGHT INTO DUBLIN STREET AND TURN RIGHT INTO OLIVER STREET, PROCEED UNTIL PICK N' PAY SHOPPING CENTRE, DROP OFF AND LOAD. RETURN BACK USING SAME ROUTE
- 7.1.1.4. Kagiso Main Taxi Rank (Kagiso) (Origin), Chamdor Industrial area (* Round route back to origin) (Destination) -GPWRDMGKTA0403(1000CB1001F600050137)FROM KAGISO MAIN TAXI RANK, LOAD, TURN RIGHT INTO KAGISO AVENUE, TURN RIGHT INTO JACOB STREET, PROCEED AND TURN LEFT INTO FRANSEN STREET, PROCEED AND TURN RIGHT INTO MACLEAN STREET, TURN RIGHT INTO ADCOCK STREET IN CHAMDOR, DROP OFF AND LOAD, TURN BACK AND RETURN BACK USING SAME ROUTE TO KAGISO MAIN TAXI RANK.
- 7.1.1.5. KAGISO MAIN TAXI RANK (SONOP GARAGE) (Origin), Johannesburg Temporary allocated Taxi Rank (C/o Plein and King George Street) (Destination) - GPWRDMGKTA0404(1001F91001F710050136)FROM KAGISO MAIN TAXI RANK, LOAD, TURN RIGHT INTO KAGISO AVENUE, PROCEED AND JOIN TUDOR ROAD. TURN LEFT INTO STATION STREET AND TURN RIGHT INTO WINDSOR ROAD, PROCEED AND TURN LEFT INTO LUIPAARD STREET, TURN RIGHT INTO BARRAT ROAD, PROCEED INTO ONTDEKKERS ROAD, PROCEED INTO SMITH STREET, TURN RIGHT INTO KING GEORGE STREET, TURN RIGHT INTO NOORD STREET, DROP OFF AND LOAD.
- 7.1.1.6. Kagiso Main Taxi Rank (Kagiso) (Origin), Leratong Hospital Main Taxi Rank (Destination) -GPWRDMGKTA0423(1000CB1000CO00050135)FROM KAGISO MAIN TAXI RANK, LOAD, TURN LEFT INTO KAGISO AVENUE, PROCEED TO KAGISO MALL, DROP OFF, TURN LEFT INTO MAIN REEF AND TURN LEFT NTO ADCOCK STREET, PROCEED AND TURN LEFT INTO LERATONG HOSPITAL MAIN TAXI RANK, DROP OFF AND LOAD. RETURN USING SAME ROUTE.
- 7.1.1.7. Kagiso Ext 12 Main Taxi Rank (Origin), LUIPAARDSVLEI STATION MAIN TAXI RANK (Destination) -GPWRDMGKTA0416(1001FC1000CV00050134)FROM KAGISO EXT.12 MAIN TAXI RANK, LOAD, TURN RIGHT INTO GEBA STREET, PROCEED AND TURN LEFT INTO JACOB STREET, PROCEED AND TURN RIGHT INTO FRANSEN STREET, PROCEED AND TURN RIGHT INTO MACLEAN STREET, PROCEED AND TURN LEFT INTO ADCOCK STREET, PROCEED PASS MAIN REEF ROAD, TURN LEFT INTO BARRAT ROAD, TURN LEFT INTO THE LUIPAARDSVLEI STATION MAIN TAXI RANK, DROP OFF AND LOAD. RETURN USING THE SAME ROUTE BACK TO KAGISO MAIN TAXI RANK
- 7.1.1.8. KAGISO MAIN TAXI RANK (SONOP GARAGE) (Origin), Monument Shopping Center Taxi Rank (Krugersdorp) (Destination) - GPWRDMGKTA0405(1001F91000CW00050144)FROM KAGISO SONOP MAIN TAXI RANK, LOAD, TURN RIGHT INTO KAGISO AVENUE, PROCEED TO KAGISO 1, TURN RIGHT INTO DASTILE STREET, PROCEED AND TURN LEFT INTO AINSLIE AVE, PROCEED AND TURN LEFT INTO MACLEAN STREET, PROCEED AND TURN RIGHT INTO TUDOR ROAD, PROCEED AND TURN LEFT INTO STATION ROAD, PROCEED AND TURN RIGHT INTO WINSOR ROAD, PROCEED AND TURN LEFT MAIN REEF ROAD, PROCEED AND TURN RIGHT INTO WINSOR ROAD, PROCEED AND TURN LEFT MAIN REEF ROAD, PROCEED AND TURN RIGHT INTO BARRAT ROAD, TURN LEFT RESNICK STREET, PROCEED AND TURN LEFT INTO VOORTREKKER ROAD, PROCEED AND TURN RIGHT INTO ATHOS CENTER TEMPORARY ALLOCATED TAXI RANK DROP OFF AND LOAD AND RETURN BACK USING SAME ROUTE.
- 7.1.1.9. KAGISO MAIN TAXI RANK (SONOP GARAGE) (Origin), Westgate Main Taxi Rank (Roodepoort) (Destination) -GPWRDMGKTA0406(1001F91001F810050145)FROM KAGISO SONOP MAIN TAXI RANK, LOAD, TURN RIGHT INTO KAGISO AVENUE, PROCEED INTO TUDOR ROAD, PROCEED AND TURN LEFT INTO STATION STREET, TURN

LEFT INTO WINDSOR ROAD, AND TURN LEFT INTO LUIPAARD ROAD, PROCEED AND TURN RIGHT INTO BARRAT ROAD, TURN RIGHT INTO ONTDEKKERS ROAD, PROCEED AND TURN RIGHT INTO BOONEY-DOONE STREET, TURN RIGHT INTO WEST GATE SHOPPING CENTRE MAIN TAXI RANK. DROP OFF AND LOAD.RETURN BACK USING SAME ROUTE DROP OFF AND LOAD AT WILRO GATE AND PRINCESS CROSSING ON FORWARD AND RETURN TRIPS.

- 7.1.1.1 KAGISO MAIN TAXI RANK (SONOP GARAGE) (Origin), Kagiso Ext 12 Main Taxi Rank (Destination) -GPWRDMGKTA0411(1001F91001FC00050146)FROM KAGISO SONOP MAIN RANK, LOAD TURN RIGHT INTO SEBENZISA STREET, TURN RIGHT TO GEBA STREET, PROCEED PASS MAIN REEF ROAD UNTIL KAGISO EXT 12 MAIN TAXI RANK, DROP OFF AND PICK UP, TURN LEFT INTO SANPIPER STREET, PROCEED TO SWANNEVILLE AND DROP OFF ALONG THE ROUTE. RETURN TO KAGISO SONOP ON THE SAME ROUTE
- 7.1.1.1 Kagiso Main Taxi Rank (Kagiso) (Origin), Witpoortjie Shopping Center Temporary allocated Taxi Rank (Destination) -GPWRDMGKTA0402(1000CB1001F500050147)FROM KAGISO MAIN TAXI RANK, LOAD, TURN RIGHT INTO SEBENZISA DRIVE, TURN LEFT INTO GEBA STREET, TURN RIGHT INTO ADCOCK STREET, TURN RIGHT INTO SHANON STREET, TURN LEFT INTO BELL STREET, PROCEED AND TURN RIGHT INTO DUBLIN STREET, PROCEED AND TURN RIGHT INTO OLIVER STREET, TURN RIGHT INTO WITPOORTJIE SHOPPING CENTER TEMPORARY ALLOCATED TAXI RANK. DROP OFF AND LOAD AND RETURN BACK USING SAME ROUTE.
- 7.1.1.1 Kagiso Main Taxi Rank (Kagiso) (Origin), Vlakfontein Temporary Allocated Taxi Rank (Destination) -GPWRDMGKTA0401(1000CB1001F310050148)FROM KAGISO MAIN TAXI RANK, LOAD, TURN RIGHT INTO SEBENZISA DRIVE, TURN LEFT INTO GEBA STREET, PROCEED AND TURN RIGHT INTO JACOB STREET, TURN RIGHT INTO ADCOCK STREET, PROCEED INTO IMPALA ROAD, PROCEED TO VLAKFONTEIN TEMPORARY ALLOCATED TAXI RANK, DROP OFF AND LOAD AND RETURN USING SAME ROUTE
- 7.1.1.1 KAGISO EXT 8 TEMPORARY ALLOCATED TAXI RANK (OTLEGA STREET) (Origin), Leratong Hospital Main Taxi Rank (Destination) - GPWRDMGKTA0422(1001FG1000CO00050149)FROM KAGISO EXT 8 TEMPORARY ALLOCATED TAXI RANK, LOAD, PROCEED INTO OTLEGA STREET, TURN LEFT INTO GEBA STREET, TURN RIGHT INTO JACOB STREET, TURN RIGHT INTO ADCOCK STREET, TURN RIGHT INTO LERATONG HOSPITAL MAIN TAXI RANK, DROP OFF AND LOAD.RETURN USING THE SAME ROUTE
- 7.1.1.1 KAGISO MAIN TAXI RANK (SONOP GARAGE) (Origin), PRETORIA STATION MAIN TAXI RANK (BOSMAN STREET) (Destination) - GPWRDMGKTA0407(1001F91001FJ10050141)FROM KAGISO SONOP MAIN TAXI RANK, LOAD, TURN RIGHT INTO KAGISO AVENUE, TURN LEFT INTO STATION ROAD, TURN LEFT INTO WINDSOR STREET, TURN RIGHT INTO PARDEKRAAL ROAD, TURN LEFT INTO LUIPAARD STREET, TURN RIGHT INTO MARKET, PROCEED INTO R28, PROCEED AND JOIN N14, PROCEED UNTIL YOU ENTER BEN SCHOEMAN ROAD, PROCEED AND ENTER PRETORIA AT C-MAXIMUM PRISON ON POTGIETER STREET, TURN RIGHT INTO JACOB MAREE STREET, PROCEED AND ENTER BOSMAN STREET MAIN TAXI RANK, DROP OFF AND LOAD,

ALTENATIVELY,

FROM POTGIETER STREET, TURN LEFT INTO PROES STREET, TURN LEFT INTO JERUSALEM STREET AND PROCEED TO MARABASTAD TAXI RANK, OFFLOAD ONLY AND RETURN BACK TO BOSMAN STATION MAIN TAXI RANK.RETURN BACK THE SAME ROUTE TO KAGISO SONOP MAIN TAXI RANK

7.1.1.1 KAGISO MAIN TAXI RANK (SONOP GARAGE) (Origin), KRUGERSDORP MAIN TAXI RANK (Pretoria Street) (Destination) - GPWRDMGKTA0409(1001F91000CD00050142)FROM KAGISO SONOP MAIN TAXI RANK, LOAD, TURN RIGHT INTO KAGISO AVENUE, PROCEED TO KAGISO 1, TURN RIGHT INTO DASTILE STREET, PROCEED AND TURN LEFT INTO AINSLIE AVENUE, PROCEED AND TURN LEFT INTO MACLEAN STREET, PROCEED AND TURN RIGHT INTO TUDOR ROAD, PROCEED AND TURN LEFT INTO STATION ROAD, PROCEED AND TURN LEFT INTO WINSOR ROAD, PROCEED AND TURN RIGHT INTO R28 PAARDEKRAAL ROAD, TURN LEFT INTO COMMISSIONER STREET, TURN RIGHT INTO FOUNTAIN STREET, PROCEED AND TURN RIGHT INTO PRETORIA STREET, PROCEED AND ENTER THE KRUGERSDORP PRETORIA STREET MAIN TAXI RANK, DROP OF AND LOAD.

ALTERNATIVE ROUTE:

FROM CNR SEBENZISA AND KAGISO DRIVE MINI RANK, TURN LEFT INTO SEBENZISA DRIVE, PROCEED AND PASS KAGISO AVENUE, PROCEED AND TURN LEFT INTO MOOROSI STREET, PROCEED AND TURN LEFT INTO THEMBA DRIVE, PROCEED AND TURN LEFT INTO KAGISO AVENUE, PROCEED AND TURN LEFT INTO OTLEGA DRIVE, PROCEED AND TURN RIGHT INTO K13, PROCEED INTO PAARDEKRAAL DRIVE R28, PROCEED AND TURN LEFT INTO K13, PROCEED INTO PAARDEKRAAL DRIVE R28, PROCEED AND TURN LEFT INTO K13, PROCEED AND TURN RIGHT INTO MARKET STREET, PROCEED AND TURN LEFT INTO COMMISSIONER STREET, PROCEED AND TURN RIGHT INTO FOUNTAIN STREET, PROCEED AND TURN RIGHT INTO PRETORIA STREET, PROCEED AND ENTER THE KRUGERSDORP PRETORIA STREET MAIN TAXI RANK.

RETURN USING SAME ROUTES

7.1.1.1 KAGISO MAIN TAXI RANK (SONOP GARAGE) (Origin), LUIPAARDSVLEI STATION MAIN TAXI RANK (Destination) -

GPWRDMGKTA0408(1001F91000CV00050143)FROM KAGISO SONOP MAIN TAXI RANK, LOAD, TURN RIGHT INTO KAGISO AVENUE, PROCEED TO KAGISO 1, TURN RIGHT INTO DASTILE STREET, PROCEED AND TURN LEFT INTO AINSLIE AVENUE, PROCEED AND TURN LEFT INTO MACLEAN STREET, PROCEED AND TURN RIGHT INTO TUDOR ROAD, PROCEED AND TURN LEFT INTO STATION ROAD, PROCEED AND TURN RIGHT INTO WINSOR ROAD, PROCEED AND TURN LEFT MAIN REEF ROAD, PROCEED AND TURN RIGHT INTO BARRAT ROAD, PROCEED AND TURN RIGHT INTO THE LUIPAARDSVLEI STATION MAIN TAXI RANK, DROP OFF AND LOAD. RETURN THE SAME ROUTE DROP OFF AND PICK UP ALONG THE ROUTE.

- 7.1.1.1 Kagiso Ext 12 Main Taxi Rank (Origin), Leratong Hospital Main Taxi Rank (Destination) -GPWRDMGKTA0418(1001FC1000CO00050130)FROM KAGISO EXT 12 MAIN TAXI RANK, LOAD, TURN RIGHT INTO GEBA STREET, PROCEED AND TURN RIGHT INTO MAIN REEF ROAD, PROCEED AND TURN LEFT INTO ADCOCK STREET, TURN LEFT INTO THE LERATONG HOSPITAL MAIN TAXI RANK, DROP OFF AND LOAD.RETURN BACK USING SAME ROUTE
- 7.1.1.1 Kagiso Ext 12 Main Taxi Rank (Origin), CHAMDOR PILLANS STREET DROP OFF AND PICK UP POINT (Destination) -GPWRDMGKTA0419(1001FC1001FE00050131)FROM KAGISO EXT 12 MAIN TAXI RANK, LOAD, TURN RIGHT INTO GEBA STREET, TURN LEFT INTO JACOB STREET, PROCEED AND TURN RIGHT INTO FRANSEN STREET, TURN LEFT INTO MCLEAN STREET AND TURN LEFT INTO PILLANS STREET, DROP OFF AND LOAD, PROCEED AND TURN LEFT INTO JACOB STREET, TURN RIGHT INTO GEBA AND PROCEED TO KAGISO EXT 12 MAIN TAXI RANK.
- 7.1.1.1 KAGISO EXT 12, 13, 14 MAIN TAXI RANK AT GEBA STREET (Origin), Monument Shopping Center Taxi Rank (Krugersdorp) (Destination) - GPWRDMGKTA0417(1001FF1000CW00050132)FROM KAGISO EXT 12, 13, 14 MAIN TAXI RANK AT GEBA STREET, LOAD, TURN RIGHT INTO GEBA STREET, TURN LEFT INTO JACOB STREET, AND TURN RIGHT FRASEN STREET, TURN RIGHT INTO MCLEAN, TURN LEFT INTO ADCOCK STREET, PROCEED PASS MAIN STREET, TURN RIGHT INTO BARRAT STREET, TURN LEFT INTO VOORTREKKER ROAD, PROCEED AND TURN RIGHT INTO MONUMENT SHOPPING COMPLEX MAIN TAXI RANK, DROP OFF AND LOAD, RETURN USING THE SAME ROUTE BACK TO KAGISO EXT 12, 13 AND 14 TAXI RANK AT GEBA STREET.
- 7.1.1.2 KAGISO EXT 6 TEMPORARY ALLOCATED TAXI RANK (BOMENO STREET) (Origin), LERATONG HOSPITAL MAIN TAXI RANK (Destination) - GPWRDMGKTA0421(1001FH1001FB00050133)FROM KAGISO EXT 6 TEMPORARY ALLOCATED TAXI RANK, LOAD, PROCEED INTO BOMENO STREET, TURN LEFT INTO UTHWANONG STREET, PROCEED AND TURN RIGHT INTO GEBA STREET, TURN LEFT INTO MAIN REEF ROAD, TURN LEFT INTO ADCOCK STREET, PROCEED AND TURN LEFT INTO LERATONG HOSPITAL MAIN TAXI RANK, DROP OFF AND LOAD.RETURN USING SAME ROUTE.

- 1) AOGPGP0116781 2) JA ZULU 7201075900081
- 3) 13493 EXT 8, KAGISO, MOGALE CITY, 1754 GREATER KRUGERSDORP TAXI ASSOCIATION
 5) 1 x 14 (Seating)

4) not available New OL

Gazette Number: GPGWR148 (24 Jun 2015)

- 6)
- 7.1.) Proposed List of Routes
- 7.1.1.) Minibus taxi-type service
- 7.1.1.1. KAGISO MAIN TAXI RANK (SONOP GARAGE) (Origin), LERATONG HOSPITAL MAIN TAXI RANK (Destination) -GPWRDMGKTA0410(1001F91001FB00050140)FROM KAGISO SONOP MAIN TAXI RANK, LOAD, TURN RIGHT INTO SEBENZISA STREET, TURN LEFT INTO MOOROSI, TURN LEFT INTO THEMBA STREET, AND TURN LEFT INTO KAGISO AVENUE, AND TURN RIGHT INTO SEBENZISA STREET, AND TURN LEFT INTO GEBA STREET, AND TURN RIGHT INTO JACOB STREET, AND TURN RIGHT INTO ADCOCK STREET, AND ENTER THE LERATONG HOSPITAL MAIN TAXI RANK, DROP OFF AND LOAD AND RETURN USING SAME ROUTE.
- 7.1.1.2. Leratong Hospital Main Taxi Rank (Origin), CHAMDOR DROP OFF AND PICK UP POINT AT FRANSEN STREET (Destination) - GPWRDMGKTA0412(1000CO1001FD00050139)FROM LERATONG HOSPITAL MAIN TAXI RANK, LOAD, TURN LEFT INTO ADCOCK STREET, TURN LEFT INTO MCLEAN STREET, PROCEED AND TURN LEFT INTO FRANSEN STREET, TURN LEFT INTO JACOB STREET AND TURN RIGHT INTO ADCOCK AVENUE, PROCEED AND TURN RIGHT INTO LERATONG HOSPITAL MAIN TAXI RANK.DROP OFF AND PICK UP ALONG THE ROUTE
- 7.1.1.3. Leratong Hospital Main Taxi Rank (Origin), WITPOORTJIE SHOPPING CENTER MAIN TAXI RANK (Destination) -GPWRDMGKTA0420(1000CO1001FI00050138)FROM LERATONG HOSPITAL MAIN TAXI RANK, LOAD, TURN LEFT INTO ADCOCK STREET, TURN RIGHT INTO SHANNON STREET, TURN LEFT INTO BELL STREET, TURN RIGHT INTO DUBLIN STREET AND TURN RIGHT INTO OLIVER STREET, PROCEED UNTIL PICK N' PAY SHOPPING CENTRE, DROP OFF AND LOAD. RETURN BACK USING SAME ROUTE
- 7.1.1.4. Kagiso Main Taxi Rank (Kagiso) (Origin), Chamdor Industrial area (* Round route back to origin) (Destination) -GPWRDMGKTA0403(1000CB1001F600050137)FROM KAGISO MAIN TAXI RANK, LOAD, TURN RIGHT INTO KAGISO AVENUE, TURN RIGHT INTO JACOB STREET, PROCEED AND TURN LEFT INTO FRANSEN STREET, PROCEED AND TURN RIGHT INTO MACLEAN STREET, TURN RIGHT INTO ADCOCK STREET IN CHAMDOR, DROP OFF AND LOAD, TURN BACK AND RETURN BACK USING SAME ROUTE TO KAGISO MAIN TAXI RANK.
- 7.1.1.5. KAGISO MAIN TAXI RANK (SONOP GARAGE) (Origin), Johannesburg Temporary allocated Taxi Rank (C/o Plein and King George Street) (Destination) - GPWRDMGKTA0404(1001F91001F710050136)FROM KAGISO MAIN TAXI RANK, LOAD, TURN RIGHT INTO KAGISO AVENUE, PROCEED AND JOIN TUDOR ROAD. TURN LEFT INTO STATION STREET AND TURN RIGHT INTO WINDSOR ROAD, PROCEED AND TURN LEFT INTO LUIPAARD STREET, TURN RIGHT INTO BARRAT ROAD, PROCEED INTO ONTDEKKERS ROAD, PROCEED INTO SMITH STREET, TURN RIGHT INTO KING GEORGE STREET, TURN RIGHT INTO NOORD STREET, DROP OFF AND LOAD.
- 7.1.1.6. Kagiso Main Taxi Rank (Kagiso) (Origin), Leratong Hospital Main Taxi Rank (Destination) -GPWRDMGKTA0423(1000CB1000CO00050135)FROM KAGISO MAIN TAXI RANK, LOAD, TURN LEFT INTO KAGISO AVENUE, PROCEED TO KAGISO MALL, DROP OFF, TURN LEFT INTO MAIN REEF AND TURN LEFT NTO ADCOCK STREET, PROCEED AND TURN LEFT INTO LERATONG HOSPITAL MAIN TAXI RANK, DROP OFF AND LOAD. RETURN USING SAME ROUTE.
- 7.1.1.7. Kagiso Ext 12 Main Taxi Rank (Origin), LUIPAARDSVLEI STATION MAIN TAXI RANK (Destination) -GPWRDMGKTA0416(1001FC1000CV00050134)FROM KAGISO EXT.12 MAIN TAXI RANK, LOAD, TURN RIGHT INTO GEBA STREET, PROCEED AND TURN LEFT INTO JACOB STREET, PROCEED AND TURN RIGHT INTO FRANSEN STREET, PROCEED AND TURN RIGHT INTO MACLEAN STREET, PROCEED AND TURN LEFT INTO ADCOCK STREET, PROCEED PASS MAIN REEF ROAD, TURN LEFT INTO BARRAT ROAD, TURN LEFT INTO THE LUIPAARDSVLEI STATION MAIN TAXI RANK, DROP OFF AND LOAD. RETURN USING THE SAME ROUTE BACK TO KAGISO MAIN TAXI RANK
- 7.1.1.8. KAGISO MAIN TAXI RANK (SONOP GARAGE) (Origin), Monument Shopping Center Taxi Rank (Krugersdorp) (Destination) - GPWRDMGKTA0405(1001F91000CW00050144)FROM KAGISO SONOP MAIN TAXI RANK, LOAD, TURN RIGHT INTO KAGISO AVENUE, PROCEED TO KAGISO 1, TURN RIGHT INTO DASTILE STREET, PROCEED AND TURN LEFT INTO AINSLIE AVE, PROCEED AND TURN LEFT INTO MACLEAN STREET, PROCEED AND TURN RIGHT INTO TUDOR ROAD, PROCEED AND TURN LEFT INTO STATION ROAD, PROCEED AND TURN RIGHT INTO WINSOR ROAD, PROCEED AND TURN LEFT MAIN REEF ROAD, PROCEED AND TURN RIGHT INTO BARRAT ROAD, TURN LEFT RESNICK STREET, PROCEED AND TURN LEFT INTO VOORTREKKER ROAD, PROCEED AND TURN LEFT RESNICK STREET, PROCEED AND TURN LEFT INTO VOORTREKKER ROAD, PROCEED AND TURN RIGHT INTO ATHOS CENTER TEMPORARY ALLOCATED TAXI RANK DROP OFF AND LOAD AND RETURN BACK USING SAME ROUTE.
- 7.1.1.9. KAGISO MAIN TAXI RANK (SONOP GARAGE) (Origin), Westgate Main Taxi Rank (Roodepoort) (Destination) -GPWRDMGKTA0406(1001F91001F810050145)FROM KAGISO SONOP MAIN TAXI RANK, LOAD, TURN RIGHT INTO KAGISO AVENUE, PROCEED INTO TUDOR ROAD, PROCEED AND TURN LEFT INTO STATION STREET, TURN

LEFT INTO WINDSOR ROAD, AND TURN LEFT INTO LUIPAARD ROAD, PROCEED AND TURN RIGHT INTO BARRAT ROAD, TURN RIGHT INTO ONTDEKKERS ROAD, PROCEED AND TURN RIGHT INTO BOONEY-DOONE STREET, TURN RIGHT INTO WEST GATE SHOPPING CENTRE MAIN TAXI RANK. DROP OFF AND LOAD.RETURN BACK USING SAME ROUTE DROP OFF AND LOAD AT WILRO GATE AND PRINCESS CROSSING ON FORWARD AND RETURN TRIPS.

- 7.1.1.1 KAGISO MAIN TAXI RANK (SONOP GARAGE) (Origin), Kagiso Ext 12 Main Taxi Rank (Destination) -GPWRDMGKTA0411(1001F91001FC00050146)FROM KAGISO SONOP MAIN RANK, LOAD TURN RIGHT INTO SEBENZISA STREET, TURN RIGHT TO GEBA STREET, PROCEED PASS MAIN REEF ROAD UNTIL KAGISO EXT 12 MAIN TAXI RANK, DROP OFF AND PICK UP, TURN LEFT INTO SANPIPER STREET, PROCEED TO SWANNEVILLE AND DROP OFF ALONG THE ROUTE. RETURN TO KAGISO SONOP ON THE SAME ROUTE
- 7.1.1.1 Kagiso Main Taxi Rank (Kagiso) (Origin), Witpoortjie Shopping Center Temporary allocated Taxi Rank (Destination) -GPWRDMGKTA0402(1000CB1001F500050147)FROM KAGISO MAIN TAXI RANK, LOAD, TURN RIGHT INTO SEBENZISA DRIVE, TURN LEFT INTO GEBA STREET, TURN RIGHT INTO ADCOCK STREET, TURN RIGHT INTO SHANON STREET, TURN LEFT INTO BELL STREET, PROCEED AND TURN RIGHT INTO DUBLIN STREET, PROCEED AND TURN RIGHT INTO OLIVER STREET, TURN RIGHT INTO WITPOORTJIE SHOPPING CENTER TEMPORARY ALLOCATED TAXI RANK. DROP OFF AND LOAD AND RETURN BACK USING SAME ROUTE.
- 7.1.1.1 Kagiso Main Taxi Rank (Kagiso) (Origin), Vlakfontein Temporary Allocated Taxi Rank (Destination) -GPWRDMGKTA0401(1000CB1001F310050148)FROM KAGISO MAIN TAXI RANK, LOAD, TURN RIGHT INTO SEBENZISA DRIVE, TURN LEFT INTO GEBA STREET, PROCEED AND TURN RIGHT INTO JACOB STREET, TURN RIGHT INTO ADCOCK STREET, PROCEED INTO IMPALA ROAD, PROCEED TO VLAKFONTEIN TEMPORARY ALLOCATED TAXI RANK, DROP OFF AND LOAD AND RETURN USING SAME ROUTE
- 7.1.1.1 KAGISO EXT 8 TEMPORARY ALLOCATED TAXI RANK (OTLEGA STREET) (Origin), Leratong Hospital Main Taxi Rank (Destination) - GPWRDMGKTA0422(1001FG1000CO00050149)FROM KAGISO EXT 8 TEMPORARY ALLOCATED TAXI RANK, LOAD, PROCEED INTO OTLEGA STREET, TURN LEFT INTO GEBA STREET, TURN RIGHT INTO JACOB STREET, TURN RIGHT INTO ADCOCK STREET, TURN RIGHT INTO LERATONG HOSPITAL MAIN TAXI RANK, DROP OFF AND LOAD.RETURN USING THE SAME ROUTE
- 7.1.1.1 KAGISO MAIN TAXI RANK (SONOP GARAGE) (Origin), PRETORIA STATION MAIN TAXI RANK (BOSMAN STREET) (Destination) - GPWRDMGKTA0407(1001F91001FJ10050141)FROM KAGISO SONOP MAIN TAXI RANK, LOAD, TURN RIGHT INTO KAGISO AVENUE, TURN LEFT INTO STATION ROAD, TURN LEFT INTO WINDSOR STREET, TURN RIGHT INTO PARDEKRAAL ROAD, TURN LEFT INTO LUIPAARD STREET, TURN RIGHT INTO MARKET, PROCEED INTO R28, PROCEED AND JOIN N14, PROCEED UNTIL YOU ENTER BEN SCHOEMAN ROAD, PROCEED AND ENTER PRETORIA AT C-MAXIMUM PRISON ON POTGIETER STREET, TURN RIGHT INTO JACOB MAREE STREET, PROCEED AND ENTER BOSMAN STREET MAIN TAXI RANK, DROP OFF AND LOAD,

ALTENATIVELY,

FROM POTGIETER STREET, TURN LEFT INTO PROES STREET, TURN LEFT INTO JERUSALEM STREET AND PROCEED TO MARABASTAD TAXI RANK, OFFLOAD ONLY AND RETURN BACK TO BOSMAN STATION MAIN TAXI RANK.RETURN BACK THE SAME ROUTE TO KAGISO SONOP MAIN TAXI RANK

7.1.1.1 KAGISO MAIN TAXI RANK (SONOP GARAGE) (Origin), KRUGERSDORP MAIN TAXI RANK (Pretoria Street) (Destination) - GPWRDMGKTA0409(1001F91000CD00050142)FROM KAGISO SONOP MAIN TAXI RANK, LOAD, TURN RIGHT INTO KAGISO AVENUE, PROCEED TO KAGISO 1, TURN RIGHT INTO DASTILE STREET, PROCEED AND TURN LEFT INTO AINSLIE AVENUE, PROCEED AND TURN LEFT INTO MACLEAN STREET, PROCEED AND TURN RIGHT INTO TUDOR ROAD, PROCEED AND TURN LEFT INTO STATION ROAD, PROCEED AND TURN LEFT INTO WINSOR ROAD, PROCEED AND TURN RIGHT INTO R28 PAARDEKRAAL ROAD, TURN LEFT INTO COMMISSIONER STREET, TURN RIGHT INTO FOUNTAIN STREET, PROCEED AND TURN RIGHT INTO PRETORIA STREET, PROCEED AND ENTER THE KRUGERSDORP PRETORIA STREET MAIN TAXI RANK, DROP OF AND LOAD.

ALTERNATIVE ROUTE:

FROM CNR SEBENZISA AND KAGISO DRIVE MINI RANK, TURN LEFT INTO SEBENZISA DRIVE, PROCEED AND PASS KAGISO AVENUE, PROCEED AND TURN LEFT INTO MOOROSI STREET, PROCEED AND TURN LEFT INTO THEMBA DRIVE, PROCEED AND TURN LEFT INTO KAGISO AVENUE, PROCEED AND TURN LEFT INTO OTLEGA DRIVE, PROCEED AND TURN RIGHT INTO K13, PROCEED INTO PAARDEKRAAL DRIVE R28, PROCEED AND TURN LEFT INTO LUIPAARD STREET, PROCEED AND TURN RIGHT INTO MARKET STREET, PROCEED AND TURN LEFT INTO COMMISSIONER STREET, PROCEED AND TURN RIGHT INTO FOUNTAIN STREET, PROCEED AND ENTER THE KRUGERSDORP PRETORIA STREET MAIN TAXI RANK.

RETURN USING SAME ROUTES

7.1.1.1 KAGISO MAIN TAXI RANK (SONOP GARAGE) (Origin), LUIPAARDSVLEI STATION MAIN TAXI RANK (Destination) -

GPWRDMGKTA0408(1001F91000CV00050143)FROM KAGISO SONOP MAIN TAXI RANK, LOAD, TURN RIGHT INTO KAGISO AVENUE, PROCEED TO KAGISO 1, TURN RIGHT INTO DASTILE STREET, PROCEED AND TURN LEFT INTO AINSLIE AVENUE, PROCEED AND TURN LEFT INTO MACLEAN STREET, PROCEED AND TURN RIGHT INTO TUDOR ROAD, PROCEED AND TURN LEFT INTO STATION ROAD, PROCEED AND TURN RIGHT INTO WINSOR ROAD, PROCEED AND TURN LEFT MAIN REEF ROAD, PROCEED AND TURN RIGHT INTO BARRAT ROAD, PROCEED AND TURN RIGHT INTO THE LUIPAARDSVLEI STATION MAIN TAXI RANK, DROP OFF AND LOAD. RETURN THE SAME ROUTE DROP OFF AND PICK UP ALONG THE ROUTE.

- 7.1.1.1 Kagiso Ext 12 Main Taxi Rank (Origin), Leratong Hospital Main Taxi Rank (Destination) -GPWRDMGKTA0418(1001FC1000CO00050130)FROM KAGISO EXT 12 MAIN TAXI RANK, LOAD, TURN RIGHT INTO GEBA STREET, PROCEED AND TURN RIGHT INTO MAIN REEF ROAD, PROCEED AND TURN LEFT INTO ADCOCK STREET, TURN LEFT INTO THE LERATONG HOSPITAL MAIN TAXI RANK, DROP OFF AND LOAD.RETURN BACK USING SAME ROUTE
- 7.1.1.1 Kagiso Ext 12 Main Taxi Rank (Origin), CHAMDOR PILLANS STREET DROP OFF AND PICK UP POINT (Destination) -GPWRDMGKTA0419(1001FC1001FE00050131)FROM KAGISO EXT 12 MAIN TAXI RANK, LOAD, TURN RIGHT INTO GEBA STREET, TURN LEFT INTO JACOB STREET, PROCEED AND TURN RIGHT INTO FRANSEN STREET, TURN LEFT INTO MCLEAN STREET AND TURN LEFT INTO PILLANS STREET, DROP OFF AND LOAD, PROCEED AND TURN LEFT INTO JACOB STREET, TURN RIGHT INTO GEBA AND PROCEED TO KAGISO EXT 12 MAIN TAXI RANK.
- 7.1.1.1 KAGISO EXT 12, 13, 14 MAIN TAXI RANK AT GEBA STREET (Origin), Monument Shopping Center Taxi Rank (Krugersdorp) (Destination) - GPWRDMGKTA0417(1001FF1000CW00050132)FROM KAGISO EXT 12, 13, 14 MAIN TAXI RANK AT GEBA STREET, LOAD, TURN RIGHT INTO GEBA STREET, TURN LEFT INTO JACOB STREET, AND TURN RIGHT FRASEN STREET, TURN RIGHT INTO MCLEAN, TURN LEFT INTO ADCOCK STREET, PROCEED PASS MAIN STREET, TURN RIGHT INTO BARRAT STREET, TURN LEFT INTO VOORTREKKER ROAD, PROCEED AND TURN RIGHT INTO MONUMENT SHOPPING COMPLEX MAIN TAXI RANK, DROP OFF AND LOAD, RETURN USING THE SAME ROUTE BACK TO KAGISO EXT 12, 13 AND 14 TAXI RANK AT GEBA STREET.
- 7.1.1.2 KAGISO EXT 6 TEMPORARY ALLOCATED TAXI RANK (BOMENO STREET) (Origin), LERATONG HOSPITAL MAIN TAXI RANK (Destination) - GPWRDMGKTA0421(1001FH1001FB00050133)FROM KAGISO EXT 6 TEMPORARY ALLOCATED TAXI RANK, LOAD, PROCEED INTO BOMENO STREET, TURN LEFT INTO UTHWANONG STREET, PROCEED AND TURN RIGHT INTO GEBA STREET, TURN LEFT INTO MAIN REEF ROAD, TURN LEFT INTO ADCOCK STREET, PROCEED AND TURN LEFT INTO LERATONG HOSPITAL MAIN TAXI RANK, DROP OFF AND LOAD.RETURN USING SAME ROUTE.

- 1) AOGPGP0116793 2) PM MATOLO 6109205661088 8
- 4) not available New OL

3) P.O BOX 627, KAGISO 2, KRUGERSDORP, 1754 GREATER KRUGERSDORP TAXI ASSOCIATION
5) 1 x 15 (Seating)
Gazette Number: GPGWR148 (24 Jun 2015)

- 6)
- 7.1.) Proposed List of Routes
- 7.1.1.) Minibus taxi-type service
- 7.1.1.1. Kagiso Ext 12 Main Taxi Rank (Origin), Leratong Hospital Main Taxi Rank (Destination) -GPWRDMGKTA0418(1001FC1000CO00050130)FROM KAGISO EXT 12 MAIN TAXI RANK, LOAD, TURN RIGHT INTO GEBA STREET, PROCEED AND TURN RIGHT INTO MAIN REEF ROAD, PROCEED AND TURN LEFT INTO ADCOCK STREET, TURN LEFT INTO THE LERATONG HOSPITAL MAIN TAXI RANK, DROP OFF AND LOAD.RETURN BACK USING SAME ROUTE
- 7.1.1.2. Kagiso Ext 12 Main Taxi Rank (Origin), CHAMDOR PILLANS STREET DROP OFF AND PICK UP POINT (Destination) -GPWRDMGKTA0419(1001FC1001FE00050131)FROM KAGISO EXT 12 MAIN TAXI RANK, LOAD, TURN RIGHT INTO GEBA STREET, TURN LEFT INTO JACOB STREET, PROCEED AND TURN RIGHT INTO FRANSEN STREET, TURN LEFT INTO MCLEAN STREET AND TURN LEFT INTO PILLANS STREET, DROP OFF AND LOAD, PROCEED AND TURN LEFT INTO JACOB STREET, TURN RIGHT INTO GEBA AND PROCEED TO KAGISO EXT 12 MAIN TAXI RANK.
- 7.1.1.3. KAGISO EXT 12, 13, 14 MAIN TAXI RANK AT GEBA STREET (Origin), Monument Shopping Center Taxi Rank (Krugersdorp) (Destination) - GPWRDMGKTA0417(1001FF1000CW00050132)FROM KAGISO EXT 12, 13, 14 MAIN TAXI RANK AT GEBA STREET, LOAD, TURN RIGHT INTO GEBA STREET, TURN LEFT INTO JACOB STREET, AND TURN RIGHT FRASEN STREET, TURN RIGHT INTO MCLEAN, TURN LEFT INTO ADCOCK STREET, PROCEED PASS MAIN STREET, TURN RIGHT INTO BARRAT STREET, TURN LEFT INTO VOORTREKKER ROAD, PROCEED AND TURN RIGHT INTO MONUMENT SHOPPING COMPLEX MAIN TAXI RANK, DROP OFF AND LOAD, RETURN USING THE SAME ROUTE BACK TO KAGISO EXT 12, 13 AND 14 TAXI RANK AT GEBA STREET.
- 7.1.1.4. KAGISO EXT 6 TEMPORARY ALLOCATED TAXI RANK (BOMENO STREET) (Origin), LERATONG HOSPITAL MAIN TAXI RANK (Destination) - GPWRDMGKTA0421(1001FH1001FB00050133)FROM KAGISO EXT 6 TEMPORARY ALLOCATED TAXI RANK, LOAD, PROCEED INTO BOMENO STREET, TURN LEFT INTO UTHWANONG STREET, PROCEED AND TURN RIGHT INTO GEBA STREET, TURN LEFT INTO MAIN REEF ROAD, TURN LEFT INTO ADCOCK STREET, PROCEED AND TURN LEFT INTO LERATONG HOSPITAL MAIN TAXI RANK, DROP OFF AND LOAD.RETURN USING SAME ROUTE.
- 7.1.1.5. Kagiso Ext 12 Main Taxi Rank (Origin), LUIPAARDSVLEI STATION MAIN TAXI RANK (Destination) -GPWRDMGKTA0416(1001FC1000CV00050134)FROM KAGISO EXT.12 MAIN TAXI RANK, LOAD, TURN RIGHT INTO GEBA STREET, PROCEED AND TURN LEFT INTO JACOB STREET, PROCEED AND TURN RIGHT INTO FRANSEN STREET, PROCEED AND TURN RIGHT INTO MACLEAN STREET, PROCEED AND TURN LEFT INTO ADCOCK STREET, PROCEED PASS MAIN REEF ROAD, TURN LEFT INTO BARRAT ROAD, TURN LEFT INTO THE LUIPAARDSVLEI STATION MAIN TAXI RANK, DROP OFF AND LOAD. RETURN USING THE SAME ROUTE BACK TO KAGISO MAIN TAXI RANK
- 7.1.1.6. Kagiso Main Taxi Rank (Kagiso) (Origin), Leratong Hospital Main Taxi Rank (Destination) -GPWRDMGKTA0423(1000CB1000C00050135)FROM KAGISO MAIN TAXI RANK, LOAD, TURN LEFT INTO KAGISO AVENUE, PROCEED TO KAGISO MALL, DROP OFF, TURN LEFT INTO MAIN REEF AND TURN LEFT NTO ADCOCK STREET, PROCEED AND TURN LEFT INTO LERATONG HOSPITAL MAIN TAXI RANK, DROP OFF AND LOAD. RETURN USING SAME ROUTE.
- 7.1.1.7. KAGISO MAIN TAXI RANK (SONOP GARAGE) (Origin), Johannesburg Temporary allocated Taxi Rank (C/o Plein and King George Street) (Destination) GPWRDMGKTA0404(1001F91001F710050136)FROM KAGISO MAIN TAXI RANK, LOAD, TURN RIGHT INTO KAGISO AVENUE, PROCEED AND JOIN TUDOR ROAD. TURN LEFT INTO STATION STREET AND TURN RIGHT INTO WINDSOR ROAD, PROCEED AND TURN LEFT INTO LUIPAARD STREET, TURN RIGHT INTO BARRAT ROAD, PROCEED INTO ONTDEKKERS ROAD, PROCEED INTO SMITH STREET, TURN RIGHT INTO KING GEORGE STREET, TURN RIGHT INTO NOORD STREET, DROP OFF AND LOAD.
- 7.1.1.8. Kagiso Main Taxi Rank (Kagiso) (Origin), Chamdor Industrial area (* Round route back to origin) (Destination) -GPWRDMGKTA0403(1000CB1001F600050137)FROM KAGISO MAIN TAXI RANK, LOAD, TURN RIGHT INTO KAGISO AVENUE, TURN RIGHT INTO JACOB STREET, PROCEED AND TURN LEFT INTO FRANSEN STREET, PROCEED AND TURN RIGHT INTO MACLEAN STREET, TURN RIGHT INTO ADCOCK STREET IN CHAMDOR, DROP OFF AND LOAD, TURN BACK AND RETURN BACK USING SAME ROUTE TO KAGISO MAIN TAXI RANK.
- 7.1.1.9. Leratong Hospital Main Taxi Rank (Origin), WITPOORTJIE SHOPPING CENTER MAIN TAXI RANK (Destination) -GPWRDMGKTA0420(1000CO1001FI00050138)FROM LERATONG HOSPITAL MAIN TAXI RANK, LOAD, TURN LEFT INTO ADCOCK STREET, TURN RIGHT INTO SHANNON STREET, TURN LEFT INTO BELL STREET, TURN RIGHT INTO DUBLIN STREET AND TURN RIGHT INTO OLIVER STREET, PROCEED UNTIL PICK N' PAY SHOPPING CENTRE, DROP OFF AND LOAD. RETURN BACK USING SAME ROUTE

- 7.1.1.1 Leratong Hospital Main Taxi Rank (Origin), CHAMDOR DROP OFF AND PICK UP POINT AT FRANSEN STREET (Destination) - GPWRDMGKTA0412(1000CO1001FD00050139)FROM LERATONG HOSPITAL MAIN TAXI RANK, LOAD, TURN LEFT INTO ADCOCK STREET, TURN LEFT INTO MCLEAN STREET, PROCEED AND TURN LEFT INTO FRANSEN STREET, TURN LEFT INTO JACOB STREET AND TURN RIGHT INTO ADCOCK AVENUE, PROCEED AND TURN RIGHT INTO LERATONG HOSPITAL MAIN TAXI RANK.DROP OFF AND PICK UP ALONG THE ROUTE
- 7.1.1.1 KAGISO MAIN TAXI RANK (SONOP GARAGE) (Origin), LERATONG HOSPITAL MAIN TAXI RANK (Destination) -GPWRDMGKTA0410(1001F91001FB00050140)FROM KAGISO SONOP MAIN TAXI RANK, LOAD, TURN RIGHT INTO SEBENZISA STREET, TURN LEFT INTO MOOROSI, TURN LEFT INTO THEMBA STREET, AND TURN LEFT INTO KAGISO AVENUE, AND TURN RIGHT INTO SEBENZISA STREET, AND TURN LEFT INTO GEBA STREET, AND TURN RIGHT INTO JACOB STREET, AND TURN RIGHT INTO ADCOCK STREET, AND ENTER THE LERATONG HOSPITAL MAIN TAXI RANK, DROP OFF AND LOAD AND RETURN USING SAME ROUTE.
- 7.1.1.1 KAGISO MAIN TAXI RANK (SONOP GARAGE) (Origin), PRETORIA STATION MAIN TAXI RANK (BOSMAN STREET) (Destination) - GPWRDMGKTA0407(1001F91001FJ10050141)FROM KAGISO SONOP MAIN TAXI RANK, LOAD, TURN RIGHT INTO KAGISO AVENUE, TURN LEFT INTO STATION ROAD, TURN LEFT INTO WINDSOR STREET, TURN RIGHT INTO PARDEKRAAL ROAD, TURN LEFT INTO LUIPAARD STREET, TURN RIGHT INTO MARKET, PROCEED INTO R28, PROCEED AND JOIN N14, PROCEED UNTIL YOU ENTER BEN SCHOEMAN ROAD, PROCEED AND ENTER PRETORIA AT C-MAXIMUM PRISON ON POTGIETER STREET, TURN RIGHT INTO JACOB MAREE STREET, PROCEED AND ENTER BOSMAN STREET MAIN TAXI RANK, DROP OFF AND LOAD,

ALTENATIVELY,

FROM POTGIETER STREET, TURN LEFT INTO PROES STREET, TURN LEFT INTO JERUSALEM STREET AND PROCEED TO MARABASTAD TAXI RANK, OFFLOAD ONLY AND RETURN BACK TO BOSMAN STATION MAIN TAXI RANK.RETURN BACK THE SAME ROUTE TO KAGISO SONOP MAIN TAXI RANK

7.1.1.1 KAGISO MAIN TAXI RANK (SONOP GARAGE) (Origin), KRUGERSDORP MAIN TAXI RANK (Pretoria Street) (Destination) - GPWRDMGKTA0409(1001F91000CD00050142)FROM KAGISO SONOP MAIN TAXI RANK, LOAD, TURN RIGHT INTO KAGISO AVENUE, PROCEED TO KAGISO 1, TURN RIGHT INTO DASTILE STREET, PROCEED AND TURN LEFT INTO MACLEAN STREET, PROCEED AND TURN RIGHT INTO TUDOR ROAD, PROCEED AND TURN LEFT INTO MACLEAN STREET, PROCEED AND TURN RIGHT INTO TUDOR ROAD, PROCEED AND TURN LEFT INTO STATION ROAD, PROCEED AND TURN LEFT INTO WINSOR ROAD, PROCEED AND TURN RIGHT INTO R28 PAARDEKRAAL ROAD, TURN LEFT INTO COMMISSIONER STREET, TURN RIGHT INTO FOUNTAIN STREET, PROCEED AND TURN RIGHT INTO PRETORIA STREET, DROCEED AND FOR THE KRUGERSDORP PRETORIA STREET MAIN TAXI RANK, DROP OF AND LOAD.

ALTERNATIVE ROUTE:

FROM CNR SEBENZISA AND KAGISO DRIVE MINI RANK, TURN LEFT INTO SEBENZISA DRIVE, PROCEED AND PASS KAGISO AVENUE, PROCEED AND TURN LEFT INTO MOOROSI STREET, PROCEED AND TURN LEFT INTO THEMBA DRIVE, PROCEED AND TURN LEFT INTO KAGISO AVENUE, PROCEED AND TURN LEFT INTO OTLEGA DRIVE, PROCEED AND TURN RIGHT INTO K13, PROCEED INTO PAARDEKRAAL DRIVE R28, PROCEED AND TURN LEFT INTO K13, PROCEED INTO PAARDEKRAAL DRIVE R28, PROCEED AND TURN LEFT INTO K13, PROCEED AND TURN RIGHT INTO MARKET STREET, PROCEED AND TURN LEFT INTO COMMISSIONER STREET, PROCEED AND TURN RIGHT INTO FOUNTAIN STREET, PROCEED AND TURN RIGHT INTO FOUNTAIN STREET, PROCEED AND TURN RIGHT INTO PRETORIA STREET, PROCEED AND TURN RIGHT INTO PRETORIA STREET, PROCEED AND TURN RIGHT INTO PRETORIA STREET, PROCEED AND TURN RIGHT INTO FOUNTAIN STREET, PROCEED AND TURN RIGHT INTO PRETORIA STREET, PROCEED AND ENTER THE KRUGERSDORP PRETORIA STREET MAIN TAXI RANK.

RETURN USING SAME ROUTES

- 7.1.1.1 KAGISO MAIN TAXI RANK (SONOP GARAGE) (Origin), LUIPAARDSVLEI STATION MAIN TAXI RANK (Destination) -GPWRDMGKTA0408(1001F91000CV00050143)FROM KAGISO SONOP MAIN TAXI RANK, LOAD, TURN RIGHT INTO KAGISO AVENUE, PROCEED TO KAGISO 1, TURN RIGHT INTO DASTILE STREET, PROCEED AND TURN RIGHT INTO INTO AINSLIE AVENUE, PROCEED AND TURN LEFT INTO MACLEAN STREET, PROCEED AND TURN RIGHT INTO TUDOR ROAD, PROCEED AND TURN LEFT INTO STATION ROAD, PROCEED AND TURN RIGHT INTO WINSOR ROAD, PROCEED AND TURN LEFT MAIN REEF ROAD, PROCEED AND TURN RIGHT INTO WINSOR ROAD, PROCEED AND TURN LEFT MAIN REEF ROAD, PROCEED AND TURN RIGHT INTO BARRAT ROAD, PROCEED AND TURN RIGHT INTO THE LUIPAARDSVLEI STATION MAIN TAXI RANK, DROP OFF AND LOAD. RETURN THE SAME ROUTE DROP OFF AND PICK UP ALONG THE ROUTE.
- 7.1.1.1 KAGISO MAIN TAXI RANK (SONOP GARAGE) (Origin), Monument Shopping Center Taxi Rank (Krugersdorp) (Destination) - GPWRDMGKTA0405(1001F91000CW00050144)FROM KAGISO SONOP MAIN TAXI RANK, LOAD, TURN RIGHT INTO KAGISO AVENUE, PROCEED TO KAGISO 1, TURN RIGHT INTO DASTILE STREET, PROCEED AND TURN LEFT INTO AINSLIE AVE, PROCEED AND TURN LEFT INTO MACLEAN STREET, PROCEED AND TURN RIGHT INTO TUDOR ROAD, PROCEED AND TURN LEFT INTO STATION ROAD, PROCEED AND TURN RIGHT INTO WINSOR ROAD, PROCEED AND TURN LEFT MAIN REEF ROAD, PROCEED AND TURN RIGHT INTO WINSOR ROAD, TURN LEFT RESNICK STREET, PROCEED AND TURN LEFT INTO VOORTREKKER ROAD, PROCEED AND TURN LEFT RESNICK STREET, PROCEED AND TURN LEFT INTO VOORTREKKER ROAD, PROCEED AND TURN RIGHT INTO ATHOS CENTER TEMPORARY ALLOCATED TAXI RANK DROP OFF AND LOAD AND RETURN BACK USING SAME ROUTE.

- 7.1.1.1 KAGISO MAIN TAXI RANK (SONOP GARAGE) (Origin), Westgate Main Taxi Rank (Roodepoort) (Destination) -GPWRDMGKTA0406(1001F91001F810050145)FROM KAGISO SONOP MAIN TAXI RANK, LOAD, TURN RIGHT INTO KAGISO AVENUE, PROCEED INTO TUDOR ROAD, PROCEED AND TURN LEFT INTO STATION STREET, TURN LEFT INTO WINDSOR ROAD, AND TURN LEFT INTO LUIPAARD ROAD, PROCEED AND TURN RIGHT INTO BARRAT ROAD, TURN RIGHT INTO ONTDEKKERS ROAD, PROCEED AND TURN RIGHT INTO BOONEY-DOONE STREET, TURN RIGHT INTO WEST GATE SHOPPING CENTRE MAIN TAXI RANK. DROP OFF AND LOAD.RETURN BACK USING SAME ROUTE DROP OFF AND LOAD AT WILRO GATE AND PRINCESS CROSSING ON FORWARD AND RETURN TRIPS.
- 7.1.1.1 KAGISO MAIN TAXI RANK (SONOP GARAGE) (Origin), Kagiso Ext 12 Main Taxi Rank (Destination) -GPWRDMGKTA0411(1001F91001FC00050146)FROM KAGISO SONOP MAIN RANK, LOAD TURN RIGHT INTO SEBENZISA STREET, TURN RIGHT TO GEBA STREET, PROCEED PASS MAIN REEF ROAD UNTIL KAGISO EXT 12 MAIN TAXI RANK, DROP OFF AND PICK UP, TURN LEFT INTO SANPIPER STREET, PROCEED TO SWANNEVILLE AND DROP OFF ALONG THE ROUTE. RETURN TO KAGISO SONOP ON THE SAME ROUTE
- 7.1.1.1 Kagiso Main Taxi Rank (Kagiso) (Origin), Witpoortjie Shopping Center Temporary allocated Taxi Rank (Destination) -GPWRDMGKTA0402(1000CB1001F500050147)FROM KAGISO MAIN TAXI RANK, LOAD, TURN RIGHT INTO SEBENZISA DRIVE, TURN LEFT INTO GEBA STREET, TURN RIGHT INTO ADCOCK STREET, TURN RIGHT INTO SHANON STREET, TURN LEFT INTO BELL STREET, PROCEED AND TURN RIGHT INTO DUBLIN STREET, PROCEED AND TURN RIGHT INTO OLIVER STREET, TURN RIGHT INTO WITPOORTJIE SHOPPING CENTER TEMPORARY ALLOCATED TAXI RANK. DROP OFF AND LOAD AND RETURN BACK USING SAME ROUTE.
- 7.1.1.1 Kagiso Main Taxi Rank (Kagiso) (Origin), Vlakfontein Temporary Allocated Taxi Rank (Destination) -GPWRDMGKTA0401(1000CB1001F310050148)FROM KAGISO MAIN TAXI RANK, LOAD, TURN RIGHT INTO SEBENZISA DRIVE, TURN LEFT INTO GEBA STREET, PROCEED AND TURN RIGHT INTO JACOB STREET, TURN RIGHT INTO ADCOCK STREET, PROCEED INTO IMPALA ROAD, PROCEED TO VLAKFONTEIN TEMPORARY ALLOCATED TAXI RANK, DROP OFF AND LOAD AND RETURN USING SAME ROUTE
- 7.1.1.2 KAGISO EXT 8 TEMPORARY ALLOCATED TAXI RANK (OTLEGA STREET) (Origin), Leratong Hospital Main Taxi Rank (Destination) - GPWRDMGKTA0422(1001FG1000CO00050149)FROM KAGISO EXT 8 TEMPORARY ALLOCATED TAXI RANK, LOAD, PROCEED INTO OTLEGA STREET, TURN LEFT INTO GEBA STREET, TURN RIGHT INTO JACOB STREET, TURN RIGHT INTO ADCOCK STREET, TURN RIGHT INTO LERATONG HOSPITAL MAIN TAXI RANK, DROP OFF AND LOAD.RETURN USING THE SAME ROUTE

- 1) AOGPGP0116905 2) ADRIAN AHMED AMOD 7206275301089) 32 PETER STREET EXT-9, ELDORADO PARK, 2 JHB-SOUTH, 1813 JOHANNESBURG SOUTHERN
- 4) not available New OL

4) 6) SUBURBS TRANSPORT SERVICES 5) 1 x 14 (Seating)

Gazette Number: GPGWR148 (24 Jun 2015)

7.1.) Proposed List of Routes

7.1.1.) Minibus taxi-type service

7.1.1.1. VLAKFONTEIN TAXI RANK (Origin), SOUTHGATE MALL TAXI RANK (Destination) -GPCOJ(JSSTA)4025(10020R1001YK00058553)FROM VLAKFONTEIN TAXI RANK, LOAD, TURN RIGHT INTO GOLDEN HIGHWAY, PROCEED AND PASS ELDORADO PARK, DEVLAND, VIKING AND TURN RIGHT INTO COLUMBINE AVENUE, TURN LEFT INTO SOUTHGATE MALL TAXI RANK, DROP OFF AND LOAD.

RETURN USING SAME ROUTE

FROM VLAKFONTEIN TURN RIGHT INTO GOLDEN HIGHWAY, PROCEED INTO JAN DE NECKER, TURN RIGHT INTO HEFER ROAD, PROCEED INTO NATURENA, TURN LEFT INTO MALTA ROAD, TURN RIGHT INTO JAN DE NECKER ROAD, TURN LEFT INTO FLORA STREET, TURN RIGHT INTO MAIN ROAD, TURN RIGHT INTO COLUMBINE ROAD, TURN LEFT INTO SOUTHGATE.

7.1.1.2. ZAKARIA PARK TAXI RANK (Origin), JOHANNESBURG METRO MALL TAXI RANK (Destination) -GPOCJ(JSSTA)4010(10021U1001RW00056767)FROM ZAKARIA PARK TAXI RANK, LOAD, PROCEED INTO TUMERIC AVENUE, PROCEED INTO CHILLE STREET, TURN RIGHT INTO GOLDEN HIGHWAY, TURN RIGHT INTO JAN DE NECKER DRIVE, PROCEED INTO OLD VEREENIGING ROAD, TURN RIGHT INTO GOLDEN HIGHWAY, TURN RIGHT INTO COLUMBINE AVENUE, TURN LEFT INTO M1 NORTH, PROCEED AND TURN LEFT INTO BOOYSENS ROAD, PROCEED INTO SAUER STREET, PROCEED AND ENTER JOHANNESBURG METRO MALL TAXI RANK, DROP OFF AND LOAD

RETURN USING SAME ROUTE

7.1.1.3. SOUTHGATE MALL TAXI RANK (Origin), JOHANNESBURG DOORNFONTEIN TAXI RANK/ BRAAMFONTEIN/ COMMISSIONER STREET TAXI RANK (Destination) - GPOCJ(JSSTA)4009(1001YK10021T00056766)FROM SOUTHGATE MALL TAXI RANK, LOAD, TURN RIGHT INTO RIFLE RANGE ROAD, TURN LEFT INTO SHAKESPEARE AV EVENUE, TURN RIGHT INTO ALWEN WEST ROAD, PROCEED INTO DORADO AVENUE, TURN RIGHT INTO NORTHERN PARK WAY, PROCEED INTO ALAMEIN ROAD, TURN LEFT INTO LANDSBOROUGH STREET, TURN RIGHT INTO BOOYSENS ROAD, PROCEED INTO SAUER STREET, TURN RIGHT INTO BOOYSENS ROAD, PROCEED INTO SAUER STREET, TURN RIGHT INTO BOOYSENS ROAD, PROCEED INTO ROCKY STREET, PROCEED INTO BREE STREET, TURN LEFT INTO END STREET, TURN RIGHT INTO ROCKY STREET, PROCEED INTO ERROR STREET, TURN RIGHT INTO STAIB STREET, PROCEED AND ENTER DOORNFONTEIN TAXI RANK, (CNR STAIB STREET AND ANGLE STREET), DROP OFF AND LOAD.

RETURN USING SAME ROUTE

7.1.1.4. FREEDOM PARK (SHOPRITE) TAXI RANK (Origin), LENASIA TAXI RANK (Destination) -GPOCJ(JSSTA)4008(10021010021P00056765)FREEDOM PARK SHOPRITE TAXI RANK, LOAD, PROCEED INTO JAN DE NECKER DRIVE, PROCEED INTO HOOF ROAD, TURN LEFT INTO CONCORDE ROAD, PROCEED INTO CAVENDISH ROAD, TURN RIGHT INTO KIMBERLEY AVENUE, TURN RIGHT INTO EAST ROAD, TURN LEFT INTO MAIN ROAD, PROCEED INTO KLIPSPRUIT VALLEY ROAD, TIRN RIGHT INTO NIRVANA DRIVE, TURN LEFT INTO LENASIA DRIVE, TURN LEFT INTO ROSE AVENUE, TURN RIGHT INTO ELAND STREET, TURN LEFT INTO ANEMONE AVENUE, PROCEED AND ENTER LENASIA TAXI RANK. (CNR ANEMONE AVENUE AND GEMSBOK STREET)

RETURN USING SAME ROUTE

7.1.1.5. KLIPSPRUIT WEST SHOPPING CENTER TAXI RANK (Origin), JOHANNESBURG METRO MALL TAXI RANK (Destination) - GPOCJ(JSSTA)4007.A1(10021M1001RW00056764)FROM KLIPSPRUIT WEST SHOPPING CENTER TAXI RANK, LOAD, PROCEED INTO ST. ETIENNE STREET, TURN LEFT INTO KLIPSPRUIT VALLEY ROAD, TURN LEFT INTO FUSCIA ROAD, TURN RIGHT INTO BRIDGE ROAD, TURN LEFT INTO MAIN ROAD, TURN RIGHT INTO UNION AVENUE, PROCEED AND TURN LEFT INTO GOLDEN HIGHWAY, PROCEED AND JOIN N1 NORTH, PROCEED AND JOIN N12 EAST, PROCEED AND JOIN M1 NORTH, PROCEED AND TURN LEFT INTO BOOYSENS ROAD, PROCEED INTO SAUER STREET, PROCEED AND ENTER JOHANNESBURG METRO MALL TAXI RANK, DROP OFF AND LOAD.

RETURN USING SAME ROUTE

7.1.1.6. KLIPSPRUIT WEST SHOPPING CENTER TAXI RANK (Origin), JOHANNESBURG/ NATURENA / DOORNFONTEIN/

SOUTHGATE (Destination) - GPOCJ(JSSTA)4007(10021M10021N00056763)FROM KLIPSPRUIT WEST SHOPPING CENTER TAXI RANK, LOAD, PROCEED INTO ST. ETIENNE STREET, TURN LEFT INTO KLIPSPRUIT VALLEY ROAD, PROCEED INTO MAIN ROAD, PROCEED INTO HOOF ROAD, PROCEED INTO JAN DE NECKER DRIVE, TURN RIGHT INTO ROAD FROM VEREENIGING, TURN RIGHT INTO UNKNOWN STREET, PROCEED INTO HEFER STREET, TURN LEFT INTO NICOL AVENUE, TURN RIGHT INTO HEFER STREET, TURN LEFT INTO MALTER STREET, TURN RIGHT INTO JAN DE NECKER AVENUE, TURN LEFT INTO FLORA STREET, TURN RIGHT INTO MAIN ROAD, PROCEED INTO RIFLE RANGE ROAD, TURN LEFT INTO SHAKESPEARE AVENUE, TURN RIGHT INTO ALWEN WEST ROAD, PROCEED INTO DORADO ROAD, TURN RIGHT INTO NORTHERN PARKWAY ROAD, PROCEED INTO ALAMEIN ROAD, TURN LEFT INTO LANDSBOROUGH STREET, TURN RIGHT INTO BOOYSENS ROAD, PROCEED INTO SUAER STREET, PROCEED AND ENTER JOHANNESBURG METRO MALL TAXI RANK, DROP OFF AND LOAD.

RETURN USING SAME ROUTE

7.1.1.7. KLIPTOWN STATION TAXI RANK (Origin), KLIPTOWN INDUSTRY TAXI RANK (Destination) -GPOCJ(JSSTA)4006(10021K10021L00056762)FROM KLIPTOWN STATION TAXI RANK, LOAD, PROCEED INTO STOCKWELL AVENUE, TURN LEFT INTO EAST ROAD, TURN LEFT INTO KIMBERLEY AVENUE, TURN LEFT INTO CAVENDISH ROAD, TURN RIGHT INTO STOCKWELL AVENUE, DROP OFF AND LOAD,

RETURN BACK USING SAME ROUTE

7.1.1.8. SOUTHGATE MALL TAXI RANK (Origin), ENNERDALE 1ST AGAAT TAXI RANK (Destination) -GPOCJ(JSSTA)4005(1001YK10021J00056760)FROM SOUTHGATE MALL TAXI RANK, LOAD, TURN LEFT INTO RIFLE RANGE ROAD, PROCEED AND TURN RIGHT INTO COLUMBINE AVENUE, TURN LEFT INTO GOLDEN HIGHWAY, TURN RIGHT INTO R557, TURN RIGHT INTO JAMES STREET, TURN LEFT INTO CARINA ROAD, TURN LEFT INTO POSEIDON STREET, PROCEED AND TURN LEFT INTO PERCY STREET, TURN RIGHT INTO SEVENTH AVENUE, TURN LEFT INTO UNKNOWN STREET, PROCEED INTO OLIVEN STREET, PROCEED INTO GEORGE STREET, TURN LEFT INTO MIMETIET STREET, PROCEED AND ENTER AGAAT ROAD ENNERDALE TAXI RANK, DROP OFF AND LOAD.

RETURN USING SAME ROUTE

7.1.1.9. SOUTHGATE MALL TAXI RANK (Origin), ELDORADO PARK EXTENSION 5 TAXI RANK / KLIPTOWN TAXI RANK / NATURENA (Destination) - GPOCJ(JSSTA)4004.A1(1001YK10021I00056757)FROM SOUTHGATE MALL TAXI RANK, LOAD, PROCEED AND TURN RIGHT INTO COLUMBINE AVENUE, PROCEED AND LEFT INTO GOLDEN HIGHWAY, TURN RIGHT INTO HOOF ROAD, PROCEED AND ENTER ELDORADO PARK EXT. 5 TAXI RANK, DROP OFF AND LOAD.

RETURN BACK USING SAME ROUTE

7.1.1.1 SOUTHGATE MALL TAXI RANK (Origin), ELDORADO PARK EXTENSION 5 TAXI RANK / KLIPTOWN TAXI RANK / NATURENA (Destination) - GPCOJ(JSSTA)4004(1001YK10021I00056756)FROM SOUTHGATE MALL TAXI RANK, LOAD, PROCEED AND TURN RIGHT INTO COLUMBINE AVENUE, TURN LEFT INTO MAIN ROAD, TURN LEFT INTO FLORA STREET, TURN RIGHT INTO JAN DE NECKER AVENUE, TURN LEFT INTO MALTA ROAD, TURN RIGHT INTO HEFER STREET, TURN LEFT INTO NICOL AVENUE, TURN RIGHT INTO HEFER STREET, PROCEED AND TURN LEFT INTO NICOL AVENUE, TURN RIGHT INTO HEFER STREET, PROCEED AND TURN LEFT INTO ROAD FROM VEREENIGING, TURN LEFT INTO JAN DE NECKER AVENUE, PROCEED INTO HOOF ROAD, PROCEED AND ENTER ELDORADO PARK EXT. 5 TAXI RANK, DROP OFF AND LOAD.

RETURN USING SAME ROUTE

7.1.1.1 KLIPTOWN (WALTER SISULU SQUARE TAXI RANK) / ELDORADO PARK (Origin), LENASIA TAXI RANK (Destination) - GPCOJ(JSSTA)4003(10021G10021P00056754)FROM KLIPTON WALTER SISULU SQUARE TAXI RANK, LOAD, PROCEED INTO MAIN ROAD, TURN RIGHT INTO BRIDGE ROAD, TURN LEFT INTO FUSCIA ROAD, TURN RIGHT INTO KLIPSPRUIT VALLEY ROAD, TURN RIGHT INTO NIRVANA DRIVE, TURN LEFT INTO LENASIA DRIVE, TURN LEFT INTO ROSE AVENUE, TURN RIGHT INTO ELAND STREET, TURN RIGHT INTO ANEMONE AVENUE, PROCEED AND ENTER LENASIA TAXI RANK, (CNR ANEMONE AVENUE AND GEMSBOK STREET), DROP OFF AND LOAD.

RETURN USING SAME ROUTE

7.1.1.1 KLIPTOWN (WALTER SISULU SQUARE TAXI RANK) / ELDORADO PARK (Origin), ORANGE FARM BLUE TAXI RANK (Destination) - GPCOJ(JSSTA)4002(10021G10021H00056753)FROM KLPTOWN WALTER SISULU SQUARE TAXI RANK, LOAD, PROCEED INTO MAIN ROAD, TURN RIGHT INTO BRIDGE ROAD, TURN LEFT INTO FUSCHIA ROAD, TURN RIGHT INTO KLIPSPRUIT VALLEY ROAD, PROCEED INTO R558, TURN LEFT INTO R557, TURN RIGHT INTO GOLDEN HIGHWAY, TURN LEFT INTO UNKNOWN STREET, PROCEED AND ENTER ORANGE FARM BLUE TAXI

RANK, DROP OFF AND LOAD.

RETURNING USING SAME ROUTE:

7.1.1.1 ELDORADO PARK EXT 9 TAXI RANK / KLIPTOWN TAXI RANK (Origin), JOHANNESBURG DOORNFONTEIN TAXI RANK (Destination) - GPCOJ(JSSTA)4001(10021E10021F00056752)FROM ELDORADO PARK EXTENSION 9 TAXI RANK, LOAD, PROCEED INTO ST.VINCENT STREET, TURN LET INTO EAST ROAD, PROCEED INTO BOUNDARY ROAD, TURN RIGHT INTO UNION AVENUE, TURN RIGHT INTO BUCKINGHAM AVENUE, TURN LEFT INTO ANYESBURY AVENUE, TURN RIGHT INTO SYD MOLENA STREET, TURN LEFT INTO GEORGE ELLIOT AVENUE, PROCEED AND TURN LEFT INTO CAVENDISH STREET, TURN RIGHT INTO UNION AVENUE, TURN RIGHT INTO MILNERTON STREET, TURN LEFT INTO MAPELABERG ROAD, TUN LEFT INTO WITTEBERG AVENUE, TURN RIGHT INTO UNION AVENUE, TURN LEFT INTO GOLDEN HIGHWAY, TURN RIGHT INTO MAIN ROAD, TURN RIGHT INTO COLUMBINE AVENUE, TURN LEFT INTO MORTH, PROCEED AND RETURN LEFT INTO CROWNWOOD ROAD, TURN RIGHT INTO NORTHERN PARKWAY ROAD, PROCEED INTO ALEMEIN ROAD, TURN LEFT INTO LANDBROUGH STREET, TURN RIGHT INTO BOOYSENS ROAD, PROCEED INTO SAUER STREET, TURN RIGHT INTO BREE STREET, TURN RIGHT INTO BOOYSENS ROAD, PROCEED INTO SAUER STREET, TURN RIGHT INTO BREE STREET, TURN RIGHT INTO BOOYSENS ROAD, PROCEED INTO SAUER STREET, TURN RIGHT INTO BREE STREET, TURN RIGHT INTO STAIB STREET, PROCEED AND ENTER DOORNFONTEIN TAXI RANK, (CNR. STAIB AND ANGLE STREET)

RETURN ROUTE:

FROM DOORNFONTEIN TAXI RANK, LOAD PROCEED INTO ANGLE STREET, TURN RIGHT INTO VAN BEEK STREET, TURN LEFT INTO ERROR STREET, TURN LEFT INTO HEIDELBERG STREET, PROCEED AND JOIN M2 WEST, PROCEED AND JOIN GOLDEN HIHGWAY, TURN RIGHT INTO UNION AVENUE, TURN LEFT INTO WITTEBERG AVENUE, TURN RIGHT INTO MAPELBERG ROAD, TURN RIGHT INTO MILNERTON STREET, TURN LEFT INTO UNION AVENUE, TURN LEFT INTO BOUNDARY ROAD, PROCEED INTO EAST ROAD, TURN RIGHT INTO ST. VINCENT STREET, PROCEED AND ENTER ELDORADO PARK EXT 9 TAXI RANK, DROP OFF AND LOAD.

7.1.1.1 FREEDOM PARK TAXI RANK (Origin), DOORNFONTEIN INFORMAL TAXI RANK (Destination) -GPCOJ(JSSTA)4018(10021V10022600056775)FROM FREEDOM PARK OLD VEREENIN\GING ROAD INTO GOLDEN HIGHWAY PASS (SUNCITY) DIEPLKOOF PRISON VIA MEREDALE MAIN ROAD INTO SOUTHGATE VIA RIFLE RANGE, LEFT INTO SHAKESPEARE, INTO ALWEN WEST PASS WITPOS AND GOLD REEF CITY, SOUTHDALE SHOPPING CENTRE, BOOYSENS ROAD VIA SELBY INTO SAUER STREET, RIGHT INTO BREE STREET, PROCEED TO DOORNFONTEIN.

ALTERNATIVELY FROM BREE STREET, TURN LEFT INTO RISSIK STREET, TURN LEFT INTO DE KORTE STREET, PROCEED TO BRAAMFONTEIN, DROP OFF AND LOAD.

- 7.1.1.1 SOUTHGATE SHOPPING CENTER TAXI RANK (Origin), ELDORADO PARK/ KLIPTOWN TAXI RANK (Destination) -GPCOJ(JSSTA)4019(10022710022800056776)FROM SOUTHGATE VIA NATURENA ONTO MAIN ROAD TO 2 ALTERNATIVE TURNS. STRAIGHT WITH MAIN ROAD OR RIGHT INTO COLUMBINE, LEFT ONTO GOLDEN HIGHWAY, DOWN MAIN ROAD, LEFT AT FLORA STREET, INTO NATURENA, THROUGH TO OLD VEREENIGING ROAD, TO FREEDOM PARK ACROSS GOLDEN HIGHWAY, INTO MAIN ROAD, INTO EXTENSION AND KLIPSPRUIT WEST, GOLDEN HIGHWAY, PAS DEVLAND, TURN RIGHT AT UNION ROAD TO ELDORADO EXTENSION 2, 6, 7, PROCEED TO KLIPTOWN AND KLIPSPRUIT WEST, DROP OFF AND LOAD.
- 7.1.1.1 KLIPSPRUIT WEST TAXI RANK (Origin), SOUTHGATE SHOPPING CENTER TAXI RANK (Destination) -GPCOJ(JSSTA)4020(10022410022700056778)FROM KLIPSPRUIT WEST SHOPPING CENTRE VIA UNION ROAD, ST. ETTIENE STREET VIA FUSCHIA ROAD, INTO BRIDGE STREET VIA KLIPTOWN POST OFFICE, UNION ROAD ONTO GOLDEN HIGHWAY TURN LEFT INTO GOLDEN HIGHWAY, PASS DEVELAND, DIEPKLOOF PRISON, PROCEED TO SOUTHGATE MALL, DROP OFF AND LOAD.
- 7.1.1.1 ELDORADO PARK/ KLIPTOWN TAXI RANK (Origin), JOHANNESBURG / DOORNFONTEIN/ BRAAMFONTEIN (Destination) - GPCOJ(JSSTA)4021(10022810022900056779)FROM EXTENSION 9 KLIPSPRUIT WEST, EXECTRA INTO MAIN ROAD, CROSSING GOLDEN HIGHWAY INTO FREEDOM PARK ALONG OLD VEREENIGING ROAD. RIGHT INTO NATURENA EXTENSION VIA FLORA STREET, STRIAGHT INTO SUNCITY DIEPKLOOF PRISON, INTO MAIN ROAD TO SOUTHGATE SHOPPING CENTRE, INTO RIFLE RANGE ROAD, LEFT INTO SHAKSPEARE VIA WITSPOS, GOLD REEF CITY INTO SOUTHDALE SHOPPING CENTRE, LEFT INTO LANDSBOROUGH STREET, INTO BOOYSENS ROAD, TO SELBY INTO SAUER STREET, RIGHT INTO BREE STREET, PROCEED TO DOORNFONTEIN.

ALTERNATIVELY FROM BREE STREET, TURN LEFT INTO RISSIK STREET, TURN LEFT INTO DE KORTE STREET, PROCEED TO BRAAMFONTEIN, DROP OFF AND LOAD.

7.1.1.1 SOUTHGATE SHOPPING CENTER TAXI RANK (Origin), CORRONATIONVILLE TAXI RANK (Destination) -GPCOJ(JSSTA)4022(10022710022A00056780)EXIT SOUTHGATE ONTO RIFLE RANGE ROAD TURNING RIGHT, PROCEED TURNING LEFT ONTO NASREC ROAD, PROCEED PAST FNB STADIUM, PROCEED STRIGHT UP TO

MAIN REEF ROAD, TURN LEFT ON MAIN REEF ROAD, TURN RIGHT AT LINK ROAD, PROCEED TO NEWCLARE ROAD, PROCEEDING ON PRICE STREET, TURN RIGHT INTO FUEL ROAD, TURN RIGHT INTO OUDSHORING STREET AT THE TAXI RANK.

RETURN TRIP THE SAME.

- 7.1.1.1 BUSHKOPPIES ELDORADO PARK (Origin), JOHANNESBURG BRAAMFONTEIN (Destination) -GPCOJ(JSSTA)4023(10022B10022C00056782)FROM BUSHKOPPIES TAXI RANK ON THE CORNER OF STOCKWELL AND PALMERSTON STREET, PROCEED ON STEVE WEG, THROUGH BUSHKOPPIES ESTATES, TURNING LEFT INTO MALBOROUGH STREET, JOINING CONCORDE ROAD, TURNING RIGHT ONTO CONCORDE ROAD, JOINING MAIN ROAD, TURN RIGHT, PROCEED UP TO GOLDEN HIGHWAY PROCEED AND JOIN N1 NORTH, PROCEED AND JOIN N12 EAST, PROCEED AND JOIN M1 NORTH, PROCEED AND TURN LEFT INTO BOOYSENS ROAD, PROCEED INTO SAUER STREET, PROCEED AND ENTER JOHANNESBURG METRO MALL TAXI RANK, DROP OFF AND LOAD.
- 7.1.1.2 NATURENA TAXI RANK/ SUNCITY (Origin), DOORNFONTEIN INFORMAL TAXI RANK (Destination) -GPCOJ(JSSTA)4024(10022D10022600056784)FROM NATURENA TAXI RANK, LOAD, TURN RIGHT INTO JAN DE NECKER STREET, RIGHT INTO MAIN RAOD, PROCEED ONTO RIFLE RANGE ROAD, TURN LEFT ONTO SHAKEPEARE ROAD, PROCEED ONTO NORTHERN PARKWAY ROAD PROCEED PASS GOLD REEF CITY, PROCEED ONTO ALEMEIN STREET, TURN LEFT ONTO LANDSBROUGH ROAD, TURN RIGHT ONTO BOOYSENS ROAD, PROCEED ONTO SAUER STREET, TURN RIGHT ONTO BREE STREET UNTIL DOORNFONTEIN TAXI RANK

RETURN TRIP THE SAME

7.1.1.2 FREEDOM PARK TAXI RANK (Origin), ORANGE FARM BLUE TAXI RANK (Destination) -GPOCJ(JSSTA)4011(10021V10021H00056768)FREEDOM PARK SHOPRITE TAXI RANK, LOAD, PROCEED INTO JAN DE NECKER DRIVE, PROCEED INTO HOOF ROAD, TURN LEFT INTO CONCORDE ROAD, PROCEED INTO CAVENDISH ROAD, PROCEED AND TURN RIGHT INTO GOLDEN HIGHWAY, TURN LEFT INTO UNKNOWN STREET, PROCEED AND ENTER ORANGE FARM BLUE TAXI RANK. DROP OFF AND LOAD

RETURN ROUTE

FROM ORANGE FARM BLUE TAXI RANK, LOAD, TURN RIGHT INTO UNKNOWN STREET, TURN RIGHT INTO GOLDEN HIGHWAY, TURN LEFT INTO UNKNOWN ROAD, PROCEED INTO CAVENDISH ROAD, PROCEED AND TURN RIGHT INTO HOOF ROAD, PROCEED INTO JAN DE NECKER DRIVE, PROCEED AND ENTER FREEDOM PARK TAXI RANK, DROP OFF AND LOAD.

7.1.1.2 KLIPTOWN POST OFFICE WALTER SISULU SQUARE TAXI RANK / ELDORADO PARK (Origin), FREEDOM PARK KLIPTOWN TAXI RANK / NATURENA (Destination) - GPOCJ(JSSTA)4012(10021W10021X00056769)FROM KLIPTOWN WALTER SISULU SQUARE TAXI RANK, LOAD, PROCEED INTO UNION AVENUE, TURN RIGHT INTO MILNERTON STREET, TURN LEFT INTO MAPELABERG ROAD, TURN LEFT INTO WITTERBERG AVENUE, TURN RIGHT INTO UNION AVENUE, TURN LEFT INTO GOLDEN HIGHWAY, TURN LEFT INTO JAN DE NECKER DRIVE, TURN LEFT INTO PARKWAY DRIVE, PROCEED INTO CONVENYOR ROAD, TURN RIGHT INTO FURNACE STREET, TURN RIGHT INTO FOUNDRY STREET, TURN RIGHT INTO CONVERYOR ROAD, PROCEED INTO PARKWAY DRIVE, TURN RIGHT INTO GONVERYOR ROAD, TURN LEFT INTO CONCORDE ROAD, PROCEED INTO CONCORDE ROAD, PROCEED INTO CONCORDE ROAD, PROCEED INTO CONCORDE ROAD, PROCEED INTO CAVENDISH ROAD, TURN RIGHT INTO KIMBERLEY AVENUE, TURN RIGHT INTO EAST ROAD, PROCEED INTO BOUNDARY ROAD, PROCEED AND ENTER FREEDOM PARK KLIPTOWN TAXI RANK, DROP OFF AND LOAD.

RETURN USING SAME ROUTE

7.1.1.2 SLOVO PARK TAXI RANK / ELDORADO PARK (Origin), JOHANNESBURG METRO MALL TAXI RANK / BRAAMFONTEIN (Destination) - GPCOJ(JSSTA)4013(10021Y10021Z00056770)FROM SLOVO PARK TAXI RANK, LOAD, PROCEED INTO STOCKWELL AVENUE, TURN LEFT INTO CONCORDE TURN RIGHT INTO HOOF ROAD, GOLDEN HIGHWAY, PROCEED AND JOIN M1 NORTH, PROCEED AND TURN LEFT INTO BOOYSENS ROAD, PROCEED STRAIGHT INTO SAUER STREET, PROCEED AND ENTER JOHANNESBURG METRO MALL TAXI RANK, DROP OFF AND LOAD

RETURN ROUTE

FROM JOHANNESBURG METRO MALL TAXI RANK, LOAD, PROCEED AND TURN RIGHT INTO PIM STREET, TURN RIGHT INTO SIMMONDS STREET, TURN RIGHT INTO ANDERSON STREET, TURN LEFT INTO SAUER STREET, PROCEED INTO BOOYSENS ROAD, PROCEED INTO KIMBERLEY ROAD, PROCEED INTO M1 NORTH, PROCEED INTO GOLDEN HIGHWAY, TURN RIGHT INTO HOOF ROAD, TURN LEFT INTO CONCORDE ROAD, TURN RIGHT INTO STOCKWELL AVENUE, PROCEED AND ENTER SLOVO PARK TAXI RANK, DROP OFF AND LOAD. 7.1.1.2 KLIPTOWN TAXI RANK / ELDORADO PARK (Origin), TO NASREC FNB SOCCER STADIUM/ ORMONDE VIEW / AEROTON (Destination) - GPCOJ(JSSTA)4014(10022010022100056771)FROM KLIPTOWN/ ELDORADO PARK TAXI RANK, LOAD, PROCEED ON TO UNION ROAD. TURN LEFT INTO THE GOLDEN HIGHWAY AND PROCEED ON THE R553 JOINING ADCOCK INGHAM AND TURN RIGHT JOINING NASREC ROAD. PROCEED LEFT DOWN NASREC ROAD PASSING THE EXIBITION CENTRE AND TURN LEFT INTO NASREC.

RETURN ON SAME ROUTE

7.1.1.2 KLIPTOWN TAXI RANK / ELDORADO PARK (Origin), TO EDGARDALE TAXI RANK (Destination) -GPCOJ(JSSTA)4015(10022010022200056772)PROCEED ON THE N1 NORTH TAKE ROODEPOORT TURN OFF LEFT AND JOINS IN TO MAIN REEF ROAD TURN INTO PRESS STREET JOIN UP WITH LOKOMOTIVE STREET TURN LEFT FROM LOKOMOTIVE STREET TURN LEFT INTO HOOP STREET LEADING UP TO EDGARDALE.

RETURN ON SAME ROUTE.

7.1.1.2 KLIPTOWN TAXI RANK / ELDORADO PARK (Origin), TO VLAKFONTEIN TAXI RANK (Destination) -GPCOJ(JSSTA)4016(10022010022300056773)FROM KLIPTOWN TAXI RANK PROCEED TO UNION ROAD AT KLIPTOWN POST OFFICE. AT POST OFFICE TURN RIGHT INTO BOUNDRY ROAD PROCEED DOWN TO NANCEFIELD INDUSTRIAL AREA JOINING THE GOLDEN HIGHWAY. AT GOLDEN HIGHWAY TURN RIGHT AND PROCEED TO EIKENHOF FOURWAY STOP. AT FOURWAY STOP AT EIKENHOF PROCEED ON THE GOLDEN HIGHWAY UP TO ZACHARIA PARK. AT ZACHARIA PARK FILLING STATION (CALTEX) TURN LEFT OFF THE GOLDEN HIGHWAY ONTO TUMARIC DRIVE. DRIVE STRAIGHT AND TURN RIGHT ONTO CLOVE DRIVE PROCEED STRAIGHT AND TURN RIGHT IN BORAGE STREET. DRIVES ALONG THE ROAD UNTIL BY THE T-JUNCTION TURN LEFT INTO VLAKFONTEIN. NEXT TO JUNCTION TURN LEFT INTO THE NEXT INTERSECTION AT THE TERMINAL.

RETURN TRIP THE SAME

7.1.1.2 KLIPSPRUIT WEST TAXI RANK (Origin), BRAAMFONTEIN INFORMAL TAXI RANK (Destination) -GPCOJ(JSSTA)4017(10022410022500056774)FROM KLIPSPRUIT WEST SHOPPING CENTER TAXI RANK, LOAD, PROCEED INTO ST.ETTIENNE STREET, TURN LEFT INTO KLIPSPRUIT VALLEY ROAD, PROCEED INTO MAIN ROAD, PROCEED INTO HOOF ROAD, PROCEED INTO JAN DE NECKER DRIVE, TURN RIGHT INTO ROAD FROM VEREENIGING, TURN RIGHT INTO UNKNOWN STREET, PROCEED INTO HEFER STREET, TURN LEFT INTO NICOL AVENUE, TURN RIGHT INTO HEFER STREET, TURN LEFT INOT MALTA STREET, TURN RIGHT INTO JAN DER NECKER AVENUE, TURN LEFT INTO FLORA STREET, TURN RIGHT INTO MAIN ROAD, PROCEED INTO RIFLE RANGE ROAD, TURN LEFT INTO SHAKESPEARE AVENUE, TURN RIGHT INTO ALWEN WEST STREET, PROCEED INTO DORADO ROAD, TURN RIGHT INTO NORTHERN PARKWAY ROAD, PROCEED INTO ALEMIEN ROAD, TURN RIGHT INTO LANDSBROUGH STREET, TURN RIGHT INTO BOOYSENS ROAD, PROCEED INTO SAUER STREET RIGHT INTO DE KORTE UNTIL STATION ROAD, TURNING LEFT AT STATION ROAD AND RIGHT INTO WOLMARANS AND RIGHT ONTO THE M1 SOUTH ON RAMP RETURN TRIP. 5) 1 x 15 (Seating)

- 1) AOGPGP0116905 2) S BOSMAN 7505025118085 4
- 3) 107 ATON BERG, EXTENSION 2, ELDORADO PARK, 1813 JOHANNESBURG SOUTHERN SUBURBS TRANSPORT SERVICES

Gazette Number: GPGWR148 (24 Jun 2015)

- 4) not available New OL
- 6)

7.1.) Proposed List of Routes

- 7.1.1.) Minibus taxi-type service
- 7.1.1.1. NATURENA TAXI RANK/ SUNCITY (Origin), DOORNFONTEIN INFORMAL TAXI RANK (Destination) -GPCOJ(JSSTA)4024(10022D10022600056784)FROM NATURENA TAXI RANK, LOAD, TURN RIGHT INTO JAN DE NECKER STREET, RIGHT INTO MAIN RAOD, PROCEED ONTO RIFLE RANGE ROAD, TURN LEFT ONTO SHAKEPEARE ROAD, PROCEED ONTO NORTHERN PARKWAY ROAD PROCEED PASS GOLD REEF CITY , PROCEED ONTO ALEMEIN STREET, TURN LEFT ONTO LANDSBROUGH ROAD, TURN RIGHT ONTO BOOYSENS ROAD, PROCEED ONTO SAUER STREET, TURN RIGHT ONTO BREE STREET UNTIL DOORNFONTEIN TAXI RANK

RETURN TRIP THE SAME

- 7.1.1.2. BUSHKOPPIES ELDORADO PARK (Origin), JOHANNESBURG BRAAMFONTEIN (Destination) -GPCOJ(JSSTA)4023(10022B10022C00056782)FROM BUSHKOPPIES TAXI RANK ON THE CORNER OF STOCKWELL AND PALMERSTON STREET, PROCEED ON STEVE WEG, THROUGH BUSHKOPPIES ESTATES, TURNING LEFT INTO MALBOROUGH STREET, JOINING CONCORDE ROAD, TURNING RIGHT ONTO CONCORDE ROAD, JOINING MAIN ROAD, TURN RIGHT, PROCEED UP TO GOLDEN HIGHWAY PROCEED AND JOIN N1 NORTH, PROCEED AND JOIN N12 EAST, PROCEED AND JOIN M1 NORTH, PROCEED AND TURN LEFT INTO BOOYSENS ROAD, PROCEED INTO SAUER STREET, PROCEED AND ENTER JOHANNESBURG METRO MALL TAXI RANK, DROP OFF AND LOAD.
- 7.1.1.3. SOUTHGATE SHOPPING CENTER TAXI RANK (Origin), CORRONATIONVILLE TAXI RANK (Destination) -GPCOJ(JSSTA)4022(10022710022A00056780)EXIT SOUTHGATE ONTO RIFLE RANGE ROAD TURNING RIGHT, PROCEED TURNING LEFT ONTO NASREC ROAD, PROCEED PAST FNB STADIUM, PROCEED STRIGHT UP TO MAIN REEF ROAD, TURN LEFT ON MAIN REEF ROAD, TURN RIGHT AT LINK ROAD, PROCEED TO NEWCLARE ROAD, PROCEEDING ON PRICE STREET, TURN RIGHT INTO FUEL ROAD, TURN RIGHT INTO OUDSHORING STREET AT THE TAXI RANK.

RETURN TRIP THE SAME.

7.1.1.4. ELDORADO PARK/ KLIPTOWN TAXI RANK (Origin), JOHANNESBURG / DOORNFONTEIN/ BRAAMFONTEIN (Destination) - GPCOJ(JSSTA)4021(10022810022900056779)FROM EXTENSION 9 KLIPSPRUIT WEST, EXECTRA INTO MAIN ROAD, CROSSING GOLDEN HIGHWAY INTO FREEDOM PARK ALONG OLD VEREENIGING ROAD. RIGHT INTO NATURENA EXTENSION VIA FLORA STREET, STRIAGHT INTO SUNCITY DIEPKLOOF PRISON, INTO MAIN ROAD TO SOUTHGATE SHOPPING CENTRE, INTO RIFLE RANGE ROAD, LEFT INTO SHAKSPEARE VIA WITSPOS, GOLD REEF CITY INTO SOUTHDALE SHOPPING CENTRE, LEFT INTO LANDSBOROUGH STREET, INTO BOOYSENS ROAD, TO SELBY INTO SAUER STREET, RIGHT INTO BREE STREET, PROCEED TO DOORNFONTEIN.

ALTERNATIVELY FROM BREE STREET, TURN LEFT INTO RISSIK STREET, TURN LEFT INTO DE KORTE STREET, PROCEED TO BRAAMFONTEIN, DROP OFF AND LOAD.

- 7.1.1.5. KLIPSPRUIT WEST TAXI RANK (Origin), SOUTHGATE SHOPPING CENTER TAXI RANK (Destination) -GPCOJ(JSSTA)4020(10022410022700056778)FROM KLIPSPRUIT WEST SHOPPING CENTRE VIA UNION ROAD, ST. ETTIENE STREET VIA FUSCHIA ROAD, INTO BRIDGE STREET VIA KLIPTOWN POST OFFICE, UNION ROAD ONTO GOLDEN HIGHWAY TURN LEFT INTO GOLDEN HIGHWAY, PASS DEVELAND, DIEPKLOOF PRISON, PROCEED TO SOUTHGATE MALL, DROP OFF AND LOAD.
- 7.1.1.6. SOUTHGATE SHOPPING CENTER TAXI RANK (Origin), ELDORADO PARK/ KLIPTOWN TAXI RANK (Destination) -GPCOJ(JSSTA)4019(10022710022800056776)FROM SOUTHGATE VIA NATURENA ONTO MAIN ROAD TO 2 ALTERNATIVE TURNS. STRAIGHT WITH MAIN ROAD OR RIGHT INTO COLUMBINE, LEFT ONTO GOLDEN HIGHWAY, DOWN MAIN ROAD, LEFT AT FLORA STREET, INTO NATURENA, THROUGH TO OLD VEREENIGING ROAD, TO FREEDOM PARK ACROSS GOLDEN HIGHWAY, INTO MAIN ROAD, INTO EXTENSION AND KLIPSPRUIT WEST, GOLDEN HIGHWAY, PAS DEVLAND, TURN RIGHT AT UNION ROAD TO ELDORADO EXTENSION 2, 6, 7, PROCEED TO KLIPTOWN AND KLIPSPRUIT WEST, DROP OFF AND LOAD.
- 7.1.1.7. FREEDOM PARK TAXI RANK (Origin), DOORNFONTEIN INFORMAL TAXI RANK (Destination) -GPCOJ(JSSTA)4018(10021V10022600056775)FROM FREEDOM PARK OLD VEREENIN\GING ROAD INTO GOLDEN

HIGHWAY PASS (SUNCITY) DIEPLKOOF PRISON VIA MEREDALE MAIN ROAD INTO SOUTHGATE VIA RIFLE RANGE , LEFT INTO SHAKESPEARE, INTO ALWEN WEST PASS WITPOS AND GOLD REEF CITY, SOUTHDALE SHOPPING CENTRE, BOOYSENS ROAD VIA SELBY INTO SAUER STREET, RIGHT INTO BREE STREET, PROCEED TO DOORNFONTEIN.

ALTERNATIVELY FROM BREE STREET, TURN LEFT INTO RISSIK STREET, TURN LEFT INTO DE KORTE STREET, PROCEED TO BRAAMFONTEIN, DROP OFF AND LOAD.

- 7.1.1.8. KLIPSPRUIT WEST TAXI RANK (Origin), BRAAMFONTEIN INFORMAL TAXI RANK (Destination) -GPCOJ(JSSTA)4017(10022410022500056774)FROM KLIPSPRUIT WEST SHOPPING CENTER TAXI RANK, LOAD, PROCEED INTO ST.ETTIENNE STREET, TURN LEFT INTO KLIPSPRUIT VALLEY ROAD, PROCEED INTO MAIN ROAD, PROCEED INTO HOOF ROAD, PROCEED INTO JAN DE NECKER DRIVE, TURN RIGHT INTO ROAD FROM VEREENIGING, TURN RIGHT INTO UNKNOWN STREET, PROCEED INTO HEFER STREET, TURN LEFT INTO NICOL AVENUE, TURN RIGHT INTO HEFER STREET, TURN LEFT INOT MALTA STREET, TURN RIGHT INTO JAN DER NECKER AVENUE, TURN LEFT INTO FLORA STREET, TURN RIGHT INTO MAIN ROAD, PROCEED INTO RIFLE RANGE ROAD, TURN LEFT INTO SHAKESPEARE AVENUE, TURN RIGHT INTO ALWEN WEST STREET, PROCEED INTO DORADO ROAD, TURN RIGHT INTO NORTHERN PARKWAY ROAD, PROCEED INTO ALEMIEN ROAD, TURN RIGHT INTO LANDSBROUGH STREET, TURN RIGHT INTO BE RISSIK STREET, LEFT TO SAUER STREET RIGHT INTO DE KORTE UNTIL STATION ROAD, TURNING LEFT AT STATION ROAD AND RIGHT INTO WOLMARANS AND RIGHT ONTO THE M1 SOUTH ON RAMP RETURN TRIP.
- 7.1.1.9. KLIPTOWN TAXI RANK / ELDORADO PARK (Origin), TO VLAKFONTEIN TAXI RANK (Destination) -GPCOJ(JSSTA)4016(10022010022300056773)FROM KLIPTOWN TAXI RANK PROCEED TO UNION ROAD AT KLIPTOWN POST OFFICE. AT POST OFFICE TURN RIGHT INTO BOUNDRY ROAD PROCEED DOWN TO NANCEFIELD INDUSTRIAL AREA JOINING THE GOLDEN HIGHWAY. AT GOLDEN HIGHWAY TURN RIGHT AND PROCEED TO EIKENHOF FOURWAY STOP. AT FOURWAY STOP AT EIKENHOF PROCEED ON THE GOLDEN HIGHWAY UP TO ZACHARIA PARK. AT ZACHARIA PARK FILLING STATION (CALTEX) TURN LEFT OFF THE GOLDEN HIGHWAY ONTO TUMARIC DRIVE. DRIVE STRAIGHT AND TURN RIGHT ONTO CLOVE DRIVE PROCEED STRAIGHT AND TURN RIGHT IN BORAGE STREET. DRIVES ALONG THE ROAD UNTIL BY THE T-JUNCTION TURN LEFT INTO VLAKFONTEIN. NEXT TO JUNCTION TURN LEFT INTO THE NEXT INTERSECTION AT THE TERMINAL.

RETURN TRIP THE SAME

7.1.1.1 KLIPTOWN TAXI RANK / ELDORADO PARK (Origin), TO EDGARDALE TAXI RANK (Destination) -GPCOJ(JSSTA)4015(10022010022200056772)PROCEED ON THE N1 NORTH TAKE ROODEPOORT TURN OFF LEFT AND JOINS IN TO MAIN REEF ROAD TURN INTO PRESS STREET JOIN UP WITH LOKOMOTIVE STREET TURN LEFT FROM LOKOMOTIVE STREET TURN LEFT INTO HOOP STREET LEADING UP TO EDGARDALE.

RETURN ON SAME ROUTE.

7.1.1.1 KLIPTOWN TAXI RANK / ELDORADO PARK (Origin), TO NASREC FNB SOCCER STADIUM/ ORMONDE VIEW / AEROTON (Destination) - GPCOJ(JSSTA)4014(10022010022100056771)FROM KLIPTOWN/ ELDORADO PARK TAXI RANK, LOAD, PROCEED ON TO UNION ROAD. TURN LEFT INTO THE GOLDEN HIGHWAY AND PROCEED ON THE R553 JOINING ADCOCK INGHAM AND TURN RIGHT JOINING NASREC ROAD. PROCEED LEFT DOWN NASREC ROAD PASSING THE EXIBITION CENTRE AND TURN LEFT INTO NASREC.

RETURN ON SAME ROUTE

7.1.1.1 SLOVO PARK TAXI RANK / ELDORADO PARK (Origin), JOHANNESBURG METRO MALL TAXI RANK / BRAAMFONTEIN (Destination) - GPCOJ(JSSTA)4013(10021Y10021Z00056770)FROM SLOVO PARK TAXI RANK, LOAD, PROCEED INTO STOCKWELL AVENUE, TURN LEFT INTO CONCORDE TURN RIGHT INTO HOOF ROAD, GOLDEN HIGHWAY, PROCEED AND JOIN M1 NORTH, PROCEED AND TURN LEFT INTO BOOYSENS ROAD, PROCEED STRAIGHT INTO SAUER STREET, PROCEED AND ENTER JOHANNESBURG METRO MALL TAXI RANK, DROP OFF AND LOAD

RETURN ROUTE

FROM JOHANNESBURG METRO MALL TAXI RANK, LOAD, PROCEED AND TURN RIGHT INTO PIM STREET, TURN RIGHT INTO SIMMONDS STREET, TURN RIGHT INTO ANDERSON STREET, TURN LEFT INTO SAUER STREET, PROCEED INTO BOOYSENS ROAD, PROCEED INTO KIMBERLEY ROAD, PROCEED INTO M1 NORTH, PROCEED INTO GOLDEN HIGHWAY, TURN RIGHT INTO HOOF ROAD, TURN LEFT INTO CONCORDE ROAD, TURN RIGHT INTO STOCKWELL AVENUE, PROCEED AND ENTER SLOVO PARK TAXI RANK, DROP OFF AND LOAD. 7.1.1.1 KLIPTOWN POST OFFICE WALTER SISULU SQUARE TAXI RANK / ELDORADO PARK (Origin), FREEDOM PARK KLIPTOWN TAXI RANK / NATURENA (Destination) - GPOCJ(JSSTA)4012(10021W10021X00056769)FROM KLIPTOWN WALTER SISULU SQUARE TAXI RANK, LOAD, PROCEED INTO UNION AVENUE, TURN RIGHT INTO MILNERTON STREET, TURN LEFT INTO MAPELABERG ROAD, TURN LEFT INTO VITTERBERG AVENUE, TURN RIGHT INTO UNION AVENUE, TURN LEFT INTO GOLDEN HIGHWAY, TURN LEFT INTO JAN DE NECKER DRIVE, TURN LEFT INTO PARKWAY DRIVE, PROCEED INTO CONVENYOR ROAD, TURN RIGHT INTO FURNACE STREET, TURN RIGHT INTO FOUNDRY STREET, TURN RIGHT INTO FOUNCE, TURN RIGHT INTO CONVERYOR ROAD, PROCEED INTO FORCED INTO FOUNCED INTO HOOF ROAD, TURN LEFT INTO CONCORDE ROAD, PROCEED INTO CAVENDISH ROAD, TURN RIGHT INTO KIMBERLEY AVENUE, TURN RIGHT INTO EAST ROAD, PROCEED INTO BOUNDARY ROAD, PROCEED AND ENTER FREEDOM PARK KLIPTOWN TAXI RANK, DROP OFF AND LOAD.

RETURN USING SAME ROUTE

7.1.1.1 FREEDOM PARK TAXI RANK (Origin), ORANGE FARM BLUE TAXI RANK (Destination) -GPOCJ(JSSTA)4011(10021V10021H00056768)FREEDOM PARK SHOPRITE TAXI RANK, LOAD, PROCEED INTO JAN DE NECKER DRIVE, PROCEED INTO HOOF ROAD, TURN LEFT INTO CONCORDE ROAD, PROCEED INTO CAVENDISH ROAD, PROCEED AND TURN RIGHT INTO GOLDEN HIGHWAY, TURN LEFT INTO UNKNOWN STREET, PROCEED AND ENTER ORANGE FARM BLUE TAXI RANK. DROP OFF AND LOAD

RETURN ROUTE

FROM ORANGE FARM BLUE TAXI RANK, LOAD, TURN RIGHT INTO UNKNOWN STREET, TURN RIGHT INTO GOLDEN HIGHWAY, TURN LEFT INTO UNKNOWN ROAD, PROCEED INTO CAVENDISH ROAD, PROCEED AND TURN RIGHT INTO HOOF ROAD, PROCEED INTO JAN DE NECKER DRIVE, PROCEED AND ENTER FREEDOM PARK TAXI RANK, DROP OFF AND LOAD.

7.1.1.1 ZAKARIA PARK TAXI RANK (Origin), JOHANNESBURG METRO MALL TAXI RANK (Destination) -GPOCJ(JSSTA)4010(10021U1001RW00056767)FROM ZAKARIA PARK TAXI RANK, LOAD, PROCEED INTO TUMERIC AVENUE, PROCEED INTO CHILLE STREET, TURN RIGHT INTO GOLDEN HIGHWAY, TURN RIGHT INTO JAN DE NECKER DRIVE, PROCEED INTO OLD VEREENIGING ROAD, TURN RIGHT INTO GOLDEN HIGHWAY, TURN RIGHT INTO COLUMBINE AVENUE, TURN LEFT INTO M1 NORTH, PROCEED AND TURN LEFT INTO BOOYSENS ROAD, PROCEED INTO SAUER STREET, PROCEED AND ENTER JOHANNESBURG METRO MALL TAXI RANK, DROP OFF AND LOAD

RETURN USING SAME ROUTE

7.1.1.1 SOUTHGATE MALL TAXI RANK (Origin), JOHANNESBURG DOORNFONTEIN TAXI RANK/ BRAAMFONTEIN/ COMMISSIONER STREET TAXI RANK (Destination) - GPOCJ(JSSTA)4009(1001YK10021T00056766)FROM SOUTHGATE MALL TAXI RANK, LOAD, TURN RIGHT INTO RIFLE RANGE ROAD, TURN LEFT INTO SHAKESPEARE AV EVENUE, TURN RIGHT INTO ALWEN WEST ROAD, PROCEED INTO DORADO AVENUE, TURN RIGHT INTO NORTHERN PARK WAY, PROCEED INTO ALAMEIN ROAD, TURN LEFT INTO LANDSBOROUGH STREET, TURN RIGHT INTO BOOYSENS ROAD, PROCEED INTO SAUER STREET, TURN RIGHT INTO BOOYSENS ROAD, PROCEED INTO SAUER STREET, TURN RIGHT INTO BOOYSENS ROAD, PROCEED INTO ROCKY STREET, PROCEED INTO BREE STREET, TURN LEFT INTO END STREET, TURN RIGHT INTO ROCKY STREET, PROCEED INTO ERROR STREET, TURN RIGHT INTO STAIB STREET, PROCEED AND ENTER DOORNFONTEIN TAXI RANK, (CNR STAIB STREET AND ANGLE STREET), DROP OFF AND LOAD.

RETURN USING SAME ROUTE

7.1.1.1 FREEDOM PARK (SHOPRITE) TAXI RANK (Origin), LENASIA TAXI RANK (Destination) -GPOCJ(JSSTA)4008(10021010021P00056765)FREEDOM PARK SHOPRITE TAXI RANK, LOAD, PROCEED INTO JAN DE NECKER DRIVE, PROCEED INTO HOOF ROAD, TURN LEFT INTO CONCORDE ROAD, PROCEED INTO CAVENDISH ROAD, TURN RIGHT INTO KIMBERLEY AVENUE, TURN RIGHT INTO EAST ROAD, TURN LEFT INTO MAIN ROAD, PROCEED INTO KLIPSPRUIT VALLEY ROAD, TIRN RIGHT INTO NIRVANA DRIVE, TURN LEFT INTO LENASIA DRIVE, TURN LEFT INTO ROSE AVENUE, TURN RIGHT INTO ELAND STREET, TURN LEFT INTO ANEMONE AVENUE, PROCEED AND ENTER LENASIA TAXI RANK. (CNR ANEMONE AVENUE AND GEMSBOK STREET)

RETURN USING SAME ROUTE

7.1.1.1 KLIPSPRUIT WEST SHOPPING CENTER TAXI RANK (Origin), JOHANNESBURG METRO MALL TAXI RANK (Destination) - GPOCJ(JSSTA)4007.A1(10021M1001RW00056764)FROM KLIPSPRUIT WEST SHOPPING CENTER TAXI RANK, LOAD, PROCEED INTO ST. ETIENNE STREET, TURN LEFT INTO KLIPSPRUIT VALLEY ROAD, TURN LEFT INTO FUSCIA ROAD, TURN RIGHT INTO BRIDGE ROAD, TURN LEFT INTO MAIN ROAD, TURN RIGHT INTO UNION AVENUE, PROCEED AND TURN LEFT INTO GOLDEN HIGHWAY, PROCEED AND JOIN N1 NORTH,

PROCEED AND JOIN N12 EAST, PROCEED AND JOIN M1 NORTH, PROCEED AND TURN LEFT INTO BOOYSENS ROAD, PROCEED INTO SAUER STREET, PROCEED AND ENTER JOHANNESBURG METRO MALL TAXI RANK, DROP OFF AND LOAD.

RETURN USING SAME ROUTE

7.1.1.1 KLIPSPRUIT WEST SHOPPING CENTER TAXI RANK (Origin), JOHANNESBURG/ NATURENA / DOORNFONTEIN/ SOUTHGATE (Destination) - GPOCJ(JSSTA)4007(10021M10021N00056763)FROM KLIPSPRUIT WEST SHOPPING CENTER TAXI RANK, LOAD, PROCEED INTO ST. ETIENNE STREET, TURN LEFT INTO KLIPSPRUIT VALLEY ROAD, PROCEED INTO MAIN ROAD, PROCEED INTO HOOF ROAD, PROCEED INTO JAN DE NECKER DRIVE, TURN RIGHT INTO ROAD FROM VEREENIGING, TURN RIGHT INTO UNKNOWN STREET, PROCEED INTO HEFER STREET, TURN LEFT INTO NICOL AVENUE, TURN RIGHT INTO HEFER STREET, TURN LEFT INTO MALTER STREET, TURN RIGHT INTO JAN DE NECKER AVENUE, TURN LEFT INTO FLORA STREET, TURN RIGHT INTO MAIN ROAD, PROCEED INTO RIFLE RANGE ROAD, TURN LEFT INTO SHAKESPEARE AVENUE, TURN RIGHT INTO ALWEN WEST ROAD, PROCEED INTO DORADO ROAD, TURN RIGHT INTO NORTHERN PARKWAY ROAD, PROCEED INTO ALAMEIN ROAD, TURN LEFT INTO LANDSBOROUGH STREET, TURN RIGHT INTO BOOYSENS ROAD, PROCEED INTO SUAER STREET, PROCEED AND ENTER JOHANNESBURG METRO MALL TAXI RANK, DROP OFF AND LOAD.

RETURN USING SAME ROUTE

7.1.1.2 KLIPTOWN STATION TAXI RANK (Origin), KLIPTOWN INDUSTRY TAXI RANK (Destination) -GPOCJ(JSSTA)4006(10021K10021L00056762)FROM KLIPTOWN STATION TAXI RANK, LOAD, PROCEED INTO STOCKWELL AVENUE, TURN LEFT INTO EAST ROAD, TURN LEFT INTO KIMBERLEY AVENUE, TURN LEFT INTO CAVENDISH ROAD, TURN RIGHT INTO STOCKWELL AVENUE, DROP OFF AND LOAD,

RETURN BACK USING SAME ROUTE

7.1.1.2 SOUTHGATE MALL TAXI RANK (Origin), ENNERDALE 1ST AGAAT TAXI RANK (Destination) -GPOCJ(JSSTA)4005(1001YK10021J00056760)FROM SOUTHGATE MALL TAXI RANK, LOAD, TURN LEFT INTO RIFLE RANGE ROAD, PROCEED AND TURN RIGHT INTO COLUMBINE AVENUE, TURN LEFT INTO GOLDEN HIGHWAY, TURN RIGHT INTO R557, TURN RIGHT INTO JAMES STREET, TURN LEFT INTO CARINA ROAD, TURN LEFT INTO POSEIDON STREET, PROCEED AND TURN LEFT INTO PERCY STREET, TURN RIGHT INTO SEVENTH AVENUE, TURN LEFT INTO UNKNOWN STREET, PROCEED INTO OLIVEN STREET, PROCEED INTO GEORGE STREET, TURN LEFT INTO MIMETIET STREET, PROCEED AND ENTER AGAAT ROAD ENNERDALE TAXI RANK, DROP OFF AND LOAD.

RETURN USING SAME ROUTE

7.1.1.2 SOUTHGATE MALL TAXI RANK (Origin), ELDORADO PARK EXTENSION 5 TAXI RANK / KLIPTOWN TAXI RANK / NATURENA (Destination) - GPOCJ(JSSTA)4004.A1(1001YK10021I00056757)FROM SOUTHGATE MALL TAXI RANK, LOAD, PROCEED AND TURN RIGHT INTO COLUMBINE AVENUE, PROCEED AND LEFT INTO GOLDEN HIGHWAY, TURN RIGHT INTO HOOF ROAD, PROCEED AND ENTER ELDORADO PARK EXT. 5 TAXI RANK, DROP OFF AND LOAD.

RETURN BACK USING SAME ROUTE

7.1.1.2 SOUTHGATE MALL TAXI RANK (Origin), ELDORADO PARK EXTENSION 5 TAXI RANK / KLIPTOWN TAXI RANK / NATURENA (Destination) - GPCOJ(JSSTA)4004(1001YK10021I00056756)FROM SOUTHGATE MALL TAXI RANK, LOAD, PROCEED AND TURN RIGHT INTO COLUMBINE AVENUE, TURN LEFT INTO MAIN ROAD, TURN LEFT INTO FLORA STREET, TURN RIGHT INTO JAN DE NECKER AVENUE, TURN LEFT INTO MALTA ROAD, TURN RIGHT INTO HEFER STREET, TURN LEFT INTO NICOL AVENUE, TURN RIGHT INTO HEFER STREET, PROCEED AND TURN LEFT INTO NICOL AVENUE, TURN RIGHT INTO HEFER STREET, PROCEED AND TURN LEFT INTO ROAD FROM VEREENIGING, TURN LEFT INTO JAN DE NECKER AVENUE, PROCEED INTO HOOF ROAD, PROCEED AND ENTER ELDORADO PARK EXT. 5 TAXI RANK, DROP OFF AND LOAD.

RETURN USING SAME ROUTE

7.1.1.2 KLIPTOWN (WALTER SISULU SQUARE TAXI RANK) / ELDORADO PARK (Origin), LENASIA TAXI RANK (Destination) - GPCOJ(JSSTA)4003(10021G10021P00056754)FROM KLIPTON WALTER SISULU SQUARE TAXI RANK, LOAD, PROCEED INTO MAIN ROAD, TURN RIGHT INTO BRIDGE ROAD, TURN LEFT INTO FUSCIA ROAD, TURN RIGHT INTO KLIPSPRUIT VALLEY ROAD, TURN RIGHT INTO NIRVANA DRIVE, TURN LEFT INTO LENASIA DRIVE, TURN LEFT INTO ROSE AVENUE, TURN RIGHT INTO ELAND STREET, TURN RIGHT INTO ANEMONE AVENUE, PROCEED AND ENTER LENASIA TAXI RANK, (CNR ANEMONE AVENUE AND GEMSBOK STREET), DROP OFF AND LOAD.

RETURN USING SAME ROUTE

7.1.1.2 KLIPTOWN (WALTER SISULU SQUARE TAXI RANK) / ELDORADO PARK (Origin), ORANGE FARM BLUE TAXI RANK (Destination) - GPCOJ(JSSTA)4002(10021G10021H00056753)FROM KLPTOWN WALTER SISULU SQUARE TAXI RANK, LOAD, PROCEED INTO MAIN ROAD, TURN RIGHT INTO BRIDGE ROAD, TURN LEFT INTO FUSCHIA ROAD, TURN RIGHT INTO KLIPSPRUIT VALLEY ROAD, PROCEED INTO R558, TURN LEFT INTO R557, TURN RIGHT INTO GOLDEN HIGHWAY, TURN LEFT INTO UNKNOWN STREET, PROCEED AND ENTER ORANGE FARM BLUE TAXI RANK, DROP OFF AND LOAD.

RETURNING USING SAME ROUTE:

7.1.1.2 ELDORADO PARK EXT 9 TAXI RANK / KLIPTOWN TAXI RANK (Origin), JOHANNESBURG DOORNFONTEIN TAXI RANK (Destination) - GPCOJ(JSSTA)4001(10021E10021F00056752)FROM ELDORADO PARK EXTENSION 9 TAXI RANK, LOAD, PROCEED INTO ST. VINCENT STREET, TURN LET INTO EAST ROAD, PROCEED INTO BOUNDARY ROAD, TURN RIGHT INTO UNION AVENUE, TURN RIGHT INTO BUCKINGHAM AVENUE, TURN LEFT INTO ANYESBURY AVENUE, TURN RIGHT INTO SYD MOLENA STREET, TURN LEFT INTO GEORGE ELLIOT AVENUE, PROCEED AND TURN LEFT INTO CAVENDISH STREET, TURN RIGHT INTO UNION AVENUE, TURN RIGHT INTO MILNERTON STREET, TURN LEFT INTO MAPELABERG ROAD, TUN LEFT INTO WITTEBERG AVENUE, TURN RIGHT INTO UNION AVENUE, TURN LEFT INTO GOLDEN HIGHWAY, TURN RIGHT INTO MAIN ROAD, TURN RIGHT INTO COLUMBINE AVENUE, TURN LEFT INTO MAN PROCEED AND RETURN LEFT INTO CROWNWOOD ROAD, TURN RIGHT INTO NORTHERN PARKWAY ROAD, PROCEED INTO ALEMEIN ROAD, TURN LEFT INTO LANDBROUGH STREET, TURN RIGHT INTO BOOYSENS ROAD, PROCEED INTO ALEMEIN ROAD, TURN LEFT INTO LANDBROUGH STREET, TURN RIGHT INTO BOOYSENS ROAD, PROCEED INTO SAUER STREET, TURN RIGHT INTO BREE STREET, TURN LEFT INTO END STREET, TURN RIGHT INTO ROCKY STREET, PROCEED INTO ERROR STREET, TURN RIGHT INTO STAIB STREET, PROCEED AND ENTER DOORNFONTEIN TAXI RANK, (CNR. STAIB AND ANGLE STREET)

RETURN ROUTE:

FROM DOORNFONTEIN TAXI RANK, LOAD PROCEED INTO ANGLE STREET, TURN RIGHT INTO VAN BEEK STREET, TURN LEFT INTO ERROR STREET, TURN LEFT INTO HEIDELBERG STREET, PROCEED AND JOIN M2 WEST, PROCEED AND JOIN GOLDEN HIHGWAY, TURN RIGHT INTO UNION AVENUE, TURN LEFT INTO WITTEBERG AVENUE, TURN RIGHT INTO MAPELBERG ROAD, TURN RIGHT INTO MILNERTON STREET, TURN LEFT INTO UNION AVENUE, TURN LEFT INTO BOUNDARY ROAD, PROCEED INTO EAST ROAD, TURN RIGHT INTO ST. VINCENT STREET, PROCEED AND ENTER ELDORADO PARK EXT 9 TAXI RANK, DROP OFF AND LOAD.

7.1.1.2 VLAKFONTEIN TAXI RANK (Origin), SOUTHGATE MALL TAXI RANK (Destination) -GPCOJ(JSSTA)4025(10020R1001YK00058553)FROM VLAKFONTEIN TAXI RANK, LOAD, TURN RIGHT INTO GOLDEN HIGHWAY, PROCEED AND PASS ELDORADO PARK, DEVLAND, VIKING AND TURN RIGHT INTO COLUMBINE AVENUE, TURN LEFT INTO SOUTHGATE MALL TAXI RANK, DROP OFF AND LOAD.

RETURN USING SAME ROUTE

FROM VLAKFONTEIN TURN RIGHT INTO GOLDEN HIGHWAY, PROCEED INTO JAN DE NECKER, TURN RIGHT INTO HEFER ROAD, PROCEED INTO NATURENA, TURN LEFT INTO MALTA ROAD, TURN RIGHT INTO JAN DE NECKER ROAD, TURN LEFT INTO FLORA STREET, TURN RIGHT INTO MAIN ROAD, TURN RIGHT INTO COLUMBINE ROAD, TURN LEFT INTO SOUTHGATE.

- 1) AOGPGP0117195 2) MDUDUZO COLYN THWALA 9 8810265434088
- 4) LGPGP0115685 Transfer of OL
- 6)
- 7.1.) Proposed List of Routes
- 7.1.1.) Minibus taxi-type service

- 3) 35 BEUKES STREET, GLEN MARAIS, EKURHULENI, 1620 Johannesburg Tembisa Taxi Association
- 5) 1 x 14 (Seating)
- Gazette Number: GPGWR148 (24 Jun 2015)
- 7.1.1.1. KEMPTON PARK TEMPORARY ALLOCATED TAXI RANK(HOLDING BAY) (Origin), JOHANNESBURG NOORD STREET TEMPORARY ALLOCATED TAXI RANK (Destination) - GPEMMJTTA1207(1205KP1001M410051816)FROM KEMPTON PARK TEMPORARY ALLOCATED TAXI RANK LOAD (HOLDING AREA) TURN LEFT INTO PRETORIA ROAD, TURN RIGHT INTO CENTRAL ROAD, TURN RIGHT INTO R21, PROCEED STRAIGHT INTO R24, OFF RAMP INTO EDENVALE DROP OFF AND LOAD PROCEED ON R24 OFF RAMP INTO EASTGATE SHOPPING CENTRE DROP OFF AND LOAD AND ON RAMP INTO R24 JOIN BROADWAY DROP OFF ALONG BROADWAY ROAD TURN RIGHT INTO KITCHNER ROAD PROCEED STRAIGHT INTO BEZEIDENHOUT ROAD DROP OFF AND JOIN COMMISSIONER STREET DROP OFF TURN RIGHT INTO VON WIELIGH STREET DROP OFF PROCEED STRAIGHT AND TURN IGHT INTO BREE STREET DROP OFF PROCEED STRAIGHT AND TURN LEFT INTO TWIST STREET DROP OFF PROCEED STRAIGHT AND TURN RIGHT INTO JOHANNESBURG NOORD STREET TEMPORARY ALLOCATED TAXI RANK LOAD. IN RETURN TRIP TURN RIGHT INTO CLAIM STREET PROCEED AND JOIN MOOI STREET TURN LEFT INTO MARKET STREET RETURN BACK THE SAME ROUTE TO KEMPTON PARK TEMPORARY ALLOCATED (HOLDING AREA).
- 7.1.1.2. ISANDO TEMPORARY ALLOCATED TAXI RANK (Origin), JOHANNESBURG NOORD STREET TEMPORARY ALLOCATED TAXI RANK (Destination) - GPEMMJTTA1206A2(1205KP1001M410051815)FROM ISANDO TEMPORARY ALLOCATED TAXI RANK LOAD TURN LEFT INTO FOUNDRY STREET PROCEED STRAIGHT TURN RIGHT INTO BARBARA ZON ROAD TURN LEFT INTO HERMAN ROAD PROCEED STRAIGHT AND TURN LEFT INTO KUSHKES STREET DROP OFF AND LOAD AND BACK TO HERMAN ROAD TURN RIGHT INTO GERMISTON ROAD DROP OFF AND LOAD TURN LEFT AND JOIN R24 OFF RAMP INTO EASTGATE SHOPPING CENTRE DROP OFF AND LOAD AND ON RAMP INTO R24 JOIN BROADWAY DROP OFF ALONG BROADWAY ROAD TURN RIGHT INTO KITCHNER ROAD PROCEED STRAIGHT INTO BEZEIDENHOUT ROAD DROP OFF AND JOIN COMMISSIONER STREET DROP OFF TURN RIGHT INTO VON WIELIGH STREET DROP OFF PROCEED STRAIGHT AND TURN RIGHT INTO BREE STREET DROP OFF PROCEED STRAIGHT AND TURN LEFT INTO TWIST STREET DROP OFF PROCEED STRAIGHT AND TURN RIGHT INTO JOHANNESBURG NOORD STREET TEMPORARY ALLOCATED TAXI RANK LOAD. IN RETURN TRIP TURN RIGHT INTO CLAIM STREET PROCEED AND JOIN MOOI STREET TURN LEFT INTO MARKET STREET RETURN BACK THE SAME ROUTE TO ISANDO TEMPORARY ALLOCATED TAXI RANK.
- 7.1.1.3. ISANDO TEMPORARY ALLOCATED TAXI RANK (Origin), JOHANNESBURG NOORD STREET TEMPORARY ALLOCATED TAXI RANK (Destination) - GPEMMJTTA1206A1(1205KP1001M410051814)FROM ISANDO TEMPORARY ALLOCATED TAXI RANK LOAD TURN LEFT INTO FOUNDRY STREET PROCEED STRAIGHT TURN RIGHT BARBARA ZON ROAD TURN LEFT INTO HERMAN ROAD PROCEED STRAIGHT AND TURN LEFT INTO KUSHKES STREET DROP OFF AND LOAD AND BACK TO HERMAN ROAD TURN LEFT INTO GERMISTON ROAD DROP OFF AND LOAD TURN RIGHT AND JOIN N12 (JOHANNESBURG) PROCEED STRAIGHT AND JOIN R24 OFF RAMP INTO EASTGATE SHOPPING CENTRE DROP OFF AND LOAD AND ON RAMP INTO R24 JOIN BROADWAY DROP OFF ALONG BROADWAY ROAD TURN RIGHT INTO KITCHNER ROAD PROCEED STRAIGHT INTO BEZEIDENHOUT ROAD DROP OFF AND JOIN COMMISSIONER STREET DROP OFF TURN RIGHT INTO VON WIELIGH STREET DROP OFF PROCEED STRAIGHT AND TURN RIGHT INTO BREE STREET DROP OFF PROCEED STRAIGHT AND TURN LEFT INTO TWIST STREET DROP OFF PROCEED STRAIGHT AND TURN RIGHT INTO JOHANNESBURG NOORD STREET TEMPORARY ALLOCATED TAXI RANK LOAD. IN RETURN TRIP TURN RIGHT INTO CLAIM STREET PROCEED AND JOIN MOOI STREET TURN LEFT INTO MARKET STREET RETURN BACK THE SAME ROUTE TO ISANDO TEMPORARY ALLOCATED TAXI RANK.
- 7.1.1.4. ISANDO TEMPORARY ALLOCATED TAXI RANK (Origin), JOHANNESBURG NOORD STREET TEMPORARY ALLOCATED TAXI RANK (Destination) - GPEMMJTTA1206(1205KP1001M410051813)FROM ISANDO TEMPORARY ALLOCATED TAXI RANK LOAD TURN LEFT INTO FOUNDRY STREET PROCEED STRAIGHT TURN RIGHT INTO BARBARA ZON ROAD TURN LEFT INTO R24 OFF RAMP INTO EDENVALE DROP OFF AND LOAD PROCEED ON R24 OFF RAMP LEFT INTO N3 PROCEED STRAIGHT INTO M2 WEST OFF RAMP INTO CLEVELAND DROP OFF AND LOAD BACK TO M2 WEST AND OFF RAMP AT DENVER DROP OFF AND LOAD BACK TO M2 WEST OFF RAMP AT GEORGECOCH DROP OFF AND LOAD BACK TO M2 WEST INTO HARROW ROAD OFF RAMP, TURN LEFT INTO ANDERSON STREET TURN RIGHT INTO TROYE STREET AND JOIN TWIST STREET ALONG THIS ROUTE FROM ANDERSON STREET UP UNTIL JOHANNESBURG NOORD STREET TEMPORARY ALLOCATED TAXI RANK DROP OFF AND LOAD RETURN THROUGH NOORD STREET TURN RIGHT INTO CLAIM STREET TURN LEFT INTO BREE STREET TURN LEFT INTO END STREET TURN RIGHT INTO CLAIM STREET TURN LEFT INTO BREE STREET TURN LEFT INTO END STREET TURN RIGHT INTO CLAIM STREET TURN LEFT INTO BREE STREET TURN LEFT INTO END STREET TURN RIGHT INTO CLAIM STREET TURN LEFT INTO BREE STREET TURN LEFT INTO END STREET TURN RIGHT INTO CLAIM STREET TURN LEFT INTO BREE STREET TURN LEFT INTO END STREET TURN RIGHT INTO CLAIM STREET TURN LEFT INTO BREE STREET TURN LEFT INTO END STREET TURN RIGHT INTO CLAIM STREET TURN LEFT INTO BREE STREET TURN LEFT INTO END STREET TURN RIGHT INTO CLAIM STREET TURN LEFT INTO BREE STREET TURN LEFT INTO END STREET TURN RIGHT INTO GREEN STREET TURN RIGHT INTO HARROW ROAD ON RAMP INTO M2 EAST BACK THE SAME ROUTE TO ISANDO TEMPORARY ALLOCATED TAXI RANK.

- 7.1.1.5. OR TAMBO INTERNATIONAL AIRPORT TEMPORARY ALLOCATED TAXI RANK (Origin), JOHANNESBURG NOORD STREET TEMPORARY ALLOCATED TAXI RANK (Destination) -GPEMMJTTA1205A1(1001K61001M410051812)FROM JOHANNESBURG INTERNATIONAL AIRPORT TEMPORARY ALLOCATED TAXI RANK LOAD JOIN R21 PROCEED STRAIGHT TO R24 OFF RAMP INTO EDENVALE DROP OFF AND LOAD PROCEED ON R24 OFF RAMP LEFT INTO N3 PROCEED STRAIGHT INTO M2 WEST OFF RAMP INTO CLEVELAND DROP OFF AND LOAD BACK TO M2 WEST AND OFF RAMP AT DENVER DROP OFF AND LOAD BACK TO M2 WEST OFF RAMP AT GEORGECOCH DROP OFF AND LOAD BACK TO M2 WEST INTO HARROW ROAD OFF RAMP, TURN LEFT INTO ANDERSON STREET TURN RIGHT INTO TROYE STREET AND JOIN TWIST STREET ALONG THIS ROUTE FROM ANDERSON STREET UP UNTIL JOHANNESBURG NOORD STREET TEMPORARY ALLOCATED TAXI RANK DROP OFF AND LOAD. TURN RIGHT INTO JOHANNESBURG NOORD STREET TEMPORARY ALLOCATED TAXI RANK DROP OFF AND LOAD RETURN THROUGH NOORD STREET TURN RIGHT INTO CLAIM STREET TURN LEFT INTO BREE STREET TURN LEFT INTO END STREET TURN RIGHT INTO GREEN STREET TURN RIGHT INTO HARROW ROAD ON RAMP INTO M2 EAST BACK THE SAME ROUTE TO JOHANNESBURG INTERNATIONAL AIRPORT TEMPORARY ALLOCATED TAXI RANK.
- 7.1.1.6. OR TAMBO INTERNATIONAL AIRPORT TEMPORARY ALLOCATED TAXI RANK (Origin), JOHANNESBURG NOORD STREET TEMPORARY ALLOCATED TAXI RANK (Destination) GPEMMJTTA1205(1001K61001M410051811)FROM JOHANNESBURG INTERNATIONAL AIRPORT TEMPORARY ALLOCATED TAXI RANK LOAD JOIN R21 PROCEED STRAIGHT TO R24 OFF RAMP INTO EDENVALE DROP OFF AND LOAD PROCEED ON R24 OFF RAMP INTO EASTGATE SHOPPING CENTRE DROP OFF AND LOAD AND ON RAMP INTO R24 JOIN BROADWAY DROP OFF ALONG BROADWAY ROAD TURN RIGHT INTO KITCHNER ROAD PROCEED STRAIGHT INTO BEZEIDENHOUT ROAD DROP OFF AND JOIN COMMISSIONER STREET DROP OFF TURN RIGHT INTO VON WIELIGH STREET DROP OFF PROCEED STRAIGHT AND TURN IGHT INTO BREE STREET DROP OFF PROCEED STRAIGHT AND TURN IGHT INTO BREE STREET DROP OFF PROCEED STRAIGHT AND TURN IGHT INTO BREE STREET DROP OFF PROCEED STRAIGHT AND TURN STREET DROP OFF PROCEED STRAIGHT AND TURN IGHT INTO BREE STREET DROP OFF PROCEED STRAIGHT AND TURN IGHT INTO STREET DROP OFF PROCEED STRAIGHT AND TURN IGHT INTO BREE STREET DROP OFF PROCEED STRAIGHT AND TURN IGHT INTO BREE STREET DROP OFF PROCEED STRAIGHT AND TURN IGHT INTO JOHANNESBURG NOORD STREET TEMPORARY ALLOCATED TAXI RANK LOAD. IN RETURN TRIP TURN RIGHT INTO CLAIM STREET PROCEED AND JOIN MOOI STREET TURN LEFT INTO MARKET STREET RETURN BACK THE SAME ROUTE TO JOHANNESBURG INTERNATIONAL AIRPORT TAXI RANK.
- 7.1.1.7. TEMBISA THITENG TAXI RANK (Origin), JOHANNESBURG NOORD STREET TEMPORARY ALLOCATED TAXI RANK (Destination) GPEMMJTTA1204A1(1001MK1001M410051810)FROM THITENG TAXI RANK LOAD TURN LEFT INTO ANDREW MAPHETHU ROAD JOIN MODERFONTEIN ROAD R25, ON THE LEFT, OR RIGHT THEY LINK ALONG THE WAY TURN LEFT INTO N3 LINKSFIELD ROAD OFF RAMP M2 WEST OFF RAMP INTO CLEVELAND DROP OFF AND LOAD BACK TO M2 WEST AND OFF RAMP AT DENVER DROP OFF AND LOAD BACK TO M2 WEST OFF RAMP AT GEORGECOCH DROP OFF AND LOAD BACK TO M2 WEST INTO HARROW ROAD OFF RAMP, TURN LEFT INTO ANDERSON STREET TURN RIGHT INTO TROYE STREET AND JOIN TWIST STREET ALONG THIS ROUTE FROM ANDERSON STREET UP UNTIL JOHANNESBURG NOORD STREET TEMPORARY ALLOCATED TAXI RANK DROP OFF AND LOAD. TURN RIGHT INTO JOHANNESBURG NOORD STREET TEMPORARY ALLOCATED TAXI RANK DROP OFF AND LOAD RETURN THROUGH NOORD STREET TURN RIGHT INTO CLAIM STREET TURN LEFT INTO BREE STREET TURN LEFT INTO END STREET TURN RIGHT INTO CLAIM STREET TURN LEFT INTO BREE STREET TURN LEFT INTO END STREET TURN RIGHT INTO AND RARD AND RARD ON RAMP INTO M2 EAST BACK THE SAME ROUTE TO THITENG TAXI RANK.
- 7.1.1.8. TEMBISA THITENG TAXI RANK (Origin), JOHANNESBURG NOORD STREET TEMPORARY ALLOCATED TAXI RANK (Destination) GPEMMJTTA1204(1001MK1001M410051809)FROM THITENG TAXI RANK LOAD TURN RIGHT INTO ANDREW MAPHETHU STREET AND JOIN ZUURFONTEIN ROAD PROCEED STRAIGHT AND JOIN S.M SONGO ROAD TURN RIGHT BARBARA ROAD TURN LEFT INTO ISANDO VALLEY ROAD TURN RIGHT INTO R24 OFF RAMP INTO EDENVALE DROP OFF AND LOAD PROCEED ON R24 OFF RAMP INTO EASTGATE SHOPPING CENTRE DROP OFF AND LOAD AND ON RAMP INTO R24 JOIN BROADWAY DROP OFF ALONG BROADWAY ROAD TURN RIGHT INTO KITCHNER ROAD PROCEED STRAIGHT INTO BEZEIDENHOUT ROAD DROP OFF AND JOIN COMMISSIONER STREET DROP OFF TURN RIGHT INTO VON WIELIGH STREET DROP OFF PROCEED STRAIGHT AND TURN LEFT INTO TWIST STREET DROP OFF PROCEED STRAIGHT AND TURN LEFT INTO TWIST STREET DROP OFF PROCEED STRAIGHT AND TURN RIGHT INTO BEEL STREET TEMPORARY ALLOCATED TAXI RANK LOAD. IN RETURN TRIP TURN RIGHT INTO CLAIM STREET PROCEED AND JOIN MOOI STREET TURN LEFT INTO MARKET STREET RETURN BACK THE SAME ROUTE TO THITENG TAXI RANK.
- 7.1.1.9. MODDERFONTEIN/LONG MEADOW/FOUNDER'S VIEW TEMPORARY ALLOCATED TAXI RANK (Origin), JOHANNESBURG NOORD STREET TEMPORARY ALLOCATED TAXI RANK (Destination) -GPEMMJTTA1203(1001MU1001M410051808)FROM MODDERFONTEIN/LONG MEADOW/ FOUNDER'S VIEW TEMPORARY ALLOCATED TAXI RANK LOAD JOIN MODERFONTEIN ROAD R25, ON THE LEFT, OR RIGHT THEY LINK ALONG THE WAY TURN LEFT INTO N3 LINKSFIELD ROEDE JOIN R24,B OFF RAMP INTO EASTGATE SHOPPING CENTRE DROP OFF AND LOAD AND ON RAMP INTO R24 JOIN BROADWAY DROP OFF ALONG BROADWAY ROAD TURN RIGHT INTO KITCHNER ROAD PROCEED STRAIGHT INTO BEZEIDENHOUT ROAD DROP OFF AND JOIN COMMISSIONER STREET DROP OFF TURN RIGHT INTO VON WIELIGH STREET DROP OFF PROCEED STRAIGHT AND TURN IGHT INTO BREE STREET DROP OFF PROCEED STRAIGHT AND TURN LEFT INTO TWIST STREET DROP OFF PROCEED STRAIGHT AND TURN RIGHT INTO JOHANNESBURG NOORD STREET TEMPORARY ALLOCATED TAXI RANK LOAD. IN RETURN TRIP TURN RIGHT INTO CLAIM STREET

PROCEED AND JOIN MOOI STREET TURN LEFT INTO MARKET STREET RETURN BACK THE SAME ROUTE TO MODDERFONTEIN/LONG MEADOW/FOUNDERS VIEW TEMPORARY ALLOCATED TAXI RANK.

- 7.1.1.1 PHOMOLONG TAXI RANK (Origin), JOHANNESBURG NOORD STREET TEMPORARY ALLOCATED TAXI RANK (Destination) - GPEMMJTTA1202A1(1001MS1001M410051807)FROM PHOMOLONG TAXI RANK LOAD TURN LEFT INTO TURN LEFT INT FREEDOM ROAD AND TURN LEFT INTO MODDERFONTEIN M39 TURN RIGHT INTO ANDREW MAPHETHU STREET AND JOIN ZUURFONTEIN ROAD PROCEED STRAIGHT AND JOIN S.M SONGO ROAD TURN RIGHT BARBARA ROAD TURN LEFT INTO ISANDO VALLEY ROAD TURN RIGHT INTO R24 OFF RAMP INTO EDENVALE DROP OFF AND LOAD PROCEEDON RAMP INTO R24 JOIN BROADWAY DROP OFF ALONG BROADWAY ROAD TURN RIGHT INTO KITCHNER ROAD PROCEED STRAIGHT INTO BEZEIDENHOUT ROAD DROP OFF AND JOIN COMMISSIONER STREET DROP OFF TURN RIGHT INTO VON WIELIGH STREET DROP OFF PROCEED STRAIGHT AND TURN IGHT INTO BREE STREET DROP OFF PROCEED STRAIGHT AND TURN LEFT INTO TWIST STREET DROP OFF PROCEED STRAIGHT AND TURN RIGHT INTO JOHANNESBURG NOORD STREET TEMPORARY ALLOCATED TAXI RANK LOAD. IN RETURN TRIP TURN RIGHT INTO CLAIM STREET PROCEED AND JOIN MOOI STREET TURN LEFT INTO MARKET STREET RETURN BACK THE SAME ROUTE PHOMOLONG TAXI RANK.
- 7.1.1.1 PHOMOLONG TAXI RANK (Origin), JOHANNESBURG NOORD STREET TEMPORARY ALLOCATED TAXI RANK (Destination) - GPEMMJTTA1202(1001MS1001M410051806)FROM PHOMOLONG TAXI RANK LOAD TURN LEFT INTO FREEDOM ROAD TURN LEFT INTO MODDERFONTEIN M39 STREET TURN RIGHT INTO ANDREW MAPHETHU STREET AND JOIN ZUURFONTEIN ROAD OFF RAMP, LEFT JOIN MODERFONTEIN ROAD R25 TURN LEFT INTO N3 PROCEED STRAIGHT INTO M2 WEST OFF RAMP INTO CLEVELAND DROP OFF AND LOAD BACK TO M2 WEST AND OFF RAMP AT DENVER DROP OFF AND LOAD BACK TO M2 WEST OFF RAMP AT GEORGECOCH DROP OFF AND LOAD BACK TO M2 WEST INTO HARROW ROAD OFF RAMP, TURN LEFT INTO ANDERSON STREET TURN RIGHT INTO TROYE STREET AND JOIN TWIST STREET ALONG THIS ROUTE FROM ANDERSON STREET UP UNTIL JOHANNESBURG NOORD STREET TEMPORARY ALLOCATED TAXI RANK DROP OFF AND LOAD. TURN RIGHT INTO JOHANNESBURG NOORD STREET TEMPORARY ALLOCATED TAXI RANK DROP OFF AND LOAD RETURN THROUGH NOORD STREET TURN RIGHT INTO CLAIM STREET TURN LEFT INTO BREE STREET TURN LEFT INTO END STREET TURN RIGHT INTO ROCKY STREET TURN RIGHT INTO HARROW ROAD ON RAMP INTO M2 EAST BACK THE SAME ROUTE TO PHOMOLONG TAXI RANK.
- 7.1.1.1 SWAZI INN TEMPORARY ALLOCATED TAXI RANK (Origin), JOHANNESBURG NOORD STREET TEMPORARY ALLOCATED TAXI RANK (Destination) - GPEMMJTTA1201A1(1001MJ1001M410051805)FROM SWAZI INN TEMPORARY ALLOCATED TAXI RANK LOAD TURN LEFT INTO GEORGE NYANGA STREET TURN RIGHT INTO D.M MAROKANE STREET AND JOIN REV. RTJ NAMANE TURN RIGHT INTO ANDREW MAPHETHU ROAD AND JOIN ZUURFONTEIN ROAD PROCEED STRAIGHT AND JOIN S.M SONGO ROAD TURN RIGHT BARBARA ROAD TURN LEFT INTO ISANDO VALLEY ROAD TURN RIGHT INTO R24 OFF RAMP INTO EDENVALE DROP OFF AND LOAD PROCEEDON RAMP INTO R24 JOIN BROADWAY DROP OFF ALONG BROADWAY ROAD TURN RIGHT INTO KITCHNER ROAD PROCEED STRAIGHT INTO BEZEIDENHOUT ROAD DROP OFF AND JOIN COMMISSIONER STREET DROP OFF TURN RIGHT INTO VON WIELIGH STREET DROP OFF PROCEED STRAIGHT AND TURN IGHT INTO BREE STREET DROP OFF PROCEED STRAIGHT AND TURN LEFT INTO TWIST STREET DROP OFF PROCEED STRAIGHT AND TURN RIGHT INTO JOHANNESBURG NOORD STREET TEMPORARY ALLOCATED TAXI RANK LOAD. IN RETURN TRIP TURN RIGHT INTO CLAIM STREET PROCEED AND JOIN MOOI STREET TURN LEFT INTO MARKET STREET RETURN BACK THE SAME ROUTE TO SWAZI INN TEMPORARY ALLOCATED TAXI RANK
- 7.1.1.1 SWAZI INN TEMPORARY ALLOCATED TAXI RANK (Origin), JOHANNESBURG NOORD STREET TEMPORARY ALLOCATED TAXI RANK (Destination) - GPEMMJTTA1201(1001MJ1001M410051804)FROM SWAZI INN TEMPORARY ALLOCATED TAXI RANK LOAD TURN LEFT INTO GEORGE NYANGA STREET TURN RIGHT INTO D.M MAROKANE STREET AND JOIN REV. RTJ NAMANE TURN RIGHT INTO ANDREW MAPHETHU ROAD AND JOIN ZUURFONTEIN ROAD OFF RAMP, LEFT JOIN MODERFONTEIN ROAD R25 TURN LEFT INTO N3 PROCEED STRAIGHT INTO M2 WEST OFF RAMP INTO CLEVELAND DROP OFF AND LOAD BACK TO M2 WEST AND OFF RAMP AT DENVER DROP OFF AND LOAD BACK TO M2 WEST OFF RAMP AT GEORGECOCH DROP OFF AND LOAD BACK TO M2 WEST INTO HARROW ROAD OFF RAMP, TURN LEFT INTO ANDERSON STREET TURN RIGHT INTO TROYE STREET AND JOIN TWIST STREET ALONG THIS ROUTE FROM ANDERSON STREET UP UNTIL JOHANNESBURG NOORD STREET TEMPORARY ALLOCATED TAXI RANK DROP OFF AND LOAD. TURN RIGHT INTO JOHANNESBURG NOORD STREET TEMPORARY ALLOCATED TAXI RANK DROP OFF AND LOAD RETURN THROUGH NOORD STREET TURN RIGHT INTO CLAIM STREET TURN LEFT INTO BREE STREET TURN LEFT INTO END STREET TURN RIGHT INTO ROCKEY STREET TURN RIGHT INTO HARROW ROAD ON RAMP INTO M2 EAST BACK THE SAME ROUTE TO SWAZI INN TEMPORARY ALLOCATED TAXI RANK.
- 7.1.1.1 KEMPTON PARK TEMPORARY ALLOCATED TAXI RANK(HOLDING BAY) (Origin), JOHANNESBURG NOORD STREET TEMPORARY ALLOCATED TAXI RANK (Destination) -GPEMMJTTA1207A1(1001K61001M410051817)FROM KEMPTON PARK TEMPORARY ALLOCATED TAXI RANK LOAD (HOLDING AREA) TURN LEFT INTO PRETORIA ROAD , TURN RIGHT INTO CENTRAL ROAD, TURN RIGHT INTO R21, PROCEED STRAIGHT INTOR24 OFF RAMP LEFT INTO N3 PROCEED STRAIGHT INTO M2 WEST OFF 3

RAMP INTO CLEVELAND DROP OFF AND LOAD BACK TO M2 WEST AND OFF RAMP AT DENVER DROP OFF AND LOAD BACK TO M2 WEST OFF RAMP AT GEORGECOCH DROP OFF AND LOAD BACK TO M2 WEST INTO HARROW ROAD OFF RAMP, TURN LEFT INTO ANDERSON STREET TURN RIGHT INTO TROYE STREET AND JOIN TWIST STREET ALONG THIS ROUTE FROM ANDERSON STREET UP UNTIL JOHANNESBURG NOORD STREET TEMPORARY ALLOCATED TAXI RANK DROP OFF AND LOAD. TURN RIGHT INTO JOHANNESBURG NOORD STREET TURN RIGHT INTO CLAIM STREET TURN RIGHT INTO END STREET TURN RIGHT INTO CLAIM STREET TURN LEFT INTO BREE STREET TURN LEFT INTO END STREET TURN RIGHT INTO CLAIM STREET TURN RIGHT INTO HARROW ROAD ON RAMP INTO M2 EAST BACK THE SAME ROUTE TO KEMPTON PARK TEMPORARY ALLOCATED TAXI RANK (HOLDING BAY)

- 7.1.1.1 MEADOWDALE KUSHKES STREET TEMPORARY ALLOCATED TAXI RANK (Origin), JOHANNESBURG NOORD STREET TEMPORARY ALLOCATED TAXI RANK (Destination) - GPEMMJTTA1209(1001MT1001M410051818)FROM MEADOWDALE KUSHKES STREET TEMPORARY ALLOCATED TAXI RANK LOAD TURN LEFT INTO HERMAN ROAD PROCEED STRAIGHT TURN RIGHT AND JOIN GERMISTON ROAD DROP OFF AND LOAD AND TURN LEFT AND JOIN R24 OFF RAMP INTO EASTGATE SHOPPING CENTRE DROP OFF AND LOAD AND ON RAMP INTO R24 JOIN BROADWAY DROP OFF ALONG BROADWAY ROAD TURN RIGHT INTO KITCHNER ROAD PROCEED STRAIGHT INTO BEZEIDENHOUT ROAD DROP OFF AND JOIN COMMISSIONER STREET DROP OFF TURN RIGHT INTO VON WIELIGH STREET DROP OFF PROCEED STRAIGHT AND TURN RIGHT INTO BREE STREET DROP OFF PROCEED STRAIGHT AND TURN LEFT INTO TWIST STREET DROP OFF PROCEED STRAIGHT AND TURN RIGHT INTO JOHANNESBURG NOORD STREET TEMPORARY ALLOCATED TAXI RANK LOAD. IN RETURN TRIP TURN RIGHT INTO CLAIM STREET PROCEED AND JOIN MOOI STREET TURN LEFT INTO MARKET STREET RETURN BACK THE SAME ROUTE TO MEADOWDALE KUSHKES TEMPORARY ALLOCATED TAXI RANK.
- 7.1.1.1 MEADOWDALE KUSHKES STREET TEMPORARY ALLOCATED TAXI RANK (Origin), JOHANNESBURG NOORD STREET TEMPORARY ALLOCATED TAXI RANK (Destination) - GPEMMJTTA1208(1001MT1001M410051819)FROM MEADOWDALE KUSHKES STREET TEMPORARY ALLOCATED TAXI RANK LOAD TURN LEFT INTO HERMAN ROAD PROCEED STRAIGHT TURN LEFT AND JOIN GERMISTON ROAD TURN RIGHT AND JOIN N12 (JOHANNESBURG) PROCEED STRAIGHT AND JOIN R24 OFF RAMP INTO EASTGATE SHOPPING CENTRE DROP OFF AND LOAD AND ON RAMP INTO R24 JOIN BROADWAY DROP OFF ALONG BROADWAY ROAD TURN RIGHT INTO KITCHNER ROAD PROCEED STRAIGHT INTO BEZEIDENHOUT ROAD DROP OFF AND JOIN COMMISSIONER STREET DROP OFF TURN RIGHT INTO VON WIELIGH STREET DROP OFF PROCEED STRAIGHT AND TURN RIGHT INTO BREE STREET DROP OFF PROCEED STRAIGHT AND TURN LEFT INTO TWIST STREET DROP OFF PROCEED STRAIGHT AND TURN RIGHT INTO JOHANNESBURG NOORD STREET TEMPORARY ALLOCATED TAXI RANK LOAD. IN RETURN TRIP TURN RIGHT INTO CLAIM STREET PROCEED AND JOIN MOOI STREET TURN LEFT INTO MARKET STREET RETURN BACK THE SAME ROUTE TO MEADOWDALE KUSHKES TEMPORARY ALLOCATED TAXI RANK.
- 7.1.1.1 EDENVALE TAXI RANK (Origin), JOHANNESBURG NOORD STREET TEMPORARY ALLOCATED TAXI RANK (Destination) - GPEMMJTTA1210(1001MI1001M410051820)FROM EDENVALE TAXI RANK LOAD PROCCE STRAIGHT INTO JAN VAN JASVELDT CURVE INTO ANDRIES PRETORIUS ROAD,PROCEED STRAIGHT INTO VAN RIEBECK AVENUE ,TURN RIGHT INTO R24, OFF RAMP INTO EDENVALE DROP OFF AND LOAD PROCEED ON R24 OFF RAMP INTO EASTGATE SHOPPING CENTRE DROP OFF AND LOAD AND ON RAMP INTO R24 JOIN BROADWAY DROP OFF ALONG BROADWAY ROAD TURN RIGHT INTO KITCHENER ROAD PROCEED STRAIGHT INTO BEZUIDENHOUT ROAD DROP OFF AND JOIN COMMISSIONER STREET DROP OFF TURN RIGHT INTO VON WIELIGH STREET DROP OFF PROCEED STRAIGHT AND TURN RIGHT INTO BREE STREET DROP OFF PROCEED STRAIGHT AND TURN LEFT INTO TWIST STREET DROP OFF PROCEED STRAIGHT AND TURN RIGHT INTO JOHANNESBURG NOORD STREET TEMPORARY ALLOCATED TAXI RANK LOAD. RETURN TRIP: TURN RIGHT INTO CLAIM STREET PROCEED AND JOIN MOOI STREET TURN LEFT INTO MARKET STREET RETURN BACK THE SAME ROUTE TO EDENVALE TAXI RANK.

- 1) AOGPGP0116686 2) MC SANGWENI 6804055596083
- 4) not available New OL
- 6)

3) PO BOX 400, SIVUKILE, MORGENZONE, 2315 KRUGERSDORP & DISTRICT TAXI UNION
5) 1 x 14 (Seating)
Gazette Number: GPGWR148 (24 Jun 2015)

)

7.1.) Proposed List of Routes

- 7.1.1.) Minibus taxi-type service
- 7.1.1.1. KRUGERSDORP MAIN TAXI RANK (LUIPAARD STREET) (Origin), MAGALIESBURG MAIN TAXI RANK (Destination) -GPWRDMKRUDITU0806(1000CF1001GK00050268)FROM LUIPAARD STREET MAIN TAXI RANK, TURN LEFT INTO LUIPAARD STREET INTO INDUSTRIA STREET, TURN LEFT INTO R24 PROCEED TO TARLTON, DROP OFF AND LOAD, PROCEED TO ORIENT, DROP OFF AND LOAD, PROCEED TO MAGALIESBURG TAXI RANK.

RETURN SAME ON ROUTE

7.1.1.2. KRUGERSDORP MAIN TAXI RANK (Pretoria Street) (Origin), MULDERSDRIFT KOEDOE CAFE TEMPORARY ALLOCATED TAXI RANK (Destination) - GPWRDMKRUDITU0804(1000CD1001GG00050272)KRUGERSDORP PRETORIA STREET TAXI RANK, TURN LEFT INTO PRETORIA STREET, LEFT INTO MARKET STREET PROCEED ONTO THE R28 KADIMA COUNTRY CLUB, DROP OFF AND LOAD, PROCEED TO CHANCLIFF, DROP OFF, PROCEED TO PINEHAVEN GARAGE, DROP OFF AND LOAD, PROCEED AND OFFRAMP AND TURN RIGHT INTO OLD PRETORIA ROAD TO MULDER'S DRIFT CBD, DROP OFF AND LOAD, PROCEED AND RIGHT INTO BEYERS NAUDE, TURN LEFT INTO OLD PRETORIA ROAD, PROCEED TO LION PARK, DROP OFF AND LOAD, PROCEED TO KUDOE CAFÉ, DROP OFF AND LOAD.

RETURN ON SAME ROUTE.

7.1.1.3. KRUGERSDORP MAIN TAXI RANK (LUIPAARD STREET) (Origin), KOSTER MAIN TAXI RANK (Destination) -GPWRDMKRUDITU0808(1000CF1001GH00050273)KRUGERSDORP STATION TAXI RANK, TURN RIGHT INTO GEORGE NORTON STREET, TURN RIGHT INTO KRUGER STREET, TURN LEFT INTO LUIPAARD STREET, PROCEED INTO INDUSTRIA STREET, PROCEEDS INTO R24 TO TARLTON PASS MAGALIESBURG, TURN LEFT INTO THE R509, PROCEED PASS DERBY, PROCEED TO KOSTER, PROCEED AND TURN RIGHT INTO TAXI RANK AND

RETURN ON SAME ROUTE DROP OFF AND LOAD ALONG THE ROUTE.

7.1.1.4. KRUGERSDORP STATION MAIN TAXI RANK (Origin), PARK CITY MAIN TAXI RANK (Johannesburg) (Destination) -GPWRDMKRUDITU0814(1000CE1000Z710050274)KRUGERSDORP STATION TAXI RANK, TURN RIGHT INTO MARKET STREET, PROCEED AND TURN RIGHT INTO LUIPAARD STREET, PROCEED INTO COMMISSIONER, TURN LEFT INTO BARRATT ROAD, PROCEED PASS LUIPAARDSVLEI STATION, PROCEED AND TURN RIGHT INTO VOORTREKKER ROAD, PROCEED INTO ONDEKKERS ROAD, PROCEED PASS WILROGATE, PROCEED PASS WESTGATE SHOPPING CENTRE, PROCEED DROP OFF AND LOAD AT HORIZON VIEW, PROCEED DROP OFF AND LOAD AT FLORIDA JUNCTION, PROCEED AND DROP OFF AND LOAD AT FLORA CENTRE, PROCEED AND PASS HENDRIK POTGIETER INTERSECTION, PROCEED TO NEWLANDS, BRIXTON, OFF-LOAD. PROCEED TO BRAAMFONTEIN INTO SMITH STREET, TURN RIGHT INTO HARRISON STREET, PROCEED AND TURN LEFT INTO DEVILLIERS STREET, PROCEED AND TURN LEFT INTO WANDERERS STREET, TURN LEFT INTO PARK CITY MAIN TAXI RANK.

RETURN ROUTE

TURN RIGHT INTO WANDERERS STREET, TURN RIGHT INTO DEVILLIERS STREET, RIGHT INTO RISSIK STREET, PROCEED AND TURN LEFT INTO WOLMARANS STREET, PROCEED TO BRAAMFONTEIN, BRIXTON, NEWLANDS, DROP OFF AND LOAD, PROCEED INTO ONDEKKERS ROAD, FLORA CENTRE, DROP OFF AND LOAD, FLORIDA JUNCTION, DROP OFF AND LOAD, HORIZON VIEW, DROP OFF AND LOAD, PROCEED TO WESTGATE SHOPPING CENTRE, DROP OFF, PROCEED TO WILROGATE, DROP OFF, PROCEED TO WITPOORTJIE STATION, DROP OFF, PROCEED AND TURN LEFT INTO BARRATT ROAD, PROCEED TO LUIPAARDSVLEI STATION, DROP OFF, PROCEED AND TURN RIGHT INTO COMMISSIONER STREET, TURN LEFT INTO LUIPAARD STREET, TURN LEFT INTO MARKET STREET AND LEFT INTO KRUGERSDORP STATION MAIN TAXI RANK.

7.1.1.5. KRUGERSDORP MAIN TAXI RANK (LUIPAARD STREET) (Origin), MAGALIESBURG MAIN TAXI RANK (Destination) -GPWRDMKRUDITU0812(1000CF1001GK00050275)LUIPAARD STREET MAIN TAXI RANK LEFT INTO LUIPAARD STREET INTO INDUSTRIA STREET, LEFT INTO R24, PROCEED TO TARLTON, DROP OFF AND LOAD, PROCEED TO ORIENT, DROP OFF AND LOAD, PROCEED TO MAGALIESBURG MAIN TAXI RANK AND PROCEED AND TURN LEFT TO R509, RIGHT INTO THEMBALETHU STREET, PROCEED INTO BLAAUWBANK (MOGALE TOWNSHIP) DROP OFF ONLY AND LOAD ON RETURN TO THE MAGALIESBURG MAIN RANK AND RETURN THE SAME ROUTE, DROP OFF AND LOAD TO LUIPAARD STREET MAIN TAXI RANK. RETURN SAME ROUTE

7.1.1.6. KRUGERSDORP KEY-WEST SHOPPING CENTER MAIN TAXI RANK (Origin), CARLETONVILLE MAIN TAXI RANK (Destination) - GPWRDMKRUDITU0830(1000CG10000M10050276)FROM KEY-WEST TAXI RANK, TURN INTO PAARDEKRAAL AVENUE, PROCEED AND TURN RIGHT INTO WINDSOR ROAD, PROCEED INTO MAIN REEF ROAD, PROCEED AND TURN RIGHT INTO R559, PROCEED AND PASS FINSBURY, PROCEED AND PASS THE HIGHWAY SPAR, PROCEED AND PASS VLEIKOP, PROCEED AND TURN RIGHT INTO R501, PROCEED PASS BLYBANK, PROCEED AND PASS RAILWAY STREET, PROCEED AND TURN LEFT INTO ANNAN ROAD, PROCEED AND TURN RIGHT INTO ONYX, PROCEED AND TURN LEFT INTO CARLTONVILLE MAIN TAXI RANK.

RETURN USING THE SAME ROUTE

- 7.1.1.7. KEY-WEST TEMPORARY ALLOCATRED TAXI RANK (KRUGERSDORP) (Origin), BEKKERSDAL MAIN TAXI RANK (WESTONARIA) (Destination) - GPWRDMKRUDITU0821(1001GS10001410050277)FROM KRUGERSDORP (KEY-WEST) TEMPORARY ALLOCATED TAXI RANK, TURN RIGHT PAARDEKRAAL DRIVE, TURN RIGHT INTO WINDSOR ROAD, R28, PROCEED INTO MAIN REEF ROAD, PROCEED TO RANDFONTEIN, PROCEED AND TURN LEFT INTO KGOMOYATLHABA, PROCEED TO BEKKERSDAL MAIN TAXI RANK AND BACK ON THE SAME ROUTE TO KRUGERSDORP (KEY-WEST) TEMPORARY ALLOCATED TAXI RANK. RETURN BACK THE SAME ROUTE
- 7.1.1.8. KRUGERSDORP STATION MAIN TAXI RANK (Origin), HEUNINGKLIP TEMPORARY ALLOCATED TAXI RANK (Pineheaven Loading Area) (Destination) - GPWRDMKRUDITU0833(1000CE1001GQ00050278)FROM KRUGERSDORP MAIN TAXI RANK, LOAD, TURN LEFT INTO FOUNTAIN STREET PROCEED INTO PRETORIA STREET, TURN LEFT INTO MARKET STREET, PROCEED AND TURN LEFT INTO PAARDEKRAAL ROAD, PROCEED STRAIGHT INTO R28, PROCEED TO PINEHEAVEN, TURN INTO N14, PROCEED TO HEUNINGKLIP, DROP OFF AND LOAD, PROCEED TO KROMDRAAI, MAKE A U-TURN AND RETURN BACK TO PINEHEAVEN TEMPORARY ALLOCATED TAXI RANK.

RETURN BACK USING SAME ROUTE.

- 7.1.1.9. KRUGERSDORP MAIN TAXI RANK (LUIPAARD STREET) (Origin), KROMDRAAI TEMPORARY ALLOCATED TAXI RANK (Destination) - GPWRDMKRUDITU0832(1000CF1001GP00050279)FROM KRUGERSDORP MAIN TAXI RANK, LOAD, TURN RIGHT INTO FOUNTAIN STREET, TURN RIGHT INTO FOURTH STREET, TURN LEFT INTO ROBERT BROOM STREET, AND TURN RIGHT INTO R563 TO STERKFONTEIN, DROP OFF AND LOAD, PROCEED AND TURN RIGHT INTO KROMDRAAI ROAD, PROCEED INTO KROMDRAAI TEMPORARY ALLOCATED TAXI RANK. DROP OFF AND LOAD. RETURN BACK USING SAME ROUTE.
- 7.1.1.1 KRUGERSDORP MAIN TAXI RANK (LUIPAARD STREET) (Origin), HEKPOORT TEMPORARY ALLOCATED TAXI RANK (Destination) - GPWRDMKRUDITU0834(1000CF1001GR00050280)FROM KRUGERSDORP MAIN TAXI RANK, LOAD, TURN RIGHT INTO FOUNTAIN STREET, TURN RIGHT INTO FOURTH STREET, TURN LEFT INTO ROBERT BROOM STREET, AND TURN RIGHT INTO R563 TO STERKFONTEIN, DROP OFF AND LOAD, PROCEED TO T-JUNCTION TURN RIGHT INTO R560, PROCEED TO SHAMBECK, DROP OFF AND LOAD, MAKE A U-TURN AND PROCEED WITH R560 TO HEKPOORT TEMPORARY ALLOCATED TAXI RANK. DROP OFF AND LOAD
- 7.1.1.1 KRUGERSDORP MAIN TAXI RANK (Pretoria Street) (Origin), TSHEPISONG TEMPORARY ALLOCATED TAXI RANK (Destination) GPWRDMKRUDITU0828(1000CD1001GN00050281)KRUGERSDORP MAIN TAXI RANK, TURN LEFT INTO PRETORIA STREET, PROCEED AND TURN RIGHT INTO PARDEKRAAL DRIVE AND LEFT INTO WINDSOR ROAD PROCEED AND TURN RIGHT INTO STATION ROAD, TURN RIGHT INTO TUDOR ROAD, LEFT INTO MCLEAN STREET PROCEED AND TURN RIGHT INTO ADCOCK (R558), PROCEED AND TURN RIGHT INTO LERATONG MAIN TAXI RANK, DROP OFF AND TURN RIGHT INTO ADCOCK (R558), PROCEED INTO IMPALA ROAD (R558) TURN RIGHT AT THE SECOND TURN OFF INTO TSHEPISONG, DROP OFF AND LOAD, PROCEED TO EBUMNANDINI, DROP OFF AND LOAD, PROCEED AND TURN RIGHT INTO SANDPIPER STREET, LOAD AND OFF-LOAD, PROCEED TO KAGISO AVENUE, LOAD AND OFF-LOAD, TURN LEFT INTO OLD RANDFONTIEN ROAD, TURN RIGHT INTO K13, TURN LEFT INTO LIUPAARD STREET, TURN RIGHT INTO MARKET STREET, DROP OFF AT KRUGERSDORP LIBRARY, PROCEED AND TURN LEFT INTO COMMISSIONER STREET, DROP OFF AT ACKERMANS, PROCEED AND TURN RIGHT INTO FOUNTAIN STREET, DROP OFF AT ACKERMANS, PROCEED AND TURN RIGHT INTO FOUNTAIN STREET, DROP OFF AT ACKERMANS, PROCEED AND TURN RIGHT INTO FOUNTAIN STREET, DROP OFF, TURN RIGHT INTO PRETORIA STREET AND LEFT INTO KRUGERSDORP MAIN TAXI RANK.
- 7.1.1.1 KRUGERSDORP MAIN TAXI RANK (LUIPAARD STREET) (Origin), BRANDVLEI DROP OFF POINT AT RISING SUN STORE (Destination) - GPWRDMKRUDITU0831(1000CF1001GO00050282)LUIPAARD STREET MAIN TAXI RANK, TURN LEFT INTO LUIPAARDS STREET, PROCEED INTO INDUSTRIAL ROAD, PROCEED LEFT INTO R24, PROCEED TO TARLTON POST OFFICE, LOAD AND OFF LOAD, TURN LEFT INTO R41, PROCEED TO BRANDVLEI RISING SUN SUPERMARKET, DROP OFF AND LOAD, AND RETURN SAME ROUTE TO LUIPAARD STREET MAIN

TAXI RANK.RETURN USING SAME ROUTE

7.1.1.1 KRUGERSDORP STATION MAIN TAXI RANK (Origin), RANDFONTEIN STATION MAIN TAXI RANK (Destination) -GPWRDMKRUDITU0803(1000CE1001G110050267)FROM KRUGERSDORP STATION TAXI RANK, TURN RIGHT INTO GEORGE NORTON STREET, TURN RIGHT INTO KRUGER STREET AND LEFT INTO MONUMENT STREET, TURN RIGHT INTO R28, DROP OFF AND LOAD AT LINDELANI, PROCEED TO ROAD HOUSE, DROP OFF AND LOAD PROCEED TO DELMAS MILLING COMPANY, DROP OFF AND LOAD, RIGHT INTO CEMETERY STREET, TURN LEFT INTO RAILWAY STREET PROCEED TO RANDFONTEIN STATION TAXI RANK AND

BACK THE SAME ROUTE TO KRUGERSDORP STATION TAXI RANK.

- 7.1.1.1 KRUGERSDORP MAIN TAXI RANK (Pretoria Street) (Origin), WESTGATE SHOPPING MALL MAIN TAXI RANK (Destination) - GPWRDMKRUDITU0813(1000CD1001GC10050266)FROM KRUGERSDORP MAIN TAXI RANK, TURN LEFT INTO PRETORIA STREET, LEFT INTO MARKET STREET, LEFT INTO R28, RIGHT INTO VOORTREKKERS STREET, PROCEED AND PASS ANTHOS CENTRE, DROP OFF AND LOAD, PROCEED TO MONUMENT MALL, DROP OFF AND LOAD, PROCEED TO WITPOORTJIE STATION, DROP OFF AND LOAD, PROCEED TO WILROGATE, DROP OFF, TURN RIGHT INTO RUHAMAH DRIVE, TURN LEFT INTO BONY-DOONE STREET, TURN LEFT INTO WESTGATE TAXI RANK AND BACK SAME ROUTE.
- 7.1.1.1 KAGISO EXT. 12 TEMPORARY ALLOCATED TAXI RANK (Origin), LUIPAARDSVLEI STATION MAIN TAXI RANK (Destination) - GPWRDMKRUDITU0801(1001GF1000CV00050265)FROM KAGISO EXT.12 TEMPORARY ALLOCATED TAXI RANK, TURN RIGHT INTO GEBA STREET, PROCEED AND PASS MAIN REEF ROAD, LOAD AND OFFLOAD, PROCEED AND TURN LEFT INTO SEBENZISA DRIVE, PROCEED AND TURN RIGHT INTO KAGISO AVENUE, PROCEED TO KAGISO 1, TURN RIGHT INTO DASTILE STREET, PROCEED AND TURN LEFT INTO AINSLIE AVENUE, PROCEED AND TURN LEFT INTO MACLEAN STREET, PROCEE AND TURN RIGHT INTO TUDOR ROAD, PROCEED AND TURN LEFT INTO STATION ROAD, PROCEED AND TURN RIGHT INTO TUDOR ROAD, PROCEED AND TURN LEFT INTO STATION ROAD, PROCEED AND TURN RIGHT INTO WINSOR ROAD, PROCEED AND TURN MAIN REEF ROAD, PROCEE AND TURN RIGHT INTO BARRAT ROAD, PROCEED AND TURN RIGHT INTO THE LUIPAARDSVLEI STATION MAIN TAXI RANK.

DROP OFF AND PICK UP ALONG THE ROUTE.

RETURN ROUTE THE SAME UNTIL SEBENZISA DRIVE:

TURN RIGHT INTO SEBENZISA DRIVE, PROCEED TO RIVERSIDE, TURN LEFT INTO MOOROSI STREET, PROCEED AND TURN LEFT INTO THEMBA DRIVE, PROCEED AND TURN RIGHT INTO KAGISO AVENUE, PROCEED PASS KAGISO MALL, PROCEED AND PASS OLD RANDFONTEIN ROAD, PROCEED AND PASS KAGISO EXT 9, PROCEED INTO SAN PIPER STREET, PROCEED AND TURN LEFT INTO GEBA STREET, PROCEED AND TURN RIGHT INTO KAGISO EXT. 12 TEMPORARY ALLOCATED TAXI RANK

7.1.1.1 KAGISO EXT. 12 TEMPORARY ALLOCATED TAXI RANK (Origin), BOLITONIA MILL STREET DROP OFF POINT (Destination) - GPWRDMKRUDITU0811(1001GF1001GJ00050264)FROM KAGISO EXT. 12 TEMPORARY ALLOCATED TAXI RANK, TURN RIGHT INTO GEBA STREET, PROCEED AND PASS MAIN REEF ROAD, LOAD AND OFFLOAD, PROCEED AND TURN LEFT INTO SEBENZISA DRIVE, PROCEED AND TURN RIGHT INTO KAGISO AVENUE, PROCEED TO KAGISO 1, TURN RIGHT INTO DASTILE STREET, PROCEED AND TURN LEFT INTO AINSLIE AVE, PROCEED AND TURN LEFT INTO MACLEAN STREET, PROCEED AND TURN RIGHT INTO TUDOR ROAD, PROCEED AND TURN LEFT INTO STATION ROAD, PROCEED AND TURN RIGHT INTO WINSOR ROAD, PROCEED AND TURN RIGHT R28 PAARDEKRAAL ROAD, TURN LEFT LUIPAARD STREET, PROCEED AND TURN LEFT INTO MILL STREET DROP OFF POINT,

RETURN TO PRETORIA STREET MAIN TAXI RANK: USING THE FOLLOWING ROUTE: FROM MILL STREET TURN RIGHT TURN RIGHT INTO LUIPAARD STREET, PROCEED AND TURN LEFT INTO KRUGER STREET, TURN LEFT INTO PETORIA STREET, RIGHT INTO THE PRETORIA STREET MAIN RANK.

7.1.1.1 KAGISO EXT. 12 TEMPORARY ALLOCATED TAXI RANK (Origin), KRUGERSDORP KEY-WEST SHOPPING CENTER MAIN TAXI RANK (Destination) - GPWRDMKRUDITU0809(1001GF1000CG00050263)FROM KAGISO EXT. 12 TEMPORARY ALLOCATED TAXI RANK, TURN RIGHT INTO GEBA STREET, PROCEED AND PASS MAIN REEF ROAD, LOAD AND OFFLOAD, PROCEED AND TURN LEFT INTO SEBENZISA DRIVE, PROCEED AND TURN RIGHT INTO KAGISO AVENUE, PROCEED TO KAGISO 1, TURN RIGHT INTO DASTILE STREET, PROCEED AND TURN RIGHT INTO AINSLIE AVE, PROCEED AND TURN LEFT INTO MACLEAN STREET, PROCEED AND TURN RIGHT INTO TUDOR ROAD, PROCEED AND TURN LEFT INTO MACLEAN STREET, PROCEED AND TURN RIGHT INTO TUDOR ROAD, PROCEED AND TURN LEFT INTO STATION ROAD, PROCEED AND TURN RIGHT INTO WINSOR ROAD, PROCEED AND TURN LEFT INTO STATION ROAD, PROCEED AND TURN RIGHT INTO BARRAT ROAD, TURN LEFT RESNICK STREET, PROCEED AND TURN LEFT INTO VOORTREKKER ROAD, PASS MONUMENT MALL, PROCEED AND PASS ATHOS CENTER, PROCEED INTO VILJOEN STREET, TURN RIGHT INTO CECIL KNIGHT STREET, PROCEED AND TURN RIGHT INTO RANT-EN-DAL SHOPPING COMPLEX AT CNR ROBERT BROOM DRIVE AND CECIL KNIGHT STREETS, DROP OFF, TURN LEFT AND RETURN TO CECIL KNIGHT STREET, PASS VILJOEN STREET, PROCEED AND TURN LEFT INTO KEY-WEST SHOPPING CENTER TAXI RANK. PICK UP AND DROP OFF ALONG THE ROUTE.

7.1.1.1 KAGISO EXT. 12 TEMPORARY ALLOCATED TAXI RANK (Origin), KRUGERSDORP MAIN TAXI RANK (Pretoria Street) (Destination) - GPWRDMKRUDITU0802(1001GF1000CD00050262)FROM KAGISO EXT. 12 TEMPORARY ALLOCATED TAXI RANK, TURN RIGHT INTO GEBA STREET, PROCEED AND PASS MAIN REEF ROAD, LOAD AND OFFLOAD, PROCEED AND TURN LEFT INTO SEBENZISA DRIVE, PROCEED AND TURN RIGHT INTO KAGISO AVENUE, PROCEED TO KAGISO 1, TURN RIGHT INTO DASTILE STREET, PROCEED AND TURN LEFT INTO AINSLIE AVE, PROCEED AND TURN LEFT INTO MACLEAN STREET, PROCEE AND TURN RIGHT INTO TUDOR ROAD, PROCEED AND TURN LEFT INTO STATION ROAD, PROCEED AND TURN RIGHT INTO ROAD, PROCEED AND TURN RIGHT INTO ROAD, PROCEED AND TURN STREET, PROCEED AND TURN RIGHT INTO ROAD, PROCEED AND TURN STREET, TURN RIGHT INTO R28 PAARDEKRAAL ROAD, TURN LEFT INTO COMMISSIONER STREET, TURN RIGHT INTO FOUNTAIN STREET, PROCEED AND TURN RIGHT INTO PRETORIA STREET, PROCEED AND STREET, PROCEED AND TURN RIGHT INTO R28 PAARDEKRAAL ROAD, TURN LEFT INTO PRETORIA STREET, PROCEED AND TURN RIGHT INTO FOUNTAIN STREET, PROCEED AND TURN RIGHT INTO PRETORIA STREET, PROCEED AND TURN RIGHT INTO FOUNTAIN STREET, PROCEED AND TURN RIGHT INTO PRETORIA STREET, PROCEED AND TURN RIGHT INTO FOUNTAIN STREET, PROCEED AND TURN RIGHT INTO PRETORIA STREET, PROCEED AND TURN RIGHT INTO FOUNTAIN STREET, PROCEED AND TURN RIGHT INTO PRETORIA STREET, PROCEED AND TURN RIGHT INTO FOUNTAIN STREET, PROCEED AND TURN RIGHT INTO PRETORIA STREET, PROCEED AND FOUNTAIN STREET, PROCEED AND TURN RIGHT INTO PRETORIA STREET, PROCEED AND FOUNTAIN STREET, PROCEED AND TURN RIGHT INTO PRETORIA STREET, PROCEED AND FOUNTAIN STREET, PROCEED AND TURN RIGHT INTO PRETORIA STREET, PROCEED AND FOUNTAIN FOUNTAIN STREET, PROCEED AND TURN RIGHT INTO PRETORIA STREET, PROCEED AND FOU

ALTENATIVE ROUTE:

FROM CNR SEBENZISA AND KAGISO DRIVE MINI RANK, TURN LEFT INTO SEBENZISA DRIVE, PROCEED AND PASS KAGISO AVENUE, PROCEED AND TURN LEFT INTO MOOROSI STREET, PROCEED AND TURN LEFT INTO THEMBA DRIVE, PROCEED AND TURN LEFT INTO KAGISO AVENUE, PROCEED AND TURN LEFT INTO OTLEGA DRIVE, PROCEED AND TURN RIGHT INTO K13, PROCEED INTO PAARDEKRAAL DRIVE R28, PROCEED AND TURN LEFT INTO K13, PROCEED INTO PAARDEKRAAL DRIVE R28, PROCEED AND TURN LEFT INTO K13, PROCEED AND TURN RIGHT INTO MARKET STREET, PROCEED AND TURN LEFT INTO COMMISSIONER STREET, PROCEED AND TURN RIGHT INTO FOUNTAIN STREET, PROCEED AND TURN LEFT INTO FOUNTAIN STREET, PROCEED AND TURN RIGHT INTO FOUNTAIN STREET, PROCEED AND TURN RIGHT INTO PRETORIA STREET, PROCEED AND ENTER THE KRUGERSDORP PRETORIA STREET MAIN TAXI RANK.

- 7.1.1.1 KAGISO EXT. 12 TEMPORARY ALLOCATED TAXI RANK (Origin), MONUMENT ATHOS CENTER TEMPORARY TAXI RANK (Destination) - GPWRDMKRUDITU0815(1001GF1001GL00050261)FROM KAGISO EXT. 12 TEMPORARY ALLOCATED TAXI RANK, TURN RIGHT INTO GEBA STREET, PROCEED AND CROSS MAIN REEF ROAD, LOAD AND PROCEED AND TURN LEFT INTO SEBENZISA DRIVE, PROCEED AND TURN RIGHT INTO KAGISO AVENUE, PROCEED TO KAGISO 1, TURN RIGHT INTO DASTILE STREET, PROCEED AND TURN LEFT INTO AINSLIE AVE, PROCEED AND TURN LEFT INTO MACLEAN STREET, PROCEED AND TURN RIGHT INTO TUDOR ROAD, PROCEED AND TURN LEFT INTO MACLEAN STREET, PROCEED AND TURN RIGHT INTO TUDOR ROAD, PROCEED AND TURN LEFT INTO STATION ROAD, PROCEED AND TURN RIGHT INTO WINSOR ROAD, PROCEED AND TURN LEFT MAIN REEF ROAD, PROCEED AND TURN RIGHT INTO WINSOR ROAD, PROCEED AND TURN LEFT MAIN REEF ROAD, PROCEED AND TURN RIGHT INTO BARRAT ROAD, TURN LEFT RESNICK STREET, PROCEED AND TURN LEFT INTO VOORTREKKER ROAD, PROCEED AND TURN RIGHT INTO ATHOS CENTER TEMPORARY ALLOCATED TAXI RANK.RETURN USING SAME ROUTE.
- 7.1.1.2 KAGISO (Kagiso Ext) (Origin), Luipaardsvlei (Krugersdorp) (Destination) -

GPWRDM(KRUDITU)0802(135EVF1204SM00132916)FROM KAGISO EXT.12 TEMPORARY ALLOCATED TAXI RANK, LOAD, TURN RIGHT INTO GEBA STREET, PROCEED AND PASS MAIN REEF ROAD, LOAD AND OFFLOAD, PROCEED AND TURN LEFT INTO SEBENZISA DRIVE, PROCEED AND TURN RIGHT INTO KAGISO AVENUE, PROCEED TO KAGISO 1, TURN RIGHT INTO DASTILE STREET, PROCEED AND TURN LEFT INTO AINSLIE AVENUE, PROCEED AND TURN LEFT INTO MACLEAN STREET, PROCEE AND TURN RIGHT INTO TUDOR ROAD, PROCEED AND TURN LEFT INTO STATION ROAD, PROCEED AND TURN RIGHT INTO WINSOR ROAD, PROCEED AND TURN MAIN REEF ROAD, PROCEE AND TURN RIGHT INTO BARRAT ROAD, PROCEED AND TURN RIGHT INTO THE LUIPAARDSVLEI STATION MAIN TAXI RANK, DROP OFF AND LOAD

DROP OFF AND PICK UP ALONG THE ROUTE.

RETURN ROUTE THE SAME UNTIL SEBENZISA DRIVE:

TURN RIGHT INTO SEBENZISA DRIVE, PROCEED TO RIVERSIDE, TURN LEFT INTO MOOROSI STREET, PROCEED AND TURN LEFT INTO THEMBA DRIVE, PROCEED AND TURN RIGHT INTO KAGISO AVENUE, PROCEED PASS KAGISO MALL, PROCEED AND PASS OLD RANDFONTEIN ROAD, PROCEED AND PASS KAGISO EXT 9, PROCEED INTO SAN PIPER STREET, PROCEED AND TURN LEFT INTO GEBA STREET, PROCEED AND TURN RIGHT INTO KAGISO EXT. 12 TEMPORARY ALLOCATED TAXI RANK, DROP OFF AND LOAD.

7.1.1.2 KRUGERSDORP STATION MAIN TAXI RANK (Origin), Burgersfort Taxi Rank (Destination) -

GPWRDM(KRUDITU)0824(1000CE5000ZA10132917)FROM KAGISO LERATONG MAIN TAXI RANK LOAD, TURN RIGHT INTO ADCOCK STREET, TURN RIGHT INTO MAIN REEF ROAD TO RANDFONTEIN, PROCEED AND TURN RIGHT INTO M13 PROCEED STRAIGHT AND JOIN R28, PROCEED STRAIGHT AND JOIN N1, OFF RAMP INTO ZAMBEZI TURN LEFT INTO MOLOTO ROAD PROCEED AND TURN RIGHT INTO DENNILTON GROBLERSDAL ROAD PROCEED STRAIGHT AND TURN LEFT INTO R25, PROCEED STRAIGHT AND PASS GROBLERSDAL, PASS MOTETEMA, PASS TAFELKOP, PROCEED TO JANE FURSE PROCEED STRAIGHT INTO BURGERSFORT TAXI RANK, DROP OFF AND LOAD

RETURN BACK THE SAME ROUTE.

FROM KRUGERSDORP MAIN TAXI RANK LOAD, PROCEED STRAIGHT INTO FOUNTAIN STREET, TURN RIGHT INTO VON BRANDIS STREET, TURN RIGHT INTO FOURTH AVENUE, TURN LEFT INTO ROBERT BROOM STREET, TURN RIGHT INTO R563, PROCEED INTO FOURWAY STOP, PROCEED AND PASS STERKFONTEIN HOSPITAL, PROCEED STRAIGHT INTO MARUPENG, PROCEED STRAIGHT INTO FESTIVE, PROCEED AND TURN LEFT INTO R560 TO BEKKERSKOOL, PROCEED STRAIGHT INTO SCHUMBURG SCHOOL, PROCEED STRAIGHT

AND PASS SKEERPOORT DROP OF AND LOAD, PROCEED AND TURN LEFT INTO R511, TURN RIGHT INTO CROCODILE ROAD, PROCEED STRAIGHT INTO BRITS MAIN TAXI RANK DROP OFF AND LOAD, AND RETURN BACK SAME ROUTE TO KRUGERSDORP MAIN TAXI RANK.

7.1.1.2 MAIN REEF (R28) (Krugersdorp) (Origin), R375 (Mareetsane) (Destination) -GPWRDM(KRUDITU)0816(135HA8632MQD10132918)FROM LUIPAARDSVLEI (MAIN REEF ROAD) TAXI RANK LOAD, TURN RIGHT MAIN REEF ROAD ONTO R28, TURN INTO DUNCAN, TURN RIGHT INTO BOTHA. PROCEED TO R47, PASS VENTERSDORP VIA COLIGNY, AND TURN RIGHT INTO R505. PROCEED AND TURN LEFT INTO R61 WHICH BECOMES R11. PROCEED AND TURN RIGHT INTO R375. TURN LEFT ONTO GRAVEL ROAD INTO KHUNWANA AND RETURN ON THE SAME ROUTE.

GPGWR146

3) 30 ANDREW STREET, KENILWORTH,

Gazette Number: GPGWR146 (07 Jun 2015)

5) 1 x 15 (Seating)

JOHANNESBURG, 2130 MEADOWLANDS DUBE NOORD TAXI OWNERS ASSOCIATION

- 1) AOGPGP0116963 2) MJ MAGWAZA 6109295359080 5
- 4) not available New OL
- 6)
- 7.1.) Proposed List of Routes
- 7.1.1.) Minibus taxi-type service
- 7.1.1.1. Meadowlands (Zone1-10) (Diepkloof / Meadowlands) (Origin), BICCARD (Johannesburg CBD) (Destination) -GPCOJ(MDN)5617(12058T1360LE00058532)FROM MEADOWLANDS SAUNDERS TEMPORARY ALLOCATED TAXI RANK(MANXUMALO) LOAD, PROCEED STRAIGHT INTO SAUNDERS STREET DROP OFF AND LOAD, TURN RIGHT INTO HEKROODT CIRCLE, TURN RIGHT AND JOIN SAUNDERS STREET DROP OFF AND LOAD, TURN RIGHT INTO MODISE STREET DROP OFF AND LOAD, PROCEED STRAIGHT INTO SOWETO HIGHWAY, TURN LEFT INTO MAIN ROAD, DROP OFF AND LOAD, PROCEED STRAIGHT INTO NEW CANADA ROAD DROP OFF AND LOAD, TURN RIGHT INTO MAIN REEF ROAD DROP OFF AND LOAD, PROCEED STRAIGHT INTO COMMISSIONER STREET, PROCEED STRAIGHT INTO MARKET STREET, TURN LEFT INTO SAUER STREET, PROCEED STRAIGHT INTO MARKET STREET, TURN LEFT INTO SAUER STREET, PROCEED STRAIGHT INTO MARKET STREET, TURN LEFT INTO BICAARD STREET TEMPORARY ALLOCATED TAXI RANK DROP OFF AND LOAD.

RETURN ROUTE: FROM TAXI RANK TURN LEFT INTO LEYDS STREET, TURN RIGHT INTO HARRISON STREET, TURN RIGHT INTO ANDERSON STREET, TURN LEFT INTO SIMMONDS STREET, TURN LEFT INTO BOOYENS ROAD, TURN RIGHT INTO HILLIARD STREET, TURN LEFT INTO EARP STREET, TURN RIGHT INTO OPHIR BOOYSENS ROAD, PROCEED STRAIGHT AND JOIN SOWETO HIGHWAY, PROCEED STRAIGHT INTO MODISE STREET, PROCEED STRAIGHT INTO VINCENT ROAD, TURN RIGHT INTO HEALD STREET, TURN LEFT INTO MASERU STREET, TURN RIGHT INTO FORBES STREET, PROCEED STRAIGHT INTO SOTEBA ZONE 9 TEMPORARY ALLOCATED TAXI RANK DROP OFF AND LOAD,

7.1.1.2. Meadowlands (Zone1-10) (Diepkloof / Meadowlands) (Origin), Johannesburg Taxi Rank (Destination) -GPCOJ(MDN)5616(12058T1000Z300058531)FROM MARKET TEMPORARY ALLOCATED TAXI RANK, TURN RIGHT INTO SHINKHOVA STREET AND TURN LEFT INTO VINCENT STREET, TURN RIGHT INTO FORBES ROAD, TURN LEFT INTO SAUNDERS ROAD DROP OFF AND LOAD, TURN RIGHT INTO HEKROODT CIRCLE, PROCEED STRAIGHT AND JOIN SAUNDERS ROAD, TURN RIGHT INTO MODISE STREET, PROCEED STRAIGHT AND JOIN SOWETO FREEWAY, PROCEED STRAIGHT AND JOIN OPHIR BOYSEEN STREET, TURN LEFT INTO OPHIR STREET, PROCEED STRAIGHT INTO EARP STREET, PROCEED STRAIGHT AND JOIN WERBER, PROCEED STRAIGHT AND JOIN WESTEX STREET, PROCEED STRAIGHT AND JOIN NTEMI PILISO STREET, TURN RIGHT INTO BREE STREET, PROCEED AND TURN LEFT INTO KLEIN STREET DROP OFF LOAD AT THE BRIDGE TAXI RANK.

RETURN ROUTE : FROM THE BRIDGE TAXI RANK, TURN LEFT INTO KING GEORGE STREET, TURN LEFT INTO WOLMARANS STREET, TURN LEFT INTO BICCARD STREET, PROCEED STRAIGHT AND JOIN SIMMONDS STREET, TURN LEFT INTO BOOYENS ROAD, TURN RIGHT INTO HILLIARD STREET, TURN LEFT INTO EARP STREET, TURN RIGHT INTO OPHIR BOOYSENS ROAD, PROCEED STRAIGHT AND JOIN SOWETO HIGHWAY, PROCEED STRAIGHT INTO MODISE STREET, PROCEED STRAIGHT INTO SAUNDERS ROAD, TURN RIGHT INTO HEKROODT CICLE, TURN RIGHT VAN ONSELEN STREET AND LEFT INTO SHINKOVA STREET AND TURN RIGHT INTO FORBES, LEFT INTO MKHARI, LEFT INTO ZONE 10 COMMUNITY HALL, RIGHT INTO SINKHOVA INTO TEMPORARY ALLOCATED MARKET TAXI RANK AND DROP OFF AND LOAD.

7.1.1.3. Meadowlands (Zone1-10) (Diepkloof / Meadowlands) (Origin), Fordsburg (Central Region) (Destination) -GPCOJ(MDN)5615(12058T1205G600058530)FROM MEADOWLANDS GAS HOUSE LOAD, TURN LEFT INTO VINCENT ROAD, PROCEED STRAIGHT INTO MODISE STREET, PROCEED STRAIGHT INTO SOWETO HIGHWAY, TURN LEFT INTO MAIN ROAD DROP OFF AND LOAD, PROCEED STRAIGHT INTO NEW CANADA ROAD, TURN RIGHT INTO MAIN REEF ROAD, TURN LEFT INTO PRODUCTION STREET, OR CHURCH STREET, TURN RIGHT INTO INDUSTRIAL STREET,TURN LEFT INTO CHURCH STREET, TURN RIGHT INTO CENTRAL ROAD, PROCEED STRAIGHT INTO MAIN STREET DROP OFF AND LOAD AND RETURN BACK SAME ROUTE TO GAS HOUSE TEMPORARY ALLOCATED TAXI RANK. 7.1.1.4. Meadowlands (Zone1-10) (Diepkloof / Meadowlands) (Origin), END - JEPPE (Destination) -

GPCOJ(MDN)5614(12058T1A4P8W00058529)FROM ZONE 5 SHOPS IN NDLOVU ROAD, TURN RIGHT INTO ODENDAAL TURN RIGHT INTO HEKROODT CIRCLE, TURN RIGHT AND JOIN SAUNDERS STREET DROP OFF AND LOAD, TURN RIGHT INTO MODISE STREET DROP OFF AND LOAD, PROCEED STRAIGHT INTO SOWETO HIGHWAY, TURN LEFT INTO MAIN ROAD, DROP OFF AND LOAD, PROCEED STRAIGHT INTO NEW CANADA ROAD DROP OFF AND LOAD, TURN RIGHT INTO MAIN REEF ROAD DROP OFF AND LOAD, PROCEED STRAIGHT INTO COMMISSIONER STREET, PROCEED STRAIGHT INTO MARKET STREET, DROP OFF AND LOAD PROCEED AND TURN LEFT INTO END STREET AND TURN LEFT INTO JEPPE STREET DROP OFF AND LOAD TEMPORARY ALLOCATED TAXI RANK.

RETURN ROUTE :FROM JEPPE AND END TEMPORARY ALLOCATED TAXI RANK PROCEED INTO JEPPE STREET AND TURN LEFT INTO MOOI STREET AND ON RAMP INTO M2 WEST ,OFF RAMP INTO RISSIK /SELBY ,PROCEED

STRAIGHT INTO TRUMP STREET, TURN LEFT INTO BOOYSENS ROAD, TURN RIGHT INTO MERTZ STREET, TURN LEFT INTO SOWETO HIGHWAY, PROCEED AND TURN LEFT INTO MABASOTHO, PROCEED INTO MPINGA AND TURN LEFT INTO HENNESSY STREET, TURN RIGHT INTO RAMU STREET, PROCEED INTO MLAMBO STREET AND TURN LEFT INTO MABITSELA STREET AND TURN RIGHT INTO BICKLEY STREET, TURN RIGHT INTO NDLOVU DROP OFF LOAD AT ROAD TEMPORARY ALLOCATED TAXI RANK.

- 7.1.1.5. Meadowlands (Zone1-10) (Diepkloof / Meadowlands) (Origin), Booysens C (Booysens & Menz) (Destination) -GPCOJ(MDN)5613(12058T10009C00058528)FROM MANXUMALO TEMPORARY ALLOCATED TAXI RANK LOAD, PROCEED STRAIGHT AND JOIN HEKROODT CIRCLE DROP OF AND LOAD, TURN RIGHT INTO SAUNDERS ROAD DROP OFF AND LOAD, TURN RIGHT INTO MODISE ROAD DROP OFF AND LOAD, PROCEED STRAIGHT AND JOIN SOWETO HIGHWAY, TURN RIGHT INTO MERTZ STREET DROP OFF AND LOAD,TURN RIGHT INTO BOOYSENS TEMPORARY ALLOCATED TAXI RANK DROP OFF AND LOAD AND RETURN BACK SAME ROUTE TO MANXUMALO TEMPORARY ALLOCATED TAXI RANK .
- 7.1.1.6. PHEFENI TAXI RANK (Origin), JOHANNESBURG METRO MALL TAXI RANK (Destination) -GPCOJ(MDN)5612(1001/K1001RW00058527)5614 FROM PHEFENI TAXI RANK CORNER NDLOVU AND BICKLEY ROAD LOAD, TURN LEFT INTO NDLOVU ROAD,PROCEED STRAIGHT AND TURN RIGHT INTO ODENDAAL ROAD DROP OFF AND LOAD,PROCEED STRAIGHT AND TURN RIGHT INTO HEKROODT CIRCLE DROP OFF AND LOAD, TURN RIGHT SANDERS ROAD DROP OFF AND LOAD, PROCEED STRAIGHT INTO MODISE ROAD DROP OFF AND LOAD, PROCEED STRAIGHT AND JOIN SOWETO FREEWAY,PROCEED STRAIGHT AND JOIN OPHIR BOYSEEN STREET,TURN LEFT INTO OPHIR STREET,PROCEED STRAIGHT INTO EARP STREET,PROCEED STRAIGHT AND JOIN WERBER,PROCEED STRAIGHT A ND JOIN WESTEX STREET,PROCEED STRAIGHT AND JOIN NTEMI PILISO STREET,TURN RIGHT INTO BREE STREET INTO METRO MALL TAXI RANK DROP OFF AND LOAD.

RETURN ROUTE: FROM METRO MALL TAXI RANK TURN LEFT INTO PIM STREET, TURN LEFT INTO NTEMI PILISO STREET, TURN RIGHT INTO ANDERSON STREET, TURN LEFT INTO PAT MBATHA STREET TURN LEFT INTO FRASER STREET, TURN RIGHT INTO SOWETO HIGHWAY, TURN LEFT INTO MPINGA STREET, TURN LEFT INTO HENNIS STREET, TURN RIGHT INTO RAMU STREET, PROCEED STRAIGHT AND JOIN MLAMBO STREET, TURN LEFT INTO MABITSELA STREET, TURN RIGHT INTO BICKLEY STREET AND NDLOVU STREET INTO THE TAXI RANK,

7.1.1.7. CARR (Orlando West) (Origin), Nugget & Commissioner (Nugget & Commissioner) (Destination) -GPCOJ(MDN)5611(134IEQ1000H300058526)FROM CARR TEMPORARY ALLOCATED TAXI RANK LOAD,TURN RIGHT INTO VINCENT ROAD,PROCEED STRAIGHT INTO SOWETO HIGHWAY, PROCEED STRAIGHT AND JOIN OPHIR BOYSENS STREET, TURN LEFT INTO OPHIR STREET, PROCEED STRAIGHT AND JOIN EARP STREET,PROCEED STRAIGHT AND JOIN WESTEX STREET, PROCEED STRAIGHT INTO NTEMI PILISO STREET, TURN RIGHT INTO MARKET STREET, TURN RIGHT INTO NUGGET STREET TEMPORARY ALLOCATED TAXI RANK DROP OFF AND LOAD.

RETURN ROUTE: FROM TEMPORARY ALLOCATED TAXI RANK, TURN LEFT INTO COMMISSIONER STREET, TURN LEFT INTO SIMMONDS STREET, TURN LEFT INTO BOOYENS ROAD, TURN RIGHT INTO HILLIARD STREET, TURN LEFT INTO EARP STREET, TURN RIGHT INTO OPHIR BOOYSENS ROAD, PROCEED STRAIGHT AND JOIN SOWETO HIGHWAY,TURN LEFT INTO CARR STREET TEMPORARY ALLOCATED TAXI RANK.

7.1.1.8. HEKROODT (Meadowlands (Zone1-10)) (Origin), JEPPE STATION TAXI RANK @ c/o John Page Drive and Main Street) (Destination) - GPCOJ(MDN)5610(134TST1001Y500058525)FROM HEKROODT CIRCLE TEMPORARY ALLOCATED TAXI RANK LOAD, TURN RIGHT INTO HEKROODT ROAD, TURN RIGHT INTO MARSH ROAD, TURN LEFT INTO KENANG STREET, PROCEED STRAIGHT AND JOIN HLONGWANE STREET, TURN RIGHT INTO HENNESSY STREET, TURN LEFT INTO RAMU STREET, TURN RIGHT INTO POKA STREET, TURN LEFT INTO CARR STREET, TURN RIGHT INTO MODISE ROAD, PROCEED STRAIGHT INTO SOWETO HIGHWAY, PROCEED STRAIGHT AND JOIN OPHIR BOYSENS STREET, TURN LEFT INTO OPHIR STREET, PROCEED STRAIGHT AND JOIN EARP STREET, PROCEED STRAIGHT AND JOIN WESTEX STREET, TURN RIGHT INTO VILLAGE STREET, PROCEED STRAIGHT AND JOIN WEMMER JUBILLE STREET, TURN LEFT INTO END STREET, TURN RIGHT INTO MAIN STREET, PROCEED STRAIGHT AND TURN LEFT INTO JEPPE STATION TAXI RANK DROP OFF AND LOAD.

RETURN ROUTE:FROM THE TAXI RANK TURN LEFT INTO COMMISSIONER STREET,TURN LEFT INTO BETTY STREET,TURN RIGHT INTO PARK STREET,TURN LEFT INTO M2 WEST,OFF RAMP INTO SELBY /RISSIK STREET,PROCEED STRAIGHT INTO TRUMP STREET,TURN LEFT INTO BOOYSENS ROAD,TURN RIGHT INTO MERTZ STREET,TURN LEFT INTO SOWETO HIGHWAY,PROCEED STRAIGHT INTO MODISE STREET,PROCEED STRAIGHT INTO SAUNDERS ROAD,PROCEED STRAIGHT AND TURN LEFT INTO HEKROODT CIRCLE,TURN LEFT INTO SAUNDERS ROAD,TURN RIGHT INTO FORBES STREET,TURN LEFT INTO VINCENT STREET,TURN RIGHT INTO MNISI STREET,TURN RIGHT INTO MATLALA STREET,TURN LEFT INTO SIBEKO STREET,TURN RIGHT INTO VUZANI STREET INTO MEZODO TECHNICAL COLLEGE TEMPORARY ALLOCATED TAXI RANK.

7.1.1.9. Fordsburg (Central Region) (Origin), Johannesburg Taxi Rank (Destination) -GPCOJ(MDN)5609(1205G61000Z300058524)FROM ORIENTAL PLAZA TEMPORARY ALLOCATED TAXI RANK AT MAIN STREET LOAD, TURN LEFT INTO GOCH STREET, TURN RIGHT INTO BREE STREET, PROCEED STRAIGHT AND TURN LEFT INTO WANDERERS STREET, TURN RIGHT INTO PLEIN STREET, TURN LEFT INTO KLEIN STREET, TURN LEFT INTO NOORD STREET AT THE BRIDGE DROP OFF AND LOAD AND RETURN BACK SAME ROUTE TO PLAZA TEMPORARY ALLOCATED TAXI RANK..

RETURN ROUTE: FROM THE BRIDGE TAXI RANK, TURN LEFT INTO KING GEORGE STREET, TURN LEFT INTO WOLMARANS STREET, PROCEED STRAIGHT INTO M1 SOUTH, PROCEED STRAIGHT INTO M2 WEST, TURN LEFT INTO MAIN REEF ROAD DROP OFF AND LOAD AT LEA GLEN, PROCEED STRAIGHT AND TURN LEFT INTO ROODEPOORT ROAD DROP OFF AND LOAD, TURN LEFT INTO MASERU STREET DROP OFF.

- 7.1.1.1 Meadowlands (Zone1-10) (Diepkloof / Meadowlands) (Origin), RANDBURG TAXI RANK (Destination) -GPCOJ(MDN)5608.A1(12058T1001NU00058523)FROM BEER HALL TEMPORARY ALLOCATED TAXI RANK(MEADOWLANDS) LOAD,TURN RIGHT INTO VAN ONSELEN STREET,PROCEED STRAIGHT INTO VINCENT STREET,PROCEED STRAIGHT AND JOIN MODISE STREET,PROCEED STRAIGHT AND JOIN SOWETO HIGHWAY,TURN LEFT INTO MAIN ROAD,PROCEED STRAIGHT I NTO NEW CANADA STREET,PROCEED STRAIGHT INTO COMMANDO STREET DROP OFF AND LOAD,TURN LEFT INTO MARAISBURG ROAD DROP OFF AND LOAD,ON RAMP INTO N 1 NORTH, AND OFF RAMP INTO HANS STRYDOM DRIVE DROP OFF AND LOAD,PROCEED STRAIGHT AND TURN LEFT INTO HILL STREET AND TURN RIGHT INTO KENT STREET DROP OFF AND LOAD,TURN LEFT INTO HARLEY STREET,PROCEED STRAIGHT INTO SELKIRK STREET,TURN LEFT INTO JAN SMUTS STREET,TURN LEFT INTO RANDBURG TAXI RANK DROP OFF AND LOAD AND RETURN BACK SAME ROUTE TO BEER HALL TEMPORARY ALLOCATED TAXI RANK ,
- 7.1.1.1 Meadowlands (Zone1-10) (Diepkloof / Meadowlands) (Origin), RANDBURG TAXI RANK (Destination) -GPCOJ(MDN)5608(12058T1001NU00058522)FROM BEER HALL TEMPORARY ALLOCATED TAXI RANK(MEADOWLANDS) LOAD, TURN RIGHT INTO VAN ONSELEN STREET, PROCEED STRAIGHT INTO VINCENT STREET, PROCEED STRAIGHT AND JOIN MODISE STREET, PROCEED STRAIGHT AND JOIN SOWETO HIGHWAY PROCEED STRAIGHT AND JOIN N1 SOUTH, OFF RAMP INTO NASREC, AND TURN RIGHT INTO RAND SHOW ROAD, TURN RIGHT INTO N1 NORTH PROCEED AND OFF RAMP AND TURN RIGHT INTO HANS STRYDOM DRIVE DROP OFF AND LOAD, PROCEED AND TURN LEFT INTO HILL STREET AND TURN RIGHT INTO KENT STREET, TURN LEFT INTO HARLEY STREET, PROCEED STRAIGHT INTO SELKIRK STREET, TURN LEFT INTO JAN SMUTS STREET, TURN LEFT INTO RANDBURG TAXI RANK DROP OFF AND LOAD AND RETURN BACK SAME ROUTE TO BEER HALL TEMPORARY ALLOCATED TAXI RANK,
- 7.1.1.1 Ndingilizi B (Matlala Drive) (Origin), JOHANNESBURG METRO MALL TAXI RANK (Destination) -GPCOJ(MDN)5607(1000611001RW00058521)FROM DOROTHY NYEMBE PARK (NDINGILIZA) TEMPORARY ALLOCÀTED TAXI RANK LOAD, TURN LEFT INTO MNISI STREET, TURN LEFT INTO VINCENT STREET, TURN RIGHT INTO FORBES ROAD, TURN LEFT INTO SAUNDERS ROAD DROP OFF AND LOAD, TURN RIGHT INTO HEKROODT CIRCLE, PROCEED STRAIGHT AND JOIN SAUNDERS ROAD, TURN RIGHT INTO MODISE STREET, PROCEED STRAIGHT AND JOIN SOWETO FREEWAY, PROCEED STRAIGHT AND JOIN OPHIR BOYSEEN STREET TURN LEFT INTO OPHIR STREET PROCEED STRAIGHT INTO EARP STREET PROCEED STRAIGHT AND JOIN WERBER, PROCEED STRAIGHT AND JOIN WESTEX STREET, PROCEED STRAIGHT AND JOIN NTEMI PILISO STREET, TURN RIGHT INTO BREE STREET INTO METRO MALL TAXI RANK DROP OFF AND LOAD. RETURN ROUTE: FROM METRO MALL TAXI RANK TURN LEFT INTO PIM STREET, TURN LEFT INTO NTEMI PILISO STREET, TURN RIGHT INTO ANDERSON STREET, TURN LEFT INTO PAT MBATHA STREET TURN LEFT INTO FRASER STREET, TURN RIGHT INTO SOWETO HIGHWAY, PROCEED STRAIGHT AND TURN LEFT INTO KLIPSPRUIT VALLEY, TURN RIGHT INTO MARTHA LOUW, TURN RIGHT INTO NKWANCA STREET, TURN RIGHT INTO ARMITAGE STREET, PROCEED STRAIGHT AND JOIN MOKHELE STREET, TURN LEFT INTO MNGOMEZULU STREET, TURN RIGHT INTO NTOMBELA STREET, TURN LEFT INTO NKWANCA STREET, TURN RIGHT INTO MOPHIRING STREET, TURN RIGHT INTO OLIVER STREET, PROCEED STRAIGHT INTO RAMU STREET TEMPORARY ALLOCATED TAXI RANK DROP OFF AND LOAD.
- 7.1.1.1 ROODEPOORT VAN ONSELEN (Origin), Johannesburg Taxi Rank (Destination) -GPCOJ(MDN)5606(1A2S2D1000Z300058520)FROM MEZODO TECHNICAL COLLEGE TEMPORARY ALLOCATED TAXI RANK (DOBSONVILLE) LOAD,TURN RIGHT INTO VAN ONSELEN STREET,TURN LEFT INTO VAN ONSELEN CIRCLE DROP OFF AND LOAD,PROCEED STRAIGHT AND JOIN VAN ONSELEN STREET, PROCEED STRAIGHT AND JOIN SOWETO HIGHWAY, TURN LEFT INTO MAIN ROAD, PROCEED STRAIGHT AND JOIN NEW CANADA ROAD,TURN RIGHT INTO MAIN REEF ROAD DROP OFF AND LOAD,TURN LEFT INTO LINK ROAD,TURN RIGHT INTO NEW CLARE ROAD,PROCEED STRAIGHT AND JOIN DEVILLE ROAD,PROCEED STRAIGHT AND JOIN PAARLSHOOP ROAD DROP OFF AND LOAD,PROCEED STRAIGHT AND JOIN CENTRAL ROAD DROP OFF AND LOAD,PROCEED STRAIGHT AND JOIN MAIN ROAD DROP OFF AND LOAD,PROCEED STRAIGHT AND JOIN MARKET STREET DROP OFF AND LOAD,TURN LEFT INTO NTEMI PILISO STREET DROP OFF AND LOAD,TURN RIGHT IN TO BREE STREET DROP OFF AND LOAD,TURN LEFT INTO WANDERERS STREET DROP OFF AND LOAD,TURN RIGHT INTO PLEIN STREET,TURN LEFT INTO KLEIN STREET DROP OFF, TURN LEFT INTO THE BRIDGE TAXI RANK DROP OFF AND LOAD.

RETURN ROUTE: FROM TAXI RANK TURN LEFT INTO WANDERERS STREET, TURN RIGHT INTO DE VILIERS STREET, TURN LEFT INTO LOVEDAY STREET OR HARRISON STREET, TURN RIGHT INTO JEPPE STREET, TURN LEFT INTO MIRRIAM MAKEBA STREEET, TURN RIGHT INTO PRESIDENT STREET, TURN LEFT INTO GOCH STREET, TURN RIGHT INTO MAIN STREET AND RETURN BACK SAME ROUTE TO MEZODO TECHNICAL COLLEGE TEMPORARY ALLOCATED TAXI RANK(DOBSONVILLE). ALTERNATIVE RETURN ROUTE: FROM THE BRIDGE TAXI RANK, TURN LEFT INTO KING GEORGE STREET, TURN LEFT INTO WOLMARANS STREET, TURN LEFT INTO BICCARD STREET, PROCEED STRAIGHT AND JOIN SIMMONDS STREET, TURN RIGHT INTO COMMISSIONER STREET, PROCEED STRAIGHT AND JOIN MAIN REEF ROAD, TURN LEFT INTO NEW CANADA STREET, TURN RIGHT INTO SOWETO HIGHWAY, TURN LEFT INTO MPINGA STREET, TURN LEFT INTO HENNIS STREET, TURN RIGHT INTO RAMU STREET, PROCEED STRAIGHT AND JOIN MLAMBO STREET, TURN LEFT INTO MABITSELA STREET, TURN RIGHT INTO BICKLEY STREET AND NDLOVU STREET INTO THE TAXI RANK,

SECOND ALTERNATIVE RETURN ROUTE: FROM THE BRIDGE TAXI RANK,TURN LEFT INTO KING GEORGE STREET,TURN LEFT INTO WOLMARANS STREET ,PROCEED STRAIGHT INTO M1 SOUTH,PROCEED STRAIGHT INTO M2 WEST, TURN LEFT INTO MAIN REEF ROAD DROP OFF AND LOAD,PROCEED STRAIGHT AND TURN LEFT INTO ROODEPOORT ROAD DROP OFF AND LOAD, TURN LEFT INTO MASERU STREET DROP OFF.

7.1.1.1 PHEFENI TAXI RANK (Origin), Croesus B (Edison & Kelvin) (Destination) -

GPCOJ(MDN)5605(1001VK1000E100058519)FROM PHEFENI TAXI RANK CORNER NDLOVU AND BICKLEY ROAD LOAD, TURN LEFT INTO NDLOVU ROAD, PROCEED STRAIGHT AND TURN RIGHT INTO ODENDAAL ROAD DROP OFF AND LOAD, PROCEED STRAIGHT AND TURN RIGHT INTO HEKROODT CIRCLE DROP OFF AND LOAD, TURN RIGHT SANDERS ROAD DROP OFF AND LOAD, PROCEED STRAIGHT INTO MODISE ROAD DROP OFF AND LOAD, PROCEED STRAIGHT INTO SOWETO HIGHWAY, TURN LEFT INTO MAIN ROAD, PROCEED STRAIGHT INTO NEW CANADA ROAD DROP OFF AND LOAD, PROCEED STRAIGHT INTO COMMANDO ROAD DROP OFF AND LOAD, TURN RIGHT MARAISBURG ROAD DROP OFF AND LOAD, TURN RIGHT INTO CORNER KELVIN STREET KELVIN AND EDISON ROAD AT CROESUS TEMPORARY ALLOCATED TAXI RANK DROP OFF AND LOAD AND RETURN BACK SAME ROUTE UNTIL SOWETO HIGHWAY AND JOIN VINCENT ROAD,TURN LEFT INTO ODENDAAL ROAD, PROCEED STRAIGHT AND TURN LEFT INTO HEKROODT CIRCLE,TURN LEFT INTO ODENDAAL ROAD,TURN LEFT INTO NDLOVU ROAD INTO TAXI RANK.

- 7.1.1.1 PHEFENI TAXI RANK (Origin), HIGHGATE SHOPPING CENTRE TAXI RANK (Destination) -GPCOJ(MDN)5604(1001VK1001XC00058518)FROM PHEFENI TAXI RANK CORNER NDLOVU AND BICKLEY ROAD LOAD, TURN LEFT INTO NDLOVU ROAD,PROCEED STRAIGHT AND TURN RIGHT INTO ODENDAAL ROAD DROP OFF AND LOAD,PROCEED STRAIGHT AND TURN RIGHT INTO HEKROODT CIRCLE DROP OFF AND LOAD, TURN RIGHT SAUNDERS ROAD DROP OFF AND LOAD, PROCEED STRAIGHT INTO MODISE ROAD DROP OFF AND LOAD, PROCEED STRAIGHT INTO SOWETO HIGHWAY, TURN LEFT INTO MAIN ROAD, PROCEED STRAIGHT INTO NEW CANADA ROAD DROP OFF AND LOAD, PROCEED STRAIGHT INTO COMMANDO ROAD,TURN LEFT INTO HIGHGATE TAXI RANK DROP OFF AND LOAD AND RETURN BACK SAME ROUTE TO PHEFENI TAXI RANK CORNER NDLOVU AND BICKLEY ROAD.
- 7.1.1.1 ROODEPOORT VAN ONSELEN (Origin), BARAGWANATH HOSPITAL MAIN TAXI RANK (Destination) -GPCOJ(MDN)5603(1A2S2D1001S300058517)FROM MEZODO TECHNICAL COLLEGE TEMPORARY ALLOCATED TAXI RANK CORNER VAN ONSELEN AND ROODEPOORT ROAD LOAD, ONSELEN STREET PROCEED STRAIGHT INTO VAN ONSELEN ROAD DROP OFF AND LOAD,TURN LEFT INTO VINCENT ROAD DROP OFF AND LOAD,TURN RIGHT INTO ODENDAAL ROAD DROP OFF AND LOAD,TURN LEFT INTO HEKROODT CIRCLE DROP OFF AND LOAD, TURN LEFT INTO MARSH STREET DROP OFF AND LOAD,TURN LEFT INTO KENANG STREET,PROCEED STRAIGHT INTO HLONGWANE STREET,TURN RIGHT INOT HENNESSY STREET DROP OFF AND LOAD,TURN LEFT INTO OLIVER STREET DROP OFF AND LOAD,TURN LEFT INTO KENANG STREET,PROCEED STRAIGHT INTO HLONGWANE STREET,TURN RIGHT INOT HENNESSY STREET DROP OFF AND LOAD,TURN LEFT INTO OLIVER STREET DROP OFF AND LOAD,TURN LEFT INTO MOPHIRING STREET DROP OFF AND LOAD,TURN RIGHT INTO NKWANCA STREET DROP OFF AND LOAD, TURN LEFT INTO ARMITAGE STREET DROP OFF AND LOAD, TURN RIGHT NKWANCA STREET, TURN LEFT INTO MARTHA LOUW STREET,TURN RIGHT MOOKI STREET DROP OFF AND LOAD, TURN LEFT INTO MASUPHA STREET DROP OFF , TURN RIGHT INTO IMMINK DRIVE DROP OFF AND LOAD, PROCEED STRAIGHT AND TURN LEFT INTO "BARAGWANATH ROAD",TURN RIGHT INTO MOHLALA STREET,TURN LEFT INTO "KENTUCKY" TURN LEFT INTO CHRIS HANI BARAGWANATH HOSPITALTAXI RANK DROP OFF AND LOAD.

RETURN ROUTE: FROM TAXI RANK TURN LEFT INTO :BARAGWANATH ROAD"TURN RIGHT INTO IMMINK ROAD,PROCEED STRAIGHT INTO IMMINK DRIVE, TURN LEFT INTO EBEN CUYLER AND PROCEED INTO JACK KLIPIN PROCEED INTO MASUPHA STREET AND TURN RIGHT INTO MOOKI STREET ,TURN LEFT INTO MARTHA LOUW ,TURN RIGHT INTO NKWANCA STREET,TURN LEFT INTO MOPHIRING STREET ,TURN RIGHT INTO OLIVER STREET ,TURN RIGHT INTO HENNESSY STREET,TURN LEFT INTO HLONGWANE STREET AND PROCEED INTO KENANG STREET AND TURN RIGHT INTO MA SH STREET,TURN RIGHT INTO HEKROODT CIRCLE AND TURN RIGHT ODENDAAL STREET ,TURN LEFT INTO VINCENT ROAD ,TURN RIGHT INTO HEALD ROAD ,TURN LEFT INTO MASERU STREET ,PROCEED AND TURN LEFT AT THE WHITE CHURCH ,TURN RIGHT INTO VAN ONSELEN ROAD TO MEZODO TAXI RANK.

ALTENATIVE RETURN ROUTE: FROM TAXI RANK ,TURN LEFT INTO "BARAGWANATH ROAD",TURN RIGHT INTO IMMINK DRIVE, TURN LEFT INTO EBEN CUYLER PROCEED AND TURN LEFT INTO SOWETO HIGHWAY PROCEED STRAIGHT INTO VINCENT ROA D AND TURN RIGHT INTO HEALD ROAD ,TURN LEFT INTO MASERU STREET ,PROCEED AND TURN LEFT AT THE WHITE CHURCH ,TURN RIGHT INTO VAN ONSELEN ROAD TO MEZODO TAXI RANK .

SECOND ALTENATIVE RETURN ROUTE: FROM TAXI RANK TURN LEFT INTO :BARAGWANATH ROAD"TURN RIGHT INTO IMMINK ROAD,PROCEED STRAIGHT INTO IMMINK DRIVE, TURN LEFT INTO BEN NAUDE DRIVE,

INTO JACK KLIPIN PROCEED INTO MASUPHA STREET AND TURN RIGHT INTO MOOKI STREET, TURN LEFT INTO MARTHA LOUW, TURN RIGHT INTO NKWANCA STREET, TURN LEFT INTO MOPHIRING STREET, TURN RIGHT INTO OLIVER STREET, TURN RIGHT INTO HENNESSY STREET PROCEED INTO VINCENT ROAD UNTIL MEZODO TAXI RANK.

7.1.1.1 Mzimhlophe Hostel (Modise & Fox Lake str) (Origin), VAN ONSELEN (Dobsonville) (Destination) -GPCOJ(MDN)5602.A1(10007H133Q0Y00058516)FROM MZIMHLOPHE HOSTEL TEMPORARY ALLOCATED TAXI RANK LOAD, TURN RIGHT INTO MODISE STREET, TURN LEFT INTO SAUNDERS ROAD, TURN LEFT INTO HEKROODT CIRCLE, TURN LEFT INTO SAUNDERS ROAD DROP OFF AND LOAD, TURN RIGHT INTO FORBES ROAD DROP OFF AND LOAD, PROCEED STRAIGHT INTO VAN ONSELEN ROAD, INTO MEZODO TECHNICAL COLLEGE TEMPORARY ALLOCATED TAXI RANK DOBSONVILLE DROP OFF AND LOAD.

RETURN ROUTE: FROM MEZODO TAXI RANK, PROCEED STRAIGHT INTO VAN ONSELEN STREET, TURN LEFT INTO VINCENT ROAD, PROCEED STRAIGHT AND JOIN MODISE STREET, TURN LEFT INTO MZIMHLOPHE HOSTEL.

7.1.1.1 Mzimhlophe Hostel (Modise & Fox Lake str) (Origin), VAN ONSELEN (Dobsonville) (Destination) -GPCOJ(MDN)5602(10007H133Q0Y00058515)FROM MZIMHLOPHE HOSTEL TEMPORARY ALLOCATED TAXI RANK LOAD, TURN RIGHT INTO MODISE STREET, TURN LEFT INTO SAUNDERS ROAD, TURN LEFT INTO HEKROODT CIRCLE, TURN LEFT INTO SAUNDERS ROAD DROP OFF AND LOAD, TURN RIGHT INTO FORBES ROAD DROP OFF AND LOAD, TURN LEFT INTO VINCENT ROAD, TURN RIGHT INTO MNISI STREET DROP OFF AND LOAD, TURN RIGHT INTO MATLALA STREET, TURN LEFT INTO SIBEKO STREET, TURN RIGHT INTO VUZANE STREET, PROCEED STRAIGHT INTO MEZODO TECHNICAL COLLEGE TEMPORARY ALLOCATED TAXI RANK(DOBSONVILLE) DROP OFF AND LOAD.

RETURN ROUTE: FROM MEZODO TAXI RANK, PROCEED STRAIGHT INTO VAN ONSELEN STREET, TURN LEFT INTO VINCENT ROAD, PROCEED STRAIGHT AND JOIN MODISE STREET, TURN LEFT INTO MZIMHLOPHE HOSTEL.

- 7.1.1.1 DUBE STATION TAXI RANK @ c/o Kumalo Main Rd. and Xorile Street) (Origin), VAN ONSELEN (Meadowlands (Zone1-10)) (Destination) - GPCOJ(MDN)5601.A2(1001YD133N8000058514)5602.A1 FROM DUBE STATION TEMPORARY ALLOCATED TAXI RANK LOAD, TURN RIGHT INTO MKHUZE STREET, TURN LEFT INTO FORBES STREET, PROCEED STRAIGHT AND TURN LEFT INTO VAN ONSELEN ROAD ,PROCEED STRAIGHT INTO MEZODO TECHNICAL COLLEGE TEMPORARY ALLOCATED TAXI RANK(DOBSONVILLE) DROP OFF AND LOAD AND RETURN BACK SAME ROUTE TO DUBE STATION TEMPORARY ALLOCATED TAXI RANK.
- 7.1.1.2 DUBE STATION (Origin), VAN ONSELEN (Meadowlands (Zone1-10)) (Destination) -GPCOJ(MDN)5601.A1(1001YE133N8000058511)5602 FROM DUBE STATION TEMPORARY ALLOCATED TAXI RANK LOAD, TURN RIGHT INTO MKHUZE STREET, TURN LEFT INTO FORBES STREET, PROCEED STRAIGHT AND TURN RIGHT INTO HEALD STREET DROP OFF AND LOAD, PROCEED STRAIGHT AND TURN LEFT INTO MASERU STREET, PROCEED AND TURN LEFT AT THE WHITE CHURCH DROP OFF AND LOAD, TURN RIGHT INTO VAN ONSELEN ROAD TO MEZODO TAXI RANK DROP OFF AND LOAD.

RETURN ROUTE:RETURN BACK THE SAME UNTIL CORNER FORBES STREET AND ODENDAAL ROAD, TURN RIGHT INTO ODENDAAL ROAD OR PROCEED STRAIGHT INTO CORNER BICKLEY AND NDLOVU ROAD,

7.1.1.2 DUBE STATION (Origin), VAN ONSELEN (Meadowlands (Zone1-10)) (Destination) -GPCOJ(MDN)5601(1001YE133N8000058475)FROM DUBE STATION TEMPORARY ALLOCATED TAXI RANK LOAD, TURN RIGHT INTO UMKUZE STREET (CNR UMKHUZE AND BICKLEY STR), TURN LEFT FORBES STREET, PROCEED STRAIGHT AND TURN LEFT INTOVAN ONSELEN ROAD, PROCEED STRAIGHT INTO MEZODO TEMPORARY ALLOCATED TAXI RANK DROP OFF AND LOAD.

RETURN ROUTE: FROM TAXI RANK, TURN LEFT INTO VAN ONSELEN STREET CORNER VAN ONSELEN AND ROODEPOORT RD, TURN LEFT INTO BEER HALL, TURN RIGHT INTOI MASEU STREET DROP OFF AND LOAD, TURN RIGHT INTO FORBES STREET, PROCEED STRAIGHT AND JOIN VAN ONSELEN STREET, TURN LEFT INTO FORBES STREET, TURN RIGHT OINTO ODENDAAL ROAD DROP OFF AND LOAD, INTO DUBE STATION TEMPORARY ALLOCATED TAXI RANK.

5) 1 x 15 (Seating)

- 1) AOGPGP0116779 2) FS Stevens 5402065063086 ٦
- 3) 1029 ARIES STREET, TOEKOMSRUS, RANDFONTEIN, 1765 Randfontein Toekomsrus Taxi Association

Gazette Number: GPGWR146 (07 Jun 2015)

New OL 4) not available

6)

- 7.1.) Proposed List of Routes
- 7.1.1.) Minibus taxi-type service
- 7.1.1.1. RANDFONTEIN STATION MAIN TAXI RANK (Origin), CARLETONVILLE MAIN TAXI RANK (Destination) -GPWRDMRTTA1711(1001G110000M10051214)FROM RANDFONTEIN STATION MAIN TAXI RANK, LOAD, TURN RIGHT INTO STATION STREET, TURN LEFT INTO SUTHERLAND STREET, TURN RIGHT INTO FEDLER STREET PROCEED AND TURN RIGHT INTO MERCEDES ROAD, PROCEED AND TURN RIGHT INTO R559, PROCEED PASS FINSBURY, PROCEED PASS HIGHWAY SPAR, PROCEED PASS VLEIKOP, PROCEED AND TURN RIGHT INTO R501, PROCEED PASS BLYBANK, PROCEED AND JOIN RAILWAY STREET, PROCEED AND TURN LEFT INTO ANNAN ROAD, PROCEED AND TURN RIGHT AT FOURWAY STOP INTO ONYX DRIVE, TURN LEFT INTO CARLTONVILLE MAIN TAXI RANK, DROP OFF AND LOAD. RETURN USING SAME ROUTE
- 7.1.1.2. TOEKOMSRUS TEMPORARY ALLOCATED TAXI RANK (DIAMANT STREET) (Origin), DEVLAND INDUSTRIAL AREA @ METRO SHOPPING MALL (Destination) - GPWRDMRTTA1707(1001HQ1001HR00051212)FROM TOEKOMSRUS TEMPORARY ALLOCATED TAXI RANK AT DIAMONT STREET, LOAD, TURN LEFT INTO GOLD STREET, PROCEED AND TURN LEFT INTO R559, TURN RIGHT INTO R558, TURN LEFT INTO N12, PROCEED ONTO MAIN ROAD, DROP OFF, TURN LEFT INTO GOLDEN HIGHWAY, TURN LEFT INTO THE DEVLAND INDUSTRIAL AREA AT METRO SHOPPING CENTER, DROP OFF AND LOAD. RETURN USING SAME ROUTE
- 7.1.1.3. RANDFONTEIN STATION MAIN TAXI RANK (Origin), LERATON HOSPITAL TAXI RANK (Destination) -GPWRDMRTTA1706(1001G11001G500051210)FROM RANDFONTEIN STATION MAIN TAXI RANK, LOAD, TURN LEFT INTO RAILWAY STREET, PROCEED AND TURN LEFT INTO MAIN REEF ROAD. PROCEED AND TURN RIGHT INTO OLD MAIN REEF, PROCEED TO AZAADVILLE, DROP OFF AND LOAD, PROCEED PASS POWER STATION, DROP OFF AND LOAD AT KAGISO MALL, PROCEED, PROCEED UNTILL T-JUNCTION, TURN RIGHT INTO GEBA ROAD, PROCEED TO THE ROBOTS, DROP OFF AND LOAD, TURN LEFT INTO MAIN REEF ROAD. PROCEED AND TURN LEFT INTO ADCOCK ROAD, PROCEED AND TURN LEFT INTO LERATONG HOSPITAL MAIN TAXI RANK, DROP OFF AND LOAD BACK THE SAME ROUTE
- 7.1.1.4. MOHLAKENG MAIN TAXI RANK (@ Four Square shopping complex) (Origin), HARMONY GOLD MINE TAXI RANK (Destination) - GPWRDMRTTA1705(1001FZ135GO000051209)FROM MOHLAKENG MAIN TAXI RANK AT FOURSQUARE SHOPPING MALL, LOAD, TURN RIGHT INTO RALERATO STREET, PROCEED PASS MUNICIPALITY OFFICES, PROCEED AND EXIT MOHLAKENG TOWNSHIP, TURN RIGHT INTO ZUURBEKOM ROAD, PROCEED PASS TOEKOMSRUS, PROCEED PASS MOHLAKENG EXTENSION SEVEN, PROCEED AND TURN RIGHT INTO COOKE 1 MINE TAXI RANK, DROP OFF AND LOAD, AND TURN BACK TO ZUURBEKOM ROAD, TURN RIGHT INTO ZUURBEKOM ROAD, PROCEED AND TURN RIGHT INTO R28 (WESTONARIA ROAD) PROCEED AND TURN LEFT INTO COOKE 2 MINE TAXI RANK, DROP OFF AND LOAD, PROCEED TO COOKE 3 MINE TAXI RANK, DROP OFF AND LOAD. RETURN BACK ON SAME ROUTE.
- 7.1.1.5. TOEKOMSRUS TEMPORARY ALLOCATED TAXI RANK (DIAMANT STREET) (Origin), RANDFONTEIN STATION MAIN TAXI RANK (VIA AUREUS INDUSTRIAL AREA) (Destination) -GPWRDMRTTA1702(1001HQ1001GB00051207)FROM TOEKOMSRUS DIAMANT STREET TAXI RANK, LOAD, TURN RIGHT INTO RETIEF STREET, PROCEED INTO AUREUS INDUSTRIAL AREA ON VOLVO STREET. PROCEED TO CHRYSLER STREET, TURN RIGHT INTO FIAT STREET, TURN LEFT INTO HONDA STREET TURN RIGHT INTO FEDLER STREET, AND TURN LEFT INTO SECOND STREET, TURN RIGHT INTO RAILWAY STREET AND ENTER RANDFONTEIN STATION TAXI RANK, DROP OFF AND LOAD.

RETURN:

PROCEED INTO STATION STREET, TURN RIGHT INTO SEVENTH STREET, PROCEED TO VILLAGE SQUARE, TURN RIGHT INTO PARK STREET, TURN LEFT INTO FEDLER STREET, TURN RIGHT INTO MAIN REEF ROAD, TURN LEFT INTO RETIEF STREET, TURN LEFT INTO TOEKOMSRUS DIAMANT STREET TAXI RANK, DROP OFF AND LOAD.

7.1.1.6. TOEKOMSRUS TEMPORARY ALLOCATED TAXI RANK (DIAMANT STREET) (Origin), KRUGERSDORP TEMPORARY ALLOCATED TAXI RANK (COMMISSIONER STREET) (Destination) -GPWRDMRTTA1703(1001HQ1001HS10050574)FROM TOEKOMSRUS DIAMANT STREET TAXI RANK, LOAD, TURN RIGHT INTO RETIEF STREET, TURN RIGHT INTO MAIN REEF ROAD, PROCEED ONTO THE R28, TURN LEFT

INTO MILLS STREET, PROCEED AND TURN LEFT INTO KRUGER STREET, DROP OFF, PROCEED ACROSS LUIPAARD STREET. DROP OFF, PROCEED ACROSS OCKER STREET, DROP OFF, PROCEED AND TURN RIGHT INTO KRUGERSDORP COMMISSIONER STREET TEMPORARY ALLOCATED TAXI RANK, DROP OFF AND LOAD. AND RETURN SAME ROUTE.

7.1.1.7. TOEKOMSRUS TEMPORARY ALLOCATED TAXI RANK (DIAMANT STREET) (Origin), RANDFONTEIN STATION MAIN TAXI RANK (Destination) - GPWRDMRTTA1701(1001HQ1001G100050572)FROM TOEKOMSRUS DIAMANT STREET TAXI RANK, LOAD, TURN RIGHT INTO RETIEF SRTEET, TURN RIGHT INTO MAIN REEF ROAD, TURN LEFT INTO SECOND STREET, TURN RIGHT INTO VILLAGE STREET, DROP OFF, PROCEED AND TURN LEFT INTO SUTHERLAND AVENUE, DROP OFF AT STUBB STREET, TURN LEFT INTO RAILWAY STREET, ENTER INTO THE RANDFONTEIN STATION MAIN TAXI RANK, DROP OFF AND LOAD. RETURN. AS FOLLOWS: ENTER RAILWAY STREET, TURN LEFT INTO SECOND STREET, TURN RIGHT INTO FEDLER STREET, TURN LEFT INTO FIRST STREET, TURN RIGHT INTO MAIN REEF ROAD, TURN LEFT INTO RETIEF STREET, TURN LEFT INTO TOEKOMSRUS DIAMANT STREET TAXI RANK.

ALTERNATE ROUTE: FROM DAIMANT STREET, TURN RIGHT INTO RETIEF STREET, PROCEED INTO MAIN REEF ROAD, TURN RIGHT AND PROCEED TO CBD VILLAGE STREET TAXI RANK, DROP OFF AND LOAD. RETURN THE SAME ROUTE

3) 8427 ZONE 6, DIEPKLOOF, SOWETO, 1864 BARA

CITY TAXI OWNERS ASSOCIATION

Gazette Number: GPGWR146 (07 Jun 2015)

- 1) AOGPGP0116923 2) S.M PHAKATHI 6104215339080 9
- 4) not available New OL
- 6)
- 7.1.) Proposed List of Routes
- 7.1.1.) Minibus taxi-type service
- 7.1.1.1. BARAGWANATH MAIN TAXI RANK (JOHANNESBURG) (Origin), THOKOZA HOSPITAL TAXI RANK (Destination) GPCOJ(BCTOA)0601(1001GE1001YN10056443)

FROM BARAGWANATH TAXI RANK, LOAD, TURN LEFT INTO OLD POTCHEFSTROOM ROAD, TURN LEFT INTO N1 PROCEED AND JOIN N12, PROCEED ON N12 AND TURN LEFT INTO SOUTHERN BYPASS ONRAMP, TURN LEFT INTO SYBRAND VAN NIEKERK ON RAMP ONTO R59, PROCEED ON R59 AND TURN LEFT INTO SWARTKOPPIES ROAD (554), TURN RIGHT INTO POTGIETER STREET, PROCEDE INTO BOSWORTH STREET, PROCEED INTO KUMALO STREET, TURN LEFT INTO FEREMA STREET, PROCEED INTO THOKOZA HOSPITAL TAXI RANK.

5) 1 x 15 (Seating)

RETURN USING SAME ROUTE

7.1.1.2. BARAGWANATH MAIN TAXI RANK (JOHANNESBURG) (Origin), THOKOZA HOSPITAL TAXI RANK (Destination) -GPCOJ(BCTOA)0601.A1(1001GE1001YN10056444)FROM BARAGWANATH TAXI RANK, LOAD, TURN LEFT INTO OLD POTCHEFSTROOM ROAD, TURN LEFT INTO AERODROME ROAD, TURN RIGHT INTO ADCOCK INGRAM ROAD, TURN RIGHT INTO NAZREC ROAD, TURN LEFT INTO RIFLE RANGE ROAD, TURN RIGHT INTO XAVIER STREET, TURN LEFT INTO N12 FREEWAY, PROCEED ON N12 AND TURN LEFT INTO SOUTHERN BYPASS ONRAMP, TURN LEFT INTO SYBRAND VAN NIEKERK ON RAMP ONTO R59, PROCEED ON R59 AND TURN LEFT INTO SWARTKOPPIES ROAD (554), TURN RIGHT INTO POTGIETER STREET, PROCEDE INTO BOSWORTH STREET, PROCEED INTO KUMALO STREET, TURN LEFT INTO FEREMA STREET, END FEREMA STREET (THOKOZA HOSPITAL TAXI RANK.

RETURN USING SAME ROUTE

7.1.1.3. BARAGWANATH MAIN TAXI RANK (JOHANNESBURG) (Origin), ENNERDALE MAIN TAXI RANK (Main Road & James str) (Destination) - GPCOJ(BCTOA)0602(1001GE10002T00056445)FROM BARAGWANATH TAXI RANK, LOAD, TURN RIGHT INTO OLD POTCHEFSTROON ROAD, TURN LEFT INTO DYNAMO STREET, PROCEED STRAIGHT INTO EAST STREET, TURN RIGHT INTO GOLDEN HIGHWAY (R553), PROCEED STRAIGHT AND TURN RIGHT INTO R557 ROAD, PROCEED ENTER ENNERDALE TAXI RANK (CNR R557 AND JAMES ROAD)

RETURN USING SAME ROUTE

7.1.1.4. BARAGWANATH MAIN TAXI RANK (JOHANNESBURG) (Origin), STEELDALE TAXI RANK (Destination) -GPCOJ(BCTOA)0603(1001GE1001YJ00056446)FROM BARAGWANATH TAXI RANK, LOAD, TURN LEFT INTO POTCHEFSTROOM ROAD, TUNR LEFT INTO N1 ONRAMP AND PROCEED AND JOIN N12, PROCEED ON N12 AND TURN LEFT INTO R59 SOUTH, TURN LEFT INTO SOUTH RAND ROAD, TURN RIGHT INTO ELANDSFONTEIN ROAD, TURN RIGHT INTO SOUTH RAND ROAD, TURN LEFT INTO LANDOR STREET, PROCEED STRAIGHT INTO LINROY STREET, TURN RIGHT INTO SOUTHERN KLIPRIVER STREET, PROCEED AND ENTER STEELDALE TAXI RANK, DROP OFF AND LOAD,

RETURN USING SAME ROUTE

7.1.1.5. BARAGWANATH MAIN TAXI RANK (JOHANNESBURG) (Origin), JOHANNESBURG NOORD STREET TEMPORARY ALLOCATED TAXI RANK (Destination) - GPCOJ(BCTOA)0604(1001GE1001ND00056447)FROM BARAGWANATH TAXI RANK, LOAD, TURN LEFT INTO OLD POTCHEFSTROOM ROAD, TURN LEFT INTO N1 NORTH, PROCEED AND JOIN N12 EAST, PROCEED AND TURN LEFT INTO XAVIER STREET, PROCEED STRAIGHT INTO CROWNWOOD ROAD, TURN RIGHT INTO NORTHAN PARK HIGHWAY ROAD, PROCEED STRAIGHT INTO ALAMEIN ROAD, TURN LEFT INTO LANDSBOROUGH STREET, TURN RIGHT INTO BOOYSENS ROAD, PROCEED STRAIGHT INTO SAUER STREET, TURN RIGHT INTO BREE STREET, TURN LEFT INTO TWIST STREET, TURN LEFT INTO PLEIN STREET, TURN RIGHT INTO WANDERERS STREET, PROCEED AND ENTER RANK AT CNR WANDERERS AND NOORD STREETS.

RETURN ROUTE:

FROM NOORD STREET TAXI RANK, LOAD, TURN RIGHT INTO TWIST STREET, TURN LEFT INTO WOLMARANS STREET, PROCEED STRAIGHT INTO VILJOEN STREET, PROCEED STRAIGHT INTO SMIT STREET, TURN RIGHT INTO M1 SOUTH, PROCEED AND OFFRAMP RIGHT INTO CROWNWOOD ROAD, TURN LEFT INTO ALWEN ROAD, PROCEED ON ALWEN ROAD AND TURN LEFT INTOSHAKESPEAR AVENUE, PROCEED STRAIGHT INTO SWARTGOUD STREET, TURN RIGHT INTO FAAN STREET, TURN LEFT INTOBERRYMEAD AVENUE, TURN RIGHT INTO CALANBRIA DRIVE, TURN RIGHT INTO BEAUVAL AVENUE, TURN RIGHT INTO RIVERSIDE DRIVE, TURN RIGHT INTO ORMONDE DRIVE, TURN RIGHT INTO COLOMBINE AVENUE, PROCEED STRAIGHT INTO POTCHEFSTROOM ROAD, PROCEED AND TURN LEFT INTO BARAGWANATH TAXI RANK. DRO OFF AND LOAD. 7.1.1.6. BARAGWANATH MAIN TAXI RANK (JOHANNESBURG) (Origin), PALM SPRINGS TAXI RANK (Destination) -GPCOJ(BCTOA)0605(1001GE1001YO10056448)FROM BARAGWANATH TAXI RANK, LOAD, TURN RIGHT INTO POTCHEFSTROOM ROAD, TURN LEFT INTO DYNAMO STREET, PROCEED STRAIGHT INTO EAST STREET, TURN RIGHT INTO GOLDEN HIGHWAY (R553), TURN LEFT INTO CHESTNUT ROAD, TURN LEFT INTO PALM ROAD, TURN RIGHT INTO FALCON ROAD, TURN LEFT INTO EAGLE ROAD, TURN RIGHT INTO R551, TURN LEFT INTO TWAYI STREET, PROCEED STRAIGHT INTO ANGOMA STREET, TURN RIGHT INTO SECOND STREET, TURN LEFT INTO THIRD STREET, PROCEED STRAIGHT INTO FORTH STREET, TURN LEFT INTO FIRST STREET, TURN LEFT INTO ST. PATRIC STREET, PROCEED STRAIGHT INTO R551, TURN LEFT INTO FALCON ROAD, PROCEED AND ENTER PALM SPRINGS TAXI RANK (CNR FALCON AND R551)

RETURN ROUTE:

FROM PALM SPRINGS TAXI RANK, TURN RIGHT INTO GOLDEN HIGHWAY, PROCEED AND TURN LEFT INTO EAST STREET, PROCEED STRAIGHT INTO DYNAMO STREET, TURN RIGHT INTO POTCHEFSTROOM MAIN ROAD, PROCEED AND TURN LEFT INTO BARAGWANATH TAXI RANK. DROP OFF AND LOAD.

7.1.1.7. BARAGWANATH MAIN TAXI RANK (JOHANNESBURG) (Origin), SOUTHGATE MALL TAXI RANK (Destination) -GPCOJ(BCTOA)0606(1001GE1001YK00056449)FROM BARAGWANATH TAXI RANK, LOAD TURN LEFT INTO POTCHEFSTROOM ROAD, TURN LEFT INTO AERODROME ROAD, TURN RIGHT INTO SOUTHGATE ROAD, TURN RIGHT INTO SECOND AVENUE, TURN LEFT INTO SOUTHGATE ROAD, PROCEED STRAIGHT INTO SOUTHGATE MALL TAXI RANK. DROP OFF AND LOAD.

RETURN ROUTE:

FROM SOUTHGATE MALL TAXI RANK, LOAD, TURN LEFT INTO RIFLE RANGE ROAD, TURN RIGHT INTO COLUMBINE AVENUE, PROCEED STRAIGHT INTO POTCHEFSTROOM ROAD, PROCEED AND TURN RIGHT INTO BARAGWANATH TAXI RANK. DROP OFF AND LOAD.

7.1.1.8. BARAGWANATH MAIN TAXI RANK (JOHANNESBURG) (Origin), SOUTHGATE MALL TAXI RANK (Destination) -GPCOJ(BCTOA)0606.A1(1001GE1001YK00056450)FROM BARAGWANATH TAXI RANK, LOAD, TURN LEFT INTO POTCHEFSTROOM ROAD, TURN RIGHT INTO DOORNKOP CAMP, PROCEED AND TURN LEFT INTO GOLDEN HIGHWAY, TURN RIGHT INTO COLUMBINE AVENUE, TURGHT RIGHT INTO RIFLE RANGE ROAD, TURN RIGHT INTO SOUTHGATE ROAD, PROCEED AND ENTER SOUTHGATE MALL TAXI RANK, OFFLOAD AND LOAD.

RETURN USING SAME ROUTE

7.1.1.9. BARAGWANATH MAIN TAXI RANK (JOHANNESBURG) (Origin), GERMISTON RACE COURSE (Destination) -GPCOJ(BCTOA)0607(1001GE1001YP10056451)FROM BARAGWANATH TAXI RANK, LOAD, TURN LEFT INTO OLD POTCHEFSTROOM ROAD, TURN LEFT AND ONRAMP ONTO N1 NORTH PROCEED INTO N12, PROCEED STRAIGHT WITH N12 AND TURN LEFT INTO R59 OFFRAMP, TURN RIGHT INTO SOUTHRAND ROAD, PROCEED STRAIGHT INTO RAND AIRPORT ROAD, PROCEED AND ENTER GERMISTON TAXI RANK (CNR RAND AIRPORT ROAD AND RUSSEL ROAD). DROP OFF AND LOAD

RETURN USING SAME ROUTE UNTIL N12, FROM N12 PROCEED AND JOIN N1 SOUTH, PROCEED AND JOIN SOWETO HIGHWAY, PROCEED AND TURN LEFT INTO IMMINK DRIVE, TURN LEFT INTO OLD POTCHEFSTROOM ROAD, PROCEED AND TURN RIGHT INTO BARAGWANATH TAXI RANK. DROP OFF AND LOAD.

7.1.1.1 BARAGWANATH MAIN TAXI RANK (JOHANNESBURG) (Origin), MARABASTAD MAIN TAXI RANK (Destination) -GPCOJ(BCTOA)0608(1001GE1001IF10056452)FROM BARAGWANATH TAXI RANK, LOAD, TURN LEFT INTO OLD POTCHEFSTROOM ROAD, TURN LEFT INTO ZIWAYO STREET, TURN RIGHT INTO SMAEL STREET, PROCEED AND TURN LEFT INTO MARTHINUS SMUTS DRIVE, TURN RIGHT INTO BEN NAUDE STREET, TURN LEFT INTO N1 NORTH, PROCEED INTO BEN SCHOEMAN FREEWAY, PROCEED INTO POTGIETER STREET, TURN LEFT INTO VISAGIE STREET, TURN LEFT INTO DF MALAN DRIVE, PROCEED AND TURN RIGHT INTO BOOM STREET, PROCEED AND ENTER MARABASTAD TAXI RANK (CNR BOOM AND JERUSALEM STREET), DROP OFF AND LOAD.

RETURN:

FROM MARABASTAD TAXI RANK, LOAD TURN RIGHT INTO BLOED STREET, TURN LEFT INTO DF MALAN DRIVE, PROCEED WITH DF MALAN DRIVE AND TURN LEFT INTO SKINNER STREET, TURN RIGHT INTO SCHUBAART STREET, TURN LEFT INTO POTGIETER STREET, PROCEED INTO BEN SCHOEMAN FREEWAY, PROCEED INTO N1 SOUTH, PROCEED AND TURN RIGHT INTO N1 WESTERN BYPASS ON RAMP, PROCEED INTO N1 SOUTH, PROCEED INTO FOURTEENTH AVENUE OFFRAMP, PROCEED INTO N1 SOUTH, PROCEED INTO N12 FREEWAY, PROCEED INTO RAND SHOW ROAD, TURN RIGHT INTO BEN NAUDE STREET, TURN LEFT INTO MARTHINUS, TURN RIGHT INTO ZIWAYO STREET, PROCEED INTO SMAEL STREET, TURN LEFT INTO ZIWAYO STREET, TURN RIGHT INTO OLD POTCHEFSTROOM ROAD, PROCEED AND TURN RIGHT INTO BARAGWANATH TAXI RANK, OFFLOAD AND LOAD.

7.1.1.1 BARAGWANATH MAIN TAXI RANK (JOHANNESBURG) (Origin), AEROTON TEMPORARY ALLOCATED TAXI RANK (Destination) - GPCOJ(BCTOA)0609(1001GE1001YQ00056454)FROM BARAGWANATH TAXI RANK, LOAD, TURN LEFT INTO OLD POTCHEFSTROOM ROAD, TURN LEFT INTO AERODROME ROAD, TURN RIGHT INTO ADCOCK INGRAM ROAD, TURN RIGHT INTO SABAX ROAD, TURN LEFT INTO AERODROME ROAD, TURN RIGHT INTO OLD POTCHESTROOM ROAD, PROCEED INTO TEMPORARY RANK. (CNR OLD POTCHEFSTROOM AND SABAX STREET)

RETURN USING SAME ROUTE

7.1.1.1 BARAGWANATH MAIN TAXI RANK (JOHANNESBURG) (Origin), TURFONTEIN RACE COURSE (Destination) -GPCOJ(BCTOA)0621(1001GE1001YW00056482)FROM BARAGWANATH TAXI RANK, LOAD, TURN LEFT INTO OLD POTCHEFSTROOM ROAD, PROCEED INTO COLUMBINE AVENUE, TURN LEFT INTO M1 NORTH, PROCEED AND TURN LEFT INTO BOOYSENS ROAD, TURN RIGHT INTO KLIP RIVIER ROAD, TURN LEFT INTO WEBB STREET, PROCEED INTO TURF CLUB STREET, PROCEED AND ENTER TRUFONTEIN RACE COURSE TAXI RANK, (CNR TURF CLUB STREET AND MAIN STREET)

RETURN USING SAME ROUTE.

7.1.1.1 BARAGWANATH MAIN TAXI RANK (JOHANNESBURG) (Origin), DEVLAND (Destination) -GPCOJ(BCTOA)0622(1001GE1001YX00056483)FROM BARAGWANATH TAXI RANK, LOAD, TURN RIGHT INTO OLD POTCHEFSTROOM ROAD, PROCEED AND TURN LEFT INTO DYNAMO STREET, PROCEED INTO EAST STREET, TURN LEFT INTO AXLE ROAD, TURN RIGHT INTO PROTEA ROAD, TURN RIGHT INTO GIBBS ROAD, PROCEED AND ENTER DEVLAND TAXI RANK, (CNR GIBBS AND EAST ROAD)

RETURN USING THE SAME ROUTE.

7.1.1.1 MOTSWALEDI BARAGWANATH TAXI RANK (Origin), JOHANNESBURG JACK MINCER TAXI RANK (Destination) -GPCOJ(BCTOA)0623(1001YV1001KS00056484)FROM MOTSWALEDI TAXI RANK, LOAD, PROCEED INTO OLD POTCHEFSTROOM ROAD, TURN LEFT INTO DYNAMO STREET, PROCEED INTO EAST STREET, TURN LEFT INTO GOLDEN HIGHWAY, PROCEED AND JOIN M1 NORTH, PROCEED AND TURN LEFT INTO BOOYSENS ROAD OFFRAMP, PROCEED INTO SAUER STREET, TURN RIGHT INTO BREE STREET, TURN LEFT INTO TWIST STREET, PROCEED AND ENTER JOHANNESBURG JACK MINCER TAXI RANK, DROP OFF AND LOAD.

RETURN USING SAME ROUTE

7.1.1.1 BARAGWANATH MAIN TAXI RANK (JOHANNESBURG) (Origin), ORANGE FARM TAXI RANK (Destination) -GPCOJ(BCTOA)0624(1001GE1001YY00056485)FROM BARAGWANATH TAXI RANK, LOAD, TURN RIGHT INTO OLD POTCHEFSTROOM ROAD, TURN LEFT INTO DYNAMO STREET, PROCEED INTO EAST STREET, TURN RIGHT INTO GOLDEN HIGHWAY, TURN LEFT INTO LINK ROAD, LEFT INTO ORANGE FARM TAXI RANK, LOAD AND OFFLOAD.

RETURN USING SAME ROUTE

7.1.1.1 BARAGWANATH MAIN TAXI RANK (JOHANNESBURG) (Origin), ENNERDALE MAIN TAXI RANK (Main Road & James str) (Destination) - GPCOJ(BCTOA)0602.A1(1001GE10002T00119249)FROM BARAGWANATH TAXI RANK, LOAD, TURN LEFT INTO OLD POTCHEFSTROON ROAD, TURN RIGHT INTO RIGHT INTO GOLDEN HIGHWAY (R553), PROCEED STRAIGHT AND ONRAMP ONTO N1 SOUTH, PROCEED AND PASS TOLL GATE, PROCEED AND TURN LEFT INTO GRASMERE PLAZA OFFRAMP, TURN RIGHT INTO JAMES, PROCEED AND TURN LEFT INTO ENNERDALE TAXI RANK, DROP OFF AND LOAD.

RETURN USING SAME ROUTE

7.1.1.1 BARAGWANATH MAIN TAXI RANK (JOHANNESBURG) (Origin), STEELDALE TAXI RANK (Destination) -GPCOJ(BCTOA)0603.A1(1001GE1001YJ00119250)FROM BARAGWANATH TAXI RANK, LOAD, TURN LEFT INTO POTCHEFSTROOM ROAD, TURN LEFT INTO N1, ONRAMP AND PROCEED AND JOIN N12 EAST, PROCEED ON N12 AND TURN LEFT INTO XAVIER ROAD, TURN RIGHT INTO RIFLE RANGE ROAD, PROCEED STRAIGHT INTO VERONA STREET, TURN LEFT INTO SOUTHERN ROAD, TURN LEFT INTO LINROY STREET, TURN RIGHT KLIPRIVIER STREET, PROCEED AND ENTER STEELDALE TAXI RANK. OFFLOAD AND LOAD.

RETURN USING SAME ROUTE

7.1.1.1 BARAGWANATH MAIN TAXI RANK (JOHANNESBURG) (Origin), JOHANNESBURG NOORD STREET TEMPORARY ALLOCATED TAXI RANK (Destination) - GPCOJ(BCTOA)0604.A1(1001GE1001ND00119251)FROM BARAGWANATH TAXI RANK, LOAD, TURN LEFT INTO OLD POTCHEFSTROOM ROAD, TURN LEFT INTO N1 NORTH, PROCEED AND JOIN N12 EAST, PROCEED AND TURN LEFT INTO XAVIER STREET, PROCEED STRAIGHT INTO CROWNWOOD ROAD, TURN RIGHT INTO NORTHAN PARK HIGHWAY ROAD, PROCEED STRAIGHT INTO ALAMEIN ROAD, TURN LEFT INTO LANDSBOROUGH STREET, PROCEED STRAIGHT, TURN LEFT INTO WEBB STREET, TURN LEFT INTO BEUMONT STREET, ALTERNATIVELY KLIPRIVIER STREET, TURN RIGHT INTO BOOYSENS ROAD, PROCEED STRAIGHT INTO SAUER STREET, TURN RIGHT INTO BREE STREET, TURN LEFT INTO TWIST STREET, TURN LEFT INTO PLEIN STREET, TURN RIGHT INTO WANDERERS STREET, PROCEED AND ENTER RANK AT CNR WANDERERS AND NOORD STREETS.

RETURN ROUTE:

FROM NOORD STREET TAXI RANK, LOAD, TURN RIGHT INTO TWIST STREET, TURN RIGHT INTO MOOI STREET, TURN RIGHT INTO JEPPE STREET, PROCEED TURN RIGHT INTO SIMMONS STREET, TURN RIGHT INTO WEBBER STREET, TURN LEFT INTO BOOYSEN ROAD, PROCEED STRAIGHT, TURN LEFT INTO WEBB STREET, TURN RIGHT INTO CROWNWOOD ROAD, PROCEED INTO SHAKESPEARE STREET, PROCEED INTO NORTHAN PARKWAY, TURN RIGHT INTO RIFLE RANGE ROAD, TURN RIGHT INTO COLOMBINE AVENUE, PROCEED STRAIGHT INTO POTCHEFSTROOM ROAD, PROCEED AND TURN RIGHT INTO BARAGWANATH TAXI RANK. DROP OFF AND LOAD.

7.1.1.1 BARAGWANATH MAIN TAXI RANK (JOHANNESBURG) (Origin), ORANGE FARM TAXI RANK (Destination) -GPCOJ(BCTOA)0624.A1(1001GE1001YY00119252)FROM BARAGWANATH TAXI RANK, LOAD, TURN RIGHT INTO OLD POTCHESTROOM ROAD, TURN LEFT INTO DYNAMO STREET, PROCEED INTO EAST STREET, TURN LEFT INTO GOLDEN HIGHWAY, TURN RIGHT ONRAMP INTO N12 FREEWAY, PROCEED AND TURN LEFT OFFRAMP INTO GRASMERE TOLL PLAZA, TURN LEFT INTO R551, TURN RIGHT INTO GRASMERE ROAD, TURN LEFT INTO GOLDEN HIGHWAY, PROCEED AND TURN LEFT INTO LINK ROAD, TURN LEFT INTO ORANGE FARM TAXI RANK, OFFLOAD AND LOAD.

RETURN USING THE SAME ROUTE

7.1.1.2 BARAGWANATH MAIN TAXI RANK (JOHANNESBURG) (Origin), NEW MARKET RACE COURSE TAXI RANK (Destination) - GPCOJ(BCTOA)0625.A1(1001GE1001YZ00119253)FROM BARAGWANATH TAXI, LOAD, TURN LEFT INTO OLD POTCHEFSTROOM ROAD, PROCEED AND TURN LEFT INTO N1 NORTH, PROCEED INTO N12 EAST,TURN LEFT OFFRAMP INTO VOORTREKKER ROAD, RIGHT INTO RING ROAD, PROCEED INTO WEST HEIDELBURG ROAD, TURN LEFT AND ENTER NEW MARKET RACE COURSE TAXI RANK

RETURN USING THE SAME ROUTE.

- 7.1.1.2 BARAGWANATH HOSPITAL MAIN TAXI RANK (Origin), VAAL RACE COURSE TAXI RANK (Destination) -GPCOJ(BCTOA)0626(1001S31001Z010119281)FROM BARAGWANATH TAXI RANK, LOAD, TURN LEFT INTO OLD POTCHEFSTROOM ROAD, PROCEED INTO COLUMBINE AVENUE, TURN RIGHT INTO M1 SOUTH, PROCEED INTO R82, PROCEED INTO R26, PROCEED INTO OLD JOHANNESBURG ROAD, TURN LEFT INTO DE VILLIERS ROAD, TURN LEFT INTO HETZOG STREET, TURN RIGHT INTO MARIO MILAN ROAD, TURN LEFT INTO VICTORIA ROAD, TURN RIGHT INTO ASCOT STREET, PROCEED STRAIGHT INTO VAAL RACE COURSE TAXI RANK, OFFLOAD AND LOAD. RETURN USING THE SAME ROUTE
- 7.1.1.2 BARAGWANATH MAIN TAXI RANK (JOHANNESBURG) (Origin), VAAL RACE COURSE TAXI RANK (Destination) -GPCOJ(BCTOA)0626.A1(1001GE1001Z010119282)FROM BARAGWANATH TAXI RANK, LOAD, TURN LEFT INTO OLD POTCHEFSTROOM ROAD, PROCEED INTO COLUMBINE AVENUE, TURN RIGHT INTO M1 SOUTH, PROCEED INTO R82, PROCEED INTO R26, PROCEED INTO OLD JOHANNESBURG ROAD, PROCEED INTO UNION ROAD, PROCEED AND TURN LEFT INTO VOORTREKKER ROAD, TURN LEFT INTO R59, TURN LEFT INTO ASCOT ROAD, TURN RIGHT INTO VAAL RACE COURSE TAXI RANK, OFFLOAD AND LOAD.

RETURN USING THE SAME ROUTE

7.1.1.2 BARAGWANATH MAIN TAXI RANK (JOHANNESBURG) (Origin), HILLBROW TAXI RANK (Destination) -GPCOJ(BCTOA)0627(1001GE1001Z100119283)0627 FROM BARAGWANATH TAXI RANK, LOAD, TURN LEFT INTO OLD POTCHEFSTROOM ROAD, TURN LEFT INTO M1 NORTH, PROCEED AND TURN LEFT OFFRAMP INTO SMIT STREET, TURN RIGHT INTO JORISEN STREET, PROCEED AND TURN LEFT INTO LOVEDAY STREET, PROCEED INTO HOOFD STREET, TURN RIGHT INTO KOTZ STREET, PROCEED INTO PRETORIA STREET, TURN RIGHT INTO CLAIM STREET, TURN RIGHT INTO ESSELEN STREET, DROP OFF AND LOAD,

RETURN ROUTE:

FROM C/O ESSELEN AND TWIST STREET, LOAD, PROCEED AND TURN LEFT INTO EDITH CARVELL STREET, TURN RIGHT INTO WOLMARANS STREET, ONRAMP INTO N1 SOUTH, PROCEED INTO N12 WEST, OFFRAMP INTO OLD POTCHESTROOM ROAD, PROCEED AND TURN RIGHT INTO BARAGWANATH TAXI RANK, OFFLOAD AND LOAD.

7.1.1.2 Naturena Ext 26 (Naturena Ext 26) (Origin), JOHANNESBURG JACK MINCER TAXI RANK (Destination) -GPCOJ(BCTOA)0628(10007X1001KS00119284)0628 FROM SUGAR BUSH STREET, TURN LEFT INTO VISIT STREET, PROCEED AND TURN LEFT INTO HAMILTON STREET, PROCEED STRAIGHT AND TURN LEFT HEFFER STREET, TURN RIGHT INTO OLD GOLDEN HIGHWAY, PROCEED AND ONRAMP INTO N1 NORTH, TURN OFFRAMP LEFT INTO XAVIER ROAD, PROCEED STRAIGHT INTO CROWNWOOD ROAD, TURN RIGHT INTO

NORTHAN PARK HIGHWAY ROAD, PROCEED STRAIGHT INTO ALAMEIN ROAD, TURN LEFT INTO LANDSBOROUGH STREET, TURN RIGHT INTO BOOYSENS ROAD, PROCEED STRAIGHT INTO SAUER STREET, TURN RIGHT INTO BREE STREET, TURN LEFT INTO TWIST STREET, TURN LEFT INTO PLEIN STREET, TURN RIGHT INTO WANDERERS STREET, PROCEED AND ENTER RANK AT CNR WANDERERS AND NOORD STREET. RETURN ROUTE:

FROM NOORD STREET TAXI RANK, LOAD, TURN RIGHT INTO TWIST STREET, TURN LEFT INTO WOLMARANS STREET, PROCEED STRAIGHT INTO VILJOEN STREET, PROCEED STRAIGHT INTO SMIT STREET, TURN RIGHT INTO M1 SOUTH, OFFRAMP INTO XAVIER ROAD, TURN RIGHT INTO RING ROAD, TURN RIGHT INTO SHAKESPEARE AVENUE, PROCEED INTO SWARTGOUD STREET, PROCEED INTO ENDWELL STREET, TURN RIGHT INTO ENDYMION STREET, PROCEED INTO FELLON STREET, PROCEED INTO ROYAL STREET, TURN RIGHT INTO COLUMBINE AVENUE, TURN LEFT INTO MAIN STREET, TURN RIGHT INTO COLUMBINE AVENUE, TURN LEFT INTO MAIN STREET, TURN RIGHT INTO FLORA STREET, TURN RIGHT INTO JAN DE NUICKER STREET, TURN RIGHT INTO MALTA ROAD, PROCEED INTO FLORA STREET, PROCEED AND TURN LEFT INTO BEN STREET, PROCEED AND LEFT INTO VISIT STREET, AND ENTER SUGAR BUSH TAXI RANK, OFFLOAD AND LOAD.

7.1.1.2 BARAGWANATH MAIN TAXI RANK (JOHANNESBURG) (Origin), FREEDOM PARK TAXI RANK (Destination) -GPCOJ(BCTOA)0629(1001GE10021V00119285)0629 FROM BARAGWANATH TAXI RANK, LOAD, TURN RIGHT INTO OLD POTCHESTROOM ROAD, TURN LEFT INTO DYNAMO STREET, PROCEED INTO EAST STREET, PASS GOLDEN HIGHWAY, TURN RIGHT INTO OLD GOLDEN HIGHWAY, TURN LEFT INTO UNKNOWN STREET, PROCEED AND ENTER SIYAYA TAXI RANK, OFFLOAD AND LOAD.

RETURN ROUTE:

FROM SIYAYA TAXI RANK, LOAD, TURN LEFT INTO OLD GOLDEN HIGHWAY, TURN RIGHT INTO GOLDEN HIGHWAY, TURN LEFT INTO EAST STREET, PROCEED AND TURN RIGHT INTO DYNAMO, TURN RIGHT INTO OLD POTCHESTROOM ROAD, PROCEED AND TURN RIGHT INTO BARAGWANATH TAXI RANK, OFFLOAD AND LOAD.

7.1.1.2 FREEDOM PARK TAXI RANK (Origin), JOHANNESBURG JACK MINCER TAXI RANK (Destination) -GPCOJ(BCTOA)0630(10021V1001KS00119286)0630 FROM SIYAYA TAXI RANK, LOAD, TURN RIGHT INTO OLD GOLDEN HIGHWAY, PROCEED INTO N1 NORTH, PROCEED AND JOIN N12 EAST, PROCEED AND TURN LEFT INTO XAVIER STREET, PROCEED STRAIGHT INTO CROWNWOOD ROAD, TURN RIGHT INTO NORTHAN PARK HIGHWAY ROAD, PROCEED STRAIGHT INTO ALAMEIN ROAD, TURN LEFT INTO LANDSBOROUGH STREET, TURN RIGHT INTO BOOYSENS ROAD, PROCEED STRAIGHT INTO SAUER STREET, TURN RIGHT INTO BREE STREET, TURN LEFT INTO TWIST STREET, TURN LEFT INTO PLEIN STREET, TURN RIGHT INTO WANDERERS STREET, PROCEED AND ENTER RANK AT CNR WANDERERS AND NOORD STREETS.

RETURN ROUTE:

PARK CENTRAL TAXI RANK, LOAD, PROCEED SINTO PLEIN STREET, TURN RIGHT INTO MOOI STREET, PROCEED AND ONRAMP INTO M1 SOUTH, PROCEED AND OFFRAMP INTO GOLDEN HIGHWAY, TURN LEFT INTO CORNER EAST AND GOLDEN HIGHWAY, PROCEED AND ENTER OLD GOLDEN HIGHWAY AND PROCEED AND ENTER SIYAYA TAXI RANK.OFFLOAD AND LOAD.

7.1.1.2 Orlando East (Diepkloof / Meadowlands) (Origin), SOUTHGATE SHOPPING CENTER TAXI RANK (Destination) -GPCOJ(BCTOA)0631(12059710022700119287)FROM ORLANDO TAXI RANK, LOAD, PROCEED INTO MASUPHA STREET, PROCEED INTO BEN NAUDE STREET, PROCEED INTO RAND SHOW ROAD, TURN RIGHT INTO AERODROME ROAD, PROCEED AND TURN LEFT INTO SOUTH GATE STREET, TURN RIGHT INTO SOUTHGATE STREET, PROCEED AND ENTER SOUTHGATE SHOPPING MALL TAXI RANK, OFFLOAD AND LOAD.

RETURN ROUTE:

FROM SOUTHGATE SHOPPING MALL TAXI RANK, LOAD, TURN LEFT SOUTHGATE STREET, TURN RIGHT INTO AERODROME ROAD, TURN LEFT INTO RAND SHOW, PROCEED STRAIGHT INTO BEN NAUDE, TURN RIGHT INTO MARTHINUS SMUTS STREET, TURN LEFT INTO BEN CUYLER STREET, LEFT INTO IMMINK DRIVE, TURN RIGHT INTO BEN NAUDE STREET, TURN LEFT INTO JAN KLEPEN STREET, TURN RIGHT INTO MOSHOESHOE STREET, TURN LEFT NTO SENAOANE STREET, TURN RIGHT INTO NKOM'IYAHLABA STREET, PROCEED INTO SENAOANE STREET, TURN LEFT INTO SOFASONKE STREET, TURN LEFT INTO MOSAKA STREET, TURN RIGHT INTO MASUPHA STREET, TURN LEFT INTO SOFASONKE STREET, PROCEED INTO ORLANDO TAXI RANK, DROP OFF AND LOAD.

7.1.1.2 BARAGWANATH MAIN TAXI RANK (JOHANNESBURG) (Origin), COMMERCE - RAND SHOW (Destination) -GPCOJ(BCTOA)0632(1001GE1A3KXE00119290)0632 FROM BARAGWANATH TAXI RANK, LOAD, TURN LEFT INTO OLD POTCHEFSTROOM ROAD, TURN LEFT INTO ZIWAYO STREET, TURN RIGHT INTO SMAEL STREET, PROCEED AND TURN LEFT INTO MARTHINUS SMUTS DRIVE, TURN RIGHT INTO BEN NAUDE STREET, PROCEED INTO RAND SHOW ROAD, TURN LEFT INTO EXHIBITION ROAD, PROCEED INTO BOOYSENS RESERVE ROAD, TURN RIGHT INTO NASREC ROAD, TURN RIGHT INTO RAND SHOW ROAD, TURN LEFT INTO COMMERCE ROAD, DROP OFF AND LOAD,

RETURN ROUTE: PROCEED INTO HURRICANE STREET, TURN RIGHT INTO GLADIATOR STREET, TURN LEFT

INTO RANDSHOW ROAD, PROCEED ON SAME ROUTE BACK TO BARAGWANATH HOSPITAL TAXI RANK.

- 7.1.1.2 Soweto Other (Diepkloof / Meadowlands) (Origin), Johannesburg Other (Johannesburg South) (Destination) -GPCOJ(BCTOA)0615A1(12058V12059J00204401)CHAKANE TAXI RANK, CROSS OVER NICHOLAS STR TO JOIN TEMA STR WHICH CHANGES TO MANDLALA STR, PICK-UP AND OFF-LOAD ALONG THE ROAD, PROCEED STRAIGHT TO TURN LEFT INTO TSOLO STR, THEN LEFT INTO KINGSLEY SITHOLE STR, PICK-UP AND OFF-LOAD ALONG THE ROAD, PROCEED STRAIGHT TO CROSS OVER BASIL ZUMA STR, PROCEED STRAIGHT WITH KINGSLEY SITHOLE, TURN RIGHT INTO NICHOLAS STR, LEFT INTO CHRIS HANI ROAD, PROCEED AND TURN LEFT TO JOIN N1/N12, PROCEED TO JOIN M1 NORTH, OFF-RAMP AT BOOYSENS ROAD, PROCEED TO JOIN SAUER STR, TURN RIGHT INTO PRITCHARD STR, THEN LEFT INTO END STR, LEFT INTO JEEPE STR, THEN RIGHT INTO TROYE STR, PROCEED INTO TWIST STR, AND ENTER THE JACK-MINCER TAXI RANK. LOAD AND RETURN BACK THE SAME.
- 7.1.1.3 JOHANNESBURG JACK MINCER TAXI RANK (Origin), MOTSWALEDI BARAGWANATH TAXI RANK (Destination) -GPCOJ(BCTOA)0620.A1(1001KS1001YV00056481)FROM JOHANNESBURG JACK MINCER TAXI RANK, LOAD, PROCEED INTO EDITH CARVELL STREET, TURN LEFT INTO BREE STREET, TURN RIGHT INTO MOOI STREET, TURN RIGHT INTO M2 WEST, PROCEED AND JOIN M1 SOUTH PROCEED AND JOIN N12 WEST, PROCEED AND JOIN GOLDEN HIGHWAY (R553), TURN RIGHT INTO OLD POTCHEFSTROOM ROAD, PROCEED INTO MOTSWALEDI TAXI RANK, (CNR DYNAMO STREET AND POTCHEFSTROOM ROAD), DROP OFF AND LOAD.

RETURN USING SAME ROUTE

- 7.1.1.3 JOHANNESBURG JACK MINCER TAXI RANK (Origin), MOTSWALEDI BARAGWANATH TAXI RANK (Destination) -GPCOJ(BCTOA)0620(1001KS1001YV00056480)FROM JOHANNESBURG JACK MINCER TAXI RANK, LOAD, PROCEED INTO EDITH CARVELL STREET, TURN LEFT INTO BREE STREET, TURN LEFT INTO TWIST STREET, TURN LEFT INTO WOLMARANS STREET, PROCEED INTO VILJOEN STREET, PROCEED INTO SMIT STREET, TURN RIGHT INTO M1 SOUTH, PROCEED INTO N12 WEST, PROCEED INTO GOLDEN HIGHWAY, TURN RIGHT INTO EAST STREET, PROCEED INTO DYNAMO STREET, PROCEED INTO MOTSWALEDI TAXI RANK, (CNR DYNAMO STREET AND POTCHEFSTROOM ROAD), DROP OFF AND LOAD.
- 7.1.1.3 BARAGWANATH MAIN TAXI RANK (JOHANNESBURG) (Origin), EVATON MASENKENG TAXI RANK (Destination) -GPCOJ(BCTOA)0619(1001GE1001YU10056479)FROM BARAGWANATH TAXI RANK , LOAD, TURN RIGHT INTO OLD POTCHEFSTROOM ROAD, TURN LEFT INTO DYNAMO STREET, PROCEED INTO MATHEWS STREET,PROCEED INTO SHERFIELD ROAD, PROCEED AND TURN LEFT INTO UNION AVENUE, TURN RIGHT INTO GOLDEN HIGHWAY, PROCEED AND TURN LEFT INTO EASTON ROAD, TURN RIGHT INTO LOMBARD MBATHA STREET, TURN LEFT INTO ADAMS ROAD, TURN RIGHT INTO TOGO, PROCEED INTO BHENGU STREET, TURN RIGHT INTO SEBE STREET, PROCEED TO EVATON MASENKENG TAXI RANK, (CNR SEBE AND VILAKAZI STREET)

RETURN ROUTE

FROM EVATON MASENKENG TAXI RANK, LOAD, PROCEED INTO VILAKAZI STREET, TURN RIGHT INTO SELBOURNE STREE, PROCEED INTO HEATH STREET, TURN LEFT INTO OLD GOLDEN HIGHWAY, TURN LEFT INTO UNION, TURN RIGHT INTO MAKAY ROAD, TURN LEFT INTO DONA ROAD, TURN RIGHT INTO STIRLING ROAD, TURN LEFT INTO EASTON ROAD, TURN RIGHT INTO GOLDEN HIGHWAY (R553), PROCEED AND TURN LEFT INTO EASTON STREET, TURN RIGHT INTO DYNAMO STREET, TURN RIGHT INTO OLD POTCHEFSTROOM ROAD, PROCEED AND TURN LEFT INTO BARAGWANATH TAXI RANK, DROP OFF AND LOAD.

7.1.1.3 BARAGWANATH MAIN TAXI RANK (JOHANNESBURG) (Origin), THE GLEN MALL TAXI RANK (Destination) -GPCOJ(BCTOA)0618.A1(1001GE1001YT00056478)FROM BARAGWANATH TAXI RANK, LOAD, TURN LEFT INTO OLD POTCHEFSTROOM ROAD, TURN LEFT INTO N12 EAST, PROCEED AND TURN LEFT INTO COMARO STREET, TURN LEFT INTO BOUNDARY LANE, PROCEED INTO ORPEN ROAD, PROCEED TO THE GLEN MALL TAXI RANK. DROP OFF AND LOAD.

RETURN USING SAME ROUTE

7.1.1.3 BARAGWANATH MAIN TAXI RANK (JOHANNESBURG) (Origin), THE GLEN MALL TAXI RANK (Destination) -GPCOJ(BCTOA)0618(1001GE1001YT00056477)FROM BARAGWANATH TAXI RANK, LOAD, TURN LEFT INTO OLD POTCHEFSTROOM ROAD, PROCEED INTO COLUMBINE AVENUE, TURN LEFT INTO RIFLE RANGE ROAD, PROCEED AND TURN RIGHT INTO XAVIER STREET, TURN LEFT INTO N12 EAST, PROCEED AND TURN LEFT INTO COMARO STREET, TURN LEFT INTO BOUNDARY LANE, PROCEED INTO ORPEN ROAD, PROCEED TO THE GLEN MALL TAXI RANK, DROP OFF AND LOAD.

RETURN ROUTE:

FROM THE GLEN MALL TAXI RANK, LOAD, PROCEED INTO BOUNDARY ROAD, PROCEED INTO ORPEN ROAD, PROCEED INTO AMANDA STREET, TURN LEFT INTO RIFLE RANGE ROAD, TURN RIGHT INTO COLUMBINE

ROAD, PROCEED INTO OLD POTCHEFSTROOM ROAD, PROCEED AND TURN RIGHT INTO BARAGWANATH TAXI RANK. DROP OFF AND LOAD.

7.1.1.3 DIEPKLOOF TAXI RANK (Origin), BRAAMFONTEIN TAXI RANK (Destination) -

GPCOJ(BCTOA)0617.A1(1001YM1001YL00056476)FROM DIEPKLOOF EXTENSION TAXI RANK, LOAD, PROCEED INTO BEN NAUDE STREET, PROCEED INTO RAND SHOW ROAD, TURN RIGHT INTO NASREC ROAD, TURN LEFT INTO M1 NORTH FREEWAY, PROCEED INTO M2 FREEWAY, PROCEED INTO M1 NORTH PROCEED AND TURN LEFT INTO SMIT STREET, TURN LEFT INTO STATION STREET, TURN RIGHT INTO SMIT SERVICE ROAD, TURN LEFT INTO BERTHA ROAD, TURN RIGHT INTO JUTA STREET, TURN LEFT INTO DE BEER STREET, PROCEED TO BRAAMFONTEIN TAXI RANK, (CNR JORISSEN AND DE BEER STREET), DROP OFF AND LOAD.

RETURN:

FROM BRAAMFONTEIN TAXI RANK, LOAD, PROCEED INTO DE BEER STREET, TURN RIGHT INTO DE KORTE STREET, TURN LEFT INTO HENRI STREET, TURN RIGHT INTO SMIT STREET, TURN RIGHT INTO M1 SOUTH ONRAMP, PROCEED WITH M1 AND TURN RIGHT INTO NASREC ROAD, TURN LEFT INTO ADCOCK INGRAM ROAD, TURN RIGHT INTO AERODROME ROAD, TURN LEFT INTO RAND SHOW ROAD, PROCEED INTO BEN NAUDE STREET, PROCEED AND ENTER DIEPKLOOF EXT. TAXI RANK (CNR BEN NAUDE AND MARTHINUS SMUTS STREET), DROP OFF AND LOAD.

7.1.1.3 DIEPKLOOF TAXI RANK (Origin), BRAAMFONTEIN TAXI RANK (Destination) -GPCOJ(BCTOA)0617(1001GE1001YL00056475)FROM DIEPKLOOF EXTENSION TAXI RANK, LOAD, PROCEED INTO BEN NAUDE STREET, PROCEED INTO RAND SHOW ROAD, TURN RIGHT INTO AERODROME ROAD, TURN LEFT INTO ADCOCK INGRAM ROAD, TURNLEFT INTO M1 NORTH FREEWAY, PROCEED INTO M2 FREEWAY, PROCEED INTO M1 NORTH PROCEED AND TURN LEFT INTO SMIT STREET, TURN LEFT INTO EENDRACHT STREET, TURN RIGHT INTO JORISSEN STREET, PROCEED TO BRAAMFONTEIN TAXI RANK, (CNR JORISSEN AND DE BEER STREET.)

RETURN:

FROM BRAAMFONTEIN TAXI RANK, LOAD, PROCEED INTO DE BEER STREET, TURN RIGHT INTO DE KORTE STREET, TURN LEFT INTO HENRI STREET, TURN RIGHT INTO SMIT STREET, TURN RIGHT INTO M1 SOUTH ONRAMP, PROCEED WITH M1 AND TURN RIGHT INTO NASREC ROAD, TURN LEFT INTO ADCOCK INGRAM ROAD, TURN RIGHT INTO AERODROME ROAD, TURN LEFT INTO RAND SHOW ROAD, PROCEED INTO BEN NAUDE STREET, PROCEED AND ENTER DIEPKLOOF EXT. TAXI RANK (CNR BEN NAUDE AND MARTHINUS SMUTS STREET), DROP OFF AND LOAD.

7.1.1.3 BARAGWANATH MAIN TAXI RANK (JOHANNESBURG) (Origin), NATURENA TAXI RANK (Destination) -GPCOJ(BCTOA)0616.A1(1001GE1001YS00056474)FROM BARAGWANATH TAXI RANK, LOAD, TURN LEFT INTO OLD POTCHEFSTROOM ROAD, TURN RIGHT INTO GOLDEN HIGHWAY, TURN LEFT INTO MAIN ROAD, TURN RIGHT INTO FLORA STREET, TURN RIGHT INTOJ AN DE NECKER AVENUE, TURN LEFT INTO MALTA ROAD, TURN LEFT INTO NATUUR AVENUE, TURN RIGHT INTO VESTING LINK, PROCEED INTO NATURENA TAXI RANK. DROP OFF AND LOAD.

RETURN USING SAME ROUTE:

7.1.1.3 BARAGWANATH MAIN TAXI RANK (JOHANNESBURG) (Origin), NATURENA TAXI RANK (Destination) -GPCOJ(BCTOA)0616(1001GE1001YS00056473)FROM BARAGWANATH TAXI RANK, LOAD, TURN LEFT INTO OLD POTCHEFSTROOM ROAD, TURN RIGHT INTO GOLDEN HIGHWAY, TURN LEFT INTO MAIN ROAD, TURN RIGHT INTO FLORA STREET, TURN RIGHT INTO JAN DE NECKER AVENUE, TURN LEFT INTO MALTA ROAD, TURN RIGHT INTO HEFER STREET, TURN LEFT INTO NICOL AVENUE, TURN RIGHT INTO HEFER STREET, PROCEED AND ENTER NATURENA JOHANNEBSURG PRISON TAXI RANK, DROP OFF AND LOAD.

RETURN USING SAME ROUTE:

7.1.1.3 Orlando East (Diepkloof / Meadowlands) (Origin), JOHANNESBURG JACK MINCER TAXI RANK (Destination) -GPCOJ(BCTOA)0615.A2(1001GE1001YI00056472)FROM ORLANDO TAXI RANK, LOAD, PROCEED INTO MASUPHA STREET, PROCEED INTO BEN NAUDE STREET, PROCEED INTO RAND SHOW ROAD, TURN RIGHT INTO AERODROME ROAD, TURN LEFT INTO ADCOCK INGRAM ROAD, PROCEED INTO M1 NORTH, PROCEED ON M1 AND TURN LEFT INTO CROWNWOOD ROAD, TURN RIGHT INTO NORTHEN PARKWAY STREET, PROCEED INTO ALAMEIN ROAD, TURN LEFT INTO LANDSBOROUGH STREET, TURN RIGHT INTO BOOYSENS ROAD, PROCEED INTO SAUER STREET, TURN RIGHT INTO BREE STREET, TURN LEFT INTO TWIST STREET, PROCEED AND ENTER JACK MINCER TAXI RANK. DROP OFF AND LOAD

RETURN:

FROM JACK MINCER TAXI RANK, LOAD, PROCEED INTO TWIST STREET, TURN LEFT INTO WOLMARANS STREET, PROCEED INTO VILJOEN STREET, PROCEED INTO SMIT STREET, TURN RIGHT INTO M1 SOUTH

FREEWAY, PROCEED AND TURN RIGHT INTO NASREC ROAD, TURN LEFT INTO RAND SHOW ROAD, PROCEED INTO BEN NAUDE STREET, PROCEED INTO MASUPHA STREET, PROCEED AND ENTER ORLANDO EAST WHITE CHURCH TAXI RANK.

7.1.1.4 Orlando East (Diepkloof / Meadowlands) (Origin), JOHANNESBURG JACK MINCER TAXI RANK (Destination) -GPCOJ(BCTOA)0615(1001GE1001YI00056470)FROM ORLANDO EAST WHITE CHURCH TAXI RANK, LOAD, PROCEED INTO SOFASONKE STREET, PROCEED INTO MASUPHA STREET, TURN LEFT INTO MASAKA STREET, PROCEED AND TURN RIGHT INTO SOFASONKE STREET, TURN RIGHT INTO SENAOANE STREET, PROCEED INTO NKOM'IYAHLABA STREET, TURN LEFT INTO SENAOANE STREET, TURN LEFT INTO MOSHOESHOE STREET, TURN RIGHT INTO SOWETO HIGHWAY, PROCEED INTO OPHIR- BOOYSENS STREET, PROCEED INTO KIMBERLEY-BOOYSENS, PROCEED INTO EARP STREET, PROCEED INTO WEBBER STREET, PROCEED INTO WESTEX STREET, TURN RIGHT INTO TRUMP STREET, PROCEED INTO WEBT STREET, TURN RIGHT INTO BREE STREET, TURN LEFT INTO TWIST STREET, PROCEED INTO JACK MINCER TAXI RANK, DROP OFF AND LOAD.

RETURN:

FROM JOHANNESBURG JACK MINCER TAXI RANK, LOAD, PROCEED INTO TWIST STREET, TURN RIGHT INTO DE VILLIERS STREET, TURN RIGHT INTO CLAIM STREET, PROCEED INTO MOOI STREET, TURN RIGHT INTO JEPPE STREET, TURN LEFT INTO WEST STREET, PROCEED INTO USSHER STREET, TURN RIGHT INTO TRUMP STREET, TURN LEFT INTO WESTEX STREET, PROCEED INTO WEBBER STREET, PROCEED INTO ARP STREET, TURN RIGHT INTO OPHIR BOOYSES STREET, PROCEED INTO SOWETO HIGHWAY, TURN LEFT INTO MOSHOE STREET, TURN RIGHT INTO SENAOANE STREET, TURN RIGHT INTO SOFASONKE STREET, TURN RIGHT INTO MOSAKA STREET, TURN RIGHT INTO MASUPHA STREET, TURN LEFT INTO SOFASONKE STREET, PROCEED INTO MOSAKA STREET, TURN RIGHT INTO MASUPHA STREET, TURN LEFT INTO SOFASONKE STREET, PROCEED INTO ORLANDO TAXI RANK, DROP OFF AND LOAD.

7.1.1.4 BARAGWANATH MAIN TAXI RANK (JOHANNESBURG) (Origin), ALBERTON PICK 'N PAY SHOPPING CENTRE (Destination) - GPCOJ(BCTOA)0614.A1(1000851001YR10056469) FROM BARAGWANANTH TAXI RANK, LOAD, TURN LEFT INTO OLD POTCHEFSTROOM ROAD, TURN LEFT INTO N1 ONRAMP, PROCEED INTO N12, PROCEED AND TURN LEFT INTO R59, PROCEED AND TURN RIGHT INTO SOUTH RAND ROAD, TURN RIGHT INTO HEIDELBERG ROAD, PROCEED AND TURN LEFT INTO VOORTREKKER ROAD, TURN LEFT INTO SAINT AUSTELL STREET, PROCEE INTO RING EAST ROAD, TURN LEFT INTO VOORTREKKER ROAD, PROCEED INTO HEIDELBERG ROAD, TURN RIGHT INTO ASCOT ROAD, PROCEED TO ALBERTON PICK N' PAY, DROP OFF AND LOAD

RETURN USING SAME ROUTE

7.1.1.4 BARAGWANATH MAIN TAXI RANK (JOHANNESBURG) (Origin), ALBERTON PICK 'N PAY SHOPPING CENTRE (Destination) - GPCOJ(BCTOA)0614(1001GE1001YR10056468)FROM BARAGWANANTH TAXI RANK, LOAD, TURN LEFT INTO OLD POTCHEFSTROOM ROAD, TURN LEFT INTO N1 ONRAMP, PROCEED INTO N12, PROCEED AND TURN LEFT INTO VOORTREKKER ROAD, TURN LEFT INTO SAINT AUSTELL STREET, PROCEED INTO RING EAST ROAD, TURN LEFT INTO VOORTREKKER ROAD, PROCEED INTO HEIDELBERG ROAD, TURN RIGHT INTO ASCOT ROAD, PROCEED TO ALBERTON PICK N' PAY, DROP OFF AND LOAD.

RETURN USING SAME ROUTE

7.1.1.4 DIEPKLOOF TAXI RANK (Origin), JOHANNESBURG JACK MINCER TAXI RANK (Destination) -GPCOJ(BCTOA)0613.A1(1001GE1000FH00056466)FROM DIEPKLOOF EXTENSION TAXI RANK, LOAD, PROCEED INTO MARTHINUS SMUTS DRIVE, TURN RIGHT INTO SMAEL STREET, TURN LEFT INTO ZIWAYO STREET, TURN LEFT INTO OLD POTCHEFSTROOM ROAD, TURN LEFT INTO N1 ONRAMP, PROCEED INTO N12, PROCEED INTO M1 NORTH, PROCEED INTO BOOYSENS OFFRAMP, PROCEED INTO BOOYSENS ROAD, PROCEED INTO SAUER STREET, TURN RIGHT INTO BREE STREET, TURN LEFT INTO TWIST STREET, PROCEED AND ENTER JHB NOORD STREET TAXI RANK

(JACK MINCER TAXI RANK), DROP OFF AND LOAD.

RETURN:

FROM JOHANNESBURG JACK MINCER TAXI RANK, LOAD, TURN RIGHT INTO DE VILLIERS STREET, TURN RIGHT INTO CLAIM STREET, PROCEED INTO MOOI STREET, TURN RIGHT INTO JEPPE STREET, TURN LEFT INTO SIMMONDS STREET, TURN RIGHT INTO WEBBER STREET, TURN LEFT INTO BOOYSENS ROAD, TURN LEFT INTO KLIRIVIER ROAD, TURN LEFT INTO WEBB STREET, PROCEED INTO ALAMEIN STREET, PROCEED INTO NORTHWAY PARK ROAD, TURN LEFT INTO DORADO AVENUE, PROCEED INTO ALWEN WEST STREET, TURN LEFT INTO SHAKESPEARE AVENUE, TURN RIGHT INTO RIFLE RANGE ROAD, TURN RIGHT INTO NASREC ROAD, TURN LEFT INTO RAND SHOW ROAD, PROCEED INTO BEN NAUDE STREET, PROCEED ANTER DIEPKLOOF EXTENSION TAXI RANK (CNR BEN NAUDE AND MARTHUNUS SMUTS DRIVE), DROP OFF AND LOAD.

7.1.1.4 DIEPKLOOF TAXI RANK (Origin), JOHANNESBURG JACK MINCER TAXI RANK (Destination) -GPCOJ(BCTOA)0613(1001GE1000FH00056464)FROM DIEPKLOOF EXTENSION TAXI RANK, LOAD, PROCEED INTO BEN NAUDE STREET, PROCEED INTO RAND SHOW ROAD, TURN LEFT INTO NASREC ROAD, TURN LEFT INTO BOOYSENS RESERVE ROAD, PROCEED INTO FIFTH STREET, PROCEED AND TURN LEFT INTO MENTZ STREET, TURN RIGHT INTO OPHIR-BOOYSENS ROAD, TURN LEFT INTO OPHIR ROAD, PROCEED INTO KIMBERLEY-BOOYSEN ROAD, PROCEED INTO EARP STREET, PROCEED INTO WEBBER STREET, PROCEED INTO WESTEX STREET, TURN RIGHT INTO TRUMP STREET, TURN LEFT INTO NTEMI PILISO STREET, TURN RIGHT INTO BREE STREET, TURN LEFT INTO TWIST STREET, PROCEED AND ENTER JHB NOORD STREET TAXI RANK

(JACK MINCER TAXI RANK), DROP OFF AND LOAD.

RETURN:

FROM JOHANNESBURG JACK MINCER TAXI RANK, LOAD, TURN LEFT INTO WOLMARANS STREET, PROCEED INTO VILJOEN STREET, PROCEED INTO SMIT STREET, TURN RIGHT INTO M1 SOUTH, PROCCED INTO N12 FREEWAY, PROCEED AND TURN RIGHT INTO GOLDEN HIGHWAY, TURN RIGHT INTO ADCOCK INGRAM ROAD, TURN LEFT INTO NASREC ROAD, TURN LEFT INTO RAND SHOW ROAD, PROCEED INTO BEN NAUDE STREET, PROCCED AND ENTER DIEPKLOOF EXTENSION TAXI RANK (CNR BEN NAUDE AND MARTHUNUS SMUTS DRIVE), DROP OFF AND LOAD.

7.1.1.4 SOUTHGATE SHOPPING CENTER TAXI RANK (Origin), DIEPKLOOF TAXI RANK (Destination) -GPCOJ(BCTOA)0612.A1 (1001GE1001YM00056462) FROM SOUTHGATE MALL TAXI RANK, LOAD, TURN LEFT INTO SOUTHGATE ROAD, TURN RIGHT INTO AERODROME ROAD, TURN LEFT INTO RAND SHOW ROAD, PROCEED INTO BEN NAUDE STREET, TURN RIGHT INTO MARTHINUS SMUTS DRIVE, TURN LEFT INTO EBEN CUYLER DRIVE, TURN LEFT INTO IMMINK DRIVE, TURN LEFT INTO BEN NAUDE STREET, PROCEED DIEPKLOOF TAXI RANK (CNR BEN NAUDE AND MERTHINUS SMUTS DRIVE), DROP OFF AND LOAD

RETURN USING SAME ROUTE

7.1.1.4 SOUTHGATE SHOPPING CENTER TAXI RANK (Origin), DIEPKLOOF TAXI RANK (Destination) -GPCOJ(BCTOA)0612(1001GE1001YM00056460)FROM SOUTHGATE MALL TAXI RANK, LOAD, TURN RIGHT INTO RIFLE RANGE ROAD, TURN LEFT INTO NASREC ROAD, TURN LEFT INTO RAND SHOW ROAD, PROCEED INTO BEN NAUDE STREET, TURN RIGHT INTO MARTHINUS SMUTS DRIVE, TURN LEFT INTO EBEN CUYLER DRIVE, IMMINK DRIVE, TURN LEFT INTO BEN NAUDE STREET, PROCEED DIEPKLOOF TAXI RANK (CNR BEN NAUDE AND MERTHINUS SMUTS DRIVE), DROP OFF AND LOAD.

RETURN USING SAME ROUTE

7.1.1.4 BARAGWANATH MAIN TAXI RANK (JOHANNESBURG) (Origin), BRAAMFONTEIN INFORMAL TAXI RANK (Destination) - GPCOJ(BCTOA)0611.A1(1001GE1001YL00056459)FROM BARAGWANANTH TAXI RANK, LOAD, TURN LEFT INTO OLD POTCHEFSTROOM ROAD, TURN LEFT INTO GOLDEN HIGHWAY, PROCEED INTO M1, TURN LEFT INTO XAVIER ROAD, TURN RIGHT INTO MAIN REEF ROAD, PROCEED AND TURN LEFT INTO M2 FREEWAY EAST, PROCEED INTO M1 NORTH PROCEED AND TURN LEFT INTO SMIT STREET, TURN LEFT INTO EENDRACHT STREET, TURN RIGHT INTO JORISSEN STREET, TURN LEFT INTO SIMMONDS STEET, TURN LEFT INTO STIEMENS STREET, PROCEED TO TAXI RANK (CNR DE BEERS AND STIMENS STREET)

RETURN:

FROM BRAAMFONTEIN TAXI RANK, LOAD, TURN RIGHT INTO DE KORTE STREET, TURN LEFT INTO HENRI STREET, TURN RIGHT INTO SMIT STREET, TURN RIGHT INTO M1 SOUTH ONRAMP, PROCEED WITH M1 AND TURN LEFT INTO CROWNWOOD ROAD, TURN RIGHT INTO M1 FREEWAY, PROCEED INTO N12 SOUTH, PROCEED AND TURN LEFT INTO OLD POTCHEFSTROOM ROAD, PROCEED AND ENTER BARAGWANANTH TAXI RANK. DROP OFF AND LOAD.

ALTERNATIVE RETURN:

FROM CNR STIEMENS AND DE BEER STREET, LOAD, TURN LEFT INTO AMERSHOF STREET, TURN RIGHT INTO JAN SMUTS, PROCEED AND TURN LEFT INTO EMPIRE ROAD, ONRAMP INTO M1 SOUTH, PROCEED AND OFFRAMP INTO GOLDEN HIGHWAY, TURN LEFT INTO NASREC ROAD, TURN RIGHT INTO RIFLE RANGE ROAD, PROCEED AND TURN RIGHT INTO COLUMBINE ROAD, PROCEED INTO OLD POTCHESTOOM ROAD, TURN RIGHT INTO BARA TAXI RANK, OFFLOAD AND LOAD.

7.1.1.4 BARAGWANATH MAIN TAXI RANK (JOHANNESBURG) (Origin), BRAAMFONTEIN INFORMAL TAXI RANK (Destination) - GPCOJ(BCTOA)0611(1001GE1001YL00056457)FROM BARAGWANANTH TAXI RANK, LOAD, TURN LEFT INTO OLD POTCHEFSTROOM ROAD, TURN LEFT INTO GOLDEN HIGHWAY, PROCEED INTO M1 NORTH, PROCEED AND TURN LEFT INTO SMIT STREET, TURN LEFT INTO EENDRACHT STREET, TURN RIGHT INTO JORISSEN STREET, TURN LEFT INTO SIMMONDS STEET, TURN LEFT INTO STIEMENS STREET, PROCEED TO TAXI RANK (CNR DE BEERS AND STIMENS STREET)

RETURN USING SAME ROUTE

7.1.1.4 BARAGWANATH MAIN TAXI RANK (JOHANNESBURG) (Origin), JOHANNESBURG METRO MALL TAXI RANK (Destination) - GPCOJ(BCTOA)0610(1001GE1001RW00056456)FORM BARAGWANATH TAXI RANK, LOAD, TURN LEFT INTO OLD POTCHEFSTROOM ROAD, PROCEED AND TURN LEFT INTO N1 ONRAMP, PROCEED INTO N12, PROCEED INTO M1 NORTH, PROCEED LEFT INTO XAVIER ROAD, TURN RIGHT INTO CROWNWOOD ROAD, TURN LEFT INTO BENTLEY STREET, TURN LEFT INTO BENJAMIN STREET, TURN RIGHT INTO KIMBERLEY MANOR, PROCEED INTO KIMBERLY STREET, TURN RIGHT INTO ALAMEIN STREET. TURN LEFT INTO LANDSBOROUGH ROAD, TURN RIGHT INTO BOOYSENS ROAD, PROCEED INTO SAUER STREET, PROCEED AND ENTER JOHANNESBURG METRO MALL TAXI RANK (CNR SAUER AND PIM STREET), OFFLOAD AND LOAD.

RETURN ROUTE:

FROM JHB METRO MALL TAXI RANK, LOAD, TURN RIGHT INTO PIM STREET, PROCEED AND TURN RIGHT INTO SIMMONDS STREET, TURN RIGHT INTO WEBBER STREET, TURN LEFT INTO BOOYSENS STREET, TURN LEFT INTO BEAUMONT STREET, TURN RIGHT INTO WEBB STREET, PROCEED INTO ALAMEIN STREET, PROCEED INTO NORTHERN PARKWAY ROAD, TURN LEFT INTO CROWNWOOD ROAD, TURN RIGHT INTO RING ROAD, TURN RIGHT INTO BANGOR ROAD, TURN LEFT INTO KIMBERLEY ROAD, PROCEED INTO LONGFELLOW STREET, PROCEED INTO KEATS STREET, PROCEED INTO RIFLE RANGE ROAD, TURN RIGHT INTO SECOND AVENUE, TURN LEFT INTO SOUTHGATE ROAD, TURN LEFT INTO AERODROME ROAD, TURN RIGHT INTO OLD POTCHEFSTROOM ROAD, PROCEED AND TURN RIGHT INTO BARAGWANATH TAXI RANK, DROP OFF AND LOAD.

ALTERNATIVE RETURN ROUTE:

FROM JHB METRO MALL TAXI RANK, LOAD, TURN LEFT INTO PIM STREET, PROCEED AND TURN LEFT INTO WEST STREET, PROCEED INTO USSHER STREET, TURN RIGHT INTO TRUMP STREET, TURN LEFT INTO WESTEX STREET, PROCEED INTO EBBER STREET, PROCEED INTO EARP STREET, TURN RIGHT INTO OPHIR-BOOYSEN ROAD, TURN LEFT INTO MENTZ STREET, TURN RIGHT INTO BOOYSENS ROAD, PROCEED INTO KIMBERLEY ROAD, PROCEED AND TURN LEFT INTO M1 SOUTH ONRAMP, PROCEED INTO N12 SOUTH (WEST), PROCEED INTO N1, PROCEED AND TURN LEFT INTO SOWETO HIGHWAY, TURN LEFT INTO IMMINK DRIVE, PROCEED INTO BARAGWANATH TAXI RANK.

3) 2433, MOSIDI STREET, BEKKERSDAL, 1779

Gazette Number: GPGWR146 (07 Jun 2015)

GREATER WESTONARIA TRANSPORT SERVICES

- 1) AOGPGP0116827 2) S M GAREGAE 5409290683083 0
- 4) not available New OL
- 6)
- 7.1.) Proposed List of Routes
- 7.1.1.) Minibus taxi-type service 7.1.1.1. WESTONARIA MAIN TAXI RANK (DAVIES STREET) (Origin), CARLETONVILLE MAIN TAXI RANK (Destination) -GPWRDMGWTS0528(1000VO10000M10051617)FROM DAVIES STREET TAXI RANK, LOAD, PROCEED INTO
- ALLEN STREET, TURN RIGHT INTO BOTHA STREET, TURN LEFT INTO LIBANON GOLD MINE PRIVATE ROAD, THEN TURN RIGHT INTO N12 (JOHANNESBURG-POTCHEFSTROOM ROAD), THEN TURN RIGHT INTO R501 PROCEED PASS COROBRICK, DROP OFF, PROCEED TO EAST-DRIEFONTEIN ROAD, DROP OFF, PROCEED TO WEST-DRIEFONTEIN ROAD, DROP OFF, PROCEED TO FOUR WAY STOP, TURN INTO AGNEW STREET, PROCEED OVER RAILWAY LINE INTO AGATE STREET, PROCEED PASS ANNAN ROAD, THEN TURN INTO ONYX AVENUE, THEN TURN LEFT INTO CARLETONVILLE TAXI RANK, DROP OFF AND LOAD. AND BACK SAME ROUTE.

5) 1 x 13 (Seating)

- 7.1.1.2. WESTONARIA MAIN TAXI RANK (DAVIES STREET) (Origin), LIBANON MINE TAXI RANK (Destination) -GPWRDMGWTS0514(1000VO1001GZ00051614)FROM WESTONARIA DAVIES STREET TAXI RANK, LOAD, TURN LEFT INTO PRESIDENT STYN STREET, TURN RIGHT INTO BOTHA STREET WHICH JOINS BRIDGES STREET, THEN PROCEED STRAIGHT TO LIBANON MINE TAXI RANK. DROP OFF AND LOAD. AND RETURN THE SAME ROUTE
- 7.1.1.3. BEKKERSDAL MAIN TAXI RANK KHOMO-EA-HLABA (Origin), LEEUDOORN MINE TAXI RANK (Destination) -GPWRDMGWTS0511(1001H51001GY00051613)FROM BEKKERSDAL MAIN TAXI RANK, LOAD, TURN RIGHT INTO KHOMO-EA-HLABA STREET, PROCEED TO R28 ROAD, TURN LEFT INTO R28, THEN TURN RIGHT INTO N12, LEADING TO POTCHEFSTROOM, THEN TURN LEFT INTO A PRIVATE ROAD, DROP OFF AND LOAD, PROCEED PASS GLENHARVIE, THEN TURN RIGHT INTO A PRIVATE ROAD LEADING TO LEEUDORN MINE TAXI RANK DROP OFF AND LOAD AND RETURN THE SAME ROUTE.
- 7.1.1.4. BEKKERSDAL MAIN TAXI RANK KHOMO-EA-HLABA (Origin), POORTJIE MAIN TAXI RANK (Destination) -GPWRDMGWTS0516(1000141001H000050380)FROM BEKKERSDAL MAIN RANK KHOMO-EA-HLABA STREET, LOAD, TURN LEFT INTO R28, PROCEED PAST SIMUNYE SETTLEMENT, PROCEED PASS FOUR WAY STOP, PROCEED ALONG R28 TO ENGEN GARAGE, DROP OFF AND PICK UP, THEN PROCEED STRAIGHT ALONG A ROAD LEADING TO VEREENIGING THEN TURN LEFT INTO A ROAD LEADING TO POORTJIE TAXI RANK, DROP OFF AND LOAD AND RETURN THE SAME ROUTE.
- 7.1.1.5. WESTONARIA MAIN TAXI RANK (FORGES STREET) (Origin), RANDFONTEIN STATION MAIN TAXI RANK (Destination) - GPWRDMGWTS0501(1001GT1001G110050397)FROM WESTONARIA FORBES STREET MAIN TAXI RANK, LOAD, PROCEED INTO FORBES STREET, PROCEED INTO BOTHA STREET, PROCEED TO EDWARD STREET, PROCEED INTO R28, DROP-OFF AND LOAD NEXT TO SEGAETSHO ROAD, PROCEED TO NGQONYELA STREET, DROP -OFF AND PICK UP, PROCEED TO FOUR WAYS STOP, DROP OFF, PROCEED TO RANDFONTEIN MAIN REEF ROAD AND THEN TURN LEFT INTO TWEEDE STREET, TURN RIGHT INTO VILLAGE STREET, DROP OFF, PROCEED TO SUTHERLAND STREET, TURN RIGHT INTO RANDFONTEIN STATION MAIN TAXI RANK, DROP OFF AND LOAD. RETURN THE SAME ROUTE
- 7.1.1.6. BEKKERSDAL MAIN TAXI RANK KHOMO-EA-HLABA (Origin), MACHAENENG TAXI RANK (Destination) -GPWRDMGWTS0547(1000141001H800050395)FROM BEKKERSDAL TAXI RANK, LOAD, TURN LEFT INTO KHOMO-EA-HLABA STREET, PROCEED AND TURN LEFT INTO R28 TO VEREENIGING, PROCEED AND PASS THE JHB-POTCH FOUR-WAY STOP. PROCEED ON R28 AND TURN LEFT INTO GOLDEN HIGHWAY, AND TURN RIGHT INTO EVATON. COLLECT HAWKERS FROM THE FOLLOWING ADDRESS - 293 AVENDAL RD, 276 BATES ROAD, 293 WEST ROAD, 380 AVONDAL ROAD, 277 AVONDAL RD BACK THE SAME ROUTE
- 7.1.1.7. BEKKERSDAL MAIN TAXI RANK KHOMO-EA-HLABA (Origin), JOHANNESBURG WANDERES MAIN RANK (Destination) - GPWRDMGWTS0524(1000141001H600050394)FROM BEKKERSDAL TAXI RANK, LOAD, PROCEED INTO KHOMO-EA-HLABA STREET, PROCEED PASS BEKKERSDAL WEST CLINIC UNTIL STOP SIGN, TURN RIGHT INTO R28. AT THE FOUR-WAY STOP, TURN LEFT INTO N12, PROCEED PASS ZUURBEKOM GARAGE, DROP OFF AND PICK UP, PROCEED TO LENZ N12 ROBOT, DROP OFF ALONG THE ROAD, PROCEED PASS THE SOWETO TURN-OFF, PROCEED ON N12, TURN LEFT INTO M2 EAST AND THEN TURN INTO RISSIK STREET. TURN RIGHT INTO BREE STREET AND THEN TURN LEFT INTO WANDERERS STREET, PROCEED AND ENTER WANDERES TAXI RANK. DROP OFF AND LOAD AND BACK THE SAME ROUTE.
- 7.1.1.8. BEKKERSDAL MAIN TAXI RANK KHOMO-EA-HLABA (Origin), CARLETONVILLE MAIN TAXI RANK (Destination) -GPWRDMGWTS0529(10001410000M10050393)FROM BEKKERSDAL TAXI RANK ON KHOMO-EA-HLABA STREET, 1

LOAD, TURN LEFT INTO R28, PROCEED PAST SIMUNYE SETTLEMENT UNTIL FOURWAY STOP (JOHANNESBURG-POTCHEFSTROOM). TURN RIGHT INTO N12 WEST, PROCEED AND TURN RIGHT INTO R501, PROCEED TO COROBRICK, DROP OFF, PROCEED TO EAST-DRIEFONTEIN ROAD, DROP OFF, PROCEED TO WEST-DRIEFONTEIN ROAD, DROP OFF, PROCEED TO FOURWAY STOP, TURN RIGHT INTO AGNEW ROAD, PROCEED OVER RAILWAY LINE INTO AGATE STREET, PROCEED PASS ANNAN ROAD, THEN TURN INTO ONXY AVENUE, AND THEN TURN LEFT INTO CARLETONVILLE TAXI RANK, DROP OFF AND LOAD AND BACK THE SAME ROUTE

7.1.1.9. BEKKERSDAL MAIN TAXI RANK KHOMO-EA-HLABA (Origin), WESTONARIA MAIN TAXI RANK (EDWARD STREET) (Destination) - GPWRDMGWTS0505(1000141001GU00050392)FROM BEKKERSDAL MAIN TAXI RANK, LOAD, TURN RIGHT INTO KHOMO-EA-HLABA STREET, PROCEED AND TURN LEFT INTO R28, PROCEED AND TURN RIGHT INTO VAN DER BEIJL STREET. DROP OFF AND PICK UP, PROCEED TO GRINAKER, DROP OFF AND PICK UP, THEN TURN LEFT TO RAILWAY CROSSING, THEN TURN RIGHT INTO INDUSTRIAL AREA INTO DARFCALL STREET, PROCEED AND TURN LEFT INTO EDWARD AVENUE, PROCEED AND TURN RIGHT INTO THE WESTONARIA EDWARD STREET TAXI RANK. DROP OFF AND LOAD.

RETURN THE SAM EROUTE

ALTERNATIVELY: FROM R28, DROP OFF AT REAKAGA ROAD, PROCEED AND TURN BACK INTO EDWARD STREET, PROCEED ON EDWARD AND DROP OFF ALONG THE ROAD, PROCEED UNTIL YOU EBTER THE WESTONARION EDWARD STREET TAXI RANK

RETURN: TURN RIGHT INTO FORBES STREET, TURN LEFT INTO BOTHA STREET, TURN RIGHT INTO EDWARD STREET, AND PROCEED THROUGH THE SAME ROUTE TO BEKKERSDAL MAIN TAXI RANK.

- 7.1.1.1 BEKKERSDAL MAIN TAXI RANK KHOMO-EA-HLABA (Origin), WESTERN AREAS MINE MAIN TAXI RANK (Destination) - GPWRDMGWTS0517(1000141001GV00050391)FROM BEKKERSDAL MAIN RANK KHOMO-EA-HLABA STREET, LOAD,TURN LEFT INTO R28 PROCEED, PROCEED PAST SIMUNYE SETTLEMENT, PROCEED TO FOUR WAY STOP, DROP OFF AND LOAD THEN TURN LEFT INTO N12, THEN TURN RIGHT INTO A PRIVATE ROAD LEADING STRAIGHT TO WESTERN AREAS MINE TAXI RANK, DROP OFF AND LOAD AND RETURN THE SAME ROUTE
- 7.1.1.1 BEKKERSDAL MAIN TAXI RANK KHOMO-EA-HLABA (Origin), LENASIA & BARA MAIN TAXI RANK (STATRADE ROUTE MALL) (Destination) - GPWRDMGWTS0521(1000141001H200050390)FROM BEKKERSDAL MAIN RANK, RIGHT INTO KHOMO-EA-HLABA STREET, LOAD, THEN TURN LEFT INTO R28, THEN TURN LEFT INTO N12 LEADING TO JOHANNESBURG, THEN TURN RIGHT INTO R558 LEADING TO LENASIA, THEN TURN LEFT AND PROCEED OVER THE RAILWAY CROSSING, PROCEED TO MAIN RANK TRADE ROUTE MALL, DROP OFF, THEN BACK TO N12 LEADING TO JOHANNESBURG, THEN TURN LEFT INTO OLD POTCHEFSTROOM ROAD, STRAIGHT, PASS PROTEA GARDENS MALL, DROP OFF, PROCEED TO MOROKA POLICE STATION, DROP OFF ALONG THE ROAD, PROCEED TO PIMVILLE, DROP OFF, PROCEED TO BARAGWANATH TAXI RANK, DROP OFF AND LOAD AND RETURN THE SAME ROUTE.
- 7.1.1.1 BEKKERSDAL MAIN TAXI RANK KHOMO-EA-HLABA (Origin), COOKE 1, 2,3 & DOORNKOP MINE TAXI RANK (Destination) - GPWRDMGWTS0530(1000141001HA10050389)FROM BEKKERSDAL MAIN RANK, LOAD, TURN LEFT INTO KHOMO-EA-HLABA STREET, TURN LEFT INTO PANYA-PANYA STREET, THEN PROCEED TOWARDS THE NORTH-WEST, EXIT INTO THE ROAD BETWEEN R28 & R559, THEN TURN RIGHT INTO COOKE 2 MINE RANK, DROP OFF AND LOAD, PROCEED TO COOKE 3 MINE RANK, DROP OFF AND LOAD,PROCEED TO COOKE 1 MINE RANK, DROP OFF AND LOAD, RETURN BACK TO R559, PROCEED AND TURN LEFT INTO R558, PROCEED AND RETURN THE SAME ROUTE TO BEKKERSDAL
- 7.1.1.1 BEKKERSDAL MAIN TAXI RANK KHOMO-EA-HLABA (Origin), LERATON HOSPITAL TAXI RANK (Destination) -GPWRDMGWTS0531(1000141001H910050388)FROM BEKKERSDAL MAIN RANK, LOAD, TURN LEFT INTO KHOMO-EA-HLABA STREET, TURN LEFT INTO PANYA-PANYA STREET, PROCEED TO THE NORTH WEST EXIT, TURN RIGHT INTO THE ROAD BETWEEN R28 & R558, THEN STRAIGHT AND TURN LEFT INTO R559. THEN STRAIGHT AND PASS A FOURWAY STOP, AND LEFT INTO LERATONG HOSPITAL MAIN TAXI RANK, DROP OFF AND LOAD. AND RETURN SAME ROUTE
- 7.1.1.1 BEKKERSDAL MAIN TAXI RANK KHOMO-EA-HLABA (Origin), VENTERSPOST AND TOWNSHIP PICK UP POINT NEXT TO POST OFFICE (Destination) - GPWRDMGWTS0532(1000141001H100050387)FROM BEKKERSDAL MAIN RANK, LOAD, TURN LEFT INTO KHOMO-EA-HLABA STREET, PROCEED STRAIGHT AND PASS THE R28, TURN RIGHT INTO A ROAD LEADING TO VENTERSPOST, PROCEED AND DROP OFF AT STOP SIGN, TURN RIGHT INTO VENTERSPOST PRIVATE ROAD, PROCEED AND ENTER VENTERSPOST TOWNSHIP TEMPORARY TAXI RANK NEXT TO POST OFFICE, DROP OFF AND LOAD. RETURN BACK THE SAME ROUTE

- 7.1.1.1 BEKKERSDAL MAIN TAXI RANK KHOMO-EA-HLABA (Origin), ELISBURG MINE TAXI RANK (Destination) -GPWRDMGWTS0537(1000141001GW00050386)FROM BEKKERSDAL MAIN RANK, LOAD, TURN LEFT INTO KHOMO-EA-HLABA STREET, PROCEED AND TURN LEFT INTO R28,TURN RIGHT INTO N12, PROCEED STRAIGHT UNTIL TURNING RIGHT INTO ROAD PASSING HILLSHAVEN, TURN LEFT INTO ROAD LEADING TO ELISBURG MINE TAXI RANK, DROP OFF AND LOAD AND RETURN BACK TO BEKKERSDAL PASS WESTONARIA
- 7.1.1.1 BEKKERSDAL MAIN TAXI RANK KHOMO-EA-HLABA (Origin), CARLETONVILLE MAIN TAXI RANK (Destination) -GPWRDMGWTS0535(10001410000M10050385)FROM BEKKERSDAL MAIN RANK, LOAD, TURN LEFT INTO KHOMO-EA-HLABA STREET, PROCEED AND TURN LEFT INTO R28, PROCEED TILL FOUR-WAY STOP (JHB-POTCH), TURN RIGHT INTO N12 WEST, PROCEED AND TURN RIGHT INTO R501, PROCEED UNTIL FOUR-WAY STOP, TURN RIGHT INTO ADNEW STREET, PROCEED OVER RAILWAY LINE INTO AGATE STREET, PROCEED ACROSS ANNAN ROAD, PROCEED INTO ONXY AVENUE, THEN TURN LEFT INTO CARLETONVILLE TAXI RANK, DROP OFF AND LOAD AND BACK THE SAME ROUTE
- 7.1.1.1 BEKKERSDAL MAIN TAXI RANK KHOMO-EA-HLABA (Origin), KLOOF MINE TAXI RANK (Destination) -GWRDMGWTS0536(1000141001GX00050384)FROM BEKKERSDAL MAIN RANK, LOAD, TURN LEFT INTO KHOMO-EA-HLABA STREET, PROCEED AND TURN LEFT INTO R28, TURN RIGHT INTO N12, THEN TURN LEFT INTO ROAD PASSING GLENHARVIE, THEN TURN LEFT INTO PRIVATE ROAD LEADING STRAIGHT TO KLOOF MINE TAXI RANK, DROP OFF AND LOAD AND RETURN BACK SAME ROUTE
- 7.1.1.1 BEKKERSDAL MAIN TAXI RANK KHOMO-EA-HLABA (Origin), LIBANON MINE TAXI RANK (Destination) -GPWRDMGWTS0534(1000141001GZ00050383)FROM BEKEKRSDAL MAIN RANK, LOAD, TURN LEFT INTO KHOMO-EA-HLABA STREET, PROCEED AND TURN LEFT INTO R28, TURN RIGHT INTO VANDERBIJL STREET, TURN LEFT AND PROCEED OVER RAILWAY LINE, TURN RIGHT INTO BRIDGES STREET, THEN PROCEED STRAIGHT TO LIBANON MINE TAXI RANK, DROP OFF AND LOAD RETURN USING SAME ROUTE BACK TO BEKKERSDAL
- 7.1.1.1 BEKKERSDAL MAIN TAXI RANK KHOMO-EA-HLABA (Origin), LEEUDOORN MINE TAXI RANK (Destination) -GPWRDMGWTS0533(1000141001GY00050382)FROM BEKKERSDAL MAIN RANK, LOAD, TURN LEFT INTO KHOMO-EA-HLABA STREET, PROCEED AND TURN LEFT INTO R28, THEN TURN RIGHT INTO N12, TURN LEFT INTO PRIVATE ROAD PASSING GLENHARVIE, THEN TURN RIGHT INTO LEEUDORN MINE TAXI RANK, DROP OFF AND LOAD. AND RETURN SAME ROUTE
- 7.1.1.2 WESTONARIA MAIN TAXI RANK (DAVIES STREET) (Origin), WESTERN AREAS MINE MAIN TAXI RANK (Destination) - GPWRDMGWTS0508(1000141001GV00050381)FROM WESTONARIA DAVIES STREET RANK, LOAD, PROCEED INTO PRESIDENT STREET, PROCEED INTO VAN RIEBECK STREET, PROCEED INTO NEPTUNUS STREET, THEN TURN RIGHT INTO R28, PROCEED AND TURN LEFT INTO N12, THEN TURN RIGHT INTO A PRIVATE ROAD LEADING STRAIGHT TO WESTERN AREAS MINE TAXI RANK, DROP OFF AND LOAD AND RETURN THE SAME ROUTE.
- 7.1.1.2 WESTONARIA MAIN TAXI RANK (DAVIES STREET) (Origin), RANDFONTEIN STATION MAIN TAXI RANK (Destination) - GPWRDMGWTS0526(1001GT1001G110050407)FROM FORBES STREET TAXI RANK, LOAD, PROCEED INTO FORBES STREET, PROCEED INTO BOTHA STREET, PROCEED UP TO EDWARDS STREET, TURN RIGHT INTO R28, PROCEED TO PEZVALLEY ROAD, DROP OFF, PROCEED TO SEGAETSHO ROAD DROP OFF, PROCEED TO NGQONYELA STREET, DROP OFF, PROCEED TO FOUR-WAY STOP, DROP OFF, PROCEED TO MAIN REEF ROAD IN RANDFONTEIN, TURN LEFT INTO TWEEDE STREET, TURN RIGHT INTO VILLAGE STREET, DROP OFF, PROCEED TO SUTHERLAND STREET, TURN LEFT INTO RANDFONTEIN STATION TAXI RANK, DROP OFF AND LOAD AND RETURN THE SAME ROUTE.
- 7.1.1.2 WESTONARIA MAIN TAXI RANK (DAVIES STREET) (Origin), VENTERSPOST AND TOWNSHIP PICK UP POINT NEXT TO POST OFFICE (Destination) - GPWRDMGWTS0520(1001GU1001H100050406)FROM WESTONARIA FORBES RANK, LOAD, TURN LEFT INTO FORBES STREET, THEN LEFT INTO CONDRINGTON STREET, THEN RIGHT OVER THE RAILWAY CROSSING, PROCEED AND TURN LEFT INTO VANDERBIJL STREET, PROCEED STRAIGHT TO VENTERPOST MINE, DROP OFF AND LOAD, THEN PROCEED TO VENTERPOST TOWNSHIP, DROP OFF AND LOAD. AND RETURN THE SAME ROUTE.
- 7.1.1.2 WESTONARIA MAIN TAXI RANK (EDWARD STREET) (Origin), COOKE 3 MINE TAXI RANK (Destination) -GPWRDMGWTS0527(1001GU1001HB10050405)FROM WESTONARIA EDWARD STREET MAIN TAXI RANK, LOAD, TURN RIGHT FORBES STREET, PROCEED AND TURN LEFT INTO VAN REEBIEK STREET, TURN LEFT INTO NEPTUNUS STREET, TURN RIGHT INTO R28, TURN LEFT INTO N12, PROCEED PASS SIMUNYE EXT 4, TURN

LEFT INTO COOK SECTION PRIVATE RD, PROCEED ACROSS RAILWAY LINE, PROCEED AND ENTER COOK 3 MINE TAXI RANK, DROP OFF AND LOAD. RETURN THE SAME ROUTE

- 7.1.1.2 WESTONARIA MAIN TAXI RANK (DAVIES STREET) (Origin), KLOOF MINE TAXI RANK (Destination) -GPWRDMGWTS0510(1000VO1001GX00050404)FROM WESTONARIA DAVIES STREET TAXI RANK, LOAD, TURN LEFT INTO PRESIDENT STYN STREET, TURN RIGHT INTO VAN RIEBEECK STREET, TURN RIGHT INTO JAN BLIGNAUT STREET, THEN TURN RIGHT INTO N12 LEADING TO POTCHEFSTROOM, THEN TURN LEFT INTO A PRIVATE ROAD, DROP OFF AND PICK UP, TURN LEFT INTO BURNSKLOOF DRIVE, DROP OFF NEXT TO TOTAL GARAGE, PROCEED AND TURN LEFT INTO WATERKLOOF STREET, PROCEED PASS FOURWAY STOP, TURN RIGHT INTO BLOMSKLOOF DRIVE, PROCEED AND DROP OFF AND PICK UP AT SPAR, PROCEED AND TURN RIGHT INTO BULIERSKLOOF STREET, DROP OFF, PROCEED AND TURN LEFT INTO PROTEA AVENUE, DROP OFF, TURN BACK AT PINE STREET AND RETURN ALONG PROTEA AVENUE, TURN LEFT INTO GLENHARVIE ROAD, PROCEED PASS KLOOF MINE MAIN OFFICES, PROCEED AND TURN LEFT INTO HE KLOOF OLD POST OFFICES, PROCEED AND TURN RIGHT INTO THE MINE MAIN GATE, PROCEED INTO THE MINE TAXI RANK, DROP OFF AND LOAD.RETURN THE SAME ROUTE
- 7.1.1.2 WESTONARIA MAIN TAXI RANK (DAVIES STREET) (Origin), LENASIA & BARA STATION MAIN TAXI RANK (TRADE ROUTE MALL) (Destination) GPWRDMGWTS0522(1000VO1001H300050403)FROM WESTONARIA DAVIES STREET RANK, LOAD, PROCEED INTO PRESIDENT STREET, PROCEED INTO VAN RIEBEECK STREET, PROCEED INTO NEPUTUNUS STREET, TURN RIGHT INTO R28, THEN LEFT INTO N12, PROCEED TO ZUURBEKOM GARAGE, DROP OFF AND LOAD, PROCEED INTO R558, LEADING TO LENASIA, PROCEED OVER THE RAILWAY CROSSING, PROCEED TO TRADE ROUTE MALL MAIN RANK, DROP OFF BACK, RETURN BACK TO N12 LEADING TO JOHANNESBURG, THEN TURN LEFT INTO OLD POTCHEFSTROOM ROAD, PROCEED TO PROTEA GARDEN MALL, DROP OFF, PROCEED TO MOROKA POLICE STATION, DROP OFF ALONG THE ROAD, PROCEED TO PROTEA GARDEN MALL, DROP OFF ALONG THE ROAD , PROCEED TO BARAGWANATH TAXI RANK, DROP OFF AND LOAD. AND RETURN THE SAME ROUTE
- 7.1.1.2 WESTONARIA MAIN TAXI RANK (DAVIES STREET) (Origin), ELISBURG MINE TAXI RANK (Destination) -GPWRDMGWTS0509(1000VO1001GW00050402)FROM WESTONARIA DAVIES STREET RANK, LOAD, PROCEED INTO PRESIDENT STREET, PROCEED INTO VAN RIEBEECK STREET, PROCEED INTO NEPTUNUS STREET, THEN TURN RIGHT INTO R28, PROCEED PASS FOUR WAY STOP, DROP OFF AND PICK UP ALONG R28, PROCEED INTO R28 ROAD LEADING TO VEREENIGING, THEN TURN RIGHT INTO A PRIVATE ROAD PASSING HILLSHAVEN, DROP OFF AND PICK UP, THEN PROCEED INTO D1520 ROAD, TURN LEFT INTO A PRIVATE ROAD LEADING TO ELISBURG MINE TAXI RANK. DROP OFF AND LOAD AND RETURN THE SAME ROUTE.
- 7.1.1.2 BEKKERSDAL MAIN TAXI RANK KHOMO-EA-HLABA (Origin), WESTERN AREAS MINE MAIN TAXI RANK (Destination) - GPWRDMGWTS0538(1000VO1001GV00050401)FROM BEKKERSDAL MAIN TAXI RANK, LOAD, TURN LEFT INTO KHOMO-EA-HLABA STREET, TURN LEFT INTO R28, PROCEED PAST SIMUNYE SETTLEMENT, TURN LEFT INTO N12, THEN TURN RIGHT INTO PRIVATE ROAD LEADING TO WESTERN AREAS MINE TAXI RANK, DROP OFF AND LOAD. AND RETURN THE SAME ROUTE
- 7.1.1.2 BEKKERSDAL MAIN TAXI RANK KHOMO-EA-HLABA (Origin), ELISBURG MINE TAXI RANK (Destination) -GPWRDMGWTS0518(1000141001GW00050379)FROM BEKKERSDAL MAIN RANK INTO KHOMO-EA-HLABA STREET, LOAD; PROCEED TO R28 ROAD, TURN LEFT INTO R28, THEN PROCEED STRAIGHT AND CROSS THE FOUR WAY STOP, DROP OFF AND PICK UP, THEN TURN RIGHT INTO A ROAD WHICH PASSES HILLSHAVEN, THEN TURN LEFT INTO A ROAD LEADING TOWARD THE MINE AND TURN LEFT INTO A PRIVATE MINE ROAD LEADING TO ELISBURG MINE RANK AND RETURN THE SAME ROUTE
- 7.1.1.2 BEKKERSDAL MAIN TAXI RANK KHOMO-EA-HLABA (Origin), KLOOF MINE TAXI RANK (Destination) -GPWRDMGWTS0519(1001H51001GX00050378)FROM BEKKERSDAL MAIN RANK INTO KHOMO-EA-HLABA STREET, LOAD, TURN LEFT INTO R28, PROCEED PAST SIMUNYE SETTLEMENT INTO FOURWAY STOP, THEN TURN RIGHT INTO N12, PROCEED TILL PROTEA, DROP OFF AND LOAD ALONG THE ROAD, PROCEED TILL LIBANON PRIVATE ROAD, DROP OFF AND PICK UP ALONG THE ROAD, PROCEED AND TURN LEFT INTO GLENHARVIE PRIVATE ROAD, PROCEED AND TURN LEFT INTO BARNSKLOOF DRIVE, DROP OFF AND PICK UP NEXT TO TOTAL GARAGE, PROCEED AND DROP OFF ALONG THE ROAD TILL STOP SIGN, THEN TURN LEFT INTO WATERSKLOOF STREET, PROCEED PASSING FOUR-WAY STOP, TURN RIGHT INTO BLOMSKLOOF STREET, DROP OFF AND PICK UP AT SPAR, PROCEED AND TURN RIGHT INTO DEVILLIERS KLOOF STREET, DROP OFF AND PICK UP TILL T-JUNCTION, TURN LEFT INTO PROTEA STREET, PROCEED AND DROP OFF/PICK UP TILL PINE STREET AND RETURN THE SAME ROUTE, TURN LEFT INTO GLENHARVIE/KLOOF PRIVATE ROAD, PROCEED PASS KLOOF MINE OFFICES, DROP OFF AND PICK UP ALONG THE ROAD, PROCEED TO THREE

WAY STOP AND TURN LEFT INTO KLOOF MINE TAXI RANK, DROP OFF AND LOAD AND BACK THE SAME ROUTE.

- 7.1.1.3 BEKKERSDAL MAIN TAXI RANK KHOMO-EA-HLABA (Origin), POORTJIE MAIN TAXI RANK (Destination) -GWRDMGWTS0539(1001H51001H000050377)FROM BEKKERSDAL KHOMO-EA-HLABA TAXI RANK, LOAD, TURN LEFT INTO KHOMO-EA-HLABA STREET, PROCEED AND TURN LEFT INTO R28, PROCEED PASS FOURWAY STOP (JHB-POTCH), PROCEED ON R28 AND ENTER POORTJIE MAIN TAXI RANK, DROP OFF AND LOAD AND BACK USING SAME ROUTE TO BEKKERSDAL VIA WESTONARIA
- 7.1.1.3 BEKKERSDAL MAIN TAXI RANK KHOMO-EA-HLABA (Origin), LIBANON MINE TAXI RANK (Destination) -GPWRDMGWTS0513(1001H51001GZ00050376)FROM BEKEKRSDAL MAIN RANK, LOAD, TURN LEFT INTO KHOMO-EA-HLABA STREET, PROCEED TO R28 ROAD,TURN LEFT INTO R28, TURN RIGHT INTO VANDERBIJL STREET, TURN LEFT AND PROCEED OVER THE RAIL-WAY CROSSING,THEN TURN RIGHT AND LEFT THEN PROCEED STRAIGHT AND TURN RIGHT INTO BRIDGES STREET, PROCEED STRAIGHT TO LIBANON MINE TAXI RANK, DROP OFF AND LOAD RETURN USING SAME ROUTE BACK TO BEKKERSDAL
- 7.1.1.3 WESTONARIA MAIN TAXI RANK (DAVIES STREET) (Origin), POORTJIE MAIN TAXI RANK (Destination) -GPWRDMGWTS0515(1000VO1001H000050400)FROM WESTONARIA DAVIES STREET RANK, LOAD, PROCEED INTO PRESIDENT STREET, PROCEED INTO NEPTUNUS STREET, THEN TURN RIGHT INTO R28, PROCEED PASS FOUR WAY STOP, ALONG R28 DROP OFF, PROCEED TO ENGEN GARAGE DROP OFF AND PICK UP, PROCEED TO JACHFONTEIN, DROP OFF AND PICK UP, PROCEED AND TURN LEFT INTO A ROAD LEADING TO POORTJIE MAIN RANK, DROP OFF AND LOAD AND RETURN THE SAME ROUTE
- 7.1.1.3 WESTONARIA MAIN TAXI RANK (DAVIES STREET) (Origin), LEEUDOORN MINE TAXI RANK (Destination) -GPWRDMGWTS0512(1000VO1001GY00050399)FROM WESTONARIA DAVIES STREET MAIN RANK, LOAD, TURN LEFT INTO PRESIDENT STEIN STREET, PROCEED AND TURN RIGHT INTO VAN BIEBEEK STREET, TURN RIGHT INTO JAN BLIGNAUT ROAD, PROCEED AND JOIN N12 LEADING TO POTCEFSTROOM, THEN TURN LEFT INTO A PRIVATE ROAD, DROP OFF AND LOAD, PROCEED PASS GLENHARVIE, THEN TURN RIGHT INTO A PRIVATE ROAD LEADING TO LEEUDORN MINE TAXI RANK, DROP OFF AND LOAD AND RETURN THE SAME ROUTE
- 7.1.1.3 BEKKERSDAL MAIN TAXI RANK KHOMO-EA-HLABA (Origin), RANDFONTEIN STATION MAIN TAXI RANK (Destination) - GPWRDMGWTS0525(1000141001G110050398)FROM KHOMO-EA-HLABA STREET, LOAD, TURN RIGHT INTO R28 TO RANDFONTEIN, PROCEED TO PELZVALLEY ROAD, DROP OFF AND PICK UP ALONG THE ROAD, PROCEED TO SEGAETSHO ROAD, DROP OFF AND PICK UP, PROCEED TO NGQONYELA STREET, DROP OFF AND PICK UP, PROCEED TO FOUR WAY STOP, DROP OFF, PROCEED TO RANDFONTEIN MAIN REEF ROAD, TURN LEFT INTO TWEEDE STREET, AND TURN RIGHT INTO VILLAGE STREET, DROP OFF, PROCEED TO SUTHERLAND STREET, TURN LEFT AND ENTER RANDFONTEIN STATION MAIN TAXI RANK, DROP OFF AND LOAD AND RETURN SAME ROUTE.

GPGWR147

1) AOGPGP0117150 2) GOODNESS THANDI TSHABALALA 3) P.O BOX 2705, BRAMLEY, JOHANNESBURG, 2018 8107100733083 4) not available New OL 5) 1 x 15 (Seating) Gazette Number: 6) GPGWR147 (15 Jun 2015) 7.1.) Proposed List of Routes 7.1.1.) Charter service 7.1.1.1. Johannesburg Other (Johannesburg South) (Origin), Johannesburg Other (Johannesburg South) (Destination) -GPBRCCHARTER(12059J12059J00204008)The conveyance : Charter type service. National Route code: Board route code: Destination: To points with a common destination within the boundaries of the Republic of South Africa and back to points within the province of Gauteng. Origin: From points situated within the Province of Gauteng. Description: Trips must be between points situated within the Province of Gauteng to points with a common destination within the boundaries of the Republic of South Africa and transporting the same group back to the starting points within the Province of Gauteng. Time Tables: Pre-arranged trips. Service conditions imposed by the : 1. This operating license is subject to all relevant provisions of the National Land Transport Act 05 of 2009, the National Land Transport Regulations of 2009, the Regulations of Gauteng Public Transport Regulatory Entity of 2011, National Road Traffic Act 93 of 1996, Regulations in terms of the National Road Traffic Act, 1996 and all the by-laws relevant to the local authority within the applicant's area of operation. 2. A valid certificate of fitness (COF) must be submitted to the Gauteng Provincial Regulatory Entity on an annual basis, that is, one year from the date of issue. 3. The vehicle that was approved for the operations shall not be altered without the approval of the Gauteng Provincial Regulatory Entity 4. The distinguishing mark issued with the operating licence must be displayed on the vehicle at all times in the manner prescribed 5. This service is for the conveyance of groups of passengers on pre-arranged trips including special events with a chauffer driven vehicle. 6. A "special event" means a cultural, marriage, funerals, religious, sporting (supporters or participants), recreational event, or any entertainment, conference, exhibition or show, which is to occur or be held on a specific day or a number of specific consecutive days at a predetermined venue or venues. The vehicle must be marked in the prescribed manner. 8. In the case of a long distance service the holder must keep in the vehicle a complete passenger list as prescribed, namely, name of passenger, contact person, contact number and address. 9. The authority and conditions contained herein may be reviewed at any time. NOTE: THESE CONDITIONS MUST BE DISPLAYED WITHIN THE VEHICLE AT ALL TIMES.

1

- 1) AOGPGP0117149 2) MPILO TSHEPO LUKHELE 9 8802125807082
- 4) not available New OL
- 6)
- 7.1.) Proposed List of Routes
- 7.1.1.) Charter service
- 7.1.1.1. Johannesburg Other (Johannesburg South) (Origin), Johannesburg Other (Johannesburg South) (Destination) -
 - GPBRCCHARTER(12059J12059J00204008)The conveyance : Charter type service.
 - National Route code:
 - Board route code:

Destination: To points with a common destination within the boundaries of the Republic of South Africa and back to points within the province of Gauteng.

3) BENONI POLICE BARRACK, BLOCK BZI, RAILWAY

Gazette Number: GPGWR147 (15 Jun 2015)

AVENUE, BENONI, 1400

5) 1 x 22 (Seating)

Origin: From points situated within the Province of Gauteng.

Description: Trips must be between points situated within the Province of Gauteng to points with a common destination within the boundaries of the Republic of South Africa and transporting the same group back to the starting points within the Province of Gauteng.

Time Tables: Pre-arranged trips.

Service conditions imposed by the :

1. This operating license is subject to all relevant provisions of the National Land Transport Act 05 of 2009, the National Land Transport Regulations of 2009, the Regulations of Gauteng Public Transport Regulatory Entity of 2011, National Road Traffic Act 93 of 1996, Regulations in terms of the National Road Traffic Act, 1996 and all the by-laws relevant to the local authority within the applicant's area of operation.

2. A valid certificate of fitness (COF) must be submitted to the Gauteng Provincial Regulatory Entity on an annual basis, that is, one year from the date of issue.

3. The vehicle that was approved for the operations shall not be altered without the approval of the Gauteng Provincial Regulatory Entity.

4. The distinguishing mark issued with the operating licence must be displayed on the vehicle at all times in the manner prescribed.

5. This service is for the conveyance of groups of passengers on pre-arranged trips including special events with a chauffer driven vehicle.

6. A "special event" means a cultural, marriage, funerals, religious, sporting (supporters or participants), recreational event, or any entertainment, conference, exhibition or show, which is to occur or be held on a specific day or a number of specific consecutive days at a predetermined venue or venues.

7. The vehicle must be marked in the prescribed manner.

8. In the case of a long distance service the holder must keep in the vehicle a complete passenger list as prescribed, namely, name of passenger, contact person, contact number and address.

9. The authority and conditions contained herein may be reviewed at any time.

NOTE: THESE CONDITIONS MUST BE DISPLAYED WITHIN THE VEHICLE AT ALL TIMES.

1) AOGPGP0117085 2) GAVIN MARKE KIGGEN 6811115016085) 9 BRITS STREET, KRUGERSDORP WEST,			
6		KRUGERSDOF	RP, 1739
4) not available	New OL	5) 1 x 4 (Seating)	
6)		Gazette Number:	GPGWR147 (15 Jun 2015)
7.1.) Proposed List of Routes			
7.1.1.) Charter service			
 7.1.) Proposed List of Routes 7.1.1.) Charter service 7.1.1.) Charter service 7.1.1.1. Pretoria (Origin), Pretoria (Destination) - GPBRCCHARTER02(1100HM1100HM00210425)THE CONVEYANCE OF : CHARTER TYPE SERVICES. NATIONAL ROUTE CODE: BCARD ROUTE CODE: GPBRCCHARTER02 DESTINATION: To points with a common destination within the boundaries of the Republic of South Africa and back to points within the province of Gauteng. ORIGIN: From points situated within the Province of Gauteng. DESCRIPTION: Trips must be between points situated within the Province of Gauteng to points with a common destination within the boundaries of the Republic of South Africa and transporting the same group back to the starting points within the Province of Gauteng. TIME-TABLE: Pre-arranged trips. SERVICE CONDITIONS IMPOSED BY GAUTENG PROVINCIAL REGULATORY ENTITY : 1. This operating license is subject to all relevant provisions of the National Land Transport Regulatory 6201, Ha Regulatory 6201, Ha Regulators of 2009, the Regulatory for 2011, National Land Transport Regulations of 2009, the Regulations of Gauteng Public Transport Regulatory Entity of 2011, National Road Traffic Act 93 of 1996, Regulations in terms of the National Road Traffic Act, 1996 and all the by-laws relevant to the local authority within the applicant's area of operation. 2. A valid certificate of fitness (CCP) must be submitted to the Gauteng Provincial Regulatory Entity on an annual basis, that is, one year from the date of issue. 3. The vehicle that was approved for the operation glicence must be displayed on the vehicle at all times in the manner prescribed. 5. This service is for the conveyance of groups of passengers on pre-arranged trips including special events with a chauffer driven vehicle. 6. A "special event" means a cultural, marriage, funerals, religious, sporting (supporters or participants), recreational event, or any entertainment, conference, exhibition or show, which is to o			

8. In the case of a long distance service the holder must keep in the vehicle a complete passenger list as prescribed, namely, name of passenger, contact person, contact number and address.9. The authority and conditions contained herein may be reviewed at any time.

NOTE: THESE CONDITIONS MUST BE DISPLAYED WITHIN THE VEHICLE AT ALL TIMES.

1

1) AOGPGP0116998 2) GABRIEL MKHABELA 5905245718080 3) 3227 JUKSKEI VIEW EXT 39, NATERFALL COUNTRY ESTATE, MIDRAND, 1685 3 5) 1 x 22 (Seating) 4) not available New OL Gazette Number: GPGWR147 (15 Jun 2015) 6) 7.1.) Proposed List of Routes 7.1.1.) Charter service 7.1.1.1. Johannesburg Other (Johannesburg South) (Origin), Johannesburg Other (Johannesburg South) (Destination) -GPBRCCHARTER(12059J12059J00204008)The conveyance : Charter type service. National Route code: Board route code: Destination: To points with a common destination within the boundaries of the Republic of South Africa and back to points within the province of Gauteng. Origin: From points situated within the Province of Gauteng. Description: Trips must be between points situated within the Province of Gauteng to points with a common destination within the boundaries of the Republic of South Africa and transporting the same group back to the starting points within the Province of Gauteng. Time Tables: Pre-arranged trips. Service conditions imposed by the : 1. This operating license is subject to all relevant provisions of the National Land Transport Act 05 of 2009, the National Land Transport Regulations of 2009, the Regulations of Gauteng Public Transport Regulatory Entity of 2011, National Road Traffic Act 93 of 1996, Regulations in terms of the National Road Traffic Act, 1996 and all the by-laws relevant to the local authority within the applicant's area of operation. 2. A valid certificate of fitness (COF) must be submitted to the Gauteng Provincial Regulatory Entity on an annual basis, that is, one year from the date of issue. 3. The vehicle that was approved for the operations shall not be altered without the approval of the Gauteng Provincial Regulatory Entity 4. The distinguishing mark issued with the operating licence must be displayed on the vehicle at all times in the manner

prescribed. 5. This service is for the conveyance of groups of passengers on pre-arranged trips including special events with a chauffer driven vehicle.

6. A "special event" means a cultural, marriage, funerals, religious, sporting (supporters or participants), recreational event, or any entertainment, conference, exhibition or show, which is to occur or be held on a specific day or a number of specific consecutive days at a predetermined venue or venues.

7. The vehicle must be marked in the prescribed manner.

8. In the case of a long distance service the holder must keep in the vehicle a complete passenger list as prescribed, namely, name of passenger, contact person, contact number and address.

9. The authority and conditions contained herein may be reviewed at any time.

NOTE: THESE CONDITIONS MUST BE DISPLAYED WITHIN THE VEHICLE AT ALL TIMES.

TAXI UNION 5) 1 x 13 (Seating)

3) KROMDRAAI PLOT 10, KRUGERSDORP,

Gazette Number: GPGWR147 (15 Jun 2015)

KRUGERSDORP, 1740 KRUGERSDORP & DISTRICT

- 1) AOGPGP0116851 2) M MALITSHA 8209125628080 3
- 4) not available New OL
- 6)
- 7.1.) Proposed List of Routes
- 7.1.1.) Minibus taxi-type service
- 7.1.1.1. KRUGERSDORP MAIN TAXI RANK (LUIPAARD STREET) (Origin), BRANDVLEI DROP OFF POINT AT RISING SUN STORE (Destination) - GPWRDMKRUDITU0831(1000CF1001GO00050282)LUIPAARD STREET MAIN TAXI RANK, TURN LEFT INTO LUIPAARDS STREET, PROCEED INTO INDUSTRIAL ROAD, PROCEED LEFT INTO R24, PROCEED TO TARLTON POST OFFICE, LOAD AND OFF LOAD, TURN LEFT INTO R41, PROCEED TO BRANDVLEI RISING SUN SUPERMARKET, DROP OFF AND LOAD, AND RETURN SAME ROUTE TO LUIPAARD STREET MAIN TAXI RANK.RETURN USING SAME ROUTE
- 7.1.1.2. KRUGERSDORP MAIN TAXI RANK (Pretoria Street) (Origin), TSHEPISONG TEMPORARY ALLOCATED TAXI RANK (Destination) GPWRDMKRUDITU0828(1000CD1001GN00050281)KRUGERSDORP MAIN TAXI RANK, TURN LEFT INTO PRETORIA STREET, PROCEED AND TURN RIGHT INTO PARDEKRAAL DRIVE AND LEFT INTO WINDSOR ROAD PROCEED AND TURN RIGHT INTO STATION ROAD, TURN RIGHT INTO TUDOR ROAD, LEFT INTO MCLEAN STREET PROCEED AND TURN RIGHT INTO ADCOCK (R558), PROCEED AND TURN RIGHT INTO LERATONG MAIN TAXI RANK, DROP OFF AND TURN RIGHT INTO ADCOCK (R558), PROCEED INTO IMPALA ROAD (R558) TURN RIGHT AT THE SECOND TURN OFF INTO TSHEPISONG, DROP OFF AND LOAD, PROCEED TO EBUMNANDINI, DROP OFF AND LOAD, PROCEED AND TURN RIGHT INTO SANDPIPER STREET, LOAD AND OFF-LOAD, PROCEED TO KAGISO AVENUE, LOAD AND OFF-LOAD, TURN LEFT INTO OLD RANDFONTIEN ROAD, TURN RIGHT INTO K13, TURN LEFT INTO LIUPAARD STREET, TURN RIGHT INTO MARKET STREET, DROP OFF AT KRUGERSDORP LIBRARY, PROCEED AND TURN LEFT INTO COMMISSIONER STREET, DROP OFF AT ACKERMANS, PROCEED AND TURN RIGHT INTO FOUNTAIN STREET, DROP OFF AT ACKERMANS, PROCEED AND TURN RIGHT INTO FOUNTAIN STREET, DROP OFF AT ACKERMANS, PROCEED AND TURN RIGHT INTO FOUNTAIN STREET, DROP OFF, TURN RIGHT INTO PRETORIA STREET AND LEFT INTO KRUGERSDORP MAIN TAXI RANK.
- 7.1.1.3. KRUGERSDORP MAIN TAXI RANK (LUIPAARD STREET) (Origin), HEKPOORT TEMPORARY ALLOCATED TAXI RANK (Destination) - GPWRDMKRUDITU0834(1000CF1001GR00050280)FROM KRUGERSDORP MAIN TAXI RANK, LOAD, TURN RIGHT INTO FOUNTAIN STREET, TURN RIGHT INTO FOURTH STREET, TURN LEFT INTO ROBERT BROOM STREET, AND TURN RIGHT INTO R563 TO STERKFONTEIN, DROP OFF AND LOAD, PROCEED TO T-JUNCTION TURN RIGHT INTO R560, PROCEED TO SHAMBECK, DROP OFF AND LOAD, MAKE A U-TURN AND PROCEED WITH R560 TO HEKPOORT TEMPORARY ALLOCATED TAXI RANK. DROP OFF AND LOAD
- 7.1.1.4. KRUGERSDORP MAIN TAXI RANK (Pretoria Street) (Origin), MULDERSDRIFT KOEDOE CAFE TEMPORARY ALLOCATED TAXI RANK (Destination) - GPWRDMKRUDITU0804(1000CD1001GG00050272)KRUGERSDORP PRETORIA STREET TAXI RANK, TURN LEFT INTO PRETORIA STREET, LEFT INTO MARKET STREET PROCEED ONTO THE R28 KADIMA COUNTRY CLUB, DROP OFF AND LOAD, PROCEED TO CHANCLIFF, DROP OFF, PROCEED TO PINEHAVEN GARAGE, DROP OFF AND LOAD, PROCEED AND OFFRAMP AND TURN RIGHT INTO OLD PRETORIA ROAD TO MULDER'S DRIFT CBD, DROP OFF AND LOAD, PROCEED AND RIGHT INTO BEYERS NAUDE, TURN LEFT INTO OLD PRETORIA ROAD, PROCEED TO LION PARK, DROP OFF AND LOAD, PROCEED TO KUDOE CAFÉ, DROP OFF AND LOAD.

RETURN ON SAME ROUTE.

7.1.1.5. KRUGERSDORP MAIN TAXI RANK (LUIPAARD STREET) (Origin), KOSTER MAIN TAXI RANK (Destination) -GPWRDMKRUDITU0808(1000CF1001GH00050273)KRUGERSDORP STATION TAXI RANK, TURN RIGHT INTO GEORGE NORTON STREET, TURN RIGHT INTO KRUGER STREET, TURN LEFT INTO LUIPAARD STREET, PROCEED INTO INDUSTRIA STREET, PROCEEDS INTO R24 TO TARLTON PASS MAGALIESBURG, TURN LEFT INTO THE R509, PROCEED PASS DERBY, PROCEED TO KOSTER, PROCEED AND TURN RIGHT INTO TAXI RANK AND

RETURN ON SAME ROUTE DROP OFF AND LOAD ALONG THE ROUTE.

7.1.1.6. KRUGERSDORP STATION MAIN TAXI RANK (Origin), PARK CITY MAIN TAXI RANK (Johannesburg) (Destination) -GPWRDMKRUDITU0814(1000CE1000Z710050274)KRUGERSDORP STATION TAXI RANK, TURN RIGHT INTO MARKET STREET, PROCEED AND TURN RIGHT INTO LUIPAARD STREET, PROCEED INTO COMMISSIONER, TURN LEFT INTO BARRATT ROAD, PROCEED PASS LUIPAARDSVLEI STATION, PROCEED AND TURN RIGHT INTO VOORTREKKER ROAD, PROCEED INTO ONDEKKERS ROAD, PROCEED PASS WILROGATE, PROCEED PASS WESTGATE SHOPPING CENTRE, PROCEED DROP OFF AND LOAD AT HORIZON VIEW, PROCEED DROP OFF AND LOAD AT FLORIDA JUNCTION, PROCEED AND DROP OFF AND LOAD AT FLORA CENTRE, PROCEED 1

This gazette is also available free online at **www.gpwonline.co.za**

AND PASS HENDRIK POTGIETER INTERSECTION, PROCEED TO NEWLANDS, BRIXTON, OFF-LOAD. PROCEED TO BRAAMFONTEIN INTO SMITH STREET, TURN RIGHT INTO HARRISON STREET, PROCEED AND TURN LEFT INTO DEVILLIERS STREET, PROCEED AND TURN LEFT INTO WANDERERS STREET, TURN LEFT INTO PARK CITY MAIN TAXI RANK.

RETURN ROUTE

TURN RIGHT INTO WANDERERS STREET, TURN RIGHT INTO DEVILLIERS STREET, RIGHT INTO RISSIK STREET, PROCEED AND TURN LEFT INTO WOLMARANS STREET, PROCEED TO BRAAMFONTEIN, BRIXTON, NEWLANDS, DROP OFF AND LOAD, PROCEED INTO ONDEKKERS ROAD, FLORA CENTRE, DROP OFF AND LOAD, FLORIDA JUNCTION, DROP OFF AND LOAD, HORIZON VIEW, DROP OFF AND LOAD, PROCEED TO WESTGATE SHOPPING CENTRE, DROP OFF, PROCEED TO WILROGATE, DROP OFF, PROCEED TO WITPOORTJIE STATION, DROP OFF, PROCEED AND TURN LEFT INTO BARRATT ROAD, PROCEED TO LUIPAARDSVLEI STATION, DROP OFF, PROCEED AND TURN RIGHT INTO COMMISSIONER STREET, TURN LEFT INTO LUIPAARD STREET, TURN LEFT INTO MARKET STREET AND LEFT INTO KRUGERSDORP STATION MAIN TAXI RANK.

- 7.1.1.7. KRUGERSDORP MAIN TAXI RANK (LUIPAARD STREET) (Origin), MAGALIESBURG MAIN TAXI RANK (Destination) -GPWRDMKRUDITU0812(1000CF1001GK00050275)LUIPAARD STREET MAIN TAXI RANK LEFT INTO LUIPAARD STREET INTO INDUSTRIA STREET, LEFT INTO R24, PROCEED TO TARLTON, DROP OFF AND LOAD, PROCEED TO ORIENT, DROP OFF AND LOAD, PROCEED TO MAGALIESBURG MAIN TAXI RANK AND PROCEED AND TURN LEFT TO R509, RIGHT INTO THEMBALETHU STREET, PROCEED INTO BLAAUWBANK (MOGALE TOWNSHIP) DROP OFF ONLY AND LOAD ON RETURN TO THE MAGALIESBURG MAIN RANK AND RETURN THE SAME ROUTE, DROP OFF AND LOAD TO LUIPAARD STREET MAIN TAXI RANK. RETURN SAME ROUTE
- 7.1.1.8. KRUGERSDORP MAIN TAXI RANK (LUIPAARD STREET) (Origin), MAGALIESBURG MAIN TAXI RANK (Destination) -GPWRDMKRUDITU0806(1000CF1001GK00050268)FROM LUIPAARD STREET MAIN TAXI RANK, TURN LEFT INTO LUIPAARD STREET INTO INDUSTRIA STREET, TURN LEFT INTO R24 PROCEED TO TARLTON, DROP OFF AND LOAD, PROCEED TO ORIENT, DROP OFF AND LOAD, PROCEED TO MAGALIESBURG TAXI RANK.

RETURN SAME ON ROUTE

7.1.1.9. KRUGERSDORP KEY-WEST SHOPPING CENTER MAIN TAXI RANK (Origin), CARLETONVILLE MAIN TAXI RANK (Destination) - GPWRDMKRUDITU0830(1000CG10000M10050276)FROM KEY-WEST TAXI RANK, TURN INTO PAARDEKRAAL AVENUE, PROCEED AND TURN RIGHT INTO WINDSOR ROAD, PROCEED INTO MAIN REEF ROAD, PROCEED AND TURN RIGHT INTO R559, PROCEED AND PASS FINSBURY, PROCEED AND PASS THE HIGHWAY SPAR, PROCEED AND PASS VLEIKOP, PROCEED AND TURN RIGHT INTO R501, PROCEED PASS BLYBANK, PROCEED AND PASS RAILWAY STREET, PROCEED AND TURN LEFT INTO ANNAN ROAD, PROCEED AND TURN RIGHT INTO ONYX, PROCEED AND TURN LEFT INTO CARLTONVILLE MAIN TAXI RANK.

RETURN USING THE SAME ROUTE

- 7.1.1.1 KEY-WEST TEMPORARY ALLOCATRED TAXI RANK (KRUGERSDORP) (Origin), BEKKERSDAL MAIN TAXI RANK (WESTONARIA) (Destination) - GPWRDMKRUDITU0821(1001GS10001410050277)FROM KRUGERSDORP (KEY-WEST) TEMPORARY ALLOCATED TAXI RANK, TURN RIGHT PAARDEKRAAL DRIVE, TURN RIGHT INTO WINDSOR ROAD, R28, PROCEED INTO MAIN REEF ROAD, PROCEED TO RANDFONTEIN, PROCEED AND TURN LEFT INTO KGOMOYATLHABA, PROCEED TO BEKKERSDAL MAIN TAXI RANK AND BACK ON THE SAME ROUTE TO KRUGERSDORP (KEY-WEST) TEMPORARY ALLOCATED TAXI RANK. RETURN BACK THE SAME ROUTE
- 7.1.1.1 KRUGERSDORP STATION MAIN TAXI RANK (Origin), HEUNINGKLIP TEMPORARY ALLOCATED TAXI RANK (Pineheaven Loading Area) (Destination) - GPWRDMKRUDITU0833(1000CE1001GQ00050278)FROM KRUGERSDORP MAIN TAXI RANK, LOAD, TURN LEFT INTO FOUNTAIN STREET PROCEED INTO PRETORIA STREET, TURN LEFT INTO MARKET STREET, PROCEED AND TURN LEFT INTO PAARDEKRAAL ROAD, PROCEED STRAIGHT INTO R28, PROCEED TO PINEHEAVEN, TURN INTO N14, PROCEED TO HEUNINGKLIP, DROP OFF AND LOAD, PROCEED TO KROMDRAAI, MAKE A U-TURN AND RETURN BACK TO PINEHEAVEN TEMPORARY ALLOCATED TAXI RANK.

RETURN BACK USING SAME ROUTE.

7.1.1.1 KRUGERSDORP MAIN TAXI RANK (LUIPAARD STREET) (Origin), KROMDRAAI TEMPORARY ALLOCATED TAXI RANK (Destination) - GPWRDMKRUDITU0832(1000CF1001GP00050279)FROM KRUGERSDORP MAIN TAXI RANK, LOAD, TURN RIGHT INTO FOUNTAIN STREET, TURN RIGHT INTO FOURTH STREET, TURN LEFT INTO ROBERT BROOM STREET, AND TURN RIGHT INTO R563 TO STERKFONTEIN, DROP OFF AND LOAD, PROCEED AND

TURN RIGHT INTO KROMDRAAI ROAD, PROCEED INTO KROMDRAAI TEMPORARY ALLOCATED TAXI RANK. DROP OFF AND LOAD. RETURN BACK USING SAME ROUTE.

- 7.1.1.1 KAGISO EXT. 12 TEMPORARY ALLOCATED TAXI RANK (Origin), MONUMENT ATHOS CENTER TEMPORARY TAXI RANK (Destination) - GPWRDMKRUDITU0815(1001GF1001GL00050261)FROM KAGISO EXT. 12 TEMPORARY ALLOCATED TAXI RANK, TURN RIGHT INTO GEBA STREET, PROCEED AND CROSS MAIN REEF ROAD, LOAD AND PROCEED AND TURN LEFT INTO SEBENZISA DRIVE, PROCEED AND TURN RIGHT INTO KAGISO AVENUE, PROCEED TO KAGISO 1, TURN RIGHT INTO DASTILE STREET, PROCEED AND TURN LEFT INTO AINSLIE AVE, PROCEED AND TURN LEFT INTO MACLEAN STREET, PROCEED AND TURN RIGHT INTO TUDOR ROAD, PROCEED AND TURN LEFT INTO STATION ROAD, PROCEED AND TURN RIGHT INTO VINSOR ROAD, PROCEED AND TURN LEFT MAIN REEF ROAD, PROCEED AND TURN RIGHT INTO WINSOR ROAD, PROCEED AND TURN LEFT MAIN REEF ROAD, PROCEED AND TURN RIGHT INTO BARRAT ROAD, TURN LEFT RESNICK STREET, PROCEED AND TURN LEFT INTO VOORTREKKER ROAD, PROCEED AND TURN RIGHT INTO ATHOS CENTER TEMPORARY ALLOCATED TAXI RANK.RETURN USING SAME ROUTE.
- 7.1.1.1 KAGISO EXT. 12 TEMPORARY ALLOCATED TAXI RANK (Origin), KRUGERSDORP MAIN TAXI RANK (Pretoria Street) (Destination) GPWRDMKRUDITU0802(1001GF1000CD00050262)FROM KAGISO EXT. 12 TEMPORARY ALLOCATED TAXI RANK, TURN RIGHT INTO GEBA STREET, PROCEED AND PASS MAIN REEF ROAD, LOAD AND OFFLOAD, PROCEED AND TURN LEFT INTO SEBENZISA DRIVE, PROCEED AND TURN RIGHT INTO KAGISO AVENUE, PROCEED TO KAGISO 1, TURN RIGHT INTO DASTILE STREET, PROCEED AND TURN LEFT INTO KAGISO AVENUE, PROCEED AND TURN LEFT INTO MACLEAN STREET, PROCEED AND TURN RIGHT INTO TUDOR ROAD, PROCEED AND TURN LEFT INTO STATION ROAD, PROCEED AND TURN RIGHT INTO TUDOR ROAD, PROCEED AND TURN LEFT INTO STATION ROAD, PROCEED AND TURN RIGHT INTO R28 PAARDEKRAAL ROAD, TURN LEFT INTO COMMISSIONER STREET, TURN RIGHT INTO FOUNTAIN STREET, PROCEED AND TURN RIGHT INTO PRETORIA STREET, PROCEED AND STREET, PROCEED AND TURN RIGHT INTO R28 PAARDEKRAAL ROAD, TURN LEFT INTO COMMISSIONER STREET, TURN RIGHT INTO FOUNTAIN STREET, PROCEED AND TURN RIGHT INTO PRETORIA STREET, PROCEED AND TURN RIGHT INTO FOUNTAIN STREET, PROCEED AND TURN RIGHT INTO PRETORIA STREET, PROCEED AND TURN RIGHT INTO FOUNTAIN STREET, PROCEED AND TURN RIGHT INTO PRETORIA STREET, PROCEED AND ENTER THE KRUGERSDORP PRETORIA STREET MAIN TAXI RANK.

ALTENATIVE ROUTE:

FROM CNR SEBENZISA AND KAGISO DRIVE MINI RANK, TURN LEFT INTO SEBENZISA DRIVE, PROCEED AND PASS KAGISO AVENUE, PROCEED AND TURN LEFT INTO MOOROSI STREET, PROCEED AND TURN LEFT INTO THEMBA DRIVE, PROCEED AND TURN LEFT INTO KAGISO AVENUE, PROCEED AND TURN LEFT INTO OTLEGA DRIVE, PROCEED AND TURN RIGHT INTO K13, PROCEED INTO PAARDEKRAAL DRIVE R28, PROCEED AND TURN LEFT INTO K13, PROCEED AND TURN RIGHT INTO MARKET STREET, PROCEED AND TURN LEFT INTO MOROSI STREET, PROCEED AND TURN LEFT INTO MARKET STREET, PROCEED AND TURN LEFT INTO COMMISSIONER STREET, PROCEED AND TURN RIGHT INTO FOUNTAIN STREET, PROCEED AND TURN RIGHT INTO FOUNTAIN STREET, PROCEED AND TURN RIGHT INTO PRETORIA STREET, PROCEED AND ENTER THE KRUGERSDORP PRETORIA STREET MAIN TAXI RANK.

7.1.1.1 KAGISO EXT. 12 TEMPORARY ALLOCATED TAXI RANK (Origin), KRUGERSDORP KEY-WEST SHOPPING CENTER MAIN TAXI RANK (Destination) - GPWRDMKRUDITU0809(1001GF1000CG00050263)FROM KAGISO EXT. 12 TEMPORARY ALLOCATED TAXI RANK, TURN RIGHT INTO GEBA STREET, PROCEED AND PASS MAIN REEF ROAD, LOAD AND OFFLOAD, PROCEED AND TURN LEFT INTO SEBENZISA DRIVE, PROCEED AND TURN RIGHT INTO KAGISO AVENUE, PROCEED TO KAGISO 1, TURN RIGHT INTO DASTILE STREET, PROCEED AND TURN RIGHT INTO KAGISO AVENUE, PROCEED AND TURN LEFT INTO MACLEAN STREET, PROCEED AND TURN RIGHT INTO TUDOR ROAD, PROCEED AND TURN LEFT INTO MACLEAN STREET, PROCEED AND TURN RIGHT INTO TUDOR ROAD, PROCEED AND TURN LEFT INTO STATION ROAD, PROCEED AND TURN RIGHT INTO WINSOR ROAD, PROCEED AND TURN LEFT INTO MAIN REEF ROAD, PROCEED AND TURN RIGHT INTO BARRAT ROAD, TURN LEFT RESNICK STREET, PROCEED AND TURN LEFT INTO VOORTREKKER ROAD, PASS MONUMENT MALL, PROCEED AND PASS ATHOS CENTER, PROCEED INTO VILJOEN STREET, TURN RIGHT INTO CECIL KNIGHT STREET, PROCEED AND TURN RIGHT INTO RANT-EN-DAL SHOPPING COMPLEX AT CNR ROBERT BROOM DRIVE AND CECIL KNIGHT STREETS, DROP OFF, TURN LEFT AND RETURN TO CECIL KNIGHT STREET, PASS VILJOEN STREET, PROCEED AND TURN LEFT INTO KEY-WEST SHOPPING CENTER TAXI RANK.

PICK UP AND DROP OFF ALONG THE ROUTE.

7.1.1.1 KRUGERSDORP STATION MAIN TAXI RANK (Origin), RANDFONTEIN STATION MAIN TAXI RANK (Destination) -GPWRDMKRUDITU0803(1000CE1001G110050267)FROM KRUGERSDORP STATION TAXI RANK, TURN RIGHT INTO GEORGE NORTON STREET, TURN RIGHT INTO KRUGER STREET AND LEFT INTO MONUMENT STREET, TURN RIGHT INTO R28, DROP OFF AND LOAD AT LINDELANI, PROCEED TO ROAD HOUSE, DROP OFF AND LOAD PROCEED TO DELMAS MILLING COMPANY, DROP OFF AND LOAD, RIGHT INTO CEMETERY STREET,TURN LEFT INTO RAILWAY STREET PROCEED TO RANDFONTEIN STATION TAXI RANK AND

BACK THE SAME ROUTE TO KRUGERSDORP STATION TAXI RANK.

7.1.1.1 KRUGERSDORP MAIN TAXI RANK (Pretoria Street) (Origin), WESTGATE SHOPPING MALL MAIN TAXI RANK (Destination) - GPWRDMKRUDITU0813(1000CD1001GC10050266)FROM KRUGERSDORP MAIN TAXI RANK, TURN LEFT INTO PRETORIA STREET, LEFT INTO MARKET STREET, LEFT INTO R28, RIGHT INTO VOORTREKKERS STREET, PROCEED AND PASS ANTHOS CENTRE, DROP OFF AND LOAD, PROCEED TO MONUMENT MALL, DROP OFF AND LOAD, PROCEED TO WITPOORTJIE STATION, DROP OFF AND LOAD, PROCEED TO WILROGATE, DROP OFF, TURN RIGHT INTO RUHAMAH DRIVE, TURN LEFT INTO BONY-DOONE STREET, TURN LEFT INTO WESTGATE TAXI RANK AND BACK SAME ROUTE.

7.1.1.1 KAGISO EXT. 12 TEMPORARY ALLOCATED TAXI RANK (Origin), LUIPAARDSVLEI STATION MAIN TAXI RANK (Destination) - GPWRDMKRUDITU0801(1001GF1000CV00050265)FROM KAGISO EXT.12 TEMPORARY ALLOCATED TAXI RANK, TURN RIGHT INTO GEBA STREET, PROCEED AND PASS MAIN REEF ROAD, LOAD AND OFFLOAD, PROCEED AND TURN LEFT INTO SEBENZISA DRIVE, PROCEED AND TURN RIGHT INTO KAGISO AVENUE, PROCEED TO KAGISO 1, TURN RIGHT INTO DASTILE STREET, PROCEED AND TURN LEFT INTO AINSLIE AVENUE, PROCEED AND TURN LEFT INTO MACLEAN STREET, PROCEE AND TURN RIGHT INTO TUDOR ROAD, PROCEED AND TURN LEFT INTO MACLEAN STREET, PROCEE AND TURN RIGHT INTO TUDOR ROAD, PROCEED AND TURN LEFT INTO STATION ROAD, PROCEED AND TURN RIGHT INTO WINSOR ROAD, PROCEED AND TURN MAIN REEF ROAD, PROCEE AND TURN RIGHT INTO BARRAT ROAD, PROCEED AND TURN RIGHT INTO THE LUIPAARDSVLEI STATION MAIN TAXI RANK.

DROP OFF AND PICK UP ALONG THE ROUTE.

RETURN ROUTE THE SAME UNTIL SEBENZISA DRIVE:

TURN RIGHT INTO SEBENZISA DRIVE, PROCEED TO RIVERSIDE, TURN LEFT INTO MOOROSI STREET, PROCEED AND TURN LEFT INTO THEMBA DRIVE, PROCEED AND TURN RIGHT INTO KAGISO AVENUE, PROCEED PASS KAGISO MALL, PROCEED AND PASS OLD RANDFONTEIN ROAD, PROCEED AND PASS KAGISO EXT 9, PROCEED INTO SAN PIPER STREET, PROCEED AND TURN LEFT INTO GEBA STREET, PROCEED AND TURN RIGHT INTO KAGISO EXT. 12 TEMPORARY ALLOCATED TAXI RANK

7.1.1.1 KAGISO EXT. 12 TEMPORARY ALLOCATED TAXI RANK (Origin), BOLITONIA MILL STREET DROP OFF POINT (Destination) - GPWRDMKRUDITU0811(1001GF1001GJ00050264)FROM KAGISO EXT. 12 TEMPORARY ALLOCATED TAXI RANK, TURN RIGHT INTO GEBA STREET, PROCEED AND PASS MAIN REEF ROAD, LOAD AND OFFLOAD, PROCEED AND TURN LEFT INTO SEBENZISA DRIVE, PROCEED AND TURN RIGHT INTO KAGISO AVENUE, PROCEED TO KAGISO 1, TURN RIGHT INTO DASTILE STREET, PROCEED AND TURN LEFT INTO AINSLIE AVE, PROCEED AND TURN LEFT INTO MACLEAN STREET, PROCEED AND TURN RIGHT INTO TUDOR ROAD, PROCEED AND TURN LEFT INTO STATION ROAD, PROCEED AND TURN RIGHT INTO WINSOR ROAD, PROCEED AND TURN RIGHT R28 PAARDEKRAAL ROAD, TURN LEFT LUIPAARD STREET, PROCEED AND TURN LEFT INTO MILL STREET DROP OFF POINT,

RETURN TO PRETORIA STREET MAIN TAXI RANK: USING THE FOLLOWING ROUTE: FROM MILL STREET TURN RIGHT TURN RIGHT INTO LUIPAARD STREET, PROCEED AND TURN LEFT INTO KRUGER STREET, TURN LEFT INTO PETORIA STREET, RIGHT INTO THE PRETORIA STREET MAIN RANK.

7.1.1.2 KAGISO (Kagiso Ext) (Origin), Luipaardsvlei (Krugersdorp) (Destination) -

GPWRDM(KRUDITU)0802(135EVF1204SM00132916)FROM KAGISO EXT.12 TEMPORARY ALLOCATED TAXI RANK, LOAD, TURN RIGHT INTO GEBA STREET, PROCEED AND PASS MAIN REEF ROAD, LOAD AND OFFLOAD, PROCEED AND TURN LEFT INTO SEBENZISA DRIVE, PROCEED AND TURN RIGHT INTO KAGISO AVENUE, PROCEED TO KAGISO 1, TURN RIGHT INTO DASTILE STREET, PROCEED AND TURN LEFT INTO AINSLIE AVENUE, PROCEED AND TURN LEFT INTO MACLEAN STREET, PROCEE AND TURN RIGHT INTO TUDOR ROAD, PROCEED AND TURN LEFT INTO STATION ROAD, PROCEED AND TURN RIGHT INTO WINSOR ROAD, PROCEED AND TURN MAIN REEF ROAD, PROCEE AND TURN RIGHT INTO WINSOR ROAD, PROCEED AND TURN MAIN REEF ROAD, PROCEE AND TURN RIGHT INTO BARRAT ROAD, PROCEED AND TURN RIGHT INTO THE LUIPAARDSVLEI STATION MAIN TAXI RANK, DROP OFF AND LOAD

DROP OFF AND PICK UP ALONG THE ROUTE.

RETURN ROUTE THE SAME UNTIL SEBENZISA DRIVE:

TURN RIGHT INTO SEBENZISA DRIVE, PROCEED TO RIVERSIDE, TURN LEFT INTO MOOROSI STREET, PROCEED AND TURN LEFT INTO THEMBA DRIVE, PROCEED AND TURN RIGHT INTO KAGISO AVENUE, PROCEED PASS KAGISO MALL, PROCEED AND PASS OLD RANDFONTEIN ROAD, PROCEED AND PASS KAGISO EXT 9, PROCEED INTO SAN PIPER STREET, PROCEED AND TURN LEFT INTO GEBA STREET, PROCEED AND TURN RIGHT INTO KAGISO EXT. 12 TEMPORARY ALLOCATED TAXI RANK, DROP OFF AND LOAD.

7.1.1.2 KRUGERSDORP STATION MAIN TAXI RANK (Origin), Burgersfort Taxi Rank (Destination) -

GPWRDM(KRUDITU)0824(1000CE5000ZA10132917)FROM KAGISO LERATONG MAIN TAXI RANK LOAD, TURN RIGHT INTO ADCOCK STREET, TURN RIGHT INTO MAIN REEF ROAD TO RANDFONTEIN, PROCEED AND TURN RIGHT INTO M13 PROCEED STRAIGHT AND JOIN R28, PROCEED STRAIGHT AND JOIN N1, OFF RAMP INTO ZAMBEZI TURN LEFT INTO MOLOTO ROAD PROCEED AND TURN RIGHT INTO DENNILTON GROBLERSDAL ROAD PROCEED STRAIGHT AND TURN LEFT INTO R25, PROCEED STRAIGHT AND PASS GROBLERSDAL, PASS MOTETEMA, PASS TAFELKOP, PROCEED TO JANE FURSE PROCEED STRAIGHT INTO BURGERSFORT TAXI RANK, DROP OFF AND LOAD

RETURN BACK THE SAME ROUTE.

FROM KRUGERSDORP MAIN TAXI RANK LOAD, PROCEED STRAIGHT INTO FOUNTAIN STREET, TURN RIGHT INTO VON BRANDIS STREET, TURN RIGHT INTO FOURTH AVENUE, TURN LEFT INTO ROBERT BROOM STREET, TURN RIGHT INTO R563, PROCEED INTO FOURWAY STOP, PROCEED AND PASS STERKFONTEIN HOSPITAL, PROCEED STRAIGHT INTO MARUPENG, PROCEED STRAIGHT INTO FESTIVE, PROCEED AND TURN

LEFT INTO R560 TO BEKKERSKOOL, PROCEED STRAIGHT INTO SCHUMBURG SCHOOL, PROCEED STRAIGHT AND PASS SKEERPOORT DROP OF AND LOAD, PROCEED AND TURN LEFT INTO R511, TURN RIGHT INTO CROCODILE ROAD, PROCEED STRAIGHT INTO BRITS MAIN TAXI RANK DROP OFF AND LOAD, AND RETURN BACK SAME ROUTE TO KRUGERSDORP MAIN TAXI RANK.

7.1.1.2 MAIN REEF (R28) (Krugersdorp) (Origin), R375 (Mareetsane) (Destination) -GPWRDM(KRUDITU)0816(135HA8632MQD10132918)FROM LUIPAARDSVLEI (MAIN REEF ROAD) TAXI RANK LOAD, TURN RIGHT MAIN REEF ROAD ONTO R28, TURN INTO DUNCAN, TURN RIGHT INTO BOTHA. PROCEED TO R47, PASS VENTERSDORP VIA COLIGNY, AND TURN RIGHT INTO R505. PROCEED AND TURN LEFT INTO R61 WHICH BECOMES R11. PROCEED AND TURN RIGHT INTO R375. TURN LEFT ONTO GRAVEL ROAD INTO KHUNWANA AND RETURN ON THE SAME ROUTE.

- 1) AOGPGP0116840 2) MJ SEKGOBELA 5802155868080 6
- 4) not available New OL
- 6)
- 7.1.) Proposed List of Routes
- 7.1.1.) Minibus taxi-type service

- 3) 3074 LEMBEDE STREET, MOHLAKENG, RANDFONTEIN, 1759 RANDFONTEIN TAXI OWNERS ASSOCIATION
- 5) 1 x 13 (Seating)
- Gazette Number: GPGWR147 (15 Jun 2015)
- 7.1.1.1. RANDFONTEIN STATION MAIN TAXI RANK (Origin), BRANDVLEI MINI TEMPORARY ALLOCATED TAXI RANK (Destination) GPWRDMRATOA1609(1001G11001G600050258)FROM RANDFONTEIN STATION MAIN TAXI RANK, LOAD, TURN RIGHT INTO STATION STREET, TURN LEFT INTO SUTHERLAND STREET, PROCEED TURN LEFT INTO POLLOCK STREET, PROCEED INTO 6TH STREET, PROCEED, TURN RIGHT INTO UNIE STREET IN RANDGATE, DROP OFF AND LOAD, PROCEED TURN LEFT INTO STEGMAN, PROCEED TURN RIGHT INTO BOTHA, PROCEED JOIN R41 PAST MASTER SHOPPING COMPLEX, DROP OFF AND LOAD, PROCEED PAST SUNGATE, DROP OFF AND LOAD, PROCEED UP TO FOURWAY STOP, PROCEED PASS BRADVLEI TEMPORARY ALLOCATED TAXI RANK AND TURN LEFT INTO N14, DROP OFF AND LOAD AT SUNRISE SUPERMARKERT, PROCEED WITH N14 PAST DENNY'S MUSHROOM, DROP OFF AND LOAD, PROCEED TURN LEFT TO VOLSTRUISE R41, PROCEED PAST BOTHA FARM DROP OFF AND LOAD, RETURN TO BRANVLEI TEMPORARY ALLOCATED TAXI RANK, DROP OFF AND LOAD AND BACK SAME ROUTE TO RANDFONTEIN STATION MAIN TAXI RANK
- 7.1.1.2. RANDFONTEIN STATION MAIN TAXI RANK (Origin), CARLETONVILLE MAIN TAXI RANK (Destination) -GPWRDMRATOA1613(1001G110000M10050259)FROM RANDFONTEIN STATION MAIN TAXI RANK, LOAD, TURN RIGHT INTO STATION STREET, TURN LEFT INTO SUTHERLAND STREET, TURN RIGHT INTO FEDLER, PROCEED AND TURN RIGHT INTO MERCEDES ROAD, PROCEED AND TURN RIGHT INTO R559, PROCEED PASS FINSBURY, PROCEED PASS HIGHWAY SPAR, PROCEED PASS VLEIKOP, PROCEED.AND TURN RIGHT INTO R501, PROCEED PASS BLYBANK, PROCEED AND JOIN RAILWAY STREET, PROCEED AND TURN LEFT INTO ANNAN ROAD, PROCEED AND TURN RIGHT AT FOURWAY STOP INTO ONYX DRIVE, TURN LEFT INTO CARLTONVILLE MAIN TAXI RANK, DROP OFF AND LOAD.RETURN USING SAME ROUTE
- 7.1.1.3. RANDFONTEIN STATION MAIN TAXI RANK (Origin), BARAGWANATH MAIN TAXI RANK (JOHANNESBURG) (Destination) - GPWRDMRATOA1620(1001G11001GE10050260)FROM RANDFONTEIN STATION MAIN TAXI RANK, LOAD, TURN RIGHT INTO STATION STREET, TURN LEFT INTO SUTHERLAND, PROCEED AND TURN RIGHT INTO R28, PROCEED AND TURN LEFT INTO R559, PROCEED AND TURN LEFT INTO ROODEPOORT ROAD, PROCEED UNTIL T-JUNCTION, TURN RIGHT INTO R558, PROCEED TO PROTEA GLEN, DROP OFF, PROCEED AND TURN LEFT INTO REDCURREN STREET, DROP OFF, PROCEED INTO NDABA ROAD, PROCEED TO T-JUNCTION, DROP OFF, TURN LEFT INTO OLD POSCHEFSTROOM ROAD, PROCEED AND TURN LEFT INTO BARAGWANATH MAIN TAXI RANK, DROP OFF AND LOAD.

RETURN BACK USING SAME ROUTE.

- 7.1.1.4. RANDFONTEIN STATION MAIN TAXI RANK (Origin), VEREENIGING MAIN TAXI RANK (Destination) -GPWRDMRATOA1611(1001G11001GD10050257)FROM RANDFONTEIN STATION MAIN TAXI RANK, LOAD, TURN RIGHT INTO STATION STREET, TURN LEFT INTO SUTHERLAND STREET, PROCEED AND TURN RIGHT INTO R28, PROCEED PASS MOHLAKENG TOWNSHIP, PROCEED PASS WESTONARIA, PROCEED PASS POORTJIE, PROCEED UNTIL T-JUNCTION, TURN RIGHT INTO GOLDEN HIGHWAY, TURN LEFT INTO MOSHOESHOE STREET IMMEDIATELY TURN RIGHT INTO ADAM ROAD, DROP OFF AND LOAD, PROCEED STRAIGHT TO SEBOKENG ZONE 14, DROP OFF AND LOAD, PROCEED TO VEREENIGING MAIN TAXI RANK ON BASE 24, DROP OFF AND LOAD.RETURN BACK WITH SAME ROUTE.
- 7.1.1.5. RANDFONTEIN MAIN TAXI RANK (Origin), LENASIA MAIN TAXI RANK (JOHANNESBURG) (Destination) -GPWRDMRATOA1606(1001G51001FY10050256)FROM RANDFONTEIN STATION MAIN TAXI RANK, LOAD, TURN RIGHT INTO STATION STREET, TURN LEFT INTO SUTHERLAND STREET, PROCEED AND TURN RIGHT INTO R28, PROCEED AND TURN LEFT INTO R559, PROCEED AND TURN RIGHT INTO R558, PROCEED AND TURN LEFT INTO LENASIA ROAD, PROCEED AND CROSS RAILWAY LINE, PROCEED AND TURN RIGHT INTO LENASIA DRIVE, DROP OFF, PROCEED AND TURN LEFT INTO ROSE AVENUE, DROP OFF, TURN LEFT INTO LENASIA MAIN TAXI RANK. DROP OFF AND LOAD.RETURN SAME ROUTE
- 7.1.1.6. RANDFONTEIN STATION MAIN TAXI RANK (Origin), WESTONARIA MAIN TAXI RANK (DAVIES STREET) (Destination) - GPWRDMRATOA1618(1001G11000VO10050255)FROM RANDFONTEIN STATION MAIN TAXI RANK, LOAD, TURN RIGHT INTO STATION STREET, PROCEED AND TURN LEFT INTO SUTHERLAND STREET, PROCEED AND TURN RIGHT INTO MAIN REEF ROAD PROCEED EXITING RANDFONTEIN TOWN, PROCEED PASS MOHLAKENG, PROCEED PASS DONALDSON DAM, PROCEED PASS BEKKERSDAL ROAD, PROCEED AND

TURN RIGHT INTO EDWARD STREET, DROP OFF, PROCEED TO FOURWAY STOP, DROP OFF, PROCEED PASS FOURWAY STOP, PROCEED INTO EDWARD STREET AND ENTER WESTONARIA MAIN TAXI RANK, DROP OFF AND LOAD.

RETURN ROUTE:

TURN RIGHT INTO FORBES STREET, TURN LEFT INTO BOTHA STREET, TURN RIGHT INTO EDWARDS, AND PROCEED ON SAME ROUTE AS ON FORWARD TRIP FROM HERE ONWARDS.

- 7.1.1.7. RANDFONTEIN STATION MAIN TAXI RANK (Origin), FINSBURY TEMPORARY ALLOCATED TAXI RANK (Destination) - GPWRDMRATOA1612(1001G11001G700050253)FROM RANDFONTEIN STATION MAIN TAXI RANK, LOAD, TURN RIGHT INTO STATION STREET, PROCEED AND TURN LEFT INTO 2ND STREET, PROCEED AND TURN RIGHT INTO FEDLER STREET, PROCEED AND TURN RIGHT INTO MERCEDES ROAD, PROCEED AND TURN RIGHT INTO R559, PROCEED UNTIL FOURWAY-STOP, TURN RIGHT KOPER STREET, TURN LEFT INTO AMATOLA STREET, DROP OFF AND LOAD, PROCEED AND TURN RIGHT INTO BLOUBERG STREET, DROP OFF AND LOAD, PROCEED AND TURN LEFT INTO HEXRIVIER, DROP OFF AND LOAD, PROCEED AND TURN RIGHT INTO DRAKENSBURG STREET, DROP OFF AND LOAD, PROCEED TO MARK STREET PASS FINSBURY TAXI RANK, DROP OFF AND LOAD, PROCEED AND TURN LEFT INTO PEACEHEAVEN TAXI RANK, DROP OFF AND LOAD, TURN RIGHT AND JOIN MARK STREET, PROCEED AND TURN RIGHT INTO STATION STREET, DROP OFF AND LOAD, PROCEED AND TURN LEFT INTO R559, PROCEED PASS HIGHWAY SPAR, DROP OFF AND LOAD, PROCEED TO VLEIKOP, DROP OFF AND LOAD, PROCEED UNTILL MARTINS FUNERAL PARLOUR. RETURN BACK THE SAME ROUTE, THROUGH FINSBURY TEMPORARY ALLOCATED TAXI RANK AND BACK TO RANDFONTEIN STATION MAIN TAXI RANK.
- 7.1.1.8. RANDFONTEIN STATION MAIN TAXI RANK (Origin), WESTGATE SHOPPING MALL MAIN TAXI RANK (Destination) -GPWRDMRATOA1602(1001G11001GC10050251)FROM RANDFONTEIN STATION MAIN TAXI RANK, LOAD, TURN LEFT INTO RAILWAY STREET, TURN LEFT INTO MAIN REEF ROAD R28 AND PROCEED UNTIL ROBOTS, PROCEED AND JOIN WINDSOR ROAD, PROCEED AND TURN RIGHT INTO MAIN REEF ROAD TO ROODEPOORT, TURN LEFT INTO WILGESPRUIT ROAD, TURN RIGHT INTO WESTGATE SHOPPING COMPLEX AND TURN RIGHT AGAIN INTO THE WESTGATE MALL MAIN TAXI RANK, DROP OFF AND LOAD.RETURN USING SAME ROUTE
- 7.1.1.9. RANDFONTEIN STATION MAIN TAXI RANK (Origin), KRUGERSDORP STATION MAIN TAXI RANK (Destination) -GPWRDMRATOA1619(1001G11001GA10050250)FROM RANDFONTEIN STATION MAIN TAXI RANK, LOAD, TURN LEFT INTO RAILWAY STREET, PROCEED TO DELMAS 3-WAY STOP, TURN LEFT INTO R28 PASS UNCLE HARRY'S ROADHOUSE, DROP OFF AND LOAD, PROCEED TO ROBENSON STATION, DROP OFF AND LOAD, PROCEED TO MILLSIDE, DROP OFF AND LOAD, PROCEED TO WESTRAND MINE, DROP OFF AND LOAD, PROCEED AND TURN LEFT INTO MONUMENT STREET, PROCEED AND TURN RIGHT INTO STATION STREET, PROCEED TO KRUGERSDORP STATION RANK, PROCEED AND TURN LEFT INTO MARKET STREET, DROP OFF, PROCEED AND TURN LEFT INTO COMMISSIONER, PROCEED TO ACKERMANS STORE, DROP OFF, PROCEED AND TURN LEFT INTO MONUMENT STREET, PROCEED AND ENTER THE KRUGERSDORP STATION MAIN TAXI RANK, DROP OFF AND LOAD. BACK THE SAME ROUTE
- 7.1.1.1 MOHLAKENG MINI TAXI RANK (Origin), LERATONG HOSPITAL MAIN TAXI RANK (Destination) -GPWRDMRATOA1603(1001G31001FB10050249)FROM MOHLAKENG MINI RANK AT RALERATA STREET, LOAD, PROCEED TO RALERATA STREET, TURN LEFT INTO R559 AND AT 4-WAY STOP TURN RIGHT INTO R28, PROCEED TO MAIN REEF ROAD, TURN RIGHT INTO LISTER STREET, DROP OFF AND LOAD AT SIR ALBERT HOSPITAL, PROCEED TO BHONGWENI VILLAGE, DROP OFF AND LOAD, PROCEED AND TURN RIGHT INTO OLD MAIN REEF ROAD, PROCEED TO AZAADVILLE, DROP OFF AND LOAD, PROCEED PASS POWER STATION, DROP OFF AND LOAD AT KAGISO MALL, PROCEED, PROCEED UNTILL T-JUNCTION, TURN RIGHT INTO GEBA ROAD, PROCEED TO THE ROBOTS, DROP OFF AND LOAD, TURN LEFT INTO MAIN REEF ROAD. PROCEED AND TURN LEFT INTO ADCOCK ROAD, PROCEED AND TURN LEFT INTO LERATONG HOSPITAL MAIN TAXI RANK, DROP OFF AND LOAD.

AND BACK THE SAME ROUTE

ALTERNATIVELY FROM MAIN REEF ROAD, PROCEED PASS LISTER STREET, PROCEED AND TURN RIGHT INTO OLD MAIN REEF ROAD AT UNCLE HARRY'S, PROCEED TO AZAADVILLE, DROP OFF AND LOAD, PROCEED PASS POWER STATION, DROP OFF AND LOAD AT KAGISO MALL, PROCEED, PROCEED UNTILL T-JUNCTION, TURN RIGHT INTO GEBA ROAD, PROCEED TO THE ROBOTS, DROP OFF AND LOAD, TURN LEFT INTO MAIN REEF ROAD. PROCEED AND TURN LEFT INTO ADCOCK ROAD, PROCEED AND TURN LEFT INTO LERATONG HOSPITAL MAIN TAXI RANK, DROP OFF AND LOAD. AND BACK THE SAME ROUTE

AFTER 8:30 AM: DEPARTURE COMMENSES FROM RANDFONTEIN STATION MAIN TAXI RANK AS FOLLOWS: TURN LEFT INTO RAILWAY STREET, PROCEED AND TURN LEFT INTO MAIN REEF ROAD. PROCEED AND TURN RIGHT INTO OLD MAIN REEF, PROCEED TO AZAADVILLE, DROP OFF AND LOAD, PROCEED PASS POWER STATION, DROP OFF AND LOAD AT KAGISO MALL, PROCEED, PROCEED UNTILL T-JUNCTION, TURN RIGHT INTO GEBA ROAD, PROCEED TO THE ROBOTS, DROP OFF AND LOAD, TURN LEFT INTO MAIN REEF ROAD.

PROCEED AND TURN LEFT INTO ADCOCK ROAD, PROCEED AND TURN LEFT INTO LERATONG HOSPITAL MAIN TAXI RANK, DROP OFF AND LOAD AND BACK THE SAME ROUTE

- 7.1.1.1 MOHLAKENG MAIN TAXI RANK (@ Four Square shopping complex) (Origin), COOKE 1,2 & 3 MINE MINI TAXI RANK (Destination) - GPWRDMRATOA1622(1001FZ1001G800050248)FROM MOHLAKENG MAIN TAXI RANK AT FOURSQUARE SHOPPING MALL, LOAD, TURN RIGHT INTO RALERATA STREET, PROCEED PASS MUNICIPALITY OFFICES, PROCEED EXITING MOHLAKENG TOWNSHIP, TURN RIGHT INTO ZUURBEKOM ROAD, PROCEED PASS TOEKOMSRUS, PROCEED PASS MOHLAKENG EXTENSION SEVEN, PROCEED TURN RIGHT INTO COOKE 1 MINI TAXI RANK, DROP OFF AND LOAD, AND TURN BACK TO ZUURBEKOM ROAD, TURN RIGHT INTO ZUURBEKOM ROAD, PROCEED TURN RIGHT INTO R28 (WESTONARIA ROAD), PROCEED AND TURN LEFT INTO COOKE 2 MINI TAXI RANK, DROP OFF AND LOAD, PROCEED TO COOKE 3 MINI TAXI RANK, DROP OFF AND LOAD.BACK SAME ROUTE.
- 7.1.1.1 MOHLAKENG MAIN TAXI RANK (@ Four Square shopping complex) (Origin), RANDFONTEIN STATION MAIN TAXI RANK (VIA AUREUS INDUSTRIAL AREA) (Destination) - GPWRDMRATOA1623(1001FZ1001GB00050245)FROM MOHLAKENG MAIN TAXI RANK AT FOUR SQUARE SHOPPING MALL, LOAD, TURN LEFT INTO RALERATA STREET, PROCEED PAST MUNICIPALITY OFFICES, PROCEED EXITING MOHLAKENG LOCATION, TURN LEFT INTO R559, PROCEED AND CROSS R28 FOURWAY-STOP, PROCEED TURN LEFT INTO DODGE STREET, PROCEED TURN LEFT INTO STEYER STREET, PROCEED TO AUREUS, PROCEED TO PANELBEATERS, DROP OFF AND LOAD, PROCEED INTO FEDLER STREET, DROP OFF AND LOAD, PROCEED TURN LEFT INTO THE RANDFONTEIN STATION MAIN TAXI RANK, DROP OFF AND LOAD

ALTERNATIVELY: FROM R559; PROCEED WITH R559 PASS DODGE STREET AND TURN RIGHT INTO BUSSING STREET DROP OFF AND LOAD, PROCEED TO AUREUS, PROCEED AND TURN RIGHT INTO MERCEDES STREET, 'PROCEED TURN LEFT INTO FEDLER, PROCEED AND TURN LEFT INTO RANDFONTEIN MAIN TAXI RANK, DROP OFF AND LOAD.BACK THE SAME ROUTE

- 7.1.1.1 RANDFONTEIN STATION MAIN TAXI RANK (Origin), RIETVLEI EXT 1 & 2 TAXI RANK (Destination) -GPWRDMRATOA1605(1001G11001G400050237)REITVLEI 1 FROM RANDFONTEIN STATION MAIN TAXI RANK, LOAD, TURN LEFT INTO RAILWAY STREET, TURN RIGHT INTO 9TH STREET, TURN LEFT INTO MAIN REEF ROAD, TURN RIGHT INTO R41 ROAD, PROCEED PASS REITVALLEI EXT 2&3, TURN RIGHT INTO SAN PIPER, PROCEED AND TURN LEFT INTO SWANNEVILL MAIN TAXI RANK, DROP OFF AND LOAD. RETURN USING THE SAME ROUTE. REITVLEI 2 FROM RANDFONTEIN STATION MAIN TAXI RANK, LOAD TURN LEFT INTO RAILWAY STREET, TURN RIGHT INTO 9TH STREET, TURN LEFT INTO MAIN REEF ROAD, TURN RIGHT INTO RAILWAY STREET, TURN RIGHT INTO 9TH STREET, TURN LEFT INTO MAIN REEF ROAD, TURN RIGHT INTO R41 ROAD, PROCEED AND TURN RIGHT INTO BASHAAD AVENUE, DROP OFF, TURN RIGHT INTO THIRD AVENUE, DROP OFF, PROCEED AND TURN LEFT INTO REITVALEI MAIN TAXI RANK, DROP OFF AND LOAD BACK THE SAME ROUTE.
- 7.1.1.1 MOHLAKENG MAIN TAXI RANK (@ Four Square shopping complex) (Origin), GREENHILLS/ RANDGATE MAIN TAXI RANK (Destination) GPWRDMRATOA1624(1001FZ1001G900050244)FROM MOHLAKENG MAIN TAXI RANK AT FOURSQUARE SHOPPING MALL, LOAD, TURN LEFT INTO RALERATA STREET, PROCEED AND EXIT MOHLAKENG TOWNSHIP, TURN LEFT INTO R559, PROCEED AND TURN LEFT INTO R28 PROCEED AND JOIN MAIN REEF ROAD, PROCEED AND PASS RANDFONTEIN TOWN, PROCEED TO CENTRAL SHOPPING COMPLEX, DROP OFF AND LOAD, PROCEED TO DELMAS MILLING COMPNY, DROP OFF AND LOAD, TURN LEFT INTO CEMETARY ROAD, PROCEED AND TURN RIGHT INTO NOORD STREET, PROCEED OVER THE BRIDGE, PASS HOMESTEAD AVENUE, PROCEED AND TURN LEFT INTO GREENHILL AVENUE, DROP OFF AND LOAD, PROCEED AND TURN LEFT INTO GREENHILL AVENUE, DROP OFF AND LOAD, PROCEED TO GREENHILLS MAIN TAXI RANK, DROP OFF AND LOAD, PROCEED AND TURN RIGHT INTO STEGMAN STREET, DROP OFF AND LOAD, PROCEED AND TURN LEFT INTO LAZAR STREET, PROCEED TO RANGRATE SPAR, DROP OFF AND LOAD, TURN LEFT INTO LAZAR STREET, PROCEED INTO 6TH STREET, TURN RIGHT INTO TUBBS STREET, PROCEED AND TURN RIGHT INTO STATION MAIN TAXI RANK, DROP OFF INTO MAIN TAXI RANK, RETURN BACK USING SAME ROUTE
- 7.1.1.1 MOHLAKENG MAIN TAXI RANK (@ Four Square shopping complex) (Origin), KRUGERSDORP STATION MAIN TAXI RANK (Destination) - GPWRDMRATOA1627(1001FZ1001GA10050242)FROM MOHLAKENG FOUR SQUARE MAIN TAXI RANK, LOAD, TURN LEFT INTO RALERATA STREET, PROCEED AND TURN LEFT INTO R559, PROCEED TO FOURWAY STOP, TURN RIGHT INTO R28, PROCEED AND TURN LEFT INTO FIRST STREET, PROCEED TO T-JUNCTION, TURN RIGHT INTO FEDLER STREET, PROCEED INTO RAILWAY STREET, PROCEED TO DELMAS 3-WAY STOP, TURN LEFT INTO R28, PROCEED PASS UNCLE HARRY'S ROADHOUSE, PROCEED PASS ROBENSON STATION, PROCEED MILLSIDE STATION, DROP OFF AND LOAD, PROCEED TO WESTRAND MINE, DROP OFF AND LOAD, TURN LEFT INTO MONUMENT STREET, PROCEED AND TURN RIGHT INTO STATION STREET, DROP OFF AND LOAD, PROCEED AND TURN LEFT INTO KRUGERSDORP STATION MAIN TAXI RANK,

PROCEED AND TURN LEFT INTO MARKET STREET, PROCEED AND TURN LEFT INTO COMMISSIONER STREET, PROCEED TO ACKERMANS STORE DROP OFF, PROCEED AND TURN LEFT INTO MONUMENT STREET, PROCEED TO KRUGERSDORP STATION MAIN TAXI RANK, DROP OFF AND LOAD.

RETURN ON SAME ROUTE

7.1.1.1 MOHLAKENG MAIN TAXI RANK (@ Four Square shopping complex) (Origin), RANDFONTEIN STATION MAIN TAXI RANK (and Village Street Taxi Rank) (Destination) - GPWRDMRATOA1601(1001FZ1001G000050240)FROM MOHLAKENG FOUR SQUARE MAIN TAXI RANK, LOAD, TURN LEFT INTO RALERATA STREET AND PROCEED THROUGH RALERATA STREET AND TURN LEFT INTO R559, AT 4-WAY STOP TURN RIGHT INTO R28, TURN RIGHT INTO FIRST STREET, PROCEED AND TURN LEFT INTO FEDLER STREET, TURN LEFT INTO RANDFONTEIN STATION MAIN TAXI RANK, DROP OFF AND LOAD. RETURN SAME ROUTE

ALTERNATIVELY AFTER R28, PROCEED AND TURN LEFT INTO SECOND STREET, TURN RIGHT INTO VILLAGE STREET, DROP OFF AND LOAD AT VILLAGE TAXI RANK, PROCEED AND TURN LEFT INTO SUTHERLAND STREET, PROCEED AND TURN RIGHT INTO FEDLER STREET AND TURN LEFT INTO THE RANDFONTEIN STATION MAIN TAXI RANK, DROP OFF AND LOAD.

AND RETURN BACK ON THE SAME ROUTE.

7.1.1.1 RANDFONTEIN STATION MAIN TAXI RANK (Origin), PARK CITY MAIN TAXI RANK (Johannesburg) (Destination) -GPWRDMRATOA1604(1001G11000Z710050239)DEPARTURE FROM RANDFONTEIN STATION MAIN TAXI RANK, LOAD, TURN LEFT INTO RAILWAY STREET, PROCEED AND TURN RIGHT INTO NINETH STREET PROCEED AND TURN LEFT INTO R28 (MAIN REEF ROAD) UP TO THE ROBOTS, TURN RIGHT INTO R41, PROCEED AND PASS RIETVALLEI, PROCEED PASS LERATONG FOUR-WAY STOP, PROCEED PASS WITPOORTJIE, PROCEED PASS ROODEPOORT, PROCEED PASS ROBERTVILLE DROP OFF, PROCEED HIGHGATE DROP OFF, PROCEED PASS CRISIS STATION DROP OFF, PROCEED PASS LANGLAAGTE STATION, PROCEED PASS FORDSBURG, DROP OFF, PROCEED INTO MARKET STREET, PROCEED PASS WEST STREET DROP OFF, PROCEED PASS SOUR STREET, PROCEED PASS TO LOVEDAY STREET DROP OFF, PROCEED TO RISSIK STREET, DROP OFF, PROCEED TO KERK STREET DROP OFF, PROCEED AND TURN RIGHT INTO DE VILILERS, TURN LEFT INTO WANDERERS MAIN TAXI RANK, DROP OFF AND LOAD.

RETURN FROM PARK CITY TAXI RANK, TURN LEFT INTO WANDERERS STREET LEFT INTO WOLMARANS, PROCEED AND JOIN SMITH STREET, PROCEED AND JOIN M2 WEST, PROCEED TO MAIN REEF ROAD IN ROODEPOORT, PROCEED TO R41 UP TO RANDFONTEIN MAIN REEF ROAD, TURN LEFT INTO R28, TURN RIGHT INTO 8TH STREET TURN LEFT INTO RAILWAY STREET, TURN RIGHT INTO RANDFONTEIN MAIN TAXI RANK.

3) 1957 LUTHULI STREET, DOBSONVILLE, ROODEPOORT, 1864 DOBSONVILLE

ASSOCIATION 5) 1 x 15 (Seating)

Gazette Number:

ROODERPOORT LERATONG JOHANNESBURG TAXI

GPGWR147 (15 Jun 2015)

- 1) AOGPGP0116958 2) DR MOILOA 4012140283087 0
- 4) not available New OL
- 6)
- 7.1.) Proposed List of Routes
- 7.1.1.) Minibus taxi-type service
- 7.1.1.1. SWANEVILLE (LUSAKA) TEMPORARY ALLOCATED TAXI RANK AT THE BEGINNING OF SAN PIPER STREET (Origin), WESTGATE SHOPPING MALL MAIN TAXI RANK (Destination) -GPCOJ(DRLJTA)1113.A1(1001S21001GC10058613)FROM SWANNEVILLE 1, 2, 3 TEMPORARY ALLOCATED TAXI RANK, LOAD, TURN RIGHT INTO SAND PIPER ROAD, PROCEED INTO KAGISO AVENUE, PROCEED AND PASS KAGISO EXTENSION 12, TURN RIGHT INTO GEBA STREET, TURN RIGHT TO RANDFONTEIN ROAD, TURN LEFT INTO CORLET DRIVE, TURN RIGHT INTO PROGRESS ROAD, TURN LEFT INTO MAIN REEF ROAD, TURN RIGHT INTO WILGESPRUIT ROAD, TURN RIGHT INTO WESTGATE SHOPPING COMPLEX

RETURN ROUTE: SAME ROUTE BACK TO SWANNEVILLE TEMPORARY ALLOCATED TAXI RANK

7.1.1.2. SWANEVILLE (LUSAKA) TEMPORARY ALLOCATED TAXI RANK AT THE BEGINNING OF SAN PIPER STREET (Origin), WESTGATE SHOPPING MALL MAIN TAXI RANK (Destination) -

GPCOJ(DRLJTA)1113(1001S21001GC10058612)FROM SWANNEVILLE 1, 2, 3 TEMPORARY ALLOCATED TAXI RANK TAXI RANK, LOAD, TURN RIGHT INTO SAND PIPER ROAD, PROCEED INTO KAGISO AVENUE, PROCEED AND PASS KAGISO EXTENSION 12, TURN RIGHT INTO GEBA STREET, TURN RIGHT TO RANDFONTEIN ROAD, TURN LEFT INTO ADCOCK STREET, TURN LEFT INTO LERATONG HOSPITAL TAXI RANK, TURN RIGHT INTO ADCOCK ROAD, TURN LEFT INTO RANDFONTEIN ROAD, TURN LEFT INTO NICK TOOMEY ROAD, TURN RIGHT INTO TROY STREET, TURN RIGHT INTO MANUEL STREET, TURN LEFT INTO CAMPBELL STREET, TURN RIGHT INTO HEBEL STREET, TURN RIGHT INTO ETHEL STREET, TURN LEFT INTO NOW WYK STREET, PROCEED INTO STATION STREET, TURN LEFT INTO MAIN REEF ROAD, TURN RIGHT INTO NYWERHEID ROAD, PROCEED INTO ADDERLEY STREET, TURN LEFT INTO SONOP ROAD, TURN RIGHT INTO VAN SANTEN DRIVE, TURN RIGHT INTO WEBBER AVENUE, TURN LEFT INTO DOUGLAS STREET, PROCEED INTO WESTGATE SHOPPING COMPLEX TAXI RANK.

RETURN ROUTE: SAME ROUTE BACK TO SWANNEVILLE TEMPORARY ALLOCATED TAXI RANK

7.1.1.3. SWANEVILLE (LUSAKA) TEMPORARY ALLOCATED TAXI RANK AT THE BEGINNING OF SAN PIPER STREET (Origin), JOHANNESBURG METRO MALL TAXI RANK (Destination) -GPCOJ(DRLJTA)1115.A2(1001S21001RW10119206)STARTING POINT: RIETVALLIE EXT 1,2,3 (SWANEVILLE) RIGHT SANDPIPER, PROCEED INTO KAGISO AVENUE, TURN RIGHT INTO GEBA STREET, TURN RIGHT INTO RANFONTEIN ROAD, TURN LEFT INTO NICK TOOMY ROAD, TURN RIGHT INTO TROY STREET, TURN RIGHT INTO MANUEL STREET, TURN LEFT INTO CAMPBELL STREET, TURN RIGHT INTO HEBEL STREET, TURN RIGHT INTO ETHEL STREET, TURN LEFT INTO STATION STREET, TURN LEFT INTO MAIN REEF ROAD, TURN RIGHT INTO DUMAT STREET, PROCEED INTO MILESTOCK ROAD, TURN LEFT INTO RANDFONTEIN ROAD, PROCEED INTO MANI REEF ROAD, CONTINUE MARKET TURN OFF, CONTINUE MARKET STREET, TURN RIGHT ALBRECHT STREET, TURN LEFT COMMISSIONER STREET, TURN RIGHT JOHN PAGE DRIVE, TURN RIGHT MAIN STREET, TURN RIGHT KRUGER STREET, TURN LEFT COMMISSIONER STREET, TURN RIGHT MAIN STREET, TURN RIGHT MAIN STREET, TURN RIGHT NUGGET STREET, TURN RIGHT MARKET STREET, TURN LEFT END STREET, TURN RIGHT MAIN STREET, TURN RIGHT NUGGET STREET, TURN RIGHT MARKET STREET, TURN LEFT END STREET, TURN LEFT JEPPE STREET, END (C/O JEPPE ST AND POLLY ST)

RETURN USING SAME ROUTE

WITHIN THIS RUOTE THE ARE PICK-UP & DROP-OFF POINTG WHICH ARE ALSO USED AS STARTING POINTS DURING PICK HOURS THAT ARE THE FOLLOWING POINTS: PRINCESS SHOPPING CENTRE; WESTGATE SHOPPING CENTRE; HORISON VIEW SHOPPING CENTRE; WITPOORTJIE STATION; WITPOORTJIE ENGEN FILLING STATION; WITPOORTJIE PICK 'N PAY; AZAADVILLE; WITPOORTJIE SHOPPING CENTRE; LERATONG TAXI RANK; VLAKFONTEIN TAXI RANK; KAGISO EXT 12; COR GEBA & SUNPIPER STREET; EBUMNANDINI

7.1.1.4. SWANEVILLE (LUSAKA) TEMPORARY ALLOCATED TAXI RANK AT THE BEGINNING OF SAN PIPER STREET (Origin), JOHANNESBURG METRO MALL TAXI RANK (Destination) -GPCOJ(DRLJTA)1115.A1(1001S21001RW10058616)STARTING POINT: RIETVALLIE EXT 1,2,3 (SWANEVILLE) RIGHT SUNPIPER, LEFT RANFONTEIN ROAD, RIGHT PAARDEKRAAL, TURN RIGHT INTO VOORTREKKER ROAD, PROCEED INTO ONDEKKERS ROAD, RIGHT INTO NEW CLARE STREET INTO DEVILLE STREET INTO PAARLSHOOP STREET, INTO CENTRAL STREET, INTO MAIN STREET, INTO MARKET STREET, LEFT INTO WEST STREET, OR LEFT INTO SAUER STREET, RIGHT INTO BREE STREET, LEFT INTO KING GEORGE STREET, OR LEFT INTO KLEIN STREET, OR LEFT INTO TWIST STREET, LEFT INTO WOLMARANS STREET, LEFT INTO KING GEORGE TAXI RANK, LEFT INTO WOLMARANS STREET, LEFT INTO HORIZON STREET, RIGHT INTO JEPPE STREET, RIGHT INTO SAUER, LEFT INTO PIM STREET, LEFT INTO METRO MALL TAXI RANK. GOING BACK FROM, LEFT INTO PIM STREET, RIGHT INTO MARGARET MCINGANA, LEFT INTO CARR STREET, LEFT INTO

MARLHEBE STREET, RIGHT INTO BREE STREET, INTO QUEENS STREET, LEFT INTO BATTERY STREET, RIGHT INTO CORRIDOR STREET, INTO BELLONA, RIGHT INTO DEVILLE STREET AND GOING ALL THE WAY BACK SAME TO TOWN.

RETURN USING SAME ROUTE

WITHIN THIS RUOTE THE ARE PICK-UP & DROP-OFF POINTG WHICH ARE ALSO USED AS STARTING POINTS DURING PICK HOURS THAT ARE THE FOLLOWING POINTS: PRINCESS SHOPPING CENTRE; WESTGATE SHOPPING CENTRE; HORISON VIEW SHOPPING CENTRE; WITPOORTJIE STATION; WITPOORTJIE ENGEN FILLING STATION; WITPOORTJIE PICK 'N PAY; AZAADVILLE; WITPOORTJIE SHOPPING CENTRE; LERATONG TAXI RANK; VLAKFONTEIN TAXI RANK; KAGISO EXT 12; COR GEBA & SUNPIPER STREET; EBUMNANDINI

7.1.1.5. SWANEVILLE (LUSAKA) TEMPORARY ALLOCATED TAXI RANK AT THE BEGINNING OF SAN PIPER STREET (Origin), JOHANNESBURG METRO MALL TAXI RANK (Destination) -GPCOJ(DRLJTA)1115(1001S21001RW10058615)STARTING POINT: RIETVALLIE EXT 1,2,3 (SWANEVILLE) RIGHT SAN PIPER, TURN LEFT INTO RANFONTEIN ROAD, TURN RIGHT INTO PAARDEKRAAL, RIGHT HENDRIK POTGIETER ROAD, LEFT NIC DIEDERICHS STREET, INTO PAUL KRUGER, RIGHT JOHN VORSTER STREET, RIGHT J.G STRIJOOM STREET, RIGHT COMELIUS STREET, LEFT ALBERT STREET, LEFT HENDRICK POTGIETER ROAD, LEFT ONDEKKERS ROAD, RIGHT INTO NEW CLARE STREET INTO DEVILLE STREET INTO PAARLSHOOP STREET, INTO CENTRAL STREET, INTO MAIN STREET, INTO MARKET STREET, LEFT INTO WEST STREET, OR LEFT INTO SAUER STREET, RIGHT INTO BREE STREET, LEFT INTO KING GEORGE STREET, OR LEFT INTO KLEIN STREET, OR LEFT INTO TWIST STREET, LEFT INTO WOLMARANS STREET, LEFT INTO KING GEORGE TAXI RANK, LEFT INTO WOLMARANS STREET, LEFT INTO HORIZON STREET, RIGHT INTO JEPPE STREET, RIGHT INTO SAUER, LEFT INTO PIM STREET, LEFT INTO METRO MALL TAXI RANK. GOING BACK FROM, LEFT INTO PIM STREET, RIGHT INTO MARGARET MCINGANA, LEFT INTO CARR STREET, LEFT INTO MARLHEBE STREET, RIGHT INTO BREE STREET, INTO QUEENS STREET, LEFT INTO BATTERY STREET, RIGHT INTO CORRIDOR STREET, INTO BELLONA, RIGHT INTO DEVILLE STREET AND GOING ALL THE WAY BACK SAME TO TOWN

RETURN USING SAME ROUTE

WITHIN THIS RUOTE THE ARE PICK-UP & DROP-OFF POINTG WHICH ARE ALSO USED AS STARTING POINTS DURING PICK HOURS THAT ARE THE FOLLOWING POINTS: PRINCESS SHOPPING CENTRE; WESTGATE SHOPPING CENTRE; HORISON VIEW SHOPPING CENTRE; WITPOORTJIE STATION; WITPOORTJIE ENGEN FILLING STATION; WITPOORTJIE PICK `N PAY; AZAADVILLE; WITPOORTJIE SHOPPING CENTRE; LERATONG TAXI RANK; VLAKFONTEIN TAXI RANK; KAGISO EXT 12; COR GEBA & SUNPIPER STREET; EBUMNANDINI

- 7.1.1.6. RANDFONTEIN STATION MAIN TAXI RANK (Origin), WESTGATE SHOPPING MALL MAIN TAXI RANK (Destination) -GPCOJ(DRLJTA)1114(1001G11001GC10058614)STARTING POINT: RANDFONTEIN STATIOON LEFT FEDLER STREER, RIGHT SIXTH AVE, LEFT MAIN REEF ROAD, RIGHT RANFONTEIN ROAD, LEFT INTO AZAADVILLE OR RIGHT RIETVALLIE EXT 1,2,3 (SWANEVILLE) RIGHT SAND PIPER STREET, RIGHT GEBA STREET, RIGHT RANFONTEIN ROAD, LEFT ADCOCK ROAD, LEFT LERATONT TAXI RANK, RIGHT ADCOCK ROAD, LEFT RANDFONTEIN ROAD, LEFT NICK TOOMEY, RIGHT TROY STREET, RIGHT MANNUEL STREET, LEFT CAMBELL STREET, RIGHT HEBEL STREET, RIGHT ETHEL STREET, LEFT VAN WYK STREET, STATION STREET, LEFT MAIN REEF ROAD, RIGHT & LEFT INTO SONOP STREET, LEFT INTO VAN SANLEN STREET, RIGHT INTO WEBER STREET, LEFT INTO DOUGLAS STREET, INTO WESTGATE TAXI RANK, RIGHT INTO LEWIS DRIVE, LEFT INTO WESTGATE TAXI RANK, RIGHT INTO LEWIS DRIVE, RIGHT INTO PRINCESS CROSSING TAXI RANK, RIGHT INTO LEWIS DRIVE, RIGHT INTO C.R SWART STREET, RIGHT INTO WILROGATE SHOPPING CENTRE. GOING BACK THE SAME WAY.
- 7.1.1.7. Dobsonville Shopping Centre (Roodepoort Rd) (Origin), TSHEPISONG TEMPORARY ALLOCATED TAXI RANK (Destination) GPCOJ(DRLJTA)1112.A1(1000D21001GN10058610)FROM DOBSONVILLE SHOPPING COMPLEX TAXI RANK, LOAD, TURN RIGHT INTO ROODEPOORT ROAD, TURN RIGHT INTO LUTHULI STREET, TURN RIGHT INTO TAU STREET, TURN LEFT INTO MOEPENG STREET, TURN RIGHT INTO MOKONYANE STREET, TURN RIGHT INTO MOKHOBA STREET, TURN RIGHT INTO DOCTOR MATSIKE STREET, TURN RIGHT INTO SEKOBOTSANE STREET, TURN RIGHT INTO MOHAJANE STREET, LEFT INTO 56TH STREET, ALTERNATIVELY TURN LEFT INTO 72ND STREET, LEFT INTO 56TH STREET, RIGHT AT MAYIBUYE SCHOOL, RIGHT TOWARDS (DOORNKOOP EXT 4)BAMBAYI, LEFT INTO AZALEA STREET, PROCEED INTO NICE STREET, LEFT INTO ELEPHANT STREET, PROCEED INTO RATANANG STREET, LEFT INTO SUNRISE STREET, RIGHT INTO LINK ROAD, RIGHT INTO ADCOCK ROAD, LEFT INTO HOPEWELL ROAD, TURN RIGHT INTO JOE SLOVO BOULEVARD, ALTERNATIVELY RIGHT INTO ADCOCK ROAD, LEFT INTO HOPEWELL ROAD, TURN RIGHT INTO ADCOCK ROAD, LEFT INTO ADCOCK ROAD, REDUCED INTO SOUTH ROODEPOORT MINE, LEFT INTO ADCOCK ROAD, LEFT INTO HOPEWELL ROAD, TURN RIGHT INTO ADCOCK ROAD, LEFT INTO ADCOCK ROAD, PROCEED INTO SOUTH ROODEPOORT MINE, LEFT INTO ADCOCK ROAD, LEFT INTO SHAPISONG WEST (EBU MNANDINI), RIGHT INTO ALBERT LUTHULI, RIGHT INTO HARRY GWALA, PROCEED INTO PHASE SIX, PROCEED INTO TSHEPISONG PHASE SEVEN.

RETURN USING THE SAME ROUTE.

7.1.1.8. Dobsonville Shopping Centre (Roodepoort Rd) (Origin), TSHEPISONG TEMPORARY ALLOCATED TAXI RANK (Destination) - GPCOJ(DRLJTA)1112(1000D21001GN10058609)FROM DOBSONVILLE SHOPPING COMPLEX TAXI

RANK, LOAD, TURN RIGHT INTO ROODEPOORT ROAD, TURN LEFT INTO LUTHULI STREET, TURN RIGHT VUZANE STREET, TURN RIGHT INTO MATLALA STREET, TURN RIGHT INTO MAIN ROAD, TURN LEFT INTO KWEZI DRIVE, OFFLOAD AND LOAD AT KWEZI STATION, TURN RIGHT INTO KOMA ROAD, TURN RIGHT INTO ROODEPOORT ROAD, TURN LEFT INTO ZIKALI STREET, TURN RIGHT INTO NENE STREET, TURN LEFT INTO SIFUBA STREET, PROCEED STRAIGHT INTO MKHONTLANA STREET, TURN RIGHT INTO MOHAJANE STREET, TURN LEFT INTO JACA STREET, TURN RIGHT INTO MAIMANE STREET, TURN LEFT INTO MBALO STREET, TURN RIGHT INTO ZEMBE STREET, TURN RIGHT INTO MAIN STREET, TURN RIGHT INTO ADCOCK STREET, TURN LEFT INTO ZEMBE STREET, TURN LEFT INTO MAIN STREET, TURN RIGHT INTO ADCOCK STREET, TURN LEFT INTO TSHEPISONG PHASE 1 (EBUMNANDINI), TURN RIGHT INTO ALBERT LUTHULI STREET, TURN RIGHT INTO HERRY GWALA STREET, PROCEED TO TSHEPISONG PHASE SEVEN, OFFLOAD AND LOAD.

RETURN USING SAME ROUTE

7.1.1.9. Tshepo Themba (Braamfisher) (Origin), DOBSONVILLE LOCAL (GREENVILLAGE CLINIC TAXI RANK) (Destination) -GPCOJ(DRLJTA)1111.A2(1000D41001ZO00058607)1111.A2 FROM TSHEPO TEMBA CORNER ROODEPOORT ROAD AND FREEDOM DRIVE TEMPORARY ALLOCATED TAXI RANK, TURN RIGHT INTO FREEDOM DRIVE. PROCEED INTO UBUNYE DRIVE, TURN RIGHT INTO MARUPING BOULEVARD, DROP OFF AND LOAD, TURN LEFT INTO EXTENSION 8, DROP OFF AND LOAD, TURN BACK INTO MARUPING BOULEVARD, TURN RIGHT INTO MARUPING BOULEVARD, TURN LEFT INTO UBUNYE DRIVE, PROCEED INTO UBUNYE DRIVE, PROCEED INTO FREEDOM DRIVE, TURN RIGHT INTO ROODEPOORT ROAD, TURN RIGHT JONAS MOABI STREET, TURN LEFT INTO MPEPHETHO STREET. TURN RIGHT INTO LEKGETHO STREET. PROCEED INTO DOCTOR MATSIKE STREET, TURN RIGHT INTO SEKOBOTSANE STREET, TURN RIGHT INTO MOHAJANE STREET, LEFT INTO 56TH STREET, ALTERNATIVELY TURN LEFT INTO 72ND STREET, LEFT INTO 56TH STREET, RIGHT AT MAYIBUYE SCHOOL, RIGHT TOWARDS (DOORNKOOP EXT 4) BAMBAYI, LEFT INTO AZALEA STREET, PROCEED INTO NICE STREET, LEFT INTO ELEPHANT STREET, PROCEED INTO RATANANG STREET, LEFT INTO SUNRISE STREET. RIGHT INTO LINK ROAD, RIGHT INTO ADCOCK ROAD, LEFT INTO HOPEWELL ROAD, TURN RIGHT INTO JOE SLOVO BOULEVARD, ALTERNATIVELY RIGHT INT CHRIS HANI AVENUE, PROCEED INTO SOUTH ROODEPOORT MINE, LEFT INTO ADCOCK ROAD, LEFT INTO TSHEPISONG WEST (EBUMNANDINI), RIGHT INTO ALBERT LUTHULI, RIGHT INTO HARRY GWALA, PROCEED INTO PHASE SIX, PROCEED INTO TSHEPISONG PHASE SEVEN.

RETURN USING THE SAME ROUTE.

7.1.1.1 Dobsonville (Doornkop / Soweto) (Origin), WESTGATE SHOPPING MALL MAIN TAXI RANK (Destination) -GPCOJ(DRLJTA)1121(1205851001GC00119219)FROM SUNRISE CORNER SUNRISE STREET AND NEWLINK ROAD TEMPORARY ALLOCATED TAXI RANK, TURN LEFT INTO SUNRISE STREET, TURN LEFT INTO ELEPHANT STREET, TURN RIGHT INTO AZALEA ROAD, LEFT INTO MAIN ROAD, PROCEED INTO HOPEWELL STREET, RIGHT INTO ADCOCK ROAD, TURN RIGHT INTO JOE SLOVO BOULEVARD, DROP OFF AND LOAD, ALTERNATIVELY RIGHT INTO CHRIS HANI AVENUE, PROCEED INTO SOUTH ROODEPOORT MINE, LEFT INTO ADCOCK ROAD, LEFT INTO TSHEPISONG WEST (EBUMNANDINI), DROP OFF AND LOAD, TURN RIGHT INTO ALBERT LUTHULI, DROP OFF AND LOAD, RIGHT INTO HARRY GWALA, DROP OFF AND LOAD, PROCEED INTO TSHEPISONG PHASE SIX, DROP OFF AND LOAD, TURN LEFT INTO ADCOCK ROAD, TURN RIGHT INTO RANDFONTEIN ROAD, TURN LEFT INT CORLET DRIVE, TURN RIGHT INTO PRORESS ROAD, TURN LEFT INTO MAIN REEF ROAD, TURN RIGHT INTO WILGESPRUIT ROAD, TURN RIGHT INTO BONNY DOONE STREET, PROCEED INTO WESTGATE SHOPPING CENTER.

RETURN USING SAME ROUTE

7.1.1.1 Doornkop (Doornkop / Soweto) (Origin), Johannesburg Taxi Rank (Destination) -

GPCOJ(DRLJTA)1120.A1(1205821000Z300119217)FROM DOORNKOP EXTENSION 1, BLUE CORNER SHOPPING CENTER (DOORNKOP MINE COOKE SHAFT 3), TURN LEFT INTO R559 MAIN ROAD, TURN LEFT INTO FLOWER ROAD, TURN RIGHT INTO ADCOCK ROAD, TURN LEFT INTO MILKPLUM ROAD, PROCEED INTO DOORNKOP EXTENSION 2, DROP OFF AND LOAD, TURN LEFT INTO SUNRISE STREET, PROCEED INTO SUNRISE, DROP OFF AND LOAD, TURN LEFT INTO ELEPHANT ROAD, PROCEED INTO GREEN VILLAGE, DROP OFF AND LOAD, TURN RIGHT INTO AZALEA ROAD, PROCEED INTO BAMBAYI DOORNKOP EXTENSTION 4, DROP OFF AND LOAD, TURN LEFT AT MAYIBUYE SCHOOL, PROCEED INTO THULANI SETTLEMENT, TURN LEFT OR RIGHT INTO 56TH STREET, PROCEED AND TURN RIGHT INTO MOHAJANE DRIVE, ALTERNATIVELY TURN LEFT INTO 56TH STREET, TURN RIGHT INTO 72ND STREET, PROCEED AND TURN RIGHT INTO MOHAJANE DRIVE. TURN LEFT INTO SEKOBOTSANE STREET, STRAIGHT INTO DOCTOR MATSEKE DRIVE, CONTINUE INTO LEKGETHO STREET, TURN LEFT INTO MPHEPHETHO DRIVE, TURN RIGHT INTO TAU STREET, TURN LEFT INTO LUTHULI STREET, TURN LEFT INTO ROODEPOORT ROAD, RIGHT INTO MAIN REEF ROAD, PROCEED INTO MARKET STREET, LEFT INTO NTEMI PILISO STREET, ALTERNATIVELY PROCEED AND TURN LEFT INTO SAUER STREET, PROCEED AND TURN LEFT INTO BREE STREET, TURN LEFT INTO KLEIN STREET, PROCEED INTO KING GEORGE, ALTERNATIVELY TURN LEFT INTO TWIST, TURN LEFT INTO WOLMARANS STREET, OFFLOAD AND LOAD, TURN LEFT IN HARRISON STREET, TURN RIGHT INTO JEPPE STREET, TURN RIGHT INTO SAUER, TURN LEFT INTO PIM STREET, PROCEED INTO METRO MALL TAXI RANK, OFFLOAD AND LOAD.

RETURN ROUTE

FROM JOHANNESBURG METRO MALL TAXI RANK, TURN LEFT INTO PIM STREET, TURN RIGHT INTO MARGARET MCINGANA STREET, TURN LEFT INTO CARR STREET, TURN LEFT INTO MARLHEBE STREET, TURN RIGHT INTO BREE STREET, PROCEED INTO QUEEN STREET, TURN LEFT INTO BATTERY STREET, CONTINUE BACK ON SAME ROUTE AS USED ON FORWARD JOURNEY.

- 7.1.1.1 Doornkop (Doornkop / Soweto) (Origin), Johannesburg Taxi Rank (Destination) -
 - GPCOJ(DRLJTA)1120(1205821000Z300119216)FROM DOORNKOP EXTENSION 1, BLUE CORNER SHOPPING CENTER (DOORNKOP MINE COOKE SHAFT 3), TURN LEFT INTO R559 MAIN ROAD, TURN LEFT INTO FLOWER ROAD, TURN LEFT INTO ADCOCK ROAD, TURN LEFT INTO HOPEWELL ROAD, TURN RIGHT INTO JOE SLOVO BOULEVARD, DROP OFF AND LOAD, ALTERNATIVELY RIGHT INT CHRIS HANI AVENUE, PROCEED INTO SOUTH ROODEPOORT MINE, LEFT INTO ADCOCK ROAD, LEFT INTO TSHEPISONG WEST (EBUMNANDINI), DROP OFF AND LOAD, RIGHT INTO ALBERT LUTHULI, DROP OFF AND LOAD, RIGHT INTO HARRY GWALA, DROP OFF AND LOAD, PROCEED INTO TSHEPISONG PHASE SIX, DROP OFF AND LOAD, TURN LEFT INTO ADCOCK ROAD, TURN RIGHT INTO RANDFONTEIN ROAD, PROCEED INTO MAIN REEF ROAD, PROCEED INTO MARKET STREET, LEFT INTO NTEMI PILISO STREET, ALTERNATIVELY PROCEED AND TURN LEFT INTO SAUER STREET, PROCEED AND TURN LEFT INTO BREE STREET, TURN LEFT INTO KLEIN STREET, PROCEED INTO KING GEORGE, ALTERNATIVELY TURN LEFT INTO TWIST, TURN LEFT INTO WOLMARANS STREET, OFFLOAD AND LOAD, TURN LEFT IN HARRISON STREET, TURN RIGHT INTO JEPPE STREET, TURN RIGHT INTO SAUER, TURN LEFT INTO PIM STREET, PROCEED INTO METRO MALL TAXI RANK, OFFLOAD AND LOAD.

RETURN ROUTE:

FROM JOHANNESBURG METRO MALL TAXI RANK, TURN LEFT INTO PIM STREET, TURN RIGHT INTO MARGARET MCINGANA STREET, TURN LEFT INTO CARR STREET, TURN LEFT INTO MARLHEBE STREET, TURN RIGHT INTO BREE STREET, PROCEED INTO QUEEN STREET, TURN LEFT INTO BATTERY STREET, CONTINUE BACK ON SAME ROUTE AS USED ON FORWARD JOURNEY

7.1.1.1 Doornkop (Doornkop / Soweto) (Origin), MARAISBURG STATION TAXI RANK (Destination) -GPCOJ(DRLJTA)1119.A1(1205821001RZ00119215)FROM DOORNKOP EXTENSION 1, BLUE CORNER SHOPPING CENTER (DOORNKOP MINE COOKE SHAFT 3), TURN LEFT INTO R559 MAIN ROAD, TURN LEFT INTO FLOWER ROAD, TURN RIGHT INTO ADCOCK ROAD, TURN LEFT INTO MILKPLUM ROAD, PROCEED INTO DOORNKOP EXTENSION 2, DROP OFF AND LOAD, TURN LEFT INTO SUNRISE STREET, PROCEED INTO SUNRISE, DROP OFF AND LOAD, TURN LEFT INTO ELEPHANT ROAD, PROCEED INTO GREEN VILLAGE, DROP OFF AND LOAD RIGHT INTO AZALEA ROAD, LEFT INTO MAIN ROAD, RIGHT INTO IMPALA ROAD, RIGHT INTO RANDFONTEIN ROAD, PROCEED INTO VLAKFONTEIN, DROP OFF AND LOAD, PROCEED STRAIGHT INTO MAIN REEF ROAD, TURN LEFT INTO HEBBARD ROAD, TURN RIGHT INTO KATROL AVENUE, TURN RIGHT INTO SIFON STREET, PROCEED INTO ROBERTSVILLE, PROCEED INTO ANVIL ROAD, TURN LEFT INTO NADINE STREET, TURN RIGHT INTO MAUD STREET, TURN LEFT INTO 10TH STREET, TURN LEFT INTO 8TH STREET, PROCEED STRAIGHT INTO MARAISBURG STATION TAXI RANK DROP OFF AND LOAD

RETURN USING SAME ROUTE

7.1.1.1 Doornkop (Doornkop / Soweto) (Origin), MARAISBURG STATION TAXI RANK (Destination) -GPCOJ(DRLJTA)1119(1205821001RZ00119214)FROM DOORNKOP EXTENSION 1, BLUE CORNER SHOPPING CENTER (DOORNKOP MINE COOKE SHAFT 3), TURN LEFT INTO R559 MAIN ROAD, TURN LEFT INTO FLOWER ROAD, TURN LEFT INTO ADCOCK ROAD, TURN LEFT INTO HOPEWELL ROAD, TURN RIGHT INTO JOE SLOVO BOULEVARD, DROP OFF AND LOAD, ALTERNATIVELY RIGHT INT CHRIS HANI AVENUE, PROCEED INTO SOUTH ROODEPOORT MINE, LEFT INTO ADCOCK ROAD, LEFT INTO TSHEPISONG WEST (EBUMNANDINI), DROP OFF AND LOAD, RIGHT INTO ALBERT LUTHULI, DROP OFF AND LOAD, RIGHT INTO HARRY GWALA, DROP OFF AND LOAD, PROCEED INTO TSHEPISONG PHASE SIX, DROP OFF AND LOAD, TURN LEFT INTO ADCOCK ROAD, TURN RIGHT INTO RANDFONTEIN ROAD, TURN LEFT INTO CORLET ROAD, TURN RIGHT INTO MAIN REEF ROAD, PROCEED INTO HOOFD STREET, TURN LEFT INTO CORLET ROAD, TURN RIGHT INTO STREET, PROCEED INTO GOLDMAN STREET, PROCEED UNIFIED, DROP OFF AND LOAD, PROCEED INTO FLORIDA, DROP OFF AND LOAD, PROCEED INTO SHAMROCK ROAD, PROCEED INTO MAIN REFT ROAD, OFF AND LOAD, PROCEED INTO SHAMROCK ROAD, PROCEED INTO MAIN REFT NO GOLDMAN STREET, TURN LEFT INTO 4TH STREET, TURN RIGHT INTO FLORIDA, DROP OFF AND LOAD, PROCEED INTO SHAMROCK ROAD, PROCEED INTO MARAISBURG, DROP OFF AND LOAD, TURN LEFT INTO 9TH STREET, TURN LEFT INTO 8TH AVENUE, PROCEED INTO MARAISBURG STATION, DROP OFF AND LOAD.

RETURN USING SAME ROUTE

7.1.1.1 WESTGATE SHOPPING MALL MAIN TAXI RANK (Origin), LERATONG TAXI RANK (Destination) -GPCOJ(DRLJTA)1118.A2(1001GC1001ZN00119213)ROM WESTGATE SHOPPING CENTRE TAXI RANK, TURN RIGHT INTO BONNY DOONE STREET, PROCEED INTO PRESIDENT STREET, TURN RIGHT INTO C.R. SWART, TURN RIGHT INTO WILROPARK SHOPPING CENTER, TURN LEFT INTO C.R.SWART ROAD, TURN RIGHT INTO ONDEKKERS STREET, TURN LEFT INTO CORLET ROAD, TURN RIGHT INTO MAIN REEF ROAD, TURN LEFT INTO TREZONA STREET, TURN RIGHT INTO RANDFONTEIN ROAD, TURN RIGHT INTO ADCOCK ROAD, TURN LEFT INTO LERATONG HOSPITAL TAXI RANK.

RETURN USING SAME ROUTE

7.1.1.1 WESTGATE SHOPPING MALL MAIN TAXI RANK (Origin), LERATONG TAXI RANK (Destination) -GPCOJ(DRLJTA)1118.A1(1001GC1001ZN00119212)FROM WESTGATE SHOPPING CENTRE TAXI RANK, TURN LEFT INTO WILGE SPRUIT ROAD, TURN RIGHT INTO MAIN REEF ROAD, LEFT GENERAL PIENAAR AVENUE, TURN RIGHT INTO MCGRATH AVENUE, PROCEED AND TURN LEFT INTO PICK N PAY, OFFLOAD AND LOAD,

RETURN TO MCGRATH AVENUE AND TURN LEFT, TURN RIGHT INTO VAN LILL STREET, TURN LEFT INTO SEEDHOFF AVENUE, TURN RIGHT INTO THORNTON STREET, TURN LEFT CHAMDOR ROAD, PROCEED INTO ADCOCK ROAD, TURN LEFT INTO LERATONG HOSPITAL TAXI RANK.

RETURN USING SAME ROUTE

- 7.1.1.1 Doornkop (Doornkop / Soweto) (Origin), Johannesburg Taxi Rank (Destination) -
 - GPCOJ(DRLJTA)1106.A1(1205821000Z300058589)FROM DOORNKOP_EXTENSION 1.CORNER SUNRISE STREET AND NEWLINK ROAD, LEFT INTO SUNRISE STREET, TURN LEFT INTO ELEPHANT ROAD, RIGHT INTO AZALEA ROAD, PROCEED STRAIGHT INTO BAMBAYI DOORNKOP EXT 4, TURN LEFT AT MAYIBUYE SCHOOL, PROCEED INTO THULANI SETTLEMENT, TURN LEFT OR RIGHT INTO 56TH STREET, PROCEED AND TURN RIGHT INTO MOHAJANE DRIVE, ALTERNATIVELY TURN LEFT INTO 56TH STREET, TURN RIGHT INTO 72ND STREET. PROCEED AND TURN RIGHT INTO MOHAJANE DRIVE TURN LEFT INTO KGAME STREET, TURN LEFT STREET, TURN RIGHT TAU STREET, TURN LEFT LUTHULI STREET, TURN LEFT ROODEPOORT ROAD, CONTINUE DOBSONVILLE ROAD, TURN RIGHT MAIN REEF ROAD, TURN RIGHT GRANVILLE AVENUE, TURN LEFT MINERVA AVENUE, TURN RIGHT WINZE DRIVE, TURN RIGHT SMELT AVENUE, BACKTRACK SMELT AVENUE, TURN RIGHT SINKLIENE AVENUE, TURN LEFT WINZE DRIVE, TURN RIGHT MALACITE AVENUE, TURN LEFT KLINKER AVENUE, TURN LEFT PROSPECT DRIVE, TURN RIGHT WINZE DRIVE, CONTINUE NADINE STREET, TURN RIGHT ANVIL ROAD, TURN LEFT DOMKRAG STREET, TURN RIGHT BEITEL ROAD, TURN RIGHT ROBERT ROAD, TURN LEFT MAIN REEF ROAD, TURN LEFT COMMANDO ROAD, TURN RIGHT MARAISBURG ROAD, TURN LEFT KELVIN STREET, TURN RIGHT NEWCLARE ROAD, CONTINUE DEVILLE STREET, CONTINUE PAARLSHOOP ROAD CONTINUE CENTRAL AVENUE, CONTINUE MAIN ROAD, CONTINUE MARKET STREET, TURN LEFT END STREET, TURN LEFT JEPPE STREET, END (C/O JEPPE ST AND JOUBERT ST)OFFLOAD.

RETURN ROUTE

START JEPPE STREET (C/O JEPPE ST AND JOUBERT ST)LOAD, TURN LEFT SIMMONDS STREET, TURN RIGHT COMMISSIONER STREET, CONTINUE MAIN REEF ROAD, TURN LEFT DOBSONVILLE ROAD, CONTINUE ROODEPOORT ROAD, TURN RIGHT LUTHULI STREET, TURN RIGHT TAU STREET, TURN LEFT STREET, TURN RIGHT STEVE KGANE STREET, CONTINUE KGAME STREET, END (C/O KGAME ST AND MOHAJANE

7.1.1.1 Doornkop (Doornkop / Soweto) (Origin), Johannesburg Taxi Rank (Destination) -

GPCOJ(DRLJTA)1106(1205821000Z300058588)FROM DOORNKOP EXTENSION 1,CORNER SUNRISE STREET AND NEWLINK ROAD, LEFT INTO SUNRISE STREET, TURN LEFT INTO ELEPHANT ROAD, RIGHT INTO AZALEA ROAD, RIGHT INTO MAIN ROAD, TURN RIGHT INTO MAIMANE ROAD, TURN LEFT INTO JACA ROAD, TURN LEFT INTO MOHAJANE ROAD, TURN RIGHT INTO KGAME STREET, TURN LEFT STREET, TURN RIGHT TAU STREET, TURN LEFT LUTHULI STREET, TURN LEFT ROODEPOORT ROAD, CONTINUE DOBSONVILLE ROAD, TURN RIGHT MAIN REEF ROAD, TURN RIGHT GRANVILLE AVENUE, TURN LEFT MINERVA AVENUE, TURN RIGHT WINZE DRIVE, TURN RIGHT SMELT AVENUE, BACKTRACK SMELT AVENUE, TURN RIGHT SINKLIENE AVENUE, TURN LEFT WINZE DRIVE, TURN RIGHT MALACITE AVENUE, TURN LEFT KLINKER AVENUE, TURN LEFT PROSPECT DRIVE, TURN RIGHT WINZE DRIVE, CONTINUE NADINE STREET, TURN RIGHT ANVIL ROAD, TURN LEFT DOMKRAG STREET, TURN RIGHT BEITEL ROAD, TURN RIGHT ROBERT ROAD, TURN LEFT MAIN REEF ROAD, TURN LEFT COMMANDO ROAD, TURN RIGHT MARAISBURG ROAD, TURN LEFT KELVIN STREET, TURN RIGHT NEWCLARE ROAD, CONTINUE DEVILLE STREET, CONTINUE PAARLSHOOP ROAD, CONTINUE CENTRAL AVENUE, CONTINUE MAIN ROAD, CONTINUE MARKET STREET, TURN LEFT END STREET, TURN LEFT JEPPE STREET, END (C/O JEPPE ST AND JOUBERT ST)OFFLOAD.

RETURN ROUTE

START JEPPE STREET (C/O JEPPE ST AND JOUBERT ST)LOAD, TURN LEFT SIMMONDS STREET, TURN RIGHT COMMISSIONER STREET, CONTINUE MAIN REEF ROAD, TURN LEFT DOBSONVILLE ROAD, CONTINUE ROODEPOORT ROAD, TURN RIGHT LUTHULI STREET, TURN RIGHT TAU STREET, TURN LEFT STREET, TURN RIGHT STEVE KGANE STREET, CONTINUE KGAME STREET, END (C/O KGAME ST AND MOHAJANE ST)

7.1.1.1 DOBSONVILLE (NDINGILIZI TAXI RANK) (Origin), MARAISBURG STATION TAXI RANK (Destination) -GPCOJ(DRLJTA)1105(1001ZR1001RZ00058587)START ROODEPOORT ROAD (C/O ROODEPOORT RD AND MAIN)LOAD, CONTINUE ROODEPOORT ROAD, TURN LEFT RANDFONTEIN (R41) ROAD, TURN RIGHT ROODE ROAD, TURN LEFT INTO LYON ROAD, TURN RIGHT HAMBERG ROAD, TURN LEFT GOWING STREET, TURN LEFT HAMMAN STREET, TURN RIGHT ELOFF STREET, TURN RIGHT BREE STREET, TURN RIGHT WANDEL STREET, TURN LEFT SKINNER STREET, TURN LEFT POTGIETER ROAD, TURN RIGHT EIDER ROAD, TURN LEFT EGRET STREET, TURN LEFT DUIKER STREET, TURN LEFT POTGIETER ROAD, TURN RIGHT EIDER ROAD, TURN LEFT RIGHT CYGNET STREET, TURN LEFT WESTLAKE ROAD, TURN RIGHT HULL STREET, TURN LEFT FIRST AVENUE, TURN RIGHT HULL STREET, CONTINUE RUTH STREET, TURN RIGHT NATALIE STREET, TURN LEFT MAUD STREET, CONTINUE NINTH STREET, TURN LEFT EIGHTH AVENUE, END (C/O EIGHTH AV AND SEVENTH ST)OFFLOAD.

RETURN USING SAME ROUTE

7.1.1.2 DOBSONVILLE (ISLAND) TAXI RANK) (Origin), FLORIDA GLEN THE BERG CENTRE (Destination) -GPCOJ(DRLJTA)1104.A2(1001ZD1001ZI00058586)START JACA STREET (C/O MOHAJANE ST AND JACA ST)LOAD, TURN RIGHT KAIMANE STREET, TURN LEFT MAIN, TURN RIGHT R558 ROAD, CONTINUE ADCOCK (R558) STREET, CONTINUE ADCOCK STREET, CONTINUE CHAMDOR ROAD, TURN RIGHT THORNTON STREET, TURN LEFT SEEHOFF AVENUE, TURN RIGHT IMPALA ROAD, TURN RIGHT VAN LILL STREET, TURN LEFT TREZONA AVENUE, TURN RIGHT MAIN REEF ROAD, CONTINUE HOOFD STREET, CONTINUE HAMBERG ROAD, CONTINUE KATHLEEN STREET, TURN LEFT NINTH AVENUE, TURN RIGHT DIE OU PAD ROAD, CONTINUE ONTDEKKERS ROAD, TURN LEFT HENDRIK POTGIETER ROAD, TURN RIGHT GORDON ROAD, TURN LEFT INTO BERGBRON ROAD, PROCEED INTO FLORIDA GLEN SPAR SHOPPING COMPLEX TAXI RANK.

RETURN USING SAME ROUTE

7.1.1.2 DOBSONVILLE (ISLAND) TAXI RANK) (Origin), FLORIDA GLEN THE BERG CENTRE (Destination) -GPCOJ(DRLJTA)1104.A1(1001ZD1001ZI00058585)FROM DOBSONVILLE ISLAND TAXI RANK (C/O ZEMBE ST AND MAIN RD)LOAD, TURN LEFT MBALO STREET, TURN RIGHT MAIMANE STREET, TURN LEFT JACA STREET, TURN LEFT MOHAJANE STREET, TURN RIGHT KGAME STREET, CONTINUE STEVE KGAME STREET, CONTINUE MAIN ROAD, TURN LEFT ROODEPOORT ROAD,, TURN RIGHT INTO MAIN REEF ROAD, TURN LEFT INTO WESTLAKE ROAD, PROCEED INTO GOLF CLUB TERRACES ROAD, TURN RIGHT INTO ONDERKKERS ROAD, TURN LEFT INTO WILLIAM NICOL DRIVE, PROCEED STRAIGHT INTO 14TH AVENUE, TURN RIGHT INTO SENTINEL AVENUE, PROCEED INTO HOGBRUG ROAD, PROCEED INTO LANGE AVENUE, TURN LEFT INTO GORDON ROAD, BERGBRON ROAD, PROCEED INTO FLORIDA GLEN SPAR SHOPPING CENTER

RETURN USING SAME ROUTE

7.1.1.2 DOBSONVILLE (ISLAND) TAXI RANK) (Origin), FLORIDA GLEN THE BERG CENTRE (Destination) -GPCOJ(DRLJTA)1104(1001ZD1001ZI00058584)FROM DOBSONVILLE ISLAND TAXI RANK (C/O ZEMBE ST AND MAIN RD)LOAD, TURN LEFT MBALO STREET, TURN RIGHT MAIMANE STREET, TURN LEFT JACA STREET, TURN LEFT MOHAJANE STREET, TURN RIGHT KGAME STREET, CONTINUE STEVE KGAME STREET, CONTINUE MAIN ROAD, TURN LEFT ROODEPOORT ROAD, TURN LEFT RANDFONTEIN (R41) ROAD, TURN RIGHT INTO ROODE ROAD, TURN LEFT LYONE ROAD, TURN RIGHT INTO HAMBERG ROAD, TURN LEFT INTO WESTLAKE ROAD, TURN RIGHT INTO GOLDMAN ROAD, TURN LEFT INTO NINETH AVENUE, TURN RIGHT INTO EENDRACH ROAD, PROCEED INTO BACON ROAD, PROCEED INTO GORDON ROAD, TURN LEFT INTO BERGBRON ROAD, PROCEED INTO FLORIDA GLEN SPAR SHOPPING COMPLEX TAXI RANK.

RETURN USING SAME ROUTE

7.1.1.2 DOBSONVILLE (ISLAND) TAXI RANK) (Origin), SPAR (HONEYDEW TAXI RANK) (Destination) -GPCOJ(DRLJTA)1103.A1(1001ZD1001ZG00058583)FROM DOBSONVILLE ISLAND TAXI RANK, (C/O MAIN AND ZEMBE ST), TURN RIGHT R558 ROAD, CONTINUE ADCOCK (R558) STREET, CONTINUE ADCOCK STREET, CONTINUE CHAMDOR ROAD, CONTINUE FREDERICK COOPER ROAD, TURN RIGHT BARRATT ROAD, TURN RIGHT ONTDEKKERS ROAD, TURN LEFT INTO CORLET ROAD, TURN LEFT INTO PLUTO, TURN RIGHT INTO DE FRIES ROAD, TURN RIGHT INTO AFFINIS, TURN LEFT INTO NBOOM STREET, TURN RIGHT INTO STOKROOS AVENUE, PROCEED INTO SERRIESA STREET, TURN RIGHT INTO ANALIES ROAD, TURN RIGHT INTO WILGEROOD ROAD, TURN LEFT CHRISTIAAN DE WET ROAD, TURN LEFT MAIN (M5) ROAD, TURN LEFT PETER ROAD, TURN LEFT HENDRIK POTGIETER ROAD, TURN LEFT NIC DIEDERICHS ROAD, CONTINUE PAUL KRUGER AVENUE, TURN LEFT CHRISTIAAN DE WET ROAD, END (CLO BLUEBERRY RD AND MAIN RD)OFFLOAD.

RETURN USING SAME ROUTE

7.1.1.2 DOBSONVILLE (ISLAND) TAXI RANK) (Origin), SPAR (HONEYDEW TAXI RANK) (Destination) -GPCOJ(DRLJTA)1103(1001ZD1001ZG00058582)1103 START ZEMBE STREET (C/O ZEMBE ST AND MAIN), TURN LEFT MBALO STREET, TURN RIGHT MAIMANE STREET, TURN LEFT JACA STREET, TURN LEFT MOHAJANE STREET, TURN RIGHT KGAME STREET, CONTINUE STEVE KGAME STREET, CONTINUE MAIN STREET, TURN LEFT ROODEPOORT ROAD, CONTINUE DOBSONVILLE ROAD, TURN RIGHT MAIN REEF ROAD, TURN LEFT WESTLAKE ROAD, CONTINUE GOLF CLUB TERRACE, TURN RIGHT DAVID STREET, TURN LEFT REINETTE DRIVE, TURN RIGHT GOLF CLUB TERRACE, CONTINUE J G STRIJDOM ROAD, TURN RIGHT JIM FOUCHE ROAD, TURN LEFT BEYERS NAUDE DRIVE, TURN LEFT JOHN VORSTER ROAD, TURN RIGHT PAUL KRUGER AVENUE, TURN LEFT CHRISTIAAN DE WET ROAD, TURN LEFT MAIN (M5) ROAD, END (CLO BLUEBERRY RD AND MAIN RD)OFFLOAD.

RETURN USING SAME ROUTE

7.1.1.2 DOBSONVILLE (ISLAND) TAXI RANK) (Origin), HONEYDEW (Destination) -

GPCOJ(DRLJTA)1102.A1(1001ZD1001ZF00058581)FROM DOBSONVILLE ISLAND TAXI RANK, (C/O MAIN AND ZEMBE ST), TURN RIGHT R558 ROAD, CONTINUE ADCOCK (R558) STREET, CONTINUE ADCOCK STREET, CONTINUE CHAMDOR ROAD, CONTINUE FREDERICK COOPER ROAD, TURN RIGHT BARRATT ROAD, TURN RIGHT ONTDEKKERS ROAD, TURN LEFT INTO CORLET ROAD, TURN LEFT INTO PLUTO, TURN RIGHT INTO DE FRIES ROAD, TURN RIGHT INTO AFFINIS, TURN LEFT INTO NBOOM STREET, TURN RIGHT INTO STOKROOS AVENUE, PROCEED INTO SERRIESA STREET, TURN RIGHT INTO ANALIES ROAD, TURN RIGHT INTO WILGEROOD ROAD, TURN LEFT CHRISTIAAN DE WET ROAD, TURN LEFT MAIN (M5) ROAD, TURN LEFT PETER ROAD, TURN LEFT HENDRIK POTGIETER ROAD, TURN LEFT NIC DIEDERICHS ROAD, CONTINUE PAUL KRUGER AVENUE, TURN LEFT CHRISTIAAN DE WET ROAD, TURN LEFT BLUEBERRY ROAD, TURN LEFT BRAAM STREET, CONTINUE YACHT STREET, TURN RIGHT INTO VLAGSKIP ROAD, TURN RIGHT RIDGE ROAD,

TURN LEFT BRAAM STREET, CONTINUE JUICE STREET, END (C/O JUICE ST AND BOUNDARY RD)OFFLOAD.

RETURN USING SAME ROUTE

- 7.1.1.2 DOBSONVILLE (ISLAND) TAXI RANK) (Origin), HONEYDEW (Destination) -
 - GPCOJ(DRLJTA)1102(1001ZD1001ZF00058579)FROM DOBSONVILLE ISLAND TAXI RANK (C/O MAIN AND ZEMBE ST) LOAD, TURN RIGHT MAIMANE STREET, TURN LEFT JACA STREET, TURN LEFT MOHAJANE STREET, TURN RIGHT KGAME STREET, TURN RIGHT MOKOKO STREET, CONTINUE MOKOKO STREET, CONTINUE SIFUBA STREET, TURN RIGHT NENE STREET, TURN LEFT SHOMAYELI STREET, TURN LEFT ROODEPOORT ROAD, CONTINUE DOBSONVILLE ROAD, TURN LEFT RANDFONTEIN (R41) ROAD, CONTINUE MILES STOKER, TURN RIGHT DUMAT STREET, CONTINUE FOURTH STREET, TURN LEFT FIFTH AVENUE, TURN RIGHT SIXTH STREET, CONTINUE KONIG AVENUE, TURN RIGHT JUDD STREET, TURN LEFT MOUTON ROAD, TURN RIGHT ONTDEKKERS ROAD, TURN LEFT CHRISTIAAN DE WET ROAD, CONTINUE CHRISTIAAN DE WET ROAD, CONTINUE CHRISTIAAN DE WET COAD, TURN LEFT MAIN (M5) ROAD, TURN LEFT PETER ROAD, TURN LEFT HENDRIK POTGIETER ROAD, TURN LEFT NIC DIEDERICHS ROAD, CONTINUE BLUEBERRY ROAD, TURN LEFT HENDRIK POTGIETER ROAD, TURN LEFT BLUEBERRY ROAD, CONTINUE BLUEBERRY ROAD, CONTINUE BLUEBERRY ROAD, TURN LEFT BRAAM STREET, TURN LEFT YACHT STREET, TURN RIGHT INTO VLAGSKIP ROAD, TURN RIGHT RIDGE ROAD, TURN LEFT BRAAM STREET, CONTINUE JUICE STREET, END (C/O JUICE ST AND BOUNDARY ST) OFFLOAD.

RETURN USING SAME ROUTE

7.1.1.2 DOBSONVILLE (ISLAND) TAXI RANK) (Origin), ROODEKRANS (HELDERKRUIN SHOPPING CENTRE) (Destination) -GPCOJ(DRLJTA)1101.A2(1001ZD1001ZE00058570)FROM DOBSONVILLE ISLAND TAXI RANK (C/O ZEMBE ST AND MAIN RD)LOAD, TURN LEFT MBALO STREET, TURN RIGHT MAIMANE STREET, TURN LEFT JACA STREET, TURN RIGHT INTO MOHAJANE STREET, TURN LEFT INTO MKHONTLANA ROAD, PROCEED INTO SIFUBA ROAD, RIGHT INTO NENE ROAD, LEFT INTO ZIKALI ROAD, TURN LEFT INTO ROODEPOORT ROAD, RIGHT INTO MAINA ROAD, LEFT INTO MATLALA DRIVE, TURN LEFT INTO MASERU ROAD, TURN RIGHT INTO ROODEPOORT ROAD, TURN LEFT RANDFONTEIN (R41) ROAD, CONTINUE MILES STOKER, TURN RIGHT DUMAT STREET, CONTINUE FOURTH STREET, TURN LEFT FIFTH AVENUE, TURN RIGHT INTO SIXTH STREET, PROCEED INTO KONING ROAD, TURN RIGHT INTO ANDIES BRUYN AVENUE, LEFT INTO MOUTON ROAD, TURN RIGHT INTO SWIFT ROAD, TURN RIGHT INTO BARNARD ROAD, TURN LEFT INTO TOPAZ ROAD, PROCEED INTO GALENA ROAD, TURN RIGHT INTO OUKLIP, PROCEED AND TURN LEFT INTO HELDEKRUIN (WESTWAY) SHOPPING CENTER. OFFLOAD AND LOAD.

RETURN USING SAME ROUTE

7.1.1.2 DOBSONVILLE (ISLAND) TAXI RANK) (Origin), ROODEKRANS (HELDERKRUIN SHOPPING CENTRE) (Destination) -GPCOJ(DRLJTA)1101.A1(1001ZD1001ZE00058569)FROM DOBSONVILLE ISLAND TAXI RANK (C/O ZEMBE STREET AND MAIN RD) LOAD, TURN LEFT MAIN ROAD, TURN RIGHT AZALEA ROAD, PROCEED STRAIGHT INTO BAMBAYI DOORNKOP EXT 4, TURN LEFT AT MAYIBUYE SCHOOL, PROCEED INTO THULANI SETTLEMENT, TURN LEFT OR RIGHT INTO 56TH STREET, PROCEED AND TURN RIGHT INTO MOHAJANE DRIVE ALTERNATIVELY TURN LEFT INTO 56TH STREET, TURN RIGHT INTO 72ND STREET, PROCEED AND TURN RIGHT INTO MOHAJANE DRIVE, TURN LEFT INTO SEKOBOTSANE STREET, STRAIGHT INTO DOCTOR MATSEKE DRIVE, CONTINUE INTO LEKGETHO STREET, TURN LEFT INTO MPHEPHETHO DRIVE, TURN RIGHT INTO TAU STREET, TURN LEFT INTO LUTHULI STREET, TURN LEFT INTO ROODEPOORT ROAD, TURN LEFT RANDFONTEIN (R41) ROAD, CONTINUE MILES STOKER, TURN RIGHT DUMAT STREET, CONTINUE FOURTH STREET, TURN LEFT FIFTH AVENUE, CONTINUE AMSTERDAM STREET, CONTINUE SONOP STREET, TURN RIGHT CRANE AVENUE, TURN LEFT ONTDEKKERS ROAD, TURN RIGHT RUHAMAH DRIVE, TURN LEFT MIMOSA STREET, TURN RIGHT C.R. SWART ROAD, TURN LEFT WILGEROOD ROAD, PROCEED INTO ROBERTBROOM ROAD, LEFT INTO NOORDHEUWEL SHOPPING CENTER, OFFLOAD AND LOAD, RETURN BACK AND TURN RIGHT INTO ROBERTBROOM ROAD, TURN LEFT INTO NORDEN ROAD, TURN RIGHT INTO BELL ROAD, TURN LEFT INTO ROBERTBROOM ROAD, PROCEED INTO WILGEROOD ROAD, LEFT INTO C.R. SWART, RIGHT INTO OUKLIP ROAD, PROCEED INTO HELDEKRUIN (WESTWAY) SHOPPING CENTER, OFFLOAD AND LOAD.

RETURN BACK USING SAME ROUTE

7.1.1.2 DOBSONVILLE (ISLAND) TAXI RANK) (Origin), ROODEKRANS (HELDERKRUIN SHOPPING CENTRE) (Destination) -GPCOJ(DRLJTA)1101(1001ZD1001ZE00058568)FROM DOBSONVILLE ISLAND TAXI RANK (C/O ZEMBE ST AND MAIN RD) LOAD, TURN LEFT MBALO STREET, TURN RIGHT MAIMANE STREET, TURN LEFT JACA STREET, TURN LEFT MOHAJANE STREET, TURN RIGHT KGAME STREET, CONTINUE STEVE KGAME STREET, CONTINUE MAIN ROAD, TURN LEFT ROODEPOORT ROAD, TURN LEFT RANDFONTEIN (R41) ROAD, CONTINUE MILES STOKER, TURN RIGHT DUMAT STREET, CONTINUE FOURTH STREET, TURN LEFT FIFTH AVENUE, CONTINUE AMSTERDAM STREET, CONTINUE SONOP STREET, TURN RIGHT CRANE AVENUE, TURN LEFT ONTDEKKERS ROAD, TURN RIGHT RUHAMAH DRIVE, TURN LEFT MIMOSA STREET, TURN RIGHT C.R. SWART ROAD, TURN LEFT AZALEA AVENUE, CONTINUE MOEPEL AVENUE, TURN RIGHT AMARYLLIS DRIVE, TURN RIGHT OUKLIP ROAD, END (C/O OUKLIP RD AND BONANZA ROAD RD)HELDEKRUIN (WESTWAY) SHOPPING COMPLEX.

RETURN USING SAME ROUTE

- 7.1.1.3 Doornkop (Doornkop / Soweto) (Origin), Johannesburg Taxi Rank (Destination) -
 - GPCOJ(DRLJTA)1106.A2(1205821000Z300058590)FROM DOORNKOP EXTENSION 1, CORNER SUNRISE STREET AND NEWLINK ROAD, LEFT INTO SUNRISE STREET, TURN LEFT INTO ELEPHANT ROAD, RIGHT INTO AZALEA ROAD, LEFT INTO MAIN ROAD, RIGHT INTO IMPALA ROAD, RIGHT INTO RANDFONTEIN ROAD, PROCEED STRAIGHT INTO MAIN REEF ROAD, TURN RIGHT GRANVILLE AVENUE, TURN LEFT MINERVA AVENUE, TURN RIGHT WINZE DRIVE, TURN RIGHT SMELT AVENUE, BACKTRACK SMELT AVENUE, TURN RIGHT SINKLIENE AVENUE, TURN LEFT WINZE DRIVE, TURN RIGHT MALACITE AVENUE, TURN LEFT KLINKER AVENUE, TURN LEFT PROSPECT DRIVE, TURN RIGHT WINZE DRIVE, CONTINUE NADINE STREET, TURN RIGHT ANVIL ROAD, TURN LEFT DOMKRAG STREET, TURN RIGHT BEITEL ROAD, TURN RIGHT ROBERT ROAD, TURN LEFT MAIN REEF ROAD, TURN LEFT COMMANDO ROAD, TURN RIGHT MARAISBURG ROAD, TURN LEFT KELVIN STREET, TURN RIGHT NEWCLARE ROAD, CONTINUE DEVILLE STREET, CONTINUE PAARLSHOOP ROAD, CONTINUE CENTRAL AVENUE, CONTINUE MAIN ROAD, CONTINUE MARKET STREET, TURN LEFT END STREET, TURN LEFT JEPPE STREET, END (C/O JEPPE ST AND JOUBERT ST)OFFLOAD.

RETURN ROUTE

START JEPPE STREET (C/O JEPPE ST AND JOUBERT ST)LOAD, TURN LEFT SIMMONDS STREET, TURN RIGHT COMMISSIONER STREET, CONTINUE MAIN REEF ROAD, TURN LEFT DOBSONVILLE ROAD, CONTINUE ROODEPOORT ROAD, TURN RIGHT LUTHULI STREET, TURN RIGHT TAU STREET, TURN LEFT STREET, TURN RIGHT STEVE KGANE STREET, CONTINUE KGAME STREET, END (C/O KGAME ST AND MOHAJANE ST)

- 7.1.1.3 DOBSONVILLE (T-JUNCTION RANK) (Origin), JOHANNESBURG (JEPPE & POLLY TAXI RANK) (Destination) -GPCOJ(DRLJTA)1107(1001ZQ1001ZL00058591)START MATLALA STREET (C/O MATLALA ST AND VUZANE ST)LOAD, TURN LEFT MEKGWE STREET, TURN RIGHT VUZANE STREET, TURN LEFT LUTHULI STREET, TURN RIGHT ROODEPOORT ROAD, TURN LEFT INTO FREEDOM ROAD, PROCEED INTO UBUNYE DRIVE, TURN LEFT INTO ZAMALEK APULA AVENUE, DROP OFF AND LOAD, PROCEED INTO UBUNYE DRIVE SOUTH, PROCEED INTO UBUNYE DRIVE WEST, PROCEED INTO UBUNYE DRIVE, TURN LEFT INTO UNITY BOULEVARD, DROP OFF AND LOAD, TURN RIGHT INTO RANDFONTEIN ROAD, PROCEED INTO MAIN REEF ROAD, TURN LEFT LINK ROAD, TURN RIGHT NEWCLARE ROAD, CONTINUE DEVILLE STREET, CONTINUE PAARLSHOOP ROAD, CONTINUE PAARLSHOOP, TURN LEFT ST JEROME AVENUE, TURN RIGHT BELLONA ROAD, TURN RIGHT HIGH STREET, CONTINUE BARTLETT ROAD, CONTINUE SEVENTEENTH STREET, CONTINUE SMIT STREET, TURN LEFT STATION STREET, TURN RIGHT SMIT SERVICE ROAD, TURN LEFT BERTHA ROAD, TURN RIGHT JUTA STREET, TURN RIGHT QUEEN ELIZABETH, CONTINUE SIMMONDS STREET, TURN LEFT BREE STREET, TURN LEFT END STREET, TURN RIGHT ROCKEY STREET, CONTINUE STREET, TURN RIGHT SIVEWRIGHT AVENUE, TURN RIGHT CHARLES STREET, CONTINUE SURDERS STREET, TURN RIGHT SIVEWRIGHT AVENUE, TURN RIGHT CHARLES STREET, CONTINUE MOSELEY STREET, TURN RIGHT END STREET, TURN LEFT JEPPE STREET, END (C/O JEPPE ST AND POLLY ST)OFFLOAD
- 7.1.1.3 DOBSONVILLE (T-JUNCTION RANK) (Origin), JOHANNESBURG (JEPPE & POLLY TAXI RANK) (Destination) -GPCOJ(DRLJTA)1107.A1(1001ZQ1001ZL00058592)START VUZANE STREET C/O MATLALA ST AND VUZANE ST)LOAD, TURN RIGHT LUTHULI STREET, TURN RIGHT ROODEPOORT ROAD, CONTINUE DOBSONVILLE ROAD, TURN RIGHT MAIN REEF ROAD, CONTINUE MARKET TURN OFF, CONTINUE MARKET STREET, TURN RIGHT ALBRECHT STREET, TURN LEFT COMMISSIONER STREET, TURN RIGHT JOHN PAGE DRIVE, TURN RIGHT MAIN STREET, TURN RIGHT KRUGER STREET, TURN LEFT COMMISSIONER STREET, TURN RIGHT MAIN STREET, TURN RIGHT MUGGET STREET, TURN RIGHT MAIN STREET, TURN RIGHT NUGGET STREET, TURN RIGHT MARKET STREET, TURN LEFT END STREET, TURN LEFT JEPPE STREET, END (C/O JEPPE ST AND POLLY ST)
- 7.1.1.3 Doornkop (Doornkop / Soweto) (Origin), WESTGATE SHOPPING MALL MAIN TAXI RANK (Destination) -GPCOJ(DRLJTA)1108(1205821001GC00058593)FROM DOORNKOP EXTENSION 1, DOORNKOP MINE), TURN LEFT INTO R559 MAIN ROAD, TURN LEFT INTO FLOWER ROAD, TURN LEFT INTO ADCOCK ROAD, TURN RIGHT INTO MAIN ROAD, TURN LEFT MBALO STREET, TURN RIGHT MAIMANE STREET, TURN LEFT JACA STREET, TURN LEFT MOHAJANE STREET, TURN RIGHT KGAME STREET, CONTINUE STEVE KGAME STREET, CONTINUE MAIN ROAD, TURN LEFT ROODEPOORT ROAD, TURN LEFT INTO FREEDOM DRIVE, TURN LEFT INTO AMANDLA BOULEVARD PROCEED INTO JUPITER ROAD, TURN RIGHT INTO MARUPING BOULEVARD, DROP OFF AND LOAD, PROCEED AND TURN RIGHT INTO MATHEWS GONIWE ROAD, DROP OFF AND LOAD, TURN LEFT INTO DURBAN DEEP ROAD, TURN RIGHT RANDFONTEIN (R41) ROAD, TURN LEFT INTO MILES STOKER, TURN RIGHT DUMAT STREET, TURN RIGHT INTO MAIN REEF, TURN RIGHT INTO MOOI STREET, TURN LEFT INTO STATION STREET, OFFLOAD AT ROODEPOORT STATION, TURN RIGHT INTO MAIN REEF ROAD, TURN RIGHT INTO NYWERHEID, TURN LEFT INTO AMSTERDAM STREET, PROCEED INTO SONOP STREET, TURN LEFT INTO VAN SANTEN STREETN TURN RIGHT INTO WEBBER STREET, TURN LEFT INTO WESTGATE SHOPPING CENTER.

RETURN USING SAME ROUTE

7.1.1.3 Doornkop (Doornkop / Soweto) (Origin), WESTGATE SHOPPING MALL MAIN TAXI RANK (Destination) -GPCOJ(DRLJTA)1108.A1(1205821001GC00058594)FROM DOORNKOP EXTENSION 1, BLUE CORNER SHOPPING CENTER (DOORNKOP MINE COOKE SHAFT 3), TURN LEFT INTO R559 MAIN ROAD, TURN LEFT INTO FLOWER ROAD, TURN LEFT INTO ADCOCK ROAD, TURN RIGHT INTO MAIN ROAD, TURN LEFT AZALEA ROAD, PROCEED STRAIGHT INTO BAMBAYI DOORNKOP EXT 4, TURN LEFT AT MAYIBUYE SCHOOL, PROCEED INTO THULANI SETTLEMENT, TURN LEFT OR RIGHT INTO 56TH STREET, PROCEED AND TURN RIGHT INTO MOHAJANE DRIVE, ALTERNATIVELY TURN LEFT INTO 56TH STREET, TURN RIGHT INTO 72ND STREET, PROCEED AND TURN RIGHT INTO MOHAJANE DRIVE, TURN LEFT INTO STREE SEKOBOTSANE STREET, STRAIGHT INTO

DOCTOR MATSEKE DRIVE, CONTINUE INTO LEKGETHO STREET, TURN LEFT INTO MPHEPHETHO DRIVE, TURN RIGHT INTO TAU STREET, TURN LEFT INTO LUTHULI STREET, TURN LEFT INTO ROODEPOORT ROAD, TURN LEFT RANDFONTEIN (R41) ROAD, CONTINUE MILES STOKER, TURN RIGHT DUMAT STREET TURN RIGHT INTO MAIN REEF, TURN RIGHT INTO MOOI STREET, TURN LEFT INTO STATION STREET, OFFLOAD AT ROODEPOORT STATION, TURN RIGHT INTO MAIN REEF ROAD, TURN RIGHT INTO NYWERHEID, TURN LEFT INTO AMSTERDAM STREET, PROCEED INTO SONOP STREET, TURN LEFT INTO ONDEKKER STREET, TURN LEFT INTO C.R. SWART, TURN LEFT INTO BONNIE DOONE STREET, TURN LEFT INTO VAN SANTEN, TURN LEFT INTO WEBBER STREET, TURN LEFT INTO DOUGLAS STREET, PROCEED INTO WESTGATE SHOPPING CENTER.

RETURN USING SAME ROUTE

7.1.1.3 Doornkop (Doornkop / Soweto) (Origin), WESTGATE SHOPPING MALL MAIN TAXI RANK (Destination) -GPCOJ(DRLJTA)1108.A2(1205821001GC00058595)FROM DOORNKOP EXTENSION 1, BLUE CORNER SHOPPING CENTER (DOORNKOP MINE), TURN LEFT INTO R559 MAIN ROAD, TURN LEFT INTO FLOWER ROAD, TURN LEFT INTO ADCOCK, TURN LEFT INTO LERATONG HOSPITAL, OFFLOAD AND LOAD, RETURN BACK AND TURN LEFT INTO ADCOCK ROAD, TURN RIGHT INTO THORNTON ROAD, TURN LEFT INTO SEEHOFF AVENUE, TURN LEFT INTO MCGRATH AVENUE, OFFLOAD AND LOAD AT PICK N PAY, PROCEED INTO GENERAL PIENAAR AVENUE, TURN RIGHT INTO MAIN REEF ROAD, TURN LEFT INTO CORLET AVENUE, TURN RIGHT INTO ONDEKKERS ROAD, TURN RIGHT INTO C.R. SWART, TURN LEFT INTO BONNIE DOONE STREET, TURN LEFT INTO VAN SANTEN, TURN LEFT INTO WEBBER STREET, TURN LEFT INTO DOUGLAS STREET, PROCEED INTO WESTGATE SHOPPING CENTER.

RETURN USING SAME ROUTE

7.1.1.3 DOBSONVILLE (ISLAND) TAXI RANK) (Origin), LERATONG TAXI RANK (Destination) -GPCOJ(DRLJTA)1109(1001ZD1001ZN00058596)START ZEMBE STREET (C/O ZEMBE ST AND MAIN)LOAD, TURN LEFT MBALO STREET, TURN RIGHT MAIMANE STREET, TURN LEFT JACA STREET, TURN LEFT MOHAJANE STREET, TURN RIGHT KGAME STREET, CONTINUE STEVE KGANE STREET, CONTINUE MAIN STREET, TURN LEFT ROODEPOORT ROAD, TURN LEFT INTO FREEDOM DRIVE, TURN LEFT INTO AMANDLA BOULEVARD, PROCEED INTO JUPITER ROAD, PROCEED INTO UBUNYE WEST DRIVE, TURN LEFT INTO MARUPING BOULEVARD, TURN RIGHT AT MATJEKE HARDWARE, TURN LEFT INTO UNITY BOULEVARD, TURN LEFT INTO MATHEWS GONIWE ROAD, TURN RIGHT INTO DURBAN DEEP ROAD, TURN LEFT AT MINE HOSPITAL, PASS DURBAN DEEP PRIMARY SCHOOL, PROCEED INTO ENOCH SONTONGA, TURN RIGHT INTO MATHEWS GONIWE ROAD, LEFT RANDFONTEIN (R41) ROAD, CONTINUE MILES STOKER, CONTINUE DUMAT STREET, TURN LEFT HOOFD STREET, TURN LEFT STATION STREET, CONTINUE BRLANDINA STREET, TURN RIGHT LIEBENBERG STREET, TURN LEFT HERBERT STREET, CONTINUE MINNAAR STREET, TURN LEFT MANUEL STREET, TURN LEFT HERBERT STREET, CONTINUE MINNAAR STREET, TURN LEFT MANUEL STREET, TURN LEFT HERBERT STREET, CONTINUE MINNAAR STREET, TURN LEFT MANUEL STREET, TURN LEFT HERBERT STREET, TURN RIGHT IRIDIUM STREET, TURN RIGHT (R41) ROAD, TURN RIGHT INTO ADCOCK ROAD, TURN LEFT INTO LERATON HOSPITAL TAXI RANK

RETURN USING SAME ROUTE

7.1.1.3 Dobsonville (Doornkop / Soweto) (Origin), WESTGATE SHOPPING MALL MAIN TAXI RANK (Destination) -GPCOJ(DRLJTA)1121.A1(1205851001GC00119220)FROM SUNRISE CORNER SURISE STREET AND NEWLINK ROAD TEMPORARY ALLOCATED TAXI RANK, TURN LEFT INTO SUNRISE STREET, TURN LEFT INTO ELEPHANT STREET, TURN RIGHT INTO AZALEA ROAD, LEFT INTO MAIN ROAD, PROCEED INTO HOPEWELL STREET, RIGHT INTO ADCOCK ROAD, TURN RIGHT INTO JOE SLOVO BOULEVARD, DROP OFF AND LOAD, ALTERNATIVELY RIGHT INTO CHRIS HANI AVENUE, PROCEED INTO SOUTH ROODEPOORT MINE, OFFLOAD AND LOAD, LEFT INTO ADCOCK ROAD, LEFT INTO TSHEPISONG WEST (EBUMNANDINI), DROP OFF AND LOAD, RIGHT INTO ALBERT LUTHULI, DROP OFF AND LOAD, RIGHT INTO HARRY GWALA ROAD, DROP OFF AND LOAD, PROCEED INTO TSHEPISONG PHASE SIX, DROP OFF AND LOAD, TURN LEFT INTO ADCOCK ROAD, PROCEED STRAIGHT INTO CHAMDOR ROAD, TURN RIGHT INTO THORNTON STREET, TURN LEFT INTO SEEHOFF AVENUE, TURN RIGHT INTO VAN LILLE STREET, TURN LEFT INTO TREZONA AVENUE, TURN RIGHT INTO PAYNE STREET, TURN LEFT MAGRAAF AVENUE, TURN LEFT GENERAL PIENAAR AVENUE, TURN RIGHT INTO MAIN REEF ROAD, TURN LEFT INTO WELGESPRUIT ROAD, TURN RIGHT INTO BONNY DOONE STREET, PROCEED INTO WESTGATE SHOPPING CENTER.

RETURN USING SAME ROUTE

7.1.1.3 WESTGATE SHOPPING MALL MAIN TAXI RANK (Origin), LERATONG TAXI RANK (Destination) -GPCOJ(DRLJTA)1118(1001GC1001ZN00119211)FROM WESTGATE SHOPPING CENTRE TAXI RANK, TURN LEFT INTO WILGESPRUIT ROAD, LEFT MAIN REEF ROAD, TURN RIGHT INTO PROGRESS ROAD, LEFT INTO CORLET AVENUE, TURN RIGHT INTO RANDFONTEIN ROAD, TURN RIGHT INTO ADCOCK ROAD, TURN LEFT INTO LERATONG HOSPITAL TAXI RANK.

RETURN USING SAME ROUTE.

7.1.1.3 Strubensvalley (Roodepoort) (Origin), JOHANNESBURG METRO MALL TAXI RANK (Destination) -GPCOJ(DRLJTA)1117.A1(1205ES1001RW00119210)START (C/O HENDRIK POTGIETER ROAD AND PETER RD), TURN LEFT INTO HENDRIEK POTGIETER ROAD, TURN LEFT INTO NICK DIEDERIK STREET, PROCEED INTO PAUL KRUGER ROAD, TURN RIGHT INTO JOHN VOSTER ROAD, TURN RIGHT INTO J.G. STRIJDOM STREET, TURN RIGHT CONELIUS ROAD, TURN LEFT ALBERT STREET, CONTINUE STAMPERBOOM STREET, TURN LEFT CONSTANTIA BOULEVARD, TURN LEFT WILLIAM NICOL ROAD, CONTINUE FOURTEENTH AVENUE, SHARP RIGHT SENTINAL AVENUE, TURN LEFT HOGSBACK ROAD, CONTINUE LANGE STREET, TURN RIGHT GORDON ROAD, TURN LEFT HENDRIK POTGIETER ROAD, TURN LEFT ONTDEKKERS ROAD, CONTINUE MAIN ROAD, CONTINUE PORTLAND AVENUE, CONTINUE HIGH STREET, CONTINUE BARTLETT ROAD, CONTINUE SEVENTEENTH STREET, CONTINUE SMIT STREET, TURN RIGHT KING GEORGE STREET, CONTINUE KLEIN STREET, CONTINUE STREET, CONTINUE KLEIN STREET, CONTINUE STREET, TURN RIGHT JEPPE STREET, TURN RIGHT SAUER STREET, END (PIM ST AND SAUER ST)

RETURN ROUTE

START (C/O PIM STREET AND SAUER ST), TURN RIGHT SIMMONDS STREET, TURN LEFT BREE STREET, TURN LEFT KING GEORGE STREET, TURN LEFT WOLMARANS STREET, CONTINUE VILJOEN STREET, CONTINUE SMIT STREET, CONTINUE SEVENTEENTH STREET, CONTINUE ON SAME ROUTE AS USED ON FORWARD JOURNEY BACK TO STRUBENS VALLEY

7.1.1.4 Strubensvalley (Roodepoort) (Origin), JOHANNESBURG METRO MALL TAXI RANK (Destination) -

GPCOJ(DRLJTA)1117(1205ES1001RW00119209)START (C/O HENDRIK POTGIETER ROAD AND PETER RD), TURN LEFT HENDRIEK POTGIETER ROAD, TURN LEFT JIM FOUCHE ROAD, TURN RIGHT J G STRIJDOM ROAD, TURN RIGHT BRAKDORING AVENUE, TURN RIGHT ROOISERING STREET, TURN LEFT ALBERT STREET, CONTINUE STAMPERBOOM STREET, TURN LEFT CONSTANTIA BOULEVARD, TURN LEFT ALBERT STREET, CONTINUE STAMPERBOOM STREET, TURN LEFT CONSTANTIA BOULEVARD, TURN LEFT HOGSBACK ROAD, CONTINUE FOURTEENTH AVENUE, SHARP RIGHT SENTINAL AVENUE, TURN LEFT HOGSBACK ROAD, CONTINUE LANGE STREET, TURN RIGHT GORDON ROAD, TURN LEFT HENDRIK POTGIETER ROAD, TURN LEFT ONTDEKKERS ROAD, CONTINUE MAIN ROAD, CONTINUE PORTLAND AVENUE, CONTINUE HIGH STREET, CONTINUE BARTLETT ROAD, CONTINUE SEVENTEENTH STREET, CONTINUE SMIT STREET, TURN RIGHT KING GEORGE STREET, CONTINUE KLEIN STREET, CONTINUE VON WEILLIGH STREET, TURN RIGHT JEPPE STREET, TURN RIGHT SAUER STREET, END (PIM ST AND SAUER ST)

RETURN ROUTE

START (C/O PIM STREET AND SAUER ST), TURN RIGHT SIMMONDS STREET, TURN LEFT BREE STREET, TURN LEFT KING GEORGE STREET, TURN LEFT WOLMARANS STREET, CONTINUE VILJOEN STREET, CONTINUE SMIT STREET, CONTINUE SEVENTEENTH STREET, CONTINUE BARTLETT ROAD, CONTINUE HIGH STREET, CONTINUE PORTLAND AVENUE, CONTINUE MAIN ROAD, CONTINUE ONTDEKKERS ROAD, TURN RIGHT HENDRIK POTGIETER ROAD, TURN RIGHT GORDON ROAD, TURN LEFT LANGE STREET, CONTINUE WILLIAM NICOL ROAD, TURN RIGHT SENTINAL AVENUE, SHARP LEFT FOURTEENTH AVENUE, CONTINUE WILLIAM NICOL ROAD, BACKTRACK WILLIAM NICOL ROAD, TURN LEFT CONSTANTIA BOULEVARD, TURN RIGHT STAMPERBOOM STREET, CONTINUE ALBERT STREET, TURN RIGHT ROOISERING STREET, TURN LEFT BRAKDORING AVENUE, TURN LEFT J G STRIJDOM ROAD, TURN LEFT JIM FOUCHE ROAD, TURN RIGHT HENDRIK POTGIETER ROAD, END (C/O HENDRIK POTGIETER RD AND PETER RD)

7.1.1.4 Roodekrans (Roodepoort) (Origin), JOHANNESBURG METRO MALL TAXI RANK (Destination) -GPCOJ(DRLJTA)1116.A1(1205VQ1001RW00119208)FROM ROODEKRANS NOORDHEUWER SHOPPING CENTER, TURN RIGHT INTO ROBERT BROOM STREET, PROCEED INTO WILGEROOD ROAD, TURN LEFT INTO C.R. SWARTS, TURN LEFT INTO DORIN ROAD, TURN RIGHT INTO HENDRIEK POTGIETER ROAD, LEFT NIC DIEDERICHS STREET, INTO PAUL KRUGER, RIGHT JOHN VORSTER STREET, RIGHT J.G STRIJOOM STREET, RIGHT COMELIUS STREET, LEFT ALBERT STREET, LEFT HENDRICK POTGIETER ROAD, LEFT ONDEKKERS ROAD, RIGHT INTO NEW CLARE STREET INTO DEVILLE STREET INTO PAARLSHOOP STREET, INTO CENTRAL STREET, INTO MAIN STREET, INTO MARKET STREET, LEFT INTO WEST STREET, OR LEFT INTO SAUER STREET, RIGHT INTO BREE STREET, LEFT INTO KING GEORGE STREET, OR LEFT INTO SAUER STREET, RIGHT INTO BREE STREET, LEFT INTO KING GEORGE STREET, OR LEFT INTO SAUER STREET, RIGHT INTO BREE STREET, LEFT INTO KING GEORGE STREET, OR LEFT INTO SAUER STREET, RIGHT INTO BREE STREET, LEFT INTO KING GEORGE STREET, OR LEFT INTO SAUER STREET, RIGHT INTO BREET, LEFT INTO HORIZON STREET, RIGHT INTO SAUER, LEFT INTO TWIST STREET, LEFT INTO HORIZON STREET, RIGHT INTO SAUER, RIGHT INTO SAUER, LEFT INTO PIM STREET, LEFT INTO HORIZON STREET, RIGHT INTO JEPPE STREET, RIGHT INTO SAUER, LEFT INTO PIM STREET, LEFT INTO METRO MALL TAXI RANK. GOING BACK FROM, LEFT INTO PIM STREET, RIGHT INTO MARGARET MCINGANA, LEFT INTO CARR STREET, LEFT INTO MARLHEBE STREET, RIGHT INTO BREE STREET, INTO QUEENS STREET, LEFT INTO BATTERY STREET, RIGHT INTO CORRIDOR STREET, INTO BELLONA, RIGHT INTO DEVILLE STREET AND GOING ALL THE WAY BACK SAME TO TOWN.

RETURN:

FROM METRO MALL TAXI RANK, LOAD, TURN LEFT INTO PIM STREET, TURN RIGHT INTO MARGERET SINGANA, LEFT INTO CARR STREET, TURN LEFT INTO MARLHEBE STREET, RIGHT INTO BREE STREET, PRIOCEED INTO QUEEN STREET, TURN LEFT INTO BATTERY STREET, TURN RIGH INTO CORRINDOR STREET, PROCEED INTO BELONA STREET, TURN RIGHT INTO DEVILLE STREET, CONTINUE THE SAME WAY BACK

WITHIN THIS RUOTE THERE ARE PICK-UP & DROP-OFF POINTS WHICH ARE ALSO USED AS STARTING POINTS DURING PICK HOURS. THOSE ARE THE FOLLOWING POINTS: PRINCESS SHOPPING CENTRE; WESTGATE SHOPPING CENTRE; HORISON VIEW SHOPPING CENTRE; WITPOORTJIE STATION; WITPOORTJIE ENGEN FILLING STATION; WITPOORTJIE PICK 'N PAY; AZAADVILLE; WITPOORTJIE SHOPPING CENTRE; LERATONG TAXI RANK; VLAKFONTEIN TAXI RANK; KAGISO EXT 12; COR GEBA & SUNPIPER STREET; EBUMNANDINI

7.1.1.4 Roodekrans (Roodepoort) (Origin), JOHANNESBURG METRO MALL TAXI RANK (Destination) -GPCOJ(DRLJTA)1116(1205VQ1001RW00119207)FROM ROODEKRANS NOORDHEUWER SHOPPING CENTER,

TURN RIGHT INTO ROBERT BROOM STREET, PROCEED INTO WILGEROOD ROAD, TURN RIGHT INTO C.R. SWARTS, TURN LEFT INTO ONTDEKKERS ROAD, PROCEED INTO NEWCLERE STREET, PROCEED INTO DE VILLE STREET, PROCEED PAARLSHOOP ROAD, PROCEED INTO CENTRAL ROAD, PROCEED INTO MAIN ROAD, PROCEED INTO MARKET STREET, LEFT INTO NTEMI PILISO STREET, ALTERNATIVELY PROCEED AND TURN LEFT INTO SAUER STREET, PROCEED AND TURN LEFT INTO BREE STREET, TURN LEFT INTO KLEIN STREET, PROCEED INTO KING GEORGE, ALTERNATIVELY TURN LEFT INTO TWIST, TURN LEFT INTO WOLMARANS STREET, OFFLOAD AND LOAD, TURN LEFT IN HARRISON STREET, TURN RIGHT INTO JEPPE STREET, TURN RIGHT INTO SAUER, TURN LEFT INTO PIM STREET, PROCEED INTO METRO MALL TAXI RANK, OFFLOAD AND LOAD.

RETURN:

FROM METRO MALL TAXI RANK, LOAD, TURN LEFT INTO PIM STREET, TURN RIGHT INTO MARGERET SINGANA, LEFT INTO CARR STREET, TURN LEFT INTO MARLHEBE STREET, RIGHT INTO BREE STREET, PRIOCEED INTO QUEEN STREET, TURN LEFT INTO BATTERY STREET, TURN RIGH INTO CORRINDOR STREET, PROCEED INTO BELONA STREET, TURN RIGHT INTO DEVILLE STREET, CONTINUE THE SAME WAY BACK.

7.1.1.4 DOBSONVILLE (ISLAND) TAXI RANK) (Origin), LERATONG TAXI RANK (Destination) -GPCOJ(DRLJTA)1109.A1(1001ZD1001ZN00058597)1109.A1 START MAIN (C/O ZEMBE ST AND MAIN)LOAD, TURN LEFT INTO MAIN ROAD, TURN RIGHT INTO ADCOCK ROAD, TURN LEFT TOWARDS TSHEPISONG PHASE 1 (EBUMNANDINI), TURN RIGHT INTO LUTHULI ROAD, TURN RIGHT INTO HENRY GWALA STREET, TURN LEFT INTO ADCOCK PROCEED AND TURN LEFT INTO LERATONG HOSPITAL TAXI RANK.

RETURN USING SAME ROUTE

- 7.1.1.4 DOBSONVILLE (ISLAND) TAXI RANK) (Origin), LERATONG TAXI RANK (Destination) -
 - GPCOJ(DRLJTA)1109.A2(1001ZD1001ZN00058598)START MAIN (C/O ZEMBE ST AND MAIN)LOAD, TURN LEFT INTO MAIN ROAD, TURN RIGHT AZALEA STREET, PROCEED STRAIGHT INTO BAMBAYI DOORNKOP EXT 4, TURN LEFT AT MAYIBUYE SCHOOL, PROCEED INTO THULANI SETTLEMENT, TURN LEFT OR RIGHT INTO 56TH STREET, PROCEED AND TURN RIGHT INTO MOHAJANE DRIVE, ALTERNATIVELY TURN LEFT INTO 56TH STREET, TURN RIGHT INTO 72ND STREET, PROCEED AND TURN RIGHT INTO MOHAJANE DRIVE, TURN LEFT INTO STREE SEKOBOTSANE STREET, STRAIGHT INTO DOCTOR MATSEKE DRIVE, CONTINUE INTO LEKGETHO STREET, TURN LEFT INTO MPHEPHETHO DRIVE, TURN RIGHT INTO TAU STREET, TURN LEFT INTO CODEPOORT ROAD, TURN LEFT RANDFONTEIN (R41) ROAD, CONTINUE MILES STOKER, TURN RIGHT DUMAT STREET, TURN RIGHT INTO MAIN REEF, TURN RIGHT INTO MOOI STREET, TURN LEFT INTO STATION STREET, PROCEED INTO LEFT INTO BURGER STREET, TURN RIGHT INTO VAN WYK STREET, TURN RIGHT INTO ETHEL STREET, TURN LEFT INTO MOOI STREET, TURN LEFT INTO TROY STREET TURN RIGHT INTO MICK TOOMY BOULEVARD, TURN LEFT INTO PROGRESS ROAD, TURN LEFT INTO CORLET AVENUE, TURN LEFT INTO RANDFONTEIN ROAD, TURN LEFT INTO PROGRESS ROAD, PROCEED AND TURN RIGHT INTO NICK TOOMY BOULEVARD, TURN RIGHT INTO ADCOCK ROAD, PROCEED AND TURN RIGHT INTO ADSPITAL TAXI RANK

RETURN USING SAME ROUTE

7.1.1.4 FLORIDA (CHECKERS TAXI RANK) (Origin), JOHANNESBURG METRO MALL TAXI RANK (Destination) -GPCOJ(DRLJTA)1110(1001ZS1001RW00058599)START WILLIAM NICOL ROAD AND JOSEPH LISTER ST)LOAD, TURN LEFT ONTDEKKERS ROAD, TURN RIGHT BARRY HERTZOG DRIVE, TURN RIGHT LOUIS BOTHA DRIVE, TURN LEFT GOLF CLUB TERRACE, TURN LEFT GOLDMAN STREET, TURN RIGHT THIRD AVENUE, TURN LEFT DAN STREET, TURN RIGHT SIXTH AVENUE, TURN LEFT RAIL STREET, CONTINUE SHAMROCK STREET, TURN RIGHT DU PLESSIS STREET, TURN LEFT NINTH STREET, TURN LEFT TENTH STREET, CONTINUE MARAISBURG ROAD, TURN RIGHT NEWCLARE ROAD, CONTINUE DEVILLE STREET, CONTINUE PAARLSHOOP ROAD, CONTINUE CENTRAL AVENUE, CONTINUE MAIN ROAD, CONTINUE MARKET STREET, TURN LEFT WEST STREET, TURN RIGHT BREE STREET, TURN LEFT KING GEORGE STREET, TURN LEFT WOLMARANS STREET, TURN RIGHT BREE STREET, TURN RIGHT JEPPE STREET, TURN RIGHT SAUER STREET, END (C/O SAUER ST AND PIM ST) JOHANNESBURG METRO MALL TAXI RANK.

RETURN ROUTE

START PIM STREET (C/O SAUER ST AND PIM ST)LOAD, TURN RIGHT BEZUIDENHOUT STREET, TURN LEFT CARR STREET, TURN LEFT MALHERBE STREET, TURN RIGHT BREE STREET, CONTINUE QUEENS ROAD, TURN LEFT BATTERY STREET, TURN RIGHT THIRD AVENUE, CONTINUE THE CORRIDOR, TURN LEFT BELLONA ROAD, TURN LEFT ST JEROME AVENUE, TURN LEFT PAARLSHOOP, SHARP RIGHT PAARLSHOOP ROAD, CONTINUE DEVILLE STREET, CONTINUE NEWCLARE ROAD, TURN LEFT MARAISBURG ROAD, CONTINUE TENTH STREET, TURN RIGHT DU PLESSIS STREET, TURN LEFT SHAMROCK STREET, CONTINUE GOLDMAN STREET, TURN LEFT FOURTH AVENUE, TURN LEFT DAN STREET, BACKTRACK DAN STREET, TURN RIGHT THIRD AVENUE, CONTINUE BARRY HERTZOG DRIVE, TURN LEFT ONTDEKKERS ROAD, TURN RIGHT WILLIAM NICOL ROAD, END (C/O WILLIAM NICOL RD AND JOSEPH LISTER ST)OFFLOAD

7.1.1.4 FLORIDA (CHECKERS TAXI RANK) (Origin), JOHANNESBURG METRO MALL TAXI RANK (Destination) -GPCOJ(DRLJTA)1110.A1(1001ZS1001RW00058600)START WILLIAM NICOL ROAD AND JOSEPH LISTER ST)LOAD, TURN LEFT ONTDEKKERS ROAD, TURN RIGHT BARRY HERTZOG DRIVE, TURN RIGHT LOUIS BOTHA DRIVE, TURN LEFT GOLF CLUB TERRACE, TURN LEFT HULL STREET WEEST, PROCEED INTO RUTH STREET, TURN RIGH INTO NATALIE STREET, TURN LEFT INTO MAUD STREET, PROCEED INTO NINTH STREET, TURN LEFT TENTH STREET, CONTINUE MARAISBURG ROAD, TURN RIGHT NEWCLARE ROAD, CONTINUE DEVILLE STREET, CONTINUE PAARLSHOOP ROAD, CONTINUE CENTRAL AVENUE, CONTINUE MAIN ROAD, CONTINUE MARKET STREET, TURN LEFT WEST STREET, TURN RIGHT BREE STREET, TURN LEFT KING GEORGE STREET, TURN LEFT WOLMARANS STREET, TURN LEFT HARRISON STREET, TURN RIGHT JEPPE STREET, TURN RIGHT SAUER STREET, END (C/O SAUER ST AND PIM ST) JOHANNESBURG METRO MALL TAXI RANK.

RETURN ROUTE

START PIM STREET (C/O SAUER ST AND PIM ST)LOAD, TURN RIGHT BEZUIDENHOUT STREET, TURN LEFT CARR STREET, TURN LEFT MALHERBE STREET, TURN RIGHT BREE STREET, CONTINUE QUEENS ROAD, PROCEED ON SAME ROUTE AS USED ON FORWARD TRIP BACK TO FLORIDA.

7.1.1.4 FLORIDA (CHECKERS TAXI RANK) (Origin), JOHANNESBURG METRO MALL TAXI RANK (Destination) -GPCOJ(DRLJTA)1110.A2(1001ZS1001RW00058601)START WILLIAM NICOL ROAD AND JOSEPH LISTER ST)LOAD, TURN LEFT ONTDEKKERS ROAD, TURN RIGHT BARRY HERTZOG DRIVE, TURN RIGHT LOUIS BOTHA DRIVE, TURN LEFT GOLF CLUB TERRACE, PROCEED INTO WESTLAKE STREET, TURN LEFT INTO HAMBURG STREET, PROCEED INTO KATHLEEN STREET, PROCEED INTO UOLA STREET, PROCEED INTO MAUD STREET, PROCEED INTO NINTH STREET, TURN LEFT TENTH STREET, CONTINUE MARAISBURG ROAD, TURN RIGHT NEWCLARE ROAD, CONTINUE DEVILLE STREET, CONTINUE PAARLSHOOP ROAD, CONTINUE CENTRAL AVENUE, CONTINUE MAIN ROAD, CONTINUE MARKET STREET, TURN LEFT WEST STREET, TURN RIGHT BREE STREET, TURN LEFT KING GEORGE STREET, TURN LEFT WOLMARANS STREET, TURN LEFT HARRISON STREET, TURN RIGHT JEPPE STREET, TURN RIGHT SAUER STREET, END (C/O SAUER ST AND PIM ST) JOHANNESBURG METRO MALL TAXI RANK.

RETURN ROUTE

START PIM STREET (C/O SAUER ST AND PIM ST)LOAD, TURN RIGHT BEZUIDENHOUT STREET, TURN LEFT CARR STREET, TURN LEFT MALHERBE STREET, TURN RIGHT BREE STREET, CONTINUE QUEENS ROAD, PROCEED ON SAME ROUTE AS USED ON FORWARD TRIP BACK TO FLORIDA.

7.1.1.4 Tshepo Themba (Braamfisher) (Origin), DOBSONVILLE LOCAL (GREENVILLAGE CLINIC TAXI RANK) (Destination) -GPCOJ(DRLJTA)1111(1000D41001ZO00058604)FROM TSHEPO TEMBA CORNER ROODEPOORT ROAD AND FREEDOM DRIVE, TURN RIGHT INTO FREEDOM DRIVE, TURN LEFT INTO AMANDLA BOULEVARD, PROCEED INTO JUPITER ROAD, PROCEED INTO UBUNYE DRIVE WEST, PROCEED INTO UBUNYE DRIVE, PROCEED BACK INTO FREEDOM DRIVE, TURN RIGHT INTO ROODEPOORT ROAD, TURN LEFT MASERU, TURN RIGHT INTO FORBES STREET, TURN RIGHT INTO VAN ONSELEN ROAD, TURN LEFT INTO ROODEPOORT ROAD, TURN RIGHT INTO KWEZI DRIVE, OFFLOAD AND LOAD AT KWEZI STATION, TURN RIGHT INTO KOMA ROAD, TURN RIGHT INTO ROODEPOORT ROAD, TURN LEFT INTO ZIKALI STREET, TURN RIGHT INTO NENE STREET, TURN RIGHT INTO SIFUBA STREET, PROCEED STRAIGHT INTO MKHONTLANA STREET, TURN RIGHT INTO MOHAJANE STREET, TURN LEFT INTO JACA STREET, TURN RIGHT INTO MAIMANE STREET, TURN LEFT INTO MBALO STREET, TURN RIGHT INTO ZEMBE STREET, TURN RIGHT INTO MAIMANE STREET, TURN RIGHT INTO ADCOCK STREET, TURN RIGHT INTO ZEMBE STREET, TURN LEFT INTO MAIN STREET, TURN RIGHT INTO ADCOCK STREET, TURN RIGHT INTO TSHEPISONG PHASE 1 (EBUMNANDIN), TURN RIGHT INTO ADECOCK STREET, TURN RIGHT INTO HERRY GWALA STREET, PROCEED TO TSHEPISONG PHASE SEVEN, OFFLOAD AND LOAD.

RETURN USING SAME ROUTE

7.1.1.4 Tshepo Themba (Braamfisher) (Origin), JOHANNESBURG METRO MALL TAXI RANK (Destination) -GPCOJ(DRLJTA)1111.A1(1000D41001RW00058605)FROM TSHEPO TEMBA CORNER ROODEPOORT ROAD AND BRAAMFISCHER EXTENSION ROAD TEMPORARY ALLOCATED TAXI RANK, TURN RIGHT INTO ROODEPOORT ROAD, RIGHT INTO MAIN ROAD, PROCEED INTO KGAME ROAD, RIGHT INTO MOHAJANE STREET, LEFT INTO 56TH STREET, ALTERNATIVELY TURN LEFT INTO 72ND STREET, LEFT INTO 56TH STREET, RIGHT AT MAYIBUYE SCHOOL, RIGHT TOWARDS (DOORNKOOP EXT 4) BAMBAYI, LEFT INTO AZALEA STREET, PROCEED INTO NICE STREET, LEFT INTO ELEPHANT STREET, PROCEED INTO RATANANG STREET, LEFT INTO SUNRISE STREET, RIGHT INTO LINK ROAD, RIGHT INTO ADCOCK ROAD,LEFT INTO HOPEWELL ROAD, TURN RIGHT INTO JOE SLOVO BOULEVARD, ALTERNATIVELY RIGHT INT CHRIS HANI AVENUE, PROCEED INTO SOUTH ROODEPOORT MINE, LEFT INTO ADCOCK ROAD, LEFT INTO TSHEPISONG WEST (EBU MNANDINI), RIGHT INTO ALBERT LUTHULI, RIGHT INTO HARRY GWALA, PROCEED INTO PHASE SIX, PROCEED INTO TSHEPISONG PHASE SEVEN.

RETURN USING THE SAME ROUTE

3) 8427 ZONE 6, DIEPKLOOF, SOWETO, 1864 BARA

CITY TAXI OWNERS ASSOCIATION

Gazette Number: GPGWR147 (15 Jun 2015)

5) 1 x 15 (Seating)

- 1) AOGPGP0116923 2) S.M PHAKATHI 6104215339080 6
- 4) not available New OL
- 6)
- 7.1.) Proposed List of Routes
- 7.1.1.) Minibus taxi-type service
- 7.1.1.1. BARAGWANATH MAIN TAXI RANK (JOHANNESBURG) (Origin), NEW MARKET RACE COURSE TAXI RANK (Destination) - GPCOJ(BCTOA)0625.A1(1001GE1001YZ00119253)FROM BARAGWANATH TAXI, LOAD, TURN LEFT INTO OLD POTCHEFSTROOM ROAD, PROCEED AND TURN LEFT INTO N1 NORTH, PROCEED INTO N12 EAST,TURN LEFT OFFRAMP INTO VOORTREKKER ROAD, RIGHT INTO RING ROAD, PROCEED INTO WEST HEIDELBURG ROAD, TURN LEFT AND ENTER NEW MARKET RACE COURSE TAXI RANK

RETURN USING THE SAME ROUTE.

7.1.1.2. BARAGWANATH MAIN TAXI RANK (JOHANNESBURG) (Origin), ORANGE FARM TAXI RANK (Destination) -GPCOJ(BCTOA)0624.A1(1001GE1001YY00119252)FROM BARAGWANATH TAXI RANK, LOAD, TURN RIGHT INTO OLD POTCHESTROOM ROAD, TURN LEFT INTO DYNAMO STREET, PROCEED INTO EAST STREET, TURN LEFT INTO GOLDEN HIGHWAY, TURN RIGHT ONRAMP INTO N12 FREEWAY, PROCEED AND TURN LEFT OFFRAMP INTO GRASMERE TOLL PLAZA, TURN LEFT INTO R551, TURN RIGHT INTO GRASMERE ROAD, TURN LEFT INTO GOLDEN HIGHWAY, PROCEED AND TURN LEFT INTO LINK ROAD, TURN LEFT INTO ORANGE FARM TAXI RANK, OFFLOAD AND LOAD.

RETURN USING THE SAME ROUTE

7.1.1.3. BARAGWANATH MAIN TAXI RANK (JOHANNESBURG) (Origin), JOHANNESBURG NOORD STREET TEMPORARY ALLOCATED TAXI RANK (Destination) - GPCOJ(BCTOA)0604.A1(1001GE1001ND00119251)FROM BARAGWANATH TAXI RANK, LOAD, TURN LEFT INTO OLD POTCHEFSTROOM ROAD, TURN LEFT INTO N1 NORTH, PROCEED AND JOIN N12 EAST, PROCEED AND TURN LEFT INTO XAVIER STREET, PROCEED STRAIGHT INTO CROWNWOOD ROAD, TURN RIGHT INTO NORTHAN PARK HIGHWAY ROAD, PROCEED STRAIGHT INTO ALAMEIN ROAD, TURN LEFT INTO LANDSBOROUGH STREET, PROCEED STRAIGHT, TURN LEFT INTO WEBB STREET, TURN LEFT INTO BEUMONT STREET, ALTERNATIVELY KLIPRIVIER STREET, TURN RIGHT INTO BOOYSENS ROAD, PROCEED STRAIGHT INTO SAUER STREET, TURN RIGHT INTO BREE STREET, TURN LEFT INTO TWIST STREET, TURN LEFT INTO PLEIN STREET, TURN RIGHT INTO WANDERERS STREET, PROCEED AND ENTER RANK AT CNR WANDERERS AND NOORD STREETS.

RETURN ROUTE:

FROM NOORD STREET TAXI RANK, LOAD, TURN RIGHT INTO TWIST STREET, TURN RIGHT INTO MOOI STREET, TURN RIGHT INTO JEPPE STREET, PROCEED TURN RIGHT INTO SIMMONS STREET, TURN RIGHT INTO WEBBER STREET, TURN LEFT INTO BOOYSEN ROAD, PROCEED STRAIGHT, TURN LEFT INTO WEBB STREET, TURN RIGHT INTO CROWNWOOD ROAD, PROCEED INTO SHAKESPEARE STREET, PROCEED INTO NORTHAN PARKWAY, TURN RIGHT INTO RIFLE RANGE ROAD, TURN RIGHT INTO COLOMBINE AVENUE, PROCEED STRAIGHT INTO POTCHEFSTROOM ROAD, PROCEED AND TURN RIGHT INTO BARAGWANATH TAXI RANK. DROP OFF AND LOAD.

7.1.1.4. BARAGWANATH MAIN TAXI RANK (JOHANNESBURG) (Origin), STEELDALE TAXI RANK (Destination) -GPCOJ(BCTOA)0603.A1(1001GE1001YJ00119250)FROM BARAGWANATH TAXI RANK, LOAD, TURN LEFT INTO POTCHEFSTROOM ROAD, TURN LEFT INTO N1, ONRAMP AND PROCEED AND JOIN N12 EAST, PROCEED ON N12 AND TURN LEFT INTO XAVIER ROAD, TURN RIGHT INTO RIFLE RANGE ROAD, PROCEED STRAIGHT INTO VERONA STREET, TURN LEFT INTO SOUTHERN ROAD, TURN LEFT INTO LINROY STREET, TURN RIGHT KLIPRIVIER STREET, PROCEED AND ENTER STEELDALE TAXI RANK. OFFLOAD AND LOAD.

RETURN USING SAME ROUTE

7.1.1.5. BARAGWANATH MAIN TAXI RANK (JOHANNESBURG) (Origin), ENNERDALE MAIN TAXI RANK (Main Road & James str) (Destination) - GPCOJ(BCTOA)0602.A1(1001GE10002T00119249)FROM BARAGWANATH TAXI RANK, LOAD, TURN LEFT INTO OLD POTCHEFSTROON ROAD, TURN RIGHT INTO RIGHT INTO GOLDEN HIGHWAY (R553), PROCEED STRAIGHT AND ONRAMP ONTO N1 SOUTH, PROCEED AND PASS TOLL GATE, PROCEED AND TURN LEFT INTO GRASMERE PLAZA OFFRAMP, TURN RIGHT INTO JAMES, PROCEED AND TURN LEFT INTO ENNERDALE TAXI RANK, DROP OFF AND LOAD.

RETURN USING SAME ROUTE

7.1.1.6. BARAGWANATH MAIN TAXI RANK (JOHANNESBURG) (Origin), HILLBROW TAXI RANK (Destination) -GPCOJ(BCTOA)0627(1001GE1001Z100119283)0627 FROM BARAGWANATH TAXI RANK, LOAD, TURN LEFT INTO OLD POTCHEFSTROOM ROAD, TURN LEFT INTO M1 NORTH, PROCEED AND TURN LEFT OFFRAMP INTO SMIT STREET, TURN RIGHT INTO JORISEN STREET, PROCEED AND TURN LEFT INTO LOVEDAY STREET, PROCEED INTO HOOFD STREET, TURN RIGHT INTO KOTZ STREET, PROCEED INTO PRETORIA STREET, TURN RIGHT INTO CLAIM STREET, TURN RIGHT INTO ESSELEN STREET, DROP OFF AND LOAD,

RETURN ROUTE:

FROM C/O ESSELEN AND TWIST STREET, LOAD, PROCEED AND TURN LEFT INTO EDITH CARVELL STREET, TURN RIGHT INTO WOLMARANS STREET, ONRAMP INTO N1 SOUTH, PROCEED INTO N12 WEST, OFFRAMP INTO OLD POTCHESTROOM ROAD, PROCEED AND TURN RIGHT INTO BARAGWANATH TAXI RANK, OFFLOAD AND LOAD.

7.1.1.7. Naturena Ext 26 (Naturena Ext 26) (Origin), JOHANNESBURG JACK MINCER TAXI RANK (Destination) -GPCOJ(BCTOA)0628(10007X1001KS00119284)0628 FROM SUGAR BUSH STREET, TURN LEFT INTO VISIT STREET, PROCEED AND TURN LEFT INTO HAMILTON STREET, PROCEED STRAIGHT AND TURN LEFT HEFFER STREET, TURN RIGHT INTO OLD GOLDEN HIGHWAY, PROCEED AND ONRAMP INTO N1 NORTH, TURN OFFRAMP LEFT INTO XAVIER ROAD, PROCEED STRAIGHT INTO CROWNWOOD ROAD, TURN RIGHT INTO NORTHAN PARK HIGHWAY ROAD, PROCEED STRAIGHT INTO ALAMEIN ROAD, TURN LEFT INTO LANDSBOROUGH STREET, TURN RIGHT INTO BOOYSENS ROAD, PROCEED STRAIGHT INTO SAUER STREET, TURN RIGHT INTO BREE STREET, TURN LEFT INTO TWIST STREET, TURN LEFT INTO PLEIN STREET, TURN RIGHT INTO WANDERERS STREET, PROCEED AND ENTER RANK AT CNR WANDERERS AND NOORD STREET. RETURN ROUTE:

FROM NOORD STREET TAXI RANK, LOAD, TURN RIGHT INTO TWIST STREET, TURN LEFT INTO WOLMARANS STREET, PROCEED STRAIGHT INTO VILJOEN STREET, PROCEED STRAIGHT INTO SMIT STREET, TURN RIGHT INTO M1 SOUTH, OFFRAMP INTO XAVIER ROAD, TURN RIGHT INTO RING ROAD, TURN RIGHT INTO SHAKESPEARE AVENUE, PROCEED INTO SWARTGOUD STREET, PROCEED INTO ENDWELL STREET, TURN RIGHT INTO ENDYMION STREET, PROCEED INTO FELLON STREET, PROCEED INTO ROYAL STREET, TURN RIGHT INTO COLUMBINE AVENUE, TURN LEFT INTO MAIN STREET, TURN RIGHT INTO COLUMBINE AVENUE, TURN LEFT INTO MAIN STREET, TURN RIGHT INTO FLORA STREET, TURN RIGHT INTO JAN DE NUICKER STREET, TURN RIGHT INTO MALTA ROAD, PROCEED INTO STREET, PROCEED AND LEFT INTO VISIT STREET, AND ENTER SUGAR BUSH TAXI RANK, OFFLOAD AND LOAD.

7.1.1.8. BARAGWANATH MAIN TAXI RANK (JOHANNESBURG) (Origin), FREEDOM PARK TAXI RANK (Destination) -GPCOJ(BCTOA)0629(1001GE10021V00119285)0629 FROM BARAGWANATH TAXI RANK, LOAD, TURN RIGHT INTO OLD POTCHESTROOM ROAD, TURN LEFT INTO DYNAMO STREET, PROCEED INTO EAST STREET, PASS GOLDEN HIGHWAY, TURN RIGHT INTO OLD GOLDEN HIGHWAY, TURN LEFT INTO UNKNOWN STREET, PROCEED AND ENTER SIYAYA TAXI RANK, OFFLOAD AND LOAD.

RETURN ROUTE:

FROM SIYAYA TAXI RANK, LOAD, TURN LEFT INTO OLD GOLDEN HIGHWAY, TURN RIGHT INTO GOLDEN HIGHWAY, TURN LEFT INTO EAST STREET, PROCEED AND TURN RIGHT INTO DYNAMO, TURN RIGHT INTO OLD POTCHESTROOM ROAD, PROCEED AND TURN RIGHT INTO BARAGWANATH TAXI RANK, OFFLOAD AND LOAD.

7.1.1.9. FREEDOM PARK TAXI RANK (Origin), JOHANNESBURG JACK MINCER TAXI RANK (Destination) -GPCOJ(BCTOA)0630(10021V1001KS00119286)0630 FROM SIYAYA TAXI RANK, LOAD, TURN RIGHT INTO OLD GOLDEN HIGHWAY, PROCEED INTO N1 NORTH, PROCEED AND JOIN N12 EAST, PROCEED AND TURN LEFT INTO XAVIER STREET, PROCEED STRAIGHT INTO CROWNWOOD ROAD, TURN RIGHT INTO NORTHAN PARK HIGHWAY ROAD, PROCEED STRAIGHT INTO ALAMEIN ROAD, TURN LEFT INTO LANDSBOROUGH STREET, TURN RIGHT INTO BOOYSENS ROAD, PROCEED STRAIGHT INTO SAUER STREET, TURN RIGHT INTO BREE STREET, TURN LEFT INTO TWIST STREET, TURN LEFT INTO PLEIN STREET, TURN RIGHT INTO WANDERERS STREET, PROCEED AND ENTER RANK AT CNR WANDERERS AND NOORD STREETS.

RETURN ROUTE:

PARK CENTRAL TAXI RANK, LOAD, PROCEED SINTO PLEIN STREET, TURN RIGHT INTO MOOI STREET, PROCEED AND ONRAMP INTO M1 SOUTH, PROCEED AND OFFRAMP INTO GOLDEN HIGHWAY, TURN LEFT INTO CORNER EAST AND GOLDEN HIGHWAY, PROCEED AND ENTER OLD GOLDEN HIGHWAY AND PROCEED AND ENTER SIYAYA TAXI RANK.OFFLOAD AND LOAD.

7.1.1.1 BARAGWANATH MAIN TAXI RANK (JOHANNESBURG) (Origin), THE GLEN MALL TAXI RANK (Destination) -GPCOJ(BCTOA)0618(1001GE1001YT00056477)FROM BARAGWANATH TAXI RANK, LOAD, TURN LEFT INTO OLD POTCHEFSTROOM ROAD, PROCEED INTO COLUMBINE AVENUE, TURN LEFT INTO RIFLE RANGE ROAD, PROCEED AND TURN RIGHT INTO XAVIER STREET, TURN LEFT INTO N12 EAST, PROCEED AND TURN LEFT INTO COMARO STREET, TURN LEFT INTO BOUNDARY LANE, PROCEED INTO ORPEN ROAD, PROCEED TO THE GLEN MALL TAXI RANK, DROP OFF AND LOAD.

RETURN ROUTE:

FROM THE GLEN MALL TAXI RANK, LOAD, PROCEED INTO BOUNDARY ROAD, PROCEED INTO ORPEN ROAD, PROCEED INTO AMANDA STREET, TURN LEFT INTO RIFLE RANGE ROAD, TURN RIGHT INTO COLUMBINE ROAD, PROCEED INTO OLD POTCHEFSTROOM ROAD, PROCEED AND TURN RIGHT INTO BARAGWANATH TAXI RANK. DROP OFF AND LOAD.

7.1.1.1 Orlando East (Diepkloof / Meadowlands) (Origin), SOUTHGATE SHOPPING CENTER TAXI RANK (Destination) -GPCOJ(BCTOA)0631(12059710022700119287)FROM ORLANDO TAXI RANK, LOAD, PROCEED INTO MASUPHA STREET, PROCEED INTO BEN NAUDE STREET, PROCEED INTO RAND SHOW ROAD, TURN RIGHT INTO AERODROME ROAD, PROCEED AND TURN LEFT INTO SOUTH GATE STREET, TURN RIGHT INTO SOUTHGATE STREET, PROCEED AND ENTER SOUTHGATE SHOPPING MALL TAXI RANK, OFFLOAD AND LOAD.

RETURN ROUTE:

FROM SOUTHGATE SHOPPING MALL TAXI RANK, LOAD, TURN LEFT SOUTHGATE STREET, TURN RIGHT INTO AERODROME ROAD, TURN LEFT INTO RAND SHOW, PROCEED STRAIGHT INTO BEN NAUDE, TURN RIGHT INTO MARTHINUS SMUTS STREET, TURN LEFT INTO BEN CUYLER STREET, LEFT INTO IMMINK DRIVE, TURN RIGHT INTO BEN NAUDE STREET, TURN LEFT INTO JAN KLEPEN STREET, TURN RIGHT INTO MOSHOESHOE STREET, TURN LEFT NTO SENAOANE STREET, TURN RIGHT INTO NKOM'IYAHLABA STREET, PROCEED INTO SENAOANE STREET, TURN LEFT INTO SOFASONKE STREET, TURN LEFT INTO MOSAKA STREET, TURN RIGHT INTO MASUPHA STREET, TURN LEFT INTO SOFASONKE STREET, PROCEED INTO ORLANDO TAXI RANK, DROP OFF AND LOAD.

7.1.1.1 BARAGWANATH MAIN TAXI RANK (JOHANNESBURG) (Origin), COMMERCE - RAND SHOW (Destination) -GPCOJ(BCTOA)0632(1001GE1A3KXE00119290)0632 FROM BARAGWANATH TAXI RANK, LOAD, TURN LEFT INTO OLD POTCHEFSTROOM ROAD, TURN LEFT INTO ZIWAYO STREET, TURN RIGHT INTO SMAEL STREET, PROCEED AND TURN LEFT INTO MARTHINUS SMUTS DRIVE, TURN RIGHT INTO BEN NAUDE STREET, PROCEED INTO RAND SHOW ROAD, TURN LEFT INTO EXHIBITION ROAD, PROCEED INTO BOOYSENS RESERVE ROAD, TURN RIGHT INTO NASREC ROAD, TURN RIGHT INTO RAND SHOW ROAD, TURN LEFT INTO COMMERCE ROAD, DROP OFF AND LOAD,

RETURN ROUTE: PROCEED INTO HURRICANE STREET, TURN RIGHT INTO GLADIATOR STREET, TURN LEFT INTO RANDSHOW ROAD, PROCEED ON SAME ROUTE BACK TO BARAGWANATH HOSPITAL TAXI RANK.

- 7.1.1.1 Soweto Other (Diepkloof / Meadowlands) (Origin), Johannesburg Other (Johannesburg South) (Destination) -GPCOJ(BCTOA)0615A1(12058V12059J00204401)CHAKANE TAXI RANK, CROSS OVER NICHOLAS STR TO JOIN TEMA STR WHICH CHANGES TO MANDLALA STR, PICK-UP AND OFF-LOAD ALONG THE ROAD, PROCEED STRAIGHT TO TURN LEFT INTO TSOLO STR, THEN LEFT INTO KINGSLEY SITHOLE STR, PICK-UP AND OFF-LOAD ALONG THE ROAD, PROCEED STRAIGHT TO CROSS OVER BASIL ZUMA STR, PROCEED STRAIGHT WITH KINGSLEY SITHOLE, TURN RIGHT INTO NICHOLAS STR, LEFT INTO CHRIS HANI ROAD, PROCEED AND TURN LEFT TO JOIN N1/N12, PROCEED TO JOIN M1 NORTH, OFF-RAMP AT BOOYSENS ROAD, PROCEED TO JOIN SAUER STR, TURN RIGHT INTO PRITCHARD STR, THEN LEFT INTO END STR, LEFT INTO JEEPE STR, THEN RIGHT INTO TROYE STR, PROCEED INTO TWIST STR, AND ENTER THE JACK-MINCER TAXI RANK. LOAD AND RETURN BACK THE SAME.
- 7.1.1.1 BARAGWANATH MAIN TAXI RANK (JOHANNESBURG) (Origin), MARABASTAD MAIN TAXI RANK (Destination) -GPCOJ(BCTOA)0608(1001GE1001IF10056452)FROM BARAGWANATH TAXI RANK, LOAD, TURN LEFT INTO OLD POTCHEFSTROOM ROAD, TURN LEFT INTO ZIWAYO STREET, TURN RIGHT INTO SMAEL STREET, PROCEED AND TURN LEFT INTO MARTHINUS SMUTS DRIVE, TURN RIGHT INTO BEN NAUDE STREET, TURN LEFT INTO N1 NORTH, PROCEED INTO BEN SCHOEMAN FREEWAY, PROCEED INTO POTGIETER STREET, TURN LEFT INTO VISAGIE STREET, TURN LEFT INTO DF MALAN DRIVE, PROCEED AND TURN RIGHT INTO BOOM STREET, PROCEED AND ENTER MARABASTAD TAXI RANK (CNR BOOM AND JERUSALEM STREET), DROP OFF AND LOAD.

RETURN:

FROM MARABASTAD TAXI RANK, LOAD TURN RIGHT INTO BLOED STREET, TURN LEFT INTO DF MALAN DRIVE, PROCEED WITH DF MALAN DRIVE AND TURN LEFT INTO SKINNER STREET, TURN RIGHT INTO SCHUBAART STREET, TURN LEFT INTO POTGIETER STREET, PROCEED INTO BEN SCHOEMAN FREEWAY, PROCEED INTO N1 SOUTH, PROCEED AND TURN RIGHT INTO N1 WESTERN BYPASS ON RAMP, PROCEED INTO N1 SOUTH, PROCEED INTO FOURTEENTH AVENUE OFFRAMP, PROCEED INTO N1 SOUTH, PROCEED INTO N12 FREEWAY, PROCEED INTO FOURTEENTH AVENUE OFFRAMP, PROCEED INTO N1 SOUTH, PROCEED INTO N12 FREEWAY, PROCEED INTO RAND SHOW ROAD, TURN RIGHT INTO BEN NAUDE STREET, TURN LEFT INTO MARTHINUS, TURN RIGHT INTO ZIWAYO STREET, PROCEED INTO SMAEL STREET, TURN LEFT INTO ZIWAYO STREET, TURN RIGHT INTO OLD POTCHEFSTROOM ROAD, PROCEED AND TURN RIGHT INTO BARAGWANATH TAXI RANK, OFFLOAD AND LOAD.

7.1.1.1 BARAGWANATH MAIN TAXI RANK (JOHANNESBURG) (Origin), GERMISTON RACE COURSE (Destination) -GPCOJ(BCTOA)0607(1001GE1001YP10056451)FROM BARAGWANATH TAXI RANK, LOAD, TURN LEFT INTO OLD POTCHEFSTROOM ROAD, TURN LEFT AND ONRAMP ONTO N1 NORTH PROCEED INTO N12, PROCEED STRAIGHT WITH N12 AND TURN LEFT INTO R59 OFFRAMP, TURN RIGHT INTO SOUTHRAND ROAD, PROCEED STRAIGHT INTO RAND AIRPORT ROAD, PROCEED AND ENTER GERMISTON TAXI RANK (CNR RAND AIRPORT ROAD AND RUSSEL ROAD). DROP OFF AND LOAD

RETURN USING SAME ROUTE UNTIL N12,

FROM N12 PROCEED AND JOIN N1 SOUTH, PROCEED AND JOIN SOWETO HIGHWAY, PROCEED AND TURN LEFT INTO IMMINK DRIVE, TURN LEFT INTO OLD POTCHEFSTROOM ROAD, PROCEED AND TURN RIGHT INTO BARAGWANATH TAXI RANK.

DROP OFF AND LOAD.

7.1.1.1 BARAGWANATH MAIN TAXI RANK (JOHANNESBURG) (Origin), SOUTHGATE MALL TAXI RANK (Destination) -GPCOJ(BCTOA)0606.A1(1001GE1001YK00056450)FROM BARAGWANATH TAXI RANK, LOAD, TURN LEFT INTO POTCHEFSTROOM ROAD, TURN RIGHT INTO DOORNKOP CAMP, PROCEED AND TURN LEFT INTO GOLDEN HIGHWAY, TURN RIGHT INTO COLUMBINE AVENUE, TURGHT RIGHT INTO RIFLE RANGE ROAD, TURN RIGHT INTO SOUTHGATE ROAD, PROCEED AND ENTER SOUTHGATE MALL TAXI RANK, OFFLOAD AND LOAD.

RETURN USING SAME ROUTE

7.1.1.1 BARAGWANATH MAIN TAXI RANK (JOHANNESBURG) (Origin), SOUTHGATE MALL TAXI RANK (Destination) -GPCOJ(BCTOA)0606(1001GE1001YK00056449)FROM BARAGWANATH TAXI RANK, LOAD TURN LEFT INTO POTCHEFSTROOM ROAD, TURN LEFT INTO AERODROME ROAD, TURN RIGHT INTO SOUTHGATE ROAD, TURN RIGHT INTO SECOND AVENUE, TURN LEFT INTO SOUTHGATE ROAD, PROCEED STRAIGHT INTO SOUTHGATE MALL TAXI RANK. DROP OFF AND LOAD.

RETURN ROUTE: FROM SOUTHGATE MALL TAXI RANK, LOAD, TURN LEFT INTO RIFLE RANGE ROAD, TURN RIGHT INTO COLUMBINE AVENUE, PROCEED STRAIGHT INTO POTCHEFSTROOM ROAD, PROCEED AND TURN RIGHT INTO BARAGWANATH TAXI RANK. DROP OFF AND LOAD.

7.1.1.1 BARAGWANATH MAIN TAXI RANK (JOHANNESBURG) (Origin), PALM SPRINGS TAXI RANK (Destination) -GPCOJ(BCTOA)0605(1001GE1001YO10056448)FROM BARAGWANATH TAXI RANK, LOAD, TURN RIGHT INTO POTCHEFSTROOM ROAD, TURN LEFT INTO DYNAMO STREET, PROCEED STRAIGHT INTO EAST STREET, TURN RIGHT INTO GOLDEN HIGHWAY (R553), TURN LEFT INTO CHESTNUT ROAD, TURN LEFT INTO PALM ROAD, TURN RIGHT INTO FALCON ROAD, TURN LEFT INTO EAGLE ROAD, TURN RIGHT INTO R551, TURN LEFT INTO TWAYI STREET, PROCEED STRAIGHT INTO ANGOMA STREET, TURN RIGHT INTO SECOND STREET, TURN LEFT INTO THIRD STREET, PROCEED STRAIGHT INTO FORTH STREET, TURN LEFT INTO FIRST STREET, TURN LEFT INTO ST. PATRIC STREET, PROCEED STRAIGHT INTO R551, TURN LEFT INTO FALCON ROAD, PROCEED AND ENTER PALM SPRINGS TAXI RANK (CNR FALCON AND R551)

RETURN ROUTE: FROM PALM SPRINGS TAXI RANK, TURN RIGHT INTO GOLDEN HIGHWAY, PROCEED AND TURN LEFT INTO EAST STREET, PROCEED STRAIGHT INTO DYNAMO STREET, TURN RIGHT INTO POTCHEFSTROOM MAIN ROAD, PROCEED AND TURN LEFT INTO BARAGWANATH TAXI RANK. DROP OFF AND LOAD.

7.1.1.1 BARAGWANATH MAIN TAXI RANK (JOHANNESBURG) (Origin), JOHANNESBURG NOORD STREET TEMPORARY ALLOCATED TAXI RANK (Destination) - GPCOJ(BCTOA)0604(1001GE1001ND00056447)FROM BARAGWANATH TAXI RANK, LOAD, TURN LEFT INTO OLD POTCHEFSTROOM ROAD, TURN LEFT INTO N1 NORTH, PROCEED AND JOIN N12 EAST, PROCEED AND TURN LEFT INTO XAVIER STREET, PROCEED STRAIGHT INTO CROWNWOOD ROAD, TURN RIGHT INTO NORTHAN PARK HIGHWAY ROAD, PROCEED STRAIGHT INTO ALAMEIN ROAD, TURN LEFT INTO LANDSBOROUGH STREET, TURN RIGHT INTO BOOYSENS ROAD, PROCEED STRAIGHT INTO SAUER STREET, TURN RIGHT INTO BREE STREET, TURN LEFT INTO TWIST STREET, TURN LEFT INTO PLEIN STREET, TURN RIGHT INTO WANDERERS STREET, PROCEED AND ENTER RANK AT CNR WANDERERS AND NOORD STREETS.

RETURN ROUTE:

FROM NOORD STREET TAXI RANK, LOAD, TURN RIGHT INTO TWIST STREET, TURN LEFT INTO WOLMARANS STREET, PROCEED STRAIGHT INTO VILJOEN STREET, PROCEED STRAIGHT INTO SMIT STREET, TURN RIGHT INTO M1 SOUTH, PROCEED AND OFFRAMP RIGHT INTO CROWNWOOD ROAD, TURN LEFT INTO ALWEN ROAD, PROCEED ON ALWEN ROAD AND TURN LEFT INTOSHAKESPEAR AVENUE, PROCEED STRAIGHT INTO SWARTGOUD STREET, TURN RIGHT INTO FAAN STREET, TURN LEFT INTOBERRYMEAD AVENUE, TURN RIGHT INTO CALANBRIA DRIVE, TURN RIGHT INTO BEAUVAL AVENUE, TURN RIGHT INTO RIVERSIDE DRIVE, TURN RIGHT INTO ORMONDE DRIVE, TURN RIGHT INTO COLOMBINE AVENUE, PROCEED STRAIGHT INTO POTCHEFSTROOM ROAD, PROCEED AND TURN LEFT INTO BARAGWANATH TAXI RANK. DRO OFF AND LOAD.

7.1.1.2 BARAGWANATH MAIN TAXI RANK (JOHANNESBURG) (Origin), STEELDALE TAXI RANK (Destination) -GPCOJ(BCTOA)0603(1001GE1001YJ00056446)FROM BARAGWANATH TAXI RANK, LOAD, TURN LEFT INTO POTCHEFSTROOM ROAD, TUNR LEFT INTO N1 ONRAMP AND PROCEED AND JOIN N12, PROCEED ON N12 AND TURN LEFT INTO R59 SOUTH, TURN LEFT INTO SOUTH RAND ROAD, TURN RIGHT INTO ELANDSFONTEIN ROAD, TURN RIGHT INTO SOUTH RAND ROAD, TURN LEFT INTO LANDOR STREET, PROCEED STRAIGHT INTO LINROY STREET, TURN RIGHT INTO SOUTHERN KLIPRIVER STREET, PROCEED AND ENTER STEELDALE TAXI RANK, DROP OFF AND LOAD,

RETURN USING SAME ROUTE

7.1.1.2 BARAGWANATH MAIN TAXI RANK (JOHANNESBURG) (Origin), ENNERDALE MAIN TAXI RANK (Main Road & James str) (Destination) - GPCOJ(BCTOA)0602(1001GE10002T00056445)FROM BARAGWANATH TAXI RANK, LOAD, TURN RIGHT INTO OLD POTCHEFSTROON ROAD, TURN LEFT INTO DYNAMO STREET, PROCEED STRAIGHT INTO EAST STREET, TURN RIGHT INTO GOLDEN HIGHWAY (R553), PROCEED STRAIGHT AND TURN RIGHT INTO R557 ROAD, PROCEED ENTER ENNERDALE TAXI RANK (CNR R557 AND JAMES ROAD)

RETURN USING SAME ROUTE

7.1.1.2 BARAGWANATH MAIN TAXI RANK (JOHANNESBURG) (Origin), THOKOZA HOSPITAL TAXI RANK (Destination) -GPCOJ(BCTOA)0601.A1(1001GE1001YN10056444)FROM BARAGWANATH TAXI RANK, LOAD, TURN LEFT INTO OLD POTCHEFSTROOM ROAD, TURN LEFT INTO AERODROME ROAD, TURN RIGHT INTO ADCOCK INGRAM ROAD, TURN RIGHT INTO NAZREC ROAD, TURN LEFT INTO RIFLE RANGE ROAD, TURN RIGHT INTO XAVIER STREET, TURN LEFT INTO N12 FREEWAY, PROCEED ON N12 AND TURN LEFT INTO SOUTHERN BYPASS ONRAMP, TURN LEFT INTO SYBRAND VAN NIEKERK ON RAMP ONTO R59, PROCEED ON R59 AND TURN LEFT INTO SWARTKOPPIES ROAD (554), TURN RIGHT INTO POTGIETER STREET, PROCEDE INTO BOSWORTH STREET, PROCEED INTO KUMALO STREET, TURN LEFT INTO FEREMA STREET, END FEREMA STREET (THOKOZA HOSPITAL TAXI RANK.

RETURN USING SAME ROUTE

7.1.1.2 BARAGWANATH MAIN TAXI RANK (JOHANNESBURG) (Origin), THOKOZA HOSPITAL TAXI RANK (Destination) -GPCOJ(BCTOA)0601(1001GE1001YN10056443) FROM BARAGWANATH TAXI RANK, LOAD, TURN LEFT INTO OLD POTCHEFSTROOM ROAD, TURN LEFT INTO N1 PROCEED AND JOIN N12, PROCEED ON N12 AND TURN LEFT INTO SOUTHERN BYPASS ONRAMP, TURN LEFT INTO SYBRAND VAN NIEKERK ON RAMP ONTO R59, PROCEED ON R59 AND TURN LEFT INTO SWARTKOPPIES ROAD (554), TURN RIGHT INTO POTGIETER STREET, PROCEDE INTO BOSWORTH STREET, PROCEED INTO KUMALO STREET, TURN LEFT INTO FEREMA STREET, PROCEED INTO THOKOZA HOSPITAL TAXI RANK.

RETURN USING SAME ROUTE

7.1.1.2 BARAGWANATH MAIN TAXI RANK (JOHANNESBURG) (Origin), VAAL RACE COURSE TAXI RANK (Destination) -GPCOJ(BCTOA)0626.A1(1001GE1001Z010119282)FROM BARAGWANATH TAXI RANK, LOAD, TURN LEFT INTO OLD POTCHEFSTROOM ROAD, PROCEED INTO COLUMBINE AVENUE, TURN RIGHT INTO M1 SOUTH, PROCEED INTO R82, PROCEED INTO R26, PROCEED INTO OLD JOHANNESBURG ROAD, PROCEED INTO UNION ROAD, PROCEED AND TURN LEFT INTO VOORTREKKER ROAD, TURN LEFT INTO R59, TURN LEFT INTO ASCOT ROAD, TURN RIGHT INTO VAAL RACE COURSE TAXI RANK, OFFLOAD AND LOAD.

RETURN USING THE SAME ROUTE

- 7.1.1.2 BARAGWANATH HOSPITAL MAIN TAXI RANK (Origin), VAAL RACE COURSE TAXI RANK (Destination) -GPCOJ(BCTOA)0626(1001S31001Z010119281)FROM BARAGWANATH TAXI RANK, LOAD, TURN LEFT INTO OLD POTCHEFSTROOM ROAD, PROCEED INTO COLUMBINE AVENUE, TURN RIGHT INTO M1 SOUTH, PROCEED INTO R82, PROCEED INTO R26, PROCEED INTO OLD JOHANNESBURG ROAD, TURN LEFT INTO DE VILLIERS ROAD, TURN LEFT INTO HETZOG STREET, TURN RIGHT INTO MARIO MILAN ROAD, TURN LEFT INTO VICTORIA ROAD, TURN RIGHT INTO ASCOT STREET, PROCEED STRAIGHT INTO VAAL RACE COURSE TAXI RANK, OFFLOAD AND LOAD. RETURN USING THE SAME ROUTE
- 7.1.1.2 BARAGWANATH MAIN TAXI RANK (JOHANNESBURG) (Origin), ORANGE FARM TAXI RANK (Destination) -GPCOJ(BCTOA)0624(1001GE1001YY00056485)FROM BARAGWANATH TAXI RANK, LOAD, TURN RIGHT INTO OLD POTCHEFSTROOM ROAD, TURN LEFT INTO DYNAMO STREET, PROCEED INTO EAST STREET, TURN RIGHT INTO GOLDEN HIGHWAY, TURN LEFT INTO LINK ROAD, LEFT INTO ORANGE FARM TAXI RANK, LOAD AND OFFLOAD.

RETURN USING SAME ROUTE

7.1.1.2 MOTSWALEDI BARAGWANATH TAXI RANK (Origin), JOHANNESBURG JACK MINCER TAXI RANK (Destination) -GPCOJ(BCTOA)0623(1001YV1001KS00056484)FROM MOTSWALEDI TAXI RANK, LOAD, PROCEED INTO OLD POTCHEFSTROOM ROAD, TURN LEFT INTO DYNAMO STREET, PROCEED INTO EAST STREET, TURN LEFT INTO GOLDEN HIGHWAY, PROCEED AND JOIN M1 NORTH, PROCEED AND TURN LEFT INTO BOOYSENS ROAD OFFRAMP, PROCEED INTO SAUER STREET, TURN RIGHT INTO BREE STREET, TURN LEFT INTO TWIST STREET, PROCEED AND ENTER JOHANNESBURG JACK MINCER TAXI RANK, DROP OFF AND LOAD.

RETURN USING SAME ROUTE

7.1.1.2 BARAGWANATH MAIN TAXI RANK (JOHANNESBURG) (Origin), DEVLAND (Destination) -GPCOJ(BCTOA)0622(1001GE1001YX00056483)FROM BARAGWANATH TAXI RANK, LOAD, TURN RIGHT INTO OLD POTCHEFSTROOM ROAD, PROCEED AND TURN LEFT INTO DYNAMO STREET, PROCEED INTO EAST STREET, TURN LEFT INTO AXLE ROAD, TURN RIGHT INTO PROTEA ROAD, TURN RIGHT INTO GIBBS ROAD, PROCEED AND ENTER DEVLAND TAXI RANK, (CNR GIBBS AND EAST ROAD)

RETURN USING THE SAME ROUTE.

7.1.1.2 BARAGWANATH MAIN TAXI RANK (JOHANNESBURG) (Origin), TURFONTEIN RACE COURSE (Destination) -GPCOJ(BCTOA)0621(1001GE1001YW00056482)FROM BARAGWANATH TAXI RANK, LOAD, TURN LEFT INTO OLD POTCHEFSTROOM ROAD, PROCEED INTO COLUMBINE AVENUE, TURN LEFT INTO M1 NORTH, PROCEED AND TURN LEFT INTO BOOYSENS ROAD, TURN RIGHT INTO KLIP RIVIER ROAD, TURN LEFT INTO WEBB STREET, PROCEED INTO TURF CLUB STREET, PROCEED AND ENTER TRUFONTEIN RACE COURSE TAXI RANK, (CNR TURF CLUB STREET AND MAIN STREET)

RETURN USING SAME ROUTE.

7.1.1.3 BARAGWANATH MAIN TAXI RANK (JOHANNESBURG) (Origin), NATURENA TAXI RANK (Destination) -GPCOJ(BCTOA)0616.A1(1001GE1001YS00056474)FROM BARAGWANATH TAXI RANK, LOAD, TURN LEFT INTO OLD POTCHEFSTROOM ROAD, TURN RIGHT INTO GOLDEN HIGHWAY, TURN LEFT INTO MAIN ROAD, TURN RIGHT INTO FLORA STREET, TURN RIGHT INTOJ AN DE NECKER AVENUE, TURN LEFT INTO MALTA ROAD, TURN LEFT INTO NATUUR AVENUE, TURN RIGHT INTO VESTING LINK, PROCEED INTO NATURENA TAXI RANK. DROP OFF AND LOAD.

RETURN USING SAME ROUTE:

7.1.1.3 BARAGWANATH MAIN TAXI RANK (JOHANNESBURG) (Origin), NATURENA TAXI RANK (Destination) -GPCOJ(BCTOA)0616(1001GE1001YS00056473)FROM BARAGWANATH TAXI RANK, LOAD, TURN LEFT INTO OLD POTCHEFSTROOM ROAD, TURN RIGHT INTO GOLDEN HIGHWAY, TURN LEFT INTO MAIN ROAD, TURN RIGHT INTO FLORA STREET, TURN RIGHT INTO JAN DE NECKER AVENUE, TURN LEFT INTO MALTA ROAD, TURN RIGHT INTO HEFER STREET, TURN LEFT INTO NICOL AVENUE, TURN RIGHT INTO HEFER STREET, PROCEED AND ENTER NATURENA JOHANNEBSURG PRISON TAXI RANK, DROP OFF AND LOAD.

RETURN USING SAME ROUTE:

7.1.1.3 Orlando East (Diepkloof / Meadowlands) (Origin), JOHANNESBURG JACK MINCER TAXI RANK (Destination) -GPCOJ(BCTOA)0615.A2(1001GE1001YI00056472)FROM ORLANDO TAXI RANK, LOAD, PROCEED INTO MASUPHA STREET, PROCEED INTO BEN NAUDE STREET, PROCEED INTO RAND SHOW ROAD, TURN RIGHT INTO AERODROME ROAD, TURN LEFT INTO ADCOCK INGRAM ROAD, PROCEED INTO M1 NORTH, PROCEED ON M1 AND TURN LEFT INTO CROWNWOOD ROAD, TURN RIGHT INTO NORTHEN PARKWAY STREET, PROCEED INTO ALAMEIN ROAD, TURN LEFT INTO LANDSBOROUGH STREET, TURN RIGHT INTO BOOYSENS ROAD, PROCEED INTO SAUER STREET, TURN RIGHT INTO BREE STREET, TURN LEFT INTO TWIST STREET, PROCEED AND ENTER JACK MINCER TAXI RANK. DROP OFF AND LOAD

RETURN:

FROM JACK MINCER TAXI RANK, LOAD, PROCEED INTO TWIST STREET, TURN LEFT INTO WOLMARANS STREET, PROCEED INTO VILJOEN STREET, PROCEED INTO SMIT STREET, TURN RIGHT INTO M1 SOUTH FREEWAY, PROCEED AND TURN RIGHT INTO NASREC ROAD, TURN LEFT INTO RAND SHOW ROAD, PROCEED INTO BEN NAUDE STREET, PROCEED INTO MASUPHA STREET, PROCEED AND ENTER ORLANDO EAST WHITE CHURCH TAXI RANK.

7.1.1.3 Orlando East (Diepkloof / Meadowlands) (Origin), JOHANNESBURG JACK MINCER TAXI RANK (Destination) -GPCOJ(BCTOA)0615(1001GE1001YI00056470)FROM ORLANDO EAST WHITE CHURCH TAXI RANK, LOAD, PROCEED INTO SOFASONKE STREET, PROCEED INTO MASUPHA STREET, TURN LEFT INTO MASAKA STREET, PROCEED AND TURN RIGHT INTO SOFASONKE STREET, TURN RIGHT INTO SENAOANE STREET, PROCEED INTO NKOM'IYAHLABA STREET, TURN LEFT INTO SENAOANE STREET, TURN LEFT INTO MOSHOESHOE STREET, TURN RIGHT INTO SOWETO HIGHWAY, PROCEED INTO OPHIR- BOOYSENS STREET, PROCEED INTO KIMBERLEY-BOOYSENS, PROCEED INTO EARP STREET, PROCEED INTO WEBBER STREET, PROCEED INTO WESTEX STREET, TURN RIGHT INTO TRUMP STREET, PROCEED INTO WEST STREET, TURN RIGHT INTO BREE STREET, TURN LEFT INTO TWIST STREET, PROCEED INTO JACK MINCER TAXI RANK, DROP OFF AND LOAD.

RETURN:

FROM JOHANNESBURG JACK MINCER TAXI RANK, LOAD, PROCEED INTO TWIST STREET, TURN RIGHT INTO DE VILLIERS STREET, TURN RIGHT INTO CLAIM STREET, PROCEED INTO MOOI STREET, TURN RIGHT INTO JEPPE STREET, TURN LEFT INTO WEST STREET, PROCEED INTO USSHER STREET, TURN RIGHT INTO TRUMP

STREET, TURN LEFT INTO WESTEX STREET, PROCEED INTO WEBBER STREET, PROCEED INTO EARP STREET, TURN RIGHT INTO OPHIR BOOYSES STREET, PROCEED INTO SOWETO HIGHWAY, TURN LEFT INTO MOSHOESHOE STREET, TURN RIGHT INTO SENAOANE STREET, TURN RIGHT INTO NKOM'IYAHLABA STREET, PROCEED INTO SENAOANE STREET, TURN LEFT INTO SOFASONKE STREET, TURN LEFT INTO MOSAKA STREET, TURN RIGHT INTO MASUPHA STREET, TURN LEFT INTO SOFASONKE STREET, PROCEED INTO ORLANDO TAXI RANK, DROP OFF AND LOAD.

7.1.1.3 BARAGWANATH MAIN TAXI RANK (JOHANNESBURG) (Origin), ALBERTON PICK 'N PAY SHOPPING CENTRE (Destination) - GPCOJ(BCTOA)0614.A1(1000851001YR10056469) FROM BARAGWANANTH TAXI RANK, LOAD, TURN LEFT INTO OLD POTCHEFSTROOM ROAD, TURN LEFT INTO N1 ONRAMP, PROCEED INTO N12, PROCEED AND TURN LEFT INTO R59, PROCEED AND TURN RIGHT INTO SOUTH RAND ROAD, TURN RIGHT INTO HEIDELBERG ROAD, PROCEED AND TURN LEFT INTO VOORTREKKER ROAD, TURN LEFT INTO SAINT AUSTELL STREET, PROCEE INTO RING EAST ROAD, TURN LEFT INTO VOORTREKKER ROAD, PROCEED INTO HEIDELBERG ROAD, TURN RIGHT INTO ASCOT ROAD, PROCEED TO ALBERTON PICK N' PAY, DROP OFF AND LOAD

RETURN USING SAME ROUTE

7.1.1.3 BARAGWANATH MAIN TAXI RANK (JOHANNESBURG) (Origin), ALBERTON PICK 'N PAY SHOPPING CENTRE (Destination) - GPCOJ(BCTOA)0614(1001GE1001YR10056468)FROM BARAGWANANTH TAXI RANK, LOAD, TURN LEFT INTO OLD POTCHEFSTROOM ROAD, TURN LEFT INTO N1 ONRAMP, PROCEED INTO N12, PROCEED AND TURN LEFT INTO VOORTREKKER ROAD, TURN LEFT INTO SAINT AUSTELL STREET, PROCEED INTO RING EAST ROAD, TURN LEFT INTO VOORTREKKER ROAD, PROCEED INTO HEIDELBERG ROAD, TURN RIGHT INTO ASCOT ROAD, PROCEED TO ALBERTON PICK N' PAY, DROP OFF AND LOAD.

RETURN USING SAME ROUTE

7.1.1.3 DIEPKLOOF TAXI RANK (Origin), JOHANNESBURG JACK MINCER TAXI RANK (Destination) -GPCOJ(BCTOA)0613.A1(1001GE1000FH00056466)FROM DIEPKLOOF EXTENSION TAXI RANK, LOAD, PROCEED INTO MARTHINUS SMUTS DRIVE, TURN RIGHT INTO SMAEL STREET, TURN LEFT INTO ZIWAYO STREET, TURN LEFT INTO OLD POTCHEFSTROOM ROAD, TURN LEFT INTO N1 ONRAMP, PROCEED INTO N12, PROCEED INTO M1 NORTH, PROCEED INTO BOOYSENS OFFRAMP, PROCEED INTO BOOYSENS ROAD, PROCEED INTO SAUER STREET, TURN RIGHT INTO BREE STREET, TURN LEFT INTO TWIST STREET, PROCEED AND ENTER JHB NOORD STREET TAXI RANK

(JACK MINCER TAXI RANK), DROP OFF AND LOAD.

RETURN:

FROM JOHANNESBURG JACK MINCER TAXI RANK, LOAD, TURN RIGHT INTO DE VILLIERS STREET, TURN RIGHT INTO CLAIM STREET, PROCEED INTO MOOI STREET, TURN RIGHT INTO JEPPE STREET, TURN LEFT INTO SIMMONDS STREET, TURN RIGHT INTO WEBBER STREET, TURN LEFT INTO BOOYSENS ROAD, TURN LEFT INTO KLIRIVIER ROAD, TURN LEFT INTO WEBB STREET, PROCEED INTO ALAMEIN STREET, PROCEED INTO NORTHWAY PARK ROAD, TURN LEFT INTO DORADO AVENUE, PROCEED INTO ALAMEIN STREET, PROCEED INTO NORTHWAY PARK ROAD, TURN LEFT INTO DORADO AVENUE, PROCEED INTO ALWEN WEST STREET, TURN LEFT INTO SHAKESPEARE AVENUE, TURN RIGHT INTO RIFLE RANGE ROAD, TURN RIGHT INTO NASREC ROAD, TURN LEFT INTO RAND SHOW ROAD, PROCEED INTO BEN NAUDE STREET, PROCEED ANTER DIEPKLOOF EXTENSION TAXI RANK (CNR BEN NAUDE AND MARTHUNUS SMUTS DRIVE), DROP OFF AND LOAD.

7.1.1.3 DIEPKLOOF TAXI RANK (Origin), JOHANNESBURG JACK MINCER TAXI RANK (Destination) -GPCOJ(BCTOA)0613(1001GE1000FH00056464)FROM DIEPKLOOF EXTENSION TAXI RANK, LOAD, PROCEED INTO BEN NAUDE STREET, PROCEED INTO RAND SHOW ROAD, TURN LEFT INTO NASREC ROAD, TURN LEFT INTO BOOYSENS RESERVE ROAD, PROCEED INTO FIFTH STREET, PROCEED AND TURN LEFT INTO MENTZ STREET, TURN RIGHT INTO OPHIR-BOOYSENS ROAD, TURN LEFT INTO OPHIR ROAD, PROCEED INTO KIMBERLEY-BOOYSEN ROAD, PROCEED INTO EARP STREET, PROCEED INTO WEBBER STREET, PROCEED INTO WESTEX STREET, TURN RIGHT INTO TRUMP STREET, TURN LEFT INTO NTEMI PILISO STREET, TURN RIGHT INTO BREE STREET, TURN LEFT INTO TWIST STREET, PROCEED AND ENTER JHB NOORD STREET TAXI RANK

(JACK MINCER TAXI RANK), DROP OFF AND LOAD.

RETURN:

FROM JOHANNESBURG JACK MINCER TAXI RANK, LOAD, TURN LEFT INTO WOLMARANS STREET, PROCEED INTO VILJOEN STREET, PROCEED INTO SMIT STREET, TURN RIGHT INTO M1 SOUTH, PROCCED INTO N12 FREEWAY, PROCEED AND TURN RIGHT INTO GOLDEN HIGHWAY, TURN RIGHT INTO ADCOCK INGRAM ROAD,

TURN LEFT INTO NASREC ROAD, TURN LEFT INTO RAND SHOW ROAD, PROCEED INTO BEN NAUDE STREET, PROCCED AND ENTER DIEPKLOOF EXTENSION TAXI RANK (CNR BEN NAUDE AND MARTHUNUS SMUTS DRIVE), DROP OFF AND LOAD.

7.1.1.3 SOUTHGATE SHOPPING CENTER TAXI RANK (Origin), DIEPKLOOF TAXI RANK (Destination) -GPCOJ(BCTOA)0612.A1 (1001GE1001YM00056462) FROM SOUTHGATE MALL TAXI RANK, LOAD, TURN LEFT INTO SOUTHGATE ROAD, TURN RIGHT INTO AERODROME ROAD, TURN LEFT INTO RAND SHOW ROAD, PROCEED INTO BEN NAUDE STREET, TURN RIGHT INTO MARTHINUS SMUTS DRIVE, TURN LEFT INTO EBEN CUYLER DRIVE, TURN LEFT INTO IMMINK DRIVE, TURN LEFT INTO BEN NAUDE STREET, PROCEED DIEPKLOOF TAXI RANK (CNR BEN NAUDE AND MERTHINUS SMUTS DRIVE), DROP OFF AND LOAD

RETURN USING SAME ROUTE

7.1.1.3 SOUTHGATE SHOPPING CENTER TAXI RANK (Origin), DIEPKLOOF TAXI RANK (Destination) -GPCOJ(BCTOA)0612(1001GE1001YM00056460)FROM SOUTHGATE MALL TAXI RANK, LOAD, TURN RIGHT INTO RIFLE RANGE ROAD, TURN LEFT INTO NASREC ROAD, TURN LEFT INTO RAND SHOW ROAD, PROCEED INTO BEN NAUDE STREET, TURN RIGHT INTO MARTHINUS SMUTS DRIVE, TURN LEFT INTO EBEN CUYLER DRIVE, IMMINK DRIVE, TURN LEFT INTO BEN NAUDE STREET, PROCEED DIEPKLOOF TAXI RANK (CNR BEN NAUDE AND MERTHINUS SMUTS DRIVE), DROP OFF AND LOAD.

RETURN USING SAME ROUTE

7.1.1.4 BARAGWANATH MAIN TAXI RANK (JOHANNESBURG) (Origin), BRAAMFONTEIN INFORMAL TAXI RANK (Destination) - GPCOJ(BCTOA)0611.A1(1001GE1001YL00056459)FROM BARAGWANANTH TAXI RANK, LOAD, TURN LEFT INTO OLD POTCHEFSTROOM ROAD, TURN LEFT INTO GOLDEN HIGHWAY, PROCEED INTO M1, TURN LEFT INTO XAVIER ROAD, TURN RIGHT INTO MAIN REEF ROAD, PROCEED AND TURN LEFT INTO M2 FREEWAY EAST, PROCEED INTO M1 NORTH PROCEED AND TURN LEFT INTO SMIT.STREET, TURN LEFT INTO EENDRACHT STREET, TURN RIGHT INTO JORISSEN STREET, TURN LEFT INTO SIMMONDS STEET, TURN LEFT INTO STIEMENS STREET, PROCEED TO TAXI RANK (CNR DE BEERS AND STIMENS STREET)

RETURN:

FROM BRAAMFONTEIN TAXI RANK, LOAD, TURN RIGHT INTO DE KORTE STREET, TURN LEFT INTO HENRI STREET, TURN RIGHT INTO SMIT STREET, TURN RIGHT INTO M1 SOUTH ONRAMP, PROCEED WITH M1 AND TURN LEFT INTO CROWNWOOD ROAD, TURN RIGHT INTO M1 FREEWAY, PROCEED INTO N12 SOUTH, PROCEED AND TURN LEFT INTO OLD POTCHEFSTROOM ROAD, PROCEED AND ENTER BARAGWANANTH TAXI RANK. DROP OFF AND LOAD.

ALTERNATIVE RETURN:

FROM CNR STIEMENS AND DE BEER STREET, LOAD, TURN LEFT INTO AMERSHOF STREET, TURN RIGHT INTO JAN SMUTS, PROCEED AND TURN LEFT INTO EMPIRE ROAD, ONRAMP INTO M1 SOUTH, PROCEED AND OFFRAMP INTO GOLDEN HIGHWAY, TURN LEFT INTO NASREC ROAD, TURN RIGHT INTO RIFLE RANGE ROAD, PROCEED AND TURN RIGHT INTO COLUMBINE ROAD, PROCEED INTO OLD POTCHESTOOM ROAD, TURN RIGHT INTO BARA TAXI RANK, OFFLOAD AND LOAD.

7.1.1.4 BARAGWANATH MAIN TAXI RANK (JOHANNESBURG) (Origin), BRAAMFONTEIN INFORMAL TAXI RANK (Destination) - GPCOJ(BCTOA)0611(1001GE1001YL00056457)FROM BARAGWANANTH TAXI RANK, LOAD, TURN LEFT INTO OLD POTCHEFSTROOM ROAD, TURN LEFT INTO GOLDEN HIGHWAY, PROCEED INTO M1 NORTH, PROCEED AND TURN LEFT INTO SMIT STREET, TURN LEFT INTO EENDRACHT STREET, TURN RIGHT INTO JORISSEN STREET, TURN LEFT INTO SIMMONDS STEET, TURN LEFT INTO STIEMENS STREET, PROCEED TO TAXI RANK (CNR DE BEERS AND STIMENS STREET)

RETURN USING SAME ROUTE

7.1.1.4 BARAGWANATH MAIN TAXI RANK (JOHANNESBURG) (Origin), JOHANNESBURG METRO MALL TAXI RANK (Destination) - GPCOJ(BCTOA)0610(1001GE1001RW00056456)FORM BARAGWANATH TAXI RANK, LOAD, TURN LEFT INTO OLD POTCHEFSTROOM ROAD, PROCEED AND TURN LEFT INTO N1 ONRAMP, PROCEED INTO N12, PROCEED INTO M1 NORTH, PROCEED LEFT INTO XAVIER ROAD, TURN RIGHT INTO CROWNWOOD ROAD, TURN LEFT INTO BENTLEY STREET, TURN LEFT INTO BENJAMIN STREET, TURN RIGHT INTO KIMBERLEY MANOR, PROCEED INTO KIMBERLY STREET, TURN RIGHT INTO ALAMEIN STREET. TURN LEFT INTO LANDSBOROUGH ROAD, TURN RIGHT INTO BOOYSENS ROAD, PROCEED INTO SAUER STREET, PROCEED AND ENTER JOHANNESBURG METRO MALL TAXI RANK (CNR SAUER AND PIM STREET), OFFLOAD AND LOAD.

RETURN ROUTE:

FROM JHB METRO MALL TAXI RANK, LOAD, TURN RIGHT INTO PIM STREET, PROCEED AND TURN RIGHT INTO SIMMONDS STREET, TURN RIGHT INTO WEBBER STREET, TURN LEFT INTO BOOYSENS STREET, TURN LEFT

INTO BEAUMONT STREET, TURN RIGHT INTO WEBB STREET, PROCEED INTO ALAMEIN STREET, PROCEED INTO NORTHERN PARKWAY ROAD, TURN LEFT INTO CROWNWOOD ROAD, TURN RIGHT INTO RING ROAD, TURN RIGHT INTO BANGOR ROAD, TURN LEFT INTO KIMBERLEY ROAD, PROCEED INTO LONGFELLOW STREET, PROCEED INTO KEATS STREET, PROCEED INTO RIFLE RANGE ROAD, TURN RIGHT INTO SECOND AVENUE, TURN LEFT INTO SOUTHGATE ROAD, TURN LEFT INTO AERODROME ROAD, TURN RIGHT INTO OLD POTCHEFSTROOM ROAD, PROCEED AND TURN RIGHT INTO BARAGWANATH TAXI RANK, DROP OFF AND LOAD.

ALTERNATIVE RETURN ROUTE:

FROM JHB METRO MALL TAXI RANK, LOAD, TURN LEFT INTO PIM STREET, PROCEED AND TURN LEFT INTO WEST STREET, PROCEED INTO USSHER STREET, TURN RIGHT INTO TRUMP STREET, TURN LEFT INTO WESTEX STREET, PROCEED INTO EBBER STREET, PROCEED INTO EARP STREET, TURN RIGHT INTO OPHIR-BOOYSEN ROAD, TURN LEFT INTO MENTZ STREET, TURN RIGHT INTO BOOYSENS ROAD, PROCEED INTO KIMBERLEY ROAD, PROCEED AND TURN LEFT INTO M1 SOUTH ONRAMP, PROCEED INTO N12 SOUTH (WEST), PROCEED INTO N1, PROCEED AND TURN LEFT INTO SOWETO HIGHWAY, TURN LEFT INTO IMMINK DRIVE, PROCEED INTO BARAGWANATH TAXI RANK.

7.1.1.4 JOHANNESBURG JACK MINCER TAXI RANK (Origin), MOTSWALEDI BARAGWANATH TAXI RANK (Destination) -GPCOJ(BCTOA)0620.A1(1001KS1001YV00056481)FROM JOHANNESBURG JACK MINCER TAXI RANK, LOAD, PROCEED INTO EDITH CARVELL STREET, TURN LEFT INTO BREE STREET, TURN RIGHT INTO MOOI STREET, TURN RIGHT INTO M2 WEST, PROCEED AND JOIN M1 SOUTH PROCEED AND JOIN N12 WEST, PROCEED AND JOIN GOLDEN HIGHWAY (R553), TURN RIGHT INTO OLD POTCHEFSTROOM ROAD, PROCEED INTO MOTSWALEDI TAXI RANK, (CNR DYNAMO STREET AND POTCHEFSTROOM ROAD), DROP OFF AND LOAD.

RETURN USING SAME ROUTE

- 7.1.1.4 JOHANNESBURG JACK MINCER TAXI RANK (Origin), MOTSWALEDI BARAGWANATH TAXI RANK (Destination) -GPCOJ(BCTOA)0620(1001KS1001YV00056480)FROM JOHANNESBURG JACK MINCER TAXI RANK, LOAD, PROCEED INTO EDITH CARVELL STREET, TURN LEFT INTO BREE STREET, TURN LEFT INTO TWIST STREET, TURN LEFT INTO WOLMARANS STREET, PROCEED INTO VILJOEN STREET, PROCEED INTO SMIT STREET, TURN RIGHT INTO M1 SOUTH, PROCEED INTO N12 WEST, PROCEED INTO GOLDEN HIGHWAY, TURN RIGHT INTO EAST STREET, PROCEED INTO DYNAMO STREET, PROCEED INTO MOTSWALEDI TAXI RANK, (CNR DYNAMO STREET AND POTCHEFSTROOM ROAD), DROP OFF AND LOAD.
- 7.1.1.4 BARAGWANATH MAIN TAXI RANK (JOHANNESBURG) (Origin), EVATON MASENKENG TAXI RANK (Destination) -GPCOJ(BCTOA)0619(1001GE1001YU10056479)FROM BARAGWANATH TAXI RANK , LOAD, TURN RIGHT INTO OLD POTCHEFSTROOM ROAD, TURN LEFT INTO DYNAMO STREET, PROCEED INTO MATHEWS STREET,PROCEED INTO SHERFIELD ROAD, PROCEED AND TURN LEFT INTO UNION AVENUE, TURN RIGHT INTO GOLDEN HIGHWAY, PROCEED AND TURN LEFT INTO EASTON ROAD, TURN RIGHT INTO LOMBARD MBATHA STREET, TURN LEFT INTO ADAMS ROAD, TURN RIGHT INTO TOGO, PROCEED INTO BHENGU STREET, TURN RIGHT INTO SEBE STREET, PROCEED TO EVATON MASENKENG TAXI RANK, (CNR SEBE AND VILAKAZI STREET)

RETURN ROUTE

FROM EVATON MASENKENG TAXI RANK, LOAD, PROCEED INTO VILAKAZI STREET, TURN RIGHT INTO SELBOURNE STREE, PROCEED INTO HEATH STREET, TURN LEFT INTO OLD GOLDEN HIGHWAY, TURN LEFT INTO UNION, TURN RIGHT INTO MAKAY ROAD, TURN LEFT INTO DONA ROAD, TURN RIGHT INTO STIRLING ROAD, TURN LEFT INTO EASTON ROAD, TURN RIGHT INTO GOLDEN HIGHWAY (R553), PROCEED AND TURN LEFT INTO EASTON STREET, TURN RIGHT INTO DYNAMO STREET, TURN RIGHT INTO OLD POTCHEFSTROOM ROAD, PROCEED AND TURN LEFT INTO BARAGWANATH TAXI RANK, DROP OFF AND LOAD.

7.1.1.4 BARAGWANATH MAIN TAXI RANK (JOHANNESBURG) (Origin), THE GLEN MALL TAXI RANK (Destination) -GPCOJ(BCTOA)0618.A1(1001GE1001YT00056478)FROM BARAGWANATH TAXI RANK, LOAD, TURN LEFT INTO OLD POTCHEFSTROOM ROAD, TURN LEFT INTO N12 EAST, PROCEED AND TURN LEFT INTO COMARO STREET, TURN LEFT INTO BOUNDARY LANE, PROCEED INTO ORPEN ROAD, PROCEED TO THE GLEN MALL TAXI RANK. DROP OFF AND LOAD.

RETURN USING SAME ROUTE

7.1.1.4 DIEPKLOOF TAXI RANK (Origin), BRAAMFONTEIN TAXI RANK (Destination) -GPCOJ(BCTOA)0617.A1(1001YM1001YL00056476)FROM DIEPKLOOF EXTENSION TAXI RANK, LOAD, PROCEED INTO BEN NAUDE STREET, PROCEED INTO RAND SHOW ROAD, TURN RIGHT INTO NASREC ROAD, TURN LEFT INTO M1 NORTH FREEWAY, PROCEED INTO M2 FREEWAY, PROCEED INTO M1 NORTH PROCEED AND TURN LEFT INTO SMIT STREET, TURN LEFT INTO STATION STREET, TURN RIGHT INTO SMIT SERVICE ROAD, TURN

LEFT INTO BERTHA ROAD, TURN RIGHT INTO JUTA STREET, TURN LEFT INTO DE BEER STREET, PROCEED TO BRAAMFONTEIN TAXI RANK, (CNR JORISSEN AND DE BEER STREET), DROP OFF AND LOAD.

RETURN:

FROM BRAAMFONTEIN TAXI RANK, LOAD, PROCEED INTO DE BEER STREET, TURN RIGHT INTO DE KORTE STREET, TURN LEFT INTO HENRI STREET, TURN RIGHT INTO SMIT STREET, TURN RIGHT INTO M1 SOUTH ONRAMP, PROCEED WITH M1 AND TURN RIGHT INTO NASREC ROAD, TURN LEFT INTO ADCOCK INGRAM ROAD, TURN RIGHT INTO AERODROME ROAD, TURN LEFT INTO RAND SHOW ROAD, PROCEED INTO BEN NAUDE STREET, PROCEED AND ENTER DIEPKLOOF EXT. TAXI RANK (CNR BEN NAUDE AND MARTHINUS SMUTS STREET), DROP OFF AND LOAD.

7.1.1.4 DIEPKLOOF TAXI RANK (Origin), BRAAMFONTEIN TAXI RANK (Destination) -

GPCOJ(BCTOA)0617(1001GE1001YL00056475)FROM DIEPKLOOF EXTENSION TAXI RANK, LOAD, PROCEED INTO BEN NAUDE STREET, PROCEED INTO RAND SHOW ROAD, TURN RIGHT INTO AERODROME ROAD, TURN LEFT INTO ADCOCK INGRAM ROAD, TURNLEFT INTO M1 NORTH FREEWAY, PROCEED INTO M2 FREEWAY, PROCEED INTO M1 NORTH PROCEED AND TURN LEFT INTO SMIT STREET, TURN LEFT INTO EENDRACHT STREET, TURN RIGHT INTO JORISSEN STREET, PROCEED TO BRAAMFONTEIN TAXI RANK, (CNR JORISSEN AND DE BEER STREET.)

RETURN:

FROM BRAAMFONTEIN TAXI RANK, LOAD, PROCEED INTO DE BEER STREET, TURN RIGHT INTO DE KORTE STREET, TURN LEFT INTO HENRI STREET, TURN RIGHT INTO SMIT STREET, TURN RIGHT INTO M1 SOUTH ONRAMP, PROCEED WITH M1 AND TURN RIGHT INTO NASREC ROAD, TURN LEFT INTO ADCOCK INGRAM ROAD, TURN RIGHT INTO AERODROME ROAD, TURN LEFT INTO RAND SHOW ROAD, PROCEED INTO BEN NAUDE STREET, PROCEED AND ENTER DIEPKLOOF EXT. TAXI RANK (CNR BEN NAUDE AND MARTHINUS SMUTS STREET), DROP OFF AND LOAD.

7.1.1.4 BARAGWANATH MAIN TAXI RANK (JOHANNESBURG) (Origin), AEROTON TEMPORARY ALLOCATED TAXI RANK (Destination) - GPCOJ(BCTOA)0609(1001GE1001YQ00056454)FROM BARAGWANATH TAXI RANK, LOAD, TURN LEFT INTO OLD POTCHEFSTROOM ROAD, TURN LEFT INTO AERODROME ROAD, TURN RIGHT INTO ADCOCK INGRAM ROAD, TURN RIGHT INTO SABAX ROAD, TURN LEFT INTO AERODROME ROAD, TURN RIGHT INTO OLD POTCHESTROOM ROAD, PROCEED INTO TEMPORARY RANK. (CNR OLD POTCHEFSTROOM AND SABAX STREET)

RETURN USING SAME ROUTE

5) 1 x 15 (Seating)

3) 8427 ZONE 6, DIEPKLOOF, SOWETO, 1864 BARA

CITY TAXI OWNERS ASSOCIATION

Gazette Number: GPGWR147 (15 Jun 2015)

- 1) AOGPGP0116923 2) S.M PHAKATHI 6104215339080
- 4) not available New OL
- 6)
- 7.1.) Proposed List of Routes
- 7.1.1.) Minibus taxi-type service
- 7.1.1.1. BARAGWANATH MAIN TAXI RANK (JOHANNESBURG) (Origin), THOKOZA HOSPITAL TAXI RANK (Destination) -GPCOJ(BCTOA)0601(1001GE1001YN10056443) FROM BARAGWANATH TAXI RANK, LOAD, TURN LEFT INTO OLD POTCHEFSTROOM ROAD, TURN LEFT INTO N1 PROCEED AND JOIN N12, PROCEED ON N12 AND TURN LEFT INTO SOUTHERN BYPASS ONRAMP, TURN LEFT INTO SYBRAND VAN NIEKERK ON RAMP ONTO R59, PROCEED ON R59 AND TURN LEFT INTO SWARTKOPPIES ROAD (554), TURN RIGHT INTO POTGIETER STREET, PROCEDE INTO BOSWORTH STREET, PROCEED INTO KUMALO STREET, TURN LEFT INTO FEREMA STREET, PROCEED INTO THOKOZA HOSPITAL TAXI RANK.

RETURN USING SAME ROUTE

7.1.1.2. BARAGWANATH MAIN TAXI RANK (JOHANNESBURG) (Origin), THOKOZA HOSPITAL TAXI RANK (Destination) -GPCOJ(BCTOA)0601.A1(1001GE1001YN10056444)FROM BARAGWANATH TAXI RANK, LOAD, TURN LEFT INTO OLD POTCHEFSTROOM ROAD, TURN LEFT INTO AERODROME ROAD, TURN RIGHT INTO ADCOCK INGRAM ROAD, TURN RIGHT INTO NAZREC ROAD, TURN LEFT INTO RIFLE RANGE ROAD, TURN RIGHT INTO XAVIER STREET, TURN LEFT INTO N12 FREEWAY, PROCEED ON N12 AND TURN LEFT INTO SOUTHERN BYPASS ONRAMP, TURN LEFT INTO SYBRAND VAN NIEKERK ON RAMP ONTO R59, PROCEED ON R59 AND TURN LEFT INTO SWARTKOPPIES ROAD (554), TURN RIGHT INTO POTGIETER STREET, PROCEDE INTO BOSWORTH STREET, PROCEED INTO KUMALO STREET, TURN LEFT INTO FEREMA STREET, END FEREMA STREET (THOKOZA HOSPITAL TAXI RANK.

RETURN USING SAME ROUTE

7.1.1.3. BARAGWANATH MAIN TAXI RANK (JOHANNESBURG) (Origin), ENNERDALE MAIN TAXI RANK (Main Road & James str) (Destination) - GPCOJ(BCTOA)0602(1001GE10002T00056445)FROM BARAGWANATH TAXI RANK, LOAD, TURN RIGHT INTO OLD POTCHEFSTROON ROAD, TURN LEFT INTO DYNAMO STREET, PROCEED STRAIGHT INTO EAST STREET, TURN RIGHT INTO GOLDEN HIGHWAY (R553), PROCEED STRAIGHT AND TURN RIGHT INTO R557 ROAD, PROCEED ENTER ENNERDALE TAXI RANK (CNR R557 AND JAMES ROAD)

RETURN USING SAME ROUTE

7.1.1.4. BARAGWANATH MAIN TAXI RANK (JOHANNESBURG) (Origin), STEELDALE TAXI RANK (Destination) -GPCOJ(BCTOA)0603(1001GE1001YJ00056446)FROM BARAGWANATH TAXI RANK, LOAD, TURN LEFT INTO POTCHEFSTROOM ROAD, TUNR LEFT INTO N1 ONRAMP AND PROCEED AND JOIN N12, PROCEED ON N12 AND TURN LEFT INTO R59 SOUTH, TURN LEFT INTO SOUTH RAND ROAD, TURN RIGHT INTO ELANDSFONTEIN ROAD, TURN RIGHT INTO SOUTH RAND ROAD, TURN LEFT INTO LANDOR STREET, PROCEED STRAIGHT INTO LINROY STREET, TURN RIGHT INTO SOUTHERN KLIPRIVER STREET, PROCEED AND ENTER STEELDALE TAXI RANK, DROP OFF AND LOAD,

RETURN USING SAME ROUTE

7.1.1.5. BARAGWANATH MAIN TAXI RANK (JOHANNESBURG) (Origin), JOHANNESBURG NOORD STREET TEMPORARY ALLOCATED TAXI RANK (Destination) - GPCOJ(BCTOA)0604(1001GE1001ND00056447)FROM BARAGWANATH TAXI RANK, LOAD, TURN LEFT INTO OLD POTCHEFSTROOM ROAD, TURN LEFT INTO N1 NORTH, PROCEED AND JOIN N12 EAST, PROCEED AND TURN LEFT INTO XAVIER STREET, PROCEED STRAIGHT INTO CROWNWOOD ROAD, TURN RIGHT INTO NORTHAN PARK HIGHWAY ROAD, PROCEED STRAIGHT INTO ALAMEIN ROAD, TURN LEFT INTO LANDSBOROUGH STREET, TURN RIGHT INTO BOOYSENS ROAD, PROCEED STRAIGHT INTO SAUER STREET, TURN RIGHT INTO BREE STREET, TURN LEFT INTO TWIST STREET, TURN LEFT INTO PLEIN STREET, TURN RIGHT INTO WANDERERS STREET, PROCEED AND ENTER RANK AT CNR WANDERERS AND NOORD STREETS.

RETURN ROUTE:

FROM NOORD STREET TAXI RANK, LOAD, TURN RIGHT INTO TWIST STREET, TURN LEFT INTO WOLMARANS STREET, PROCEED STRAIGHT INTO VILJOEN STREET, PROCEED STRAIGHT INTO SMIT STREET, TURN RIGHT INTO M1 SOUTH, PROCEED AND OFFRAMP RIGHT INTO CROWNWOOD ROAD, TURN LEFT INTO ALWEN ROAD, PROCEED ON ALWEN ROAD AND TURN LEFT INTOSHAKESPEAR AVENUE, PROCEED STRAIGHT INTO SWARTGOUD STREET, TURN RIGHT INTO FAAN STREET, TURN LEFT INTOBERRYMEAD AVENUE, TURN RIGHT INTO CALANBRIA DRIVE, TURN RIGHT INTO BEAUVAL AVENUE, TURN RIGHT INTO RIVERSIDE DRIVE, TURN RIGHT INTO ORMONDE DRIVE, TURN RIGHT INTO COLOMBINE AVENUE, PROCEED STRAIGHT INTO POTCHEFSTROOM ROAD, PROCEED AND TURN LEFT INTO BARAGWANATH TAXI RANK. DRO OFF AND LOAD. 7.1.1.6. BARAGWANATH MAIN TAXI RANK (JOHANNESBURG) (Origin), PALM SPRINGS TAXI RANK (Destination) -GPCOJ(BCTOA)0605(1001GE1001YO10056448)FROM BARAGWANATH TAXI RANK, LOAD, TURN RIGHT INTO POTCHEFSTROOM ROAD, TURN LEFT INTO DYNAMO STREET, PROCEED STRAIGHT INTO EAST STREET, TURN RIGHT INTO GOLDEN HIGHWAY (R553), TURN LEFT INTO CHESTNUT ROAD, TURN LEFT INTO PALM ROAD, TURN RIGHT INTO FALCON ROAD, TURN LEFT INTO EAGLE ROAD, TURN RIGHT INTO R551, TURN LEFT INTO TWAYI STREET, PROCEED STRAIGHT INTO ANGOMA STREET, TURN RIGHT INTO SECOND STREET, TURN LEFT INTO THIRD STREET, PROCEED STRAIGHT INTO FORTH STREET, TURN LEFT INTO FIRST STREET, TURN LEFT INTO ST. PATRIC STREET, PROCEED STRAIGHT INTO R551, TURN LEFT INTO FALCON ROAD, PROCEED AND ENTER PALM SPRINGS TAXI RANK (CNR FALCON AND R551)

RETURN ROUTE:

FROM PALM SPRINGS TAXI RANK, TURN RIGHT INTO GOLDEN HIGHWAY, PROCEED AND TURN LEFT INTO EAST STREET, PROCEED STRAIGHT INTO DYNAMO STREET, TURN RIGHT INTO POTCHEFSTROOM MAIN ROAD, PROCEED AND TURN LEFT INTO BARAGWANATH TAXI RANK. DROP OFF AND LOAD.

7.1.1.7. BARAGWANATH MAIN TAXI RANK (JOHANNESBURG) (Origin), SOUTHGATE MALL TAXI RANK (Destination) -GPCOJ(BCTOA)0606(1001GE1001YK00056449)FROM BARAGWANATH TAXI RANK, LOAD TURN LEFT INTO POTCHEFSTROOM ROAD, TURN LEFT INTO AERODROME ROAD, TURN RIGHT INTO SOUTHGATE ROAD, TURN RIGHT INTO SECOND AVENUE, TURN LEFT INTO SOUTHGATE ROAD, PROCEED STRAIGHT INTO SOUTHGATE MALL TAXI RANK. DROP OFF AND LOAD.

RETURN ROUTE:

FROM SOUTHGATE MALL TAXI RANK, LOAD, TURN LEFT INTO RIFLE RANGE ROAD, TURN RIGHT INTO COLUMBINE AVENUE, PROCEED STRAIGHT INTO POTCHEFSTROOM ROAD, PROCEED AND TURN RIGHT INTO BARAGWANATH TAXI RANK.

- DROP OFF AND LOAD.
- 7.1.1.8. BARAGWANATH MAIN TAXI RANK (JOHANNESBURG) (Origin), SOUTHGATE MALL TAXI RANK (Destination) -GPCOJ(BCTOA)0606.A1(1001GE1001YK00056450)FROM BARAGWANATH TAXI RANK, LOAD, TURN LEFT INTO POTCHEFSTROOM ROAD, TURN RIGHT INTO DOORNKOP CAMP, PROCEED AND TURN LEFT INTO GOLDEN HIGHWAY, TURN RIGHT INTO COLUMBINE AVENUE, TURGHT RIGHT INTO RIFLE RANGE ROAD, TURN RIGHT INTO SOUTHGATE ROAD, PROCEED AND ENTER SOUTHGATE MALL TAXI RANK, OFFLOAD AND LOAD.

RETURN USING SAME ROUTE

7.1.1.9. BARAGWANATH MAIN TAXI RANK (JOHANNESBURG) (Origin), GERMISTON RACE COURSE (Destination) -GPCOJ(BCTOA)0607(1001GE1001YP10056451)FROM BARAGWANATH TAXI RANK, LOAD, TURN LEFT INTO OLD POTCHEFSTROOM ROAD, TURN LEFT AND ONRAMP ONTO N1 NORTH PROCEED INTO N12, PROCEED STRAIGHT WITH N12 AND TURN LEFT INTO R59 OFFRAMP, TURN RIGHT INTO SOUTHRAND ROAD, PROCEED STRAIGHT INTO RAND AIRPORT ROAD, PROCEED AND ENTER GERMISTON TAXI RANK (CNR RAND AIRPORT ROAD AND RUSSEL ROAD). DROP OFF AND LOAD

RETURN USING SAME ROUTE UNTIL N12,

FROM N12 PROCEED AND JOIN N1 SOUTH, PROCEED AND JOIN SOWETO HIGHWAY, PROCEED AND TURN LEFT INTO IMMINK DRIVE, TURN LEFT INTO OLD POTCHEFSTROOM ROAD, PROCEED AND TURN RIGHT INTO BARAGWANATH TAXI RANK. DROP OFF AND LOAD.

7.1.1.1 BARAGWANATH MAIN TAXI RANK (JOHANNESBURG) (Origin), MARABASTAD MAIN TAXI RANK (Destination) -GPCOJ(BCTOA)0608(1001GE1001IF10056452)FROM BARAGWANATH TAXI RANK, LOAD, TURN LEFT INTO OLD POTCHEFSTROOM ROAD, TURN LEFT INTO ZIWAYO STREET, TURN RIGHT INTO SMAEL STREET, PROCEED AND TURN LEFT INTO MARTHINUS SMUTS DRIVE, TURN RIGHT INTO BEN NAUDE STREET, TURN LEFT INTO N1 NORTH, PROCEED INTO BEN SCHOEMAN FREEWAY, PROCEED INTO POTGIETER STREET, TURN LEFT INTO VISAGIE STREET, TURN LEFT INTO DF MALAN DRIVE, PROCEED AND TURN RIGHT INTO BOOM STREET, PROCEED AND ENTER MARABASTAD TAXI RANK (CNR BOOM AND JERUSALEM STREET), DROP OFF AND LOAD.

RETURN:

FROM MARABASTAD TAXI RANK, LOAD TURN RIGHT INTO BLOED STREET, TURN LEFT INTO DF MALAN DRIVE, PROCEED WITH DF MALAN DRIVE AND TURN LEFT INTO SKINNER STREET, TURN RIGHT INTO SCHUBAART STREET, TURN LEFT INTO POTGIETER STREET, PROCEED INTO BEN SCHOEMAN FREEWAY, PROCEED INTO N1 SOUTH, PROCEED AND TURN RIGHT INTO N1 WESTERN BYPASS ON RAMP, PROCEED INTO N1 SOUTH, PROCEED INTO FOURTEENTH AVENUE OFFRAMP, PROCEED INTO N1 SOUTH, PROCEED INTO N12 FREEWAY, PROCEED INTO RAND SHOW ROAD, TURN RIGHT INTO BEN NAUDE STREET, TURN LEFT INTO MARTHINUS, TURN RIGHT INTO ZIWAYO STREET, PROCEED INTO SMAEL STREET, TURN LEFT INTO ZIWAYO STREET, TURN RIGHT INTO OLD POTCHEFSTROOM ROAD, PROCEED AND TURN RIGHT INTO BARAGWANATH TAXI

RANK, OFFLOAD AND LOAD.

7.1.1.1 BARAGWANATH MAIN TAXI RANK (JOHANNESBURG) (Origin), AEROTON TEMPORARY ALLOCATED TAXI RANK (Destination) - GPCOJ(BCTOA)0609(1001GE1001YQ00056454)FROM BARAGWANATH TAXI RANK, LOAD, TURN LEFT INTO OLD POTCHEFSTROOM ROAD, TURN LEFT INTO AERODROME ROAD, TURN RIGHT INTO ADCOCK INGRAM ROAD, TURN RIGHT INTO SABAX ROAD, TURN LEFT INTO AERODROME ROAD, TURN RIGHT INTO OLD POTCHESTROOM ROAD, PROCEED INTO TEMPORARY RANK. (CNR OLD POTCHEFSTROOM AND SABAX STREET)

RETURN USING SAME ROUTE

7.1.1.1 BARAGWANATH MAIN TAXI RANK (JOHANNESBURG) (Origin), JOHANNESBURG METRO MALL TAXI RANK (Destination) - GPCOJ(BCTOA)0610(1001GE1001RW00056456)FORM BARAGWANATH TAXI RANK, LOAD, TURN LEFT INTO OLD POTCHEFSTROOM ROAD, PROCEED AND TURN LEFT INTO N1 ONRAMP, PROCEED INTO N12, PROCEED INTO M1 NORTH, PROCEED LEFT INTO XAVIER ROAD, TURN RIGHT INTO CROWNWOOD ROAD, TURN LEFT INTO BENTLEY STREET, TURN LEFT INTO BENJAMIN STREET, TURN RIGHT INTO KIMBERLEY MANOR, PROCEED INTO KIMBERLY STREET, TURN RIGHT INTO ALAMEIN STREET. TURN LEFT INTO LANDSBOROUGH ROAD, TURN RIGHT INTO BOOYSENS ROAD, PROCEED INTO SAUER STREET, PROCEED AND ENTER JOHANNESBURG METRO MALL TAXI RANK (CNR SAUER AND PIM STREET), OFFLOAD AND LOAD.

RETURN ROUTE:

FROM JHB METRO MALL TAXI RANK, LOAD, TURN RIGHT INTO PIM STREET, PROCEED AND TURN RIGHT INTO SIMMONDS STREET, TURN RIGHT INTO WEBBER STREET, TURN LEFT INTO BOOYSENS STREET, TURN RIGHT INTO WEBBER STREET, TURN LEFT INTO BOOYSENS STREET, TURN LEFT INTO BEAUMONT STREET, TURN RIGHT INTO WEBB STREET, PROCEED INTO ALAMEIN STREET, PROCEED INTO NORTHERN PARKWAY ROAD, TURN LEFT INTO CROWNWOOD ROAD, TURN RIGHT INTO RING ROAD, TURN RIGHT INTO BANGOR ROAD, TURN LEFT INTO KIMBERLEY ROAD, PROCEED INTO LONGFELLOW STREET, PROCEED INTO KEATS STREET, PROCEED INTO ALAMEIN RIGHT INTO SOUTHGATE ROAD, TURN LEFT INTO AERODROME ROAD, TURN RIGHT INTO SOUTHGATE ROAD, TURN LEFT INTO AERODROME ROAD, TURN RIGHT INTO OLD POTCHEFSTROOM ROAD, PROCEED AND TURN RIGHT INTO BARAGWANATH TAXI RANK, DROP OFF AND LOAD.

ALTERNATIVE RETURN ROUTE:

FROM JHB METRO MALL TAXI RANK, LOAD, TURN LEFT INTO PIM STREET, PROCEED AND TURN LEFT INTO WEST STREET, PROCEED INTO USSHER STREET, TURN RIGHT INTO TRUMP STREET, TURN LEFT INTO WESTEX STREET, PROCEED INTO EBBER STREET, PROCEED INTO EARP STREET, TURN RIGHT INTO OPHIR-BOOYSEN ROAD, TURN LEFT INTO MENTZ STREET, TURN RIGHT INTO BOOYSENS ROAD, PROCEED INTO KIMBERLEY ROAD, PROCEED AND TURN LEFT INTO M1 SOUTH ONRAMP, PROCEED INTO N12 SOUTH (WEST), PROCEED INTO N1, PROCEED AND TURN LEFT INTO SOWETO HIGHWAY, TURN LEFT INTO IMMINK DRIVE, PROCEED INTO BARAGWANATH TAXI RANK.

7.1.1.1 BARAGWANATH MAIN TAXI RANK (JOHANNESBURG) (Origin), BRAAMFONTEIN INFORMAL TAXI RANK (Destination) - GPCOJ(BCTOA)0611(1001GE1001YL00056457)FROM BARAGWANANTH TAXI RANK, LOAD, TURN LEFT INTO OLD POTCHEFSTROOM ROAD, TURN LEFT INTO GOLDEN HIGHWAY, PROCEED INTO M1 NORTH, PROCEED AND TURN LEFT INTO SMIT STREET, TURN LEFT INTO EENDRACHT STREET, TURN RIGHT INTO JORISSEN STREET, TURN LEFT INTO SIMMONDS STEET, TURN LEFT INTO STIEMENS STREET, PROCEED TO TAXI RANK (CNR DE BEERS AND STIMENS STREET)

RETURN USING SAME ROUTE

7.1.1.1 BARAGWANATH MAIN TAXI RANK (JOHANNESBURG) (Origin), BRAAMFONTEIN INFORMAL TAXI RANK (Destination) - GPCOJ(BCTOA)0611.A1(1001GE1001YL00056459)FROM BARAGWANANTH TAXI RANK, LOAD, TURN LEFT INTO OLD POTCHEFSTROOM ROAD, TURN LEFT INTO GOLDEN HIGHWAY, PROCEED INTO M1, TURN LEFT INTO XAVIER ROAD, TURN RIGHT INTO MAIN REEF ROAD, PROCEED AND TURN LEFT INTO M2 FREEWAY EAST, PROCEED INTO M1 NORTH PROCEED AND TURN LEFT INTO SMIT STREET, TURN LEFT INTO EENDRACHT STREET, TURN RIGHT INTO JORISSEN STREET, TURN LEFT INTO SIMMONDS STEET, TURN LEFT INTO STIEMENS STREET, PROCEED TO TAXI RANK (CNR DE BEERS AND STIMENS STREET)

RETURN:

FROM BRAAMFONTEIN TAXI RANK, LOAD, TURN RIGHT INTO DE KORTE STREET, TURN LEFT INTO HENRI STREET, TURN RIGHT INTO SMIT STREET, TURN RIGHT INTO M1 SOUTH ONRAMP, PROCEED WITH M1 AND TURN LEFT INTO CROWNWOOD ROAD, TURN RIGHT INTO M1 FREEWAY, PROCEED INTO N12 SOUTH, PROCEED AND TURN LEFT INTO OLD POTCHEFSTROOM ROAD, PROCEED AND ENTER BARAGWANANTH TAXI RANK. DROP OFF AND LOAD.

ALTERNATIVE RETURN: FROM CNR STIEMENS AND DE BEER STREET, LOAD, TURN LEFT INTO AMERSHOF STREET, TURN RIGHT INTO JAN SMUTS, PROCEED AND TURN LEFT INTO EMPIRE ROAD, ONRAMP INTO M1 SOUTH, PROCEED AND OFFRAMP INTO GOLDEN HIGHWAY, TURN LEFT INTO NASREC ROAD, TURN RIGHT INTO RIFLE RANGE ROAD, PROCEED AND TURN RIGHT INTO COLUMBINE ROAD, PROCEED INTO OLD POTCHESTOOM ROAD, TURN RIGHT INTO BARA TAXI RANK, OFFLOAD AND LOAD.

7.1.1.1 SOUTHGATE SHOPPING CENTER TAXI RANK (Origin), DIEPKLOOF TAXI RANK (Destination) -GPCOJ(BCTOA)0612(1001GE1001YM00056460)FROM SOUTHGATE MALL TAXI RANK, LOAD, TURN RIGHT INTO RIFLE RANGE ROAD, TURN LEFT INTO NASREC ROAD, TURN LEFT INTO RAND SHOW ROAD, PROCEED INTO BEN NAUDE STREET, TURN RIGHT INTO MARTHINUS SMUTS DRIVE, TURN LEFT INTO EBEN CUYLER DRIVE, IMMINK DRIVE, TURN LEFT INTO BEN NAUDE STREET, PROCEED DIEPKLOOF TAXI RANK (CNR BEN NAUDE AND MERTHINUS SMUTS DRIVE), DROP OFF AND LOAD.

RETURN USING SAME ROUTE

7.1.1.1 SOUTHGATE SHOPPING CENTER TAXI RANK (Origin), DIEPKLOOF TAXI RANK (Destination) -GPCOJ(BCTOA)0612.A1 (1001GE1001YM00056462) FROM SOUTHGATE MALL TAXI RANK, LOAD, TURN LEFT INTO SOUTHGATE ROAD, TURN RIGHT INTO AERODROME ROAD, TURN LEFT INTO RAND SHOW ROAD, PROCEED INTO BEN NAUDE STREET, TURN RIGHT INTO MARTHINUS SMUTS DRIVE, TURN LEFT INTO EBEN CUYLER DRIVE, TURN LEFT INTO IMMINK DRIVE, TURN LEFT INTO BEN NAUDE STREET, PROCEED DIEPKLOOF TAXI RANK (CNR BEN NAUDE AND MERTHINUS SMUTS DRIVE), DROP OFF AND LOAD

RETURN USING SAME ROUTE

7.1.1.1 DIEPKLOOF TAXI RANK (Origin), JOHANNESBURG JACK MINCER TAXI RANK (Destination) -GPCOJ(BCTOA)0613(1001GE1000FH00056464)FROM DIEPKLOOF EXTENSION TAXI RANK, LOAD, PROCEED INTO BEN NAUDE STREET, PROCEED INTO RAND SHOW ROAD, TURN LEFT INTO NASREC ROAD, TURN LEFT INTO BOOYSENS RESERVE ROAD, PROCEED INTO FIFTH STREET, PROCEED AND TURN LEFT INTO MENTZ STREET, TURN RIGHT INTO OPHIR-BOOYSENS ROAD, TURN LEFT INTO OPHIR ROAD, PROCEED INTO KIMBERLEY-BOOYSEN ROAD, PROCEED INTO EARP STREET, PROCEED INTO WEBBER STREET, PROCEED INTO WESTEX STREET, TURN RIGHT INTO TRUMP STREET, TURN LEFT INTO NTEMI PILISO STREET, TURN RIGHT INTO BREE STREET, TURN LEFT INTO TWIST STREET, PROCEED AND ENTER JHB NOORD STREET TAXI RANK

(JACK MINCER TAXI RANK), DROP OFF AND LOAD.

RETURN:

FROM JOHANNESBURG JACK MINCER TAXI RANK, LOAD, TURN LEFT INTO WOLMARANS STREET, PROCEED INTO VILJOEN STREET, PROCEED INTO SMIT STREET, TURN RIGHT INTO M1 SOUTH, PROCCED INTO N12 FREEWAY, PROCEED AND TURN RIGHT INTO GOLDEN HIGHWAY, TURN RIGHT INTO ADCOCK INGRAM ROAD, TURN LEFT INTO NASREC ROAD, TURN LEFT INTO RAND SHOW ROAD, PROCEED INTO BEN NAUDE STREET, PROCCED AND ENTER DIEPKLOOF EXTENSION TAXI RANK (CNR BEN NAUDE AND MARTHUNUS SMUTS DRIVE), DROP OFF AND LOAD.

7.1.1.1 DIEPKLOOF TAXI RANK (Origin), JOHANNESBURG JACK MINCER TAXI RANK (Destination) -

GPCOJ(BCTOA)0613.A1(1001GE1000FH00056466)FROM DIEPKLOOF EXTENSION TAXI RANK, LOAD, PROCEED INTO MARTHINUS SMUTS DRIVE, TURN RIGHT INTO SMAEL STREET, TURN LEFT INTO ZIWAYO STREET, TURN LEFT INTO OLD POTCHEFSTROOM ROAD, TURN LEFT INTO N1 ONRAMP, PROCEED INTO N12, PROCEED INTO M1 NORTH, PROCEED INTO BOOYSENS OFFRAMP, PROCEED INTO BOOYSENS ROAD, PROCEED INTO SAUER STREET, TURN RIGHT INTO BREE STREET, TURN LEFT INTO TWIST STREET, PROCEED AND ENTER JHB NOORD STREET TAXI RANK

(JACK MINCER TAXI RANK), DROP OFF AND LOAD.

RETURN:

FROM JOHANNESBURG JACK MINCER TAXI RANK, LOAD, TURN RIGHT INTO DE VILLIERS STREET, TURN RIGHT INTO CLAIM STREET, PROCEED INTO MOOI STREET, TURN RIGHT INTO JEPPE STREET, TURN LEFT INTO SIMMONDS STREET, TURN RIGHT INTO WEBBER STREET, TURN LEFT INTO BOOYSENS ROAD, TURN LEFT INTO KLIRIVIER ROAD, TURN LEFT INTO WEBB STREET, PROCEED INTO ALAMEIN STREET, PROCEED INTO NORTHWAY PARK ROAD, TURN LEFT INTO DORADO AVENUE, PROCEED INTO ALWEN WEST STREET, TURN LEFT INTO SHAKESPEARE AVENUE, TURN RIGHT INTO RIFLE RANGE ROAD, TURN RIGHT INTO NASREC ROAD, TURN LEFT INTO RAND SHOW ROAD, PROCEED INTO BEN NAUDE STREET, PROCEED ANTER DIEPKLOOF EXTENSION TAXI RANK (CNR BEN NAUDE AND MARTHUNUS SMUTS DRIVE), DROP OFF AND LOAD.

7.1.1.1 BARAGWANATH MAIN TAXI RANK (JOHANNESBURG) (Origin), ALBERTON PICK 'N PAY SHOPPING CENTRE (Destination) - GPCOJ(BCTOA)0614(1001GE1001YR10056468)FROM BARAGWANANTH TAXI RANK, LOAD, TURN LEFT INTO OLD POTCHEFSTROOM ROAD, TURN LEFT INTO N1 ONRAMP, PROCEED INTO N12, PROCEED AND TURN LEFT INTO VOORTREKKER ROAD, TURN LEFT INTO SAINT AUSTELL STREET, PROCEED INTO RING

EAST ROAD, TURN LEFT INTO VOORTREKKER ROAD, PROCEED INTO HEIDELBERG ROAD, TURN RIGHT INTO ASCOT ROAD, PROCEED TO ALBERTON PICK N' PAY, DROP OFF AND LOAD.

RETURN USING SAME ROUTE

7.1.1.2 BARAGWANATH MAIN TAXI RANK (JOHANNESBURG) (Origin), ALBERTON PICK 'N PAY SHOPPING CENTRE (Destination) - GPCOJ(BCTOA)0614.A1(1000851001YR10056469) FROM BARAGWANANTH TAXI RANK, LOAD, TURN LEFT INTO OLD POTCHEFSTROOM ROAD, TURN LEFT INTO N1 ONRAMP, PROCEED INTO N12, PROCEED AND TURN LEFT INTO R59, PROCEED AND TURN RIGHT INTO SOUTH RAND ROAD, TURN RIGHT INTO HEIDELBERG ROAD, PROCEED AND TURN LEFT INTO VOORTREKKER ROAD, TURN LEFT INTO SAINT AUSTELL STREET, PROCEE INTO RING EAST ROAD, TURN LEFT INTO VOORTREKKER ROAD, PROCEED INTO HEIDELBERG ROAD, TURN RIGHT INTO ASCOT ROAD, PROCEED TO ALBERTON PICK N' PAY, DROP OFF AND LOAD

RETURN USING SAME ROUTE

7.1.1.2 Orlando East (Diepkloof / Meadowlands) (Origin), JOHANNESBURG JACK MINCER TAXI RANK (Destination) -GPCOJ(BCTOA)0615(1001GE1001YI00056470)FROM ORLANDO EAST WHITE CHURCH TAXI RANK, LOAD, PROCEED INTO SOFASONKE STREET, PROCEED INTO MASUPHA STREET, TURN LEFT INTO MASAKA STREET, PROCEED AND TURN RIGHT INTO SOFASONKE STREET, TURN RIGHT INTO SENAOANE STREET, PROCEED INTO NKOM'IYAHLABA STREET, TURN LEFT INTO SENAOANE STREET, TURN LEFT INTO MOSHOESHOE STREET, TURN RIGHT INTO SOWETO HIGHWAY, PROCEED INTO OPHIR- BOOYSENS STREET, PROCEED INTO KIMBERLEY-BOOYSENS, PROCEED INTO EARP STREET, PROCEED INTO WEBBER STREET, PROCEED INTO WESTEX STREET, TURN RIGHT INTO TRUMP STREET, PROCEED INTO WEBBER STREET, TURN RIGHT INTO BREE STREET, TURN LEFT INTO TWIST STREET, PROCEED INTO JACK MINCER TAXI RANK, DROP OFF AND LOAD.

RETURN:

FROM JOHANNESBURG JACK MINCER TAXI RANK, LOAD, PROCEED INTO TWIST STREET, TURN RIGHT INTO DE VILLIERS STREET, TURN RIGHT INTO CLAIM STREET, PROCEED INTO MOOI STREET, TURN RIGHT INTO JEPPE STREET, TURN LEFT INTO WEST STREET, PROCEED INTO USSHER STREET, TURN RIGHT INTO TRUMP STREET, TURN RIGHT INTO OPHIR BOOYSES STREET, PROCEED INTO SOWETO HIGHWAY, TURN LEFT INTO MOSHOESHOE STREET, TURN RIGHT INTO SENAOANE STREET, TURN RIGHT INTO MOOSAKA STREET, TURN RIGHT INTO MOSHAE STREET, TURN RIGHT INTO SOMAOANE STREET, TURN RIGHT INTO MOSAKA STREET, TURN RIGHT INTO

7.1.1.2 Orlando East (Diepkloof / Meadowlands) (Origin), JOHANNESBURG JACK MINCER TAXI RANK (Destination) -GPCOJ(BCTOA)0615.A2(1001GE1001YI00056472)FROM ORLANDO TAXI RANK, LOAD, PROCEED INTO MASUPHA STREET, PROCEED INTO BEN NAUDE STREET, PROCEED INTO RAND SHOW ROAD, TURN RIGHT INTO AERODROME ROAD, TURN LEFT INTO ADCOCK INGRAM ROAD, PROCEED INTO M1 NORTH, PROCEED ON M1 AND TURN LEFT INTO CROWNWOOD ROAD, TURN RIGHT INTO NORTHEN PARKWAY STREET, PROCEED INTO ALAMEIN ROAD, TURN LEFT INTO LANDSBOROUGH STREET, TURN RIGHT INTO BOOYSENS ROAD, PROCEED INTO SAUER STREET, TURN RIGHT INTO BREE STREET, TURN LEFT INTO TWIST STREET, PROCEED AND ENTER JACK MINCER TAXI RANK. DROP OFF AND LOAD

RETURN:

FROM JACK MINCER TAXI RANK, LOAD, PROCEED INTO TWIST STREET, TURN LEFT INTO WOLMARANS STREET, PROCEED INTO VILJOEN STREET, PROCEED INTO SMIT STREET, TURN RIGHT INTO M1 SOUTH FREEWAY, PROCEED AND TURN RIGHT INTO NASREC ROAD, TURN LEFT INTO RAND SHOW ROAD, PROCEED INTO BEN NAUDE STREET, PROCEED INTO MASUPHA STREET, PROCEED AND ENTER ORLANDO EAST WHITE CHURCH TAXI RANK.

7.1.1.2 BARAGWANATH MAIN TAXI RANK (JOHANNESBURG) (Origin), NATURENA TAXI RANK (Destination) -GPCOJ(BCTOA)0616(1001GE1001YS00056473)FROM BARAGWANATH TAXI RANK, LOAD, TURN LEFT INTO OLD POTCHEFSTROOM ROAD, TURN RIGHT INTO GOLDEN HIGHWAY, TURN LEFT INTO MAIN ROAD, TURN RIGHT INTO FLORA STREET, TURN RIGHT INTO JAN DE NECKER AVENUE, TURN LEFT INTO MALTA ROAD, TURN RIGHT INTO HEFER STREET, TURN LEFT INTO NICOL AVENUE, TURN RIGHT INTO HEFER STREET, PROCEED AND ENTER NATURENA JOHANNEBSURG PRISON TAXI RANK, DROP OFF AND LOAD. RETURN USING SAME ROUTE:

7.1.1.2 BARAGWANATH MAIN TAXI RANK (JOHANNESBURG) (Origin), NATURENA TAXI RANK (Destination) -GPCOJ(BCTOA)0616.A1(1001GE1001YS00056474)FROM BARAGWANATH TAXI RANK, LOAD, TURN LEFT INTO OLD POTCHEFSTROOM ROAD, TURN RIGHT INTO GOLDEN HIGHWAY, TURN LEFT INTO MAIN ROAD, TURN RIGHT INTO FLORA STREET, TURN RIGHT INTOJ AN DE NECKER AVENUE, TURN LEFT INTO MALTA ROAD, TURN LEFT INTO NATUUR AVENUE, TURN RIGHT INTO VESTING LINK, PROCEED INTO NATURENA TAXI RANK. DROP OFF AND LOAD.

RETURN USING SAME ROUTE:

7.1.1.2 DIEPKLOOF TAXI RANK (Origin), BRAAMFONTEIN TAXI RANK (Destination) -

GPCOJ(BCTOA)0617(1001GE1001YL00056475)FROM DIEPKLOOF EXTENSION TAXI RANK, LOAD, PROCEED INTO BEN NAUDE STREET, PROCEED INTO RAND SHOW ROAD, TURN RIGHT INTO AERODROME ROAD, TURN LEFT INTO ADCOCK INGRAM ROAD, TURNLEFT INTO M1 NORTH FREEWAY, PROCEED INTO M2 FREEWAY, PROCEED INTO M1 NORTH PROCEED AND TURN LEFT INTO SMIT STREET, TURN LEFT INTO EENDRACHT STREET, TURN RIGHT INTO JORISSEN STREET, PROCEED TO BRAAMFONTEIN TAXI RANK, (CNR JORISSEN AND DE BEER STREET.)

RETURN:

FROM BRAAMFONTEIN TAXI RANK, LOAD, PROCEED INTO DE BEER STREET, TURN RIGHT INTO DE KORTE STREET, TURN LEFT INTO HENRI STREET, TURN RIGHT INTO SMIT STREET, TURN RIGHT INTO M1 SOUTH ONRAMP, PROCEED WITH M1 AND TURN RIGHT INTO NASREC ROAD, TURN LEFT INTO ADCOCK INGRAM ROAD, TURN RIGHT INTO AERODROME ROAD, TURN LEFT INTO RAND SHOW ROAD, PROCEED INTO BEN NAUDE STREET, PROCEED AND ENTER DIEPKLOOF EXT. TAXI RANK (CNR BEN NAUDE AND MARTHINUS SMUTS STREET), DROP OFF AND LOAD.

7.1.1.2 DIEPKLOOF TAXI RANK (Origin), BRAAMFONTEIN TAXI RANK (Destination) -

GPCOJ(BCTOA)0617.A1(1001YM1001YL00056476)FROM DIEPKLOOF EXTENSION TAXI RANK, LOAD, PROCEED INTO BEN NAUDE STREET, PROCEED INTO RAND SHOW ROAD, TURN RIGHT INTO NASREC ROAD, TURN LEFT INTO M1 NORTH FREEWAY, PROCEED INTO M2 FREEWAY, PROCEED INTO M1 NORTH PROCEED AND TURN LEFT INTO SMIT STREET, TURN LEFT INTO STATION STREET, TURN RIGHT INTO SMIT SERVICE ROAD, TURN LEFT INTO BERTHA ROAD, TURN RIGHT INTO JUTA STREET, TURN LEFT INTO DE BEER STREET, PROCEED TO BRAAMFONTEIN TAXI RANK, (CNR JORISSEN AND DE BEER STREET), DROP OFF AND LOAD.

RETURN:

FROM BRAAMFONTEIN TAXI RANK, LOAD, PROCEED INTO DE BEER STREET, TURN RIGHT INTO DE KORTE STREET, TURN LEFT INTO HENRI STREET, TURN RIGHT INTO SMIT STREET, TURN RIGHT INTO M1 SOUTH ONRAMP, PROCEED WITH M1 AND TURN RIGHT INTO NASREC ROAD, TURN LEFT INTO ADCOCK INGRAM ROAD, TURN RIGHT INTO AERODROME ROAD, TURN LEFT INTO RAND SHOW ROAD, PROCEED INTO BEN NAUDE STREET, PROCEED AND ENTER DIEPKLOOF EXT. TAXI RANK (CNR BEN NAUDE AND MARTHINUS SMUTS STREET), DROP OFF AND LOAD.

7.1.1.2 BARAGWANATH MAIN TAXI RANK (JOHANNESBURG) (Origin), THE GLEN MALL TAXI RANK (Destination) -GPCOJ(BCTOA)0618(1001GE1001YT00056477)FROM BARAGWANATH TAXI RANK, LOAD, TURN LEFT INTO OLD POTCHEFSTROOM ROAD, PROCEED INTO COLUMBINE AVENUE, TURN LEFT INTO RIFLE RANGE ROAD, PROCEED AND TURN RIGHT INTO XAVIER STREET, TURN LEFT INTO N12 EAST, PROCEED AND TURN LEFT INTO COMARO STREET, TURN LEFT INTO BOUNDARY LANE, PROCEED INTO ORPEN ROAD, PROCEED TO THE GLEN MALL TAXI RANK, DROP OFF AND LOAD.

RETURN ROUTE:

FROM THE GLEN MALL TAXI RANK, LOAD, PROCEED INTO BOUNDARY ROAD, PROCEED INTO ORPEN ROAD, PROCEED INTO AMANDA STREET, TURN LEFT INTO RIFLE RANGE ROAD, TURN RIGHT INTO COLUMBINE ROAD, PROCEED INTO OLD POTCHEFSTROOM ROAD, PROCEED AND TURN RIGHT INTO BARAGWANATH TAXI RANK. DROP OFF AND LOAD.


7.1.1.2 BARAGWANATH MAIN TAXI RANK (JOHANNESBURG) (Origin), THE GLEN MALL TAXI RANK (Destination) -GPCOJ(BCTOA)0618.A1(1001GE1001YT00056478)FROM BARAGWANATH TAXI RANK, LOAD, TURN LEFT INTO OLD POTCHEFSTROOM ROAD, TURN LEFT INTO N12 EAST, PROCEED AND TURN LEFT INTO COMARO STREET, TURN LEFT INTO BOUNDARY LANE, PROCEED INTO ORPEN ROAD, PROCEED TO THE GLEN MALL TAXI RANK. DROP OFF AND LOAD.

RETURN USING SAME ROUTE

6

CONTINUES ON PAGE 258—PART 3

This gazette is also available free online at www.gpwonline.co.za



7.1.1.2 BARAGWANATH MAIN TAXI RANK (JOHANNESBURG) (Origin), EVATON MASENKENG TAXI RANK (Destination) -GPCOJ(BCTOA)0619(1001GE1001YU10056479)FROM BARAGWANATH TAXI RANK , LOAD, TURN RIGHT INTO OLD POTCHEFSTROOM ROAD, TURN LEFT INTO DYNAMO STREET, PROCEED INTO MATHEWS STREET,PROCEED INTO SHERFIELD ROAD, PROCEED AND TURN LEFT INTO UNION AVENUE, TURN RIGHT INTO GOLDEN HIGHWAY, PROCEED AND TURN LEFT INTO EASTON ROAD, TURN RIGHT INTO LOMBARD MBATHA STREET, TURN LEFT INTO ADAMS ROAD, TURN RIGHT INTO TOGO, PROCEED INTO BHENGU STREET, TURN RIGHT INTO SEBE STREET, PROCEED TO EVATON MASENKENG TAXI RANK, (CNR SEBE AND VILAKAZI STREET)

RETURN ROUTE

FROM EVATON MASENKENG TAXI RANK, LOAD, PROCEED INTO VILAKAZI STREET, TURN RIGHT INTO SELBOURNE STREE, PROCEED INTO HEATH STREET, TURN LEFT INTO OLD GOLDEN HIGHWAY, TURN LEFT INTO UNION, TURN RIGHT INTO MAKAY ROAD, TURN LEFT INTO DONA ROAD, TURN RIGHT INTO STIRLING ROAD, TURN LEFT INTO EASTON ROAD, TURN RIGHT INTO GOLDEN HIGHWAY (R553), PROCEED AND TURN LEFT INTO EASTON STREET, TURN RIGHT INTO DYNAMO STREET, TURN RIGHT INTO OLD POTCHEFSTROOM ROAD, PROCEED AND TURN LEFT INTO BARAGWANATH TAXI RANK, DROP OFF AND LOAD.

- 7.1.1.3 JOHANNESBURG JACK MINCER TAXI RANK (Origin), MOTSWALEDI BARAGWANATH TAXI RANK (Destination) -GPCOJ(BCTOA)0620(1001KS1001YV00056480)FROM JOHANNESBURG JACK MINCER TAXI RANK, LOAD, PROCEED INTO EDITH CARVELL STREET, TURN LEFT INTO BREE STREET, TURN LEFT INTO TWIST STREET, TURN LEFT INTO WOLMARANS STREET, PROCEED INTO VILJOEN STREET, PROCEED INTO SMIT STREET, TURN RIGHT INTO M1 SOUTH, PROCEED INTO N12 WEST, PROCEED INTO GOLDEN HIGHWAY, TURN RIGHT INTO EAST STREET, PROCEED INTO DYNAMO STREET, PROCEED INTO MOTSWALEDI TAXI RANK, (CNR. DYNAMO STREET AND POTCHEFSTROOM ROAD), DROP OFF AND LOAD.
- 7.1.1.3 JOHANNESBURG JACK MINCER TAXI RANK (Origin), MOTSWALEDI BARAGWANATH TAXI RANK (Destination) -GPCOJ(BCTOA)0620.A1(1001KS1001YV00056481)FROM JOHANNESBURG JACK MINCER TAXI RANK, LOAD, PROCEED INTO EDITH CARVELL STREET, TURN LEFT INTO BREE STREET, TURN RIGHT INTO MOOI STREET, TURN RIGHT INTO M2 WEST, PROCEED AND JOIN M1 SOUTH PROCEED AND JOIN N12 WEST, PROCEED AND JOIN GOLDEN HIGHWAY (R553), TURN RIGHT INTO OLD POTCHEFSTROOM ROAD, PROCEED INTO MOTSWALEDI TAXI RANK, (CNR DYNAMO STREET AND POTCHEFSTROOM ROAD), DROP OFF AND LOAD.

RETURN USING SAME ROUTE

7.1.1.3 BARAGWANATH MAIN TAXI RÅNK (JOHANNESBURG) (Origin), TURFONTEIN RACE COURSE (Destination) -GPCOJ(BCTOA)0621(1001GE1001YW00056482)FROM BARAGWANATH TAXI RANK, LOAD, TURN LEFT INTO OLD POTCHEFSTROOM ROAD, PROCEED INTO COLUMBINE AVENUE, TURN LEFT INTO M1 NORTH, PROCEED AND TURN LEFT INTO BOOYSENS ROAD, TURN RIGHT INTO KLIP RIVIER ROAD, TURN LEFT INTO WEBB STREET, PROCEED INTO TURF CLUB STREET, PROCEED AND ENTER TRUFONTEIN RACE COURSE TAXI RANK, (CNR TURF CLUB STREET AND MAIN STREET)

RETURN USING SAME ROUTE.

7.1.1.3 BARAGWANATH MAIN TAXI RANK (JOHANNESBURG) (Origin), DEVLAND (Destination) -GPCOJ(BCTOA)0622(1001GE1001YX00056483)FROM BARAGWANATH TAXI RANK, LOAD, TURN RIGHT INTO OLD POTCHEFSTROOM ROAD, PROCEED AND TURN LEFT INTO DYNAMO STREET, PROCEED INTO EAST STREET, TURN LEFT INTO AXLE ROAD, TURN RIGHT INTO PROTEA ROAD, TURN RIGHT INTO GIBBS ROAD, PROCEED AND ENTER DEVLAND TAXI RANK, (CNR GIBBS AND EAST ROAD)

RETURN USING THE SAME ROUTE.

7.1.1.3 MOTSWALEDI BARAGWANATH TAXI RANK (Origin), JOHANNESBURG JACK MINCER TAXI RANK (Destination) -GPCOJ(BCTOA)0623(1001YV1001KS00056484)FROM MOTSWALEDI TAXI RANK, LOAD, PROCEED INTO OLD POTCHEFSTROOM ROAD, TURN LEFT INTO DYNAMO STREET, PROCEED INTO EAST STREET, TURN LEFT INTO GOLDEN HIGHWAY, PROCEED AND JOIN M1 NORTH, PROCEED AND TURN LEFT INTO BOOYSENS ROAD OFFRAMP, PROCEED INTO SAUER STREET, TURN RIGHT INTO BREE STREET, TURN LEFT INTO TWIST STREET, PROCEED AND ENTER JOHANNESBURG JACK MINCER TAXI RANK, DROP OFF AND LOAD.

RETURN USING SAME ROUTE

7.1.1.3 BARAGWANATH MAIN TAXI RANK (JOHANNESBURG) (Origin), ORANGE FARM TAXI RANK (Destination) -GPCOJ(BCTOA)0624(1001GE1001YY00056485)FROM BARAGWANATH TAXI RANK, LOAD, TURN RIGHT INTO OLD POTCHEFSTROOM ROAD, TURN LEFT INTO DYNAMO STREET, PROCEED INTO EAST STREET, TURN RIGHT INTO GOLDEN HIGHWAY, TURN LEFT INTO LINK ROAD, LEFT INTO ORANGE FARM TAXI RANK, LOAD AND

OFFLOAD.

RETURN USING SAME ROUTE

7.1.1.3 BARAGWANATH MAIN TAXI RANK (JOHANNESBURG) (Origin), ENNERDALE MAIN TAXI RANK (Main Road & James str) (Destination) - GPCOJ(BCTOA)0602.A1(1001GE10002T00119249)FROM BARAGWANATH TAXI RANK, LOAD, TURN LEFT INTO OLD POTCHEFSTROON ROAD, TURN RIGHT INTO RIGHT INTO GOLDEN HIGHWAY (R553), PROCEED STRAIGHT AND ONRAMP ONTO N1 SOUTH, PROCEED AND PASS TOLL GATE, PROCEED AND TURN LEFT INTO GRASMERE PLAZA OFFRAMP, TURN RIGHT INTO JAMES, PROCEED AND TURN LEFT INTO ENNERDALE TAXI RANK, DROP OFF AND LOAD.

RETURN USING SAME ROUTE

7.1.1.3 BARAGWANATH MAIN TAXI RANK (JOHANNESBURG) (Origin), STEELDALE TAXI RANK (Destination) -GPCOJ(BCTOA)0603.A1(1001GE1001YJ00119250)FROM BARAGWANATH TAXI RANK, LOAD, TURN LEFT INTO POTCHEFSTROOM ROAD, TURN LEFT INTO N1, ONRAMP AND PROCEED AND JOIN N12 EAST, PROCEED ON N12 AND TURN LEFT INTO XAVIER ROAD, TURN RIGHT INTO RIFLE RANGE ROAD, PROCEED STRAIGHT INTO VERONA STREET, TURN LEFT INTO SOUTHERN ROAD, TURN LEFT INTO LINROY STREET, TURN RIGHT KLIPRIVIER STREET, PROCEED AND ENTER STEELDALE TAXI RANK. OFFLOAD AND LOAD.

RETURN USING SAME ROUTE

7.1.1.3 BARAGWANATH MAIN TAXI RANK (JOHANNESBURG) (Origin), JOHANNESBURG NOORD STREET TEMPORARY ALLOCATED TAXI RANK (Destination) - GPCOJ(BCTOA)0604.A1(1001GE1001ND00119251)FROM BARAGWANATH TAXI RANK, LOAD, TURN LEFT INTO OLD POTCHEFSTROOM ROAD, TURN LEFT INTO N1 NORTH, PROCEED AND JOIN N12 EAST, PROCEED AND TURN LEFT INTO XAVIER STREET, PROCEED STRAIGHT INTO CROWNWOOD ROAD, TURN RIGHT INTO NORTHAN PARK HIGHWAY ROAD, PROCEED STRAIGHT INTO ALAMEIN ROAD, TURN LEFT INTO LANDSBOROUGH STREET, PROCEED STRAIGHT, TURN LEFT INTO WEBB STREET, TURN LEFT INTO BEUMONT STREET, ALTERNATIVELY KLIPRIVIER STREET, TURN RIGHT INTO BOOYSENS ROAD, PROCEED STRAIGHT INTO SAUER STREET, TURN RIGHT INTO BREE STREET, TURN LEFT INTO TWIST STREET, TURN LEFT INTO PLEIN STREET, TURN RIGHT INTO BREE STREET, PROCEED AND ENTER RANK AT CNR WANDERERS AND NOORD STREETS.

RETURN ROUTE:

FROM NOORD STREET TAXI RANK, LOAD, TURN RIGHT INTO TWIST STREET, TURN RIGHT INTO MOOI STREET, TURN RIGHT INTO JEPPE STREET, PROCEED TURN RIGHT INTO SIMMONS STREET, TURN RIGHT INTO WEBBER STREET, TURN LEFT INTO BOOYSEN ROAD, PROCEED STRAIGHT, TURN LEFT INTO WEBB STREET, TURN RIGHT INTO CROWNWOOD ROAD, PROCEED INTO SHAKESPEARE STREET,PROCEED INTO NORTHAN PARKWAY, TURN RIGHT INTO RIFLE RANGE ROAD, TURN RIGHT INTO COLOMBINE AVENUE, PROCEED STRAIGHT INTO POTCHEFSTROOM ROAD, PROCEED AND TURN RIGHT INTO BARAGWANATH TAXI RANK. DROP OFF AND LOAD.

7.1.1.3 BARAGWANATH MAIN TAXI RANK (JOHANNESBURG) (Origin), ORANGE FARM TAXI RANK (Destination) -GPCOJ(BCTOA)0624.A1(1001GE1001YY00119252)FROM BARAGWANATH TAXI RANK, LOAD, TURN RIGHT INTO OLD POTCHESTROOM ROAD, TURN LEFT INTO DYNAMO STREET, PROCEED INTO EAST STREET, TURN LEFT INTO GOLDEN HIGHWAY, TURN RIGHT ONRAMP INTO N12 FREEWAY, PROCEED AND TURN LEFT OFFRAMP INTO GRASMERE TOLL PLAZA, TURN LEFT INTO R551, TURN RIGHT INTO GRASMERE ROAD, TURN LEFT INTO GOLDEN HIGHWAY, PROCEED AND TURN LEFT INTO LINK ROAD, TURN LEFT INTO ORANGE FARM TAXI RANK, OFFLOAD AND LOAD.

RETURN USING THE SAME ROUTE

7.1.1.4 BARAGWANATH MAIN TAXI RANK (JOHANNESBURG) (Origin), NEW MARKET RACE COURSE TAXI RANK (Destination) - GPCOJ(BCTOA)0625.A1(1001GE1001YZ00119253)FROM BARAGWANATH TAXI, LOAD, TURN LEFT INTO OLD POTCHEFSTROOM ROAD, PROCEED AND TURN LEFT INTO N1 NORTH, PROCEED INTO N12 EAST, TURN LEFT OFFRAMP INTO VOORTREKKER ROAD, RIGHT INTO RING ROAD, PROCEED INTO WEST HEIDELBURG ROAD, TURN LEFT AND ENTER NEW MARKET RACE COURSE TAXI RANK

RETURN USING THE SAME ROUTE.

- 7.1.1.4 BARAGWANATH HOSPITAL MAIN TAXI RANK (Origin), VAAL RACE COURSE TAXI RANK (Destination) -GPCOJ(BCTOA)0626(1001S31001Z010119281)FROM BARAGWANATH TAXI RANK, LOAD, TURN LEFT INTO OLD POTCHEFSTROOM ROAD, PROCEED INTO COLUMBINE AVENUE, TURN RIGHT INTO M1 SOUTH, PROCEED INTO R82, PROCEED INTO R26, PROCEED INTO OLD JOHANNESBURG ROAD, TURN LEFT INTO DE VILLIERS ROAD, TURN LEFT INTO HETZOG STREET, TURN RIGHT INTO MARIO MILAN ROAD, TURN LEFT INTO VICTORIA ROAD, TURN RIGHT INTO ASCOT STREET, PROCEED STRAIGHT INTO VAAL RACE COURSE TAXI RANK, OFFLOAD AND LOAD. RETURN USING THE SAME ROUTE
- 7.1.1.4 BARAGWANATH MAIN TAXI RANK (JOHANNESBURG) (Origin), VAAL RACE COURSE TAXI RANK (Destination) -

GPCOJ(BCTOA)0626.A1(1001GE1001Z010119282)FROM BARAGWANATH TAXI RANK, LOAD, TURN LEFT INTO OLD POTCHEFSTROOM ROAD, PROCEED INTO COLUMBINE AVENUE, TURN RIGHT INTO M1 SOUTH, PROCEED INTO R82, PROCEED INTO R26, PROCEED INTO OLD JOHANNESBURG ROAD, PROCEED INTO UNION ROAD, PROCEED AND TURN LEFT INTO VOORTREKKER ROAD, TURN LEFT INTO R59, TURN LEFT INTO ASCOT ROAD, TURN RIGHT INTO VAAL RACE COURSE TAXI RANK, OFFLOAD AND LOAD.

RETURN USING THE SAME ROUTE

7.1.1.4 BARAGWANATH MAIN TAXI RANK (JOHANNESBURG) (Origin), HILLBROW TAXI RANK (Destination) -GPCOJ(BCTOA)0627(1001GE1001Z100119283)0627 FROM BARAGWANATH TAXI RANK, LOAD, TURN LEFT INTO OLD POTCHEFSTROOM ROAD, TURN LEFT INTO M1 NORTH, PROCEED AND TURN LEFT OFFRAMP INTO SMIT STREET, TURN RIGHT INTO JORISEN STREET, PROCEED AND TURN LEFT INTO LOVEDAY STREET, PROCEED INTO HOOFD STREET, TURN RIGHT INTO KOTZ STREET, PROCEED INTO PRETORIA STREET, TURN RIGHT INTO CLAIM STREET, TURN RIGHT INTO ESSELEN STREET, DROP OFF AND LOAD,

RETURN ROUTE:

FROM C/O ESSELEN AND TWIST STREET, LOAD, PROCEED AND TURN LEFT INTO EDITH CARVELL STREET, TURN RIGHT INTO WOLMARANS STREET, ONRAMP INTO N1 SOUTH, PROCEED INTO N12 WEST, OFFRAMP INTO OLD POTCHESTROOM ROAD, PROCEED AND TURN RIGHT INTO BARAGWANATH TAXI RANK, OFFLOAD AND LOAD.

7.1.1.4 Naturena Ext 26 (Naturena Ext 26) (Origin), JOHANNESBURG JACK MINCER TAXI RANK (Destination) -GPCOJ(BCTOA)0628(10007X1001KS00119284)0628 FROM SUGAR BUSH STREET, TURN LEFT INTO VISIT STREET, PROCEED AND TURN LEFT INTO HAMILTON STREET, PROCEED STRAIGHT AND TURN LEFT HEFFER STREET, TURN RIGHT INTO OLD GOLDEN HIGHWAY, PROCEED AND ONRAMP INTO N1 NORTH, TURN OFFRAMP LEFT INTO XAVIER ROAD, PROCEED STRAIGHT INTO CROWNWOOD ROAD, TURN RIGHT INTO NORTHAN PARK HIGHWAY ROAD, PROCEED STRAIGHT INTO ALAMEIN ROAD, TURN LEFT INTO LANDSBOROUGH STREET, TURN RIGHT INTO BOOYSENS ROAD, PROCEED STRAIGHT INTO SAUER STREET, TURN RIGHT INTO BREE STREET, TURN LEFT INTO TWIST STREET, TURN LEFT INTO PLEIN STREET, TURN RIGHT INTO WANDERERS STREET, PROCEED AND ENTER RANK AT CNR WANDERERS AND NOORD STREET. RETURN ROUTE:

FROM NOORD STREET TAXI RANK, LOAD, TURN RIGHT INTO TWIST STREET, TURN LEFT INTO WOLMARANS STREET, PROCEED STRAIGHT INTO VILJOEN STREET, PROCEED STRAIGHT INTO SMIT STREET, TURN RIGHT INTO M1 SOUTH, OFFRAMP INTO XAVIER ROAD, TURN RIGHT INTO RING ROAD, TURN RIGHT INTO BANGO ROAD, TURN LEFT INTO SHAKESPEARE AVENUE, PROCEED INTO SWARTGOUD STREET, PROCEED INTO ENDWELL STREET, TURN RIGHT INTO ENDYMION STREET, PROCEED INTO FELLON STREET, PROCEED INTO ROYAL STREET, TURN RIGHT INTO COLUMBINE AVENUE, TURN LEFT INTO MALTA ROAD, PROCEED INTO FLORA STREET, TURN RIGHT INTO JAN DE NUICKER STREET, TURN RIGHT INTO MALTA ROAD, PROCEED INTO STREET, PROCEED AND LEFT INTO STREET, PROCEED INTO STREET, TURN RIGHT INTO JAN DE NUICKER STREET, TURN RIGHT INTO MALTA ROAD, PROCEED INTO STREET, AND ENTER SUGAR BUSH TAXI RANK, OFFLOAD AND LOAD.

7.1.1.4 BARAGWANATH MAIN TAXI RANK (JOHANNESBURG) (Origin), FREEDOM PARK TAXI RANK (Destination) -GPCOJ(BCTOA)0629(1001GE10021V00119285)0629 FROM BARAGWANATH TAXI RANK, LOAD, TURN RIGHT INTO OLD POTCHESTROOM ROAD, TURN LEFT INTO DYNAMO STREET, PROCEED INTO EAST STREET, PASS GOLDEN HIGHWAY, TURN RIGHT INTO OLD GOLDEN HIGHWAY, TURN LEFT INTO UNKNOWN STREET, PROCEED AND ENTER SIYAYA TAXI RANK, OFFLOAD AND LOAD.

RETURN ROUTE:

FROM SIYAYA TAXI RANK, LOAD, TURN LEFT INTO OLD GOLDEN HIGHWAY, TURN RIGHT INTO GOLDEN HIGHWAY, TURN LEFT INTO EAST STREET, PROCEED AND TURN RIGHT INTO DYNAMO, TURN RIGHT INTO OLD POTCHESTROOM ROAD, PROCEED AND TURN RIGHT INTO BARAGWANATH TAXI RANK, OFFLOAD AND LOAD.

7.1.1.4 FREEDOM PARK TAXI RANK (Origin), JOHANNESBURG JACK MINCER TAXI RANK (Destination) -GPCOJ(BCTOA)0630(10021V1001KS00119286)0630 FROM SIYAYA TAXI RANK, LOAD, TURN RIGHT INTO OLD GOLDEN HIGHWAY, PROCEED INTO N1 NORTH, PROCEED AND JOIN N12 EAST, PROCEED AND TURN LEFT INTO XAVIER STREET, PROCEED STRAIGHT INTO CROWNWOOD ROAD, TURN RIGHT INTO NORTHAN PARK HIGHWAY ROAD, PROCEED STRAIGHT INTO ALAMEIN ROAD, TURN LEFT INTO LANDSBOROUGH STREET, TURN RIGHT INTO BOOYSENS ROAD, PROCEED STRAIGHT INTO SAUER STREET, TURN RIGHT INTO BREE STREET, TURN LEFT INTO TWIST STREET, TURN LEFT INTO PLEIN STREET, TURN RIGHT INTO WANDERERS STREET, PROCEED AND ENTER RANK AT CNR WANDERERS AND NOORD STREETS.

RETURN ROUTE:

PARK CENTRAL TAXI RANK, LOAD, PROCEED SINTO PLEIN STREET, TURN RIGHT INTO MOOI STREET, PROCEED AND ONRAMP INTO M1 SOUTH, PROCEED AND OFFRAMP INTO GOLDEN HIGHWAY, TURN LEFT INTO CORNER EAST AND GOLDEN HIGHWAY, PROCEED AND ENTER OLD GOLDEN HIGHWAY AND PROCEED AND ENTER SIYAYA TAXI RANK.OFFLOAD AND LOAD.

7.1.1.4 Orlando East (Diepkloof / Meadowlands) (Origin), SOUTHGATE SHOPPING CENTER TAXI RANK (Destination) -GPCOJ(BCTOA)0631(12059710022700119287)FROM ORLANDO TAXI RANK, LOAD, PROCEED INTO MASUPHA STREET, PROCEED INTO BEN NAUDE STREET, PROCEED INTO RAND SHOW ROAD, TURN RIGHT INTO AERODROME ROAD, PROCEED AND TURN LEFT INTO SOUTH GATE STREET, TURN RIGHT INTO SOUTHGATE STREET, PROCEED AND ENTER SOUTHGATE SHOPPING MALL TAXI RANK, OFFLOAD AND LOAD.

RETURN ROUTE:

FROM SOUTHGATE SHOPPING MALL TAXI RANK, LOAD, TURN LEFT SOUTHGATE STREET, TURN RIGHT INTO AERODROME ROAD, TURN LEFT INTO RAND SHOW, PROCEED STRAIGHT INTO BEN NAUDE, TURN RIGHT INTO MARTHINUS SMUTS STREET, TURN LEFT INTO BEN CUYLER STREET, LEFT INTO IMMINK DRIVE, TURN RIGHT INTO BEN NAUDE STREET, TURN LEFT INTO JAN KLEPEN STREET, TURN RIGHT INTO MOSHOESHOE STREET, TURN LEFT NTO SENAOANE STREET, TURN RIGHT INTO NKOM'IYAHLABA STREET, PROCEED INTO SENAOANE STREET, TURN LEFT INTO SOFASONKE STREET, TURN LEFT INTO MOSAKA STREET, TURN RIGHT INTO MASUPHA STREET, TURN LEFT INTO SOFASONKE STREET, PROCEED INTO ORLANDO TAXI RANK, DROP OFF AND LOAD.

7.1.1.4 BARAGWANATH MAIN TAXI RANK (JOHANNESBURG) (Origin), COMMERCE - RAND SHOW (Destination) -GPCOJ(BCTOA)0632(1001GE1A3KXE00119290)0632 FROM BARAGWANATH TAXI RANK, LOAD, TURN LEFT INTO OLD POTCHEFSTROOM ROAD, TURN LEFT INTO ZIWAYO STREET, TURN RIGHT INTO SMAEL STREET, PROCEED AND TURN LEFT INTO MARTHINUS SMUTS DRIVE, TURN RIGHT INTO BEN NAUDE STREET, PROCEED INTO RAND SHOW ROAD, TURN LEFT INTO EXHIBITION ROAD, PROCEED INTO BOOYSENS RESERVE ROAD, TURN RIGHT INTO NASREC ROAD, TURN RIGHT INTO RAND SHOW ROAD, TURN LEFT INTO COMMERCE ROAD, DROP OFF AND LOAD,

RETURN ROUTE: PROCEED INTO HURRICANE STREET, TURN RIGHT INTO GLADIATOR STREET, TURN LEFT INTO RANDSHOW ROAD, PROCEED ON SAME ROUTE BACK TO BARAGWANATH HOSPITAL TAXI RANK.

7.1.1.4 Soweto Other (Diepkloof / Meadowlands) (Origin), Johannesburg Other (Johannesburg South) (Destination) -GPCOJ(BCTOA)0615A1(12058V12059J00204401)CHAKANE TAXI RANK, CROSS OVER NICHOLAS STR TO JOIN TEMA STR WHICH CHANGES TO MANDLALA STR, PICK-UP AND OFF-LOAD ALONG THE ROAD, PROCEED STRAIGHT TO TURN LEFT INTO TSOLO STR, THEN LEFT INTO KINGSLEY SITHOLE STR, PICK-UP AND OFF-LOAD ALONG THE ROAD, PROCEED STRAIGHT TO CROSS OVER BASIL ZUMA STR, PROCEED STRAIGHT WITH KINGSLEY SITHOLE, TURN RIGHT INTO NICHOLAS STR, LEFT INTO CHRIS HANI ROAD, PROCEED AND TURN LEFT TO JOIN N1/N12, PROCEED TO JOIN M1 NORTH, OFF-RAMP AT BOOYSENS ROAD, PROCEED TO JOIN SAUER STR, TURN RIGHT INTO PRITCHARD STR, THEN LEFT INTO END STR, LEFT INTO JEEPE STR, THEN RIGHT INTO TROYE STR, PROCEED INTO TWIST STR, AND ENTER THE JACK-MINCER TAXI RANK. LOAD AND RETURN BACK THE SAME. 3) 8427 ZONE 6, DIEPKLOOF, SOWETO, 1864 BARA

CITY TAXI OWNERS ASSOCIATION

Gazette Number: GPGWR147 (15 Jun 2015)

5) 1 x 15 (Seating)

- 1) AOGPGP0116932 2) G.L NDIMANDE 6204115432082
- 4) not available New OL
- 6)
- 7.1.) Proposed List of Routes
- 7.1.1.) Minibus taxi-type service
- 7.1.1.1. BARAGWANATH MAIN TAXI RANK (JOHANNESBURG) (Origin), THOKOZA HOSPITAL TAXI RANK (Destination) -GPCOJ(BCTOA)0601(1001GE1001YN10056443) FROM BARAGWANATH TAXI RANK, LOAD, TURN LEFT INTO OLD POTCHEFSTROOM ROAD, TURN LEFT INTO N1 PROCEED AND JOIN N12, PROCEED ON N12 AND TURN LEFT INTO SOUTHERN BYPASS ONRAMP, TURN LEFT INTO SYBRAND VAN NIEKERK ON RAMP ONTO R59, PROCEED ON R59 AND TURN LEFT INTO SWARTKOPPIES ROAD (554), TURN RIGHT INTO POTGIETER STREET, PROCEDE INTO BOSWORTH STREET, PROCEED INTO KUMALO STREET, TURN LEFT INTO FEREMA STREET, PROCEED INTO THOKOZA HOSPITAL TAXI RANK.

RETURN USING SAME ROUTE

7.1.1.2. BARAGWANATH MAIN TAXI RANK (JOHANNESBURG) (Origin), THOKOZA HOSPITAL TAXI RANK (Destination) -GPCOJ(BCTOA)0601.A1(1001GE1001YN10056444)FROM BARAGWANATH TAXI RANK, LOAD, TURN LEFT INTO OLD POTCHEFSTROOM ROAD, TURN LEFT INTO AERODROME ROAD, TURN RIGHT INTO ADCOCK INGRAM ROAD, TURN RIGHT INTO NAZREC ROAD, TURN LEFT INTO RIFLE RANGE ROAD, TURN RIGHT INTO XAVIER STREET, TURN LEFT INTO N12 FREEWAY, PROCEED ON N12 AND TURN LEFT INTO SOUTHERN BYPASS ONRAMP, TURN LEFT INTO SYBRAND VAN NIEKERK ON RAMP ONTO R59, PROCEED ON R59 AND TURN LEFT INTO SWARTKOPPIES ROAD (554), TURN RIGHT INTO POTGIETER STREET, PROCEDE INTO BOSWORTH STREET, PROCEED INTO KUMALO STREET, TURN LEFT INTO FEREMA STREET, END FEREMA STREET (THOKOZA HOSPITAL TAXI RANK.

RETURN USING SAME ROUTE

7.1.1.3. BARAGWANATH MAIN TAXI RANK (JOHANNESBURG) (Origin), ENNERDALE MAIN TAXI RANK (Main Road & James str) (Destination) - GPCOJ(BCTOA)0602(1001GE10002T00056445)FROM BARAGWANATH TAXI RANK, LOAD, TURN RIGHT INTO OLD POTCHEFSTROON ROAD, TURN LEFT INTO DYNAMO STREET, PROCEED STRAIGHT INTO EAST STREET, TURN RIGHT INTO GOLDEN HIGHWAY (R553), PROCEED STRAIGHT AND TURN RIGHT INTO R557 ROAD, PROCEED ENTER ENNERDALE TAXI RANK (CNR R557 AND JAMES ROAD)

RETURN USING SAME ROUTE

7.1.1.4. BARAGWANATH MAIN TAXI RANK (JOHANNESBURG) (Origin), STEELDALE TAXI RANK (Destination) -GPCOJ(BCTOA)0603(1001GE1001YJ00056446)FROM BARAGWANATH TAXI RANK, LOAD, TURN LEFT INTO POTCHEFSTROOM ROAD, TUNR LEFT INTO N1 ONRAMP AND PROCEED AND JOIN N12, PROCEED ON N12 AND TURN LEFT INTO R59 SOUTH, TURN LEFT INTO SOUTH RAND ROAD, TURN RIGHT INTO ELANDSFONTEIN ROAD, TURN RIGHT INTO SOUTH RAND ROAD, TURN LEFT INTO LANDOR STREET, PROCEED STRAIGHT INTO LINROY STREET, TURN RIGHT INTO SOUTHERN KLIPRIVER STREET, PROCEED AND ENTER STEELDALE TAXI RANK, DROP OFF AND LOAD,

RETURN USING SAME ROUTE

7.1.1.5. BARAGWANATH MAIN TAXI RANK (JOHANNESBURG) (Origin), JOHANNESBURG NOORD STREET TEMPORARY ALLOCATED TAXI RANK (Destination) - GPCOJ(BCTOA)0604(1001GE1001ND00056447)FROM BARAGWANATH TAXI RANK, LOAD, TURN LEFT INTO OLD POTCHEFSTROOM ROAD, TURN LEFT INTO N1 NORTH, PROCEED AND JOIN N12 EAST, PROCEED AND TURN LEFT INTO XAVIER STREET, PROCEED STRAIGHT INTO CROWNWOOD ROAD, TURN RIGHT INTO NORTHAN PARK HIGHWAY ROAD, PROCEED STRAIGHT INTO ALAMEIN ROAD, TURN LEFT INTO LANDSBOROUGH STREET, TURN RIGHT INTO BOOYSENS ROAD, PROCEED STRAIGHT INTO SAUER STREET, TURN RIGHT INTO BREE STREET, TURN LEFT INTO TWIST STREET, TURN LEFT INTO PLEIN STREET, TURN RIGHT INTO WANDERERS STREET, PROCEED AND ENTER RANK AT CNR WANDERERS AND NOORD STREETS.

RETURN ROUTE:

FROM NOORD STREET TAXI RANK, LOAD, TURN RIGHT INTO TWIST STREET, TURN LEFT INTO WOLMARANS STREET, PROCEED STRAIGHT INTO VILJOEN STREET, PROCEED STRAIGHT INTO SMIT STREET, TURN RIGHT INTO M1 SOUTH, PROCEED AND OFFRAMP RIGHT INTO CROWNWOOD ROAD, TURN LEFT INTO ALWEN ROAD, PROCEED ON ALWEN ROAD AND TURN LEFT INTOSHAKESPEAR AVENUE, PROCEED STRAIGHT INTO SWARTGOUD STREET, TURN RIGHT INTO FAAN STREET, TURN LEFT INTOBERRYMEAD AVENUE, TURN RIGHT INTO CALANBRIA DRIVE, TURN RIGHT INTO BEAUVAL AVENUE, TURN RIGHT INTO RIVERSIDE DRIVE, TURN RIGHT INTO ORMONDE DRIVE, TURN RIGHT INTO COLOMBINE AVENUE, PROCEED STRAIGHT INTO POTCHEFSTROOM ROAD, PROCEED AND TURN LEFT INTO BARAGWANATH TAXI RANK, DRO OFF AND LOAD.

7.1.1.6. BARAGWANATH MAIN TAXI RANK (JOHANNESBURG) (Origin), PALM SPRINGS TAXI RANK (Destination) -GPCOJ(BCTOA)0605(1001GE1001YO10056448)FROM BARAGWANATH TAXI RANK, LOAD, TURN RIGHT INTO POTCHEFSTROOM ROAD, TURN LEFT INTO DYNAMO STREET, PROCEED STRAIGHT INTO EAST STREET, TURN RIGHT INTO GOLDEN HIGHWAY (R553), TURN LEFT INTO CHESTNUT ROAD, TURN LEFT INTO PALM ROAD, TURN RIGHT INTO FALCON ROAD, TURN LEFT INTO EAGLE ROAD, TURN RIGHT INTO R551, TURN LEFT INTO TWAYI STREET, PROCEED STRAIGHT INTO ANGOMA STREET, TURN RIGHT INTO SECOND STREET, TURN LEFT INTO THIRD STREET, PROCEED STRAIGHT INTO FORTH STREET, TURN LEFT INTO FIRST STREET, TURN LEFT INTO ST. PATRIC STREET, PROCEED STRAIGHT INTO R551, TURN LEFT INTO FALCON ROAD, PROCEED AND ENTER PALM SPRINGS TAXI RANK (CNR FALCON AND R551)

RETURN ROUTE:

FROM PALM SPRINGS TAXI RANK, TURN RIGHT INTO GOLDEN HIGHWAY, PROCEED AND TURN LEFT INTO EAST STREET, PROCEED STRAIGHT INTO DYNAMO STREET, TURN RIGHT INTO POTCHEFSTROOM MAIN ROAD, PROCEED AND TURN LEFT INTO BARAGWANATH TAXI RANK. DROP OFF AND LOAD.

7.1.1.7. BARAGWANATH MAIN TAXI RANK (JOHANNESBURG) (Origin), SOUTHGATE MALL TAXI RANK (Destination) -GPCOJ(BCTOA)0606(1001GE1001YK00056449)FROM BARAGWANATH TAXI RANK, LOAD TURN LEFT INTO POTCHEFSTROOM ROAD, TURN LEFT INTO AERODROME ROAD, TURN RIGHT INTO SOUTHGATE ROAD, TURN RIGHT INTO SECOND AVENUE, TURN LEFT INTO SOUTHGATE ROAD, PROCEED STRAIGHT INTO SOUTHGATE MALL TAXI RANK. DROP OFF AND LOAD.

RETURN ROUTE:

FROM SOUTHGATE MALL TAXI RANK, LOAD, TURN LEFT INTO RIFLE RANGE ROAD, TURN RIGHT INTO COLUMBINE AVENUE, PROCEED STRAIGHT INTO POTCHEFSTROOM ROAD, PROCEED AND TURN RIGHT INTO BARAGWANATH TAXI RANK. DROP OFF AND LOAD.

7.1.1.8. BARAGWANATH MAIN TAXI RANK (JOHANNESBURG) (Origin), SOUTHGATE MALL TAXI RANK (Destination) -GPCOJ(BCTOA)0606.A1(1001GE1001YK00056450)FROM BARAGWANATH TAXI RANK, LOAD, TURN LEFT INTO POTCHEFSTROOM ROAD, TURN RIGHT INTO DOORNKOP CAMP, PROCEED AND TURN LEFT INTO GOLDEN HIGHWAY, TURN RIGHT INTO COLUMBINE AVENUE, TURGHT RIGHT INTO RIFLE RANGE ROAD, TURN RIGHT INTO SOUTHGATE ROAD, PROCEED AND ENTER SOUTHGATE MALL TAXI RANK, OFFLOAD AND LOAD.

RETURN USING SAME ROUTE

7.1.1.9. BARAGWANATH MAIN TAXI RANK (JOHANNESBURG) (Origin), GERMISTON RACE COURSE (Destination) -GPCOJ(BCTOA)0607(1001GE1001YP10056451)FROM BARAGWANATH TAXI RANK, LOAD, TURN LEFT INTO OLD POTCHEFSTROOM ROAD, TURN LEFT AND ONRAMP ONTO N1 NORTH PROCEED INTO N12, PROCEED STRAIGHT WITH N12 AND TURN LEFT INTO R59 OFFRAMP, TURN RIGHT INTO SOUTHRAND ROAD, PROCEED STRAIGHT INTO RAND AIRPORT ROAD, PROCEED AND ENTER GERMISTON TAXI RANK (CNR RAND AIRPORT ROAD AND RUSSEL ROAD). DROP OFF AND LOAD

RETURN USING SAME ROUTE UNTIL N12, FROM N12 PROCEED AND JOIN N1 SOUTH, PROCEED AND JOIN SOWETO HIGHWAY, PROCEED AND TURN LEFT INTO IMMINK DRIVE, TURN LEFT INTO OLD POTCHEFSTROOM ROAD, PROCEED AND TURN RIGHT INTO BARAGWANATH TAXI RANK. DROP OFF AND LOAD.

7.1.1.1 BARAGWANATH MAIN TAXI RANK (JOHANNESBURG) (Origin), MARABASTAD MAIN TAXI RANK (Destination) -GPCOJ(BCTOA)0608(1001GE1001IF10056452)FROM BARAGWANATH TAXI RANK, LOAD, TURN LEFT INTO OLD POTCHEFSTROOM ROAD, TURN LEFT INTO ZIWAYO STREET, TURN RIGHT INTO SMAEL STREET, PROCEED AND TURN LEFT INTO MARTHINUS SMUTS DRIVE, TURN RIGHT INTO BEN NAUDE STREET, TURN LEFT INTO N1 NORTH, PROCEED INTO BEN SCHOEMAN FREEWAY, PROCEED INTO POTGIETER STREET, TURN LEFT INTO VISAGIE STREET, TURN LEFT INTO DF MALAN DRIVE, PROCEED AND TURN RIGHT INTO BOOM STREET, PROCEED AND ENTER MARABASTAD TAXI RANK (CNR BOOM AND JERUSALEM STREET), DROP OFF AND LOAD.

RETURN:

FROM MARABASTAD TAXI RANK, LOAD TURN RIGHT INTO BLOED STREET, TURN LEFT INTO DF MALAN DRIVE, PROCEED WITH DF MALAN DRIVE AND TURN LEFT INTO SKINNER STREET, TURN RIGHT INTO SCHUBAART STREET, TURN LEFT INTO POTGIETER STREET, PROCEED INTO BEN SCHOEMAN FREEWAY, PROCEED INTO N1 SOUTH, PROCEED AND TURN RIGHT INTO N1 WESTERN BYPASS ON RAMP, PROCEED INTO N1 SOUTH, PROCEED INTO FOURTEENTH AVENUE OFFRAMP, PROCEED INTO N1 SOUTH, PROCEED INTO N12 FREEWAY, PROCEED INTO FOURTEENTH AVENUE OFFRAMP, PROCEED INTO N1 SOUTH, PROCEED INTO N12 FREEWAY, PROCEED INTO RAND SHOW ROAD, TURN RIGHT INTO BEN NAUDE STREET, TURN LEFT INTO MARTHINUS, TURN RIGHT INTO ZIWAYO STREET, PROCEED INTO SMAEL STREET, TURN LEFT INTO ZIWAYO STREET, TURN RIGHT INTO OLD POTCHEFSTROOM ROAD, PROCEED AND TURN RIGHT INTO BARAGWANATH TAXI

RANK, OFFLOAD AND LOAD.

7.1.1.1 BARAGWANATH MAIN TAXI RANK (JOHANNESBURG) (Origin), AEROTON TEMPORARY ALLOCATED TAXI RANK (Destination) - GPCOJ(BCTOA)0609(1001GE1001YQ00056454)FROM BARAGWANATH TAXI RANK, LOAD, TURN LEFT INTO OLD POTCHEFSTROOM ROAD, TURN LEFT INTO AERODROME ROAD, TURN RIGHT INTO ADCOCK INGRAM ROAD, TURN RIGHT INTO SABAX ROAD, TURN LEFT INTO AERODROME ROAD, TURN RIGHT INTO OLD POTCHESTROOM ROAD, PROCEED INTO TEMPORARY RANK. (CNR OLD POTCHEFSTROOM AND SABAX STREET)

RETURN USING SAME ROUTE

7.1.1.1 BARAGWANATH MAIN TAXI RANK (JOHANNESBURG) (Origin), JOHANNESBURG METRO MALL TAXI RANK (Destination) - GPCOJ(BCTOA)0610(1001GE1001RW00056456)FORM BARAGWANATH TAXI RANK, LOAD, TURN LEFT INTO OLD POTCHEFSTROOM ROAD, PROCEED AND TURN LEFT INTO N1 ONRAMP, PROCEED INTO N12, PROCEED INTO M1 NORTH, PROCEED LEFT INTO XAVIER ROAD, TURN RIGHT INTO CROWNWOOD ROAD, TURN LEFT INTO BENTLEY STREET, TURN LEFT INTO BENJAMIN STREET, TURN RIGHT INTO KIMBERLEY MANOR, PROCEED INTO KIMBERLY STREET, TURN RIGHT INTO ALAMEIN STREET. TURN LEFT INTO LANDSBOROUGH ROAD, TURN RIGHT INTO BOOYSENS ROAD, PROCEED INTO SAUER STREET, PROCEED AND ENTER JOHANNESBURG METRO MALL TAXI RANK (CNR SAUER AND PIM STREET), OFFLOAD AND LOAD.

RETURN ROUTE:

FROM JHB METRO MALL TAXI RANK, LOAD, TURN RIGHT INTO PIM STREET, PROCEED AND TURN RIGHT INTO SIMMONDS STREET, TURN RIGHT INTO WEBBER STREET, TURN LEFT INTO BOOYSENS STREET, TURN LEFT INTO BEAUMONT STREET, TURN RIGHT INTO WEBB STREET, PROCEED INTO ALAMEIN STREET, PROCEED INTO NORTHERN PARKWAY ROAD, TURN LEFT INTO CROWNWOOD ROAD, TURN RIGHT INTO RING ROAD, TURN RIGHT INTO BANGOR ROAD, TURN LEFT INTO KIMBERLEY ROAD, PROCEED INTO LONGFELLOW STREET, PROCEED INTO KEATS STREET, PROCEED INTO ALAMEIN STREET, NO SOUTHGATE ROAD, TURN LEFT INTO AERODROME ROAD, TURN RIGHT INTO SOUTHGATE ROAD, TURN LEFT INTO AERODROME ROAD, TURN RIGHT INTO OLD POTCHEFSTROOM ROAD, PROCEED AND TURN RIGHT INTO BARAGWANATH TAXI RANK, DROP OFF AND LOAD.

ALTERNATIVE RETURN ROUTE:

FROM JHB METRO MALL TAXI RANK, LOAD, TURN LEFT INTO PIM STREET, PROCEED AND TURN LEFT INTO WEST STREET, PROCEED INTO USSHER STREET, TURN RIGHT INTO TRUMP STREET, TURN LEFT INTO WESTEX STREET, PROCEED INTO EBBER STREET, PROCEED INTO EARP STREET, TURN RIGHT INTO OPHIR-BOOYSEN ROAD, TURN LEFT INTO MENTZ STREET, TURN RIGHT INTO BOOYSENS ROAD, PROCEED INTO KIMBERLEY ROAD, PROCEED AND TURN LEFT INTO M1 SOUTH ONRAMP, PROCEED INTO N12 SOUTH (WEST), PROCEED INTO N1, PROCEED AND TURN LEFT INTO SOWETO HIGHWAY, TURN LEFT INTO IMMINK DRIVE, PROCEED INTO BARAGWANATH TAXI RANK.

7.1.1.1 BARAGWANATH MAIN TAXI RANK (JOHANNESBURG) (Origin), BRAAMFONTEIN INFORMAL TAXI RANK (Destination) - GPCOJ(BCTOA)0611(1001GE1001YL00056457)FROM BARAGWANANTH TAXI RANK, LOAD, TURN LEFT INTO OLD POTCHEFSTROOM ROAD, TURN LEFT INTO GOLDEN HIGHWAY, PROCEED INTO M1 NORTH, PROCEED AND TURN LEFT INTO SMIT STREET, TURN LEFT INTO EENDRACHT STREET, TURN RIGHT INTO JORISSEN STREET, TURN LEFT INTO SIMMONDS STEET, TURN LEFT INTO STIEMENS STREET, PROCEED TO TAXI RANK (CNR DE BEERS AND STIMENS STREET)

RETURN USING SAME ROUTE

7.1.1.1 BARAGWANATH MAIN TAXI RANK (JOHANNESBURG) (Origin), BRAAMFONTEIN INFORMAL TAXI RANK (Destination) - GPCOJ(BCTOA)0611.A1(1001GE1001YL00056459)FROM BARAGWANANTH TAXI RANK, LOAD, TURN LEFT INTO OLD POTCHEFSTROOM ROAD, TURN LEFT INTO GOLDEN HIGHWAY, PROCEED INTO M1, TURN LEFT INTO XAVIER ROAD, TURN RIGHT INTO MAIN REEF ROAD, PROCEED AND TURN LEFT INTO M2 FREEWAY EAST, PROCEED INTO M1 NORTH PROCEED AND TURN LEFT INTO SMIT STREET, TURN LEFT INTO EENDRACHT STREET, TURN RIGHT INTO JORISSEN STREET, TURN LEFT INTO SIMMONDS STEET, TURN LEFT INTO STIEMENS STREET, PROCEED TO TAXI RANK (CNR DE BEERS AND STIMENS STREET)

RETURN:

FROM BRAAMFONTEIN TAXI RANK, LOAD, TURN RIGHT INTO DE KORTE STREET, TURN LEFT INTO HENRI STREET, TURN RIGHT INTO SMIT STREET, TURN RIGHT INTO M1 SOUTH ONRAMP, PROCEED WITH M1 AND TURN LEFT INTO CROWNWOOD ROAD, TURN RIGHT INTO M1 FREEWAY, PROCEED INTO N12 SOUTH, PROCEED AND TURN LEFT INTO OLD POTCHEFSTROOM ROAD, PROCEED AND ENTER BARAGWANANTH TAXI RANK. DROP OFF AND LOAD.

ALTERNATIVE RETURN: FROM CNR STIEMENS AND DE BEER STREET, LOAD, TURN LEFT INTO AMERSHOF STREET, TURN RIGHT INTO

JAN SMUTS, PROCEED AND TURN LEFT INTO EMPIRE ROAD, ONRAMP INTO M1 SOUTH, PROCEED AND OFFRAMP INTO GOLDEN HIGHWAY, TURN LEFT INTO NASREC ROAD, TURN RIGHT INTO RIFLE RANGE ROAD, PROCEED AND TURN RIGHT INTO COLUMBINE ROAD, PROCEED INTO OLD POTCHESTOOM ROAD, TURN RIGHT INTO BARA TAXI RANK, OFFLOAD AND LOAD.

7.1.1.1 SOUTHGATE SHOPPING CENTER TAXI RANK (Origin), DIEPKLOOF TAXI RANK (Destination) -GPCOJ(BCTOA)0612(1001GE1001YM00056460)FROM SOUTHGATE MALL TAXI RANK, LOAD, TURN RIGHT INTO RIFLE RANGE ROAD, TURN LEFT INTO NASREC ROAD, TURN LEFT INTO RAND SHOW ROAD, PROCEED INTO BEN NAUDE STREET, TURN RIGHT INTO MARTHINUS SMUTS DRIVE, TURN LEFT INTO EBEN CUYLER DRIVE, IMMINK DRIVE, TURN LEFT INTO BEN NAUDE STREET, PROCEED DIEPKLOOF TAXI RANK (CNR BEN NAUDE AND MERTHINUS SMUTS DRIVE), DROP OFF AND LOAD.

RETURN USING SAME ROUTE

7.1.1.1 SOUTHGATE SHOPPING CENTER TAXI RANK (Origin), DIEPKLOOF TAXI RANK (Destination) -GPCOJ(BCTOA)0612.A1 (1001GE1001YM00056462) FROM SOUTHGATE MALL TAXI RANK, LOAD, TURN LEFT INTO SOUTHGATE ROAD, TURN RIGHT INTO AERODROME ROAD, TURN LEFT INTO RAND SHOW ROAD, PROCEED INTO BEN NAUDE STREET, TURN RIGHT INTO MARTHINUS SMUTS DRIVE, TURN LEFT INTO EBEN CUYLER DRIVE, TURN LEFT INTO IMMINK DRIVE, TURN LEFT INTO BEN NAUDE STREET, PROCEED DIEPKLOOF TAXI RANK (CNR BEN NAUDE AND MERTHINUS SMUTS DRIVE), DROP OFF AND LOAD

RETURN USING SAME ROUTE

7.1.1.1 DIEPKLOOF TAXI RANK (Origin), JOHANNESBURG JACK MINCER TAXI RANK (Destination) -GPCOJ(BCTOA)0613(1001GE1000FH00056464)FROM DIEPKLOOF EXTENSION TAXI RANK, LOAD, PROCEED INTO BEN NAUDE STREET, PROCEED INTO RAND SHOW ROAD, TURN LEFT INTO NASREC ROAD, TURN LEFT INTO BOOYSENS RESERVE ROAD, PROCEED INTO FIFTH STREET, PROCEED AND TURN LEFT INTO MENTZ STREET, TURN RIGHT INTO OPHIR-BOOYSENS ROAD, TURN LEFT INTO OPHIR ROAD, PROCEED INTO KIMBERLEY-BOOYSEN ROAD, PROCEED INTO EARP STREET, PROCEED INTO WEBBER STREET, PROCEED INTO WESTEX STREET, TURN RIGHT INTO TRUMP STREET, TURN LEFT INTO NTEMI PILISO STREET, TURN RIGHT INTO BREE STREET, TURN LEFT INTO TWIST STREET, PROCEED AND ENTER JHB NOORD STREET TAXI RANK

(JACK MINCER TAXI RANK), DROP OFF AND LOAD.

RETURN:

FROM JOHANNESBURG JACK MINCER TAXI RANK, LOAD, TURN LEFT INTO WOLMARANS STREET, PROCEED INTO VILJOEN STREET, PROCEED INTO SMIT STREET, TURN RIGHT INTO M1 SOUTH, PROCCED INTO N12 FREEWAY, PROCEED AND TURN RIGHT INTO GOLDEN HIGHWAY, TURN RIGHT INTO ADCOCK INGRAM ROAD, TURN LEFT INTO NASREC ROAD, TURN LEFT INTO RAND SHOW ROAD, PROCEED INTO BEN NAUDE STREET, PROCCED AND ENTER DIEPKLOOF EXTENSION TAXI RANK (CNR BEN NAUDE AND MARTHUNUS SMUTS DRIVE), DROP OFF AND LOAD.

7.1.1.1 DIEPKLOOF TAXI RANK (Origin), JOHANNESBURG JACK MINCER TAXI RANK (Destination) -

GPCOJ(BCTOA)0613.A1(1001GE1000FH00056466)FROM DIEPKLOOF EXTENSION TAXI RANK, LOAD, PROCEED INTO MARTHINUS SMUTS DRIVE, TURN RIGHT INTO SMAEL STREET, TURN LEFT INTO ZIWAYO STREET, TURN LEFT INTO OLD POTCHEFSTROOM ROAD, TURN LEFT INTO N1 ONRAMP, PROCEED INTO N12, PROCEED INTO M1 NORTH, PROCEED INTO BOOYSENS OFFRAMP, PROCEED INTO BOOYSENS ROAD, PROCEED INTO SAUER STREET, TURN RIGHT INTO BREE STREET, TURN LEFT INTO TWIST STREET, PROCEED AND ENTER JHB NOORD STREET TAXI RANK

(JACK MINCER TAXI RANK), DROP OFF AND LOAD.

RETURN:

FROM JOHANNESBURG JACK MINCER TAXI RANK, LOAD, TURN RIGHT INTO DE VILLIERS STREET, TURN RIGHT INTO CLAIM STREET, PROCEED INTO MOOI STREET, TURN RIGHT INTO JEPPE STREET, TURN LEFT INTO SIMMONDS STREET, TURN RIGHT INTO WEBBER STREET, TURN LEFT INTO BOOYSENS ROAD, TURN LEFT INTO KLIRIVIER ROAD, TURN LEFT INTO WEBB STREET, PROCEED INTO ALAMEIN STREET, PROCEED INTO NORTHWAY PARK ROAD, TURN LEFT INTO DORADO AVENUE, PROCEED INTO ALAMEIN WEST STREET, TURN LEFT INTO SHAKESPEARE AVENUE, TURN RIGHT INTO RIFLE RANGE ROAD, TURN RIGHT INTO NASREC ROAD, TURN LEFT INTO RAND SHOW ROAD, PROCEED INTO BEN NAUDE STREET, PROCEED ANTER DIEPKLOOF EXTENSION TAXI RANK (CNR BEN NAUDE AND MARTHUNUS SMUTS DRIVE), DROP OFF AND LOAD.

7.1.1.1 BARAGWANATH MAIN TAXI RANK (JOHANNESBURG) (Origin), ALBERTON PICK 'N PAY SHOPPING CENTRE (Destination) - GPCOJ(BCTOA)0614(1001GE1001YR10056468)FROM BARAGWANANTH TAXI RANK, LOAD, TURN LEFT INTO OLD POTCHEFSTROOM ROAD, TURN LEFT INTO N1 ONRAMP, PROCEED INTO N12, PROCEED AND TURN LEFT INTO VOORTREKKER ROAD, TURN LEFT INTO SAINT AUSTELL STREET, PROCEED INTO RING

EAST ROAD, TURN LEFT INTO VOORTREKKER ROAD, PROCEED INTO HEIDELBERG ROAD, TURN RIGHT INTO ASCOT ROAD, PROCEED TO ALBERTON PICK N' PAY, DROP OFF AND LOAD.

RETURN USING SAME ROUTE

7.1.1.2 BARAGWANATH MAIN TAXI RANK (JOHANNESBURG) (Origin), ALBERTON PICK 'N PAY SHOPPING CENTRE (Destination) - GPCOJ(BCTOA)0614.A1(1000851001YR10056469)
FROM BARAGWANANTH TAXI RANK, LOAD, TURN LEFT INTO OLD POTCHEFSTROOM ROAD, TURN LEFT INTO N1 ONRAMP, PROCEED INTO N12, PROCEED AND TURN LEFT INTO R59, PROCEED AND TURN RIGHT INTO SOUTH RAND ROAD, TURN RIGHT INTO HEIDELBERG ROAD, PROCEED AND TURN LEFT INTO VOORTREKKER ROAD, TURN LEFT INTO SAINT AUSTELL STREET, PROCEE INTO RING EAST ROAD, TURN LEFT INTO VOORTREKKER ROAD, PROCEED INTO HEIDELBERG ROAD, TURN RIGHT INTO ASCOT ROAD, PROCEED TO ALBERTON PICK N' PAY, DROP OFF AND LOAD

RETURN USING SAME ROUTE

7.1.1.2 Orlando East (Diepkloof / Meadowlands) (Origin), JOHANNESBURG JACK MINCER TAXI RANK (Destination) -GPCOJ(BCTOA)0615(1001GE1001YI00056470)FROM ORLANDO EAST WHITE CHURCH TAXI RANK, LOAD, PROCEED INTO SOFASONKE STREET, PROCEED INTO MASUPHA STREET, TURN LEFT INTO MASAKA STREET, PROCEED AND TURN RIGHT INTO SOFASONKE STREET, TURN RIGHT INTO SENAOANE STREET, PROCEED INTO NKOM'IYAHLABA STREET, TURN LEFT INTO SENAOANE STREET, TURN LEFT INTO MOSHOESHOE STREET, TURN RIGHT INTO SOWETO HIGHWAY, PROCEED INTO OPHIR- BOOYSENS STREET, PROCEED INTO KIMBERLEY-BOOYSENS, PROCEED INTO EARP STREET, PROCEED INTO WEBBER STREET, PROCEED INTO WESTEX STREET, TURN RIGHT INTO TRUMP STREET, PROCEED INTO WEST STREET, TURN RIGHT INTO BREE STREET, TURN LEFT INTO TWIST STREET, PROCEED INTO JACK MINCER TAXI RANK, DROP OFF AND LOAD.

RETURN:

FROM JOHANNESBURG JACK MINCER TAXI RANK, LOAD, PROCEED INTO TWIST STREET, TURN RIGHT INTO DE VILLIERS STREET, TURN RIGHT INTO CLAIM STREET, PROCEED INTO MOOI STREET, TURN RIGHT INTO JEPPE STREET, TURN LEFT INTO WEST STREET, PROCEED INTO USSHER STREET, TURN RIGHT INTO TRUMP STREET, TURN LEFT INTO WESTEX STREET, PROCEED INTO WEBBER STREET, PROCEED INTO EARP STREET, TURN RIGHT INTO OPHIR BOOYSES STREET, PROCEED INTO SOWETO HIGHWAY, TURN LEFT INTO MOSHOESHOE STREET, TURN RIGHT INTO SENAOANE STREET, TURN RIGHT INTO NKOM'IYAHLABA STREET, PROCEED INTO SENAOANE STREET, TURN LEFT INTO SOFASONKE STREET, TURN LEFT INTO MOSAKA STREET, TURN RIGHT INTO MASUPHA STREET, TURN LEFT INTO SOFASONKE STREET, PROCEED INTO ORLANDO TAXI RANK, DROP OFF AND LOAD.

7.1.1.2 Orlando East (Diepkloof / Meadowlands) (Origin), JOHANNESBURG JACK MINCER TAXI RANK (Destination) -GPCOJ(BCTOA)0615.A2(1001GE1001YI00056472)FROM ORLANDO TAXI RANK, LOAD, PROCEED INTO MASUPHA STREET, PROCEED INTO BEN NAUDE STREET, PROCEED INTO RAND SHOW ROAD, TURN RIGHT INTO AERODROME ROAD, TURN LEFT INTO ADCOCK INGRAM ROAD, PROCEED INTO M1 NORTH, PROCEED ON M1 AND TURN LEFT INTO CROWNWOOD ROAD, TURN RIGHT INTO NORTHEN PARKWAY STREET, PROCEED INTO ALAMEIN ROAD, TURN LEFT INTO LANDSBOROUGH STREET, TURN RIGHT INTO BOOYSENS ROAD, PROCEED INTO SAUER STREET, TURN RIGHT INTO BREE STREET, TURN LEFT INTO TWIST STREET, PROCEED AND ENTER JACK MINCER TAXI RANK. DROP OFF AND LOAD

RETURN:

FROM JACK MINCER TAXI RANK, LOAD, PROCEED INTO TWIST STREET, TURN LEFT INTO WOLMARANS STREET, PROCEED INTO VILJOEN STREET, PROCEED INTO SMIT STREET, TURN RIGHT INTO M1 SOUTH FREEWAY, PROCEED AND TURN RIGHT INTO NASREC ROAD, TURN LEFT INTO RAND SHOW ROAD, PROCEED INTO BEN NAUDE STREET, PROCEED INTO MASUPHA STREET, PROCEED AND ENTER ORLANDO EAST WHITE CHURCH TAXI RANK.

7.1.1.2 BARAGWANATH MAIN TAXI RANK (JOHANNESBURG) (Origin), NATURENA TAXI RANK (Destination) -GPCOJ(BCTOA)0616(1001GE1001YS00056473)FROM BARAGWANATH TAXI RANK, LOAD, TURN LEFT INTO OLD POTCHEFSTROOM ROAD, TURN RIGHT INTO GOLDEN HIGHWAY, TURN LEFT INTO MAIN ROAD, TURN RIGHT INTO FLORA STREET, TURN RIGHT INTO JAN DE NECKER AVENUE, TURN LEFT INTO MALTA ROAD, TURN RIGHT INTO HEFER STREET, TURN LEFT INTO NICOL AVENUE, TURN RIGHT INTO HEFER STREET, PROCEED AND ENTER NATURENA JOHANNEBSURG PRISON TAXI RANK, DROP OFF AND LOAD. RETURN USING SAME ROUTE:

7.1.1.2 BARAGWANATH MAIN TAXI RANK (JOHANNESBURG) (Origin), NATURENA TAXI RANK (Destination) -GPCOJ(BCTOA)0616.A1(1001GE1001YS00056474)FROM BARAGWANATH TAXI RANK, LOAD, TURN LEFT INTO OLD POTCHEFSTROOM ROAD, TURN RIGHT INTO GOLDEN HIGHWAY, TURN LEFT INTO MAIN ROAD, TURN RIGHT INTO FLORA STREET, TURN RIGHT INTOJ AN DE NECKER AVENUE, TURN LEFT INTO MALTA ROAD, TURN LEFT INTO NATUUR AVENUE, TURN RIGHT INTO VESTING LINK, PROCEED INTO NATURENA TAXI RANK. DROP OFF AND LOAD.

RETURN USING SAME ROUTE:

7.1.1.2 DIEPKLOOF TAXI RANK (Origin), BRAAMFONTEIN TAXI RANK (Destination) -

GPCOJ(BCTOA)0617(1001GĚ1001YL00056475)FROM DIEPKLOOF EXTENSION TAXI RANK, LOAD, PROCEED INTO BEN NAUDE STREET, PROCEED INTO RAND SHOW ROAD, TURN RIGHT INTO AERODROME ROAD, TURN LEFT INTO ADCOCK INGRAM ROAD, TURNLEFT INTO M1 NORTH FREEWAY, PROCEED INTO M2 FREEWAY, PROCEED INTO M1 NORTH PROCEED AND TURN LEFT INTO SMIT STREET, TURN LEFT INTO EENDRACHT STREET, TURN RIGHT INTO JORISSEN STREET, PROCEED TO BRAAMFONTEIN TAXI RANK, (CNR JORISSEN AND DE BEER STREET.)

RETURN:

FROM BRAAMFONTEIN TAXI RANK, LOAD, PROCEED INTO DE BEER STREET, TURN RIGHT INTO DE KORTE STREET, TURN LEFT INTO HENRI STREET, TURN RIGHT INTO SMIT STREET, TURN RIGHT INTO M1 SOUTH ONRAMP, PROCEED WITH M1 AND TURN RIGHT INTO NASREC ROAD, TURN LEFT INTO ADCOCK INGRAM ROAD, TURN RIGHT INTO AERODROME ROAD, TURN LEFT INTO RAND SHOW ROAD, PROCEED INTO BEN NAUDE STREET, PROCEED AND ENTER DIEPKLOOF EXT. TAXI RANK (CNR BEN NAUDE AND MARTHINUS SMUTS STREET), DROP OFF AND LOAD.

7.1.1.2 DIEPKLOOF TAXI RANK (Origin), BRAAMFONTEIN TAXI RANK (Destination) -

GPCOJ(BCTOA)0617.A1(1001YM1001YL00056476)FROM DIEPKLOOF EXTENSION TAXI RANK, LOAD, PROCEED INTO BEN NAUDE STREET, PROCEED INTO RAND SHOW ROAD, TURN RIGHT INTO NASREC ROAD, TURN LEFT INTO M1 NORTH FREEWAY, PROCEED INTO M2 FREEWAY, PROCEED INTO M1 NORTH PROCEED AND TURN LEFT INTO SMIT STREET, TURN LEFT INTO STATION STREET, TURN RIGHT INTO SMIT SERVICE ROAD, TURN LEFT INTO BERTHA ROAD, TURN RIGHT INTO JUTA STREET, TURN LEFT INTO DE BEER STREET, PROCEED TO BRAAMFONTEIN TAXI RANK, (CNR JORISSEN AND DE BEER STREET), DROP OFF AND LOAD.

RETURN:

FROM BRAAMFONTEIN TAXI RANK, LOAD, PROCEED INTO DE BEER STREET, TURN RIGHT INTO DE KORTE STREET, TURN LEFT INTO HENRI STREET, TURN RIGHT INTO SMIT STREET, TURN RIGHT INTO M1 SOUTH ONRAMP, PROCEED WITH M1 AND TURN RIGHT INTO NASREC ROAD, TURN LEFT INTO ADCOCK INGRAM ROAD, TURN RIGHT INTO AERODROME ROAD, TURN LEFT INTO RAND SHOW ROAD, PROCEED INTO BEN NAUDE STREET, PROCEED AND ENTER DIEPKLOOF EXT. TAXI RANK (CNR BEN NAUDE AND MARTHINUS SMUTS STREET), DROP OFF AND LOAD.

7.1.1.2 BARAGWANATH MAIN TAXI RANK (JOHANNESBURG) (Origin), THE GLEN MALL TAXI RANK (Destination) -GPCOJ(BCTOA)0618(1001GE1001YT00056477)FROM BARAGWANATH TAXI RANK, LOAD, TURN LEFT INTO OLD POTCHEFSTROOM ROAD, PROCEED INTO COLUMBINE AVENUE, TURN LEFT INTO RIFLE RANGE ROAD, PROCEED AND TURN RIGHT INTO XAVIER STREET, TURN LEFT INTO N12 EAST, PROCEED AND TURN LEFT INTO COMARO STREET, TURN LEFT INTO BOUNDARY LANE, PROCEED INTO ORPEN ROAD, PROCEED TO THE GLEN MALL TAXI RANK, DROP OFF AND LOAD.

RETURN ROUTE:

FROM THE GLEN MALL TAXI RANK, LOAD, PROCEED INTO BOUNDARY ROAD, PROCEED INTO ORPEN ROAD, PROCEED INTO AMANDA STREET, TURN LEFT INTO RIFLE RANGE ROAD, TURN RIGHT INTO COLUMBINE ROAD, PROCEED INTO OLD POTCHEFSTROOM ROAD, PROCEED AND TURN RIGHT INTO BARAGWANATH TAXI RANK. DROP OFF AND LOAD.

7.1.1.2 BARAGWANATH MAIN TAXI RANK (JOHANNESBURG) (Origin), THE GLEN MALL TAXI RANK (Destination) -GPCOJ(BCTOA)0618.A1(1001GE1001YT00056478)FROM BARAGWANATH TAXI RANK, LOAD, TURN LEFT INTO OLD POTCHEFSTROOM ROAD, TURN LEFT INTO N12 EAST, PROCEED AND TURN LEFT INTO COMARO STREET, TURN LEFT INTO BOUNDARY LANE, PROCEED INTO ORPEN ROAD, PROCEED TO THE GLEN MALL TAXI RANK, DROP OFF AND LOAD.

RETURN USING SAME ROUTE

7.1.1.2 BARAGWANATH MAIN TAXI RANK (JOHANNESBURG) (Origin), EVATON MASENKENG TAXI RANK (Destination) -GPCOJ(BCTOA)0619(1001GE1001YU10056479)FROM BARAGWANATH TAXI RANK , LOAD, TURN RIGHT INTO OLD POTCHEFSTROOM ROAD, TURN LEFT INTO DYNAMO STREET, PROCEED INTO MATHEWS STREET,PROCEED INTO SHERFIELD ROAD, PROCEED AND TURN LEFT INTO UNION AVENUE, TURN RIGHT INTO GOLDEN HIGHWAY, PROCEED AND TURN LEFT INTO EASTON ROAD, TURN RIGHT INTO LOMBARD MBATHA STREET, TURN LEFT INTO ADAMS ROAD, TURN RIGHT INTO TOGO, PROCEED INTO BHENGU STREET, TURN RIGHT INTO SEBE STREET, PROCEED TO EVATON MASENKENG TAXI RANK, (CNR SEBE AND VILAKAZI STREET)

RETURN ROUTE

FROM EVATON MASENKENG TAXI RANK, LOAD, PROCEED INTO VILAKAZI STREET, TURN RIGHT INTO SELBOURNE STREE, PROCEED INTO HEATH STREET, TURN LEFT INTO OLD GOLDEN HIGHWAY, TURN LEFT INTO UNION, TURN RIGHT INTO MAKAY ROAD, TURN LEFT INTO DONA ROAD, TURN RIGHT INTO STIRLING ROAD, TURN LEFT INTO EASTON ROAD, TURN RIGHT INTO GOLDEN HIGHWAY (R553), PROCEED AND TURN LEFT INTO EASTON STREET, TURN RIGHT INTO DYNAMO STREET, TURN RIGHT INTO OLD POTCHEFSTROOM ROAD, PROCEED AND TURN LEFT INTO BARAGWANATH TAXI RANK, DROP OFF AND LOAD.

- 7.1.1.3 JOHANNESBURG JACK MINCER TAXI RANK (Origin), MOTSWALEDI BARAGWANATH TAXI RANK (Destination) -GPCOJ(BCTOA)0620(1001KS1001YV00056480)FROM JOHANNESBURG JACK MINCER TAXI RANK, LOAD, PROCEED INTO EDITH CARVELL STREET, TURN LEFT INTO BREE STREET, TURN LEFT INTO TWIST STREET, TURN LEFT INTO WOLMARANS STREET, PROCEED INTO VILJOEN STREET, PROCEED INTO SMIT STREET, TURN RIGHT INTO M1 SOUTH, PROCEED INTO N12 WEST, PROCEED INTO GOLDEN HIGHWAY, TURN RIGHT INTO EAST STREET, PROCEED INTO DYNAMO STREET, PROCEED INTO MOTSWALEDI TAXI RANK, (CNR DYNAMO STREET AND POTCHEFSTROOM ROAD), DROP OFF AND LOAD.
- 7.1.1.3 JOHANNESBURG JACK MINCER TAXI RANK (Origin), MOTSWALEDI BARAGWANATH TAXI RANK (Destination) -GPCOJ(BCTOA)0620.A1(1001KS1001YV00056481)FROM JOHANNESBURG JACK MINCER TAXI RANK, LOAD, PROCEED INTO EDITH CARVELL STREET, TURN LEFT INTO BREE STREET, TURN RIGHT INTO MOOI STREET, TURN RIGHT INTO M2 WEST, PROCEED AND JOIN M1 SOUTH PROCEED AND JOIN N12 WEST, PROCEED AND JOIN GOLDEN HIGHWAY (R553), TURN RIGHT INTO OLD POTCHEFSTROOM ROAD, PROCEED INTO MOTSWALEDI TAXI RANK, (CNR DYNAMO STREET AND POTCHEFSTROOM ROAD), DROP OFF AND LOAD.

RETURN USING SAME ROUTE

7.1.1.3 BARAGWANATH MAIN TAXI RANK (JOHANNESBURG) (Origin), TURFONTEIN RACE COURSE (Destination) -GPCOJ(BCTOA)0621(1001GE1001YW00056482)FROM BARAGWANATH TAXI RANK, LOAD, TURN LEFT INTO OLD POTCHEFSTROOM ROAD, PROCEED INTO COLUMBINE AVENUE, TURN LEFT INTO M1 NORTH, PROCEED AND TURN LEFT INTO BOOYSENS ROAD, TURN RIGHT INTO KLIP RIVIER ROAD, TURN LEFT INTO WEBB STREET, PROCEED INTO TURF CLUB STREET, PROCEED AND ENTER TRUFONTEIN RACE COURSE TAXI RANK, (CNR TURF CLUB STREET AND MAIN STREET)

RETURN USING SAME ROUTE.

7.1.1.3 BARAGWANATH MAIN TAXI RANK (JOHANNESBURG) (Origin), DEVLAND (Destination) -GPCOJ(BCTOA)0622(1001GE1001YX00056483)FROM BARAGWANATH TAXI RANK, LOAD, TURN RIGHT INTO OLD POTCHEFSTROOM ROAD, PROCEED AND TURN LEFT INTO DYNAMO STREET, PROCEED INTO EAST STREET, TURN LEFT INTO AXLE ROAD, TURN RIGHT INTO PROTEA ROAD, TURN RIGHT INTO GIBBS ROAD, PROCEED AND ENTER DEVLAND TAXI RANK, (CNR GIBBS AND EAST ROAD)

RETURN USING THE SAME ROUTE.

7.1.1.3 MOTSWALEDI BARAGWANATH TAXI RANK (Origin), JOHANNESBURG JACK MINCER TAXI RANK (Destination) -GPCOJ(BCTOA)0623(1001YV1001KS00056484)FROM MOTSWALEDI TAXI RANK, LOAD, PROCEED INTO OLD POTCHEFSTROOM ROAD, TURN LEFT INTO DYNAMO STREET, PROCEED INTO EAST STREET, TURN LEFT INTO GOLDEN HIGHWAY, PROCEED AND JOIN M1 NORTH, PROCEED AND TURN LEFT INTO BOOYSENS ROAD OFFRAMP, PROCEED INTO SAUER STREET, TURN RIGHT INTO BREE STREET, TURN LEFT INTO TWIST STREET, PROCEED AND ENTER JOHANNESBURG JACK MINCER TAXI RANK, DROP OFF AND LOAD.

RETURN USING SAME ROUTE

7.1.1.3 BARAGWANATH MAIN TAXI RANK (JOHANNESBURG) (Origin), ORANGE FARM TAXI RANK (Destination) -GPCOJ(BCTOA)0624(1001GE1001YY00056485)FROM BARAGWANATH TAXI RANK, LOAD, TURN RIGHT INTO OLD POTCHEFSTROOM ROAD, TURN LEFT INTO DYNAMO STREET, PROCEED INTO EAST STREET, TURN RIGHT INTO GOLDEN HIGHWAY, TURN LEFT INTO LINK ROAD, LEFT INTO ORANGE FARM TAXI RANK, LOAD AND

OFFLOAD.

RETURN USING SAME ROUTE

7.1.1.3 BARAGWANATH MAIN TAXI RANK (JOHANNESBURG) (Origin), ENNERDALE MAIN TAXI RANK (Main Road & James str) (Destination) - GPCOJ(BCTOA)0602.A1(1001GE10002T00119249)FROM BARAGWANATH TAXI RANK, LOAD, TURN LEFT INTO OLD POTCHEFSTROON ROAD, TURN RIGHT INTO RIGHT INTO GOLDEN HIGHWAY (R553), PROCEED STRAIGHT AND ONRAMP ONTO N1 SOUTH, PROCEED AND PASS TOLL GATE, PROCEED AND TURN LEFT INTO GRASMERE PLAZA OFFRAMP, TURN RIGHT INTO JAMES, PROCEED AND TURN LEFT INTO ENNERDALE TAXI RANK, DROP OFF AND LOAD.

RETURN USING SAME ROUTE

7.1.1.3 BARAGWANATH MAIN TAXI RANK (JOHANNESBURG) (Origin), STEELDALE TAXI RANK (Destination) -GPCOJ(BCTOA)0603.A1(1001GE1001YJ00119250)FROM BARAGWANATH TAXI RANK, LOAD, TURN LEFT INTO POTCHEFSTROOM ROAD, TURN LEFT INTO N1, ONRAMP AND PROCEED AND JOIN N12 EAST, PROCEED ON N12 AND TURN LEFT INTO XAVIER ROAD, TURN RIGHT INTO RIFLE RANGE ROAD, PROCEED STRAIGHT INTO VERONA STREET, TURN LEFT INTO SOUTHERN ROAD, TURN LEFT INTO LINROY STREET, TURN RIGHT KLIPRIVIER STREET, PROCEED AND ENTER STEELDALE TAXI RANK. OFFLOAD AND LOAD.

RETURN USING SAME ROUTE

7.1.1.3 BARAGWANATH MAIN TAXI RANK (JOHANNESBURG) (Origin), JOHANNESBURG NOORD STREET TEMPORARY ALLOCATED TAXI RANK (Destination) - GPCOJ(BCTOA)0604.A1(1001GE1001ND00119251)FROM BARAGWANATH TAXI RANK, LOAD, TURN LEFT INTO OLD POTCHEFSTROOM ROAD, TURN LEFT INTO N1 NORTH, PROCEED AND JOIN N12 EAST, PROCEED AND TURN LEFT INTO XAVIER STREET, PROCEED STRAIGHT INTO CROWNWOOD ROAD, TURN RIGHT INTO NORTHAN PARK HIGHWAY ROAD, PROCEED STRAIGHT INTO ALAMEIN ROAD, TURN LEFT INTO LANDSBOROUGH STREET, PROCEED STRAIGHT, TURN LEFT INTO WEBB STREET, TURN LEFT INTO BEUMONT STREET, ALTERNATIVELY KLIPRIVIER STREET, TURN RIGHT INTO BOOYSENS ROAD, PROCEED STRAIGHT INTO SAUER STREET, TURN RIGHT INTO BREE STREET, TURN LEFT INTO TWIST STREET, TURN LEFT INTO PLEIN STREET, TURN RIGHT INTO BREE STREET, PROCEED AND ENTER RANK AT CNR WANDERERS AND NOORD STREETS.

RETURN ROUTE:

FROM NOORD STREET TAXI RANK, LOAD, TURN RIGHT INTO TWIST STREET, TURN RIGHT INTO MOOI STREET, TURN RIGHT INTO JEPPE STREET, PROCEED TURN RIGHT INTO SIMMONS STREET, TURN RIGHT INTO WEBBER STREET, TURN LEFT INTO BOOYSEN ROAD, PROCEED STRAIGHT, TURN LEFT INTO WEBB STREET, TURN RIGHT INTO CROWNWOOD ROAD, PROCEED INTO SHAKESPEARE STREET, PROCEED INTO NORTHAN PARKWAY, TURN RIGHT INTO RIFLE RANGE ROAD, TURN RIGHT INTO COLOMBINE AVENUE, PROCEED STRAIGHT INTO POTCHEFSTROOM ROAD, PROCEED AND TURN RIGHT INTO BARAGWANATH TAXI RANK. DROP OFF AND LOAD.

7.1.1.3 BARAGWANATH MAIN TAXI RANK (JOHANNESBURG) (Origin), ORANGE FARM TAXI RANK (Destination) -GPCOJ(BCTOA)0624.A1(1001GE1001YY00119252)FROM BARAGWANATH TAXI RANK, LOAD, TURN RIGHT INTO OLD POTCHESTROOM ROAD, TURN LEFT INTO DYNAMO STREET, PROCEED INTO EAST STREET, TURN LEFT INTO GOLDEN HIGHWAY, TURN RIGHT ONRAMP INTO N12 FREEWAY, PROCEED AND TURN LEFT OFFRAMP INTO GRASMERE TOLL PLAZA, TURN LEFT INTO R551, TURN RIGHT INTO GRASMERE ROAD, TURN LEFT INTO GOLDEN HIGHWAY, PROCEED AND TURN LEFT INTO LINK ROAD, TURN LEFT INTO ORANGE FARM TAXI RANK, OFFLOAD AND LOAD.

RETURN USING THE SAME ROUTE

7.1.1.4 BARAGWANATH MAIN TAXI RANK (JOHANNESBURG) (Origin), NEW MARKET RACE COURSE TAXI RANK (Destination) - GPCOJ(BCTOA)0625.A1(1001GE1001YZ00119253)FROM BARAGWANATH TAXI, LOAD, TURN LEFT INTO OLD POTCHEFSTROOM ROAD, PROCEED AND TURN LEFT INTO N1 NORTH, PROCEED INTO N12 EAST,TURN LEFT OFFRAMP INTO VOORTREKKER ROAD, RIGHT INTO RING ROAD, PROCEED INTO WEST HEIDELBURG ROAD, TURN LEFT AND ENTER NEW MARKET RACE COURSE TAXI RANK

RETURN USING THE SAME ROUTE.

- 7.1.1.4 BARAGWANATH HOSPITAL MAIN TAXI RANK (Origin), VAAL RACE COURSE TAXI RANK (Destination) -GPCOJ(BCTOA)0626(1001S31001Z010119281)FROM BARAGWANATH TAXI RANK, LOAD, TURN LEFT INTO OLD POTCHEFSTROOM ROAD, PROCEED INTO COLUMBINE AVENUE, TURN RIGHT INTO M1 SOUTH, PROCEED INTO R82, PROCEED INTO R26, PROCEED INTO OLD JOHANNESBURG ROAD, TURN LEFT INTO DE VILLIERS ROAD, TURN LEFT INTO HETZOG STREET, TURN RIGHT INTO MARIO MILAN ROAD, TURN LEFT INTO VICTORIA ROAD, TURN RIGHT INTO ASCOT STREET, PROCEED STRAIGHT INTO VAAL RACE COURSE TAXI RANK, OFFLOAD AND LOAD. RETURN USING THE SAME ROUTE
- 7.1.1.4 BARAGWANATH MAIN TAXI RANK (JOHANNESBURG) (Origin), VAAL RACE COURSE TAXI RANK (Destination) -

GPCOJ(BCTOA)0626.A1(1001GE1001Z010119282)FROM BARAGWANATH TAXI RANK, LOAD, TURN LEFT INTO OLD POTCHEFSTROOM ROAD, PROCEED INTO COLUMBINE AVENUE, TURN RIGHT INTO M1 SOUTH, PROCEED INTO R82, PROCEED INTO R26, PROCEED INTO OLD JOHANNESBURG ROAD, PROCEED INTO UNION ROAD, PROCEED AND TURN LEFT INTO VOORTREKKER ROAD, TURN LEFT INTO R59, TURN LEFT INTO ASCOT ROAD, TURN RIGHT INTO VAAL RACE COURSE TAXI RANK, OFFLOAD AND LOAD.

RETURN USING THE SAME ROUTE

7.1.1.4 BARAGWANATH MAIN TAXI RANK (JOHANNESBURG) (Origin), HILLBROW TAXI RANK (Destination) -GPCOJ(BCTOA)0627(1001GE1001Z100119283)0627 FROM BARAGWANATH TAXI RANK, LOAD, TURN LEFT INTO OLD POTCHEFSTROOM ROAD, TURN LEFT INTO M1 NORTH, PROCEED AND TURN LEFT OFFRAMP INTO SMIT STREET, TURN RIGHT INTO JORISEN STREET, PROCEED AND TURN LEFT INTO LOVEDAY STREET, PROCEED INTO HOOFD STREET, TURN RIGHT INTO KOTZ STREET, PROCEED INTO PRETORIA STREET, TURN RIGHT INTO CLAIM STREET, TURN RIGHT INTO ESSELEN STREET, DROP OFF AND LOAD,

RETURN ROUTE:

FROM C/O ESSELEN AND TWIST STREET, LOAD, PROCEED AND TURN LEFT INTO EDITH CARVELL STREET, TURN RIGHT INTO WOLMARANS STREET, ONRAMP INTO N1 SOUTH, PROCEED INTO N12 WEST, OFFRAMP INTO OLD POTCHESTROOM ROAD, PROCEED AND TURN RIGHT INTO BARAGWANATH TAXI RANK, OFFLOAD AND LOAD.

7.1.1.4 Naturena Ext 26 (Naturena Ext 26) (Origin), JOHANNESBURG JACK MINCER TAXI RANK (Destination) -GPCOJ(BCTOA)0628(10007X1001KS00119284)0628 FROM SUGAR BUSH STREET, TURN LEFT INTO VISIT STREET, PROCEED AND TURN LEFT INTO HAMILTON STREET, PROCEED STRAIGHT AND TURN LEFT HEFFER STREET, TURN RIGHT INTO OLD GOLDEN HIGHWAY, PROCEED AND ONRAMP INTO N1 NORTH, TURN OFFRAMP LEFT INTO XAVIER ROAD, PROCEED STRAIGHT INTO CROWNWOOD ROAD, TURN RIGHT INTO NORTHAN PARK HIGHWAY ROAD, PROCEED STRAIGHT INTO ALAMEIN ROAD, TURN LEFT INTO LANDSBOROUGH STREET, TURN RIGHT INTO BOOYSENS ROAD, PROCEED STRAIGHT INTO SAUER STREET, TURN RIGHT INTO BREE STREET, TURN LEFT INTO TWIST STREET, TURN LEFT INTO PLEIN STREET, TURN RIGHT INTO WANDERERS STREET, PROCEED AND ENTER RANK AT CNR WANDERERS AND NOORD STREET. RETURN ROUTE:

FROM NOORD STREET TAXI RANK, LOAD, TURN RIGHT INTO TWIST STREET, TURN LEFT INTO WOLMARANS STREET, PROCEED STRAIGHT INTO VILJOEN STREET, PROCEED STRAIGHT INTO SMIT STREET, TURN RIGHT INTO M1 SOUTH, OFFRAMP INTO XAVIER ROAD, TURN RIGHT INTO RING ROAD, TURN RIGHT INTO SMAKESPEARE AVENUE, PROCEED INTO SWARTGOUD STREET, PROCEED INTO ENDWELL STREET, TURN RIGHT INTO ENDYMION STREET, PROCEED INTO FELLON STREET, PROCEED INTO ROYAL STREET, TURN RIGHT INTO COLUMBINE AVENUE, TURN LEFT INTO MAIN STREET, TURN RIGHT INTO SHOTO COLUMBINE AVENUE, TURN LEFT INTO MAIN STREET, TURN RIGHT INTO FLORA STREET, TURN RIGHT INTO JAN DE NUICKER STREET, TURN RIGHT INTO MALTA ROAD, PROCEED INTO STREET, PROCEED AND LEFT INTO VISIT STREET, AND ENTER SUGAR BUSH TAXI RANK, OFFLOAD AND LOAD.

7.1.1.4 BARAGWANATH MAIN TAXI RANK (JOHANNESBURG) (Origin), FREEDOM PARK TAXI RANK (Destination) -GPCOJ(BCTOA)0629(1001GE10021V00119285)0629 FROM BARAGWANATH TAXI RANK, LOAD, TURN RIGHT INTO OLD POTCHESTROOM ROAD, TURN LEFT INTO DYNAMO STREET, PROCEED INTO EAST STREET, PASS GOLDEN HIGHWAY, TURN RIGHT INTO OLD GOLDEN HIGHWAY, TURN LEFT INTO UNKNOWN STREET, PROCEED AND ENTER SIYAYA TAXI RANK, OFFLOAD AND LOAD.

RETURN ROUTE:

FROM SIYAYA TAXI RANK, LOAD, TURN LEFT INTO OLD GOLDEN HIGHWAY, TURN RIGHT INTO GOLDEN HIGHWAY, TURN LEFT INTO EAST STREET, PROCEED AND TURN RIGHT INTO DYNAMO, TURN RIGHT INTO OLD POTCHESTROOM ROAD, PROCEED AND TURN RIGHT INTO BARAGWANATH TAXI RANK, OFFLOAD AND LOAD.

7.1.1.4 FREEDOM PARK TAXI RANK (Origin), JOHANNESBURG JACK MINCER TAXI RANK (Destination) -GPCOJ(BCTOA)0630(10021V1001KS00119286)0630 FROM SIYAYA TAXI RANK, LOAD, TURN RIGHT INTO OLD GOLDEN HIGHWAY, PROCEED INTO N1 NORTH, PROCEED AND JOIN N12 EAST, PROCEED AND TURN LEFT INTO XAVIER STREET, PROCEED STRAIGHT INTO CROWNWOOD ROAD, TURN RIGHT INTO NORTHAN PARK HIGHWAY ROAD, PROCEED STRAIGHT INTO ALAMEIN ROAD, TURN LEFT INTO LANDSBOROUGH STREET, TURN RIGHT INTO BOOYSENS ROAD, PROCEED STRAIGHT INTO SAUER STREET, TURN RIGHT INTO BREE STREET, TURN LEFT INTO TWIST STREET, TURN LEFT INTO PLEIN STREET, TURN RIGHT INTO WANDERERS STREET, PROCEED AND ENTER RANK AT CNR WANDERERS AND NOORD STREETS.

RETURN ROUTE:

PARK CENTRAL TAXI RANK, LOAD, PROCEED SINTO PLEIN STREET, TURN RIGHT INTO MOOI STREET, PROCEED AND ONRAMP INTO M1 SOUTH, PROCEED AND OFFRAMP INTO GOLDEN HIGHWAY, TURN LEFT INTO CORNER EAST AND GOLDEN HIGHWAY, PROCEED AND ENTER OLD GOLDEN HIGHWAY AND PROCEED AND ENTER SIYAYA TAXI RANK.OFFLOAD AND LOAD. 7.1.1.4 Orlando East (Diepkloof / Meadowlands) (Origin), SOUTHGATE SHOPPING CENTER TAXI RANK (Destination) -GPCOJ(BCTOA)0631(12059710022700119287)FROM ORLANDO TAXI RANK, LOAD, PROCEED INTO MASUPHA STREET, PROCEED INTO BEN NAUDE STREET, PROCEED INTO RAND SHOW ROAD, TURN RIGHT INTO AERODROME ROAD, PROCEED AND TURN LEFT INTO SOUTH GATE STREET, TURN RIGHT INTO SOUTHGATE STREET, PROCEED AND ENTER SOUTHGATE SHOPPING MALL TAXI RANK, OFFLOAD AND LOAD.

RETURN ROUTE:

FROM SOUTHGATE SHOPPING MALL TAXI RANK, LOAD, TURN LEFT SOUTHGATE STREET, TURN RIGHT INTO AERODROME ROAD, TURN LEFT INTO RAND SHOW, PROCEED STRAIGHT INTO BEN NAUDE, TURN RIGHT INTO MARTHINUS SMUTS STREET, TURN LEFT INTO BEN CUYLER STREET, LEFT INTO IMMINK DRIVE, TURN RIGHT INTO BEN NAUDE STREET, TURN LEFT INTO JAN KLEPEN STREET, TURN RIGHT INTO MOSHOESHOE STREET, TURN LEFT NTO SENAOANE STREET, TURN RIGHT INTO NKOM'IYAHLABA STREET, PROCEED INTO SENAOANE STREET, TURN LEFT INTO SOFASONKE STREET, TURN LEFT INTO MOSAKA STREET, TURN RIGHT INTO MASUPHA STREET, TURN LEFT INTO SOFASONKE STREET, PROCEED INTO ORLANDO TAXI RANK, DROP OFF AND LOAD.

7.1.1.4 BARAGWANATH MAIN TAXI RANK (JOHANNESBURG) (Origin), COMMERCE - RAND SHOW (Destination) -GPCOJ(BCTOA)0632(1001GE1A3KXE00119290)0632 FROM BARAGWANATH TAXI RANK, LOAD, TURN LEFT INTO OLD POTCHEFSTROOM ROAD, TURN LEFT INTO ZIWAYO STREET, TURN RIGHT INTO SMAEL STREET, PROCEED AND TURN LEFT INTO MARTHINUS SMUTS DRIVE, TURN RIGHT INTO BEN NAUDE STREET, PROCEED INTO RAND SHOW ROAD, TURN LEFT INTO EXHIBITION ROAD, PROCEED INTO BOOYSENS RESERVE ROAD, TURN RIGHT INTO NASREC ROAD, TURN RIGHT INTO RAND SHOW ROAD, TURN LEFT INTO COMMERCE ROAD, DROP OFF AND LOAD,

RETURN ROUTE: PROCEED INTO HURRICANE STREET, TURN RIGHT INTO GLADIATOR STREET, TURN LEFT INTO RANDSHOW ROAD, PROCEED ON SAME ROUTE BACK TO BARAGWANATH HOSPITAL TAXI RANK.

7.1.1.4 Soweto Other (Diepkloof / Meadowlands) (Origin), Johannesburg Other (Johannesburg South) (Destination) -GPCOJ(BCTOA)0615A1(12058V12059J00204401)CHAKANE TAXI RANK, CROSS OVER NICHOLAS STR TO JOIN TEMA STR WHICH CHANGES TO MANDLALA STR, PICK-UP AND OFF-LOAD ALONG THE ROAD, PROCEED STRAIGHT TO TURN LEFT INTO TSOLO STR, THEN LEFT INTO KINGSLEY SITHOLE STR, PICK-UP AND OFF-LOAD ALONG THE ROAD, PROCEED STRAIGHT TO CROSS OVER BASIL ZUMA STR, PROCEED STRAIGHT WITH KINGSLEY SITHOLE, TURN RIGHT INTO NICHOLAS STR, LEFT INTO CHRIS HANI ROAD, PROCEED AND TURN LEFT TO JOIN N1/N12, PROCEED TO JOIN M1 NORTH, OFF-RAMP AT BOOYSENS ROAD, PROCEED TO JOIN SAUER STR, TURN RIGHT INTO PRITCHARD STR, THEN LEFT INTO END STR, LEFT INTO JEEPE STR, THEN RIGHT INTO TROYE STR, PROCEED INTO TWIST STR, AND ENTER THE JACK-MINCER TAXI RANK. LOAD AND RETURN BACK THE SAME.

3) 38 RANKWA STREET, MUNSIEVILLE, KRUGERSDORP, 1739 MUNSIEVILLE TAXI

Gazette Number: GPGWR147 (15 Jun 2015)

ASSOCIATION 5) 1 x 14 (Seating)

- 1) AOGPGP0116958 2) M R MOENG 3303155269082 6
- 4) not available New OL
- 6)
- 7.1.) Proposed List of Routes
- 7.1.1.) Minibus taxi-type service
- 7.1.1.1. MUNSIEVILLE POLICE STATION MAIN TAXI RANK (Origin), KRUGERSDORP STATION MAIN TAXI RANK (Destination) - GPWRDMMTA1409(1001HK1000CE00050524)FROM MUNSINVILLE POLICE STATION MAIN TAXI RANK, TURN LEFT INTO MOKGATLE STREET, TURN LEFT INTO GOPANE STREET, TURN LEFT INTO ROBERTBROOM DRIVE, TURN RIGHT INTO STERKFONTEIN ROAD, TURN LEFT INTO FOUNTEIN STREET, TURN LEFT INTO PRETORIA STREET MAIN RANK, DROP OFF, PROCEED AND TURN RIGHT INTO KRUGER STREET, PROCEED TO KRUGERSDORP STATION TAXI RANK, DROP OFF AND LOAD.

ALTENATIVELY: TURN RIGHT INTO VAN RIEBEEK STREET, TURN LEFT INTO COMMISSIONER STREET, TURN RIGHT INTO MUNSIE AVENUE, TURN LEFT INTO LUIPARD STREET, TURN RIGHT INTO KRUGER STREET AND PROCEED TO KRUGERSDORP STATION MAIN TAXI RANK, DROP OFF AND LOAD

RETURN ON THE SAME ROUTE PICK UP AND DROP OFF ALL THE WAY.

7.1.1.2. MUNSIEVILLE POLICE STATION MAIN TAXI RANK (Origin), LERATONG HOSPITAL MAIN TAXI RANK (Destination) -GPWRDMMTA1405(1001HK1001FB00050523)FROM MUNSIEVILLE POLICE STATION TAXI RANK, LOAD, TURN LEFT INTO MOKGATLE STREET, TURN LEFT INTO GOPANE STREET, TURN LEFT INTO ROBERTBROOM DRIVE, TURN RIGHT INTO STERKFONTEIN ROAD, TURN LEFT INTO PRESIDENT STREET, TURN RIGHT INTO KRUGER STREET, TURN LEFT INTO COMMISSIONER STREET, PROCEED STRAIGHT AND JOIN MAIN REEF ROAD, TURN RIGHT INTO LUISHAM STREET, PROCEED AND JOIN ADCOCK ROAD, PROCEED AND TURN RIGHT INTO LERATONG HOSPITAL MAIN TAXI RANK, DROP OFF AND LOAD.

RETURN THE SAME ROUTE. NO PICK UPS NO DROP OFFS.

- 7.1.1.3. MUNSIEVILLE POLICE STATION MAIN TAXI RANK (Origin), MAGALIESBURG BP GARAGE TEMPORARY ALLOCATED TAXI RANK (Destination) - GPWRDMMTA1411(1001HK1001HL00050522)FROM MUNSIEVILLE POLICE STATION MAIN TAXI RANK, LOAD, TURN LEFT INTO MOKGATLE STREET, TURN LEFT INTO GOPANE STREET, TURN RIGHT INTO ROBERTBROOM DRIVE, PROCEED TO T-JUNCTION AND TURN RIGHT INTO RUSTERNBURG ROAD, PROCEED INTO MAGALIESBURG BP GARAGE TEMPORARY ALLOCATED TAXI RANK, DROP OFF AND LOAD. RETURN USING THE SAME ROUTE.
- 7.1.1.4. MUNSIEVILLE POLICE STATION MAIN TAXI RANK (Origin), DELPORT TRAFFIC DEPARTMENT (Destination) -GPWRDMMTA1410(1001HK1001HN00050521)FROM MUNSIEVILLE POLICE STATION MAIN TAXI RANK, LOAD, TURN LEFT INTO MOKGATLE STREET, TURN LEFT INTO GOPANE STREET, TURN RIGHT INTO ROBERTBROOM DRIVE, TURN LEFT INTO MOORKROFT ROAD, TURN RIGHT INTO RUSTERNBURG ROAD, PROCEED AND TURN RIGHT INTO WHEELER STREET, TURN RIGHT TOWARDS DELPORT TRAFFIC DEPARTMENT, MAKE A U-TURN, DROP OFF AND PICK UP AND RETURN USING THE SAME ROUTE.
- 7.1.1.5. MUNSIEVILLE POLICE STATION MAIN TAXI RANK (Origin), WITPOORTJIE STATION MAIN TAXI RANK (Destination) - GPWRDMMTA1408(1001HK1001HO00050520)FROM MUNSIEVILLE POLICE STATION MAIN TAXI RANK, LOAD TURN LEFT INTO MOGOPANE STREET, PROCEED AND TURN LEFT INTO ROBERTBROOM DRIVE, TURN LEFT INTO CECIL KNIGHT STREET, TURN LEFT AND JOIN VILJOEN STREET, PROCEED TO VOORTREKKER DRIVE, PASS SILVER FIELD SHOPPING CENTER, TURN LEFT INTO THE WITPOORTJIE STATION. DROP OFF AND LOAD.

RETURN USING THE SAME ROUTE BACK TO MUNSIEVILLE

7.1.1.6. KRUGERSDORP STATION MAIN TAXI RANK (Origin), BOSMONT STATION TAXI RANK IN PRETORIA (Destination) -GPWRDMMTS1401(1000CE1001HP00050519)FROM KRUGERSDORP STATION MAIN TAXI RANK, LOAD, TURN RIGHT AND ENTER MARKET STREET, PROCEED AND TURN LEFT INTO PARDEKRAAL ROAD, PROCEED INTO R28, PROCEED AND JOIN N14, PROCEED UNTIL YOU ENTER BEN SCHOEMAN STREET, ENTER PRETORIA AT C-MAXIMUM PRISON ON POTGIETER STREET, TURN RIGHT INTO JACOB MAREE STREET, ENTER BOSMAN STREET MAIN TAXI RANK, DROP OFF AND LOAD.

ALTENATIVELY, FROM POTGIETER STREET, TURN LEFT INTO PROES STREET, TURN LEFT INTO JERUSALEM STREET AND PROCEED TO MARABASTAD TAXI RANK, OFFLOAD ONLY AND RETURN BACK TO BOSMONT

STATION MAIN TAXI RANK. LOAD

RETURN BACK THE SAME ROUTE TO KRUGERSDORP STATION MAIN TAXI RANK

7.1.1.7. KRUGERSDORP STATION MAIN TAXI RANK (Origin), WESTGATE SHOPPING MALL MAIN TAXI RANK (Destination) - GPWRDMMTA1412(1000CE1001GC10050518)FROM KRUGERSDORP STATION MAIN TAXI RANK, LOAD, TURN RIGHT INTO GEORGE NORTON STREET, TURN RIGHT INTO MARKET STREET, TURN RIGHT INTO LUIPAARD STREET, PROCEED TO COMMISSIONER STREET, TURN LEFT INTO BARRAT ROAD, TURN RIGHT INTO ONDEKKERS ROAD, PROCEED AND TURN RIGHT INTO BONNY-DOONE STREET, PROCEED ALONG RAILWAY LINE, TURN LEFT INTO THE WESTGATE MALL MAIN TAXI RANK, DROP OFF AND LOAD.

RETURN USING SAME ROUTE BACK TO KRUGERSDORP.

7.1.1.8. KRUGERSDORP STATION MAIN TAXI RANK (Origin), PARK CITY MAIN TAXI RANK (Johannesburg) (Destination) -GPWRDMMTA1404(1001GA1000Z710050517)FROM KRUGERSDORP STATION MAIN TAXI RANK, LOAD, TURN RIGHT INTO GEORGE NORTON STREET, TURN RIGHT INTO MARKET STREET, TURN RIGHT INTO LUIPAARD STREET, PROCEED TO COMMISSIONER STREET, TURN LEFT INTO BARRAT ROAD, TURN RIGHT INTO ONDEKKERS ROAD, PROCEED AND JOIN SMITH STREET IN BRAAMFONTEIN, TURN RIGHT INTO HARRISON STREET, TURN LEFT INTO DEVILLIERS STREET PROCEED AND TURN LEFT INTO WANDERERS STREET AND TURN LEFT AGAIN INTO JOHANNESBURG PARK CITY MAIN TAXI RANK, DROP OFF AND LOAD. RETURN: FROM PARK CITY RANK TURN RIGHT INTO RISSIK, TURN LEFT INTO WOLMARANS, PROCEED AND JOIN ODERKKERS AND FROM THERE JOIN THE SAME ROUTE AS FOLLOWED TO JHB, BACK TO KRUGERSDORP

PICK UP ONLY AFTER CROSSING NORTON STREET IN ROODEPOORT. NO PICK-UPS ON FORWARD TRIP.

- 7.1.1.9. KRUGERSDORP STATION MAIN TAXI RANK (Origin), RANDFONTEIN STATION MAIN TAXI RANK (Destination) -GPWRDMMTA1402(1000CE1001G110050515)FROM KRUGERDORP STATION MAIN TAXI RANK, LOAD, TURN LEFT INTO GEORGE NORTON STREET, TURN RIGHT INTO MONUMENT STREET, TURN RIGHT INTO MAIN REEF ROAD, PROCEED AND TURN RIGHT INTO STATION STREET AT HOMELAKE STATION, PROCEED ALONG STATION STREET UNTIL YOU TURN RIGHT INTO SUTHERLAND STREET. PROCEED TO RANDFONTEIN STATION MAIN TAXI RANK, DROP OFF AND LOAD. RETURN THE SAME ROUTE FIRST PICK UP FROM EXCEL GARAGE ALONG THE R28 ON FORWARD TRIP, ON RETURN TRIP FIRST PICK FROM ROAD HOUSE ON MAIN REEF ROAD.
- 7.1.1.1 KRUGERSDORP STATION MAIN TAXI RANK (Origin), LENASIA STATION MAIN TAXI RANK (Destination) -GPWRDMMTA1406(1000CE1001HJ10050516)FROM KRUGERSDORP MAIN STATION TAXI RANK, LOAD, TURN RIGHT INTO MARKET STREET, PROCEED AND TURN RIGHT INTO LUIPARD STREET, TURN RIGHT INTO K14, TURN LEFT INTO M14, PROCEED AND TURN RIGHT INTO R558, PROCEED AND TURN RIGHT INTO IMPALA ROAD, PROCEED AND CROSS THE RAILWAY LINE, TURN RIGHT INTO LENASIA DRIVE, TURN LEFT INTO RAIWAY STREET, TURN LEFT INTO ROSE STREET AND ENTER LENASIA STATION MAIN TAXI RANK, DROP OFF AND LOAD.

RETURN THE SAME ROUTE. NO PICK-UPS AND DROP-OFFS

MAIN STATION.

- 1) AOGPGP0116937 2) J SEONYA 5802260371087 6
- 3) 184 ADAMS WEST ROAD, MAFATSANA, EVATON, 1981 EVATON WEST TAXI ASSOCIATION

4) not available New OL

5) 1 x 13 (Seating) Gazette Number: GPGWR147 (15 Jun 2015)

- 6)
- 7.1.) Proposed List of Routes
- 7.1.1.) Minibus taxi-type service
- 7.1.1.1. EVATON TEMPORARY ALLOCATED TAXI RANK (Origin), DRIEZIEK (Destination) -GPSDMEWTA0203(1001ID1205SE00050853)FROM EVATON TERMINUS TEMPORARY ALLOCATED TAXI RANK LOAD TURN RIGHT INTO ADAMS ROAD DROP OFF AND LOAD BOUNDARY STORES TURN RIGHT INTO OLD GOLDEN HIGHWAY TURN LEFT INTO EASTERN ROAD TURN RIGHT INTO R553 GOLDEN HIGHWAY DROP OFF AND LOAD PROCEED ON R553 DROP OFF AND LOAD AT EVATON EXT 11 AT GRACELAND EXT 2,3 AND 4 DROP OFF AND LOAD PROCEED STRAIGHT UNTIL DRIEZIEK FOURWAY STOP NEXT TO ENGEN GARAGE DROP OFF AND LOAD RETURN BACK THE SAME ROUTE TO EVATON TERMINUS TEMPORARY ALLOCATED TAXI RANK.
- 7.1.1.2. EVATON TEMPORARY ALLOCATED TAXI RANK (Origin), CARLETONVILLE MAIN TAXI RANK (Destination) -GPSDMEWTA0202(1001ID10000M10050851)FROM EVATON TERMINUS TEMPORARY ALLOCATED TAXI RANK LOAD TURN RIGHT INTO ADAMS ROAD TURN LEFT INTO MOSHOESHOE ROAD AT ZENNEX GARAGE TURN RIGHT AND LEFT INTO GOLDEN HIGHWAY R553 PROCEED STRAIGHT TO FOURWAY STOP, TURN RIGHT INTO FOCHVILLE ROAD PROCEED STRAIGHT UNTIL FOCHVILLE TOWN AND TURN LEFT AND RIGHT INTO FOCHVILLE TAXI RANK DROP OFF AND LOAD FROM THE TAXI RANK TURN LEFT INTO R559 PROCEED STRAIGHT AND TURN LEFT AND RIGHT INTO CARLTONVILLE TAXI RANK DROP OFF AND LOAD RETURN BACK THE SAME ROUTE TO EVATON TERMINUS TEMPORARY ALLOCATED TAXI RANK.
- 7.1.1.3. EVATON TEMPORARY ALLOCATED TAXI RANK (Origin), PARKTOWN NUMBER 1 CEMENTRY (Destination) -GPSDMEWTA0201(1001ID134AN900050849)FROM EVATON TERMINUS TEMPORARY ALLOCATED TAXI RANK LOAD TURN LEFT INTO WEST ROAD TURN RIGHT INTO EASTERN ROAD AND TURN LEFT INTO AVONDALE ROAD ALONG THE ROUTE DROP OFF AND LOAD PROCEED STRAIGHT UNTIL PARKTOWN NUMBER 1 CEMETERY DROP OFF AND LOAD RETURN BACK THE SAME ROUTE TO EVATON TERMINUS TEMPORARY ALLOCATED TAXI RANK.
- 7.1.1.4. EVATON WEST EXT 15 (TEMPORARY ALLOCATED TAXI RANK) (Origin), RESIDENSIA TEMPORARY ALLOCATED TAXI RANK (Destination) - GPSDMEWTA0204(1001ID1001HT00050854)FROM EVATON WEST EXTENSION 15 TEMPORARY ALLOCATED TAXI RANK LOAD TURN RIGHT INTO EASTERN ROAD DROP OFF AND LOAD CORNER EASTERN ROAD AND R553 PROCEED STRAIGHT ALONG EASTERN ROAD JOIN UNION STREET TURN RIGHT INTO SEBE STREET TURN LEFT INTO NYEMBEZI STREET UP TO RESIDESIA STATION DROP OFF AND LOAD RETURN BACK TO RESIDENSIA TEMPORARY ALLOCATED TAXI RANK DROP OFF AND LOAD RETURN BACK THE SAME ROUTE TO EVATON WEST EXTENSION 15 TEMPORARY ALLOCATED TAXI RANK.
- 7.1.1.5. EVATON WEST EXTENSION 11 (TEMPORARY ALLOCATED TAXI RANK) (Origin), RESIDENSIA TEMPORARY ALLOCATED TAXI RANK (Destination) - GPSDMEWTA0204A(1001ID1001HT00050856)FROM EVATON WEST EXTENSION 11 TEMPORARY ALLOCATED TAXI RANK LOAD TURN LEFT INTO MOSHOESHOE ROAD TURN RIGHT INTO GOLDEN HIGHWAY R553 TURN LEFT INTO EASTERN DROP OFF AND LOAD CORNER EASTERN ROAD AND R553 PROCEED STRAIGHT ALONG EASTERN ROAD JOIN UNION STREET TURN RIGHT INTO SEBE STREET TURN LEFT INTO NYEMBEZI STREET UP TO RESIDESIA STATION DROP OFF AND LOAD RETURN BACK TO RESIDENSIA TEMPORARY ALLOCATED TAXI RANK DROP OFF AND LOAD RETURN BACK THE SAME ROUTE TO EVATON WEST EXTENSION 11 TEMPORARY ALLOCATED TAXI RANK.
- 7.1.1.6. EVATON TERMINUS TEMPORARY ALLOCATED TAXI RANK (Origin), EVATON WEST EXT 11 (TEMPORARY ALLOCATED TAXI RANK) (Destination) - GPSDMEWTA0205(1001LR1001IM00051522)FROM EVATON TERMINUS TEMPORARY ALLOCATED TAXI RANK LOAD TURN RIGHT INTO ADAMS ROAD DROP OFF AND LOAD AT BOUNDARY STORES TURN RIGHT INTO OLD GOLDEN HIGHWAY TURN LEFT INTO EASTERN ROAD TURN RIGHT INTO R553 GOLDEN HIGHWAY DROP OFF AND LOAD PROCEED ON R553 TURN LEFT INTO MOSHOESHOE ROAD AND TURN RIGHT INTO EVATON WEST EXT 11 TEMPORARY ALLOCATED TAXI RANK DROP OFF AND LOAD RETURN BACK THE SAME ROUTE TO EVATON TERMINUS TEMPORARY ALLOCATED TAXI RANK.
- 7.1.1.7. EVATON TERMINUS TEMPORARY ALLOCATED TAXI RANK (Origin), EVATON WEST EXT 15 (TEMPORARY ALLOCATED TAXI RANK) (Destination) - GPSDMEWTA0206(1001LR1001LR00051525)FROM EVATON TERMINUS TEMPORARY ALLOCATED TAXI RANK LOAD TURN RIGHT INTO ADAMS ROAD DROP OFF AND LOAD AT BOUNDARY STORES TURN RIGHT INTO OLD GOLDEN HIGHWAY TURN LEFT INTO EASTERN ROAD PROCEED STRAIGHT TO EVATON WEST EXT 15 TEMPORARY ALLOCATED TAXI RANK DROP OFF AND LOAD AND RETURN BACK THE SAME ROUTE TO EVATON TERMINUS TEMPORARY ALLOCATED TAXI RANK.

- 7.1.1.8. EVATON WEST EXT 11 (TEMPORARY ALLOCATED TAXI RANK) (Origin), MOTLALEPULA TAXI RANK (Destination) -GPSDMEWTA0207(1001IM1001LF00051526)FROM EVATON WEST EXT 11 TEMPORARY ALLOCATED TAXI RANK LOAD TURN RIGHT INTO MOSHOESHOE ROAD TURN LEFT INTO R553 GOLDEN HIGHWAY PROCEED STRAIGHT TURN LEFT TO ZENNEX GARAGE AND TURN RIGHT INTO MOSHOESHOE ROAD DROP OFF AT THIS POINTS: ZONE 12, 11, 10, MASOHENG POST OFFICE, SEBOKENG HOSTEL AND TURN LEFT INTO MOTLALEPULA TAXI RANK DROP OFF PROCEED TO MOSHOESHOE ROAD DROP OFF AT SEBOKENG HOSPITAL JOIN FRIKKIE MEYER EXTENSION DROP OFF AT HOUTKOPHEUWEL SOCIAL WELFARE AND TURN RIGHT TO VAAL UNIVERSITY OF TECHNOLOGY DROP OFF AND LOAD VIA THE SAME ROUTE TO MOTLALEPULA TAXI RANK LOAD AND RETURN BACK THE SAME ROUTE TO EVATON WEST EXT 11 TEMPORARY ALLOCATED TAXI RANK.
- 7.1.1.9. EVATON TERMINUS TEMPORARY ALLOCATED TAXI RANK (Origin), BOITUMELO TEMPORARY ALLOCATED TAX RANK (Destination) - GPSDMEWTA0208(1001IM1001J900051527)FROM EVATON TERMINUS TEMPORARY ALLOCATED TAXI RANK LOAD TURN RIGHT INTO ADAMS ROAD DROP OFF AND LOAD TURN LEFT INTO MOSHOESHOE ROAD DROP OFF AND LOAD TURN RIGHT TO ZENNEX GARAGE TURN LEFT INTO GOLDEN HIGHWAY R553 AT THE FOURWAY STOP TURN RIGHT INTO MANDELA DRIVE PROCEED TO BOITUMELO TEMPORARY ALLOCATED TAXI RANK DROP OFF AND LOAD RETURN BACK THE SAME ROUTE TO EVATON TERMINUS TEMPORARY ALLOCATED TAXI RANK.
- 7.1.1.1 EVATON TERMINUS TEMPORARY ALLOCATED TAXI RANK (Origin), Johandeo (Johandeo / Polokong) (Destination) -GPSDMEWTA0209(1001LR10001Q00051528)FROM EVATON TERMINUS TEMPORARY ALLOCATED TAXI RANK LOAD TURN RIGHT INTO ADAMS ROAD DROP OFF AND LOAD TURN LEFT INTO MOSHOESHOE ROAD DROP OFF AND LOAD TURN RIGHT TO ZENNEX GARAGE TURN LEFT INTO GOLDEN HIGHWAY R553 PROCEED STRAIGHT AND TURN RIGHT INTO DE WALL STREET TURN LEFT INTO JOHANDEO POLOKONG TEMPORARY ALLOCATED TAXI RANK DROP OFF AND LOAD RETURN BACK THE SAME ROUTE TO EVATON TERMINUS TEMPORARY ALLOCATED TAXI RANK.

- 1) AOGPGP0116961 2) MP MIYA 6407015520084
- 4) not available New OL
- 6)
- ot available New OL

- 3) 500 MAIN STREET, WEDELA, CARLTONVILLE, 2499 WEDELA TAXI ASSOCIATION
- 5) 1 x 15 (Seating) Gazette Number: GPGWR147 (15 Jun 2015)

- 5)
- 7.1.) Proposed List of Routes
- 7.1.1.) Minibus taxi-type service
- 7.1.1.1. WEDELA MAIN TAXI RANK (Origin), WESTERN DEEP LEVEL MINE TAXI RANK (Destination) -GPWRDMWETA1904(10000B1001HE00050435)FROM WEDELA MAIN TAXI RANK, LOAD, PROCEED TO WESTERN DEEP LEVELS; MPONENG MINE AND SAVUKA MINE, DROP OFF AND LOAD, PROCEED TO EKHAYELIHLE SETTLEMENT, DROP OFF AND LOAD, PROCEED TO TAUTONA MINE DROP OFF AND LOAD.RETURN THE SAME ROUTE.
- 7.1.1.2. ELANDSRAND GOLD MINE TAXI RANK (Origin), FOCHVILLE MAIN TAXI RANK (Destination) -GPWRDMWETA1913(1001HC1001HD00050429)FROM ELANDSRAND D MINE TAXI RANK, PROCEED AND TURN LEFT INTO BLYVOOR ROAD, PROCEED AND TURN LEFT INTO N12, TURN RIGHT INTO ELANDSFONTEIN/FOCHVILLE ROAD, PROCEED AND TURN RIGHT INTO KOKOSI TOWNSHIP, TURN LEFT INTO BEN SHIBURU STREET, PROCEED INTO KOKOSI TAXI RANK, DROP OFF AND LOAD, RETURN BACK INTO ELANDSFONTEIN/FOCHVILLE ROAD, PROCEED TO ZENEX GARAGE DROP OFF AND LOAD, TURN RIGHT INTO STEYN STREET, TURN LEFT INTO SKOOL STREET, PROCEED INTO FOCHVILLE MAIN TAXI RANK, DROP OFF AND LOAD AND BACK THE SAME ROUTE.
- 7.1.1.3. ELANDSRAND GOLD MINE TAXI RANK (Origin), KHUTSONG EXTENSION 3 MAIN TAXI RANK (NXUMALO STREET) (Destination) - GPWRDMWETA1919(1001HC10000E00050430)FROM ELANDSRAND GOLD MINE MAIN TAXI RANK, LOAD, PROCEED AND TURN LEFT INTO BLYVOOR ROAD, AND TURN RIGHT INTO DEELKRAAL (WELDVERDIEND ROAD, PROCEEED AND TURN LEFT INTO DEELKRAAL MAIN ROAD, DROP - OFF AT DEELKRAAL VILLAGE, PROCEED TO DEELKRAAL MAIN TAXI RANK, DROP OFF AND LOAD, AND RETURN BACK ONTO DEELKRAL/WELVERDIEND ROAD, PROCEED AND TURN RIGHT INTO WELVERDIEND/CARLETONVILLE ROAD AND TURN LEFT INTO SEVENTEENTH AVENUE, TURN RIGHT INTO 15TH AVENUE, TURN LEFT INTO SOMPANNE DRIVE, TURN LEFT INTO NZWANZWA DRIVE, AND PROCEED UP TO EXT 3 TAXI RANK, DROP OFF, PROCEED TO CARLTONVILLE MAIN TAXI RANK, DROP OFF AND LOAD.

RETURN ROUTE, FROM CARLTONVILLE MAIN TAXI RANK, TURN RIGHT INTO OSMIUM STREET, TURN RIGHT INTO KAOLINE STREET, PROCEED AND TURN LEFT INTO DOLLOMITE STREET, TURN RIGHT INTO R501, TURN LEFT INTO BLYVOOR ROAD, PROCEED TO NEW VILLAGE, DROP OFF AND LOAD, PROCEED TO BLYVOOR SPAR DROP OFF AND LOAD, PROCEDD TO ELLANDSRAND MINE, DROP OFF AND LOAD AT MAIN TAXI RANK, PROCEED TO WEDELA ON WEDELA/ELANDSRAND MINE ROAD. ENTER WEDELA AT SECOND AVENUE, TURN RIGHT INTO THIRD AVENUE, TURN LEFT INTO FIRST AVENUE, ENTER THE WEDELA MAIN TAXI RANK

- 7.1.1.4. ELANDSRAND GOLD MINE TAXI RANK (Origin), CARLETONVILLE MAIN TAXI RANK (Destination) -GPWRDMWETA1903(1001HC10000M00050431)FROM ELANDSRAND TAXI RANK, LOAD, PROCEED AND TURN RIGHT INTO BLYVOOR ROAD, DROP OFF AND LOAD AT BLYVOOR SPAR, PROCEED TO NEW VILLAGE, DROP OFF AND LOAD, PROCEED AND PASS BLYVOOR LAERSKOOL AND POST OFFICE, TURN RIGHT INTO R501 TURN LEFT INTO DOLOMITE STREET, TURN RIGHT INTO KAOLIN STREET, TURN LEFT AT OLD OK STORE, TURN RIGHT INTO ONYX DRIVE, PROCEED AND TURN RIGHT INTO CARLTONVILLE MAIN TAXI RANK, DROP OFF AND LOAD AND BACK THE SAME ROUTE.
- 7.1.1.5. WEDELA MAIN TAXI RANK (Origin), CARLETONVILLE MAIN TAXI RANK (Destination) -GPWRDMWETA1902(10000B10000M00050432)FROM WEDELA MAIN TAXI RANK, LOAD PROCEED TO ELANDSRAND, TURN RIGHT INTO BLYVOOR ROAD, DROP OFF AND LOAD, PROCEED PASS BLYVOOR MINES, TURN RIGHT INTO R501 TURN LEFT INTO DOLOMITE STREET, TURN RIGHT INTO KAOLIN STREET, TURN LEFT AT OLD OK STORE, TURN RIGHT INTO ONYX DRIVE, TURN RIGHT INTO CARLTONVILLE MAIN TAXI RANK, DROP OFF AND LOAD AND BACK THE SAME ROUTE
- 7.1.1.6. WEDELA MAIN TAXI RANK (Origin), FOCHVILLE MAIN TAXI RANK (Destination) -GPWRDMWETA1912(10000B1001HD00050433)FROM WEDELA MAIN TAXI RANK, LOAD, PROCEED PASS EXT-3, PROCEED AND TURN LEFT INTO BLYVOOR ROAD, TURN LEFT INTO N12, PROCEED AND TURN RIGHT INTO ELANDSFONTEIN, FOCHVILLE ROAD, PROCEED AND TURN RIGHT INTO KOKOSI TOWNSHIP, TURN LEFT INTO BEN SHIBURU STREET AND PROCEED TO KOKOSI TAXI RANK, DROP OFF, TURN BACK INTO ELANDSFONTEIN AND FOCHVILLE ROAD, PROCEED TO ZENEX GARAGE, DROP OFF AND LOAD, TURN RIGHT INTO STEYN STREET, TURN LEFT INTO SKOOL STREET, PROCEED INTO FOCHVILLE MAIN TAXI RANK, DROP OFF AND LOAD, RETURN THE SAME ROUTE.
- 7.1.1.7. WEDELA MAIN TAXI RANK (Origin), CARLETONVILLE MAIN TAXI RANK (Destination) -GPWRDMWETA1914(10000B10000M00050434)FROM WEDELA MAIN TAXI RANK, LOAD, PROCEED TO SAVUKA MINE, PASS EKHAYELIHLE RESIDENCE, PROCEED AND TURN LEFT INTO R500, DROP OFF AT LESLEY WILLIAMS HOSPITAL, PROCEED INTO ANNAN ROAD, DROP OFF AT 007 SHOPPING COMPLEX, PROCEED TO CARLETON JONES HIGH SCHOOL, PROCEED AND TURN LEFT INTO ONYX DRIVE, TURN LEFT INTO

CARLTONVILLE MAIN TAXI RANK, DROP OFF AND LOAD AND BACK THE SAME ROUTE ALSO ALTERNATIVE TO ROUTE: GPWRDMWETA1902

5) 1 x 13 (Seating)

3) P.O.BOX 4882, LUIPAARDSVLEI, LUIPAARDSVLEI,

1743 KRUGERSDORP & DISTRICT TAXI UNION

Gazette Number: GPGWR147 (15 Jun 2015)

- 1) AOGPGP0116683 2) GA DLAMINI 5601145636080
- 4) not available New OL

6)

- 7.1.) Proposed List of Routes
- 7.1.1.) Minibus taxi-type service
- 7.1.1.1. KRUGERSDORP MAIN TAXI RANK (LUIPAARD STREET) (Origin), MAGALIESBURG MAIN TAXI RANK (Destination) -GPWRDMKRUDITU0812(1000CF1001GK00050275)LUIPAARD STREET MAIN TAXI RANK LEFT INTO LUIPAARD STREET INTO INDUSTRIA STREET, LEFT INTO R24, PROCEED TO TARLTON, DROP OFF AND LOAD, PROCEED TO ORIENT, DROP OFF AND LOAD, PROCEED TO MAGALIESBURG MAIN TAXI RANK AND PROCEED AND TURN LEFT TO R509, RIGHT INTO THEMBALETHU STREET, PROCEED INTO BLAAUWBANK (MOGALE TOWNSHIP) DROP OFF ONLY AND LOAD ON RETURN TO THE MAGALIESBURG MAIN RANK AND RETURN THE SAME ROUTE, DROP OFF AND LOAD TO LUIPAARD STREET MAIN TAXI RANK. RETURN SAME ROUTE
- 7.1.1.2. KRUGERSDORP STATION MAIN TAXI RANK (Origin), PARK CITY MAIN TAXI RANK (Johannesburg) (Destination) -GPWRDMKRUDITU0814(1000CE1000Z710050274)KRUGERSDORP STATION TAXI RANK, TURN RIGHT INTO MARKET STREET, PROCEED AND TURN RIGHT INTO LUIPAARD STREET, PROCEED INTO COMMISSIONER, TURN LEFT INTO BARRATT ROAD, PROCEED PASS LUIPAARDSVLEI STATION, PROCEED AND TURN RIGHT INTO VOORTREKKER ROAD, PROCEED INTO ONDEKKERS ROAD, PROCEED PASS WILROGATE, PROCEED PASS WESTGATE SHOPPING CENTRE, PROCEED DROP OFF AND LOAD AT HORIZON VIEW, PROCEED DROP OFF AND LOAD AT FLORIDA JUNCTION, PROCEED AND DROP OFF AND LOAD AT FLORA CENTRE, PROCEED AND PASS HENDRIK POTGIETER INTERSECTION, PROCEED TO NEWLANDS, BRIXTON, OFF-LOAD. PROCEED TO BRAAMFONTEIN INTO SMITH STREET, TURN RIGHT INTO HARRISON STREET, PROCEED AND TURN LEFT INTO DEVILLIERS STREET, PROCEED AND TURN LEFT INTO WANDERERS STREET, TURN LEFT INTO PARK CITY MAIN TAXI RANK.

RETURN ROUTE

TURN RIGHT INTO WANDERERS STREET, TURN RIGHT INTO DEVILLIERS STREET, RIGHT INTO RISSIK STREET, PROCEED AND TURN LEFT INTO WOLMARANS STREET, PROCEED TO BRAAMFONTEIN, BRIXTON, NEWLANDS, DROP OFF AND LOAD, PROCEED INTO ONDEKKERS ROAD, FLORA CENTRE, DROP OFF AND LOAD, FLORIDA JUNCTION, DROP OFF AND LOAD, HORIZON VIEW, DROP OFF AND LOAD, PROCEED TO WESTGATE SHOPPING CENTRE, DROP OFF, PROCEED TO WILROGATE, DROP OFF, PROCEED TO WITPOORTJIE STATION, DROP OFF, PROCEED AND TURN LEFT INTO BARRATT ROAD, PROCEED TO LUIPAARDSVLEI STATION, DROP OFF, PROCEED AND TURN RIGHT INTO COMMISSIONER STREET, TURN LEFT INTO LUIPAARD STREET, TURN LEFT INTO MARKET STREET AND LEFT INTO KRUGERSDORP STATION MAIN TAXI RANK.

7.1.1.3. KRUGERSDORP MAIN TAXI RANK (LUIPAARD STREET) (Origin), KOSTER MAIN TAXI RANK (Destination) -GPWRDMKRUDITU0808(1000CF1001GH00050273)KRUGERSDORP STATION TAXI RANK, TURN RIGHT INTO GEORGE NORTON STREET, TURN RIGHT INTO KRUGER STREET, TURN LEFT INTO LUIPAARD STREET, PROCEED INTO INDUSTRIA STREET, PROCEEDS INTO R24 TO TARLTON PASS MAGALIESBURG, TURN LEFT INTO THE R509, PROCEED PASS DERBY, PROCEED TO KOSTER, PROCEED AND TURN RIGHT INTO TAXI RANK AND

RETURN ON SAME ROUTE DROP OFF AND LOAD ALONG THE ROUTE.

7.1.1.4. KRUGERSDORP MAIN TAXI RANK (Pretoria Street) (Origin), MULDERSDRIFT KOEDOE CAFE TEMPORARY ALLOCATED TAXI RANK (Destination) - GPWRDMKRUDITU0804(1000CD1001GG00050272)KRUGERSDORP PRETORIA STREET TAXI RANK, TURN LEFT INTO PRETORIA STREET, LEFT INTO MARKET STREET PROCEED ONTO THE R28 KADIMA COUNTRY CLUB, DROP OFF AND LOAD, PROCEED TO CHANCLIFF, DROP OFF, PROCEED TO PINEHAVEN GARAGE, DROP OFF AND LOAD, PROCEED AND OFFRAMP AND TURN RIGHT INTO OLD PRETORIA ROAD TO MULDER'S DRIFT CBD, DROP OFF AND LOAD, PROCEED AND RIGHT INTO BEYERS NAUDE, TURN LEFT INTO OLD PRETORIA ROAD, PROCEED TO LION PARK, DROP OFF AND LOAD, PROCEED TO KUDOE CAFÉ, DROP OFF AND LOAD.

RETURN ON SAME ROUTE.

7.1.1.5. KRUGERSDORP KEY-WEST SHOPPING CENTER MAIN TAXI RANK (Origin), CARLETONVILLE MAIN TAXI RANK (Destination) - GPWRDMKRUDITU0830(1000CG10000M10050276)FROM KEY-WEST TAXI RANK, TURN INTO PAARDEKRAAL AVENUE, PROCEED AND TURN RIGHT INTO WINDSOR ROAD, PROCEED INTO MAIN REEF ROAD, PROCEED AND TURN RIGHT INTO R559, PROCEED AND PASS FINSBURY, PROCEED AND PASS THE HIGHWAY SPAR, PROCEED AND PASS VLEIKOP, PROCEED AND TURN RIGHT INTO R501, PROCEED PASS BLYBANK, PROCEED AND PASS RAILWAY STREET, PROCEED AND TURN LEFT INTO ANNAN ROAD, PROCEED

AND TURN RIGHT INTO ONYX, PROCEED AND TURN LEFT INTO CARLTONVILLE MAIN TAXI RANK.

RETURN USING THE SAME ROUTE

- 7.1.1.6. KEY-WEST TEMPORARY ALLOCATRED TAXI RANK (KRUGERSDORP) (Origin), BEKKERSDAL MAIN TAXI RANK (WESTONARIA) (Destination) - GPWRDMKRUDITU0821(1001GS10001410050277)FROM KRUGERSDORP (KEY-WEST) TEMPORARY ALLOCATED TAXI RANK, TURN RIGHT PAARDEKRAAL DRIVE, TURN RIGHT INTO WINDSOR ROAD, R28, PROCEED INTO MAIN REEF ROAD, PROCEED TO RANDFONTEIN, PROCEED AND TURN LEFT INTO KGOMOYATLHABA, PROCEED TO BEKKERSDAL MAIN TAXI RANK AND BACK ON THE SAME ROUTE TO KRUGERSDORP (KEY-WEST) TEMPORARY ALLOCATED TAXI RANK. RETURN BACK THE SAME ROUTE
- 7.1.1.7. KRUGERSDORP MAIN TAXI RANK (Pretoria Street) (Origin), WESTGATE SHOPPING MALL MAIN TAXI RANK (Destination) - GPWRDMKRUDITU0813(1000CD1001GC10050266)FROM KRUGERSDORP MAIN TAXI RANK, TURN LEFT INTO PRETORIA STREET, LEFT INTO MARKET STREET, LEFT INTO R28, RIGHT INTO VOORTREKKERS STREET, PROCEED AND PASS ANTHOS CENTRE, DROP OFF AND LOAD, PROCEED TO MONUMENT MALL, DROP OFF AND LOAD, PROCEED TO WITPOORTJIE STATION, DROP OFF AND LOAD, PROCEED TO WILROGATE, DROP OFF, TURN RIGHT INTO RUHAMAH DRIVE, TURN LEFT INTO BONY-DOONE STREET, TURN LEFT INTO WESTGATE TAXI RANK AND BACK SAME ROUTE.
- 7.1.1.8. KAGISO EXT. 12 TEMPORARY ALLOCATED TAXI RANK (Origin), LUIPAARDSVLEI STATION MAIN TAXI RANK (Destination) - GPWRDMKRUDITU0801(1001GF1000CV00050265)FROM KAGISO EXT.12 TEMPORARY ALLOCATED TAXI RANK, TURN RIGHT INTO GEBA STREET, PROCEED AND PASS MAIN REEF ROAD, LOAD AND OFFLOAD, PROCEED AND TURN LEFT INTO SEBENZISA DRIVE, PROCEED AND TURN RIGHT INTO KAGISO AVENUE, PROCEED TO KAGISO 1, TURN RIGHT INTO DASTILE STREET, PROCEED AND TURN LEFT INTO AINSLIE AVENUE, PROCEED AND TURN LEFT INTO MACLEAN STREET, PROCEE AND TURN RIGHT INTO TUDOR ROAD, PROCEED AND TURN LEFT INTO STATION ROAD, PROCEED AND TURN RIGHT INTO TUDOR ROAD, PROCEED AND TURN LEFT INTO STATION ROAD, PROCEED AND TURN RIGHT INTO WINSOR ROAD, PROCEED AND TURN MAIN REEF ROAD, PROCEE AND TURN RIGHT INTO BARRAT ROAD, PROCEED AND TURN RIGHT INTO THE LUIPAARDSVLEI STATION MAIN TAXI RANK.

DROP OFF AND PICK UP ALONG THE ROUTE.

RETURN ROUTE THE SAME UNTIL SEBENZISA DRIVE:

TURN RIGHT INTO SEBENZISA DRIVE, PROCEED TO RIVERSIDE, TURN LEFT INTO MOOROSI STREET, PROCEED AND TURN LEFT INTO THEMBA DRIVE, PROCEED AND TURN RIGHT INTO KAGISO AVENUE, PROCEED PASS KAGISO MALL, PROCEED AND PASS OLD RANDFONTEIN ROAD, PROCEED AND PASS KAGISO EXT 9, PROCEED INTO SAN PIPER STREET, PROCEED AND TURN LEFT INTO GEBA STREET, PROCEED AND TURN RIGHT INTO KAGISO EXT. 12 TEMPORARY ALLOCATED TAXI RANK

7.1.1.9. KAGISO EXT. 12 TEMPORARY ALLOCATED TAXI RANK (Origin), BOLITONIA MILL STREET DROP OFF POINT (Destination) - GPWRDMKRUDITU0811(1001GF1001GJ00050264)FROM KAGISO EXT. 12 TEMPORARY ALLOCATED TAXI RANK, TURN RIGHT INTO GEBA STREET, PROCEED AND PASS MAIN REEF ROAD, LOAD AND OFFLOAD, PROCEED AND TURN LEFT INTO SEBENZISA DRIVE, PROCEED AND TURN RIGHT INTO KAGISO AVENUE, PROCEED TO KAGISO 1, TURN RIGHT INTO DASTILE STREET, PROCEED AND TURN LEFT INTO AINSLIE AVE, PROCEED AND TURN LEFT INTO MACLEAN STREET, PROCEED AND TURN RIGHT INTO TUDOR ROAD, PROCEED AND TURN LEFT INTO STATION ROAD, PROCEED AND TURN RIGHT INTO WINSOR ROAD, PROCEED AND TURN RIGHT R28 PAARDEKRAAL ROAD, TURN LEFT LUIPAARD STREET, PROCEED AND TURN LEFT INTO MILL STREET DROP OFF POINT,

RETURN TO PRETORIA STREET MAIN TAXI RANK: USING THE FOLLOWING ROUTE: FROM MILL STREET TURN RIGHT TURN RIGHT INTO LUIPAARD STREET, PROCEED AND TURN LEFT INTO KRUGER STREET, TURN LEFT INTO PETORIA STREET, RIGHT INTO THE PRETORIA STREET MAIN RANK.

7.1.1.1 KAGISO EXT. 12 TEMPORARY ALLOCATED TAXI RANK (Origin), KRUGERSDORP KEY-WEST SHOPPING CENTER MAIN TAXI RANK (Destination) - GPWRDMKRUDITU0809(1001GF1000CG00050263)FROM KAGISO EXT. 12 TEMPORARY ALLOCATED TAXI RANK, TURN RIGHT INTO GEBA STREET, PROCEED AND PASS MAIN REEF ROAD, LOAD AND OFFLOAD, PROCEED AND TURN LEFT INTO SEBENZISA DRIVE, PROCEED AND TURN RIGHT INTO KAGISO AVENUE, PROCEED TO KAGISO 1, TURN RIGHT INTO DASTILE STREET, PROCEED AND TURN RIGHT INTO AINSLIE AVE, PROCEED AND TURN LEFT INTO MACLEAN STREET, PROCEED AND TURN RIGHT INTO TUDOR ROAD, PROCEED AND TURN LEFT INTO MACLEAN STREET, PROCEED AND TURN RIGHT INTO TUDOR ROAD, PROCEED AND TURN LEFT INTO MAIN REEF ROAD, PROCEED AND TURN RIGHT INTO WINSOR ROAD, PROCEED AND TURN LEFT INTO MAIN REEF ROAD, PROCEED AND TURN RIGHT INTO BARRAT ROAD, TURN LEFT RESNICK STREET, PROCEED AND TURN LEFT INTO VOORTREKKER ROAD, PASS MONUMENT MALL, PROCEED AND PASS ATHOS CENTER, PROCEED INTO VILJOEN STREET, TURN RIGHT INTO CECIL KNIGHT STREET, PROCEED AND TURN RIGHT INTO RANT-EN-DAL SHOPPING COMPLEX AT CNR ROBERT BROOM DRIVE AND CECIL KNIGHT STREETS, DROP OFF, TURN LEFT AND RETURN TO CECIL KNIGHT

STREET, PASS VILJOEN STREET, PROCEED AND TURN LEFT INTO KEY-WEST SHOPPING CENTER TAXI RANK.

PICK UP AND DROP OFF ALONG THE ROUTE.

7.1.1.1 KAGISO EXT. 12 TEMPORARY ALLOCATED TAXI RANK (Origin), KRUGERSDORP MAIN TAXI RANK (Pretoria Street) (Destination) - GPWRDMKRUDITU0802(1001GF1000CD00050262)FROM KAGISO EXT. 12 TEMPORARY ALLOCATED TAXI RANK, TURN RIGHT INTO GEBA STREET, PROCEED AND PASS MAIN REEF ROAD, LOAD AND OFFLOAD, PROCEED AND TURN LEFT INTO SEBENZISA DRIVE, PROCEED AND TURN RIGHT INTO KAGISO AVENUE, PROCEED TO KAGISO 1, TURN RIGHT INTO DASTILE STREET, PROCEED AND TURN LEFT INTO AINSLIE AVE, PROCEED AND TURN LEFT INTO MACLEAN STREET, PROCEE AND TURN RIGHT INTO TUDOR ROAD, PROCEED AND TURN LEFT INTO STATION ROAD, PROCEED AND TURN RIGHT INTO TUDOR ROAD, PROCEED AND TURN RIGHT INTO RAD, PROCEED AND TURN RIGHT INTO STATION ROAD, PROCEED AND TURN RIGHT INTO REET, TURN RIGHT INTO REET, TURN RIGHT INTO REET, PROCEED AND TURN RIGHT INTO REET, TURN RIGHT INTO REET, PROCEED AND TURN RIGHT INTO REET, TURN RIGHT INTO REET, PROCEED AND TURN RIGHT INTO RAD, PROCEED AND TURN RIGHT INTO ROAD, PROCEED AND TURN RIGHT INTO REET, TURN RIGHT INTO FOUNTAIN STREET, PROCEED AND TURN RIGHT INTO PRETORIA STREET, TURN RIGHT INTO FOUNTAIN STREET, PROCEED AND TURN RIGHT INTO PRETORIA STREET, PROCEED AND TURN RIGHT INTO FOUNTAIN STREET, PROCEED AND TURN RIGHT INTO PRETORIA STREET, PROCEED AND TURN RIGHT INTO FOUNTAIN STREET, PROCEED AND TURN RIGHT INTO PRETORIA STREET, PROCEED AND FURCE THE KRUGERSDORP PRETORIA STREET MAIN TAXI RANK.

ALTENATIVE ROUTE:

FROM CNR SEBENZISA AND KAGISO DRIVE MINI RANK, TURN LEFT INTO SEBENZISA DRIVE, PROCEED AND PASS KAGISO AVENUE, PROCEED AND TURN LEFT INTO MOOROSI STREET, PROCEED AND TURN LEFT INTO THEMBA DRIVE, PROCEED AND TURN LEFT INTO KAGISO AVENUE, PROCEED AND TURN LEFT INTO OTLEGA DRIVE, PROCEED AND TURN RIGHT INTO K13, PROCEED INTO PAARDEKRAAL DRIVE R28, PROCEED AND TURN LEFT INTO K13, PROCEED INTO PAARDEKRAAL DRIVE R28, PROCEED AND TURN LEFT INTO KAGISO AVENUE, PROCEED AND TURN RIGHT INTO K13, PROCEED AND TURN RIGHT INTO MARKET STREET, PROCEED AND TURN LEFT INTO COMMISSIONER STREET, PROCEED AND TURN RIGHT INTO FOUNTAIN STREET, PROCEED AND TURN RIGHT INTO FOUNTAIN STREET, PROCEED AND TURN RIGHT INTO PRETORIA STREET, PROCEED AND ENTER THE KRUGERSDORP PRETORIA STREET MAIN TAXI RANK.

- 7.1.1.1 KAGISO EXT. 12 TEMPORARY ALLOCATED TAXI RANK (Origin), MONUMENT ATHOS CENTER TEMPORARY TAXI RANK (Destination) - GPWRDMKRUDITU0815(1001GF1001GL00050261)FROM KAGISO EXT. 12 TEMPORARY ALLOCATED TAXI RANK, TURN RIGHT INTO GEBA STREET, PROCEED AND CROSS MAIN REEF ROAD, LOAD AND PROCEED AND TURN LEFT INTO SEBENZISA DRIVE, PROCEED AND TURN RIGHT INTO KAGISO AVENUE, PROCEED TO KAGISO 1, TURN RIGHT INTO DASTILE STREET, PROCEED AND TURN LEFT INTO AINSLIE AVE, PROCEED AND TURN LEFT INTO MACLEAN STREET, PROCEED AND TURN RIGHT INTO TUDOR ROAD, PROCEED AND TURN LEFT INTO STATION ROAD, PROCEED AND TURN RIGHT INTO TUDOR ROAD, PROCEED AND TURN LEFT INTO STATION ROAD, PROCEED AND TURN RIGHT INTO WINSOR ROAD, PROCEED AND TURN LEFT MAIN REEF ROAD, PROCEED AND TURN RIGHT INTO BARRAT ROAD, TURN LEFT RESNICK STREET, PROCEED AND TURN LEFT INTO VOORTREKKER ROAD, PROCEED AND TURN RIGHT INTO ATHOS CENTER TEMPORARY ALLOCATED TAXI RANK.RETURN USING SAME ROUTE.
- 7.1.1.1 KRUGERSDORP STATION MAIN TAXI RANK (Origin), HEUNINGKLIP TEMPORARY ALLOCATED TAXI RANK (Pineheaven Loading Area) (Destination) - GPWRDMKRUDITU0833(1000CE1001GQ00050278)FROM KRUGERSDORP MAIN TAXI RANK, LOAD, TURN LEFT INTO FOUNTAIN STREET PROCEED INTO PRETORIA STREET, TURN LEFT INTO MARKET STREET, PROCEED AND TURN LEFT INTO PAARDEKRAAL ROAD, PROCEED STRAIGHT INTO R28, PROCEED TO PINEHEAVEN, TURN INTO N14, PROCEED TO HEUNINGKLIP, DROP OFF AND LOAD, PROCEED TO KROMDRAAI, MAKE A U-TURN AND RETURN BACK TO PINEHEAVEN TEMPORARY ALLOCATED TAXI RANK.

RETURN BACK USING SAME ROUTE.

- 7.1.1.1 KRUGERSDORP MAIN TAXI RANK (LUIPAARD STREET) (Origin), KROMDRAAI TEMPORARY ALLOCATED TAXI RANK (Destination) - GPWRDMKRUDITU0832(1000CF1001GP00050279)FROM KRUGERSDORP MAIN TAXI RANK, LOAD, TURN RIGHT INTO FOUNTAIN STREET, TURN RIGHT INTO FOURTH STREET, TURN LEFT INTO ROBERT BROOM STREET, AND TURN RIGHT INTO R563 TO STERKFONTEIN, DROP OFF AND LOAD, PROCEED AND TURN RIGHT INTO KROMDRAAI ROAD, PROCEED INTO KROMDRAAI TEMPORARY ALLOCATED TAXI RANK. DROP OFF AND LOAD. RETURN BACK USING SAME ROUTE.
- 7.1.1.1 KRUGERSDORP MAIN TAXI RANK (LUIPAARD STREET) (Origin), HEKPOORT TEMPORARY ALLOCATED TAXI RANK (Destination) - GPWRDMKRUDITU0834(1000CF1001GR00050280)FROM KRUGERSDORP MAIN TAXI RANK, LOAD, TURN RIGHT INTO FOUNTAIN STREET, TURN RIGHT INTO FOURTH STREET, TURN LEFT INTO ROBERT BROOM STREET, AND TURN RIGHT INTO R563 TO STERKFONTEIN, DROP OFF AND LOAD, PROCEED TO T-JUNCTION TURN RIGHT INTO R560, PROCEED TO SHAMBECK, DROP OFF AND LOAD, MAKE A U-TURN AND PROCEED WITH R560 TO HEKPOORT TEMPORARY ALLOCATED TAXI RANK. DROP OFF AND LOAD
- 7.1.1.1 KRUGERSDORP MAIN TAXI RANK (Pretoria Street) (Origin), TSHEPISONG TEMPORARY ALLOCATED TAXI RANK (Destination) - GPWRDMKRUDITU0828(1000CD1001GN00050281)KRUGERSDORP MAIN TAXI RANK, TURN LEFT INTO PRETORIA STREET, PROCEED AND TURN RIGHT INTO PARDEKRAAL DRIVE AND LEFT INTO WINDSOR ROAD PROCEED AND TURN RIGHT INTO STATION ROAD, TURN RIGHT INTO TUDOR ROAD, LEFT INTO

MCLEAN STREET PROCEED AND TURN RIGHT INTO ADCOCK (R558), PROCEED AND TURN RIGHT INTO LERATONG MAIN TAXI RANK, DROP OFF AND TURN RIGHT INTO ADCOCK (R558), PROCEED INTO IMPALA ROAD (R558) TURN RIGHT AT THE SECOND TURN OFF INTO TSHEPISONG, DROP OFF AND LOAD, PROCEED TO EBUMNANDINI, DROP OFF AND LOAD, PROCEED AND TURN RIGHT INTO SANDPIPER STREET, LOAD AND OFF-LOAD, PROCEED TO KAGISO AVENUE, LOAD AND OFF-LOAD, TURN LEFT INTO OLD RANDFONTIEN ROAD, TURN RIGHT INTO K13, TURN LEFT INTO LIUPAARD STREET, TURN RIGHT INTO MARKET STREET, DROP OFF AT KRUGERSDORP LIBRARY, PROCEED AND TURN LEFT INTO COMMISSIONER STREET, DROP OFF AT ACKERMANS, PROCEED AND TURN RIGHT INTO FOUNTAIN STREET, DROP OFF, TURN RIGHT INTO PRETORIA STREET AND LEFT INTO KRUGERSDORP MAIN TAXI RANK.

- 7.1.1.1 KRUGERSDORP MAIN TAXI RANK (LUIPAARD STREET) (Origin), BRANDVLEI DROP OFF POINT AT RISING SUN STORE (Destination) - GPWRDMKRUDITU0831(1000CF1001G000050282)LUIPAARD STREET MAIN TAXI RANK, TURN LEFT INTO LUIPAARDS STREET, PROCEED INTO INDUSTRIAL ROAD, PROCEED LEFT INTO R24, PROCEED TO TARLTON POST OFFICE, LOAD AND OFF LOAD, TURN LEFT INTO R41, PROCEED TO BRANDVLEI RISING SUN SUPERMARKET, DROP OFF AND LOAD, AND RETURN SAME ROUTE TO LUIPAARD STREET MAIN TAXI RANK.RETURN USING SAME ROUTE
- 7.1.1.1 KRUGERSDORP MAIN TAXI RANK (LUIPAARD STREET) (Origin), MAGALIESBURG MAIN TAXI RANK (Destination) -GPWRDMKRUDITU0806(1000CF1001GK00050268)FROM LUIPAARD STREET MAIN TAXI RANK, TURN LEFT INTO LUIPAARD STREET INTO INDUSTRIA STREET, TURN LEFT INTO R24 PROCEED TO TARLTON, DROP OFF AND LOAD, PROCEED TO ORIENT, DROP OFF AND LOAD, PROCEED TO MAGALIESBURG TAXI RANK.

RETURN SAME ON ROUTE

7.1.1.1 KRUGERSDORP STATION MAIN TAXI RANK (Origin), RANDFONTEIN STATION MAIN TAXI RANK (Destination) -GPWRDMKRUDITU0803(1000CE1001G110050267)FROM KRUGERSDORP STATION TAXI RANK, TURN RIGHT INTO GEORGE NORTON STREET, TURN RIGHT INTO KRUGER STREET AND LEFT INTO MONUMENT STREET, TURN RIGHT INTO R28, DROP OFF AND LOAD AT LINDELANI, PROCEED TO ROAD HOUSE, DROP OFF AND LOAD PROCEED TO DELMAS MILLING COMPANY, DROP OFF AND LOAD, RIGHT INTO CEMETERY STREET,TURN LEFT INTO RAILWAY STREET PROCEED TO RANDFONTEIN STATION TAXI RANK AND

BACK THE SAME ROUTE TO KRUGERSDORP STATION TAXI RANK.

7.1.1.2 MAIN REEF (R28) (Krugersdorp) (Origin), R375 (Mareetsane) (Destination) -GPWRDM(KRUDITU)0816(135HA8632MQD10132918)FROM LUIPAARDSVLEI (MAIN REEF ROAD) TAXI RANK LOAD, TURN RIGHT MAIN REEF ROAD ONTO R28, TURN INTO DUNCAN, TURN RIGHT INTO BOTHA. PROCEED TO R47, PASS VENTERSDORP VIA COLIGNY, AND TURN RIGHT INTO R505. PROCEED AND TURN LEFT INTO R61 WHICH BECOMES R11. PROCEED AND TURN RIGHT INTO R375. TURN LEFT ONTO GRAVEL ROAD INTO KHUNWANA AND RETURN ON THE SAME ROUTE.

7.1.1.2 KRUGERSDORP STATION MAIN TAXI RANK (Origin), Burgersfort Taxi Rank (Destination) -GPWRDM(KRUDITU)0824(1000CE5000ZA10132917)FROM KAGISO LERATONG MAIN TAXI RANK LOAD, TURN RIGHT INTO ADCOCK STREET, TURN RIGHT INTO MAIN REEF ROAD TO RANDFONTEIN, PROCEED AND TURN RIGHT INTO M13 PROCEED STRAIGHT AND JOIN R28, PROCEED STRAIGHT AND JOIN N1, OFF RAMP INTO ZAMBEZI TURN LEFT INTO MOLOTO ROAD PROCEED AND TURN RIGHT INTO DENNILTON GROBLERSDAL ROAD PROCEED STRAIGHT AND TURN LEFT INTO R25, PROCEED STRAIGHT AND PASS GROBLERSDAL, PASS MOTETEMA, PASS TAFELKOP, PROCEED TO JANE FURSE PROCEED STRAIGHT INTO BURGERSFORT TAXI RANK, DROP OFF AND LOAD RETURN BACK THE SAME ROUTE.

FROM KRUGERSDORP MAIN TAXI RANK LOAD, PROCEED STRAIGHT INTO FOUNTAIN STREET, TURN RIGHT INTO VON BRANDIS STREET, TURN RIGHT INTO FOURTH AVENUE, TURN LEFT INTO ROBERT BROOM STREET, TURN RIGHT INTO R563, PROCEED INTO FOURWAY STOP, PROCEED AND PASS STERKFONTEIN HOSPITAL, PROCEED STRAIGHT INTO MARUPENG, PROCEED STRAIGHT INTO FESTIVE, PROCEED AND TURN LEFT INTO R560 TO BEKKERSKOOL, PROCEED STRAIGHT INTO SCHUMBURG SCHOOL, PROCEED STRAIGHT AND PASS SKEERPOORT DROP OF AND LOAD, PROCEED AND TURN LEFT INTO R511, TURN RIGHT INTO CROCODILE ROAD, PROCEED STRAIGHT INTO BRITS MAIN TAXI RANK DROP OFF AND LOAD, AND RETURN BACK SAME ROUTE TO KRUGERSDORP MAIN TAXI RANK.

7.1.1.2 KAGISO (Kagiso Ext) (Origin), Luipaardsvlei (Krugersdorp) (Destination) -GPWRDM(KRUDITU)0802(135EVF1204SM00132916)FROM KAGISO EXT.12 TEMPORARY ALLOCATED TAXI RANK, LOAD, TURN RIGHT INTO GEBA STREET, PROCEED AND PASS MAIN REEF ROAD, LOAD AND OFFLOAD, PROCEED AND TURN LEFT INTO SEBENZISA DRIVE, PROCEED AND TURN RIGHT INTO KAGISO AVENUE, PROCEED TO KAGISO 1, TURN RIGHT INTO DASTILE STREET, PROCEED AND TURN LEFT INTO AINSLIE AVENUE, PROCEED AND TURN LEFT INTO MACLEAN STREET, PROCEE AND TURN RIGHT INTO TUDOR ROAD, PROCEED AND TURN LEFT INTO STATION ROAD, PROCEED AND TURN RIGHT INTO WINSOR ROAD, PROCEED AND TURN MAIN REEF ROAD, PROCEE AND TURN RIGHT INTO BARRAT ROAD, PROCEED AND TURN RIGHT INTO THE LUIPAARDSVLEI STATION MAIN TAXI RANK, DROP OFF AND LOAD

DROP OFF AND PICK UP ALONG THE ROUTE.

RETURN ROUTE THE SAME UNTIL SEBENZISA DRIVE:

TURN RIGHT INTO SEBENZISA DRIVE, PROCEED TO RIVERSIDE, TURN LEFT INTO MOOROSI STREET, PROCEED AND TURN LEFT INTO THEMBA DRIVE, PROCEED AND TURN RIGHT INTO KAGISO AVENUE, PROCEED PASS KAGISO MALL, PROCEED AND PASS OLD RANDFONTEIN ROAD, PROCEED AND PASS KAGISO EXT 9, PROCEED INTO SAN PIPER STREET, PROCEED AND TURN LEFT INTO GEBA STREET, PROCEED AND TURN RIGHT INTO KAGISO EXT. 12 TEMPORARY ALLOCATED TAXI RANK, DROP OFF AND LOAD.

- 1) AOGPGP0116683 2) GA DLAMINI 5601145636080 5
- New OL 4) not available

3) P.O.BOX 4882, LUIPAARDSVLEI, LUIPAARDSVLEI, 1743 KRUGERSDORP & DISTRICT TAXI UNION 5) 1 x 13 (Seating)

Gazette Number: GPGWR147 (15 Jun 2015)

- 6)
- 7.1.) Proposed List of Routes
- 7.1.1.) Minibus taxi-type service
- 7.1.1.1. KRUGERSDORP MAIN TAXI RANK (LUIPAARD STREET) (Origin), KROMDRAAI TEMPORARY ALLOCATED TAXI RANK (Destination) - GPWRDMKRUDITU0832(1000CF1001GP00050279)FROM KRUGERSDORP MAIN TAXI RANK, LOAD, TURN RIGHT INTO FOUNTAIN STREET, TURN RIGHT INTO FOURTH STREET, TURN LEFT INTO ROBERT BROOM STREET, AND TURN RIGHT INTO R563 TO STERKFONTEIN, DROP OFF AND LOAD, PROCEED AND TURN RIGHT INTO KROMDRAAI ROAD, PROCEED INTO KROMDRAAI TEMPORARY ALLOCATED TAXI RANK. DROP OFF AND LOAD. RETURN BACK USING SAME ROUTE.
- 7.1.1.2. KRUGERSDORP MAIN TAXI RANK (LUIPAARD STREET) (Origin), HEKPOORT TEMPORARY ALLOCATED TAXI RANK (Destination) - GPWRDMKRUDITU0834(1000CF1001GR00050280)FROM KRUGERSDORP MAIN TAXI RANK, LOAD, TURN RIGHT INTO FOUNTAIN STREET, TURN RIGHT INTO FOURTH STREET, TURN LEFT INTO ROBERT BROOM STREET, AND TURN RIGHT INTO R563 TO STERKFONTEIN, DROP OFF AND LOAD, PROCEED TO T-JUNCTION TURN RIGHT INTO R560, PROCEED TO SHAMBECK, DROP OFF AND LOAD, MAKE A U-TURN AND PROCEED WITH R560 TO HEKPOORT TEMPORARY ALLOCATED TAXI RANK. DROP OFF AND LOAD
- 7.1.1.3. KRUGERSDORP MAIN TAXI RANK (Pretoria Street) (Origin), TSHEPISONG TEMPORARY ALLOCATED TAXI RANK (Destination) - GPWRDMKRUDITU0828(1000CD1001GN00050281)KRUGERSDORP MAIN TAXI RANK, TURN LEFT INTO PRETÓRIA STREET, PROCEED AND TURN RIGHT INTO PÁRDEKRAAL DRIVE AND LEFT INTÓ WINDSOR ROAD PROCEED AND TURN RIGHT INTO STATION ROAD, TURN RIGHT INTO TUDOR ROAD, LEFT INTO MCLEAN STREET PROCEED AND TURN RIGHT INTO ADCOCK (R558), PROCEED AND TURN RIGHT INTO LERATONG MAIN TAXI RANK, DROP OFF AND TURN RIGHT INTO ADCOCK (R558), PROCEED INTO IMPALA ROAD (R558) TURN RIGHT AT THE SECOND TURN OFF INTO TSHEPISONG, DROP OFF AND LOAD, PROCEED TO EBUMNANDINI, DROP OFF AND LOAD, PROCEED AND TURN RIGHT INTO SANDPIPER STREET, LOAD AND OFF-LOAD, PROCEED TO KAGISO AVENUE, LOAD AND OFF-LOAD, TURN LEFT INTO OLD RANDFONTIEN ROAD. TURN RIGHT INTO K13, TURN LEFT INTO LIUPAARD STREET, TURN RIGHT INTO MARKET STREET, DROP OFF AT KRUGERSDORP LIBRARY, PROCEED AND TURN LEFT INTO COMMISSIONER STREET, DROP OFF AT ACKERMANS, PROCEED AND TURN RIGHT INTO FOUNTAIN STREET, DROP OFF, TURN RIGHT INTO PRETORIA STREET AND LEFT INTO KRUGERSDORP MAIN TAXI RANK.
- 7.1.1.4. KRUGERSDORP MAIN TAXI RANK (LUIPAARD STREET) (Origin), BRANDVLEI DROP OFF POINT AT RISING SUN STORE (Destination) - GPWRDMKRUDITU0831(1000CF1001GO00050282)LUIPAARD STREET MAIN TAXI RANK, TURN LÈFT INTO LUIPAARDS STREET, PROCEED INTO INDUSTRIAL RÓAD, PROCEED LEFT INTO R24, PROCEED TO TARLTON POST OFFICE, LOAD AND OFF LOAD, TURN LEFT INTO R41, PROCEED TO BRANDVLEI RISING SUN SUPERMARKET, DROP OFF AND LOAD, AND RETURN SAME ROUTE TO LUIPAARD STREET MAIN TAXI RANK RETURN USING SAME ROUTE
- 7.1.1.5. KAGISO (Kagiso Ext) (Origin), Luipaardsvlei (Krugersdorp) (Destination) -GPWRDM(KRUDITÚ)0802(135EVF1204SM00132916)FRÓM KAGISO EXT.12 TEMPORARY ALLOCATED TAXI RANK, LOAD, TURN RIGHT INTO GEBA STREET, PROCEED AND PASS MAIN REEF ROAD, LOAD AND OFFLOAD, PROCEED AND TURN LEFT INTO SEBENZISA DRIVE, PROCEED AND TURN RIGHT INTO KAGISO AVENUE. PROCEED TO KAGISO 1, TURN RIGHT INTO DASTILE STREET, PROCEED AND TURN LEFT INTO AINSLIE AVENUE, PROCEED AND TURN LEFT INTO MACLEAN STREET, PROCEE AND TURN RIGHT INTO TUDOR ROAD, PROCEED AND TURN LEFT INTO STATION ROAD, PROCEED AND TURN RIGHT INTO WINSOR ROAD, PROCEED AND TURN MAIN REEF ROAD, PROCEE AND TURN RIGHT INTO BARRAT ROAD, PROCEED AND TURN RIGHT INTO THE LUIPAARDSVLEI STATION MAIN TAXI RANK, DROP OFF AND LOAD

DROP OFF AND PICK UP ALONG THE ROUTE.

RETURN ROUTE THE SAME UNTIL SEBENZISA DRIVE:

TURN RIGHT INTO SEBENZISA DRIVE, PROCEED TO RIVERSIDE, TURN LEFT INTO MOOROSI STREET, PROCEED AND TURN LEFT INTO THEMBA DRIVE, PROCEED AND TURN RIGHT INTO KAGISO AVENUE, PROCEED PASS KAGISO MALL, PROCEED AND PASS OLD RANDFONTEIN ROAD, PROCEED AND PASS KAGISO EXT 9, PROCEED INTO SAN PIPER STREET, PROCEED AND TURN LEFT INTO GEBA STREET, PROCEED AND TURN RIGHT INTO KAGISO EXT. 12 TEMPORARY ALLOCATED TAXI RANK, DROP OFF AND LOAD.

7.1.1.6. KAGISO EXT. 12 TEMPORARY ALLOCATED TAXI RANK (Origin), KRUGERSDORP KEY-WEST SHOPPING CENTER MAIN TAXI RANK (Destination) - GPWRDMKRUDITU0809(1001GF1000CG00050263)FROM KAGISO EXT. 12 TEMPORARY ALLOCATED TÁXI RANK, TURN RIGHT INTO GEBA STREET, PROCÉED AND PASS MAIN REEF

ROAD, LOAD AND OFFLOAD, PROCEED AND TURN LEFT INTO SEBENZISA DRIVE, PROCEED AND TURN RIGHT INTO KAGISO AVENUE, PROCEED TO KAGISO 1, TURN RIGHT INTO DASTILE STREET, PROCEED AND TURN LEFT INTO AINSLIE AVE, PROCEED AND TURN LEFT INTO MACLEAN STREET, PROCEED AND TURN RIGHT INTO TUDOR ROAD, PROCEED AND TURN LEFT INTO STATION ROAD, PROCEED AND TURN RIGHT INTO WINSOR ROAD, PROCEED AND TURN LEFT INTO MAIN REEF ROAD, PROCEED AND TURN RIGHT INTO BARRAT ROAD, TURN LEFT RESNICK STREET, PROCEED AND TURN LEFT INTO VOORTREKKER ROAD, PASS MONUMENT MALL, PROCEED AND PASS ATHOS CENTER, PROCEED INTO VILJOEN STREET, TURN RIGHT INTO CECIL KNIGHT STREET, PROCEED AND TURN RIGHT INTO RANT-EN-DAL SHOPPING COMPLEX AT CNR ROBERT BROOM DRIVE AND CECIL KNIGHT STREETS, DROP OFF, TURN LEFT AND RETURN TO CECIL KNIGHT STREET, PASS VILJOEN STREET, PROCEED AND TURN LEFT INTO KEY-WEST SHOPPING CENTER TAXI RANK.

PICK UP AND DROP OFF ALONG THE ROUTE.

7.1.1.7. KAGISO EXT. 12 TEMPORARY ALLOCATED TAXI RANK (Origin), KRUGERSDORP MAIN TAXI RANK (Pretoria Street) (Destination) - GPWRDMKRUDITU0802(1001GF1000CD00050262)FROM KAGISO EXT. 12 TEMPORARY ALLOCATED TAXI RANK, TURN RIGHT INTO GEBA STREET, PROCEED AND PASS MAIN REEF ROAD, LOAD AND OFFLOAD, PROCEED AND TURN LEFT INTO SEBENZISA DRIVE, PROCEED AND TURN RIGHT INTO KAGISO AVENUE, PROCEED TO KAGISO 1, TURN RIGHT INTO DASTILE STREET, PROCEED AND TURN LEFT INTO KAGISO AVENUE, PROCEED AND TURN LEFT INTO MACLEAN STREET, PROCEED AND TURN LEFT INTO TUDOR ROAD, PROCEED AND TURN LEFT INTO STATION ROAD, PROCEED AND TURN RIGHT INTO TUDOR ROAD, PROCEED AND TURN LEFT INTO STATION ROAD, PROCEED AND TURN RIGHT INTO R28 PAARDEKRAAL ROAD, TURN LEFT INTO COMMISSIONER STREET, TURN RIGHT INTO FOUNTAIN STREET, PROCEED AND TURN RIGHT INTO PRETORIA STREET, PROCEED AND STREET, PROCEED AND TURN RIGHT INTO R28 PAARDEKRAAL ROAD, TURN LEFT INTO COMMISSIONER STREET, TURN RIGHT INTO FOUNTAIN STREET, PROCEED AND TURN RIGHT INTO PRETORIA STREET, PROCEED AND TURN RIGHT INTO FOUNTAIN STREET, PROCEED AND TURN RIGHT INTO PRETORIA STREET, PROCEED AND TURN RIGHT INTO FOUNTAIN STREET, PROCEED AND TURN RIGHT INTO PRETORIA STREET, PROCEED AND TURN RIGHT INTO FOUNTAIN STREET, PROCEED AND TURN RIGHT INTO PRETORIA STREET, PROCEED AND TURN RIGHT INTO FOUNTAIN STREET, PROCEED AND TURN RIGHT INTO PRETORIA STREET, PROCEED AND TURN RIGHT INTO FOUNTAIN STREET, PROCEED AND TURN RIGHT INTO PRETORIA STREET, PROCEED AND FOUNTAIN STREET, PROCEED AND TURN RIGHT INTO PRETORIA STREET, PROCEED AND FOUNTAIN STREET, PROCEED AND TURN RIGHT INTO PRETORIA STREET, PROCEED AND TURN RIGHT INTO FOUNTAIN STREET, PROCEED AND TURN RIGHT INTO PRETORIA STREET, PROCEED AND FOUNTAIN STREET, PROCEED AND TURN RIGHT INTO PRETORIA STREET, PROCEED AND FOUNTAIN FOUNTAIN STREET, PROCEED AND TURN RIGHT INTO PRETORIA STREET, PROCEED AND FOUNTAIN FOUNTAIN STREET, PROCEED AND TURN RIGHT INTO PRETORIA STREET, PROCEED AND FOUNTAIN FOUNTAIN STREET, PROCEED AND FOUNTAIN FOUNTAIN FOUNTAIN FOUNTAIN

ALTENATIVE ROUTE:

FROM CNR SEBENZISA AND KAGISO DRIVE MINI RANK, TURN LEFT INTO SEBENZISA DRIVE, PROCEED AND PASS KAGISO AVENUE, PROCEED AND TURN LEFT INTO MOOROSI STREET, PROCEED AND TURN LEFT INTO THEMBA DRIVE, PROCEED AND TURN LEFT INTO KAGISO AVENUE, PROCEED AND TURN LEFT INTO OTLEGA DRIVE, PROCEED AND TURN RIGHT INTO K13, PROCEED INTO PAARDEKRAAL DRIVE R28, PROCEED AND TURN LEFT INTO K13, PROCEED INTO PAARDEKRAAL DRIVE R28, PROCEED AND TURN LEFT INTO K13, PROCEED AND TURN RIGHT INTO MARKET STREET, PROCEED AND TURN LEFT INTO COMMISSIONER STREET, PROCEED AND TURN RIGHT INTO FOUNTAIN STREET, PROCEED AND TURN RIGHT INTO FOUNTAIN STREET, PROCEED AND TURN RIGHT INTO FOUNTAIN STREET, PROCEED AND TURN RIGHT INTO PRETORIA STREET, PROCEED AND ENTER THE KRUGERSDORP PRETORIA STREET MAIN TAXI RANK.

7.1.1.8. KAGISO EXT. 12 TEMPORARY ALLOCATED TAXI RANK (Origin), MONUMENT ATHOS CENTER TEMPORARY TAXI RANK (Destination) - GPWRDMKRUDITU0815(1001GF1001GL00050261)FROM KAGISO EXT. 12 TEMPORARY ALLOCATED TAXI RANK, TURN RIGHT INTO GEBA STREET, PROCEED AND CROSS MAIN REEF ROAD, LOAD AND PROCEED AND TURN LEFT INTO SEBENZISA DRIVE, PROCEED AND TURN RIGHT INTO KAGISO AVENUE, PROCEED TO KAGISO 1, TURN RIGHT INTO DASTILE STREET, PROCEED AND TURN LEFT INTO AINSLIE AVE, PROCEED AND TURN LEFT INTO MACLEAN STREET, PROCEED AND TURN RIGHT INTO TUDOR ROAD, PROCEED AND TURN LEFT INTO STATION ROAD, PROCEED AND TURN RIGHT INTO TUDOR ROAD, PROCEED AND TURN LEFT INTO STATION ROAD, PROCEED AND TURN RIGHT INTO WINSOR ROAD, PROCEED AND TURN LEFT MAIN REEF ROAD, PROCEED AND TURN RIGHT INTO BARRAT ROAD, TURN LEFT RESNICK STREET, PROCEED AND TURN LEFT INTO VOORTREKKER ROAD, PROCEED AND TURN RIGHT INTO ATHOS CENTER TEMPORARY ALLOCATED TAXI RANK.RETURN USING SAME ROUTE.

7.1.1.9. KRUGERSDORP STATION MAIN TAXI RANK (Origin), Burgersfort Taxi Rank (Destination) -

GPWRDM(KRUDITU)0824(1000CE5000ZA10132917)FROM KAGISO LERATONG MAIN TAXI RANK LOAD, TURN RIGHT INTO ADCOCK STREET, TURN RIGHT INTO MAIN REEF ROAD TO RANDFONTEIN, PROCEED AND TURN RIGHT INTO M13 PROCEED STRAIGHT AND JOIN R28, PROCEED STRAIGHT AND JOIN N1, OFF RAMP INTO ZAMBEZI TURN LEFT INTO MOLOTO ROAD PROCEED AND TURN RIGHT INTO DENNILTON GROBLERSDAL ROAD PROCEED STRAIGHT AND TURN LEFT INTO R25, PROCEED STRAIGHT AND PASS GROBLERSDAL, PASS MOTETEMA, PASS TAFELKOP, PROCEED TO JANE FURSE PROCEED STRAIGHT INTO BURGERSFORT TAXI RANK, DROP OFF AND LOAD

RETURN BACK THE SAME ROUTE.

FROM KRUGERSDORP MAIN TAXI RANK LOAD, PROCEED STRAIGHT INTO FOUNTAIN STREET, TURN RIGHT INTO VON BRANDIS STREET, TURN RIGHT INTO FOURTH AVENUE, TURN LEFT INTO ROBERT BROOM STREET, TURN RIGHT INTO R563, PROCEED INTO FOURWAY STOP, PROCEED AND PASS STERKFONTEIN HOSPITAL, PROCEED STRAIGHT INTO MARUPENG, PROCEED STRAIGHT INTO FESTIVE, PROCEED AND TURN LEFT INTO R560 TO BEKKERSKOOL, PROCEED STRAIGHT INTO SCHUMBURG SCHOOL, PROCEED STRAIGHT AND PASS SKEERPOORT DROP OF AND LOAD, PROCEED AND TURN LEFT INTO R511, TURN RIGHT INTO CROCODILE ROAD, PROCEED STRAIGHT INTO BRITS MAIN TAXI RANK DROP OFF AND LOAD, AND RETURN BACK SAME ROUTE TO KRUGERSDORP MAIN TAXI RANK.

7.1.1.1 MAIN REEF (R28) (Krugersdorp) (Origin), R375 (Mareetsane) (Destination) -

GPWRDM(KRUDÍTU)0816(135HA8632MQD10132918)FROM LUIPAARDŠVLEI (MAIN REEF ROAD) TAXI RANK LOAD, TURN RIGHT MAIN REEF ROAD ONTO R28, TURN INTO DUNCAN, TURN RIGHT INTO BOTHA. PROCEED TO R47, PASS VENTERSDORP VIA COLIGNY, AND TURN RIGHT INTO R505. PROCEED AND TURN LEFT INTO R61 WHICH BECOMES R11. PROCEED AND TURN RIGHT INTO R375. TURN LEFT ONTO GRAVEL ROAD INTO KHUNWANA AND RETURN ON THE SAME ROUTE.

7.1.1.1 KRUGERSDORP MAIN TAXI RANK (LUIPAARD STREET) (Origin), MAGALIESBURG MAIN TAXI RANK (Destination) -GPWRDMKRUDITU0806(1000CF1001GK00050268)FROM LUIPAARD STREET MAIN TAXI RANK, TURN LEFT INTO LUIPAARD STREET INTO INDUSTRIA STREET, TURN LEFT INTO R24 PROCEED TO TARLTON, DROP OFF AND LOAD, PROCEED TO ORIENT, DROP OFF AND LOAD, PROCEED TO MAGALIESBURG TAXI RANK.

RETURN SAME ON ROUTE

7.1.1.1 KRUGERSDORP STATION MAIN TAXI RANK (Origin), RANDFONTEIN STATION MAIN TAXI RANK (Destination) -GPWRDMKRUDITU0803(1000CE1001G110050267)FROM KRUGERSDORP STATION TAXI RANK, TURN RIGHT INTO GEORGE NORTON STREET, TURN RIGHT INTO KRUGER STREET AND LEFT INTO MONUMENT STREET, TURN RIGHT INTO R28, DROP OFF AND LOAD AT LINDELANI, PROCEED TO ROAD HOUSE, DROP OFF AND LOAD PROCEED TO DELMAS MILLING COMPANY, DROP OFF AND LOAD, RIGHT INTO CEMETERY STREET,TURN LEFT INTO RAILWAY STREET PROCEED TO RANDFONTEIN STATION TAXI RANK AND

BACK THE SAME ROUTE TO KRUGERSDORP STATION TAXI RANK.

- 7.1.1.1 KRUGERSDORP MAIN TAXI RANK (Pretoria Street) (Origin), WESTGATE SHOPPING MALL MAIN TAXI RANK (Destination) - GPWRDMKRUDITU0813(1000CD1001GC10050266)FROM KRUGERSDORP MAIN TAXI RANK, TURN LEFT INTO PRETORIA STREET, LEFT INTO MARKET STREET, LEFT INTO R28, RIGHT INTO VOORTREKKERS STREET, PROCEED AND PASS ANTHOS CENTRE, DROP OFF AND LOAD, PROCEED TO MONUMENT MALL, DROP OFF AND LOAD, PROCEED TO WITPOORTJIE STATION, DROP OFF AND LOAD, PROCEED TO WILROGATE, DROP OFF, TURN RIGHT INTO RUHAMAH DRIVE, TURN LEFT INTO BONY-DOONE STREET, TURN LEFT INTO WESTGATE TAXI RANK AND BACK SAME ROUTE
- 7.1.1.1 KAGISO EXT. 12 TEMPORARY ALLOCATED TAXI RANK (Origin), LUIPAARDSVLEI STATION MAIN TAXI RANK (Destination) - GPWRDMKRUDITU0801(1001GF1000CV00050265)FROM KAGISO EXT.12 TEMPORARY ALLOCATED TAXI RANK, TURN RIGHT INTO GEBA STREET, PROCEED AND PASS MAIN REEF ROAD, LOAD AND OFFLOAD, PROCEED AND TURN LEFT INTO SEBENZISA DRIVE, PROCEED AND TURN RIGHT INTO KAGISO AVENUE, PROCEED TO KAGISO 1, TURN RIGHT INTO DASTILE STREET, PROCEED AND TURN LEFT INTO AINSLIE AVENUE, PROCEED AND TURN LEFT INTO MACLEAN STREET, PROCEE AND TURN RIGHT INTO TUDOR ROAD, PROCEED AND TURN LEFT INTO MACLEAN STREET, PROCEE AND TURN RIGHT INTO TUDOR ROAD, PROCEED AND TURN LEFT INTO STATION ROAD, PROCEED AND TURN RIGHT INTO WINSOR ROAD, PROCEED AND TURN MAIN REEF ROAD, PROCEE AND TURN RIGHT INTO BARRAT ROAD, PROCEED AND TURN RIGHT INTO THE LUIPAARDSVLEI STATION MAIN TAXI RANK.

DROP OFF AND PICK UP ALONG THE ROUTE.

RETURN ROUTE THE SAME UNTIL SEBENZISA DRIVE:

TURN RIGHT INTO SEBENZISA DRIVE, PROCEED TO RIVERSIDE, TURN LEFT INTO MOOROSI STREET, PROCEED AND TURN LEFT INTO THEMBA DRIVE, PROCEED AND TURN RIGHT INTO KAGISO AVENUE, PROCEED PASS KAGISO MALL, PROCEED AND PASS OLD RANDFONTEIN ROAD, PROCEED AND PASS KAGISO EXT 9, PROCEED INTO SAN PIPER STREET, PROCEED AND TURN LEFT INTO GEBA STREET, PROCEED AND TURN RIGHT INTO KAGISO EXT. 12 TEMPORARY ALLOCATED TAXI RANK

7.1.1.1 KAGISO EXT. 12 TEMPORARY ALLOCATED TAXI RANK (Origin), BOLITONIA MILL STREET DROP OFF POINT (Destination) - GPWRDMKRUDITU0811(1001GF1001GJ00050264)FROM KAGISO EXT. 12 TEMPORARY ALLOCATED TAXI RANK, TURN RIGHT INTO GEBA STREET, PROCEED AND PASS MAIN REEF ROAD, LOAD AND OFFLOAD, PROCEED AND TURN LEFT INTO SEBENZISA DRIVE, PROCEED AND TURN RIGHT INTO KAGISO AVENUE, PROCEED TO KAGISO 1, TURN RIGHT INTO DASTILE STREET, PROCEED AND TURN LEFT INTO AINSLIE AVE, PROCEED AND TURN LEFT INTO MACLEAN STREET, PROCEED AND TURN RIGHT INTO TUDOR ROAD, PROCEED AND TURN LEFT INTO STATION ROAD, PROCEED AND TURN RIGHT INTO WINSOR ROAD, PROCEED AND TURN RIGHT R28 PAARDEKRAAL ROAD, TURN LEFT LUIPAARD STREET, PROCEED AND TURN LEFT INTO MILL STREET DROP OFF POINT,

RETURN TO PRETORIA STREET MAIN TAXI RANK: USING THE FOLLOWING ROUTE: FROM MILL STREET TURN RIGHT TURN RIGHT INTO LUIPAARD STREET, PROCEED AND TURN LEFT INTO KRUGER STREET, TURN LEFT INTO PETORIA STREET, RIGHT INTO THE PRETORIA STREET MAIN RANK.

7.1.1.1 KRUGERSDORP MAIN TAXI RANK (Pretoria Street) (Origin), MULDERSDRIFT KOEDOE CAFE TEMPORARY ALLOCATED TAXI RANK (Destination) - GPWRDMKRUDITU0804(1000CD1001GG00050272)KRUGERSDORP PRETORIA STREET TAXI RANK, TURN LEFT INTO PRETORIA STREET, LEFT INTO MARKET STREET PROCEED ONTO THE R28 KADIMA COUNTRY CLUB, DROP OFF AND LOAD, PROCEED TO CHANCLIFF, DROP OFF, PROCEED TO PINEHAVEN GARAGE, DROP OFF AND LOAD, PROCEED AND OFFRAMP AND TURN RIGHT INTO OLD PRETORIA ROAD TO MULDER'S DRIFT CBD, DROP OFF AND LOAD, PROCEED AND RIGHT INTO BEYERS NAUDE, TURN LEFT INTO OLD PRETORIA ROAD, PROCEED TO LION PARK, DROP OFF AND LOAD, PROCEED

TO KUDOE CAFÉ, DROP OFF AND LOAD.

RETURN ON SAME ROUTE.

7.1.1.1 KRUGERSDORP MAIN TAXI RANK (LUIPAARD STREET) (Origin), KOSTER MAIN TAXI RANK (Destination) -GPWRDMKRUDITU0808(1000CF1001GH00050273)KRUGERSDORP STATION TAXI RANK, TURN RIGHT INTO GEORGE NORTON STREET, TURN RIGHT INTO KRUGER STREET, TURN LEFT INTO LUIPAARD STREET, PROCEED INTO INDUSTRIA STREET, PROCEEDS INTO R24 TO TARLTON PASS MAGALIESBURG, TURN LEFT INTO THE R509, PROCEED PASS DERBY, PROCEED TO KOSTER, PROCEED AND TURN RIGHT INTO TAXI RANK AND

RETURN ON SAME ROUTE DROP OFF AND LOAD ALONG THE ROUTE.

7.1.1.1 KRUGERSDORP STATION MAIN TAXI RANK (Origin), PARK CITY MAIN TAXI RANK (Johannesburg) (Destination) -GPWRDMKRUDITU0814(1000CE1000Z710050274)KRUGERSDORP STATION TAXI RANK, TURN RIGHT INTO MARKET STREET, PROCEED AND TURN RIGHT INTO LUIPAARD STREET, PROCEED INTO COMMISSIONER, TURN LEFT INTO BARRATT ROAD, PROCEED PASS LUIPAARDSVLEI STATION, PROCEED AND TURN RIGHT INTO VOORTREKKER ROAD, PROCEED INTO ONDEKKERS ROAD, PROCEED PASS WILROGATE, PROCEED PASS WESTGATE SHOPPING CENTRE, PROCEED DROP OFF AND LOAD AT HORIZON VIEW, PROCEED DROP OFF AND LOAD AT FLORIDA JUNCTION, PROCEED AND DROP OFF AND LOAD AT FLORA CENTRE, PROCEED AND PASS HENDRIK POTGIETER INTERSECTION, PROCEED TO NEWLANDS, BRIXTON, OFF-LOAD. PROCEED TO BRAAMFONTEIN INTO SMITH STREET, TURN RIGHT INTO HARRISON STREET, PROCEED AND TURN LEFT INTO DEVILLIERS STREET, PROCEED AND TURN LEFT INTO WANDERERS STREET, TURN LEFT INTO PARK CITY MAIN TAXI RANK.

RETURN ROUTE

TURN RIGHT INTO WANDERERS STREET, TURN RIGHT INTO DEVILLIERS STREET, RIGHT INTO RISSIK STREET, PROCEED AND TURN LEFT INTO WOLMARANS STREET, PROCEED TO BRAAMFONTEIN, BRIXTON, NEWLANDS, DROP OFF AND LOAD, PROCEED INTO ONDEKKERS ROAD, FLORA CENTRE, DROP OFF AND LOAD, FLORIDA JUNCTION, DROP OFF AND LOAD, HORIZON VIEW, DROP OFF AND LOAD, PROCEED TO WESTGATE SHOPPING CENTRE, DROP OFF, PROCEED TO WILROGATE, DROP OFF, PROCEED TO WITPOORTJIE STATION, DROP OFF, PROCEED AND TURN LEFT INTO BARRATT ROAD, PROCEED TO LUIPAARDSVLEI STATION, DROP OFF, PROCEED AND TURN RIGHT INTO COMMISSIONER STREET, TURN LEFT INTO LUIPAARD STREET, TURN LEFT INTO MARKET STREET AND LEFT INTO KRUGERSDORP STATION MAIN TAXI RANK.

- 7.1.1.1 KRUGERSDORP MAIN TAXI RANK (LUIPAARD STREET) (Origin), MAGALIESBURG MAIN TAXI RANK (Destination) -GPWRDMKRUDITU0812(1000CF1001GK00050275)LUIPAARD STREET MAIN TAXI RANK LEFT INTO LUIPAARD STREET INTO INDUSTRIA STREET, LEFT INTO R24, PROCEED TO TARLTON, DROP OFF AND LOAD, PROCEED TO ORIENT, DROP OFF AND LOAD, PROCEED TO MAGALIESBURG MAIN TAXI RANK AND PROCEED AND TURN LEFT TO R509, RIGHT INTO THEMBALETHU STREET, PROCEED INTO BLAAUWBANK (MOGALE TOWNSHIP) DROP OFF ONLY AND LOAD ON RETURN TO THE MAGALIESBURG MAIN RANK AND RETURN THE SAME ROUTE, DROP OFF AND LOAD TO LUIPAARD STREET MAIN TAXI RANK. RETURN SAME ROUTE
- 7.1.1.2 KRUGERSDORP KEY-WEST SHOPPING CENTER MAIN TAXI RANK (Origin), CARLETONVILLE MAIN TAXI RANK (Destination) GPWRDMKRUDITU0830(1000CG10000M10050276)FROM KEY-WEST TAXI RANK, TURN INTO PAARDEKRAAL AVENUE, PROCEED AND TURN RIGHT INTO WINDSOR ROAD, PROCEED INTO MAIN REEF ROAD, PROCEED AND TURN RIGHT INTO R559, PROCEED AND PASS FINSBURY, PROCEED AND PASS THE HIGHWAY SPAR, PROCEED AND PASS VLEIKOP, PROCEED AND TURN RIGHT INTO R501, PROCEED PASS BLYBANK, PROCEED AND PASS RAILWAY STREET, PROCEED AND TURN LEFT INTO ANNAN ROAD, PROCEED AND TURN RIGHT INTO ONYX, PROCEED AND TURN LEFT INTO CARLTONVILLE MAIN TAXI RANK.

RETURN USING THE SAME ROUTE

- 7.1.1.2 KEY-WEST TEMPORARY ALLOCATRED TAXI RANK (KRUGERSDORP) (Origin), BEKKERSDAL MAIN TAXI RANK (WESTONARIA) (Destination) - GPWRDMKRUDITU0821(1001GS10001410050277)FROM KRUGERSDORP (KEY-WEST) TEMPORARY ALLOCATED TAXI RANK, TURN RIGHT PAARDEKRAAL DRIVE, TURN RIGHT INTO WINDSOR ROAD, R28, PROCEED INTO MAIN REEF ROAD, PROCEED TO RANDFONTEIN, PROCEED AND TURN LEFT INTO KGOMOYATLHABA, PROCEED TO BEKKERSDAL MAIN TAXI RANK AND BACK ON THE SAME ROUTE TO KRUGERSDORP (KEY-WEST) TEMPORARY ALLOCATED TAXI RANK. RETURN BACK THE SAME ROUTE
- 7.1.1.2 KRUGERSDORP STATION MAIN TAXI RANK (Origin), HEUNINGKLIP TEMPORARY ALLOCATED TAXI RANK (

Pineheaven Loading Area) (Destination) - GPWRDMKRUDITU0833(1000CE1001GQ00050278)FROM KRUGERSDORP MAIN TAXI RANK, LOAD, TURN LEFT INTO FOUNTAIN STREET PROCEED INTO PRETORIA STREET, TURN LEFT INTO MARKET STREET, PROCEED AND TURN LEFT INTO PAARDEKRAAL ROAD, PROCEED STRAIGHT INTO R28, PROCEED TO PINEHEAVEN, TURN INTO N14, PROCEED TO HEUNINGKLIP, DROP OFF AND LOAD, PROCEED TO KROMDRAAI, MAKE A U-TURN AND RETURN BACK TO PINEHEAVEN TEMPORARY ALLOCATED TAXI RANK.

RETURN BACK USING SAME ROUTE.

- 1) AOGPGP0116940 2) IS SERACHE 6411110883082 9
- New OL 4) not available
- 6)

- 3) 4799 BOIKETLE STREET, KAGISO 2, JHB, 1754 **KRUGERSDORP & DISTRICT TAXI UNION**
- 5) 1 x 13 (Seating) Gazette Number: GPGWR147 (15 Jun 2015)

- 7.1.) Proposed List of Routes 7.1.1.) Minibus taxi-type service
- 7.1.1.1. KRUGERSDORP STATION MAIN TAXI RANK (Origin), PARK CITY MAIN TAXI RANK (Johannesburg) (Destination) -GPWRDMKRUDITU0814(1000CE1000Z710050274)KRUGERSDORP STATION TAXI RANK, TURN RIGHT INTO MARKET STREET, PROCEED AND TURN RIGHT INTO LUIPAARD STREET, PROCEED INTO COMMISSIONER, TURN LEFT INTO BARRATT ROAD, PROCEED PASS LUIPAARDSVLEI STATION, PROCEED AND TURN RIGHT INTO VOORTREKKER ROAD, PROCEED INTO ONDEKKERS ROAD, PROCEED PASS WILROGATE, PROCEED PASS WESTGATE SHOPPING CENTRE, PROCEED DROP OFF AND LOAD AT HORIZON VIEW, PROCEED DROP OFF AND LOAD AT FLORIDA JUNCTION, PROCEED AND DROP OFF AND LOAD AT FLORA CENTRE, PROCEED AND PASS HENDRIK POTGIETER INTERSECTION, PROCEED TO NEWLANDS, BRIXTON, OFF-LOAD, PROCEED TO BRAAMFONTEIN INTO SMITH STREET, TURN RIGHT INTO HARRISON STREET, PROCEED AND TURN LEFT INTO DEVILLIERS STREET, PROCEED AND TURN LEFT INTO WANDERERS STREET, TURN LEFT INTO PARK CITY MAIN TAXI RANK.

RETURN ROUTE

TURN RIGHT INTO WANDERERS STREET, TURN RIGHT INTO DEVILLIERS STREET, RIGHT INTO RISSIK STREET, PROCEED AND TURN LEFT INTO WOLMARANS STREET, PROCEED TO BRAAMFONTEIN, BRIXTON, NEWLANDS, DROP OFF AND LOAD, PROCEED INTO ONDEKKERS ROAD, FLORA CENTRE, DROP OFF AND LOAD, FLORIDA JUNCTION, DROP OFF AND LOAD, HORIZON VIEW, DROP OFF AND LOAD, PROCEED TO WESTGATE SHOPPING CENTRE, DROP OFF, PROCEED TO WILROGATE, DROP OFF, PROCEED TO WITPOORTJIE STATION, DROP OFF, PROCEED AND TURN LEFT INTO BARRATT ROAD, PROCEED TO LUIPAARDSVLEI STATION, DROP OFF, PROCEED AND TURN RIGHT INTO COMMISSIONER STREET, TURN LEFT INTO LUIPAARD STREET, TURN LEFT INTO MARKET STREET AND LEFT INTO KRUGERSDORP STATION MAIN TAXI RANK.

7.1.1.2. KRUGERSDORP MAIN TAXI RANK (LUIPAARD STREET) (Origin), KOSTER MAIN TAXI RANK (Destination) -GPWRDMKRUDITU0808(1000CF1001GH00050273)KRUGERSDORP STATION TAXI RANK, TURN RIGHT INTO GEORGE NORTON STREET, TURN RIGHT INTO KRUGER STREET, TURN LEFT INTO LUIPAARD STREET, PROCEED INTO INDUSTRIA STREET, PROCEEDS INTO R24 TO TARLTON PASS MAGALIESBURG, TURN LEFT INTO THE R509, PROCEED PASS DERBY, PROCEED TO KOSTER, PROCEED AND TURN RIGHT INTO TAXI RANK AND

RETURN ON SAME ROUTE DROP OFF AND LOAD ALONG THE ROUTE.

7.1.1.3. KRUGERSDORP MAIN TAXI RANK (Pretoria Street) (Origin), MULDERSDRIFT KOEDOE CAFE TEMPORARY ALLOCATED TAXI RANK (Destination) - GPWRDMKRUDITU0804(1000CD1001GG00050272)KRUGERSDORP PRETORIA STREET TAXI RANK, TURN LEFT INTO PRETORIA STREET, LEFT INTO MARKET STREET PROCEED ONTO THE R28 KADIMA COUNTRY CLUB, DROP OFF AND LOAD, PROCEED TO CHANCLIFF, DROP OFF, PROCEED TO PINEHAVEN GARAGE, DROP OFF AND LOAD, PROCEED AND OFFRAMP AND TURN RIGHT INTO OLD PRETORIA ROAD TO MULDER'S DRIFT CBD, DROP OFF AND LOAD, PROCEED AND RIGHT INTO BEYERS NAUDE, TURN LEFT INTO OLD PRETORIA ROAD, PROCEED TO LION PARK, DROP OFF AND LOAD, PROCEED TO KUDOE CAFÉ, DROP OFF AND LOAD.

RETURN ON SAME ROUTE.

7.1.1.4. KRUGERSDORP MAIN TAXI RANK (LUIPAARD STREET) (Origin), MAGALIESBURG MAIN TAXI RANK (Destination) -GPWRDMKRUDITU0806(1000CF1001GK00050268)FROM LUIPAARD STREET MAIN TAXI RANK, TURN LEFT INTO LUIPAARD STREET INTO INDUSTRIA STREET, TURN LEFT INTO R24 PROCEED TO TARLTON, DROP OFF AND LOAD, PROCEED TO ORIENT, DROP OFF AND LOAD, PROCEED TO MAGALIESBURG TAXI RANK.

RETURN SAME ON ROUTE

7.1.1.5. KRUGERSDORP STATION MAIN TAXI RANK (Origin), RANDFONTEIN STATION MAIN TAXI RANK (Destination) -GPWRDMKRUDITU0803(1000CE1001G110050267)FROM KRUGERSDORP STATION TAXI RANK, TURN RIGHT INTO GEORGE NORTON STREET, TURN RIGHT INTO KRUGER STREET AND LEFT INTO MONUMENT STREET, TURN RIGHT INTO R28, DROP OFF AND LOAD AT LINDELANI, PROCEED TO ROAD HOUSE, DROP OFF AND LOAD PROCEED TO DELMAS MILLING COMPANY, DROP OFF AND LOAD, RIGHT INTO CEMETERY STREET, TURN LEFT INTO RAILWAY STREET PROCEED TO RANDFONTEIN STATION TAXI RANK AND

BACK THE SAME ROUTE TO KRUGERSDORP STATION TAXI RANK.

- 7.1.1.6. KRUGERSDORP MAIN TAXI RANK (Pretoria Street) (Origin), WESTGATE SHOPPING MALL MAIN TAXI RANK (Destination) - GPWRDMKRUDITU0813(1000CD1001GC10050266)FROM KRUGERSDORP MAIN TAXI RANK, TURN LEFT INTO PRETORIA STREET, LEFT INTO MARKET STREET, LEFT INTO R28, RIGHT INTO VOORTREKKERS STREET, PROCEED AND PASS ANTHOS CENTRE, DROP OFF AND LOAD, PROCEED TO MONUMENT MALL, DROP OFF AND LOAD, PROCEED TO WITPOORTJIE STATION, DROP OFF AND LOAD, PROCEED TO WILROGATE, DROP OFF, TURN RIGHT INTO RUHAMAH DRIVE, TURN LEFT INTO BONY-DOONE STREET, TURN LEFT INTO WESTGATE TAXI RANK AND BACK SAME ROUTE.
- 7.1.1.7. KAGISO EXT. 12 TEMPORARY ALLOCATED TAXI RANK (Origin), LUIPAARDSVLEI STATION MAIN TAXI RANK (Destination) - GPWRDMKRUDITU0801(1001GF1000CV00050265)FROM KAGISO EXT.12 TEMPORARY ALLOCATED TAXI RANK, TURN RIGHT INTO GEBA STREET, PROCEED AND PASS MAIN REEF ROAD, LOAD AND OFFLOAD, PROCEED AND TURN LEFT INTO SEBENZISA DRIVE, PROCEED AND TURN RIGHT INTO KAGISO AVENUE, PROCEED TO KAGISO 1, TURN RIGHT INTO DASTILE STREET, PROCEED AND TURN LEFT INTO AINSLIE AVENUE, PROCEED AND TURN LEFT INTO MACLEAN STREET, PROCEE AND TURN RIGHT INTO TUDOR ROAD, PROCEED AND TURN LEFT INTO MACLEAN STREET, PROCEE AND TURN RIGHT INTO TUDOR ROAD, PROCEED AND TURN LEFT INTO STATION ROAD, PROCEED AND TURN RIGHT INTO WINSOR ROAD, PROCEED AND TURN MAIN REEF ROAD, PROCEE AND TURN RIGHT INTO BARRAT ROAD, PROCEED AND TURN RIGHT INTO THE LUIPAARDSVLEI STATION MAIN TAXI RANK.

DROP OFF AND PICK UP ALONG THE ROUTE.

RETURN ROUTE THE SAME UNTIL SEBENZISA DRIVE:

TURN RIGHT INTO SEBENZISA DRIVE, PROCEED TO RIVERSIDE, TURN LEFT INTO MOOROSI STREET, PROCEED AND TURN LEFT INTO THEMBA DRIVE, PROCEED AND TURN RIGHT INTO KAGISO AVENUE, PROCEED PASS KAGISO MALL, PROCEED AND PASS OLD RANDFONTEIN ROAD, PROCEED AND PASS KAGISO EXT 9, PROCEED INTO SAN PIPER STREET, PROCEED AND TURN LEFT INTO GEBA STREET, PROCEED AND TURN RIGHT INTO KAGISO EXT. 12 TEMPORARY ALLOCATED TAXI RANK

7.1.1.8. KAGISO EXT. 12 TEMPORARY ALLOCATED TAXI RANK (Origin), BOLITONIA MILL STREET DROP OFF POINT (Destination) - GPWRDMKRUDITU0811(1001GF1001GJ00050264)FROM KAGISO EXT. 12 TEMPORARY ALLOCATED TAXI RANK, TURN RIGHT INTO GEBA STREET, PROCEED AND PASS MAIN REEF ROAD, LOAD AND OFFLOAD, PROCEED AND TURN LEFT INTO SEBENZISA DRIVE, PROCEED AND TURN RIGHT INTO KAGISO AVENUE, PROCEED TO KAGISO 1, TURN RIGHT INTO DASTILE STREET, PROCEED AND TURN LEFT INTO AINSLIE AVE, PROCEED AND TURN LEFT INTO MACLEAN STREET, PROCEED AND TURN RIGHT INTO TUDOR ROAD, PROCEED AND TURN LEFT INTO STATION ROAD, PROCEED AND TURN LEFT INTO WINSOR ROAD, PROCEED AND TURN RIGHT R28 PAARDEKRAAL ROAD, TURN LEFT LUIPAARD STREET, PROCEED AND TURN LEFT INTO MILL STREET DROP OFF POINT,

RETURN TO PRETORIA STREET MAIN TAXI RANK: USING THE FOLLOWING ROUTE: FROM MILL STREET TURN RIGHT TURN RIGHT INTO LUIPAARD STREET, PROCEED AND TURN LEFT INTO KRUGER STREET, TURN LEFT INTO PETORIA STREET, RIGHT INTO THE PRETORIA STREET MAIN RANK.

7.1.1.9. KAGISO EXT. 12 TEMPORARY ALLOCATED TAXI RANK (Origin), KRUGERSDORP MAIN TAXI RANK (Pretoria Street) (Destination) - GPWRDMKRUDITU0802(1001GF1000CD00050262)FROM KAGISO EXT. 12 TEMPORARY ALLOCATED TAXI RANK, TURN RIGHT INTO GEBA STREET, PROCEED AND PASS MAIN REEF ROAD, LOAD AND OFFLOAD, PROCEED AND TURN LEFT INTO SEBENZISA DRIVE, PROCEED AND TURN RIGHT INTO KAGISO AVENUE, PROCEED TO KAGISO 1, TURN RIGHT INTO DASTILE STREET, PROCEED AND TURN LEFT INTO AINSLIE AVE, PROCEED AND TURN LEFT INTO MACLEAN STREET, PROCEE AND TURN RIGHT INTO TUDOR ROAD, PROCEED AND TURN LEFT INTO STATION ROAD, PROCEED AND TURN RIGHT INTO TUDOR ROAD, PROCEED AND TURN LEFT INTO STATION ROAD, PROCEED AND TURN RIGHT INTO ROAD, PROCEED AND TURN RIGHT INTO RESTREET, TURN RIGHT INTO COMMISSIONER STREET, TURN RIGHT INTO FOUNTAIN STREET, PROCEED AND TURN LEFT INTO STATION ROAD, TURN LEFT INTO COMMISSIONER STREET, TURN RIGHT INTO FOUNTAIN STREET, PROCEED AND TURN RIGHT INTO PRETORIA STREET, PROCEED AND STREET, PROCEED AND TURN RIGHT INTO PRETORIA STREET, TURN RIGHT INTO FOUNTAIN STREET, PROCEED AND TURN RIGHT INTO PRETORIA STREET, PROCEED AND TURN RIGHT INTO FOUNTAIN STREET, PROCEED AND TURN RIGHT INTO PRETORIA STREET, PROCEED AND TURN RIGHT INTO FOUNTAIN STREET, PROCEED AND TURN RIGHT INTO PRETORIA STREET, PROCEED AND TURN RIGHT INTO FOUNTAIN STREET, PROCEED AND TURN RIGHT INTO PRETORIA STREET, PROCEED AND FOUNTAIN FOR AND FOUNTAIN STREET, PROCEED AND TURN RIGHT INTO PRETORIA STREET, PROCEED AND FOUNTAIN FOUNTAIN STREET, PROCEED AND TURN RIGHT INTO PRETORIA STREET, PROCEED AND FOUNTAIN FOUNTAIN FOU

ALTENATIVE ROUTE:

FROM CNR SEBENZISA AND KAGISO DRIVE MINI RANK, TURN LEFT INTO SEBENZISA DRIVE, PROCEED AND PASS KAGISO AVENUE, PROCEED AND TURN LEFT INTO MOOROSI STREET, PROCEED AND TURN LEFT INTO THEMBA DRIVE, PROCEED AND TURN LEFT INTO KAGISO AVENUE, PROCEED AND TURN LEFT INTO OTLEGA DRIVE, PROCEED AND TURN RIGHT INTO K13, PROCEED INTO PAARDEKRAAL DRIVE R28, PROCEED AND TURN LEFT INTO K13, PROCEED INTO PAARDEKRAAL DRIVE R28, PROCEED AND TURN LEFT INTO K13, PROCEED AND TURN RIGHT INTO MARKET STREET, PROCEED AND TURN LEFT INTO COMMISSIONER STREET, PROCEED AND TURN RIGHT INTO FOUNTAIN STREET, PROCEED AND TURN RIGHT INTO FOUNTAIN STREET, PROCEED AND TURN RIGHT INTO PRETORIA STREET, PROCEED AND ENTER THE KRUGERSDORP PRETORIA STREET MAIN TAXI RANK.

7.1.1.1 KAGISO EXT. 12 TEMPORARY ALLOCATED TAXI RANK (Origin), KRUGERSDORP KEY-WEST SHOPPING CENTER MAIN TAXI RANK (Destination) - GPWRDMKRUDITU0809(1001GF1000CG00050263)FROM KAGISO EXT. 12 TEMPORARY ALLOCATED TAXI RANK, TURN RIGHT INTO GEBA STREET, PROCEED AND PASS MAIN REEF ROAD, LOAD AND OFFLOAD, PROCEED AND TURN LEFT INTO SEBENZISA DRIVE, PROCEED AND TURN RIGHT INTO KAGISO AVENUE, PROCEED TO KAGISO 1, TURN RIGHT INTO DASTILE STREET, PROCEED AND TURN LEFT INTO AINSLIE AVE, PROCEED AND TURN LEFT INTO MACLEAN STREET, PROCEED AND TURN RIGHT INTO TUDOR ROAD, PROCEED AND TURN LEFT INTO STATION ROAD, PROCEED AND TURN RIGHT INTO WINSOR ROAD, PROCEED AND TURN LEFT INTO MAIN REEF ROAD, PROCEED AND TURN RIGHT INTO BARRAT ROAD, TURN LEFT RESNICK STREET, PROCEED AND TURN LEFT INTO VOORTREKKER ROAD, PASS MONUMENT MALL, PROCEED AND PASS ATHOS CENTER, PROCEED INTO VILJOEN STREET, TURN RIGHT INTO CECIL KNIGHT STREET, PROCEED AND TURN RIGHT INTO RANT-EN-DAL SHOPPING COMPLEX AT CNR ROBERT BROOM DRIVE AND CECIL KNIGHT STREETS, DROP OFF, TURN LEFT AND RETURN TO CECIL KNIGHT STREET, PASS VILJOEN STREET, PROCEED AND TURN LEFT INTO KEY-WEST SHOPPING CENTER TAXI RANK.

PICK UP AND DROP OFF ALONG THE ROUTE.

- 7.1.1.1 KRUGERSDORP MAIN TAXI RANK (Pretoria Street) (Origin), TSHEPISONG TEMPORARY ALLOCATED TAXI RANK (Destination) GPWRDMKRUDITU0828(1000CD1001GN00050281)KRUGERSDORP MAIN TAXI RANK, TURN LEFT INTO PRETORIA STREET, PROCEED AND TURN RIGHT INTO PARDEKRAAL DRIVE AND LEFT INTO WINDSOR ROAD PROCEED AND TURN RIGHT INTO STATION ROAD, TURN RIGHT INTO TUDOR ROAD, LEFT INTO MCLEAN STREET PROCEED AND TURN RIGHT INTO ADCOCK (R558), PROCEED AND TURN RIGHT INTO LERATONG MAIN TAXI RANK, DROP OFF AND TURN RIGHT INTO ADCOCK (R558), PROCEED INTO IMPALA ROAD (R558) TURN RIGHT AT THE SECOND TURN OFF INTO TSHEPISONG, DROP OFF AND LOAD, PROCEED TO EBUMNANDINI, DROP OFF AND LOAD, PROCEED AND OFF-LOAD, TURN RIGHT INTO SANDPIPER STREET, LOAD AND OFF-LOAD, PROCEED TO KAGISO AVENUE, LOAD AND OFF-LOAD, TURN RIGHT INTO MARKET STREET, DROP OFF AT KRUGERSDORP LIBRARY, PROCEED AND TURN LEFT INTO COMMISSIONER STREET, DROP OFF AT ACKERMANS, PROCEED AND TURN RIGHT INTO FOUNTAIN STREET, DROP OFF AT ACKERMANS, PROCEED AND TURN RIGHT INTO FOUNTAIN STREET, DROP OFF, TURN RIGHT INTO PRETORIA STREET AND LEFT INTO KRUGERSDORP MAIN TAXI RANK.
- 7.1.1.1 KRUGERSDORP MAIN TAXI RANK (LUIPAARD STREET) (Origin), BRANDVLEI DROP OFF POINT AT RISING SUN STORE (Destination) - GPWRDMKRUDITU0831(1000CF1001G000050282)LUIPAARD STREET MAIN TAXI RANK, TURN LEFT INTO LUIPAARDS STREET, PROCEED INTO INDUSTRIAL ROAD, PROCEED LEFT INTO R24, PROCEED TO TARLTON POST OFFICE, LOAD AND OFF LOAD, TURN LEFT INTO R41, PROCEED TO BRANDVLEI RISING SUN SUPERMARKET, DROP OFF AND LOAD, AND RETURN SAME ROUTE TO LUIPAARD STREET MAIN TAXI RANK.RETURN USING SAME ROUTE
- 7.1.1.1 KAGISO (Kagiso Ext) (Origin), Luipaardsvlei (Krugersdorp) (Destination) -GPWRDM(KRUDITU)0802(135EVF1204SM00132916)FROM KAGISO EXT.12 TEMPORARY ALLOCATED TAXI RANK, LOAD, TURN RIGHT INTO GEBA STREET, PROCEED AND PASS MAIN REEF ROAD, LOAD AND OFFLOAD, PROCEED AND TURN LEFT INTO SEBENZISA DRIVE, PROCEED AND TURN RIGHT INTO KAGISO AVENUE, PROCEED TO KAGISO 1, TURN RIGHT INTO DASTILE STREET, PROCEED AND TURN LEFT INTO AINSLIE AVENUE, PROCEED AND TURN LEFT INTO MACLEAN STREET, PROCEE AND TURN RIGHT INTO TUDOR ROAD, PROCEED AND TURN LEFT INTO MACLEAN STREET, PROCEE AND TURN RIGHT INTO TUDOR ROAD, PROCEED AND TURN LEFT INTO STATION ROAD, PROCEED AND TURN RIGHT INTO WINSOR ROAD, PROCEED AND TURN MAIN REEF ROAD, PROCEE AND TURN RIGHT INTO BARRAT ROAD, PROCEED AND TURN RIGHT INTO THE LUIPAARDSVLEI STATION MAIN TAXI RANK, DROP OFF AND LOAD

DROP OFF AND PICK UP ALONG THE ROUTE.

RETURN ROUTE THE SAME UNTIL SEBENZISA DRIVE:

TURN RIGHT INTO SEBENZISA DRIVE, PROCEED TO RIVERSIDE, TURN LEFT INTO MOOROSI STREET, PROCEED AND TURN LEFT INTO THEMBA DRIVE, PROCEED AND TURN RIGHT INTO KAGISO AVENUE, PROCEED PASS KAGISO MALL, PROCEED AND PASS OLD RANDFONTEIN ROAD, PROCEED AND PASS KAGISO EXT 9, PROCEED INTO SAN PIPER STREET, PROCEED AND TURN LEFT INTO GEBA STREET, PROCEED AND TURN RIGHT INTO KAGISO EXT. 12 TEMPORARY ALLOCATED TAXI RANK, DROP OFF AND LOAD.

7.1.1.1 KRUGERSDORP STATION MAIN TAXI RANK (Origin), Burgersfort Taxi Rank (Destination) -GPWRDM(KRUDITU)0824(1000CE5000ZA10132917)FROM KAGISO LERATONG MAIN TAXI RANK LOAD, TURN RIGHT INTO ADCOCK STREET, TURN RIGHT INTO MAIN REEF ROAD TO RANDFONTEIN, PROCEED AND TURN RIGHT INTO M13 PROCEED STRAIGHT AND JOIN R28, PROCEED STRAIGHT AND JOIN N1, OFF RAMP INTO ZAMBEZI TURN LEFT INTO MOLOTO ROAD PROCEED AND TURN RIGHT INTO DENNILTON GROBLERSDAL ROAD PROCEED STRAIGHT AND TURN LEFT INTO R25, PROCEED STRAIGHT AND PASS GROBLERSDAL, PASS MOTETEMA, PASS TAFELKOP, PROCEED TO JANE FURSE PROCEED STRAIGHT INTO BURGERSFORT TAXI RANK, DROP OFF AND LOAD

RETURN BACK THE SAME ROUTE.

FROM KRUGERSDORP MAIN TAXI RANK LOAD, PROCEED STRAIGHT INTO FOUNTAIN STREET, TURN RIGHT INTO VON BRANDIS STREET, TURN RIGHT INTO FOURTH AVENUE, TURN LEFT INTO ROBERT BROOM STREET, TURN RIGHT INTO R563, PROCEED INTO FOURWAY STOP, PROCEED AND PASS STERKFONTEIN HOSPITAL, PROCEED STRAIGHT INTO MARUPENG, PROCEED STRAIGHT INTO FESTIVE, PROCEED AND TURN

LEFT INTO R560 TO BEKKERSKOOL, PROCEED STRAIGHT INTO SCHUMBURG SCHOOL, PROCEED STRAIGHT AND PASS SKEERPOORT DROP OF AND LOAD, PROCEED AND TURN LEFT INTO R511, TURN RIGHT INTO CROCODILE ROAD, PROCEED STRAIGHT INTO BRITS MAIN TAXI RANK DROP OFF AND LOAD, AND RETURN BACK SAME ROUTE TO KRUGERSDORP MAIN TAXI RANK.

- 7.1.1.1 MAIN REEF (R28) (Krugersdorp) (Origin), R375 (Mareetsane) (Destination) -GPWRDM(KRUDITU)0816(135HA8632MQD10132918)FROM LUIPAARDSVLEI (MAIN REEF ROAD) TAXI RANK LOAD, TURN RIGHT MAIN REEF ROAD ONTO R28, TURN INTO DUNCAN, TURN RIGHT INTO BOTHA. PROCEED TO R47, PASS VENTERSDORP VIA COLIGNY, AND TURN RIGHT INTO R505. PROCEED AND TURN LEFT INTO R61 WHICH BECOMES R11. PROCEED AND TURN RIGHT INTO R375. TURN LEFT ONTO GRAVEL ROAD INTO KHUNWANA AND RETURN ON THE SAME ROUTE.
- 7.1.1.1 KRUGERSDORP MAIN TAXI RANK (LUIPAARD STREET) (Origin), MAGALIESBURG MAIN TAXI RANK (Destination) -GPWRDMKRUDITU0812(1000CF1001GK00050275)LUIPAARD STREET MAIN TAXI RANK LEFT INTO LUIPAARD STREET INTO INDUSTRIA STREET, LEFT INTO R24, PROCEED TO TARLTON, DROP OFF AND LOAD, PROCEED TO ORIENT, DROP OFF AND LOAD, PROCEED TO MAGALIESBURG MAIN TAXI RANK AND PROCEED AND TURN LEFT TO R509, RIGHT INTO THEMBALETHU STREET, PROCEED INTO BLAAUWBANK (MOGALE TOWNSHIP) DROP OFF ONLY AND LOAD ON RETURN TO THE MAGALIESBURG MAIN RANK AND RETURN THE SAME ROUTE, DROP OFF AND LOAD TO LUIPAARD STREET MAIN TAXI RANK. RETURN SAME ROUTE
- 7.1.1.1 KRUGERSDORP KEY-WEST SHOPPING CENTER MAIN TAXI RANK (Origin), CARLETONVILLE MAIN TAXI RANK (Destination) GPWRDMKRUDITU0830(1000CG10000M10050276)FROM KEY-WEST TAXI RANK, TURN INTO PAARDEKRAAL AVENUE, PROCEED AND TURN RIGHT INTO WINDSOR ROAD, PROCEED INTO MAIN REEF ROAD, PROCEED AND TURN RIGHT INTO R559, PROCEED AND PASS FINSBURY, PROCEED AND PASS THE HIGHWAY SPAR, PROCEED AND PASS VLEIKOP, PROCEED AND TURN RIGHT INTO R501, PROCEED PASS BLYBANK, PROCEED AND PASS RAILWAY STREET, PROCEED AND TURN LEFT INTO ANNAN ROAD, PROCEED AND TURN RIGHT INTO ONYX, PROCEED AND TURN LEFT INTO CARLTONVILLE MAIN TAXI RANK.

RETURN USING THE SAME ROUTE

- 7.1.1.1 KEY-WEST TEMPORARY ALLOCATRED TAXI RANK (KRUGERSDORP) (Origin), BEKKERSDAL MAIN TAXI RANK (WESTONARIA) (Destination) - GPWRDMKRUDITU0821(1001GS10001410050277)FROM KRUGERSDORP (KEY-WEST) TEMPORARY ALLOCATED TAXI RANK, TURN RIGHT PAARDEKRAAL DRIVE, TURN RIGHT INTO WINDSOR ROAD, R28, PROCEED INTO MAIN REEF ROAD, PROCEED TO RANDFONTEIN, PROCEED AND TURN LEFT INTO KGOMOYATLHABA, PROCEED TO BEKKERSDAL MAIN TAXI RANK AND BACK ON THE SAME ROUTE TO KRUGERSDORP (KEY-WEST) TEMPORARY ALLOCATED TAXI RANK. RETURN BACK THE SAME ROUTE
- 7.1.1.1 KRUGERSDORP STATION MAIN TAXI RANK (Origin), HEUNINGKLIP TEMPORARY ALLOCATED TAXI RANK (Pineheaven Loading Area) (Destination) - GPWRDMKRUDITU0833(1000CE1001GQ00050278)FROM KRUGERSDORP MAIN TAXI RANK, LOAD, TURN LEFT INTO FOUNTAIN STREET PROCEED INTO PRETORIA STREET, TURN LEFT INTO MARKET STREET, PROCEED AND TURN LEFT INTO PAARDEKRAAL ROAD, PROCEED STRAIGHT INTO R28, PROCEED TO PINEHEAVEN, TURN INTO N14, PROCEED TO HEUNINGKLIP, DROP OFF AND LOAD, PROCEED TO KROMDRAAI, MAKE A U-TURN AND RETURN BACK TO PINEHEAVEN TEMPORARY ALLOCATED TAXI RANK.

RETURN BACK USING SAME ROUTE.

- 7.1.1.2 KRUGERSDORP MAIN TAXI RANK (LUIPAARD STREET) (Origin), KROMDRAAI TEMPORARY ALLOCATED TAXI RANK (Destination) - GPWRDMKRUDITU0832(1000CF1001GP00050279)FROM KRUGERSDORP MAIN TAXI RANK, LOAD, TURN RIGHT INTO FOUNTAIN STREET, TURN RIGHT INTO FOURTH STREET, TURN LEFT INTO ROBERT BROOM STREET, AND TURN RIGHT INTO R563 TO STERKFONTEIN, DROP OFF AND LOAD, PROCEED AND TURN RIGHT INTO KROMDRAAI ROAD, PROCEED INTO KROMDRAAI TEMPORARY ALLOCATED TAXI RANK. DROP OFF AND LOAD. RETURN BACK USING SAME ROUTE.
- 7.1.1.2 KRUGERSDORP MAIN TAXI RANK (LUIPAARD STREET) (Origin), HEKPOORT TEMPORARY ALLOCATED TAXI RANK (Destination) - GPWRDMKRUDITU0834(1000CF1001GR00050280)FROM KRUGERSDORP MAIN TAXI RANK, LOAD, TURN RIGHT INTO FOUNTAIN STREET, TURN RIGHT INTO FOURTH STREET, TURN LEFT INTO ROBERT BROOM STREET, AND TURN RIGHT INTO R563 TO STERKFONTEIN, DROP OFF AND LOAD, PROCEED TO T-JUNCTION TURN RIGHT INTO R560, PROCEED TO SHAMBECK, DROP OFF AND LOAD, MAKE A U-TURN AND PROCEED WITH R560 TO HEKPOORT TEMPORARY ALLOCATED TAXI RANK. DROP OFF AND LOAD

7.1.1.2 KAGISO EXT. 12 TEMPORARY ALLOCATED TAXI RANK (Origin), MONUMENT ATHOS CENTER TEMPORARY TAXI RANK (Destination) - GPWRDMKRUDITU0815(1001GF1001GL00050261)FROM KAGISO EXT. 12 TEMPORARY ALLOCATED TAXI RANK, TURN RIGHT INTO GEBA STREET, PROCEED AND CROSS MAIN REEF ROAD, LOAD AND PROCEED AND TURN LEFT INTO SEBENZISA DRIVE, PROCEED AND TURN RIGHT INTO KAGISO AVENUE, PROCEED TO KAGISO 1, TURN RIGHT INTO DASTILE STREET, PROCEED AND TURN LEFT INTO AINSLIE AVE, PROCEED AND TURN LEFT INTO MACLEAN STREET, PROCEED AND TURN RIGHT INTO TUDOR ROAD, PROCEED AND TURN LEFT INTO STATION ROAD, PROCEED AND TURN RIGHT INTO WINSOR ROAD, PROCEED AND TURN LEFT MAIN REEF ROAD, PROCEED AND TURN RIGHT INTO WINSOR ROAD, PROCEED AND TURN LEFT MAIN REEF ROAD, PROCEED AND TURN RIGHT INTO BARRAT ROAD, TURN LEFT RESNICK STREET, PROCEED AND TURN LEFT INTO VOORTREKKER ROAD, PROCEED AND TURN RIGHT INTO ATHOS CENTER TEMPORARY ALLOCATED TAXI RANK.RETURN USING SAME ROUTE.

ASSOCIATION

5) 1 x 22 (Seating)

3) 23 4TH AVENUE, ROODEPOORT, ROODEPOORT, 1724 ROODEPOORT LONG DISTANCE TAXI

Gazette Number: GPGWR147 (15 Jun 2015)

- 1) AOGPGP0116925 2) BF MAPHANGA 6712125878086 4
- 4) not available New OL
- 6)
- 7.1.) Proposed List of Routes
- 7.1.1.) Minibus taxi-type service
- 7.1.1.1. Roodepoort Station (Roodepoort Station) (Origin), MOSCOW PLAZA SHOPPING COMPLEX TEMPORARY ALLOCATED TAXI RANK(ZEERUST)* (Destination) - GPCOJ(ROLDTA)7101(1000DA1001WR00056199)FROM ROODEPOORT STATION TEMPORARY ALLOCATED TAXI RANK LOAD, TURN LEFT INTO STATION ROAD, TURN RIGHT INTO MAIN REEF ROAD, PROCEED STRAIGHT AND JOIN LUIPAARD ROAD, PROCEED STRAIGHT INTO R24, MAGALIESBURG ROAD, TURN LEFT INTO R509, KOSTER ROAD, PROCEED STRAIGHT INTO SWARTRUGGENS, TURN LEFT INTO N4, PROCEED STRAIGHT AND PASS SWARTRUGGENS, GROOT MARICO, PROCEED STRAIGHT INTO MOSCOW PLAZA SHOPPING COMPLEX TEMPORARY ALLOCATED TAXI RANK (ZEERUST) DROP OFF AND LOAD AND RETURN BACK SAME ROUTE TO ROODEPOORT STATION TEMPORARY ALLOCATED TAXI RANK.
- 7.1.1.2. Roodepoort Station (Roodepoort Station) (Origin), VELVETDAG TEMPORARY ALLOCATED TAXI RANK* (Destination) -GPCOJ(ROLDTA)7102(1000DA1001WT00056200)FROM ROODEPOORT STATION TEMPORARY ALLOCATED TAXI RANK LOAD, TURN LEFT INTO STATION ROAD, TURN RIGHT INTO MAIN REEF ROAD, PROCEED STRAIGHT AND JOIN LUIPAARD ROAD, PROCEED STRAIGHT INTO R24, MAGALIESBURG ROAD, TURN LEFT INTO R509, KOSTER ROAD, PROCEED STRAIGHT INTO SWARTRUGGENS, TURN LEFT INTO N4, PROCEED STRAIGHT AND PASS SWARTRUGGENS, GROOT MARICO, PROCEED STRAIGHT INTO MOSCOW PLAZA SHOPPING COMPLEX TEMPORARY ALLOCATED TAXI RANK (ZEERUST) DROP OFF AND LOAD AND RETURN BACK SAME ROUTE TO ROODEPOORT STATION TEMPORARY ALLOCATED TAXI RANK.
- 7.1.1.3. Roodepoort Station (Roodepoort Station) (Origin), RUSTENBURG TAXI RANK* (Destination) -GPCOJ(ROLDTA)7103(1000DA1001WU00056201)FROM ROODEPOORT STATION TEMPORARY ALLOCATED TAXI RANK LOAD, TURN RIGHT INTO MAIN REEF ROAD, PROCEED STRAIGHT AND JOIN LUIPAARD STREET, PROCEED STRAIGHT AND PASS LUIPAARDSVLEI PROCEED STRAIGHT THE FOLLOWING TOWNS: LUIPAARDSSVLEI, KRUGERSDORP, TARLTON, MAGALIESBURG, TURN LEFT INTO R509, PROCEED STRAIGHT AND PASS BOONS, DERBY, KOSTER, PROCEED STRAIGHT AND TURN LEFT INTO N4 INTO SWARTRUGGENS, PASS GROOT MARICO, PROCEED STRAIGHT INTO MOSCOW PLAZA SHOPPING COMPLEX TEMPORARY ALLOCATED TAXI RANK (ZEERUST) DROP OFF, RETURN BACK TO N4, TURN RIGHT INTO LOBATSI ROAD, PROCEED STRAIGHT AND TURN RIGHT INTO LEHURUTSHE ROAD INTO VELVETDAG TEMPORARY ALLOCATED TAXI RANKK DROP OFF AND LOAD AND RETURN BACK SAME ROUTE TO ROODEPOORT STATION TEMPORARY ALLOCATED TAXI RANK.

5) 1 x 13 (Seating)

3) 1448 GOLD STREET, TOEKOMRUS, RANDFONTEIN,

1759 Randfontein Toekomsrus Taxi Association

Gazette Number: GPGWR147 (15 Jun 2015)

- 1) AOGPGP0117028 2) W Rabbie 2806225055084
- 4) not available New OL
- 6)

1

- not available
- 7.1.) Proposed List of Routes
- 7.1.1.) Minibus taxi-type service
- 7.1.1.1. TOEKOMSRUS TEMPORARY ALLOCATED TAXI RANK (DIAMANT STREET) (Origin), RANDFONTEIN STATION MAIN TAXI RANK (Destination) - GPWRDMRTTA1701(1001HQ1001G100050572)FROM TOEKOMSRUS DIAMANT STREET TAXI RANK, LOAD, TURN RIGHT INTO RETIEF SRTEET, TURN RIGHT INTO MAIN REEF ROAD, TURN LEFT INTO SECOND STREET, TURN RIGHT INTO VILLAGE STREET, DROP OFF, PROCEED AND TURN LEFT INTO SUTHERLAND AVENUE, DROP OFF AT STUBB STREET, TURN LEFT INTO RAILWAY STREET, ENTER INTO THE RANDFONTEIN STATION MAIN TAXI RANK, DROP OFF AND LOAD. RETURN. AS FOLLOWS: ENTER RAILWAY STREET, TURN LEFT INTO SECOND STREET, TURN RIGHT INTO FEDLER STREET, TURN LEFT INTO FIRST STREET, TURN RIGHT INTO MAIN REEF ROAD, TURN LEFT INTO RETIEF STREET, TURN LEFT INTO TOEKOMSRUS DIAMANT STREET TAXI RANK.

ALTERNATE ROUTE: FROM DAIMANT STREET, TURN RIGHT INTO RETIEF STREET, PROCEED INTO MAIN REEF ROAD, TURN RIGHT AND PROCEED TO CBD VILLAGE STREET TAXI RANK, DROP OFF AND LOAD. RETURN THE SAME ROUTE

- 7.1.1.2. TOEKOMSRUS TEMPORARY ALLOCATED TAXI RANK (DIAMANT STREET) (Origin), KRUGERSDORP TEMPORARY ALLOCATED TAXI RANK (COMMISSIONER STREET) (Destination) -GPWRDMRTTA1703(1001HQ1001HS10050574)FROM TOEKOMSRUS DIAMANT STREET TAXI RANK, LOAD, TURN RIGHT INTO RETIEF STREET, TURN RIGHT INTO MAIN REEF ROAD, PROCEED ONTO THE R28, TURN LEFT INTO MILLS STREET, PROCEED AND TURN LEFT INTO KRUGER STREET, DROP OFF, PROCEED ACROSS LUIPAARD STREET. DROP OFF, PROCEED ACROSS OCKER STREET, DROP OFF, PROCEED AND TURN RIGHT INTO KRUGERSDORP COMMISSIONER STREET TEMPORARY ALLOCATED TAXI RANK, DROP OFF AND LOAD. AND RETURN SAME ROUTE.
- 7.1.1.3. TOEKOMSRUS TEMPORARY ALLOCATED TAXI RANK (DIAMANT STREET) (Origin), RANDFONTEIN STATION MAIN TAXI RANK (VIA AUREUS INDUSTRIAL AREA) (Destination) -GPWRDMRTTA1702(1001HQ1001GB00051207)FROM TOEKOMSRUS DIAMANT STREET TAXI RANK, LOAD, TURN RIGHT INTO RETIEF STREET, PROCEED INTO AUREUS INDUSTRIAL AREA ON VOLVO STREET. PROCEED TO CHRYSLER STREET, TURN RIGHT INTO FIAT STREET, TURN LEFT INTO HONDA STREET TURN RIGHT INTO FEDLER STREET, AND TURN LEFT INTO SECOND STREET, TURN RIGHT INTO RAILWAY STREET AND ENTER RANDFONTEIN STATION TAXI RANK, DROP OFF AND LOAD.

RETURN:

PROCEED INTO STATION STREET, TURN RIGHT INTO SEVENTH STREET, PROCEED TO VILLAGE SQUARE, TURN RIGHT INTO PARK STREET, TURN LEFT INTO FEDLER STREET, TURN RIGHT INTO MAIN REEF ROAD, TURN LEFT INTO RETIEF STREET, TURN LEFT INTO TOEKOMSRUS DIAMANT STREET TAXI RANK, DROP OFF AND LOAD.

- 7.1.1.4. MOHLAKENG MAIN TAXI RANK (@ Four Square shopping complex) (Origin), HARMONY GOLD MINE TAXI RANK (Destination) - GPWRDMRTTA1705(1001FZ135GO000051209)FROM MOHLAKENG MAIN TAXI RANK AT FOURSQUARE SHOPPING MALL, LOAD, TURN RIGHT INTO RALERATO STREET, PROCEED PASS MUNICIPALITY OFFICES, PROCEED AND EXIT MOHLAKENG TOWNSHIP, TURN RIGHT INTO ZUURBEKOM ROAD, PROCEED PASS TOEKOMSRUS, PROCEED PASS MOHLAKENG EXTENSION SEVEN, PROCEED AND TURN RIGHT INTO COOKE 1 MINE TAXI RANK, DROP OFF AND LOAD, AND TURN BACK TO ZUURBEKOM ROAD, TURN RIGHT INTO ZUURBEKOM ROAD, PROCEED AND TURN RIGHT INTO R28 (WESTONARIA ROAD), PROCEED AND TURN LEFT INTO COOKE 2 MINE TAXI RANK, DROP OFF AND LOAD, PROCEED TO COOKE 3 MINE TAXI RANK, DROP OFF AND LOAD. RETURN BACK ON SAME ROUTE.
- 7.1.1.5. RANDFONTEIN STATION MAIN TAXI RANK (Origin), LERATON HOSPITAL TAXI RANK (Destination) -GPWRDMRTTA1706(1001G11001G500051210)FROM RANDFONTEIN STATION MAIN TAXI RANK, LOAD, TURN LEFT INTO RAILWAY STREET, PROCEED AND TURN LEFT INTO MAIN REEF ROAD. PROCEED AND TURN RIGHT INTO OLD MAIN REEF, PROCEED TO AZAADVILLE, DROP OFF AND LOAD, PROCEED PASS POWER STATION, DROP OFF AND LOAD AT KAGISO MALL, PROCEED, PROCEED UNTILL T-JUNCTION, TURN RIGHT INTO GEBA ROAD, PROCEED TO THE ROBOTS, DROP OFF AND LOAD, TURN LEFT INTO MAIN REEF ROAD. PROCEED AND TURN LEFT INTO ADCOCK ROAD, PROCEED AND TURN LEFT INTO LERATONG HOSPITAL MAIN TAXI RANK, DROP OFF AND LOAD BACK THE SAME ROUTE
- 7.1.1.6. TOEKOMSRUS TEMPORARY ALLOCATED TAXI RANK (DIAMANT STREET) (Origin), DEVLAND INDUSTRIAL AREA @ METRO SHOPPING MALL (Destination) GPWRDMRTTA1707(1001HQ1001HR00051212)FROM TOEKOMSRUS

TEMPORARY ALLOCATED TAXI RANK AT DIAMONT STREET, LOAD, TURN LEFT INTO GOLD STREET, PROCEED AND TURN LEFT INTO R559, TURN RIGHT INTO R558, TURN LEFT INTO N12, PROCEED ONTO MAIN ROAD, DROP OFF, TURN LEFT INTO GOLDEN HIGHWAY, TURN LEFT INTO THE DEVLAND INDUSTRIAL AREA AT METRO SHOPPING CENTER, DROP OFF AND LOAD. RETURN USING SAME ROUTE

7.1.1.7. RANDFONTEIN STATION MAIN TAXI RANK (Origin), CARLETONVILLE MAIN TAXI RANK (Destination) -GPWRDMRTTA1711(1001G110000M10051214)FROM RANDFONTEIN STATION MAIN TAXI RANK, LOAD, TURN RIGHT INTO STATION STREET, TURN LEFT INTO SUTHERLAND STREET, TURN RIGHT INTO FEDLER STREET, PROCEED AND TURN RIGHT INTO MERCEDES ROAD, PROCEED AND TURN RIGHT INTO R559, PROCEED PASS FINSBURY, PROCEED PASS HIGHWAY SPAR, PROCEED PASS VLEIKOP, PROCEED AND TURN RIGHT INTO R501, PROCEED PASS BLYBANK, PROCEED AND JOIN RAILWAY STREET, PROCEED AND TURN LEFT INTO ANNAN ROAD, PROCEED AND TURN RIGHT AT FOURWAY STOP INTO ONYX DRIVE, TURN LEFT INTO CARLTONVILLE MAIN TAXI RANK, DROP OFF AND LOAD. RETURN USING SAME ROUTE

5) 1 x 13 (Seating)

3) P.O.BOX 9070, TOEKOMSRUS, RANDFONTEIN, 1765

Randfontein Toekomsrus Taxi Association

Gazette Number: GPGWR147 (15 Jun 2015)

- 1) AOGPGP0116779 2) TJ OOSTHUIS 6310250665087
- 4) not available New OL
- 6)
- 7.1.) Proposed List of Routes
- 7.1.1.) Minibus taxi-type service
- 7.1.1.1. TOEKOMSRUS TEMPORARY ALLOCATED TAXI RANK (DIAMANT STREET) (Origin), KRUGERSDORP TEMPORARY ALLOCATED TAXI RANK (COMMISSIONER STREET) (Destination) -GPWRDMRTTA1703(1001HQ1001HS10050574)FROM TOEKOMSRUS DIAMANT STREET TAXI RANK, LOAD, TURN RIGHT INTO RETIEF STREET, TURN RIGHT INTO MAIN REEF ROAD, PROCEED ONTO THE R28, TURN LEFT INTO MILLS STREET, PROCEED AND TURN LEFT INTO KRUGER STREET, DROP OFF, PROCEED ACROSS LUIPAARD STREET. DROP OFF, PROCEED ACROSS OCKER STREET, DROP OFF, PROCEED AND TURN RIGHT INTO KRUGERSDORP COMMISSIONER STREET TEMPORARY ALLOCATED TAXI RANK, DROP OFF AND LOAD. AND RETURN SAME ROUTE.
- 7.1.1.2. TOEKOMSRUS TEMPORARY ALLOCATED TAXI RANK (DIAMANT STREET) (Origin), RANDFONTEIN STATION MAIN TAXI RANK (Destination) - GPWRDMRTTA1701(1001HQ1001G100050572)FROM TOEKOMSRUS DIAMANT STREET TAXI RANK, LOAD, TURN RIGHT INTO RETIEF SRTEET, TURN RIGHT INTO MAIN REEF ROAD, TURN LEFT INTO SECOND STREET, TURN RIGHT INTO VILLAGE STREET, DROP OFF, PROCEED AND TURN LEFT INTO SUTHERLAND AVENUE, DROP OFF AT STUBB STREET, TURN LEFT INTO RAILWAY STREET, ENTER INTO THE RANDFONTEIN STATION MAIN TAXI RANK, DROP OFF AND LOAD. RETURN. AS FOLLOWS: ENTER RAILWAY STREET, TURN LEFT INTO SECOND STREET, TURN RIGHT INTO FEDLER STREET, TURN LEFT INTO FIRST STREET, TURN RIGHT INTO MAIN REEF ROAD, TURN LEFT INTO RETIEF STREET, TURN LEFT INTO TOEKOMSRUS DIAMANT STREET TAXI RANK.

ALTERNATE ROUTE: FROM DAIMANT STREET, TURN RIGHT INTO RETIEF STREET, PROCEED INTO MAIN REEF ROAD, TURN RIGHT AND PROCEED TO CBD VILLAGE STREET TAXI RANK, DROP OFF AND LOAD. RETURN THE SAME ROUTE

- 7.1.1.3. RANDFONTEIN STATION MAIN TAXI RANK (Origin), CARLETONVILLE MAIN TAXI RANK (Destination) -GPWRDMRTTA1711(1001G110000M10051214)FROM RANDFONTEIN STATION MAIN TAXI RANK, LOAD, TURN RIGHT INTO STATION STREET, TURN LEFT INTO SUTHERLAND STREET, TURN RIGHT INTO FEDLER STREET, PROCEED AND TURN RIGHT INTO MERCEDES ROAD, PROCEED AND TURN RIGHT INTO R559, PROCEED PASS FINSBURY, PROCEED PASS HIGHWAY SPAR, PROCEED PASS VLEIKOP, PROCEED AND TURN RIGHT INTO R501, PROCEED PASS BLYBANK, PROCEED AND JOIN RAILWAY STREET, PROCEED AND TURN LEFT INTO ANNAN ROAD, PROCEED AND TURN RIGHT AT FOURWAY STOP INTO ONYX DRIVE, TURN LEFT INTO CARLTONVILLE MAIN TAXI RANK, DROP OFF AND LOAD. RETURN USING SAME ROUTE
- 7.1.1.4. TOEKOMSRUS TEMPORARY ALLOCATED TAXI RANK (DIAMANT STREET) (Origin), DEVLAND INDUSTRIAL AREA @ METRO SHOPPING MALL (Destination) - GPWRDMRTTA1707(1001HQ1001HR00051212)FROM TOEKOMSRUS TEMPORARY ALLOCATED TAXI RANK AT DIAMONT STREET, LOAD, TURN LEFT INTO GOLD STREET, PROCEED AND TURN LEFT INTO R559, TURN RIGHT INTO R558, TURN LEFT INTO N12, PROCEED ONTO MAIN ROAD, DROP OFF, TURN LEFT INTO GOLDEN HIGHWAY, TURN LEFT INTO THE DEVLAND INDUSTRIAL AREA AT METRO SHOPPING CENTER, DROP OFF AND LOAD. RETURN USING SAME ROUTE
- 7.1.1.5. RANDFONTEIN STATION MAIN TAXI RANK (Origin), LERATON HOSPITAL TAXI RANK (Destination) -GPWRDMRTTA1706(1001G11001G500051210)FROM RANDFONTEIN STATION MAIN TAXI RANK, LOAD, TURN LEFT INTO RAILWAY STREET, PROCEED AND TURN LEFT INTO MAIN REEF ROAD. PROCEED AND TURN RIGHT INTO OLD MAIN REEF, PROCEED TO AZAADVILLE, DROP OFF AND LOAD, PROCEED PASS POWER STATION, DROP OFF AND LOAD AT KAGISO MALL, PROCEED, PROCEED UNTILL T-JUNCTION, TURN RIGHT INTO GEBA ROAD, PROCEED TO THE ROBOTS, DROP OFF AND LOAD, TURN LEFT INTO MAIN REEF ROAD. PROCEED AND TURN LEFT INTO ADCOCK ROAD, PROCEED AND TURN LEFT INTO LERATONG HOSPITAL MAIN TAXI RANK, DROP OFF AND LOAD BACK THE SAME ROUTE
- 7.1.1.6. MOHLAKENG MAIN TAXI RANK (@ Four Square shopping complex) (Origin), HARMONY GOLD MINE TAXI RANK (Destination) - GPWRDMRTTA1705(1001FZ135GO000051209)FROM MOHLAKENG MAIN TAXI RANK AT FOURSQUARE SHOPPING MALL, LOAD, TURN RIGHT INTO RALERATO STREET, PROCEED PASS MUNICIPALITY OFFICES, PROCEED AND EXIT MOHLAKENG TOWNSHIP, TURN RIGHT INTO ZUURBEKOM ROAD, PROCEED PASS TOEKOMSRUS, PROCEED PASS MOHLAKENG EXTENSION SEVEN, PROCEED AND TURN RIGHT INTO COOKE 1 MINE TAXI RANK, DROP OFF AND LOAD, AND TURN BACK TO ZUURBEKOM ROAD, TURN RIGHT INTO ZUURBEKOM ROAD, PROCEED AND TURN RIGHT INTO R28 (WESTONARIA ROAD), PROCEED AND TURN LEFT INTO COOKE 2 MINE TAXI RANK, DROP OFF AND LOAD, PROCEED TO COOKE 3 MINE TAXI RANK, DROP OFF AND LOAD.

RETURN BACK ON SAME ROUTE.

7.1.1.7. TOEKOMSRUS TEMPORARY ALLOCATED TAXI RANK (DIAMANT STREET) (Origin), RANDFONTEIN STATION MAIN TAXI RANK (VIA AUREUS INDUSTRIAL AREA) (Destination) -

GPWRDMRTTA1702(1001HQ1001GB00051207)FROM TOEKOMSRUS DIAMANT STREET TAXI RANK, LOAD, TURN RIGHT INTO RETIEF STREET, PROCEED INTO AUREUS INDUSTRIAL AREA ON VOLVO STREET. PROCEED TO CHRYSLER STREET, TURN RIGHT INTO FIAT STREET, TURN LEFT INTO HONDA STREET TURN RIGHT INTO FEDLER STREET, AND TURN LEFT INTO SECOND STREET, TURN RIGHT INTO RAILWAY STREET AND ENTER RANDFONTEIN STATION TAXI RANK, DROP OFF AND LOAD.

RETURN:

PROCEED INTO STATION STREET, TURN RIGHT INTO SEVENTH STREET, PROCEED TO VILLAGE SQUARE, TURN RIGHT INTO PARK STREET, TURN LEFT INTO FEDLER STREET, TURN RIGHT INTO MAIN REEF ROAD, TURN LEFT INTO RETIEF STREET, TURN LEFT INTO TOEKOMSRUS DIAMANT STREET TAXI RANK, DROP OFF AND LOAD.

3) 3703 NDABAZABANTU STREET, MOHLAKENG,

Gazette Number: GPGWR147 (15 Jun 2015)

ASSOCIATION 5) 1 x 13 (Seating)

RANDFONTEIN, 1759 RANDFONTEIN TAXI OWNERS

1) AOGPGP0116734 2) TD NKOSI 5702025848082

4) not available New OL6)

7.1.) Proposed List of Routes

- 7.1.1.) Minibus taxi-type service
- 7.1.1.1. MOHLAKENG MAIN TAXI RANK (@ Four Square shopping complex) (Origin), COOKE 1,2 & 3 MINE MINI TAXI RANK (Destination) - GPWRDMRATOA1622(1001FZ1001G800050248)FROM MOHLAKENG MAIN TAXI RANK AT FOURSQUARE SHOPPING MALL, LOAD, TURN RIGHT INTO RALERATA STREET, PROCEED PASS MUNICIPALITY OFFICES, PROCEED EXITING MOHLAKENG TOWNSHIP, TURN RIGHT INTO ZUURBEKOM ROAD, PROCEED PASS TOEKOMSRUS, PROCEED PASS MOHLAKENG EXTENSION SEVEN, PROCEED TURN RIGHT INTO COOKE 1 MINI TAXI RANK, DROP OFF AND LOAD, AND TURN BACK TO ZUURBEKOM ROAD, TURN RIGHT INTO ZUURBEKOM ROAD, PROCEED TURN RIGHT INTO R28 (WESTONARIA ROAD), PROCEED AND TURN LEFT INTO COOKE 2 MINI TAXI RANK, DROP OFF AND LOAD, PROCEED TO COOKE 3 MINI TAXI RANK, DROP OFF AND LOAD.BACK SAME ROUTE.
- 7.1.1.2. MOHLAKENG MAIN TAXI RANK (@ Four Square shopping complex) (Origin), RANDFONTEIN STATION MAIN TAXI RANK (VIA AUREUS INDUSTRIAL AREA) (Destination) - GPWRDMRATOA1623(1001FZ1001GB00050245)FROM MOHLAKENG MAIN TAXI RANK AT FOUR SQUARE SHOPPING MALL, LOAD, TURN LEFT INTO RALERATA STREET, PROCEED PAST MUNICIPALITY OFFICES, PROCEED EXITING MOHLAKENG LOCATION, TURN LEFT INTO R559, PROCEED AND CROSS R28 FOURWAY-STOP, PROCEED TURN LEFT INTO DODGE STREET, PROCEED TURN LEFT INTO STEYER STREET, PROCEED TO AUREUS, PROCEED TO PANELBEATERS, DROP OFF AND LOAD, PROCEED INTO FEDLER STREET, DROP OFF AND LOAD, PROCEED TURN LEFT INTO THE RANDFONTEIN STATION MAIN TAXI RANK, DROP OFF AND LOAD

ALTERNATIVELY: FROM R559; PROCEED WITH R559 PASS DODGE STREET AND TURN RIGHT INTO BUSSING STREET DROP OFF AND LOAD, PROCEED TO AUREUS, PROCEED AND TURN RIGHT INTO MERCEDES STREET, PROCEED TURN LEFT INTO FEDLER, PROCEED AND TURN LEFT INTO RANDFONTEIN MAIN TAXI RANK, DROP OFF AND LOAD.BACK THE SAME ROUTE

- 7.1.1.3. MOHLAKENG MAIN TAXI RANK (@ Four Square shopping complex) (Origin), GREENHILLS/ RANDGATE MAIN TAXI RANK (Destination) GPWRDMRATOA1624(1001FZ1001G900050244)FROM MOHLAKENG MAIN TAXI RANK AT FOURSQUARE SHOPPING MALL, LOAD, TURN LEFT INTO RALERATA STREET, PROCEED AND EXIT MOHLAKENG TOWNSHIP, TURN LEFT INTO R559, PROCEED AND TURN LEFT INTO R28 PROCEED AND JOIN MAIN REEF ROAD, PROCEED AND PASS RANDFONTEIN TOWN, PROCEED TO CENTRAL SHOPPING COMPLEX, DROP OFF AND LOAD, PROCEED TO DELMAS MILLING COMPNY, DROP OFF AND LOAD, TURN LEFT INTO CEMETARY ROAD, PROCEED AND TURN RIGHT INTO NOORD STREET, PROCEED OVER THE BRIDGE, PASS HOMESTEAD AVENUE, PROCEED AND TURN LEFT INTO GREENHILL AVENUE, DROP OFF AND LOAD,
- 7.1.1.4. MOHLAKENG MAIN TAXI RANK (@ Four Square shopping complex) (Origin), KRUGERSDORP STATION MAIN TAXI RANK (Destination) GPWRDMRATOA1627(1001FZ1001GA10050242)FROM MOHLAKENG FOUR SQUARE MAIN TAXI RANK, LOAD, TURN LEFT INTO RALERATA STREET, PROCEED AND TURN LEFT INTO R559, PROCEED TO FOURWAY STOP, TURN RIGHT INTO R28, PROCEED AND TURN LEFT INTO FIRST STREET, PROCEED TO DELMAS 3-WAY STOP, TURN RIGHT INTO FEDLER STREET, PROCEED INTO RAILWAY STREET, PROCEED TO DELMAS 3-WAY STOP, TURN LEFT INTO R28, PROCEED PASS UNCLE HARRY'S ROADHOUSE, PROCEED PASS ROBENSON STATION, PROCEED MILLSIDE STATION, DROP OFF AND LOAD, PROCEED TO WESTRAND MINE, DROP OFF AND LOAD, TURN LEFT INTO MONUMENT STREET, PROCEED AND TURN RIGHT INTO STATION STREET, DROP OFF AND LOAD, PROCEED AND TURN LEFT INTO KRUGERSDORP STATION MAIN TAXI RANK, PROCEED AND TURN LEFT INTO MARKET STREET, PROCEED AND TURN LEFT INTO COMMISSIONER STREET, PROCEED TO ACKERMANS STORE DROP OFF, PROCEED AND TURN LEFT INTO MONUMENT STREET, PROCEED TO ACKERMANS STORE DROP OFF, PROCEED AND TURN LEFT INTO MONUMENT STREET, PROCEED TO ACKERMANS STORE DROP OFF, PROCEED AND TURN LEFT INTO MONUMENT STREET, PROCEED TO ACKERMANS STORE DROP OFF, PROCEED AND TURN LEFT INTO MONUMENT STREET, PROCEED TO KRUGERSDORP STATION MAIN TAXI RANK, DROP OFF AND LOAD.

RETURN ON SAME ROUTE

7.1.1.5. MOHLAKENG MAIN TAXI RANK (@ Four Square shopping complex) (Origin), RANDFONTEIN STATION MAIN TAXI RANK (and Village Street Taxi Rank) (Destination) - GPWRDMRATOA1601(1001FZ1001G000050240)FROM MOHLAKENG FOUR SQUARE MAIN TAXI RANK, LOAD, TURN LEFT INTO RALERATA STREET AND PROCEED THROUGH RALERATA STREET AND TURN LEFT INTO R559, AT 4-WAY STOP TURN RIGHT INTO R28, TURN

RIGHT INTO FIRST STREET, PROCEED AND TURN LEFT INTO FEDLER STREET, TURN LEFT INTO RANDFONTEIN STATION MAIN TAXI RANK, DROP OFF AND LOAD. RETURN SAME ROUTE

ALTERNATIVELY AFTER R28, PROCEED AND TURN LEFT INTO SECOND STREET, TURN RIGHT INTO VILLAGE STREET, DROP OFF AND LOAD AT VILLAGE TAXI RANK, PROCEED AND TURN LEFT INTO SUTHERLAND STREET, PROCEED AND TURN RIGHT INTO FEDLER STREET AND TURN LEFT INTO THE RANDFONTEIN STATION MAIN TAXI RANK, DROP OFF AND LOAD.

AND RETURN BACK ON THE SAME ROUTE.

7.1.1.6. RANDFONTEIN STATION MAIN TAXI RANK (Origin), PARK CITY MAIN TAXI RANK (Johannesburg) (Destination) -GPWRDMRATOA1604(1001G11000Z710050239)DEPARTURE FROM RANDFONTEIN STATION MAIN TAXI RANK, LOAD, TURN LEFT INTO RAILWAY STREET, PROCEED AND TURN RIGHT INTO NINETH STREET PROCEED AND TURN LEFT INTO R28 (MAIN REEF ROAD) UP TO THE ROBOTS, TURN RIGHT INTO R41, PROCEED AND PASS RIETVALLEI, PROCEED PASS LERATONG FOUR-WAY STOP, PROCEED PASS WITPOORTJIE, PROCEED PASS ROODEPOORT, PROCEED PASS ROBERTVILLE DROP OFF, PROCEED HIGHGATE DROP OFF, PROCEED PASS CRISIS STATION DROP OFF, PROCEED PASS LANGLAAGTE STATION, PROCEED PASS FORDSBURG, DROP OFF, PROCEED INTO MARKET STREET, PROCEED PASS WEST STREET DROP OFF, PROCEED PASS SOUR STREET, PROCEED PASS TO LOVEDAY STREET DROP OFF, PROCEED TO RISSIK STREET, DROP OFF, PROCEED TO KERK STREET DROP OFF, PROCEED AND TURN RIGHT INTO DE VILILERS, TURN LEFT INTO WANDERERS MAIN TAXI RANK, DROP OFF AND LOAD.

RETURN FROM PARK CITY TAXI RANK, TURN LEFT INTO WANDERERS STREET LEFT INTO WOLMARANS, PROCEED AND JOIN SMITH STREET, PROCEED AND JOIN M2 WEST, PROCEED TO MAIN REEF ROAD IN ROODEPOORT, PROCEED TO R41 UP TO RANDFONTEIN MAIN REEF ROAD, TURN LEFT INTO R28, TURN RIGHT INTO 8TH STREET TURN LEFT INTO RAILWAY STREET, TURN RIGHT INTO RANDFONTEIN MAIN TAXI RANK.

7.1.1.7. RANDFONTEIN STATION MAIN TAXI RANK (Origin), RIETVLEI EXT 1 & 2 TAXI RANK (Destination) -GPWRDMRATOA1605(1001G11001G400050237)REITVLEI 1 FROM RANDFONTEIN STATION MAIN TAXI RANK, LOAD, TURN LEFT INTO RAILWAY STREET, TURN RIGHT INTO 9TH STREET, TURN LEFT INTO MAIN REEF ROAD, TURN RIGHT INTO R41 ROAD, PROCEED PASS REITVALLEI EXT 2&3, TURN RIGHT INTO SAN PIPER, PROCEED AND TURN LEFT INTO SWANNEVILL MAIN TAXI RANK, DROP OFF AND LOAD. RETURN USING THE SAME ROUTE. REITVLEI 2 FROM RANDFONTEIN STATION MAIN TAXI RANK, LOAD TURN LEFT INTO RAILWAY STREET, TURN RIGHT INTO 9TH STREET, TURN LEFT INTO MAIN REF ROAD, TURN RIGHT INTO RAILWAY STREET, TURN RIGHT INTO 9TH STREET, TURN LEFT INTO MAIN REF ROAD, TURN RIGHT INTO RAILWAY STREET, TURN RIGHT INTO 9TH STREET, TURN LEFT INTO MAIN REF ROAD, TURN RIGHT INTO R41 ROAD, PROCEED AND TURN RIGHT INTO BASHAAD AVENUE, DROP OFF, TURN RIGHT INTO THIRD AVENUE, DROP OFF, PROCEED AND TURN LEFT INTO REITVALEI MAIN TAXI RANK, DROP OFF AND LOAD

- BACK THE SAME ROUTE.
- 7.1.1.8. RANDFONTEIN STATION MAIN TAXI RANK (Origin), BRANDVLEI MINI TEMPORARY ALLOCATED TAXI RANK (Destination) GPWRDMRATOA1609(1001G11001G600050258)FROM RANDFONTEIN STATION MAIN TAXI RANK, LOAD, TURN RIGHT INTO STATION STREET, TURN LEFT INTO SUTHERLAND STREET, PROCEED TURN LEFT INTO POLLOCK STREET, PROCEED INTO 6TH STREET, PROCEED, TURN RIGHT INTO UNIE STREET IN RANDGATE, DROP OFF AND LOAD, PROCEED TURN LEFT INTO STEGMAN, PROCEED TURN RIGHT INTO BOTHA, PROCEED JOIN R41 PAST MASTER SHOPPING COMPLEX, DROP OFF AND LOAD, PROCEED PAST SUNGATE, DROP OFF AND LOAD, PROCEED UP TO FOURWAY STOP, PROCEED PASS BRADVLEI TEMPORARY ALLOCATED TAXI RANK AND TURN LEFT INTO N14, DROP OFF AND LOAD AT SUNRISE SUPERMARKERT, PROCEED WITH N14 PAST DENNY'S MUSHROOM, DROP OFF AND LOAD, PROCEED TURN LEFT TO VOLSTRUISE R41, PROCEED PAST BOTHA FARM DROP OFF AND LOAD, RETURN TO BRANVLEI TEMPORARY ALLOCATED TAXI RANK, DROP OFF AND LOAD AND BACK SAME ROUTE TO RANDFONTEIN STATION MAIN TAXI RANK
- 7.1.1.9. RANDFONTEIN STATION MAIN TAXI RANK (Origin), CARLETONVILLE MAIN TAXI RANK (Destination) -GPWRDMRATOA1613(1001G110000M10050259)FROM RANDFONTEIN STATION MAIN TAXI RANK, LOAD, TURN RIGHT INTO STATION STREET, TURN LEFT INTO SUTHERLAND STREET, TURN RIGHT INTO FEDLER, PROCEED AND TURN RIGHT INTO MERCEDES ROAD, PROCEED AND TURN RIGHT INTO R559, PROCEED PASS FINSBURY, PROCEED PASS HIGHWAY SPAR, PROCEED PASS VLEIKOP, PROCEED AND TURN RIGHT INTO R501, PROCEED PASS BLYBANK, PROCEED AND JOIN RAILWAY STREET, PROCEED AND TURN LEFT INTO ANNAN ROAD, PROCEED AND TURN RIGHT AT FOURWAY STOP INTO ONYX DRIVE, TURN LEFT INTO CARLTONVILLE MAIN TAXI RANK, DROP OFF AND LOAD.RETURN USING SAME ROUTE

7.1.1.1 RANDFONTEIN STATION MAIN TAXI RANK (Origin), BARAGWANATH MAIN TAXI RANK (JOHANNESBURG) (Destination) - GPWRDMRATOA1620(1001G11001GE10050260)FROM RANDFONTEIN STATION MAIN TAXI RANK, LOAD, TURN RIGHT INTO STATION STREET, TURN LEFT INTO SUTHERLAND, PROCEED AND TURN RIGHT INTO R28, PROCEED AND TURN LEFT INTO R559, PROCEED AND TURN LEFT INTO ROODEPOORT ROAD, PROCEED UNTIL T-JUNCTION, TURN RIGHT INTO R558, PROCEED TO PROTEA GLEN, DROP OFF, PROCEED AND TURN LEFT INTO REDCURREN STREET, DROP OFF, PROCEED INTO NDABA ROAD, PROCEED TO T-JUNCTION, DROP OFF, TURN LEFT INTO OLD POSCHEFSTROOM ROAD, PROCEED AND TURN LEFT INTO BARAGWANATH MAIN TAXI RANK, DROP OFF AND LOAD.

RETURN BACK USING SAME ROUTE.

7.1.1.1 MOHLAKENG MINI TAXI RANK (Origin), LERATONG HOSPITAL MAIN TAXI RANK (Destination) -GPWRDMRATOA1603(1001G31001FB10050249)FROM MOHLAKENG MINI RANK AT RALERATA STREET, LOAD, PROCEED TO RALERATA STREET, TURN LEFT INTO R559 AND AT 4-WAY STOP TURN RIGHT INTO R28, PROCEED TO MAIN REEF ROAD, TURN RIGHT INTO LISTER STREET, DROP OFF AND LOAD AT SIR ALBERT HOSPITAL, PROCEED TO BHONGWENI VILLAGE, DROP OFF AND LOAD, PROCEED AND TURN RIGHT INTO OLD MAIN REEF ROAD, PROCEED TO AZAADVILLE, DROP OFF AND LOAD, PROCEED PASS POWER STATION, DROP OFF AND LOAD AT KAGISO MALL, PROCEED, PROCEED UNTILL T-JUNCTION, TURN RIGHT INTO GEBA ROAD, PROCEED TO THE ROBOTS, DROP OFF AND LOAD, TURN LEFT INTO MAIN REEF ROAD. PROCEED AND TURN LEFT INTO ADCOCK ROAD, PROCEED AND TURN LEFT INTO LERATONG HOSPITAL MAIN TAXI RANK, DROP OFF AND LOAD. AND BACK THE SAME ROUTE

ALTERNATIVELY FROM MAIN REEF ROAD, PROCEED PASS LISTER STREET, PROCEED AND TURN RIGHT INTO OLD MAIN REEF ROAD AT UNCLE HARRY'S, PROCEED TO AZAADVILLE, DROP OFF AND LOAD, PROCEED PASS POWER STATION, DROP OFF AND LOAD AT KAGISO MALL, PROCEED, PROCEED UNTILL T-JUNCTION, TURN RIGHT INTO GEBA ROAD, PROCEED TO THE ROBOTS, DROP OFF AND LOAD, TURN LEFT INTO MAIN REEF ROAD. PROCEED AND TURN LEFT INTO ADCOCK ROAD, PROCEED AND TURN LEFT INTO LERATONG HOSPITAL MAIN TAXI RANK, DROP OFF AND LOAD. AND BACK THE SAME ROUTE

AFTER 8:30 AM: DEPARTURE COMMENSES FROM RANDFONTEIN STATION MAIN TAXI RANK AS FOLLOWS: TURN LEFT INTO RAILWAY STREET, PROCEED AND TURN LEFT INTO MAIN REEF ROAD. PROCEED AND TURN RIGHT INTO OLD MAIN REEF, PROCEED TO AZAADVILLE, DROP OFF AND LOAD, PROCEED PASS POWER STATION, DROP OFF AND LOAD AT KAGISO MALL, PROCEED, PROCEED UNTILL T-JUNCTION, TURN RIGHT INTO GEBA ROAD, PROCEED TO THE ROBOTS, DROP OFF AND LOAD, TURN LEFT INTO MAIN REEF ROAD. PROCEED AND TURN LEFT INTO ADCOCK ROAD, PROCEED AND TURN LEFT INTO LERATONG HOSPITAL MAIN TAXI RANK, DROP OFF AND LOAD AND BACK THE SAME ROUTE

- 7.1.1.1 RANDFONTEIN STATION MAIN TAXI RANK (Origin), KRUGERSDORP STATION MAIN TAXI RANK (Destination) -GPWRDMRATOA1619(1001G11001GA10050250)FROM RANDFONTEIN STATION MAIN TAXI RANK, LOAD, TURN LEFT INTO RAILWAY STREET, PROCEED TO DELMAS 3-WAY STOP, TURN LEFT INTO R28 PASS UNCLE HARRY'S ROADHOUSE, DROP OFF AND LOAD, PROCEED TO ROBENSON STATION, DROP OFF AND LOAD, PROCEED TO MILLSIDE, DROP OFF AND LOAD, PROCEED TO WESTRAND MINE, DROP OFF AND LOAD, PROCEED AND TURN LEFT INTO MONUMENT STREET, PROCEED AND TURN RIGHT INTO STATION STREET, PROCEED AND TURN LEFT INTO MONUMENT STREET, PROCEED AND TURN RIGHT INTO STATION STREET, PROCEED AND TURN LEFT INTO COMMISSIONER, PROCEED TO ACKERMANS STORE, DROP OFF, PROCEED AND TURN LEFT INTO COMMISSIONER, PROCEED TO ACKERMANS STORE, DROP OFF, PROCEED AND TURN LEFT INTO MONUMENT STREET, PROCEED AND ENTER THE KRUGERSDORP STATION MAIN TAXI RANK, DROP OFF AND LOAD. BACK THE SAME ROUTE
- 7.1.1.1 RANDFONTEIN STATION MAIN TAXI RANK (Origin), WESTGATE SHOPPING MALL MAIN TAXI RANK (Destination) -GPWRDMRATOA1602(1001G11001GC10050251)FROM RANDFONTEIN STATION MAIN TAXI RANK, LOAD, TURN LEFT INTO RAILWAY STREET, TURN LEFT INTO MAIN REEF ROAD R28 AND PROCEED UNTIL ROBOTS, PROCEED AND JOIN WINDSOR ROAD, PROCEED AND TURN RIGHT INTO MAIN REEF ROAD TO ROODEPOORT, TURN LEFT INTO WILGESPRUIT ROAD, TURN RIGHT INTO WESTGATE SHOPPING COMPLEX AND TURN RIGHT AGAIN INTO THE WESTGATE MALL MAIN TAXI RANK, DROP OFF AND LOAD.RETURN USING SAME ROUTE
- 7.1.1.1 RANDFONTEIN STATION MAIN TAXI RANK (Origin), FINSBURY TEMPORARY ALLOCATED TAXI RANK (Destination) - GPWRDMRATOA1612(1001G11001G700050253)FROM RANDFONTEIN STATION MAIN TAXI RANK, LOAD, TURN RIGHT INTO STATION STREET, PROCEED AND TURN LEFT INTO 2ND STREET, PROCEED AND TURN RIGHT INTO FEDLER STREET, PROCEED AND TURN RIGHT INTO MERCEDES ROAD, PROCEED AND TURN RIGHT INTO R559, PROCEED UNTIL FOURWAY-STOP, TURN RIGHT KOPER STREET, TURN LEFT INTO AMATOLA STREET, DROP OFF AND LOAD, PROCEED AND TURN RIGHT INTO BLOUBERG STREET, DROP OFF AND LOAD, PROCEED AND TURN LEFT INTO HEXRIVIER, DROP OFF AND LOAD, PROCEED AND TURN RIGHT INTO

DRAKENSBURG STREET, DROP OFF AND LOAD, PROCEED TO MARK STREET PASS FINSBURY TAXI RANK, DROP OFF AND LOAD, PROCEED AND TURN LEFT INTO PEACEHEAVEN TAXI RANK, DROP OFF AND LOAD, TURN RIGHT AND JOIN MARK STREET, PROCEED AND TURN RIGHT INTO STATION STREET, DROP OFF AND LOAD, PROCEED AND TURN LEFT INTO R559, PROCEED PASS HIGHWAY SPAR, DROP OFF AND LOAD, PROCEED TO VLEIKOP, DROP OFF AND LOAD, PROCEED UNTILL MARTINS FUNERAL PARLOUR. RETURN BACK THE SAME ROUTE, THROUGH FINSBURY TEMPORARY ALLOCATED TAXI RANK AND BACK TO RANDFONTEIN STATION MAIN TAXI RANK.

7.1.1.1 RANDFONTEIN STATION MAIN TAXI RANK (Origin), WESTONARIA MAIN TAXI RANK (DAVIES STREET) (Destination) - GPWRDMRATOA1618(1001G11000VO10050255)FROM RANDFONTEIN STATION MAIN TAXI RANK, LOAD, TURN RIGHT INTO STATION STREET, PROCEED AND TURN LEFT INTO SUTHERLAND STREET, PROCEED AND TURN RIGHT INTO MAIN REEF ROAD PROCEED EXITING RANDFONTEIN TOWN, PROCEED PASS MOHLAKENG, PROCEED PASS DONALDSON DAM, PROCEED PASS BEKKERSDAL ROAD, PROCEED AND TURN RIGHT INTO EDWARD STREET, DROP OFF, PROCEED TO FOURWAY STOP, DROP OFF, PROCEED PASS FOURWAY STOP, PROCEED INTO EDWARD STREET AND ENTER WESTONARIA MAIN TAXI RANK, DROP OFF AND LOAD.

RETURN ROUTE:

TURN RIGHT INTO FORBES STREET, TURN LEFT INTO BOTHA STREET, TURN RIGHT INTO EDWARDS, AND PROCEED ON SAME ROUTE AS ON FORWARD TRIP FROM HERE ONWARDS.

- 7.1.1.1 RANDFONTEIN MAIN TAXI RANK (Origin), LENASIA MAIN TAXI RANK (JOHANNESBURG) (Destination) -GPWRDMRATOA1606(1001G51001FY10050256)FROM RANDFONTEIN STATION MAIN TAXI RANK, LOAD, TURN RIGHT INTO STATION STREET, TURN LEFT INTO SUTHERLAND STREET, PROCEED AND TURN RIGHT INTO R28, PROCEED AND TURN LEFT INTO R559, PROCEED AND TURN RIGHT INTO R558, PROCEED AND TURN LEFT INTO LENASIA ROAD, PROCEED AND CROSS RAILWAY LINE, PROCEED AND TURN RIGHT INTO LENASIA DRIVE, DROP OFF, PROCEED AND TURN LEFT INTO ROSE AVENUE, DROP OFF, TURN LEFT INTO LENASIA MAIN TAXI RANK. DROP OFF AND LOAD.RETURN SAME ROUTE
- 7.1.1.1 RANDFONTEIN STATION MAIN TAXI RANK (Origin), VEREENIGING MAIN TAXI RANK (Destination) -GPWRDMRATOA1611(1001G11001GD10050257)FROM RANDFONTEIN STATION MAIN TAXI RANK, LOAD, TURN RIGHT INTO STATION STREET, TURN LEFT INTO SUTHERLAND STREET, PROCEED AND TURN RIGHT INTO R28, PROCEED PASS MOHLAKENG TOWNSHIP, PROCEED PASS WESTONARIA, PROCEED PASS POORTJIE, PROCEED UNTIL T-JUNCTION, TURN RIGHT INTO GOLDEN HIGHWAY, TURN LEFT INTO MOSHOESHOE STREET IMMEDIATELY TURN RIGHT INTO ADAM ROAD, DROP OFF AND LOAD, PROCEED STRAIGHT TO SEBOKENG ZONE 14, DROP OFF AND LOAD, PROCEED TO VEREENIGING MAIN TAXI RANK ON BASE 24, DROP OFF AND LOAD.RETURN BACK WITH SAME ROUTE.

1) AOGPGP0116730 2) DP TSHEZI 5511135227081

8

4) not available New OL

6)

- ,
- 7.1.) Proposed List of Routes
- 7.1.1.) Minibus taxi-type service

- 1986 SEME STR, MOHLAKENG, RANDFONTEIN, 1759 RANDFONTEIN TAXI OWNERS ASSOCIATION
 1 x 13 (Seating)
 Gazette Number: GPGWR147 (15 Jun 2015)
- 7.1.1.1. RANDFONTEIN STATION MAIN TAXI RANK (Origin), WESTGATE SHOPPING MALL MAIN TAXI RANK (Destination) -GPWRDMRATOA1602(1001G11001GC10050251)FROM RANDFONTEIN STATION MAIN TAXI RANK, LOAD, TURN LEFT INTO RAILWAY STREET, TURN LEFT INTO MAIN REEF ROAD R28 AND PROCEED UNTIL ROBOTS, PROCEED AND JOIN WINDSOR ROAD, PROCEED AND TURN RIGHT INTO MAIN REEF ROAD TO ROODEPOORT, TURN LEFT INTO WILGESPRUIT ROAD, TURN RIGHT INTO WESTGATE SHOPPING COMPLEX AND TURN RIGHT AGAIN INTO THE WESTGATE MALL MAIN TAXI RANK, DROP OFF AND LOAD.RETURN USING SAME ROUTE
- 7.1.1.2. RANDFONTEIN STATION MAIN TAXI RANK (Origin), KRUGERSDORP STATION MAIN TAXI RANK (Destination) -GPWRDMRATOA1619(1001G11001GA10050250)FROM RANDFONTEIN STATION MAIN TAXI RANK, LOAD, TURN LEFT INTO RAILWAY STREET, PROCEED TO DELMAS 3-WAY STOP, TURN LEFT INTO R28 PASS UNCLE HARRY'S ROADHOUSE, DROP OFF AND LOAD, PROCEED TO ROBENSON STATION, DROP OFF AND LOAD, PROCEED TO MILLSIDE, DROP OFF AND LOAD, PROCEED TO WESTRAND MINE, DROP OFF AND LOAD, PROCEED AND TURN LEFT INTO MONUMENT STREET, PROCEED AND TURN RIGHT INTO STATION STREET, PROCEED TO KRUGERSDORP STATION RANK, PROCEED AND TURN LEFT INTO MARKET STREET, DROP OFF, PROCEED AND TURN LEFT INTO COMMISSIONER, PROCEED TO ACKERMANS STORE, DROP OFF, PROCEED AND TURN LEFT INTO MONUMENT STREET, PROCEED AND ENTER THE KRUGERSDORP STATION MAIN TAXI RANK, DROP OFF AND LOAD. BACK THE SAME ROUTE
- 7.1.1.3. MOHLAKENG MINI TAXI RANK (Origin), LERATONG HOSPITAL MAIN TAXI RANK (Destination) -GPWRDMRATOA1603(1001G31001FB10050249)FROM MOHLAKENG MINI RANK AT RALERATA STREET, LOAD, PROCEED TO RALERATA STREET, TURN LEFT INTO R559 AND AT 4-WAY STOP TURN RIGHT INTO R28, PROCEED TO MAIN REEF ROAD, TURN RIGHT INTO LISTER STREET, DROP OFF AND LOAD AT SIR ALBERT HOSPITAL, PROCEED TO BHONGWENI VILLAGE, DROP OFF AND LOAD, PROCEED AND TURN RIGHT INTO OLD MAIN REEF ROAD, PROCEED TO AZAADVILLE, DROP OFF AND LOAD, PROCEED PASS POWER STATION, DROP OFF AND LOAD AT KAGISO MALL, PROCEED, PROCEED UNTILL T-JUNCTION, TURN RIGHT INTO GEBA ROAD, PROCEED TO THE ROBOTS, DROP OFF AND LOAD, TURN LEFT INTO MAIN REEF ROAD. PROCEED AND TURN LEFT INTO ADCOCK ROAD, PROCEED AND TURN LEFT INTO LERATONG HOSPITAL MAIN TAXI RANK, DROP OFF AND LOAD.

AND BACK THE SAME ROUTE

ALTERNATIVELY FROM MAIN REEF ROAD, PROCEED PASS LISTER STREET, PROCEED AND TURN RIGHT INTO OLD MAIN REEF ROAD AT UNCLE HARRY'S, PROCEED TO AZAADVILLE, DROP OFF AND LOAD, PROCEED PASS POWER STATION, DROP OFF AND LOAD AT KAGISO MALL, PROCEED, PROCEED UNTILL T-JUNCTION, TURN RIGHT INTO GEBA ROAD, PROCEED TO THE ROBOTS, DROP OFF AND LOAD, TURN LEFT INTO MAIN REEF ROAD. PROCEED AND TURN LEFT INTO ADCOCK ROAD, PROCEED AND TURN LEFT INTO LERATONG HOSPITAL MAIN TAXI RANK, DROP OFF AND LOAD. AND BACK THE SAME ROUTE

AFTER 8:30 AM: DEPARTURE COMMENSES FROM RANDFONTEIN STATION MAIN TAXI RANK AS FOLLOWS: TURN LEFT INTO RAILWAY STREET, PROCEED AND TURN LEFT INTO MAIN REEF ROAD. PROCEED AND TURN RIGHT INTO OLD MAIN REEF, PROCEED TO AZAADVILLE, DROP OFF AND LOAD, PROCEED PASS POWER STATION, DROP OFF AND LOAD AT KAGISO MALL, PROCEED, PROCEED UNTILL T-JUNCTION, TURN RIGHT INTO GEBA ROAD, PROCEED TO THE ROBOTS, DROP OFF AND LOAD, TURN LEFT INTO MAIN REEF ROAD. PROCEED AND TURN LEFT INTO ADCOCK ROAD, PROCEED AND TURN LEFT INTO LERATONG HOSPITAL MAIN TAXI RANK, DROP OFF AND LOAD AND BACK THE SAME ROUTE

- 7.1.1.4. MOHLAKENG MAIN TAXI RANK (@ Four Square shopping complex) (Origin), COOKE 1,2 & 3 MINE MINI TAXI RANK (Destination) - GPWRDMRATOA1622(1001FZ1001G800050248)FROM MOHLAKENG MAIN TAXI RANK AT FOURSQUARE SHOPPING MALL, LOAD, TURN RIGHT INTO RALERATA STREET, PROCEED PASS MUNICIPALITY OFFICES, PROCEED EXITING MOHLAKENG TOWNSHIP, TURN RIGHT INTO ZUURBEKOM ROAD, PROCEED PASS TOEKOMSRUS, PROCEED PASS MOHLAKENG EXTENSION SEVEN, PROCEED TURN RIGHT INTO COOKE 1 MINI TAXI RANK, DROP OFF AND LOAD, AND TURN BACK TO ZUURBEKOM ROAD, TURN RIGHT INTO ZUURBEKOM ROAD, PROCEED TURN RIGHT INTO R28 (WESTONARIA ROAD), PROCEED AND TURN LEFT INTO COOKE 2 MINI TAXI RANK, DROP OFF AND LOAD, PROCEED TO COOKE 3 MINI TAXI RANK, DROP OFF AND LOAD.BACK SAME ROUTE.
- 7.1.1.5. MOHLAKENG MAIN TAXI RANK (@ Four Square shopping complex) (Origin), RANDFONTEIN STATION MAIN TAXI

RANK (VIA AUREUS INDUSTRIAL AREA) (Destination) - GPWRDMRATOA1623(1001FZ1001GB00050245)FROM MOHLAKENG MAIN TAXI RANK AT FOUR SQUARE SHOPPING MALL, LOAD, TURN LEFT INTO RALERATA STREET, PROCEED PAST MUNICIPALITY OFFICES, PROCEED EXITING MOHLAKENG LOCATION, TURN LEFT INTO R559, PROCEED AND CROSS R28 FOURWAY-STOP, PROCEED TURN LEFT INTO DODGE STREET, PROCEED TURN LEFT INTO STEYER STREET, PROCEED TO AUREUS, PROCEED TO PANELBEATERS, DROP OFF AND LOAD, PROCEED INTO FEDLER STREET, DROP OFF AND LOAD, PROCEED TURN LEFT INTO THE RANDFONTEIN STATION MAIN TAXI RANK, DROP OFF AND LOAD

ALTERNATIVELY: FROM R559; PROCEED WITH R559 PASS DODGE STREET AND TURN RIGHT INTO BUSSING STREET DROP OFF AND LOAD, PROCEED TO AUREUS, PROCEED AND TURN RIGHT INTO MERCEDES STREET, PROCEED TURN LEFT INTO FEDLER, PROCEED AND TURN LEFT INTO RANDFONTEIN MAIN TAXI RANK, DROP OFF AND LOAD.BACK THE SAME ROUTE

- 7.1.1.6. MOHLAKENG MAIN TAXI RANK (@ Four Square shopping complex) (Origin), GREENHILLS/ RANDGATE MAIN TAXI RANK (Destination) - GPWRDMRATOA1624(1001FZ1001G900050244)FROM MOHLAKENG MAIN TAXI RANK AT FOURSQUARE SHOPPING MALL, LOAD, TURN LEFT INTO RALERATA STREET, PROCEED AND EXIT MOHLAKENG TOWNSHIP, TURN LEFT INTO R559, PROCEED AND TURN LEFT INTO R28 PROCEED AND JOIN MAIN REEF ROAD, PROCEED AND PASS RANDFONTEIN TOWN, PROCEED TO CENTRAL SHOPPING COMPLEX, DROP OFF AND LOAD, PROCEED TO DELMAS MILLING COMPNY, DROP OFF AND LOAD, TURN LEFT INTO CEMETARY ROAD, PROCEED AND TURN RIGHT INTO NOORD STREET, PROCEED OVER THE BRIDGE, PASS HOMESTEAD AVENUE, PROCEED AND TURN RIGHT INTO GREENHILL AVENUE, DROP OFF AND LOAD, PROCEED TO GREENHILLS MAIN TAXI RANK, DROP OFF AND LOAD, PROCEED AND TURN RIGHT INTO STEGMAN STREET, DROP OFF AND LOAD, PROCEED AND TURN LEFT INTO INTO STEGMAN STREET, DROP OFF AND LOAD, TURN LEFT INTO LAZAR STREET, PROCEED INTO 6TH STREET, TURN RIGHT INTO TUBBS STREET, PROCEED AND TURN RIGHT INTO SUTHERLAND, PROCEED AND TURN RIGHT FEDLER STREET, TURN LEFT INTO RANDFONTEIN STATION MAIN TAXI RANK. RETURN BACK USING SAME ROUTE
- 7.1.1.7. MOHLAKENG MAIN TAXI RANK (@ Four Square shopping complex) (Origin), KRUGERSDORP STATION MAIN TAXI RANK (Destination) GPWRDMRATOA1627(1001FZ1001GA10050242)FROM MOHLAKENG FOUR SQUARE MAIN TAXI RANK, LOAD, TURN LEFT INTO RALERATA STREET, PROCEED AND TURN LEFT INTO R559, PROCEED TO FOURWAY STOP, TURN RIGHT INTO R28, PROCEED AND TURN LEFT INTO FIRST STREET, PROCEED TO T-JUNCTION, TURN RIGHT INTO FEDLER STREET, PROCEED INTO RAILWAY STREET, PROCEED TO DELMAS 3-WAY STOP, TURN LEFT INTO R28, PROCEED PASS UNCLE HARRY'S ROADHOUSE, PROCEED PASS ROBENSON STATION, PROCEED MILLSIDE STATION, DROP OFF AND LOAD, PROCEED TO WESTRAND MINE, DROP OFF AND LOAD, TURN LEFT INTO MONUMENT STREET, PROCEED AND TURN RIGHT INTO STATION STREET, DROP OFF AND LOAD, PROCEED AND TURN LEFT INTO KRUGERSDORP STATION MAIN TAXI RANK, PROCEED AND TURN LEFT INTO MARKET STREET, PROCEED AND TURN LEFT INTO COMMISSIONER STREET, PROCEED TO ACKERMANS STORE DROP OFF, PROCEED AND TURN LEFT INTO MONUMENT STREET, PROCEED TO ACKERMANS STORE DROP OFF, PROCEED AND TURN LEFT INTO MONUMENT STREET, PROCEED TO ACKERMANS STORE DROP OFF, PROCEED AND TURN LEFT INTO MONUMENT STREET, PROCEED TO KRUGERSDORP STATION MAIN TAXI RANK, DROP OFF AND LOAD.

RETURN ON SAME ROUTE

7.1.1.8. MOHLAKENG MAIN TAXI RANK (@ Four Square shopping complex) (Origin), RANDFONTEIN STATION MAIN TAXI RANK (and Village Street Taxi Rank) (Destination) - GPWRDMRATOA1601(1001FZ1001G000050240)FROM MOHLAKENG FOUR SQUARE MAIN TAXI RANK, LOAD, TURN LEFT INTO RALERATA STREET AND PROCEED THROUGH RALERATA STREET AND TURN LEFT INTO R559, AT 4-WAY STOP TURN RIGHT INTO R28, TURN RIGHT INTO FIRST STREET, PROCEED AND TURN LEFT INTO FEDLER STREET, TURN LEFT INTO RANDFONTEIN STATION MAIN TAXI RANK, DROP OFF AND LOAD. RETURN SAME ROUTE

ALTERNATIVELY AFTER R28, PROCEED AND TURN LEFT INTO SECOND STREET, TURN RIGHT INTO VILLAGE STREET, DROP OFF AND LOAD AT VILLAGE TAXI RANK, PROCEED AND TURN LEFT INTO SUTHERLAND STREET, PROCEED AND TURN RIGHT INTO FEDLER STREET AND TURN LEFT INTO THE RANDFONTEIN STATION MAIN TAXI RANK, DROP OFF AND LOAD.

AND RETURN BACK ON THE SAME ROUTE.

7.1.1.9. RANDFONTEIN STATION MAIN TAXI RANK (Origin), PARK CITY MAIN TAXI RANK (Johannesburg) (Destination) -GPWRDMRATOA1604(1001G11000Z710050239)DEPARTURE FROM RANDFONTEIN STATION MAIN TAXI RANK, LOAD, TURN LEFT INTO RAILWAY STREET, PROCEED AND TURN RIGHT INTO NINETH STREET PROCEED AND TURN LEFT INTO R28 (MAIN REEF ROAD) UP TO THE ROBOTS, TURN RIGHT INTO R41, PROCEED AND PASS RIETVALLEI, PROCEED PASS LERATONG FOUR-WAY STOP, PROCEED PASS WITPOORTJIE, PROCEED PASS ROODEPOORT, PROCEED PASS ROBERTVILLE DROP OFF, PROCEED HIGHGATE DROP OFF, PROCEED PASS CRISIS STATION DROP OFF, PROCEED PASS LANGLAAGTE STATION, PROCEED PASS FORDSBURG, DROP OFF, PROCEED INTO MARKET STREET, PROCEED PASS WEST STREET DROP OFF, PROCEED PASS SOUR STREET, PROCEED PASS TO LOVEDAY STREET DROP OFF, PROCEED TO RISSIK STREET, DROP OFF, PROCEED TO KERK STREET DROP OFF, PROCEED AND TURN RIGHT INTO DE VILILERS, TURN LEFT INTO WANDERERS MAIN TAXI RANK, DROP OFF AND LOAD.

RETURN FROM PARK CITY TAXI RANK, TURN LEFT INTO WANDERERS STREET LEFT INTO WOLMARANS, PROCEED AND JOIN SMITH STREET, PROCEED AND JOIN M2 WEST, PROCEED TO MAIN REEF ROAD IN ROODEPOORT, PROCEED TO R41 UP TO RANDFONTEIN MAIN REEF ROAD, TURN LEFT INTO R28, TURN RIGHT INTO 8TH STREET TURN LEFT INTO RAILWAY STREET, TURN RIGHT INTO RANDFONTEIN MAIN TAXI RANK.

7.1.1.1 RANDFONTEIN STATION MAIN TAXI RANK (Origin), RIETVLEI EXT 1 & 2 TAXI RANK (Destination) -GPWRDMRATOA1605(1001G11001G400050237)REITVLEI 1

FROM RANDFONTEIN STATION MAIN TAXI RAŃK, LOAD, TURN LEFT INTO RAILWAY STREET, TURN RIGHT INTO 9TH STREET, TURN LEFT INTO MAIN REEF ROAD, TURN RIGHT INTO R41 ROAD, PROCEED PASS REITVALLEI EXT 2&3, TURN RIGHT INTO SAN PIPER, PROCEED AND TURN LEFT INTO SWANNEVILL MAIN TAXI RANK, DROP OFF AND LOAD.

RETURN USING THE SAME ROUTE.

REITVLEI 2

FROM RANDFONTEIN STATION MAIN TAXI RANK, LOAD TURN LEFT INTO RAILWAY STREET, TURN RIGHT INTO 9TH STREET, TURN LEFT INTO MAIN REEF ROAD, TURN RIGHT INTO R41 ROAD, PROCEED AND TURN RIGHT INTO BASHAAD AVENUE, DROP OFF, TURN RIGHT INTO THIRD AVENUE, DROP OFF, PROCEED AND TURN LEFT INTO REITVALEI MAIN TAXI RANK, DROP OFF AND LOAD BACK THE SAME ROUTE.

- 7.1.1.1 RANDFONTEIN STATION MAIN TAXI RANK (Origin), FINSBURY TEMPORARY ALLOCATED TAXI RANK (Destination) GPWRDMRATOA1612(1001G11001G700050253)FROM RANDFONTEIN STATION MAIN TAXI RANK, LOAD, TURN RIGHT INTO STATION STREET, PROCEED AND TURN RIGHT INTO STATION STREET, PROCEED AND TURN RIGHT INTO FEDLER STREET, PROCEED AND TURN RIGHT INTO MERCEDES ROAD, PROCEED AND TURN RIGHT INTO R559, PROCEED UNTIL FOURWAY-STOP, TURN RIGHT KOPER STREET, TURN LEFT INTO AMATOLA STREET, DROP OFF AND LOAD, PROCEED AND TURN RIGHT INTO BLOUBERG STREET, DROP OFF AND LOAD, PROCEED AND TURN LEFT INTO HEXRIVIER, DROP OFF AND LOAD, PROCEED AND TURN RIGHT INTO BLOUBERG STREET, DROP OFF AND LOAD, PROCEED AND TURN LEFT INTO HEXRIVIER, DROP OFF AND LOAD, PROCEED AND TURN RIGHT INTO DRAKENSBURG STREET, DROP OFF AND LOAD, PROCEED TO MARK STREET PASS FINSBURY TAXI RANK, DROP OFF AND LOAD, PROCEED AND TURN LEFT INTO R559, PROCEED AND TURN RIGHT INTO STATION STREET, DROP OFF AND LOAD, PROCEED AND TURN RIGHT AND JOIN MARK STREET, PROCEED AND TURN RIGHT INTO STATION STREET, DROP OFF AND LOAD, PROCEED AND TURN LEFT INTO R559, PROCEED PASS HIGHWAY SPAR, DROP OFF AND LOAD, PROCEED TO VLEIKOP, DROP OFF AND LOAD, PROCEED UNTILL MARTINS FUNERAL PARLOUR. RETURN BACK THE SAME ROUTE, THROUGH FINSBURY TEMPORARY ALLOCATED TAXI RANK AND BACK TO RANDFONTEIN STATION MAIN TAXI RANK.
- 7.1.1.1 RANDFONTEIN STATION MAIN TAXI RANK (Origin), WESTONARIA MAIN TAXI RANK (DAVIES STREET) (Destination) - GPWRDMRATOA1618(1001G11000VO10050255)FROM RANDFONTEIN STATION MAIN TAXI RANK, LOAD, TURN RIGHT INTO STATION STREET, PROCEED AND TURN LEFT INTO SUTHERLAND STREET, PROCEED AND TURN RIGHT INTO MAIN REEF ROAD PROCEED EXITING RANDFONTEIN TOWN, PROCEED PASS MOHLAKENG, PROCEED PASS DONALDSON DAM, PROCEED PASS BEKKERSDAL ROAD, PROCEED AND TURN RIGHT INTO EDWARD STREET, DROP OFF, PROCEED TO FOURWAY STOP, DROP OFF, PROCEED PASS FOURWAY STOP, PROCEED INTO EDWARD STREET AND ENTER WESTONARIA MAIN TAXI RANK, DROP OFF AND LOAD.

RETURN ROUTE: TURN RIGHT INTO FORBES STREET, TURN LEFT INTO BOTHA STREET, TURN RIGHT INTO EDWARDS, AND PROCEED ON SAME ROUTE AS ON FORWARD TRIP FROM HERE ONWARDS.

- 7.1.1.1 RANDFONTEIN MAIN TAXI RANK (Origin), LENASIA MAIN TAXI RANK (JOHANNESBURG) (Destination) -GPWRDMRATOA1606(1001G51001FY10050256)FROM RANDFONTEIN STATION MAIN TAXI RANK, LOAD, TURN RIGHT INTO STATION STREET, TURN LEFT INTO SUTHERLAND STREET, PROCEED AND TURN RIGHT INTO R28, PROCEED AND TURN LEFT INTO R559, PROCEED AND TURN RIGHT INTO R558, PROCEED AND TURN LEFT INTO LENASIA ROAD, PROCEED AND CROSS RAILWAY LINE, PROCEED AND TURN RIGHT INTO LENASIA DRIVE, DROP OFF, PROCEED AND TURN LEFT INTO ROSE AVENUE, DROP OFF, TURN LEFT INTO LENASIA MAIN TAXI RANK. DROP OFF AND LOAD.RETURN SAME ROUTE
- 7.1.1.1 RANDFONTEIN STATION MAIN TAXI RANK (Origin), VEREENIGING MAIN TAXI RANK (Destination) -GPWRDMRATOA1611(1001G11001GD10050257)FROM RANDFONTEIN STATION MAIN TAXI RANK, LOAD, TURN RIGHT INTO STATION STREET, TURN LEFT INTO SUTHERLAND STREET, PROCEED AND TURN RIGHT INTO R28, PROCEED PASS MOHLAKENG TOWNSHIP, PROCEED PASS WESTONARIA, PROCEED PASS POORTJIE, PROCEED UNTIL T-JUNCTION, TURN RIGHT INTO GOLDEN HIGHWAY, TURN LEFT INTO MOSHOESHOE STREET IMMEDIATELY TURN RIGHT INTO ADAM ROAD, DROP OFF AND LOAD, PROCEED STRAIGHT TO SEBOKENG ZONE 14, DROP OFF AND LOAD, PROCEED TO VEREENIGING MAIN TAXI RANK ON BASE 24, DROP

OFF AND LOAD.RETURN BACK WITH SAME ROUTE.

- 7.1.1.1 RANDFONTEIN STATION MAIN TAXI RANK (Origin), BRANDVLEI MINI TEMPORARY ALLOCATED TAXI RANK (Destination) GPWRDMRATOA1609(1001G11001G600050258)FROM RANDFONTEIN STATION MAIN TAXI RANK, LOAD, TURN RIGHT INTO STATION STREET, TURN LEFT INTO SUTHERLAND STREET, PROCEED TURN LEFT INTO POLLOCK STREET, PROCEED INTO 6TH STREET, PROCEED, TURN RIGHT INTO UNIE STREET IN RANDGATE, DROP OFF AND LOAD, PROCEED TURN LEFT INTO STEGMAN, PROCEED TURN RIGHT INTO BOTHA, PROCEED JOIN R41 PAST MASTER SHOPPING COMPLEX, DROP OFF AND LOAD, PROCEED PAST SUNGATE, DROP OFF AND LOAD, PROCEED UP TO FOURWAY STOP, PROCEED PASS BRADVLEI TEMPORARY ALLOCATED TAXI RANK AND TURN LEFT INTO N14, DROP OFF AND LOAD AT SUNRISE SUPERMARKERT, PROCEED WITH N14 PAST DENNY'S MUSHROOM, DROP OFF AND LOAD, PROCEED TURN LEFT TO VOLSTRUISE R41, PROCEED PAST BOTHA FARM DROP OFF AND LOAD, RETURN TO BRANVLEI TEMPORARY ALLOCATED TAXI RANK, DROP OFF AND LOAD AND BACK SAME ROUTE TO RANDFONTEIN STATION MAIN TAXI RANK
- 7.1.1.1 RANDFONTEIN STATION MAIN TAXI RANK (Origin), CARLETONVILLE MAIN TAXI RANK (Destination) -GPWRDMRATOA1613(1001G110000M10050259)FROM RANDFONTEIN STATION MAIN TAXI RANK, LOAD, TURN RIGHT INTO STATION STREET, TURN LEFT INTO SUTHERLAND STREET, TURN RIGHT INTO FEDLER, PROCEED AND TURN RIGHT INTO MERCEDES ROAD, PROCEED AND TURN RIGHT INTO R559, PROCEED PASS FINSBURY, PROCEED PASS HIGHWAY SPAR, PROCEED PASS VLEIKOP, PROCEED AND TURN RIGHT INTO R501, PROCEED PASS BLYBANK, PROCEED AND JOIN RAILWAY STREET, PROCEED AND TURN LEFT INTO ANNAN ROAD, PROCEED AND TURN RIGHT AT FOURWAY STOP INTO ONYX DRIVE, TURN LEFT INTO CARLTONVILLE MAIN TAXI RANK, DROP OFF AND LOAD.RETURN USING SAME ROUTE
- 7.1.1.1 RANDFONTEIN STATION MAIN TAXI RANK (Origin), BARAGWANATH MAIN TAXI RANK (JOHANNESBURG) (Destination) - GPWRDMRATOA1620(1001G11001GE10050260)FROM RANDFONTEIN STATION MAIN TAXI RANK, LOAD, TURN RIGHT INTO STATION STREET, TURN LEFT INTO SUTHERLAND, PROCEED AND TURN RIGHT INTO R28, PROCEED AND TURN LEFT INTO R559, PROCEED AND TURN LEFT INTO ROODEPOORT ROAD, PROCEED UNTIL T-JUNCTION, TURN RIGHT INTO R558, PROCEED TO PROTEA GLEN, DROP OFF, PROCEED AND TURN LEFT INTO REDCURREN STREET, DROP OFF, PROCEED INTO NDABA ROAD, PROCEED TO T-JUNCTION, DROP OFF, TURN LEFT INTO OLD POSCHEFSTROOM ROAD, PROCEED AND TURN LEFT INTO BARAGWANATH MAIN TAXI RANK, DROP OFF AND LOAD.

RETURN BACK USING SAME ROUTE.

1) AOGPGP0116704 2) G.G DOLL 7312245087087

4) not available New OL6)

3) 36 ASBES STR, ELDORADO PARK, JOHANNESBURG, 1813 JOHANNESBURG SOUTHERN SUBURBS TRANSPORT SERVICES
5) 1 x 15 (Seating)
Gazette Number: GPGWR147 (15 Jun 2015)

- 7.1.) Proposed List of Routes
- 7.1.1.) Minibus taxi-type service
- 7.1.1.1. NATURENA TAXI RANK/ SUNCITY (Origin), DOORNFONTEIN INFORMAL TAXI RANK (Destination) -GPCOJ(JSSTA)4024(10022D10022600056784)FROM NATURENA TAXI RANK, LOAD, TURN RIGHT INTO JAN DE NECKER STREET, RIGHT INTO MAIN RAOD, PROCEED ONTO RIFLE RANGE ROAD, TURN LEFT ONTO SHAKEPEARE ROAD, PROCEED ONTO NORTHERN PARKWAY ROAD PROCEED PASS GOLD REEF CITY , PROCEED ONTO ALEMEIN STREET, TURN LEFT ONTO LANDSBROUGH ROAD, TURN RIGHT ONTO BOOYSENS ROAD, PROCEED ONTO SAUER STREET, TURN RIGHT ONTO BREE STREET UNTIL DOORNFONTEIN TAXI RANK

RETURN TRIP THE SAME

7.1.1.2. ZAKARIA PARK TAXI RANK (Origin), JOHANNESBURG METRO MALL TAXI RANK (Destination) -GPOCJ(JSSTA)4010(10021U1001RW00056767)FROM ZAKARIA PARK TAXI RANK, LOAD, PROCEED INTO TUMERIC AVENUE, PROCEED INTO CHILLE STREET, TURN RIGHT INTO GOLDEN HIGHWAY, TURN RIGHT INTO JAN DE NECKER DRIVE, PROCEED INTO OLD VEREENIGING ROAD, TURN RIGHT INTO GOLDEN HIGHWAY, TURN RIGHT INTO COLUMBINE AVENUE, TURN LEFT INTO M1 NORTH, PROCEED AND TURN LEFT INTO BOOYSENS ROAD, PROCEED INTO SAUER STREET, PROCEED AND ENTER JOHANNESBURG METRO MALL TAXI RANK, DROP OFF AND LOAD

RETURN USING SAME ROUTE

7.1.1.3. SOUTHGATE MALL TAXI RANK (Origin), JOHANNESBURG DOORNFONTEIN TAXI RANK/ BRAAMFONTEIN/ COMMISSIONER STREET TAXI RANK (Destination) - GPOCJ(JSSTA)4009(1001YK10021T00056766)FROM SOUTHGATE MALL TAXI RANK, LOAD, TURN RIGHT INTO RIFLE RANGE ROAD, TURN LEFT INTO SHAKESPEARE AV EVENUE, TURN RIGHT INTO ALWEN WEST ROAD, PROCEED INTO DORADO AVENUE, TURN RIGHT INTO NORTHERN PARK WAY, PROCEED INTO ALAMEIN ROAD, TURN LEFT INTO LANDSBOROUGH STREET, TURN RIGHT INTO BOOYSENS ROAD, PROCEED INTO SAUER STREET, TURN RIGHT INTO BREE STREET, TURN LEFT INTO END STREET, TURN RIGHT INTO ROCKY STREET, PROCEED INTO BRRET, TURN RIGHT INTO STAIB STREET, PROCEED AND ENTER DOORNFONTEIN TAXI RANK, (CNR STAIB STREET AND ANGLE STREET), DROP OFF AND LOAD.

RETURN USING SAME ROUTE

7.1.1.4. FREEDOM PARK (SHOPRITE) TAXI RANK (Origin), LENASIA TAXI RANK (Destination) -GPOCJ(JSSTA)4008(10021010021P00056765)FREEDOM PARK SHOPRITE TAXI RANK, LOAD, PROCEED INTO JAN DE NECKER DRIVE, PROCEED INTO HOOF ROAD, TURN LEFT INTO CONCORDE ROAD, PROCEED INTO CAVENDISH ROAD, TURN RIGHT INTO KIMBERLEY AVENUE, TURN RIGHT INTO EAST ROAD, TURN LEFT INTO MAIN ROAD, PROCEED INTO KLIPSPRUIT VALLEY ROAD, TIRN RIGHT INTO NIRVANA DRIVE, TURN LEFT INTO LENASIA DRIVE, TURN LEFT INTO ROSE AVENUE, TURN RIGHT INTO ELAND STREET, TURN LEFT INTO ANEMONE AVENUE, PROCEED AND ENTER LENASIA TAXI RANK. (CNR ANEMONE AVENUE AND GEMSBOK STREET)

RETURN USING SAME ROUTE

7.1.1.5. KLIPSPRUIT WEST SHOPPING CENTER TAXI RANK (Origin), JOHANNESBURG METRO MALL TAXI RANK (Destination) - GPOCJ(JSSTA)4007.A1(10021M1001RW00056764)FROM KLIPSPRUIT WEST SHOPPING CENTER TAXI RANK, LOAD, PROCEED INTO ST. ETIENNE STREET, TURN LEFT INTO KLIPSPRUIT VALLEY ROAD, TURN LEFT INTO FUSCIA ROAD, TURN RIGHT INTO BRIDGE ROAD, TURN LEFT INTO MAIN ROAD, TURN RIGHT INTO UNION AVENUE, PROCEED AND TURN LEFT INTO GOLDEN HIGHWAY, PROCEED AND JOIN N1 NORTH, PROCEED AND JOIN N12 EAST, PROCEED AND JOIN M1 NORTH, PROCEED AND TURN LEFT INTO BOOYSENS ROAD, PROCEED INTO SAUER STREET, PROCEED AND ENTER JOHANNESBURG METRO MALL TAXI RANK, DROP OFF AND LOAD.

RETURN USING SAME ROUTE

7.1.1.6. KLIPSPRUIT WEST SHOPPING CENTER TAXI RANK (Origin), JOHANNESBURG/ NATURENA / DOORNFONTEIN/ SOUTHGATE (Destination) - GPOCJ(JSSTA)4007(10021M10021N00056763)FROM KLIPSPRUIT WEST SHOPPING CENTER TAXI RANK, LOAD, PROCEED INTO ST. ETIENNE STREET, TURN LEFT INTO KLIPSPRUIT VALLEY

ROAD, PROCEED INTO MAIN ROAD, PROCEED INTO HOOF ROAD, PROCEED INTO JAN DE NECKER DRIVE, TURN RIGHT INTO ROAD FROM VEREENIGING, TURN RIGHT INTO UNKNOWN STREET, PROCEED INTO HEFER STREET, TURN LEFT INTO NICOL AVENUE, TURN RIGHT INTO HEFER STREET, TURN LEFT INTO MALTER STREET, TURN RIGHT INTO JAN DE NECKER AVENUE, TURN LEFT INTO FLORA STREET, TURN RIGHT INTO MAIN ROAD, PROCEED INTO RIFLE RANGE ROAD, TURN LEFT INTO SHAKESPEARE AVENUE, TURN RIGHT INTO ALWEN WEST ROAD, PROCEED INTO DORADO ROAD, TURN RIGHT INTO NORTHERN PARKWAY ROAD, PROCEED INTO ALAMEIN ROAD, TURN LEFT INTO LANDSBOROUGH STREET, TURN RIGHT INTO BOOYSENS ROAD, PROCEED INTO SUAER STREET, PROCEED AND ENTER JOHANNESBURG METRO MALL TAXI RANK, DROP OFF AND LOAD.

RETURN USING SAME ROUTE

7.1.1.7. KLIPTOWN STATION TAXI RANK (Origin), KLIPTOWN INDUSTRY TAXI RANK (Destination) -GPOCJ(JSSTA)4006(10021K10021L00056762)FROM KLIPTOWN STATION TAXI RANK, LOAD, PROCEED INTO STOCKWELL AVENUE, TURN LEFT INTO EAST ROAD, TURN LEFT INTO KIMBERLEY AVENUE, TURN LEFT INTO CAVENDISH ROAD, TURN RIGHT INTO STOCKWELL AVENUE, DROP OFF AND LOAD,

RETURN BACK USING SAME ROUTE

7.1.1.8. SOUTHGATE MALL TAXI RANK (Origin), ENNERDALE 1ST AGAAT TAXI RANK (Destination) -GPOCJ(JSSTA)4005(1001YK10021J00056760)FROM SOUTHGATE MALL TAXI RANK, LOAD, TURN LEFT INTO RIFLE RANGE ROAD, PROCEED AND TURN RIGHT INTO COLUMBINE AVENUE, TURN LEFT INTO GOLDEN HIGHWAY, TURN RIGHT INTO R557, TURN RIGHT INTO JAMES STREET, TURN LEFT INTO CARINA ROAD, TURN LEFT INTO POSEIDON STREET, PROCEED AND TURN LEFT INTO PERCY STREET, TURN RIGHT INTO SEVENTH AVENUE, TURN LEFT INTO UNKNOWN STREET, PROCEED INTO OLIVEN STREET, PROCEED INTO GEORGE STREET, TURN LEFT INTO MIMETIET STREET, PROCEED AND ENTER AGAAT ROAD ENNERDALE TAXI RANK, DROP OFF AND LOAD.

RETURN USING SAME ROUTE

7.1.1.9. SOUTHGATE MALL TAXI RANK (Origin), ELDORADO PARK EXTENSION 5 TAXI RANK / KLIPTOWN TAXI RANK / NATURENA (Destination) - GPOCJ(JSSTA)4004.A1(1001YK10021I00056757)FROM SOUTHGATE MALL TAXI RANK, LOAD, PROCEED AND TURN RIGHT INTO COLUMBINE AVENUE, PROCEED AND LEFT INTO GOLDEN HIGHWAY, TURN RIGHT INTO HOOF ROAD, PROCEED AND ENTER ELDORADO PARK EXT. 5 TAXI RANK, DROP OFF AND LOAD.

RETURN BACK USING SAME ROUTE

7.1.1.1 SOUTHGATE MALL TAXI RANK (Origin), ELDORADO PARK EXTENSION 5 TAXI RANK / KLIPTOWN TAXI RANK / NATURENA (Destination) - GPCOJ(JSSTA)4004(1001YK10021I00056756)FROM SOUTHGATE MALL TAXI RANK, LOAD, PROCEED AND TURN RIGHT INTO COLUMBINE AVENUE, TURN LEFT INTO MAIN ROAD, TURN LEFT INTO FLORA STREET, TURN RIGHT INTO JAN DE NECKER AVENUE, TURN LEFT INTO MALTA ROAD, TURN RIGHT INTO HEFER STREET, TURN LEFT INTO NICOL AVENUE, TURN RIGHT INTO HEFER STREET, PROCEED AND TURN LEFT INTO NICOL AVENUE, TURN RIGHT INTO HEFER STREET, PROCEED AND TURN LEFT INTO ROAD FROM VEREENIGING, TURN LEFT INTO JAN DE NECKER AVENUE, PROCEED INTO HOOF ROAD, PROCEED AND ENTER ELDORADO PARK EXT. 5 TAXI RANK, DROP OFF AND LOAD.

RETURN USING SAME ROUTE

7.1.1.1 KLIPTOWN (WALTER SISULU SQUARE TAXI RANK) / ELDORADO PARK (Origin), LENASIA TAXI RANK (Destination) - GPCOJ(JSSTA)4003(10021G10021P00056754)FROM KLIPTON WALTER SISULU SQUARE TAXI RANK, LOAD, PROCEED INTO MAIN ROAD, TURN RIGHT INTO BRIDGE ROAD, TURN LEFT INTO FUSCIA ROAD, TURN RIGHT INTO KLIPSPRUIT VALLEY ROAD, TURN RIGHT INTO NIRVANA DRIVE, TURN LEFT INTO LENASIA DRIVE, TURN LEFT INTO ROSE AVENUE, TURN RIGHT INTO ELAND STREET, TURN RIGHT INTO ANEMONE AVENUE, PROCEED AND ENTER LENASIA TAXI RANK, (CNR ANEMONE AVENUE AND GEMSBOK STREET), DROP OFF AND LOAD.

RETURN USING SAME ROUTE

7.1.1.1 KLIPTOWN (WALTER SISULU SQUARE TAXI RANK) / ELDORADO PARK (Origin), ORANGE FARM BLUE TAXI RANK (Destination) - GPCOJ(JSSTA)4002(10021G10021H00056753)FROM KLPTOWN WALTER SISULU SQUARE TAXI RANK, LOAD, PROCEED INTO MAIN ROAD, TURN RIGHT INTO BRIDGE ROAD, TURN LEFT INTO FUSCHIA ROAD, TURN RIGHT INTO KLIPSPRUIT VALLEY ROAD, PROCEED INTO R558, TURN LEFT INTO R557, TURN RIGHT INTO GOLDEN HIGHWAY, TURN LEFT INTO UNKNOWN STREET, PROCEED AND ENTER ORANGE FARM BLUE TAXI RANK, DROP OFF AND LOAD. **RETURNING USING SAME ROUTE:**

7.1.1.1 ELDORADO PARK EXT 9 TAXI RANK / KLIPTOWN TAXI RANK (Origin), JOHANNESBURG DOORNFONTEIN TAXI RANK (Destination) - GPCOJ(JSSTA)4001(10021E10021F00056752)FROM ELDORADO PARK EXTENSION 9 TAXI RANK, LOAD, PROCEED INTO ST.VINCENT STREET, TURN LET INTO EAST ROAD, PROCEED INTO BOUNDARY ROAD, TURN RIGHT INTO UNION AVENUE, TURN RIGHT INTO BUCKINGHAM AVENUE, TURN LEFT INTO ANYESBURY AVENUE, TURN RIGHT INTO SYD MOLENA STREET, TURN LEFT INTO GEORGE ELLIOT AVENUE, PROCEED AND TURN LEFT INTO CAVENDISH STREET, TURN RIGHT INTO UNION AVENUE, TURN RIGHT INTO MILNERTON STREET, TURN LEFT INTO MAPELABERG ROAD, TUN LEFT INTO WITTEBERG AVENUE, TURN RIGHT INTO UNION AVENUE, TURN LEFT INTO GOLDEN HIGHWAY, TURN RIGHT INTO MAIN ROAD, TURN RIGHT INTO COLUMBINE AVENUE, TURN LEFT INTO M1 NORTH, PROCEED AND RETURN LEFT INTO CROWNWOOD ROAD, TURN RIGHT INTO NORTHERN PARKWAY ROAD, PROCEED INTO ALEMEIN ROAD, TURN LEFT INTO LANDBROUGH STREET, TURN RIGHT INTO BOOYSENS ROAD, PROCEED INTO SAUER STREET, TURN RIGHT INTO BREE STREET, TURN LEFT INTO END STREET, TURN RIGHT INTO MALER STREET, TURN RIGHT INTO BREE STREET, TURN LEFT INTO BOOYSENS ROAD, PROCEED INTO SAUER STREET, TURN RIGHT INTO BREE STREET, TURN RIGHT INTO BOOYSENS ROAD, PROCEED INTO SAUER STREET, TURN RIGHT INTO BREE STREET, TURN RIGHT INTO STAIB STREET, PROCEED AND ENTER DOORNFONTEIN TAXI RANK, (CNR. STAIB AND ANGLE STREET)

RETURN ROUTE:

FROM DOORNFONTEIN TAXI RANK, LOAD PROCEED INTO ANGLE STREET, TURN RIGHT INTO VAN BEEK STREET, TURN LEFT INTO ERROR STREET, TURN LEFT INTO HEIDELBERG STREET, PROCEED AND JOIN M2 WEST, PROCEED AND JOIN GOLDEN HIHGWAY, TURN RIGHT INTO UNION AVENUE, TURN LEFT INTO WITTEBERG AVENUE, TURN RIGHT INTO MAPELBERG ROAD, TURN RIGHT INTO MILNERTON STREET, TURN LEFT INTO UNION AVENUE, TURN LEFT INTO BOUNDARY ROAD, PROCEED INTO EAST ROAD, TURN RIGHT INTO ST. VINCENT STREET, PROCEED AND ENTER ELDORADO PARK EXT 9 TAXI RANK, DROP OFF AND LOAD.

7.1.1.1 KLIPTOWN TAXI RANK / ELDORADO PARK (Origin), TO VLAKFONTEIN TAXI RANK (Destination) -GPCOJ(JSSTA)4016(10022010022300056773)FROM KLIPTOWN TAXI RANK PROCEED TO UNION ROAD AT KLIPTOWN POST OFFICE. AT POST OFFICE TURN RIGHT INTO BOUNDRY ROAD PROCEED DOWN TO NANCEFIELD INDUSTRIAL AREA JOINING THE GOLDEN HIGHWAY. AT GOLDEN HIGHWAY TURN RIGHT AND PROCEED TO EIKENHOF FOURWAY STOP. AT FOURWAY STOP AT EIKENHOF PROCEED ON THE GOLDEN HIGHWAY UP TO ZACHARIA PARK. AT ZACHARIA PARK FILLING STATION (CALTEX) TURN LEFT OFF THE GOLDEN HIGHWAY ONTO TUMARIC DRIVE. DRIVE STRAIGHT AND TURN RIGHT ONTO CLOVE DRIVE PROCEED STRAIGHT AND TURN RIGHT IN BORAGE STREET. DRIVES ALONG THE ROAD UNTIL BY THE T-JUNCTION TURN LEFT INTO VLAKFONTEIN. NEXT TO JUNCTION TURN LEFT INTO THE NEXT INTERSECTION AT THE TERMINAL.

RETURN TRIP THE SAME

7.1.1.1 KLIPTOWN TAXI RANK / ELDORADO PARK (Origin), TO EDGARDALE TAXI RANK (Destination) -GPCOJ(JSSTA)4015(10022010022200056772)PROCEED ON THE N1 NORTH TAKE ROODEPOORT TURN OFF LEFT AND JOINS IN TO MAIN REEF ROAD TURN INTO PRESS STREET JOIN UP WITH LOKOMOTIVE STREET TURN LEFT FROM LOKOMOTIVE STREET TURN LEFT INTO HOOP STREET LEADING UP TO EDGARDALE.

RETURN ON SAME ROUTE.

7.1.1.1 KLIPTOWN TAXI RANK / ELDORADO PARK (Origin), TO NASREC FNB SOCCER STADIUM/ ORMONDE VIEW / AEROTON (Destination) - GPCOJ(JSSTA)4014(10022010022100056771)FROM KLIPTOWN/ ELDORADO PARK TAXI RANK, LOAD, PROCEED ON TO UNION ROAD. TURN LEFT INTO THE GOLDEN HIGHWAY AND PROCEED ON THE R553 JOINING ADCOCK INGHAM AND TURN RIGHT JOINING NASREC ROAD. PROCEED LEFT DOWN NASREC ROAD PASSING THE EXIBITION CENTRE AND TURN LEFT INTO NASREC.

RETURN ON SAME ROUTE

7.1.1.1 SLOVO PARK TAXI RANK / ELDORADO PARK (Origin), JOHANNESBURG METRO MALL TAXI RANK / BRAAMFONTEIN (Destination) - GPCOJ(JSSTA)4013(10021Y10021Z00056770)FROM SLOVO PARK TAXI RANK, LOAD, PROCEED INTO STOCKWELL AVENUE, TURN LEFT INTO CONCORDE TURN RIGHT INTO HOOF ROAD, GOLDEN HIGHWAY, PROCEED AND JOIN M1 NORTH, PROCEED AND TURN LEFT INTO BOOYSENS ROAD, PROCEED STRAIGHT INTO SAUER STREET, PROCEED AND ENTER JOHANNESBURG METRO MALL TAXI RANK, DROP OFF AND LOAD

RETURN ROUTE

FROM JOHANNESBURG METRO MALL TAXI RANK, LOAD, PROCEED AND TURN RIGHT INTO PIM STREET, TURN RIGHT INTO SIMMONDS STREET, TURN RIGHT INTO ANDERSON STREET, TURN LEFT INTO SAUER STREET, PROCEED INTO BOOYSENS ROAD, PROCEED INTO KIMBERLEY ROAD, PROCEED INTO M1 NORTH, PROCEED INTO GOLDEN HIGHWAY, TURN RIGHT INTO HOOF ROAD, TURN LEFT INTO CONCORDE ROAD, TURN RIGHT INTO STOCKWELL AVENUE, PROCEED AND ENTER SLOVO PARK TAXI RANK, DROP OFF AND LOAD. 7.1.1.1 KLIPTOWN POST OFFICE WALTER SISULU SQUARE TAXI RANK / ELDORADO PARK (Origin), FREEDOM PARK KLIPTOWN TAXI RANK / NATURENA (Destination) - GPOCJ(JSSTA)4012(10021W10021X00056769)FROM KLIPTOWN WALTER SISULU SQUARE TAXI RANK, LOAD, PROCEED INTO UNION AVENUE, TURN RIGHT INTO MILNERTON STREET, TURN LEFT INTO MAPELABERG ROAD, TURN LEFT INTO WITTERBERG AVENUE, TURN RIGHT INTO UNION AVENUE, TURN LEFT INTO GOLDEN HIGHWAY, TURN LEFT INTO JAN DE NECKER DRIVE, TURN LEFT INTO PARKWAY DRIVE, PROCEED INTO CONVENYOR ROAD, TURN RIGHT INTO FURNACE STREET, TURN RIGHT INTO FOUNDRY STREET, TURN RIGHT INTO FOUND JAN DE NECKER DRIVE, PROCEED INTO CONVERYOR ROAD, PROCEED INTO ROAD, PROCEED INTO CONCORDE ROAD, PROCEED INTO CONCORDE ROAD, PROCEED INTO CONVENDINT AVENUE, TURN RIGHT INTO FURNACE STREET, TURN RIGHT INTO CONVERYOR ROAD, PROCEED INTO CONCORDE ROAD, PROCEED INTO GUNDARY ROAD, PROCEED INTO KIMBERLEY AVENUE, TURN RIGHT INTO CONCERDE ROAD, PROCEED INTO CONCORDE ROAD, PROCEED INTO CAVENDISH ROAD, TURN RIGHT INTO KIMBERLEY AVENUE, TURN RIGHT INTO EAST ROAD, PROCEED INTO BOUNDARY ROAD, PROCEED AND ENTER FREEDOM PARK KLIPTOWN TAXI RANK, DROP OFF AND LOAD.

RETURN USING SAME ROUTE

7.1.1.1 FREEDOM PARK TAXI RANK (Origin), ORANGE FARM BLUE TAXI RANK (Destination) -GPOCJ(JSSTA)4011(10021V10021H00056768)FREEDOM PARK SHOPRITE TAXI RANK, LOAD, PROCEED INTO JAN DE NECKER DRIVE, PROCEED INTO HOOF ROAD, TURN LEFT INTO CONCORDE ROAD, PROCEED INTO CAVENDISH ROAD, PROCEED AND TURN RIGHT INTO GOLDEN HIGHWAY, TURN LEFT INTO UNKNOWN STREET, PROCEED AND ENTER ORANGE FARM BLUE TAXI RANK. DROP OFF AND LOAD

RETURN ROUTE

FROM ORANGE FARM BLUE TAXI RANK, LOAD, TURN RIGHT INTO UNKNOWN STREET, TURN RIGHT INTO GOLDEN HIGHWAY, TURN LEFT INTO UNKNOWN ROAD, PROCEED INTO CAVENDISH ROAD, PROCEED AND TURN RIGHT INTO HOOF ROAD, PROCEED INTO JAN DE NECKER DRIVE, PROCEED AND ENTER FREEDOM PARK TAXI RANK, DROP OFF AND LOAD.

- 7.1.1.2 KLIPSPRUIT WEST TAXI RANK (Origin), BRAAMFONTEIN INFORMAL TAXI RANK (Destination) -GPCOJ(JSSTA)4017(10022410022500056774)FROM KLIPSPRUIT WEST SHOPPING CENTER TAXI RANK, LOAD, PROCEED INTO ST.ETTIENNE STREET, TURN LEFT INTO KLIPSPRUIT VALLEY ROAD, PROCEED INTO MAIN ROAD, PROCEED INTO HOOF ROAD, PROCEED INTO JAN DE NECKER DRIVE, TURN RIGHT INTO ROAD FROM VEREENIGING, TURN RIGHT INTO UNKNOWN STREET, PROCEED INTO HEFER STREET, TURN LEFT INTO NICOL AVENUE, TURN RIGHT INTO HEFER STREET, TURN LEFT INOT MALTA STREET, TURN RIGHT INTO JAN DER NECKER AVENUE, TURN LEFT INTO FLORA STREET, TURN RIGHT INTO MAIN ROAD, PROCEED INTO RIFLE RANGE ROAD, TURN LEFT INTO SHAKESPEARE AVENUE, TURN RIGHT INTO AD, PROCEED INTO RIFLE RANGE ROAD, TURN LEFT INTO SHAKESPEARE AVENUE, TURN RIGHT INTO AD, PROCEED INTO ALEMIEN ROAD, TURN RIGHT INTO LANDSBROUGH STREET, TURN RIGHT INTO BOOYSENS ROAD, PROCEED INTO SAUER STREET RIGHT INTO DE KORTE UNTIL STATION ROAD, TURN RIGHT AS STREET, LEFT TO BRAAMFONTEIN AND LEFT INTO DE KORTE UNTIL STATION ROAD, TURNING LEFT AT STATION ROAD AND RIGHT INTO WOLMARANS AND RIGHT ONTO THE M1 SOUTH ON RAMP RETURN TRIP.
- 7.1.1.2 BUSHKOPPIES ELDORADO PARK (Origin), JOHANNESBURG BRAAMFONTEIN (Destination) -GPCOJ(JSSTA)4023(10022B10022C00056782)FROM BUSHKOPPIES TAXI RANK ON THE CORNER OF STOCKWELL AND PALMERSTON STREET, PROCEED ON STEVE WEG, THROUGH BUSHKOPPIES ESTATES, TURNING LEFT INTO MALBOROUGH STREET, JOINING CONCORDE ROAD, TURNING RIGHT ONTO CONCORDE ROAD, JOINING MAIN ROAD, TURN RIGHT, PROCEED UP TO GOLDEN HIGHWAY PROCEED AND JOIN N1 NORTH, PROCEED AND JOIN N12 EAST, PROCEED AND JOIN M1 NORTH, PROCEED AND TURN LEFT INTO BOOYSENS ROAD, PROCEED INTO SAUER STREET, PROCEED AND ENTER JOHANNESBURG METRO MALL TAXI RANK, DROP OFF AND LOAD.
- 7.1.1.2 SOUTHGATE SHOPPING CENTER TAXI RANK (Origin), CORRONATIONVILLE TAXI RANK (Destination) -GPCOJ(JSSTA)4022(10022710022A00056780)EXIT SOUTHGATE ONTO RIFLE RANGE ROAD TURNING RIGHT, PROCEED TURNING LEFT ONTO NASREC ROAD, PROCEED PAST FNB STADIUM, PROCEED STRIGHT UP TO MAIN REEF ROAD, TURN LEFT ON MAIN REEF ROAD, TURN RIGHT AT LINK ROAD, PROCEED TO NEWCLARE ROAD, PROCEEDING ON PRICE STREET, TURN RIGHT INTO FUEL ROAD, TURN RIGHT INTO OUDSHORING STREET AT THE TAXI RANK.

RETURN TRIP THE SAME.

7.1.1.2 ELDORADO PARK/ KLIPTOWN TAXI RANK (Origin), JOHANNESBURG / DOORNFONTEIN/ BRAAMFONTEIN (Destination) - GPCOJ(JSSTA)4021(10022810022900056779)FROM EXTENSION 9 KLIPSPRUIT WEST, EXECTRA INTO MAIN ROAD, CROSSING GOLDEN HIGHWAY INTO FREEDOM PARK ALONG OLD VEREENIGING ROAD. RIGHT INTO NATURENA EXTENSION VIA FLORA STREET, STRIAGHT INTO SUNCITY DIEPKLOOF PRISON, INTO MAIN ROAD TO SOUTHGATE SHOPPING CENTRE, INTO RIFLE RANGE ROAD, LEFT INTO SHAKSPEARE VIA WITSPOS, GOLD REEF CITY INTO SOUTHDALE SHOPPING CENTRE, LEFT INTO LANDSBOROUGH STREET, INTO BOOYSENS ROAD, TO SELBY INTO SAUER STREET, RIGHT INTO BREE STREET, PROCEED TO DOORNFONTEIN.

ALTERNATIVELY FROM BREE STREET, TURN LEFT INTO RISSIK STREET, TURN LEFT INTO DE KORTE STREET, PROCEED TO BRAAMFONTEIN, DROP OFF AND LOAD.

- 7.1.1.2 KLIPSPRUIT WEST TAXI RANK (Origin), SOUTHGATE SHOPPING CENTER TAXI RANK (Destination) -GPCOJ(JSSTA)4020(10022410022700056778)FROM KLIPSPRUIT WEST SHOPPING CENTRE VIA UNION ROAD, ST. ETTIENE STREET VIA FUSCHIA ROAD, INTO BRIDGE STREET VIA KLIPTOWN POST OFFICE, UNION ROAD ONTO GOLDEN HIGHWAY TURN LEFT INTO GOLDEN HIGHWAY, PASS DEVELAND, DIEPKLOOF PRISON, PROCEED TO SOUTHGATE MALL, DROP OFF AND LOAD.
- 7.1.1.2 SOUTHGATE SHOPPING CENTER TAXI RANK (Origin), ELDORADO PARK/ KLIPTOWN TAXI RANK (Destination) -GPCOJ(JSSTA)4019(10022710022800056776)FROM SOUTHGATE VIA NATURENA ONTO MAIN ROAD TO 2 ALTERNATIVE TURNS. STRAIGHT WITH MAIN ROAD OR RIGHT INTO COLUMBINE, LEFT ONTO GOLDEN HIGHWAY, DOWN MAIN ROAD, LEFT AT FLORA STREET, INTO NATURENA, THROUGH TO OLD VEREENIGING ROAD, TO FREEDOM PARK ACROSS GOLDEN HIGHWAY, INTO MAIN ROAD, INTO EXTENSION AND KLIPSPRUIT WEST, GOLDEN HIGHWAY, PAS DEVLAND, TURN RIGHT AT UNION ROAD TO ELDORADO EXTENSION 2, 6, 7, PROCEED TO KLIPTOWN AND KLIPSPRUIT WEST, DROP OFF AND LOAD.
- 7.1.1.2 FREEDOM PARK TAXI RANK (Origin), DOORNFONTEIN INFORMAL TAXI RANK (Destination) -GPCOJ(JSSTA)4018(10021V10022600056775)FROM FREEDOM PARK OLD VEREENIN\GING ROAD INTO GOLDEN HIGHWAY PASS (SUNCITY) DIEPLKOOF PRISON VIA MEREDALE MAIN ROAD INTO SOUTHGATE VIA RIFLE RANGE, LEFT INTO SHAKESPEARE, INTO ALWEN WEST PASS WITPOS AND GOLD REEF CITY, SOUTHDALE SHOPPING CENTRE, BOOYSENS ROAD VIA SELBY INTO SAUER STREET, RIGHT INTO BREE STREET, PROCEED TO DOORNFONTEIN.

ALTERNATIVELY FROM BREE STREET, TURN LEFT INTO RISSIK STREET, TURN LEFT INTO DE KORTE STREET, PROCEED TO BRAAMFONTEIN, DROP OFF AND LOAD.

7.1.1.2 VLAKFONTEIN TAXI RANK (Origin), SOUTHGATE MALL TAXI RANK (Destination) -GPCOJ(JSSTA)4025(10020R1001YK00058553)FROM VLAKFONTEIN TAXI RANK, LOAD, TURN RIGHT INTO GOLDEN HIGHWAY, PROCEED AND PASS ELDORADO PARK, DEVLAND, VIKING AND TURN RIGHT INTO COLUMBINE AVENUE, TURN LEFT INTO SOUTHGATE MALL TAXI RANK, DROP OFF AND LOAD.

RETURN USING SAME ROUTE

FROM VLAKFONTEIN TURN RIGHT INTO GOLDEN HIGHWAY, PROCEED INTO JAN DE NECKER, TURN RIGHT INTO HEFER ROAD, PROCEED INTO NATURENA, TURN LEFT INTO MALTA ROAD, TURN RIGHT INTO JAN DE NECKER ROAD, TURN LEFT INTO FLORA STREET, TURN RIGHT INTO MAIN ROAD, TURN RIGHT INTO COLUMBINE ROAD, TURN LEFT INTO SOUTHGATE. 1) AOGPGP0116751 2) W.T Thabagae 4106305429087 6

4) not available New OL

6)

- 7.1.) Proposed List of Routes
- 7.1.1.) Minibus taxi-type service

 3) 620, SHARPVILLE, SHARPVILLE, 1928 Sharpeville Vereeniging Vanderbijlpark Taxi Association
 5) 1 x 13 (Seating)

Gazette Number: GPGWR147 (15 Jun 2015)

- 7.1.1.1. Tshepiso Taxi Rank (Tshepiso) (Origin), POWERVILLE TONY TAKE AWAYS TEMPORARY ALLOCATED TAXI RANK (Destination) - GPSDMSVVTA1316A1(10001O1001I700051510)FROM TSHEPISO TEMPORARY ALLOCATED TAXI RANK LOAD TURN LEFT INTO GORVEN MBEKI ROAD ALONG THE ROUTE DROP OFF AND LOAD TURN RIGHT INTO ANDRIES POTGIETER STREET ALONG THE ROUTE DROP OFF AND LOAD JOIN GAVENDISH STREET DROP OFF AND LOAD TURN RIGHT INTO BOY LOUW ROAD AT CORNER LAGER STREET AND BOY LOUW ROAD DROP OFF TURN RIGHT INTO LAGER STREET TURN LEFT INTO COLENSO STREET DROP OFF AND LOAD TURN LEFT INTO KELVIN STREET DROP OFF AND LOAD TURN RIGHT INTO ROSHERVILLE STREET DROP OFF AND LOAD UP TO POWERVILLE TONY TAKE AWAYS TEMPORARY ALLOCATED TAXI RANK DROP-OFF AND LOAD AND RETURN BACK THE SAME ROUTE TO TSHEPISO TEMPORARY ALLOCATED TAXI RANK.
- 7.1.1.2. Tshepiso Taxi Rank (Tshepiso) (Origin), VEREENIGING TAXIDO JUCTION TAXI RANK (Destination) -GPSDMSVVTA1314A1(1000101011300051509)FROM TSHEPISO TEMPORARY ALLOCATED TAXI RANK LOAD TURN LEFT INTO GORVEN MBEKI ROAD ALONG THE ROUTE DROP OFF AND LOAD TURN RIGHT INTO ANDRIES POTGIETER STREET ALONG THE ROUTE DROP OFF AND LOAD JOIN GAVENDISH STREET DROP OFF AND LOAD TURN RIGHT INTO BOY LOUW ROAD AT CORNER LAGER STREET AND BOY LOUW ROAD DROP OFF AND LOAD JOIN BEACONSFIELD AVENUE AT CORNER BEACONSFIELD AVENUE & VAN RIEBEECK DROP OFF AND LOAD ALONG BEACONSFIELD AVENUE DROP OFF AND LOAD AT CORNER BOTHA STREET & BEACONSFIELD DROP OFF AND LOAD LESLEY AVENUE & BEACONSFIELD DROP OFF AND LOAD VOORTREKKER STREET & BEACONSFIELD DROP OFF AND LOAD PROCEED TO TAXIDO JUNCTION TAXI RANK DROP OFF AND LOAD AND RETURN BACK BY TURNING RIGHT INTO SENATOR MARKS AVENUE TURN RIGHT INTO BOTHA STREET TURN LEFT INTO BEACONSFIELD AVENUE RETURN BACK THE SAME ROUTE TO TSHEPISO TEMPORARY ALLOCATED TAXI RANK.
- 7.1.1.3. Tshepiso Taxi Rank (Tshepiso) (Origin), VANDERBIJLPARK CIVIC CENTRE TAXI RANK (Destination) -GPSDMSVVTA1315(1000101001IT00051508)FROM TSHEPISO TEMPORARY ALLOCATED TAXI RANK LOAD TURN LEFT INTO GORVEN MBEKI ROAD ALONG THE ROUTE DROP OFF AND LOAD TURN RIGHT INTO ANDRIES POTGIETER STREET ALONG THE ROUTE DROP OFF AND LOAD JOIN GAVENDISH STREET ALONG THE ROUTE DROP OFF AND LOAD TURN RIGHT INTO BOY LOUW STREET PROCEED TURN LEFT INTO MAREKA STREET ALONG THE ROUTE DROP OFF AND LOAD TURN LEFT INTO ANDRIES POTGIETER STREET TURN RIGHT INTO COLONEL GORDON STREET TURN LEFT INTO VAAL UNIVERSITY OF TECHNOLOGY TAXI RANK DROP-OFF AND LOAD TURN RIGHT INTO COLONEL GORDON STREET TURN LEFT INTO ANDRIES POTGIETER STREET TURN LEFT INTO PLAYFAIR BLVD / EDISON BLVD DROP OFF AND LOAD TURN RIGHT INTO LIVINGSTONE BLVD DROP OFF AND LOAD TURN LEFT INTO HANS STRIJDOM STREET DROP-OFF AND LOAD AT VANDERBIJLPARK CIVIC CENTRE TAXI RANK TURN LEFT INTO GENERAL SMUTS STREET PROCEED TO PLAYFAIR BLVD/EDISON BLVD AND BACK THE SAME ROUTE TO TSHEPISO TEMPORARY ALLOCATED TAXI RANK.
- 7.1.1.4. Tshepiso Taxi Rank (Tshepiso) (Origin), VEREENIGING TAXIDO JUCTION TAXI RANK (Destination) -GPSDMSVVTA1314(1000101001I300051507)FROM TSHEPISO TEMPORARY ALLOCATED TAXI RANK LOAD TURN RIGHT INTO GORVEN MBEKI ROAD ALONG THE ROUTE DROP OFF AND LOAD TURN LEFT INTO MAREKA STREET ALONG THE ROUTE DROP OFF AND LOAD TURN RIGHT INTO BOY LOUW ROAD AT CORNER LAGER STREET AND BOY LOUW ROAD DROP OFF AND LOAD JOIN BEACONSFIELD AVENUE AT CORNER BEACONSFIELD AVENUE & VAN RIEBEECK DROP OFF AND LOAD ALONG BEACONSFIELD AVENUE DROP OFF AND LOAD AT CORNER BOTHA STREET & BEACONSFIELD DROP OFF AND LOAD LESLEY AVENUE & BEACONSFIELD DROP OFF AND LOAD VOORTREKKER STREET & BEACONSFIELD DROP OFF AND LOAD PROCEED TO TAXIDO JUNCTION TAXI RANK DROP OFF AND LOAD AND RETURN BACK BY TURNING RIGHT INTO SENATOR MARKS AVENUE TURN RIGHT INTO BOTHA STREET TURN LEFT INTO BEACONSFIELD AVENUE RETURN BACK THE SAME ROUTE TO TSHEPISO TEMPORARY ALLOCATED TAXI RANK.
- 7.1.1.5. Tshepiso Taxi Rank (Tshepiso) (Origin), POWERVILLE TONY TAKE AWAYS TEMPORARY ALLOCATED TAXI RANK (Destination) - GPSDMSVVTA1316(10001010011700051506)FROM TSHEPISO TEMPORARY ALLOCATED TAXI RANK LOAD TURN RIGHT INTO GORVEN MBEKI ROAD ALONG THE ROUTE DROP OFF AND LOAD TURN LEFT INTO MAREKA STREET ALONG THE ROUTE DROP OFF AND LOAD TURN RIGHT INTO BOY LOUW ROAD AT CORNER LAGER STREET AND BOY LOUW ROAD DROP OFF AND LOAD TURN LEFT INTO LAGER STREET TURN LEFT INTO COLENSO STREET DROP OFF AND LOAD TURN LEFT INTO KELVIN STREET DROP OFF AND LOAD TURN RIGHT INTO ROSHERVILLE STREET DROP OFF AND LOAD UP TO POWERVILLE TONY TAKE AWAYS TEMPORARY ALLOCATED TAXI RANK DROP-OFF AND LOAD AND RETURN BACK THE SAME ROUTE TO TSHEPISO TEMPORARY ALLOCATED TAXI RANK.
- 7.1.1.6. VEREENIGING TAXIDO JUCTION TAXI RANK (Origin), THREE RIVERS SQUARE TAXI RANK (Destination) -GPSDMSVVTA1311(1001I31001IQ00051503)FROM VEREENIGING TAXIDO JUNCTION TAXI RANK PLATFORM 45 & 46 LOAD TURN LEFT INTO UNION STREET TURN LEFT INTO VICTORIA STREET TURN LEFT INTO MARIO MILANI STREET DROP OFF AND LOAD PROCEED AND JOIN GENERAL HERTZOG STREET DROP OFF AND LOAD

CORNER NILE & G.HERTZOG DROP OFF AND LOAD PROCEED TURN RIGHT INTO MARIBOU ROAD DROP OFF AND LOAD JOIN VILLIERS ROAD DROP OFF AND LOAD PROCEED AND TURN RIGHT INTO HEIDELBERG ROAD R54 ALONG THE ROUTE DROP OFF AND LOAD AT THE FOLLOWING FARMS: VELDENVLEI DROP OFF AND LOAD, GROENDENNE DROP OFF AND LOAD KOLFONTEIN DROP OFF AND LOAD RABERSDAL & GOEIEHOEK FARM DROP OFF AND LOAD, BLOEMENDAL DROP OFF AND LOAD, RUSOORD KRUGER DROP OFF AND LOAD & BALTON DROP OFF AND LOAD AND RETURN BACK THE SAME ROUTE TO THREE RIVERS SQUARE TAXI RANK DROP OFF AND LOAD BACK TO VEREENIGING TAXIDO JUNCTION TAXI RANK PLATFORM 45 & 46.

- 7.1.1.7. VEREENING TAXIDO JUNCTION TAXI RANK (PLATFORM 47, 48 & 49) (Origin), THREE RIVERS SQUARE TAXI RANK (Destination) - GPSDMSVVTA1310(1001I21001IQ00051501)FROM VEREENIGING TAXIDO JUNCTION TAXI RANK PLATFORM 45 & 46 LOAD TURN LEFT INTO UNION STREET TURN LEFT INTO VICTORIA STREET TURN LEFT INTO MARIO MILANI STREET DROP OFF AND LOAD PROCEED AND JOIN GENERAL HERTZOG STREET DROP OFF AND LOAD CORNER NILE & G.HERTZOG DROP OFF AND LOAD PROCEED TURN RIGHT INTO MARIBOU ROAD DROP OFF AND LOAD JOIN VILLIERS ROAD DROP OFF AND LOAD AT UITVLUGT PROCEED JOIN BALFOUR ROAD DROP OFF AND LOAD PROCEED TO BLESBOK SPRUIT DROP OFF AND LOAD, VLAKFONTEIN DROP OFF AND LOAD, PANVLEI DROP OFF AND LOAD & HARTEBEESFONTEIN DROP OFF AND LOAD RETURN BACK THE SAME ROUTE TO THREE RIVERS SQUARE TAXI RANK DROP OFF AND LOAD BACK TO VEREENIGING TAXIDO JUNCTION TAXI RANK PLATFORM 45 & 46.
- 7.1.1.8. SHARPVILLE (VUKA TAXI RANK) (Origin), RESIDENSIA TEMPORARY ALLOCATED TAXI RANK (Destination) -GPEMMSVVTA1313A1(1001I01001HT00051497)FROM SHARPEVILLE VUKA TAXI RANK LOAD TURN LEFT INTO DUBULA DRIVE DROP OFF AND LOAD JOIN SEEISO STREET ALONG THE ROUTE DROP OFF AND LOAD TURN LEFT INTO RAMOKHOASE STREET JOIN GOVAN MBEKI ROAD DROP OFF AND LOAD TURN RIGHT INTO ANDRIES POTGIETER STREET TURN LEFT INTO R28 PROCEED AND TURN RIGHT INTO FRIKKIE MEYER BLVD. EXTENSION JOIN MOSHOESHOE STREET DROP OFF AND LOAD ALONG THE ROAD TURN RIGHT INTO ADAMS ROAD ALONG THE ROUTE DROP OFF AND LOAD TURN RIGHT INTO UNION ROAD DROP OFF AND LOAD UNTIL TO RESIDENSIA TEMPORARY ALLOCATED TAXI RANK AND BACK THE SAME ROUTE TO SHARPEVILLE VUKA TAXI RANK.
- 7.1.1.9. SHARPVILLE (VUKA TAXI RANK) (Origin), RESIDENSIA TEMPORARY ALLOCATED TAXI RANK (Destination) -GPEMMSVVTA1313(1001I01001HT00051496)FROM SHARPEVILLE VUKA TAXI RANK LOAD TURN LEFT INTO DUBULA DRIVE DROP OFF AND LOAD JOIN SEEISO STREET ALONG THE ROUTE DROP OFF AND LOAD TURN LEFT INTO RAMOKHOASE STREET JOIN GOVAN MBEKI ROAD DROP OFF AND LOAD TURN RIGHT INTO ANDRIES POTGIETER STREET TURN LEFT INTO R28 PROCEED AND TURN RIGHT INTO FRIKKIE MEYER BLVD. EXTENSION JOIN MOSHOESHOE STREET DROP OFF AND LOAD ALONG THE ROUTE TURN LEFT INTO ZONE 14 SHOPPING COMPLEX ALONG THE ROUTE DROP OFF AND LOAD TURN RIGHT AND TURN LEFT INTO ZONE 13 PROCEED STRAIGHT AND TURN RIGHT INTO LEROTHODI STREET PROCEED AND TURN LEFT INTO MOSHOESHOE ROAD PROCEED AND TURN RIGHT INTO WESSELS MOTA STREET PROCEED STRAIGHT AND TURN LEFT INTO VILAKAZI STREET ALONG THE ROUTE DROP OFF AND LOAD AND TURN RIGHT INTO VAN DER MERWE STREET PROCEED AND TURN LEFT INTO SEBE STREET INTO RESIDENSIA TEMPORARY ALLOCATED TAXI RANK AND BACK THE SAME ROUTE TO SHARPEVILLE VUKA TAXI RANK.
- 7.1.1.1 SHARPVILLE (VUKA TAXI RANK) (Origin), BOPHELONG SUPERMAKERT TEMPORARY ALLOCATED TAXI RANK (Destination) - GPSDMSVVTA1312(1001I01001J000051495)FROM SHARPEVILLE VUKA TAXI RANK LOAD TURN LEFT INTO DUBULA DRIVE ALONG THE ROUTE DROP OFF AND LOAD JOIN SEEISO ALONG THE ROUTE DROP OFF AND LOAD TURN LEFT INTO RAMOKHOASE JOIN GORVEN MBEKI DRIVE ALONG THE ROUTE DROP OFF AND LOAD TURN LEFT INTO ANDRIES POTGIETER STREET AND TURN RIGHT INTO DELFOS STREET PROCEED STRAIGHT ALONG THE ROUTE DROP OFF AND LOAD TURN LEFT INTO NELSON MANDELA DRIVE TURN LEFT INTO CURRIE STREET INTO BOPHELONG SUPERMARKET TEMPORARY ALLOCATED TAXI RANK DROP OFF AND LOAD RETURN AND RETURN BACK THE SAME ROUTE TO SHARPEVILLE VUKA TAXI RANK.
- 7.1.1.1 SHARPVILLE (VUKA TAXI RANK) (Origin), VEREENIGING TAXIDO JUCTION TAXI RANK (Destination) -GPSDMSVVTA1305A(1001I01001I300050951)FROM SHARPEVILLE STADIUM TEMPORARY ALLOCATED TAXI RANK LOAD JOIN MAREKA STREET DROP OFF AND LOAD TURN RIGHT INTO RAMOKHOASE STREET ALONG THE ROUTE DROP OFF AND LOAD TURN LEFT INTO SEEISO STREET DROP OFF AND LOAD TURN LEFT INTO LAGER STREET TURN RIGHT INTO BOY LOUW ROAD PROCEED, AT CORNER BEACONSFIELD AVENUE & VAN RIEBEECK DROP OFF AND LOAD ALONG BEACONSFIELD AVENUE DROP OFF AND LOAD AT CORNER BOTHA STREET & LESLEY AVENUE VOORTREKKER STREET PROCEED TO TAXIDO JUNCTION TAXI RANK DROP OFF AND LOAD AND RETURN BACK BY TURNING RIGHT INTO SENATOR MARKS AVENUE TURN RIGHT INTO BOTHA STREET TURN LEFT INTO BEACONSFIELD AVENUE RETURN BACK THE SAME ROUTE UPTO SHARPEVILLE STADIUM TEMPORARY ALLOCATED TAXI RANK.
- 7.1.1.1 SHARPVILLE (VUKA TAXI RANK) (Origin), VEREENIGING TAXIDO JUCTION TAXI RANK (Destination) -GPSDMSVVTA1305(10011010011300050949)FROM SHARPEVILLE (VUKA TAXI RANK) LOAD TURN RIGHT INTO

DUBULA DRIVE ALONG THE ROUTE DROP OFF AND LOAD TURN LEFT INTO NHLAPO STREET DROP OFF AND LOAD TURN LEFT INTO ZWANE STREET DROP OFF AND LOAD TURN RIGHT PASS CLINIC, POLICE STATION, POST OFFICE, PRECINCT, SHOPPING CENTRE AND LIBRARY DROP OFF AND LOAD TURN RIGHT INTO SEEISO STREET ALONG THE ROUTE DROP OFF AND LOAD TURN LEFT INTO LAGER STREET TURN RIGHT INTO BOY LOUW ROAD PROCEED, AT CORNER BEACONSFIELD AVENUE & VAN RIEBEECK DROP OFF AND LOAD ALONG BEACONSFIELD AVENUE DROP OFF AND LOAD AT CORNER BOTHA STREET & LESLEY AVENUE VOORTREKKER STREET PROCEED TO TAXIDO JUNCTION TAXI RANK DROP OFF AND LOAD AND RETURN BACK BY TURNING RIGHT INTO SENATOR MARKS AVENUE TURN RIGHT INTO BEACONSFIELD AVENUE RETURN BACK THE SAME ROUTE UPTO SEEISO STREET TURN RIGHT INTO SETLHATLHOLE STREET DROP OFF AND LOAD TURN RIGHT INTO KHABASHEANE STREET DROP OFF AND LOAD TURN LEFT INTO HULWANA STREET DROP OFF AND LOAD TURN LEFT INTO NHLAPO STREET DROP OFF AND LOAD TURN RIGHT INTO SHARPEVILLE VUKA TAXI RANK DROP OFF AND LOAD.

- 7.1.1.1 SHARPVILLE (VUKA TAXI RANK) (Origin), Vaal Technikon Taxi Rank (Vaal Triangle Technikon) (Destination) -GPSDMSVVTA1304(1001101000X800050945)FROM SHARPEVILLE (VUKA TAXI RANK) LOAD TURN RIGHT INTO DUBULA DRIVE DROP OFF AND LOAD TURN LEFT INTO NHLAPO STREET DROP OFF AND LOAD TURN RIGHT INTO ZWANE STREET DROP OFF AND LOAD TURN LEFT INTO HULWANA STREET ALONG THE ROUTE DROP OFF AND LOAD TURN RIGHT INTO MAREKA STREET DROP OFF AND LOAD TURN RIGHT INTO RAMOKHOASE STREET ALONG THE ROUTE DROP OFF AND LOAD TURN RIGHT INTO SEEISO STREET ALONG THE ROUTE DROP OFF AND LOAD TURN LEFT INTO DUBULA DRIVE DROP OFF AND LOAD TURN RIGHT INTO ASCOT ROAD DROP OFF AND LOAD TURN RIGHT INTO BARRAGE ROAD (R42) DROP OFF AND LOAD TURN LEFT INTO ANDRIES POTGIETER STREET TURN RIGHT INTO COLONEL GORDON STREET TURN LEFT INTO VANDERBIJLPARK VAAL UNIVERSITY OF TECHNOLOGY TAXI RANK DROP-OFF AND LOAD RETURN BACK THE SAME ROUTE TO SHARPEVILLE VUKA TAXI RANK.
- 7.1.1.1 SHARPVILLE (VUKA TAXI RANK) (Origin), STEEL (Steelpark) (Destination) -GPSDMSVVTA1303(10011010011000050944)FROM SHARPEVILLE VUKA TAXI RANK LOAD TURN LEFT INTO DUBULA DRIVE JOIN SEEISO STREET ALONG THE ROUTE DROP OFF AND LOAD JOIN LAGER STREET TURN RIGHT INTO BOY-LOUW ROAD AT GENERAL SMUTS HIGH SCHOOL DROP OFF AND LOAD TURN LEFT INTO VAN RIEBEECK ALONG THE ROUTE DROP OFF AND LOAD TURN RIGHT AT GENERAL SMUTS STREET ALONG THE ROUTE DROP OFF AND LOAD CROSS R82 JOHANNESBURG ROAD AND JOIN SCHONLAND STREET DROP OFF AND LOAD PROCEED DROP OFF AND LOAD ALONG THE ROUTE TURN LEFT INTO FARRADAY STREET DROP OFF AND LOAD TURN RIGHT INTO R82 JOHANNESBURG ROAD AND TURN RIGHT INTO LEEUWENHOEK AND TURN LEFT INTO BESSEMER STREET ALONG THE ROUTE DROP OFF AND LOAD TURN RIGHT INTO DESSEMER STREET ALONG THE ROUTE DROP OFF AND LOAD RETURN BACK THE SAME ROUTE TO R82 JOHANNESBURG ROAD TURN RIGHT INTO STREIT INTO HOUTKOP WEG ALONG THE ROUTE DROP OFF AND LOAD AND TURN RIGHT INTO STEEL ROAD ALONG THE ROUTE DROP OFF AND LOAD UP UNTIL USCOR TEMPORARY ALLOCATED TAXI RANK RETURN BACK THE SAME ROUTE SHARPEVILLE VUKA TAXI RANK.
- 7.1.1.1 SHARPVILLE (VUKA TAXI RANK) (Origin), Arcon Park Taxi Rank (Arcon Park (Lee & Arum) (3) 14h00) (Destination) -GPSDMSVVTA1302A(10011010002H00050943)FROM SHARPEVILLE VUKA TAXI RANK LOAD TURN LEFT INTO DUBULA DRIVE JOIN SEEISO STREET ALONG THE ROUTE DROP OFF AND LOAD JOIN LAGER STREET TURN RIGHT INTO BOY-LOUW ROAD AT GENERAL SMUTS HIGH SCHOOL DROP OFF AND LOAD TURN LEFT INTO VAN RIEBEECK ALONG THE ROUTE DROP OFF AND LOAD TURN LEFT INTO GENERAL SMUTS ROAD ALONG THE ROUTE DROP OFF AND LOAD TURN LEFT INTO EISENHOWER STREET DROP OFF AND LOAD U-TURN JOIN SPRINGBOK STREET INTO SENATOR ROOD AVENUE DROP OFF AND JOIN CASSIONO STREET AT KOPANONG HOSPITAL DROP OFF AND LOAD PROCEED AND TURN RIGHT INTO LEEUKUIL CROSS R82 JOHANNESBURG ROAD AND JOIN RING ROAD TURN LEFT INTO ARCON PARK CHERCKERS TEMPORARY ALLOCATED TAXI RANK DROP OFF PROCEED TO LEE AVENUE DROP OFF AND LOAD RIGHT INTO ZEA ROAD AND PROCEED TO DAVE NURSE DROP OFF AND LOAD TURN LEFT TO HERBY TAILOR STREET TURN LEFT INTO BENNIE OSLER BACK TO CHERCKERS TEMPORARY ALLOCATED TAXI RANK LOAD AND RETURN BACK THE SAME ROUTE TO SHARPEVILLE VUKA TAXI RANK.
- 7.1.1.1 SHARPVILLE (VUKA TAXI RANK) (Origin), Arcon Park Taxi Rank (Arcon Park (Lee & Arum) (3) 14h00) (Destination) -GPSDMSVVTA1302(1001I010002H00050942)FROM SHARPEVILLE VUKA TAXI RANK LOAD TURN LEFT INTO DUBULA DRIVE JOIN SEEISO STREET ALONG THE ROUTE DROP OFF AND LOAD JOIN LAGER STREET TURN RIGHT INTO BOY-LOUW ROAD TURN LEFT INTO R59 PROCEED TO OFF-RAMP ON TO VAN RIEBEECK ROAD TURN RIGHT INTO VAN RIEBEECK STREET PROCEED AND JOIN LEEUKUIL TURN LEFT INTO CASSINO STREET DROP OFF AND LOAD AT KOPANONG HOSPITAL U-TURN AND RETURN BACK TO LEEUKUIL CROSS R82 JOHANNESBURG ROAD AND JOIN RING ROAD TURN LEFT INTO ARCON PARK CHERCKERS TEMPORARY ALLOCATED TAXI RANK DROP OFF AND LOAD AND RETURN BACK THE SAME ROUTE TO SHARPEVILLE VUKA TAXI RANK.
- 7.1.1.1 SHARPVILLE (VUKA TAXI RANK) (Origin), VANDERBIJLPARK CIVIC CENTRE TAXI RANK (Destination) -

GPSDMSVVTA1301A(1001I01001IT00050941)FROM SHARPEVILLE (VUKA TAXI RANK) LOAD TURN RIGHT INTO DUBULA DRIVE DROP OFF AND LOAD TURN LEFT INTO NHLAPO STREET DROP OFF AND LOAD TURN RIGHT INTO ZWANE STREET DROP OFF AND LOAD TURN LEFT INTO HULWANA STREET ALONG THE ROUTE DROP OFF AND LOAD TURN RIGHT INTO MAREKA STREET DROP OFF AND LOAD TURN RIGHT INTO RAMOKHOASE STREET ALONG THE ROUTE DROP OFF AND LOAD TURN RIGHT INTO MAREKA STREET DROP OFF AND LOAD TURN RIGHT INTO RAMOKHOASE STREET ALONG THE ROUTE DROP OFF AND LOAD TURN LEFT INTO DUBULA DRIVE DROP OFF AND LOAD TURN RIGHT INTO ASCOT ROAD DROP OFF AND LOAD TURN LEFT INTO DUBULA DRIVE DROP OFF AND LOAD TURN RIGHT INTO ASCOT ROAD DROP OFF AND LOAD AT PICK 'N PAY PROCEED TO ASCOT ROAD TURN RIGHT INTO HENDRIK VAN ECK DROP OFF AND LOAD AT NORTH WEST UNIVERSITY VAAL CAMPUS PROCEED ON HENDRIK VAN ECK BLVD. TURN RIGHT INTO FRIKKIE MEYER BLVD DROP OFF AND LOAD TURN RIGHT INTO BARRAGE ROAD (R42) TURN LEFT INTO FRIKKIE MEYER BLVD DROP OFF AND LOAD TURN RIGHT INTO JAN VAN RIEBEECK BLVD.TURN LEFT INTO FRIKKIE MEYER BLVD DROP OFF AND LOAD TURN RIGHT INTO KLASIE HAVENGA STREET TURN RIGHT INTO HANS STRIJDOM STREET DROP-OFF AND LOAD AT VANDERBIJLPARK CIVIC CENTRE TAXI RANK AND RETURN BACK THE SAME ROUTE TO SHARPEVILLE VUKA TAXI RANK.

- 7.1.1.1 SHARPVILLE (VUKA TAXI RANK) (Origin), VANDERBIJLPARK CIVIC CENTRE TAXI RANK (Destination) -GPSDMSVVTA1301(1001I01001IT00050940)FROM SHARPEVILLE (VUKA TAXI RANK) LOAD TURN RIGHT INTO DUBULA DRIVE DROP OFF AND LOAD TURN LEFT INTO NHLAPO STREET DROP OFF AND LOAD TURN RIGHT INTO ZWANE STREET DROP OFF AND LOAD TURN LEFT INTO HULWANA STREET ALONG THE ROUTE DROP OFF AND LOAD TURN RIGHT INTO MAREKA STREET DROP OFF AND LOAD TURN RIGHT INTO RAMOKHOASE STREET ALONG THE ROUTE DROP OFF AND LOAD TURN RIGHT INTO SEEISO STREET ALONG THE ROUTE DROP OFF AND LOAD TURN LEFT INTO DUBULA DRIVE DROP OFF AND LOAD TURN RIGHT INTO ASCOT ROAD DROP OFF AND LOAD TURN RIGHT INTO BARRAGE ROAD (R42) DROP OFF AND LOAD TURN LEFT INTO ANDRIES POTGIETER STREET TURN RIGHT INTO COLONEL GORDON STREET TURN LEFT INTO VAAL UNIVERSITY OF TECHNOLOGY TAXI RANK DROP-OFF AND LOAD TURN RIGHT INTO COLONEL GORDON STREET TURN LEFT INTO ANDRIES POTGIETER STREET TURN LEFT INTO PLAYFAIR BLVD / EDISON BLVD DROP OFF AND LOAD TURN RIGHT INTO LIVINGSTONE BLVD DROP OFF AND LOAD TURN LEFT INTO HANS STRIJDOM STREET DROP-OFF AND LOAD AT VANDERBIJLPARK CIVIC CENTRE TAXI RANK TURN LEFT INTO GENERAL SMUTS STREET PROCEED TO PLAYFAIR BLVD/EDISON BLVD AND BACK THE SAME ROUTE TO SHARPEVILLE VUKA TAXI RANK.
- 7.1.1.1 SHARPVILLE (VUKA TAXI RANK) (Origin), RESIDENSIA TEMPORARY ALLOCATED TAXI RANK (Destination) -GPEMMSVVTA1313A2(1001101001HT00051494)FROM SHARPEVILLE (VUKA TAXI RANK) LOAD TURN LEFT INTO DUBULA DRIVE DROP OFF AND LOAD JOIN SEEISO STREET ALONG THE ROUTE DROP OFF AND LOAD TURN LEFT INTO RAMOKHOASE STREET JOIN GOVAN MBEKI ROAD DROP OFF AND LOAD TURN RIGHT INTO ANDRIES POTGIETER STREET TURN LEFT INTO R28 PROCEED AND TURN RIGHT INTO FRIKKIE MEYER BLVD. EXTENSION JOIN MOSHOESHOE STREET DROP OFF AND LOAD ALONG THE ROUTE TURN RIGHT INTO HOUTKOP ROAD AND LEFT INTO LEBOHANG MAHATA STREET ALONG THE ROUTE AT THE FOLLOWING POINTS KWAGGASTROOM STATION DROP OFF AND LOAD, EATONSIDE STATION DROP OFF AND LOAD AND JOIN EASTERN BYPASS AT RESIDENSIA STATION DROP OFF AND LOAD ANS JOIN SEBE STREET INTO RESIDENSIA TEMPORARY ALLOCATED TAXI RANK AND BACK THE SAME ROUTE TO SHARPEVILLE VUKA TAXI RANK
- 7.1.1.2 VEREENIGING TAXIDO JUCTION TAXI RANK (Origin), THREE RIVERS SQUARE TAXI RANK (Destination) -GPSDMSVVTA1309(1001I31001I000050961)FROM VEREENIGING TAXIDO JUNCTION TAXI RANK PLATFORM 45 & 46 LOAD TURN LEFT INTO UNION STREET TURN LEFT INTO VICTORIA STREET TURN LEFT INTO MARIO MILANI STREET DROP OFF AND LOAD PROCEED AND JOIN GENERAL HERTZOG STREET DROP OFF AND LOAD CORNER NILE & G.HERTZOG DROP OFF AND LOAD PROCEED TURN RIGHT INTO MARIBOU ROAD DROP OFF AND LOAD JOIN VILLIERS ROAD DROP OFF AND LOAD PROCEED AND TURN RIGHT INTO HEIDELBERG ROAD R54 ALONG THE ROUTE DROP OFF AND LOAD AT THE FOLLOWING FARMS: VELDENVLEI DROP OFF AND LOAD, GROENDENNE DROP OFF AND LOAD KOLFONTEIN DROP OFF AND LOAD RABERSDAL & GOEIEHOEK FARM DROP OFF AND LOAD, BLOEMENDAL DROP OFF AND LOAD, RUSOORD KRUGER DROP OFF AND LOAD & BALTON DROP OFF AND LOAD AND RETURN BACK THE SAME ROUTE TO THREE RIVERS SQUARE TAXI RANK DROP OFF AND LOAD BACK TO VEREENIGING TAXIDO JUNCTION TAXI RANK PLATFORM 45 & 46.
- 7.1.1.2 SHARPVILLE (VUKA TAXI RANK) (Origin), VEREENIGING TAXIDO JUCTION TAXI RANK (Destination) -GPSDMSVVTA1305A1(1001I01001I300050952)FROM SHARPEVILLE (VUKA TAXI RANK) LOAD TURN LEFT INTO DUBULA DRIVE DROP OFF AND LOAD JOIN SEEISO STREET ALONG THE ROUTE DROP OFF AND LOAD TURN LEFT INTO LAGER STREET TURN RIGHT INTO BOY LOUW ROAD PROCEED, AT CORNER BEACONSFIELD AVENUE & VAN RIEBEECK DROP OFF AND LOAD ALONG BEACONSFIELD AVENUE DROP OFF AND LOAD AT CORNER BOTHA STREET & LESLEY AVENUE VOORTREKKER STREET PROCEED TO TAXIDO JUNCTION TAXI RANK DROP OFF AND LOAD AND RETURN BACK BY TURNING RIGHT INTO SENATOR MARKS AVENUE TURN RIGHT INTO BOTHA STREET TURN LEFT INTO BEACONSFIELD AVENUE RETURN BACK THE SAME ROUTE UPTO SHARPEVILLE VUKA TAXI RANK.

- 7.1.1.2 VEREENIGING TAXIDO JUCTION TAXI RANK (Origin), THREE RIVERS SQUARE TAXI RANK (Destination) -GPSDMSVVTA1306(1001I31001IQ00050953)FROM VEREENIGING TAXIDO JUNCTION TAXI RANK LOAD TURN LEFT INTO UNION STREET TURN LEFT INTO VICTORIA STREET TURN LEFT INTO MARIO MILANI STREET DROP OFF AND LOAD PROCEED AND JOIN GENERAL HERTZOG STREET DROP OFF AND LOAD CORNER NILE & G.HERTZOG DROP OFF AND LOAD PROCEED TURN RIGHT INTO HAWTHORN DRIVE DROP OFF AND LOAD PROCEED AND TURN LEFT INTO FLAMINGO ROAD DROP OFF AND LOAD AT CORNER FLAMINGO ROAD & MARIBOU ROAD DROP OFF AND LOAD TURN LEFT INTO MARIBOU ROAD AT FOURWAYS SPAR DROP OFF AND LOAD TURN RIGHT INTO BLACK WOOD STREET ALONG THE ROUTE DROP OFF AND LOAD TURN RIGHT INTO HEFER STREET DROP OFF AND LOAD TURN LEFT INTO RISI STREET DROP OFF AND LOAD TURN LEFT INTO BROCKETT STREET DROP OFF AND LOAD TURN LEFT INTO RIGHT INTO NILE DROP OFF AND LOAD TURN LEFT INTO GENERAL HERTZOG DROP OFF AND LOAD TURN RIGHT INTO BROCKETT STREET DROP OFF AND LOAD TURN RIGHT INTO NILE DRIVE DROP OFF AND LOAD TURN LEFT INTO GENERAL HERTZOG DROP OFF AND LOAD TURN RIGHT INTO NILE DRIVE DROP OFF AND LOAD TURN LEFT INTO GENERAL HERTZOG DROP OFF AND LOAD TURN RIGHT INTO NILE DRIVE DROP OFF AND LOAD TURN LEFT INTO GENERAL HERTZOG DROP OFF AND LOAD TURN RIGHT INTO NILE DRIVE DROP OFF AND LOAD TURN LEFT INTO GENERAL HERTZOG DROP OFF AND LOAD TURN RIGHT INTO NILE DRIVE DROP OFF AND LOAD TURN LEFT INTO GENERAL HERTZOG DROP OFF AND LOAD TURN RIGHT INTO NILE DRIVE DROP OFF AND LOAD IN THREE RIVERS SQUARE TAXI AND RETURN BACK THE SAME ROUTE TO VEREENIGING TAXIDO JUNCTION TAXI RANK PLATFORM 45 & 46.
- 7.1.1.2 SHARPVILLE (VUKA TAXI RANK) (Origin), POWERVILLE TONY TAKE AWAYS TEMPORARY ALLOCATED TAXI RANK (Destination) - GPSDMSVVTA1307(10011010011700050954)FROM SHARPEVILLE VUKA TAXI RANK LOAD TURN LEFT INTO DUBULA DRIVE DROP OFF AND LOAD JOIN SEEISO STREET ALONG THE ROUTE DROP OFF AND LOAD PROCEED TO COLENSO STREET DROP OFF AND LOAD TURN LEFT INTO KELVIN STREET DROP OFF AND LOAD TURN RIGHT INTO ROSHERVILLE STREET DROP OFF AND LOAD UP TO POWERVILLE TONY TAKE AWAYS TEMPORARY ALLOCATED TAXI RANK DROP-OFF AND LOAD AND RETURN BACK THE SAME ROUTE TO SHARPEVILLE VUKA TAXI RANK.
- 7.1.1.2 POWERVILLE TONY TAKE AWAYS TEMPORARY ALLOCATED TAXI RANK (Origin), VEREENIGING TAXIDO JUCTION TAXI RANK (Destination) - GPSDMSVVTA1306A(10011710011300050956)FROM POWERVILLE TONY TAKE AWAYS TEMPORARY ALLOCATED TAXI RANK LOAD TURN LEFT INTO KARIBA STREET DROP OFF AND LOAD TURN RIGHT INTO VAN RIEBEECK STREET DROP OFF AND LOAD TURN LEFT INTO LEWIS STREET DROP OFF AND LOAD TURN LEFT INTO VOORTREKKER STREET DROP OFF AND LOAD TURN RIGHT INTO BEACONSFIELD AVENUE DROP OFF AND LOAD PROCEED TO VEREENIGING TAXIDO JUNCTION TAXI RANK DROP OFF AND LOAD RETURN BACK BY TURNING LEFT INTO UNION STREET TURN RIGHT INTO LEWIS STREET AND BACK THE SAME ROUTE TO POWERVILLE TONY TAKE AWAYS TEMPORARY ALLOCATED TAXI RANKH
- 7.1.1.2 VEREENIGING TAXIDO JUCTION TAXI RANK (Origin), VEREENIGING MAIN TAXI RANK (Destination) -GPSDMSVVTA1308(1001I31001GD00050959)FROM POWERVILLE TONY TAKE AWAYS TEMPORARY ALLOCATED TAXI RANK LOAD TURN LEFT INTO KARIBA STREET DROP OFF AND LOAD TURN RIGHT INTO VAN RIEBEECK STREET DROP OFF AND LOAD TURN RIGHT INTO LEWIS STREET DROP OFF AND LOAD TURN LEFT INTO VOORTREKKER STREET DROP OFF AND LOAD TURN RIGHT INTO BEACONSFIELD AVENUE DROP OFF AND LOAD PROCEED TO VEREENIGING TAXIDO JUNCTION TAXI RANK DROP OFF AND LOAD RETURN BACK BY TURNING LEFT INTO UNION STREET TURN RIGHT INTO LEWIS STREET AND BACK THE SAME ROUTE TO POWERVILLE TONY TAKE AWAYS TEMPORARY ALLOCATED TAXI RANKH

1) AOGPGP0116751 2) LS THAKEDI 4705055578082

8

4) not available New OL

6)

- 7.1.) Proposed List of Routes
- 7.1.1.) Minibus taxi-type service

- PO BOX 2745, TSHEPISO, TSHEPISO, 1933 Sharpeville Vereeniging Vanderbijlpark Taxi Association
- 5) 1 x 13 (Seating)
- Gazette Number: GPGWR147 (15 Jun 2015)
- 7.1.1.1. SHARPVILLE (VUKA TAXI RANK) (Origin), VANDERBIJLPARK CIVIC CENTRE TAXI RANK (Destination) -GPSDMSVVTA1301(1001I01001IT00050940)FROM SHARPEVILLE (VUKA TAXI RANK) LOAD TURN RIGHT INTO DUBULA DRIVE DROP OFF AND LOAD TURN LEFT INTO NHLAPO STREET DROP OFF AND LOAD TURN RIGHT INTO ZWANE STREET DROP OFF AND LOAD TURN LEFT INTO HULWANA STREET ALONG THE ROUTE DROP OFF AND LOAD TURN RIGHT INTO MAREKA STREET DROP OFF AND LOAD TURN RIGHT INTO RAMOKHOASE STREET ALONG THE ROUTE DROP OFF AND LOAD TURN RIGHT INTO SEEISO STREET ALONG THE ROUTE DROP OFF AND LOAD TURN LEFT INTO DUBULA DRIVE DROP OFF AND LOAD TURN RIGHT INTO ASCOT ROAD DROP OFF AND LOAD TURN RIGHT INTO BARRAGE ROAD (R42) DROP OFF AND LOAD TURN LEFT INTO ANDRIES POTGIETER STREET TURN RIGHT INTO COLONEL GORDON STREET TURN LEFT INTO VAAL UNIVERSITY OF TECHNOLOGY TAXI RANK DROP-OFF AND LOAD TURN RIGHT INTO COLONEL GORDON STREET TURN LEFT INTO ANDRIES POTGIETER STREET TURN LEFT INTO PLAYFAIR BLVD / EDISON BLVD DROP OFF AND LOAD TURN RIGHT INTO LIVINGSTONE BLVD DROP OFF AND LOAD TURN LEFT INTO HANS STRIJDOM STREET DROP-OFF AND LOAD AT VANDERBIJLPARK CIVIC CENTRE TAXI RANK TURN LEFT INTO GENERAL SMUTS STREET PROCEED TO PLAYFAIR BLVD/EDISON BLVD AND BACK THE SAME ROUTE TO SHARPEVILLE VUKA TAXI RANK.
- 7.1.1.2. SHARPVILLE (VUKA TAXI RANK) (Origin), VANDERBIJLPARK CIVIC CENTRE TAXI RANK (Destination) -GPSDMSVVTA1301A(1001I01001IT00050941)FROM SHARPEVILLE (VUKA TAXI RANK) LOAD TURN RIGHT INTO DUBULA DRIVE DROP OFF AND LOAD TURN LEFT INTO NHLAPO STREET DROP OFF AND LOAD TURN RIGHT INTO ZWANE STREET DROP OFF AND LOAD TURN LEFT INTO HULWANA STREET ALONG THE ROUTE DROP OFF AND LOAD TURN RIGHT INTO MAREKA STREET DROP OFF AND LOAD TURN RIGHT INTO RAMOKHOASE STREET ALONG THE ROUTE DROP OFF AND LOAD TURN RIGHT INTO SEEISO STREET ALONG THE ROUTE DROP OFF AND LOAD TURN LEFT INTO DUBULA DRIVE DROP OFF AND LOAD TURN RIGHT INTO ASCOT ROAD DROP OFF AND LOAD AT PICK 'N PAY PROCEED TO ASCOT ROAD TURN RIGHT INTO HENDRIK VAN ECK DROP OFF AND LOAD AT NORTH WEST UNIVERSITY VAAL CAMPUS PROCEED ON HENDRIK VAN ECK BLVD. TURN RIGHT INTO FRIKKIE MEYER BLVD DROP OFF AND LOAD TURN LEFT INTO ROSSINI BLVD CORNER ROSSINI & R42 DROP OFF AND LOAD TURN RIGHT INTO BARRAGE ROAD (R42) TURN LEFT INTO FRIKKIE MEYER BLVD DROP OFF AND LOAD TURN RIGHT INTO JAN VAN RIEBEECK BLVD.TURN LEFT INTO D.F.MALAN STREET DROP OFF AND LOAD TURN RIGHT INTO KLASIE HAVENGA STREET TURN RIGHT INTO HANS STRIJDOM STREET DROP-OFF AND LOAD AT VANDERBIJLPARK CIVIC CENTRE TAXI RANK AND RETURN BACK THE SAME ROUTE TO SHARPEVILLE VUKA TAXI RANK.
- 7.1.1.3. SHARPVILLE (VUKA TAXI RANK) (Origin), Arcon Park Taxi Rank (Arcon Park (Lee & Arum) (3) 14h00) (Destination) -GPSDMSVVTA1302(1001I010002H00050942)FROM SHARPEVILLE VUKA TAXI RANK LOAD TURN LEFT INTO DUBULA DRIVE JOIN SEEISO STREET ALONG THE ROUTE DROP OFF AND LOAD JOIN LAGER STREET TURN RIGHT INTO BOY-LOUW ROAD TURN LEFT INTO R59 PROCEED TO OFF-RAMP ON TO VAN RIEBEECK ROAD TURN RIGHT INTO VAN RIEBEECK STREET PROCEED AND JOIN LEEUKUIL TURN LEFT INTO CASSINO STREET DROP OFF AND LOAD AT KOPANONG HOSPITAL U-TURN AND RETURN BACK TO LEEUKUIL CROSS R82 JOHANNESBURG ROAD AND JOIN RING ROAD TURN LEFT INTO ARCON PARK CHERCKERS TEMPORARY ALLOCATED TAXI RANK DROP OFF AND LOAD AND RETURN BACK THE SAME ROUTE TO SHARPEVILLE VUKA TAXI RANK.
- 7.1.1.4. SHARPVILLE (VUKA TAXI RANK) (Origin), Arcon Park Taxi Rank (Arcon Park (Lee & Arum) (3) 14h00) (Destination) -GPSDMSVVTA1302A(10011010002H00050943)FROM SHARPEVILLE VUKA TAXI RANK LOAD TURN LEFT INTO DUBULA DRIVE JOIN SEEISO STREET ALONG THE ROUTE DROP OFF AND LOAD JOIN LAGER STREET TURN RIGHT INTO BOY-LOUW ROAD AT GENERAL SMUTS HIGH SCHOOL DROP OFF AND LOAD TURN LEFT INTO VAN RIEBEECK ALONG THE ROUTE DROP OFF AND LOAD TURN LEFT INTO GENERAL SMUTS ROAD ALONG THE ROUTE DROP OFF AND LOAD TURN LEFT INTO EISENHOWER STREET DROP OFF AND LOAD U-TURN JOIN SPRINGBOK STREET INTO SENATOR ROOD AVENUE DROP OFF AND JOIN CASSIONO STREET AT KOPANONG HOSPITAL DROP OFF AND LOAD PROCEED AND TURN RIGHT INTO LEEUKUIL CROSS R82 JOHANNESBURG ROAD AND JOIN RING ROAD TURN LEFT INTO ARCON PARK CHERCKERS TEMPORARY ALLOCATED TAXI RANK DROP OFF PROCEED TO LEE AVENUE DROP OFF AND LOAD RIGHT INTO ZEA ROAD AND PROCEED TO DAVE NURSE DROP OFF AND LOAD TURN LEFT TO HERBY TAILOR STREET TURN LEFT INTO BENNIE OSLER BACK TO CHERCKERS TEMPORARY ALLOCATED TAXI RANK LOAD AND RETURN BACK THE SAME ROUTE TO SHARPEVILLE VUKA TAXI RANK.
- 7.1.1.5. SHARPVILLE (VUKA TAXI RANK) (Origin), STEEL (Steelpark) (Destination) -GPSDMSVVTA1303(1001I0100100050944)FROM SHARPEVILLE VUKA TAXI RANK LOAD TURN LEFT INTO

DUBULA DRIVE JOIN SEEISO STREET ALONG THE ROUTE DROP OFF AND LOAD JOIN LAGER STREET TURN RIGHT INTO BOY-LOUW ROAD AT GENERAL SMUTS HIGH SCHOOL DROP OFF AND LOAD TURN LEFT INTO VAN RIEBEECK ALONG THE ROUTE DROP OFF AND LOAD TURN RIGHT AT GENERAL SMUTS STREET ALONG THE ROUTE DROP OFF AND LOAD CROSS R82 JOHANNESBURG ROAD AND JOIN SCHONLAND STREET DROP OFF AND LOAD PROCEED DROP OFF AND LOAD ALONG THE ROUTE TURN LEFT INTO FARRADAY STREET DROP OFF AND LOAD TURN RIGHT INTO R82 JOHANNESBURG ROAD AND TURN RIGHT INTO LEEUWENHOEK AND TURN LEFT INTO BESSEMER STREET ALONG THE ROUTE DROP OFF AND LOAD RETURN BACK THE SAME ROUTE TO R82 JOHANNESBURG ROAD TURN RIGHT PROCEED STRAIGHT TURN RIGHT INTO HOUTKOP WEG ALONG THE ROUTE DROP OFF AND LOAD AND TURN RIGHT INTO STEEL ROAD ALONG THE ROUTE DROP OFF AND LOAD UP UNTIL USCOR TEMPORARY ALLOCATED TAXI RANK RETURN BACK THE SAME ROUTE SHARPEVILLE VUKA TAXI RANK.

- 7.1.1.6. SHARPVILLE (VUKA TAXI RANK) (Origin), Vaal Technikon Taxi Rank (Vaal Triangle Technikon) (Destination) -GPSDMSVVTA1304(1001101000X800050945)FROM SHARPEVILLE (VUKA TAXI RANK) LOAD TURN RIGHT INTO DUBULA DRIVE DROP OFF AND LOAD TURN LEFT INTO NHLAPO STREET DROP OFF AND LOAD TURN RIGHT INTO ZWANE STREET DROP OFF AND LOAD TURN LEFT INTO HULWANA STREET ALONG THE ROUTE DROP OFF AND LOAD TURN RIGHT INTO MAREKA STREET DROP OFF AND LOAD TURN RIGHT INTO RAMOKHOASE STREET ALONG THE ROUTE DROP OFF AND LOAD TURN RIGHT INTO SEEISO STREET ALONG THE ROUTE DROP OFF AND LOAD TURN LEFT INTO DUBULA DRIVE DROP OFF AND LOAD TURN RIGHT INTO ASCOT ROAD DROP OFF AND LOAD TURN RIGHT INTO DUBULA DRIVE DROP OFF AND LOAD TURN RIGHT INTO ASCOT ROAD DROP OFF AND LOAD TURN RIGHT INTO BARRAGE ROAD (R42) DROP OFF AND LOAD TURN LEFT INTO ANDRIES POTGIETER STREET TURN RIGHT INTO COLONEL GORDON STREET TURN LEFT INTO VANDERBIJLPARK VAAL UNIVERSITY OF TECHNOLOGY TAXI RANK DROP-OFF AND LOAD RETURN BACK THE SAME ROUTE TO SHARPEVILLE VUKA TAXI RANK.
- 7.1.1.7. SHARPVILLE (VUKA TAXI RANK) (Origin), VEREENIGING TAXIDO JUCTION TAXI RANK (Destination) -GPSDMSVVTA1305(10011010011300050949)FROM SHARPEVILLE (VUKA TAXI RANK) LOAD TURN RIGHT INTO DUBULA DRIVE ALONG THE ROUTE DROP OFF AND LOAD TURN LEFT INTO NHLAPO STREET DROP OFF AND LOAD TURN LEFT INTO ZWANE STREET DROP OFF AND LOAD TURN RIGHT PASS CLINIC, POLICE STATION, POST OFFICE, PRECINCT, SHOPPING CENTRE AND LIBRARY DROP OFF AND LOAD TURN RIGHT INTO SEEISO STREET ALONG THE ROUTE DROP OFF AND LOAD TURN LEFT INTO LAGER STREET TURN RIGHT INTO SEEISO STREET ALONG THE ROUTE DROP OFF AND LOAD TURN LEFT INTO LAGER STREET TURN RIGHT INTO BOY LOUW ROAD PROCEED, AT CORNER BEACONSFIELD AVENUE & VAN RIEBEECK DROP OFF AND LOAD ALONG BEACONSFIELD AVENUE DROP OFF AND LOAD AT CORNER BOTHA STREET & LESLEY AVENUE VOORTREKKER STREET PROCEED TO TAXIDO JUNCTION TAXI RANK DROP OFF AND LOAD AND RETURN BACK BY TURNING RIGHT INTO SENATOR MARKS AVENUE TURN RIGHT INTO BOTHA STREET TURN LEFT INTO BEACONSFIELD AVENUE RETURN BACK THE SAME ROUTE UPTO SEEISO STREET TURN RIGHT INTO SETLHATLHOLE STREET DROP OFF AND LOAD TURN RIGHT INTO KHABASHEANE STREET DROP OFF AND LOAD TURN LEFT INTO HULWANA STREET DROP OFF AND LOAD TURN LEFT INTO NHLAPO STREET DROP OFF AND LOAD TURN RIGHT INTO DUBULA DRIVE DROP OFF AND LOAD AND TURN LEFT INTO SHARPEVILLE VUKA TAXI RANK DROP OFF AND LOAD.
- 7.1.1.8. SHARPVILLE (VUKA TAXI RANK) (Origin), VEREENIGING TAXIDO JUCTION TAXI RANK (Destination) -GPSDMSVVTA1305A(10011010011300050951)FROM SHARPEVILLE STADIUM TEMPORARY ALLOCATED TAXI RANK LOAD JOIN MAREKA STREET DROP OFF AND LOAD TURN RIGHT INTO RAMOKHOASE STREET ALONG THE ROUTE DROP OFF AND LOAD TURN LEFT INTO SEEISO STREET DROP OFF AND LOAD TURN LEFT INTO LAGER STREET TURN RIGHT INTO BOY LOUW ROAD PROCEED, AT CORNER BEACONSFIELD AVENUE & VAN RIEBEECK DROP OFF AND LOAD ALONG BEACONSFIELD AVENUE DROP OFF AND LOAD AT CORNER BOTHA STREET & LESLEY AVENUE VOORTREKKER STREET PROCEED TO TAXIDO JUNCTION TAXI RANK DROP OFF AND LOAD AND RETURN BACK BY TURNING RIGHT INTO SENATOR MARKS AVENUE TURN RIGHT INTO BOTHA STREET TURN LEFT INTO BEACONSFIELD AVENUE RETURN BACK THE SAME ROUTE UPTO SHARPEVILLE STADIUM TEMPORARY ALLOCATED TAXI RANK.
- 7.1.1.9. SHARPVILLE (VUKA TAXI RANK) (Origin), VEREENIGING TAXIDO JUCTION TAXI RANK (Destination) -GPSDMSVVTA1305A1(1001I01001I300050952)FROM SHARPEVILLE (VUKA TAXI RANK) LOAD TURN LEFT INTO DUBULA DRIVE DROP OFF AND LOAD JOIN SEEISO STREET ALONG THE ROUTE DROP OFF AND LOAD TURN LEFT INTO LAGER STREET TURN RIGHT INTO BOY LOUW ROAD PROCEED, AT CORNER BEACONSFIELD AVENUE & VAN RIEBEECK DROP OFF AND LOAD ALONG BEACONSFIELD AVENUE DROP OFF AND LOAD AT CORNER BOTHA STREET & LESLEY AVENUE VOORTREKKER STREET PROCEED TO TAXIDO JUNCTION TAXI RANK DROP OFF AND LOAD AND RETURN BACK BY TURNING RIGHT INTO SENATOR MARKS AVENUE TURN RIGHT INTO BOTHA STREET TURN LEFT INTO BEACONSFIELD AVENUE RETURN BACK THE SAME ROUTE UPTO SHARPEVILLE VUKA TAXI RANK.
- 7.1.1.1 VEREENIGING TAXIDO JUCTION TAXI RANK (Origin), THREE RIVERS SQUARE TAXI RANK (Destination) -GPSDMSVVTA1306(1001I31001IQ00050953)FROM VEREENIGING TAXIDO JUNCTION TAXI RANK LOAD TURN LEFT INTO UNION STREET TURN LEFT INTO VICTORIA STREET TURN LEFT INTO MARIO MILANI STREET DROP OFF AND LOAD PROCEED AND JOIN GENERAL HERTZOG STREET DROP OFF AND LOAD CORNER NILE &

G.HERTZOG DROP OFF AND LOAD PROCEED TURN RIGHT INTO HAWTHORN DRIVE DROP OFF AND LOAD PROCEED AND TURN LEFT INTO FLAMINGO ROAD DROP OFF AND LOAD AT CORNER FLAMINGO ROAD & MARIBOU ROAD DROP OFF AND LOAD TURN LEFT INTO MARIBOU ROAD AT FOURWAYS SPAR DROP OFF AND LOAD TURN RIGHT INTO BLACK WOOD STREET ALONG THE ROUTE DROP OFF AND LOAD TURN RIGHT INTO HEFER STREET DROP OFF AND LOAD TURN LEFT INTO RISI STREET DROP OFF AND LOAD TURN LEFT INTO BROCKETT STREET DROP OFF AND LOAD PROCEED TO LIMPOPO STREET DROP OFF AND LOAD TURN LEFT INTO GENERAL HERTZOG DROP OFF AND LOAD TURN RIGHT INTO NILE DRIVE DROP OFF AND LOAD IN THREE RIVERS SQUARE TAXI AND RETURN BACK THE SAME ROUTE TO VEREENIGING TAXIDO JUNCTION TAXI RANK PLATFORM 45 & 46.

- 7.1.1.1 SHARPVILLE (VUKA TAXI RANK) (Origin), POWERVILLE TONY TAKE AWAYS TEMPORARY ALLOCATED TAXI RANK (Destination) - GPSDMSVVTA1307(1001I01001I700050954)FROM SHARPEVILLE VUKA TAXI RANK LOAD TURN LEFT INTO DUBULA DRIVE DROP OFF AND LOAD JOIN SEEISO STREET ALONG THE ROUTE DROP OFF AND LOAD PROCEED TO COLENSO STREET DROP OFF AND LOAD TURN LEFT INTO KELVIN STREET DROP OFF AND LOAD TURN RIGHT INTO ROSHERVILLE STREET DROP OFF AND LOAD UP TO POWERVILLE TONY TAKE AWAYS TEMPORARY ALLOCATED TAXI RANK DROP-OFF AND LOAD AND RETURN BACK THE SAME ROUTE TO SHARPEVILLE VUKA TAXI RANK.
- 7.1.1.1 POWERVILLE TONY TAKE AWAYS TEMPORARY ALLOCATED TAXI RANK (Origin), VEREENIGING TAXIDO JUCTION TAXI RANK (Destination) - GPSDMSVVTA1306A(10011710011300050956)FROM POWERVILLE TONY TAKE AWAYS TEMPORARY ALLOCATED TAXI RANK LOAD TURN LEFT INTO KARIBA STREET DROP OFF AND LOAD TURN RIGHT INTO VAN RIEBEECK STREET DROP OFF AND LOAD TURN LEFT INTO LEWIS STREET DROP OFF AND LOAD TURN LEFT INTO VOORTREKKER STREET DROP OFF AND LOAD TURN RIGHT INTO BEACONSFIELD AVENUE DROP OFF AND LOAD PROCEED TO VEREENIGING TAXIDO JUNCTION TAXI RANK DROP OFF AND LOAD RETURN BACK BY TURNING LEFT INTO UNION STREET TURN RIGHT INTO LEWIS STREET AND BACK THE SAME ROUTE TO POWERVILLE TONY TAKE AWAYS TEMPORARY ALLOCATED TAXI RANKH
- 7.1.1.1 VEREENIGING TAXIDO JUCTION TAXI RANK (Origin), VEREENIGING MAIN TAXI RANK (Destination) -GPSDMSVVTA1308(1001I31001GD00050959)FROM POWERVILLE TONY TAKE AWAYS TEMPORARY ALLOCATED TAXI RANK LOAD TURN LEFT INTO KARIBA STREET DROP OFF AND LOAD TURN RIGHT INTO VAN RIEBEECK STREET DROP OFF AND LOAD TURN RIGHT INTO LEWIS STREET DROP OFF AND LOAD TURN LEFT INTO VOORTREKKER STREET DROP OFF AND LOAD TURN RIGHT INTO BEACONSFIELD AVENUE DROP OFF AND LOAD PROCEED TO VEREENIGING TAXIDO JUNCTION TAXI RANK DROP OFF AND LOAD RETURN BACK BY TURNING LEFT INTO UNION STREET TURN RIGHT INTO LEWIS STREET AND BACK THE SAME ROUTE TO POWERVILLE TONY TAKE AWAYS TEMPORARY ALLOCATED TAXI RANKH
- 7.1.1.1 VEREENIGING TAXIDO JUCTION TAXI RANK (Origin), THREE RIVERS SQUARE TAXI RANK (Destination) -GPSDMSVVTA1309(10011310011000050961)FROM VEREENIGING TAXIDO JUNCTION TAXI RANK PLATFORM 45 & 46 LOAD TURN LEFT INTO UNION STREET TURN LEFT INTO VICTORIA STREET TURN LEFT INTO MARIO MILANI STREET DROP OFF AND LOAD PROCEED AND JOIN GENERAL HERTZOG STREET DROP OFF AND LOAD CORNER NILE & G.HERTZOG DROP OFF AND LOAD PROCEED TURN RIGHT INTO MARIBOU ROAD DROP OFF AND LOAD JOIN VILLIERS ROAD DROP OFF AND LOAD PROCEED AND TURN RIGHT INTO HEIDELBERG ROAD R54 ALONG THE ROUTE DROP OFF AND LOAD AT THE FOLLOWING FARMS: VELDENVLEI DROP OFF AND LOAD, GROENDENNE DROP OFF AND LOAD KOLFONTEIN DROP OFF AND LOAD RABERSDAL & GOEIEHOEK FARM DROP OFF AND LOAD, BLOEMENDAL DROP OFF AND LOAD, RUSOORD KRUGER DROP OFF AND LOAD & BALTON DROP OFF AND LOAD AND RETURN BACK THE SAME ROUTE TO THREE RIVERS SQUARE TAXI RANK DROP OFF AND LOAD BACK TO VEREENIGING TAXIDO JUNCTION TAXI RANK PLATFORM 45 & 46.
- 7.1.1.1 SHARPVILLE (VUKA TAXI RANK) (Origin), RESIDENSIA TEMPORARY ALLOCATED TAXI RANK (Destination) -GPEMMSVVTA1313A2(1001I01001HT00051494)FROM SHARPEVILLE (VUKA TAXI RANK) LOAD TURN LEFT INTO DUBULA DRIVE DROP OFF AND LOAD JOIN SEEISO STREET ALONG THE ROUTE DROP OFF AND LOAD TURN LEFT INTO RAMOKHOASE STREET JOIN GOVAN MBEKI ROAD DROP OFF AND LOAD TURN RIGHT INTO ANDRIES POTGIETER STREET TURN LEFT INTO R28 PROCEED AND TURN RIGHT INTO FRIKKIE MEYER BLVD. EXTENSION JOIN MOSHOESHOE STREET DROP OFF AND LOAD ALONG THE ROUTE TURN RIGHT INTO HOUTKOP ROAD AND LEFT INTO LEBOHANG MAHATA STREET ALONG THE ROUTE AT THE FOLLOWING POINTS KWAGGASTROOM STATION DROP OFF AND LOAD, EATONSIDE STATION DROP OFF AND LOAD AND JOIN EASTERN BYPASS AT RESIDENSIA STATION DROP OFF AND LOAD ANS JOIN SEBE STREET INTO RESIDENSIA TEMPORARY ALLOCATED TAXI RANK AND BACK THE SAME ROUTE TO SHARPEVILLE VUKA TAXI RANK
- 7.1.1.1 SHARPVILLE (VUKA TAXI RANK) (Origin), BOPHELONG SUPERMAKERT TEMPORARY ALLOCATED TAXI RANK (Destination) - GPSDMSVVTA1312(1001I01001J000051495)FROM SHARPEVILLE VUKA TAXI RANK LOAD TURN LEFT INTO DUBULA DRIVE ALONG THE ROUTE DROP OFF AND LOAD JOIN SEEISO ALONG THE ROUTE DROP

OFF AND LOAD TURN LEFT INTO RAMOKHOASE JOIN GORVEN MBEKI DRIVE ALONG THE ROUTE DROP OFF AND LOAD TURN LEFT INTO ANDRIES POTGIETER STREET AND TURN RIGHT INTO DELFOS STREET PROCEED STRAIGHT ALONG THE ROUTE DROP OFF AND LOAD TURN LEFT INTO NELSON MANDELA DRIVE TURN LEFT INTO CURRIE STREET INTO BOPHELONG SUPERMARKET TEMPORARY ALLOCATED TAXI RANK DROP OFF AND LOAD RETURN AND RETURN BACK THE SAME ROUTE TO SHARPEVILLE VUKA TAXI RANK.

- 7.1.1.1 SHARPVILLE (VUKA TAXI RANK) (Origin), RESIDENSIA TEMPORARY ALLOCATED TAXI RANK (Destination) -GPEMMSVVTA1313(1001I01001HT00051496)FROM SHARPEVILLE VUKA TAXI RANK LOAD TURN LEFT INTO DUBULA DRIVE DROP OFF AND LOAD JOIN SEEISO STREET ALONG THE ROUTE DROP OFF AND LOAD TURN LEFT INTO RAMOKHOASE STREET JOIN GOVAN MBEKI ROAD DROP OFF AND LOAD TURN RIGHT INTO ANDRIES POTGIETER STREET TURN LEFT INTO R28 PROCEED AND TURN RIGHT INTO FRIKKIE MEYER BLVD. EXTENSION JOIN MOSHOESHOE STREET DROP OFF AND LOAD ALONG THE ROUTE TURN LEFT INTO ZONE 14 SHOPPING COMPLEX ALONG THE ROUTE DROP OFF AND LOAD TURN RIGHT AND TURN LEFT INTO ZONE 13 PROCEED STRAIGHT AND TURN RIGHT INTO LEROTHODI STREET PROCEED AND TURN LEFT INTO MOSHOESHOE ROAD PROCEED AND TURN RIGHT INTO WESSELS MOTA STREET PROCEED STRAIGHT AND TURN LEFT INTO VILAKAZI STREET ALONG THE ROUTE DROP OFF AND LOAD AND TURN RIGHT INTO VAN DER MERWE STREET PROCEED AND TURN LEFT INTO SEBE STREET INTO RESIDENSIA TEMPORARY ALLOCATED TAXI RANK AND BACK THE SAME ROUTE TO SHARPEVILLE VUKA TAXI RANK.
- 7.1.1.1 SHARPVILLE (VUKA TAXI RANK) (Origin), RESIDENSIA TEMPORARY ALLOCATED TAXI RANK (Destination) -GPEMMSVVTA1313A1(1001I01001HT00051497)FROM SHARPEVILLE VUKA TAXI RANK LOAD TURN LEFT INTO DUBULA DRIVE DROP OFF AND LOAD JOIN SEEISO STREET ALONG THE ROUTE DROP OFF AND LOAD TURN LEFT INTO RAMOKHOASE STREET JOIN GOVAN MBEKI ROAD DROP OFF AND LOAD TURN RIGHT INTO ANDRIES POTGIETER STREET TURN LEFT INTO R28 PROCEED AND TURN RIGHT INTO FRIKKIE MEYER BLVD. EXTENSION JOIN MOSHOESHOE STREET DROP OFF AND LOAD ALONG THE ROAD TURN RIGHT INTO ADAMS ROAD ALONG THE ROUTE DROP OFF AND LOAD TURN RIGHT INTO MIGHT INTO ADAMS TO RESIDENSIA TEMPORARY ALLOCATED TAXI RANK AND BACK THE SAME ROUTE TO SHARPEVILLE VUKA TAXI RANK.
- 7.1.1.1 VEREENING TAXIDO JUNCTION TAXI RANK (PLATFORM 47, 48 & 49) (Origin), THREE RIVERS SQUARE TAXI RANK (Destination) - GPSDMSVVTA1310(1001I21001IQ00051501)FROM VEREENIGING TAXIDO JUNCTION TAXI RANK PLATFORM 45 & 46 LOAD TURN LEFT INTO UNION STREET TURN LEFT INTO VICTORIA STREET TURN LEFT INTO MARIO MILANI STREET DROP OFF AND LOAD PROCEED AND JOIN GENERAL HERTZOG STREET DROP OFF AND LOAD CORNER NILE & G.HERTZOG DROP OFF AND LOAD PROCEED TURN RIGHT INTO MARIBOU ROAD DROP OFF AND LOAD JOIN VILLIERS ROAD DROP OFF AND LOAD AT UITVLUGT PROCEED JOIN BALFOUR ROAD DROP OFF AND LOAD PROCEED TO BLESBOK SPRUIT DROP OFF AND LOAD, VLAKFONTEIN DROP OFF AND LOAD, PANVLEI DROP OFF AND LOAD & HARTEBEESFONTEIN DROP OFF AND LOAD RETURN BACK THE SAME ROUTE TO THREE RIVERS SQUARE TAXI RANK DROP OFF AND LOAD BACK TO VEREENIGING TAXIDO JUNCTION TAXI RANK PLATFORM 45 & 46.
- 7.1.1.2 VEREENIGING TAXIDO JUCTION TAXI RANK (Origin), THREE RIVERS SQUARE TAXI RANK (Destination) -GPSDMSVVTA1311(1001I31001IQ00051503)FROM VEREENIGING TAXIDO JUNCTION TAXI RANK PLATFORM 45 & 46 LOAD TURN LEFT INTO UNION STREET TURN LEFT INTO VICTORIA STREET TURN LEFT INTO MARIO MILANI STREET DROP OFF AND LOAD PROCEED AND JOIN GENERAL HERTZOG STREET DROP OFF AND LOAD CORNER NILE & G.HERTZOG DROP OFF AND LOAD PROCEED TURN RIGHT INTO MARIBOU ROAD DROP OFF AND LOAD JOIN VILLIERS ROAD DROP OFF AND LOAD PROCEED AND TURN RIGHT INTO HEIDELBERG ROAD R54 ALONG THE ROUTE DROP OFF AND LOAD AT THE FOLLOWING FARMS: VELDENVLEI DROP OFF AND LOAD, GROENDENNE DROP OFF AND LOAD KOLFONTEIN DROP OFF AND LOAD RABERSDAL & GOEIEHOEK FARM DROP OFF AND LOAD, BLOEMENDAL DROP OFF AND LOAD, RUSOORD KRUGER DROP OFF AND LOAD & BALTON DROP OFF AND LOAD AND RETURN BACK THE SAME ROUTE TO THREE RIVERS SQUARE TAXI RANK DROP OFF AND LOAD BACK TO VEREENIGING TAXIDO JUNCTION TAXI RANK PLATFORM 45 & 46.
- 7.1.1.2 Tshepiso Taxi Rank (Tshepiso) (Origin), POWERVILLE TONY TAKE AWAYS TEMPORARY ALLOCATED TAXI RANK (Destination) - GPSDMSVVTA1316(10001010011700051506)FROM TSHEPISO TEMPORARY ALLOCATED TAXI RANK LOAD TURN RIGHT INTO GORVEN MBEKI ROAD ALONG THE ROUTE DROP OFF AND LOAD TURN LEFT INTO MAREKA STREET ALONG THE ROUTE DROP OFF AND LOAD TURN RIGHT INTO BOY LOUW ROAD AT CORNER LAGER STREET AND BOY LOUW ROAD DROP OFF AND LOAD TURN LEFT INTO LAGER STREET TURN LEFT INTO COLENSO STREET DROP OFF AND LOAD TURN LEFT INTO KELVIN STREET DROP OFF AND LOAD TURN RIGHT INTO ROSHERVILLE STREET DROP OFF AND LOAD UP TO POWERVILLE TONY TAKE AWAYS TEMPORARY ALLOCATED TAXI RANK DROP-OFF AND LOAD AND RETURN BACK THE SAME ROUTE TO TSHEPISO TEMPORARY ALLOCATED TAXI RANK.
- 7.1.1.2 Tshepiso Taxi Rank (Tshepiso) (Origin), VEREENIGING TAXIDO JUCTION TAXI RANK (Destination) -GPSDMSVVTA1314(10001010011300051507)FROM TSHEPISO TEMPORARY ALLOCATED TAXI RANK LOAD TURN RIGHT INTO GORVEN MBEKI ROAD ALONG THE ROUTE DROP OFF AND LOAD TURN LEFT INTO MAREKA

STREET ALONG THE ROUTE DROP OFF AND LOAD TURN RIGHT INTO BOY LOUW ROAD AT CORNER LAGER STREET AND BOY LOUW ROAD DROP OFF AND LOAD JOIN BEACONSFIELD AVENUE AT CORNER BEACONSFIELD AVENUE & VAN RIEBEECK DROP OFF AND LOAD ALONG BEACONSFIELD AVENUE DROP OFF AND LOAD AT CORNER BOTHA STREET & BEACONSFIELD DROP OFF AND LOAD LESLEY AVENUE & BEACONSFIELD DROP OFF AND LOAD VOORTREKKER STREET & BEACONSFIELD DROP OFF AND LOAD PROCEED TO TAXIDO JUNCTION TAXI RANK DROP OFF AND LOAD AND RETURN BACK BY TURNING RIGHT INTO SENATOR MARKS AVENUE TURN RIGHT INTO BOTHA STREET TURN LEFT INTO BEACONSFIELD AVENUE RETURN BACK THE SAME ROUTE TO TSHEPISO TEMPORARY ALLOCATED TAXI RANK.

- 7.1.1.2 Tshepiso Taxi Rank (Tshepiso) (Origin), VANDERBIJLPARK CIVIC CENTRE TAXI RANK (Destination) -GPSDMSVVTA1315(10001010011T00051508)FROM TSHEPISO TEMPORARY ALLOCATED TAXI RANK LOAD TURN LEFT INTO GORVEN MBEKI ROAD ALONG THE ROUTE DROP OFF AND LOAD TURN RIGHT INTO ANDRIES POTGIETER STREET ALONG THE ROUTE DROP OFF AND LOAD JOIN GAVENDISH STREET ALONG THE ROUTE DROP OFF AND LOAD TURN RIGHT INTO BOY LOUW STREET PROCEED TURN LEFT INTO MAREKA STREET ALONG THE ROUTE DROP OFF AND LOAD TURN LEFT INTO ANDRIES POTGIETER STREET TURN RIGHT INTO COLONEL GORDON STREET TURN LEFT INTO VAAL UNIVERSITY OF TECHNOLOGY TAXI RANK DROP-OFF AND LOAD TURN RIGHT INTO COLONEL GORDON STREET TURN LEFT INTO ANDRIES POTGIETER STREET TURN LEFT INTO PLAYFAIR BLVD / EDISON BLVD DROP OFF AND LOAD TURN RIGHT INTO LIVINGSTONE BLVD DROP OFF AND LOAD TURN LEFT INTO HANS STRIJDOM STREET DROP-OFF AND LOAD AT VANDERBIJLPARK CIVIC CENTRE TAXI RANK TURN LEFT INTO GENERAL SMUTS STREET PROCEED TO PLAYFAIR BLVD/EDISON BLVD AND BACK THE SAME ROUTE TO TSHEPISO TEMPORARY ALLOCATED TAXI RANK.
- 7.1.1.2 Tshepiso Taxi Rank (Tshepiso) (Origin), VEREENIGING TAXIDO JUCTION TAXI RANK (Destination) -GPSDMSVVTA1314A1(1000101001I300051509)FROM TSHEPISO TEMPORARY ALLOCATED TAXI RANK LOAD TURN LEFT INTO GORVEN MBEKI ROAD ALONG THE ROUTE DROP OFF AND LOAD TURN RIGHT INTO ANDRIES POTGIETER STREET ALONG THE ROUTE DROP OFF AND LOAD JOIN GAVENDISH STREET DROP OFF AND LOAD TURN RIGHT INTO BOY LOUW ROAD AT CORNER LAGER STREET AND BOY LOUW ROAD DROP OFF AND LOAD JOIN BEACONSFIELD AVENUE AT CORNER BEACONSFIELD AVENUE & VAN RIEBEECK DROP OFF AND LOAD ALONG BEACONSFIELD AVENUE DROP OFF AND LOAD AT CORNER BOTHA STREET & BEACONSFIELD DROP OFF AND LOAD LESLEY AVENUE & BEACONSFIELD DROP OFF AND LOAD VOORTREKKER STREET & BEACONSFIELD DROP OFF AND LOAD PROCEED TO TAXIDO JUNCTION TAXI RANK DROP OFF AND LOAD AND RETURN BACK BY TURNING RIGHT INTO SENATOR MARKS AVENUE TURN RIGHT INTO BOTHA STREET TURN LEFT INTO BEACONSFIELD AVENUE RETURN BACK THE SAME ROUTE TO TSHEPISO TEMPORARY ALLOCATED TAXI RANK.
- 7.1.1.2 Tshepiso Taxi Rank (Tshepiso) (Origin), POWERVILLE TONY TAKE AWAYS TEMPORARY ALLOCATED TAXI RANK (Destination) - GPSDMSVVTA1316A1(10001010011700051510)FROM TSHEPISO TEMPORARY ALLOCATED TAXI RANK LOAD TURN LEFT INTO GORVEN MBEKI ROAD ALONG THE ROUTE DROP OFF AND LOAD TURN RIGHT INTO ANDRIES POTGIETER STREET ALONG THE ROUTE DROP OFF AND LOAD JOIN GAVENDISH STREET DROP OFF AND LOAD TURN RIGHT INTO BOY LOUW ROAD AT CORNER LAGER STREET AND BOY LOUW ROAD DROP OFF TURN RIGHT INTO LAGER STREET TURN LEFT INTO COLENSO STREET DROP OFF AND LOAD TURN LEFT INTO KELVIN STREET DROP OFF AND LOAD TURN RIGHT INTO ROSHERVILLE STREET DROP OFF AND LOAD UP TO POWERVILLE TONY TAKE AWAYS TEMPORARY ALLOCATED TAXI RANK DROP-OFF AND LOAD AND RETURN BACK THE SAME ROUTE TO TSHEPISO TEMPORARY ALLOCATED TAXI RANK.

3) PO BOX 46, ELDORADO PARK EXT 5, ELDORADO

PARK, 1812 JOHANNESBURG SOUTHERN SUBURBS TRANSPORT SERVICES

Gazette Number: GPGWR147 (15 Jun 2015)

1) AOGPGP0116727 2) WJ SOLOMONS 6111155158081

4) not available New OL

6)

7.1.) Proposed List of Routes

- 7.1.1.) Minibus taxi-type service
- 7.1.1.1. ELDORADO PARK EXT 9 TAXI RANK / KLIPTOWN TAXI RANK (Origin), JOHANNESBURG DOORNFONTEIN TAXI RANK (Destination) - GPCOJ(JSSTA)4001(10021E10021F00056752)FROM ELDORADO PARK EXTENSION 9 TAXI RANK, LOAD, PROCEED INTO ST. VINCENT STREET, TURN LET INTO EAST ROAD, PROCEED INTO BOUNDARY ROAD, TURN RIGHT INTO UNION AVENUE, TURN RIGHT INTO BUCKINGHAM AVENUE, TURN LEFT INTO ANYESBURY AVENUE, TURN RIGHT INTO SYD MOLENA STREET, TURN LEFT INTO GEORGE ELLIOT AVENUE, PROCEED AND TURN LEFT INTO CAVENDISH STREET, TURN RIGHT INTO UNION AVENUE, TURN RIGHT INTO MILNERTON STREET, TURN LEFT INTO MAPELABERG ROAD, TUN LEFT INTO WITTEBERG AVENUE, TURN RIGHT INTO UNION AVENUE, TURN LEFT INTO GOLDEN HIGHWAY, TURN RIGHT INTO MAIN ROAD, TURN RIGHT INTO COLUMBINE AVENUE, TURN LEFT INTO M1 NORTH, PROCEED AND RETURN LEFT INTO CROWNWOOD ROAD, TURN RIGHT INTO NORTHERN PARKWAY ROAD, PROCEED INTO ALEMEIN ROAD, TURN LEFT INTO LANDBROUGH STREET, TURN RIGHT INTO BOOYSENS ROAD, PROCEED INTO SAUER STREET, TURN RIGHT INTO BREE STREET, TURN LEFT INTO END STREET, TURN RIGHT INTO ROCKY STREET, PROCEED INTO ERROR STREET, TURN RIGHT INTO STAIB STREET, PROCEED AND ENTER DOORNFONTEIN TAXI RANK, (CNR. STAIB AND ANGLE STREEET)

5) 1 x 13 (Seating)

RETURN ROUTE:

FROM DOORNFONTEIN TAXI RANK, LOAD PROCEED INTO ANGLE STREET, TURN RIGHT INTO VAN BEEK STREET, TURN LEFT INTO ERROR STREET, TURN LEFT INTO HEIDELBERG STREET, PROCEED AND JOIN M2 WEST, PROCEED AND JOIN GOLDEN HIHGWAY, TURN RIGHT INTO UNION AVENUE, TURN LEFT INTO WITTEBERG AVENUE, TURN RIGHT INTO MAPELBERG ROAD, TURN RIGHT INTO MILNERTON STREET, TURN LEFT INTO UNION AVENUE, TURN LEFT INTO BOUNDARY ROAD, PROCEED INTO EAST ROAD, TURN RIGHT INTO ST. VINCENT STREET, PROCEED AND ENTER ELDORADO PARK EXT 9 TAXI RANK, DROP OFF AND LOAD.

7.1.1.2. KLIPTOWN (WALTER SISULU SQUARE TAXI RANK) / ELDORADO PARK (Origin), ORANGE FARM BLUE TAXI RANK (Destination) - GPCOJ(JSSTA)4002(10021G10021H00056753)FROM KLPTOWN WALTER SISULU SQUARE TAXI RANK, LOAD, PROCEED INTO MAIN ROAD, TURN RIGHT INTO BRIDGE ROAD, TURN LEFT INTO FUSCHIA ROAD, TURN RIGHT INTO KLIPSPRUIT VALLEY ROAD, PROCEED INTO R558, TURN LEFT INTO R557, TURN RIGHT INTO GOLDEN HIGHWAY, TURN LEFT INTO UNKNOWN STREET, PROCEED AND ENTER ORANGE FARM BLUE TAXI RANK, DROP OFF AND LOAD.

RETURNING USING SAME ROUTE:

7.1.1.3. KLIPTOWN (WALTER SISULU SQUARE TAXI RANK) / ELDORADO PARK (Origin), LENASIA TAXI RANK (Destination) - GPCOJ(JSSTA)4003(10021G10021P00056754)FRÓM KLIPTON WALTER SISULU SQUARE TAXI RANK, LOAD, PROCEED INTO MAIN ROAD, TURN RIGHT INTO BRIDGE ROAD, TURN LEFT INTO FUSCIA ROAD, TURN RIGHT INTO KLIPSPRUIT VALLEY ROAD, TURN RIGHT INTO NIRVANA DRIVE, TURN LEFT INTO LENASIA DRIVE, TURN LEFT INTO ROSE AVENUE, TURN RIGHT INTO ELAND STREET, TURN RIGHT INTO ANEMONE AVENUE, PROCEED AND ENTER LENASIA TAXI RANK, (CNR ANEMONE AVENUE AND GEMSBOK STREET), DROP OFF AND LOAD.

RETURN USING SAME ROUTE

7.1.1.4. SOUTHGATE MALL TAXI RANK (Origin), ELDORADO PARK EXTENSION 5 TAXI RANK / KLIPTOWN TAXI RANK / NATURENA (Destination) - GPCOJ(JSSTA)4004(1001YK10021I00056756)FROM SOUTHGATE MALL TAXI RANK LOAD, PROCEED AND TURN RIGHT INTO COLUMBINE AVENUE, TURN LEFT INTO MAIN ROAD, TURN LEFT INTO FLORA STREET, TURN RIGHT INTO JAN DE NECKER AVENUE, TURN LEFT INTO MALTA ROAD, TURN RIGHT INTO HEFER STREET, TURN LEFT INTO NICOL AVENUE, TURN RIGHT INTO HEFER STREET, PROCEED AND TURN LEFT INTO ROAD FROM VEREENIGING, TURN LEFT INTO JAN DE NECKER AVENUE, PROCEED INTO HOOF ROAD, PROCEED AND ENTER ELDORADO PARK EXT. 5 TAXI RANK, DROP OFF AND LOAD.

RETURN USING SAME ROUTE

7.1.1.5. SOUTHGATE MALL TAXI RANK (Origin), ELDORADO PARK EXTENSION 5 TAXI RANK / KLIPTOWN TAXI RANK / NATURENA (Destination) - GPOCJ(JSSTA)4004.A1(1001YK10021I00056757)FROM SOUTHGATE MALL TAXI RANK, LOAD, PROCEED AND TURN RIGHT INTO COLUMBINE AVENUE, PROCEED AND LEFT INTO GOLDEN HIGHWAY, TURN RIGHT INTO HOOF ROAD, PROCEED AND ENTER ELDORADO PARK EXT. 5 TAXI RANK, DROP OFF AND I OAD

RETURN BACK USING SAME ROUTE

7.1.1.6. SOUTHGATE MALL TAXI RANK (Origin), ENNERDALE 1ST AGAAT TAXI RANK (Destination) -GPOCJ(JSSTA)4005(1001YK10021J00056760)FROM SOUTHGATE MALL TAXI RANK, LOAD, TURN LEFT INTO RIFLE RANGE ROAD, PROCEED AND TURN RIGHT INTO COLUMBINE AVENUE, TURN LEFT INTO GOLDEN HIGHWAY, TURN RIGHT INTO R557, TURN RIGHT INTO JAMES STREET, TURN LEFT INTO CARINA ROAD, TURN LEFT INTO POSEIDON STREET, PROCEED AND TURN LEFT INTO PERCY STREET, TURN RIGHT INTO SEVENTH AVENUE, TURN LEFT INTO UNKNOWN STREET, PROCEED INTO OLIVEN STREET, PROCEED INTO GEORGE STREET, TURN LEFT INTO MIMETIET STREET, PROCEED AND ENTER AGAAT ROAD ENNERDALE TAXI RANK, DROP OFF AND LOAD.

RETURN USING SAME ROUTE

7.1.1.7. KLIPTOWN STATION TAXI RANK (Origin), KLIPTOWN INDUSTRY TAXI RANK (Destination) -GPOCJ(JSSTA)4006(10021K10021L00056762)FROM KLIPTOWN STATION TAXI RANK, LOAD, PROCEED INTO STOCKWELL AVENUE, TURN LEFT INTO EAST ROAD, TURN LEFT INTO KIMBERLEY AVENUE, TURN LEFT INTO CAVENDISH ROAD, TURN RIGHT INTO STOCKWELL AVENUE, DROP OFF AND LOAD,

RETURN BACK USING SAME ROUTE

7.1.1.8. KLIPSPRUIT WEST SHOPPING CENTER TAXI RANK (Origin), JOHANNESBURG/ NATURENA / DOORNFONTEIN/ SOUTHGATE (Destination) - GPOCJ(JSSTA)4007(10021M10021N00056763)FROM KLIPSPRUIT WEST SHOPPING CENTER TAXI RANK, LOAD, PROCEED INTO ST. ETIENNE STREET, TURN LEFT INTO KLIPSPRUIT VALLEY ROAD, PROCEED INTO MAIN ROAD, PROCEED INTO HOOF ROAD, PROCEED INTO JAN DE NECKER DRIVE, TURN RIGHT INTO ROAD FROM VEREENIGING, TURN RIGHT INTO UNKNOWN STREET, PROCEED INTO HEFER STREET, TURN LEFT INTO NICOL AVENUE, TURN RIGHT INTO HEFER STREET, TURN LEFT INTO MALTER STREET, TURN RIGHT INTO JAN DE NECKER AVENUE, TURN LEFT INTO FLORA STREET, TURN RIGHT INTO MAIN ROAD, PROCEED INTO RIFLE RANGE ROAD, TURN LEFT INTO FLORA STREET, TURN RIGHT INTO MAIN ROAD, PROCEED INTO RIFLE RANGE ROAD, TURN LEFT INTO SHAKESPEARE AVENUE, TURN RIGHT INTO ALWEN WEST ROAD, PROCEED INTO DORADO ROAD, TURN RIGHT INTO NORTHERN PARKWAY ROAD, PROCEED INTO ALAMEIN ROAD, TURN LEFT INTO LANDSBOROUGH STREET, TURN RIGHT INTO BOOYSENS ROAD, PROCEED INTO SUAER STREET, PROCEED AND ENTER JOHANNESBURG METRO MALL TAXI RANK, DROP OFF AND LOAD.

RETURN USING SAME ROUTE

7.1.1.9. KLIPSPRUIT WEST SHOPPING CENTER TAXI RANK (Origin), JOHANNESBURG METRO MALL TAXI RANK (Destination) - GPOCJ(JSSTA)4007.A1(10021M1001RW00056764)FROM KLIPSPRUIT WEST SHOPPING CENTER TAXI RANK, LOAD, PROCEED INTO ST. ETIENNE STREET, TURN LEFT INTO KLIPSPRUIT VALLEY ROAD, TURN LEFT INTO FUSCIA ROAD, TURN RIGHT INTO BRIDGE ROAD, TURN LEFT INTO MAIN ROAD, TURN RIGHT INTO UNION AVENUE, PROCEED AND TURN LEFT INTO GOLDEN HIGHWAY, PROCEED AND JOIN N1 NORTH, PROCEED AND JOIN N12 EAST, PROCEED AND JOIN M1 NORTH, PROCEED AND TURN LEFT INTO BOOYSENS ROAD, PROCEED INTO SAUER STREET, PROCEED AND ENTER JOHANNESBURG METRO MALL TAXI RANK, DROP OFF AND LOAD.

RETURN USING SAME ROUTE

7.1.1.1 FREEDOM PARK (SHOPRITE) TAXI RANK (Origin), LENASIA TAXI RANK (Destination) -GPOCJ(JSSTA)4008(10021010021P00056765)FREEDOM PARK SHOPRITE TAXI RANK, LOAD, PROCEED INTO JAN DE NECKER DRIVE, PROCEED INTO HOOF ROAD, TURN LEFT INTO CONCORDE ROAD, PROCEED INTO CAVENDISH ROAD, TURN RIGHT INTO KIMBERLEY AVENUE, TURN RIGHT INTO EAST ROAD, TURN LEFT INTO MAIN ROAD, PROCEED INTO KLIPSPRUIT VALLEY ROAD, TIRN RIGHT INTO NIRVANA DRIVE, TURN LEFT INTO LENASIA DRIVE, TURN LEFT INTO ROSE AVENUE, TURN RIGHT INTO ELAND STREET, TURN LEFT INTO ANEMONE AVENUE, PROCEED AND ENTER LENASIA TAXI RANK. (CNR ANEMONE AVENUE AND GEMSBOK STREET)

RETURN USING SAME ROUTE

7.1.1.1 SOUTHGATE MALL TAXI RANK (Origin), JOHANNESBURG DOORNFONTEIN TAXI RANK/ BRAAMFONTEIN/ COMMISSIONER STREET TAXI RANK (Destination) - GPOCJ(JSSTA)4009(1001YK10021T00056766)FROM SOUTHGATE MALL TAXI RANK, LOAD, TURN RIGHT INTO RIFLE RANGE ROAD, TURN LEFT INTO SHAKESPEARE AV EVENUE, TURN RIGHT INTO ALWEN WEST ROAD, PROCEED INTO DORADO AVENUE, TURN RIGHT INTO NORTHERN PARK WAY, PROCEED INTO ALAMEIN ROAD, TURN LEFT INTO LANDSBOROUGH STREET, TURN RIGHT INTO BOOYSENS ROAD, PROCEED INTO SAUER STREET, TURN RIGHT INTO BREE STREET, TURN LEFT INTO END STREET, TURN RIGHT INTO ROCKY STREET, PROCEED INTO BREE, TURN RIGHT INTO STAIB STREET, PROCEED AND ENTER DOORNFONTEIN TAXI RANK, (CNR STAIB STREET AND ANGLE STREET), DROP OFF AND LOAD.

RETURN USING SAME ROUTE

7.1.1.1 ZAKARIA PARK TAXI RANK (Origin), JOHANNESBURG METRO MALL TAXI RANK (Destination) -GPOCJ(JSSTA)4010(10021U1001RW00056767)FROM ZAKARIA PARK TAXI RANK, LOAD, PROCEED INTO TUMERIC AVENUE, PROCEED INTO CHILLE STREET, TURN RIGHT INTO GOLDEN HIGHWAY, TURN RIGHT INTO JAN DE NECKER DRIVE, PROCEED INTO OLD VEREENIGING ROAD, TURN RIGHT INTO GOLDEN HIGHWAY, TURN RIGHT INTO COLUMBINE AVENUE, TURN LEFT INTO M1 NORTH, PROCEED AND TURN LEFT INTO BOOYSENS ROAD, PROCEED INTO SAUER STREET, PROCEED AND ENTER JOHANNESBURG METRO MALL TAXI RANK, DROP OFF AND LOAD

RETURN USING SAME ROUTE

7.1.1.1 FREEDOM PARK TAXI RANK (Origin), ORANGE FARM BLUE TAXI RANK (Destination) -GPOCJ(JSSTA)4011(10021V10021H00056768)FREEDOM PARK SHOPRITE TAXI RANK, LOAD, PROCEED INTO JAN DE NECKER DRIVE, PROCEED INTO HOOF ROAD, TURN LEFT INTO CONCORDE ROAD, PROCEED INTO CAVENDISH ROAD, PROCEED AND TURN RIGHT INTO GOLDEN HIGHWAY, TURN LEFT INTO UNKNOWN STREET, PROCEED AND ENTER ORANGE FARM BLUE TAXI RANK. DROP OFF AND LOAD

RETURN ROUTE

FROM ORANGE FARM BLUE TAXI RANK, LOAD, TURN RIGHT INTO UNKNOWN STREET, TURN RIGHT INTO GOLDEN HIGHWAY, TURN LEFT INTO UNKNOWN ROAD, PROCEED INTO CAVENDISH ROAD, PROCEED AND TURN RIGHT INTO HOOF ROAD, PROCEED INTO JAN DE NECKER DRIVE, PROCEED AND ENTER FREEDOM PARK TAXI RANK, DROP OFF AND LOAD.

7.1.1.1 KLIPTOWN POST OFFICE WALTER SISULU SQUARE TAXI RANK / ELDORADO PARK (Origin), FREEDOM PARK KLIPTOWN TAXI RANK / NATURENA (Destination) - GPOCJ(JSSTA)4012(10021W10021X00056769)FROM KLIPTOWN WALTER SISULU SQUARE TAXI RANK, LOAD, PROCEED INTO UNION AVENUE, TURN RIGHT INTO MILNERTON STREET, TURN LEFT INTO MAPELABERG ROAD, TURN LEFT INTO WITTERBERG AVENUE, TURN RIGHT INTO UNION AVENUE, TURN LEFT INTO GOLDEN HIGHWAY, TURN LEFT INTO JAN DE NECKER DRIVE, TURN LEFT INTO PARKWAY DRIVE, PROCEED INTO CONVENYOR ROAD, TURN RIGHT INTO FURNACE STREET, TURN RIGHT INTO FOUNDRY STREET, TURN RIGHT INTO FOUNDRY STREET, TURN RIGHT INTO FURN RIGHT INTO FOUNDRY STREET, TURN RIGHT INTO FOUNDRY STREET, TURN RIGHT INTO FOUND JAN DE NECKER DRIVE, PROCEED INTO CONVERYOR ROAD, PROCEED INTO CONCORDE ROAD, PROCEED INTO SAMBELAD STREET, TURN RIGHT INTO CONVERYOR ROAD, TURN LEFT INTO SAMDE, TURN RIGHT INTO FOUNDRY STREET, TURN RIGHT INTO FOUNDRY DROAD, PROCEED INTO CONCORDE ROAD, PROCEED INTO SAMD DE NECKER DRIVE, PROCEED INTO HOOF ROAD, TURN LEFT INTO CONCORDE ROAD, PROCEED INTO CAVENDISH ROAD, TURN RIGHT INTO KIMBERLEY AVENUE, TURN RIGHT INTO EAST ROAD, PROCEED INTO BOUNDARY ROAD, PROCEED AND ENTER FREEDOM PARK KLIPTOWN TAXI RANK, DROP OFF AND LOAD.

RETURN USING SAME ROUTE

7.1.1.1 SLOVO PARK TAXI RANK / ELDORADO PARK (Origin), JOHANNESBURG METRO MALL TAXI RANK / BRAAMFONTEIN (Destination) - GPCOJ(JSSTA)4013(10021Y10021Z00056770)FROM SLOVO PARK TAXI RANK, LOAD, PROCEED INTO STOCKWELL AVENUE, TURN LEFT INTO CONCORDE TURN RIGHT INTO HOOF ROAD, GOLDEN HIGHWAY, PROCEED AND JOIN M1 NORTH, PROCEED AND TURN LEFT INTO BOOYSENS ROAD, PROCEED STRAIGHT INTO SAUER STREET, PROCEED AND ENTER JOHANNESBURG METRO MALL TAXI RANK, DROP OFF AND LOAD

RETURN ROUTE

FROM JOHANNESBURG METRO MALL TAXI RANK, LOAD, PROCEED AND TURN RIGHT INTO PIM STREET, TURN RIGHT INTO SIMMONDS STREET, TURN RIGHT INTO ANDERSON STREET, TURN LEFT INTO SAUER STREET, PROCEED INTO BOOYSENS ROAD, PROCEED INTO KIMBERLEY ROAD, PROCEED INTO M1 NORTH, PROCEED INTO GOLDEN HIGHWAY, TURN RIGHT INTO HOOF ROAD, TURN LEFT INTO CONCORDE ROAD, TURN RIGHT INTO STOCKWELL AVENUE, PROCEED AND ENTER SLOVO PARK TAXI RANK, DROP OFF AND LOAD.

7.1.1.1 KLIPTOWN TAXI RANK / ELDORADO PARK (Origin), TO NASREC FNB SOCCER STADIUM/ ORMONDE VIEW / AEROTON (Destination) - GPCOJ(JSSTA)4014(10022010022100056771)FROM KLIPTOWN/ ELDORADO PARK TAXI RANK, LOAD, PROCEED ON TO UNION ROAD. TURN LEFT INTO THE GOLDEN HIGHWAY AND PROCEED ON THE R553 JOINING ADCOCK INGHAM AND TURN RIGHT JOINING NASREC ROAD. PROCEED LEFT DOWN NASREC ROAD PASSING THE EXIBITION CENTRE AND TURN LEFT INTO NASREC.

RETURN ON SAME ROUTE

7.1.1.1 KLIPTOWN TAXI RANK / ELDORADO PARK (Origin), TO EDGARDALE TAXI RANK (Destination) -GPCOJ(JSSTA)4015(10022010022200056772)PROCEED ON THE N1 NORTH TAKE ROODEPOORT TURN OFF LEFT AND JOINS IN TO MAIN REEF ROAD TURN INTO PRESS STREET JOIN UP WITH LOKOMOTIVE STREET TURN LEFT FROM LOKOMOTIVE STREET TURN LEFT INTO HOOP STREET LEADING UP TO EDGARDALE.

RETURN ON SAME ROUTE.

7.1.1.1 KLIPTOWN TAXI RANK / ELDORADO PARK (Origin), TO VLAKFONTEIN TAXI RANK (Destination) -GPCOJ(JSSTA)4016(10022010022300056773)FROM KLIPTOWN TAXI RANK PROCEED TO UNION ROAD AT KLIPTOWN POST OFFICE. AT POST OFFICE TURN RIGHT INTO BOUNDRY ROAD PROCEED DOWN TO NANCEFIELD INDUSTRIAL AREA JOINING THE GOLDEN HIGHWAY. AT GOLDEN HIGHWAY TURN RIGHT AND PROCEED TO EIKENHOF FOURWAY STOP. AT FOURWAY STOP AT EIKENHOF PROCEED ON THE GOLDEN HIGHWAY UP TO ZACHARIA PARK. AT ZACHARIA PARK FILLING STATION (CALTEX) TURN LEFT OFF THE GOLDEN HIGHWAY ONTO TUMARIC DRIVE. DRIVE STRAIGHT AND TURN RIGHT ONTO CLOVE DRIVE PROCEED STRAIGHT AND TURN RIGHT IN BORAGE STREET. DRIVES ALONG THE ROAD UNTIL BY THE T-JUNCTION TURN LEFT INTO VLAKFONTEIN. NEXT TO JUNCTION TURN LEFT INTO THE NEXT INTERSECTION AT THE TERMINAL.

RETURN TRIP THE SAME

- 7.1.1.1 KLIPSPRUIT WEST TAXI RANK (Origin), BRAAMFONTEIN INFORMAL TAXI RANK (Destination) -GPCOJ(JSSTA)4017(10022410022500056774)FROM KLIPSPRUIT WEST SHOPPING CENTER TAXI RANK, LOAD, PROCEED INTO ST.ETTIENNE STREET, TURN LEFT INTO KLIPSPRUIT VALLEY ROAD, PROCEED INTO MAIN ROAD, PROCEED INTO HOOF ROAD, PROCEED INTO JAN DE NECKER DRIVE, TURN RIGHT INTO ROAD FROM VEREENIGING, TURN RIGHT INTO UNKNOWN STREET, PROCEED INTO HEFER STREET, TURN LEFT INTO NICOL AVENUE, TURN RIGHT INTO HEFER STREET, TURN LEFT INOT MALTA STREET, TURN RIGHT INTO JAN DER NECKER AVENUE, TURN LEFT INTO FLORA STREET, TURN RIGHT INTO MAIN ROAD, PROCEED INTO RIFLE RANGE ROAD, TURN LEFT INTO SHAKESPEARE AVENUE, TURN RIGHT INTO ALWEN WEST STREET, PROCEED INTO DORADO ROAD, TURN RIGHT INTO NORTHERN PARKWAY ROAD, PROCEED INTO ALEMIEN ROAD, TURN RIGHT INTO LANDSBROUGH STREET, TURN RIGHT INTO BE RISSIK STREET, LEFT TO SAUER STREET RIGHT INTO BREE STREET – IN BREE STREET TURN RIGHT INTO BE RISSIK STREET, LEFT TO BRAAMFONTEIN AND LEFT INTO DE KORTE UNTIL STATION ROAD, TURNING LEFT AT STATION ROAD AND RIGHT INTO WOLMARANS AND RIGHT ONTO THE M1 SOUTH ON RAMP RETURN TRIP.
- 7.1.1.2 FREEDOM PARK TAXI RANK (Origin), DOORNFONTEIN INFORMAL TAXI RANK (Destination) -GPCOJ(JSSTA)4018(10021V10022600056775)FROM FREEDOM PARK OLD VEREENIN\GING ROAD INTO GOLDEN HIGHWAY PASS (SUNCITY) DIEPLKOOF PRISON VIA MEREDALE MAIN ROAD INTO SOUTHGATE VIA RIFLE RANGE, LEFT INTO SHAKESPEARE, INTO ALWEN WEST PASS WITPOS AND GOLD REEF CITY, SOUTHDALE SHOPPING CENTRE, BOOYSENS ROAD VIA SELBY INTO SAUER STREET, RIGHT INTO BREE STREET, PROCEED TO DOORNFONTEIN.

ALTERNATIVELY FROM BREE STREET, TURN LEFT INTO RISSIK STREET, TURN LEFT INTO DE KORTE STREET, PROCEED TO BRAAMFONTEIN, DROP OFF AND LOAD.

- 7.1.1.2 SOUTHGATE SHOPPING CENTER TAXI RANK (Origin), ELDORADO PARK/ KLIPTOWN TAXI RANK (Destination) -GPCOJ(JSSTA)4019(10022710022800056776)FROM SOUTHGATE VIA NATURENA ONTO MAIN ROAD TO 2 ALTERNATIVE TURNS. STRAIGHT WITH MAIN ROAD OR RIGHT INTO COLUMBINE, LEFT ONTO GOLDEN HIGHWAY, DOWN MAIN ROAD, LEFT AT FLORA STREET, INTO NATURENA, THROUGH TO OLD VEREENIGING ROAD, TO FREEDOM PARK ACROSS GOLDEN HIGHWAY, INTO MAIN ROAD, INTO EXTENSION AND KLIPSPRUIT WEST, GOLDEN HIGHWAY, PAS DEVLAND, TURN RIGHT AT UNION ROAD TO ELDORADO EXTENSION 2, 6, 7, PROCEED TO KLIPTOWN AND KLIPSPRUIT WEST, DROP OFF AND LOAD.
- 7.1.1.2 KLIPSPRUIT WEST TAXI RANK (Origin), SOUTHGATE SHOPPING CENTER TAXI RANK (Destination) -GPCOJ(JSSTA)4020(10022410022700056778)FROM KLIPSPRUIT WEST SHOPPING CENTRE VIA UNION ROAD, ST. ETTIENE STREET VIA FUSCHIA ROAD, INTO BRIDGE STREET VIA KLIPTOWN POST OFFICE, UNION ROAD ONTO GOLDEN HIGHWAY TURN LEFT INTO GOLDEN HIGHWAY, PASS DEVELAND, DIEPKLOOF PRISON, PROCEED TO SOUTHGATE MALL, DROP OFF AND LOAD.
- 7.1.1.2 ELDORADO PARK/ KLIPTOWN TAXI RANK (Origin), JOHANNESBURG / DOORNFONTEIN/ BRAAMFONTEIN (Destination) - GPCOJ(JSSTA)4021(10022810022900056779)FROM EXTENSION 9 KLIPSPRUIT WEST, EXECTRA INTO MAIN ROAD, CROSSING GOLDEN HIGHWAY INTO FREEDOM PARK ALONG OLD VEREENIGING ROAD. RIGHT INTO NATURENA EXTENSION VIA FLORA STREET, STRIAGHT INTO SUNCITY DIEPKLOOF PRISON, INTO MAIN ROAD TO SOUTHGATE SHOPPING CENTRE, INTO RIFLE RANGE ROAD, LEFT INTO SHAKSPEARE VIA WITSPOS, GOLD REEF CITY INTO SOUTHDALE SHOPPING CENTRE, LEFT INTO LANDSBOROUGH STREET, INTO BOOYSENS ROAD, TO SELBY INTO SAUER STREET, RIGHT INTO BREE STREET, PROCEED TO DOORNFONTEIN.

ALTERNATIVELY FROM BREE STREET, TURN LEFT INTO RISSIK STREET, TURN LEFT INTO DE KORTE STREET, PROCEED TO BRAAMFONTEIN, DROP OFF AND LOAD.

7.1.1.2 SOUTHGATE SHOPPING CENTER TAXI RANK (Origin), CORRONATIONVILLE TAXI RANK (Destination) -GPCOJ(JSSTA)4022(10022710022A00056780)EXIT SOUTHGATE ONTO RIFLE RANGE ROAD TURNING RIGHT, PROCEED TURNING LEFT ONTO NASREC ROAD, PROCEED PAST FNB STADIUM, PROCEED STRIGHT UP TO MAIN REEF ROAD, TURN LEFT ON MAIN REEF ROAD, TURN RIGHT AT LINK ROAD, PROCEED TO NEWCLARE ROAD, PROCEEDING ON PRICE STREET, TURN RIGHT INTO FUEL ROAD, TURN RIGHT INTO OUDSHORING STREET AT THE TAXI RANK.

RETURN TRIP THE SAME.

- 7.1.1.2 BUSHKOPPIES ELDORADO PARK (Origin), JOHANNESBURG BRAAMFONTEIN (Destination) -GPCOJ(JSSTA)4023(10022B10022C00056782)FROM BUSHKOPPIES TAXI RANK ON THE CORNER OF STOCKWELL AND PALMERSTON STREET, PROCEED ON STEVE WEG, THROUGH BUSHKOPPIES ESTATES, TURNING LEFT INTO MALBOROUGH STREET, JOINING CONCORDE ROAD, TURNING RIGHT ONTO CONCORDE ROAD, JOINING MAIN ROAD, TURN RIGHT, PROCEED UP TO GOLDEN HIGHWAY PROCEED AND JOIN N1 NORTH, PROCEED AND JOIN N12 EAST, PROCEED AND JOIN M1 NORTH, PROCEED AND TURN LEFT INTO BOOYSENS ROAD, PROCEED INTO SAUER STREET, PROCEED AND ENTER JOHANNESBURG METRO MALL TAXI RANK, DROP OFF AND LOAD.
- 7.1.1.2 NATURENA TAXI RANK/ SUNCITY (Origin), DOORNFONTEIN INFORMAL TAXI RANK (Destination) -GPCOJ(JSSTA)4024(10022D10022600056784)FROM NATURENA TAXI RANK, LOAD, TURN RIGHT INTO JAN DE NECKER STREET, RIGHT INTO MAIN RAOD, PROCEED ONTO RIFLE RANGE ROAD, TURN LEFT ONTO SHAKEPEARE ROAD, PROCEED ONTO NORTHERN PARKWAY ROAD PROCEED PASS GOLD REEF CITY, PROCEED ONTO ALEMEIN STREET, TURN LEFT ONTO LANDSBROUGH ROAD, TURN RIGHT ONTO BOOYSENS ROAD, PROCEED ONTO SAUER STREET, TURN RIGHT ONTO BREE STREET UNTIL DOORNFONTEIN TAXI RANK

RETURN TRIP THE SAME

7.1.1.2 VLAKFONTEIN TAXI RANK (Origin), SOUTHGATE MALL TAXI RANK (Destination) -GPCOJ(JSSTA)4025(10020R1001YK00058553)FROM VLAKFONTEIN TAXI RANK, LOAD, TURN RIGHT INTO GOLDEN HIGHWAY, PROCEED AND PASS ELDORADO PARK, DEVLAND, VIKING AND TURN RIGHT INTO COLUMBINE AVENUE, TURN LEFT INTO SOUTHGATE MALL TAXI RANK, DROP OFF AND LOAD.

RETURN USING SAME ROUTE

FROM VLAKFONTEIN TURN RIGHT INTO GOLDEN HIGHWAY, PROCEED INTO JAN DE NECKER, TURN RIGHT INTO HEFER ROAD, PROCEED INTO NATURENA, TURN LEFT INTO MALTA ROAD, TURN RIGHT INTO JAN DE NECKER ROAD, TURN LEFT INTO FLORA STREET, TURN RIGHT INTO MAIN ROAD, TURN RIGHT INTO COLUMBINE ROAD, TURN LEFT INTO SOUTHGATE.

 PO BOX 5507, ZUURBEKOM, GREATER WESTONARIA, 1787 GREATER WESTONARIA

Gazette Number: GPGWR147 (15 Jun 2015)

TRANSPORT SERVICES

5) 1 x 13 (Seating)

1) AOGPGP0116837 2) L J KGOBE 3502085219089 9

4) not available New OL

6)

7.1.) Proposed List of Routes

- 7.1.1.) Minibus taxi-type service
- 7.1.1.1. BEKKERSDAL MAIN TAXI RANK KHOMO-EA-HLABA (Origin), LIBANON MINE TAXI RANK (Destination) -GPWRDMGWTS0513(1001H51001GZ00050376)FROM BEKEKRSDAL MAIN RANK, LOAD, TURN LEFT INTO KHOMO-EA-HLABA STREET, PROCEED TO R28 ROAD,TURN LEFT INTO R28, TURN RIGHT INTO VANDERBIJL STREET, TURN LEFT AND PROCEED OVER THE RAIL-WAY CROSSING,THEN TURN RIGHT AND LEFT THEN PROCEED STRAIGHT AND TURN RIGHT INTO BRIDGES STREET, PROCEED STRAIGHT TO LIBANON MINE TAXI RANK, DROP OFF AND LOAD RETURN USING SAME ROUTE BACK TO BEKKERSDAL
- 7.1.1.2. BEKKERSDAL MAIN TAXI RANK KHOMO-EA-HLABA (Origin), POORTJIE MAIN TAXI RANK (Destination) -GWRDMGWTS0539(1001H51001H000050377)FROM BEKKERSDAL KHOMO-EA-HLABA TAXI RANK, LOAD, TURN LEFT INTO KHOMO-EA-HLABA STREET, PROCEED AND TURN LEFT INTO R28, PROCEED PASS FOURWAY STOP (JHB-POTCH), PROCEED ON R28 AND ENTER POORTJIE MAIN TAXI RANK, DROP OFF AND LOAD AND BACK USING SAME ROUTE TO BEKKERSDAL VIA WESTONARIA
- 7.1.1.3. BEKKERSDAL MAIN TAXI RANK KHOMO-EA-HLABA (Origin), KLOOF MINE TAXI RANK (Destination) -GPWRDMGWTS0519(1001H51001GX00050378)FROM BEKKERSDAL MAIN RANK INTO KHOMO-EA-HLABA STREET, LOAD, TURN LEFT INTO R28, PROCEED PAST SIMUNYE SETTLEMENT INTO FOURWAY STOP, THEN TURN RIGHT INTO N12, PROCEED TILL PROTEA, DROP OFF AND LOAD ALONG THE ROAD, PROCEED TILL LIBANON PRIVATE ROAD, DROP OFF AND PICK UP ALONG THE ROAD, PROCEED AND TURN LEFT INTO GLENHARVIE PRIVATE ROAD, PROCEED AND TURN LEFT INTO BARNSKLOOF DRIVE, DROP OFF AND PICK UP NEXT TO TOTAL GARAGE, PROCEED AND DROP OFF ALONG THE ROAD TILL STOP SIGN, THEN TURN LEFT INTO WATERSKLOOF STREET, PROCEED PASSING FOUR-WAY STOP, TURN RIGHT INTO BLOMSKLOOF STREET, DROP OFF AND PICK UP AT SPAR, PROCEED AND TURN RIGHT INTO DEVILLIERS KLOOF STREET, DROP OFF AND PICK UP TILL T-JUNCTION, TURN LEFT INTO PROTEA STREET, PROCEED AND DROP OFF/PICK UP TILL PINE STREET AND RETURN THE SAME ROUTE, TURN LEFT INTO GLENHARVIE/KLOOF PRIVATE ROAD, PROCEED PASS KLOOF MINE OFFICES, DROP OFF AND PICK UP ALONG THE ROAD, PROCEED TO THREE WAY STOP AND TURN LEFT INTO KLOOF MINE TAXI RANK, DROP OFF AND LOAD AND BACK THE SAME ROUTE.
- 7.1.1.4. BEKKERSDAL MAIN TAXI RANK KHOMO-EA-HLABA (Origin), ELISBURG MINE TAXI RANK (Destination) -GPWRDMGWTS0518(1000141001GW00050379)FROM BEKKERSDAL MAIN RANK INTO KHOMO-EA-HLABA STREET, LOAD; PROCEED TO R28 ROAD, TURN LEFT INTO R28, THEN PROCEED STRAIGHT AND CROSS THE FOUR WAY STOP, DROP OFF AND PICK UP, THEN TURN RIGHT INTO A ROAD WHICH PASSES HILLSHAVEN, THEN TURN LEFT INTO A ROAD LEADING TOWARD THE MINE AND TURN LEFT INTO A PRIVATE MINE ROAD LEADING TO ELISBURG MINE RANK AND RETURN THE SAME ROUTE
- 7.1.1.5. BEKKERSDAL MAIN TAXI RANK KHOMO-EA-HLABA (Origin), POORTJIE MAIN TAXI RANK (Destination) -GPWRDMGWTS0516(1000141001H000050380)FROM BEKKERSDAL MAIN RANK KHOMO-EA-HLABA STREET, LOAD, TURN LEFT INTO R28, PROCEED PAST SIMUNYE SETTLEMENT, PROCEED PASS FOUR WAY STOP, PROCEED ALONG R28 TO ENGEN GARAGE, DROP OFF AND PICK UP, THEN PROCEED STRAIGHT ALONG A ROAD LEADING TO VEREENIGING THEN TURN LEFT INTO A ROAD LEADING TO POORTJIE TAXI RANK, DROP OFF AND LOAD AND RETURN THE SAME ROUTE.
- 7.1.1.6. WESTONARIA MAIN TAXI RANK (DAVIES STREET) (Origin), WESTERN AREAS MINE MAIN TAXI RANK (Destination) - GPWRDMGWTS0508(1000141001GV00050381)FROM WESTONARIA DAVIES STREET RANK, LOAD, PROCEED INTO PRESIDENT STREET, PROCEED INTO VAN RIEBECK STREET, PROCEED INTO NEPTUNUS STREET, THEN TURN RIGHT INTO R28, PROCEED AND TURN LEFT INTO N12, THEN TURN RIGHT INTO A PRIVATE ROAD LEADING STRAIGHT TO WESTERN AREAS MINE TAXI RANK, DROP OFF AND LOAD AND RETURN THE SAME ROUTE.
- 7.1.1.7. BEKKERSDAL MAIN TAXI RANK KHOMO-EA-HLABA (Origin), LEEUDOORN MINE TAXI RANK (Destination) -GPWRDMGWTS0533(1000141001GY00050382)FROM BEKKERSDAL MAIN RANK, LOAD, TURN LEFT INTO KHOMO-EA-HLABA STREET, PROCEED AND TURN LEFT INTO R28, THEN TURN RIGHT INTO N12, TURN LEFT INTO PRIVATE ROAD PASSING GLENHARVIE, THEN TURN RIGHT INTO LEEUDORN MINE TAXI RANK, DROP OFF AND LOAD.

AND RETURN SAME ROUTE

- 7.1.1.8. BEKKERSDAL MAIN TAXI RANK KHOMO-EA-HLABA (Origin), LIBANON MINE TAXI RANK (Destination) -GPWRDMGWTS0534(1000141001GZ00050383)FROM BEKEKRSDAL MAIN RANK, LOAD, TURN LEFT INTO KHOMO-EA-HLABA STREET, PROCEED AND TURN LEFT INTO R28, TURN RIGHT INTO VANDERBIJL STREET, TURN LEFT AND PROCEED OVER RAILWAY LINE, TURN RIGHT INTO BRIDGES STREET, THEN PROCEED STRAIGHT TO LIBANON MINE TAXI RANK, DROP OFF AND LOAD RETURN USING SAME ROUTE BACK TO BEKKERSDAL
- 7.1.1.9. BEKKERSDAL MAIN TAXI RANK KHOMO-EA-HLABA (Origin), KLOOF MINE TAXI RANK (Destination) -GWRDMGWTS0536(1000141001GX00050384)FROM BEKKERSDAL MAIN RANK, LOAD, TURN LEFT INTO KHOMO-EA-HLABA STREET, PROCEED AND TURN LEFT INTO R28, TURN RIGHT INTO N12, THEN TURN LEFT INTO ROAD PASSING GLENHARVIE, THEN TURN LEFT INTO PRIVATE ROAD LEADING STRAIGHT TO KLOOF MINE TAXI RANK, DROP OFF AND LOAD AND RETURN BACK SAME ROUTE
- 7.1.1.1 BEKKERSDAL MAIN TAXI RANK KHOMO-EA-HLABA (Origin), CARLETONVILLE MAIN TAXI RANK (Destination) -GPWRDMGWTS0535(10001410000M10050385)FROM BEKKERSDAL MAIN RANK, LOAD, TURN LEFT INTO KHOMO-EA-HLABA STREET, PROCEED AND TURN LEFT INTO R28, PROCEED TILL FOUR-WAY STOP (JHB-POTCH), TURN RIGHT INTO N12 WEST, PROCEED AND TURN RIGHT INTO R501, PROCEED UNTIL FOUR-WAY STOP, TURN RIGHT INTO ADNEW STREET, PROCEED OVER RAILWAY LINE INTO AGATE STREET, PROCEED ACROSS ANNAN ROAD, PROCEED INTO ONXY AVENUE, THEN TURN LEFT INTO CARLETONVILLE TAXI RANK, DROP OFF AND LOAD AND BACK THE SAME ROUTE
- 7.1.1.1 BEKKERSDAL MAIN TAXI RANK KHOMO-EA-HLABA (Origin), ELISBURG MINE TAXI RANK (Destination) -GPWRDMGWTS0537(1000141001GW00050386)FROM BEKKERSDAL MAIN RANK, LOAD, TURN LEFT INTO KHOMO-EA-HLABA STREET, PROCEED AND TURN LEFT INTO R28,TURN RIGHT INTO N12, PROCEED STRAIGHT UNTIL TURNING RIGHT INTO ROAD PASSING HILLSHAVEN, TURN LEFT INTO ROAD LEADING TO ELISBURG MINE TAXI RANK, DROP OFF AND LOAD AND RETURN BACK TO BEKKERSDAL PASS WESTONARIA
- 7.1.1.1 BEKKERSDAL MAIN TAXI RANK KHOMO-EA-HLABA (Origin), VENTERSPOST AND TOWNSHIP PICK UP POINT NEXT TO POST OFFICE (Destination) - GPWRDMGWTS0532(1000141001H100050387)FROM BEKKERSDAL MAIN RANK, LOAD, TURN LEFT INTO KHOMO-EA-HLABA STREET, PROCEED STRAIGHT AND PASS THE R28, TURN RIGHT INTO A ROAD LEADING TO VENTERSPOST, PROCEED AND DROP OFF AT STOP SIGN, TURN RIGHT INTO VENTERSPOST PRIVATE ROAD, PROCEED AND ENTER VENTERSPOST TOWNSHIP TEMPORARY TAXI RANK NEXT TO POST OFFICE, DROP OFF AND LOAD. RETURN BACK THE SAME ROUTE
- 7.1.1.1 BEKKERSDAL MAIN TAXI RANK KHOMO-EA-HLABA (Origin), LERATON HOSPITAL TAXI RANK (Destination) -GPWRDMGWTS0531(1000141001H910050388)FROM BEKKERSDAL MAIN RANK, LOAD, TURN LEFT INTO KHOMO-EA-HLABA STREET, TURN LEFT INTO PANYA-PANYA STREET, PROCEED TO THE NORTH WEST EXIT, TURN RIGHT INTO THE ROAD BETWEEN R28 & R558, THEN STRAIGHT AND TURN LEFT INTO R559. THEN STRAIGHT AND PASS A FOURWAY STOP, AND LEFT INTO LERATONG HOSPITAL MAIN TAXI RANK, DROP OFF AND LOAD. AND RETURN SAME ROUTE
- 7.1.1.1 BEKKERSDAL MAIN TAXI RANK KHOMO-EA-HLABA (Origin), COOKE 1, 2,3 & DOORNKOP MINE TAXI RANK (Destination) - GPWRDMGWTS0530(1000141001HA10050389)FROM BEKKERSDAL MAIN RANK, LOAD, TURN LEFT INTO KHOMO-EA-HLABA STREET, TURN LEFT INTO PANYA-PANYA STREET, THEN PROCEED TOWARDS THE NORTH-WEST, EXIT INTO THE ROAD BETWEEN R28 & R559, THEN TURN RIGHT INTO COOKE 2 MINE RANK, DROP OFF AND LOAD, PROCEED TO COOKE 3 MINE RANK, DROP OFF AND LOAD,PROCEED TO COOKE 1 MINE RANK, DROP OFF AND LOAD,RETURN BACK TO R559, PROCEED AND TURN LEFT INTO R558, PROCEED AND RETURN THE SAME ROUTE TO BEKKERSDAL
- 7.1.1.1 BEKKERSDAL MAIN TAXI RANK KHOMO-EA-HLABA (Origin), LENASIA & BARA MAIN TAXI RANK (STATRADE ROUTE MALL) (Destination) - GPWRDMGWTS0521(1000141001H200050390)FROM BEKKERSDAL MAIN RANK, RIGHT INTO KHOMO-EA-HLABA STREET, LOAD, THEN TURN LEFT INTO R28, THEN TURN LEFT INTO N12 LEADING TO JOHANNESBURG, THEN TURN RIGHT INTO R558 LEADING TO LENASIA, THEN TURN LEFT AND PROCEED OVER THE RAILWAY CROSSING, PROCEED TO MAIN RANK TRADE ROUTE MALL, DROP OFF, THEN BACK TO N12 LEADING TO JOHANNESBURG, THEN TURN LEFT INTO OLD POTCHEFSTROOM ROAD, STRAIGHT, PASS PROTEA GARDENS MALL, DROP OFF, PROCEED TO MOROKA POLICE STATION, DROP OFF ALONG THE ROAD, PROCEED TO PIMVILLE, DROP OFF, PROCEED TO BARAGWANATH TAXI RANK, DROP OFF AND LOAD AND RETURN THE SAME ROUTE.

- 7.1.1.1 BEKKERSDAL MAIN TAXI RANK KHOMO-EA-HLABA (Origin), WESTERN AREAS MINE MAIN TAXI RANK (Destination) - GPWRDMGWTS0517(1000141001GV00050391)FROM BEKKERSDAL MAIN RANK KHOMO-EA-HLABA STREET, LOAD,TURN LEFT INTO R28 PROCEED, PROCEED PAST SIMUNYE SETTLEMENT, PROCEED TO FOUR WAY STOP, DROP OFF AND LOAD THEN TURN LEFT INTO N12, THEN TURN RIGHT INTO A PRIVATE ROAD LEADING STRAIGHT TO WESTERN AREAS MINE TAXI RANK, DROP OFF AND LOAD AND RETURN THE SAME ROUTE
- 7.1.1.1 BEKKERSDAL MAIN TAXI RANK KHOMO-EA-HLABA (Origin), WESTONARIA MAIN TAXI RANK (EDWARD STREET) (Destination) - GPWRDMGWTS0505(1000141001GU00050392)FROM BEKKERSDAL MAIN TAXI RANK, LOAD, TURN RIGHT INTO KHOMO-EA-HLABA STREET, PROCEED AND TURN LEFT INTO R28, PROCEED AND TURN RIGHT INTO VAN DER BEIJL STREET. DROP OFF AND PICK UP, PROCEED TO GRINAKER, DROP OFF AND PICK UP, THEN TURN LEFT TO RAILWAY CROSSING, THEN TURN RIGHT INTO INDUSTRIAL AREA INTO DARFCALL STREET, PROCEED AND TURN LEFT INTO EDWARD AVENUE, PROCEED AND TURN RIGHT INTO THE WESTONARIA EDWARD STREET TAXI RANK. DROP OFF AND LOAD.

RETURN THE SAM EROUTE

ALTERNATIVELY: FROM R28, DROP OFF AT REAKAGA ROAD, PROCEED AND TURN BACK INTO EDWARD STREET, PROCEED ON EDWARD AND DROP OFF ALONG THE ROAD, PROCEED UNTIL YOU EBTER THE WESTONARION EDWARD STREET TAXI RANK

RETURN: TURN RIGHT INTO FORBES STREET, TURN LEFT INTO BOTHA STREET, TURN RIGHT INTO EDWARD STREET, AND PROCEED THROUGH THE SAME ROUTE TO BEKKERSDAL MAIN TAXI RANK.

- 7.1.1.1 BEKKERSDAL MAIN TAXI RANK KHOMO-EA-HLABA (Origin), CARLETONVILLE MAIN TAXI RANK (Destination) -GPWRDMGWTS0529(10001410000M10050393)FROM BEKKERSDAL TAXI RANK ON KHOMO-EA-HLABA STREET, LOAD, TURN LEFT INTO R28, PROCEED PAST SIMUNYE SETTLEMENT UNTIL FOURWAY STOP (JOHANNESBURG-POTCHEFSTROOM). TURN RIGHT INTO N12 WEST, PROCEED AND TURN RIGHT INTO R501, PROCEED TO COROBRICK, DROP OFF, PROCEED TO EAST-DRIEFONTEIN ROAD, DROP OFF, PROCEED TO WEST-DRIEFONTEIN ROAD, DROP OFF, PROCEED TO FOURWAY STOP, TURN RIGHT INTO AGNEW ROAD, PROCEED OVER RAILWAY LINE INTO AGATE STREET, PROCEED PASS ANNAN ROAD, THEN TURN INTO ONXY AVENUE, AND THEN TURN LEFT INTO CARLETONVILLE TAXI RANK, DROP OFF AND LOAD AND BACK THE SAME ROUTE
- 7.1.1.1 BEKKERSDAL MAIN TAXI RANK KHOMO-EA-HLABA (Origin), JOHANNESBURG WANDERES MAIN RANK (Destination) - GPWRDMGWTS0524(1000141001H600050394)FROM BEKKERSDAL TAXI RANK, LOAD, PROCEED INTO KHOMO-EA-HLABA STREET, PROCEED PASS BEKKERSDAL WEST CLINIC UNTIL STOP SIGN, TURN RIGHT INTO R28. AT THE FOUR-WAY STOP, TURN LEFT INTO N12, PROCEED PASS ZUURBEKOM GARAGE, DROP OFF AND PICK UP, PROCEED TO LENZ N12 ROBOT, DROP OFF ALONG THE ROAD, PROCEED PASS THE SOWETO TURN-OFF, PROCEED ON N12, TURN LEFT INTO M2 EAST AND THEN TURN INTO RISSIK STREET. TURN RIGHT INTO BREE STREET AND THEN TURN LEFT INTO WANDERERS STREET, PROCEED AND ENTER WANDERES TAXI RANK. DROP OFF AND LOAD AND BACK THE SAME ROUTE.
- 7.1.1.2 BEKKERSDAL MAIN TAXI RANK KHOMO-EA-HLABA (Origin), MACHAENENG TAXI RANK (Destination) -GPWRDMGWTS0547(1000141001H800050395)FROM BEKKERSDAL TAXI RANK, LOAD, TURN LEFT INTO KHOMO-EA-HLABA STREET, PROCEED AND TURN LEFT INTO R28 TO VEREENIGING, PROCEED AND PASS THE JHB-POTCH FOUR-WAY STOP. PROCEED ON R28 AND TURN LEFT INTO GOLDEN HIGHWAY, AND TURN RIGHT INTO EVATON. COLLECT HAWKERS FROM THE FOLLOWING ADDRESS – 293 AVENDAL RD, 276 BATES ROAD, 293 WEST ROAD, 380 AVONDAL ROAD, 277 AVONDAL RD BACK THE SAME ROUTE
- 7.1.1.2 WESTONARIA MAIN TAXI RANK (FORGES STREET) (Origin), RANDFONTEIN STATION MAIN TAXI RANK (Destination) - GPWRDMGWTS0501(1001GT1001G110050397)FROM WESTONARIA FORBES STREET MAIN TAXI RANK, LOAD, PROCEED INTO FORBES STREET, PROCEED INTO BOTHA STREET, PROCEED TO EDWARD STREET, PROCEED INTO R28, DROP-OFF AND LOAD NEXT TO SEGAETSHO ROAD, PROCEED TO NGQONYELA STREET, DROP -OFF AND PICK UP, PROCEED TO FOUR WAYS STOP, DROP OFF, PROCEED TO RANDFONTEIN MAIN REEF ROAD AND THEN TURN LEFT INTO TWEEDE STREET, TURN RIGHT INTO VILLAGE STREET, DROP OFF, PROCEED TO SUTHERLAND STREET, TURN RIGHT INTO RANDFONTEIN STATION MAIN TAXI RANK, DROP OFF AND LOAD. RETURN THE SAME ROUTE
- 7.1.1.2 BEKKERSDAL MAIN TAXI RANK KHOMO-EA-HLABA (Origin), RANDFONTEIN STATION MAIN TAXI RANK (Destination) - GPWRDMGWTS0525(1000141001G110050398)FROM KHOMO-EA-HLABA STREET, LOAD, TURN RIGHT INTO R28 TO RANDFONTEIN, PROCEED TO PELZVALLEY ROAD, DROP OFF AND PICK UP ALONG THE ROAD, PROCEED TO SEGAETSHO ROAD, DROP OFF AND PICK UP, PROCEED TO NGQONYELA STREET, DROP

OFF AND PICK UP, PROCEED TO FOUR WAY STOP, DROP OFF, PROCEED TO RANDFONTEIN MAIN REEF ROAD, TURN LEFT INTO TWEEDE STREET, AND TURN RIGHT INTO VILLAGE STREET, DROP OFF, PROCEED TO SUTHERLAND STREET, TURN LEFT AND ENTER RANDFONTEIN STATION MAIN TAXI RANK, DROP OFF AND LOAD AND RETURN SAME ROUTE.

- 7.1.1.2 WESTONARIA MAIN TAXI RANK (DAVIES STREET) (Origin), LEEUDOORN MINE TAXI RANK (Destination) -GPWRDMGWTS0512(1000VO1001GY00050399)FROM WESTONARIA DAVIES STREET MAIN RANK, LOAD, TURN LEFT INTO PRESIDENT STEIN STREET, PROCEED AND TURN RIGHT INTO VAN BIEBEEK STREET, TURN RIGHT INTO JAN BLIGNAUT ROAD, PROCEED AND JOIN N12 LEADING TO POTCEFSTROOM, THEN TURN LEFT INTO A PRIVATE ROAD, DROP OFF AND LOAD, PROCEED PASS GLENHARVIE, THEN TURN RIGHT INTO A PRIVATE ROAD LEADING TO LEEUDORN MINE TAXI RANK, DROP OFF AND LOAD AND RETURN THE SAME ROUTE
- 7.1.1.2 WESTONARIA MAIN TAXI RANK (DAVIES STREET) (Origin), POORTJIE MAIN TAXI RANK (Destination) -GPWRDMGWTS0515(1000VO1001H000050400)FROM WESTONARIA DAVIES STREET RANK, LOAD, PROCEED INTO PRESIDENT STREET, PROCEED INTO NEPTUNUS STREET, THEN TURN RIGHT INTO R28, PROCEED PASS FOUR WAY STOP, ALONG R28 DROP OFF, PROCEED TO ENGEN GARAGE DROP OFF AND PICK UP, PROCEED TO JACHFONTEIN, DROP OFF AND PICK UP, PROCEED AND TURN LEFT INTO A ROAD LEADING TO POORTJIE MAIN RANK, DROP OFF AND LOAD AND RETURN THE SAME ROUTE
- 7.1.1.2 BEKKERSDAL MAIN TAXI RANK KHOMO-EA-HLABA (Origin), WESTERN AREAS MINE MAIN TAXI RANK (Destination) - GPWRDMGWTS0538(1000VO1001GV00050401)FROM BEKKERSDAL MAIN TAXI RANK, LOAD, TURN LEFT INTO KHOMO-EA-HLABA STREET, TURN LEFT INTO R28, PROCEED PAST SIMUNYE SETTLEMENT, TURN LEFT INTO N12, THEN TURN RIGHT INTO PRIVATE ROAD LEADING TO WESTERN AREAS MINE TAXI RANK, DROP OFF AND LOAD. AND RETURN THE SAME ROUTE
- 7.1.1.2 WESTONARIA MAIN TAXI RANK (DAVIES STREET) (Origin), ELISBURG MINE TAXI RANK (Destination) -GPWRDMGWTS0509(1000VO1001GW00050402)FROM WESTONARIA DAVIES STREET RANK, LOAD, PROCEED INTO PRESIDENT STREET, PROCEED INTO VAN RIEBEECK STREET, PROCEED INTO NEPTUNUS STREET, THEN TURN RIGHT INTO R28, PROCEED PASS FOUR WAY STOP, DROP OFF AND PICK UP ALONG R28, PROCEED INTO R28 ROAD LEADING TO VEREENIGING, THEN TURN RIGHT INTO A PRIVATE ROAD PASSING HILLSHAVEN, DROP OFF AND PICK UP, THEN PROCEED INTO D1520 ROAD, TURN LEFT INTO A PRIVATE ROAD LEADING TO ELISBURG MINE TAXI RANK. DROP OFF AND LOAD AND RETURN THE SAME ROUTE.
- 7.1.1.2 WESTONARIA MAIN TAXI RANK (DAVIES STREET) (Origin), LENASIA & BARA STATION MAIN TAXI RANK (TRADE ROUTE MALL) (Destination) GPWRDMGWTS0522(1000VO1001H300050403)FROM WESTONARIA DAVIES STREET RANK, LOAD, PROCEED INTO PRESIDENT STREET, PROCEED INTO VAN RIEBEECK STREET, PROCEED INTO NEPUTUNUS STREET, TURN RIGHT INTO R28, THEN LEFT INTO N12, PROCEED TO ZUURBEKOM GARAGE, DROP OFF AND LOAD, PROCEED INTO R558, LEADING TO LENASIA, PROCEED OVER THE RAILWAY CROSSING, PROCEED TO TRADE ROUTE MALL MAIN RANK, DROP OFF BACK, RETURN BACK TO N12 LEADING TO JOHANNESBURG, THEN TURN LEFT INTO OLD POTCHEFSTROOM ROAD, PROCEED TO PROTEA GARDEN MALL, DROP OFF, PROCEED TO MOROKA POLICE STATION, DROP OFF ALONG THE ROAD, PROCEED TO PIMVILLE, DROP OFF ALONG THE ROAD , PROCEED TO BARAGWANATH TAXI RANK, DROP OFF AND LOAD. AND RETURN THE SAME ROUTE

7.1.1.2 WESTONARIA MAIN TAXI RANK (DAVIES STREET) (Origin), KLOOF MINE TAXI RANK (Destination) -GPWRDMGWTS0510(1000VO1001GX00050404)FROM WESTONARIA DAVIES STREET TAXI RANK, LOAD, TURN LEFT INTO PRESIDENT STYN STREET, TURN RIGHT INTO VAN RIEBEECK STREET, TURN RIGHT INTO JAN BLIGNAUT STREET, THEN TURN RIGHT INTO N12 LEADING TO POTCHEFSTROOM, THEN TURN LEFT INTO A PRIVATE ROAD, DROP OFF AND PICK UP, TURN LEFT INTO BURNSKLOOF DRIVE, DROP OFF NEXT TO TOTAL GARAGE, PROCEED AND TURN LEFT INTO WATERKLOOF STREET, PROCEED PASS FOURWAY STOP, TURN RIGHT INTO BLOMSKLOOF DRIVE, PROCEED AND DROP OFF AND PICK UP AT SPAR, PROCEED AND TURN RIGHT INTO DE VILLIERSKLOOF STREET, DROP OFF, PROCEED AND TURN LEFT INTO PROTEA AVENUE, DROP OFF, TURN BACK AT PINE STREET AND RETURN ALONG PROTEA AVENUE, TURN LEFT INTO GLENHARVIE ROAD, PROCEED PASS KLOOF MINE MAIN OFFICES, PROCEED AND TURN LEFT NEXT TO THE KLOOF OLD POST OFFICES, PROCEED AND TURN RIGHT INTO THE MINE MAIN GATE, PROCEED INTO THE MINE TAXI RANK, DROP OFF AND LOAD.RETURN THE SAME ROUTE

7.1.1.2 WESTONARIA MAIN TAXI RANK (EDWARD STREET) (Origin), COOKE 3 MINE TAXI RANK (Destination) -GPWRDMGWTS0527(1001GU1001HB10050405)FROM WESTONARIA EDWARD STREET MAIN TAXI RANK, LOAD, TURN RIGHT FORBES STREET, PROCEED AND TURN LEFT INTO VAN REEBIEK STREET, TURN LEFT INTO NEPTUNUS STREET, TURN RIGHT INTO R28, TURN LEFT INTO N12, PROCEED PASS SIMUNYE EXT 4, TURN

LEFT INTO COOK SECTION PRIVATE RD, PROCEED ACROSS RAILWAY LINE, PROCEED AND ENTER COOK 3 MINE TAXI RANK, DROP OFF AND LOAD. RETURN THE SAME ROUTE

- 7.1.1.3 WESTONARIA MAIN TAXI RANK (DAVIES STREET) (Origin), VENTERSPOST AND TOWNSHIP PICK UP POINT NEXT TO POST OFFICE (Destination) - GPWRDMGWTS0520(1001GU1001H100050406)FROM WESTONARIA FORBES RANK, LOAD, TURN LEFT INTO FORBES STREET, THEN LEFT INTO CONDRINGTON STREET, THEN RIGHT OVER THE RAILWAY CROSSING, PROCEED AND TURN LEFT INTO VANDERBIJL STREET, PROCEED STRAIGHT TO VENTERPOST MINE, DROP OFF AND LOAD, THEN PROCEED TO VENTERPOST TOWNSHIP, DROP OFF AND LOAD. AND RETURN THE SAME ROUTE.
- 7.1.1.3 WESTONARIA MAIN TAXI RANK (DAVIES STREET) (Origin), RANDFONTEIN STATION MAIN TAXI RANK (Destination) - GPWRDMGWTS0526(1001GT1001G110050407)FROM FORBES STREET TAXI RANK, LOAD, PROCEED INTO FORBES STREET, PROCEED INTO BOTHA STREET, PROCEED UP TO EDWARDS STREET, TURN RIGHT INTO R28, PROCEED TO PEZVALLEY ROAD, DROP OFF, PROCEED TO SEGAETSHO ROAD DROP OFF, PROCEED TO NGQONYELA STREET, DROP OFF, PROCEED TO FOUR-WAY STOP, DROP OFF, PROCEED TO MAIN REEF ROAD IN RANDFONTEIN, TURN LEFT INTO TWEEDE STREET, TURN RIGHT INTO VILLAGE STREET, DROP OFF, PROCEED TO SUTHERLAND STREET, TURN LEFT INTO RANDFONTEIN STATION TAXI RANK, DROP OFF AND LOAD AND RETURN THE SAME ROUTE.
- 7.1.1.3 BEKKERSDAL MAIN TAXI RANK KHOMO-EA-HLABA (Origin), LEEUDOORN MINE TAXI RANK (Destination) -GPWRDMGWTS0511(1001H51001GY00051613)FROM BEKKERSDAL MAIN TAXI RANK, LOAD, TURN RIGHT INTO KHOMO-EA-HLABA STREET, PROCEED TO R28 ROAD, TURN LEFT INTO R28, THEN TURN RIGHT INTO N12, LEADING TO POTCHEFSTROOM, THEN TURN LEFT INTO A PRIVATE ROAD, DROP OFF AND LOAD, PROCEED PASS GLENHARVIE, THEN TURN RIGHT INTO A PRIVATE ROAD LEADING TO LEEUDORN MINE TAXI RANK DROP OFF AND LOAD AND RETURN THE SAME ROUTE.
- 7.1.1.3 WESTONARIA MAIN TAXI RANK (DAVIES STREET) (Origin), LIBANON MINE TAXI RANK (Destination) -GPWRDMGWTS0514(1000VO1001GZ00051614)FROM WESTONARIA DAVIES STREET TAXI RANK, LOAD, TURN LEFT INTO PRESIDENT STYN STREET, TURN RIGHT INTO BOTHA STREET WHICH JOINS BRIDGES STREET, THEN PROCEED STRAIGHT TO LIBANON MINE TAXI RANK. DROP OFF AND LOAD. AND RETURN THE SAME ROUTE
- 7.1.1.3 WESTONARIA MAIN TAXI RANK (DAVIES STREET) (Origin), CARLETONVILLE MAIN TAXI RANK (Destination) -GPWRDMGWTS0528(1000VO10000M10051617)FROM DAVIES STREET TAXI RANK, LOAD, PROCEED INTO ALLEN STREET, TURN RIGHT INTO BOTHA STREET, TURN LEFT INTO LIBANON GOLD MINE PRIVATE ROAD, THEN TURN RIGHT INTO N12 (JOHANNESBURG-POTCHEFSTROOM ROAD), THEN TURN RIGHT INTO R501, PROCEED PASS COROBRICK, DROP OFF, PROCEED TO EAST-DRIEFONTEIN ROAD, DROP OFF, PROCEED TO WEST-DRIEFONTEIN ROAD, DROP OFF, PROCEED TO FOUR WAY STOP, TURN INTO AGNEW STREET, PROCEED OVER RAILWAY LINE INTO AGATE STREET,PROCEED PASS ANNAN ROAD, THEN TURN INTO ONYX AVENUE, THEN TURN LEFT INTO CARLETONVILLE TAXI RANK, DROP OFF AND LOAD. AND BACK SAME ROUTE.

Association

5) 1 x 15 (Seating)

3) 1029 ARIES STREET, TOEKOMSRUS,

Gazette Number: GPGWR147 (15 Jun 2015)

RANDFONTEIN, 1765 Randfontein Toekomsrus Taxi

- 1) AOGPGP0116779 2) FS Stevens 5402065063086 3
- 4) not available New OL
- 6)
- 7.1.) Proposed List of Routes
- 7.1.1.) Minibus taxi-type service
- 7.1.1.1. RANDFONTEIN STATION MAIN TAXI RANK (Origin), CARLETONVILLE MAIN TAXI RANK (Destination) -GPWRDMRTTA1711(1001G110000M10051214)FROM RANDFONTEIN STATION MAIN TAXI RANK, LOAD, TURN RIGHT INTO STATION STREET, TURN LEFT INTO SUTHERLAND STREET, TURN RIGHT INTO FEDLER STREET, PROCEED AND TURN RIGHT INTO MERCEDES ROAD, PROCEED AND TURN RIGHT INTO R559, PROCEED PASS FINSBURY, PROCEED PASS HIGHWAY SPAR, PROCEED PASS VLEIKOP, PROCEED AND TURN RIGHT INTO R501, PROCEED PASS BLYBANK, PROCEED AND JOIN RAILWAY STREET, PROCEED AND TURN LEFT INTO ANNAN ROAD, PROCEED AND TURN RIGHT AT FOURWAY STOP INTO ONYX DRIVE, TURN LEFT INTO CARLTONVILLE MAIN TAXI RANK, DROP OFF AND LOAD. RETURN USING SAME ROUTE
- 7.1.1.2. TOEKOMSRUS TEMPORARY ALLOCATED TAXI RANK (DIAMANT STREET) (Origin), DEVLAND INDUSTRIAL AREA @ METRO SHOPPING MALL (Destination) - GPWRDMRTTA1707(1001HQ1001HR00051212)FROM TOEKOMSRUS TEMPORARY ALLOCATED TAXI RANK AT DIAMONT STREET, LOAD, TURN LEFT INTO GOLD STREET, PROCEED AND TURN LEFT INTO R559, TURN RIGHT INTO R558, TURN LEFT INTO N12, PROCEED ONTO MAIN ROAD, DROP OFF, TURN LEFT INTO GOLDEN HIGHWAY, TURN LEFT INTO THE DEVLAND INDUSTRIAL AREA AT METRO SHOPPING CENTER, DROP OFF AND LOAD. RETURN USING SAME ROUTE
- 7.1.1.3. RANDFONTEIN STATION MAIN TAXI RANK (Origin), LERATON HOSPITAL TAXI RANK (Destination) -GPWRDMRTTA1706(1001G11001G500051210)FROM RANDFONTEIN STATION MAIN TAXI RANK, LOAD, TURN LEFT INTO RAILWAY STREET, PROCEED AND TURN LEFT INTO MAIN REEF ROAD. PROCEED AND TURN RIGHT INTO OLD MAIN REEF, PROCEED TO AZAADVILLE, DROP OFF AND LOAD, PROCEED PASS POWER STATION, DROP OFF AND LOAD AT KAGISO MALL, PROCEED, PROCEED UNTILL T-JUNCTION, TURN RIGHT INTO GEBA ROAD, PROCEED TO THE ROBOTS, DROP OFF AND LOAD, TURN LEFT INTO MAIN REEF ROAD. PROCEED AND TURN LEFT INTO ADCOCK ROAD, PROCEED AND TURN LEFT INTO LERATONG HOSPITAL MAIN TAXI RANK, DROP OFF AND LOAD SACK THE SAME ROUTE
- 7.1.1.4. MOHLAKENG MAIN TAXI RANK (@ Four Square shopping complex) (Origin), HARMONY GOLD MINE TAXI RANK (Destination) GPWRDMRTTA1705(1001FZ135GO000051209)FROM MOHLAKENG MAIN TAXI RANK AT FOURSQUARE SHOPPING MALL, LOAD, TURN RIGHT INTO RALERATO STREET. PROCEED PASS MUNICIPALITY OFFICES, PROCEED AND EXIT MOHLAKENG TOWNSHIP, TURN RIGHT INTO ZUURBEKOM ROAD, PROCEED PASS TOEKOMSRUS, PROCEED PASS MOHLAKENG EXTENSION SEVEN, PROCEED AND TURN RIGHT INTO COOKE 1 MINE TAXI RANK, DROP OFF AND LOAD, AND TURN BACK TO ZUURBEKOM ROAD, TURN RIGHT INTO ZUURBEKOM ROAD, PROCEED AND TURN RIGHT INTO ZUURBEKOM ROAD, PROCEED AND TURN RIGHT INTO ZUURBEKOM ROAD, PROCEED AND TURN RIGHT INTO COOKE 2 MINE TAXI RANK, DROP OFF AND LOAD, AND TURN BACK TO ZUURBEKOM ROAD, PROCEED AND TURN RIGHT INTO COOKE 2 MINE TAXI RANK, DROP OFF AND LOAD, PROCEED TO COOKE 3 MINE TAXI RANK, DROP OFF AND LOAD, PROCEED TO COOKE 3 MINE TAXI RANK, DROP OFF AND LOAD, PROCEED TO COOKE 3 MINE TAXI RANK, DROP OFF AND LOAD, PROCEED TO COOKE 3 MINE TAXI RANK, DROP OFF AND LOAD, PROCEED TO COOKE 3 MINE TAXI RANK, DROP OFF AND LOAD, PROCEED TO COOKE 3 MINE TAXI RANK, DROP OFF AND LOAD, PROCEED TO COOKE 3 MINE TAXI RANK, DROP OFF AND LOAD, PROCEED TO COOKE 3 MINE TAXI RANK, DROP OFF AND LOAD, PROCEED TO COOKE 3 MINE TAXI RANK, DROP OFF AND LOAD, PROCEED TO COOKE 3 MINE TAXI RANK, DROP OFF AND LOAD, PROCEED TO COOKE 3 MINE TAXI RANK, DROP OFF AND LOAD, PROCEED TO COOKE 3 MINE TAXI RANK, DROP OFF AND LOAD, PROCEED TO COOKE 3 MINE TAXI RANK, DROP OFF AND LOAD, PROCEED TO COOKE 3 MINE TAXI RANK, DROP OFF AND LOAD.
- 7.1.1.5. TOEKOMSRUS TEMPORARY ALLOCATED TAXI RANK (DIAMANT STREET) (Origin), RANDFONTEIN STATION MAIN TAXI RANK (VIA AUREUS INDUSTRIAL AREA) (Destination) -GPWRDMRTTA1702(1001HQ1001GB00051207)FROM TOEKOMSRUS DIAMANT STREET TAXI RANK, LOAD, TURN RIGHT INTO RETIEF STREET, PROCEED INTO AUREUS INDUSTRIAL AREA ON VOLVO STREET. PROCEED TO CHRYSLER STREET, TURN RIGHT INTO FIAT STREET, TURN LEFT INTO HONDA STREET TURN RIGHT INTO FEDLER STREET, AND TURN LEFT INTO SECOND STREET, TURN RIGHT INTO RAILWAY STREET AND ENTER RANDFONTEIN STATION TAXI RANK, DROP OFF AND LOAD.

RETURN:

PROCEED INTO STATION STREET, TURN RIGHT INTO SEVENTH STREET, PROCEED TO VILLAGE SQUARE, TURN RIGHT INTO PARK STREET, TURN LEFT INTO FEDLER STREET, TURN RIGHT INTO MAIN REEF ROAD, TURN LEFT INTO RETIEF STREET, TURN LEFT INTO TOEKOMSRUS DIAMANT STREET TAXI RANK, DROP OFF AND LOAD.

7.1.1.6. TOEKOMSRUS TEMPORARY ALLOCATED TAXI RANK (DIAMANT STREET) (Origin), KRUGERSDORP TEMPORARY ALLOCATED TAXI RANK (COMMISSIONER STREET) (Destination) -GPWRDMRTTA1703(1001HQ1001HS10050574)FROM TOEKOMSRUS DIAMANT STREET TAXI RANK, LOAD, TURN RIGHT INTO RETIEF STREET, TURN RIGHT INTO MAIN REEF ROAD, PROCEED ONTO THE R28, TURN LEFT

INTO MILLS STREET, PROCEED AND TURN LEFT INTO KRUGER STREET, DROP OFF, PROCEED ACROSS LUIPAARD STREET. DROP OFF, PROCEED ACROSS OCKER STREET, DROP OFF, PROCEED AND TURN RIGHT INTO KRUGERSDORP COMMISSIONER STREET TEMPORARY ALLOCATED TAXI RANK, DROP OFF AND LOAD. AND RETURN SAME ROUTE.

7.1.1.7. TOEKOMSRUS TEMPORARY ALLOCATED TAXI RANK (DIAMANT STREET) (Origin), RANDFONTEIN STATION MAIN TAXI RANK (Destination) - GPWRDMRTTA1701(1001HQ1001G100050572)FROM TOEKOMSRUS DIAMANT STREET TAXI RANK, LOAD, TURN RIGHT INTO RETIEF SRTEET, TURN RIGHT INTO MAIN REEF ROAD, TURN LEFT INTO SECOND STREET, TURN RIGHT INTO VILLAGE STREET, DROP OFF, PROCEED AND TURN LEFT INTO SUTHERLAND AVENUE, DROP OFF AT STUBB STREET, TURN LEFT INTO RAILWAY STREET, ENTER INTO THE RANDFONTEIN STATION MAIN TAXI RANK, DROP OFF AND LOAD. RETURN. AS FOLLOWS: ENTER RAILWAY STREET, TURN LEFT INTO SECOND STREET, TURN RIGHT INTO FEDLER STREET, TURN LEFT INTO FIRST STREET, TURN RIGHT INTO MAIN REEF ROAD, TURN LEFT INTO RETIEF STREET, TURN LEFT INTO TOEKOMSRUS DIAMANT STREET TAXI RANK.

ALTERNATE ROUTE: FROM DAIMANT STREET, TURN RIGHT INTO RETIEF STREET, PROCEED INTO MAIN REEF ROAD, TURN RIGHT AND PROCEED TO CBD VILLAGE STREET TAXI RANK, DROP OFF AND LOAD. RETURN THE SAME ROUTE

- 1) AOGPGP0116923 2) S.M PHAKATHI 6104215339080 9
- 3) 8427 ZONE 6, DIEPKLOOF, SOWETO, 1864 BARA CITY TAXI OWNERS ASSOCIATION

4) not available New OL

5) 1 x 15 (Seating) Gazette Number: GPGWR147 (15 Jun 2015)

- 6)
- 7.1.) Proposed List of Routes
- 7.1.1.) Minibus taxi-type service
- 7.1.1.1. BARAGWANATH MAIN TAXI RANK (JOHANNESBURG) (Origin), THOKOZA HOSPITAL TAXI RANK (Destination) -GPCOJ(BCTOA)0601(1001GE1001YN10056443) FROM BARAGWANATH TAXI RANK, LOAD, TURN LEFT INTO OLD POTCHEFSTROOM ROAD, TURN LEFT INTO N1 PROCEED AND JOIN N12, PROCEED ON N12 AND TURN LEFT INTO SOUTHERN BYPASS ONRAMP, TURN LEFT INTO SYBRAND VAN NIEKERK ON RAMP ONTO R59, PROCEED ON R59 AND TURN LEFT INTO SWARTKOPPIES ROAD (554), TURN RIGHT INTO POTGIETER STREET, PROCEDE INTO BOSWORTH STREET, PROCEED INTO KUMALO STREET, TURN LEFT INTO FEREMA STREET, PROCEED INTO THOKOZA HOSPITAL TAXI RANK.

RETURN USING SAME ROUTE

7.1.1.2. SOUTHGATE SHOPPING CENTER TAXI RANK (Origin), DIEPKLOOF TAXI RANK (Destination) -GPCOJ(BCTOA)0612.A1 (1001GE1001YM00056462) FROM SOUTHGATE MALL TAXI RANK, LOAD, TURN LEFT INTO SOUTHGATE ROAD, TURN RIGHT INTO AERODROME ROAD, TURN LEFT INTO RAND SHOW ROAD, PROCEED INTO BEN NAUDE STREET, TURN RIGHT INTO MARTHINUS SMUTS DRIVE, TURN LEFT INTO EBEN CUYLER DRIVE, TURN LEFT INTO IMMINK DRIVE, TURN LEFT INTO BEN NAUDE STREET, PROCEED DIEPKLOOF TAXI RANK (CNR BEN NAUDE AND MERTHINUS

RETURN USING SAME ROUTE

SMUTS DRIVE), DROP OFF AND LOAD

7.1.1.3. DIEPKLOOF TAXI RANK (Origin), JOHANNESBURG JACK MINCER TAXI RANK (Destination) -GPCOJ(BCTOA)0613(1001GE1000FH00056464)FROM DIEPKLOOF EXTENSION TAXI RANK, LOAD, PROCEED INTO BEN NAUDE STREET, PROCEED INTO RAND SHOW ROAD, TURN LEFT INTO NASREC ROAD, TURN LEFT INTO BOOYSENS RESERVE ROAD, PROCEED INTO FIFTH STREET, PROCEED AND TURN LEFT INTO MENTZ STREET, TURN RIGHT INTO OPHIR-BOOYSENS ROAD, TURN LEFT INTO OPHIR ROAD, PROCEED INTO KIMBERLEY-BOOYSEN ROAD, PROCEED INTO EARP STREET, PROCEED INTO WEBBER STREET, PROCEED INTO WESTEX STREET, TURN RIGHT INTO TRUMP STREET, TURN LEFT INTO NTEMI PILISO STREET, TURN RIGHT INTO BREE STREET, TURN LEFT INTO TWIST STREET, PROCEED AND ENTER JHB NOORD STREET TAXI RANK

(JACK MINCER TAXI RANK), DROP OFF AND LOAD.

RETURN:

FROM JOHANNESBURG JACK MINCER TAXI RANK, LOAD, TURN LEFT INTO WOLMARANS STREET, PROCEED INTO VILJOEN STREET, PROCEED INTO SMIT STREET, TURN RIGHT INTO M1 SOUTH, PROCCED INTO N12 FREEWAY, PROCEED AND TURN RIGHT INTO GOLDEN HIGHWAY, TURN RIGHT INTO ADCOCK INGRAM ROAD, TURN LEFT INTO NASREC ROAD, TURN LEFT INTO RAND SHOW ROAD, PROCEED INTO BEN NAUDE STREET, PROCCED AND ENTER DIEPKLOOF EXTENSION TAXI RANK (CNR BEN NAUDE AND MARTHUNUS SMUTS DRIVE), DROP OFF AND LOAD.

7.1.1.4. DIEPKLOOF TAXI RANK (Origin), JOHANNESBURG JACK MINCER TAXI RANK (Destination) -GPCOJ(BCTOA)0613.A1(1001GE1000FH00056466)FROM DIEPKLOOF EXTENSION TAXI RANK, LOAD, PROCEED INTO MARTHINUS SMUTS DRIVE, TURN RIGHT INTO SMAEL STREET, TURN LEFT INTO ZIWAYO STREET, TURN LEFT INTO OLD POTCHEFSTROOM ROAD, TURN LEFT INTO N1 ONRAMP, PROCEED INTO N12, PROCEED INTO M1 NORTH, PROCEED INTO BOOYSENS OFFRAMP, PROCEED INTO BOOYSENS ROAD, PROCEED INTO SAUER STREET, TURN RIGHT INTO BREE STREET, TURN LEFT INTO TWIST STREET, PROCEED AND ENTER JHB NOORD STREET TAXI RANK

(JACK MINCER TAXI RANK), DROP OFF AND LOAD.

RETURN:

FROM JOHANNESBURG JACK MINCER TAXI RANK, LOAD, TURN RIGHT INTO DE VILLIERS STREET, TURN RIGHT INTO CLAIM STREET, PROCEED INTO MOOI STREET, TURN RIGHT INTO JEPPE STREET, TURN LEFT INTO SIMMONDS STREET, TURN RIGHT INTO WEBBER STREET, TURN LEFT INTO BOOYSENS ROAD, TURN LEFT INTO KLIRIVIER ROAD, TURN LEFT INTO WEBB STREET, PROCEED INTO ALAMEIN STREET, PROCEED INTO NORTHWAY PARK ROAD, TURN LEFT INTO DORADO AVENUE, PROCEED INTO ALAMEIN STREET, PROCEET, TURN LEFT INTO SHAKESPEARE AVENUE, TURN RIGHT INTO RIFLE RANGE ROAD, TURN RIGHT INTO NASREC ROAD, TURN LEFT INTO RAND SHOW ROAD, PROCEED INTO BEN NAUDE STREET, PROCEED ANTER DIEPKLOOF EXTENSION TAXI RANK (CNR BEN NAUDE AND MARTHUNUS SMUTS DRIVE), DROP OFF AND LOAD.

7.1.1.5. BARAGWANATH MAIN TAXI RANK (JOHANNESBURG) (Origin), ALBERTON PICK 'N PAY SHOPPING CENTRE

(Destination) - GPCOJ(BCTOA)0614(1001GE1001YR10056468)FROM BARAGWANANTH TAXI RANK, LOAD, TURN LEFT INTO OLD POTCHEFSTROOM ROAD, TURN LEFT INTO N1 ONRAMP, PROCEED INTO N12, PROCEED AND TURN LEFT INTO VOORTREKKER ROAD, TURN LEFT INTO SAINT AUSTELL STREET, PROCEED INTO RING EAST ROAD, TURN LEFT INTO VOORTREKKER ROAD, PROCEED INTO HEIDELBERG ROAD, TURN RIGHT INTO ASCOT ROAD, PROCEED TO ALBERTON PICK N' PAY, DROP OFF AND LOAD.

RETURN USING SAME ROUTE

7.1.1.6. BARAGWANATH MAIN TAXI RANK (JOHANNESBURG) (Origin), ALBERTON PICK 'N PAY SHOPPING CENTRE (Destination) - GPCOJ(BCTOA)0614.A1(1000851001YR10056469) FROM BARAGWANANTH TAXI RANK, LOAD, TURN LEFT INTO OLD POTCHEFSTROOM ROAD, TURN LEFT INTO N1 ONRAMP, PROCEED INTO N12, PROCEED AND TURN LEFT INTO R59, PROCEED AND TURN RIGHT INTO SOUTH RAND ROAD, TURN RIGHT INTO HEIDELBERG ROAD, PROCEED AND TURN LEFT INTO VOORTREKKER ROAD, TURN LEFT INTO SAINT AUSTELL STREET, PROCEE INTO RING EAST ROAD, TURN LEFT INTO VOORTREKKER ROAD, PROCEED INTO HEIDELBERG ROAD, TURN RIGHT INTO ASCOT ROAD, PROCEED TO ALBERTON PICK N' PAY, DROP OFF AND LOAD

RETURN USING SAME ROUTE

7.1.1.7. Orlando East (Diepkloof / Meadowlands) (Origin), JOHANNESBURG JACK MINCER TAXI RANK (Destination) -GPCOJ(BCTOA)0615(1001GE1001YI00056470)FROM ORLANDO EAST WHITE CHURCH TAXI RANK, LOAD, PROCEED INTO SOFASONKE STREET, PROCEED INTO MASUPHA STREET, TURN LEFT INTO MASAKA STREET, PROCEED AND TURN RIGHT INTO SOFASONKE STREET, TURN RIGHT INTO SENAOANE STREET, PROCEED INTO NKOM'IYAHLABA STREET, TURN LEFT INTO SENAOANE STREET, TURN LEFT INTO MOSHOESHOE STREET, TURN RIGHT INTO SOWETO HIGHWAY, PROCEED INTO OPHIR- BOOYSENS STREET, PROCEED INTO KIMBERLEY-BOOYSENS, PROCEED INTO EARP STREET, PROCEED INTO WEBBER STREET, PROCEED INTO WESTEX STREET, TURN RIGHT INTO TRUMP STREET, PROCEED INTO WEST STREET, TURN RIGHT INTO BREE STREET, TURN LEFT INTO TWIST STREET, PROCEED INTO JACK MINCER TAXI RANK, DROP OFF AND LOAD.

RETURN:

FROM JOHANNESBURG JACK MINCER TAXI RANK, LOAD, PROCEED INTO TWIST STREET, TURN RIGHT INTO DE VILLIERS STREET, TURN RIGHT INTO CLAIM STREET, PROCEED INTO MOOI STREET, TURN RIGHT INTO JEPPE STREET, TURN LEFT INTO WEST STREET, PROCEED INTO USSHER STREET, TURN RIGHT INTO TRUMP STREET, TURN RIGHT INTO WESTEX STREET, PROCEED INTO WEBBER STREET, PROCEED INTO SOWETO HIGHWAY, TURN LEFT INTO MOSHOESHOE STREET, TURN RIGHT INTO SENAOANE STREET, TURN RIGHT INTO MOSAKA STREET, TURN RIGHT R

7.1.1.8. Orlando East (Diepkloof / Meadowlands) (Origin), JOHANNESBURG JACK MINCER TAXI RANK (Destination) -GPCOJ(BCTOA)0615.A2(1001GE1001YI00056472)FROM ORLANDO TAXI RANK, LOAD, PROCEED INTO MASUPHA STREET, PROCEED INTO BEN NAUDE STREET, PROCEED INTO RAND SHOW ROAD, TURN RIGHT INTO AERODROME ROAD, TURN LEFT INTO ADCOCK INGRAM ROAD, PROCEED INTO M1 NORTH, PROCEED ON M1 AND TURN LEFT INTO CROWNWOOD ROAD, TURN RIGHT INTO NORTHEN PARKWAY STREET, PROCEED INTO ALAMEIN ROAD, TURN LEFT INTO LANDSBOROUGH STREET, TURN RIGHT INTO BOOYSENS ROAD, PROCEED INTO SAUER STREET, TURN RIGHT INTO BREE STREET, TURN LEFT INTO TWIST STREET, PROCEED AND ENTER JACK MINCER TAXI RANK. DROP OFF AND LOAD

RETURN:

FROM JACK MINCER TAXI RANK, LOAD, PROCEED INTO TWIST STREET, TURN LEFT INTO WOLMARANS STREET, PROCEED INTO VILJOEN STREET, PROCEED INTO SMIT STREET, TURN RIGHT INTO M1 SOUTH FREEWAY, PROCEED AND TURN RIGHT INTO NASREC ROAD, TURN LEFT INTO RAND SHOW ROAD, PROCEED INTO BEN NAUDE STREET, PROCEED INTO MASUPHA STREET, PROCEED AND ENTER ORLANDO EAST WHITE CHURCH TAXI RANK.

7.1.1.9. BARAGWANATH MAIN TAXI RANK (JOHANNESBURG) (Origin), NATURENA TAXI RANK (Destination) -GPCOJ(BCTOA)0616(1001GE1001YS00056473)FROM BARAGWANATH TAXI RANK, LOAD, TURN LEFT INTO OLD POTCHEFSTROOM ROAD, TURN RIGHT INTO GOLDEN HIGHWAY, TURN LEFT INTO MAIN ROAD, TURN RIGHT INTO FLORA STREET, TURN RIGHT INTO JAN DE NECKER AVENUE, TURN LEFT INTO MALTA ROAD, TURN RIGHT INTO HEFER STREET, TURN LEFT INTO NICOL AVENUE, TURN RIGHT INTO HEFER STREET, PROCEED AND ENTER NATURENA JOHANNEBSURG PRISON TAXI RANK, DROP OFF AND LOAD.

RETURN USING SAME ROUTE:

7.1.1.1 BARAGWANATH MAIN TAXI RANK (JOHANNESBURG) (Origin), NATURENA TAXI RANK (Destination) -GPCOJ(BCTOA)0616.A1(1001GE1001YS00056474)FROM BARAGWANATH TAXI RANK, LOAD, TURN LEFT INTO OLD POTCHEFSTROOM ROAD, TURN RIGHT INTO GOLDEN HIGHWAY, TURN LEFT INTO MAIN ROAD, TURN RIGHT INTO FLORA STREET, TURN RIGHT INTOJ AN DE NECKER AVENUE, TURN LEFT INTO MALTA ROAD, TURN LEFT INTO NATUUR AVENUE, TURN RIGHT INTO VESTING LINK, PROCEED INTO NATURENA TAXI RANK. DROP OFF AND LOAD.

RETURN USING SAME ROUTE:

7.1.1.1 DIEPKLOOF TAXI RANK (Origin), BRAAMFONTEIN TAXI RANK (Destination) -

GPCOJ(BCTOA)0617(1001GE1001YL00056475)FROM DIEPKLOOF EXTENSION TAXI RANK, LOAD, PROCEED INTO BEN NAUDE STREET, PROCEED INTO RAND SHOW ROAD, TURN RIGHT INTO AERODROME ROAD, TURN LEFT INTO ADCOCK INGRAM ROAD, TURNLEFT INTO M1 NORTH FREEWAY, PROCEED INTO M2 FREEWAY, PROCEED INTO M1 NORTH PROCEED AND TURN LEFT INTO SMIT STREET, TURN LEFT INTO EENDRACHT STREET, TURN RIGHT INTO JORISSEN STREET, PROCEED TO BRAAMFONTEIN TAXI RANK, (CNR JORISSEN AND DE BEER STREET.)

RETURN:

FROM BRAAMFONTEIN TAXI RANK, LOAD, PROCEED INTO DE BEER STREET, TURN RIGHT INTO DE KORTE STREET, TURN LEFT INTO HENRI STREET, TURN RIGHT INTO SMIT STREET, TURN RIGHT INTO M1 SOUTH ONRAMP, PROCEED WITH M1 AND TURN RIGHT INTO NASREC ROAD, TURN LEFT INTO ADCOCK INGRAM ROAD, TURN RIGHT INTO AERODROME ROAD, TURN LEFT INTO RAND SHOW ROAD, PROCEED INTO BEN NAUDE STREET, PROCEED AND ENTER DIEPKLOOF EXT. TAXI RANK (CNR BEN NAUDE AND MARTHINUS SMUTS STREET), DROP OFF AND LOAD.

7.1.1.1 DIEPKLOOF TAXI RANK (Origin), BRAAMFONTEIN TAXI RANK (Destination) -

GPCOJ(BCTOA)0617.A1(1001YIM1001YL00056476)FROM DIEPKLOOF EXTENSION TAXI RANK, LOAD, PROCEED INTO BEN NAUDE STREET, PROCEED INTO RAND SHOW ROAD, TURN RIGHT INTO NASREC ROAD, TURN LEFT INTO M1 NORTH FREEWAY, PROCEED INTO M2 FREEWAY, PROCEED INTO M1 NORTH PROCEED AND TURN LEFT INTO SMIT STREET, TURN LEFT INTO STATION STREET, TURN RIGHT INTO SMIT SERVICE ROAD, TURN LEFT INTO BERTHA ROAD, TURN RIGHT INTO JUTA STREET, TURN LEFT INTO DE BEER STREET, PROCEED TO BRAAMFONTEIN TAXI RANK, (CNR JORISSEN AND DE BEER STREET), DROP OFF AND LOAD.

RETURN:

FROM BRAAMFONTEIN TAXI RANK, LOAD, PROCEED INTO DE BEER STREET, TURN RIGHT INTO DE KORTE STREET, TURN LEFT INTO HENRI STREET, TURN RIGHT INTO SMIT STREET, TURN RIGHT INTO M1 SOUTH ONRAMP, PROCEED WITH M1 AND TURN RIGHT INTO NASREC ROAD, TURN LEFT INTO ADCOCK INGRAM ROAD, TURN RIGHT INTO AERODROME ROAD, TURN LEFT INTO RAND SHOW ROAD, PROCEED INTO BEN NAUDE STREET, PROCEED AND ENTER DIEPKLOOF EXT. TAXI RANK (CNR BEN NAUDE AND MARTHINUS SMUTS STREET), DROP OFF AND LOAD.

7.1.1.1 BARAGWANATH MAIN TAXI RANK (JOHANNESBURG) (Origin), THE GLEN MALL TAXI RANK (Destination) -GPCOJ(BCTOA)0618(1001GE1001YT00056477)FROM BARAGWANATH TAXI RANK, LOAD, TURN LEFT INTO OLD POTCHEFSTROOM ROAD, PROCEED INTO COLUMBINE AVENUE, TURN LEFT INTO RIFLE RANGE ROAD, PROCEED AND TURN RIGHT INTO XAVIER STREET, TURN LEFT INTO N12 EAST, PROCEED AND TURN LEFT INTO COMARO STREET, TURN LEFT INTO BOUNDARY LANE, PROCEED INTO ORPEN ROAD, PROCEED TO THE GLEN MALL TAXI RANK, DROP OFF AND LOAD.

RETURN ROUTE:

FROM THE GLEN MALL TAXI RANK, LOAD, PROCEED INTO BOUNDARY ROAD, PROCEED INTO ORPEN ROAD, PROCEED INTO AMANDA STREET, TURN LEFT INTO RIFLE RANGE ROAD, TURN RIGHT INTO COLUMBINE ROAD, PROCEED INTO OLD POTCHEFSTROOM ROAD, PROCEED AND TURN RIGHT INTO BARAGWANATH TAXI RANK. DROP OFF AND LOAD.

7.1.1.1 BARAGWANATH MAIN TAXI RANK (JOHANNESBURG) (Origin), THE GLEN MALL TAXI RANK (Destination) -GPCOJ(BCTOA)0618.A1(1001GE1001YT00056478)FROM BARAGWANATH TAXI RANK, LOAD, TURN LEFT INTO OLD POTCHEFSTROOM ROAD, TURN LEFT INTO N12 EAST, PROCEED AND TURN LEFT INTO COMARO STREET, TURN LEFT INTO BOUNDARY LANE, PROCEED INTO ORPEN ROAD, PROCEED TO THE GLEN MALL TAXI RANK, DROP OFF AND LOAD.

RETURN USING SAME ROUTE

7.1.1.1 BARAGWANATH MAIN TAXI RANK (JOHANNESBURG) (Origin), EVATON MASENKENG TAXI RANK (Destination) -GPCOJ(BCTOA)0619(1001GE1001YU10056479)FROM BARAGWANATH TAXI RANK , LOAD, TURN RIGHT INTO OLD POTCHEFSTROOM ROAD, TURN LEFT INTO DYNAMO STREET, PROCEED INTO MATHEWS STREET,PROCEED INTO SHERFIELD ROAD, PROCEED AND TURN LEFT INTO UNION AVENUE, TURN RIGHT INTO GOLDEN HIGHWAY, PROCEED AND TURN LEFT INTO EASTON ROAD, TURN RIGHT INTO LOMBARD MBATHA STREET, TURN LEFT INTO ADAMS ROAD, TURN RIGHT INTO TOGO, PROCEED INTO BHENGU STREET, TURN RIGHT INTO SEBE STREET, PROCEED TO EVATON MASENKENG TAXI RANK, (CNR SEBE AND VILAKAZI STREET)

RETURN ROUTE

FROM EVATON MASENKENG TAXI RANK, LOAD, PROCEED INTO VILAKAZI STREET, TURN RIGHT INTO SELBOURNE STREE, PROCEED INTO HEATH STREET, TURN LEFT INTO OLD GOLDEN HIGHWAY, TURN LEFT INTO UNION, TURN RIGHT INTO MAKAY ROAD, TURN LEFT INTO DONA ROAD, TURN RIGHT INTO STIRLING ROAD, TURN LEFT INTO EASTON ROAD, TURN RIGHT INTO GOLDEN HIGHWAY (R553), PROCEED AND TURN LEFT INTO EASTON STREET, TURN RIGHT INTO DYNAMO STREET, TURN RIGHT INTO OLD POTCHEFSTROOM ROAD, PROCEED AND TURN LEFT INTO BARAGWANATH TAXI RANK, DROP OFF AND LOAD.

- 7.1.1.1 JOHANNESBURG JACK MINCER TAXI RANK (Origin), MOTSWALEDI BARAGWANATH TAXI RANK (Destination) -GPCOJ(BCTOA)0620(1001KS1001YV00056480)FROM JOHANNESBURG JACK MINCER TAXI RANK, LOAD, PROCEED INTO EDITH CARVELL STREET, TURN LEFT INTO BREE STREET, TURN LEFT INTO TWIST STREET, TURN LEFT INTO WOLMARANS STREET, PROCEED INTO VILJOEN STREET, PROCEED INTO SMIT STREET, TURN RIGHT INTO M1 SOUTH, PROCEED INTO N12 WEST, PROCEED INTO GOLDEN HIGHWAY, TURN RIGHT INTO EAST STREET, PROCEED INTO DYNAMO STREET, PROCEED INTO MOTSWALEDI TAXI RANK, (CNR DYNAMO STREET AND POTCHEFSTROOM ROAD), DROP OFF AND LOAD.
- 7.1.1.1 JOHANNESBURG JACK MINCER TAXI RANK (Origin), MOTSWALEDI BARAGWANATH TAXI RANK (Destination) -GPCOJ(BCTOA)0620.A1(1001KS1001YV00056481)FROM JOHANNESBURG JACK MINCER TAXI RANK, LOAD, PROCEED INTO EDITH CARVELL STREET, TURN LEFT INTO BREE STREET, TURN RIGHT INTO MOOI STREET, TURN RIGHT INTO M2 WEST, PROCEED AND JOIN M1 SOUTH PROCEED AND JOIN N12 WEST, PROCEED AND JOIN GOLDEN HIGHWAY (R553), TURN RIGHT INTO OLD POTCHEFSTROOM ROAD, PROCEED INTO MOTSWALEDI TAXI RANK, (CNR DYNAMO STREET AND POTCHEFSTROOM ROAD), DROP OFF AND LOAD.

RETURN USING SAME ROUTE

7.1.1.1 BARAGWANATH MAIN TAXI RANK (JOHANNESBURG) (Origin), TURFONTEIN RACE COURSE (Destination) -GPCOJ(BCTOA)0621(1001GE1001YW00056482)FROM BARAGWANATH TAXI RANK, LOAD, TURN LEFT INTO OLD POTCHEFSTROOM ROAD, PROCEED INTO COLUMBINE AVENUE, TURN LEFT INTO M1 NORTH, PROCEED AND TURN LEFT INTO BOOYSENS ROAD, TURN RIGHT INTO KLIP RIVIER ROAD, TURN LEFT INTO WEBB STREET, PROCEED INTO TURF CLUB STREET, PROCEED AND ENTER TRUFONTEIN RACE COURSE TAXI RANK, (CNR TURF CLUB STREET AND MAIN STREET)

RETURN USING SAME ROUTE.

7.1.1.1 BARAGWANATH MAIN TAXI RANK (JOHANNESBURG) (Origin), DEVLAND (Destination) -GPCOJ(BCTOA)0622(1001GE1001YX00056483)FROM BARAGWANATH TAXI RANK, LOAD, TURN RIGHT INTO OLD POTCHEFSTROOM ROAD, PROCEED AND TURN LEFT INTO DYNAMO STREET, PROCEED INTO EAST STREET, TURN LEFT INTO AXLE ROAD, TURN RIGHT INTO PROTEA ROAD, TURN RIGHT INTO GIBBS ROAD, PROCEED AND ENTER DEVLAND TAXI RANK, (CNR GIBBS AND EAST ROAD)

RETURN USING THE SAME ROUTE.

7.1.1.2 MOTSWALEDI BARAGWANATH TAXI RANK (Origin), JOHANNESBURG JACK MINCER TAXI RANK (Destination) -GPCOJ(BCTOA)0623(1001YV1001KS00056484)FROM MOTSWALEDI TAXI RANK, LOAD, PROCEED INTO OLD POTCHEFSTROOM ROAD, TURN LEFT INTO DYNAMO STREET, PROCEED INTO EAST STREET, TURN LEFT INTO GOLDEN HIGHWAY, PROCEED AND JOIN M1 NORTH, PROCEED AND TURN LEFT INTO BOOYSENS ROAD OFFRAMP, PROCEED INTO SAUER STREET, TURN RIGHT INTO BREE STREET, TURN LEFT INTO TWIST STREET, PROCEED AND ENTER JOHANNESBURG JACK MINCER TAXI RANK, DROP OFF AND LOAD.

RETURN USING SAME ROUTE

7.1.1.2 BARAGWANATH MAIN TAXI RANK (JOHANNESBURG) (Origin), ORANGE FARM TAXI RANK (Destination) -

GPCOJ(BCTOA)0624(1001GE1001YY00056485)FROM BARAGWANATH TAXI RANK, LOAD, TURN RIGHT INTO OLD POTCHEFSTROOM ROAD, TURN LEFT INTO DYNAMO STREET, PROCEED INTO EAST STREET, TURN RIGHT INTO GOLDEN HIGHWAY, TURN LEFT INTO LINK ROAD, LEFT INTO ORANGE FARM TAXI RANK, LOAD AND OFFLOAD.

RETURN USING SAME ROUTE

7.1.1.2 BARAGWANATH MAIN TAXI RANK (JOHANNESBURG) (Origin), GERMISTON RACE COURSE (Destination) -GPCOJ(BCTOA)0607(1001GE1001YP10056451)FROM BARAGWANATH TAXI RANK, LOAD, TURN LEFT INTO OLD POTCHEFSTROOM ROAD, TURN LEFT AND ONRAMP ONTO N1 NORTH PROCEED INTO N12, PROCEED STRAIGHT WITH N12 AND TURN LEFT INTO R59 OFFRAMP, TURN RIGHT INTO SOUTHRAND ROAD, PROCEED STRAIGHT INTO RAND AIRPORT ROAD, PROCEED AND ENTER GERMISTON TAXI RANK (CNR RAND AIRPORT ROAD AND RUSSEL ROAD). DROP OFF AND LOAD

RETURN USING SAME ROUTE UNTIL N12,

FROM N12 PROCEED AND JOIN N1 SOUTH, PROCEED AND JOIN SOWETO HIGHWAY, PROCEED AND TURN LEFT INTO IMMINK DRIVE, TURN LEFT INTO OLD POTCHEFSTROOM ROAD, PROCEED AND TURN RIGHT INTO BARAGWANATH TAXI RANK. DROP OFF AND LOAD.

7.1.1.2 BARAGWANATH MAIN TAXI RANK (JOHANNESBURG) (Origin), MARABASTAD MAIN TAXI RANK (Destination) -GPCOJ(BCTOA)0608(1001GE1001IF10056452)FROM BARAGWANATH TAXI RANK, LOAD, TURN LEFT INTO OLD POTCHEFSTROOM ROAD, TURN LEFT INTO ZIWAYO STREET, TURN RIGHT INTO SMAEL STREET, PROCEED AND TURN LEFT INTO MARTHINUS SMUTS DRIVE, TURN RIGHT INTO BEN NAUDE STREET, TURN LEFT INTO N1 NORTH, PROCEED INTO BEN SCHOEMAN FREEWAY, PROCEED INTO POTGIETER STREET, TURN LEFT INTO VISAGIE STREET, TURN LEFT INTO DF MALAN DRIVE, PROCEED AND TURN RIGHT INTO BOOM STREET, PROCEED AND ENTER MARABASTAD TAXI RANK (CNR BOOM AND JERUSALEM STREET), DROP OFF AND LOAD.

RETURN:

FROM MARABASTAD TAXI RANK, LOAD TURN RIGHT INTO BLOED STREET, TURN LEFT INTO DF MALAN DRIVE, PROCEED WITH DF MALAN DRIVE AND TURN LEFT INTO SKINNER STREET, TURN RIGHT INTO SCHUBAART STREET, TURN LEFT INTO POTGIETER STREET, PROCEED INTO BEN SCHOEMAN FREEWAY, PROCEED INTO N1 SOUTH, PROCEED AND TURN RIGHT INTO N1 WESTERN BYPASS ON RAMP, PROCEED INTO N1 SOUTH, PROCEED INTO FOURTEENTH AVENUE OFFRAMP, PROCEED INTO N1 SOUTH, PROCEED INTO N12 FREEWAY, PROCEED INTO RAND SHOW ROAD, TURN RIGHT INTO BEN NAUDE STREET, TURN LEFT INTO MARTHINUS, TURN RIGHT INTO ZIWAYO STREET, PROCEED INTO SMAEL STREET, TURN LEFT INTO ZIWAYO STREET, TURN RIGHT INTO OLD POTCHEFSTROOM ROAD, PROCEED AND TURN RIGHT INTO BARAGWANATH TAXI RANK, OFFLOAD AND LOAD.

7.1.1.2 BARAGWANATH MAIN TAXI RANK (JOHANNESBURG) (Origin), AEROTON TEMPORARY ALLOCATED TAXI RANK (Destination) - GPCOJ(BCTOA)0609(1001GE1001YQ00056454)FROM BARAGWANATH TAXI RANK, LOAD, TURN LEFT INTO OLD POTCHEFSTROOM ROAD, TURN LEFT INTO AERODROME ROAD, TURN RIGHT INTO ADCOCK INGRAM ROAD, TURN RIGHT INTO SABAX ROAD, TURN LEFT INTO AERODROME ROAD, TURN RIGHT INTO OLD POTCHESTROOM ROAD, PROCEED INTO TEMPORARY RANK. (CNR OLD POTCHEFSTROOM AND SABAX STREET)

RETURN USING SAME ROUTE

7.1.1.2 BARAGWANATH MAIN TAXI RANK (JOHANNESBURG) (Origin), JOHANNESBURG METRO MALL TAXI RANK (Destination) - GPCOJ(BCTOA)0610(1001GE1001RW00056456)FORM BARAGWANATH TAXI RANK, LOAD, TURN LEFT INTO OLD POTCHEFSTROOM ROAD, PROCEED AND TURN LEFT INTO N1 ONRAMP, PROCEED INTO N12, PROCEED INTO M1 NORTH, PROCEED LEFT INTO XAVIER ROAD, TURN RIGHT INTO CROWNWOOD ROAD, TURN LEFT INTO BENTLEY STREET, TURN LEFT INTO BENJAMIN STREET, TURN RIGHT INTO KIMBERLEY MANOR, PROCEED INTO KIMBERLY STREET, TURN RIGHT INTO ALAMEIN STREET. TURN LEFT INTO LANDSBOROUGH ROAD, TURN RIGHT INTO BOOYSENS ROAD, PROCEED INTO SAUER STREET, PROCEED AND ENTER JOHANNESBURG METRO MALL TAXI RANK (CNR SAUER AND PIM STREET), OFFLOAD AND LOAD.

RETURN ROUTE:

FROM JHB METRO MALL TAXI RANK, LOAD, TURN RIGHT INTO PIM STREET, PROCEED AND TURN RIGHT INTO SIMMONDS STREET, TURN RIGHT INTO WEBBER STREET, TURN LEFT INTO BOOYSENS STREET, TURN LEFT INTO BEAUMONT STREET, TURN RIGHT INTO WEBB STREET, PROCEED INTO ALAMEIN STREET, PROCEED INTO NORTHERN PARKWAY ROAD, TURN LEFT INTO CROWNWOOD ROAD, TURN RIGHT INTO RING ROAD, TURN RIGHT INTO BANGOR ROAD, TURN LEFT INTO KIMBERLEY ROAD, PROCEED INTO LONGFELLOW STREET, PROCEED INTO KEATS STREET, PROCEED INTO ALAMEIN STREET, PROCEED INTO SOUTHGATE ROAD, TURN LEFT INTO ARAGOR ROAD, TURN RIGHT INTO SOUTHGATE ROAD, TURN LEFT INTO ARRODROME ROAD, TURN RIGHT INTO SOUTHGATE ROAD, TURN LEFT INTO ARRODROME ROAD, TURN RIGHT INTO OLD POTCHEFSTROOM ROAD, PROCEED AND TURN RIGHT INTO BARAGWANATH TAXI RANK, DROP OFF AND LOAD.

ALTERNATIVE RETURN ROUTE:

FROM JHB METRO MALL TAXI RANK, LOAD, TURN LEFT INTO PIM STREET, PROCEED AND TURN LEFT INTO WEST STREET, PROCEED INTO USSHER STREET, TURN RIGHT INTO TRUMP STREET, TURN LEFT INTO WESTEX STREET, PROCEED INTO EBBER STREET, PROCEED INTO EARP STREET, TURN RIGHT INTO OPHIR-BOOYSEN ROAD, TURN LEFT INTO MENTZ STREET, TURN RIGHT INTO BOOYSENS ROAD, PROCEED INTO KIMBERLEY ROAD, PROCEED AND TURN LEFT INTO M1 SOUTH ONRAMP, PROCEED INTO N12 SOUTH (WEST), PROCEED INTO N1, PROCEED AND TURN LEFT INTO SOWETO HIGHWAY, TURN LEFT INTO IMMINK DRIVE, PROCEED INTO BARAGWANATH TAXI RANK.

7.1.1.2 BARAGWANATH MAIN TAXI RANK (JOHANNESBURG) (Origin), BRAAMFONTEIN INFORMAL TAXI RANK (Destination) - GPCOJ(BCTOA)0611(1001GE1001YL00056457)FROM BARAGWANANTH TAXI RANK, LOAD, TURN LEFT INTO OLD POTCHEFSTROOM ROAD, TURN LEFT INTO GOLDEN HIGHWAY, PROCEED INTO M1 NORTH, PROCEED AND TURN LEFT INTO SMIT STREET, TURN LEFT INTO EENDRACHT STREET, TURN RIGHT INTO JORISSEN STREET, TURN LEFT INTO SIMMONDS STEET, TURN LEFT INTO STIEMENS STREET, PROCEED TO TAXI RANK (CNR DE BEERS AND STIMENS STREET)

RETURN USING SAME ROUTE

7.1.1.2 BARAGWANATH MAIN TAXI RANK (JOHANNESBURG) (Origin), BRAAMFONTEIN INFORMAL TAXI RANK (Destination) - GPCOJ(BCTOA)0611.A1(1001GE1001YL00056459)FROM BARAGWANANTH TAXI RANK, LOAD, TURN LEFT INTO OLD POTCHEFSTROOM ROAD, TURN LEFT INTO GOLDEN HIGHWAY, PROCEED INTO M1, TURN LEFT INTO XAVIER ROAD, TURN RIGHT INTO MAIN REEF ROAD, PROCEED AND TURN LEFT INTO M2 FREEWAY EAST, PROCEED INTO M1 NORTH PROCEED AND TURN LEFT INTO SMIT STREET, TURN LEFT INTO EENDRACHT STREET, TURN RIGHT INTO JORISSEN STREET, TURN LEFT INTO SIMMONDS STEET, TURN LEFT INTO STIEMENS STREET, PROCEED TO TAXI RANK (CNR DE BEERS AND STIMENS STREET)

RETURN:

FROM BRAAMFONTEIN TAXI RANK, LOAD, TURN RIGHT INTO DE KORTE STREET, TURN LEFT INTO HENRI STREET, TURN RIGHT INTO SMIT STREET, TURN RIGHT INTO M1 SOUTH ONRAMP, PROCEED WITH M1 AND TURN LEFT INTO CROWNWOOD ROAD, TURN RIGHT INTO M1 FREEWAY, PROCEED INTO N12 SOUTH, PROCEED AND TURN LEFT INTO OLD POTCHEFSTROOM ROAD, PROCEED AND ENTER BARAGWANANTH TAXI RANK. DROP OFF AND LOAD.

ALTERNATIVE RETURN:

FROM CNR STIEMENS AND DE BEER STREET, LOAD, TURN LEFT INTO AMERSHOF STREET, TURN RIGHT INTO JAN SMUTS, PROCEED AND TURN LEFT INTO EMPIRE ROAD, ONRAMP INTO M1 SOUTH, PROCEED AND OFFRAMP INTO GOLDEN HIGHWAY, TURN LEFT INTO NASREC ROAD, TURN RIGHT INTO RIFLE RANGE ROAD, PROCEED AND TURN RIGHT INTO COLUMBINE ROAD, PROCEED INTO OLD POTCHESTOOM ROAD, TURN RIGHT INTO BARA TAXI RANK, OFFLOAD AND LOAD.

7.1.1.2 SOUTHGATE SHOPPING CENTER TAXI RANK (Origin), DIEPKLOOF TAXI RANK (Destination) -GPCOJ(BCTOA)0612(1001GE1001YM00056460)FROM SOUTHGATE MALL TAXI RANK, LOAD, TURN RIGHT INTO RIFLE RANGE ROAD, TURN LEFT INTO NASREC ROAD, TURN LEFT INTO RAND SHOW ROAD, PROCEED INTO BEN NAUDE STREET, TURN RIGHT INTO MARTHINUS SMUTS DRIVE, TURN LEFT INTO EBEN CUYLER DRIVE, IMMINK DRIVE, TURN LEFT INTO BEN NAUDE STREET, PROCEED DIEPKLOOF TAXI RANK (CNR BEN NAUDE AND MERTHINUS SMUTS DRIVE), DROP OFF AND LOAD.

RETURN USING SAME ROUTE

7.1.1.2 BARAGWANATH MAIN TAXI RANK (JOHANNESBURG) (Origin), THOKOZA HOSPITAL TAXI RANK (Destination) -GPCOJ(BCTOA)0601.A1(1001GE1001YN10056444)FROM BARAGWANATH TAXI RANK, LOAD, TURN LEFT INTO OLD POTCHEFSTROOM ROAD, TURN LEFT INTO AERODROME ROAD, TURN RIGHT INTO ADCOCK INGRAM ROAD, TURN RIGHT INTO NAZREC ROAD, TURN LEFT INTO RIFLE RANGE ROAD, TURN RIGHT INTO XAVIER STREET, TURN LEFT INTO N12 FREEWAY, PROCEED ON N12 AND TURN LEFT INTO SOUTHERN BYPASS ONRAMP, TURN LEFT INTO SYBRAND VAN NIEKERK ON RAMP ONTO R59, PROCEED ON R59 AND TURN LEFT INTO SWARTKOPPIES ROAD (554), TURN RIGHT INTO POTGIETER STREET, PROCEDE INTO BOSWORTH STREET, PROCEED INTO KUMALO STREET, TURN LEFT INTO FEREMA STREET, END FEREMA STREET (THOKOZA HOSPITAL TAXI RANK.

RETURN USING SAME ROUTE

7.1.1.3 BARAGWANATH MAIN TAXI RANK (JOHANNESBURG) (Origin), ENNERDALE MAIN TAXI RANK (Main Road & James str) (Destination) - GPCOJ(BCTOA)0602(1001GE10002T00056445)FROM BARAGWANATH TAXI RANK, LOAD, TURN RIGHT INTO OLD POTCHEFSTROON ROAD, TURN LEFT INTO DYNAMO STREET, PROCEED STRAIGHT INTO EAST STREET, TURN RIGHT INTO GOLDEN HIGHWAY (R553), PROCEED STRAIGHT AND TURN RIGHT INTO

R557 ROAD, PROCEED ENTER ENNERDALE TAXI RANK (CNR R557 AND JAMES ROAD)

RETURN USING SAME ROUTE

7.1.1.3 BARAGWANATH MAIN TAXI RANK (JOHANNESBURG) (Origin), STEELDALE TAXI RANK (Destination) -GPCOJ(BCTOA)0603(1001GE1001YJ00056446)FROM BARAGWANATH TAXI RANK, LOAD, TURN LEFT INTO POTCHEFSTROOM ROAD, TUNR LEFT INTO N1 ONRAMP AND PROCEED AND JOIN N12, PROCEED ON N12 AND TURN LEFT INTO R59 SOUTH, TURN LEFT INTO SOUTH RAND ROAD, TURN RIGHT INTO ELANDSFONTEIN ROAD, TURN RIGHT INTO SOUTH RAND ROAD, TURN LEFT INTO LANDOR STREET, PROCEED STRAIGHT INTO LINROY STREET, TURN RIGHT INTO SOUTHERN KLIPRIVER STREET, PROCEED AND ENTER STEELDALE TAXI RANK, DROP OFF AND LOAD,

RETURN USING SAME ROUTE

7.1.1.3 BARAGWANATH MAIN TAXI RANK (JOHANNESBURG) (Origin), JOHANNESBURG NOORD STREET TEMPORARY ALLOCATED TAXI RANK (Destination) - GPCOJ(BCTOA)0604(1001GE1001ND00056447)FROM BARAGWANATH TAXI RANK, LOAD, TURN LEFT INTO OLD POTCHEFSTROOM ROAD, TURN LEFT INTO N1 NORTH, PROCEED AND JOIN N12 EAST, PROCEED AND TURN LEFT INTO XAVIER STREET, PROCEED STRAIGHT INTO CROWNWOOD ROAD, TURN RIGHT INTO NORTHAN PARK HIGHWAY ROAD, PROCEED STRAIGHT INTO ALAMEIN ROAD, TURN LEFT INTO LANDSBOROUGH STREET, TURN RIGHT INTO BOOYSENS ROAD, PROCEED STRAIGHT INTO SAUER STREET, TURN RIGHT INTO BREE STREET, TURN LEFT INTO TWIST STREET, TURN LEFT INTO PLEIN STREET, TURN RIGHT INTO WANDERERS STREET, PROCEED AND ENTER RANK AT CNR WANDERERS AND NOORD STREETS.

RETURN ROUTE:

FROM NOORD STREET TAXI RANK, LOAD, TURN RIGHT INTO TWIST STREET, TURN LEFT INTO WOLMARANS STREET, PROCEED STRAIGHT INTO VILJOEN STREET, PROCEED STRAIGHT INTO SMIT STREET, TURN RIGHT INTO M1 SOUTH, PROCEED AND OFFRAMP RIGHT INTO CROWNWOOD ROAD, TURN LEFT INTO ALWEN ROAD, PROCEED ON ALWEN ROAD AND TURN LEFT INTOSHAKESPEAR AVENUE, PROCEED STRAIGHT INTO SWARTGOUD STREET, TURN RIGHT INTO FAAN STREET, TURN LEFT INTOBERRYMEAD AVENUE, TURN RIGHT INTO CALANBRIA DRIVE, TURN RIGHT INTO BEAUVAL AVENUE, TURN RIGHT INTO RIVERSIDE DRIVE, TURN RIGHT INTO ORMONDE DRIVE, TURN RIGHT INTO COLOMBINE AVENUE, PROCEED STRAIGHT INTO POTCHEFSTROOM ROAD, PROCEED AND TURN LEFT INTO BARAGWANATH TAXI RANK. DRO OFF AND LOAD.

7.1.1.3 BARAGWANATH MAIN TAXI RANK (JOHANNESBURG) (Origin), PALM SPRINGS TAXI RANK (Destination) -GPCOJ(BCTOA)0605(1001GE1001YO10056448)FROM BARAGWANATH TAXI RANK, LOAD, TURN RIGHT INTO POTCHEFSTROOM ROAD, TURN LEFT INTO DYNAMO STREET, PROCEED STRAIGHT INTO EAST STREET, TURN RIGHT INTO GOLDEN HIGHWAY (R553), TURN LEFT INTO CHESTNUT ROAD, TURN LEFT INTO PALM ROAD, TURN RIGHT INTO FALCON ROAD, TURN LEFT INTO EAGLE ROAD, TURN RIGHT INTO R551, TURN LEFT INTO TWAYI STREET, PROCEED STRAIGHT INTO ANGOMA STREET, TURN RIGHT INTO SECOND STREET, TURN LEFT INTO THIRD STREET, PROCEED STRAIGHT INTO FORTH STREET, TURN LEFT INTO FIRST STREET, PROCEED AND ENTER PALM SPRINGS TAXI RANK (CNR FALCON AND R551)

RETURN ROUTE:

FROM PALM SPRINGS TAXI RANK, TURN RIGHT INTO GOLDEN HIGHWAY, PROCEED AND TURN LEFT INTO EAST STREET, PROCEED STRAIGHT INTO DYNAMO STREET, TURN RIGHT INTO POTCHEFSTROOM MAIN ROAD, PROCEED AND TURN LEFT INTO BARAGWANATH TAXI RANK. DROP OFF AND LOAD.

7.1.1.3 BARAGWANATH MAIN TAXI RANK (JOHANNESBURG) (Origin), SOUTHGATE MALL TAXI RANK (Destination) -GPCOJ(BCTOA)0606(1001GE1001YK00056449)FROM BARAGWANATH TAXI RANK, LOAD TURN LEFT INTO POTCHEFSTROOM ROAD, TURN LEFT INTO AERODROME ROAD, TURN RIGHT INTO SOUTHGATE ROAD, TURN RIGHT INTO SECOND AVENUE, TURN LEFT INTO SOUTHGATE ROAD, PROCEED STRAIGHT INTO SOUTHGATE MALL TAXI RANK. DROP OFF AND LOAD.

RETURN ROUTE:

FROM SOUTHGATE MALL TAXI RANK, LOAD, TURN LEFT INTO RIFLE RANGE ROAD, TURN RIGHT INTO COLUMBINE AVENUE, PROCEED STRAIGHT INTO POTCHEFSTROOM ROAD, PROCEED AND TURN RIGHT INTO BARAGWANATH TAXI RANK. DROP OFF AND LOAD.

7.1.1.3 BARAGWANATH MAIN TAXI RANK (JOHANNESBURG) (Origin), FREEDOM PARK TAXI RANK (Destination) -GPCOJ(BCTOA)0629(1001GE10021V00119285)0629 FROM BARAGWANATH TAXI RANK, LOAD, TURN RIGHT INTO OLD POTCHESTROOM ROAD, TURN LEFT INTO DYNAMO STREET, PROCEED INTO EAST STREET, PASS GOLDEN HIGHWAY, TURN RIGHT INTO OLD GOLDEN HIGHWAY, TURN LEFT INTO UNKNOWN STREET,

PROCEED AND ENTER SIYAYA TAXI RANK, OFFLOAD AND LOAD.

RETURN ROUTE:

FROM SIYAYA TAXI RANK, LOAD, TURN LEFT INTO OLD GOLDEN HIGHWAY, TURN RIGHT INTO GOLDEN HIGHWAY, TURN LEFT INTO EAST STREET, PROCEED AND TURN RIGHT INTO DYNAMO, TURN RIGHT INTO OLD POTCHESTROOM ROAD, PROCEED AND TURN RIGHT INTO BARAGWANATH TAXI RANK, OFFLOAD AND LOAD.

7.1.1.3 FREEDOM PARK TAXI RANK (Origin), JOHANNESBURG JACK MINCER TAXI RANK (Destination) -GPCOJ(BCTOA)0630(10021V1001KS00119286)0630 FROM SIYAYA TAXI RANK, LOAD, TURN RIGHT INTO OLD GOLDEN HIGHWAY, PROCEED INTO N1 NORTH, PROCEED AND JOIN N12 EAST, PROCEED AND TURN LEFT INTO XAVIER STREET, PROCEED STRAIGHT INTO CROWNWOOD ROAD, TURN RIGHT INTO NORTHAN PARK HIGHWAY ROAD, PROCEED STRAIGHT INTO ALAMEIN ROAD, TURN LEFT INTO LANDSBOROUGH STREET, TURN RIGHT INTO BOOYSENS ROAD, PROCEED STRAIGHT INTO SAUER STREET, TURN RIGHT INTO BREE STREET, TURN LEFT INTO TWIST STREET, TURN LEFT INTO PLEIN STREET, TURN RIGHT INTO WANDERERS STREET, PROCEED AND ENTER RANK AT CNR WANDERERS AND NOORD STREETS.

RETURN ROUTE:

PARK CENTRAL TAXI RANK, LOAD, PROCEED SINTO PLEIN STREET, TURN RIGHT INTO MOOI STREET, PROCEED AND ONRAMP INTO M1 SOUTH, PROCEED AND OFFRAMP INTO GOLDEN HIGHWAY, TURN LEFT INTO CORNER EAST AND GOLDEN HIGHWAY, PROCEED AND ENTER OLD GOLDEN HIGHWAY AND PROCEED AND ENTER SIYAYA TAXI RANK.OFFLOAD AND LOAD.

7.1.1.3 Orlando East (Diepkloof / Meadowlands) (Origin), SOUTHGATE SHOPPING CENTER TAXI RANK (Destination) -GPCOJ(BCTOA)0631(12059710022700119287)FROM ORLANDO TAXI RANK, LOAD, PROCEED INTO MASUPHA STREET, PROCEED INTO BEN NAUDE STREET, PROCEED INTO RAND SHOW ROAD, TURN RIGHT INTO AERODROME ROAD, PROCEED AND TURN LEFT INTO SOUTH GATE STREET, TURN RIGHT INTO SOUTHGATE STREET, PROCEED AND ENTER SOUTHGATE SHOPPING MALL TAXI RANK, OFFLOAD AND LOAD.

RETURN ROUTE:

FROM SOUTHGATE SHOPPING MALL TAXI RANK, LOAD, TURN LEFT SOUTHGATE STREET, TURN RIGHT INTO AERODROME ROAD, TURN LEFT INTO RAND SHOW, PROCEED STRAIGHT INTO BEN NAUDE, TURN RIGHT INTO MARTHINUS SMUTS STREET, TURN LEFT INTO BEN CUYLER STREET, LEFT INTO IMMINK DRIVE, TURN RIGHT INTO BEN NAUDE STREET, TURN LEFT INTO JAN KLEPEN STREET, TURN RIGHT INTO MOSHOESHOE STREET, TURN LEFT NTO SENAOANE STREET, TURN RIGHT INTO NKOM'IYAHLABA STREET, PROCEED INTO SENAOANE STREET, TURN LEFT INTO SOFASONKE STREET, TURN LEFT INTO MOSAKA STREET, TURN RIGHT INTO MASUPHA STREET, TURN LEFT INTO SOFASONKE STREET, PROCEED INTO ORLANDO TAXI RANK, DROP OFF AND LOAD.

- 7.1.1.3 BARAGWANATH HOSPITAL MAIN TAXI RANK (Origin), VAAL RACE COURSE TAXI RANK (Destination) -GPCOJ(BCTOA)0626(1001S31001Z010119281)FROM BARAGWANATH TAXI RANK, LOAD, TURN LEFT INTO OLD POTCHEFSTROOM ROAD, PROCEED INTO COLUMBINE AVENUE, TURN RIGHT INTO M1 SOUTH, PROCEED INTO R82, PROCEED INTO R26, PROCEED INTO OLD JOHANNESBURG ROAD, TURN LEFT INTO DE VILLIERS ROAD, TURN LEFT INTO HETZOG STREET, TURN RIGHT INTO MARIO MILAN ROAD, TURN LEFT INTO VICTORIA ROAD, TURN RIGHT INTO ASCOT STREET, PROCEED STRAIGHT INTO VAAL RACE COURSE TAXI RANK, OFFLOAD AND LOAD. RETURN USING THE SAME ROUTE
- 7.1.1.3 BARAGWANATH MAIN TAXI RANK (JOHANNESBURG) (Origin), VAAL RACE COURSE TAXI RANK (Destination) -GPCOJ(BCTOA)0626.A1(1001GE1001Z010119282)FROM BARAGWANATH TAXI RANK, LOAD, TURN LEFT INTO OLD POTCHEFSTROOM ROAD, PROCEED INTO COLUMBINE AVENUE, TURN RIGHT INTO M1 SOUTH, PROCEED INTO R82, PROCEED INTO R26, PROCEED INTO OLD JOHANNESBURG ROAD, PROCEED INTO UNION ROAD, PROCEED AND TURN LEFT INTO VOORTREKKER ROAD, TURN LEFT INTO R59, TURN LEFT INTO ASCOT ROAD, TURN RIGHT INTO VAAL RACE COURSE TAXI RANK, OFFLOAD AND LOAD.

RETURN USING THE SAME ROUTE

7.1.1.4 BARAGWANATH MAIN TAXI RANK (JOHANNESBURG) (Origin), HILLBROW TAXI RANK (Destination) -GPCOJ(BCTOA)0627(1001GE1001Z100119283)0627 FROM BARAGWANATH TAXI RANK, LOAD, TURN LEFT INTO OLD POTCHEFSTROOM ROAD, TURN LEFT INTO M1 NORTH, PROCEED AND TURN LEFT OFFRAMP INTO SMIT STREET, TURN RIGHT INTO JORISEN STREET, PROCEED AND TURN LEFT INTO LOVEDAY STREET, PROCEED INTO HOOFD STREET, TURN RIGHT INTO KOTZ STREET, PROCEED INTO PRETORIA STREET, TURN RIGHT INTO CLAIM STREET, TURN RIGHT INTO ESSELEN STREET, DROP OFF AND LOAD,

RETURN ROUTE:

FROM C/O ESSELEN AND TWIST STREET, LOAD, PROCEED AND TURN LEFT INTO EDITH CARVELL STREET, TURN RIGHT INTO WOLMARANS STREET, ONRAMP INTO N1 SOUTH, PROCEED INTO N12 WEST, OFFRAMP INTO OLD POTCHESTROOM ROAD, PROCEED AND TURN RIGHT INTO BARAGWANATH TAXI RANK, OFFLOAD AND LOAD.

7.1.1.4 BARAGWANATH MAIN TAXI RANK (JOHANNESBURG) (Origin), COMMERCE - RAND SHOW (Destination) -GPCOJ(BCTOA)0632(1001GE1A3KXE00119290)0632 FROM BARAGWANATH TAXI RANK, LOAD, TURN LEFT INTO OLD POTCHEFSTROOM ROAD, TURN LEFT INTO ZIWAYO STREET, TURN RIGHT INTO SMAEL STREET, PROCEED AND TURN LEFT INTO MARTHINUS SMUTS DRIVE, TURN RIGHT INTO BEN NAUDE STREET, PROCEED INTO RAND SHOW ROAD, TURN LEFT INTO EXHIBITION ROAD, PROCEED INTO BOOYSENS RESERVE ROAD, TURN RIGHT INTO NASREC ROAD, TURN RIGHT INTO RAND SHOW ROAD, TURN LEFT INTO COMMERCE ROAD, DROP OFF AND LOAD,

RETURN ROUTE: PROCEED INTO HURRICANE STREET, TURN RIGHT INTO GLADIATOR STREET, TURN LEFT INTO RANDSHOW ROAD, PROCEED ON SAME ROUTE BACK TO BARAGWANATH HOSPITAL TAXI RANK.

7.1.1.4 BARAGWANATH MAIN TAXI RANK (JOHANNESBURG) (Origin), SOUTHGATE MALL TAXI RANK (Destination) -GPCOJ(BCTOA)0606.A1(1001GE1001YK00056450)FROM BARAGWANATH TAXI RANK, LOAD, TURN LEFT INTO POTCHEFSTROOM ROAD, TURN RIGHT INTO DOORNKOP CAMP, PROCEED AND TURN LEFT INTO GOLDEN HIGHWAY, TURN RIGHT INTO COLUMBINE AVENUE, TURGHT RIGHT INTO RIFLE RANGE ROAD, TURN RIGHT INTO SOUTHGATE ROAD, PROCEED AND ENTER SOUTHGATE MALL TAXI RANK, OFFLOAD AND LOAD.

RETURN USING SAME ROUTE

7.1.1.4 BARAGWANATH MAIN TAXI RANK (JOHANNESBURG) (Origin), STEELDALE TAXI RANK (Destination) -GPCOJ(BCTOA)0603.A1(1001GE1001YJ00119250)FROM BARAGWANATH TAXI RANK, LOAD, TURN LEFT INTO POTCHEFSTROOM ROAD, TURN LEFT INTO N1, ONRAMP AND PROCEED AND JOIN N12 EAST, PROCEED ON N12 AND TURN LEFT INTO XAVIER ROAD, TURN RIGHT INTO RIFLE RANGE ROAD, PROCEED STRAIGHT INTO VERONA STREET, TURN LEFT INTO SOUTHERN ROAD, TURN LEFT INTO LINROY STREET, TURN RIGHT KLIPRIVIER STREET, PROCEED AND ENTER STEELDALE TAXI RANK. OFFLOAD AND LOAD.

RETURN USING SAME ROUTE

7.1.1.4 BARAGWANATH MAIN TAXI RANK (JOHANNESBURG) (Origin), JOHANNESBURG NOORD STREET TEMPORARY ALLOCATED TAXI RANK (Destination) - GPCOJ(BCTOA)0604.A1(1001GE1001ND00119251)FROM BARAGWANATH TAXI RANK, LOAD, TURN LEFT INTO OLD POTCHEFSTROOM ROAD, TURN LEFT INTO N1 NORTH, PROCEED AND JOIN N12 EAST, PROCEED AND TURN LEFT INTO XAVIER STREET, PROCEED STRAIGHT INTO CROWNWOOD ROAD, TURN RIGHT INTO NORTHAN PARK HIGHWAY ROAD, PROCEED STRAIGHT INTO ALAMEIN ROAD, TURN LEFT INTO LANDSBOROUGH STREET, PROCEED STRAIGHT, TURN LEFT INTO WEBB STREET, TURN LEFT INTO BEUMONT STREET, ALTERNATIVELY KLIPRIVIER STREET, TURN RIGHT INTO BOOYSENS ROAD, PROCEED STRAIGHT INTO SAUER STREET, TURN RIGHT INTO BREE STREET, TURN LEFT INTO TWIST STREET, TURN LEFT INTO PLEIN STREET, TURN RIGHT INTO BREE STREET, PROCEED AND ENTER RANK AT CNR WANDERERS AND NOORD STREETS.

RETURN ROUTE:

FROM NOORD STREET TAXI RANK, LOAD, TURN RIGHT INTO TWIST STREET, TURN RIGHT INTO MOOI STREET, TURN RIGHT INTO JEPPE STREET, PROCEED TURN RIGHT INTO SIMMONS STREET, TURN RIGHT INTO WEBBER STREET, TURN LEFT INTO BOOYSEN ROAD, PROCEED STRAIGHT, TURN LEFT INTO WEBB STREET, TURN RIGHT INTO CROWNWOOD ROAD, PROCEED INTO SHAKESPEARE STREET,PROCEED INTO NORTHAN PARKWAY, TURN RIGHT INTO RIFLE RANGE ROAD, TURN RIGHT INTO COLOMBINE AVENUE, PROCEED STRAIGHT INTO POTCHEFSTROOM ROAD, PROCEED AND TURN RIGHT INTO BARAGWANATH TAXI RANK. DROP OFF AND LOAD.

7.1.1.4 BARAGWANATH MAIN TAXI RANK (JOHANNESBURG) (Origin), ORANGE FARM TAXI RANK (Destination) -GPCOJ(BCTOA)0624.A1(1001GE1001YY00119252)FROM BARAGWANATH TAXI RANK, LOAD, TURN RIGHT INTO OLD POTCHESTROOM ROAD, TURN LEFT INTO DYNAMO STREET, PROCEED INTO EAST STREET, TURN LEFT INTO GOLDEN HIGHWAY, TURN RIGHT ONRAMP INTO N12 FREEWAY, PROCEED AND TURN LEFT OFFRAMP INTO GRASMERE TOLL PLAZA, TURN LEFT INTO R551, TURN RIGHT INTO GRASMERE ROAD, TURN LEFT INTO GOLDEN HIGHWAY, PROCEED AND TURN LEFT INTO LINK ROAD, TURN LEFT INTO ORANGE FARM TAXI RANK, OFFLOAD AND LOAD.

RETURN USING THE SAME ROUTE

7.1.1.4 BARAGWANATH MAIN TAXI RANK (JOHANNESBURG) (Origin), NEW MARKET RACE COURSE TAXI RANK (Destination) - GPCOJ(BCTOA)0625.A1(1001GE1001YZ00119253)FROM BARAGWANATH TAXI, LOAD, TURN LEFT INTO OLD POTCHEFSTROOM ROAD, PROCEED AND TURN LEFT INTO N1 NORTH, PROCEED INTO N12 EAST,TURN LEFT OFFRAMP INTO VOORTREKKER ROAD, RIGHT INTO RING ROAD, PROCEED INTO WEST HEIDELBURG ROAD, TURN LEFT AND ENTER NEW MARKET RACE COURSE TAXI RANK

RETURN USING THE SAME ROUTE.

7.1.1.4 BARAGWANATH MAIN TAXI RANK (JOHANNESBURG) (Origin), ENNERDALE MAIN TAXI RANK (Main Road & James str) (Destination) - GPCOJ(BCTOA)0602.A1(1001GE10002T00119249)FROM BARAGWANATH TAXI RANK, LOAD, TURN LEFT INTO OLD POTCHEFSTROON ROAD, TURN RIGHT INTO RIGHT INTO GOLDEN HIGHWAY (R553),

PROCEED STRAIGHT AND ONRAMP ONTO N1 SOUTH, PROCEED AND PASS TOLL GATE, PROCEED AND TURN LEFT INTO GRASMERE PLAZA OFFRAMP, TURN RIGHT INTO JAMES, PROCEED AND TURN LEFT INTO ENNERDALE TAXI RANK, DROP OFF AND LOAD.

RETURN USING SAME ROUTE

7.1.1.4 Naturena Ext 26 (Naturena Ext 26) (Origin), JOHANNESBURG JACK MINCER TAXI RANK (Destination) -GPCOJ(BCTOA)0628(10007X1001KS00119284)0628 FROM SUGAR BUSH STREET, TURN LEFT INTO VISIT STREET, PROCEED AND TURN LEFT INTO HAMILTON STREET, PROCEED STRAIGHT AND TURN LEFT HEFFER STREET, TURN RIGHT INTO OLD GOLDEN HIGHWAY, PROCEED AND ONRAMP INTO N1 NORTH, TURN OFFRAMP LEFT INTO XAVIER ROAD, PROCEED STRAIGHT INTO CROWNWOOD ROAD, TURN RIGHT INTO NORTHAN PARK HIGHWAY ROAD, PROCEED STRAIGHT INTO ALAMEIN ROAD, TURN LEFT INTO LANDSBOROUGH STREET, TURN RIGHT INTO BOOYSENS ROAD, PROCEED STRAIGHT INTO SAUER STREET, TURN RIGHT INTO BREE STREET, TURN LEFT INTO TWIST STREET, TURN LEFT INTO PLEIN STREET, TURN RIGHT INTO WANDERERS STREET, PROCEED AND ENTER RANK AT CNR WANDERERS AND NOORD STREET. RETURN ROUTE:

FROM NOORD STREET TAXI RANK, LOAD, TURN RIGHT INTO TWIST STREET, TURN LEFT INTO WOLMARANS STREET, PROCEED STRAIGHT INTO VILJOEN STREET, PROCEED STRAIGHT INTO SMIT STREET, TURN RIGHT INTO M1 SOUTH, OFFRAMP INTO XAVIER ROAD, TURN RIGHT INTO RING ROAD, TURN RIGHT INTO SMARESPEARE AVENUE, PROCEED INTO SWARTGOUD STREET, PROCEED INTO ENDWELL STREET, TURN RIGHT INTO ENDYMION STREET, PROCEED INTO FELLON STREET, PROCEED INTO ROYAL STREET, TURN RIGHT INTO COLUMBINE AVENUE, TURN LEFT INTO MAIN STREET, TURN RIGHT INTO SAVIER ROAD, TURN LEFT INTO FELLON STREET, PROCEED INTO ROYAL STREET, TURN RIGHT INTO COLUMBINE AVENUE, TURN LEFT INTO MAIN STREET, TURN RIGHT INTO JAN DE NUICKER STREET, TURN RIGHT INTO MALTA ROAD, PROCEED INTO NATURENA STREET, PROCEED AND TURN LEFT INTO BEN STREET, PROCEED AND LEFT INTO VISIT STREET, AND ENTER SUGAR BUSH TAXI RANK, OFFLOAD AND LOAD.

7.1.1.4 Soweto Other (Diepkloof / Meadowlands) (Origin), Johannesburg Other (Johannesburg South) (Destination) -GPCOJ(BCTOA)0615A1(12058V12059J00204401)CHAKANE TAXI RANK, CROSS OVER NICHOLAS STR TO JOIN TEMA STR WHICH CHANGES TO MANDLALA STR, PICK-UP AND OFF-LOAD ALONG THE ROAD, PROCEED STRAIGHT TO TURN LEFT INTO TSOLO STR, THEN LEFT INTO KINGSLEY SITHOLE STR, PICK-UP AND OFF-LOAD ALONG THE ROAD, PROCEED STRAIGHT TO CROSS OVER BASIL ZUMA STR, PROCEED STRAIGHT WITH KINGSLEY SITHOLE, TURN RIGHT INTO NICHOLAS STR, LEFT INTO CHRIS HANI ROAD, PROCEED AND TURN LEFT TO JOIN N1/N12, PROCEED TO JOIN M1 NORTH, OFF-RAMP AT BOOYSENS ROAD, PROCEED TO JOIN SAUER STR, TURN RIGHT INTO PRITCHARD STR, THEN LEFT INTO END STR, LEFT INTO JEEPE STR, THEN RIGHT INTO TROYE STR, PROCEED INTO TWIST STR, AND ENTER THE JACK-MINCER TAXI RANK. LOAD AND RETURN BACK THE SAME.

- 1) AOGPGP0116963 2) MJ MAGWAZA 6109295359080 5
- 4) not available New OL
- 6)
- 7.1.) Proposed List of Routes
- 7.1.1.) Minibus taxi-type service
- 7.1.1.1. DUBE STATION (Origin), VAN ONSELEN (Meadowlands (Zone1-10)) (Destination) -

GPCOJ(MDN)5601(1001YE133N8000058475)FROM DUBE STATION TEMPORARY ALLOCATED TAXI RANK LOAD,TURN RIGHT INTO UMKUZE STREET (CNR UMKHUZE AND BICKLEY STR), TURN LEFT FORBES STREET,PROCEED STRAIGHT AND TURN LEFT INTOVAN ONSELEN ROAD,PROCEED STRAIGHT INTO MEZODO TEMPORARY ALLOCATED TAXI RANK DROP OFF AND LOAD.

5) 1 x 15 (Seating)

3) 30 ANDREW STREET, KENILWORTH,

NOORD TAXI OWNERS ASSOCIATION

Gazette Number: GPGWR147 (15 Jun 2015)

JOHANNESBURG, 2130 MEADOWLANDS DUBE

RETURN ROUTE: FROM TAXI RANK, TURN LEFT INTO VAN ONSELEN STREET CORNER VAN ONSELEN AND ROODEPOORT RD, TURN LEFT INTO BEER HALL, TURN RIGHT INTOI MASEU STREET DROP OFF AND LOAD, TURN RIGHT INTO FORBES STREET, PROCEED STRAIGHT AND JOIN VAN ONSELEN STREET, TURN LEFT INTO FORBES STREET, TURN RIGHT OINTO ODENDAAL ROAD DROP OFF AND LOAD, INTO DUBE STATION TEMPORARY ALLOCATED TAXI RANK.

7.1.1.2. DUBE STATION (Origin), VAN ONSELEN (Meadowlands (Zone1-10)) (Destination) -GPCOJ(MDN)5601.A1(1001YE133N8000058511)5602 FROM DUBE STATION TEMPORARY ALLOCATED TAXI RANK LOAD, TURN RIGHT INTO MKHUZE STREET, TURN LEFT INTO FORBES STREET, PROCEED STRAIGHT AND TURN RIGHT INTO HEALD STREET DROP OFF AND LOAD, PROCEED STRAIGHT AND TURN LEFT INTO MASERU STREET, PROCEED AND TURN LEFT AT THE WHITE CHURCH DROP OFF AND LOAD, TURN RIGHT INTO VAN ONSELEN ROAD TO MEZODO TAXI RANK DROP OFF AND LOAD.

RETURN ROUTE:RETURN BACK THE SAME UNTIL CORNER FORBES STREET AND ODENDAAL ROAD, TURN RIGHT INTO ODENDAAL ROAD OR PROCEED STRAIGHT INTO CORNER BICKLEY AND NDLOVU ROAD,

- 7.1.1.3. DUBE STATION TAXI RANK @ c/o Kumalo Main Rd. and Xorile Street) (Origin), VAN ONSELEN (Meadowlands (Zone1-10)) (Destination) - GPCOJ(MDN)5601.A2(1001YD133N8000058514)5602.A1 FROM DUBE STATION TEMPORARY ALLOCATED TAXI RANK LOAD,TURN RIGHT INTO MKHUZE STREET, TURN LEFT INTO FORBES STREET, PROCEED STRAIGHT AND TURN LEFT INTO VAN ONSELEN ROAD ,PROCEED STRAIGHT INTO MEZODO TECHNICAL COLLEGE TEMPORARY ALLOCATED TAXI RANK(DOBSONVILLE) DROP OFF AND LOAD AND RETURN BACK SAME ROUTE TO DUBE STATION TEMPORARY ALLOCATED TAXI RANK.
- 7.1.1.4. Mzimhlophe Hostel (Modise & Fox Lake str) (Origin), VAN ONSELEN (Dobsonville) (Destination) -GPCOJ(MDN)5602(10007H133Q0Y00058515)FROM MZIMHLOPHE HOSTEL TEMPORARY ALLOCATED TAXI RANK LOAD, TURN RIGHT INTO MODISE STREET, TURN LEFT INTO SAUNDERS ROAD, TURN LEFT INTO HEKROODT CIRCLE, TURN LEFT INTO SAUNDERS ROAD DROP OFF AND LOAD, TURN RIGHT INTO FORBES ROAD DROP OFF AND LOAD, TURN LEFT INTO VINCENT ROAD, TURN RIGHT INTO MNISI STREET DROP OFF AND LOAD, TURN RIGHT INTO MATLALA STREET, TURN LEFT INTO SIBEKO STREET, TURN RIGHT INTO VUZANE STREET, PROCEED STRAIGHT INTO MEZODO TECHNICAL COLLEGE TEMPORARY ALLOCATED TAXI RANK(DOBSONVILLE) DROP OFF AND LOAD.

RETURN ROUTE: FROM MEZODO TAXI RANK, PROCEED STRAIGHT INTO VAN ONSELEN STREET, TURN LEFT INTO VINCENT ROAD, PROCEED STRAIGHT AND JOIN MODISE STREET, TURN LEFT INTO MZIMHLOPHE HOSTEL.

7.1.1.5. Mzimhlophe Hostel (Modise & Fox Lake str) (Origin), VAN ONSELEN (Dobsonville) (Destination) -GPCOJ(MDN)5602.A1(10007H133Q0Y00058516)FROM MZIMHLOPHE HOSTEL TEMPORARY ALLOCATED TAXI RANK LOAD, TURN RIGHT INTO MODISE STREET, TURN LEFT INTO SAUNDERS ROAD, TURN LEFT INTO HEKROODT CIRCLE, TURN LEFT INTO SAUNDERS ROAD DROP OFF AND LOAD, TURN RIGHT INTO FORBES ROAD DROP OFF AND LOAD, PROCEED STRAIGHT INTO VAN ONSELEN ROAD, INTO MEZODO TECHNICAL COLLEGE TEMPORARY ALLOCATED TAXI RANK DOBSONVILLE DROP OFF AND LOAD.

RETURN ROUTE: FROM MEZODO TAXI RANK, PROCEED STRAIGHT INTO VAN ONSELEN STREET, TURN LEFT INTO VINCENT ROAD, PROCEED STRAIGHT AND JOIN MODISE STREET, TURN LEFT INTO MZIMHLOPHE HOSTEL.

7.1.1.6. ROODEPOORT - VAN ONSELEN (Origin), BARAGWANATH HOSPITAL MAIN TAXI RANK (Destination) -GPCOJ(MDN)5603(1A2S2D1001S300058517)FROM MEZODO TECHNICAL COLLEGE TEMPORARY ALLOCATED TAXI RANK CORNER VAN ONSELEN AND ROODEPOORT ROAD LOAD, ONSELEN STREET PROCEED STRAIGHT INTO VAN ONSELEN ROAD DROP OFF AND LOAD,TURN LEFT INTO VINCENT ROAD DROP OFF AND LOAD,TURN RIGHT INTO ODENDAAL ROAD DROP OFF AND LOAD,TURN LEFT INTO HEKROODT CIRCLE DROP OFF AND LOAD , TURN LEFT INTO MARSH STREET DROP OFF AND LOAD,TURN LEFT INTO KENANG STREET,PROCEED STRAIGHT INTO HLONGWANE STREET,TURN RIGHT

INOT HENNESSY STREET DROP OFF AND LOAD, TURN LEFT INTO OLIVER STREET DROP OFF AND LOAD, TURN LEFT INTO MOPHIRING STREET DROP OFF AND LOAD, TURN RIGHT INTO NKWANCA STREET DROP OFF AND LOAD, TURN LEFT INTO ARMITAGE STREET DROP OFF AND LOAD, TURN RIGHT NKWANCA STREET, TURN LEFT INTO MARTHA LOUW STREET, TURN RIGHT MOOKI STREET DROP OFF AND LOAD, TURN LEFT INTO MARTHA LOUW STREET, TURN RIGHT INTO IMMINK DRIVE DROP OFF AND LOAD, PROCEED STRAIGHT AND TURN LEFT INTO "BARAGWANATH ROAD", TURN RIGHT INTO MOHLALA STREET, TURN LEFT INTO "KENTUCKY" TURN LEFT INTO CHRIS HANI BARAGWANATH HOSPITALTAXI RANK DROP OFF AND LOAD.

RETURN ROUTE: FROM TAXI RANK TURN LEFT INTO :BARAGWANATH ROAD"TURN RIGHT INTO IMMINK ROAD, PROCEED STRAIGHT INTO IMMINK DRIVE, TURN LEFT INTO EBEN CUYLER AND PROCEED INTO JACK KLIPIN PROCEED INTO MASUPHA STREET AND TURN RIGHT INTO MOOKI STREET ,TURN LEFT INTO MARTHA LOUW ,TURN RIGHT INTO NKWANCA STREET,TURN LEFT INTO MOPHIRING STREET ,TURN RIGHT INTO OLIVER STREET ,TURN RIGHT INTO HENNESSY STREET,TURN LEFT INTO HLONGWANE STREET AND PROCEED INTO KENANG STREET AND TURN RIGHT INTO MA SH STREET,TURN RIGHT INTO HEKROODT CIRCLE AND TURN RIGHT ODENDAAL STREET ,TURN LEFT INTO VINCENT ROAD ,TURN RIGHT INTO HEALD ROAD ,TURN LEFT INTO MASERU STREET ,PROCEED AND TURN LEFT AT THE WHITE CHURCH ,TURN RIGHT INTO VAN ONSELEN ROAD TO MEZODO TAXI RANK.

ALTENATIVE RETURN ROUTE: FROM TAXI RANK ,TURN LEFT INTO "BARAGWANATH ROAD",TURN RIGHT INTO IMMINK DRIVE, TURN LEFT INTO EBEN CUYLER PROCEED AND TURN LEFT INTO SOWETO HIGHWAY PROCEED STRAIGHT INTO VINCENT ROA D AND TURN RIGHT INTO HEALD ROAD ,TURN LEFT INTO MASERU STREET ,PROCEED AND TURN LEFT AT THE WHITE CHURCH ,TURN RIGHT INTO VAN ONSELEN ROAD TO MEZODO TAXI RANK .

SECOND ALTENATIVE RETURN ROUTE: FROM TAXI RANK TURN LEFT INTO :BARAGWANATH ROAD"TURN RIGHT INTO IMMINK ROAD, PROCEED STRAIGHT INTO IMMINK DRIVE, TURN LEFT INTO BEN NAUDE DRIVE, INTO JACK KLIPIN PROCEED INTO MASUPHA STREET AND TURN RIGHT INTO MOOKI STREET, TURN LEFT INTO MARTHA LOUW, TURN RIGHT INTO NKWANCA STREET, TURN LEFT INTO MOPHIRING STREET, TURN RIGHT INTO OLIVER STREET, TURN RIGHT INTO HENNESSY STREET PROCEED INTO VINCENT ROAD UNTIL MEZODO TAXI RANK.

- 7.1.1.7. PHEFENI TAXI RANK (Origin), HIGHGATE SHOPPING CENTRE TAXI RANK (Destination) -GPCOJ(MDN)5604(1001VK1001XC00058518)FROM PHEFENI TAXI RANK CORNER NDLOVU AND BICKLEY ROAD LOAD, TURN LEFT INTO NDLOVU ROAD,PROCEED STRAIGHT AND TURN RIGHT INTO ODENDAAL ROAD DROP OFF AND LOAD,PROCEED STRAIGHT AND TURN RIGHT INTO HEKROODT CIRCLE DROP OFF AND LOAD, TURN RIGHT SAUNDERS ROAD DROP OFF AND LOAD, PROCEED STRAIGHT INTO MODISE ROAD DROP OFF AND LOAD, PROCEED STRAIGHT INTO SOWETO HIGHWAY, TURN LEFT INTO MAIN ROAD, PROCEED STRAIGHT INTO NEW CANADA ROAD DROP OFF AND LOAD, PROCEED STRAIGHT INTO COMMANDO ROAD,TURN LEFT INTO HIGHGATE TAXI RANK DROP OFF AND LOAD AND RETURN BACK SAME ROUTE TO PHEFENI TAXI RANK CORNER NDLOVU AND BICKLEY ROAD.
- 7.1.1.8. PHEFENI TAXI RANK (Origin), Croesus B (Edison & Kelvin) (Destination) -GPCOJ(MDN)5605(1001VK1000E100058519)FROM PHEFENI TAXI RANK CORNER NDLOVU AND BICKLEY ROAD LOAD, TURN LEFT INTO NDLOVU ROAD,PROCEED STRAIGHT AND TURN RIGHT INTO ODENDAAL ROAD DROP OFF AND LOAD,PROCEED STRAIGHT AND TURN RIGHT INTO HEKROODT CIRCLE DROP OFF AND LOAD, TURN RIGHT SANDERS ROAD DROP OFF AND LOAD, PROCEED STRAIGHT INTO MODISE ROAD DROP OFF AND LOAD, PROCEED STRAIGHT INTO SOWETO HIGHWAY, TURN LEFT INTO MAIN ROAD, PROCEED STRAIGHT INTO NEW CANADA ROAD DROP OFF AND LOAD, PROCEED STRAIGHT INTO COMMANDO ROAD DROP OFF AND LOAD,TURN RIGHT MARAISBURG ROAD DROP OFF AND LOAD, TURN RIGHT INTO CORNER KELVIN STREET KELVIN AND EDISON ROAD AT CROESUS TEMPORARY ALLOCATED TAXI RANK DROP OFF AND LOAD AND RETURN BACK SAME ROUTE UNTIL SOWETO HIGHWAY AND JOIN VINCENT ROAD,TURN LEFT INTO ODENDAAL ROAD,TURN LEFT INTO NDLOVU ROAD INTO TAXI RANK.
- 7.1.1.9. ROODEPOORT VAN ONSELEN (Origin), Johannesburg Taxi Rank (Destination) -GPCOJ(MDN)5606(1A2S2D1000Z300058520)FROM MEZODO TECHNICAL COLLEGE TEMPORARY ALLOCATED TAXI RANK (DOBSONVILLE) LOAD,TURN RIGHT INTO VAN ONSELEN STREET,TURN LEFT INTO VAN ONSELEN CIRCLE DROP OFF AND LOAD,PROCEED STRAIGHT AND JOIN VAN ONSELEN STREET TURN LEFT INTO VINCENT STREET DROP OFF AND LOAD,PROCEED STRAIGHT INTO MODISE STREET,PROCEED STRAIGHT AND JOIN SOWETO HIGHWAY, TURN LEFT INTO MAIN ROAD, PROCEED STRAIGHT AND JOIN NEW CANADA ROAD,TURN RIGHT INTO MAIN REEF ROAD DROP OFF AND LOAD,TURN LEFT INTO LINK ROAD,TURN RIGHT INTO NEW CLARE ROAD,PROCEED STRAIGHT AND JOIN DEVILLE ROAD,PROCEED STRAIGHT AND JOIN PAARLSHOOP ROAD DROP OFF AND LOAD,PROCEED STRIAGHT AND JOIN CENTRAL ROAD DROP OFF AND LOAD,PROCEED STRAIGHT AND JOIN MAIN ROAD DROP OFF AND LOAD,PROCEED STRAIGHT AND JOIN MARKET STREET DROP OFF AND LOAD,TURN LEFT INTO NTEMI PILISO STREET DROP OFF AND LOAD,TURN RIGHT IN TO BREE STREET DROP OFF AND LOAD,TURN LEFT INTO WANDERERS STREET DROP OFF AND LOAD,TURN RIGHT INTO PLEIN STREET,TURN LEFT INTO KLEIN STREET DROP OFF, TURN LEFT INTO THE BRIDGE TAXI RANK DROP OFF AND LOAD.

RETURN ROUTE: FROM TAXI RANK TURN LEFT INTO WANDERERS STREET, TURN RIGHT INTO DE VILIERS

STREET, TURN LEFT INTO LOVEDAY STREET OR HARRISON STREET, TURN RIGHT INTO JEPPE STREET, TURN LEFT INTO MIRRIAM MAKEBA STREET, TURN RIGHT INTO PRESIDENT STREET, TURN LEFT INTO GOCH STREET, TURN RIGHT INTO MAIN STREET AND RETURN BACK SAME ROUTE TO MEZODO TECHNICAL COLLEGE TEMPORARY ALLOCATED TAXI RANK(DOBSONVILLE).

ALTERNATIVE RETURN ROUTE: FROM THE BRIDGE TAXI RANK, TURN LEFT INTO KING GEORGE STREET, TURN LEFT INTO WOLMARANS STREET, TURN LEFT INTO BICCARD STREET, PROCEED STRAIGHT AND JOIN SIMMONDS STREET, TURN RIGHT INTO COMMISSIONER STREET, PROCEED STRAIGHT AND JOIN MAIN REEF ROAD, TURN LEFT INTO NEW CANADA STREET, TURN RIGHT INTO SOWETO HIGHWAY, TURN LEFT INTO MPINGA STREET, TURN LEFT INTO HENNIS STREET, TURN RIGHT INTO RAMU STREET, PROCEED STRAIGHT AND JOIN MLAMBO STREET, TURN LEFT INTO MABITSELA STREET, TURN RIGHT INTO BICKLEY STREET AND NDLOVU STREET INTO THE TAXI RANK,

SECOND ALTERNATIVE RETURN ROUTE: FROM THE BRIDGE TAXI RANK,TURN LEFT INTO KING GEORGE STREET,TURN LEFT INTO WOLMARANS STREET ,PROCEED STRAIGHT INTO M1 SOUTH,PROCEED STRAIGHT INTO M2 WEST, TURN LEFT INTO MAIN REEF ROAD DROP OFF AND LOAD,PROCEED STRAIGHT AND TURN LEFT INTO ROODEPOORT ROAD DROP OFF AND LOAD, TURN LEFT INTO MASERU STREET DROP OFF.

- 7.1.1.1 Ndingilizi B (Matlala Drive) (Origin), JOHANNESBURG METRO MALL TAXI RANK (Destination) -GPCOJ(MDN)5607(1000611001RW00058521)FROM DOROTHY NYEMBE PARK (NDINGILIZA) TEMPORARY ALLOCATED TAXI RANK LOAD, TURN LEFT INTO MNISI STREET, TURN LEFT INTO VINCENT STREET, TURN RIGHT INTO FORBES ROAD, TURN LEFT INTO SAUNDERS ROAD DROP OFF AND LOAD, TURN RIGHT INTO HEKROODT CIRCLE, PROCEED STRAIGHT AND JOIN SAUNDERS ROAD, TURN RIGHT INTO MODISE STREET, PROCEED STRAIGHT AND JOIN SOWETO FREEWAY, PROCEED STRAIGHT AND JOIN OPHIR BOYSEEN STREET, TURN LEFT INTO OPHIR STREET, PROCEED STRAIGHT INTO EARP STREET, PROCEED STRAIGHT AND JOIN WERBER, PROCEED STRAIGHT A ND JOIN WESTEX STREET, PROCEED STRAIGHT AND JOIN NTEMI PILISO STREET, TURN RIGHT INTO BREE STREET INTO METRO MALL TAXI RANK DROP OFF AND LOAD. RETURN ROUTE: FROM METRO MALL TAXI RANK TURN LEFT INTO PIM STREET, TURN LEFT INTO NTEMI PILISO STREET, TURN RIGHT INTO ANDERSON STREET, TURN LEFT INTO PAT MBATHA STREET TURN LEFT INTO FRASER STREET, TURN RIGHT INTO SOWETO HIGHWAY, PROCEED STRAIGHT AND TURN LEFT INTO KLIPSPRUIT VALLEY, TURN RIGHT INTO MARTHA LOUW, TURN RIGHT INTO NKWANCA STREET, TURN RIGHT INTO ARMITAGE STREET, PROCEED STRAIGHT AND JOIN MOKHELE STREET, TURN LEFT INTO MNGOMEZULU STREET, TURN RIGHT INTO NTOMBELA STREET, TURN LEFT INTO NKWANCA STREET, TURN RIGHT INTO MOPHIRING STREET, TURN RIGHT INTO OLIVER STREET, PROCEED STRAIGHT INTO RAMU STREET TEMPORARY ALLOCATED TAXI RANK DROP OFF AND LOAD.
- 7.1.1.1 Meadowlands (Zone1-10) (Diepkloof / Meadowlands) (Origin), RANDBURG TAXI RANK (Destination) -GPCOJ(MDN)5608(12058T1001NU00058522)FROM BEER HALL TEMPORARY ALLOCATED TAXI RANK(MEADOWLANDS) LOAD, TURN RIGHT INTO VAN ONSELEN STREET, PROCEED STRAIGHT INTO VINCENT STREET, PROCEED STRAIGHT AND JOIN MODISE STREET, PROCEED STRAIGHT AND JOIN SOWETO HIGHWAY PROCEED STRAIGHT AND JOIN N1 SOUTH, OFF RAMP INTO NASREC, AND TURN RIGHT INTO RAND SHOW ROAD, TURN RIGHT INTO N1 NORTH PROCEED AND OFF RAMP AND TURN RIGHT INTO HANS STRYDOM DRIVE DROP OFF AND LOAD, PROCEED AND TURN LEFT INTO HILL STREET AND TURN RIGHT INTO KENT STREET, TURN LEFT INTO HARLEY STREET, PROCEED STRAIGHT INTO SELKIRK STREET, TURN LEFT INTO JAN SMUTS STREET, TURN LEFT INTO RANDBURG TAXI RANK DROP OFF AND LOAD AND RETURN BACK SAME ROUTE TO BEER HALL TEMPORARY ALLOCATED TAXI RANK,
- 7.1.1.1 Meadowlands (Zone 1-10) (Diepkloof / Meadowlands) (Origin), RANDBURG TAXI RANK (Destination) -GPCOJ(MDN)5608.A1(12058T1001NU00058523)FROM BEER HALL TEMPORARY ALLOCATED TAXI RANK(MEADOWLANDS) LOAD,TURN RIGHT INTO VAN ONSELEN STREET,PROCEED STRAIGHT INTO VINCENT STREET,PROCEED STRAIGHT AND JOIN MODISE STREET,PROCEED STRAIGHT AND JOIN SOWETO HIGHWAY,TURN LEFT INTO MAIN ROAD,PROCEED STRAIGHT I NTO NEW CANADA STREET,PROCEED STRAIGHT INTO COMMANDO STREET DROP OFF AND LOAD,TURN LEFT INTO MARAISBURG ROAD DROP OFF AND LOAD,ON RAMP INTO N 1 NORTH, AND OFF RAMP INTO HANS STRYDOM DRIVE DROP OFF AND LOAD,PROCEED STRAIGHT AND TURN LEFT INTO HILL STREET AND TURN RIGHT INTO KENT STREET DROP OFF AND LOAD,TURN LEFT INTO HARLEY STREET,PROCEED STRAIGHT INTO SELKIRK STREET, TURN LEFT INTO JAN SMUTS STREET,TURN LEFT INTO RANDBURG TAXI RANK DROP OFF AND LOAD AND RETURN BACK SAME ROUTE TO BEER HALL TEMPORARY ALLOCATED TAXI RANK ,
- 7.1.1.1 Fordsburg (Central Region) (Origin), Johannesburg Taxi Rank (Destination) -GPCOJ(MDN)5609(1205G61000Z300058524)FROM ORIENTAL PLAZA TEMPORARY ALLOCATED TAXI RANK AT MAIN STREET LOAD, TURN LEFT INTO GOCH STREET, TURN RIGHT INTO BREE STREET, PROCEED STRAIGHT AND TURN LEFT INTO WANDERERS STREET, TURN RIGHT INTO PLEIN STREET, TURN LEFT INTO KLEIN STREET, TURN LEFT INTO NOORD STREET AT THE BRIDGE DROP OFF AND LOAD AND RETURN BACK SAME ROUTE TO PLAZA TEMPORARY ALLOCATED TAXI RANK..

RETURN ROUTE: FROM THE BRIDGE TAXI RANK, TURN LEFT INTO KING GEORGE STREET, TURN LEFT INTO WOLMARANS STREET, PROCEED STRAIGHT INTO M1 SOUTH, PROCEED STRAIGHT INTO M2 WEST, TURN LEFT INTO MAIN REEF ROAD DROP OFF AND LOAD AT LEA GLEN, PROCEED STRAIGHT AND TURN LEFT INTO ROODEPOORT ROAD DROP OFF AND LOAD, TURN LEFT INTO MASERU STREET DROP OFF.

7.1.1.1 HEKROODT (Meadowlands (Zone1-10)) (Origin), JEPPE STATION TAXI RANK @ c/o John Page Drive and Main Street) (Destination) - GPCOJ(MDN)5610(134TST1001Y500058525)FROM HEKROODT CIRCLE TEMPORARY ALLOCATED TAXI RANK LOAD, TURN RIGHT INTO HEKROODT ROAD, TURN RIGHT INTO MARSH ROAD, TURN LEFT INTO KENANG STREET, PROCEED STRAIGHT AND JOIN HLONGWANE STREET, TURN RIGHT INTO HENNESSY STREET, TURN LEFT INTO RAMU STREET, TURN RIGHT INTO POKA STREET, TURN RIGHT INTO CARR STREET, TURN RIGHT INTO MODISE ROAD, PROCEED STRAIGHT INTO SOWETO HIGHWAY, PROCEED STRAIGHT AND JOIN OPHIR BOYSENS STREET, TURN LEFT INTO OPHIR STREET, PROCEED STRAIGHT AND JOIN EARP STREET, PROCEED STRAIGHT AND JOIN WESTEX STREET, TURN RIGHT INTO VILLAGE STREET, PROCEED STRAIGHT AND JOIN WEMMER JUBILLE STREET, TURN LEFT INTO END STREET, TURN RIGHT INTO MAIN STREET, PROCEED STRAIGHT AND TURN LEFT INTO JEPPE STATION TAXI RANK DROP OFF AND LOAD.

RETURN ROUTE:FROM THE TAXI RANK TURN LEFT INTO COMMISSIONER STREET,TURN LEFT INTO BETTY STREET,TURN RIGHT INTO PARK STREET,TURN LEFT INTO M2 WEST,OFF RAMP INTO SELBY /RISSIK STREET,PROCEED STRAIGHT INTO TRUMP STREET,TURN LEFT INTO BOOYSENS ROAD,TURN RIGHT INTO MERTZ STREET,TURN LEFT INTO SOWETO HIGHWAY,PROCEED STRAIGHT INTO MODISE STREET,PROCEED STRAIGHT INTO SAUNDERS ROAD,PROCEED STRAIGHT AND TURN LEFT INTO HEKROODT CIRCLE,TURN LEFT INTO SAUNDERS ROAD,TURN RIGHT INTO FORBES STREET,TURN LEFT INTO VINCENT STREET,TURN RIGHT INTO MNISI STREET,TURN RIGHT INTO MATLALA STREET,TURN LEFT INTO SIBEKO STREET,TURN RIGHT INTO VUZANI STREET INTO MEZODO TECHNICAL COLLEGE TEMPORARY ALLOCATED TAXI RANK.

7.1.1.1 CARR (Orlando West) (Origin), Nugget & Commissioner (Nugget & Commissioner) (Destination) -GPCOJ(MDN)5611(134IEQ1000H300058526)FROM CARR TEMPORARY ALLOCATED TAXI RANK LOAD,TURN RIGHT INTO VINCENT ROAD,PROCEED STRAIGHT INTO SOWETO HIGHWAY, PROCEED STRAIGHT AND JOIN OPHIR BOYSENS STREET, TURN LEFT INTO OPHIR STREET, PROCEED STRAIGHT AND JOIN EARP STREET,PROCEED STRAIGHT AND JOIN WESTEX STREET, PROCEED STRAIGHT INTO NTEMI PILISO STREET, TURN RIGHT INTO MARKET STREET, TURN RIGHT INTO NUGGET STREET TEMPORARY ALLOCATED TAXI RANK DROP OFF AND LOAD.

RETURN ROUTE: FROM TEMPORARY ALLOCATED TAXI RANK, TURN LEFT INTO COMMISSIONER STREET, TURN LEFT INTO SIMMONDS STREET, TURN LEFT INTO BOOYENS ROAD, TURN RIGHT INTO HILLIARD STREET, TURN LEFT INTO EARP STREET, TURN RIGHT INTO OPHIR BOOYSENS ROAD, PROCEED STRAIGHT AND JOIN SOWETO HIGHWAY,TURN LEFT INTO CARR STREET TEMPORARY ALLOCATED TAXI RANK.

7.1.1.1 PHEFENI TAXI RANK (Origin), JOHANNESBURG METRO MALL TAXI RANK (Destination) -GPCOJ(MDN)5612(1001VK1001RW00058527)5614 FROM PHEFENI TAXI RANK CORNER NDLOVU AND BICKLEY ROAD LOAD, TURN LEFT INTO NDLOVU ROAD,PROCEED STRAIGHT AND TURN RIGHT INTO ODENDAAL ROAD DROP OFF AND LOAD,PROCEED STRAIGHT AND TURN RIGHT INTO HEKROODT CIRCLE DROP OFF AND LOAD, TURN RIGHT SANDERS ROAD DROP OFF AND LOAD, PROCEED STRAIGHT INTO MODISE ROAD DROP OFF AND LOAD, PROCEED STRAIGHT AND JOIN SOWETO FREEWAY,PROCEED STRAIGHT AND JOIN OPHIR BOYSEEN STREET,TURN LEFT INTO OPHIR STREET,PROCEED STRAIGHT INTO EARP STREET,PROCEED STRAIGHT AND JOIN WERBER,PROCEED STRAIGHT AND JOIN WESTEX STREET,PROCEED STRAIGHT AND JOIN NTEMI PILISO STREET,TURN RIGHT INTO BREE STREET INTO METRO MALL TAXI RANK DROP OFF AND LOAD.

RETURN ROUTE: FROM METRO MALL TAXI RANK TURN LEFT INTO PIM STREET,TURN LEFT INTO NTEMI PILISO STREET,TURN RIGHT INTO ANDERSON STREET,TURN LEFT INTO PAT MBATHA STREET TURN LEFT INTO FRASER STREET,TURN RIGHT INTO SOWETO HIGHWAY, TURN LEFT INTO MPINGA STREET,TURN LEFT INTO HENNIS STREET,TURN RIGHT INTO RAMU STREET,PROCEED STRAIGHT AND JOIN MLAMBO STREET,TURN LEFT INTO MABITSELA STREET,TURN RIGHT INTO BICKLEY STREET AND NDLOVU STREET INTO THE TAXI RANK,

- 7.1.1.1 Meadowlands (Zone1-10) (Diepkloof / Meadowlands) (Origin), Booysens C (Booysens & Menz) (Destination) -GPCOJ(MDN)5613(12058T10009C00058528)FROM MANXUMALO TEMPORARY ALLOCATED TAXI RANK LOAD, PROCEED STRAIGHT AND JOIN HEKROODT CIRCLE DROP OF AND LOAD, TURN RIGHT INTO SAUNDERS ROAD DROP OFF AND LOAD, TURN RIGHT INTO MODISE ROAD DROP OFF AND LOAD, PROCEED STRAIGHT AND JOIN SOWETO HIGHWAY, TURN RIGHT INTO MERTZ STREET DROP OFF AND LOAD, TURN RIGHT INTO BOOYSENS TEMPORARY ALLOCATED TAXI RANK DROP OFF AND LOAD AND RETURN BACK SAME ROUTE TO MANXUMALO TEMPORARY ALLOCATED TAXI RANK .
- 7.1.1.1 Meadowlands (Zone1-10) (Diepkloof / Meadowlands) (Origin), END JEPPE (Destination) -GPCOJ(MDN)5614(12058T1A4P8W00058529)FROM ZONE 5 SHOPS IN NDLOVU ROAD, TURN RIGHT INTO ODENDAAL TURN RIGHT INTO HEKROODT CIRCLE, TURN RIGHT AND JOIN SAUNDERS STREET DROP OFF AND LOAD, TURN RIGHT INTO MODISE STREET DROP OFF AND LOAD, PROCEED STRAIGHT INTO SOWETO HIGHWAY, TURN LEFT INTO MAIN ROAD, DROP OFF AND LOAD, PROCEED STRAIGHT INTO NEW CANADA ROAD DROP OFF AND LOAD, TURN RIGHT INTO MAIN REEF ROAD DROP OFF AND LOAD, PROCEED STRAIGHT INTO COMMISSIONER STREET, PROCEED STRAIGHT INTO MARKET STREET, DROP OFF AND LOAD PROCEED AND TURN LEFT INTO END STREET AND TURN LEFT INTO JEPPE STREET DROP OFF AND LOAD

TEMPORARY ALLOCATED TAXI RANK.

RETURN ROUTE :FROM JEPPE AND END TEMPORARY ALLOCATED TAXI RANK PROCEED INTO JEPPE STREET AND TURN LEFT INTO MOOI STREET AND ON RAMP INTO M2 WEST ,OFF RAMP INTO RISSIK /SELBY ,PROCEED STRAIGHT INTO TRUMP STREET,TURN LEFT INTO BOOYSENS ROAD,TURN RIGHT INTO MERTZ STREET,TURN LEFT INTO SOWETO HIGHWAY,PROCEED AND TURN LEFT INTO MABASOTHO,PROCEED INTO MPINGA AND TURN LEFT INTO HENNESSY STREET,TURN RIGHT INTO RAMU STREET ,PROCEED INTO MLAMBO STREET AND TURN LEFT INTO MABITSELA STREET AND TURN RIGHT INTO BICKLEY STREET,TURN RIGHT INTO NDLOVU DROP OFF LOAD AT ROAD TEMPORARY ALLOCATED TAXI RANK.

- 7.1.1.1 Meadowlands (Zone1-10) (Diepkloof / Meadowlands) (Origin), Fordsburg (Central Region) (Destination) -GPCOJ(MDN)5615(12058T1205G600058530)FROM MEADOWLANDS GAS HOUSE LOAD, TURN LEFT INTO VINCENT ROAD, PROCEED STRAIGHT INTO MODISE STREET, PROCEED STRAIGHT INTO SOWETO HIGHWAY, TURN LEFT INTO MAIN ROAD DROP OFF AND LOAD, PROCEED STRAIGHT INTO NEW CANADA ROAD, TURN RIGHT INTO MAIN REEF ROAD, TURN LEFT INTO PRODUCTION STREET, OR CHURCH STREET, TURN RIGHT INTO INDUSTRIAL STREET,TURN LEFT INTO CHURCH STREET, TURN RIGHT INTO CENTRAL ROAD, PROCEED STRAIGHT INTO MAIN STREET DROP OFF AND LOAD AND RETURN BACK SAME ROUTE TO GAS HOUSE TEMPORARY ALLOCATED TAXI RANK.
- 7.1.1.2 Meadowlands (Zone1-10) (Diepkloof / Meadowlands) (Origin), Johannesburg Taxi Rank (Destination) -GPCOJ(MDN)5616(12058T1000Z300058531)FROM MARKET TEMPORARY ALLOCATED TAXI RANK, TURN RIGHT INTO SHINKHOVA STREET AND TURN LEFT INTO VINCENT STREET, TURN RIGHT INTO FORBES ROAD, TURN LEFT INTO SAUNDERS ROAD DROP OFF AND LOAD, TURN RIGHT INTO HEKROODT CIRCLE, PROCEED STRAIGHT AND JOIN SAUNDERS ROAD, TURN RIGHT INTO MODISE STREET, PROCEED STRAIGHT AND JOIN SOWETO FREEWAY, PROCEED STRAIGHT AND JOIN OPHIR BOYSEEN STREET, TURN LEFT INTO OPHIR STREET, PROCEED STRAIGHT INTO EARP STREET, PROCEED STRAIGHT AND JOIN WERBER, PROCEED STRAIGHT AND JOIN WESTEX STREET, PROCEED STRAIGHT AND JOIN WERBER, PROCEED STRAIGHT AND JOIN WESTEX STREET, PROCEED STRAIGHT AND JOIN TEMI PILISO STREET, TURN RIGHT INTO BREE STREET, PROCEED AND TURN LEFT INTO KLEIN STREET DROP OFF LOAD AT THE BRIDGE TAXI RANK.

RETURN ROUTE : FROM THE BRIDGE TAXI RANK, TURN LEFT INTO KING GEORGE STREET, TURN LEFT INTO WOLMARANS STREET, TURN LEFT INTO BICCARD STREET, PROCEED STRAIGHT AND JOIN SIMMONDS STREET, TURN LEFT INTO BOOYENS ROAD, TURN RIGHT INTO HILLIARD STREET, TURN LEFT INTO EARP STREET, TURN RIGHT INTO OPHIR BOOYSENS ROAD, PROCEED STRAIGHT AND JOIN SOWETO HIGHWAY, PROCEED STRAIGHT INTO MODISE STREET, PROCEED STRAIGHT INTO SAUNDERS ROAD, TURN RIGHT INTO HEKROODT CICLE, TURN RIGHT VAN ONSELEN STREET AND LEFT INTO SHINKOVA STREET AND TURN RIGHT INTO FORBES, LEFT INTO MKHARI, LEFT INTO ZONE 10 COMMUNITY HALL, RIGHT INTO SINKHOVA INTO TEMPORARY ALLOCATED MARKET TAXI RANK AND DROP OFF AND LOAD.

7.1.1.2 Meadowlands (Zone1-10) (Diepkloof / Meadowlands) (Origin), BICCARD (Johannesburg CBD) (Destination) -GPCOJ(MDN)5617(12058T1360LE00058532)FROM MEADOWLANDS SAUNDERS TEMPORARY ALLOCATED TAXI RANK(MANXUMALO) LOAD, PROCEED STRAIGHT INTO SAUNDERS STREET DROP OFF AND LOAD, TURN RIGHT INTO HEKROODT CIRCLE, TURN RIGHT AND JOIN SAUNDERS STREET DROP OFF AND LOAD, TURN RIGHT INTO MODISE STREET DROP OFF AND LOAD, PROCEED STRAIGHT INTO SOWETO HIGHWAY, TURN LEFT INTO MAIN ROAD, DROP OFF AND LOAD, PROCEED STRAIGHT INTO NEW CANADA ROAD DROP OFF AND LOAD, TURN RIGHT INTO MAIN REEF ROAD DROP OFF AND LOAD, PROCEED STRAIGHT INTO COMMISSIONER STREET, PROCEED STRAIGHT INTO MARKET STREET, TURN LEFT INTO SAUER STREET, PROCEED STRAIGHT INTO MARKET STREET, TURN LEFT INTO SAUER STREET, PROCEED STRAIGHT INTO MARKET STREET, TURN LEFT INTO BICAARD STREET TEMPORARY ALLOCATED TAXI RANK DROP OFF AND LOAD.

RETURN ROUTE: FROM TAXI RANK TURN LEFT INTO LEYDS STREET, TURN RIGHT INTO HARRISON STREET, TURN RIGHT INTO ANDERSON STREET, TURN LEFT INTO SIMMONDS STREET, TURN LEFT INTO BOOYENS ROAD, TURN RIGHT INTO HILLIARD STREET, TURN LEFT INTO EARP STREET, TURN RIGHT INTO OPHIR BOOYSENS ROAD, PROCEED STRAIGHT AND JOIN SOWETO HIGHWAY, PROCEED STRAIGHT INTO MODISE STREET, PROCEED STRAIGHT INTO VINCENT ROAD, TURN RIGHT INTO HEALD STREET, TURN LEFT INTO MASERU STREET, TURN RIGHT INTO FORBES STREET, PROCEED STRAIGHT INTO SOTEBA ZONE 9 TEMPORARY ALLOCATED TAXI RANK DROP OFF AND LOAD,

1) AOGPGP0116724 2) TR SELEMELA 5604035788086 9

4) not

4) not available New OL

6)

- 7.1.) Proposed List of Routes
- 7.1.1.) Minibus taxi-type service

- 3) 3689, KHUTSONG, CARLTONVILLE, 2499 CARLETONVILLE UNITED TAXI ASSOCIATION
 5) 1 x 22 (Seating)
 Gazette Number: GPGWR147 (15 Jun 2015)
- 7.1.1.1. CARLETONVILLE MAIN TAXI RANK (Origin), Leratong Hospital Main Taxi Rank (Destination) -GPWRDMCUTA0315(10000M1000CO10049941)FROM CARLETONVILLE MAIN TAXI RANK, TURN RIGHT INTO ONYX DRIVE. PROCEED INTO AGATE STREET. TURN RIGHT INTO AGNEW ROAD, TURN LEFT INTO N12 TO JOHANNESBURG, TURN LEFT INTO R28, PROCEED PASS RANDFONTEIN INTO MAIN REEF ROAD TO KRUGERSDORP, TURN LEFT INTO MONUMENT ROAD, PROCEED INTO KRUGER STREET, TURN LEFT INTO LUIPAARD MAIN TAXI RANK DROP OFF ONLY AND PROCEED LEFT INTO PRETORIA STREET, PROCEED INTO KRUGERSDORP MAIN TAXI RANK, DROP OFF ONLY, PROCEED AND TURN RIGHT INTO R558, PROCEED INTO ADCOCK ROAD, PROCEED INTO LERATONG HOSPITAL MAIN TAXI RANK DROP AND LOAD,

BACK THE SAME ROUTE

7.1.1.2. CARLETONVILLE MAIN TAXI RANK (Origin), Baragwanath Hospital Main Taxi Rank (old Potchefstroom Road) (Destination) - GPWRDMCUTA0312(10000M10008210049939)FROM CARLETONVILLE MAIN TAXI RANK, TURN RIGHT INTO ONYX DRIVE, PROCEED INTO AGATE STREET, TURN RIGHT INTO AGNEW ROAD, TURN LEFT INTO N12 TO JOHANNESBURG, TURN LEFT INTO R68, TURN RIGHT INTO OLD POTCH RD (SOWETO), PROCEED PASS MOROKA POLICE STATION INTO BARAGWANATH HOSPITAL MAIN TAXI RANK, DROP OFF AND LOAD

AND BACK SAME ROUTE.

7.1.1.3. CARLETONVILLE MAIN TAXI RANK (Origin), Tshwane Main Taxi Rank (Bloed Street) (Destination) -GPWRDMCUTA0345(10000M1001EV10049938)FROM CARLETONVILLE MAIN TAXI RANK, TURN RIGHT INTO ONYX DRIVE, TURN LEFT INTO ANNAN ROAD, TURN LEFT INTO STATION STREET, TURN LEFT INTO TARLTON, PROCEED INTO R500 PASS TRAFFIC DEPARTMENT, PASS DE PAN SETTLEMENT, TURN RIGHT INTO N14, TURN RIGHT AT THE T-JUNCTION INTO HEKPOORT/KRUGERSDORP ROAD, TURN LEFT TO REJOIN N14, TURN LEFT AT 4 WAY- STOP AT MULDERSDRIFT GARAGE, DROP OFF ONLY PROCEED AND TURN LEFT INTO CENTURION MAIN TAXI RANK, DROP OFF ONLY, PROCEED INTO R28 AND ENTER BOSMAN STREET TURN RIGHT INTO SOUTHPANSBERG STREET AND ENTER BLOED STREET MAIN TAXI RANK DROP OFF,

RETURN: TURN LEFT INTO SCHUBBAT STREET, PROCEED TO R28, PROCEED AND RETURN BACK THE SAME ROUTE

7.1.1.4. CARLETONVILLE MAIN TAXI RANK (Origin), Blyvoor Mine Taxi Rank (Blyvoor Rank) (Destination) -GPWRDMCUTA0305(10000M10000C00049937)FROM CARLETONVILLE MAIN TAXI RANK, TURN LEFT, INTO ONYX DRIVE, PROCEED, TURN LEFT INTO DOLOMITE DRIVE, PROCEED AND TURN RIGHT INTO N12 / R 29, TURN LEFT INTO BLYVOOR DRIVE, TURN LEFT INTO BLYVOOR VILLAGE MAIN TAXI RANK, DROP OFF AND PICKUP, PROCEED TO NEW VILLAGE SETTLEMENT, TURN RIGHT INTO VALHALLA STREET DROP OFF AND PICK UP, PROCEED INTO 40TH AVE, PROCEED AND CURVE INTO 35TH AVENUE, PROCEED INTO NO. 2 AND NO. 3 MINE TAXI RANK DROP OFF PICKUP

AND BACK SAME ROUTE.

7.1.1.5. CARLETONVILLE MAIN TAXI RANK (Origin), Deelkraal Mine Taxi Rank (Deelkraal) (Destination) -GPWRDMCUTA0319(10000M10000700049935)FROM CARLETONVILLE MAIN TAXI RANK, TURN LEFT INTO ONYX DRIVE. PROCEED AND TURN RIGHT INTO N12/ R29, TURN LEFT INTO WELVERDIEND / EANDSRAND DRIVE, PROCEED AND TURN RIGHT INTO DEELKRAAL DRIVE, PROCEED AND TURN LEFT INTO DEELKRAAL VILLAGE, DROP OFF AND PICK UP AND PROCEED INTO DEELKRAAL MINE MAIN TAXI RANK DROP PICKUP

AND BACK SAME ROUTE.

7.1.1.6. CARLETONVILLE MAIN TAXI RANK (Origin), KHUTSONG EXTENSION 3 MAIN TAXI RANK (NXUMALO STREET) (Destination) - GPWRDMCUTA0303(10000M10000E00049932)FROM CARLETONVILLE MAIN TAXI RANK)TURN RIGHT INTO ONYX DRIVE, PROCEED INTO AGATE STR, TURN RIGHT INTO AGNEW ROAD, TURN LEFT INTO N12 TO JOHANNESBURG, TURN RIGHT INTO R558, TURN LEFT AND PROCEED ACROSS RAILWAY LINE INTO LENASIA DRIVE, ENTER LENASIA MAIN TAXI RANK DROP OFF AND PROCEED INTO NERVANE DRIVE, TURN RIGHT INTO N12, TURN LEFT INTO SOUTH GATE SHOPPING MALL MAIN TAXI RANK, DROP OFF ONLY, RETURN TO N12, PROCEED AND TURN LEFT INTO RISSIK STREET, PROCEED AND TURN RIGHT INTO DE VILLIERS STR... PROCEED AND TURN LEFT INTO WANDERES STREET, PROCEED AND TURN LEFT INTO PARK CITY MAIN TAXI RANK DROP OFF LOAD

AND BACK SAME ROUTE.

7.1.1.7. CARLETONVILLE MAIN TAXI RANK (Origin), MPONENG MINE TAXI RANK (Western Deep levels South) (Destination) -GPWRDMCUTA0324(10000M1001EZ00049950)FROM CARLTONVILLE MAIN TAXI RANK, TURN RIGHT INTO ONYX DRIVE, TURN RIGHT INTO ANNAN ROAD, PROCEED INTO R500, PROCEED TO WALMASERU SETTLEMENT, DROP OFF AND PICK UP, TURN RIGHT INTO PRIVATE ROAD AND PROCEED TO MPONENG MINE TAXI RANK AND

RETURN THE SAME ROUTE

- 7.1.1.8. CARLETONVILLE MAIN TAXI RANK (Origin), DEPAN FARMS AND BRANDVLEI FARMS (Destination) -GPWRDMCUTA0329(10000M1001F100049951)FROM CARLTONVILLE MAIN TAXI RANK, TURN RIGHT ONXY DRIVE, TURN RIGHT INTO ANNAN ROAD, PROCEED INTO STATION STREET, TURN LEFT INTO VAN ZYL STREET, LOAD, TURN LEFT INTO ADA ROAD, PROCEED INTO R500, PROCEED TO DEPAN FARMS, DROP OFF AND LOAD, PROCEED PASS FOURWAY STOP, TURN RIGHT INTO KRUGERSDORP ROAD, PROCEED TO BRANDTVLEI, DROP OFF AND PICK UP AT BRANDTVLEI GARAGE, MAKE A U-TURN AND RETURN BACK THE SAME ROUTE
- 7.1.1.9. CARLETONVILLE MAIN TAXI RANK (Origin), NEW INDUSTRIAL (HAWLAGE STREET TAXI RANK) (Destination) -GPWRDMCUTA0333(10000M1001EX00049952)FROM CARLTONVILLE MAIN TAXI RANK, TURN RIGHT INTO ONYX DRIVE, PROCEED INTO ARGATE STREET, TURN RIGHT INTO AGNEW ROAD, PROCEED ACROSS RAILWAY LINE, TURN LEFT INTO HAWLAGE STREET, PROCEED AND ENTER INTO INDUSTRIA AREA HAWLAGE STREET TAXI RANK,

RETURN THE SAME ROUTE

7.1.1.1 KHUTSONG EXTENSION 3 MAIN TAXI RANK (NXUMALO STREET) (Origin), WELVERDIEND MAIN TAXI RANK (on 10th Avenue) (Destination) - GPWRDMCUTA0336(10000E10000100049953)FROM KHUTSONG MAIN TAXI RANK ON NXUMALO STREET, TURN LEFT INTO NZWANZWA DRIVE, PROCEED AND TURN RIGHT INTO SOMPANE DRIVE, PROCEED AND TURN RIGHT INTO WEVERDIEND ROAD, DROP OFF AND LOAD, PROCEED AND TURN LEFT INTO SEVENTEETH AVENUE, TURN RIGHT INTO TENTH AVENUE, PROCEED AND ENTER THE WELVERDIEND MAIN TAXI RANK ON 10TH AVENUE,

RETURN BACK THE SAME ROUTE

7.1.1.1 KHUTSONG EXTENSION 3 MAIN TAXI RANK (NXUMALO STREET) (Origin), Carletonville Taxi Rank (EXT 7& 9) (Destination) - GPWRDMCUTA0334(10000E1001EW00049954)FROM KHUTSONG MAIN TAXI RANK ON NXUMALO STREET, TURN LEFT INTO NZWANZWA DRIVE, PROCEED AND TURN RIGHT INTO SOMPANE DRIVE, TURN LEFT INTO WELVERDIEND ROAD, PROCEED AND TURN RIGHT INTO R500, PROCEED AND TURN LEFT AFTER THE BRIDGE INTO STATION STREET, PROCEED AND TURN LEFT INTO PAUL KRUGER STREET, TURN RIGHT INTO ONYX DRIVE, TURN RIGHT INTO CORRONATION STREET, TURN LEFT INTO BLOUBERG STREET, DROP OFF AND PICK UP ALL THE WAY

AND RETURN ALONG THE SAME ROUTE

7.1.1.1 KHUTSONG EXTENSION 3 MAIN TAXI RANK (NXUMALO STREET) (Origin), Carletonville Taxi Rank (EXT 7& 9) (Destination) - GPWRDMCUTA0335(10000E1001EW00049955)FROM KHUTSONG MAIN TAXI RANK ON NXUMALO STREET, TURN LEFT INTO NZWANZWA DRIVE, PROCEED AND TURN RIGHT INTO SOMPANE DRIVE, TURN LEFT INTO WELVERDIEND ROAD, PROCEED AND TURN RIGHT INTO R500, PROCEED AND TURN LEFT AFTER THE BRIDGE INTO STATION STREET, PROCEED AND TURN LEFT INTO PAUL KRUGER STREET, TURN RIGHT INTO ONYX DRIVE, TURN RIGHT INTO CORRONATION STREET, TURN LEFT INTO BLOUBERG STREET, DROP OFF, PICK UP ALL THE WAY ON RETURN DROP OFF AND PICK UP AT CHECKER'S STORE

ON RETURN DROP OF LAND FICK OF AT CHECKERS

AND RETURN ALONG THE SAME ROUTE

7.1.1.1 CARLETONVILLE MAIN TAXI RANK (Origin), HARMONY GOLD MINE TAXI RANK (Destination) -GPWRDMCUTA0337(10000M1001EY00049956)FROM THE CARLETONVILLE MAIN TAXI RANK, TURN LEFT INTO ONYX DRIVE. PROCEED TO CHECKERS, DROP OFF AND LOAD, PROCEED AND TURN RIGHT INTO N12 / R29, PROCEED AND TURN LEFT INTO HARMONEY DRIVE, PROCEED INTO HARMONY MINE NO.1 TAXI RANK, DROP OFF AND PICK UP, RETURN TO HARMONY DRIVE AND PROCEED TO HARMONY MINE NO. 3 TAXI RANK DROP AND PICK UP,

RETURN THE SAME ROUTE

7.1.1.1 CARLETONVILLE MAIN TAXI RANK (Origin), WESTONARIA MAIN TAXI RANK (DAVIES STREET) (Destination) -GPWRDMCUTA0338(10000M1000VO10049942)FROM CARLETONVILLE MAIN TAXI RANK, TURN RIGHT INTO ONYX DRIVE, PROCEED INTO AGATE STREET. TURN RIGHT INTO AGNEW ROAD, TURN LEFT INTO N12, PROCEED AND TURN RIGHT INTO BLIGNAUT LAAN, PROCEED INTO VAN REEBECK STREET, TURN LEFT INTO

DAVIE STREET, PROCEED AND ENTER THE WESTONARIA MAIN TAXI RANK,

RETURN THE SAME ROUTE

7.1.1.1 CARLETONVILLE MAIN TAXI RANK (Origin), COROBRICKOR MAIN TAXI RANK (Destination) -GPWRDMCUTA0328(10000M1001F000049944)FROM CARLETONVILLE MAIN TAXI RANK, TURN RIGHT INTO ONYX DRIVE, PROCEED INTO AGATE STREET. TURN RIGHT INTO AGNEW ROAD, TURN LEFT INTO N12, PROCEED TO CEMENTATION, DROP OFF ONLY, PROCEED AND TURN RIGHT INTO LEEUWPOORT DRIVE, PROCEED TO LEEUWPOORT SQUATERS CAMP, PROCEED TO LEEUWPOORT MAIN TAXI RANK, DROP-PICKUP, AND REJOIN LEEUWPOORT DR. TURN RIGHT INTO N12, TURN LEFT INTO COROBRICKOR MAIN TAXI RANK

AND BACK THE SAME ROUTE

7.1.1.1 CARLETONVILLE MAIN TAXI RANK (Origin), WELVERDIEND MAIN TAXI RANK (on 10th Avenue) (Destination) -GPWRDMCUTA0304(10000M10000100049945)FROM CARLETONVILLE MAIN TAXI RANK, TURN RIGHT INTO ONYX DRIVE, TURN LEFT INTO ANNAN ROAD, AND TURN LEFT INTO STATION STREET. PROCEED INTO OBERHOLZER MAIN TAXI RANK PICKUP ONLY, AND PROCEED PASS FRIENDLY SUPERMARKET, PROCEED INTO R501, PROCEED PASS WELVERDIEND POLICE STATION, OFFLOAD AND PICK UP, MAKE A U-TURN AT POLICE STATION AND REJOIN R501, TURN LEFT AND CROSS RAIL-LINE INTO 17TH AVENUE, TURN LEFT INTO 10TH AVENUE, TURN RIGHT INTO WELVERDIEND MAIN TAXI RANK AND

RETURN USING SAME ROUTE

7.1.1.1 CARLETONVILLE MAIN TAXI RANK (Origin), EAST DRIEFONTEIN MINE TAXI RANK (Driefontein) (Destination) -GPWRDMCUTA0321(10000M10000P00049946)FROM CARLETONVILLE MAIN TAXI RANK,TURN RIGHT INTO ONYX DRIVE, PROCEED INTO AGATE STREET, TURN RIGHT INTO AGNEW ROAD, TURN LEFT INTO N12, PROCEED TO CEMENTATION, DROP OFF, PROCEED AND TURN RIGHT INTO LEEUWPOORT DRIVE, TURN RIGHT INTO EAST DRIEFONTEIN MINE TAXI RANK AND

BACK THE SAME ROUTE.

- 7.1.1.1 CARLETONVILLE MAIN TAXI RANK (Origin), WESTDRIEFONTEIN MINE TAXI RANK (Westdriefontein) (Destination) -GPWRDMCUTA0322(10000M10000Q00049947)FROM CARLETONVILLE MAIN TAXI RANK, TURN RIGHT INTO ONYX DRIVE, PROCEED INTO AGATE STREET, TURN RIGHT INTO AGNEW ROAD, TURN LEFT INTO N12, TURN RIGHT INTO PRIVATE ROAD, DROP OFF AT MARRIED COUTERS, PROCEED TO NO. 4 MINE TAXI RANK, DROP OFF AND PICK UP, RETURN THE SAME ROUTE
- 7.1.1.1 CARLETONVILLE MAIN TAXI RANK (Origin), KHUTSONG EXTENSION 3 MAIN TAXI RANK (NXUMALO STREET) (Destination) - GPWRDMCUTA0331(10000M10000E00049948)FROM CARLTONVILLE MAIN TAXI RANK, LOAD, TURN RIGHT INTO ONYX DRIVE, TURN LEFT ANNAN ROAD,TURN LEFT INTO SOUTH STREET, TURN RIGHT INTO ADA STREET, PROCEED AND TURN LEFT INTO WELVERDIEND ROAD, TURN LEFT INTO KHUTSONG SOUTH MAIN TAXI RANK. DROP AND PICK UP, TURN RIGHT INTO SOMPANO STREET, PROCEED AND TURN LEFT INTO MOFOBE STREET, TURN LEFT INTO NXUMALO DRIVE, PROCEED AND TURN RIGHT INTO NZWANZWA DRIVE, TURN LEFT INTO NXUMALO DRIVE, PROCEED INTO KHUTSONG MAIN TAXI RANK ON NXUMALO STREET, DROP OFF AND LOAD,

RETURN THE SAME ROUTE

- 7.1.1.2 CARLETONVILLE MAIN TAXI RANK (Origin), Khutsong South Taxi Rank (Khutsong South) (Destination) -GPWRDMCUTA0303A(10000M10000800049949)FROM CARLTONVILLE MAIN TAXI RANK, LOAD, TURN RIGHT INTO ONYX DRIVE, TURN LEFT INTO ANNAN ROAD, PROCEED AND TURN LEFT INTO SOUTH STREET, TURN RIGHT INTO ADA STREET, PROCEED AND TURN RIGHT INTO OBERHOLZER MAIN TAXI RANK, LOAD AND PROCEED PASS TRAFFIC DEPARTMENT AND JOIN R500, TURN LEFT INTO WELVERDIEND ROAD AND PROCEED TO WATERSEDGE GARAGE, DROP OFF, PROCEED TO LIVING GOLD, DROP OFF AND LOAD, PROCEED AND TURN LEFT INTO KHUTSONG SOUTH MAIN TAXI RANK,DROP OFF AND LOAD ALTERNATE TO ROUTE GPWRDMCUTA0303
- 7.1.1.2 CARLETONVILLE MAIN TAXI RANK (Origin), JOHANNESBURG PARK CITY MAIN TAXI RANK (Destination) -GPWRDM(CUTA)0313(10000M1001S010119737)FROM CARLETONVILLE MAIN TAXI RANK)TURN RIGHT INTO ONYX DRIVE, PROCEED INTO AGATE STR, TURN RIGHT INTO AGNEW ROAD, TURN LEFT INTO N12 TO JOHANNESBURG, TURN RIGHT INTO R558, TURN LEFT AND PROCEED ACROSS RAILWAY LINE INTO LENASIA DRIVE, ENTER LENASIA MAIN TAXI RANK DROP OFF AND PROCEED INTO NERVANE DRIVE, TURN RIGHT INTO N12, TURN LEFT INTO SOUTH GATE SHOPPING MALL MAIN TAXI RANK, DROP OFF ONLY, RETURN TO N12, PROCEED AND TURN LEFT INTO RISSIK STREET, PROCEED AND TURN RIGHT INTO DE VILLIERS STR.. PROCEED AND TURN LEFT INTO WANDERES STREET, PROCEED AND TURN LEFT INTO PARK CITY MAIN TAXI RANK DROP OFF LOAD

AND BACK SAME ROUTE.

1

1) AOGPGP0116891 2) MPHO BENNET DAVID MADUNA 7 7309025353085

4) not available New OL

6)

7.1.) Proposed List of Routes

7.1.1.) Minibus taxi-type service

- 861 KHUTSONG TOWNSHIP, CARLETONVILLE, CARLETONVILLE, 2499 CARLETONVILLE LOCAL AND LONG DISTANCE TAXI ASSOCIATION
 1 x 15 (Seating)
 Gazette Number: GPGWR147 (15 Jun 2015)
- 7.1.1.1. KHUTSONG MAIN TAXI RANK (Origin), ELANDSRAND GOLD MINE TAXI RANK (Destination) -GPWRDMCALLDTA0223(1001II1001HC00050845)AFROM KHUTSONG TAXI RANK, LOAD, PROCEED STRAIGHT TO FOURWAY AND TURN LEFT INTO WONDERFONTEIN ROAD. AT THE T-JUNCTION, TURN RIGHT TO R500 ROAD, PROCEED OVER THE HIGH-WAY, PROCEED STRAIGHT TO ADA STREET, STRAIGHT TO CARBON STREET. AT THE ROBOT, TURN RIGHT TO ONYX DRIVE AND TURN LEFT INTO REDIUM STREET, AT T-JUNCTION, TURN RIGHT TO KAOLIN STREET, AT THE FOURWAY STOP TURN INTO DOLOMITE. PROCEED STRAIGHT TO T-JUNCTION, TURN RIGHT INTO POTCH & J-BURG ROAD, PROCEED AND TURN LEFT INTO BLYVOOR ROAD, PROCEED TO ELANDSRAND ROAD AND TURN LEFT TO ELANDSRAND GOLD MINE, DROP OFF AND LOAD, AND RETURN BACK SAME ROUTE TO KHUTSONG TAXI RANK.
- 7.1.1.2. CARLETONVILLE MAIN TAXI RANK (Origin), ELANDSRAND MINE TEMPORARY TAXI RANK (Destination) -GPWRDMCALLDTA0222(10000M1001IH00050844)FROM CARLTONVILLE MAIN TAXI RANK, LOAD TURN RIGHT INTO OSMIUM STREET, TURN LEFT INTO RADIUM STREET, TURN RIGHT INTO KAOLIN STREET, ENTER DOLLOMITE STREET, PROCEED UNTIL T-JUNX, TURN RIGHT INTO POSCHEFSTROOM ROAD, PROCEED UNTILL BLYFOR MINE, PROCEED UNTIL ELANDRAND MINE BOOM GATE, PROCEED AND ENTER THE ELANDSRAND MINE TAXI RANK, DROP OFF AND LOAD, AND RETURN BACK THE SAME ROUTE.
- 7.1.1.3. CARLETONVILLE MAIN TAXI RANK (Origin), WESTERN DEEP MINE SHAFT 2,3,9 MINES (Destination) -GPWRDMCALLDTA0203(10000M1001IG00050843)CARLETONVILLE MAIN TAXI RANK, LOAD, TURN LEFT INTO OSMIUM STREET, TURN RIGHT INTO ANNAN ROAD, PROCEED TO CALTON JONES, OFFLOAD AND LOAD, PROCEED 007, OFFLOAD AND LOAD,PROCEED TO R500 TO LESLEY WILLIAM, OFFLOAD AND PICK UP, TURN RIGHT INTO WESTERN DEPP LEVEL BOOM GATE, PROCEED TO MINE SHAFTS 2,3,9 TAXI RANK, DROP OFF AND LOAD, RETURN THE SAME USING ROUTE

1) AOGPGP0116859 2) T.E MOSIROE 5309305273088

6

4) not available New OL

6)

- 7.1.) Proposed List of Routes
- 7.1.1.) Minibus taxi-type service

 6659 ZONE 12, SEBOKENG, VEREENIGING, 1983 Get Ahead Transporters Taxi Association
 1 x 11 (Seating)

Gazette Number: GPGWR147 (15 Jun 2015)

7.1.1.1. Vaal Technikon Taxi Rank (Vaal Triangle Technikon) (Origin), VEREENIGING MAIN TAXI RANK (Destination) -GPSDMGAT0406 A(10001K1001GD00193577)FROM VAAL TECHNIKON TAXI RANK LOAD, TURN RIGHT INTO COLONEL GORDONS STREET, TURN RIGHT INTO ANDRIES POTGIETER BLVD DROP OFF AND LOAD PROCEED STRAIGHT TURN LEFT INTO HENDRICK VAN ECK STREET DROP OFF AND LOAD, PROCEED STRAIGHT INTO NORTH WEST UNIVERSITY, OFF-LOAD AND LOAD, PROCEED AND TURN LEFT INTO ESCOURT STREET, PROCEED STRAIGHT AND TURN RIGHT INTO BARRAGE STREET PROCEED STRAIGHT AND JOIN VOORTREKKER STREET DROP OFF AND LOAD AT RAND WATER MINI TAXI RANK, PROCEED STRAIGHT AND TURN RIGHT INTO BEACONSFIELD AVENUE, PROCEED STRAIGHT INTO VEREENIGING TAXIDO JUNCTION TAXI RANK DROP OFF AND LOAD. RETURN ROUTE: TURN LEFT INTO UNION ROAD, TURN RIGHT INTO LIVINGSTONE, TURN LEFT INTO

VOORTREKKER STREET PROCEED STRAIGHT AND JOIN R42 IN VANDERBIJLPARK AND RETURN BACK SAME ROUTE TO VAAL TECHNICKON TAXI RANK.

- 7.1.1.2. Bophelong Taxi Rank (Bophelong (Jabavu & Moroka)) (Origin), VEREENIGING TAXIDO JUCTION TAXI RANK (Destination) - GPSDMGAT0404(10001C10011300050864)FROM BOPHELONG TAXI RANK ON METHEWS STREET TURN LEFT MOSAKA STREET TURN RIGHT INTO DUBE STREET TURN RIGHT INTO GOLDEN HIGHWAY TURN LEFT INTO R42 SANTA MARIA DROP OFF CORNER FRIKKIE MEYER BLVD DROP OFF CORNER LOUIS TRICHARDT CORNER ANDRIES POTGIETER BLVD DROP OFF AT PICK 'N PAY ROBOTS (BARRAGE ROAD) DROP OFF AND LOAD, PROCEED STRAIGHT UNTIL VEREENIGING ON VOORTREKKER STREET, AT RAND WATER MINI TAXI RANK DROP OFF AND LOAD PROCEED STRAIGHT UNTIL TURN RIGHT INTO BEACONSFIELD AND DROP OFF PROCEED INTO TAXIDO JUNCTION TAXI RANK PLATFORM 11 AND 12 DROP OFF AND LOAD. IN RETURN, TURN LEFT INTO UNION ROAD RIGHT INTO LIVINGSTONE LEFT INTO VOORTREKKER STREET PROCEED STRAIGHT AND JOIN R42 IN VANDERBIJLPARK TURN RIGHT INTO GOLDEN HIGHWAY TURN LEFT INTO DUBE STREET RIGHT INTO MOSAKA STREET INTO METHEWS STREET INTO BOPHELONG TAXI RANK.
- 7.1.1.3. VEREENIGING TAXIDO JUCTION TAXI RANK (Origin), BOPHELONG EXTENSION (MOVHANGO) TEMPORARY ALLOCATED TAXI RANK (Destination) - GPSDMGAT0405A2(10011310000T00050870)FROM VEREENIGING TAXIDO JUNCTION TAXI RANK LOAD,TURN LEFT INTO UNION ROAD RIGHT INTO LIVINGSTONE LEFT INTO VOORTREKKER STREET PROCEED STRAIGHT AND JOIN R42,TURN RIGHT INTO ESCOURT ROAD,TURN LEFT INTO PLAYFAIR ROAD ALONG THE ROUTE DROP OFF AND LOAD,TURN RIGHT INTO WESTING HOUSE BLVD DROP OFF AND LOAD,PROCEED STRAIGHT INTO FARADAY BLVD,TURN RIGHT INTO GENERAL HERTZ STREET,TURN LEFT INTO STEVENS STREET DROP OFF AND LOAD,TURN LEFT INTO MC COLM BLVD,PROCEED STRAIGHT AND JOIN CURRIE STREET,PROCEED STRAIGHT AND JOIN DUBE STREET,TURN RIGHT INTO LULUM MQAYI, TURN LEFT INTO CURRIE BLVD PROCEED STRAIGHT ALONG THEROUTE DROP OFF AND LOAD,TURN LEFT INTO NELSON MANDELA DRIVE,ALONG THE ROUTE DROP OFF AND LOAD,PPROCEED STRAIGHT INTO BOPHELONG EXTENSION 18 TEMPORARY ALLOCATED TAXI RANK (BONANI).
- 7.1.1.4. VEREENIGING TAXIDO JUCTION TAXI RANK (Origin), Bophelong Taxi Rank (Bophelong (Jabavu & Moroka)) (Destination) - GPSDMGAT0405A1(1001I310001C00050868)FROM VEREENIGING TAXIDO JUNCTION TAXI RANK LOAD, TURN LEFT INTO UNION ROAD RIGHT INTO LIVINGSTONE LEFT INTO VOORTREKKER STREET PROCEED STRAIGHT AND JOIN R42, TURN RIGHT INTO ESCOURT ROAD, TURN LEFT INTO PLAYFAIR ROAD ALONG THE ROUTE DROP OFF AND LOAD, TURN RIGHT INTO ANDRIES POTGIETER BLVD, TURN LEFT INTO DELFOS ROAD, TURN LEFT INTO NELSON MANDELA DRIVE ALONG THE ROUTE DROP OFF AND LOAD, PROCED STRAIGHT INTO BOPHELONG EXTENSION 18 TEMPORARY ALLOCATED TAXI RANK (BONANI).
- 7.1.1.5. BOIPATONG TJHABATSATSI TAXI RANK (Origin), VEREENIGING TAXIDO JUNCTION TAXI RANK (Destination) -GPSDMGAT0403(12057B1205S200050861)FROM BOIPATONG TJHABATSATSI TAXI RANK LOAD, TURN RIGHT INTO FRIKKIE MEYER BLVD, TURN RIGHT INTO R54, TURN RIGHT INTO R28, PROCEED AND JOIN BEACONSFIELD AVENUE CORNER VOORTREKKER AND BEACONSFIELD DROP OFF PROCEED INTO VEREEENIGING TAXIDO JUNCTION TAXI RANK PLATFORM 11 AND 12 DROP OFF AND LOAD. RETURN ROUTE: FROM THE RANK TURN RIGHT INTO UNION STREET, TURN LEFT INTO SENATOR MARK STREET, PROCEED STRAIGHT AND RIGHT INTO BOTHA AVENUE TURN LEFT INTO SENATOR MARK ALTERNATIVE RETURN ROUTE TO BOIPATONG TJHABATSATSI TAXI RANK. ALTERNATIVE RETURN ROUTE:FROM THE RANK TURN LEFT INTO UNION STREET, TURN LEFT INTO R42, TURN RIGHT INTO ANDRIES POTGIETER STREET, TURN LEFT INTO MAMELODI STREET, TURN RIGHT INTO LEKOA STREET, TURN LEFT INTO UMZIMVUBU STREET, TURN RIGHT INTO LEKOA STREET, PROCEED STRAIGHT INTO BOIPATONG TJHABATSATSI TAXI RANK. SECOND ALTERNATIVE RETURN ROUTE: FROM THE RANK TURN LEFT INTO UNION STREET, TURN LEFT INTO BOIPATONG TJHABATSATSI TAXI RANK.

R42, TURN RIGHT INTO ANDRIES POTGIETER STREET, TURN LEFT INTO PLAYFAIR STREET, TURN RIGHT INTO WESTING HOUSE BLVD, TURN RIGHT INTO FRIKKIE MEYER STREET, TURN RIGHT INTO NOBLE BLVD, TURN

RIGHT INTO BOIPATONG TJHABATSATSI TAXI RANK.

- 7.1.1.6. BOIPATONG TAXI RANK (Origin), VEREENIGING TAXIDO JUCTION TAXI RANK (Destination) -GPSDMGAT0402(12057B1001I300050858)FROM BOIPATONG TAXI RANK IN UMZIMVUMBU STREET TURN LEFT LEKOA STREET TURN LEFT INTO SEKATI STREET LOAD, TURN RIGHT INTO ANDRIES POTGIETER STREET,TURN RIGHT INTO R28 PROCEED AND JOIN BEACONSFIELD AVENUE DROP OFF CORNER VOORTREKKER AND BEACONSFIELD PROCEED INTO VEREENIGING TAXIDO JUNCTION TAXI RANK PLATFORM 11 AND 12 DROP OFF AND LOAD AND RETURN THE SAME ROUTE TO BOIPATONG TAXI RANK.
- 7.1.1.7. VANDERBIJLPARK CIVIC CENTRE TAXI RANK (Origin), VEREENIGING TAXIDO JUCTION TAXI RANK (Destination) -GPSDMGAT0401(1204UU1001I300050857)FROM VANDERBIJLPARK CIVIC CENTRE TAXI RANK TURN LEFT INTO GENERAL SMUTS AVENUE PROCEED AND JOIN PLAY FAIR BLVD LOAD TURN RIGHT INTO ANDRIES POTGIETER BLVD,TURN RIGHT INTO VAAL TECHNIKON TAXI RANK DROP OFF AND LOAD,TURN RIGHT INTO COLONEL DORDON STREET,TURN LEFT INTO ANDRIES POTGIETER STREET,TURN RIGHT INTO R42 AT PICK 'N PAY ROBOTS (BARRAGE ROAD) DROP OFF AND LOAD, PROCEED STRAIGHT UNTIL VEREENIGING ON VOORTREKKER STREET, AT RAND WATER MINI TAXI RANK DROP OFF AND LOAD PROCEED STRAIGHT UNTIL TURN RIGHT INTO BEACONSFIELD AND DROP OFF PROCEED INTO TAXIDO JUNCTION TAXI RANK PLATFORM 11 AND 12 DROP OFF AND LOAD. RETURN ROUTE:TURN LEFT INTO UNION ROAD RIGHT INTO LIVINGSTONE LEFT INTO VOORTREKKER STREET

RETURN ROUTE: TURN LEFT INTO UNION ROAD RIGHT INTO LIVINGSTONE LEFT INTO VOORTREKKER STREET PROCEED STRAIGHT AND JOIN R42 IN VANDERBIJLPARK, TURN LEFT INTO ANDRIES POTGIETER STREET, TURN RIGHT INTO COLONEL GORDON STREET DROP OFF AND LOAD, TURN LEFT INTO ANDRIES POTGIETER BLVD AND DROP OFF TURN LEFT AND JOIN PLAY FLAIR BLVD DROP OFF TURN RIGHT INTO LIVINGSTONE AND DROP OFF LEFT INTO HANS STRYDOM INTO CIVIC CENTRE TAXI RANK.

- 7.1.1.8. VEREENIGING TAXIDO JUCTION TAXI RANK (Origin), BOPHELONG EXTENSION (MOVHANGO) TEMPORARY ALLOCATED TAXI RANK (Destination) - GPSDMGAT0405A(1001I310000T00050866)FROM VEREENIGING TAXIDO JUNCTION TAXI RANK LOAD,TURN LEFT INTO UNION ROAD RIGHT INTO LIVINGSTONE LEFT INTO VOORTREKKER STREET PROCEED STRAIGHT AND JOIN R42, PROCEED STRAIGHT ALONG THE ROUTE DROP OFF AND LOAD AT CORNER ESCOURT ROAD,ANDRIES POTGIETER STREET,LOUIS TRICHART, FRIKKIE MEYER STREET,VAAL MALL,TURN RIGHT INTO R57, PROCEED STRAIGHT AND TURN LEFT INTO DUBE STREET,TURN RIGHT INTO CURRIE BLVD,ALONG THE ROUTE DROP OFF AND LOAD,PROCEED STRAIGHT AND TURN RIGHT INTO MANDELA DRIVE,ALONG THE ROUTE DROP OFF AND LOAD,PROCEED STRAIGHT AND TURN RIGHT INTO DELFOS BLVD,TURN LEFT INTO R57,TURN LEFT INTO R42,TURN LEFT INTO MANDELA DRIVE,TURN RIGHT INTO DAVID MTIMKHULU STREET,PROCEED STRAIGHT AND JOIN MANDELA DRIVE ALONG THE ROUTE DROP OFF AND LOAD,PROCEED STRAIGHT INTO BOPHELONG EXTENSION 18 TEMPORARY ALLCATEDTAXI RANK AND RETURN BACK SAME ROUTE TO VEREENIGING TAXIDO JUNCTION TAXI RANK.
- 7.1.1.9. VEREENIGING TAXIDO JUCTION TAXI RANK (Origin), BOPHELONG EXTENSION (MOVHANGO) TEMPORARY ALLOCATED TAXI RANK (Destination) - GPSDMGAT0405(10011310000T00050865)FROM VEREENIGING TAXIDO JUNCTION TAXI RANK LOAD, TURN LEFT INTO UNION ROAD RIGHT INTO LIVINGSTONE LEFT INTO VOORTREKKER STREET PROCEED STRAIGHT AND JOIN R42, PROCEED STRAIGHT ALONG THE ROUTE DROP OFF AND LOAD AT CORNER ESCOURT ROAD, ANDRIES POTGIETER STREET, LOUIS TRICHART, FRIKKIE MEYER STREET, VAAL MALL, TURN RIGHT INTO R57, TURN LEFT INTO RAUTENBACK, PROCEED STRAIGHT AND TURN RIGHT INTO QAMATA DRIVE DROP OFF AND LOAD, PROCEED STRAIGHT INTO BOPHELONG EXTENSION 18 TEMPORARY ALLCATED TAXI RANK DROP OFF AND LOAD..
- 7.1.1.1 BOPHELONG TAXI RANK (Origin), Three Rivers (Three Rivers (Nile & General Hertzog)) (Destination) -GPSDM0408A2(1001IX10002I00181295)FROM BOPHELONG TAXI RANK JOIN MATTHEWS STREET TURN LEFT INTO MOSAKA STREET AND TURN RIGHT INTO DUBE STREET TURN RIGHT INTO R57 PROCEED STRAIGHT AND TURN LEFT INTO R42 PROCEED STRAIGHT AND PASS: ROSSINI FRIKKIE MEYER, LOUIS TRICHARDTS, ASCOT ROAD AND ALONG THE SAME ROUTE DROP-OFF AND LOAD PROCEED STRAIGHT AT RAND WATER MINI RANK DROP OFF AND LOAD PROCEED STRAIGHT TURN RIGHT INTO LEWIS AVENUE TURN LEFT INTO UNION STREET ALONG THE ROUTE DROP OFF AND LOAD, TURN RIGHT INTO R82 TURN LEFT INTO GENERAL HERTZOG PROCEED STRAIGHT ALONG THE ROAD DROP-OFF AND LOAD PROCEED STRAIGHT TURN RIGHT INTO NILE STREET AND LEFT INTO THREE RIVERS TAXI RANK OR THREE RIVERS MALL

RETURN BACK: RETURN BACK THE SAME ROUTE TO BOPHELONG TAXI RANK

- 7.1.1.1 BOPHELONG TAXI RANK (Origin), VEREENIGING MAIN TAXI RANK (Destination) -
 - GPSDMGAT0404A2(1001IX1001GD00181294)FROM BOPHELONG TAXIDO TAXIK JOIN MATTHEWS STEET TURN RIGHT INTO DUBE STREET PROCEED STRAIGHT AND JOIN CURRIE BLVD TURN LEFT INTO FARADY BLVD PROCEED STRAIGHT AND JOIN WESTERN HOUSE BLVD PROCEED STRAIGHT AND TURN LEFT INTO PLAY FAIR BLVD PROCEED STRAIGHT AND PASS BOTH ANDRIES POTGIETER AND ASCOT ROAD JOIN KARIBA STREET PROCEED STRAIGHT AND ALONG THE ROUTE DROP-OFF TURN LEFT INTO VAN RIEBEECK STREET ALONG THE ROUTE DROP-OFF TURN RIGHT INTO BEACONSFIELD STREET DROP-OFF PROCEED STRAIGHT UNTIL VEREENIGING TAXIDO TAXI RANK.

RETURN BACK:

FROM TAXIDO TURN LEFT INTO UNION STREET PROCEED STRAIGHT TURN RIGHT INTO LEWIS AVENUE TURN LEFT INTO

VOORTREKKER STREET AND JOIN

R42 PRECEED STRAIGHT PASS ASCOT, ANDRIES POTGIETER, LOUIS TRICHARDTS, FRIKKIE MEYER, ROSSINI ALONG THE ROUTE DROP-OFF AND LOAD TURN RIGHT INTO R57 TURNS LEFT INTO DUBE STEET.

7.1.1.1 BOPHELONG TAXI RANK (Origin), VEREENIGING MAIN TAXI RANK (Destination) -GPSDMGAT0402A1(1001IX1001GD00181293)FROM BOPHELONG TAXI RANK LOAD, TURN RIGHT INTO FRIKKIE MEYER BLVD PROCEED STRAIGHT, TURN RIGHT INTO R54 PROCEED STRAIGHT, TURN RIGHTINTO R28 PROCEED STRAIGHT, PASS LAGER STREET PROCEED STRAIGHT AT GENERAL SMUTS HIGH SCHOOL DROP OFF AND TURN LEFT INTO VAN RIEBEECK STREET ALONG THE ROUTE DROP OFF AND TURN RIGHT INTO GENERAL SMUTS STREET ALONG THE ROUTE DROP OFF AND TURN RIGHT INTO GENERAL SMUTS STREET ALONG THE ROUTE DROP OFF AND TURN RIGHT INTO PROCEED STRAIGHT AND DROP OFF ON THE SAME ROUTE TURN LEFT INTO BEACONSFIELD AND DROP OFF AND LOAD PROCEED STRAIGHT INTO VEREENIGING TAXIDO TAXI RANK.

RETURN BACK: FROM TAXIDO JOIN TURN RIGHT INTO UNION STREET TURN LEFT INTO SENATOR MARK STREET PROCEED STRAIGHT AND TURN RIGHT INTO BOTHA AVENUE TURN LEFT INTO BEACONS FIELD AVENUE AND TURN THE SAME

- 7.1.1.1 BOPHELONG TAXI RANK (Origin), THREE RIVERS SQUARE TAXI RANK (Destination) -GPSDMGAT0408A1(1001IX1001IQ00181292)ALTERNATIVE ROUTE: FROM BOPHELONG TAXI RANK JOIN MATTHEWS STREET TURN LEFT INTO MOSAKA STREET AND TURN RIGHT INTO DUBE STREET TURN RIGHT INTO R57 PROCEED STRAIGHT AND TURN LEFT INTO R42 AND JOIN R59 PASS: ROSSINI BLVD FRIKKIE MEYER, LOUIS TRICHARDTS, ASCOT ROADS AND ALONG THE SAME ROUTE DROP-OFF AND LOAD PROCEED STRAIGHT TO RAND WATER MINI RANK JOIN VOORTREKKER STREET AND PROCEED STRAIGHT TURN RIGHT INTO HOUTKOP ROAD PROCEED AND TURN RIGHT INTO KLIPRIVER WEST DRIVE TURN RIGHT INTO ASSEGAI STREET AND LEFT INTO GENERAL HERTZOG PROCEED AND TURN RIGHT INTO NILE DRIVE AND LEFT INTO THREE RIVERS MALL TAXI RANK.
- 7.1.1.1 BOPHELONG TAXI RANK (Origin), Three Rivers (Three Rivers (Nile & General Hertzog)) (Destination) -GPSDMGAT0408(1001IX10002I00181291)ALTERNATIVE ROUTE: FROM BOPHELONG TAXI RANK JOIN MATTHEWS STREET TURN LEFT INTO MOSAKA STREET AND TURN RIGHT INTO DUBE STREET TURN RIGHT INTO R57 PROCEED STRAIGHT AND TURN LEFT INTO R42 PASS: ROSSINI, FRIKKIE MEYER, WESTERNING HOUSE/LOUIS TRICHARDT, ANDRIES POTGIETER AND ASCOT ALONG THE SAME ROUTE DROP OFF AND LOAD TURN LEFT INTO R59 PROCEED STRAIGHT TURN LEFT IN TO HEIDELBERG OFF RAMP.
- 7.1.1.1 BOPHELONG TAXI RANK (Origin), MEYERTON TAXI RANK (MEYERTON) (Destination) -GPSDMGAT0407(1001IX10002J10181290)ALTERNATIVE ROUTE: FROM BOPHELONG TAXI RANK JOIN MATTHEWS STREET TURN LEFT INTO MOSAKA STREET AND TURN RIGHT INTO DUBE STREET PROCEED STRAIGHT AND TURN RIGHT INTO R42 PROCEED STRAIGHT AND PASS: ROSSINI FRIKKIE MEYER, LOUIS TRICHARDTS, ANDRIES POTGIETER, ASCOT ALONG THE SAME ROUTE DROP-OFF AND LOAD JOIN R59 AND PROCEED STRAIGHT, TURN LEFT INTO JOHAN LE ROUX OFF-RAMP PROCEED STRAIGHT AND TURN RIGHT INTO JOHAN LE ROUX STREET ALONG THE ROUTE DROP-OFF AND LOAD, TURN RIGHT INTO JOHAN LE ROUX STREET ALONG THE ROUTE DROP-OFF AND LOAD, TURN RIGHT INTO JOHAN LE ROUX STREET ALONG THE ROUTE DROP-OFF AND LOAD, TURN LEFT INTO MEYER STREET PROCEED STRAIGHT AND TURN RIGHT INTO THE MEYERTON TAXI RANK.
- 7.1.1.1 Vaal Technikon Taxi Rank (Vaal Triangle Technikon) (Origin), VEREENIGING TAXIDO JUCTION TAXI RANK (Destination) - GPSDMGAT0406(10001K1001I300050871)FROM VAAL TECHNIKON TAXI RANK LOAD,TURN RIGHT INTO COLONEL GORDONS STREET,TURN RIGHT INTO POT GIETER STREET,TURN RIGHT INTO R42,TURN RIGHT INTO ESCOURT STREET DROP OFF AND LOAD,TURN RIGHT INTO CASANDRA STREET,ALONG THE ROUTE DROP OFF AND LOAD,TURN LEFT INTO ZEUS STREET DROP OFF AND LOAD,TURN LEFT INTO PENNELOPE STREET DROP OFF AND LOAD,TURN LEFT INTO CASANDRA STREET,TURN RIGHT INTO ESCOURT STREET, TURN RIGHT INTO BARRAGE ROAD,PROCEED STRAIGHT AND JOIN VOORTREKKER STREET DROP OFF AND LOAD AT RAND WATER MINI TAXI RANK,PROCEED STRAIGHT AND TURN RIGHT INTO BEACONSFIELD AVENUE,PROCEED STRAIGHT INTO VEREENIGING TAXIDO JUNCTION TAXI RANK DROP OFF AND LOAD.

RETURN ROUTE: TURN LEFT INTO UNION ROAD, TURN RIGHT INTO LIVINGSTONE, TURN LEFT INTO VOORTREKKER STREET PROCEED STRAIGHT AND JOIN R42 IN VANDERBIJLPARK AND RETURN BACK SAME ROUTE TO VAAL TECHNICKON TAXI RANK.

1) AOGPGP0116859 2) T.E MOSIROE 5309305273088 9

4) not available New OL

6)

,

- 7.1.) Proposed List of Routes
- 7.1.1.) Minibus taxi-type service

3) 6659 ZONE 12, SEBOKENG, VEREENIGING, 1983 Get Ahead Transporters Taxi Association
5) 1 x 11 (Seating)

Gazette Number: GPGWR147 (15 Jun 2015)

- 7.1.1.1. BOPHELONG TAXI RANK (Origin), Three Rivers (Three Rivers (Nile & General Hertzog)) (Destination) -GPSDMGAT0408(1001IX10002I00181291)ALTERNATIVE ROUTE: FROM BOPHELONG TAXI RANK JOIN MATTHEWS STREET TURN LEFT INTO MOSAKA STREET AND TURN RIGHT INTO DUBE STREET TURN RIGHT INTO R57 PROCEED STRAIGHT AND TURN LEFT INTO R42 PASS: ROSSINI, FRIKKIE MEYER, WESTERNING HOUSE/LOUIS TRICHARDT, ANDRIES POTGIETER AND ASCOT ALONG THE SAME ROUTE DROP OFF AND LOAD TURN LEFT INTO R59 PROCEED STRAIGHT TURN LEFT IN TO HEIDELBERG OFF RAMP.
- 7.1.1.2. Bophelong Taxi Rank (Bophelong (Jabavu & Moroka)) (Origin), VEREENIGING TAXIDO JUCTION TAXI RANK (Destination) - GPSDMGAT0404(10001C1001I300050864)FROM BOPHELONG TAXI RANK ON METHEWS STREET TURN LEFT MOSAKA STREET TURN RIGHT INTO DUBE STREET TURN RIGHT INTO GOLDEN HIGHWAY TURN LEFT INTO R42 SANTA MARIA DROP OFF CORNER FRIKKIE MEYER BLVD DROP OFF CORNER LOUIS TRICHARDT CORNER ANDRIES POTGIETER BLVD DROP OFF AT PICK 'N PAY ROBOTS (BARRAGE ROAD) DROP OFF AND LOAD, PROCEED STRAIGHT UNTIL VEREENIGING ON VOORTREKKER STREET, AT RAND WATER MINI TAXI RANK DROP OFF AND LOAD PROCEED STRAIGHT UNTIL TURN RIGHT INTO BEACONSFIELD AND DROP OFF PROCEED INTO TAXID JUNCTION TAXI RANK PLATFORM 11 AND 12 DROP OFF AND LOAD. IN RETURN, TURN LEFT INTO UNION ROAD RIGHT INTO LIVINGSTONE LEFT INTO VOORTREKKER STREET PROCEED STRAIGHT AND JOIN R42 IN VANDERBIJLPARK TURN RIGHT INTO GOLDEN HIGHWAY TURN LEFT INTO DUBE STREET RIGHT INTO MOSAKA STREET INTO METHEWS STREET INTO BOPHELONG TAXI RANK.
- 7.1.1.3. VEREENIGING TAXIDO JUCTION TAXI RANK (Origin), BOPHELONG EXTENSION (MOVHANGO) TEMPORARY ALLOCATED TAXI RANK (Destination) - GPSDMGAT0405A2(1001I310000T00050870)FROM VEREENIGING TAXIDO JUNCTION TAXI RANK LOAD,TURN LEFT INTO UNION ROAD RIGHT INTO LIVINGSTONE LEFT INTO VOORTREKKER STREET PROCEED STRAIGHT AND JOIN R42,TURN RIGHT INTO ESCOURT ROAD,TURN LEFT INTO PLAYFAIR ROAD ALONG THE ROUTE DROP OFF AND LOAD,TURN RIGHT INTO WESTING HOUSE BLVD DROP OFF AND LOAD,PROCEED STRAIGHT INTO FARADAY BLVD,TURN RIGHT INTO GENERAL HERTZ STREET,TURN LEFT INTO STEVENS STREET DROP OFF AND LOAD,TURN LEFT INTO MC COLM BLVD,PROCEED STRAIGHT AND JOIN CURRIE STREET,PROCEED STRAIGHT AND JOIN DUBE STREET,TURN RIGHT INTO LULUM MQAYI, TURN LEFT INTO CURRIE BLVD PROCEED STRAIGHT ALONG THEROUTE DROP OFF AND LOAD,TURN LEFT INTO NELSON MANDELA DRIVE,ALONG THE ROUTE DROP OFF AND LOAD,PPROCEED STRAIGHT INTO BOPHELONG EXTENSION 18 TEMPORARY ALLOCATED TAXI RANK (BONANI).
- 7.1.1.4. VEREENIGING TAXIDO JUCTION TAXI RANK (Origin), Bophelong Taxi Rank (Bophelong (Jabavu & Moroka)) (Destination) - GPSDMGAT0405A1(1001I310001C00050868)FROM VEREENIGING TAXIDO JUNCTION TAXI RANK LOAD,TURN LEFT INTO UNION ROAD RIGHT INTO LIVINGSTONE LEFT INTO VOORTREKKER STREET PROCEED STRAIGHT AND JOIN R42,TURN RIGHT INTO ESCOURT ROAD,TURN LEFT INTO PLAYFAIR ROAD ALONG THE ROUTE DROP OFF AND LOAD,TURN RIGHT INTO ANDRIES POTGIETER BLVD,TURN LEFT INTO DELFOS ROAD,TURN LEFT INTO NELSON MANDELA DRIVE ALONG THE ROUTE DROP OFF AND LOAD,PROCED STRAIGHT INTO BOPHELONG EXTENSION 18 TEMPORARY ALLOCATED TAXI RANK (BONANI).
- 7.1.1.5. VEREENIGING TAXIDO JUCTION TAXI RANK (Origin), BOPHELONG EXTENSION (MOVHANGO) TEMPORARY ALLOCATED TAXI RANK (Destination) - GPSDMGAT0405A(10011310000T00050866)FROM VEREENIGING TAXIDO JUNCTION TAXI RANK LOAD,TURN LEFT INTO UNION ROAD RIGHT INTO LIVINGSTONE LEFT INTO VOORTREKKER STREET PROCEED STRAIGHT AND JOIN R42, PROCEED STRAIGHT ALONG THE ROUTE DROP OFF AND LOAD AT CORNER ESCOURT ROAD,ANDRIES POTGIETER STREET,LOUIS TRICHART, FRIKKIE MEYER STREET,VAAL MALL,TURN RIGHT INTO R57, PROCEED STRAIGHT AND TURN LEFT INTO DUBE STREET,TURN RIGHT INTO CURRIE BLVD,ALONG THE ROUTE DROP OFF AND LOAD,PROCEED STRAIGHT AND TURN RIGHT INTO MANDELA DRIVE,ALONG THE ROUTE DROP OFF AND LOAD,PROCEED STRAIGHT AND TURN RIGHT INTO MANDELA DRIVE,ALONG THE ROUTE DROP OFF AND LOAD,PROCEED STRAIGHT AND TURN RIGHT INTO DAVID MTIMKHULU STREET,PROCEED STRAIGHT AND JOIN MANDELA DRIVE,TURN RIGHT INTO DAVID MTIMKHULU STREET,PROCEED STRAIGHT AND JOIN MANDELA DRIVE ALONG THE ROUTE DROP OFF AND LOAD,PROCEED STRAIGHT INTO BOPHELONG EXTENSION 18 TEMPORARY ALLCATEDTAXI RANK AND RETURN BACK SAME ROUTE TO VEREENIGING TAXIDO JUNCTION TAXI RANK.
- 7.1.1.6. VANDERBIJLPARK CIVIC CENTRE TAXI RANK (Origin), VEREENIGING TAXIDO JUCTION TAXI RANK (Destination) -GPSDMGAT0401(1204UU1001I300050857)FROM VANDERBIJLPARK CIVIC CENTRE TAXI RANK TURN LEFT INTO GENERAL SMUTS AVENUE PROCEED AND JOIN PLAY FAIR BLVD LOAD TURN RIGHT INTO ANDRIES POTGIETER BLVD,TURN RIGHT INTO VAAL TECHNIKON TAXI RANK DROP OFF AND LOAD,TURN RIGHT INTO COLONEL DORDON STREET,TURN LEFT INTO ANDRIES POTGIETER STREET,TURN RIGHT INTO R42 AT PICK 'N PAY ROBOTS (BARRAGE ROAD) DROP OFF AND LOAD, PROCEED STRAIGHT UNTIL VEREENIGING ON VOORTREKKER STREET, AT RAND WATER MINI TAXI RANK DROP OFF AND LOAD PROCEED STRAIGHT UNTIL

TURN RIGHT INTO BEACONSFIELD AND DROP OFF PROCEED INTO TAXIDO JUNCTION TAXI RANK PLATFORM 11 AND 12 DROP OFF AND LOAD.

RETURN ROUTE:TURN LEFT INTO UNION ROAD RIGHT INTO LIVINGSTONE LEFT INTO VOORTREKKER STREET PROCEED STRAIGHT AND JOIN R42 IN VANDERBIJLPARK, TURN LEFT INTO ANDRIES POTGIETER STREET, TURN RIGHT INTO COLONEL GORDON STREET DROP OFF AND LOAD, TURN LEFT INTO ANDRIES POTGIETER BLVD AND DROP OFF TURN LEFT AND JOIN PLAY FLAIR BLVD DROP OFF TURN RIGHT INTO LIVINGSTONE AND DROP OFF LEFT INTO HANS STRYDOM INTO CIVIC CENTRE TAXI RANK.

- 7.1.1.7. BOIPATONG TAXI RANK (Origin), VEREENIGING TAXIDO JUCTION TAXI RANK (Destination) -GPSDMGAT0402(12057B1001I300050858)FROM BOIPATONG TAXI RANK IN UMZIMVUMBU STREET TURN LEFT LEKOA STREET TURN LEFT INTO SEKATI STREET LOAD, TURN RIGHT INTO ANDRIES POTGIETER STREET,TURN RIGHT INTO R28 PROCEED AND JOIN BEACONSFIELD AVENUE DROP OFF CORNER VOORTREKKER AND BEACONSFIELD PROCEED INTO VEREENIGING TAXIDO JUNCTION TAXI RANK PLATFORM 11 AND 12 DROP OFF AND LOAD AND RETURN THE SAME ROUTE TO BOIPATONG TAXI RANK.
- 7.1.1.8. BOIPATONG TJHABATSATSI TAXI RANK (Origin), VEREENIGING TAXIDO JUNCTION TAXI RANK (Destination) -GPSDMGAT0403(12057B1205S200050861)FROM BOIPATONG TJHABATSATSI TAXI RANK LOAD, TURN RIGHT INTO FRIKKIE MEYER BLVD TURN RIGHT INTO R54 TURN RIGHT INTO R28 PROCEED AND JOIN BEACONSFIELD AVENUE CORNER VOORTREKKER AND BEACONSFIELD DROP OFF PROCEED INTO VEREEENIGING TAXIDO JUNCTION TAXI RANK PLATFORM 11 AND 12 DROP OFF AND LOAD. RETURN ROUTE: FROM THE RANK TURN RIGHT INTO UNION STREET, TURN LEFT INTO SENATOR MARK STREET PROCEED STRAIGHT AND RIGHT INTO BOTHA AVENUE TURN LEFT INTO BEACONSFIELD AVENUE RETURN THE SAME ROUTE TO BOIPATONG TJHABATSATSI TAXI RANK. ALTERNATIVE RETURN ROUTE: FROM THE RANK TURN LEFT INTO UNION STREET, TURN LEFT INTO R42, TURN RIGHT INTO ANDRIES POTGIETER STREET, TURN LEFT INTO MAMELODI STREET, TURN RIGHT INTO LEKOA STREET, TURN LEFT INTO UMZIMVUBU STREET, TURN RIGHT INTO LEKOA STREET, PROCEED STRAIGHT INTO BOIPATONG TJHABATSATSI TAXI RANK. SECOND ALTERNATIVE RETURN ROUTE: FROM THE RANK TURN LEFT INTO UNION STREET, TURN LEFT INTO R42, TURN RIGHT INTO ANDRIES POTGIETER STREET, TURN LEFT INTO PLAYFAIR STREET, TURN RIGHT INTO WESTING HOUSE BLVD, TURN RIGHT INTO FRIKKIE MEYER STREET, TURN RIGHT INTO NOBLE BLVD, TURN RIGHT INTO BOIPATONG TJHABATSATSI TAXI RANK.
- 7.1.1.9. VEREENIGING TAXIDO JUCTION TAXI RANK (Origin), BOPHELONG EXTENSION (MOVHANGO) TEMPORARY ALLOCATED TAXI RANK (Destination) - GPSDMGAT0405(1001I310000T00050865)FROM VEREENIGING TAXIDO JUNCTION TAXI RANK LOAD, TURN LEFT INTO UNION ROAD RIGHT INTO LIVINGSTONE LEFT INTO VOORTREKKER STREET PROCEED STRAIGHT AND JOIN R42, PROCEED STRAIGHT ALONG THE ROUTE DROP OFF AND LOAD AT CORNER ESCOURT ROAD, ANDRIES POTGIETER STREET, LOUIS TRICHART, FRIKKIE MEYER STREET, VAAL MALL, TURN RIGHT INTO R57, TURN LEFT INTO RAUTENBACK, PROCEED STRAIGHT AND TURN RIGHT INTO QAMATA DRIVE DROP OFF AND LOAD, PROCEED STRAIGHT INTO BOPHELONG EXTENSION 18 TEMPORARY ALLCATED TAXI RANK DROP OFF AND LOAD..
- 7.1.1.1 BOPHELONG TAXI RANK (Origin), Three Rivers (Three Rivers (Nile & General Hertzog)) (Destination) -GPSDM0408A2(1001IX10002I00181295)FROM BOPHELONG TAXI RANK JOIN MATTHEWS STREET TURN LEFT INTO MOSAKA STREET AND TURN RIGHT INTO DUBE STREET TURN RIGHT INTO R57 PROCEED STRAIGHT AND TURN LEFT INTO R42 PROCEED STRAIGHT AND PASS: ROSSINI FRIKKIE MEYER, LOUIS TRICHARDTS, ASCOT ROAD AND ALONG THE SAME ROUTE DROP-OFF AND LOAD PROCEED STRAIGHT AT RAND WATER MINI RANK DROP OFF AND LOAD PROCEED STRAIGHT TURN RIGHT INTO LEWIS AVENUE TURN LEFT INTO UNION STREET ALONG THE ROUTE DROP OFF AND LOAD, TURN RIGHT INTO R82 TURN LEFT INTO GENERAL HERTZOG PROCEED STRAIGHT ALONG THE ROAD DROP-OFF AND LOAD PROCEED STRAIGHT TURN RIGHT INTO NILE STREET AND LEFT INTO THREE RIVERS TAXI RANK OR THREE RIVERS MALL

RETURN BACK: RETURN BACK THE SAME ROUTE TO BOPHELONG TAXI RANK

7.1.1.1 BOPHELONG TAXI RANK (Origin), VEREENIGING MAIN TAXI RANK (Destination) -GPSDMGAT0404A2(1001IX1001GD00181294)FROM BOPHELONG TAXIDO TANK JOIN MATTHEWS STEET TURN RIGHT INTO DUBE STREET PROCEED STRAIGHT AND JOIN CURRIE BLVD TURN LEFT INTO FARADY BLVD PROCEED STRAIGHT AND JOIN WESTERN HOUSE BLVD PROCEED STRAIGHT AND TURN LEFT INTO PLAY FAIR BLVD PROCEED STRAIGHT AND PASS BOTH ANDRIES POTGIETER AND ASCOT ROAD JOIN KARIBA STREET PROCEED STRAIGHT AND ALONG THE ROUTE DROP-OFF TURN LEFT INTO VAN RIEBEECK STREET ALONG THE ROUTE DROP-OFF TURN RIGHT INTO BEACONSFIELD STREET DROP-OFF PROCEED STRAIGHT UNTIL VEREENIGING TAXIDO TAXI RANK.

RETURN BACK: FROM TAXIDO TURN LEFT INTO UNION STREET PROCEED STRAIGHT TURN RIGHT INTO LEWIS AVENUE TURN LEFT INTO VOORTREKKER STREET AND JOIN R42 PRECEED STRAIGHT PASS ASCOT, ANDRIES POTGIETER, LOUIS TRICHARDTS, FRIKKIE MEYER, ROSSINI ALONG THE ROUTE DROP-OFF AND LOAD TURN RIGHT INTO R57 TURNS LEFT INTO DUBE STEET.

7.1.1.1 BOPHELONG TAXI RANK (Origin), VEREENIGING MAIN TAXI RANK (Destination) -GPSDMGAT0402A1(1001IX1001GD00181293)FROM BOPHELONG TAXI RANK LOAD, TURN RIGHT INTO FRIKKIE MEYER BLVD PROCEED STRAIGHT, TURN RIGHT INTO R54 PROCEED STRAIGHT, TURN RIGHTINTO R28 PROCEED STRAIGHT, PASS LAGER STREET PROCEED STRAIGHT AT GENERAL SMUTS HIGH SCHOOL DROP OFF AND TURN LEFT INTO VAN RIEBEECK STREET ALONG THE ROUTE DROP OFF AND TURN RIGHT INTO GENERAL SMUTS STREET ALONG THE ROUTE DROP OFF AND TURN RIGHT INTO VOORTREKKER STREET PROCEED STRAIGHT AND DROP OFF ON THE SAME ROUTE TURN LEFT INTO BEACONSFIELD AND DROP OFF AND LOAD PROCEED STRAIGHT INTO VEREENIGING TAXIDO TAXI RANK.

RETURN BACK:

FROM TAXIDO JOIN TURN RIGHT INTO UNION STREET TURN LEFT INTO SENATOR MARK STREET PROCEED STRAIGHT AND TURN RIGHT INTO BOTHA AVENUE TURN LEFT INTO BEACONS FIELD AVENUE AND TURN THE SAME

- 7.1.1.1 BOPHELONG TAXI RANK (Origin), MEYERTON TAXI RANK (MEYERTON) (Destination) -GPSDMGAT0407(1001IX10002J10181290)ALTERNATIVE ROUTE: FROM BOPHELONG TAXI RANK JOIN MATTHEWS STREET TURN LEFT INTO MOSAKA STREET AND TURN RIGHT INTO DUBE STREET PROCEED STRAIGHT AND TURN RIGHT INTO R42 PROCEED STRAIGHT AND PASS: ROSSINI FRIKKIE MEYER, LOUIS TRICHARDTS, ANDRIES POTGIETER, ASCOT ALONG THE SAME ROUTE DROP-OFF AND LOAD JOIN R59 AND PROCEED STRAIGHT, TURN LEFT INTO JOHAN LE ROUX OFF-RAMP PROCEED STRAIGHT AND TURN RIGHT INTO JOHAN LE ROUX STREET ALONG THE ROUTE DROP-OFF AND LOAD, TURN LEFT INTO MEYER STREET PROCEED STRAIGHT AND TURN RIGHT INTO THE MEYERTON TAXI RANK.
- 7.1.1.1 BOPHELONG TAXI RANK (Origin), THREE RIVERS SQUARE TAXI RANK (Destination) -GPSDMGAT0408A1(1001IX1001IQ00181292)ALTERNATIVE ROUTE: FROM BOPHELONG TAXI RANK JOIN MATTHEWS STREET TURN LEFT INTO MOSAKA STREET AND TURN RIGHT INTO DUBE STREET TURN RIGHT INTO R57 PROCEED STRAIGHT AND TURN LEFT INTO R42 AND JOIN R59 PASS: ROSSINI BLVD FRIKKIE MEYER, LOUIS TRICHARDTS, ASCOT ROADS AND ALONG THE SAME ROUTE DROP-OFF AND LOAD PROCEED STRAIGHT TO RAND WATER MINI RANK JOIN VOORTREKKER STREET AND PROCEED STRAIGHT TURN RIGHT INTO HOUTKOP ROAD PROCEED AND TURN RIGHT INTO KLIPRIVER WEST DRIVE TURN RIGHT INTO ASSEGAI STREET AND LEFT INTO GENERAL HERTZOG PROCEED AND TURN RIGHT INTO NILE DRIVE AND LEFT INTO THREE RIVERS MALL TAXI RANK.
- 7.1.1.1 Vaal Technikon Taxi Rank (Vaal Triangle Technikon) (Origin), VEREENIGING TAXIDO JUCTION TAXI RANK (Destination) - GPSDMGAT0406(10001K1001I300050871)FROM VAAL TECHNIKON TAXI RANK LOAD,TURN RIGHT INTO COLONEL GORDONS STREET,TURN RIGHT INTO POT GIETER STREET,TURN RIGHT INTO R42,TURN RIGHT INTO ESCOURT STREET DROP OFF AND LOAD,TURN RIGHT INTO CASANDRA STREET,ALONG THE ROUTE DROP OFF AND LOAD,TURN LEFT INTO ZEUS STREET DROP OFF AND LOAD,TURN RIGHT INTO PENNELOPE STREET DROP OFF AND LOAD,TURN LEFT INTO CASANDRA STREET,TURN RIGHT INTO SCOURT STREET, TURN RIGHT INTO BARRAGE ROAD,PROCEED STRAIGHT AND JOIN VOORTREKKER STREET DROP OFF AND LOAD AT RAND WATER MINI TAXI RANK,PROCEED STRAIGHT AND TURN RIGHT INTO BEACONSFIELD AVENUE,PROCEED STRAIGHT INTO VEREENIGING TAXIDO JUNCTION TAXI RANK DROP OFF AND LOAD.

RETURN ROUTE: TURN LEFT INTO UNION ROAD, TURN RIGHT INTO LIVINGSTONE, TURN LEFT INTO VOORTREKKER STREET PROCEED STRAIGHT AND JOIN R42 IN VANDERBIJLPARK AND RETURN BACK SAME ROUTE TO VAAL TECHNICKON TAXI RANK.

7.1.1.1 Vaal Technikon Taxi Rank (Vaal Triangle Technikon) (Origin), VEREENIGING MAIN TAXI RANK (Destination) -GPSDMGAT0406 A(10001K1001GD00193577)FROM VAAL TECHNIKON TAXI RANK LOAD, TURN RIGHT INTO COLONEL GORDONS STREET, TURN RIGHT INTO ANDRIES POTGIETER BLVD DROP OFF AND LOAD PROCEED STRAIGHT TURN LEFT INTO HENDRICK VAN ECK STREET DROP OFF AND LOAD, PROCEED STRAIGHT INTO NORTH WEST UNIVERSITY, OFF-LOAD AND LOAD, PROCEED AND TURN LEFT INTO ESCOURT STREET, PROCEED STRAIGHT AND TURN RIGHT INTO BARRAGE STREET PROCEED STRAIGHT AND JOIN VOORTREKKER STREET DROP OFF AND LOAD AT RAND WATER MINI TAXI RANK, PROCEED STRAIGHT AND TURN RIGHT INTO BEACONSFIELD AVENUE, PROCEED STRAIGHT INTO VEREENIGING TAXIDO JUNCTION TAXI RANK DROP OFF AND LOAD.

RETURN ROUTE: TURN LEFT INTO UNION ROAD, TURN RIGHT INTO LIVINGSTONE, TURN LEFT INTO VOORTREKKER STREET PROCEED STRAIGHT AND JOIN R42 IN VANDERBIJLPARK AND RETURN BACK SAME ROUTE TO VAAL TECHNICKON TAXI RANK.

1) AOGPGP0116790 2) P SHIWUNDLANA 7204165385080 2

4) not available New OL

6)

7.1.) Proposed List of Routes

- 7.1.1.) Minibus taxi-type service
- Routes pe service

ASSOCIATION 5) 1 x 13 (Seating)

3) 106 EXT 8, MEADOWLANDS, SOWETO, 1852 MEADOWLANDS DUBE NOORD TAXI OWNERS

Gazette Number: GPGWR147 (15 Jun 2015)

7.1.1.1. ROODEPOORT - VAN ONSELEN (Origin), BARAGWANATH HOSPITAL MAIN TAXI RANK (Destination) -GPCOJ(MDN)5603(1A2S2D1001S300058517)FROM MEZODO TECHNICAL COLLEGE TEMPORARY ALLOCATED TAXI RANK CORNER VAN ONSELEN AND ROODEPOORT ROAD LOAD,

ONSELEN STREET PROCEED STRAIGHT INTO VAN ONSELEN ROAD DROP OFF AND LOAD, TURN LEFT INTO VINCENT ROAD DROP OFF AND LOAD, TURN RIGHT INTO ODENDAAL ROAD DROP OFF AND LOAD, TURN LEFT INTO HEKROODT CIRCLE DROP OFF AND LOAD, TURN LEFT INTO MARSH STREET DROP OFF AND LOAD, TURN LEFT INTO MARSH STREET DROP OFF AND LOAD, TURN LEFT INTO HENNESSY STREET DROP OFF AND LOAD, TURN LEFT INTO OLIVER STREET DROP OFF AND LOAD, TURN LEFT INTO MOPHIRING STREET DROP OFF AND LOAD, TURN LEFT INTO NEWANCA STREET DROP OFF AND LOAD, TURN LEFT INTO MOPHIRING STREET DROP OFF AND LOAD, TURN RIGHT INTO NEWANCA STREET DROP OFF AND LOAD, TURN LEFT INTO MARTHA LOUW STREET, TURN RIGHT MOOKI STREET DROP OFF AND LOAD, TURN LEFT INTO MASUPHA STREET DROP OFF, TURN RIGHT INTO IMMINK DRIVE DROP OFF AND LOAD, PROCEED STRAIGHT AND TURN LEFT INTO "BARAGWANATH ROAD", TURN RIGHT INTO MOHLALA STREET, TURN LEFT INTO "KENTUCKY" TURN LEFT INTO CHRIS HANI BARAGWANATH HOSPITALTAXI RANK DROP OFF AND LOAD.

RETURN ROUTE: FROM TAXI RANK TURN LEFT INTO :BARAGWANATH ROAD"TURN RIGHT INTO IMMINK ROAD, PROCEED STRAIGHT INTO IMMINK DRIVE, TURN LEFT INTO EBEN CUYLER AND PROCEED INTO JACK KLIPIN PROCEED INTO MASUPHA STREET AND TURN RIGHT INTO MOOKI STREET, TURN LEFT INTO MARTHA LOUW, TURN RIGHT INTO NKWANCA STREET, TURN LEFT INTO MOPHIRING STREET, TURN RIGHT INTO OLIVER STREET, TURN RIGHT INTO HENNESSY STREET, TURN LEFT INTO HLONGWANE STREET AND PROCEED INTO KENANG STREET AND TURN RIGHT INTO MA SH STREET, TURN RIGHT INTO HEKROODT CIRCLE AND TURN RIGHT ODENDAAL STREET, TURN LEFT INTO VINCENT ROAD, TURN RIGHT INTO HEALD ROAD, TURN LEFT INTO MASERU STREET, PROCEED AND TURN LEFT AT THE WHITE CHURCH, TURN RIGHT INTO VAN ONSELEN ROAD TO MEZODO TAXI RANK.

ALTENATIVE RETURN ROUTE: FROM TAXI RANK ,TURN LEFT INTO "BARAGWANATH ROAD",TURN RIGHT INTO IMMINK DRIVE, TURN LEFT INTO EBEN CUYLER PROCEED AND TURN LEFT INTO SOWETO HIGHWAY PROCEED STRAIGHT INTO VINCENT ROA D AND TURN RIGHT INTO HEALD ROAD ,TURN LEFT INTO MASERU STREET ,PROCEED AND TURN LEFT AT THE WHITE CHURCH ,TURN RIGHT INTO VAN ONSELEN ROAD TO MEZODO TAXI RANK .

SECOND ALTENATIVE RETURN ROUTE: FROM TAXI RANK TURN LEFT INTO :BARAGWANATH ROAD"TURN RIGHT INTO IMMINK ROAD, PROCEED STRAIGHT INTO IMMINK DRIVE, TURN LEFT INTO BEN NAUDE DRIVE, INTO JACK KLIPIN PROCEED INTO MASUPHA STREET AND TURN RIGHT INTO MOOKI STREET ,TURN LEFT INTO MARTHA LOUW ,TURN RIGHT INTO NKWANCA STREET,TURN LEFT INTO MOPHIRING STREET ,TURN RIGHT INTO OLIVER STREET ,TURN RIGHT INTO HENNESSY STREET PROCEED INTO VINCENT ROAD UNTIL MEZODO TAXI RANK.

7.1.1.2. Mzimhlophe Hostel (Modise & Fox Lake str) (Origin), VAN ONSELEN (Dobsonville) (Destination) -GPCOJ(MDN)5602.A1(10007H133Q0Y00058516)FROM MZIMHLOPHE HOSTEL TEMPORARY ALLOCATED TAXI RANK LOAD,TURN RIGHT INTO MODISE STREET,TURN LEFT INTO SAUNDERS ROAD,TURN LEFT INTO HEKROODT CIRCLE,TURN LEFT INTO SAUNDERS ROAD DROP OFF AND LOAD,TURN RIGHT INTO FORBES ROAD DROP OFF AND LOAD,PROCEED STRAIGHT INTO VAN ONSELEN ROAD,INTO MEZODO TECHNICAL COLLEGE TEMPORARY ALLOCATED TAXI RANK DOBSONVILLE DROP OFF AND LOAD.

RETURN ROUTE: FROM MEZODO TAXI RANK, PROCEED STRAIGHT INTO VAN ONSELEN STREET, TURN LEFT INTO VINCENT ROAD, PROCEED STRAIGHT AND JOIN MODISE STREET, TURN LEFT INTO MZIMHLOPHE HOSTEL.

7.1.1.3. Mzimhlophe Hostel (Modise & Fox Lake str) (Origin), VAN ONSELEN (Dobsonville) (Destination) -GPCOJ(MDN)5602(10007H133Q0Y00058515)FROM MZIMHLOPHE HOSTEL TEMPORARY ALLOCATED TAXI RANK LOAD, TURN RIGHT INTO MODISE STREET, TURN LEFT INTO SAUNDERS ROAD, TURN LEFT INTO HEKROODT CIRCLE, TURN LEFT INTO SAUNDERS ROAD DROP OFF AND LOAD, TURN RIGHT INTO FORBES ROAD DROP OFF AND LOAD, TURN LEFT INTO VINCENT ROAD, TURN RIGHT INTO MNISI STREET DROP OFF AND LOAD, TURN RIGHT INTO MATLALA STREET, TURN LEFT INTO SIBEKO STREET, TURN RIGHT INTO VUZANE STREET, PROCEED STRAIGHT INTO MEZODO TECHNICAL COLLEGE TEMPORARY ALLOCATED TAXI RANK(DOBSONVILLE) DROP OFF AND LOAD.

RETURN ROUTE: FROM MEZODO TAXI RANK, PROCEED STRAIGHT INTO VAN ONSELEN STREET, TURN LEFT INTO VINCENT ROAD, PROCEED STRAIGHT AND JOIN MODISE STREET, TURN LEFT INTO MZIMHLOPHE HOSTEL.

- 7.1.1.4. DUBE STATION TAXI RANK @ c/o Kumalo Main Rd. and Xorile Street) (Origin), VAN ONSELEN (Meadowlands (Zone1-10)) (Destination) - GPCOJ(MDN)5601.A2(1001YD133N8000058514)5602.A1 FROM DUBE STATION TEMPORARY ALLOCATED TAXI RANK LOAD, TURN RIGHT INTO MKHUZE STREET, TURN LEFT INTO FORBES STREET, PROCEED STRAIGHT AND TURN LEFT INTO VAN ONSELEN ROAD ,PROCEED STRAIGHT INTO MEZODO TECHNICAL COLLEGE TEMPORARY ALLOCATED TAXI RANK(DOBSONVILLE) DROP OFF AND LOAD AND RETURN BACK SAME ROUTE TO DUBE STATION TEMPORARY ALLOCATED TAXI RANK.
- 7.1.1.5. Meadowlands (Zone1-10) (Diepkloof / Meadowlands) (Origin), Fordsburg (Central Region) (Destination) -GPCOJ(MDN)5615(12058T1205G600058530)FROM MEADOWLANDS GAS HOUSE LOAD, TURN LEFT INTO VINCENT ROAD, PROCEED STRAIGHT INTO MODISE STREET, PROCEED STRAIGHT INTO SOWETO HIGHWAY, TURN LEFT INTO MAIN ROAD DROP OFF AND LOAD, PROCEED STRAIGHT INTO NEW CANADA ROAD, TURN RIGHT INTO MAIN REEF ROAD, TURN LEFT INTO PRODUCTION STREET, OR CHURCH STREET, TURN RIGHT INTO INDUSTRIAL STREET,TURN LEFT INTO CHURCH STREET, TURN RIGHT INTO CENTRAL ROAD, PROCEED STRAIGHT INTO MAIN STREET DROP OFF AND LOAD AND RETURN BACK SAME ROUTE TO GAS HOUSE TEMPORARY ALLOCATED TAXI RANK.
- 7.1.1.6. Meadowlands (Zone1-10) (Diepkloof / Meadowlands) (Origin), BICCARD (Johannesburg CBD) (Destination) -GPCOJ(MDN)5617(12058T1360LE00058532)FROM MEADOWLANDS SAUNDERS TEMPORARY ALLOCATED TAXI RANK(MANXUMALO) LOAD, PROCEED STRAIGHT INTO SAUNDERS STREET DROP OFF AND LOAD, TURN RIGHT INTO HEKROODT CIRCLE, TURN RIGHT AND JOIN SAUNDERS STREET DROP OFF AND LOAD, TURN RIGHT INTO MODISE STREET DROP OFF AND LOAD, PROCEED STRAIGHT INTO SOWETO HIGHWAY, TURN LEFT INTO MAIN ROAD, DROP OFF AND LOAD, PROCEED STRAIGHT INTO NEW CANADA ROAD DROP OFF AND LOAD, TURN RIGHT INTO MAIN REEF ROAD DROP OFF AND LOAD, PROCEED STRAIGHT INTO COMMISSIONER STREET, PROCEED STRAIGHT INTO MARKET STREET, TURN LEFT INTO SAUER STREET, PROCEED STRAIGHT INTO QUEEN ELIZABETH STREET, TURN RIGHT INTO LEYDS: STREET, TURN LEFT INTO BICAARD STREET TEMPORARY ALLOCATED TAXI RANK DROP OFF AND LOAD.

RETURN ROUTE: FROM TAXI RANK TURN LEFT INTO LEYDS STREET, TURN RIGHT INTO HARRISON STREET, TURN RIGHT INTO ANDERSON STREET, TURN LEFT INTO SIMMONDS STREET, TURN LEFT INTO BOOYENS ROAD, TURN RIGHT INTO HILLIARD STREET, TURN LEFT INTO EARP STREET, TURN RIGHT INTO OPHIR BOOYSENS ROAD, PROCEED STRAIGHT AND JOIN SOWETO HIGHWAY, PROCEED STRAIGHT INTO MODISE STREET, PROCEED STRAIGHT INTO VINCENT ROAD, TURN RIGHT INTO HEALD STREET, TURN LEFT INTO MASERU STREET, TURN RIGHT INTO FORBES STREET, PROCEED STRAIGHT INTO SOTEBA ZONE 9 TEMPORARY ALLOCATED TAXI RANK DROP OFF AND LOAD,

7.1.1.7. Meadowlands (Zone1-10) (Diepkloof / Meadowlands) (Origin), Johannesburg Taxi Rank (Destination) -GPCOJ(MDN)5616(12058T1000Z300058531)FROM MARKET TEMPORARY ALLOCATED TAXI RANK, TURN RIGHT INTO SHINKHOVA STREET AND TURN LEFT INTO VINCENT STREET, TURN RIGHT INTO FORBES ROAD, TURN LEFT INTO SAUNDERS ROAD DROP OFF AND LOAD, TURN RIGHT INTO HEKROODT CIRCLE, PROCEED STRAIGHT AND JOIN SAUNDERS ROAD, TURN RIGHT INTO MODISE STREET, PROCEED STRAIGHT AND JOIN SOWETO FREEWAY, PROCEED STRAIGHT AND JOIN OPHIR BOYSEEN STREET, TURN LEFT INTO OPHIR STREET, PROCEED STRAIGHT INTO EARP STREET, PROCEED STRAIGHT AND JOIN WERBER, PROCEED STRAIGHT AND JOIN WESTEX STREET, PROCEED STRAIGHT AND JOIN WERBER, PROCEED STRAIGHT AND JOIN WESTEX STREET, PROCEED STRAIGHT AND JOIN NTEMI PILISO STREET, TURN RIGHT INTO BREE STREET, PROCEED AND TURN LEFT INTO KLEIN STREET DROP OFF LOAD AT THE BRIDGE TAXI RANK.

RETURN ROUTE : FROM THE BRIDGE TAXI RANK, TURN LEFT INTO KING GEORGE STREET, TURN LEFT INTO WOLMARANS STREET, TURN LEFT INTO BICCARD STREET, PROCEED STRAIGHT AND JOIN SIMMONDS STREET, TURN LEFT INTO BOOYENS ROAD, TURN RIGHT INTO HILLIARD STREET, TURN LEFT INTO EARP STREET, TURN RIGHT INTO OPHIR BOOYSENS ROAD, PROCEED STRAIGHT AND JOIN SOWETO HIGHWAY, PROCEED STRAIGHT INTO MODISE STREET, PROCEED STRAIGHT INTO SAUNDERS ROAD, TURN RIGHT INTO HEKROODT CICLE, TURN RIGHT VAN ONSELEN STREET AND LEFT INTO SHINKOVA STREET AND TURN RIGHT INTO FORBES, LEFT INTO MKHARI, LEFT INTO ZONE 10 COMMUNITY HALL, RIGHT INTO SINKHOVA INTO TEMPORARY ALLOCATED MARKET TAXI RANK AND DROP OFF AND LOAD.

7.1.1.8. Meadowlands (Zone1-10) (Diepkloof / Meadowlands) (Origin), END - JEPPE (Destination) -GPCOJ(MDN)5614(12058T1A4P8W00058529)FROM ZONE 5 SHOPS IN NDLOVU ROAD, TURN RIGHT INTO ODENDAAL TURN RIGHT INTO HEKROODT CIRCLE, TURN RIGHT AND JOIN SAUNDERS STREET DROP OFF AND LOAD, TURN RIGHT INTO MODISE STREET DROP OFF AND LOAD, PROCEED STRAIGHT INTO SOWETO HIGHWAY, TURN LEFT INTO MAIN ROAD, DROP OFF AND LOAD, PROCEED STRAIGHT INTO NEW CANADA ROAD DROP OFF AND LOAD, TURN RIGHT INTO MAIN REEF ROAD DROP OFF AND LOAD, PROCEED STRAIGHT INTO COMMISSIONER STREET, PROCEED STRAIGHT INTO MARKET STREET, DROP OFF AND LOAD AND PROCEED AND TURN LEFT INTO END STREET AND TURN LEFT INTO JEPPE STREET DROP OFF AND LOAD TEMPORARY ALLOCATED TAXI RANK.

RETURN ROUTE :FROM JEPPE AND END TEMPORARY ALLOCATED TAXI RANK PROCEED INTO JEPPE STREET AND TURN LEFT INTO MOOI STREET AND ON RAMP INTO M2 WEST ,OFF RAMP INTO RISSIK /SELBY ,PROCEED

STRAIGHT INTO TRUMP STREET, TURN LEFT INTO BOOYSENS ROAD, TURN RIGHT INTO MERTZ STREET, TURN LEFT INTO SOWETO HIGHWAY, PROCEED AND TURN LEFT INTO MABASOTHO, PROCEED INTO MPINGA AND TURN LEFT INTO HENNESSY STREET, TURN RIGHT INTO RAMU STREET, PROCEED INTO MLAMBO STREET AND TURN LEFT INTO MABITSELA STREET AND TURN RIGHT INTO BICKLEY STREET, TURN RIGHT INTO NDLOVU DROP OFF LOAD AT ROAD TEMPORARY ALLOCATED TAXI RANK.

7.1.1.9. Meadowlands (Zone1-10) (Diepkloof / Meadowlands) (Origin), Booysens C (Booysens & Menz) (Destination) -GPCOJ(MDN)5613(12058T10009C00058528)FROM MANXUMALO TEMPORARY ALLOCATED TAXI RANK LOAD, PROCEED STRAIGHT AND JOIN HEKROODT CIRCLE DROP OF AND LOAD, TURN RIGHT INTO SAUNDERS ROAD DROP OFF AND LOAD, TURN RIGHT INTO MODISE ROAD DROP OFF AND LOAD, PROCEED STRAIGHT AND JOIN SOWETO HIGHWAY, TURN RIGHT INTO MERTZ STREET DROP OFF AND LOAD, TURN RIGHT INTO BOOYSENS TEMPORARY ALLOCATED TAXI RANK DROP OFF AND LOAD AND RETURN BACK SAME ROUTE TO MANXUMALO TEMPORARY ALLOCATED TAXI RANK.

7.1.1.1 PHEFENI TAXI RANK (Origin), JOHANNESBURG METRO MALL TAXI RANK (Destination) -GPCOJ(MDN)5612(1001VK1001RW00058527)5614 FROM PHEFENI TAXI RANK CORNER NDLOVU AND BICKLEY ROAD LOAD, TURN LEFT INTO NDLOVU ROAD,PROCEED STRAIGHT AND TURN RIGHT INTO ODENDAAL ROAD DROP OFF AND LOAD,PROCEED STRAIGHT AND TURN RIGHT INTO HEKROODT CIRCLE DROP OFF AND LOAD, TURN RIGHT SANDERS ROAD DROP OFF AND LOAD, PROCEED STRAIGHT INTO MODISE ROAD DROP OFF AND LOAD, PROCEED STRAIGHT AND JOIN SOWETO FREEWAY,PROCEED STRAIGHT AND JOIN OPHIR BOYSEEN STREET,TURN LEFT INTO OPHIR STREET,PROCEED STRAIGHT INTO EARP STREET,PROCEED STRAIGHT AND JOIN WERBER,PROCEED STRAIGHT A ND JOIN WESTEX STREET,PROCEED STRAIGHT AND JOIN NTEMI PILISO STREET,TURN RIGHT INTO BREE STREET INTO METRO MALL TAXI RANK DROP OFF AND LOAD.

RETURN ROUTE: FROM METRO MALL TAXI RANK TURN LEFT INTO PIM STREET, TURN LEFT INTO NTEMI PILISO STREET, TURN RIGHT INTO ANDERSON STREET, TURN LEFT INTO PAT MBATHA STREET TURN LEFT INTO FRASER STREET, TURN RIGHT INTO SOWETO HIGHWAY, TURN LEFT INTO MPINGA STREET, TURN LEFT INTO HENNIS STREET, TURN RIGHT INTO RAMU STREET, PROCEED STRAIGHT AND JOIN MLAMBO STREET, TURN LEFT INTO MABITSELA STREET, TURN RIGHT INTO BICKLEY STREET AND NDLOVU STREET INTO THE TAXI RANK,

7.1.1.1 CARR (Orlando West) (Origin), Nugget & Commissioner (Nugget & Commissioner) (Destination) -GPCOJ(MDN)5611(134IEQ1000H300058526)FROM CARR TEMPORARY ALLOCATED TAXI RANK LOAD,TURN RIGHT INTO VINCENT ROAD,PROCEED STRAIGHT INTO SOWETO HIGHWAY, PROCEED STRAIGHT AND JOIN OPHIR BOYSENS STREET, TURN LEFT INTO OPHIR STREET, PROCEED STRAIGHT AND JOIN EARP STREET,PROCEED STRAIGHT AND JOIN WESTEX STREET, PROCEED STRAIGHT INTO NTEMI PILISO STREET, TURN RIGHT INTO MARKET STREET, TURN RIGHT INTO NUGGET STREET TEMPORARY ALLOCATED TAXI RANK DROP OFF AND LOAD.

RETURN ROUTE: FROM TEMPORARY ALLOCATED TAXI RANK, TURN LEFT INTO COMMISSIONER STREET, TURN LEFT INTO SIMMONDS STREET, TURN LEFT INTO BOOYENS ROAD, TURN RIGHT INTO HILLIARD STREET, TURN LEFT INTO EARP STREET, TURN RIGHT INTO OPHIR BOOYSENS ROAD, PROCEED STRAIGHT AND JOIN SOWETO HIGHWAY, TURN LEFT INTO CARR STREET TEMPORARY ALLOCATED TAXI RANK.

7.1.1.1 HEKROODT (Meadowlands (Zone1-10)) (Origin), JEPPE STATION TAXI RANK @ c/o John Page Drive and Main Street) (Destination) - GPCOJ(MDN)5610(134TST1001Y500058525)FROM HEKROODT CIRCLE TEMPORARY ALLOCATED TAXI RANK LOAD,TURN RIGHT INTO HEKROODT ROAD,TURN RIGHT INTO MARSH ROAD, TURN LEFT INTO KENANG STREET, PROCEED STRAIGHT AND JOIN HLONGWANE STREET, TURN RIGHT INTO HENNESSY STREET, TURN LEFT INTO RAMU STREET, TURN RIGHT INTO POKA STREET,TURN LEFT INTO CARR STREET, TURN RIGHT INTO MODISE ROAD,PROCEED STRAIGHT INTO SOWETO HIGHWAY, PROCEED STRAIGHT AND JOIN OPHIR BOYSENS STREET, TURN LEFT INTO OPHIR STREET,PROCEED STRAIGHT AND JOIN EARP STREET,PROCEED STRAIGHT AND JOIN WESTEX STREET,TURN RIGHT INTO VILLAGE STREET, PROCEED STRAIGHT AND JOIN WEMMER JUBILLE STREET,TURN LEFT INTO END STREET,TURN RIGHT INTO MAIN STREET,PROCEED STRAIGHT AND TURN LEFT INTO JEPPE STATION TAXI RANK DROP OFF AND LOAD.

RETURN ROUTE:FROM THE TAXI RANK TURN LEFT INTO COMMISSIONER STREET,TURN LEFT INTO BETTY STREET,TURN RIGHT INTO PARK STREET,TURN LEFT INTO M2 WEST,OFF RAMP INTO SELBY /RISSIK STREET,PROCEED STRAIGHT INTO TRUMP STREET,TURN LEFT INTO BOOYSENS ROAD,TURN RIGHT INTO MERTZ STREET,TURN LEFT INTO SOWETO HIGHWAY,PROCEED STRAIGHT INTO MODISE STREET,PROCEED STRAIGHT INTO SAUNDERS ROAD,PROCEED STRAIGHT AND TURN LEFT INTO HEKROODT CIRCLE,TURN LEFT INTO SAUNDERS ROAD,TURN RIGHT INTO FORBES STREET,TURN LEFT INTO VINCENT STREET,TURN RIGHT INTO MNISI STREET,TURN RIGHT INTO MATLALA STREET,TURN LEFT INTO SIBEKO STREET,TURN RIGHT INTO VUZANI STREET INTO MEZODO TECHNICAL COLLEGE TEMPORARY ALLOCATED TAXI RANK.

7.1.1.1 PHEFENI TAXI RANK (Origin), HIGHGATE SHOPPING CENTRE TAXI RANK (Destination) -GPCOJ(MDN)5604(1001VK1001XC00058518)FROM PHEFENI TAXI RANK CORNER NDLOVU AND BICKLEY ROAD LOAD, TURN LEFT INTO NDLOVU ROAD,PROCEED STRAIGHT AND TURN RIGHT INTO ODENDAAL ROAD DROP OFF AND LOAD, PROCEED STRAIGHT AND TURN RIGHT INTO HEKROODT CIRCLE DROP OFF AND LOAD, TURN RIGHT SAUNDERS ROAD DROP OFF AND LOAD, PROCEED STRAIGHT INTO MODISE ROAD DROP OFF AND LOAD, PROCEED STRAIGHT INTO SOWETO HIGHWAY, TURN LEFT INTO MAIN ROAD, PROCEED STRAIGHT INTO NEW CANADA ROAD DROP OFF AND LOAD, PROCEED STRAIGHT INTO COMMANDO ROAD, TURN LEFT INTO HIGHGATE TAXI RANK DROP OFF AND LOAD AND RETURN BACK SAME ROUTE TO PHEFENI TAXI RANK CORNER NDLOVU AND BICKLEY ROAD.

- 7.1.1.1 PHEFENI TAXI RANK (Origin), Croesus B (Edison & Kelvin) (Destination) -GPCOJ(MDN)5605(1001VK1000E100058519)FROM PHEFENI TAXI RANK CORNER NDLOVU AND BICKLEY ROAD LOAD, TURN LEFT INTO NDLOVU ROAD,PROCEED STRAIGHT AND TURN RIGHT INTO ODENDAAL ROAD DROP OFF AND LOAD,PROCEED STRAIGHT AND TURN RIGHT INTO HEKROODT CIRCLE DROP OFF AND LOAD, TURN RIGHT SANDERS ROAD DROP OFF AND LOAD, PROCEED STRAIGHT INTO MODISE ROAD DROP OFF AND LOAD, PROCEED STRAIGHT INTO SOWETO HIGHWAY, TURN LEFT INTO MAIN ROAD, PROCEED STRAIGHT INTO NEW CANADA ROAD DROP OFF AND LOAD, PROCEED STRAIGHT INTO COMMANDO ROAD DROP OFF AND LOAD,TURN RIGHT MARAISBURG ROAD DROP OFF AND LOAD, TURN RIGHT INTO CORNER KELVIN STREET KELVIN AND EDISON ROAD AT CROESUS TEMPORARY ALLOCATED TAXI RANK DROP OFF AND LOAD AND RETURN BACK SAME ROUTE UNTIL SOWETO HIGHWAY AND JOIN VINCENT ROAD,TURN LEFT INTO ODENDAAL ROAD,TURN LEFT INTO NDLOVU ROAD INTO TAXI RANK.
- 7.1.1.1 ROODEPOORT VAN ONSELEN (Origin), Johannesburg Taxi Rank (Destination) -

GPCOJ(MDN)5606(1A2S2D1000Z300058520)FROM MEZODO TECHNICAL COLLEGE TEMPORARY ALLOCATED TAXI RANK (DOBSONVILLE) LOAD, TURN RIGHT INTO VAN ONSELEN STREET, TURN LEFT INTO VAN ONSELEN CIRCLE DROP OFF AND LOAD, PROCEED STRAIGHT AND JOIN VAN ONSELEN STREET TURN LEFT INTO VINCENT STREET DROP OFF AND LOAD, PROCEED STRAIGHT INTO MODISE STREET, PROCEED STRAIGHT AND JOIN SOWETO HIGHWAY, TURN LEFT INTO MAIN ROAD, PROCEED STRAIGHT AND JOIN NEW CANADA ROAD, TURN RIGHT INTO MAIN REEF ROAD DROP OFF AND LOAD, TURN LEFT INTO LINK ROAD, TURN RIGHT INTO NEW CLARE ROAD, PROCEED STRAIGHT AND JOIN DEVILLE ROAD, PROCEED STRAIGHT AND JOIN PAARLSHOOP ROAD DROP OFF AND LOAD, PROCEED STRAIGHT AND JOIN LOAD, PROCEED STRAIGHT AND JOIN MAIN ROAD DROP OFF AND LOAD, PROCEED STRAIGHT AND JOIN MARKET STREET DROP OFF AND LOAD, TURN LEFT INTO NTEMI PILISO STREET DROP OFF AND LOAD, TURN RIGHT IN TO BREE STREET DROP OFF AND LOAD, TURN LEFT INTO WANDERERS STREET DROP OFF AND LOAD, TURN RIGHT INTO PLEIN STREET, TURN LEFT INTO KLEIN STREET DROP OFF, TURN LEFT INTO THE BRIDGE TAXI RANK DROP OFF AND LOAD.

RETURN ROUTE: FROM TAXI RANK TURN LEFT INTO WANDERERS STREET, TURN RIGHT INTO DE VILIERS STREET, TURN LEFT INTO LOVEDAY STREET OR HARRISON STREET, TURN RIGHT INTO JEPPE STREET, TURN LEFT INTO MIRRIAM MAKEBA STREEET, TURN RIGHT INTO PRESIDENT STREET, TURN LEFT INTO GOCH STREET, TURN RIGHT INTO MAIN STREET AND RETURN BACK SAME ROUTE TO MEZODO TECHNICAL COLLEGE TEMPORARY ALLOCATED TAXI RANK(DOBSONVILLE).

ALTERNATIVE RETURN ROUTE: FROM THE BRIDGE TAXI RANK, TURN LEFT INTO KING GEORGE STREET, TURN LEFT INTO WOLMARANS STREET, TURN LEFT INTO BICCARD STREET, PROCEED STRAIGHT AND JOIN SIMMONDS STREET, TURN RIGHT INTO COMMISSIONER STREET, PROCEED STRAIGHT AND JOIN MAIN REEF ROAD, TURN LEFT INTO NEW CANADA STREET, TURN RIGHT INTO SOWETO HIGHWAY, TURN LEFT INTO MPINGA STREET, TURN LEFT INTO HENNIS STREET, TURN RIGHT INTO RAMU STREET, PROCEED STRAIGHT AND JOIN MLAMBO STREET, TURN LEFT INTO MABITSELA STREET, TURN RIGHT INTO BICKLEY STREET AND NDLOVU STREET INTO THE TAXI RANK,

SECOND ALTERNATIVE RETURN ROUTE: FROM THE BRIDGE TAXI RANK,TURN LEFT INTO KING GEORGE STREET,TURN LEFT INTO WOLMARANS STREET ,PROCEED STRAIGHT INTO M1 SOUTH,PROCEED STRAIGHT INTO M2 WEST, TURN LEFT INTO MAIN REEF ROAD DROP OFF AND LOAD,PROCEED STRAIGHT AND TURN LEFT INTO ROODEPOORT ROAD DROP OFF AND LOAD, TURN LEFT INTO MASERU STREET DROP OFF.

7.1.1.1 Ndingilizi B (Matlala Drive) (Origin), JOHANNESBURG METRO MALL TAXI RANK (Destination) -GPCOJ(MDN)5607(1000611001RW00058521)FROM DOROTHY NYEMBE PARK (NDINGILIZÁ) TEMPORARY ALLOCATED TAXI RANK LOAD, TURN LEFT INTO MNISI STREET, TURN LEFT INTO VINCENT STREET, TURN RIGHT INTO FORBES ROAD, TURN LEFT INTO SAUNDERS ROAD DROP OFF AND LOAD, TURN RIGHT INTO HEKROODT CIRCLE, PROCEED STRAIGHT AND JOIN SAUNDERS ROAD, TURN RIGHT INTO MODISE STREET, PROCEED STRAIGHT AND JOIN SOWETO FREEWAY, PROCEED STRAIGHT AND JOIN OPHIR BOYSEEN STREET, TURN LEFT INTO OPHIR STREET, PROCEED STRAIGHT INTO EARP STREET, PROCEED STRAIGHT AND JOIN WERBER, PROCEED STRAIGHT A ND JOIN WESTEX STREET, PROCEED STRAIGHT AND JOIN NTEMI PILISO STREET, TURN RIGHT INTO BREE STREET INTO METRO MALL TAXI RANK DROP OFF AND LOAD. RETURN ROUTE: FROM METRO MALL TAXI RANK TURN LEFT INTO PIM STREET, TURN LEFT INTO NTEMI PILISO STREET, TURN RIGHT INTO ANDERSON STREET, TURN LEFT INTO PAT MBATHA STREET TURN LEFT INTO FRASER STREET, TURN RIGHT INTO SOWETO HIGHWAY, PROCEED STRAIGHT AND TURN LEFT INTO KLIPSPRUIT VALLEY, TURN RIGHT INTO MARTHA LOUW, TURN RIGHT INTO NKWANCA STREET, TURN RIGHT INTO ARMITAGE STREET PROCEED STRAIGHT AND JOIN MOKHELE STREET, TURN LEFT INTO MNGOMEZULU STREET, TURN RIGHT INTO NTOMBELA STREET, TURN LEFT INTO NKWANCA STREET, TURN RIGHT INTO MOPHIRING STREET, TURN RIGHT INTO OLIVER STREET, PROCEED STRAIGHT INTO RAMU STREET

TEMPORARY ALLOCATED TAXI RANK DROP OFF AND LOAD.

- 7.1.1.1 Meadowlands (Zone1-10) (Diepkloof / Meadowlands) (Origin), RANDBURG TAXI RANK (Destination) -GPCOJ(MDN)5608(12058T1001NU00058522)FROM BEER HALL TEMPORARY ALLOCATED TAXI RANK(MEADOWLANDS) LOAD, TURN RIGHT INTO VAN ONSELEN STREET, PROCEED STRAIGHT INTO VINCENT STREET, PROCEED STRAIGHT AND JOIN MODISE STREET, PROCEED STRAIGHT AND JOIN SOWETO HIGHWAY ,PROCEED STRAIGHT AND JOIN N1 SOUTH, OFF RAMP INTO NASREC ,AND TURN RIGHT INTO RAND SHOW ROAD, TURN RIGHT INTO N1 NORTH PROCEED AND OFF RAMP AND TURN RIGHT INTO HANS STRYDOM DRIVE DROP OFF AND LOAD, PROCEED AND TURN LEFT INTO HILL STREET, AND TURN RIGHT INTO KENT STREET, TURN LEFT INTO HARLEY STREET, PROCEED STRAIGHT INTO SELKIRK STREET, TURN LEFT INTO JAN SMUTS STREET, TURN LEFT INTO RANDBURG TAXI RANK DROP OFF AND LOAD AND RETURN BACK SAME ROUTE TO BEER HALL TEMPORARY ALLOCATED TAXI RANK ,
- 7.1.1.1 Meadowlands (Zone1-10) (Diepkloof / Meadowlands) (Origin), RANDBURG TAXI RANK (Destination) -GPCOJ(MDN)5608.A1(12058T1001NU00058523)FROM BEER HALL TEMPORARY ALLOCATED TAXI RANK(MEADOWLANDS) LOAD,TURN RIGHT INTO VAN ONSELEN STREET,PROCEED STRAIGHT INTO VINCENT STREET,PROCEED STRAIGHT AND JOIN MODISE STREET,PROCEED STRAIGHT AND JOIN SOWETO HIGHWAY,TURN LEFT INTO MAIN ROAD,PROCEED STRAIGHT I NTO NEW CANADA STREET,PROCEED STRAIGHT INTO COMMANDO STREET DROP OFF AND LOAD,TURN LEFT INTO MARAISBURG ROAD DROP OFF AND LOAD,ON RAMP INTO N 1 NORTH, AND OFF RAMP INTO HANS STRYDOM DRIVE DROP OFF AND LOAD,PROCEED STRAIGHT AND TURN LEFT INTO HILL STREET AND TURN RIGHT INTO KENT STREET DROP OFF AND LOAD,TURN LEFT INTO HARLEY STREET,PROCEED STRAIGHT INTO SELKIRK STREET, TURN LEFT INTO JAN SMUTS STREET,TURN LEFT INTO RANDBURG TAXI RANK DROP OFF AND LOAD AND RETURN BACK SAME ROUTE TO BEER HALL TEMPORARY ALLOCATED TAXI RANK ,
- 7.1.1.1 Fordsburg (Central Region) (Origin), Johannesburg Taxi Rank (Destination) -GPCOJ(MDN)5609(1205G61000Z300058524)FROM ORIENTAL PLAZA TEMPORARY ALLOCATED TAXI RANK AT MAIN STREET LOAD, TURN LEFT INTO GOCH STREET, TURN RIGHT INTO BREE STREET, PROCEED STRAIGHT AND TURN LEFT INTO WANDERERS STREET, TURN RIGHT INTO PLEIN STREET, TURN LEFT INTO KLEIN STREET, TURN LEFT INTO NOORD STREET AT THE BRIDGE DROP OFF AND LOAD AND RETURN BACK SAME ROUTE TO PLAZA TEMPORARY ALLOCATED TAXI RANK..

RETURN ROUTE: FROM THE BRIDGE TAXI RANK, TURN LEFT INTO KING GEORGE STREET, TURN LEFT INTO WOLMARANS STREET, PROCEED STRAIGHT INTO M1 SOUTH, PROCEED STRAIGHT INTO M2 WEST, TURN LEFT INTO MAIN REEF ROAD DROP OFF AND LOAD AT LEA GLEN, PROCEED STRAIGHT AND TURN LEFT INTO ROODEPOORT ROAD DROP OFF AND LOAD, TURN LEFT INTO MASERU STREET DROP OFF.

7.1.1.2 DUBE STATION (Origin), VAN ONSELEN (Meadowlands (Zone1-10)) (Destination) -

GPCOJ(MDN)5601(1001YE133N8000058475)FROM DUBE STATION TEMPORÁRY ALLOCATED TAXI RANK LOAD,TURN RIGHT INTO UMKUZE STREET (CNR UMKHUZE AND BICKLEY STR), TURN LEFT FORBES STREET,PROCEED STRAIGHT AND TURN LEFT INTOVAN ONSELEN ROAD,PROCEED STRAIGHT INTO MEZODO TEMPORARY ALLOCATED TAXI RANK DROP OFF AND LOAD.

RETURN ROUTE: FROM TAXI RANK, TURN LEFT INTO VAN ONSELEN STREET CORNER VAN ONSELEN AND ROODEPOORT RD, TURN LEFT INTO BEER HALL, TURN RIGHT INTOI MASEU STREET DROP OFF AND LOAD, TURN RIGHT INTO FORBES STREET, PROCEED STRAIGHT AND JOIN VAN ONSELEN STREET, TURN LEFT INTO FORBES STREET, TURN RIGHT OINTO ODENDAAL ROAD DROP OFF AND LOAD, INTO DUBE STATION TEMPORARY ALLOCATED TAXI RANK.

7.1.1.2 DUBE STATION (Origin), VAN ONSELEN (Meadowlands (Zone1-10)) (Destination) -GPCOJ(MDN)5601.A1(1001YE133N8000058511)5602 FROM DUBE STATION TEMPORARY ALLOCATED TAXI RANK LOAD, TURN RIGHT INTO MKHUZE STREET, TURN LEFT INTO FORBES STREET, PROCEED STRAIGHT AND TURN RIGHT INTO HEALD STREET DROP OFF AND LOAD, PROCEED STRAIGHT AND TURN LEFT INTO MASERU STREET, PROCEED AND TURN LEFT AT THE WHITE CHURCH DROP OFF AND LOAD, TURN RIGHT INTO VAN ONSELEN ROAD TO MEZODO TAXI RANK DROP OFF AND LOAD.

RETURN ROUTE:RETURN BACK THE SAME UNTIL CORNER FORBES STREET AND ODENDAAL ROAD, TURN RIGHT INTO ODENDAAL ROAD OR PROCEED STRAIGHT INTO CORNER BICKLEY AND NDLOVU ROAD,

1) AOGPGP0116905 2) MD MKORWANA 5502065369084

(

4) not available New OL

6)

- 7.1.) Proposed List of Routes7.1.1.) Minibus taxi-type service

3) 26 CROW STREET, ALCONRIDGE, VEREENIGING, 1929 FEDERATED TAXI ASSOCIATION
5) 1 x 15 (Seating)

Gazette Number: GPGWR147 (15 Jun 2015)

- 7.1.1.1. SEBOKENG ZONE 14 TEMPORARY ALLOCATED TAXI RANK (Origin), VEREENIGING TAXIDO JUCTION TAXI RANK (PLATFORM 19, 20 & 21) (Destination) GPSDMFTA0307(1001HX1001HU00051498)FROM SEBOKENG COMMUNITY CENTRE ZONE 16 TEMPORARY ALLOCATED TAXI RANK LOAD, TURN RIGHT INTO MOSHOESHOE ROAD LOAD AT MASOHENG POST OFFICE, SEBOKENG HOSTEL, SEBOKENG HOSPITAL, HOUTHEUWEL SOCIAL WELFARE DEPARTMENT AND AT CLINIX PROCEED STRAIGHT ON FRIKKIE MEYER EXTENSION PROCEED STRAIGHT AND TURN LEFT INTO R28 JOIN BOY LOUW ROAD JOIN BEACONSFIELD AVENUE AT CORNER VAN RIEBECK AND BEACONSFIELD AVENUE DROP OFF PROCEED CORNER JOUBERT STREET AND BEACONSFIELD DROP OFF PROCEED CORNER LESLIE AND BEACONSFIELD DROP OFF IN VEREENIGING DROP OFF AT CORNER BEACONSFIELD AND VOORTREKKER PROCEED STRAIGHT UP TO VEREENIGING TAXIDO JUNCTION PLATFORM 16, 17 & 18 TAXI RANK DROP OFF AND LOAD TURN LEFT INTO BEACONSFIELD AVENUE TURN RIGHT INTO SONATOR MARKS AVENUE TURN RIGHT INTO BOTHA AVENUE TURN LEFT INTO BEACONSFIELD AVENUE RETURN BACK THE SAME ROUTE TO SEBOKENG COMMUNITY CENTRE ZONE 16 TEMPORARY ALLOCATED TAXI RANK.
- 7.1.1.2. RESIDENSIA TEMPORARY ALLOCATED TAXI RANK (Origin), POWERVILLE TONY TAKE AWAYS TEMPORARY ALLOCATED TAXI RANK (Destination) - GPSDMFTA0304A1(1001HT1001I700050880)FROM RESIDENSIA TEMPORARY ALLOCATED TAXI RANK LOAD JOIN SEBE STREET TURN RIGHT INTO JOHAN VAN DER MERWE STREET TURN LEFT INTO VILAKAZI STREET AND LOADING ALONG THE FOLLOWING ZONES: ZONE 6, 7, 8, 10,11 AND 12 DROP OFF AND LOAD TURN LEFT INTO MOSHOESHOE ROAD TURN RIGHT INTO LEROTHODI STREET AT THE CLINIC TURN LEFT INTO ZONE 13 PROCEED STRAIGHT AND TURN RIGHT AND LEFT INTO ZONE 14 TURN LEFT AT ZONE 14 SHOPPING COMPLEX ALONG THE ROUTE DROP OFF AND LOAD TURN RIGHT INTO MOSHOESHOE ROAD, LOADING AT MASOHENG POST OFFICE, SEBOKENG HOSTEL, SEBOKENG HOSPITAL, HOUTHEUWEL SOCIAL WELFARE DEPARTMENT AND AT CLINIX PROCEED STRAIGHT ON FRIKKIE MEYER EXTENSION PROCEED STRAIGHT AND TURN LEFT INTO ROSHOEX AND TURN RIGHT INTO LAGER STREET TURN LEFT INTO COLENZO STREET TURN LEFT INTO KELVIN STREET AND TURN RIGHT INTO ROSHERVILLE ROAD UP TO POWERVILLE TONY TAKE AWAYS TEMPORARY ALLOCATED TAXI RANK DROP OFF AND LOAD AND RETURN BACK THE SAME ROUTE TO RESINDESIA TEMPORARY ALLOCATED TAXI RANK.
- 7.1.1.3. EVATON TEMPORARY ALLOCATED TAXI RANK (Origin), THREE RIVERS SQUARE TAXI RANK (Destination) -GPSDMFTA0303(1001ID10002100050852)FROM EVATON WEST EXTENSION 11 TEMPORARY ALLOCATED TAXI RANK LOAD TURN LEFT INTO KING MOSHOESHOE ROAD TURN RIGHT INTO GOLDEN HIGHWAY R553 PROCEED THROUGH POLOKONG TURN LEFT INTO SABELO PHAMA STREET PROCEED AND TURN RIGHT INTO MOSHOESHOE ROAD TURN LEFT INTO HOUTKOP WEG TURN LEFT INTO HOUTKOP WEG ALONG THE ROUTE DROP OFF AND LOAD TURN RIGHT INTO KLIP RIVER DRIVE WEST TURN LEFT INTO UMTATA STREET RIGHT INTO ASSEGAAI STREET TURN LEFT INTO GENERAL HERTZOG DROP OFF AND LOAD ALONG THE ROUTE, TURN RIGHT INTO NILE STREET TURN LEFT INTO THREE RIVERS SQUARE TAXI RANK DROP OFF AND LOAD AND RETURN THE SAME ROUTE TO EVATON WEST EXT 11 TEMPORARY TAXI RANK. DROP OFF ONLY IN VEREENIGING AND PROCEED TO THREE RIVERS TO LOAD.
- 7.1.1.4. RESIDENSIA TEMPORARY ALLOCATED TAXI RANK (Origin), VEREENIGING TAXIDO JUNCTION TAXI RANK (PLATFORM 26, 27, 28 & 29) (Destination) - GPSDMFTA0301A3(1001HT133VI100050855)FROM RESIDENSIA TEMPORARY ALLOCATED TAXI RANK LOAD JOIN SEBE STREET PROCEED STRAIGHT TURN RIGHT AND JOIN JOHAN VAN DER MERWE STREET JOIN SELBORN ROAD ALONG THE ROUTE DROP OFF AND LOAD PASS ZONE 7 CLINIC INTO SMALL FARM EVATON (ZONE 8) PROCEED STRAIGHT AND TURN LEFT INTO BOUNDARY ROAD PASS MAKGALEMELE SHOPPING CENTRE TILL JOIN MOSHOESHOE ROAD TURN LEFT INTO MOSHOESHOE ROAD DROP OFF AND LOAD PROCEEDING ALONG THIS ROUTE DROP OFF AND LOAD AT FOLLOWING POINTS: ZONE 12, 11, 10, MASOHENG POST OFFICE, SEBOKENG HOSTEL, SEBOKENG HOSPITAL, HOUTKOPHEUWEL SOCIAL WELFARE DEPARTMENT AND AT CLINIX PROCEED STRAIGHT ON FRIKKIE MEYER EXTENSION TURN LEFT INTO R28 JOIN BOY LOUW ROAD JOIN BEACONSFIELD AVENUE AT CORNER VAN RIEBECK AND BEACONSFIELD AVENUE DROP OFF PROCEED CORNER JOUBERT STREET AND BEACONSFIELD DROP OFF PROCEED CORNER LESLIE AND BEACONSDFIELD DROP OFF IN VEREENIGING DROP OFF AT CORNER BEACONSFIELD AND VOORTREKKER PROCEED STRAIGHT UP TO VEREENIGING TAXIDO JUNCTION PLATFORM 16, 17 & 18 TAXI RANK DROP OFF AND LOAD TURN LEFT INTO UNION ROAD TURN RIGHT INTO SENATOR MARKS AVENUE TURN RIGHT INTO BOTHA AVENUE TURN LEFT INTO BEACONSFIELD AVENUE RETURN BACK THE SAME ROUTE TO RESIDENSIA TEMPORARY ALLOCATED TAXI RANK. DROP OFF ONLY AT THREE RIVERS AND PROCEED BACK TO VEREENIGING TO LOAD.
- 7.1.1.5. RESIDENSIA TEMPORARY ALLOCATED TAXI RANK (Origin), VEREENIGING TAXIDO JUNCTION TAXI RANK (PLATFORM 26, 27, 28 &29) (Destination) - GPSDMFTA0301A2(1001HT1001I700050881)FROM RESIDENSIA TEMPORARY ALLOCATED TAXI RANK LOAD JOIN SEBE STREET TURN RIGHT INTO JOHAN VAN DER MERWE

1

STREET TURN LEFT INTO VILAKAZI STREET AND LOADING ALONG THE FOLLOWING ZONES: ZONE 6, 7, 8, 10,11 AND 12 DROP OFF AND LOAD PROCEED ALONG JOIN WESSELS MOTA PROCEED AND TURN LEFT INTO MOSHOESHOE ROAD TURN RIGHT INTO LEROTHODI STREET, AT THE CLINIC TURN LEFT INTO ZONE 13, PROCEED STRAIGHT AND TURN RIGHT AND LEFT INTO ZONE 14 TURN LEFT AT ZONE 14 SHOPPING COMPLEX ALONG THE ROUTE DROP OFF AND LOAD TURN RIGHT INTO MOSHOESHOE ROAD, LOADING AT MASOHENG POST OFFICE, SEBOKENG HOSTEL, SEBOKENG HOSPITAL, HOUTHEUWEL SOCIAL WELFARE DEPARTMENT AND AT CLINIX PROCEED STRAIGHT ON FRIKKIE MEYER EXTENSION PROCEED STRAIGHT AND TURN LEFT INTO R28 JOIN BOY LOUW ROAD JOIN BEACONSFIELD AVENUE AT CORNER VAN RIEBECK AND BEACONSFIELD AVENUE DROP OFF PROCEED CORNER JOUBERT STREET AND BEACONSFIELD DROP OFF PROCEED STRAIGHT UP TO VEREENIGING DROP OFF AT CORNER BEACONSFIELD AND VOORTREKKER PROCEED STRAIGHT UP TO VEREENIGING TAXIDO JUNCTION PLATFORM TAXI RANK 26, 27, 28 & 29 OR 16, 17 & 18 DROP OFF AND LOAD TURN LEFT INTO UNION ROAD TURN RIGHT INTO SENATOR MARKS AVENUE TURN RIGHT INTO BOTHA AVENUE TURN LEFT INTO BEACONSFIELD AVENUE RETURN BACK THE SAME ROUTE TO RESIDENSIA TEMPORARY ALLOCATED TAXI RANK. DROP OFF ONLY AT THREE RIVERS AND PROCEED BACK TO VEREENIGING TO LOAD.

- 7.1.1.6. RESIDENSIA TEMPORARY ALLOCATED TAXI RANK (Origin), DUNCANVILLE TEMPORARY ALLOCATED TAXI RANK (Destination) - GPSDMFTA0305(1001HT10002G00050869)FROM RESIDENSIA TEMPORARY ALLOCATED TAXI RANK LOAD TURN RIGHT INTO UNION ROAD PROCEED AND TURN RIGHT INTO UNION ROAD DROP OFF AND LOAD TURN LEFT INTO ADAMS ROAD DROP OFF AND LOAD ALONG THE ROUTE DROP OFF AND LOAD TURN LEFT INTO MOSHOESHOE ROAD DROP OFF AND LOAD AT KENANA PROCEEDING ALONG THIS ROUTE DROP OFF AND LOAD AT FOLLOWING POINTS: ZONE 12, 11, 10, MASOHENG POST OFFICE TURN LEFT INTO HOUTKOP WEG TURN LEFT INTO HOUTKOP WEG PROCEED AND TURN LEFT INTO SENATOR ROOD AVENUE DROP OFF AND LOAD AT KOPANONG HOSPITAL PROCEED AND TURN RIGHT JOIN RING ROAD LEFT INTO CHECKERS SHOPPING COMPLEX DUNCANVILLE TEMPORARY ALLOCATED TAXI RANK DROP OFF AND LOAD AND RETURN BACKTHE SAME ROUTE TO RESIDENSIA TEMPORARY ALLOCATED TAXI RANK.
- 7.1.1.7. Chilli Bite (Sebokeng Zone 11(Moshoeshoe Road)) (Origin), DUNCANVILLE TEMPORARY ALLOCATED TAXI RANK (Destination) GPSDMFTA0306(134BQA1100AP00050878)FROM ZONE10 CHILLIBITE TEMPORARY ALLOCATED TAXI RANK LOAD TURN RIGHT INTO MOSHOESHOE ROAD PROCEED STRAIGHT AND LOAD TURN RIGHT INTO ADAMS ROAD DROP OFF AND LOAD TURN RIGHT INTO UNION ROAD DROP OFF AND LOAD AT RESIDENSIA TEMPORARY ALLOCATED TAXI RANK PROCEED AND JOIN ROSE AVENUE PROCEED TURN RIGHT INTO JOHANNESBURG ROAD (R82) DROP OFF AT IGBAL STREET PROCEED AND DROP OFF AT SONNERBLOM STREET DROP OFF AT DAMFONTEIN FRUIT MARKET PROCEED TO WALDRIFT DROP OFF AT BERIL ROAD AND R82 PROCEED DROP OFF AT CORNER ZEA AVENUE AND R82 PROCEED AND DROP OFF AT CORNER PHEONIX AND R82 DROP OFF PROCEED AT CORNER RING ROAD AND R82 PROCEED AT CORNER HOUTKOP AND R82 DROP OFF PROCEED AND TURN LEFT INTO GENERAL SMUTS ROAD TURN LEFT INTO EISENHOWER STREET U-TURN JOIN SPRINGBOK STREET INTO SENATOR ROOD AVENUE DROP OFF AT KOPANONG HOSPITAL PROCEED AND TURN RIGHT JOIN RING ROAD LEFT INTO CHECKERS SHOPPING COMPLEX DUNCANVILLE TEMPORARY ALLOCATED TAXI RANK DROP OFF AND LOAD AND RETURN BACK THE SAME ROUTE TO ZONE10 CHILLIBITE TEMPORARY ALLOCATED TAXI RANK.
- 7.1.1.8. RESIDENSIA TEMPORARY ALLOCATED TAXI RANK (Origin), DUNCANVILLE TEMPORARY ALLOCATED TAXI RANK (Destination) - GPSDMFTA0305A2(1001HT10002G00050874)FROM RESIDENSIA TEMPORARY ALLOCATED TAXI RANK LOAD JOIN SEBE STREET TURN RIGHT INTO JOHAN VAN DER MERWE STREET TURN LEFT INTO VILAKAZI STREET AND LOADING ALONG THE FOLLOWING ZONES: ZONE 6, 7, 8, 10,11 AND 12 DROP OFF AND LOAD PROCEED ALONG JOIN WESSELS MOTA PROCEED AND TURN LEFT INTO MOSHOESHOE ROAD TURN RIGHT INTO LEROTHODI STREET, AT THE CLINIC TURN LEFT INTO ZONE 13, PROCEED STRAIGHT AND TURN RIGHT AND LEFT INTO ZONE 14 TURN LEFT AT ZONE 14 SHOPPING COMPLEX ALONG THE ROUTE DROP OFF AND LOAD TURN RIGHT INTO MOSHOESHOE ROAD, LOADING AT MASOHENG POST OFFICE TURN LEFT TURN LEFT INTO HOUTKOP WEG TURN LEFT INTO HOUTKOP WEG PROCEED AND TURN RIGHT JOIN RING ROAD LEFT INTO HOUTKOP OFF AND LOAD AT KOPANONG HOSPITAL PROCEED AND TURN RIGHT JOIN RING ROAD LEFT INTO CHECKERS SHOPPING COMPLEX DUNCANVILLE TEMPORARY ALLOCATED TAXI RANK DROP OFF AND LOAD AND RETURN BACK THE SAME ROUTE TO RESIDENSIA TEMPORARY ALLOCATED TAXI RANK.
- 7.1.1.9. RESIDENSIA TEMPORARY ALLOCATED TAXI RANK (Origin), VEREENIGING TAXIDO JUNCTION TAXI RANK (PLATFORM 26, 27, 28 & 29) (Destination) GPSDMFTA0301A1(1001HT13476M00050860)FROM RESIDENSIA TEMPORARY ALLOCATED TAXI RANK LOAD JOIN SEBE STREET PROCEED STRIAGHT INTO EASTERN BY-PASS LOADING ALONG THE ROUTE, JOIN LEBOHANG MAHATA STREET DROP OFF AND LOAD AT EATONSIDE STATION, PROCEED TO KWAGGASTROOM STATION DROP OFF AND LOAD, PROCEED TO CORNER LEBOHANG MAHATA AND HOUTKOP WEG TURN LEFT DROP OFF AND LOAD PROCEED INTO HOUTKOP WEG ALONG THE ROUTE DROP OFF AND LOAD PROCEED, TURN LEFT INTO HOUTKOP WEG ALONG THE ROUTE DROP OFF AND LOAD PROCEED, TURN LEFT INTO HOUTKOP WEG ALONG THE ROUTE DROP OFF AND LOAD PROCEED, TURN LEFT INTO HOUTKOP WEG ALONG THE ROUTE DROP OFF AND LOAD TURN RIGHT INTO VAN RIEBECK STREET ALONG THE ROUTE DROP OFF AND LOAD AND TURN LEFT INTO DE VILLIERS AVENUE DROP OFF AND LOAD AND TURN RIGHT INTO LESLIE STREET DROP OFF AND LOAD TURN LEFT INTO BEACONSFIELD AVENUE DROP OFF AND LOAD CORNER BEACONSFIELD AND VOORTREKKER DROP OFF AND LOAD PROCEED STRAIGHT TO VEREENIGING TAXIDO JUNCTION TAXI RANK PLATFORM 26, 27, 28 & 29 DROP OFF AND LOAD TURN RIGHT INTO UNION ROAD LEFT INTO DE VILLIERS RIGHT INTO VOORTREKKER STREET LEFT INTO JAN SMUTS AVENUE RIGHT INTO VAN RIEBECK AVENUE RIGHT INTO HOUTKOP WEG AND RETURN BACK THE SAME ROUTE TO RESIDENSIA TEMPORARY ALLOCATED TAXI RANK.

- 7.1.1.1 RESIDENSIA TEMPORARY ALLOCATED TAXI RANK (Origin), VEREENIGING TAXIDO JUNCTION TAXI RANK (PLATFORM 26, 27, 28 & 29) (Destination) - GPSDMFTA0301(1001HT13476Q00050862)FROM RESIDENSIA TEMPORARY ALLOCATED TAXI RANK LOAD, TURN RIGHT INTO UNION ROAD PROCEED AND TURN RIGHT INTO UNION ROAD DROP OFF AND LOAD TURN LEFT INTO ADAMS ROAD DROP OFF AND LOAD ALONG THE ROUTE DROP OFF AND LOAD TURN LEFT INTO MOSHOESHOE ROAD DROP OFF AND LOAD AT KENANA PROCEEDING ALONG THIS ROUTE DROP OFF AND LOAD AT FOLLOWING POINTS: ZONE 12, 11, 10 MASOHENG POST OFFICE, SEBOKENG HOSTEL, SEBOKENG HOSPITAL, HOUTHEUWEL SOCIAL WELFARE DEPARTMENT AND AT CLINIX PROCEED STRAIGHT ON FRIKKIE MEYER EXTENSION PROCEED STRAIGHT AND TURN LEFT INTO R28 JOIN BOY LOUW ROAD JOIN BEACONSFIELD AVENUE AT CORNER VAN RIEBECK AND BEACONSFIELD AVENUE DROP OFF PROCEED CORNER JOUBERT STREET AND BEACONSFIELD DROP OFF PROCEED CORNER LESLIE AND BEACONSDFIELD DROP OFF IN VEREENIGING DROP OFF AT CORNER BEACONSFIELD AND VOORTREKKER PROCEED STRAIGHT UP TO VEREENIGING TAXIDO JUNCTION TAXI RANK PLATFORM 26, 27,28 & 29 DROP OFF AND LOAD TURN LEFT INTO UNION ROAD TURN RIGHT INTO SENATOR MARKS AVENUE TURN RIGHT INTO BOTHA AVENUE TURN LEFT INTO BEACONSFIELD AVENUE RETURN THE SAME ROUTE TO RESIDENSIA TEMPORARY ALLOCATED TAXI RANK. DROP OFF ONLY AT THREE RIVERS AND PROCEED BACK TO VEREENIGING TO LOAD.
- 7.1.1.1 RESIDENSIA TEMPORARY ALLOCATED TAXI RANK (Origin), SHARPVILLE (VUKA TAXI RANK) (Destination) -GPSDMFTA0302(1001HT1001I000050863)FROM RESIDENSIA TEMPORARY ALLOCATED TAXI RANK LOAD TURN RIGHT INTO UNION ROAD PROCEED AND TURN RIGHT INTO UNION ROAD DROP OFF AND LOAD TURN LEFT INTO ADAMS ROAD DROP OFF AND LOAD ALONG THE ROUTE DROP OFF AND LOAD TURN LEFT INTO MOSHOESHOE ROAD DROP OFF AND LOAD AT KANANA PROCEEDING ALONG THIS ROUTE DROP OFF AND LOAD AT FOLLOWING POINTS: ZONE 12, 11, 10, MASOHENG POST OFFICE, SEBOKENG HOSTEL, SEBOKENG HOSPITAL, HOUTHEUWEL SOCIAL WELFARE DEPARTMENT AND AT CLINIX PROCEED STRAIGHT ON FRIKKIE MEYER EXTENSION PROCEED STRAIGHT AND TURN LEFT INTO R28 JOIN BOY LOUW ROAD TURN RIGHT INTO GAVENDISH ROAD TURN LEFT INTO GORVEN MBEKI DROP OFF AND LOAD JOIN RAMOKGOASE STREET TURN LEFT INTO SEISO STREET DROP OFF JOIN DUBULA DRIVE DROP OFF PROCEED STRAIGHT TO SHARPVILLE VUKA TAXI RANK DROP OFF AND LOAD RETURN BACK THE SAME ROUTE TO RESIDENSIA TEMPORARY ALLOCATED TAXI RANK.
- 7.1.1.1 RESIDENSIA TEMPORARY ALLOCATED TAXI RANK (Origin), POWERVILLE TONY TAKE AWAYS TEMPORARY ALLOCATED TAXI RANK (Destination) - GPSDMFTA0304(1001HT13479S00050867)FROM RESIDENSIA TEMPORARY ALLOCATED TAXI RANK LOAD JOIN SEBE STREET TURN RIGHT INTO JOHAN VAN DER MERWE STREET TURN LEFT INTO VILAKAZI STREET AND LOADING ALONG THE FOLLOWING ZONES: ZONE 6, 7, 8, 10,11 AND 12 DROP OFF AND LOAD TURN LEFT INTO MOSHOESHOE ROAD TURN RIGHT INTO LEROTHODI STREET AT THE CLINIC TURN LEFT INTO ZONE 13 PROCEED STRAIGHT AND TURN RIGHT AND LEFT INTO ZONE 14 TURN LEFT AT ZONE 14 SHOPPING COMPLEX ALONG THE ROUTE DROP OFF AND LOAD TURN RIGHT INTO MOSHOESHOE ROAD, LOADING AT MASOHENG POST OFFICE, SEBOKENG HOSTEL, SEBOKENG HOSPITAL, HOUTHEUWEL SOCIAL WELFARE DEPARTMENT AND AT CLINIX PROCEED STRAIGHT ON FRIKKIE MEYER EXTENSION PROCEED STRAIGHT AND TURN LEFT INTO R28 JOIN BOY LOUW ROAD TURN RIGHT INTO LAGER STREET TURN LEFT INTO COLENZO STREET TURN LEFT INTO KELVIN STREET AND TURN RIGHT INTO ROSHERVILLE ROAD UP TO POWERVILLE TONY TAKE AWAYS TEMPORARY ALLOCATED TAXI RANK DROP OFF AND LOAD AND RETURN BACK THE SAME ROUTE TO RESINDESIA TEMPORARY ALLOCATED TAXI RANK.
- 7.1.1.1 RESIDENSIA TEMPORARY ALLOCATED TAXI RANK (Origin), SHARPVILLE (VUKA TAXI RANK) (Destination) -GPSDMFTA0302A1(1001HT1001I000050873)FROM RESIDENSIA TEMPORARY ALLOCATED TAXI RANK LOAD JOIN SEBE STREET TURN RIGHT INTO JOHAN VAN DER MERWE STREET TURN LEFT INTO VILAKAZI STREET AND LOADING ALONG THE FOLLOWING ZONES: ZONE 6, 7, 8, 10,11 AND 12 DROP OFF AND LOAD PROCEED ALONG JOIN WESSELS MOTA PROCEED AND TURN LEFT INTO MOSHOESHOE ROAD TURN RIGHT INTO LEROTHODI STREET, AT THE CLINIC TURN LEFT INTO ZONE 13, PROCEED STRAIGHT AND TURN RIGHT AND LEFT INTO ZONE 14 TURN LEFT AT ZONE 14 SHOPPING COMPLEX ALONG THE ROUTE DROP OFF AND LOAD TURN RIGHT INTO MOSHOESHOE ROAD, LOADING AT MASOHENG POST OFFICE, SEBOKENG HOSTEL, SEBOKENG HOSPITAL, HOUTHEUWEL SOCIAL WELFARE DEPARTMENT AND AT CLINIX PROCEED STRAIGHT ON FRIKKIE MEYER EXTENSION PROCEED STRAIGHT AND TURN LEFT INTO ROAD TURN RIGHT INTO GAVENDISH ROAD TURN LEFT INTO GORVEN MBEKI DROP OFF AND LOAD JOIN RAMOKGOASE STREET TURN LEFT INTO SEISO STREET DROP OFF JOIN DUBULA DRIVE DROP OFF PROCEED STRAIGHT TO SHARPVILLE VUKA TAXI RANK RETURN BACK THE SAME ROUTE TO RESIDENSIA TEMPORARY ALLOCATED TAXI RANK. RESIDENSIA TEMPORARY TAXI RANK.

3) 106 EXT 8, MEADOWLANDS, SOWETO, 1852 MEADOWLANDS DUBE NOORD TAXI OWNERS

Gazette Number: GPGWR147 (15 Jun 2015)

ASSOCIATION 5) 1 x 14 (Seating)

1) AOGPGP0116791 2) P SHIWUNDLANA 7204165385080

4) not available New OL

6)

7.1.) Proposed List of Routes

- 7.1.1.) Minibus taxi-type service
- 7.1.1.1. PHEFENI TAXI RANK (Origin), Croesus B (Edison & Kelvin) (Destination) -
 - GPCOJ(MDN)5605(1001VK1000E100058519)FROM PHEFENI TAXI RANK CORNER NDLOVU AND BICKLEY ROAD LOAD, TURN LEFT INTO NDLOVU ROAD, PROCEED STRAIGHT AND TURN RIGHT INTO ODENDAAL ROAD DROP OFF AND LOAD, PROCEED STRAIGHT AND TURN RIGHT INTO HEKROODT CIRCLE DROP OFF AND LOAD, TURN RIGHT SANDERS ROAD DROP OFF AND LOAD, PROCEED STRAIGHT INTO MODISE ROAD DROP OFF AND LOAD, PROCEED STRAIGHT INTO SOWETO HIGHWAY, TURN LEFT INTO MADISE ROAD DROP OFF STRAIGHT INTO NEW CANADA ROAD DROP OFF AND LOAD, PROCEED STRAIGHT INTO COMMANDO ROAD DROP OFF AND LOAD,TURN RIGHT MARAISBURG ROAD DROP OFF AND LOAD, TURN RIGHT INTO CORNER KELVIN STREET KELVIN AND EDISON ROAD AT CROESUS TEMPORARY ALLOCATED TAXI RANK DROP OFF AND LOAD AND RETURN BACK SAME ROUTE UNTIL SOWETO HIGHWAY AND JOIN VINCENT ROAD,TURN LEFT INTO ODENDAAL ROAD,PROCEED STRAIGHT AND TURN LEFT INTO HEKROODT CIRCLE,TURN LEFT INTO ODENDAAL ROAD,TURN LEFT INTO NDLOVU ROAD INTO TAXI RANK.
- 7.1.1.2. PHEFENI TAXI RANK (Origin), HIGHGATE SHOPPING CENTRE TAXI RANK (Destination) -GPCOJ(MDN)5604(1001VK1001XC00058518)FROM PHEFENI TAXI RANK CORNER NDLOVU AND BICKLEY ROAD LOAD, TURN LEFT INTO NDLOVU ROAD, PROCEED STRAIGHT AND TURN RIGHT INTO ODENDAAL ROAD DROP OFF AND LOAD, PROCEED STRAIGHT AND TURN RIGHT INTO HEKROODT CIRCLE DROP OFF AND LOAD, TURN RIGHT SAUNDERS ROAD DROP OFF AND LOAD, PROCEED STRAIGHT INTO MODISE ROAD DROP OFF AND LOAD, PROCEED STRAIGHT INTO SOWETO HIGHWAY, TURN LEFT INTO MAIN ROAD, PROCEED STRAIGHT INTO NEW CANADA ROAD DROP OFF AND LOAD, PROCEED STRAIGHT INTO COMMANDO ROAD,TURN LEFT INTO HIGHGATE TAXI RANK DROP OFF AND LOAD AND RETURN BACK SAME ROUTE TO PHEFENI TAXI RANK CORNER NDLOVU AND BICKLEY ROAD.
- 7.1.1.3. ROODEPOORT VAN ONSELEN (Origin), BARAGWANATH HOSPITAL MAIN TAXI RANK (Destination) -GPCOJ(MDN)5603(1A2S2D1001S300058517)FROM MEZODO TECHNICAL COLLEGE TEMPORARY ALLOCATED TAXI RANK CORNER VAN ONSELEN AND ROODEPOORT ROAD LOAD, ONSELEN STREET PROCEED STRAIGHT INTO VAN ONSELEN ROAD DROP OFF AND LOAD, TURN LEFT INTO VINCENT ROAD DROP OFF AND LOAD, TURN RIGHT INTO ODENDAAL ROAD DROP OFF AND LOAD, TURN LEFT INTO HEKROODT CIRCLE DROP OFF AND LOAD, TURN LEFT INTO MARSH STREET DROP OFF AND LOAD, TURN LEFT INTO KENANG STREET, PROCEED STRAIGHT INTO HLONGWANE STREET, TURN RIGHT INOT HENNESSY STREET DROP OFF AND LOAD, TURN LEFT INTO OLIVER STREET DROP OFF AND LOAD, TURN LEFT INTO MOPHIRING STREET DROP OFF AND LOAD, TURN RIGHT INTO NKWANCA STREET DROP OFF AND LOAD, TURN LEFT INTO ARMITAGE STREET DROP OFF AND LOAD, TURN RIGHT NKWANCA STREET, TURN LEFT INTO MARTHA LOUW STREET, TURN RIGHT MOOKI STREET DROP OFF AND LOAD, TURN LEFT INTO MASUPHA STREET DROP OFF , TURN RIGHT INTO IMMINK DRIVE DROP OFF AND LOAD, PROCEED STRAIGHT AND TURN LEFT INTO "BARAGWANATH ROAD", TURN RIGHT INTO MOHLALA STREET, TURN LEFT INTO "KENTUCKY" TURN LEFT INTO CHRIS HANI BARAGWANATH HOSPITALTAXI RANK DROP OFF AND LOAD.

RETURN ROUTE: FROM TAXI RANK TURN LEFT INTO :BARAGWANATH ROAD"TURN RIGHT INTO IMMINK ROAD,PROCEED STRAIGHT INTO IMMINK DRIVE, TURN LEFT INTO EBEN CUYLER AND PROCEED INTO JACK KLIPIN PROCEED INTO MASUPHA STREET AND TURN RIGHT INTO MOOKI STREET ,TURN LEFT INTO MARTHA LOUW ,TURN RIGHT INTO NKWANCA STREET,TURN LEFT INTO MOPHIRING STREET ,TURN RIGHT INTO OLIVER STREET ,TURN RIGHT INTO HENNESSY STREET,TURN LEFT INTO HLONGWANE STREET AND PROCEED INTO KENANG STREET AND TURN RIGHT INTO MA SH STREET,TURN RIGHT INTO HEKROODT CIRCLE AND TURN RIGHT ODENDAAL STREET ,TURN LEFT INTO VINCENT ROAD ,TURN RIGHT INTO HEALD ROAD ,TURN LEFT INTO MASERU STREET ,PROCEED AND TURN LEFT AT THE WHITE CHURCH ,TURN RIGHT INTO VAN ONSELEN ROAD TO MEZODO TAXI RANK.

ALTENATIVE RETURN ROUTE: FROM TAXI RANK ,TURN LEFT INTO "BARAGWANATH ROAD",TURN RIGHT INTO IMMINK DRIVE, TURN LEFT INTO EBEN CUYLER PROCEED AND TURN LEFT INTO SOWETO HIGHWAY PROCEED STRAIGHT INTO VINCENT ROA D AND TURN RIGHT INTO HEALD ROAD ,TURN LEFT INTO MASERU STREET ,PROCEED AND TURN LEFT AT THE WHITE CHURCH ,TURN RIGHT INTO VAN ONSELEN ROAD TO MEZODO TAXI RANK .

SECOND ALTENATIVE RETURN ROUTE: FROM TAXI RANK TURN LEFT INTO :BARAGWANATH ROAD"TURN RIGHT INTO IMMINK ROAD, PROCEED STRAIGHT INTO IMMINK DRIVE, TURN LEFT INTO BEN NAUDE DRIVE, INTO JACK KLIPIN PROCEED INTO MASUPHA STREET AND TURN RIGHT INTO MOOKI STREET ,TURN LEFT INTO MARTHA LOUW ,TURN RIGHT INTO NKWANCA STREET,TURN LEFT INTO MOPHIRING STREET ,TURN RIGHT INTO OLIVER STREET ,TURN RIGHT INTO HENNESSY STREET PROCEED INTO VINCENT ROAD UNTIL MEZODO TAXI RANK. 7.1.1.4. DUBE STATION (Origin), VAN ONSELEN (Meadowlands (Zone1-10)) (Destination) -GPCOJ(MDN)5601(1001YE133N8000058475)FROM DUBE STATION TEMPORARY ALLOCATED TAXI RANK LOAD, TURN RIGHT INTO UMKUZE STREET (CNR UMKHUZE AND BICKLEY STR), TURN LEFT FORBES STREET, PROCEED STRAIGHT AND TURN LEFT INTOVAN ONSELEN ROAD, PROCEED STRAIGHT INTO MEZODO TEMPORARY ALLOCATED TAXI RANK DROP OFF AND LOAD.

RETURN ROUTE: FROM TAXI RANK, TURN LEFT INTO VAN ONSELEN STREET CORNER VAN ONSELEN AND ROODEPOORT RD, TURN LEFT INTO BEER HALL, TURN RIGHT INTOI MASEU STREET DROP OFF AND LOAD, TURN RIGHT INTO FORBES STREET, PROCEED STRAIGHT AND JOIN VAN ONSELEN STREET, TURN LEFT INTO FORBES STREET, TURN RIGHT OINTO ODENDAAL ROAD DROP OFF AND LOAD, INTO DUBE STATION TEMPORARY ALLOCATED TAXI RANK.

7.1.1.5. CARR (Orlando West) (Origin), Nugget & Commissioner (Nugget & Commissioner) (Destination) -GPCOJ(MDN)5611(134IEQ1000H300058526)FROM CARR TEMPORARY ALLOCATED TAXI RANK LOAD,TURN RIGHT INTO VINCENT ROAD,PROCEED STRAIGHT INTO SOWETO HIGHWAY, PROCEED STRAIGHT AND JOIN OPHIR BOYSENS STREET, TURN LEFT INTO OPHIR STREET, PROCEED STRAIGHT AND JOIN EARP STREET,PROCEED STRAIGHT AND JOIN WESTEX STREET, PROCEED STRAIGHT INTO NTEMI PILISO STREET, TURN RIGHT INTO MARKET STREET, TURN RIGHT INTO NUGGET STREET TEMPORARY ALLOCATED TAXI RANK DROP OFF AND LOAD.

RETURN ROUTE: FROM TEMPORARY ALLOCATED TAXI RANK, TURN LEFT INTO COMMISSIONER STREET, TURN LEFT INTO SIMMONDS STREET, TURN LEFT INTO BOOYENS ROAD, TURN RIGHT INTO HILLIARD STREET, TURN LEFT INTO EARP STREET, TURN RIGHT INTO OPHIR BOOYSENS ROAD, PROCEED STRAIGHT AND JOIN SOWETO HIGHWAY, TURN LEFT INTO CARR STREET TEMPORARY ALLOCATED TAXI RANK.

7.1.1.6. HEKROODT (Meadowlands (Zone1-10)) (Origin), JEPPE STATION TAXI RANK @ c/o John Page Drive and Main Street) (Destination) - GPCOJ(MDN)5610(134TST1001Y500058525)FROM HEKROODT CIRCLE TEMPORARY ALLOCATED TAXI RANK LOAD, TURN RIGHT INTO HEKROODT ROAD, TURN RIGHT INTO MARSH ROAD, TURN LEFT INTO KENANG STREET, PROCEED STRAIGHT AND JOIN HLONGWANE STREET, TURN RIGHT INTO HENNESSY STREET, TURN LEFT INTO RAMU STREET, TURN RIGHT INTO POKA STREET, TURN LEFT INTO CARR STREET, TURN RIGHT INTO MODISE ROAD, PROCEED STRAIGHT INTO SOWETO HIGHWAY, PROCEED STRAIGHT AND JOIN OPHIR BOYSENS STREET, TURN LEFT INTO OPHIR STREET, PROCEED STRAIGHT AND JOIN EARP STREET, PROCEED STRAIGHT AND JOIN WESTEX STREET, TURN RIGHT INTO VILLAGE STREET, PROCEED STRAIGHT AND JOIN WEMMER JUBILLE STREET, TURN LEFT INTO END STREET, TURN RIGHT INTO MAIN STREET, PROCEED STRAIGHT AND TURN LEFT INTO JEPPE STATION TAXI RANK DROP OFF AND LOAD.

RETURN ROUTE:FROM THE TAXI RANK TURN LEFT INTO COMMISSIONER STREET,TURN LEFT INTO BETTY STREET,TURN RIGHT INTO PARK STREET,TURN LEFT INTO M2 WEST,OFF RAMP INTO SELBY /RISSIK STREET,PROCEED STRAIGHT INTO TRUMP STREET,TURN LEFT INTO BOOYSENS ROAD,TURN RIGHT INTO MERTZ STREET,TURN LEFT INTO SOWETO HIGHWAY,PROCEED STRAIGHT INTO MODISE STREET,PROCEED STRAIGHT INTO SAUNDERS ROAD,PROCEED STRAIGHT AND TURN LEFT INTO HEKROODT CIRCLE,TURN LEFT INTO SAUNDERS ROAD,TURN RIGHT INTO FORBES STREET,TURN LEFT INTO VINCENT STREET,TURN RIGHT INTO MNISI STREET,TURN RIGHT INTO MATLALA STREET,TURN LEFT INTO SIBEKO STREET,TURN RIGHT INTO VUZANI STREET INTO MEZODO TECHNICAL COLLEGE TEMPORARY ALLOCATED TAXI RANK.

7.1.1.7. Fordsburg (Central Region) (Origin), Johannesburg Taxi Rank (Destination) -GPCOJ(MDN)5609(1205G61000Z300058524)FROM ORIENTAL PLAZA TEMPORARY ALLOCATED TAXI RANK AT MAIN STREET LOAD, TURN LEFT INTO GOCH STREET, TURN RIGHT INTO BREE STREET, PROCEED STRAIGHT AND TURN LEFT INTO WANDERERS STREET, TURN RIGHT INTO PLEIN STREET, TURN LEFT INTO KLEIN STREET, TURN LEFT INTO NOORD STREET AT THE BRIDGE DROP OFF AND LOAD AND RETURN BACK SAME ROUTE TO PLAZA TEMPORARY ALLOCATED TAXI RANK..

RETURN ROUTE: FROM THE BRIDGE TAXI RANK,TURN LEFT INTO KING GEORGE STREET,TURN LEFT INTO WOLMARANS STREET ,PROCEED STRAIGHT INTO M1 SOUTH,PROCEED STRAIGHT INTO M2 WEST, TURN LEFT INTO MAIN REEF ROAD DROP OFF AND LOAD AT LEA GLEN, ,PROCEED STRAIGHT AND TURN LEFT INTO ROODEPOORT ROAD DROP OFF AND LOAD,TURN LEFT INTO MASERU STREET DROP OFF.

7.1.1.8. Meadowlands (Zone1-10) (Diepkloof / Meadowlands) (Origin), RANDBURG TAXI RANK (Destination) -GPCOJ(MDN)5608.A1(12058T1001NU00058523)FROM BEER HALL TEMPORARY ALLOCATED TAXI RANK(MEADOWLANDS) LOAD, TURN RIGHT INTO VAN ONSELEN STREET, PROCEED STRAIGHT INTO VINCENT STREET, PROCEED STRAIGHT AND JOIN MODISE STREET, PROCEED STRAIGHT AND JOIN SOWETO HIGHWAY, TURN LEFT INTO MAIN ROAD, PROCEED STRAIGHT I NTO NEW CANADA STREET, PROCEED STRAIGHT INTO COMMANDO STREET DROP OFF AND LOAD, TURN LEFT INTO MARAISBURG ROAD DROP OFF AND LOAD, ON RAMP INTO N 1 NORTH, AND OFF RAMP INTO HANS STRYDOM DRIVE DROP OFF AND LOAD, PROCEED STRAIGHT AND TURN LEFT INTO HILL STREET AND TURN RIGHT INTO KENT STREET DROP OFF AND LOAD, TURN LEFT INTO HARLEY STREET, PROCEED STRAIGHT INTO SELKIRK STREET, TURN LEFT INTO JAN SMUTS STREET, TURN LEFT INTO RANDBURG TAXI RANK DROP OFF AND LOAD AND RETURN BACK SAME ROUTE TO BEER HALL TEMPORARY ALLOCATED TAXI RANK ,

- 7.1.1.9. Meadowlands (Zone1-10) (Diepkloof / Meadowlands) (Origin), RANDBURG TAXI RANK (Destination) -GPCOJ(MDN)5608(12058T1001NU00058522)FROM BEER HALL TEMPORARY ALLOCATED TAXI RANK(MEADOWLANDS) LOAD,TURN RIGHT INTO VAN ONSELEN STREET,PROCEED STRAIGHT INTO VINCENT STREET,PROCEED STRAIGHT AND JOIN MODISE STREET,PROCEED STRAIGHT AND JOIN SOWETO HIGHWAY ,PROCEED STRAIGHT AND JOIN N1 SOUTH,OFF RAMP INTO NASREC ,AND TURN RIGHT INTO RAND SHOW ROAD, TURN RIGHT INTO N1 NORTH PROCEED AND OFF RAMP AND TURN RIGHT INTO HANS STRYDOM DRIVE DROP OFF AND LOAD,PROCEED AND TURN LEFT INTO HILL STREET, AND TURN RIGHT INTO KENT STREET,TURN LEFT INTO HARLEY STREET,PROCEED STRAIGHT INTO SELKIRK STREET ,TURN LEFT INTO JAN SMUTS STREET,TURN LEFT INTO RANDBURG TAXI RANK DROP OFF AND LOAD AND RETURN BACK SAME ROUTE TO BEER HALL TEMPORARY ALLOCATED TAXI RANK ,
- 7.1.1.1 Ndingilizi B (Matlala Drive) (Origin), JOHANNESBURG METRO MALL TAXI RANK (Destination) GPCOJ(MDN)5607(1000611001RW00058521)FROM DOROTHY NYEMBE PARK (NDINGILIZA) TEMPORARY ALLOCÀTED TAXI RANK LOAD, TURN LEFT INTO MNISI STREET, TURN LEFT INTO VINCENT STREET, TURN RIGHT INTO FORBES ROAD, TURN LEFT INTO SAUNDERS ROAD DROP OFF AND LOAD, TURN RIGHT INTO HEKROODT CIRCLE, PROCEED STRAIGHT AND JOIN SAUNDERS ROAD, TURN RIGHT INTO MODISE STREET, PROCEED STRAIGHT AND JOIN SOWETO FREEWAY PROCEED STRAIGHT AND JOIN OPHIR BOYSEEN STREET, TURN LEFT INTO OPHIR STREET, PROCEED STRAIGHT INTO EARP STREET, PROCEED STRAIGHT AND JOIN WERBER, PROCEED STRAIGHT A ND JOIN WESTEX STREET, PROCEED STRAIGHT AND JOIN NTEMI PILISO STREET, TURN RIGHT INTO BREE STREET INTO METRO MALL TAXI RANK DROP OFF AND LOAD. RETURN ROUTE: FROM METRO MALL TAXI RANK TURN LEFT INTO PIM STREET, TURN LEFT INTO NTEMI PILISO STREET, TURN RIGHT INTO ANDERSON STREET, TURN LEFT INTO PAT MBATHA STREET TURN LEFT INTO FRASER STREET, TURN RIGHT INTO SOWETO HIGHWAY, PROCEED STRAIGHT AND TURN LEFT INTO KLIPSPRUIT VALLEY, TURN RIGHT INTO MARTHA LOUW, TURN RIGHT INTO NKWANCA STREET, TURN RIGHT INTO ARMITAGE STREET, PROCEED STRAIGHT AND JOIN MOKHELE STREET, TURN LEFT INTO MNGOMEZULU STREET, TURN RIGHT INTO NTOMBELA STREET, TURN LEFT INTO NKWANCA STREET, TURN RIGHT INTO MOPHIRING STREET, TURN RIGHT INTO OLIVER STREET, PROCEED STRAIGHT INTO RAMU STREET TEMPORARY ALLOCATED TAXI RANK DROP OFF AND LOAD.
- 7.1.1.1 Mzimhlophe Hostel (Modise & Fox Lake str) (Origin), VAN ONSELEN (Dobsonville) (Destination) -GPCOJ(MDN)5602.A1(10007H133Q0Y00058516)FROM MZIMHLOPHE HOSTEL TEMPORARY ALLOCATED TAXI RANK LOAD,TURN RIGHT INTO MODISE STREET,TURN LEFT INTO SAUNDERS ROAD,TURN LEFT INTO HEKROODT CIRCLE,TURN LEFT INTO SAUNDERS ROAD DROP OFF AND LOAD,TURN RIGHT INTO FORBES ROAD DROP OFF AND LOAD,PROCEED STRAIGHT INTO VAN ONSELEN ROAD,INTO MEZODO TECHNICAL COLLEGE TEMPORARY ALLOCATED TAXI RANK DOBSONVILLE DROP OFF AND LOAD.

RETURN ROUTE: FROM MEZODO TAXI RANK, PROCEED STRAIGHT INTO VAN ONSELEN STREET, TURN LEFT INTO VINCENT ROAD, PROCEED STRAIGHT AND JOIN MODISE STREET, TURN LEFT INTO MZIMHLOPHE HOSTEL.

7.1.1.1 Mzimhlophe Hostel (Modise & Fox Lake str) (Origin), VAN ONSELEN (Dobsonville) (Destination) -GPCOJ(MDN)5602(10007H133Q0Y00058515)FROM MZIMHLOPHE HOSTEL TEMPORARY ALLOCATED TAXI RANK LOAD, TURN RIGHT INTO MODISE STREET, TURN LEFT INTO SAUNDERS ROAD, TURN LEFT INTO HEKROODT CIRCLE, TURN LEFT INTO SAUNDERS ROAD DROP OFF AND LOAD, TURN RIGHT INTO FORBES ROAD DROP OFF AND LOAD, TURN LEFT INTO VINCENT ROAD, TURN RIGHT INTO MNISI STREET DROP OFF AND LOAD, TURN RIGHT INTO MATLALA STREET, TURN LEFT INTO SIBEKO STREET, TURN RIGHT INTO VUZANE STREET, PROCEED STRAIGHT INTO MEZODO TECHNICAL COLLEGE TEMPORARY ALLOCATED TAXI RANK(DOBSONVILLE) DROP OFF AND LOAD.

RETURN ROUTE: FROM MEZODO TAXI RANK, PROCEED STRAIGHT INTO VAN ONSELEN STREET, TURN LEFT INTO VINCENT ROAD, PROCEED STRAIGHT AND JOIN MODISE STREET, TURN LEFT INTO MZIMHLOPHE HOSTEL.

- 7.1.1.1 DUBE STATION TAXI RANK @ c/o Kumalo Main Rd. and Xorile Street) (Origin), VAN ONSELEN (Meadowlands (Zone1-10)) (Destination) - GPCOJ(MDN)5601.A2(1001YD133N8000058514)5602.A1 FROM DUBE STATION TEMPORARY ALLOCATED TAXI RANK LOAD, TURN RIGHT INTO MKHUZE STREET, TURN LEFT INTO FORBES STREET, PROCEED STRAIGHT AND TURN LEFT INTO VAN ONSELEN ROAD ,PROCEED STRAIGHT INTO MEZODO TECHNICAL COLLEGE TEMPORARY ALLOCATED TAXI RANK(DOBSONVILLE) DROP OFF AND LOAD AND RETURN BACK SAME ROUTE TO DUBE STATION TEMPORARY ALLOCATED TAXI RANK.
- 7.1.1.1 DUBE STATION (Origin), VAN ONSELEN (Meadowlands (Zone1-10)) (Destination) -GPCOJ(MDN)5601.A1(1001YE133N8000058511)5602 FROM DUBE STATION TEMPORARY ALLOCATED TAXI RANK LOAD, TURN RIGHT INTO MKHUZE STREET, TURN LEFT INTO FORBES STREET, PROCEED STRAIGHT AND TURN RIGHT INTO HEALD STREET DROP OFF AND LOAD, PROCEED STRAIGHT AND TURN LEFT INTO MASERU STREET, PROCEED AND TURN LEFT AT THE WHITE CHURCH DROP OFF AND LOAD, TURN RIGHT INTO VAN ONSELEN ROAD TO MEZODO TAXI RANK DROP OFF AND LOAD.

RETURN ROUTE:RETURN BACK THE SAME UNTIL CORNER FORBES STREET AND ODENDAAL ROAD, TURN RIGHT INTO ODENDAAL ROAD OR PROCEED STRAIGHT INTO CORNER BICKLEY AND NDLOVU ROAD,

7.1.1.1 ROODEPOORT - VAN ONSELEN (Origin), Johannesburg Taxi Rank (Destination) -

GPCOJ(MDN)5606(1A2S2D1000Z300058520)FROM MEZODO TECHNICAL COLLEGE TEMPORARY ALLOCATED TAXI RANK (DOBSONVILLE) LOAD,TURN RIGHT INTO VAN ONSELEN STREET,TURN LEFT INTO VAN ONSELEN CIRCLE DROP OFF AND LOAD,PROCEED STRAIGHT AND JOIN VAN ONSELEN STREET TURN LEFT INTO VINCENT STREET DROP OFF AND LOAD,PROCEED STRAIGHT INTO MODISE STREET,PROCEED STRAIGHT AND JOIN SOWETO HIGHWAY, TURN LEFT INTO MAIN ROAD, PROCEED STRAIGHT AND JOIN NEW CANADA ROAD,TURN RIGHT INTO MAIN REEF ROAD DROP OFF AND LOAD,TURN LEFT INTO LINK ROAD,TURN RIGHT INTO NEW CLARE ROAD,PROCEED STRAIGHT AND JOIN DEVILLE ROAD,PROCEED STRAIGHT AND JOIN PAARLSHOOP ROAD DROP OFF AND LOAD,PROCEED STRIAGHT AND JOIN CENTRAL ROAD DROP OFF AND LOAD,PROCEED STRAIGHT AND JOIN MAIN ROAD DROP OFF AND LOAD,PROCEED STRAIGHT AND JOIN MARKET STREET DROP OFF AND LOAD,TURN LEFT INTO NTEMI PILISO STREET DROP OFF AND LOAD,TURN RIGHT IN TO BREE STREET DROP OFF AND LOAD,TURN LEFT INTO WANDERERS STREET DROP OFF AND LOAD,TURN RIGHT INTO PLEIN STREET,TURN LEFT INTO KLEIN STREET DROP OFF, TURN LEFT INTO THE BRIDGE TAXI RANK DROP OFF AND LOAD.

RETURN ROUTE: FROM TAXI RANK TURN LEFT INTO WANDERERS STREET, TURN RIGHT INTO DE VILIERS STREET, TURN LEFT INTO LOVEDAY STREET OR HARRISON STREET, TURN RIGHT INTO JEPPE STREET, TURN LEFT INTO MIRRIAM MAKEBA STREEET, TURN RIGHT INTO PRESIDENT STREET, TURN LEFT INTO GOCH STREET, TURN RIGHT INTO MAIN STREET AND RETURN BACK SAME ROUTE TO MEZODO TECHNICAL COLLEGE TEMPORARY ALLOCATED TAXI RANK(DOBSONVILLE).

ALTERNATIVE RETURN ROUTE: FROM THE BRIDGE TAXI RANK, TURN LEFT INTO KING GEORGE STREET, TURN LEFT INTO WOLMARANS STREET, TURN LEFT INTO BICCARD STREET, PROCEED STRAIGHT AND JOIN SIMMONDS STREET, TURN RIGHT INTO COMMISSIONER STREET, PROCEED STRAIGHT AND JOIN MAIN REEF ROAD, TURN LEFT INTO NEW CANADA STREET, TURN RIGHT INTO SOWETO HIGHWAY, TURN LEFT INTO MPINGA STREET, TURN LEFT INTO HENNIS STREET, TURN RIGHT INTO RAMU STREET, PROCEED STRAIGHT AND JOIN MLAMBO STREET, TURN LEFT INTO MABITSELA STREET, TURN RIGHT INTO BICKLEY STREET AND NDLOVU STREET INTO THE TAXI RANK,

SECOND ALTERNATIVE RETURN ROUTE: FROM THE BRIDGE TAXI RANK,TURN LEFT INTO KING GEORGE STREET,TURN LEFT INTO WOLMARANS STREET ,PROCEED STRAIGHT INTO M1 SOUTH,PROCEED STRAIGHT INTO M2 WEST, TURN LEFT INTO MAIN REEF ROAD DROP OFF AND LOAD,PROCEED STRAIGHT AND TURN LEFT INTO ROODEPOORT ROAD DROP OFF AND LOAD, TURN LEFT INTO MASERU STREET DROP OFF.

7.1.1.1 PHEFENI TAXI RANK (Origin), JOHANNESBURG METRO MALL TAXI RANK (Destination) -GPCOJ(MDN)5612(1001VK1001RW00058527)5614 FROM PHEFENI TAXI RANK CORNER NDLOVU AND BICKLEY ROAD LOAD, TURN LEFT INTO NDLOVU ROAD,PROCEED STRAIGHT AND TURN RIGHT INTO ODENDAAL ROAD DROP OFF AND LOAD,PROCEED STRAIGHT AND TURN RIGHT INTO HEKROODT CIRCLE DROP OFF AND LOAD, TURN RIGHT SANDERS ROAD DROP OFF AND LOAD, PROCEED STRAIGHT INTO MODISE ROAD DROP OFF AND LOAD, PROCEED STRAIGHT AND JOIN SOWETO FREEWAY,PROCEED STRAIGHT AND JOIN OPHIR BOYSEEN STREET,TURN LEFT INTO OPHIR STREET,PROCEED STRAIGHT INTO EARP STREET,PROCEED STRAIGHT AND JOIN WERBER,PROCEED STRAIGHT A ND JOIN WESTEX STREET,PROCEED STRAIGHT AND JOIN NTEMI PILISO STREET,TURN RIGHT INTO BREE STREET INTO METRO MALL TAXI RANK DROP OFF AND LOAD.

RETURN ROUTE: FROM METRO MALL TAXI RANK TURN LEFT INTO PIM STREET, TURN LEFT INTO NTEMI PILISO STREET, TURN RIGHT INTO ANDERSON STREET, TURN LEFT INTO PAT MBATHA STREET TURN LEFT INTO FRASER STREET, TURN RIGHT INTO SOWETO HIGHWAY, TURN LEFT INTO MPINGA STREET, TURN LEFT INTO HENNIS STREET, TURN RIGHT INTO RAMU STREET, PROCEED STRAIGHT AND JOIN MLAMBO STREET, TURN LEFT INTO MABITSELA STREET, TURN RIGHT INTO BICKLEY STREET AND NDLOVU STREET INTO THE TAXI RANK,

- 7.1.1.1 Meadowlands (Zone1-10) (Diepkloof / Meadowlands) (Origin), Booysens C (Booysens & Menz) (Destination) -GPCOJ(MDN)5613(12058T10009C00058528)FROM MANXUMALO TEMPORARY ALLOCATED TAXI RANK LOAD, PROCEED STRAIGHT AND JOIN HEKROODT CIRCLE DROP OF AND LOAD, TURN RIGHT INTO SAUNDERS ROAD DROP OFF AND LOAD, TURN RIGHT INTO MODISE ROAD DROP OFF AND LOAD, PROCEED STRAIGHT AND JOIN SOWETO HIGHWAY, TURN RIGHT INTO MERTZ STREET DROP OFF AND LOAD, TURN RIGHT INTO BOOYSENS TEMPORARY ALLOCATED TAXI RANK DROP OFF AND LOAD AND RETURN BACK SAME ROUTE TO MANXUMALO TEMPORARY ALLOCATED TAXI RANK .
- 7.1.1.1 Meadowlands (Zone1-10) (Diepkloof / Meadowlands) (Origin), END JEPPE (Destination) -GPCOJ(MDN)5614(12058T1A4P8W00058529)FROM ZONE 5 SHOPS IN NDLOVU ROAD,TURN RIGHT INTO ODENDAAL TURN RIGHT INTO HEKROODT CIRCLE,TURN RIGHT AND JOIN SAUNDERS STREET DROP OFF AND LOAD,TURN RIGHT INTO MODISE STREET DROP OFF AND LOAD,PROCEED STRAIGHT INTO SOWETO HIGHWAY,TURN LEFT INTO MAIN ROAD,DROP OFF AND LOAD, PROCEED STRAIGHT INTO NEW CANADA ROAD DROP OFF AND LOAD,TURN RIGHT INTO MAIN REEF ROAD DROP OFF AND LOAD, PROCEED STRAIGHT INTO COMMISSIONER STREET,PROCEED STRAIGHT INTO MARKET STREET,DROP OFF AND LOAD AND PROCEED AND TURN LEFT INTO END STREET AND TURN LEFT INTO JEPPE STREET DROP OFF AND LOAD

TEMPORARY ALLOCATED TAXI RANK.

RETURN ROUTE :FROM JEPPE AND END TEMPORARY ALLOCATED TAXI RANK PROCEED INTO JEPPE STREET AND TURN LEFT INTO MOOI STREET AND ON RAMP INTO M2 WEST ,OFF RAMP INTO RISSIK /SELBY ,PROCEED STRAIGHT INTO TRUMP STREET,TURN LEFT INTO BOOYSENS ROAD,TURN RIGHT INTO MERTZ STREET,TURN LEFT INTO SOWETO HIGHWAY,PROCEED AND TURN LEFT INTO MABASOTHO,PROCEED INTO MPINGA AND TURN LEFT INTO HENNESSY STREET,TURN RIGHT INTO RAMU STREET ,PROCEED INTO MLAMBO STREET AND TURN LEFT INTO MABITSELA STREET AND TURN RIGHT INTO BICKLEY STREET,TURN RIGHT INTO NDLOVU DROP OFF LOAD AT ROAD TEMPORARY ALLOCATED TAXI RANK.

- 7.1.1.1 Meadowlands (Zone1-10) (Diepkloof / Meadowlands) (Origin), Fordsburg (Central Region) (Destination) -GPCOJ(MDN)5615(12058T1205G600058530)FROM MEADOWLANDS GAS HOUSE LOAD, TURN LEFT INTO VINCENT ROAD, PROCEED STRAIGHT INTO MODISE STREET, PROCEED STRAIGHT INTO SOWETO HIGHWAY, TURN LEFT INTO MAIN ROAD DROP OFF AND LOAD, PROCEED STRAIGHT INTO NEW CANADA ROAD, TURN RIGHT INTO MAIN REEF ROAD, TURN LEFT INTO PRODUCTION STREET, OR CHURCH STREET, TURN RIGHT INTO INDUSTRIAL STREET,TURN LEFT INTO CHURCH STREET, TURN RIGHT INTO CENTRAL ROAD, PROCEED STRAIGHT INTO MAIN STREET DROP OFF AND LOAD AND RETURN BACK SAME ROUTE TO GAS HOUSE TEMPORARY ALLOCATED TAXI RANK.
- 7.1.1.2 Meadowlands (Zone1-10) (Diepkloof / Meadowlands) (Origin), Johannesburg Taxi Rank (Destination) -GPCOJ(MDN)5616(12058T1000Z300058531)FROM MARKET TEMPORARY ALLOCATED TAXI RANK, TURN RIGHT INTO SHINKHOVA STREET AND TURN LEFT INTO VINCENT STREET, TURN RIGHT INTO FORBES ROAD, TURN LEFT INTO SAUNDERS ROAD DROP OFF AND LOAD, TURN RIGHT INTO HEKROODT CIRCLE, PROCEED STRAIGHT AND JOIN SAUNDERS ROAD, TURN RIGHT INTO MODISE STREET, PROCEED STRAIGHT AND JOIN SOWETO FREEWAY, PROCEED STRAIGHT AND JOIN OPHIR BOYSEEN STREET, TURN LEFT INTO OPHIR STREET, PROCEED STRAIGHT INTO EARP STREET, PROCEED STRAIGHT AND JOIN WERBER, PROCEED STRAIGHT AND JOIN WESTEX STREET, PROCEED STRAIGHT AND JOIN WERBER, PROCEED STRAIGHT AND JOIN WESTEX STREET, PROCEED STRAIGHT AND JOIN NTEMI PILISO STREET, TURN RIGHT INTO BREE STREET, PROCEED AND TURN LEFT INTO KLEIN STREET DROP OFF LOAD AT THE BRIDGE TAXI RANK.

RETURN ROUTE : FROM THE BRIDGE TAXI RANK, TURN LEFT INTO KING GEORGE STREET, TURN LEFT INTO WOLMARANS STREET, TURN LEFT INTO BICCARD STREET, PROCEED STRAIGHT AND JOIN SIMMONDS STREET, TURN LEFT INTO BOOYENS ROAD, TURN RIGHT INTO HILLIARD STREET, TURN LEFT INTO EARP STREET, TURN RIGHT INTO OPHIR BOOYSENS ROAD, PROCEED STRAIGHT AND JOIN SOWETO HIGHWAY, PROCEED STRAIGHT INTO MODISE STREET, PROCEED STRAIGHT INTO SAUNDERS ROAD, TURN RIGHT INTO HEKROODT CICLE, TURN RIGHT VAN ONSELEN STREET AND LEFT INTO SHINKOVA STREET AND TURN RIGHT INTO FORBES, LEFT INTO MKHARI, LEFT INTO ZONE 10 COMMUNITY HALL, RIGHT INTO SINKHOVA INTO TEMPORARY ALLOCATED MARKET TAXI RANK AND DROP OFF AND LOAD.

7.1.1.2 Meadowlands (Zone1-10) (Diepkloof / Meadowlands) (Origin), BICCARD (Johannesburg CBD) (Destination) -GPCOJ(MDN)5617(12058T1360LE00058532)FROM MEADOWLANDS SAUNDERS TEMPORARY ALLOCATED TAXI RANK(MANXUMALO) LOAD, PROCEED STRAIGHT INTO SAUNDERS STREET DROP OFF AND LOAD, TURN RIGHT INTO HEKROODT CIRCLE, TURN RIGHT AND JOIN SAUNDERS STREET DROP OFF AND LOAD, TURN RIGHT INTO MODISE STREET DROP OFF AND LOAD, PROCEED STRAIGHT INTO SOWETO HIGHWAY, TURN LEFT INTO MOINS STREET DROP OFF AND LOAD, PROCEED STRAIGHT INTO SOWETO HIGHWAY, TURN LEFT INTO MAIN ROAD, DROP OFF AND LOAD, PROCEED STRAIGHT INTO NEW CANADA ROAD DROP OFF AND LOAD, TURN RIGHT INTO MAIN REEF ROAD DROP OFF AND LOAD, PROCEED STRAIGHT INTO COMMISSIONER STREET, PROCEED STRAIGHT INTO MARKET STREET, TURN LEFT INTO SAUER STREET, PROCEED STRAIGHT INTO MARKET STREET, TURN LEFT INTO BICAARD STREET TEMPORARY ALLOCATED TAXI RANK DROP OFF AND LOAD.

RETURN ROUTE: FROM TAXI RANK TURN LEFT INTO LEYDS STREET, TURN RIGHT INTO HARRISON STREET, TURN RIGHT INTO ANDERSON STREET, TURN LEFT INTO SIMMONDS STREET, TURN LEFT INTO BOOYENS ROAD, TURN RIGHT INTO HILLIARD STREET, TURN LEFT INTO EARP STREET, TURN RIGHT INTO OPHIR BOOYSENS ROAD, PROCEED STRAIGHT AND JOIN SOWETO HIGHWAY, PROCEED STRAIGHT INTO MODISE STREET, PROCEED STRAIGHT INTO VINCENT ROAD, TURN RIGHT INTO HEALD STREET, TURN LEFT INTO MASERU STREET, TURN RIGHT INTO FORBES STREET, PROCEED STRAIGHT INTO SOTEBA ZONE 9 TEMPORARY ALLOCATED TAXI RANK DROP OFF AND LOAD,

1) AOGPGP0116791 2) P SHIWUNDLANA 7204165385080 3

4) not available New OL6)

 106 EXT 8, MEADOWLANDS, SOWETO, 1852 MEADOWLANDS DUBE NOORD TAXI OWNERS ASSOCIATION
 1 x 13 (Seating)
 Gazette Number: GPGWR147 (15 Jun 2015)

7.1.) Proposed List of Routes

7.1.1.) Minibus taxi-type service

7.1.1.1. DUBE STATION (Origin), VAN ONSELEN (Meadowlands (Zone1-10)) (Destination) -GPCOJ(MDN)5601(1001YE133N8000058475)FROM DUBE STATION TEMPORARY ALLOCATED TAXI RANK LOAD, TURN RIGHT INTO UMKUZE STREET (CNR UMKHUZE AND BICKLEY STR), TURN LEFT FORBES STREET, PROCEED STRAIGHT AND TURN LEFT INTOVAN ONSELEN ROAD, PROCEED STRAIGHT INTO MEZODO TEMPORARY ALLOCATED TAXI RANK DROP OFF AND LOAD.

RETURN ROUTE: FROM TAXI RANK, TURN LEFT INTO VAN ONSELEN STREET CORNER VAN ONSELEN AND ROODEPOORT RD, TURN LEFT INTO BEER HALL, TURN RIGHT INTOI MASEU STREET DROP OFF AND LOAD, TURN RIGHT INTO FORBES STREET, PROCEED STRAIGHT AND JOIN VAN ONSELEN STREET, TURN LEFT INTO FORBES STREET, TURN RIGHT OINTO ODENDAAL ROAD DROP OFF AND LOAD, INTO DUBE STATION TEMPORARY ALLOCATED TAXI RANK.

7.1.1.2. CARR (Orlando West) (Origin), Nugget & Commissioner (Nugget & Commissioner) (Destination) -GPCOJ(MDN)5611(134IEQ1000H300058526)FROM CARR TEMPORARY ALLOCATED TAXI RANK LOAD, TURN RIGHT INTO VINCENT ROAD, PROCEED STRAIGHT INTO SOWETO HIGHWAY, PROCEED STRAIGHT AND JOIN OPHIR BOYSENS STREET, TURN LEFT INTO OPHIR STREET, PROCEED STRAIGHT AND JOIN EARP STREET, PROCEED STRAIGHT AND JOIN WESTEX STREET, PROCEED STRAIGHT INTO NTEMI PILISO STREET, TURN RIGHT INTO MARKET STREET, TURN RIGHT INTO NUGGET STREET TEMPORARY ALLOCATED TAXI RANK DROP OFF AND LOAD.

RETURN ROUTE: FROM TEMPORARY ALLOCATED TAXI RANK, TURN LEFT INTO COMMISSIONER STREET, TURN LEFT INTO SIMMONDS STREET, TURN LEFT INTO BOOYENS ROAD, TURN RIGHT INTO HILLIARD STREET, TURN LEFT INTO EARP STREET, TURN RIGHT INTO OPHIR BOOYSENS ROAD, PROCEED STRAIGHT AND JOIN SOWETO HIGHWAY, TURN LEFT INTO CARR STREET TEMPORARY ALLOCATED TAXI RANK.

7.1.1.3. HEKROODT (Meadowlands (Zone1-10)) (Origin), JEPPE STATION TAXI RANK @ c/o John Page Drive and Main Street) (Destination) - GPCOJ(MDN)5610(134TST1001Y500058525)FROM HEKROODT CIRCLE TEMPORARY ALLOCATED TAXI RANK LOAD,TURN RIGHT INTO HEKROODT ROAD,TURN RIGHT INTO MARSH ROAD, TURN LEFT INTO KENANG STREET, PROCEED STRAIGHT AND JOIN HLONGWANE STREET, TURN RIGHT INTO HENNESSY STREET, TURN LEFT INTO RAMU STREET, TURN RIGHT INTO POKA STREET,TURN LEFT INTO CARR STREET, TURN RIGHT INTO MODISE ROAD,PROCEED STRAIGHT INTO SOWETO HIGHWAY, PROCEED STRAIGHT AND JOIN OPHIR BOYSENS STREET, TURN LEFT INTO OPHIR STREET,PROCEED STRAIGHT AND JOIN EARP STREET,PROCEED STRAIGHT AND JOIN WESTEX STREET,TURN RIGHT INTO VILLAGE STREET, PROCEED STRAIGHT AND JOIN WEMMER JUBILLE STREET,TURN LEFT INTO END STREET,TURN RIGHT INTO MAIN STREET,PROCEED STRAIGHT AND TURN LEFT INTO JEPPE STATION TAXI RANK DROP OFF AND LOAD.

RETURN ROUTE:FROM THE TAXI RANK TURN LEFT INTO COMMISSIONER STREET,TURN LEFT INTO BETTY STREET,TURN RIGHT INTO PARK STREET,TURN LEFT INTO M2 WEST,OFF RAMP INTO SELBY /RISSIK STREET,PROCEED STRAIGHT INTO TRUMP STREET,TURN LEFT INTO BOOYSENS ROAD,TURN RIGHT INTO MERTZ STREET,TURN LEFT INTO SOWETO HIGHWAY,PROCEED STRAIGHT INTO MODISE STREET,PROCEED STRAIGHT INTO SAUNDERS ROAD,PROCEED STRAIGHT AND TURN LEFT INTO HEKROODT CIRCLE,TURN LEFT INTO SAUNDERS ROAD,TURN RIGHT INTO FORBES STREET,TURN LEFT INTO VINCENT STREET,TURN RIGHT INTO MNISI STREET,TURN RIGHT INTO MATLALA STREET,TURN LEFT INTO SIBEKO STREET,TURN RIGHT INTO VUZANI STREET INTO MEZODO TECHNICAL COLLEGE TEMPORARY ALLOCATED TAXI RANK.

7.1.1.4. Fordsburg (Central Region) (Origin), Johannesburg Taxi Rank (Destination) -GPCOJ(MDN)5609(1205G61000Z300058524)FROM ORIENTAL PLAZA TEMPORARY ALLOCATED TAXI RANK AT MAIN STREET LOAD, TURN LEFT INTO GOCH STREET, TURN RIGHT INTO BREE STREET, PROCEED STRAIGHT AND TURN LEFT INTO WANDERERS STREET, TURN RIGHT INTO PLEIN STREET, TURN LEFT INTO KLEIN STREET, TURN LEFT INTO NOORD STREET AT THE BRIDGE DROP OFF AND LOAD AND RETURN BACK SAME ROUTE TO PLAZA TEMPORARY ALLOCATED TAXI RANK..

RETURN ROUTE: FROM THE BRIDGE TAXI RANK, TURN LEFT INTO KING GEORGE STREET, TURN LEFT INTO WOLMARANS STREET, PROCEED STRAIGHT INTO M1 SOUTH, PROCEED STRAIGHT INTO M2 WEST, TURN LEFT INTO MAIN REEF ROAD DROP OFF AND LOAD AT LEA GLEN, PROCEED STRAIGHT AND TURN LEFT INTO ROODEPOORT ROAD DROP OFF AND LOAD, TURN LEFT INTO MASERU STREET DROP OFF.

7.1.1.5. Meadowlands (Zone1-10) (Diepkloof / Meadowlands) (Origin), RANDBURG TAXI RANK (Destination) -GPCOJ(MDN)5608.A1(12058T1001NU00058523)FROM BEER HALL TEMPORARY ALLOCATED TAXI RANK(MEADOWLANDS) LOAD,TURN RIGHT INTO VAN ONSELEN STREET,PROCEED STRAIGHT INTO VINCENT

1

STREET, PROCEED STRAIGHT AND JOIN MODISE STREET, PROCEED STRAIGHT AND JOIN SOWETO HIGHWAY, TURN LEFT INTO MAIN ROAD, PROCEED STRAIGHT I NTO NEW CANADA STREET, PROCEED STRAIGHT INTO COMMANDO STREET DROP OFF AND LOAD, TURN LEFT INTO MARAISBURG ROAD DROP OFF AND LOAD, ON RAMP INTO N 1 NORTH, AND OFF RAMP INTO HANS STRYDOM DRIVE DROP OFF AND LOAD, PROCEED STRAIGHT AND TURN LEFT INTO HILL STREET AND TURN RIGHT INTO KENT STREET DROP OFF AND LOAD, TURN LEFT INTO HARLEY STREET, PROCEED STRAIGHT INTO SELKIRK STREET, TURN LEFT INTO JAN SMUTS STREET, TURN LEFT INTO RANDBURG TAXI RANK DROP OFF AND LOAD AND RETURN BACK SAME ROUTE TO BEER HALL TEMPORARY ALLOCATED TAXI RANK,

- 7.1.1.6. Meadowlands (Zone1-10) (Diepkloof / Meadowlands) (Origin), RANDBURG TAXI RANK (Destination) -GPCOJ(MDN)5608(12058T1001NU00058522)FROM BEER HALL TEMPORARY ALLOCATED TAXI RANK(MEADOWLANDS) LOAD,TURN RIGHT INTO VAN ONSELEN STREET,PROCEED STRAIGHT INTO VINCENT STREET,PROCEED STRAIGHT AND JOIN MODISE STREET,PROCEED STRAIGHT AND JOIN SOWETO HIGHWAY PROCEED STRAIGHT AND JOIN N1 SOUTH,OFF RAMP INTO NASREC ,AND TURN RIGHT INTO RAND SHOW ROAD, TURN RIGHT INTO N1 NORTH PROCEED AND OFF RAMP AND TURN RIGHT INTO HANS STRYDOM DRIVE DROP OFF AND LOAD,PROCEED AND TURN LEFT INTO HILL STREET, AND TURN RIGHT INTO KENT STREET,TURN LEFT INTO HARLEY STREET,PROCEED STRAIGHT INTO SELKIRK STREET ,TURN LEFT INTO JAN SMUTS STREET,TURN LEFT INTO RANDBURG TAXI RANK DROP OFF AND LOAD AND RETURN BACK SAME ROUTE TO BEER HALL TEMPORARY ALLOCATED TAXI RANK ,
- 7.1.1.7. Ndingilizi B (Matlala Drive) (Origin), JOHANNESBURG METRO MALL TAXI RANK (Destination) -GPCOJ(MDN)5607(1000611001RW00058521)FROM DOROTHY NYEMBE PARK (NDINGILIZA) TEMPORARY ALLOCATED TAXI RANK LOAD, TURN LEFT INTO MNISI STREET, TURN LEFT INTO VINCENT STREET, TURN RIGHT INTO FORBES ROAD, TURN LEFT INTO SAUNDERS ROAD DROP OFF AND LOAD, TURN RIGHT INTO HEKROODT CIRCLE, PROCEED STRAIGHT AND JOIN SAUNDERS ROAD, TURN RIGHT INTO MODISE STREET, PROCEED STRAIGHT AND JOIN SOWETO FREEWAY, PROCEED STRAIGHT AND JOIN OPHIR BOYSEEN STREET, TURN LEFT INTO OPHIR STREET, PROCEED STRAIGHT INTO EARP STREET, PROCEED STRAIGHT AND JOIN WERBER, PROCEED STRAIGHT A ND JOIN WESTEX STREET, PROCEED STRAIGHT AND JOIN NTEMI PILISO STREET, TURN RIGHT INTO BREE STREET INTO METRO MALL TAXI RANK DROP OFF AND LOAD. RETURN ROUTE: FROM METRO MALL TAXI RANK TURN LEFT INTO PIM STREET, TURN LEFT INTO NTEMI PILISO STREET, TURN RIGHT INTO ANDERSON STREET, TURN LEFT INTO PAT MBATHA STREET TURN LEFT INTO FRASER STREET, TURN RIGHT INTO SOWETO HIGHWAY, PROCEED STRAIGHT AND TURN LEFT INTO KLIPSPRUIT VALLEY, TURN RIGHT INTO MARTHA LOUW, TURN RIGHT INTO NKWANCA STREET, TURN RIGHT INTO ARMITAGE STREET, PROCEED STRAIGHT AND JOIN MOKHELE STREET, TURN LEFT INTO MNGOMEZULU STREET, TURN RIGHT INTO NTOMBELA STREET, TURN LEFT INTO NKWANCA STREET, TURN RIGHT INTO MOPHIRING STREET, TURN RIGHT INTO OLIVER STREET, PROCEED STRAIGHT INTO RAMU STREET TEMPORARY ALLOCATED TAXI RANK DROP OFF AND LOAD.
- 7.1.1.8. ROODEPOORT VAN ONSELEN (Origin), Johannesburg Taxi Rank (Destination) -GPCOJ(MDN)5606(1A2S2D1000Z300058520)FROM MEZODO TECHNICAL COLLEGE TEMPORARY ALLOCATED TAXI RANK (DOBSONVILLE) LOAD,TURN RIGHT INTO VAN ONSELEN STREET,TURN LEFT INTO VAN ONSELEN CIRCLE DROP OFF AND LOAD,PROCEED STRAIGHT AND JOIN VAN ONSELEN STREET,PROCEED STRAIGHT AND JOIN SOWETO HIGHWAY, TURN LEFT INTO MAIN ROAD, PROCEED STRAIGHT AND JOIN NEW CANADA ROAD,TURN RIGHT INTO MAIN REEF ROAD DROP OFF AND LOAD,TURN LEFT INTO LINK ROAD,TURN RIGHT INTO NEW CLARE ROAD,PROCEED STRAIGHT AND JOIN DEVILLE ROAD,PROCEED STRAIGHT AND JOIN PAARLSHOOP ROAD DROP OFF AND LOAD,PROCEED STRIAGHT AND JOIN CENTRAL ROAD DROP OFF AND LOAD,PROCEED STRAIGHT AND JOIN MAIN ROAD DROP OFF AND LOAD,PROCEED STRAIGHT AND JOIN MARKET STREET DROP OFF AND LOAD,TURN LEFT INTO NTEMI PILISO STREET DROP OFF AND LOAD,TURN RIGHT IN TO BREE STREET DROP OFF AND LOAD,TURN LEFT INTO WANDERERS STREET DROP OFF AND LOAD,TURN RIGHT INTO PLEIN STREET,TURN LEFT INTO KLEIN STREET DROP OFF, TURN LEFT INTO THE BRIDGE TAXI RANK DROP OFF AND LOAD.

RETURN ROUTE: FROM TAXI RANK TURN LEFT INTO WANDERERS STREET, TURN RIGHT INTO DE VILIERS STREET, TURN LEFT INTO LOVEDAY STREET OR HARRISON STREET, TURN RIGHT INTO JEPPE STREET, TURN LEFT INTO MIRRIAM MAKEBA STREEET, TURN RIGHT INTO PRESIDENT STREET, TURN LEFT INTO GOCH STREET, TURN RIGHT INTO MAIN STREET AND RETURN BACK SAME ROUTE TO MEZODO TECHNICAL COLLEGE TEMPORARY ALLOCATED TAXI RANK(DOBSONVILLE).

ALTERNATIVE RETURN ROUTE: FROM THE BRIDGE TAXI RANK, TURN LEFT INTO KING GEORGE STREET, TURN LEFT INTO WOLMARANS STREET, TURN LEFT INTO BICCARD STREET, PROCEED STRAIGHT AND JOIN SIMMONDS STREET, TURN RIGHT INTO COMMISSIONER STREET, PROCEED STRAIGHT AND JOIN MAIN REEF ROAD, TURN LEFT INTO NEW CANADA STREET, TURN RIGHT INTO SOWETO HIGHWAY, TURN LEFT INTO MPINGA STREET, TURN LEFT INTO HENNIS STREET, TURN RIGHT INTO RAMU STREET, PROCEED STRAIGHT AND JOIN MLAMBO STREET, TURN LEFT INTO MABITSELA STREET, TURN RIGHT INTO BICKLEY STREET AND NDLOVU STREET INTO THE TAXI RANK,

SECOND ALTERNATIVE RETURN ROUTE: FROM THE BRIDGE TAXI RANK, TURN LEFT INTO KING GEORGE STREET, TURN LEFT INTO WOLMARANS STREET , PROCEED STRAIGHT INTO M1 SOUTH, PROCEED STRAIGHT INTO M2 WEST, TURN LEFT INTO MAIN REEF ROAD DROP OFF AND LOAD, PROCEED STRAIGHT AND TURN

LEFT INTO ROODEPOORT ROAD DROP OFF AND LOAD, TURN LEFT INTO MASERU STREET DROP OFF.

7.1.1.9. PHEFENI TAXI RANK (Origin), Croesus B (Edison & Kelvin) (Destination) -

GPCOJ(MDN)5605(1001VK1000E100058519)FROM PHEFENI TAXI RANK CORNER NDLOVU AND BICKLEY ROAD LOAD, TURN LEFT INTO NDLOVU ROAD,PROCEED STRAIGHT AND TURN RIGHT INTO ODENDAAL ROAD DROP OFF AND LOAD,PROCEED STRAIGHT AND TURN RIGHT INTO HEKROODT CIRCLE DROP OFF AND LOAD, TURN RIGHT SANDERS ROAD DROP OFF AND LOAD, PROCEED STRAIGHT INTO MODISE ROAD DROP OFF AND LOAD, PROCEED STRAIGHT INTO SOWETO HIGHWAY, TURN LEFT INTO MAIN ROAD, PROCEED STRAIGHT INTO NEW CANADA ROAD DROP OFF AND LOAD, PROCEED STRAIGHT INTO COMMANDO ROAD DROP OFF AND LOAD,TURN RIGHT MARAISBURG ROAD DROP OFF AND LOAD, TURN RIGHT INTO CORNER KELVIN STREET KELVIN AND EDISON ROAD AT CROESUS TEMPORARY ALLOCATED TAXI RANK DROP OFF AND LOAD AND RETURN BACK SAME ROUTE UNTIL SOWETO HIGHWAY AND JOIN VINCENT ROAD,TURN LEFT INTO ODENDAAL ROAD,PROCEED STRAIGHT AND TURN LEFT INTO HEKROODT CIRCLE,TURN LEFT INTO ODENDAAL ROAD,TURN LEFT INTO NDLOVU ROAD INTO TAXI RANK.

- 7.1.1.1 PHEFENI TAXI RANK (Origin), HIGHGATE SHOPPING CENTRE TAXI RANK (Destination) -GPCOJ(MDN)5604(1001VK1001XC00058518)FROM PHEFENI TAXI RANK CORNER NDLOVU AND BICKLEY ROAD LOAD, TURN LEFT INTO NDLOVU ROAD,PROCEED STRAIGHT AND TURN RIGHT INTO ODENDAAL ROAD DROP OFF AND LOAD,PROCEED STRAIGHT AND TURN RIGHT INTO HEKROODT CIRCLE DROP OFF AND LOAD, TURN RIGHT SAUNDERS ROAD DROP OFF AND LOAD, PROCEED STRAIGHT INTO MODISE ROAD DROP OFF AND LOAD, PROCEED STRAIGHT INTO SOWETO HIGHWAY, TURN LEFT INTO MAIN ROAD, PROCEED STRAIGHT INTO NEW CANADA ROAD DROP OFF AND LOAD, PROCEED STRAIGHT INTO COMMANDO ROAD,TURN LEFT INTO NEW CANADA ROAD DROP OFF AND LOAD AND RETURN BACK SAME ROUTE TO PHEFENI TAXI RANK CORNER NDLOVU AND BICKLEY ROAD.
- 7.1.1.1 ROODEPOORT VAN ONSELEN (Origin), BARAGWANATH HOSPITAL MAIN TAXI RANK (Destination) -GPCOJ(MDN)5603(1A2S2D1001S300058517)FROM MEZODO TECHNICAL COLLEGE TEMPORARY ALLOCATED TAXI RANK CORNER VAN ONSELEN AND ROODEPOORT ROAD LOAD, ONSELEN STREET PROCEED STRAIGHT INTO VAN ONSELEN ROAD DROP OFF AND LOAD,TURN LEFT INTO VINCENT ROAD DROP OFF AND LOAD,TURN RIGHT INTO ODENDAAL ROAD DROP OFF AND LOAD,TURN LEFT INTO HEKROODT CIRCLE DROP OFF AND LOAD, TURN LEFT INTO MARSH STREET DROP OFF AND LOAD,TURN LEFT INTO KENANG STREET,PROCEED STRAIGHT INTO HLONGWANE STREET,TURN RIGHT INOT HENNESSY STREET DROP OFF AND LOAD,TURN LEFT INTO OLIVER STREET DROP OFF AND LOAD,TURN LEFT INTO MOPHIRING STREET DROP OFF AND LOAD,TURN RIGHT INTO NKWANCA STREET DROP OFF AND LOAD, TURN LEFT INTO ARMITAGE STREET DROP OFF AND LOAD, TURN RIGHT NKWANCA STREET, TURN LEFT INTO MARTHA LOUW STREET,TURN RIGHT MOOKI STREET DROP OFF AND LOAD, TURN LEFT INTO MASUPHA STREET DROP OFF, TURN RIGHT INTO IMMINK DRIVE DROP OFF AND LOAD, PROCEED STRAIGHT AND TURN LEFT INTO "BARAGWANATH ROAD",TURN RIGHT INTO MOHLALA STREET,TURN LEFT INTO "KENTUCKY" TURN LEFT INTO CHRIS HANI BARAGWANATH HOSPITALTAXI RANK DROP OFF AND LOAD.

RETURN ROUTE: FROM TAXI RANK TURN LEFT INTO :BARAGWANATH ROAD"TURN RIGHT INTO IMMINK ROAD, PROCEED STRAIGHT INTO IMMINK DRIVE, TURN LEFT INTO EBEN CUYLER AND PROCEED INTO JACK KLIPIN PROCEED INTO MASUPHA STREET AND TURN RIGHT INTO MOOKI STREET ,TURN LEFT INTO MARTHA LOUW ,TURN RIGHT INTO NKWANCA STREET,TURN LEFT INTO MOPHIRING STREET ,TURN RIGHT INTO OLIVER STREET ,TURN RIGHT INTO HENNESSY STREET,TURN LEFT INTO HLONGWANE STREET AND PROCEED INTO KENANG STREET AND TURN RIGHT INTO MA SH STREET,TURN RIGHT INTO HEKROODT CIRCLE AND TURN RIGHT ODENDAAL STREET ,TURN LEFT INTO VINCENT ROAD ,TURN RIGHT INTO HEALD ROAD ,TURN LEFT INTO MASERU STREET ,PROCEED AND TURN LEFT AT THE WHITE CHURCH ,TURN RIGHT INTO VAN ONSELEN ROAD TO MEZODO TAXI RANK.

ALTENATIVE RETURN ROUTE: FROM TAXI RANK ,TURN LEFT INTO "BARAGWANATH ROAD",TURN RIGHT INTO IMMINK DRIVE, TURN LEFT INTO EBEN CUYLER PROCEED AND TURN LEFT INTO SOWETO HIGHWAY PROCEED STRAIGHT INTO VINCENT ROA D AND TURN RIGHT INTO HEALD ROAD ,TURN LEFT INTO MASERU STREET ,PROCEED AND TURN LEFT AT THE WHITE CHURCH ,TURN RIGHT INTO VAN ONSELEN ROAD TO MEZODO TAXI RANK

SECOND ALTENATIVE RETURN ROUTE: FROM TAXI RANK TURN LEFT INTO :BARAGWANATH ROAD"TURN RIGHT INTO IMMINK ROAD, PROCEED STRAIGHT INTO IMMINK DRIVE, TURN LEFT INTO BEN NAUDE DRIVE, INTO JACK KLIPIN PROCEED INTO MASUPHA STREET AND TURN RIGHT INTO MOOKI STREET, TURN LEFT INTO MARTHA LOUW, TURN RIGHT INTO NKWANCA STREET, TURN LEFT INTO MOPHIRING STREET ,TURN RIGHT INTO OLIVER STREET, TURN RIGHT INTO HENNESSY STREET PROCEED INTO VINCENT ROAD UNTIL MEZODO TAXI RANK.

7.1.1.1 Mzimhlophe Hostel (Modise & Fox Lake str) (Origin), VAN ONSELEN (Dobsonville) (Destination) -GPCOJ(MDN)5602.A1(10007H133Q0Y00058516)FROM MZIMHLOPHE HOSTEL TEMPORARY ALLOCATED TAXI RANK LOAD,TURN RIGHT INTO MODISE STREET,TURN LEFT INTO SAUNDERS ROAD,TURN LEFT INTO HEKROODT CIRCLE,TURN LEFT INTO SAUNDERS ROAD DROP OFF AND LOAD,TURN RIGHT INTO FORBES ROAD DROP OFF AND LOAD,PROCEED STRAIGHT INTO VAN ONSELEN ROAD,INTO MEZODO TECHNICAL COLLEGE TEMPORARY ALLOCATED TAXI RANK DOBSONVILLE DROP OFF AND LOAD. RETURN ROUTE: FROM MEZODO TAXI RANK, PROCEED STRAIGHT INTO VAN ONSELEN STREET, TURN LEFT INTO VINCENT ROAD, PROCEED STRAIGHT AND JOIN MODISE STREET, TURN LEFT INTO MZIMHLOPHE HOSTEL.

7.1.1.1 Mzimhlophe Hostel (Modise & Fox Lake str) (Origin), VAN ONSELEN (Dobsonville) (Destination) -GPCOJ(MDN)5602(10007H133Q0Y00058515)FROM MZIMHLOPHE HOSTEL TEMPORARY ALLOCATED TAXI RANK LOAD, TURN RIGHT INTO MODISE STREET, TURN LEFT INTO SAUNDERS ROAD, TURN LEFT INTO HEKROODT CIRCLE, TURN LEFT INTO SAUNDERS ROAD DROP OFF AND LOAD, TURN RIGHT INTO FORBES ROAD DROP OFF AND LOAD, TURN LEFT INTO VINCENT ROAD, TURN RIGHT INTO MNISI STREET DROP OFF AND LOAD, TURN RIGHT INTO MATLALA STREET, TURN LEFT INTO SIBEKO STREET, TURN RIGHT INTO VUZANE STREET, PROCEED STRAIGHT INTO MEZODO TECHNICAL COLLEGE TEMPORARY ALLOCATED TAXI RANK(DOBSONVILLE) DROP OFF AND LOAD.

RETURN ROUTE: FROM MEZODO TAXI RANK, PROCEED STRAIGHT INTO VAN ONSELEN STREET, TURN LEFT INTO VINCENT ROAD, PROCEED STRAIGHT AND JOIN MODISE STREET, TURN LEFT INTO MZIMHLOPHE HOSTEL.

7.1.1.1 DUBE STATION TAXI RANK @ c/o Kumalo Main Rd. and Xorile Street) (Origin), VAN ONSELEN (Meadowlands (Zone1-10)) (Destination) - GPCOJ(MDN)5601.A2(1001YD133N8000058514)5602.A1 FROM DUBE STATION TEMPORARY ALLOCATED TAXI RANK LOAD, TURN RIGHT INTO MKHUZE STREET, TURN LEFT INTO FORBES STREET, PROCEED STRAIGHT AND TURN LEFT INTO VAN ONSELEN ROAD, PROCEED STRAIGHT INTO MEZODO TECHNICAL COLLEGE TEMPORARY ALLOCATED TAXI RANK(DOBSONVILLE) DROP OFF AND LOAD AND RETURN BACK SAME ROUTE TO DUBE STATION TEMPORARY ALLOCATED TAXI RANK.

7.1.1.1 DUBE STATION (Origin), VAN ONSELEN (Meadowlands (Zone1-10)) (Destination) -GPCOJ(MDN)5601.A1(1001YE133N8000058511)5602 FROM DUBE STATION TEMPORARY ALLOCATED TAXI RANK LOAD, TURN RIGHT INTO MKHUZE STREET, TURN LEFT INTO FORBES STREET, PROCEED STRAIGHT AND TURN RIGHT INTO HEALD STREET DROP OFF AND LOAD, PROCEED STRAIGHT AND TURN LEFT INTO MASERU STREET, PROCEED AND TURN LEFT AT THE WHITE CHURCH DROP OFF AND LOAD, TURN RIGHT INTO VAN ONSELEN ROAD TO MEZODO TAXI RANK DROP OFF AND LOAD.

RETURN ROUTE: RETURN BACK THE SAME UNTIL CORNER FORBES STREET AND ODENDAAL ROAD, TURN RIGHT INTO ODENDAAL ROAD OR PROCEED STRAIGHT INTO CORNER BICKLEY AND NDLOVU ROAD,

7.1.1.1 PHEFENI TAXI RANK (Origin), JOHANNESBURG METRO MALL TAXI RANK (Destination) -GPCOJ(MDN)5612(1001VK1001RW00058527)5614 FROM PHEFENI TAXI RANK CORNER NDLOVU AND BICKLEY ROAD LOAD, TURN LEFT INTO NDLOVU ROAD,PROCEED STRAIGHT AND TURN RIGHT INTO ODENDAAL ROAD DROP OFF AND LOAD,PROCEED STRAIGHT AND TURN RIGHT INTO HEKROODT CIRCLE DROP OFF AND LOAD, TURN RIGHT SANDERS ROAD DROP OFF AND LOAD, PROCEED STRAIGHT INTO MODISE ROAD DROP OFF AND LOAD, PROCEED STRAIGHT AND JOIN SOWETO FREEWAY,PROCEED STRAIGHT AND JOIN OPHIR BOYSEEN STREET,TURN LEFT INTO OPHIR STREET,PROCEED STRAIGHT INTO EARP STREET,PROCEED STRAIGHT AND JOIN WERBER,PROCEED STRAIGHT A ND JOIN WESTEX STREET,PROCEED STRAIGHT AND JOIN NTEMI PILISO STREET,TURN RIGHT INTO BREE STREET INTO METRO MALL TAXI RANK DROP OFF AND LOAD.

RETURN ROUTE: FROM METRO MALL TAXI RANK TURN LEFT INTO PIM STREET, TURN LEFT INTO NTEMI PILISO STREET, TURN RIGHT INTO ANDERSON STREET, TURN LEFT INTO PAT MBATHA STREET TURN LEFT INTO FRASER STREET, TURN RIGHT INTO SOWETO HIGHWAY, TURN LEFT INTO MPINGA STREET, TURN LEFT INTO HENNIS STREET, TURN RIGHT INTO RAMU STREET, PROCEED STRAIGHT AND JOIN MLAMBO STREET, TURN LEFT INTO MABITSELA STREET, TURN RIGHT INTO BICKLEY STREET AND NDLOVU STREET INTO THE TAXI RANK,

- 7.1.1.1 Meadowlands (Zone1-10) (Diepkloof / Meadowlands) (Origin), Booysens C (Booysens & Menz) (Destination) -GPCOJ(MDN)5613(12058T10009C00058528)FROM MANXUMALO TEMPORARY ALLOCATED TAXI RANK LOAD, PROCEED STRAIGHT AND JOIN HEKROODT CIRCLE DROP OF AND LOAD, TURN RIGHT INTO SAUNDERS ROAD DROP OFF AND LOAD, TURN RIGHT INTO MODISE ROAD DROP OFF AND LOAD, PROCEED STRAIGHT AND JOIN SOWETO HIGHWAY, TURN RIGHT INTO MERTZ STREET DROP OFF AND LOAD,TURN RIGHT INTO BOOYSENS TEMPORARY ALLOCATED TAXI RANK DROP OFF AND LOAD AND RETURN BACK SAME ROUTE TO MANXUMALO TEMPORARY ALLOCATED TAXI RANK .
- 7.1.1.1 Meadowlands (Zone1-10) (Diepkloof / Meadowlands) (Origin), END JEPPE (Destination) -GPCOJ(MDN)5614(12058T1A4P8W00058529)FROM ZONE 5 SHOPS IN NDLOVU ROAD, TURN RIGHT INTO ODENDAAL TURN RIGHT INTO HEKROODT CIRCLE, TURN RIGHT AND JOIN SAUNDERS STREET DROP OFF AND LOAD, TURN RIGHT INTO MODISE STREET DROP OFF AND LOAD, PROCEED STRAIGHT INTO SOWETO HIGHWAY, TURN LEFT INTO MAIN ROAD, DROP OFF AND LOAD, PROCEED STRAIGHT INTO NEW CANADA ROAD DROP OFF AND LOAD, TURN RIGHT INTO MAIN REEF ROAD DROP OFF AND LOAD, PROCEED STRAIGHT INTO COMMISSIONER STREET, PROCEED STRAIGHT INTO MARKET STREET, DROP OFF AND LOAD AND PROCEED AND TURN LEFT INTO END STREET AND TURN LEFT INTO JEPPE STREET DROP OFF AND LOAD

TEMPORARY ALLOCATED TAXI RANK.

RETURN ROUTE :FROM JEPPE AND END TEMPORARY ALLOCATED TAXI RANK PROCEED INTO JEPPE STREET AND TURN LEFT INTO MOOI STREET AND ON RAMP INTO M2 WEST ,OFF RAMP INTO RISSIK /SELBY ,PROCEED STRAIGHT INTO TRUMP STREET,TURN LEFT INTO BOOYSENS ROAD,TURN RIGHT INTO MERTZ STREET,TURN LEFT INTO SOWETO HIGHWAY,PROCEED AND TURN LEFT INTO MABASOTHO,PROCEED INTO MPINGA AND TURN LEFT INTO HENNESSY STREET,TURN RIGHT INTO RAMU STREET ,PROCEED INTO MLAMBO STREET AND TURN LEFT INTO MABITSELA STREET AND TURN RIGHT INTO BICKLEY STREET,TURN RIGHT INTO NDLOVU DROP OFF LOAD AT ROAD TEMPORARY ALLOCATED TAXI RANK.

- 7.1.1.1 Meadowlands (Zone1-10) (Diepkloof / Meadowlands) (Origin), Fordsburg (Central Region) (Destination) -GPCOJ(MDN)5615(12058T1205G600058530)FROM MEADOWLANDS GAS HOUSE LOAD, TURN LEFT INTO VINCENT ROAD, PROCEED STRAIGHT INTO MODISE STREET, PROCEED STRAIGHT INTO SOWETO HIGHWAY, TURN LEFT INTO MAIN ROAD DROP OFF AND LOAD, PROCEED STRAIGHT INTO NEW CANADA ROAD, TURN RIGHT INTO MAIN REEF ROAD, TURN LEFT INTO PRODUCTION STREET, OR CHURCH STREET, TURN RIGHT INTO INDUSTRIAL STREET,TURN LEFT INTO CHURCH STREET, TURN RIGHT INTO CENTRAL ROAD, PROCEED STRAIGHT INTO MAIN STREET DROP OFF AND LOAD AND RETURN BACK SAME ROUTE TO GAS HOUSE TEMPORARY ALLOCATED TAXI RANK.
- 7.1.1.2 Meadowlands (Zone1-10) (Diepkloof / Meadowlands) (Origin), Johannesburg Taxi Rank (Destination) -GPCOJ(MDN)5616(12058T1000Z300058531)FROM MARKET TEMPORARY ALLOCATED TAXI RANK, TURN RIGHT INTO SHINKHOVA STREET AND TURN LEFT INTO VINCENT STREET, TURN RIGHT INTO FORBES ROAD, TURN LEFT INTO SAUNDERS ROAD DROP OFF AND LOAD, TURN RIGHT INTO HEKROODT CIRCLE, PROCEED STRAIGHT AND JOIN SAUNDERS ROAD, TURN RIGHT INTO MODISE STREET, PROCEED STRAIGHT AND JOIN SOWETO FREEWAY, PROCEED STRAIGHT AND JOIN OPHIR BOYSEEN STREET, TURN LEFT INTO OPHIR STREET, PROCEED STRAIGHT INTO EARP STREET, PROCEED STRAIGHT AND JOIN WERBER, PROCEED STRAIGHT AND JOIN WESTEX STREET, PROCEED STRAIGHT AND JOIN WERBER, PROCEED STRAIGHT AND JOIN WESTEX STREET, PROCEED STRAIGHT AND JOIN NTEMI PILISO STREET, TURN RIGHT INTO BREE STREET, PROCEED AND TURN LEFT INTO KLEIN STREET DROP OFF LOAD AT THE BRIDGE TAXI RANK.

RETURN ROUTE : FROM THE BRIDGE TAXI RANK, TURN LEFT INTO KING GEORGE STREET, TURN LEFT INTO WOLMARANS STREET, TURN LEFT INTO BICCARD STREET, PROCEED STRAIGHT AND JOIN SIMMONDS STREET, TURN LEFT INTO BOOYENS ROAD, TURN RIGHT INTO HILLIARD STREET, TURN LEFT INTO EARP STREET, TURN RIGHT INTO OPHIR BOOYSENS ROAD, PROCEED STRAIGHT AND JOIN SOWETO HIGHWAY, PROCEED STRAIGHT INTO MODISE STREET, PROCEED STRAIGHT INTO SAUNDERS ROAD, TURN RIGHT INTO HEKROODT CICLE, TURN RIGHT VAN ONSELEN STREET AND LEFT INTO SHINKOVA STREET AND TURN RIGHT INTO FORBES, LEFT INTO MKHARI, LEFT INTO ZONE 10 COMMUNITY HALL, RIGHT INTO SINKHOVA INTO TEMPORARY ALLOCATED MARKET TAXI RANK AND DROP OFF AND LOAD.

7.1.1.2 Meadowlands (Zone1-10) (Diepkloof / Meadowlands) (Origin), BICCARD (Johannesburg CBD) (Destination) -GPCOJ(MDN)5617(12058T1360LE00058532)FROM MEADOWLANDS SAUNDERS TEMPORARY ALLOCATED TAXI RANK(MANXUMALO) LOAD, PROCEED STRAIGHT INTO SAUNDERS STREET DROP OFF AND LOAD, TURN RIGHT INTO HEKROODT CIRCLE, TURN RIGHT AND JOIN SAUNDERS STREET DROP OFF AND LOAD, TURN RIGHT INTO MODISE STREET DROP OFF AND LOAD, PROCEED STRAIGHT INTO SOWETO HIGHWAY, TURN LEFT INTO MODISE STREET DROP OFF AND LOAD, PROCEED STRAIGHT INTO SOWETO HIGHWAY, TURN LEFT INTO MAIN ROAD, DROP OFF AND LOAD, PROCEED STRAIGHT INTO NEW CANADA ROAD DROP OFF AND LOAD, TURN RIGHT INTO MAIN REEF ROAD DROP OFF AND LOAD, PROCEED STRAIGHT INTO COMMISSIONER STREET, PROCEED STRAIGHT INTO MARKET STREET, TURN LEFT INTO SAUER STREET, PROCEED STRAIGHT INTO QUEEN ELIZABETH STREET, TURN RIGHT INTO LEYDS STREET, TURN LEFT INTO BICAARD STREET TEMPORARY ALLOCATED TAXI RANK DROP OFF AND LOAD.

RETURN ROUTE: FROM TAXI RANK TURN LEFT INTO LEYDS STREET, TURN RIGHT INTO HARRISON STREET, TURN RIGHT INTO ANDERSON STREET, TURN LEFT INTO SIMMONDS STREET, TURN LEFT INTO BOOYENS ROAD, TURN RIGHT INTO HILLIARD STREET, TURN LEFT INTO EARP STREET, TURN RIGHT INTO OPHIR BOOYSENS ROAD, PROCEED STRAIGHT AND JOIN SOWETO HIGHWAY, PROCEED STRAIGHT INTO MODISE STREET, PROCEED STRAIGHT INTO VINCENT ROAD, TURN RIGHT INTO HEALD STREET, TURN LEFT INTO MASERU STREET, TURN RIGHT INTO FORBES STREET, PROCEED STRAIGHT INTO FORBES STREET, PROCEED STRAIGHT INTO SOTEBA ZONE 9 TEMPORARY ALLOCATED TAXI RANK DROP OFF AND LOAD,

3) 68 DOLPHIN LOVE, 1ST AND HULL STREET,

Gazette Number: GPGWR147 (15 Jun 2015)

TAXI OWNERS ASSOCIATION

5) 1 x 12 (Seating)

FLORIDA, 1709 MEADOWLANDS DUBE NOORD

1) AOGPGP0116790 2) PJ ZWANE 6412205263081

4) not available New OL

6)

- 7.1.) Proposed List of Routes
- 7.1.1.) Minibus taxi-type service
- 7.1.1.1. Meadowlands (Zone1-10) (Diepkloof / Meadowlands) (Origin), BICCARD (Johannesburg CBD) (Destination) -GPCOJ(MDN)5617(12058T1360LE00058532)FROM MEADOWLANDS SAUNDERS TEMPORARY ALLOCATED TAXI RANK(MANXUMALO) LOAD, PROCEED STRAIGHT INTO SAUNDERS STREET DROP OFF AND LOAD, TURN RIGHT INTO HEKROODT CIRCLE, TURN RIGHT AND JOIN SAUNDERS STREET DROP OFF AND LOAD, TURN RIGHT INTO MODISE STREET DROP OFF AND LOAD, PROCEED STRAIGHT INTO SOWETO HIGHWAY, TURN LEFT INTO MAIN ROAD, DROP OFF AND LOAD, PROCEED STRAIGHT INTO NEW CANADA ROAD DROP OFF AND LOAD, TURN RIGHT INTO MAIN REEF ROAD DROP OFF AND LOAD, PROCEED STRAIGHT INTO COMMISSIONER STREET, PROCEED STRAIGHT INTO MARKET STREET, TURN LEFT INTO SAUER STREET, PROCEED STRAIGHT INTO QUEEN ELIZABETH STREET, TURN RIGHT INTO LOYDS STREET, TURN LEFT INTO BICAARD STREET TEMPORARY ALLOCATED TAXI RANK DROP OFF AND LOAD.

RETURN ROUTE: FROM TAXI RANK TURN LEFT INTO LEYDS STREET, TURN RIGHT INTO HARRISON STREET, TURN RIGHT INTO ANDERSON STREET, TURN LEFT INTO SIMMONDS STREET, TURN LEFT INTO BOOYENS ROAD, TURN RIGHT INTO HILLIARD STREET, TURN LEFT INTO EARP STREET, TURN RIGHT INTO OPHIR BOOYSENS ROAD, PROCEED STRAIGHT AND JOIN SOWETO HIGHWAY, PROCEED STRAIGHT INTO MODISE STREET, PROCEED STRAIGHT INTO VINCENT ROAD, TURN RIGHT INTO HEALD STREET, TURN LEFT INTO MASERU STREET, TURN RIGHT INTO FORBES STREET, PROCEED STRAIGHT INTO FORBES STREET, PROCEED STRAIGHT INTO SOTEBA ZONE 9 TEMPORARY ALLOCATED TAXI RANK DROP OFF AND LOAD,

7.1.1.2. Meadowlands (Zone1-10) (Diepkloof / Meadowlands) (Origin), Johannesburg Taxi Rank (Destination) -GPCOJ(MDN)5616(12058T1000Z300058531)FROM MARKET TEMPORARY ALLOCATED TAXI RANK, TURN RIGHT INTO SHINKHOVA STREET AND TURN LEFT INTO VINCENT STREET, TURN RIGHT INTO FORBES ROAD, TURN LEFT INTO SAUNDERS ROAD DROP OFF AND LOAD, TURN RIGHT INTO HEKROODT CIRCLE, PROCEED STRAIGHT AND JOIN SAUNDERS ROAD, TURN RIGHT INTO MODISE STREET, PROCEED STRAIGHT AND JOIN SOWETO FREEWAY, PROCEED STRAIGHT AND JOIN OPHIR BOYSEEN STREET, TURN LEFT INTO OPHIR STREET, PROCEED STRAIGHT INTO EARP STREET, PROCEED STRAIGHT AND JOIN WERBER, PROCEED STRAIGHT AND JOIN WESTEX STREET, PROCEED STRAIGHT AND JOIN WERBER, PROCEED STRAIGHT AND JOIN WESTEX, STREET, PROCEED STRAIGHT AND JOIN NTEMI PILISO STREET, TURN RIGHT INTO BREE STREET, PROCEED AND TURN LEFT INTO KLEIN STREET DROP OFF LOAD AT THE BRIDGE TAXI RANK.

RETURN ROUTE : FROM THE BRIDGE TAXI RANK, TURN LEFT INTO KING GEORGE STREET, TURN LEFT INTO WOLMARANS STREET, TURN LEFT INTO BICCARD STREET, PROCEED STRAIGHT AND JOIN SIMMONDS STREET, TURN LEFT INTO BOOYENS ROAD, TURN RIGHT INTO HILLIARD STREET, TURN LEFT INTO EARP STREET, TURN RIGHT INTO OPHIR BOOYSENS ROAD, PROCEED STRAIGHT AND JOIN SOWETO HIGHWAY, PROCEED STRAIGHT INTO MODISE STREET, PROCEED STRAIGHT INTO SAUNDERS ROAD, TURN RIGHT INTO HEKROODT CICLE, TURN RIGHT VAN ONSELEN STREET AND LEFT INTO SHINKOVA STREET AND TURN RIGHT INTO FORBES, LEFT INTO MKHARI, LEFT INTO ZONE 10 COMMUNITY HALL, RIGHT INTO SINKHOVA INTO TEMPORARY ALLOCATED MARKET TAXI RANK AND DROP OFF AND LOAD.

- 7.1.1.3. Meadowlands (Zone1-10) (Diepkloof / Meadowlands) (Origin), Fordsburg (Central Region) (Destination) -GPCOJ(MDN)5615(12058T1205G600058530)FROM MEADOWLANDS GAS HOUSE LOAD, TURN LEFT INTO VINCENT ROAD, PROCEED STRAIGHT INTO MODISE STREET, PROCEED STRAIGHT INTO SOWETO HIGHWAY, TURN LEFT INTO MAIN ROAD DROP OFF AND LOAD, PROCEED STRAIGHT INTO NEW CANADA ROAD, TURN RIGHT INTO MAIN REEF ROAD, TURN LEFT INTO PRODUCTION STREET, OR CHURCH STREET, TURN RIGHT INTO INDUSTRIAL STREET,TURN LEFT INTO CHURCH STREET, TURN RIGHT INTO CENTRAL ROAD, PROCEED STRAIGHT INTO MAIN STREET DROP OFF AND LOAD AND RETURN BACK SAME ROUTE TO GAS HOUSE TEMPORARY ALLOCATED TAXI RANK.
- 7.1.1.4. Meadowlands (Zone1-10) (Diepkloof / Meadowlands) (Origin), END JEPPE (Destination) -GPCOJ(MDN)5614(12058T1A4P8W00058529)FROM ZONE 5 SHOPS IN NDLOVU ROAD, TURN RIGHT INTO ODENDAAL TURN RIGHT INTO HEKROODT CIRCLE, TURN RIGHT AND JOIN SAUNDERS STREET DROP OFF AND LOAD, TURN RIGHT INTO MODISE STREET DROP OFF AND LOAD, PROCEED STRAIGHT INTO SOWETO HIGHWAY, TURN LEFT INTO MAIN ROAD, DROP OFF AND LOAD, PROCEED STRAIGHT INTO NEW CANADA ROAD DROP OFF AND LOAD, TURN RIGHT INTO MAIN REEF ROAD DROP OFF AND LOAD, PROCEED STRAIGHT INTO COMMISSIONER STREET, PROCEED STRAIGHT INTO MARKET STREET, DROP OFF AND LOAD AND PROCEED AND TURN LEFT INTO END STREET AND TURN LEFT INTO JEPPE STREET DROP OFF AND LOAD TEMPORARY ALLOCATED TAXI RANK.

RETURN ROUTE :FROM JEPPE AND END TEMPORARY ALLOCATED TAXI RANK PROCEED INTO JEPPE STREET AND TURN LEFT INTO MOOI STREET AND ON RAMP INTO M2 WEST ,OFF RAMP INTO RISSIK /SELBY ,PROCEED

STRAIGHT INTO TRUMP STREET, TURN LEFT INTO BOOYSENS ROAD, TURN RIGHT INTO MERTZ STREET, TURN LEFT INTO SOWETO HIGHWAY, PROCEED AND TURN LEFT INTO MABASOTHO, PROCEED INTO MPINGA AND TURN LEFT INTO HENNESSY STREET, TURN RIGHT INTO RAMU STREET, PROCEED INTO MLAMBO STREET AND TURN LEFT INTO MABITSELA STREET AND TURN RIGHT INTO BICKLEY STREET, TURN RIGHT INTO NDLOVU DROP OFF LOAD AT ROAD TEMPORARY ALLOCATED TAXI RANK.

7.1.1.5. Meadowlands (Zone1-10) (Diepkloof / Meadowlands) (Origin), Booysens C (Booysens & Menz) (Destination) -GPCOJ(MDN)5613(12058T10009C00058528)FROM MANXUMALO TEMPORARY ALLOCATED TAXI RANK LOAD, PROCEED STRAIGHT AND JOIN HEKROODT CIRCLE DROP OF AND LOAD, TURN RIGHT INTO SAUNDERS ROAD DROP OFF AND LOAD, TURN RIGHT INTO MODISE ROAD DROP OFF AND LOAD, PROCEED STRAIGHT AND JOIN SOWETO HIGHWAY, TURN RIGHT INTO MERTZ STREET DROP OFF AND LOAD,TURN RIGHT INTO BOOYSENS TEMPORARY ALLOCATED TAXI RANK DROP OFF AND LOAD AND RETURN BACK SAME ROUTE TO MANXUMALO TEMPORARY ALLOCATED TAXI RANK .

7.1.1.6. PHEFENI TAXI RANK (Origin), JOHANNESBURG METRO MALL TAXI RANK (Destination) -

GPCOJ(MDN)5612(1001VK1001RW00058527)5614 FROM PHEFENI TAXI RANK CORNER NDLOVU AND BICKLEY ROAD LOAD, TURN LEFT INTO NDLOVU ROAD,PROCEED STRAIGHT AND TURN RIGHT INTO ODENDAAL ROAD DROP OFF AND LOAD,PROCEED STRAIGHT AND TURN RIGHT INTO HEKROODT CIRCLE DROP OFF AND LOAD, TURN RIGHT SANDERS ROAD DROP OFF AND LOAD, PROCEED STRAIGHT INTO MODISE ROAD DROP OFF AND LOAD, PROCEED STRAIGHT AND JOIN SOWETO FREEWAY,PROCEED STRAIGHT AND JOIN OPHIR BOYSEEN STREET,TURN LEFT INTO OPHIR STREET,PROCEED STRAIGHT INTO EARP STREET,PROCEED STRAIGHT AND JOIN WERBER,PROCEED STRAIGHT A ND JOIN WESTEX STREET,PROCEED STRAIGHT AND JOIN NTEMI PILISO STREET,TURN RIGHT INTO BREE STREET INTO METRO MALL TAXI RANK DROP OFF AND LOAD.

RETURN ROUTE: FROM METRO MALL TAXI RANK TURN LEFT INTO PIM STREET, TURN LEFT INTO NTEMI PILISO STREET, TURN RIGHT INTO ANDERSON STREET, TURN LEFT INTO PAT MBATHA STREET TURN LEFT INTO FRASER STREET, TURN RIGHT INTO SOWETO HIGHWAY, TURN LEFT INTO MPINGA STREET, TURN LEFT INTO HENNIS STREET, TURN RIGHT INTO RAMU STREET, PROCEED STRAIGHT AND JOIN MLAMBO STREET, TURN LEFT INTO MABITSELA STREET, TURN RIGHT INTO BICKLEY STREET AND NDLOVU STREET INTO THE TAXI RANK,

7.1.1.7. ROODEPOORT - VAN ONSELEN (Origin), Johannesburg Taxi Rank (Destination) -

GPCOJ(MDN)5606(1A2S2D1000Z300058520)FROM MEZODO TECHNICAL COLLEGE TEMPORARY ALLOCATED TAXI RANK (DOBSONVILLE) LOAD,TURN RIGHT INTO VAN ONSELEN STREET,TURN LEFT INTO VAN ONSELEN CIRCLE DROP OFF AND LOAD,PROCEED STRAIGHT AND JOIN VAN ONSELEN STREET TURN LEFT INTO VINCENT STREET DROP OFF AND LOAD,PROCEED STRAIGHT INTO MODISE STREET,PROCEED STRAIGHT AND JOIN SOWETO HIGHWAY, TURN LEFT INTO MAIN ROAD, PROCEED STRAIGHT AND JOIN NEW CANADA ROAD,TURN RIGHT INTO MAIN REEF ROAD DROP OFF AND LOAD,TURN LEFT INTO LINK ROAD,TURN RIGHT INTO NEW CLARE ROAD,PROCEED STRAIGHT AND JOIN DEVILLE ROAD,PROCEED STRAIGHT AND JOIN DEVILLE ROAD,PROCEED STRAIGHT AND JOIN PAARLSHOOP ROAD DROP OFF AND LOAD,PROCEED STRIAGHT AND JOIN CENTRAL ROAD DROP OFF AND LOAD,PROCEED STRAIGHT AND JOIN MAIN ROAD DROP OFF AND LOAD,PROCEED STRAIGHT AND JOIN MARKET STREET DROP OFF AND LOAD,TURN LEFT INTO NTEMI PILISO STREET DROP OFF AND LOAD,TURN RIGHT IN TO BREE STREET DROP OFF AND LOAD,TURN LEFT INTO WANDERERS STREET DROP OFF AND LOAD,TURN RIGHT INTO PLEIN STREET,TURN LEFT INTO KLEIN STREET DROP OFF, TURN LEFT INTO THE BRIDGE TAXI RANK DROP OFF AND LOAD.

RETURN ROUTE: FROM TAXI RANK TURN LEFT INTO WANDERERS STREET, TURN RIGHT INTO DE VILIERS STREET, TURN LEFT INTO LOVEDAY STREET OR HARRISON STREET, TURN RIGHT INTO JEPPE STREET, TURN LEFT INTO MIRRIAM MAKEBA STREEET, TURN RIGHT INTO PRESIDENT STREET, TURN LEFT INTO GOCH STREET, TURN RIGHT INTO MAIN STREET AND RETURN BACK SAME ROUTE TO MEZODO TECHNICAL COLLEGE TEMPORARY ALLOCATED TAXI RANK(DOBSONVILLE).

ALTERNATIVE RETURN ROUTE: FROM THE BRIDGE TAXI RANK,TURN LEFT INTO KING GEORGE STREET,TURN LEFT INTO WOLMARANS STREET,TURN LEFT INTO BICCARD STREET,PROCEED STRAIGHT AND JOIN SIMMONDS STREET,TURN RIGHT INTO COMMISSIONER STREET,PROCEED STRAIGHT AND JOIN MAIN REEF ROAD,TURN LEFT INTO NEW CANADA STREET,TURN RIGHT INTO SOWETO HIGHWAY ,TURN LEFT INTO MPINGA STREET,TURN LEFT INTO HENNIS STREET,TURN RIGHT INTO RAMU STREET,PROCEED STRAIGHT AND JOIN MLAMBO STREET,TURN LEFT INTO MABITSELA STREET,TURN RIGHT INTO BICKLEY STREET AND NDLOVU STREET INTO THE TAXI RANK,

SECOND ALTERNATIVE RETURN ROUTE: FROM THE BRIDGE TAXI RANK,TURN LEFT INTO KING GEORGE STREET,TURN LEFT INTO WOLMARANS STREET ,PROCEED STRAIGHT INTO M1 SOUTH,PROCEED STRAIGHT INTO M2 WEST, TURN LEFT INTO MAIN REEF ROAD DROP OFF AND LOAD,PROCEED STRAIGHT AND TURN LEFT INTO ROODEPOORT ROAD DROP OFF AND LOAD, TURN LEFT INTO MASERU STREET DROP OFF.

7.1.1.8. PHEFENI TAXI RANK (Origin), Croesus B (Edison & Kelvin) (Destination) -GPCOJ(MDN)5605(1001VK1000E100058519)FROM PHEFENI TAXI RANK CORNER NDLOVU AND BICKLEY ROAD LOAD, TURN LEFT INTO NDLOVU ROAD,PROCEED STRAIGHT AND TURN RIGHT INTO ODENDAAL ROAD DROP OFF AND LOAD, PROCEED STRAIGHT AND TURN RIGHT INTO HEKROODT CIRCLE DROP OFF AND LOAD, TURN RIGHT SANDERS ROAD DROP OFF AND LOAD, PROCEED STRAIGHT INTO MODISE ROAD DROP OFF AND LOAD, PROCEED STRAIGHT INTO SOWETO HIGHWAY, TURN LEFT INTO MAIN ROAD, PROCEED STRAIGHT INTO NEW CANADA ROAD DROP OFF AND LOAD, PROCEED STRAIGHT INTO COMMANDO ROAD DROP OFF AND LOAD, TURN RIGHT MARAISBURG ROAD DROP OFF AND LOAD, TURN RIGHT INTO CORNER KELVIN STREET KELVIN AND EDISON ROAD AT CROESUS TEMPORARY ALLOCATED TAXI RANK DROP OFF AND LOAD AND RETURN BACK SAME ROUTE UNTIL SOWETO HIGHWAY AND JOIN VINCENT ROAD, TURN LEFT INTO ODENDAAL ROAD, PROCEED STRAIGHT AND TURN LEFT INTO HEKROODT CIRCLE, TURN LEFT INTO ODENDAAL ROAD, TURN LEFT INTO NDLOVU ROAD INTO TAXI RANK.

7.1.1.9. PHEFENI TAXI RANK (Origin), HIGHGATE SHOPPING CENTRE TAXI RANK (Destination) -GPCOJ(MDN)5604(1001VK1001XC00058518)FROM PHEFENI TAXI RANK CORNER NDLOVU AND BICKLEY ROAD LOAD, TURN LEFT INTO NDLOVU ROAD,PROCEED STRAIGHT AND TURN RIGHT INTO ODENDAAL ROAD DROP OFF AND LOAD,PROCEED STRAIGHT AND TURN RIGHT INTO HEKROODT CIRCLE DROP OFF AND LOAD, TURN RIGHT SAUNDERS ROAD DROP OFF AND LOAD, PROCEED STRAIGHT INTO MODISE ROAD DROP OFF AND LOAD, PROCEED STRAIGHT INTO SOWETO HIGHWAY, TURN LEFT INTO MAIN ROAD, PROCEED STRAIGHT INTO NEW CANADA ROAD DROP OFF AND LOAD, PROCEED STRAIGHT INTO COMMANDO ROAD,TURN LEFT INTO HIGHGATE TAXI RANK DROP OFF AND LOAD AND RETURN BACK SAME ROUTE TO PHEFENI TAXI RANK CORNER NDLOVU AND BICKLEY ROAD.

7.1.1.1 ROODEPOORT - VAN ONSELEN (Origin), BARAGWANATH HOSPITAL MAIN TAXI RANK (Destination) -GPCOJ(MDN)5603(1A2S2D1001S300058517)FROM MEZODO TECHNICAL COLLEGE TEMPORARY ALLOCATED TAXI RANK CORNER VAN ONSELEN AND ROODEPOORT ROAD LOAD, ONSELEN STREET PROCEED STRAIGHT INTO VAN ONSELEN ROAD DROP OFF AND LOAD,TURN LEFT INTO VINCENT ROAD DROP OFF AND LOAD,TURN RIGHT INTO ODENDAAL ROAD DROP OFF AND LOAD,TURN LEFT INTO HEKROODT CIRCLE DROP OFF AND LOAD , TURN LEFT INTO MARSH STREET DROP OFF AND LOAD,TURN LEFT INTO KENANG STREET,PROCEED STRAIGHT INTO HLONGWANE STREET,TURN RIGHT INOT HENNESSY STREET DROP OFF AND LOAD,TURN LEFT INTO OLIVER STREET DROP OFF AND LOAD,TURN LEFT INTO KENANG STREET DROP OFF AND LOAD,TURN RIGHT INTO NKWANCA STREET DROP OFF AND LOAD, TURN LEFT INTO ARMITAGE STREET DROP OFF AND LOAD, TURN RIGHT NKWANCA STREET, TURN LEFT INTO MARTHA LOUW STREET,TURN RIGHT MOOKI STREET DROP OFF AND LOAD, TURN LEFT INTO MASUPHA STREET DROP OFF , TURN RIGHT INTO IMMINK DRIVE DROP OFF AND LOAD, PROCEED STRAIGHT AND TURN LEFT INTO "BARAGWANATH ROAD",TURN RIGHT INTO MOHLALA STREET,TURN LEFT INTO "KENTUCKY" TURN LEFT INTO CHRIS HANI BARAGWANATH HOSPITALTAXI RANK DROP OFF AND LOAD.

RETURN ROUTE: FROM TAXI RANK TURN LEFT INTO :BARAGWANATH ROAD"TURN RIGHT INTO IMMINK ROAD, PROCEED STRAIGHT INTO IMMINK DRIVE, TURN LEFT INTO EBEN CUYLER AND PROCEED INTO JACK KLIPIN PROCEED INTO MASUPHA STREET AND TURN RIGHT INTO MOOKI STREET ,TURN LEFT INTO MARTHA LOUW ,TURN RIGHT INTO NKWANCA STREET,TURN LEFT INTO MOPHIRING STREET ,TURN RIGHT INTO OLIVER STREET ,TURN RIGHT INTO HENNESSY STREET,TURN LEFT INTO HLONGWANE STREET AND PROCEED INTO KENANG STREET AND TURN RIGHT INTO MA SH STREET,TURN RIGHT INTO HEKROODT CIRCLE AND TURN RIGHT ODENDAAL STREET ,TURN LEFT INTO VINCENT ROAD ,TURN RIGHT INTO HEALD ROAD ,TURN LEFT INTO MASERU STREET ,PROCEED AND TURN LEFT AT THE WHITE CHURCH ,TURN RIGHT INTO VAN ONSELEN ROAD TO MEZODO TAXI RANK.

ALTENATIVE RETURN ROUTE: FROM TAXI RANK ,TURN LEFT INTO "BARAGWANATH ROAD", TURN RIGHT INTO IMMINK DRIVE, TURN LEFT INTO EBEN CUYLER PROCEED AND TURN LEFT INTO SOWETO HIGHWAY PROCEED STRAIGHT INTO VINCENT ROA D AND TURN RIGHT INTO HEALD ROAD ,TURN LEFT INTO MASERU STREET ,PROCEED AND TURN LEFT AT THE WHITE CHURCH ,TURN RIGHT INTO VAN ONSELEN ROAD TO MEZODO TAXI RANK .

SECOND ALTENATIVE RETURN ROUTE: FROM TAXI RANK TURN LEFT INTO :BARAGWANATH ROAD"TURN RIGHT INTO IMMINK ROAD, PROCEED STRAIGHT INTO IMMINK DRIVE, TURN LEFT INTO BEN NAUDE DRIVE, INTO JACK KLIPIN PROCEED INTO MASUPHA STREET AND TURN RIGHT INTO MOOKI STREET, TURN LEFT INTO MARTHA LOUW, TURN RIGHT INTO NKWANCA STREET, TURN LEFT INTO MOPHIRING STREET, TURN RIGHT INTO OLIVER STREET, TURN RIGHT INTO HENNESSY STREET PROCEED INTO VINCENT ROAD UNTIL MEZODO TAXI RANK.

7.1.1.1 DUBE STATION (Origin), VAN ONSELEN (Meadowlands (Zone1-10)) (Destination) -GPCOJ(MDN)5601(1001YE133N8000058475)FROM DUBE STATION TEMPORARY ALLOCATED TAXI RANK LOAD, TURN RIGHT INTO UMKUZE STREET (CNR UMKHUZE AND BICKLEY STR), TURN LEFT FORBES STREET, PROCEED STRAIGHT AND TURN LEFT INTOVAN ONSELEN ROAD, PROCEED STRAIGHT INTO MEZODO TEMPORARY ALLOCATED TAXI RANK DROP OFF AND LOAD.

RETURN ROUTE: FROM TAXI RANK, TURN LEFT INTO VAN ONSELEN STREET CORNER VAN ONSELEN AND ROODEPOORT RD, TURN LEFT INTO BEER HALL, TURN RIGHT INTOI MASEU STREET DROP OFF AND LOAD, TURN RIGHT INTO FORBES STREET, PROCEED STRAIGHT AND JOIN VAN ONSELEN STREET, TURN LEFT INTO FORBES STREET, TURN RIGHT OINTO ODENDAAL ROAD DROP OFF AND LOAD, INTO DUBE STATION TEMPORARY ALLOCATED TAXI RANK. 7.1.1.1 CARR (Orlando West) (Origin), Nugget & Commissioner (Nugget & Commissioner) (Destination) -GPCOJ(MDN)5611(134IEQ1000H300058526)FROM CARR TEMPORARY ALLOCATED TAXI RANK LOAD,TURN RIGHT INTO VINCENT ROAD,PROCEED STRAIGHT INTO SOWETO HIGHWAY, PROCEED STRAIGHT AND JOIN OPHIR BOYSENS STREET, TURN LEFT INTO OPHIR STREET, PROCEED STRAIGHT AND JOIN EARP STREET,PROCEED STRAIGHT AND JOIN WESTEX STREET, PROCEED STRAIGHT INTO NTEMI PILISO STREET, TURN RIGHT INTO MARKET STREET, TURN RIGHT INTO NUGGET STREET TEMPORARY ALLOCATED TAXI RANK DROP OFF AND LOAD.

RETURN ROUTE: FROM TEMPORARY ALLOCATED TAXI RANK, TURN LEFT INTO COMMISSIONER STREET, TURN LEFT INTO SIMMONDS STREET, TURN LEFT INTO BOOYENS ROAD, TURN RIGHT INTO HILLIARD STREET, TURN LEFT INTO EARP STREET, TURN RIGHT INTO OPHIR BOOYSENS ROAD, PROCEED STRAIGHT AND JOIN SOWETO HIGHWAY, TURN LEFT INTO CARR STREET TEMPORARY ALLOCATED TAXI RANK.

7.1.1.1 HEKROODT (Meadowlands (Zone1-10)) (Origin), JEPPE STATION TAXI RANK @ c/o John Page Drive and Main Street) (Destination) - GPCOJ(MDN)5610(134TST1001Y500058525)FROM HEKROODT CIRCLE TEMPORARY ALLOCATED TAXI RANK LOAD, TURN RIGHT INTO HEKROODT ROAD, TURN RIGHT INTO MARSH ROAD, TURN LEFT INTO KENANG STREET, PROCEED STRAIGHT AND JOIN HLONGWANE STREET, TURN RIGHT INTO HENNESSY STREET, TURN LEFT INTO RAMU STREET, TURN RIGHT INTO POKA STREET, TURN LEFT INTO CARR STREET, TURN RIGHT INTO MODISE ROAD, PROCEED STRAIGHT INTO SOWETO HIGHWAY, PROCEED STRAIGHT AND JOIN OPHIR BOYSENS STREET, TURN LEFT INTO OPHIR STREET, PROCEED STRAIGHT AND JOIN EARP STREET, PROCEED STRAIGHT AND JOIN WESTEX STREET, TURN RIGHT INTO VILLAGE STREET, PROCEED STRAIGHT AND JOIN WEMMER JUBILLE STREET, TURN LEFT INTO END STREET, TURN RIGHT INTO MAIN STREET, PROCEED STRAIGHT AND TURN LEFT INTO JEPPE STATION TAXI RANK DROP OFF AND LOAD.

RETURN ROUTE:FROM THE TAXI RANK TURN LEFT INTO COMMISSIONER STREET,TURN LEFT INTO BETTY STREET,TURN RIGHT INTO PARK STREET,TURN LEFT INTO M2 WEST,OFF RAMP INTO SELBY /RISSIK STREET,PROCEED STRAIGHT INTO TRUMP STREET,TURN LEFT INTO BOOYSENS ROAD,TURN RIGHT INTO MERTZ STREET,TURN LEFT INTO SOWETO HIGHWAY,PROCEED STRAIGHT INTO MODISE STREET,PROCEED STRAIGHT INTO SAUNDERS ROAD,PROCEED STRAIGHT AND TURN LEFT INTO HEKROODT CIRCLE,TURN LEFT INTO SAUNDERS ROAD,TURN RIGHT INTO FORBES STREET,TURN LEFT INTO VINCENT STREET,TURN RIGHT INTO MNISI STREET,TURN RIGHT INTO MATLALA STREET,TURN LEFT INTO SIBEKO STREET,TURN RIGHT INTO VUZANI STREET INTO MEZODO TECHNICAL COLLEGE TEMPORARY ALLOCATED TAXI RANK.

7.1.1.1 Fordsburg (Central Region) (Origin), Johannesburg Taxi Rank (Destination) -GPCOJ(MDN)5609(1205G61000Z300058524)FROM ORIENTAL PLAZA TEMPORARY ALLOCATED TAXI RANK AT MAIN STREET LOAD, TURN LEFT INTO GOCH STREET, TURN RIGHT INTO BREE STREET, PROCEED STRAIGHT AND TURN LEFT INTO WANDERERS STREET, TURN RIGHT INTO PLEIN STREET, TURN LEFT INTO KLEIN STREET, TURN LEFT INTO NOORD STREET AT THE BRIDGE DROP OFF AND LOAD AND RETURN BACK SAME ROUTE TO PLAZA TEMPORARY ALLOCATED TAXI RANK..

RETURN ROUTE: FROM THE BRIDGE TAXI RANK, TURN LEFT INTO KING GEORGE STREET, TURN LEFT INTO WOLMARANS STREET, PROCEED STRAIGHT INTO M1 SOUTH, PROCEED STRAIGHT INTO M2 WEST, TURN LEFT INTO MAIN REEF ROAD DROP OFF AND LOAD AT LEA GLEN, PROCEED STRAIGHT AND TURN LEFT INTO ROODEPOORT ROAD DROP OFF AND LOAD, TURN LEFT INTO MASERU STREET DROP OFF.

- 7.1.1.1 Meadowlands (Zone1-10) (Diepkloof / Meadowlands) (Origin), RANDBURG TAXI RANK (Destination) -GPCOJ(MDN)5608.A1(12058T1001NU00058523)FROM BEER HALL TEMPORARY ALLOCATED TAXI RANK(MEADOWLANDS) LOAD,TURN RIGHT INTO VAN ONSELEN STREET,PROCEED STRAIGHT INTO VINCENT STREET,PROCEED STRAIGHT AND JOIN MODISE STREET,PROCEED STRAIGHT AND JOIN SOWETO HIGHWAY,TURN LEFT INTO MAIN ROAD,PROCEED STRAIGHT I NTO NEW CANADA STREET,PROCEED STRAIGHT INTO COMMANDO STREET DROP OFF AND LOAD,TURN LEFT INTO MARAISBURG ROAD DROP OFF AND LOAD,ON RAMP INTO N 1 NORTH, AND OFF RAMP INTO HANS STRYDOM DRIVE DROP OFF AND LOAD,PROCEED STRAIGHT AND TURN LEFT INTO HILL STREET AND TURN RIGHT INTO KENT STREET DROP OFF AND LOAD,TURN LEFT INTO HARLEY STREET,PROCEED STRAIGHT INTO SELKIRK STREET,TURN LEFT INTO JAN SMUTS STREET,TURN LEFT INTO RANDBURG TAXI RANK DROP OFF AND LOAD AND RETURN BACK SAME ROUTE TO BEER HALL TEMPORARY ALLOCATED TAXI RANK ,
- 7.1.1.1 Meadowlands (Zone1-10) (Diepkloof / Meadowlands) (Origin), RANDBURG TAXI RANK (Destination) -GPCOJ(MDN)5608(12058T1001NU00058522)FROM BEER HALL TEMPORARY ALLOCATED TAXI RANK(MEADOWLANDS) LOAD, TURN RIGHT INTO VAN ONSELEN STREET, PROCEED STRAIGHT INTO VINCENT STREET, PROCEED STRAIGHT AND JOIN MODISE STREET, PROCEED STRAIGHT AND JOIN SOWETO HIGHWAY PROCEED STRAIGHT AND JOIN N1 SOUTH, OFF RAMP INTO NASREC, AND TURN RIGHT INTO RAND SHOW ROAD, TURN RIGHT INTO N1 NORTH PROCEED AND OFF RAMP AND TURN RIGHT INTO HANS STRYDOM DRIVE DROP OFF AND LOAD, PROCEED AND TURN LEFT INTO HILL STREET AND TURN RIGHT INTO KENT STREET, TURN LEFT INTO HARLEY STREET, PROCEED STRAIGHT INTO SELKIRK STREET, TURN LEFT INTO ANDBURG TAXI RANK DROP OFF AND LOAD AND RETURN BACK SAME ROUTE TO BEER HALL TEMPORARY ALLOCATED TAXI RANK,
- 7.1.1.1 Ndingilizi B (Matlala Drive) (Origin), JOHANNESBURG METRO MALL TAXI RANK (Destination) -

GPCOJ(MDN)5607(10006I1001RW00058521)FROM DOROTHY NYEMBE PARK (NDINGILIZA) TEMPORARY ALLOCATED TAXI RANK LOAD, TURN LEFT INTO MNISI STREET, TURN LEFT INTO VINCENT STREET, TURN RIGHT INTO FORBES ROAD, TURN LEFT INTO SAUNDERS ROAD DROP OFF AND LOAD, TURN RIGHT INTO HEKROODT CIRCLE, PROCEED STRAIGHT AND JOIN SAUNDERS ROAD, TURN RIGHT INTO MODISE STREET, PROCEED STRAIGHT AND JOIN SOWETO FREEWAY, PROCEED STRAIGHT AND JOIN OPHIR BOYSEEN STREET, TURN LEFT INTO OPHIR STREET, PROCEED STRAIGHT INTO EARP STREET, PROCEED STRAIGHT AND JOIN WERBER, PROCEED STRAIGHT A ND JOIN WESTEX STREET, PROCEED STRAIGHT AND JOIN NTEMI PILISO STREET, TURN RIGHT INTO BREE STREET INTO METRO MALL TAXI RANK DROP OFF AND LOAD. RETURN ROUTE: FROM METRO MALL TAXI RANK TURN LEFT INTO PIM STREET, TURN LEFT INTO NTEMI PILISO STREET, TURN RIGHT INTO ANDERSON STREET, TURN LEFT INTO PAT MBATHA STREET TURN LEFT INTO FRASER STREET, TURN RIGHT INTO SOWETO HIGHWAY, PROCEED STRAIGHT AND TURN LEFT INTO KLIPSPRUIT VALLEY, TURN RIGHT INTO MARTHA LOUW, TURN RIGHT INTO NKWANCA STREET, TURN RIGHT INTO ARMITAGE STREET, PROCEED STRAIGHT AND JOIN MOKHELE STREET, TURN LEFT INTO MNGOMEZULU STREET, TURN RIGHT INTO NTOMBELA STREET, TURN LEFT INTO NKWANCA STREET, TURN RIGHT INTO MOPHIRING STREET, TURN RIGHT INTO OLIVER STREET, PROCEED STRAIGHT INTO RAMU STREET TEMPORARY ALLOCATED TAXI RANK DROP OFF AND LOAD.

7.1.1.1 Mzimhlophe Hostel (Modise & Fox Lake str) (Origin), VAN ONSELEN (Dobsonville) (Destination) -GPCOJ(MDN)5602.A1(10007H133Q0Y00058516)FROM MZIMHLOPHE HOSTEL TEMPORARY ALLOCATED TAXI RANK LOAD, TURN RIGHT INTO MODISE STREET, TURN LEFT INTO SAUNDERS ROAD, TURN LEFT INTO HEKROODT CIRCLE, TURN LEFT INTO SAUNDERS ROAD DROP OFF AND LOAD, TURN RIGHT INTO FORBES ROAD DROP OFF AND LOAD, PROCEED STRAIGHT INTO VAN ONSELEN ROAD, INTO MEZODO TECHNICAL COLLEGE TEMPORARY ALLOCATED TAXI RANK DOBSONVILLE DROP OFF AND LOAD.

RETURN ROUTE: FROM MEZODO TAXI RANK, PROCEED STRAIGHT INTO VAN ONSELEN STREET, TURN LEFT INTO VINCENT ROAD, PROCEED STRAIGHT AND JOIN MODISE STREET, TURN LEFT INTO MZIMHLOPHE HOSTEL.

7.1.1.1 Mzimhlophe Hostel (Modise & Fox Lake str) (Origin), VAN ONSELEN (Dobsonville) (Destination) -GPCOJ(MDN)5602(10007H133Q0Y00058515)FROM MZIMHLOPHE HOSTEL TEMPORARY ALLOCATED TAXI RANK LOAD, TURN RIGHT INTO MODISE STREET, TURN LEFT INTO SAUNDERS ROAD, TURN LEFT INTO HEKROODT CIRCLE, TURN LEFT INTO SAUNDERS ROAD DROP OFF AND LOAD, TURN RIGHT INTO FORBES ROAD DROP OFF AND LOAD, TURN LEFT INTO VINCENT ROAD, TURN RIGHT INTO MNISI STREET DROP OFF AND LOAD, TURN RIGHT INTO MATLALA STREET, TURN LEFT INTO SIBEKO STREET, TURN RIGHT INTO VUZANE STREET, PROCEED STRAIGHT INTO MEZODO TECHNICAL COLLEGE TEMPORARY ALLOCATED TAXI RANK(DOBSONVILLE) DROP OFF AND LOAD.

RETURN ROUTE: FROM MEZODO TAXI RANK, PROCEED STRAIGHT INTO VAN ONSELEN STREET, TURN LEFT INTO VINCENT ROAD, PROCEED STRAIGHT AND JOIN MODISE STREET, TURN LEFT INTO MZIMHLOPHE HOSTEL.

- 7.1.1.2 DUBE STATION TAXI RANK @ c/o Kumalo Main Rd. and Xorile Street) (Origin), VAN ONSELEN (Meadowlands (Zone1-10)) (Destination) - GPCOJ(MDN)5601.A2(1001YD133N8000058514)5602.A1 FROM DUBE STATION TEMPORARY ALLOCATED TAXI RANK LOAD, TURN RIGHT INTO MKHUZE STREET, TURN LEFT INTO FORBES STREET, PROCEED STRAIGHT AND TURN LEFT INTO VAN ONSELEN ROAD ,PROCEED STRAIGHT INTO MEZODO TECHNICAL COLLEGE TEMPORARY ALLOCATED TAXI RANK(DOBSONVILLE) DROP OFF AND LOAD AND RETURN BACK SAME ROUTE TO DUBE STATION TEMPORARY ALLOCATED TAXI RANK.
- 7.1.1.2 DUBE STATION (Origin), VAN ONSELEN (Meadowlands (Zone1-10)) (Destination) -GPCOJ(MDN)5601.A1(1001YE133N8000058511)5602 FROM DUBE STATION TEMPORARY ALLOCATED TAXI RANK LOAD, TURN RIGHT INTO MKHUZE STREET, TURN LEFT INTO FORBES STREET, PROCEED STRAIGHT AND TURN RIGHT INTO HEALD STREET DROP OFF AND LOAD, PROCEED STRAIGHT AND TURN LEFT INTO MASERU STREET, PROCEED AND TURN LEFT AT THE WHITE CHURCH DROP OFF AND LOAD, TURN RIGHT INTO VAN ONSELEN ROAD TO MEZODO TAXI RANK DROP OFF AND LOAD.

RETURN ROUTE:RETURN BACK THE SAME UNTIL CORNER FORBES STREET AND ODENDAAL ROAD, TURN RIGHT INTO ODENDAAL ROAD OR PROCEED STRAIGHT INTO CORNER BICKLEY AND NDLOVU ROAD,

1) AOGPGP0116779 2) D.T XABA 3703065269082 8

4) not available New OL

6)

- 7.1.) Proposed List of Routes
- 7.1.1.) Minibus taxi-type service

- S.96 SHARPVILLE, PO SHARPVILLE, SHARPVILLE, 1928 Sharpeville Vereeniging Vanderbijlpark Taxi Association
 1 x 14 (Seating)
 Gazette Number: GPGWR147 (15 Jun 2015)
- 7.1.1.1. SHARPVILLE (VUKA TAXI RANK) (Origin), Arcon Park Taxi Rank (Arcon Park (Lee & Arum) (3) 14h00) (Destination) -GPSDMSVVTA1302(10011010002H00050942)FROM SHARPEVILLE VUKA TAXI RANK LOAD TURN LEFT INTO DUBULA DRIVE JOIN SEEISO STREET ALONG THE ROUTE DROP OFF AND LOAD JOIN LAGER STREET TURN RIGHT INTO BOY-LOUW ROAD TURN LEFT INTO R59 PROCEED TO OFF-RAMP ON TO VAN RIEBEECK ROAD TURN RIGHT INTO VAN RIEBEECK STREET PROCEED AND JOIN LEEUKUIL TURN LEFT INTO CASSINO STREET DROP OFF AND LOAD AT KOPANONG HOSPITAL U-TURN AND RETURN BACK TO LEEUKUIL CROSS R82 JOHANNESBURG ROAD AND JOIN RING ROAD TURN LEFT INTO ARCON PARK CHERCKERS TEMPORARY ALLOCATED TAXI RANK DROP OFF AND LOAD AND RETURN BACK THE SAME ROUTE TO SHARPEVILLE VUKA TAXI RANK.
- 7.1.1.2. SHARPVILLE (VUKA TAXI RANK) (Origin), VANDERBIJLPARK CIVIC CENTRE TAXI RANK (Destination) -GPSDMSVVTA1301A(1001101001IT00050941)FROM SHARPEVILLE (VUKA TAXI RANK) LOAD TURN RIGHT INTO DUBULA DRIVE DROP OFF AND LOAD TURN LEFT INTO NHLAPO STREET DROP OFF AND LOAD TURN RIGHT INTO ZWANE STREET DROP OFF AND LOAD TURN LEFT INTO HULWANA STREET ALONG THE ROUTE DROP OFF AND LOAD TURN RIGHT INTO MAREKA STREET DROP OFF AND LOAD TURN RIGHT INTO RAMOKHOASE STREET ALONG THE ROUTE DROP OFF AND LOAD TURN RIGHT INTO SEEISO STREET ALONG THE ROUTE DROP OFF AND LOAD TURN LEFT INTO DUBULA DRIVE DROP OFF AND LOAD TURN RIGHT INTO ASCOT ROAD DROP OFF AND LOAD TURN LEFT INTO DUBULA DRIVE DROP OFF AND LOAD TURN RIGHT INTO ASCOT ROAD DROP OFF AND LOAD AT PICK 'N PAY PROCEED TO ASCOT ROAD TURN RIGHT INTO HENDRIK VAN ECK DROP OFF AND LOAD AT NORTH WEST UNIVERSITY VAAL CAMPUS PROCEED ON HENDRIK VAN ECK BLVD. TURN RIGHT INTO FRIKKIE MEYER BLVD DROP OFF AND LOAD TURN LEFT INTO ROSSINI BLVD CORNER ROSSINI & R42 DROP OFF AND LOAD TURN RIGHT INTO BARRAGE ROAD (R42) TURN LEFT INTO FRIKKIE MEYER BLVD DROP OFF AND LOAD TURN RIGHT INTO JAN VAN RIEBEECK BLVD.TURN LEFT INTO DF.MALAN STREET DROP OFF AND LOAD TURN RIGHT INTO KLASIE HAVENGA STREET TURN RIGHT INTO HANS STRIJDOM STREET DROP-OFF AND LOAD AT VANDERBIJLPARK CIVIC CENTRE TAXI RANK AND RETURN BACK THE SAME ROUTE TO SHARPEVILLE VUKA TAXI RANK.
- 7.1.1.3. SHARPVILLE (VUKA TAXI RANK) (Origin), VANDERBIJLPARK CIVIC CENTRE TAXI RANK (Destination) -GPSDMSVVTA1301(1001101001IT00050940)FROM SHARPEVILLE (VUKA TAXI RANK) LOAD TURN RIGHT INTO DUBULA DRIVE DROP OFF AND LOAD TURN LEFT INTO NHLAPO STREET DROP OFF AND LOAD TURN RIGHT INTO ZWANE STREET DROP OFF AND LOAD TURN LEFT INTO HULWANA STREET ALONG THE ROUTE DROP OFF AND LOAD TURN RIGHT INTO MAREKA STREET DROP OFF AND LOAD TURN RIGHT INTO RAMOKHOASE STREET ALONG THE ROUTE DROP OFF AND LOAD TURN RIGHT INTO SEEISO STREET ALONG THE ROUTE DROP OFF AND LOAD TURN LEFT INTO DUBULA DRIVE DROP OFF AND LOAD TURN RIGHT INTO ASCOT ROAD DROP OFF AND LOAD TURN RIGHT INTO BARRAGE ROAD (R42) DROP OFF AND LOAD TURN LEFT INTO ANDRIES POTGIETER STREET TURN RIGHT INTO COLONEL GORDON STREET TURN LEFT INTO VAAL UNIVERSITY OF TECHNOLOGY TAXI RANK DROP-OFF AND LOAD TURN RIGHT INTO COLONEL GORDON STREET TURN LEFT INTO ANDRIES POTGIETER STREET TURN LEFT INTO PLAYFAIR BLVD / EDISON BLVD DROP OFF AND LOAD TURN RIGHT INTO LIVINGSTONE BLVD DROP OFF AND LOAD TURN LEFT INTO HANS STRIJDOM STREET DROP-OFF AND LOAD AT VANDERBIJLPARK CIVIC CENTRE TAXI RANK TURN LEFT INTO GENERAL SMUTS STREET PROCEED TO PLAYFAIR BLVD/EDISON BLVD AND BACK THE SAME ROUTE TO SHARPEVILLE VUKA TAXI RANK.
- 7.1.1.4. SHARPVILLE (VUKA TAXI RANK) (Origin), Arcon Park Taxi Rank (Arcon Park (Lee & Arum) (3) 14h00) (Destination) -GPSDMSVVTA1302A(10011010002H00050943)FROM SHARPEVILLE VUKA TAXI RANK LOAD TURN LEFT INTO DUBULA DRIVE JOIN SEEISO STREET ALONG THE ROUTE DROP OFF AND LOAD JOIN LAGER STREET TURN RIGHT INTO BOY-LOUW ROAD AT GENERAL SMUTS HIGH SCHOOL DROP OFF AND LOAD TURN LEFT INTO VAN RIEBEECK ALONG THE ROUTE DROP OFF AND LOAD TURN LEFT INTO GENERAL SMUTS ROAD ALONG THE ROUTE DROP OFF AND LOAD TURN LEFT INTO EISENHOWER STREET DROP OFF AND LOAD U-TURN JOIN SPRINGBOK STREET INTO SENATOR ROOD AVENUE DROP OFF AND JOIN CASSIONO STREET AT KOPANONG HOSPITAL DROP OFF AND LOAD PROCEED AND TURN RIGHT INTO LEEUKUIL CROSS R82 JOHANNESBURG ROAD AND JOIN RING ROAD TURN LEFT INTO ARCON PARK CHERCKERS TEMPORARY ALLOCATED TAXI RANK DROP OFF PROCEED TO LEE AVENUE DROP OFF AND LOAD RIGHT INTO ZEA ROAD AND PROCEED TO DAVE NURSE DROP OFF AND LOAD TURN LEFT TO HERBY TAILOR STREET TURN LEFT INTO BENNIE OSLER BACK TO CHERCKERS TEMPORARY ALLOCATED TAXI RANK LOAD AND RETURN BACK THE SAME ROUTE TO SHARPEVILLE VUKA TAXI RANK.
- 7.1.1.5. SHARPVILLE (VUKA TAXI RANK) (Origin), STEEL (Steelpark) (Destination) -

GPSDMSVVTA1303(100110100100050944)FROM SHARPEVILLE VUKA TAXI RANK LOAD TURN LEFT INTO DUBULA DRIVE JOIN SEEISO STREET ALONG THE ROUTE DROP OFF AND LOAD JOIN LAGER STREET TURN RIGHT INTO BOY-LOUW ROAD AT GENERAL SMUTS HIGH SCHOOL DROP OFF AND LOAD TURN LEFT INTO VAN RIEBEECK ALONG THE ROUTE DROP OFF AND LOAD TURN RIGHT AT GENERAL SMUTS STREET ALONG THE ROUTE DROP OFF AND LOAD CROSS R82 JOHANNESBURG ROAD AND JOIN SCHONLAND STREET DROP OFF AND LOAD PROCEED DROP OFF AND LOAD ALONG THE ROUTE TURN LEFT INTO FARRADAY STREET DROP OFF AND LOAD TURN RIGHT INTO R82 JOHANNESBURG ROAD AND TURN RIGHT INTO LEEUWENHOEK AND TURN LEFT INTO BESSEMER STREET ALONG THE ROUTE DROP OFF AND LOAD RETURN BACK THE SAME ROUTE TO R82 JOHANNESBURG ROAD TURN RIGHT INTO NEET URN BACK THE DROP OFF AND LOAD UP UNTIL USCOR TEMPORARY ALLOCATED TAXI RANK RETURN BACK THE SAME ROUTE SHARPEVILLE VUKA TAXI RANK.

- 7.1.1.6. SHARPVILLE (VUKA TAXI RANK) (Origin), VEREENIGING TAXIDO JUCTION TAXI RANK (Destination) -GPSDMSVVTA1305A1(10011010011300050952)FROM SHARPEVILLE (VUKA TAXI RANK) LOAD TURN LEFT INTO DUBULA DRIVE DROP OFF AND LOAD JOIN SEEISO STREET ALONG THE ROUTE DROP OFF AND LOAD TURN LEFT INTO LAGER STREET TURN RIGHT INTO BOY LOUW ROAD PROCEED, AT CORNER BEACONSFIELD AVENUE & VAN RIEBEECK DROP OFF AND LOAD ALONG BEACONSFIELD AVENUE DROP OFF AND LOAD AT CORNER BOTHA STREET & LESLEY AVENUE VOORTREKKER STREET PROCEED TO TAXIDO JUNCTION TAXI RANK DROP OFF AND LOAD AND RETURN BACK BY TURNING RIGHT INTO SENATOR MARKS AVENUE TURN RIGHT INTO BOTHA STREET TURN LEFT INTO BEACONSFIELD AVENUE RETURN BACK THE SAME ROUTE UPTO SHARPEVILLE VUKA TAXI RANK.
- 7.1.1.7. VEREENIGING TAXIDO JUCTION TAXI RANK (Origin), THREE RIVERS SQUARE TAXI RANK (Destination) -GPSDMSVVTA1306(1001I31001IQ00050953)FROM VEREENIGING TAXIDO JUNCTION TAXI RANK LOAD TURN LEFT INTO UNION STREET TURN LEFT INTO VICTORIA STREET TURN LEFT INTO MARIO MILANI STREET DROP OFF AND LOAD PROCEED AND JOIN GENERAL HERTZOG STREET DROP OFF AND LOAD CORNER NILE & G.HERTZOG DROP OFF AND LOAD PROCEED TURN RIGHT INTO HAWTHORN DRIVE DROP OFF AND LOAD PROCEED AND TURN LEFT INTO FLAMINGO ROAD DROP OFF AND LOAD AT CORNER FLAMINGO ROAD & MARIBOU ROAD DROP OFF AND LOAD TURN LEFT INTO MARIBOU ROAD AT FOURWAYS SPAR DROP OFF AND LOAD TURN RIGHT INTO BLACK WOOD STREET ALONG THE ROUTE DROP OFF AND LOAD TURN RIGHT INTO HEFER STREET DROP OFF AND LOAD TURN LEFT INTO RISI STREET DROP OFF AND LOAD TURN LEFT INTO BROCKETT STREET DROP OFF AND LOAD PROCEED TO LIMPOPO STREET DROP OFF AND LOAD TURN LEFT INTO GENERAL HERTZOG DROP OFF AND LOAD TURN RIGHT INTO NILE DRIVE DROP OFF AND LOAD IN THREE RIVERS SQUARE TAXI AND RETURN BACK THE SAME ROUTE TO VEREENIGING TAXIDO JUNCTION TAXI RANK PLATFORM 45 & 46.
- 7.1.1.8. VEREENIGING TAXIDO JUCTION TAXI RANK (Origin), THREE RIVERS SQUARE TAXI RANK (Destination) -GPSDMSVVTA1309(1001I31001I000050961)FROM VEREENIGING TAXIDO JUNCTION TAXI RANK PLATFORM 45 & 46 LOAD TURN LEFT INTO UNION STREET TURN LEFT INTO VICTORIA STREET TURN LEFT INTO MARIO MILANI STREET DROP OFF AND LOAD PROCEED AND JOIN GENERAL HERTZOG STREET DROP OFF AND LOAD CORNER NILE & G.HERTZOG DROP OFF AND LOAD PROCEED TURN RIGHT INTO MARIBOU ROAD DROP OFF AND LOAD JOIN VILLIERS ROAD DROP OFF AND LOAD PROCEED AND TURN RIGHT INTO HEIDELBERG ROAD R54 ALONG THE ROUTE DROP OFF AND LOAD AT THE FOLLOWING FARMS: VELDENVLEI DROP OFF AND LOAD, GROENDENNE DROP OFF AND LOAD KOLFONTEIN DROP OFF AND LOAD RABERSDAL & GOEIEHOEK FARM DROP OFF AND LOAD, BLOEMENDAL DROP OFF AND LOAD, RUSOORD KRUGER DROP OFF AND LOAD & BALTON DROP OFF AND LOAD AND RETURN BACK THE SAME ROUTE TO THREE RIVERS SQUARE TAXI RANK DROP OFF AND LOAD BACK TO VEREENIGING TAXIDO JUNCTION TAXI RANK PLATFORM 45 & 46.
- 7.1.1.9. SHARPVILLE (VUKA TAXI RANK) (Origin), VEREENIGING TAXIDO JUCTION TAXI RANK (Destination) -GPSDMSVVTA1305A(10011010011300050951)FROM SHARPEVILLE STADIUM TEMPORARY ALLOCATED TAXI RANK LOAD JOIN MAREKA STREET DROP OFF AND LOAD TURN RIGHT INTO RAMOKHOASE STREET ALONG THE ROUTE DROP OFF AND LOAD TURN LEFT INTO SEEISO STREET DROP OFF AND LOAD TURN LEFT INTO LAGER STREET TURN RIGHT INTO BOY LOUW ROAD PROCEED, AT CORNER BEACONSFIELD AVENUE & VAN RIEBEECK DROP OFF AND LOAD ALONG BEACONSFIELD AVENUE DROP OFF AND LOAD AT CORNER BOTHA STREET & LESLEY AVENUE VOORTREKKER STREET PROCEED TO TAXIDO JUNCTION TAXI RANK DROP OFF AND LOAD AND RETURN BACK BY TURNING RIGHT INTO SENATOR MARKS AVENUE TURN RIGHT INTO BOTHA STREET TURN LEFT INTO BEACONSFIELD AVENUE RETURN BACK THE SAME ROUTE UPTO SHARPEVILLE STADIUM TEMPORARY ALLOCATED TAXI RANK.
- 7.1.1.1 SHARPVILLE (VUKA TAXI RANK) (Origin), VEREENIGING TAXIDO JUCTION TAXI RANK (Destination) -GPSDMSVVTA1305(1001I01001I300050949)FROM SHARPEVILLE (VUKA TAXI RANK) LOAD TURN RIGHT INTO DUBULA DRIVE ALONG THE ROUTE DROP OFF AND LOAD TURN LEFT INTO NHLAPO STREET DROP OFF AND LOAD TURN LEFT INTO ZWANE STREET DROP OFF AND LOAD TURN RIGHT PASS CLINIC, POLICE STATION,

POST OFFICE, PRECINCT, SHOPPING CENTRE AND LIBRARY DROP OFF AND LOAD TURN RIGHT INTO SEEISO STREET ALONG THE ROUTE DROP OFF AND LOAD TURN LEFT INTO LAGER STREET TURN RIGHT INTO BOY LOUW ROAD PROCEED, AT CORNER BEACONSFIELD AVENUE & VAN RIEBEECK DROP OFF AND LOAD ALONG BEACONSFIELD AVENUE DROP OFF AND LOAD AT CORNER BOTHA STREET & LESLEY AVENUE VOORTREKKER STREET PROCEED TO TAXIDO JUNCTION TAXI RANK DROP OFF AND LOAD AND RETURN BACK BY TURNING RIGHT INTO SENATOR MARKS AVENUE TURN RIGHT INTO BOTHA STREET TURN LEFT INTO BEACONSFIELD AVENUE RETURN BACK THE SAME ROUTE UPTO SEEISO STREET TURN RIGHT INTO SETLHATLHOLE STREET DROP OFF AND LOAD TURN RIGHT INTO KHABASHEANE STREET DROP OFF AND LOAD TURN LEFT INTO NHLAPO STREET DROP OFF AND LOAD TURN LEFT INTO NHLAPO STREET DROP OFF AND LOAD TURN LEFT INTO SHARPEVILLE VUKA TAXI RANK DROP OFF AND LOAD.


- 7.1.1.1 SHARPVILLE (VUKA TAXI RANK) (Origin), Vaal Technikon Taxi Rank (Vaal Triangle Technikon) (Destination) -GPSDMSVVTA1304(1001I01000X800050945)FROM SHARPEVILLE (VUKA TAXI RANK) LOAD TURN RIGHT INTO DUBULA DRIVE DROP OFF AND LOAD TURN LEFT INTO NHLAPO STREET DROP OFF AND LOAD TURN RIGHT INTO ZWANE STREET DROP OFF AND LOAD TURN LEFT INTO HULWANA STREET ALONG THE ROUTE DROP OFF AND LOAD TURN RIGHT INTO MAREKA STREET DROP OFF AND LOAD TURN RIGHT INTO RAMOKHOASE STREET ALONG THE ROUTE DROP OFF AND LOAD TURN RIGHT INTO SEEISO STREET ALONG THE ROUTE DROP OFF AND LOAD TURN LEFT INTO DUBULA DRIVE DROP OFF AND LOAD TURN RIGHT INTO ASCOT ROAD DROP OFF AND LOAD TURN RIGHT INTO BARRAGE ROAD (R42) DROP OFF AND LOAD TURN LEFT INTO ANDRIES POTGIETER STREET TURN RIGHT INTO COLONEL GORDON STREET TURN LEFT INTO VANDERBIJLPARK VAAL UNIVERSITY OF TECHNOLOGY TAXI RANK DROP-OFF AND LOAD RETURN BACK THE SAME ROUTE TO SHARPEVILLE VUKA TAXI RANK.
- 7.1.1.1 SHARPVILLE (VUKA TAXI RANK) (Origin), POWERVILLE TONY TAKE AWAYS TEMPORARY ALLOCATED TAXI RANK (Destination) - GPSDMSVVTA1307(10011010011700050954)FROM SHARPEVILLE VUKA TAXI RANK LOAD TURN LEFT INTO DUBULA DRIVE DROP OFF AND LOAD JOIN SEEISO STREET ALONG THE ROUTE DROP OFF AND LOAD PROCEED TO COLENSO STREET DROP OFF AND LOAD TURN LEFT INTO KELVIN STREET DROP OFF AND LOAD TURN RIGHT INTO ROSHERVILLE STREET DROP OFF AND LOAD UP TO POWERVILLE TONY TAKE AWAYS TEMPORARY ALLOCATED TAXI RANK DROP-OFF AND LOAD AND RETURN BACK THE SAME ROUTE TO SHARPEVILLE VUKA TAXI RANK.
- 7.1.1.1 POWERVILLE TONY TAKE AWAYS TEMPORARY ALLOCATED TAXI RANK (Origin), VEREENIGING TAXIDO JUCTION TAXI RANK (Destination) - GPSDMSVVTA1306A(1001I71001I300050956)FROM POWERVILLE TONY TAKE AWAYS TEMPORARY ALLOCATED TAXI RANK LOAD TURN LEFT INTO KARIBA STREET DROP OFF AND LOAD TURN RIGHT INTO VAN RIEBEECK STREET DROP OFF AND LOAD TURN LEFT INTO LEWIS STREET DROP OFF AND LOAD TURN LEFT INTO VOORTREKKER STREET DROP OFF AND LOAD TURN RIGHT INTO BEACONSFIELD AVENUE DROP OFF AND LOAD PROCEED TO VEREENIGING TAXIDO JUNCTION TAXI RANK DROP OFF AND LOAD RETURN BACK BY TURNING LEFT INTO UNION STREET TURN RIGHT INTO LEWIS STREET AND BACK THE SAME ROUTE TO POWERVILLE TONY TAKE AWAYS TEMPORARY ALLOCATED TAXI RANKH
- 7.1.1.1 Tshepiso Taxi Rank (Tshepiso) (Origin), POWERVILLE TONY TAKE AWAYS TEMPORARY ALLOCATED TAXI RANK (Destination) - GPSDMSVVTA1316(10001010011700051506)FROM TSHEPISO TEMPORARY ALLOCATED TAXI RANK LOAD TURN RIGHT INTO GORVEN MBEKI ROAD ALONG THE ROUTE DROP OFF AND LOAD TURN LEFT INTO MAREKA STREET ALONG THE ROUTE DROP OFF AND LOAD TURN RIGHT INTO BOY LOUW ROAD AT CORNER LAGER STREET AND BOY LOUW ROAD DROP OFF AND LOAD TURN LEFT INTO LAGER STREET TURN LEFT INTO COLENSO STREET DROP OFF AND LOAD TURN LEFT INTO KELVIN STREET DROP OFF AND LOAD TURN RIGHT INTO ROSHERVILLE STREET DROP OFF AND LOAD UP TO POWERVILLE TONY TAKE AWAYS TEMPORARY ALLOCATED TAXI RANK DROP-OFF AND LOAD AND RETURN BACK THE SAME ROUTE TO TSHEPISO TEMPORARY ALLOCATED TAXI RANK.
- 7.1.1.1 Tshepiso Taxi Rank (Tshepiso) (Origin), VEREENIGING TAXIDO JUCTION TAXI RANK (Destination) -GPSDMSVVTA1314(10001010011300051507)FROM TSHEPISO TEMPORARY ALLOCATED TAXI RANK LOAD TURN RIGHT INTO GORVEN MBEKI ROAD ALONG THE ROUTE DROP OFF AND LOAD TURN LEFT INTO MAREKA STREET ALONG THE ROUTE DROP OFF AND LOAD TURN RIGHT INTO BOY LOUW ROAD AT CORNER LAGER STREET AND BOY LOUW ROAD DROP OFF AND LOAD JOIN BEACONSFIELD AVENUE AT CORNER BEACONSFIELD AVENUE & VAN RIEBEECK DROP OFF AND LOAD ALONG BEACONSFIELD AVENUE DROP OFF AND LOAD AT CORNER BOTHA STREET & BEACONSFIELD DROP OFF AND LOAD LESLEY AVENUE & BEACONSFIELD DROP OFF AND LOAD VOORTREKKER STREET & BEACONSFIELD DROP OFF AND LOAD PROCEED TO TAXIDO JUNCTION TAXI RANK DROP OFF AND LOAD AND RETURN BACK BY TURNING RIGHT INTO SENATOR MARKS AVENUE TURN RIGHT INTO BOTHA STREET TURN LEFT INTO BEACONSFIELD AVENUE RETURN BACK THE SAME ROUTE TO TSHEPISO TEMPORARY ALLOCATED TAXI RANK.
- 7.1.1.1 Tshepiso Taxi Rank (Tshepiso) (Origin), VANDERBIJLPARK CIVIC CENTRE TAXI RANK (Destination) -GPSDMSVVTA1315(1000101001IT00051508)FROM TSHEPISO TEMPORARY ALLOCATED TAXI RANK LOAD TURN LEFT INTO GORVEN MBEKI ROAD ALONG THE ROUTE DROP OFF AND LOAD TURN RIGHT INTO ANDRIES

POTGIETER STREET ALONG THE ROUTE DROP OFF AND LOAD JOIN GAVENDISH STREET ALONG THE ROUTE DROP OFF AND LOAD TURN RIGHT INTO BOY LOUW STREET PROCEED TURN LEFT INTO MAREKA STREET ALONG THE ROUTE DROP OFF AND LOAD TURN LEFT INTO ANDRIES POTGIETER STREET TURN RIGHT INTO COLONEL GORDON STREET TURN LEFT INTO VAAL UNIVERSITY OF TECHNOLOGY TAXI RANK DROP-OFF AND LOAD TURN RIGHT INTO COLONEL GORDON STREET TURN LEFT INTO ANDRIES POTGIETER STREET TURN LEFT INTO PLAYFAIR BLVD / EDISON BLVD DROP OFF AND LOAD TURN RIGHT INTO LIVINGSTONE BLVD DROP OFF AND LOAD TURN LEFT INTO HANS STRIJDOM STREET DROP-OFF AND LOAD AT VANDERBIJLPARK CIVIC CENTRE TAXI RANK TURN LEFT INTO GENERAL SMUTS STREET PROCEED TO PLAYFAIR BLVD/EDISON BLVD AND BACK THE SAME ROUTE TO TSHEPISO TEMPORARY ALLOCATED TAXI RANK.

- 7.1.1.1 Tshepiso Taxi Rank (Tshepiso) (Origin), VEREENIGING TAXIDO JUCTION TAXI RANK (Destination) -GPSDMSVVTA1314A1(1000101011300051509)FROM TSHEPISO TEMPORARY ALLOCATED TAXI RANK LOAD TURN LEFT INTO GORVEN MBEKI ROAD ALONG THE ROUTE DROP OFF AND LOAD TURN RIGHT INTO ANDRIES POTGIETER STREET ALONG THE ROUTE DROP OFF AND LOAD JOIN GAVENDISH STREET DROP OFF AND LOAD TURN RIGHT INTO BOY LOUW ROAD AT CORNER LAGER STREET AND BOY LOUW ROAD DROP OFF AND LOAD JOIN BEACONSFIELD AVENUE AT CORNER BEACONSFIELD AVENUE & VAN RIEBEECK DROP OFF AND LOAD ALONG BEACONSFIELD AVENUE DROP OFF AND LOAD AT CORNER BOTHA STREET & BEACONSFIELD DROP OFF AND LOAD LESLEY AVENUE & BEACONSFIELD DROP OFF AND LOAD VOORTREKKER STREET & BEACONSFIELD DROP OFF AND LOAD PROCEED TO TAXIDO JUNCTION TAXI RANK DROP OFF AND LOAD AND RETURN BACK BY TURNING RIGHT INTO SENATOR MARKS AVENUE TURN RIGHT INTO BOTHA STREET TURN LEFT INTO BEACONSFIELD AVENUE RETURN BACK THE SAME ROUTE TO TSHEPISO TEMPORARY ALLOCATED TAXI RANK.
- 7.1.1.1 Tshepiso Taxi Rank (Tshepiso) (Origin), POWERVILLE TONY TAKE AWAYS TEMPORARY ALLOCATED TAXI RANK (Destination) - GPSDMSVVTA1316A1(10001010011700051510)FROM TSHEPISO TEMPORARY ALLOCATED TAXI RANK LOAD TURN LEFT INTO GORVEN MBEKI ROAD ALONG THE ROUTE DROP OFF AND LOAD TURN RIGHT INTO ANDRIES POTGIETER STREET ALONG THE ROUTE DROP OFF AND LOAD JOIN GAVENDISH STREET DROP OFF AND LOAD TURN RIGHT INTO BOY LOUW ROAD AT CORNER LAGER STREET AND BOY LOUW ROAD DROP OFF TURN RIGHT INTO LAGER STREET TURN LEFT INTO COLENSO STREET DROP OFF AND LOAD TURN LEFT INTO KELVIN STREET DROP OFF AND LOAD TURN RIGHT INTO ROSHERVILLE STREET DROP OFF AND LOAD UP TO POWERVILLE TONY TAKE AWAYS TEMPORARY ALLOCATED TAXI RANK DROP-OFF AND LOAD AND RETURN BACK THE SAME ROUTE TO TSHEPISO TEMPORARY ALLOCATED TAXI RANK.
- 7.1.1.1 VEREENIGING TAXIDO JUCTION TAXI RANK (Origin), VEREENIGING MAIN TAXI RANK (Destination) -GPSDMSVVTA1308(1001I31001GD00050959)FROM POWERVILLE TONY TAKE AWAYS TEMPORARY ALLOCATED TAXI RANK LOAD TURN LEFT INTO KARIBA STREET DROP OFF AND LOAD TURN RIGHT INTO VAN RIEBEECK STREET DROP OFF AND LOAD TURN RIGHT INTO LEWIS STREET DROP OFF AND LOAD TURN LEFT INTO VOORTREKKER STREET DROP OFF AND LOAD TURN RIGHT INTO BEACONSFIELD AVENUE DROP OFF AND LOAD PROCEED TO VEREENIGING TAXIDO JUNCTION TAXI RANK DROP OFF AND LOAD RETURN BACK BY TURNING LEFT INTO UNION STREET TURN RIGHT INTO LEWIS STREET AND BACK THE SAME ROUTE TO POWERVILLE TONY TAKE AWAYS TEMPORARY ALLOCATED TAXI RANKH
- 7.1.1.2 VEREENIGING TAXIDO JUCTION TAXI RANK (Origin), THREE RIVERS SQUARE TAXI RANK (Destination) -GPSDMSVVTA1311(1001I31001IQ00051503)FROM VEREENIGING TAXIDO JUNCTION TAXI RANK PLATFORM 45 & 46 LOAD TURN LEFT INTO UNION STREET TURN LEFT INTO VICTORIA STREET TURN LEFT INTO MARIO MILANI STREET DROP OFF AND LOAD PROCEED AND JOIN GENERAL HERTZOG STREET DROP OFF AND LOAD CORNER NILE & G.HERTZOG DROP OFF AND LOAD PROCEED TURN RIGHT INTO MARIBOU ROAD DROP OFF AND LOAD JOIN VILLIERS ROAD DROP OFF AND LOAD PROCEED AND TURN RIGHT INTO HEIDELBERG ROAD R54 ALONG THE ROUTE DROP OFF AND LOAD AT THE FOLLOWING FARMS: VELDENVLEI DROP OFF AND LOAD, GROENDENNE DROP OFF AND LOAD KOLFONTEIN DROP OFF AND LOAD RABERSDAL & GOEIEHOEK FARM DROP OFF AND LOAD, BLOEMENDAL DROP OFF AND LOAD, RUSOORD KRUGER DROP OFF AND LOAD & BALTON DROP OFF AND LOAD AND RETURN BACK THE SAME ROUTE TO THREE RIVERS SQUARE TAXI RANK DROP OFF AND LOAD BACK TO VEREENIGING TAXIDO JUNCTION TAXI RANK PLATFORM 45 & 46.
- 7.1.1.2 VEREENING TAXIDO JUNCTION TAXI RANK (PLATFORM 47, 48 & 49) (Origin), THREE RIVERS SQUARE TAXI RANK (Destination) - GPSDMSVVTA1310(1001I21001IQ00051501)FROM VEREENIGING TAXIDO JUNCTION TAXI RANK PLATFORM 45 & 46 LOAD TURN LEFT INTO UNION STREET TURN LEFT INTO VICTORIA STREET TURN LEFT INTO MARIO MILANI STREET DROP OFF AND LOAD PROCEED AND JOIN GENERAL HERTZOG STREET DROP OFF AND LOAD CORNER NILE & G.HERTZOG DROP OFF AND LOAD PROCEED TURN RIGHT INTO MARIBOU ROAD DROP OFF AND LOAD JOIN VILLIERS ROAD DROP OFF AND LOAD AT UITVLUGT PROCEED JOIN BALFOUR ROAD DROP OFF AND LOAD PROCEED TO BLESBOK SPRUIT DROP OFF AND LOAD, VLAKFONTEIN DROP OFF AND LOAD, PANVLEI DROP OFF AND LOAD & HARTEBEESFONTEIN DROP OFF AND LOAD RETURN BACK THE SAME ROUTE TO THREE RIVERS SQUARE TAXI RANK DROP OFF AND LOAD BACK TO VEREENIGING TAXIDO JUNCTION TAXI RANK PLATFORM 45 & 46.
- 7.1.1.2 SHARPVILLE (VUKA TAXI RANK) (Origin), RESIDENSIA TEMPORARY ALLOCATED TAXI RANK (Destination) -GPEMMSVVTA1313A1(1001I01001HT00051497)FROM SHARPEVILLE VUKA TAXI RANK LOAD TURN LEFT INTO

4

CONTINUES ON PAGE 386—PART 4



DUBULA DRIVE DROP OFF AND LOAD JOIN SEEISO STREET ALONG THE ROUTE DROP OFF AND LOAD TURN LEFT INTO RAMOKHOASE STREET JOIN GOVAN MBEKI ROAD DROP OFF AND LOAD TURN RIGHT INTO ANDRIES POTGIETER STREET TURN LEFT INTO R28 PROCEED AND TURN RIGHT INTO FRIKKIE MEYER BLVD. EXTENSION JOIN MOSHOESHOE STREET DROP OFF AND LOAD ALONG THE ROAD TURN RIGHT INTO ADAMS ROAD ALONG THE ROUTE DROP OFF AND LOAD TURN RIGHT INTO UNION ROAD DROP OFF AND LOAD UNTIL TO RESIDENSIA TEMPORARY ALLOCATED TAXI RANK AND BACK THE SAME ROUTE TO SHARPEVILLE VUKA TAXI RANK.

- 7.1.1.2 SHARPVILLE (VUKA TAXI RANK) (Origin), RESIDENSIA TEMPORARY ALLOCATED TAXI RANK (Destination) -GPEMMSVVTA1313(1001I01001HT00051496)FROM SHARPEVILLE VUKA TAXI RANK LOAD TURN LEFT INTO DUBULA DRIVE DROP OFF AND LOAD JOIN SEEISO STREET ALONG THE ROUTE DROP OFF AND LOAD TURN LEFT INTO RAMOKHOASE STREET JOIN GOVAN MBEKI ROAD DROP OFF AND LOAD TURN RIGHT INTO ANDRIES POTGIETER STREET TURN LEFT INTO R28 PROCEED AND TURN RIGHT INTO FRIKKIE MEYER BLVD. EXTENSION JOIN MOSHOESHOE STREET DROP OFF AND LOAD ALONG THE ROUTE TURN LEFT INTO ZONE 14 SHOPPING COMPLEX ALONG THE ROUTE DROP OFF AND LOAD TURN RIGHT AND TURN LEFT INTO ZONE 13 PROCEED STRAIGHT AND TURN RIGHT INTO LEROTHODI STREET PROCEED AND TURN LEFT INTO MOSHOESHOE ROAD PROCEED AND TURN RIGHT INTO WESSELS MOTA STREET PROCEED STRAIGHT AND TURN LEFT INTO VILAKAZI STREET ALONG THE ROUTE DROP OFF AND LOAD AND TURN RIGHT INTO VAN DER MERWE STREET PROCEED AND TURN LEFT INTO SEBE STREET INTO RESIDENSIA TEMPORARY ALLOCATED TAXI RANK AND BACK THE SAME ROUTE TO SHARPEVILLE VUKA TAXI RANK.
- 7.1.1.2 SHARPVILLE (VUKA TAXI RANK) (Origin), RESIDENSIA TEMPORARY ALLOCATED TAXI RANK (Destination) -GPEMMSVVTA1313A2(1001101001HT00051494)FROM SHARPEVILLE (VUKA TAXI RANK) LOAD TURN LEFT INTO DUBULA DRIVE DROP OFF AND LOAD JOIN SEEISO STREET ALONG THE ROUTE DROP OFF AND LOAD TURN LEFT INTO RAMOKHOASE STREET JOIN GOVAN MBEKI ROAD DROP OFF AND LOAD TURN RIGHT INTO ANDRIES POTGIETER STREET TURN LEFT INTO R28 PROCEED AND TURN RIGHT INTO FRIKKIE MEYER BLVD. EXTENSION JOIN MOSHOESHOE STREET DROP OFF AND LOAD ALONG THE ROUTE TURN RIGHT INTO HOUTKOP ROAD AND LEFT INTO LEBOHANG MAHATA STREET ALONG THE ROUTE TURN RIGHT INTO POINTS KWAGGASTROOM STATION DROP OFF AND LOAD, EATONSIDE STATION DROP OFF AND LOAD AND JOIN EASTERN BYPASS AT RESIDENSIA STATION DROP OFF AND LOAD ANS JOIN SEBE STREET INTO RESIDENSIA TEMPORARY ALLOCATED TAXI RANK AND BACK THE SAME ROUTE TO SHARPEVILLE VUKA TAXI RANK.
- 7.1.1.2 SHARPVILLE (VUKA TAXI RANK) (Origin), BOPHELONG SUPERMAKERT TEMPORARY ALLOCATED TAXI RANK (Destination) - GPSDMSVVTA1312(1001I01001J000051495)FROM SHARPEVILLE VUKA TAXI RANK LOAD TURN LEFT INTO DUBULA DRIVE ALONG THE ROUTE DROP OFF AND LOAD JOIN SEEISO ALONG THE ROUTE DROP OFF AND LOAD TURN LEFT INTO RAMOKHOASE JOIN GORVEN MBEKI DRIVE ALONG THE ROUTE DROP OFF AND LOAD TURN LEFT INTO ANDRIES POTGIETER STREET AND TURN RIGHT INTO DELFOS STREET PROCEED STRAIGHT ALONG THE ROUTE DROP OFF AND LOAD TURN LEFT INTO NELSON MANDELA DRIVE TURN LEFT INTO CURRIE STREET INTO BOPHELONG SUPERMARKET TEMPORARY ALLOCATED TAXI RANK DROP OFF AND LOAD RETURN AND RETURN BACK THE SAME ROUTE TO SHARPEVILLE VUKA TAXI RANK.

- 1) AOGPGP0116893 2) D.T XABA 3703065269082 9
- New OL 4) not available

6)

- 7.1.) Proposed List of Routes
- 7.1.1.) Minibus taxi-type service

3) S.96 SHARPVILLE, PO SHARPVILLE, SHARPVILLE, 1928 Sharpeville Vereeniging Vanderbijlpark Taxi Association 5) 1 x 15 (Seating)

- Gazette Number: GPGWR147 (15 Jun 2015)
- 7.1.1.1. SHARPVILLE (VUKA TAXI RANK) (Origin), VANDERBIJLPARK CIVIC CENTRE TAXI RANK (Destination) -GPSDMSVVTA1301(1001I01001IT00050940)FROM SHARPEVILLE (VUKA TAXI RANK) LOAD TURN RÍGHT INTO DUBULA DRIVE DROP OFF AND LOAD TURN LEFT INTO NHLAPO STREET DROP OFF AND LOAD TURN RIGHT INTO ZWANE STREET DROP OFF AND LOAD TURN LEFT INTO HULWANA STREET ALONG THE ROUTE DROP OFF AND LOAD TURN RIGHT INTO MAREKA STREET DROP OFF AND LOAD TURN RIGHT INTO RAMOKHOASE STREET ALONG THE ROUTE DROP OFF AND LOAD TURN RIGHT INTO SEEISO STREET ALONG THE ROUTE DROP OFF AND LOAD TURN LEFT INTO DUBULA DRIVE DROP OFF AND LOAD TURN RIGHT INTO ASCOT ROAD DROP OFF AND LOAD TURN RIGHT INTO BARRAGE ROAD (R42) DROP OFF AND LOAD TURN LEFT INTO ANDRIES POTGIETER STREET TURN RIGHT INTO COLONEL GORDON STREET TURN LEFT INTO VAAL UNIVERSITY OF TECHNOLOGY TAXI RANK DROP-OFF AND LOAD TURN RIGHT INTO COLONEL GORDON STREET TURN LEFT INTO ANDRIES POTGIETER STREET TURN LEFT INTO PLAYFAIR BLVD / EDISON BLVD DROP OFF AND LOAD TURN RIGHT INTO LIVINGSTONE BLVD DROP OFF AND LOAD TURN LEFT INTO HANS STRIJDOM STREET DROP-OFF AND LOAD AT VANDERBIJLPARK CIVIC CENTRE TAXI RANK TURN LEFT INTO GENERAL SMUTS STREET PROCEED TO PLAYFAIR BLVD/EDISON BLVD AND BACK THE SAME ROUTE TO SHARPEVILLE VUKA TAXI RANK.
- 7.1.1.2. SHARPVILLE (VUKA TAXI RANK) (Origin), VANDERBIJLPARK CIVIC CENTRE TAXI RANK (Destination) -GPSDMSVVTÅ1301A(1001I01001IT00050941)FROM SHARPEVILLE (VUKA TAXI RANK) LOAD TURN RIGHT INTO DUBULA DRIVE DROP OFF AND LOAD TURN LEFT INTO NHLAPO STREET DROP OFF AND LOAD TURN RIGHT INTO ZWANE STREET DROP OFF AND LOAD TURN LEFT INTO HULWANA STREET ALONG THE ROUTE DROP OFF AND LOAD TURN RIGHT INTO MAREKA STREET DROP OFF AND LOAD TURN RIGHT INTO RAMOKHOASE STREET ALONG THE ROUTE DROP OFF AND LOAD TURN RIGHT INTO SEEISO STREET ALONG THE ROUTE DROP OFF AND LOAD TURN LEFT INTO DUBULA DRIVE DROP OFF AND LOAD TURN RIGHT INTO ASCOT ROAD DROP OFF AND LOAD AT PICK 'N PAY PROCEED TO ASCOT ROAD TURN RIGHT INTO HENDRIK VAN ECK DROP OFF AND LOAD AT NORTH WEST UNIVERSITY VAAL CAMPUS PROCEED ON HENDRIK VAN ECK BLVD. TURN RIGHT INTO FRIKKIE MEYER BLVD DROP OFF AND LOAD TURN LEFT INTO ROSSINI BLVD CORNER ROSSINI & R42 DROP OFF AND LOAD TURN RIGHT INTO BARRAGE ROAD (R42) TURN LEFT INTO FRIKKIE MEYER BLVD DROP OFF AND LOAD TURN RIGHT INTO JAN VAN RIEBEECK BLVD.TURN LEFT INTO D.F. MALAN STREET DROP OFF AND LOAD TURN RIGHT INTO KLASIE HAVENGA STREET TURN RIGHT INTO HANS STRIJDOM STREET DROP-OFF AND LOAD AT VANDERBIJLPARK CIVIC CENTRE TAXI RANK AND RETURN BACK THE SAME ROUTE TO SHARPEVILLE VUKA TAXI RANK.
- 7.1.1.3. SHARPVILLE (VUKA TAXI RANK) (Origin), Arcon Park Taxi Rank (Arcon Park (Lee & Arum) (3) 14h00) (Destination) -GPSDMSVVTA1302(10011010002H00050942)FROM SHARPEVILLE VUKA TAXI RANK LOAD TURN LEFT INTO DUBULA DRIVE JOIN SEEISO STREET ALONG THE ROUTE DROP OFF AND LOAD JOIN LAGER STREET TURN RIGHT INTO BOY-LOUW ROAD TURN LEFT INTO R59 PROCEED TO OFF-RAMP ON TO VAN RIEBEECK ROAD TURN RIGHT INTO VAN RIEBEECK STREET PROCEED AND JOIN LEEUKUIL TURN LEFT INTO CASSINO STREET DROP OFF AND LOAD AT KOPANONG HOSPITAL U-TURN AND RETURN BACK TO LEEUKUIL CROSS R82 JOHANNESBURG ROAD AND JOIN RING ROAD TURN LEFT INTO ARCON PARK CHERCKERS TEMPORARY ALLOCATED TAXI RANK DROP OFF AND LOAD AND RETURN BACK THE SAME ROUTE TO SHARPEVILLE VUKA TAXI RANK.
- 7.1.1.4. SHARPVILLE (VUKA TAXI RANK) (Origin), Arcon Park Taxi Rank (Arcon Park (Lee & Arum) (3) 14h00) (Destination) -GPSDMSVVTÀ1302A(1001I010002H00050943)FROM SHARPEVILLE VUKA TAXI RANK LOAD TURN LEFT INTO DUBULA DRIVE JOIN SEEISO STREET ALONG THE ROUTE DROP OFF AND LOAD JOIN LAGER STREET TURN RIGHT INTO BOY-LOUW ROAD AT GENERAL SMUTS HIGH SCHOOL DROP OFF AND LOAD TURN LEFT INTO VAN RIEBEECK ALONG THE ROUTE DROP OFF AND LOAD TURN LEFT INTO GENERAL SMUTS ROAD ALONG THE ROUTE DROP OFF AND LOAD TURN LEFT INTO EISENHOWER STREET DROP OFF AND LOAD U-TURN JOIN SPRINGBOK STREET INTO SENATOR ROOD AVENUE DROP OFF AND JOIN CASSIONO STREET AT KOPANONG HOSPITAL DROP OFF AND LOAD PROCEED AND TURN RIGHT INTO LEEUKUIL CROSS R82 JOHANNESBURG ROAD AND JOIN RING ROAD TURN LEFT INTO ARCON PARK CHERCKERS TEMPORARY ALLOCATED TAXI RANK DROP OFF PROCEED TO LEE AVENUE DROP OFF AND LOAD RIGHT INTO ZEA ROAD AND PROCEED TO DAVE NURSE DROP OFF AND LOAD TURN LEFT TO HERBY TAILOR STREET TURN LEFT INTO BENNIE OSLER BACK TO CHERCKERS TEMPORARY ALLOCATED TAXI RANK LOAD AND RETURN BACK THE SAME ROUTE TO SHARPEVILLE VUKA TAXI RANK.
- 7.1.1.5. SHARPVILLE (VUKA TAXI RANK) (Origin), STEEL (Steelpark) (Destination) -

GPSDMSVVTA1303(100110100100050944)FROM SHARPEVILLE VUKA TAXI RANK LOAD TURN LEFT INTO DUBULA DRIVE JOIN SEEISO STREET ALONG THE ROUTE DROP OFF AND LOAD JOIN LAGER STREET TURN RIGHT INTO BOY-LOUW ROAD AT GENERAL SMUTS HIGH SCHOOL DROP OFF AND LOAD TURN LEFT INTO VAN RIEBEECK ALONG THE ROUTE DROP OFF AND LOAD TURN RIGHT AT GENERAL SMUTS STREET ALONG THE ROUTE DROP OFF AND LOAD CROSS R82 JOHANNESBURG ROAD AND JOIN SCHONLAND STREET DROP OFF AND LOAD PROCEED DROP OFF AND LOAD ALONG THE ROUTE TURN LEFT INTO FARRADAY STREET DROP OFF AND LOAD TURN RIGHT INTO R82 JOHANNESBURG ROAD AND TURN RIGHT INTO LEEUWENHOEK AND TURN LEFT INTO BESSEMER STREET ALONG THE ROUTE DROP OFF AND LOAD RETURN BACK THE SAME ROUTE TO R82 JOHANNESBURG ROAD TURN RIGHT PROCEED STRAIGHT TURN RIGHT INTO HOUTKOP WEG ALONG THE ROUTE DROP OFF AND LOAD AND TURN RIGHT INTO STEEL ROAD ALONG THE ROUTE DROP OFF AND LOAD UP UNTIL USCOR TEMPORARY ALLOCATED TAXI RANK RETURN BACK THE SAME ROUTE SHARPEVILLE VUKA TAXI RANK.

- 7.1.1.6. SHARPVILLE (VUKA TAXI RANK) (Origin), Vaal Technikon Taxi Rank (Vaal Triangle Technikon) (Destination) -GPSDMSVVTA1304(1001101000X800050945)FROM SHARPEVILLE (VUKA TAXI RANK) LOAD TURN RIGHT INTO DUBULA DRIVE DROP OFF AND LOAD TURN LEFT INTO NHLAPO STREET DROP OFF AND LOAD TURN RIGHT INTO ZWANE STREET DROP OFF AND LOAD TURN LEFT INTO HULWANA STREET ALONG THE ROUTE DROP OFF AND LOAD TURN RIGHT INTO MAREKA STREET DROP OFF AND LOAD TURN RIGHT INTO RAMOKHOASE STREET ALONG THE ROUTE DROP OFF AND LOAD TURN RIGHT INTO SEEISO STREET ALONG THE ROUTE DROP OFF AND LOAD TURN LEFT INTO DUBULA DRIVE DROP OFF AND LOAD TURN RIGHT INTO ASCOT ROAD DROP OFF AND LOAD TURN RIGHT INTO BARRAGE ROAD (R42) DROP OFF AND LOAD TURN LEFT INTO ANDRIES POTGIETER STREET TURN RIGHT INTO COLONEL GORDON STREET TURN LEFT INTO VANDERBIJLPARK VAAL UNIVERSITY OF TECHNOLOGY TAXI RANK DROP-OFF AND LOAD RETURN BACK THE SAME ROUTE TO SHARPEVILLE VUKA TAXI RANK.
- 7.1.1.7. SHARPVILLE (VUKA TAXI RANK) (Origin), VEREENIGING TAXIDO JUCTION TAXI RANK (Destination) -GPSDMSVVTA1305(10011010011300050949)FROM SHARPEVILLE (VUKA TAXI RANK) LOAD TURN RIGHT INTO DUBULA DRIVE ALONG THE ROUTE DROP OFF AND LOAD TURN LEFT INTO NHLAPO STREET DROP OFF AND LOAD TURN LEFT INTO ZWANE STREET DROP OFF AND LOAD TURN RIGHT PASS CLINIC, POLICE STATION, POST OFFICE, PRECINCT, SHOPPING CENTRE AND LIBRARY DROP OFF AND LOAD TURN RIGHT INTO SEEISO STREET ALONG THE ROUTE DROP OFF AND LOAD TURN LEFT INTO LAGER STREET TURN RIGHT INTO BO LOUW ROAD PROCEED, AT CORNER BEACONSFIELD AVENUE & VAN RIEBEECK DROP OFF AND LOAD ALONG BEACONSFIELD AVENUE DROP OFF AND LOAD AT CORNER BOTHA STREET & LESLEY AVENUE VOORTREKKER STREET PROCEED TO TAXIDO JUNCTION TAXI RANK DROP OFF AND LOAD AND RETURN BACK BY TURNING RIGHT INTO SENATOR MARKS AVENUE TURN RIGHT INTO BOTHA STREET TURN LEFT INTO BEACONSFIELD AVENUE RETURN BACK THE SAME ROUTE UPTO SEEISO STREET TURN RIGHT INTO SETLHATLHOLE STREET DROP OFF AND LOAD TURN RIGHT INTO MHLAPO STREET DROP OFF AND LOAD TURN LEFT INTO HULWANA STREET DROP OFF AND LOAD TURN LEFT INTO NHLAPO STREET DROP OFF AND LOAD TURN RIGHT INTO DUBULA DRIVE DROP OFF AND LOAD AND TURN LEFT INTO SHARPEVILLE VUKA TAXI RANK DROP OFF AND LOAD.
- 7.1.1.8. SHARPVILLE (VUKA TAXI RANK) (Origin), VEREENIGING TAXIDO JUCTION TAXI RANK (Destination) -GPSDMSVVTA1305A(1001I01001I300050951)FROM SHARPEVILLE STADIUM TEMPORARY ALLOCATED TAXI RANK LOAD JOIN MAREKA STREET DROP OFF AND LOAD TURN RIGHT INTO RAMOKHOASE STREET ALONG THE ROUTE DROP OFF AND LOAD TURN LEFT INTO SEEISO STREET DROP OFF AND LOAD TURN LEFT INTO LAGER STREET TURN RIGHT INTO BOY LOUW ROAD PROCEED, AT CORNER BEACONSFIELD AVENUE & VAN RIEBEECK DROP OFF AND LOAD ALONG BEACONSFIELD AVENUE DROP OFF AND LOAD AT CORNER BOTHA STREET & LESLEY AVENUE VOORTREKKER STREET PROCEED TO TAXIDO JUNCTION TAXI RANK DROP OFF AND LOAD AND RETURN BACK BY TURNING RIGHT INTO SENATOR MARKS AVENUE TURN RIGHT INTO BOTHA STREET TURN LEFT INTO BEACONSFIELD AVENUE RETURN BACK THE SAME ROUTE UPTO SHARPEVILLE STADIUM TEMPORARY ALLOCATED TAXI RANK.
- 7.1.1.9. SHARPVILLE (VUKA TAXI RANK) (Origin), VEREENIGING TAXIDO JUCTION TAXI RANK (Destination) -GPSDMSVVTA1305A1(1001I01001I300050952)FROM SHARPEVILLE (VUKA TAXI RANK) LOAD TURN LEFT INTO DUBULA DRIVE DROP OFF AND LOAD JOIN SEEISO STREET ALONG THE ROUTE DROP OFF AND LOAD TURN LEFT INTO LAGER STREET TURN RIGHT INTO BOY LOUW ROAD PROCEED, AT CORNER BEACONSFIELD AVENUE & VAN RIEBEECK DROP OFF AND LOAD ALONG BEACONSFIELD AVENUE DROP OFF AND LOAD AT CORNER BOTHA STREET & LESLEY AVENUE VOORTREKKER STREET PROCEED TO TAXIDO JUNCTION TAXI RANK DROP OFF AND LOAD AND RETURN BACK BY TURNING RIGHT INTO SENATOR MARKS AVENUE TURN RIGHT INTO BOTHA STREET TURN LEFT INTO BEACONSFIELD AVENUE RETURN BACK THE SAME ROUTE UPTO SHARPEVILLE VUKA TAXI RANK.
- 7.1.1.1 VEREENIGING TAXIDO JUCTION TAXI RANK (Origin), THREE RIVERS SQUARE TAXI RANK (Destination) -GPSDMSVVTA1306(1001I31001IQ00050953)FROM VEREENIGING TAXIDO JUNCTION TAXI RANK LOAD TURN LEFT INTO UNION STREET TURN LEFT INTO VICTORIA STREET TURN LEFT INTO MARIO MILANI STREET DROP

OFF AND LOAD PROCEED AND JOIN GENERAL HERTZOG STREET DROP OFF AND LOAD CORNER NILE & G.HERTZOG DROP OFF AND LOAD PROCEED TURN RIGHT INTO HAWTHORN DRIVE DROP OFF AND LOAD PROCEED AND TURN LEFT INTO FLAMINGO ROAD DROP OFF AND LOAD AT CORNER FLAMINGO ROAD & MARIBOU ROAD DROP OFF AND LOAD TURN LEFT INTO MARIBOU ROAD AT FOURWAYS SPAR DROP OFF AND LOAD TURN RIGHT INTO BLACK WOOD STREET ALONG THE ROUTE DROP OFF AND LOAD TURN RIGHT INTO HEFT INTO BROCKETT STREET DROP OFF AND LOAD TURN LEFT INTO BROCKETT STREET DROP OFF AND LOAD TURN LEFT INTO STREET DROP OFF AND LOAD TURN LEFT INTO BROCKETT STREET DROP OFF AND LOAD TURN LEFT INTO STREET DROP OFF AND LOAD TURN LEFT INTO STREET DROP OFF AND LOAD TURN LEFT INTO THREE RIVERS SQUARE TAXI AND RETURN BACK THE SAME ROUTE TO VEREENIGING TAXIDO JUNCTION TAXI RANK PLATFORM 45 & 46.

- 7.1.1.1 SHARPVILLE (VUKA TAXI RANK) (Origin), POWERVILLE TONY TAKE AWAYS TEMPORARY ALLOCATED TAXI RANK (Destination) - GPSDMSVVTA1307(1001I01001I700050954)FROM SHARPEVILLE VUKA TAXI RANK LOAD TURN LEFT INTO DUBULA DRIVE DROP OFF AND LOAD JOIN SEEISO STREET ALONG THE ROUTE DROP OFF AND LOAD PROCEED TO COLENSO STREET DROP OFF AND LOAD TURN LEFT INTO KELVIN STREET DROP OFF AND LOAD TURN RIGHT INTO ROSHERVILLE STREET DROP OFF AND LOAD UP TO POWERVILLE TONY TAKE AWAYS TEMPORARY ALLOCATED TAXI RANK DROP-OFF AND LOAD AND RETURN BACK THE SAME ROUTE TO SHARPEVILLE VUKA TAXI RANK.
- 7.1.1.1 POWERVILLE TONY TAKE AWAYS TEMPORARY ALLOCATED TAXI RANK (Origin), VEREENIGING TAXIDO JUCTION TAXI RANK (Destination) - GPSDMSVVTA1306A(10011710011300050956)FROM POWERVILLE TONY TAKE AWAYS TEMPORARY ALLOCATED TAXI RANK LOAD TURN LEFT INTO KARIBA STREET DROP OFF AND LOAD TURN RIGHT INTO VAN RIEBEECK STREET DROP OFF AND LOAD TURN LEFT INTO LEWIS STREET DROP OFF AND LOAD TURN LEFT INTO VOORTREKKER STREET DROP OFF AND LOAD TURN RIGHT INTO BEACONSFIELD AVENUE DROP OFF AND LOAD PROCEED TO VEREENIGING TAXIDO JUNCTION TAXI RANK DROP OFF AND LOAD RETURN BACK BY TURNING LEFT INTO UNION STREET TURN RIGHT INTO LEWIS STREET AND BACK THE SAME ROUTE TO POWERVILLE TONY TAKE AWAYS TEMPORARY ALLOCATED TAXI RANKH
- 7.1.1.1 VEREENIGING TAXIDO JUCTION TAXI RANK (Origin), VEREENIGING MAIN TAXI RANK (Destination) -GPSDMSVVTA1308(1001I31001GD00050959)FROM POWERVILLE TONY TAKE AWAYS TEMPORARY ALLOCATED TAXI RANK LOAD TURN LEFT INTO KARIBA STREET DROP OFF AND LOAD TURN RIGHT INTO VAN RIEBEECK STREET DROP OFF AND LOAD TURN RIGHT INTO LEWIS STREET DROP OFF AND LOAD TURN LEFT INTO VOORTREKKER STREET DROP OFF AND LOAD TURN RIGHT INTO BEACONSFIELD AVENUE DROP OFF AND LOAD PROCEED TO VEREENIGING TAXIDO JUNCTION TAXI RANK DROP OFF AND LOAD RETURN BACK BY TURNING LEFT INTO UNION STREET TURN RIGHT INTO LEWIS STREET AND BACK THE SAME ROUTE TO POWERVILLE TONY TAKE AWAYS TEMPORARY ALLOCATED TAXI RANKH
- 7.1.1.1 VEREENIGING TAXIDO JUCTION TAXI RANK (Origin), THREE RIVERS SQUARE TAXI RANK (Destination) -GPSDMSVVTA1309(1001I31001I000050961)FROM VEREENIGING TAXIDO JUNCTION TAXI RANK PLATFORM 45 & 46 LOAD TURN LEFT INTO UNION STREET TURN LEFT INTO VICTORIA STREET TURN LEFT INTO MARIO MILANI STREET DROP OFF AND LOAD PROCEED AND JOIN GENERAL HERTZOG STREET DROP OFF AND LOAD CORNER NILE & G.HERTZOG DROP OFF AND LOAD PROCEED TURN RIGHT INTO MARIBOU ROAD DROP OFF AND LOAD JOIN VILLIERS ROAD DROP OFF AND LOAD PROCEED AND TURN RIGHT INTO HEIDELBERG ROAD R54 ALONG THE ROUTE DROP OFF AND LOAD AT THE FOLLOWING FARMS: VELDENVLEI DROP OFF AND LOAD, GROENDENNE DROP OFF AND LOAD KOLFONTEIN DROP OFF AND LOAD RABERSDAL & GOEIEHOEK FARM DROP OFF AND LOAD, BLOEMENDAL DROP OFF AND LOAD, RUSOORD KRUGER DROP OFF AND LOAD & BALTON DROP OFF AND LOAD AND RETURN BACK THE SAME ROUTE TO THREE RIVERS SQUARE TAXI RANK DROP OFF AND LOAD BACK TO VEREENIGING TAXIDO JUNCTION TAXI RANK PLATFORM 45 & 46.
- 7.1.1.1 SHARPVILLE (VUKA TAXI RANK) (Origin), RESIDENSIA TEMPORARY ALLOCATED TAXI RANK (Destination) -GPEMMSVVTA1313A2(1001101001HT00051494)FROM SHARPEVILLE (VUKA TAXI RANK) LOAD TURN LEFT INTO DUBULA DRIVE DROP OFF AND LOAD JOIN SEEISO STREET ALONG THE ROUTE DROP OFF AND LOAD TURN LEFT INTO RAMOKHOASE STREET JOIN GOVAN MBEKI ROAD DROP OFF AND LOAD TURN RIGHT INTO ANDRIES POTGIETER STREET TURN LEFT INTO R28 PROCEED AND TURN RIGHT INTO FRIKKIE MEYER BLVD. EXTENSION JOIN MOSHOESHOE STREET DOPO OFF AND LOAD ALONG THE ROUTE TURN RIGHT INTO HOUTKOP ROAD AND LEFT INTO LEBOHANG MAHATA STREET ALONG THE ROUTE AT THE FOLLOWING POINTS KWAGGASTROOM STATION DROP OFF AND LOAD, EATONSIDE STATION DROP OFF AND LOAD AND JOIN EASTERN BYPASS AT RESIDENSIA STATION DROP OFF AND LOAD ANS JOIN SEBE STREET INTO RESIDENSIA TEMPORARY ALLOCATED TAXI RANK AND BACK THE SAME ROUTE TO SHARPEVILLE VUKA TAXI RANK
- 7.1.1.1 SHARPVILLE (VUKA TAXI RANK) (Origin), BOPHELONG SUPERMAKERT TEMPORARY ALLOCATED TAXI RANK (Destination) GPSDMSVVTA1312(1001I01001J000051495)FROM SHARPEVILLE VUKA TAXI RANK LOAD TURN

LEFT INTO DUBULA DRIVE ALONG THE ROUTE DROP OFF AND LOAD JOIN SEEISO ALONG THE ROUTE DROP OFF AND LOAD TURN LEFT INTO RAMOKHOASE JOIN GORVEN MBEKI DRIVE ALONG THE ROUTE DROP OFF AND LOAD TURN LEFT INTO ANDRIES POTGIETER STREET AND TURN RIGHT INTO DELFOS STREET PROCEED STRAIGHT ALONG THE ROUTE DROP OFF AND LOAD TURN LEFT INTO NELSON MANDELA DRIVE TURN LEFT INTO CURRIE STREET INTO BOPHELONG SUPERMARKET TEMPORARY ALLOCATED TAXI RANK DROP OFF AND LOAD RETURN AND RETURN BACK THE SAME ROUTE TO SHARPEVILLE VUKA TAXI RANK.

- 7.1.1.1 SHARPVILLE (VUKA TAXI RANK) (Origin), RESIDENSIA TEMPORARY ALLOCATED TAXI RANK (Destination) -GPEMMSVVTA1313(1001I01001HT00051496)FROM SHARPEVILLE VUKA TAXI RANK LOAD TURN LEFT INTO DUBULA DRIVE DROP OFF AND LOAD JOIN SEEISO STREET ALONG THE ROUTE DROP OFF AND LOAD TURN LEFT INTO RAMOKHOASE STREET JOIN GOVAN MBEKI ROAD DROP OFF AND LOAD TURN RIGHT INTO ANDRIES POTGIETER STREET TURN LEFT INTO R28 PROCEED AND TURN RIGHT INTO FRIKKIE MEYER BLVD. EXTENSION JOIN MOSHOESHOE STREET DROP OFF AND LOAD ALONG THE ROUTE TURN LEFT INTO ZONE 14 SHOPPING COMPLEX ALONG THE ROUTE DROP OFF AND LOAD TURN RIGHT AND TURN LEFT INTO ZONE 13 PROCEED STRAIGHT AND TURN RIGHT INTO LEROTHODI STREET PROCEED AND TURN LEFT INTO MOSHOESHOE ROAD PROCEED AND TURN RIGHT INTO WESSELS MOTA STREET PROCEED STRAIGHT AND TURN LEFT INTO VILAKAZI STREET ALONG THE ROUTE DROP OFF AND LOAD AND TURN RIGHT INTO VAN DER MERWE STREET PROCEED AND TURN LEFT INTO SEBE STREET INTO RESIDENSIA TEMPORARY ALLOCATED TAXI RANK AND BACK THE SAME ROUTE TO SHARPEVILLE VUKA TAXI RANK.
- 7.1.1.1 SHARPVILLE (VUKA TAXI RANK) (Origin), RESIDENSIA TEMPORARY ALLOCATED TAXI RANK (Destination) -GPEMMSVVTA1313A1(1001I01001HT00051497)FROM SHARPEVILLE VUKA TAXI RANK LOAD TURN LEFT INTO DUBULA DRIVE DROP OFF AND LOAD JOIN SEEISO STREET ALONG THE ROUTE DROP OFF AND LOAD TURN LEFT INTO RAMOKHOASE STREET JOIN GOVAN MBEKI ROAD DROP OFF AND LOAD TURN RIGHT INTO ANDRIES POTGIETER STREET TURN LEFT INTO R28 PROCEED AND TURN RIGHT INTO FRIKKIE MEYER BLVD. EXTENSION JOIN MOSHOESHOE STREET DROP OFF AND LOAD ALONG THE ROAD TURN RIGHT INTO ADAMS ROAD ALONG THE ROUTE DROP OFF AND LOAD TURN RIGHT INTO UNION ROAD DROP OFF AND LOAD UNTIL TO RESIDENSIA TEMPORARY ALLOCATED TAXI RANK AND BACK THE SAME ROUTE TO SHARPEVILLE VUKA TAXI RANK.
- 7.1.1.1 VEREENING TAXIDO JUNCTION TAXI RANK (PLATFORM 47, 48 & 49) (Origin), THREE RIVERS SQUARE TAXI RANK (Destination) - GPSDMSVVTA1310(1001I21001IQ00051501)FROM VEREENIGING TAXIDO JUNCTION TAXI RANK PLATFORM 45 & 46 LOAD TURN LEFT INTO UNION STREET TURN LEFT INTO VICTORIA STREET TURN LEFT INTO MARIO MILANI STREET DROP OFF AND LOAD PROCEED AND JOIN GENERAL HERTZOG STREET DROP OFF AND LOAD CORNER NILE & G.HERTZOG DROP OFF AND LOAD PROCEED TURN RIGHT INTO MARIBOU ROAD DROP OFF AND LOAD JOIN VILLIERS ROAD DROP OFF AND LOAD AT UITVLUGT PROCEED JOIN BALFOUR ROAD DROP OFF AND LOAD PROCEED TO BLESBOK SPRUIT DROP OFF AND LOAD, VLAKFONTEIN DROP OFF AND LOAD, PANVLEI DROP OFF AND LOAD & HARTEBEESFONTEIN DROP OFF AND LOAD RETURN BACK THE SAME ROUTE TO THREE RIVERS SQUARE TAXI RANK DROP OFF AND LOAD BACK TO VEREENIGING TAXIDO JUNCTION TAXI RANK PLATFORM 45 & 46.
- 7.1.1.2 VEREENIGING TAXIDO JUCTION TAXI RANK (Origin), THREE RIVERS SQUARE TAXI RANK (Destination) -GPSDMSVVTA1311(1001I31001IQ00051503)FROM VEREENIGING TAXIDO JUNCTION TAXI RANK PLATFORM 45 & 46 LOAD TURN LEFT INTO UNION STREET TURN LEFT INTO VICTORIA STREET TURN LEFT INTO MARIO MILANI STREET DROP OFF AND LOAD PROCEED AND JOIN GENERAL HERTZOG STREET DROP OFF AND LOAD CORNER NILE & G.HERTZOG DROP OFF AND LOAD PROCEED TURN RIGHT INTO MARIBOU ROAD DROP OFF AND LOAD JOIN VILLIERS ROAD DROP OFF AND LOAD PROCEED AND TURN RIGHT INTO HEIDELBERG ROAD R54 ALONG THE ROUTE DROP OFF AND LOAD AT THE FOLLOWING FARMS: VELDENVLEI DROP OFF AND LOAD, GROENDENNE DROP OFF AND LOAD KOLFONTEIN DROP OFF AND LOAD RABERSDAL & GOEIEHOEK FARM DROP OFF AND LOAD, BLOEMENDAL DROP OFF AND LOAD, RUSOORD KRUGER DROP OFF AND LOAD & BALTON DROP OFF AND LOAD AND RETURN BACK THE SAME ROUTE TO THREE RIVERS SQUARE TAXI RANK DROP OFF AND LOAD BACK TO VEREENIGING TAXIDO JUNCTION TAXI RANK PLATFORM 45 & 46.
- 7.1.1.2 Tshepiso Taxi Rank (Tshepiso) (Origin), POWERVILLE TONY TAKE AWAYS TEMPORARY ALLOCATED TAXI RANK (Destination) GPSDMSVVTA1316(10001010011700051506)FROM TSHEPISO TEMPORARY ALLOCATED TAXI RANK LOAD TURN RIGHT INTO GORVEN MBEKI ROAD ALONG THE ROUTE DROP OFF AND LOAD TURN LEFT INTO MAREKA STREET ALONG THE ROUTE DROP OFF AND LOAD TURN RIGHT INTO BOY LOUW ROAD AT CORNER LAGER STREET AND BOY LOUW ROAD DROP OFF AND LOAD TURN LEFT INTO LAGER STREET TURN LEFT INTO COLENSO STREET DROP OFF AND LOAD TURN LEFT INTO KELVIN STREET DROP OFF AND LOAD TURN RIGHT INTO ROSHERVILLE STREET DROP OFF AND LOAD UP TO POWERVILLE TONY TAKE AWAYS TEMPORARY ALLOCATED TAXI RANK DROP-OFF AND LOAD AND RETURN BACK THE SAME ROUTE TO TSHEPISO TEMPORARY ALLOCATED TAXI RANK.
- 7.1.1.2 Tshepiso Taxi Rank (Tshepiso) (Origin), VEREENIGING TAXIDO JUCTION TAXI RANK (Destination) -GPSDMSVVTA1314(10001010011300051507)FROM TSHEPISO TEMPORARY ALLOCATED TAXI RANK LOAD TURN

4

RIGHT INTO GORVEN MBEKI ROAD ALONG THE ROUTE DROP OFF AND LOAD TURN LEFT INTO MAREKA STREET ALONG THE ROUTE DROP OFF AND LOAD TURN RIGHT INTO BOY LOUW ROAD AT CORNER LAGER STREET AND BOY LOUW ROAD DROP OFF AND LOAD JOIN BEACONSFIELD AVENUE AT CORNER BEACONSFIELD AVENUE & VAN RIEBEECK DROP OFF AND LOAD ALONG BEACONSFIELD AVENUE DROP OFF AND LOAD AT CORNER BOTHA STREET & BEACONSFIELD DROP OFF AND LOAD LESLEY AVENUE & BEACONSFIELD DROP OFF AND LOAD VOORTREKKER STREET & BEACONSFIELD DROP OFF AND LOAD PROCEED TO TAXIDO JUNCTION TAXI RANK DROP OFF AND LOAD AND RETURN BACK BY TURNING RIGHT INTO SENATOR MARKS AVENUE TURN RIGHT INTO BOTHA STREET TURN LEFT INTO BEACONSFIELD AVENUE RETURN BACK THE SAME ROUTE TO TSHEPISO TEMPORARY ALLOCATED TAXI RANK.

- 7.1.1.2 Tshepiso Taxi Rank (Tshepiso) (Origin), VANDERBIJLPARK CIVIC CENTRE TAXI RANK (Destination) -GPSDMSVVTA1315(1000101001IT00051508)FROM TSHEPISO TEMPORARY ALLOCATED TAXI RANK LOAD TURN LEFT INTO GORVEN MBEKI ROAD ALONG THE ROUTE DROP OFF AND LOAD TURN RIGHT INTO ANDRIES POTGIETER STREET ALONG THE ROUTE DROP OFF AND LOAD JOIN GAVENDISH STREET ALONG THE ROUTE DROP OFF AND LOAD TURN RIGHT INTO BOY LOUW STREET PROCEED TURN LEFT INTO MAREKA STREET ALONG THE ROUTE DROP OFF AND LOAD TURN LEFT INTO ANDRIES POTGIETER STREET TURN RIGHT INTO COLONEL GORDON STREET TURN LEFT INTO VAAL UNIVERSITY OF TECHNOLOGY TAXI RANK DROP-OFF AND LOAD TURN RIGHT INTO COLONEL GORDON STREET TURN LEFT INTO ANDRIES POTGIETER STREET TURN LEFT INTO PLAYFAIR BLVD / EDISON BLVD DROP OFF AND LOAD TURN RIGHT INTO LIVINGSTONE BLVD DROP OFF AND LOAD TURN LEFT INTO HANS STRIJDOM STREET DROP-OFF AND LOAD AT VANDERBIJLPARK CIVIC CENTRE TAXI RANK TURN LEFT INTO GENERAL SMUTS STREET PROCEED TO PLAYFAIR BLVD/EDISON BLVD AND BACK THE SAME ROUTE TO TSHEPISO TEMPORARY ALLOCATED TAXI RANK.
- 7.1.1.2 Tshepiso Taxi Rank (Tshepiso) (Origin), VEREENIGING TAXIDO JUCTION TAXI RANK (Destination) -GPSDMSVVTA1314A1(10001010011300051509)FROM TSHEPISO TEMPORARY ALLOCATED TAXI RANK LOAD TURN LEFT INTO GORVEN MBEKI ROAD ALONG THE ROUTE DROP OFF AND LOAD TURN RIGHT INTO ANDRIES POTGIETER STREET ALONG THE ROUTE DROP OFF AND LOAD JOIN GAVENDISH STREET DROP OFF AND LOAD TURN RIGHT INTO BOY LOUW ROAD AT CORNER LAGER STREET AND BOY LOUW ROAD DROP OFF AND LOAD JOIN BEACONSFIELD AVENUE AT CORNER BEACONSFIELD AVENUE & VAN RIEBEECK DROP OFF AND LOAD ALONG BEACONSFIELD AVENUE DROP OFF AND LOAD AT CORNER BOTHA STREET & BEACONSFIELD DROP OFF AND LOAD LESLEY AVENUE & BEACONSFIELD DROP OFF AND LOAD VOORTREKKER STREET & BEACONSFIELD DROP OFF AND LOAD PROCEED TO TAXIDO JUNCTION TAXI RANK DROP OFF AND LOAD AND RETURN BACK BY TURNING RIGHT INTO SENATOR MARKS AVENUE TURN RIGHT INTO BOTHA STREET TURN LEFT INTO BEACONSFIELD AVENUE RETURN BACK THE SAME ROUTE TO TSHEPISO TEMPORARY ALLOCATED TAXI RANK.
- 7.1.1.2 Tshepiso Taxi Rank (Tshepiso) (Origin), POWERVILLE TONY TAKE AWAYS TEMPORARY ALLOCATED TAXI RANK (Destination) - GPSDMSVVTA1316A1(10001010011700051510)FROM TSHEPISO TEMPORARY ALLOCATED TAXI RANK LOAD TURN LEFT INTO GORVEN MBEKI ROAD ALONG THE ROUTE DROP OFF AND LOAD TURN RIGHT INTO ANDRIES POTGIETER STREET ALONG THE ROUTE DROP OFF AND LOAD JOIN GAVENDISH STREET DROP OFF AND LOAD TURN RIGHT INTO BOY LOUW ROAD AT CORNER LAGER STREET AND BOY LOUW ROAD DROP OFF TURN RIGHT INTO LAGER STREET TURN LEFT INTO COLENSO STREET DROP OFF AND LOAD TURN LEFT INTO KELVIN STREET DROP OFF AND LOAD TURN RIGHT INTO ROSHERVILLE STREET DROP OFF AND LOAD UP TO POWERVILLE TONY TAKE AWAYS TEMPORARY ALLOCATED TAXI RANK DROP-OFF AND LOAD AND RETURN BACK THE SAME ROUTE TO TSHEPISO TEMPORARY ALLOCATED TAXI RANK.

5

1) AOGPGP0116780 2) TA MASOOA 6502075472083

2

4) not available New OL

6)

- 1
- 7.1.) Proposed List of Routes
- 7.1.1.) Minibus taxi-type service

- 3) 34 NEL STREET, SPRINGCOL, VEREENIGING, 1939 Sharpeville Vereeniging Vanderbijlpark Taxi Association
 5) 1 x 14 (Seating)
- Gazette Number: GPGWR147 (15 Jun 2015)
- 7.1.1.1. SHARPVILLE (VUKA TAXI RANK) (Origin), VANDERBIJLPARK CIVIC CENTRE TAXI RANK (Destination) -GPSDMSVVTA1301(1001101001100050940)FROM SHARPEVILLE (VUKA TAXI RANK) LOAD TURN RIGHT INTO DUBULA DRIVE DROP OFF AND LOAD TURN LEFT INTO NHLAPO STREET DROP OFF AND LOAD TURN RIGHT INTO ZWANE STREET DROP OFF AND LOAD TURN LEFT INTO HULWANA STREET ALONG THE ROUTE DROP OFF AND LOAD TURN RIGHT INTO MAREKA STREET DROP OFF AND LOAD TURN RIGHT INTO RAMOKHOASE STREET ALONG THE ROUTE DROP OFF AND LOAD TURN RIGHT INTO SEEISO STREET ALONG THE ROUTE DROP OFF AND LOAD TURN LEFT INTO DUBULA DRIVE DROP OFF AND LOAD TURN RIGHT INTO ASCOT ROAD DROP OFF AND LOAD TURN RIGHT INTO BARRAGE ROAD (R42) DROP OFF AND LOAD TURN LEFT INTO ANDRIES POTGIETER STREET TURN RIGHT INTO COLONEL GORDON STREET TURN LEFT INTO VAAL UNIVERSITY OF TECHNOLOGY TAXI RANK DROP-OFF AND LOAD TURN RIGHT INTO COLONEL GORDON STREET TURN LEFT INTO ANDRIES POTGIETER STREET TURN LEFT INTO VAAL UNIVERSITY OF TECHNOLOGY TAXI RANK DROP-OFF AND LOAD TURN RIGHT INTO COLONEL GORDON STREET TURN LEFT INTO ANDRIES POTGIETER STREET TURN LEFT INTO HANS STRIJDOM STREET DROP-OFF AND LOAD AT VANDERBIJLPARK CIVIC CENTRE TAXI RANK TURN LEFT INTO GENERAL SMUTS STREET PROCEED TO PLAYFAIR BLVD/EDISON BLVD AND BACK THE SAME ROUTE TO SHARPEVILLE VUKA TAXI RANK.
- 7.1.1.2. SHARPVILLE (VUKA TAXI RANK) (Origin), VANDERBIJLPARK CIVIC CENTRE TAXI RANK (Destination) -GPSDMSVVTA1301A(1001I01001IT00050941)FROM SHARPEVILLE (VUKA TAXI RANK) LOAD TURN RIGHT INTO DUBULA DRIVE DROP OFF AND LOAD TURN LEFT INTO NHLAPO STREET DROP OFF AND LOAD TURN RIGHT INTO ZWANE STREET DROP OFF AND LOAD TURN LEFT INTO HULWANA STREET ALONG THE ROUTE DROP OFF AND LOAD TURN RIGHT INTO MAREKA STREET DROP OFF AND LOAD TURN RIGHT INTO RAMOKHOASE STREET ALONG THE ROUTE DROP OFF AND LOAD TURN RIGHT INTO SEEISO STREET ALONG THE ROUTE DROP OFF AND LOAD TURN LEFT INTO DUBULA DRIVE DROP OFF AND LOAD TURN RIGHT INTO ASCOT ROAD DROP OFF AND LOAD TURN LEFT INTO DUBULA DRIVE DROP OFF AND LOAD TURN RIGHT INTO ASCOT ROAD DROP OFF AND LOAD AT PICK 'N PAY PROCEED TO ASCOT ROAD TURN RIGHT INTO HENDRIK VAN ECK DROP OFF AND LOAD AT NORTH WEST UNIVERSITY VAAL CAMPUS PROCEED ON HENDRIK VAN ECK BLVD. TURN RIGHT INTO FRIKKIE MEYER BLVD DROP OFF AND LOAD TURN LEFT INTO ROSSINI BLVD CORNER ROSSINI & R42 DROP OFF AND LOAD TURN RIGHT INTO BARRAGE ROAD (R42) TURN LEFT INTO FRIKKIE MEYER BLVD DROP OFF AND LOAD TURN RIGHT INTO JAN VAN RIEBEECK BLVD.TURN LEFT INTO FRIKKIE MEYER BLVD DROP OFF AND LOAD TURN RIGHT INTO KLASIE HAVENGA STREET TURN RIGHT INTO HANS STRIJDOM STREET DROP-OFF AND LOAD AT VANDERBIJLPARK CIVIC CENTRE TAXI RANK AND RETURN BACK THE SAME ROUTE TO SHARPEVILLE VUKA TAXI RANK.
- 7.1.1.3. SHARPVILLE (VUKA TAXI RANK) (Origin), Arcon Park Taxi Rank (Arcon Park (Lee & Arum) (3) 14h00) (Destination) -GPSDMSVVTA1302(1001I010002H00050942)FROM SHARPEVILLE VUKA TAXI RANK LOAD TURN LEFT INTO DUBULA DRIVE JOIN SEEISO STREET ALONG THE ROUTE DROP OFF AND LOAD JOIN LAGER STREET TURN RIGHT INTO BOY-LOUW ROAD TURN LEFT INTO R59 PROCEED TO OFF-RAMP ON TO VAN RIEBEECK ROAD TURN RIGHT INTO VAN RIEBEECK STREET PROCEED AND JOIN LEEUKUIL TURN LEFT INTO CASSINO STREET DROP OFF AND LOAD AT KOPANONG HOSPITAL U-TURN AND RETURN BACK TO LEEUKUIL CROSS R82 JOHANNESBURG ROAD AND JOIN RING ROAD TURN LEFT INTO ARCON PARK CHERCKERS TEMPORARY ALLOCATED TAXI RANK DROP OFF AND LOAD AND RETURN BACK THE SAME ROUTE TO SHARPEVILLE VUKA TAXI RANK.
- 7.1.1.4. SHARPVILLE (VUKA TAXI RANK) (Origin), Arcon Park Taxi Rank (Arcon Park (Lee & Arum) (3) 14h00) (Destination) -GPSDMSVVTA1302A(10011010002H00050943)FROM SHARPEVILLE VUKA TAXI RANK LOAD TURN LEFT INTO DUBULA DRIVE JOIN SEEISO STREET ALONG THE ROUTE DROP OFF AND LOAD JOIN LAGER STREET TURN RIGHT INTO BOY-LOUW ROAD AT GENERAL SMUTS HIGH SCHOOL DROP OFF AND LOAD TURN LEFT INTO VAN RIEBEECK ALONG THE ROUTE DROP OFF AND LOAD TURN LEFT INTO GENERAL SMUTS ROAD ALONG THE ROUTE DROP OFF AND LOAD TURN LEFT INTO EISENHOWER STREET DROP OFF AND LOAD U-TURN JOIN SPRINGBOK STREET INTO SENATOR ROOD AVENUE DROP OFF AND JOIN CASSIONO STREET AT KOPANONG HOSPITAL DROP OFF AND LOAD PROCEED AND TURN RIGHT INTO LEEUKUIL CROSS R82 JOHANNESBURG ROAD AND JOIN RING ROAD TURN LEFT INTO ARCON PARK CHERCKERS TEMPORARY ALLOCATED TAXI RANK DROP OFF PROCEED TO LEE AVENUE DROP OFF AND LOAD RIGHT INTO ZEA ROAD AND PROCEED TO DAVE NURSE DROP OFF AND LOAD TURN LEFT TO HERBY TAILOR STREET TURN LEFT INTO BENNIE OSLER BACK TO CHERCKERS TEMPORARY ALLOCATED TAXI RANK LOAD AND RETURN BACK THE SAME ROUTE TO SHARPEVILLE VUKA TAXI RANK.
- 7.1.1.5. SHARPVILLE (VUKA TAXI RANK) (Origin), STEEL (Steelpark) (Destination) -GPSDMSVVTA1303(1001I01001I000050944)FROM SHARPEVILLE VUKA TAXI RANK LOAD TURN LEFT INTO

DUBULA DRIVE JOIN SEEISO STREET ALONG THE ROUTE DROP OFF AND LOAD JOIN LAGER STREET TURN RIGHT INTO BOY-LOUW ROAD AT GENERAL SMUTS HIGH SCHOOL DROP OFF AND LOAD TURN LEFT INTO VAN RIEBEECK ALONG THE ROUTE DROP OFF AND LOAD TURN RIGHT AT GENERAL SMUTS STREET ALONG THE ROUTE DROP OFF AND LOAD CROSS R82 JOHANNESBURG ROAD AND JOIN SCHONLAND STREET DROP OFF AND LOAD PROCEED DROP OFF AND LOAD ALONG THE ROUTE TURN LEFT INTO FARRADAY STREET DROP OFF AND LOAD TURN RIGHT INTO R82 JOHANNESBURG ROAD AND TURN RIGHT INTO LEEUWENHOEK AND TURN LEFT INTO BESSEMER STREET ALONG THE ROUTE DROP OFF AND LOAD RETURN BACK THE SAME ROUTE TO R82 JOHANNESBURG ROAD TURN RIGHT PROCEED STRAIGHT TURN RIGHT INTO HOUTKOP WEG ALONG THE ROUTE DROP OFF AND LOAD AND TURN RIGHT INTO STEEL ROAD ALONG THE ROUTE DROP OFF AND LOAD UP UNTIL USCOR TEMPORARY ALLOCATED TAXI RANK RETURN BACK THE SAME ROUTE SHARPEVILLE VUKA TAXI RANK.

- 7.1.1.6. SHARPVILLE (VUKA TAXI RANK) (Origin), Vaal Technikon Taxi Rank (Vaal Triangle Technikon) (Destination) -GPSDMSVVTA1304(1001I01000X800050945)FROM SHARPEVILLE (VUKA TAXI RANK) LOAD TURN RIGHT INTO DUBULA DRIVE DROP OFF AND LOAD TURN LEFT INTO NHLAPO STREET DROP OFF AND LOAD TURN RIGHT INTO ZWANE STREET DROP OFF AND LOAD TURN LEFT INTO HULWANA STREET ALONG THE ROUTE DROP OFF AND LOAD TURN RIGHT INTO MAREKA STREET DROP OFF AND LOAD TURN RIGHT INTO RAMOKHOASE STREET ALONG THE ROUTE DROP OFF AND LOAD TURN RIGHT INTO SEEISO STREET ALONG THE ROUTE DROP OFF AND LOAD TURN LEFT INTO DUBULA DRIVE DROP OFF AND LOAD TURN RIGHT INTO ASCOT ROAD DROP OFF AND LOAD TURN RIGHT INTO BARRAGE ROAD (R42) DROP OFF AND LOAD TURN LEFT INTO ANDRIES POTGIETER STREET TURN RIGHT INTO COLONEL GORDON STREET TURN LEFT INTO VANDERBIJLPARK VAAL UNIVERSITY OF TECHNOLOGY TAXI RANK DROP-OFF AND LOAD RETURN BACK THE SAME ROUTE TO SHARPEVILLE VUKA TAXI RANK.
- 7.1.1.7. SHARPVILLE (VUKA TAXI RANK) (Origin), VEREENIGING TAXIDO JUCTION TAXI RANK (Destination) -GPSDMSVVTA1305(10011010011300050949)FROM SHARPEVILLE (VUKA TAXI RANK) LOAD TURN RIGHT INTO DUBULA DRIVE ALONG THE ROUTE DROP OFF AND LOAD TURN LEFT INTO NHLAPO STREET DROP OFF AND LOAD TURN LEFT INTO ZWANE STREET DROP OFF AND LOAD TURN RIGHT PASS CLINIC, POLICE STATION, POST OFFICE, PRECINCT, SHOPPING CENTRE AND LIBRARY DROP OFF AND LOAD TURN RIGHT INTO SEEISO STREET ALONG THE ROUTE DROP OFF AND LOAD TURN LEFT INTO LAGER STREET TURN RIGHT INTO SOY LOUW ROAD PROCEED, AT CORNER BEACONSFIELD AVENUE & VAN RIEBEECK DROP OFF AND LOAD ALONG BEACONSFIELD AVENUE DROP OFF AND LOAD AT CORNER BOTHA STREET & LESLEY AVENUE VOORTREKKER STREET PROCEED TO TAXIDO JUNCTION TAXI RANK DROP OFF AND LOAD AND RETURN BACK BY TURNING RIGHT INTO SENATOR MARKS AVENUE TURN RIGHT INTO BOTHA STREET TURN LEFT INTO BEACONSFIELD AVENUE RETURN BACK THE SAME ROUTE UPTO SEEISO STREET TURN RIGHT INTO SETLHATLHOLE STREET DROP OFF AND LOAD TURN RIGHT INTO MHLAPO STREET DROP OFF AND LOAD TURN LEFT INTO HULWANA STREET DROP OFF AND LOAD TURN LEFT INTO NHLAPO STREET DROP OFF AND LOAD TURN RIGHT INTO DUBULA DRIVE DROP OFF AND LOAD AND TURN LEFT INTO SHARPEVILLE VUKA TAXI RANK DROP OFF AND LOAD.
- 7.1.1.8. SHARPVILLE (VUKA TAXI RANK) (Origin), VEREENIGING TAXIDO JUCTION TAXI RANK (Destination) -GPSDMSVVTA1305A(1001I01001I300050951)FROM SHARPEVILLE STADIUM TEMPORARY ALLOCATED TAXI RANK LOAD JOIN MAREKA STREET DROP OFF AND LOAD TURN RIGHT INTO RAMOKHOASE STREET ALONG THE ROUTE DROP OFF AND LOAD TURN LEFT INTO SEEISO STREET DROP OFF AND LOAD TURN LEFT INTO LAGER STREET TURN RIGHT INTO BOY LOUW ROAD PROCEED, AT CORNER BEACONSFIELD AVENUE & VAN RIEBEECK DROP OFF AND LOAD ALONG BEACONSFIELD AVENUE DROP OFF AND LOAD AT CORNER BOTHA STREET & LESLEY AVENUE VOORTREKKER STREET PROCEED TO TAXIDO JUNCTION TAXI RANK DROP OFF AND LOAD AND RETURN BACK BY TURNING RIGHT INTO SENATOR MARKS AVENUE TURN RIGHT INTO BOTHA STREET TURN LEFT INTO BEACONSFIELD AVENUE RETURN BACK THE SAME ROUTE UPTO SHARPEVILLE STADIUM TEMPORARY ALLOCATED TAXI RANK.
- 7.1.1.9. SHARPVILLE (VUKA TAXI RANK) (Origin), VEREENIGING TAXIDO JUCTION TAXI RANK (Destination) -GPSDMSVVTA1305A1(1001I01001I300050952)FROM SHARPEVILLE (VUKA TAXI RANK) LOAD TURN LEFT INTO DUBULA DRIVE DROP OFF AND LOAD JOIN SEEISO STREET ALONG THE ROUTE DROP OFF AND LOAD TURN LEFT INTO LAGER STREET TURN RIGHT INTO BOY LOUW ROAD PROCEED, AT CORNER BEACONSFIELD AVENUE & VAN RIEBEECK DROP OFF AND LOAD ALONG BEACONSFIELD AVENUE DROP OFF AND LOAD AT CORNER BOTHA STREET & LESLEY AVENUE VOORTREKKER STREET PROCEED TO TAXIDO JUNCTION TAXI RANK DROP OFF AND LOAD AND RETURN BACK BY TURNING RIGHT INTO SENATOR MARKS AVENUE TURN RIGHT INTO BOTHA STREET TURN LEFT INTO BEACONSFIELD AVENUE RETURN BACK THE SAME ROUTE UPTO SHARPEVILLE VUKA TAXI RANK.
- 7.1.1.1 VEREENIGING TAXIDO JUCTION TAXI RANK (Origin), THREE RIVERS SQUARE TAXI RANK (Destination) -GPSDMSVVTA1306(1001I31001IQ00050953)FROM VEREENIGING TAXIDO JUNCTION TAXI RANK LOAD TURN LEFT INTO UNION STREET TURN LEFT INTO VICTORIA STREET TURN LEFT INTO MARIO MILANI STREET DROP OFF AND LOAD PROCEED AND JOIN GENERAL HERTZOG STREET DROP OFF AND LOAD CORNER NILE &

G.HERTZOG DROP OFF AND LOAD PROCEED TURN RIGHT INTO HAWTHORN DRIVE DROP OFF AND LOAD PROCEED AND TURN LEFT INTO FLAMINGO ROAD DROP OFF AND LOAD AT CORNER FLAMINGO ROAD & MARIBOU ROAD DROP OFF AND LOAD TURN LEFT INTO MARIBOU ROAD AT FOURWAYS SPAR DROP OFF AND LOAD TURN RIGHT INTO BLACK WOOD STREET ALONG THE ROUTE DROP OFF AND LOAD TURN RIGHT INTO HEFER STREET DROP OFF AND LOAD TURN LEFT INTO RISI STREET DROP OFF AND LOAD TURN LEFT INTO BROCKETT STREET DROP OFF AND LOAD TURN LEFT INTO RIGHT INTO NILE DROP OFF AND LOAD TURN LEFT INTO GENERAL HERTZOG DROP OFF AND LOAD TURN RIGHT INTO NILE DRIVE DROP OFF AND LOAD TURN LEFT INTO GENERAL HERTZOG DROP OFF AND LOAD TURN RIGHT INTO NILE DRIVE DROP OFF AND LOAD IN THREE RIVERS SQUARE TAXI AND RETURN BACK THE SAME ROUTE TO VEREENIGING TAXIDO JUNCTION TAXI RANK PLATFORM 45 & 46.

- 7.1.1.1 SHARPVILLE (VUKA TAXI RANK) (Origin), POWERVILLE TONY TAKE AWAYS TEMPORARY ALLOCATED TAXI RANK (Destination) - GPSDMSVVTA1307(1001I01001I700050954)FROM SHARPEVILLE VUKA TAXI RANK LOAD TURN LEFT INTO DUBULA DRIVE DROP OFF AND LOAD JOIN SEEISO STREET ALONG THE ROUTE DROP OFF AND LOAD PROCEED TO COLENSO STREET DROP OFF AND LOAD TURN LEFT INTO KELVIN STREET DROP OFF AND LOAD TURN RIGHT INTO ROSHERVILLE STREET DROP OFF AND LOAD UP TO POWERVILLE TONY TAKE AWAYS TEMPORARY ALLOCATED TAXI RANK DROP-OFF AND LOAD AND RETURN BACK THE SAME ROUTE TO SHARPEVILLE VUKA TAXI RANK.
- 7.1.1.1 POWERVILLE TONY TAKE AWAYS TEMPORARY ALLOCATED TAXI RANK (Origin), VEREENIGING TAXIDO JUCTION TAXI RANK (Destination) - GPSDMSVVTA1306A(10011710011300050956)FROM POWERVILLE TONY TAKE AWAYS TEMPORARY ALLOCATED TAXI RANK LOAD TURN LEFT INTO KARIBA STREET DROP OFF AND LOAD TURN RIGHT INTO VAN RIEBEECK STREET DROP OFF AND LOAD TURN LEFT INTO LEWIS STREET DROP OFF AND LOAD TURN LEFT INTO VOORTREKKER STREET DROP OFF AND LOAD TURN RIGHT INTO BEACONSFIELD AVENUE DROP OFF AND LOAD PROCEED TO VEREENIGING TAXIDO JUNCTION TAXI RANK DROP OFF AND LOAD RETURN BACK BY TURNING LEFT INTO UNION STREET TURN RIGHT INTO LEWIS STREET AND BACK THE SAME ROUTE TO POWERVILLE TONY TAKE AWAYS TEMPORARY ALLOCATED TAXI RANKH
- 7.1.1.1 VEREENIGING TAXIDO JUCTION TAXI RANK (Origin), VEREENIGING MAIN TAXI RANK (Destination) -GPSDMSVVTA1308(1001I31001GD00050959)FROM POWERVILLE TONY TAKE AWAYS TEMPORARY ALLOCATED TAXI RANK LOAD TURN LEFT INTO KARIBA STREET DROP OFF AND LOAD TURN RIGHT INTO VAN RIEBEECK STREET DROP OFF AND LOAD TURN RIGHT INTO LEWIS STREET DROP OFF AND LOAD TURN LEFT INTO VOORTREKKER STREET DROP OFF AND LOAD TURN RIGHT INTO BEACONSFIELD AVENUE DROP OFF AND LOAD PROCEED TO VEREENIGING TAXIDO JUNCTION TAXI RANK DROP OFF AND LOAD RETURN BACK BY TURNING LEFT INTO UNION STREET TURN RIGHT INTO LEWIS STREET AND BACK THE SAME ROUTE TO POWERVILLE TONY TAKE AWAYS TEMPORARY ALLOCATED TAXI RANKH
- 7.1.1.1 VEREENIGING TAXIDO JUCTION TAXI RANK (Origin), THREE RIVERS SQUARE TAXI RANK (Destination) -GPSDMSVVTA1309(1001I31001I000050961)FROM VEREENIGING TAXIDO JUNCTION TAXI RANK PLATFORM 45 & 46 LOAD TURN LEFT INTO UNION STREET TURN LEFT INTO VICTORIA STREET TURN LEFT INTO MARIO MILANI STREET DROP OFF AND LOAD PROCEED AND JOIN GENERAL HERTZOG STREET DROP OFF AND LOAD CORNER NILE & G.HERTZOG DROP OFF AND LOAD PROCEED TURN RIGHT INTO MARIBOU ROAD DROP OFF AND LOAD JOIN VILLIERS ROAD DROP OFF AND LOAD PROCEED AND TURN RIGHT INTO HEIDELBERG ROAD R54 ALONG THE ROUTE DROP OFF AND LOAD AT THE FOLLOWING FARMS: VELDENVLEI DROP OFF AND LOAD, GROENDENNE DROP OFF AND LOAD KOLFONTEIN DROP OFF AND LOAD RABERSDAL & GOEIEHOEK FARM DROP OFF AND LOAD, BLOEMENDAL DROP OFF AND LOAD, RUSOORD KRUGER DROP OFF AND LOAD & BALTON DROP OFF AND LOAD AND RETURN BACK THE SAME ROUTE TO THREE RIVERS SQUARE TAXI RANK DROP OFF AND LOAD BACK TO VEREENIGING TAXIDO JUNCTION TAXI RANK PLATFORM 45 & 46.
- 7.1.1.1 SHARPVILLE (VUKA TAXI RANK) (Origin), RESIDENSIA TEMPORARY ALLOCATED TAXI RANK (Destination) -GPEMMSVVTA1313A2(1001101001HT00051494)FROM SHARPEVILLE (VUKA TAXI RANK) LOAD TURN LEFT INTO DUBULA DRIVE DROP OFF AND LOAD JOIN SEEISO STREET ALONG THE ROUTE DROP OFF AND LOAD TURN LEFT INTO RAMOKHOASE STREET JOIN GOVAN MBEKI ROAD DROP OFF AND LOAD TURN RIGHT INTO ANDRIES POTGIETER STREET TURN LEFT INTO R28 PROCEED AND TURN RIGHT INTO FRIKKIE MEYER BLVD. EXTENSION JOIN MOSHOESHOE STREET DROP OFF AND LOAD ALONG THE ROUTE TURN RIGHT INTO HOUTKOP ROAD AND LEFT INTO LEBOHANG MAHATA STREET ALONG THE ROUTE AT THE FOLLOWING POINTS KWAGGASTROOM STATION DROP OFF AND LOAD, EATONSIDE STATION DROP OFF AND LOAD AND JOIN EASTERN BYPASS AT RESIDENSIA STATION DROP OFF AND LOAD ANS JOIN SEBE STREET INTO RESIDENSIA TEMPORARY ALLOCATED TAXI RANK AND BACK THE SAME ROUTE TO SHARPEVILLE VUKA TAXI RANK
- 7.1.1.1 SHARPVILLE (VUKA TAXI RANK) (Origin), BOPHELONG SUPERMAKERT TEMPORARY ALLOCATED TAXI RANK (Destination) - GPSDMSVVTA1312(1001101001J000051495)FROM SHARPEVILLE VUKA TAXI RANK LOAD TURN LEFT INTO DUBULA DRIVE ALONG THE ROUTE DROP OFF AND LOAD JOIN SEEISO ALONG THE ROUTE DROP

OFF AND LOAD TURN LEFT INTO RAMOKHOASE JOIN GORVEN MBEKI DRIVE ALONG THE ROUTE DROP OFF AND LOAD TURN LEFT INTO ANDRIES POTGIETER STREET AND TURN RIGHT INTO DELFOS STREET PROCEED STRAIGHT ALONG THE ROUTE DROP OFF AND LOAD TURN LEFT INTO NELSON MANDELA DRIVE TURN LEFT INTO CURRIE STREET INTO BOPHELONG SUPERMARKET TEMPORARY ALLOCATED TAXI RANK DROP OFF AND LOAD RETURN AND RETURN BACK THE SAME ROUTE TO SHARPEVILLE VUKA TAXI RANK.

- 7.1.1.1 SHARPVILLE (VUKA TAXI RANK) (Origin), RESIDENSIA TEMPORARY ALLOCATED TAXI RANK (Destination) -GPEMMSVVTA1313(1001101001HT00051496)FROM SHARPEVILLE VUKA TAXI RANK LOAD TURN LEFT INTO DUBULA DRIVE DROP OFF AND LOAD JOIN SEEISO STREET ALONG THE ROUTE DROP OFF AND LOAD TURN LEFT INTO RAMOKHOASE STREET JOIN GOVAN MBEKI ROAD DROP OFF AND LOAD TURN RIGHT INTO ANDRIES POTGIETER STREET TURN LEFT INTO R28 PROCEED AND TURN RIGHT INTO FRIKKIE MEYER BLVD. EXTENSION JOIN MOSHOESHOE STREET DROP OFF AND LOAD ALONG THE ROUTE TURN LEFT INTO ZONE 14 SHOPPING COMPLEX ALONG THE ROUTE DROP OFF AND LOAD TURN RIGHT AND TURN LEFT INTO ZONE 13 PROCEED STRAIGHT AND TURN RIGHT INTO LEROTHODI STREET PROCEED AND TURN LEFT INTO MOSHOESHOE ROAD PROCEED AND TURN RIGHT INTO WESSELS MOTA STREET PROCEED STRAIGHT AND TURN LEFT INTO VILAKAZI STREET ALONG THE ROUTE DROP OFF AND LOAD AND TURN RIGHT INTO VAN DER MERWE STREET PROCEED AND TURN LEFT INTO SEBE STREET INTO RESIDENSIA TEMPORARY ALLOCATED TAXI RANK AND BACK THE SAME ROUTE TO SHARPEVILLE VUKA TAXI RANK.
- 7.1.1.1 SHARPVILLE (VUKA TAXI RANK) (Origin), RESIDENSIA TEMPORARY ALLOCATED TAXI RANK (Destination) -GPEMMSVVTA1313A1(1001I01001HT00051497)FROM SHARPEVILLE VUKA TAXI RANK LOAD TURN LEFT INTO DUBULA DRIVE DROP OFF AND LOAD JOIN SEEISO STREET ALONG THE ROUTE DROP OFF AND LOAD TURN LEFT INTO RAMOKHOASE STREET JOIN GOVAN MBEKI ROAD DROP OFF AND LOAD TURN RIGHT INTO ANDRIES POTGIETER STREET TURN LEFT INTO R28 PROCEED AND TURN RIGHT INTO FRIKKIE MEYER BLVD. EXTENSION JOIN MOSHOESHOE STREET DROP OFF AND LOAD ALONG THE ROAD TURN RIGHT INTO ADAMS ROAD ALONG THE ROUTE DROP OFF AND LOAD TURN RIGHT INTO OFF AND LOAD UNTIL TO RESIDENSIA TEMPORARY ALLOCATED TAXI RANK AND BACK THE SAME ROUTE TO SHARPEVILLE VUKA TAXI RANK.
- 7.1.1.1 VEREENING TAXIDO JUNCTION TAXI RANK (PLATFORM 47, 48 & 49) (Origin), THREE RIVERS SQUARE TAXI RANK (Destination) - GPSDMSVVTA1310(1001I21001IQ00051501)FROM VEREENIGING TAXIDO JUNCTION TAXI RANK PLATFORM 45 & 46 LOAD TURN LEFT INTO UNION STREET TURN LEFT INTO VICTORIA STREET TURN LEFT INTO MARIO MILANI STREET DROP OFF AND LOAD PROCEED AND JOIN GENERAL HERTZOG STREET DROP OFF AND LOAD CORNER NILE & G.HERTZOG DROP OFF AND LOAD PROCEED TURN RIGHT INTO MARIBOU ROAD DROP OFF AND LOAD JOIN VILLIERS ROAD DROP OFF AND LOAD AT UITVLUGT PROCEED JOIN BALFOUR ROAD DROP OFF AND LOAD PROCEED TO BLESBOK SPRUIT DROP OFF AND LOAD, VLAKFONTEIN DROP OFF AND LOAD, PANVLEI DROP OFF AND LOAD & HARTEBEESFONTEIN DROP OFF AND LOAD RETURN BACK THE SAME ROUTE TO THREE RIVERS SQUARE TAXI RANK DROP OFF AND LOAD BACK TO VEREENIGING TAXIDO JUNCTION TAXI RANK PLATFORM 45 & 46.
- 7.1.1.2 VEREENIGING TAXIDO JUCTION TAXI RANK (Origin), THREE RIVERS SQUARE TAXI RANK (Destination) -GPSDMSVVTA1311(1001I31001IQ00051503)FROM VEREENIGING TAXIDO JUNCTION TAXI RANK PLATFORM 45 & 46 LOAD TURN LEFT INTO UNION STREET TURN LEFT INTO VICTORIA STREET TURN LEFT INTO MARIO MILANI STREET DROP OFF AND LOAD PROCEED AND JOIN GENERAL HERTZOG STREET DROP OFF AND LOAD CORNER NILE & G.HERTZOG DROP OFF AND LOAD PROCEED TURN RIGHT INTO MARIBOU ROAD DROP OFF AND LOAD JOIN VILLIERS ROAD DROP OFF AND LOAD PROCEED AND TURN RIGHT INTO HEIDELBERG ROAD R54 ALONG THE ROUTE DROP OFF AND LOAD AT THE FOLLOWING FARMS: VELDENVLEI DROP OFF AND LOAD, GROENDENNE DROP OFF AND LOAD KOLFONTEIN DROP OFF AND LOAD RABERSDAL & GOEIEHOEK FARM DROP OFF AND LOAD, BLOEMENDAL DROP OFF AND LOAD, RUSOORD KRUGER DROP OFF AND LOAD & BALTON DROP OFF AND LOAD AND RETURN BACK THE SAME ROUTE TO THREE RIVERS SQUARE TAXI RANK DROP OFF AND LOAD BACK TO VEREENIGING TAXIDO JUNCTION TAXI RANK PLATFORM 45 & 46.
- 7.1.1.2 Tshepiso Taxi Rank (Tshepiso) (Origin), POWERVILLE TONY TAKE AWAYS TEMPORARY ALLOCATED TAXI RANK (Destination) - GPSDMSVVTA1316(10001010011700051506)FROM TSHEPISO TEMPORARY ALLOCATED TAXI RANK LOAD TURN RIGHT INTO GORVEN MBEKI ROAD ALONG THE ROUTE DROP OFF AND LOAD TURN LEFT INTO MAREKA STREET ALONG THE ROUTE DROP OFF AND LOAD TURN RIGHT INTO BOY LOUW ROAD AT CORNER LAGER STREET AND BOY LOUW ROAD DROP OFF AND LOAD TURN LEFT INTO LAGER STREET TURN LEFT INTO COLENSO STREET DROP OFF AND LOAD TURN LEFT INTO KELVIN STREET DROP OFF AND LOAD TURN RIGHT INTO ROSHERVILLE STREET DROP OFF AND LOAD UP TO POWERVILLE TONY TAKE AWAYS TEMPORARY ALLOCATED TAXI RANK DROP-OFF AND LOAD AND RETURN BACK THE SAME ROUTE TO TSHEPISO TEMPORARY ALLOCATED TAXI RANK.
- 7.1.1.2 Tshepiso Taxi Rank (Tshepiso) (Origin), VEREENIGING TAXIDO JUCTION TAXI RANK (Destination) -GPSDMSVVTA1314(1000101001I300051507)FROM TSHEPISO TEMPORARY ALLOCATED TAXI RANK LOAD TURN RIGHT INTO GORVEN MBEKI ROAD ALONG THE ROUTE DROP OFF AND LOAD TURN LEFT INTO MAREKA

4

STREET ALONG THE ROUTE DROP OFF AND LOAD TURN RIGHT INTO BOY LOUW ROAD AT CORNER LAGER STREET AND BOY LOUW ROAD DROP OFF AND LOAD JOIN BEACONSFIELD AVENUE AT CORNER BEACONSFIELD AVENUE & VAN RIEBEECK DROP OFF AND LOAD ALONG BEACONSFIELD AVENUE DROP OFF AND LOAD AT CORNER BOTHA STREET & BEACONSFIELD DROP OFF AND LOAD LESLEY AVENUE & BEACONSFIELD DROP OFF AND LOAD VOORTREKKER STREET & BEACONSFIELD DROP OFF AND LOAD PROCEED TO TAXIDO JUNCTION TAXI RANK DROP OFF AND LOAD AND RETURN BACK BY TURNING RIGHT INTO SENATOR MARKS AVENUE TURN RIGHT INTO BOTHA STREET TURN LEFT INTO BEACONSFIELD AVENUE RETURN BACK THE SAME ROUTE TO TSHEPISO TEMPORARY ALLOCATED TAXI RANK.

- 7.1.1.2 Tshepiso Taxi Rank (Tshepiso) (Origin), VANDERBIJLPARK CIVIC CENTRE TAXI RANK (Destination) -GPSDMSVVTA1315(10001010011T00051508)FROM TSHEPISO TEMPORARY ALLOCATED TAXI RANK LOAD TURN LEFT INTO GORVEN MBEKI ROAD ALONG THE ROUTE DROP OFF AND LOAD TURN RIGHT INTO ANDRIES POTGIETER STREET ALONG THE ROUTE DROP OFF AND LOAD JOIN GAVENDISH STREET ALONG THE ROUTE DROP OFF AND LOAD TURN RIGHT INTO BOY LOUW STREET PROCEED TURN LEFT INTO MAREKA STREET ALONG THE ROUTE DROP OFF AND LOAD TURN LEFT INTO ANDRIES POTGIETER STREET TURN RIGHT INTO COLONEL GORDON STREET TURN LEFT INTO VAAL UNIVERSITY OF TECHNOLOGY TAXI RANK DROP-OFF AND LOAD TURN RIGHT INTO COLONEL GORDON STREET TURN LEFT INTO ANDRIES POTGIETER STREET TURN LEFT INTO PLAYFAIR BLVD / EDISON BLVD DROP OFF AND LOAD TURN RIGHT INTO LIVINGSTONE BLVD DROP OFF AND LOAD TURN LEFT INTO HANS STRIJDOM STREET DROP-OFF AND LOAD AT VANDERBIJLPARK CIVIC CENTRE TAXI RANK TURN LEFT INTO GENERAL SMUTS STREET PROCEED TO PLAYFAIR BLVD/EDISON BLVD AND BACK THE SAME ROUTE TO TSHEPISO TEMPORARY ALLOCATED TAXI RANK.
- 7.1.1.2 Tshepiso Taxi Rank (Tshepiso) (Origin), VEREENIGING TAXIDO JUCTION TAXI RANK (Destination) -GPSDMSVVTA1314A1(1000101011300051509)FROM TSHEPISO TEMPORARY ALLOCATED TAXI RANK LOAD TURN LEFT INTO GORVEN MBEKI ROAD ALONG THE ROUTE DROP OFF AND LOAD TURN RIGHT INTO ANDRIES POTGIETER STREET ALONG THE ROUTE DROP OFF AND LOAD JOIN GAVENDISH STREET DROP OFF AND LOAD TURN RIGHT INTO BOY LOUW ROAD AT CORNER LAGER STREET AND BOY LOUW ROAD DROP OFF AND LOAD JOIN BEACONSFIELD AVENUE AT CORNER BEACONSFIELD AVENUE & VAN RIEBEECK DROP OFF AND LOAD ALONG BEACONSFIELD AVENUE DROP OFF AND LOAD AT CORNER BOTHA STREET & BEACONSFIELD DROP OFF AND LOAD LESLEY AVENUE & BEACONSFIELD DROP OFF AND LOAD VOORTREKKER STREET & BEACONSFIELD DROP OFF AND LOAD PROCEED TO TAXIDO JUNCTION TAXI RANK DROP OFF AND LOAD AND RETURN BACK BY TURNING RIGHT INTO SENATOR MARKS AVENUE TURN RIGHT INTO BOTHA STREET TURN LEFT INTO BEACONSFIELD AVENUE RETURN BACK THE SAME ROUTE TO TSHEPISO TEMPORARY ALLOCATED TAXI RANK.
- 7.1.1.2 Tshepiso Taxi Rank (Tshepiso) (Origin), POWERVILLE TONY TAKE AWAYS TEMPORARY ALLOCATED TAXI RANK (Destination) - GPSDMSVVTA1316A1(10001010011700051510)FROM TSHEPISO TEMPORARY ALLOCATED TAXI RANK LOAD TURN LEFT INTO GORVEN MBEKI ROAD ALONG THE ROUTE DROP OFF AND LOAD TURN RIGHT INTO ANDRIES POTGIETER STREET ALONG THE ROUTE DROP OFF AND LOAD JOIN GAVENDISH STREET DROP OFF AND LOAD TURN RIGHT INTO BOY LOUW ROAD AT CORNER LAGER STREET AND BOY LOUW ROAD DROP OFF TURN RIGHT INTO LAGER STREET TURN LEFT INTO COLENSO STREET DROP OFF AND LOAD TURN LEFT INTO KELVIN STREET DROP OFF AND LOAD TURN RIGHT INTO ROSHERVILLE STREET DROP OFF AND LOAD UP TO POWERVILLE TONY TAKE AWAYS TEMPORARY ALLOCATED TAXI RANK DROP-OFF AND LOAD AND RETURN BACK THE SAME ROUTE TO TSHEPISO TEMPORARY ALLOCATED TAXI RANK.

1) AOGPGP0116907 2) AM DUMA 7002065390089

3

- 4) not available New OL 6)

- 7.1.) Proposed List of Routes
- 7.1.1.) Minibus taxi-type service

3) 5988 EXTENSION 3, RIETVALLEI, KRUGERSDORP, 1739 KAGISO JHB BARA TRANSPORT SERVICES 5) 1 x 14 (Seatina)

Gazette Number: GPGWR147 (15 Jun 2015)

- 7.1.1.1. SWANEVILLE (LUSAKA) TEMPORARY ALLOCATED TAXI RANK AT THE BEGINNING OF SAN PIPER STREET (Origin), BARAGWANATH MAIN TAXI RANK (JOHANNESBURG) (Destination) -GPWRDMKJBTS0606(1001HF1001GE10053952)DEPART FROM SWANNEVILLE (LUSAKA) TEMPORARY ALLOCATED TAXI RANK AT THE BEGINNING OF SAN PIPER STREET, PROCEED AND TURN RIGHT INTO MAIN REEF ROAD, PRCEED AND TURN LEFT INTO IMPALA ROAD RIGHT THROUGH UP TO PROTEA GLEN, TURN LEFT INTO BOULEVARD ROAD, PROCEED TO MDLALOSE ROAD, TURN RIGHT INTO INDABA DRIVE, TURN LEFT INTO M68, PROCEED RIGHT THROUGH UP TO BARAGWANATH HOSPTAL MAIN TAXI RANK. RETURN USING SAME ROUTE DURING THE TRIPS TO BARAGWANATH HOSPITAL MAIN TAXI RANK THERE IS ONLY OFFLOADING AND PICK-UPS ON RETURN TRIPS ONLY.
- 7.1.1.2. LERATONG HOSPITAL MAIN TAXI RANK (Origin), BARAGWANATH MAIN TAXI RANK (JOHANNESBURG) (Destination) - GPWRDMKJBTS0605(1001FB1001GE10053951)DEPART FROM LERATONG HOSPITAL MAIN TAXI RANK, TURN RIGHT INTO ADCOCK ROAD, PROCEED INTO IMPALA ROAD RIGHT THROUGH UP TO PROTEA GLEN, TURN LEFT BOULEVARD ROAD, PROCEED TO MDLALOSE ROAD, TURN RIGHT INTO NDABA STREET, TURN LEFT INTO M68, PROCEED RIGHT THROUGH UP TO BARAGWANATH HOSPTAL MAIN TAXI RANK. RETURN USING SAME ROUTE DURING THE TRIPS TO BARAGWANATH HOSPITAL MAIN TAXI RANK THERE IS ONLY OFFLOADING AND PICK-UPS ON RETURN TRIPS ONLY.
- 7.1.1.3. SWANEVILLE (LUSAKA) TEMPORARY ALLOCATED TAXI RANK AT THE BEGINNING OF SAN PIPER STREET (Origin), JOHANNESBURG PARK CITY MAIN TAXI RANK (Destination) -GPWRDMKJBTS0604(1001HF1001KS10053950)DEPART FROM SWANEVILLE(LUSAKA) TEMPORARY ALLOCATED TAXI RANK AT THE BEGINNING OF SAN PIPER STREET, PROCEED AND TURN RIGHT INTO GEBA STREET, PROCEED AND TURN RIGHT INTO MAIN REEF ROAD RIGHT THROUGH TO JHB. PROCEED INTO MARKET STREET AND TURN LEFT INTO SAUER STREET, TURN RIGHT INTO BREE STREET AND TURN LEFT INTO RISSIK, TURN RIGHT INTO DE VILLIERS AND LEFT INTO WANDERES, TURN LEFT INTO THE PARK CITY MAIN TAXI RANK

RETURN TRIP :

FROM JHB PARK CITY MAIN TAXI RANK, TURN RIGHT INTO WANDERERS STREET, TURN RIGHT INTO DE VILIERS, TURN RIGHT INTO RISSIK STREET, PROCEED AND TURN LEFT INTO WOLMARANS STREET, PROCEED AND TURN RIGHT INTO M1 SOUTH, PROCEED AND TURN RIGHT INTO M2 WEST, PROCEED AND TURN LEFT INTO MAIN REEF ROAD STRAIGHT RIGHT THROUGH UNTILL YOU TURN LEFT INTO GEBA STREET, TURN LEFT INTO SAN PIPER STREET, PROCEED TO SWANEVILLE (LUSAKA) TEMPORARY ALLOCATED TAXI RANK AT THE BEGINNING OF SAN PIPER STREET.

DURING THE TRIPS, BOTH TO AND FROM THERE ARE DROP OFFS AND PICK-UPS, UP-TO HIGHGATE AND AFTER HIGHGATE ON RETURN TRIPS.

7.1.1.4. SWANEVILLE (LUSAKA) TEMPORARY ALLOCATED TAXI RANK AT THE BEGINNING OF SAN PIPER STREET (Origin), LERATONG HOSPITAL MAIN TAXI RANK (Destination) -GPWRDMKJBTS0611(1001HF1001FB00053957)FROM SWANÉVILLE (LUSAKA) TEMPORARY ALLOCATED TAXI RANKB AT THE BEGINNING OF SAN PIPER STREET , ENTER SAN PIPER, PASS EXT 12, TURN RIGHT GEBA STREET, TURN RIGHT INTO MAIN REEF RD R41, TURN LEFT INTO ADCOCK, TURN LEFT INTO THE LERATONG HOSPITAL MAIN TAXI RANK

FROM, TURN RIGHT INTO ADCOCK, TURN RIGHT INTO MAIN REEF RD R41, TURN LEFT INTO GEBA TREET, TURN LEFT INTO SAN PIPER AND ENTER THE SWANNEVILLVE (LUSAKA) TEMPORARY ALLOCATED MAIN TAXI RANK AT THE BEGINING LEFT ONTO SWANEVILLE ROAD VIA EXTENSION 12, TURN RIGHT INTO MAIN REEF ROAD R41, TURN LEFT INTO IMPALA ROAD RANK ON THE LEFT SIDE SAME IN RETURN.

PICK UP ON FORWARD TRIP AND RETURN TRIP ALONG THE ROUTE

7.1.1.5. SWANNEVILLE (LUSAKA) EXT 2&3 MAIN TAXI RANK (Origin), LERATONG HOSPITAL MAIN TAXI RANK (Destination) - GPWRDMKJBTS0612(1001HF1001FB00053958)FROM SWANNEVILLE (LUSAKA) MAIN TAXI RANK EXT 2 & 3 ,

TURN RIGHT INTO 3RD, TURN LEFT INTO 1ST AVE, TURN RIGHT INTO R41 MAIN REEF RD, PASS EXT12, PROCEED TO LERATONG HOSPITAL, TURN LEFT INTO ADCOCK, TURN LEFT INTO LERATONG HOSPITAL MAIN TAXI RANK

RETURN ROUTE,

FROM THE LERATON HOSPITAL MAIN TAXI RANK, TURN RIGHT INTO ADCOCK, TURN RIGHT INTO MAIN REEF R41, PROCEED ALONG R41, TURN LEFT INTO 1ST, TURN RIGHT INTO 3RD AVE AND ENTER ENTER SWANNEVILLE (LUSAKA) MAIN TAXI RANK EXT 2 & 3

FORWARD AND RETURN TRIPS DROP OFFS AND PICK UPS ALONG THE ROUTE

7.1.1.6. SWANEVILLE (LUSAKA) TEMPORARY ALLOCATED TAXI RANK AT THE BEGINNING OF SAN PIPER STREET (Origin), ROODEPOORT AT LAPIES TEMPORARY TAXI RANK IN VAN WYK STREET (Destination) -GPWRDMKJBTS0613(1001HF1001HI10053959)FROM SWANNEVILLE TEMPORARY ALLOCATED TAXI RANK AT THE BEGINNING OF SAN PIPER STREET, PROCEED AND TURN RIGHT INTO GEBA STREET, PASS EXT 12 TURN RIGHT INTO MAIN REEF RD R41, PASS WITPOORTJIE INTO ROODEPOORT, TURN LEFT INTO DURBAN DEEP CROSSING INTO GUSTAV RD, TURN LEFT INTO GOUD, JOIN HADEL STREET, TURN RIGHT INTO PRESIDENT SQUARE STREET, JOIN VAN WYK, ENTER TEMPORARY RANK AT CONER VAN WYK AND GOVERNMENT STREETS,

RETURN,

FROM ROODEPOORT AT LAPIES TEMPORARY TAXI RAXI RANK IN VAN WYK STREET TURN RIGHT INTO GOV STREET, TURN RIGHT INTO MARE STREET, TURN LEFT INTO GUSTAV, TURN RIGHT INTO MAIN REEF RD R41, PROCEED ALONG R41, TURN LEFT INTO GEBA STREET, TURN LEFT INTO SAN PIPER AND ENTER SWANNEVILLE TEMPORARY ALLOCATED TAXI RANK AT THE BEGINNING OF SAN PIPER STREET

PICK UPS AND DROP OFFS ON BOTH FORWARD AND RETURN TRIPS ALONG THE ROUTE

7.1.1.7. SWANNEVILLE (LUSAKA) EXT 2&3 MAIN TAXI RANK (Origin), KRUGERSDORP (PRETORIUS STREET) TAXI RANK (Destination) - GPWRDMKJBTS0614(1001HF1000CE00053960)FROM RIETVLEI EXT 1 VIA EXT 2 & 3, TURN RIGHT INTO MAIN REEF ROAD, LEFT INTO K13 TO KRUGERSDORP, PRETORIUS STREET TAXI RANK. SAME IN RETURN

CANCELLED REFER TO ROUTE WRDM0152

- 7.1.1.8. LERATONG HOSPITAL MAIN TAXI RANK (Origin), LENASIA STATION MAIN TAXI RANK (Destination) -GPWRDMKJBTS0607(1001FB1001HJ10053953)DEPART FROM LERATONG MAIN TAXI RANK, TURN RIGHT INTO ADCOCK ROAD, ENTER INTO IMPALA ROAD,PROCEED INTO R558, PASS GREEN VILLAGE AND PROTEA GLEN T-JUCTION, TURN LEFT INTO R559, CROSS POTCH ROAD. TURN LEFT INTO R558 TO LENZ/SYFERFONTEIN. PROCEED ON R558 LENS ROAD, CROSS OVER RAIL LINE AND TURN RIGHT INTO LENASIA DRIVE - INTO THE LENASIA STATION MAIN RANK ON THE LEFT. VARIOUS PICK-UPS AND DROP-OFFS ALONG THE ROAD TO AND FROM
- 7.1.1.9. SWANEVILLE (LUSAKA) TEMPORARY ALLOCATED TAXI RANK AT THE BEGINNING OF SAN PIPER STREET (Origin), RANDFONTEIN MAIN TAXI RANK (Destination) - GPWRDMKJBTS0608(1001HF1001G510053954)FROM SWANEVILLE MAIN TAXI RANK ROAD PASS EXT 12, ENTER GEBA STREET INTO KAGISO AVENUE, TURN LEFT INTO MAIN REEF ROAD, R41, PROCEED AND TURN RIGHT INTO M13, ALTERNATIVELY STRAIGHT THROUGHT R41 UNTIL YOU ENTER OLD MAIN REEF ROAD, ENTER AZAADVILLE, TURN LEFT INTO TAJ MAHAL, TURN RIGHT INTO AZAADVILE AVE, TURN RIGHT INTO OLD MAIN REEF ROAD, PASS PONGWENI, TURN LEFT INTO MAIN REEF R28, TURN INTO CEMETRY RD, LEFT INTO RAILWAY STREET, TURN RIGHT INTO SUTHERLAND, TURN RIGHT INTO THE STATION MAIN TAXI RANK. RETURN BACK THE SAME ROUTE.

DROP OFF IN AZAADVILLE ON FORWARD TRIP AND PICK UP ON RETURN TRIP.

7.1.1.1 SWANNEVILLE (LUSAKA) EXT 2&3 MAIN TAXI RANK (Origin), RANDFONTEIN STATION MAIN TAXI RANK (Destination) - GPWRDMKJBTS0609(1001HF1001G110053955)FORM SWANNEVILLE (LUSAKA) EXT2 & 3 MAIN TAXI RANK, TURN RIGHT INTO THIRD AVE, TURN LEFT INTO FIRST AVE, TURN LEFT INTO MAIN FEEF RD R41, PROCEED AND TURN LEFT INTO MALGHUM RD, PASS RANDFONTEIN POLICE STATION INTO SUTHERLAND AVE, TURN RIGHT INTO STATION RD INTO MAIN RANK

RETURN ROUTE: FROM THE STATION MAIN RANK TURN LEFT INTPO STATION MAIN RD, ENTER RAILWAY STREET, TURN RIGHT INTO 9TH STREET TURN LEFT INTO MAIN REEF RD R28, TURN RIGHT INTO MAIN REEF RD R41, TURN RIGHT INTO FIRST AVE, TURN RIGHT INTO THIRD AVE AND ENTER THE MAIN RANK FROM MALGHUM RD DROP OFF ONLY ALONG THE RD ON THE FOWARD TRI, BACK TRIPS PICK-UPS ONLY AS FROM R41

7.1.1.1 SWANNEVILLE (LUSAKA) EXT 2&3 MAIN TAXI RANK (Origin), KRUGERSDORP PRETORIA STREET MAIN TAXI RANK (Destination) - GPWRDMKJBTS0610(1001HF1001GA00053956)FROM SWANNEVILLE (LUSAKA) MAIN TAXI RANK EXT 2 & 3, TURN RIGHT INTO FIRST AVENUE, PROCEED TO THE T-JUNCTION AND TURN RIGHT INTO R41, TURN LEFT INTO M13, PROCEED TO R28 AND TURN LEFT, TURN RIGHT INTO MONUMENT STREET, TURN RIGHT INTO KRUGER STREET, TURN LEFT INTO COMMISSIONER STREET, TURN RIGHT INTO FOUNTAIN STREET AND ENTER THE KRUGERSDORP PRETORIA STREET MAIN TAXI RANK.

RETURN TRIP

FROM KRUGERSDORP PRETORIA STREET MAIN TAXI RANK, TURN LEFT INTO PRETOIA STREET, TURN RIGHT INTO PARDEKRAAL AVENUE, PROCEED TO M13, TURN RIGHT INTO MAIN REEF RD R41, TURN LEFT INTO FIRST AVE, TURN RIGHT INTO THIRD AVE LEADING TO THE SWANNEVILLE (LUSAKA) MAIN TAXI RANK EXT 2 AND 3

FORWAD PICK UP ALONG THE ROUTE TO KRUGERSDORP, ON RETURN TRIP START PICK UP FROM M13.

7.1.1.1 LERATONG HOSPITAL MAIN TAXI RANK (Origin), JOHANNESBURG PARK CITY MAIN TAXI RANK (Destination) -GPWRDMKJBTS0601(1001H91001KS10053947)DEPART FROM LERATONG HOSPITAL MAIN TAXI RANK, TURN RIGHT INTO ADCOCK STREET, PROCEED TO THE INTERCECTION AND TURN LEFT INTO MAIN REEF ROAD, PROCEED PASS ROODEPOORT, PASS ROBERTSVILLE, PASS STORMHILL, PASS HIGH GATE SHOPPING CENTER, PROCEED WITH R41 PASS CRISIS, PAS FORDSBURG, PROCEDD PASS JHB CENTRAL POLICE STATION INTO MARKET STREET, TURN LEFT INTO SOUR STREET, PROCEED AND TURN RIGHT INTO BREE STREE, PROCEED AND TURN LEFT INTO RISSIK STREET, TURN RIGHT INTO DE VILLIERS STREET, TURN LEFT INTO WANDERES STREET, PROCEED INTO JHB PARK CITY MAIN TAXI RANK.

RETURN TRIP: TURN RIGHT INTO WONDERES STREET, TURN RIGHT INTO DE VILLIERS, TURN RIGHT INTO RISSKIK, PROCEED AND TURN LEFT INTO WOLMARANS STREET, PROCEED AND TURN RIGHT INTO MI SOUTH, TURN RIGHT INTO M2 WEST ROODEPORT, PROCEED INTO MAIN REEF ROAD AND TURN RIGHT INTO ADCOCK STREET AND TURN LEFT INTO LERATONG HOSPITAL MAIN TAXI RANK DURING THE TRIPS, BOTH TO AND FROM THERE ARE DROP OFFS AND LOADS.

7.1.1.1 KRUGERSDORP STATION MAIN TAXI RANK (Origin), JOHANNESBURG PARK CENTRAL TAXI RANK/JACK MINCER (Destination) - GPWRDMKJBTS0602(1000CE1001KS10053948)DEPART FROM KRUGERSDORP STATION MAIN TAXI RANK,TURN RIGHT INTO MARKET STREET, PROCEED AND TURN RIGHT INTO LUIPARD STREET, PROCEED INTO MAIN ROAD, PROCEED AND PASS LUIPARDSVLEI STATION, PROCEED AND TURN RIGHT INTO ONDERKKERS ROAD, PROCEED RIGHT UP TO BRAAMFONTEIN, PROCEED INTO SMITH STREET, TURN RIGHT INTO HARRISON, TURN LEFT INTO DEVILLIERS, TURN LEFT INTO WONDERES AND LEFT INTO JHB PARK CITY MAIN TAXI RANK. BACK THE SAME ROUTE

DURING THE TRIPS, BOTH TO AND FROM THERE ARE DROP OFFS AND PICK-UPS, UP-TO AND AFTER HENDRIEK POTGIETER.

7.1.1.1 SWANNEVILLE (LUSAKA) EXT 2&3 MAIN TAXI RANK (Origin), JOHANNESBURG PARK CITY MAIN TAXI RANK (Destination) - GPWRDMKJBTS0603(1001HF1001KS10053949)DEPART FROM SWANNEVILLE (LUSAKA) EXT 2 AND 3, TURN RIGHT INTO THIRD AVENUE, PROCEED AND TURN LEFT INTO FIRST AVENUE, PROCEED AND TURN RIGHT INTO MAIN REEF ROAD RIGHT THROUGH TO JHB, PROCEED INTO MARKET STREET AND TURN LEFT INTO SOUR STREET, TURN RIGHT INTO BREE STREET AND TURN LEFT INTO RISSIK AND LEFT INTO WANDERES, TURN LEFT INTO THE PARK CITY MAIN TAXI RANK

RETURN TRIP :

FROM JHB PARK CITY MAIN TAXI RANK, TURN RIGHT INTO WANDERERS STREET, TURN RIGHT INTO DE VILIERS, TURN RIGHT INTO RISSIK STREET, PROCEED AND TURN LEFT INTO WOLMARANS STREET, PROCEED AND TURN RIGHT INTO M1 SOUTH, PROCEED AND TURN RIGHT INTO M2 WEST, PROCEED AND TURN LEFT INTO MAIN REEF ROAD STRAIGHT RIGHT THROUGH UNTILL YOU TURN LEFT INTO FIRST AVENUE, TURN RIGHT INTO THIRD AVENUE, TURN LEFT INTO THE SWANNEVILLE (LUSAKA) MAIN TAXI RANK EXT 2 AND 3

DURING THE TRIPS, BOTH TO AND FROM THERE ARE DROP OFFS AND PICK-UPS, UP-TO AND AFTER HIGH GATE SHOPPNG CENTER.

7.1.1.1 TSEPISONG LOCATION EXT 1 MAIN TAXI RANK (Origin), BARAGWANATH MAIN TAXI RANK (JOHANNESBURG) (Destination) - GPWRDMKJBTS0615(1001HI1001GE00053962)FROM TSEPISONG LOCATION EXT 1 MAIN TAXI RANK, PROCEED TO EXT 2 MAIN RANK PICK UP POINT, PROCEED INTO IMPALA ROAD RIGHT THROUGH UP TO PROTEA GLEN, TURN LEFT INTO BOULEVARD ROAD, PROCEED TO MDLALOSE ROAD, TURN RIGHT INTO NDABA STREET, TURN LEFT INTO M68, PROCEED RIGHT THROUGH UP TO BARAGWANATH HOSPTAL MAIN TAXI RANK. RETURN USING SAME ROUTE DURING THE TRIPS TO BARAGWANATH HOSPITAL MAIN TAXI RANK THERE IS ONLY OFFLOADING AND PICK-UPS ON RETURN TRIPS ONLY.

7.1.1.1 TSEPISONG LOCATION EXT 1 MAIN TAXI RANK (Origin), JOHANNESBURG (FRAZER STREET) TEMPORARY ALLOCATED STREET (Destination) - GPWRDMKJBTS0616(1001HI1001RY00053963)FROM TSIPISONG LOCATION EXT 1 MAIN TAXI RANK, PROCEED TO EXT 2 MAIN RANK PICK UP POINT, PROCEED AND TURN LEFT INTO TO IMPALA RD, TURN RIGHT INTO MAIN REEF RD, PROCEED PASS ROODEPOORT, PASS ROBERTSVILLE, PASS STORMHILL, PASS HIGH GATE SHOPPING CENTER, PROCEED WITH R41 PASS CRISIS, PAS FORDSBURG, PROCEDD PASS JHB CENTRAL POLICE STATION INTO MARKET STREET, TURN LEFT INTO SOUR STREET, PROCEED AND TURN RIGHT INTO BREE STREET, TURN RIGHT INTO FRAZER STREET, ENTER TEMPORARY ALLOCATED TAXI RANK.

RETURN TRIP, TURN RIGHT INTO JEPPE, TURN RIGHT INTO SAUER STREET, STRAIGHT ALONG QUEEN ELIZABERTH BRIDGE, PROCEED AND TURN LEFT INTO WOLMARANS STREET, PROCEED AND TURN RIGHT INTO MI SOUTH, TURN RIGHT INTO M2 WEST ROODEPORT, PROCEED INTO MAIN REEF ROAD. TURN LEFT INTO IMPALA AND RIGHT INTO TSEPISONG LOCATION EXT 2 PICK UP POINT AND PROCEED TO EXT 1 MAIN TAXI RANK.

ON BACKWARD TRIP PICK UP FROM HIGHGATE, FORWARD TRIP ONLY OFFLOAD FROM HIGHGATE TO JHB

7.1.1.1 TSEPISONG LOCATION EXT 1 MAIN TAXI RANK (Origin), LENASIA MAIN TAXI RANK (Destination) -GPWRDMKJBTS0617(1001HI1001HJ00053964)FROM TSEPISONG LOCATION EXT 1 MAIN TAXI RANK, PROCEED TO EXT 2 MAIN RANK PICK UP POINT, ENTER INTO IMPALA ROAD,PROCEED INTO R558, PASS GREEN VILLAGE AND PROTEA GLEN T-JUCTION, TURN LEFT INTO R559, CROSS POTCH ROAD. TURN LEFT INTO R558 TO LENZ/SYFERFONTEIN. PROCEED ON R558 LENS ROAD, CROSS OVER RAIL LINE AND TURN RIGHT INTO LENASIA DRIVE - INTO THE LENASIA STATION MAIN RANK ON THE LEFT. RETURN BACK THE SAME ROUTE

VARIOUS PICK-UPS AND DROP-OFFS ALONG THE ROAD TO AND FROM

3) 3494 XUMA STREET, WESTONAREA

Gazette Number: GPGWR147 (15 Jun 2015)

TRANSPORT SERVICES

5) 1 x 13 (Seating)

WESTONAREA, 1779 GREATER WESTONARIA

1) AOGPGP0116907 2) RM RAMALEFANE 6608180331088 0

4) not available New OL

6)

7.1.) Proposed List of Routes

- 7.1.1.) Minibus taxi-type service
- 7.1.1.1. BEKKERSDAL MAIN TAXI RANK KHOMO-EA-HLABA (Origin), WESTONARIA MAIN TAXI RANK (EDWARD STREET) (Destination) - GPWRDMGWTS0505(1000141001GU00050392)FROM BEKKERSDAL MAIN TAXI RANK, LOAD, TURN RIGHT INTO KHOMO-EA-HLABA STREET, PROCEED AND TURN LEFT INTO R28, PROCEED AND TURN RIGHT INTO VAN DER BEIJL STREET. DROP OFF AND PICK UP, PROCEED TO GRINAKER, DROP OFF AND PICK UP, THEN TURN LEFT TO RAILWAY CROSSING, THEN TURN RIGHT INTO INDUSTRIAL AREA INTO DARFCALL STREET, PROCEED AND TURN LEFT INTO EDWARD AVENUE, PROCEED AND TURN RIGHT INTO THE WESTONARIA EDWARD STREET TAXI RANK. DROP OFF AND LOAD.

RETURN THE SAM EROUTE

RETURN THE SAME ROUTE

ALTERNATIVELY: FROM R28, DROP OFF AT REAKAGA ROAD, PROCEED AND TURN BACK INTO EDWARD STREET, PROCEED ON EDWARD AND DROP OFF ALONG THE ROAD, PROCEED UNTIL YOU EBTER THE WESTONARION EDWARD STREET TAXI RANK

RETURN: TURN RIGHT INTO FORBES STREET, TURN LEFT INTO BOTHA STREET, TURN RIGHT INTO EDWARD STREET, AND PROCEED THROUGH THE SAME ROUTE TO BEKKERSDAL MAIN TAXI RANK.

- 7.1.1.2. WESTONARIA MAIN TAXI RANK (DAVIES STREET) (Origin), RANDFONTEIN STATION MAIN TAXI RANK (Destination) - GPWRDMGWTS0526(1001GT1001G110050407)FROM FORBES STREET TAXI RANK, LOAD, PROCEED INTO FORBES STREET, PROCEED INTO BOTHA STREET, PROCEED UP TO EDWARDS STREET, TURN RIGHT INTO R28, PROCEED TO PEZVALLEY ROAD, DROP OFF, PROCEED TO SEGAETSHO ROAD DROP OFF, PROCEED TO NGQONYELA STREET, DROP OFF, PROCEED TO FOUR-WAY STOP, DROP OFF, PROCEED TO MAIN REEF ROAD IN RANDFONTEIN, TURN LEFT INTO TWEEDE STREET, TURN RIGHT INTO VILLAGE STREET, DROP OFF, PROCEED TO SUTHERLAND STREET, TURN LEFT INTO RANDFONTEIN STATION TAXI RANK, DROP OFF AND LOAD AND RETURN THE SAME ROUTE.
- 7.1.1.3. WESTONARIA MAIN TAXI RANK (DAVIES STREET) (Origin), VENTERSPOST AND TOWNSHIP PICK UP POINT NEXT TO POST OFFICE (Destination) - GPWRDMGWTS0520(1001GU1001H100050406)FROM WESTONARIA FORBES RANK, LOAD, TURN LEFT INTO FORBES STREET, THEN LEFT INTO CONDRINGTON STREET, THEN RIGHT OVER THE RAILWAY CROSSING, PROCEED AND TURN LEFT INTO VANDERBIJL STREET, PROCEED STRAIGHT TO VENTERPOST MINE, DROP OFF AND LOAD, THEN PROCEED TO VENTERPOST TOWNSHIP, DROP OFF AND LOAD. AND RETURN THE SAME ROUTE.
- 7.1.1.4. WESTONARIA MAIN TAXI RANK (EDWARD STREET) (Origin), COOKE 3 MINE TAXI RANK (Destination) -GPWRDMGWTS0527(1001GU1001HB10050405)FROM WESTONARIA EDWARD STREET MAIN TAXI RANK, LOAD, TURN RIGHT FORBES STREET, PROCEED AND TURN LEFT INTO VAN REEBIEK STREET, TURN LEFT INTO NEPTUNUS STREET, TURN RIGHT INTO R28, TURN LEFT INTO N12, PROCEED PASS SIMUNYE EXT 4, TURN LEFT INTO COOK SECTION PRIVATE RD, PROCEED ACROSS RAILWAY LINE, PROCEED AND ENTER COOK 3 MINE TAXI RANK, DROP OFF AND LOAD.
- 7.1.1.5. WESTONARIA MAIN TAXI RANK (DAVIES STREET) (Origin), KLOOF MINE TAXI RANK (Destination) -GPWRDMGWTS0510(1000VO1001GX00050404)FROM WESTONARIA DAVIES STREET TAXI RANK, LOAD, TURN LEFT INTO PRESIDENT STYN STREET, TURN RIGHT INTO VAN RIEBEECK STREET, TURN RIGHT INTO JAN BLIGNAUT STREET, THEN TURN RIGHT INTO N12 LEADING TO POTCHEFSTROOM, THEN TURN LEFT INTO A PRIVATE ROAD, DROP OFF AND PICK UP, TURN LEFT INTO BURNSKLOOF DRIVE, DROP OFF NEXT TO TOTAL GARAGE, PROCEED AND TURN LEFT INTO WATERKLOOF STREET, PROCEED PASS FOURWAY STOP, TURN RIGHT INTO BLOMSKLOOF DRIVE, PROCEED AND DROP OFF AND PICK UP AT SPAR, PROCEED AND TURN RIGHT INTO BLOMSKLOOF STREET, DROP OFF, PROCEED AND TURN LEFT INTO PROTEA AVENUE, DROP OFF, TURN BACK AT PINE STREET AND RETURN ALONG PROTEA AVENUE, TURN LEFT INTO GLENHARVIE ROAD, PROCEED PASS KLOOF MINE MAIN OFFICES, PROCEED AND TURN LEFT INTO THE KLOOF OLD POST OFFICES, PROCEED AND TURN RIGHT INTO THE MINE MAIN GATE, PROCEED INTO THE MINE TAXI RANK, DROP OFF AND LOAD.RETURN THE SAME ROUTE
- 7.1.1.6. WESTONARIA MAIN TAXI RANK (DAVIES STREET) (Origin), LENASIA & BARA STATION MAIN TAXI RANK (TRADE ROUTE MALL) (Destination) GPWRDMGWTS0522(1000VO1001H300050403)FROM WESTONARIA DAVIES STREET RANK, LOAD, PROCEED INTO PRESIDENT STREET, PROCEED INTO VAN RIEBEECK STREET,

PROCEED INTO NEPUTUNUS STREET, TURN RIGHT INTO R28, THEN LEFT INTO N12, PROCEED TO ZUURBEKOM GARAGE, DROP OFF AND LOAD, PROCEED INTO R558, LEADING TO LENASIA, PROCEED OVER THE RAILWAY CROSSING, PROCEED TO TRADE ROUTE MALL MAIN RANK, DROP OFF BACK, RETURN BACK TO N12 LEADING TO JOHANNESBURG, THEN TURN LEFT INTO OLD POTCHEFSTROOM ROAD, PROCEED TO PROTEA GARDEN MALL, DROP OFF, PROCEED TO MOROKA POLICE STATION, DROP OFF ALONG THE ROAD, PROCEED TO PIMVILLE, DROP OFF ALONG THE ROAD, PROCEED TO BARAGWANATH TAXI RANK, DROP OFF AND LOAD.

AND RETURN THE SAME ROUTE

- 7.1.1.7. WESTONARIA MAIN TAXI RANK (DAVIES STREET) (Origin), ELISBURG MINE TAXI RANK (Destination) -GPWRDMGWTS0509(1000VO1001GW00050402)FROM WESTONARIA DAVIES STREET RANK, LOAD, PROCEED INTO PRESIDENT STREET, PROCEED INTO VAN RIEBEECK STREET, PROCEED INTO NEPTUNUS STREET, THEN TURN RIGHT INTO R28, PROCEED PASS FOUR WAY STOP, DROP OFF AND PICK UP ALONG R28, PROCEED INTO R28 ROAD LEADING TO VEREENIGING, THEN TURN RIGHT INTO A PRIVATE ROAD PASSING HILLSHAVEN, DROP OFF AND PICK UP, THEN PROCEED INTO D1520 ROAD, TURN LEFT INTO A PRIVATE ROAD LEADING TO ELISBURG MINE TAXI RANK. DROP OFF AND LOAD AND RETURN THE SAME ROUTE.
- 7.1.1.8. BEKKERSDAL MAIN TAXI RANK KHOMO-EA-HLABA (Origin), WESTERN AREAS MINE MAIN TAXI RANK (Destination) - GPWRDMGWTS0538(1000VO1001GV00050401)FROM BEKKERSDAL MAIN TAXI RANK, LOAD, TURN LEFT INTO KHOMO-EA-HLABA STREET, TURN LEFT INTO R28, PROCEED PAST SIMUNYE SETTLEMENT, TURN LEFT INTO N12, THEN TURN RIGHT INTO PRIVATE ROAD LEADING TO WESTERN AREAS MINE TAXI RANK, DROP OFF AND LOAD. AND RETURN THE SAME ROUTE
- 7.1.1.9. WESTONARIA MAIN TAXI RANK (DAVIES STREET) (Origin), POORTJIE MAIN TAXI RANK (Destination) -GPWRDMGWTS0515(1000VO1001H000050400)FROM WESTONARIA DAVIES STREET RANK, LOAD, PROCEED INTO PRESIDENT STREET, PROCEED INTO NEPTUNUS STREET, THEN TURN RIGHT INTO R28, PROCEED PASS FOUR WAY STOP, ALONG R28 DROP OFF, PROCEED TO ENGEN GARAGE DROP OFF AND PICK UP, PROCEED TO JACHFONTEIN, DROP OFF AND PICK UP, PROCEED AND TURN LEFT INTO A ROAD LEADING TO POORTJIE MAIN RANK, DROP OFF AND LOAD AND RETURN THE SAME ROUTE
- 7.1.1.1 BEKKERSDAL MAIN TAXI RANK KHOMO-EA-HLABA (Origin), WESTERN AREAS MINE MAIN TAXI RANK (Destination) - GPWRDMGWTS0517(1000141001GV00050391)FROM BEKKERSDAL MAIN RANK KHOMO-EA-HLABA STREET, LOAD,TURN LEFT INTO R28 PROCEED, PROCEED PAST SIMUNYE SETTLEMENT, PROCEED TO FOUR WAY STOP, DROP OFF AND LOAD THEN TURN LEFT INTO N12, THEN TURN RIGHT INTO A PRIVATE ROAD LEADING STRAIGHT TO WESTERN AREAS MINE TAXI RANK, DROP OFF AND LOAD AND RETURN THE SAME ROUTE
- 7.1.1.1 BEKKERSDAL MAIN TAXI RANK KHOMO-EA-HLABA (Origin), LENASIA & BARA MAIN TAXI RANK (STATRADE ROUTE MALL) (Destination) - GPWRDMGWTS0521(1000141001H200050390)FROM BEKKERSDAL MAIN RANK, RIGHT INTO KHOMO-EA-HLABA STREET, LOAD, THEN TURN LEFT INTO R28, THEN TURN LEFT INTO N12 LEADING TO JOHANNESBURG, THEN TURN RIGHT INTO R558 LEADING TO LENASIA, THEN TURN LEFT AND PROCEED OVER THE RAILWAY CROSSING, PROCEED TO MAIN RANK TRADE ROUTE MALL, DROP OFF, THEN BACK TO N12 LEADING TO JOHANNESBURG, THEN TURN LEFT INTO OLD POTCHEFSTROOM ROAD, STRAIGHT, PASS PROTEA GARDENS MALL, DROP OFF, PROCEED TO MOROKA POLICE STATION, DROP OFF ALONG THE ROAD, PROCEED TO PIMVILLE, DROP OFF, PROCEED TO BARAGWANATH TAXI RANK, DROP OFF AND LOAD AND RETURN THE SAME ROUTE.
- 7.1.1.1 BEKKERSDAL MAIN TAXI RANK KHOMO-EA-HLABA (Origin), COOKE 1, 2,3 & DOORNKOP MINE TAXI RANK (Destination) - GPWRDMGWTS0530(1000141001HA10050389)FROM BEKKERSDAL MAIN RANK, LOAD, TURN LEFT INTO KHOMO-EA-HLABA STREET, TURN LEFT INTO PANYA-PANYA STREET, THEN PROCEED TOWARDS THE NORTH-WEST, EXIT INTO THE ROAD BETWEEN R28 & R559, THEN TURN RIGHT INTO COOKE 2 MINE RANK, DROP OFF AND LOAD, PROCEED TO COOKE 3 MINE RANK, DROP OFF AND LOAD,PROCEED TO COOKE 1 MINE RANK, DROP OFF AND LOAD,RETURN BACK TO R559, PROCEED AND TURN LEFT INTO R558, PROCEED AND RETURN THE SAME ROUTE TO BEKKERSDAL
- 7.1.1.1 BEKKERSDAL MAIN TAXI RANK KHOMO-EA-HLABA (Origin), LERATON HOSPITAL TAXI RANK (Destination) -GPWRDMGWTS0531(1000141001H910050388)FROM BEKKERSDAL MAIN RANK, LOAD, TURN LEFT INTO KHOMO-EA-HLABA STREET, TURN LEFT INTO PANYA-PANYA STREET, PROCEED TO THE NORTH WEST EXIT, TURN RIGHT INTO THE ROAD BETWEEN R28 & R558, THEN STRAIGHT AND TURN LEFT INTO R559. THEN STRAIGHT AND PASS A FOURWAY STOP, AND LEFT INTO LERATONG HOSPITAL MAIN TAXI RANK, DROP OFF AND LOAD. AND RETURN SAME ROUTE

- 7.1.1.1 BEKKERSDAL MAIN TAXI RANK KHOMO-EA-HLABA (Origin), VENTERSPOST AND TOWNSHIP PICK UP POINT NEXT TO POST OFFICE (Destination) - GPWRDMGWTS0532(1000141001H100050387)FROM BEKKERSDAL MAIN RANK, LOAD, TURN LEFT INTO KHOMO-EA-HLABA STREET, PROCEED STRAIGHT AND PASS THE R28, TURN RIGHT INTO A ROAD LEADING TO VENTERSPOST, PROCEED AND DROP OFF AT STOP SIGN, TURN RIGHT INTO VENTERSPOST PRIVATE ROAD, PROCEED AND ENTER VENTERSPOST TOWNSHIP TEMPORARY TAXI RANK NEXT TO POST OFFICE, DROP OFF AND LOAD. RETURN BACK THE SAME ROUTE
- 7.1.1.1 BEKKERSDAL MAIN TAXI RANK KHOMO-EA-HLABA (Origin), ELISBURG MINE TAXI RANK (Destination) -GPWRDMGWTS0537(1000141001GW00050386)FROM BEKKERSDAL MAIN RANK, LOAD, TURN LEFT INTO KHOMO-EA-HLABA STREET, PROCEED AND TURN LEFT INTO R28,TURN RIGHT INTO N12, PROCEED STRAIGHT UNTIL TURNING RIGHT INTO ROAD PASSING HILLSHAVEN, TURN LEFT INTO ROAD LEADING TO ELISBURG MINE TAXI RANK, DROP OFF AND LOAD AND RETURN BACK TO BEKKERSDAL PASS WESTONARIA
- 7.1.1.1 BEKKERSDAL MAIN TAXI RANK KHOMO-EA-HLABA (Origin), CARLETONVILLE MAIN TAXI RANK (Destination) -GPWRDMGWTS0535(10001410000M10050385)FROM BEKKERSDAL MAIN RANK, LOAD, TURN LEFT INTO KHOMO-EA-HLABA STREET, PROCEED AND TURN LEFT INTO R28, PROCEED TILL FOUR-WAY STOP (JHB-POTCH), TURN RIGHT INTO N12 WEST, PROCEED AND TURN RIGHT INTO R501, PROCEED UNTIL FOUR-WAY STOP, TURN RIGHT INTO ADNEW STREET, PROCEED OVER RAILWAY LINE INTO AGATE STREET, PROCEED ACROSS ANNAN ROAD, PROCEED INTO ONXY AVENUE, THEN TURN LEFT INTO CARLETONVILLE TAXI RANK, DROP OFF AND LOAD AND BACK THE SAME ROUTE
- 7.1.1.1 BEKKERSDAL MAIN TAXI RANK KHOMO-EA-HLABA (Origin), KLOOF MINE TAXI RANK (Destination) -GWRDMGWTS0536(1000141001GX00050384)FROM BEKKERSDAL MAIN RANK, LOAD, TURN LEFT INTO KHOMO-EA-HLABA STREET, PROCEED AND TURN LEFT INTO R28, TURN RIGHT INTO N12, THEN TURN LEFT INTO ROAD PASSING GLENHARVIE, THEN TURN LEFT INTO PRIVATE ROAD LEADING STRAIGHT TO KLOOF MINE TAXI RANK, DROP OFF AND LOAD AND RETURN BACK SAME ROUTE
- 7.1.1.1 BEKKERSDAL MAIN TAXI RANK KHOMO-EA-HLABA (Origin), LIBANON MINE TAXI RANK (Destination) -GPWRDMGWTS0534(1000141001GZ00050383)FROM BEKEKRSDAL MAIN RANK, LOAD, TURN LEFT INTO KHOMO-EA-HLABA STREET, PROCEED AND TURN LEFT INTO R28, TURN RIGHT INTO VANDERBIJL STREET, TURN LEFT AND PROCEED OVER RAILWAY LINE, TURN RIGHT INTO BRIDGES STREET, THEN PROCEED STRAIGHT TO LIBANON MINE TAXI RANK, DROP OFF AND LOAD RETURN USING SAME ROUTE BACK TO BEKKERSDAL
- 7.1.1.1 BEKKERSDAL MAIN TAXI RANK KHOMO-EA-HLABA (Origin), LEEUDOORN MINE TAXI RANK (Destination) -GPWRDMGWTS0533(1000141001GY00050382)FROM BEKKERSDAL MAIN RANK, LOAD, TURN LEFT INTO KHOMO-EA-HLABA STREET, PROCEED AND TURN LEFT INTO R28, THEN TURN RIGHT INTO N12, TURN LEFT INTO PRIVATE ROAD PASSING GLENHARVIE, THEN TURN RIGHT INTO LEEUDORN MINE TAXI RANK, DROP OFF AND LOAD. AND RETURN SAME ROUTE
- 7.1.1.2 WESTONARIA MAIN TAXI RANK (DAVIES STREET) (Origin), WESTERN AREAS MINE MAIN TAXI RANK (Destination) - GPWRDMGWTS0508(1000141001GV00050381)FROM WESTONARIA DAVIES STREET RANK, LOAD, PROCEED INTO PRESIDENT STREET, PROCEED INTO VAN RIEBECK STREET, PROCEED INTO NEPTUNUS STREET, THEN TURN RIGHT INTO R28, PROCEED AND TURN LEFT INTO N12, THEN TURN RIGHT INTO A PRIVATE ROAD LEADING STRAIGHT TO WESTERN AREAS MINE TAXI RANK, DROP OFF AND LOAD AND RETURN THE SAME ROUTE.
- 7.1.1.2 BEKKERSDAL MAIN TAXI RANK KHOMO-EA-HLABA (Origin), ELISBURG MINE TAXI RANK (Destination) -GPWRDMGWTS0518(1000141001GW00050379)FROM BEKKERSDAL MAIN RANK INTO KHOMO-EA-HLABA STREET, LOAD; PROCEED TO R28 ROAD, TURN LEFT INTO R28, THEN PROCEED STRAIGHT AND CROSS THE FOUR WAY STOP, DROP OFF AND PICK UP, THEN TURN RIGHT INTO A ROAD WHICH PASSES HILLSHAVEN, THEN TURN LEFT INTO A ROAD LEADING TOWARD THE MINE AND TURN LEFT INTO A PRIVATE MINE ROAD LEADING TO ELISBURG MINE RANK AND RETURN THE SAME ROUTE
- 7.1.1.2 BEKKERSDAL MAIN TAXI RANK KHOMO-EA-HLABA (Origin), POORTJIE MAIN TAXI RANK (Destination) -GPWRDMGWTS0516(1000141001H000050380)FROM BEKKERSDAL MAIN RANK KHOMO-EA-HLABA STREET, LOAD, TURN LEFT INTO R28, PROCEED PAST SIMUNYE SETTLEMENT, PROCEED PASS FOUR WAY STOP, PROCEED ALONG R28 TO ENGEN GARAGE, DROP OFF AND PICK UP, THEN PROCEED STRAIGHT ALONG A 3

ROAD LEADING TO VEREENIGING THEN TURN LEFT INTO A ROAD LEADING TO POORTJIE TAXI RANK, DROP OFF AND LOAD AND RETURN THE SAME ROUTE.

- 7.1.1.2 BEKKERSDAL MAIN TAXI RANK KHOMO-EA-HLABA (Origin), CARLETONVILLE MAIN TAXI RANK (Destination) -GPWRDMGWTS0529(10001410000M10050393)FROM BEKKERSDAL TAXI RANK ON KHOMO-EA-HLABA STREET, LOAD, TURN LEFT INTO R28, PROCEED PAST SIMUNYE SETTLEMENT UNTIL FOURWAY STOP (JOHANNESBURG-POTCHEFSTROOM). TURN RIGHT INTO N12 WEST, PROCEED AND TURN RIGHT INTO R501, PROCEED TO COROBRICK, DROP OFF, PROCEED TO EAST-DRIEFONTEIN ROAD, DROP OFF, PROCEED TO WEST-DRIEFONTEIN ROAD, DROP OFF, PROCEED TO FOURWAY STOP, TURN RIGHT INTO AGNEW ROAD, PROCEED OVER RAILWAY LINE INTO AGATE STREET, PROCEED PASS ANNAN ROAD, THEN TURN INTO ONXY AVENUE, AND THEN TURN LEFT INTO CARLETONVILLE TAXI RANK, DROP OFF AND LOAD AND BACK THE SAME ROUTE
- 7.1.1.2 BEKKERSDAL MAIN TAXI RANK KHOMO-EA-HLABA (Origin), JOHANNESBURG WANDERES MAIN RANK (Destination) - GPWRDMGWTS0524(1000141001H600050394)FROM BEKKERSDAL TAXI RANK, LOAD, PROCEED INTO KHOMO-EA-HLABA STREET, PROCEED PASS BEKKERSDAL WEST CLINIC UNTIL STOP SIGN, TURN RIGHT INTO R28. AT THE FOUR-WAY STOP, TURN LEFT INTO N12, PROCEED PASS ZUURBEKOM GARAGE, DROP OFF AND PICK UP, PROCEED TO LENZ N12 ROBOT, DROP OFF ALONG THE ROAD, PROCEED PASS THE SOWETO TURN-OFF, PROCEED ON N12, TURN LEFT INTO M2 EAST AND THEN TURN INTO RISSIK STREET. TURN RIGHT INTO BREE STREET AND THEN TURN LEFT INTO WANDERERS STREET, PROCEED AND ENTER WANDERES TAXI RANK. DROP OFF AND LOAD AND BACK THE SAME ROUTE.
- 7.1.1.2 BEKKERSDAL MAIN TAXI RANK KHOMO-EA-HLABA (Origin), MACHAENENG TAXI RANK (Destination) -GPWRDMGWTS0547(1000141001H800050395)FROM BEKKERSDAL TAXI RANK, LOAD, TURN LEFT INTO KHOMO-EA-HLABA STREET, PROCEED AND TURN LEFT INTO R28 TO VEREENIGING, PROCEED AND PASS THE JHB-POTCH FOUR-WAY STOP. PROCEED ON R28 AND TURN LEFT INTO GOLDEN HIGHWAY, AND TURN RIGHT INTO EVATON. COLLECT HAWKERS FROM THE FOLLOWING ADDRESS – 293 AVENDAL RD, 276 BATES ROAD, 293 WEST ROAD, 380 AVONDAL ROAD, 277 AVONDAL RD BACK THE SAME ROUTE
- 7.1.1.2 WESTONARIA MAIN TAXI RANK (DAVIES STREET) (Origin), LEEUDOORN MINE TAXI RANK (Destination) -GPWRDMGWTS0512(1000VO1001GY00050399)FROM WESTONARIA DAVIES STREET MAIN RANK, LOAD, TURN LEFT INTO PRESIDENT STEIN STREET, PROCEED AND TURN RIGHT INTO VAN BIEBEEK STREET, TURN RIGHT INTO JAN BLIGNAUT ROAD, PROCEED AND JOIN N12 LEADING TO POTCEFSTROOM, THEN TURN LEFT INTO A PRIVATE ROAD, DROP OFF AND LOAD, PROCEED PASS GLENHARVIE, THEN TURN RIGHT INTO A PRIVATE ROAD LEADING TO LEEUDORN MINE TAXI RANK, DROP OFF AND LOAD AND RETURN THE SAME ROUTE
- 7.1.1.2 BEKKERSDAL MAIN TAXI RANK KHOMO-EA-HLABA (Origin), RANDFONTEIN STATION MAIN TAXI RANK (Destination) - GPWRDMGWTS0525(1000141001G110050398)FROM KHOMO-EA-HLABA STREET, LOAD, TURN RIGHT INTO R28 TO RANDFONTEIN, PROCEED TO PELZVALLEY ROAD, DROP OFF AND PICK UP ALONG THE ROAD, PROCEED TO SEGAETSHO ROAD, DROP OFF AND PICK UP, PROCEED TO NGQONYELA STREET, DROP OFF AND PICK UP, PROCEED TO FOUR WAY STOP, DROP OFF, PROCEED TO RANDFONTEIN MAIN REEF ROAD, TURN LEFT INTO TWEEDE STREET, AND TURN RIGHT INTO VILLAGE STREET, DROP OFF, PROCEED TO SUTHERLAND STREET, TURN LEFT AND ENTER RANDFONTEIN STATION MAIN TAXI RANK, DROP OFF AND LOAD AND RETURN SAME ROUTE.
- 7.1.1.2 WESTONARIA MAIN TAXI RANK (FORGES STREET) (Origin), RANDFONTEIN STATION MAIN TAXI RANK (Destination) - GPWRDMGWTS0501(1001GT1001G110050397)FROM WESTONARIA FORBES STREET MAIN TAXI RANK, LOAD, PROCEED INTO FORBES STREET, PROCEED INTO BOTHA STREET, PROCEED TO EDWARD STREET, PROCEED INTO R28, DROP-OFF AND LOAD NEXT TO SEGAETSHO ROAD, PROCEED TO NGQONYELA STREET, DROP -OFF AND PICK UP, PROCEED TO FOUR WAYS STOP, DROP OFF, PROCEED TO RANDFONTEIN MAIN REEF ROAD AND THEN TURN LEFT INTO TWEEDE STREET, TURN RIGHT INTO VILLAGE STREET, DROP OFF, PROCEED TO SUTHERLAND STREET, TURN RIGHT INTO RANDFONTEIN STATION MAIN TAXI RANK, DROP OFF AND LOAD. RETURN THE SAME ROUTE
- 7.1.1.2 BEKKERSDAL MAIN TAXI RANK KHOMO-EA-HLABA (Origin), KLOOF MINE TAXI RANK (Destination) -GPWRDMGWTS0519(1001H51001GX00050378)FROM BEKKERSDAL MAIN RANK INTO KHOMO-EA-HLABA STREET, LOAD, TURN LEFT INTO R28, PROCEED PAST SIMUNYE SETTLEMENT INTO FOURWAY STOP, THEN TURN RIGHT INTO N12, PROCEED TILL PROTEA, DROP OFF AND LOAD ALONG THE ROAD, PROCEED TILL LIBANON PRIVATE ROAD, DROP OFF AND PICK UP ALONG THE ROAD, PROCEED AND TURN LEFT INTO GLENHARVIE PRIVATE ROAD, PROCEED AND TURN LEFT INTO BARNSKLOOF DRIVE, DROP OFF AND PICK UP NEXT TO TOTAL GARAGE, PROCEED AND DROP OFF ALONG THE ROAD TILL STOP SIGN, THEN TURN LEFT INTO WATERSKLOOF STREET, PROCEED PASSING FOUR-WAY STOP, TURN RIGHT INTO BLOMSKLOOF STREET, DROP OFF AND PICK UP AT SPAR, PROCEED AND TURN RIGHT INTO DEVILLIERS KLOOF STREET,

DROP OFF AND PICK UP TILL T-JUNCTION, TURN LEFT INTO PROTEA STREET, PROCEED AND DROP OFF/PICK UP TILL PINE STREET AND RETURN THE SAME ROUTE, TURN LEFT INTO GLENHARVIE/KLOOF PRIVATE ROAD, PROCEED PASS KLOOF MINE OFFICES, DROP OFF AND PICK UP ALONG THE ROAD, PROCEED TO THREE WAY STOP AND TURN LEFT INTO KLOOF MINE TAXI RANK, DROP OFF AND LOAD AND BACK THE SAME ROUTE.

- 7.1.1.3 BEKKERSDAL MAIN TAXI RANK KHOMO-EA-HLABA (Origin), POORTJIE MAIN TAXI RANK (Destination) -GWRDMGWTS0539(1001H51001H000050377)FROM BEKKERSDAL KHOMO-EA-HLABA TAXI RANK, LOAD, TURN LEFT INTO KHOMO-EA-HLABA STREET, PROCEED AND TURN LEFT INTO R28, PROCEED PASS FOURWAY STOP (JHB-POTCH), PROCEED ON R28 AND ENTER POORTJIE MAIN TAXI RANK, DROP OFF AND LOAD AND BACK USING SAME ROUTE TO BEKKERSDAL VIA WESTONARIA
- 7.1.1.3 BEKKERSDAL MAIN TAXI RANK KHOMO-EA-HLABA (Origin), LIBANON MINE TAXI RANK (Destination) -GPWRDMGWTS0513(1001H51001GZ00050376)FROM BEKEKRSDAL MAIN RANK, LOAD, TURN LEFT INTO KHOMO-EA-HLABA STREET, PROCEED TO R28 ROAD,TURN LEFT INTO R28, TURN RIGHT INTO VANDERBIJL STREET, TURN LEFT AND PROCEED OVER THE RAIL-WAY CROSSING,THEN TURN RIGHT AND LEFT THEN PROCEED STRAIGHT AND TURN RIGHT INTO BRIDGES STREET, PROCEED STRAIGHT TO LIBANON MINE TAXI RANK, DROP OFF AND LOAD RETURN USING SAME ROUTE BACK TO BEKKERSDAL
- 7.1.1.3 BEKKERSDAL MAIN TAXI RANK KHOMO-EA-HLABA (Origin), LEEUDOORN MINE TAXI RANK (Destination) -GPWRDMGWTS0511(1001H51001GY00051613)FROM BEKKERSDAL MAIN TAXI RANK, LOAD, TURN RIGHT INTO KHOMO-EA-HLABA STREET, PROCEED TO R28 ROAD, TURN LEFT INTO R28, THEN TURN RIGHT INTO N12, LEADING TO POTCHEFSTROOM, THEN TURN LEFT INTO A PRIVATE ROAD, DROP OFF AND LOAD, PROCEED PASS GLENHARVIE, THEN TURN RIGHT INTO A PRIVATE ROAD LEADING TO LEEUDORN MINE TAXI RANK DROP OFF AND LOAD AND RETURN THE SAME ROUTE.
- 7.1.1.3 WESTONARIA MAIN TAXI RANK (DAVIES STREET) (Origin), LIBANON MINE TAXI RANK (Destination) -GPWRDMGWTS0514(1000VO1001GZ00051614)FROM WESTONARIA DAVIES STREET TAXI RANK, LOAD, TURN LEFT INTO PRESIDENT STYN STREET, TURN RIGHT INTO BOTHA STREET WHICH JOINS BRIDGES STREET, THEN PROCEED STRAIGHT TO LIBANON MINE TAXI RANK. DROP OFF AND LOAD. AND RETURN THE SAME ROUTE
- 7.1.1.3 WESTONARIA MAIN TAXI RANK (DAVIES STREET) (Origin), CARLETONVILLE MAIN TAXI RANK (Destination) -GPWRDMGWTS0528(1000VO10000M10051617)FROM DAVIES STREET TAXI RANK, LOAD, PROCEED INTO ALLEN STREET, TURN RIGHT INTO BOTHA STREET, TURN LEFT INTO LIBANON GOLD MINE PRIVATE ROAD, THEN TURN RIGHT INTO N12 (JOHANNESBURG-POTCHEFSTROOM ROAD), THEN TURN RIGHT INTO R501, PROCEED PASS COROBRICK, DROP OFF, PROCEED TO EAST-DRIEFONTEIN ROAD, DROP OFF, PROCEED TO WEST-DRIEFONTEIN ROAD, DROP OFF, PROCEED TO FOUR WAY STOP, TURN INTO AGNEW STREET, PROCEED OVER RAILWAY LINE INTO AGATE STREET,PROCEED PASS ANNAN ROAD, THEN TURN INTO ONYX AVENUE, THEN TURN LEFT INTO CARLETONVILLE TAXI RANK, DROP OFF AND LOAD. AND BACK SAME ROUTE.

1) AOGPGP0116728 2) MC MTAMBO 6702015285088

0

4) not available New OL

6)

7.1.) Proposed List of Routes

- 3) 38 KUDU STR, MAYFIELD PARK, JOHANNESBURG, 2001 BARA CITY TAXI OWNERS ASSOCIATION 5) 1 x 14 (Seating) Gazette Number: GPGWR147 (15 Jun 2015)
- 7.1.1.) Minibus taxi-type service 7.1.1.1. BARAGWANATH MAIN TAXI RANK (JOHANNESBURG) (Origin), JOHANNESBURG NOORD STREET TEMPORARY ALLOCATED TAXI RANK (Destination) - GPCOJ(BCTOA)0604(1001GE1001ND00056447)FROM BARAGWANATH TAXI RANK, LOAD, TURN LEFT INTO OLD POTCHEFSTROOM ROAD, TURN LEFT INTO N1 NORTH, PROCEED AND JOIN N12 EAST, PROCEED AND TURN LEFT INTO XAVIER STREET, PROCEED STRAIGHT INTO CROWNWOOD ROAD, TURN RIGHT INTO NORTHAN PARK HIGHWAY ROAD, PROCEED STRAIGHT INTO ALAMEIN ROAD, TURN LEFT INTO LANDSBOROUGH STREET, TURN RIGHT INTO BOOYSENS ROAD, PROCEED STRAIGHT INTO SAUER STREET, TURN RIGHT INTO BREE STREET, TURN LEFT INTO TWIST STREET, TURN LEFT INTO PLEIN STREET, TURN RIGHT INTO WANDERERS STREET, PROCEED AND ENTER RANK AT CNR WANDERERS AND NOORD STREETS.

RETURN ROUTE:

FROM NOORD STREET TAXI RANK, LOAD, TURN RIGHT INTO TWIST STREET, TURN LEFT INTO WOLMARANS STREET, PROCEED STRAIGHT INTO VILJOEN STREET, PROCEED STRAIGHT INTO SMIT STREET, TURN RIGHT INTO M1 SOUTH, PROCEED AND OFFRAMP RIGHT INTO CROWNWOOD ROAD, TURN LEFT INTO ALWEN ROAD, PROCEED ON ALWEN ROAD AND TURN LEFT INTOSHAKESPEAR AVENUE, PROCEED STRAIGHT INTO SWARTGOUD STREET, TURN RIGHT INTO FAAN STREET, TURN LEFT INTOBERRYMEAD AVENUE, TURN RIGHT INTO CALANBRIA DRIVE, TURN RIGHT INTO BEAUVAL AVENUE, TURN RIGHT INTO RIVERSIDE DRIVE, TURN RIGHT INTO ORMONDE DRIVE, TURN RIGHT INTO COLOMBINE AVENUE, PROCEED STRAIGHT INTO POTCHEFSTROOM ROAD, PROCEED AND TURN LEFT INTO BARAGWANATH TAXI RANK. DRO OFF AND LOAD.

7.1.1.2. BARAGWANATH MAIN TAXI RANK (JOHANNESBURG) (Origin), STEELDALE TAXI RANK (Destination) -GPCOJ(BCTOA)0603(1001GE1001YJ00056446)FROM BARAGWANATH TAXI RANK, LOAD, TURN LEFT INTO POTCHEFSTROOM ROAD, TUNR LEFT INTO N1 ONRAMP AND PROCEED AND JOIN N12, PROCEED ON N12 AND TURN LEFT INTO R59 SOUTH, TURN LEFT INTO SOUTH RAND ROAD, TURN RIGHT INTO ELANDSFONTEIN ROAD, TURN RIGHT INTO SOUTH RAND ROAD, TURN LEFT INTO LANDOR STREET, PROCEED STRAIGHT INTO LINROY STREET, TURN RIGHT INTO SOUTHERN KLIPRIVER STREET, PROCEED AND ENTER STEELDALE TAXI RANK, DROP OFF AND LOAD,

RETURN USING SAME ROUTE

7.1.1.3. BARAGWANATH MAIN TAXI RANK (JOHANNESBURG) (Origin), ENNERDALE MAIN TAXI RANK (Main Road & James str) (Destination) - GPCOJ(BCTOA)0602(1001GE10002T00056445)FROM BARAGWANATH TAXI RANK, LOAD, TURN RIGHT INTO OLD POTCHEFSTROON ROAD, TURN LEFT INTO DYNAMO STREET, PROCEED STRAIGHT INTO EAST STREET, TURN RIGHT INTO GOLDEN HIGHWAY (R553), PROCEED STRAIGHT AND TURN RIGHT INTO R557 ROAD, PROCEED ENTER ENNERDALE TAXI RANK (CNR R557 AND JAMES ROAD)

RETURN USING SAME ROUTE

7.1.1.4. FREEDOM PARK TAXI RANK (Origin), JOHANNESBURG JACK MINCER TAXI RANK (Destination) GPCOJ(BCTOA)0630(10021V1001KS00119286)0630 FROM SIYAYA TAXI RANK, LOAD, TURN RIGHT INTO OLD GOLDEN HIGHWAY, PROCEED INTO N1 NORTH, PROCEED AND JOIN N12 EAST, PROCEED AND TURN LEFT INTO XAVIER STREET, PROCEED STRAIGHT INTO CROWNWOOD ROAD, TURN RIGHT INTO NORTHAN PARK HIGHWAY ROAD, PROCEED STRAIGHT INTO ALAMEIN ROAD, TURN LEFT INTO LANDSBOROUGH STREET, TURN RIGHT INTO BOOYSENS ROAD, PROCEED STRAIGHT INTO SAUER STREET, TURN RIGHT INTO BREE STREET, TURN LEFT INTO TWIST STREET, TURN LEFT INTO PLEIN STREET, TURN RIGHT INTO WANDERERS STREET, PROCEED AND ENTER RANK AT CNR WANDERERS AND NOORD STREETS.

RETURN ROUTE:

PARK CENTRAL TAXI RANK, LOAD, PROCEED SINTO PLEIN STREET, TURN RIGHT INTO MOOI STREET, PROCEED AND ONRAMP INTO M1 SOUTH, PROCEED AND OFFRAMP INTO GOLDEN HIGHWAY, TURN LEFT INTO CORNER EAST AND GOLDEN HIGHWAY, PROCEED AND ENTER OLD GOLDEN HIGHWAY AND PROCEED AND ENTER SIYAYA TAXI RANK.OFFLOAD AND LOAD.

7.1.1.5. DIEPKLOOF TAXI RANK (Origin), JOHANNESBURG JACK MINCER TAXI RANK (Destination) -GPCOJ(BCTOA)0613(1001GE1000FH00056464)FROM DIEPKLOOF EXTENSION TAXI RANK, LOAD, PROCEED INTO BEN NAUDE STREET, PROCEED INTO RAND SHOW ROAD, TURN LEFT INTO NASREC ROAD, TURN LEFT INTO BOOYSENS RESERVE ROAD, PROCEED INTO FIFTH STREET, PROCEED AND TURN LEFT INTO MENTZ STREET, TURN RIGHT INTO OPHIR-BOOYSENS ROAD, TURN LEFT INTO OPHIR ROAD, PROCEED INTO KIMBERLEY-BOOYSEN ROAD, PROCEED INTO EARP STREET, PROCEED INTO WEBBER STREET, PROCEED

INTO WESTEX STREET, TURN RIGHT INTO TRUMP STREET, TURN LEFT INTO NTEMI PILISO STREET, TURN RIGHT INTO BREE STREET, TURN LEFT INTO TWIST STREET, PROCEED AND ENTER JHB NOORD STREET TAXI RANK

(JACK MINCER TAXI RANK), DROP OFF AND LOAD.

RETURN:

FROM JOHANNESBURG JACK MINCER TAXI RANK, LOAD, TURN LEFT INTO WOLMARANS STREET, PROCEED INTO VILJOEN STREET, PROCEED INTO SMIT STREET, TURN RIGHT INTO M1 SOUTH, PROCCED INTO N12 FREEWAY, PROCEED AND TURN RIGHT INTO GOLDEN HIGHWAY, TURN RIGHT INTO ADCOCK INGRAM ROAD, TURN LEFT INTO NASREC ROAD, TURN LEFT INTO RAND SHOW ROAD, PROCEED INTO BEN NAUDE STREET, PROCCED AND ENTER DIEPKLOOF EXTENSION TAXI RANK (CNR BEN NAUDE AND MARTHUNUS SMUTS DRIVE), DROP OFF AND LOAD.

7.1.1.6. SOUTHGATE SHOPPING CENTER TAXI RANK (Origin), DIEPKLOOF TAXI RANK (Destination) -GPCOJ(BCTOA)0612.A1 (1001GE1001YM00056462) FROM SOUTHGATE MALL TAXI RANK, LOAD, TURN LEFT INTO SOUTHGATE ROAD, TURN RIGHT INTO AERODROME ROAD, TURN LEFT INTO RAND SHOW ROAD, PROCEED INTO BEN NAUDE STREET, TURN RIGHT INTO MARTHINUS SMUTS DRIVE, TURN LEFT INTO EBEN CUYLER DRIVE, TURN LEFT INTO IMMINK DRIVE, TURN LEFT INTO BEN NAUDE STREET, PROCEED DIEPKLOOF TAXI RANK (CNR BEN NAUDE AND MERTHINUS SMUTS DRIVE), DROP OFF AND LOAD

RETURN USING SAME ROUTE

7.1.1.7. BARAGWANATH MAIN TAXI RANK (JOHANNESBURG) (Origin), AEROTON TEMPORARY ALLOCATED TAXI RANK (Destination) - GPCOJ(BCTOA)0609(1001GE1001YQ00056454)FROM BARAGWANATH TAXI RANK, LOAD, TURN LEFT INTO OLD POTCHEFSTROOM ROAD, TURN LEFT INTO AERODROME ROAD, TURN RIGHT INTO ADCOCK INGRAM ROAD, TURN RIGHT INTO SABAX ROAD, TURN LEFT INTO AERODROME ROAD, TURN RIGHT INTO OLD POTCHESTROOM ROAD, PROCEED INTO TEMPORARY RANK. (CNR OLD POTCHEFSTROOM AND SABAX STREET)

RETURN USING SAME ROUTE

7.1.1.8. BARAGWANATH MAIN TAXI RANK (JOHANNESBURG) (Origin), MARABASTAD MAIN TAXI RANK (Destination) -GPCOJ(BCTOA)0608(1001GE1001IF10056452)FROM BARAGWANATH TAXI RANK, LOAD, TURN LEFT INTO OLD POTCHEFSTROOM ROAD, TURN LEFT INTO ZIWAYO STREET, TURN RIGHT INTO SMAEL STREET, PROCEED AND TURN LEFT INTO MARTHINUS SMUTS DRIVE, TURN RIGHT INTO BEN NAUDE STREET, TURN LEFT INTO N1 NORTH, PROCEED INTO BEN SCHOEMAN FREEWAY, PROCEED INTO POTGIETER STREET, TURN LEFT INTO VISAGIE STREET, TURN LEFT INTO DF MALAN DRIVE, PROCEED AND TURN RIGHT INTO BOOM STREET, PROCEED AND ENTER MARABASTAD TAXI RANK (CNR BOOM AND JERUSALEM STREET), DROP OFF AND LOAD.

RETURN:

FROM MARABASTAD TAXI RANK, LOAD TURN RIGHT INTO BLOED STREET, TURN LEFT INTO DF MALAN DRIVE, PROCEED WITH DF MALAN DRIVE AND TURN LEFT INTO SKINNER STREET, TURN RIGHT INTO SCHUBAART STREET, TURN LEFT INTO POTGIETER STREET, PROCEED INTO BEN SCHOEMAN FREEWAY, PROCEED INTO N1 SOUTH, PROCEED AND TURN RIGHT INTO N1 WESTERN BYPASS ON RAMP, PROCEED INTO N1 SOUTH, PROCEED INTO FOURTEENTH AVENUE OFFRAMP, PROCEED INTO N1 SOUTH, PROCEED INTO N12 FREEWAY, PROCEED INTO FOURTEENTH AVENUE OFFRAMP, PROCEED INTO N1 SOUTH, PROCEED INTO MARTHINUS, TURN RIGHT INTO RAND SHOW ROAD, TURN RIGHT INTO BEN NAUDE STREET, TURN LEFT INTO MARTHINUS, TURN RIGHT INTO OLD POTCHEFSTROOM ROAD, PROCEED AND TURN RIGHT INTO BARAGWANATH TAXI RANK, OFFLOAD AND LOAD.

7.1.1.9. BARAGWANATH MAIN TAXI RANK (JOHANNESBURG) (Origin), GERMISTON RACE COURSE (Destination) -GPCOJ(BCTOA)0607(1001GE1001YP10056451)FROM BARAGWANATH TAXI RANK, LOAD, TURN LEFT INTO OLD POTCHEFSTROOM ROAD, TURN LEFT AND ONRAMP ONTO N1 NORTH PROCEED INTO N12, PROCEED STRAIGHT WITH N12 AND TURN LEFT INTO R59 OFFRAMP, TURN RIGHT INTO SOUTHRAND ROAD, PROCEED STRAIGHT INTO RAND AIRPORT ROAD, PROCEED AND ENTER GERMISTON TAXI RANK (CNR RAND AIRPORT ROAD AND RUSSEL ROAD). DROP OFF AND LOAD

RETURN USING SAME ROUTE UNTIL N12,

FROM N12 PROCEED AND JOIN N1 SOUTH, PROCEED AND JOIN SOWETO HIGHWAY, PROCEED AND TURN LEFT INTO IMMINK DRIVE, TURN LEFT INTO OLD POTCHEFSTROOM ROAD, PROCEED AND TURN RIGHT INTO BARAGWANATH TAXI RANK.

DROP OFF AND LOAD.

7.1.1.1 BARAGWANATH MAIN TAXI RANK (JOHANNESBURG) (Origin), SOUTHGATE MALL TAXI RANK (Destination) -GPCOJ(BCTOA)0606.A1(1001GE1001YK00056450)FROM BARAGWANATH TAXI RANK, LOAD, TURN LEFT INTO POTCHEFSTROOM ROAD, TURN RIGHT INTO DOORNKOP CAMP, PROCEED AND TURN LEFT INTO GOLDEN HIGHWAY, TURN RIGHT INTO COLUMBINE AVENUE, TURGHT RIGHT INTO RIFLE RANGE ROAD, TURN RIGHT INTO SOUTHGATE ROAD, PROCEED AND ENTER SOUTHGATE MALL TAXI RANK, OFFLOAD AND LOAD.

RETURN USING SAME ROUTE

7.1.1.1 BARAGWANATH MAIN TAXI RANK (JOHANNESBURG) (Origin), SOUTHGATE MALL TAXI RANK (Destination) -GPCOJ(BCTOA)0606(1001GE1001YK00056449)FROM BARAGWANATH TAXI RANK, LOAD TURN LEFT INTO POTCHEFSTROOM ROAD, TURN LEFT INTO AERODROME ROAD, TURN RIGHT INTO SOUTHGATE ROAD, TURN RIGHT INTO SECOND AVENUE, TURN LEFT INTO SOUTHGATE ROAD, PROCEED STRAIGHT INTO SOUTHGATE MALL TAXI RANK. DROP OFF AND LOAD.

RETURN ROUTE:

FROM SOUTHGATE MALL TAXI RANK, LOAD, TURN LEFT INTO RIFLE RANGE ROAD, TURN RIGHT INTO COLUMBINE AVENUE, PROCEED STRAIGHT INTO POTCHEFSTROOM ROAD, PROCEED AND TURN RIGHT INTO BARAGWANATH TAXI RANK. DROP OFF AND LOAD.

7.1.1.1 BARAGWANATH MAIN TAXI RANK (JOHANNESBURG) (Origin), PALM SPRINGS TAXI RANK (Destination) -GPCOJ(BCTOA)0605(1001GE1001YO10056448)FROM BARAGWANATH TAXI RANK, LOAD, TURN RIGHT INTO POTCHEFSTROOM ROAD, TURN LEFT INTO DYNAMO STREET, PROCEED STRAIGHT INTO EAST STREET, TURN RIGHT INTO GOLDEN HIGHWAY (R553), TURN LEFT INTO CHESTNUT ROAD, TURN LEFT INTO PALM ROAD, TURN RIGHT INTO FALCON ROAD, TURN LEFT INTO EAGLE ROAD, TURN RIGHT INTO R551, TURN LEFT INTO TWAYI STREET, PROCEED STRAIGHT INTO ANGOMA STREET, TURN RIGHT INTO SECOND STREET, TURN LEFT INTO THIRD STREET, PROCEED STRAIGHT INTO FORTH STREET, TURN LEFT INTO FIRST STREET, TURN LEFT INTO ST. PATRIC STREET, PROCEED STRAIGHT INTO R551, TURN LEFT INTO FALCON ROAD, PROCEED AND ENTER PALM SPRINGS TAXI RANK (CNR FALCON AND R551)

RETURN ROUTE:

FROM PALM SPRINGS TAXI RANK, TURN RIGHT INTO GOLDEN HIGHWAY, PROCEED AND TURN LEFT INTO EAST STREET, PROCEED STRAIGHT INTO DYNAMO STREET, TURN RIGHT INTO POTCHEFSTROOM MAIN ROAD, PROCEED AND TURN LEFT INTO BARAGWANATH TAXI RANK. DROP OFF AND LOAD.

7.1.1.1 BARAGWANATH MAIN TAXI RANK (JOHANNESBURG) (Origin), VAAL RACE COURSE TAXI RANK (Destination) -GPCOJ(BCTOA)0626.A1(1001GE1001Z010119282)FROM BARAGWANATH TAXI RANK, LOAD, TURN LEFT INTO OLD POTCHEFSTROOM ROAD, PROCEED INTO COLUMBINE AVENUE, TURN RIGHT INTO M1 SOUTH, PROCEED INTO R82, PROCEED INTO R26, PROCEED INTO OLD JOHANNESBURG ROAD, PROCEED INTO UNION ROAD, PROCEED AND TURN LEFT INTO VOORTREKKER ROAD, TURN LEFT INTO R59, TURN LEFT INTO ASCOT ROAD, TURN RIGHT INTO VAAL RACE COURSE TAXI RANK, OFFLOAD AND LOAD.

RETURN USING THE SAME ROUTE

- 7.1.1.1 BARAGWANATH HOSPITAL MAIN TAXI RANK (Origin), VAAL RACE COURSE TAXI RANK (Destination) -GPCOJ(BCTOA)0626(1001S31001Z010119281)FROM BARAGWANATH TAXI RANK, LOAD, TURN LEFT INTO OLD POTCHEFSTROOM ROAD, PROCEED INTO COLUMBINE AVENUE, TURN RIGHT INTO M1 SOUTH, PROCEED INTO R82, PROCEED INTO R26, PROCEED INTO OLD JOHANNESBURG ROAD, TURN LEFT INTO DE VILLIERS ROAD, TURN LEFT INTO HETZOG STREET, TURN RIGHT INTO MARIO MILAN ROAD, TURN LEFT INTO VICTORIA ROAD, TURN RIGHT INTO ASCOT STREET, PROCEED STRAIGHT INTO VAAL RACE COURSE TAXI RANK, OFFLOAD AND LOAD. RETURN USING THE SAME ROUTE
- 7.1.1.1 BARAGWANATH MAIN TAXI RANK (JOHANNESBURG) (Origin), THOKOZA HOSPITAL TAXI RANK (Destination) -GPCOJ(BCTOA)0601.A1(1001GE1001YN10056444)FROM BARAGWANATH TAXI RANK, LOAD, TURN LEFT INTO OLD POTCHEFSTROOM ROAD, TURN LEFT INTO AERODROME ROAD, TURN RIGHT INTO ADCOCK INGRAM ROAD, TURN RIGHT INTO NAZREC ROAD, TURN LEFT INTO RIFLE RANGE ROAD, TURN RIGHT INTO XAVIER STREET, TURN LEFT INTO N12 FREEWAY, PROCEED ON N12 AND TURN LEFT INTO SOUTHERN BYPASS ONRAMP, TURN LEFT INTO SYBRAND VAN NIEKERK ON RAMP ONTO R59, PROCEED ON R59 AND TURN LEFT INTO SWARTKOPPIES ROAD (554), TURN RIGHT INTO POTGIETER STREET, PROCEDE INTO BOSWORTH STREET, PROCEED INTO KUMALO STREET, TURN LEFT INTO FEREMA STREET, END FEREMA STREET (THOKOZA HOSPITAL TAXI RANK.

RETURN USING SAME ROUTE

7.1.1.1 BARAGWANATH MAIN TAXI RANK (JOHANNESBURG) (Origin), THOKOZA HOSPITAL TAXI RANK (Destination) -GPCOJ(BCTOA)0601(1001GE1001YN10056443) FROM BARAGWANATH TAXI RANK, LOAD, TURN LEFT INTO OLD POTCHEFSTROOM ROAD, TURN LEFT INTO N1 PROCEED AND JOIN N12, PROCEED ON N12 AND TURN LEFT INTO SOUTHERN BYPASS ONRAMP, TURN LEFT INTO SYBRAND VAN NIEKERK ON RAMP ONTO R59, PROCEED ON R59 AND TURN LEFT INTO SWARTKOPPIES ROAD (554), TURN RIGHT INTO POTGIETER STREET, PROCEED INTO BOSWORTH STREET, PROCEED INTO KUMALO STREET, TURN LEFT INTO FEREMA STREET, PROCEED INTO THOKOZA HOSPITAL TAXI RANK.

RETURN USING SAME ROUTE

7.1.1.1 Orlando East (Diepkloof / Meadowlands) (Origin), SOUTHGATE SHOPPING CENTER TAXI RANK (Destination) -GPCOJ(BCTOA)0631(12059710022700119287)FROM ORLANDO TAXI RANK, LOAD, PROCEED INTO MASUPHA STREET, PROCEED INTO BEN NAUDE STREET, PROCEED INTO RAND SHOW ROAD, TURN RIGHT INTO AERODROME ROAD, PROCEED AND TURN LEFT INTO SOUTH GATE STREET, TURN RIGHT INTO SOUTHGATE STREET, PROCEED AND ENTER SOUTHGATE SHOPPING MALL TAXI RANK, OFFLOAD AND LOAD.

RETURN ROUTE:

FROM SOUTHGATE SHOPPING MALL TAXI RANK, LOAD, TURN LEFT SOUTHGATE STREET, TURN RIGHT INTO AERODROME ROAD, TURN LEFT INTO RAND SHOW, PROCEED STRAIGHT INTO BEN NAUDE, TURN RIGHT INTO MARTHINUS SMUTS STREET, TURN LEFT INTO BEN CUYLER STREET, LEFT INTO IMMINK DRIVE, TURN RIGHT INTO BEN NAUDE STREET, TURN LEFT INTO JAN KLEPEN STREET, TURN RIGHT INTO MOSHOESHOE STREET, TURN LEFT NTO SENAOANE STREET, TURN RIGHT INTO NKOM'IYAHLABA STREET, PROCEED INTO SENAOANE STREET, TURN LEFT INTO SOFASONKE STREET, TURN LEFT INTO MOSAKA STREET, TURN RIGHT INTO MASUPHA STREET, TURN LEFT INTO SOFASONKE STREET, PROCEED INTO ORLANDO TAXI RANK, DROP OFF AND LOAD.

7.1.1.1 BARAGWANATH MAIN TAXI RANK (JOHANNESBURG) (Origin), TURFONTEIN RACE COURSE (Destination) -GPCOJ(BCTOA)0621(1001GE1001YW00056482)FROM BARAGWANATH TAXI RANK, LOAD, TURN LEFT INTO OLD POTCHEFSTROOM ROAD, PROCEED INTO COLUMBINE AVENUE, TURN LEFT INTO M1 NORTH, PROCEED AND TURN LEFT INTO BOOYSENS ROAD, TURN RIGHT INTO KLIP RIVIER ROAD, TURN LEFT INTO WEBB STREET, PROCEED INTO TURF CLUB STREET, PROCEED AND ENTER TRUFONTEIN RACE COURSE TAXI RANK, (CNR TURF CLUB STREET AND MAIN STREET)

RETURN USING SAME ROUTE.

7.1.1.1 JOHANNESBURG JACK MINCER TAXI RANK (Origin), MOTSWALEDI BARAGWANATH TAXI RANK (Destination) -GPCOJ(BCTOA)0620.A1(1001KS1001YV00056481)FROM JOHANNESBURG JACK MINCER TAXI RANK, LOAD, PROCEED INTO EDITH CARVELL STREET, TURN LEFT INTO BREE STREET, TURN RIGHT INTO MOOI STREET, TURN RIGHT INTO M2 WEST, PROCEED AND JOIN M1 SOUTH PROCEED AND JOIN N12 WEST, PROCEED AND JOIN GOLDEN HIGHWAY (R553), TURN RIGHT INTO OLD POTCHEFSTROOM ROAD, PROCEED INTO MOTSWALEDI TAXI RANK, (CNR DYNAMO STREET AND POTCHEFSTROOM ROAD), DROP OFF AND LOAD.

RETURN USING SAME ROUTE

- 7.1.1.2 JOHANNESBURG JACK MINCER TAXI RANK (Origin), MOTSWALEDI BARAGWANATH TAXI RANK (Destination) -GPCOJ(BCTOA)0620(1001KS1001YV00056480)FROM JOHANNESBURG JACK MINCER TAXI RANK, LOAD, PROCEED INTO EDITH CARVELL STREET, TURN LEFT INTO BREE STREET, TURN LEFT INTO TWIST STREET, TURN LEFT INTO WOLMARANS STREET, PROCEED INTO VILJOEN STREET, PROCEED INTO SMIT STREET, TURN RIGHT INTO M1 SOUTH, PROCEED INTO N12 WEST, PROCEED INTO GOLDEN HIGHWAY, TURN RIGHT INTO EAST STREET, PROCEED INTO DYNAMO STREET, PROCEED INTO MOTSWALEDI TAXI RANK, (CNR DYNAMO STREET AND POTCHEFSTROOM ROAD), DROP OFF AND LOAD.
- 7.1.1.2 BARAGWANATH MAIN TAXI RANK (JOHANNESBURG) (Origin), EVATON MASENKENG TAXI RANK (Destination) -GPCOJ(BCTOA)0619(1001GE1001YU10056479)FROM BARAGWANATH TAXI RANK , LOAD, TURN RIGHT INTO OLD POTCHEFSTROOM ROAD, TURN LEFT INTO DYNAMO STREET, PROCEED INTO MATHEWS STREET,PROCEED INTO SHERFIELD ROAD, PROCEED AND TURN LEFT INTO UNION AVENUE, TURN RIGHT INTO GOLDEN HIGHWAY, PROCEED AND TURN LEFT INTO EASTON ROAD, TURN RIGHT INTO LOMBARD MBATHA STREET, TURN LEFT INTO ADAMS ROAD, TURN RIGHT INTO TOGO, PROCEED INTO BHENGU STREET, TURN RIGHT INTO SEBE STREET, PROCEED TO EVATON MASENKENG TAXI RANK, (CNR SEBE AND VILAKAZI STREET)

RETURN ROUTE

FROM EVATON MASENKENG TAXI RANK, LOAD, PROCEED INTO VILAKAZI STREET, TURN RIGHT INTO SELBOURNE STREE, PROCEED INTO HEATH STREET, TURN LEFT INTO OLD GOLDEN HIGHWAY, TURN LEFT INTO UNION, TURN RIGHT INTO MAKAY ROAD, TURN LEFT INTO DONA ROAD, TURN RIGHT INTO STIRLING ROAD, TURN LEFT INTO EASTON ROAD, TURN RIGHT INTO GOLDEN HIGHWAY (R553), PROCEED AND TURN LEFT INTO EASTON STREET, TURN RIGHT INTO DYNAMO STREET, TURN RIGHT INTO OLD POTCHEFSTROOM ROAD, PROCEED AND TURN LEFT INTO BARAGWANATH TAXI RANK, DROP OFF AND LOAD.

7.1.1.2 BARAGWANATH MAIN TAXI RANK (JOHANNESBURG) (Origin), THE GLEN MALL TAXI RANK (Destination) -GPCOJ(BCTOA)0618.A1(1001GE1001YT00056478)FROM BARAGWANATH TAXI RANK, LOAD, TURN LEFT INTO

OLD POTCHEFSTROOM ROAD, TURN LEFT INTO N12 EAST, PROCEED AND TURN LEFT INTO COMARO STREET, TURN LEFT INTO BOUNDARY LANE, PROCEED INTO ORPEN ROAD, PROCEED TO THE GLEN MALL TAXI RANK. DROP OFF AND LOAD.

RETURN USING SAME ROUTE

7.1.1.2 BARAGWANATH MAIN TAXI RANK (JOHANNESBURG) (Origin), THE GLEN MALL TAXI RANK (Destination) -GPCOJ(BCTOA)0618(1001GE1001YT00056477)FROM BARAGWANATH TAXI RANK, LOAD, TURN LEFT INTO OLD POTCHEFSTROOM ROAD, PROCEED INTO COLUMBINE AVENUE, TURN LEFT INTO RIFLE RANGE ROAD, PROCEED AND TURN RIGHT INTO XAVIER STREET, TURN LEFT INTO N12 EAST, PROCEED AND TURN LEFT INTO COMARO STREET, TURN LEFT INTO BOUNDARY LANE, PROCEED INTO ORPEN ROAD, PROCEED TO THE GLEN MALL TAXI RANK, DROP OFF AND LOAD.

RETURN ROUTE:

FROM THE GLEN MALL TAXI RANK, LOAD, PROCEED INTO BOUNDARY ROAD, PROCEED INTO ORPEN ROAD, PROCEED INTO AMANDA STREET, TURN LEFT INTO RIFLE RANGE ROAD, TURN RIGHT INTO COLUMBINE ROAD, PROCEED INTO OLD POTCHEFSTROOM ROAD, PROCEED AND TURN RIGHT INTO BARAGWANATH TAXI RANK. DROP OFF AND LOAD.

LEFT INTO BERTHA ROAD, TURN RIGHT INTO JUTA STREET, TURN LEFT INTO DE BEER STREET, PROCEED TO

7.1.1.2 DIEPKLOOF TAXI RANK (Origin), BRAAMFONTEIN TAXI RANK (Destination) -GPCOJ(BCTOA)0617.A1(1001YM1001YL00056476)FROM DIEPKLOOF EXTENSION TAXI RANK, LOAD, PROCEED INTO BEN NAUDE STREET, PROCEED INTO RAND SHOW ROAD, TURN RIGHT INTO NASREC ROAD, TURN LEFT INTO M1 NORTH FREEWAY, PROCEED INTO M2 FREEWAY, PROCEED INTO M1 NORTH PROCEED AND TURN LEFT INTO SMIT STREET, TURN LEFT INTO STATION STREET, TURN RIGHT INTO SMIT SERVICE ROAD, TURN

BRAAMFONTEIN TAXI RANK, (CNR JORISSEN AND DE BEER STREET), DROP OFF AND LOAD.

RETURN:

FROM BRAAMFONTEIN TAXI RANK, LOAD, PROCEED INTO DE BEER STREET, TURN RIGHT INTO DE KORTE STREET, TURN LEFT INTO HENRI STREET, TURN RIGHT INTO SMIT STREET, TURN RIGHT INTO M1 SOUTH ONRAMP, PROCEED WITH M1 AND TURN RIGHT INTO NASREC ROAD, TURN LEFT INTO ADCOCK INGRAM ROAD, TURN RIGHT INTO AERODROME ROAD, TURN LEFT INTO RAND SHOW ROAD, PROCEED INTO BEN NAUDE STREET, PROCEED AND ENTER DIEPKLOOF EXT. TAXI RANK (CNR BEN NAUDE AND MARTHINUS SMUTS STREET), DROP OFF AND LOAD.

7.1.1.2 DIEPKLOOF TAXI RANK (Origin), BRAAMFONTEIN TAXI RANK (Destination) -GPCOJ(BCTOA)0617(1001GE1001YL00056475)FROM DIEPKLOOF EXTENSION TAXI RANK, LOAD, PROCEED INTO BEN NAUDE STREET, PROCEED INTO RAND SHOW ROAD, TURN RIGHT INTO AERODROME ROAD, TURN LEFT INTO ADCOCK INGRAM ROAD, TURNLEFT INTO M1 NORTH FREEWAY, PROCEED INTO M2 FREEWAY, PROCEED INTO M1 NORTH PROCEED AND TURN LEFT INTO SMIT STREET, TURN LEFT INTO EENDRACHT STREET, TURN RIGHT INTO JORISSEN STREET, PROCEED TO BRAAMFONTEIN TAXI RANK, (CNR JORISSEN AND DE BEER STREET.)

RETURN:

FROM BRAAMFONTEIN TAXI RANK, LOAD, PROCEED INTO DE BEER STREET, TURN RIGHT INTO DE KORTE STREET, TURN LEFT INTO HENRI STREET, TURN RIGHT INTO SMIT STREET, TURN RIGHT INTO M1 SOUTH ONRAMP, PROCEED WITH M1 AND TURN RIGHT INTO NASREC ROAD, TURN LEFT INTO ADCOCK INGRAM ROAD, TURN RIGHT INTO AERODROME ROAD, TURN LEFT INTO RAND SHOW ROAD, PROCEED INTO BEN NAUDE STREET, PROCEED AND ENTER DIEPKLOOF EXT. TAXI RANK (CNR BEN NAUDE AND MARTHINUS SMUTS STREET), DROP OFF AND LOAD.

7.1.1.2 BARAGWANATH MAIN TAXI RANK (JOHANNESBURG) (Origin), NATURENA TAXI RANK (Destination) -GPCOJ(BCTOA)0616.A1(1001GE1001YS00056474)FROM BARAGWANATH TAXI RANK, LOAD, TURN LEFT INTO OLD POTCHEFSTROOM ROAD, TURN RIGHT INTO GOLDEN HIGHWAY, TURN LEFT INTO MAIN ROAD, TURN RIGHT INTO FLORA STREET, TURN RIGHT INTOJ AN DE NECKER AVENUE, TURN LEFT INTO MALTA ROAD, TURN LEFT INTO NATUUR AVENUE, TURN RIGHT INTO VESTING LINK, PROCEED INTO NATURENA TAXI RANK. DROP OFF AND LOAD.

RETURN USING SAME ROUTE:

7.1.1.2 BARAGWANATH MAIN TAXI RANK (JOHANNESBURG) (Origin), NATURENA TAXI RANK (Destination) -GPCOJ(BCTOA)0616(1001GE1001YS00056473)FROM BARAGWANATH TAXI RANK, LOAD, TURN LEFT INTO OLD POTCHEFSTROOM ROAD, TURN RIGHT INTO GOLDEN HIGHWAY, TURN LEFT INTO MAIN ROAD, TURN RIGHT INTO FLORA STREET, TURN RIGHT INTO JAN DE NECKER AVENUE, TURN LEFT INTO MALTA ROAD, TURN

RIGHT INTO HEFER STREET, TURN LEFT INTO NICOL AVENUE, TURN RIGHT INTO HEFER STREET, PROCEED AND ENTER NATURENA JOHANNEBSURG PRISON TAXI RANK, DROP OFF AND LOAD.

RETURN USING SAME ROUTE:

7.1.1.2 Orlando East (Diepkloof / Meadowlands) (Origin), JOHANNESBURG JACK MINCER TAXI RANK (Destination) -GPCOJ(BCTOA)0615.A2(1001GE1001YI00056472)FROM ORLANDO TAXI RANK, LOAD, PROCEED INTO MASUPHA STREET, PROCEED INTO BEN NAUDE STREET, PROCEED INTO RAND SHOW ROAD, TURN RIGHT INTO AERODROME ROAD, TURN LEFT INTO ADCOCK INGRAM ROAD, PROCEED INTO M1 NORTH, PROCEED ON M1 AND TURN LEFT INTO CROWNWOOD ROAD, TURN RIGHT INTO NORTHEN PARKWAY STREET, PROCEED INTO ALAMEIN ROAD, TURN LEFT INTO LANDSBOROUGH STREET, TURN RIGHT INTO BOOYSENS ROAD, PROCEED INTO SAUER STREET, TURN RIGHT INTO BREE STREET, TURN LEFT INTO TWIST STREET, PROCEED AND ENTER JACK MINCER TAXI RANK. DROP OFF AND LOAD

RETURN:

FROM JACK MINCER TAXI RANK, LOAD, PROCEED INTO TWIST STREET, TURN LEFT INTO WOLMARANS STREET, PROCEED INTO VILJOEN STREET, PROCEED INTO SMIT STREET, TURN RIGHT INTO M1 SOUTH FREEWAY, PROCEED AND TURN RIGHT INTO NASREC ROAD, TURN LEFT INTO RAND SHOW ROAD, PROCEED INTO BEN NAUDE STREET, PROCEED INTO MASUPHA STREET, PROCEED AND ENTER ORLANDO EAST WHITE CHURCH TAXI RANK.

7.1.1.2 Orlando East (Diepkloof / Meadowlands) (Origin), JOHANNESBURG JACK MINCER TAXI RANK (Destination) -GPCOJ(BCTOA)0615(1001GE1001YI00056470)FROM ORLANDO EAST WHITE CHURCH TAXI RANK, LOAD, PROCEED INTO SOFASONKE STREET, PROCEED INTO MASUPHA STREET, TURN LEFT INTO MASAKA STREET, PROCEED AND TURN RIGHT INTO SOFASONKE STREET, TURN RIGHT INTO SENAOANE STREET, PROCEED INTO NKOM'IYAHLABA STREET, TURN LEFT INTO SENAOANE STREET, TURN LEFT INTO MOSHOESHOE STREET, TURN RIGHT INTO SOWETO HIGHWAY, PROCEED INTO OPHIR- BOOYSENS STREET, PROCEED INTO KIMBERLEY-BOOYSENS, PROCEED INTO EARP STREET, PROCEED INTO WEBBER STREET, PROCEED INTO WESTEX STREET, TURN RIGHT INTO TRUMP STREET, PROCEED INTO WEST STREET, TURN RIGHT INTO DREE STREET, TURN LEFT INTO TWIST STREET, PROCEED INTO JACK MINCER TAXI RANK, DROP OFF AND LOAD.

RETURN:

FROM JOHANNESBURG JACK MINCER TAXI RANK, LOAD, PROCEED INTO TWIST STREET, TURN RIGHT INTO DE VILLIERS STREET, TURN RIGHT INTO CLAIM STREET, PROCEED INTO MOOI STREET, TURN RIGHT INTO JEPPE STREET, TURN LEFT INTO WEST STREET, PROCEED INTO USSHER STREET, TURN RIGHT INTO TRUMP STREET, TURN RIGHT INTO OPHIR BOOYSES STREET, PROCEED INTO SOWETO HIGHWAY, TURN LEFT INTO MOSHOESHOE STREET, TURN RIGHT INTO SENAOANE STREET, TURN RIGHT INTO NOOM'IYAHLABA STREET, PROCEED INTO SOFASONKE STREET, TURN LEFT INTO MOSAKA STREET, TURN RIGHT INTO MASUPHA STREET, TURN LEFT INTO SOFASONKE STREET, TURN RIGHT INTO MOSAKA STREET, TURN RIGHT INTO MASUPHA STREET, TURN LEFT INTO SOFASONKE STREET, PROCEED INTO SOFASONKE STREET, TURN LEFT INTO MOSAKA STREET, TURN RIGHT INTO MASUPHA STREET, TURN LEFT INTO SOFASONKE STREET, PROCEED INTO ORLANDO TAXI RANK, DROP OFF AND LOAD.

7.1.1.3 BARAGWANATH MAIN TAXI RANK (JOHANNESBURG) (Origin), ALBERTON PICK 'N PAY SHOPPING CENTRE (Destination) - GPCOJ(BCTOA)0614.A1(1000851001YR10056469) FROM BARAGWANANTH TAXI RANK, LOAD, TURN LEFT INTO OLD POTCHEFSTROOM ROAD, TURN LEFT INTO N1 ONRAMP, PROCEED INTO N12, PROCEED AND TURN LEFT INTO R59, PROCEED AND TURN RIGHT INTO SOUTH RAND ROAD, TURN RIGHT INTO HEIDELBERG ROAD, PROCEED AND TURN LEFT INTO VOORTREKKER ROAD, TURN LEFT INTO SAINT AUSTELL STREET, PROCEE INTO RING EAST ROAD, TURN LEFT INTO VOORTREKKER ROAD, PROCEED INTO HEIDELBERG ROAD, TURN RIGHT INTO ASCOT ROAD, PROCEED TO ALBERTON PICK N' PAY, DROP OFF AND LOAD

RETURN USING SAME ROUTE

7.1.1.3 BARAGWANATH MAIN TAXI RANK (JOHANNESBURG) (Origin), ALBERTON PICK 'N PAY SHOPPING CENTRE (Destination) - GPCOJ(BCTOA)0614(1001GE1001YR10056468)FROM BARAGWANANTH TAXI RANK, LOAD, TURN LEFT INTO OLD POTCHEFSTROOM ROAD, TURN LEFT INTO N1 ONRAMP, PROCEED INTO N12, PROCEED AND TURN LEFT INTO VOORTREKKER ROAD, TURN LEFT INTO SAINT AUSTELL STREET, PROCEED INTO RING EAST ROAD, TURN LEFT INTO VOORTREKKER ROAD, PROCEED INTO HEIDELBERG ROAD, TURN RIGHT INTO ASCOT ROAD, PROCEED TO ALBERTON PICK N' PAY, DROP OFF AND LOAD.

RETURN USING SAME ROUTE

7.1.1.3 SOUTHGATE SHOPPING CENTER TAXI RANK (Origin), DIEPKLOOF TAXI RANK (Destination) -GPCOJ(BCTOA)0612(1001GE1001YM00056460)FROM SOUTHGATE MALL TAXI RANK, LOAD, TURN RIGHT INTO RIFLE RANGE ROAD, TURN LEFT INTO NASREC ROAD, TURN LEFT INTO RAND SHOW ROAD, PROCEED INTO BEN NAUDE STREET, TURN RIGHT INTO MARTHINUS SMUTS DRIVE, TURN LEFT INTO EBEN CUYLER DRIVE, IMMINK DRIVE, TURN LEFT INTO BEN NAUDE STREET, PROCEED DIEPKLOOF TAXI RANK (CNR BEN NAUDE AND MERTHINUS SMUTS DRIVE), DROP OFF AND LOAD.

RETURN USING SAME ROUTE

7.1.1.3 BARAGWANATH MAIN TAXI RANK (JOHANNESBURG) (Origin), BRAAMFONTEIN INFORMAL TAXI RANK (Destination) - GPCOJ(BCTOA)0611.A1(1001GE1001YL00056459)FROM BARAGWANANTH TAXI RANK, LOAD, TURN LEFT INTO OLD POTCHEFSTROOM ROAD, TURN LEFT INTO GOLDEN HIGHWAY, PROCEED INTO M1, TURN LEFT INTO XAVIER ROAD, TURN RIGHT INTO MAIN REEF ROAD, PROCEED AND TURN LEFT INTO M2 FREEWAY EAST, PROCEED INTO M1 NORTH PROCEED AND TURN LEFT INTO SMIT STREET, TURN LEFT INTO EENDRACHT STREET, TURN RIGHT INTO JORISSEN STREET, TURN LEFT INTO SIMMONDS STEET, TURN LEFT INTO STIEMENS STREET, PROCEED TO TAXI RANK (CNR DE BEERS AND STIMENS STREET)

RETURN:

FROM BRAAMFONTEIN TAXI RANK, LOAD, TURN RIGHT INTO DE KORTE STREET, TURN LEFT INTO HENRI STREET, TURN RIGHT INTO SMIT STREET, TURN RIGHT INTO M1 SOUTH ONRAMP, PROCEED WITH M1 AND TURN LEFT INTO CROWNWOOD ROAD, TURN RIGHT INTO M1 FREEWAY, PROCEED INTO N12 SOUTH, PROCEED AND TURN LEFT INTO OLD POTCHEFSTROOM ROAD, PROCEED AND ENTER BARAGWANANTH TAXI RANK. DROP OFF AND LOAD.

ALTERNATIVE RETURN:

FROM CNR STIEMENS AND DE BEER STREET, LOAD, TURN LEFT INTO AMERSHOF STREET, TURN RIGHT INTO JAN SMUTS, PROCEED AND TURN LEFT INTO EMPIRE ROAD, ONRAMP INTO M1 SOUTH, PROCEED AND OFFRAMP INTO GOLDEN HIGHWAY, TURN LEFT INTO NASREC ROAD, TURN RIGHT INTO RIFLE RANGE ROAD, PROCEED AND TURN RIGHT INTO COLUMBINE ROAD, PROCEED INTO OLD POTCHESTOOM ROAD, TURN RIGHT INTO BARA TAXI RANK, OFFLOAD AND LOAD.

7.1.1.3 BARAGWANATH MAIN TAXI RANK (JOHANNESBURG) (Origin), BRAAMFONTEIN INFORMAL TAXI RANK (Destination) - GPCOJ(BCTOA)0611(1001GE1001YL00056457)FROM BARAGWANANTH TAXI RANK, LOAD, TURN LEFT INTO OLD POTCHEFSTROOM ROAD, TURN LEFT INTO GOLDEN HIGHWAY, PROCEED INTO M1 NORTH, PROCEED AND TURN LEFT INTO SMIT STREET, TURN LEFT INTO EENDRACHT STREET, TURN RIGHT INTO JORISSEN STREET, TURN LEFT INTO SIMMONDS STEET, TURN LEFT INTO STIEMENS STREET, PROCEED TO TAXI RANK (CNR DE BEERS AND STIMENS STREET)

RETURN USING SAME ROUTE

7.1.1.3 BARAGWANATH MAIN TAXI RANK (JOHANNESBURG) (Origin), JOHANNESBURG METRO MALL TAXI RANK (Destination) - GPCOJ(BCTOA)0610(1001GE1001RW00056456)FORM BARAGWANATH TAXI RANK, LOAD, TURN LEFT INTO OLD POTCHEFSTROOM ROAD, PROCEED AND TURN LEFT INTO N1 ONRAMP, PROCEED INTO N12, PROCEED INTO M1 NORTH, PROCEED LEFT INTO XAVIER ROAD, TURN RIGHT INTO CROWNWOOD ROAD, TURN LEFT INTO BENTLEY STREET, TURN LEFT INTO BENJAMIN STREET, TURN RIGHT INTO KIMBERLEY MANOR, PROCEED INTO KIMBERLY STREET, TURN RIGHT INTO ALAMEIN STREET. TURN LEFT INTO LANDSBOROUGH ROAD, TURN RIGHT INTO BOOYSENS ROAD, PROCEED INTO SAUER STREET, PROCEED AND ENTER JOHANNESBURG METRO MALL TAXI RANK (CNR SAUER AND PIM STREET), OFFLOAD AND LOAD.

RETURN ROUTE:

FROM JHB METRO MALL TAXI RANK, LOAD, TURN RIGHT INTO PIM STREET, PROCEED AND TURN RIGHT INTO SIMMONDS STREET, TURN RIGHT INTO WEBBER STREET, TURN LEFT INTO BOOYSENS STREET, TURN LEFT INTO BEAUMONT STREET, TURN RIGHT INTO WEBB STREET, PROCEED INTO ALAMEIN STREET, PROCEED INTO NORTHERN PARKWAY ROAD, TURN LEFT INTO CROWNWOOD ROAD, TURN RIGHT INTO RING ROAD, TURN RIGHT INTO BANGOR ROAD, TURN LEFT INTO KIMBERLEY ROAD, PROCEED INTO LONGFELLOW STREET, PROCEED INTO KEATS STREET, PROCEED INTO ALAMEIN STREET, PROCEED INTO SOUTHGATE ROAD, TURN LEFT INTO AERODROME ROAD, TURN RIGHT INTO SOUTHGATE ROAD, TURN LEFT INTO AERODROME ROAD, TURN RIGHT INTO OLD POTCHEFSTROOM ROAD, PROCEED AND TURN RIGHT INTO BARAGWANATH TAXI RANK, DROP OFF AND LOAD.

ALTERNATIVE RETURN ROUTE:

FROM JHB METRO MALL TAXI RANK, LOAD, TURN LEFT INTO PIM STREET, PROCEED AND TURN LEFT INTO WEST STREET, PROCEED INTO USSHER STREET, TURN RIGHT INTO TRUMP STREET, TURN LEFT INTO

WESTEX STREET, PROCEED INTO EBBER STREET, PROCEED INTO EARP STREET, TURN RIGHT INTO OPHIR-BOOYSEN ROAD, TURN LEFT INTO MENTZ STREET, TURN RIGHT INTO BOOYSENS ROAD, PROCEED INTO KIMBERLEY ROAD, PROCEED AND TURN LEFT INTO M1 SOUTH ONRAMP, PROCEED INTO N12 SOUTH (WEST), PROCEED INTO N1, PROCEED AND TURN LEFT INTO SOWETO HIGHWAY, TURN LEFT INTO IMMINK DRIVE, PROCEED INTO BARAGWANATH TAXI RANK.

7.1.1.3 BARAGWANATH MAIN TAXI RANK (JOHANNESBURG) (Origin), FREEDOM PARK TAXI RANK (Destination) -GPCOJ(BCTOA)0629(1001GE10021V00119285)0629 FROM BARAGWANATH TAXI RANK, LOAD, TURN RIGHT INTO OLD POTCHESTROOM ROAD, TURN LEFT INTO DYNAMO STREET, PROCEED INTO EAST STREET, PASS GOLDEN HIGHWAY, TURN RIGHT INTO OLD GOLDEN HIGHWAY, TURN LEFT INTO UNKNOWN STREET, PROCEED AND ENTER SIYAYA TAXI RANK, OFFLOAD AND LOAD.

RETURN ROUTE:

FROM SIYAYA TAXI RANK, LOAD, TURN LEFT INTO OLD GOLDEN HIGHWAY, TURN RIGHT INTO GOLDEN HIGHWAY, TURN LEFT INTO EAST STREET, PROCEED AND TURN RIGHT INTO DYNAMO, TURN RIGHT INTO OLD POTCHESTROOM ROAD, PROCEED AND TURN RIGHT INTO BARAGWANATH TAXI RANK, OFFLOAD AND LOAD.

7.1.1.3 Naturena Ext 26 (Naturena Ext 26) (Origin), JOHANNESBURG JACK MINCER TAXI RANK (Destination) -GPCOJ(BCTOA)0628(10007X1001KS00119284)0628 FROM SUGAR BUSH STREET, TURN LEFT INTO VISIT STREET, PROCEED AND TURN LEFT INTO HAMILTON STREET, PROCEED STRAIGHT AND TURN LEFT HEFFER STREET, TURN RIGHT INTO OLD GOLDEN HIGHWAY, PROCEED AND ONRAMP INTO N1 NORTH, TURN OFFRAMP LEFT INTO XAVIER ROAD, PROCEED STRAIGHT INTO CROWNWOOD ROAD, TURN RIGHT INTO NORTHAN PARK HIGHWAY ROAD, PROCEED STRAIGHT INTO ALAMEIN ROAD, TURN LEFT INTO LANDSBOROUGH STREET, TURN RIGHT INTO BOOYSENS ROAD, PROCEED STRAIGHT INTO SAUER STREET, TURN RIGHT INTO BREE STREET, TURN LEFT INTO TWIST STREET, TURN LEFT INTO PLEIN STREET, TURN RIGHT INTO WANDERERS STREET, PROCEED AND ENTER RANK AT CNR WANDERERS AND NOORD STREET. RETURN ROUTE:

FROM NOORD STREET TAXI RANK, LOAD, TURN RIGHT INTO TWIST STREET, TURN LEFT INTO WOLMARANS STREET, PROCEED STRAIGHT INTO VILJOEN STREET, PROCEED STRAIGHT INTO SMIT STREET, TURN RIGHT INTO M1 SOUTH, OFFRAMP INTO XAVIER ROAD, TURN RIGHT INTO RING ROAD, TURN RIGHT INTO BANGO ROAD, TURN LEFT INTO SHAKESPEARE AVENUE, PROCEED INTO SWARTGOUD STREET, PROCEED INTO ENDWELL STREET, TURN RIGHT INTO ENDYMION STREET, PROCEED INTO FELLON STREET, PROCEED INTO ROYAL STREET, TURN RIGHT INTO COLUMBINE AVENUE, TURN LEFT INTO MAIN STREET, TURN RIGHT INTO JAN DE NUICKER STREET, TURN RIGHT INTO MALTA ROAD, PROCEED INTO FLORA STREET, PROCEED AND TURN LEFT INTO VISIT STREET, AND ENTER SUGAR BUSH TAXI RANK, OFFLOAD AND LOAD.

7.1.1.3 BARAGWANATH MAIN TAXI RANK (JOHANNESBURG) (Origin), HILLBROW TAXI RANK (Destination) -GPCOJ(BCTOA)0627(1001GE1001Z100119283)0627 FROM BARAGWANATH TAXI RANK, LOAD, TURN LEFT INTO OLD POTCHEFSTROOM ROAD, TURN LEFT INTO M1 NORTH, PROCEED AND TURN LEFT OFFRAMP INTO SMIT STREET, TURN RIGHT INTO JORISEN STREET, PROCEED AND TURN LEFT INTO LOVEDAY STREET, PROCEED INTO HOOFD STREET, TURN RIGHT INTO KOTZ STREET, PROCEED INTO PRETORIA STREET, TURN RIGHT INTO CLAIM STREET, TURN RIGHT INTO ESSELEN STREET, DROP OFF AND LOAD,

RETURN ROUTE: FROM C/O ESSELEN AND TWIST STREET, LOAD, PROCEED AND TURN LEFT INTO EDITH CARVELL STREET, TURN RIGHT INTO WOLMARANS STREET, ONRAMP INTO N1 SOUTH, PROCEED INTO N12 WEST, OFFRAMP INTO OLD POTCHESTROOM ROAD, PROCEED AND TURN RIGHT INTO BARAGWANATH TAXI RANK, OFFLOAD AND LOAD.

7.1.1.3 BARAGWANATH MAIN TAXI RANK (JOHANNESBURG) (Origin), NEW MARKET RACE COURSE TAXI RANK (Destination) - GPCOJ(BCTOA)0625.A1(1001GE1001YZ00119253)FROM BARAGWANATH TAXI, LOAD, TURN LEFT INTO OLD POTCHEFSTROOM ROAD, PROCEED AND TURN LEFT INTO N1 NORTH, PROCEED INTO N12 EAST,TURN LEFT OFFRAMP INTO VOORTREKKER ROAD, RIGHT INTO RING ROAD, PROCEED INTO WEST HEIDELBURG ROAD, TURN LEFT AND ENTER NEW MARKET RACE COURSE TAXI RANK

RETURN USING THE SAME ROUTE.

7.1.1.4 BARAGWANATH MAIN TAXI RANK (JOHANNESBURG) (Origin), ORANGE FARM TAXI RANK (Destination) -GPCOJ(BCTOA)0624.A1(1001GE1001YY00119252)FROM BARAGWANATH TAXI RANK, LOAD, TURN RIGHT INTO OLD POTCHESTROOM ROAD, TURN LEFT INTO DYNAMO STREET, PROCEED INTO EAST STREET, TURN LEFT INTO GOLDEN HIGHWAY, TURN RIGHT ONRAMP INTO N12 FREEWAY, PROCEED AND TURN LEFT OFFRAMP INTO GRASMERE TOLL PLAZA, TURN LEFT INTO R551, TURN RIGHT INTO GRASMERE ROAD, TURN LEFT INTO GOLDEN HIGHWAY, PROCEED AND TURN LEFT INTO LINK ROAD, TURN LEFT INTO ORANGE FARM TAXI RANK, OFFLOAD AND LOAD.

RETURN USING THE SAME ROUTE

7.1.1.4 BARAGWANATH MAIN TAXI RANK (JOHANNESBURG) (Origin), ENNERDALE MAIN TAXI RANK (Main Road & James str) (Destination) - GPCOJ(BCTOA)0602.A1(1001GE10002T00119249)FROM BARAGWANATH TAXI RANK, LOAD, TURN LEFT INTO OLD POTCHEFSTROON ROAD, TURN RIGHT INTO RIGHT INTO GOLDEN HIGHWAY (R553), PROCEED STRAIGHT AND ONRAMP ONTO N1 SOUTH, PROCEED AND PASS TOLL GATE, PROCEED AND TURN LEFT INTO GRASMERE PLAZA OFFRAMP, TURN RIGHT INTO JAMES, PROCEED AND TURN LEFT INTO ENNERDALE TAXI RANK, DROP OFF AND LOAD.

RETURN USING SAME ROUTE

7.1.1.4 DIEPKLOOF TAXI RANK (Origin), JOHANNESBURG JACK MINCER TAXI RANK (Destination) -GPCOJ(BCTOA)0613.A1(1001GE1000FH00056466)FROM DIEPKLOOF EXTENSION TAXI RANK, LOAD, PROCEED INTO MARTHINUS SMUTS DRIVE, TURN RIGHT INTO SMAEL STREET, TURN LEFT INTO ZIWAYO STREET, TURN LEFT INTO OLD POTCHEFSTROOM ROAD, TURN LEFT INTO N1 ONRAMP, PROCEED INTO N12, PROCEED INTO M1 NORTH, PROCEED INTO BOOYSENS OFFRAMP, PROCEED INTO BOOYSENS ROAD, PROCEED INTO SAUER STREET, TURN RIGHT INTO BREE STREET, TURN LEFT INTO TWIST STREET, PROCEED AND ENTER JHB NOORD STREET TAXI RANK

(JACK MINCER TAXI RANK), DROP OFF AND LOAD.

RETURN:

FROM JOHANNESBURG JACK MINCER TAXI RANK, LOAD, TURN RIGHT INTO DE VILLIERS STREET, TURN RIGHT INTO CLAIM STREET, PROCEED INTO MOOI STREET, TURN RIGHT INTO JEPPE STREET, TURN LEFT INTO SIMMONDS STREET, TURN RIGHT INTO WEBBER STREET, TURN LEFT INTO BOOYSENS ROAD, TURN LEFT INTO KLIRIVIER ROAD, TURN LEFT INTO WEBB STREET, PROCEED INTO ALAMEIN STREET, PROCEED INTO NORTHWAY PARK ROAD, TURN LEFT INTO DORADO AVENUE, PROCEED INTO ALWEN WEST STREET, TURN LEFT INTO SHAKESPEARE AVENUE, TURN RIGHT INTO RIFLE RANGE ROAD, TURN RIGHT INTO NASREC ROAD, TURN LEFT INTO RAND SHOW ROAD, PROCEED INTO BEN NAUDE STREET, PROCEED ANTER DIEPKLOOF EXTENSION TAXI RANK (CNR BEN NAUDE AND MARTHUNUS SMUTS DRIVE), DROP OFF AND LOAD.

- 7.1.1.4 Soweto Other (Diepkloof / Meadowlands) (Origin), Johannesburg Other (Johannesburg South) (Destination) -GPCOJ(BCTOA)0615A1(12058V12059J00204401)CHAKANE TAXI RANK, CROSS OVER NICHOLAS STR TO JOIN TEMA STR WHICH CHANGES TO MANDLALA STR, PICK-UP AND OFF-LOAD ALONG THE ROAD, PROCEED STRAIGHT TO TURN LEFT INTO TSOLO STR, THEN LEFT INTO KINGSLEY SITHOLE STR, PICK-UP AND OFF-LOAD ALONG THE ROAD, PROCEED STRAIGHT TO CROSS OVER BASIL ZUMA STR, PROCEED STRAIGHT WITH KINGSLEY SITHOLE, TURN RIGHT INTO NICHOLAS STR, LEFT INTO CHRIS HANI ROAD, PROCEED AND TURN LEFT TO JOIN N1/N12, PROCEED TO JOIN M1 NORTH, OFF-RAMP AT BOOYSENS ROAD, PROCEED TO JOIN SAUER STR, TURN RIGHT INTO PRITCHARD STR, THEN LEFT INTO END STR, LEFT INTO JEEPE STR, THEN RIGHT INTO TROYE STR, PROCEED INTO TWIST STR, AND ENTER THE JACK-MINCER TAXI RANK. LOAD AND RETURN BACK THE SAME.
- 7.1.1.4 BARAGWANATH MAIN TAXI RANK (JOHANNESBURG) (Origin), COMMERCE RAND SHOW (Destination) -GPCOJ(BCTOA)0632(1001GE1A3KXE00119290)0632 FROM BARAGWANATH TAXI RANK, LOAD, TURN LEFT INTO OLD POTCHEFSTROOM ROAD, TURN LEFT INTO ZIWAYO STREET, TURN RIGHT INTO SMAEL STREET, PROCEED AND TURN LEFT INTO MARTHINUS SMUTS DRIVE, TURN RIGHT INTO BEN NAUDE STREET, PROCEED INTO RAND SHOW ROAD, TURN LEFT INTO EXHIBITION ROAD, PROCEED INTO BOOYSENS RESERVE ROAD, TURN RIGHT INTO NASREC ROAD, TURN RIGHT INTO RAND SHOW ROAD, TURN LEFT INTO COMMERCE ROAD, DROP OFF AND LOAD,

RETURN ROUTE: PROCEED INTO HURRICANE STREET, TURN RIGHT INTO GLADIATOR STREET, TURN LEFT INTO RANDSHOW ROAD, PROCEED ON SAME ROUTE BACK TO BARAGWANATH HOSPITAL TAXI RANK.

7.1.1.4 BARAGWANATH MAIN TAXI RANK (JOHANNESBURG) (Origin), JOHANNESBURG NOORD STREET TEMPORARY ALLOCATED TAXI RANK (Destination) - GPCOJ(BCTOA)0604.A1(1001GE1001ND00119251)FROM BARAGWANATH TAXI RANK, LOAD, TURN LEFT INTO OLD POTCHEFSTROOM ROAD, TURN LEFT INTO N1 NORTH, PROCEED AND JOIN N12 EAST, PROCEED AND TURN LEFT INTO XAVIER STREET, PROCEED STRAIGHT INTO CROWNWOOD ROAD, TURN RIGHT INTO NORTHAN PARK HIGHWAY ROAD, PROCEED STRAIGHT INTO ALAMEIN ROAD, TURN LEFT INTO LANDSBOROUGH STREET, PROCEED STRAIGHT, TURN LEFT INTO WEBB STREET, TURN LEFT INTO BEUMONT STREET, ALTERNATIVELY KLIPRIVIER STREET, TURN RIGHT INTO BOOYSENS ROAD, PROCEED STRAIGHT INTO SAUER STREET, TURN RIGHT INTO BREE STREET, TURN LEFT INTO TWIST STREET, TURN LEFT INTO PLEIN STREET, TURN RIGHT INTO BREE STREET, PROCEED AND ENTER RANK AT CNR WANDERERS AND NOORD STREETS.

RETURN ROUTE:

FROM NOORD STREET TAXI RANK, LOAD, TURN RIGHT INTO TWIST STREET, TURN RIGHT INTO MOOI STREET, TURN RIGHT INTO JEPPE STREET, PROCEED TURN RIGHT INTO SIMMONS STREET, TURN RIGHT INTO WEBBER STREET, TURN LEFT INTO BOOYSEN ROAD, PROCEED STRAIGHT, TURN LEFT INTO WEBB STREET, TURN RIGHT INTO CROWNWOOD ROAD, PROCEED INTO SHAKESPEARE STREET, PROCEED INTO NORTHAN PARKWAY, TURN RIGHT INTO RIFLE RANGE ROAD, TURN RIGHT INTO COLOMBINE AVENUE, PROCEED STRAIGHT INTO POTCHEFSTROOM ROAD, PROCEED AND TURN RIGHT INTO BARAGWANATH TAXI RANK. DROP OFF AND LOAD.

7.1.1.4 BARAGWANATH MAIN TAXI RANK (JOHANNESBURG) (Origin), STEELDALE TAXI RANK (Destination) -GPCOJ(BCTOA)0603.A1(1001GE1001YJ00119250)FROM BARAGWANATH TAXI RANK, LOAD, TURN LEFT INTO POTCHEFSTROOM ROAD, TURN LEFT INTO N1, ONRAMP AND PROCEED AND JOIN N12 EAST, PROCEED ON N12 AND TURN LEFT INTO XAVIER ROAD, TURN RIGHT INTO RIFLE RANGE ROAD, PROCEED STRAIGHT INTO VERONA STREET, TURN LEFT INTO SOUTHERN ROAD, TURN LEFT INTO LINROY STREET, TURN RIGHT KLIPRIVIER STREET, PROCEED AND ENTER STEELDALE TAXI RANK. OFFLOAD AND LOAD.

RETURN USING SAME ROUTE

7.1.1.4 BARAGWANATH MAIN TAXI RANK (JOHANNESBURG) (Origin), ORANGE FARM TAXI RANK (Destination) -GPCOJ(BCTOA)0624(1001GE1001YY00056485)FROM BARAGWANATH TAXI RANK, LOAD, TURN RIGHT INTO OLD POTCHEFSTROOM ROAD, TURN LEFT INTO DYNAMO STREET, PROCEED INTO EAST STREET, TURN RIGHT INTO GOLDEN HIGHWAY, TURN LEFT INTO LINK ROAD, LEFT INTO ORANGE FARM TAXI RANK, LOAD AND OFFLOAD.

RETURN USING SAME ROUTE

7.1.1.4 MOTSWALEDI BARAGWANATH TAXI RANK (Origin), JOHANNESBURG JACK MINCER TAXI RANK (Destination) -GPCOJ(BCTOA)0623(1001YV1001KS00056484)FROM MOTSWALEDI TAXI RANK, LOAD, PROCEED INTO OLD POTCHEFSTROOM ROAD, TURN LEFT INTO DYNAMO STREET, PROCEED INTO EAST STREET, TURN LEFT INTO GOLDEN HIGHWAY, PROCEED AND JOIN M1 NORTH, PROCEED AND TURN LEFT INTO BOOYSENS ROAD OFFRAMP, PROCEED INTO SAUER STREET, TURN RIGHT INTO BREE STREET, TURN LEFT INTO TWIST STREET, PROCEED AND ENTER JOHANNESBURG JACK MINCER TAXI RANK, DROP OFF AND LOAD.

RETURN USING SAME ROUTE

7.1.1.4 BARAGWANATH MAIN TAXI RANK (JOHANNESBURG) (Origin), DEVLAND (Destination) -GPCOJ(BCTOA)0622(1001GE1001YX00056483)FROM BARAGWANATH TAXI RANK, LOAD, TURN RIGHT INTO OLD POTCHEFSTROOM ROAD, PROCEED AND TURN LEFT INTO DYNAMO STREET, PROCEED INTO EAST STREET, TURN LEFT INTO AXLE ROAD, TURN RIGHT INTO PROTEA ROAD, TURN RIGHT INTO GIBBS ROAD, PROCEED AND ENTER DEVLAND TAXI RANK, (CNR GIBBS AND EAST ROAD)

RETURN USING THE SAME ROUTE.

5) 1 x 14 (Seating)

3) 861 KHUTSONG TOWNSHIP, CARLETONVILLE,

AND LONG DISTANCE TAXI ASSOCIATION

Gazette Number: GPGWR147 (15 Jun 2015)

CARLETONVILLE, 2499 CARLETONVILLE LOCAL

- 1) AOGPGP0116892 2) MPHO BENNET DAVID MADUNA 1 7309025353085
- 4) not available New OL
- 6)
- 7.1.) Proposed List of Routes
- 7.1.1.) Minibus taxi-type service
- 7.1.1.1. KHUTSONG MAIN TAXI RANK (Origin), ELANDSRAND GOLD MINE TAXI RANK (Destination) -GPWRDMCALLDTA0223(1001II1001HC00050845)AFROM KHUTSONG TAXI RANK, LOAD, PROCEED STRAIGHT TO FOURWAY AND TURN LEFT INTO WONDERFONTEIN ROAD. AT THE T-JUNCTION, TURN RIGHT TO R500 ROAD, PROCEED OVER THE HIGH-WAY, PROCEED STRAIGHT TO ADA STREET, STRAIGHT TO CARBON STREET. AT THE ROBOT, TURN RIGHT TO ONYX DRIVE AND TURN LEFT INTO REDIUM STREET, AT T-JUNCTION, TURN RIGHT TO KAOLIN STREET, AT THE FOURWAY STOP TURN INTO DOLOMITE. PROCEED STRAIGHT TO T-JUNCTION, TURN RIGHT INTO POTCH & J-BURG ROAD, PROCEED AND TURN LEFT INTO BLYVOOR ROAD, PROCEED TO ELANDSRAND ROAD AND TURN LEFT TO ELANDSRAND GOLD MINE, DROP OFF AND LOAD, AND RETURN BACK SAME ROUTE TO KHUTSONG TAXI RANK.
- 7.1.1.2. CARLETONVILLE MAIN TAXI RANK (Origin), ELANDSRAND MINE TEMPORARY TAXI RANK (Destination) -GPWRDMCALLDTA0222(10000M1001IH00050844)FROM CARLTONVILLE MAIN TAXI RANK, LOAD TURN RIGHT INTO OSMIUM STREET, TURN LEFT INTO RADIUM STREET, TURN RIGHT INTO KAOLIN STREET, ENTER DOLLOMITE STREET, PROCEED UNTIL T-JUNX, TURN RIGHT INTO POSCHEFSTROOM ROAD, PROCEED UNTILL BLYFOR MINE, PROCEED UNTIL ELANDRAND MINE BOOM GATE, PROCEED AND ENTER THE ELANDSRAND MINE TAXI RANK, DROP OFF AND LOAD, AND RETURN BACK THE SAME ROUTE.
- 7.1.1.3. CARLETONVILLE MAIN TAXI RANK (Origin), WESTERN DEEP MINE SHAFT 2,3,9 MINES (Destination) -GPWRDMCALLDTA0203(10000M1001IG00050843)CARLETONVILLE MAIN TAXI RANK, LOAD, TURN LEFT INTO OSMIUM STREET, TURN RIGHT INTO ANNAN ROAD, PROCEED TO CALTON JONES, OFFLOAD AND LOAD, PROCEED 007, OFFLOAD AND LOAD,PROCEED TO R500 TO LESLEY WILLIAM, OFFLOAD AND PICK UP, TURN RIGHT INTO WESTERN DEPP LEVEL BOOM GATE, PROCEED TO MINE SHAFTS 2,3,9 TAXI RANK, DROP OFF AND LOAD, RETURN THE SAME USING ROUTE

- 1) AOGPGP0116827 2) S M GAREGAE 5409290683083 0
- 4) not available New OL

- 3) 2433, MOSIDI STREET, BEKKERSDAL, 1779 GREATER WESTONARIA TRANSPORT SERVICES
 5) 1 x 13 (Seating)
- Gazette Number: GPGWR147 (15 Jun 2015)

- 6)
- 7.1.) Proposed List of Routes
- 7.1.1.) Minibus taxi-type service
- 7.1.1.1. WESTONARIA MAIN TAXI RANK (DAVIES STREET) (Origin), LENASIA & BARA STATION MAIN TAXI RANK (TRADE ROUTE MALL) (Destination) - GPWRDMGWTS0522(1000VO1001H300050403)FROM WESTONARIA DAVIES STREET RANK, LOAD, PROCEED INTO PRESIDENT STREET, PROCEED INTO VAN RIEBEECK STREET, PROCEED INTO NEPUTUNUS STREET, TURN RIGHT INTO R28, THEN LEFT INTO N12, PROCEED TO ZUURBEKOM GARAGE, DROP OFF AND LOAD, PROCEED INTO R558, LEADING TO LENASIA, PROCEED OVER THE RAILWAY CROSSING, PROCEED TO TRADE ROUTE MALL MAIN RANK, DROP OFF BACK, RETURN BACK TO N12 LEADING TO JOHANNESBURG, THEN TURN LEFT INTO OLD POTCHEFSTROOM ROAD, PROCEED TO PROTEA GARDEN MALL, DROP OFF, PROCEED TO MOROKA POLICE STATION, DROP OFF ALONG THE ROAD, PROCEED TO PIMVILLE, DROP OFF ALONG THE ROAD , PROCEED TO BARAGWANATH TAXI RANK, DROP OFF AND LOAD.

AND RETURN THE SAME ROUTE

- 7.1.1.2. WESTONARIA MAIN TAXI RANK (DAVIES STREET) (Origin), ELISBURG MINE TAXI RANK (Destination) -GPWRDMGWTS0509(1000VO1001GW00050402)FROM WESTONARIA DAVIES STREET RANK, LOAD, PROCEED INTO PRESIDENT STREET, PROCEED INTO VAN RIEBEECK STREET, PROCEED INTO NEPTUNUS STREET, THEN TURN RIGHT INTO R28, PROCEED PASS FOUR WAY STOP, DROP OFF AND PICK UP ALONG R28, PROCEED INTO R28 ROAD LEADING TO VEREENIGING, THEN TURN RIGHT INTO A PRIVATE ROAD PASSING HILLSHAVEN, DROP OFF AND PICK UP, THEN PROCEED INTO D1520 ROAD, TURN LEFT INTO A PRIVATE ROAD LEADING TO ELISBURG MINE TAXI RANK. DROP OFF AND LOAD AND RETURN THE SAME ROUTE.
- 7.1.1.3. BEKKERSDAL MAIN TAXI RANK KHOMO-EA-HLABA (Origin), WESTERN AREAS MINE MAIN TAXI RANK (Destination) - GPWRDMGWTS0538(1000VO1001GV00050401)FROM BEKKERSDAL MAIN TAXI RANK, LOAD, TURN LEFT INTO KHOMO-EA-HLABA STREET, TURN LEFT INTO R28, PROCEED PAST SIMUNYE SETTLEMENT, TURN LEFT INTO N12, THEN TURN RIGHT INTO PRIVATE ROAD LEADING TO WESTERN AREAS MINE TAXI RANK, DROP OFF AND LOAD. AND RETURN THE SAME ROUTE
- 7.1.1.4. WESTONARIA MAIN TAXI RANK (DAVIES STREET) (Origin), POORTJIE MAIN TAXI RANK (Destination) -GPWRDMGWTS0515(1000VO1001H000050400)FROM WESTONARIA DAVIES STREET RANK, LOAD, PROCEED INTO PRESIDENT STREET, PROCEED INTO NEPTUNUS STREET, THEN TURN RIGHT INTO R28, PROCEED PASS FOUR WAY STOP, ALONG R28 DROP OFF, PROCEED TO ENGEN GARAGE DROP OFF AND PICK UP, PROCEED TO JACHFONTEIN, DROP OFF AND PICK UP, PROCEED AND TURN LEFT INTO A ROAD LEADING TO POORTJIE MAIN RANK, DROP OFF AND LOAD AND RETURN THE SAME ROUTE
- 7.1.1.5. WESTONARIA MAIN TAXI RANK (DAVIES STREET) (Origin), LEEUDOORN MINE TAXI RANK (Destination) -GPWRDMGWTS0512(1000VO1001GY00050399)FROM WESTONARIA DAVIES STREET MAIN RANK, LOAD, TURN LEFT INTO PRESIDENT STEIN STREET, PROCEED AND TURN RIGHT INTO VAN BIEBEEK STREET, TURN RIGHT INTO JAN BLIGNAUT ROAD, PROCEED AND JOIN N12 LEADING TO POTCEFSTROOM, THEN TURN LEFT INTO A PRIVATE ROAD, DROP OFF AND LOAD, PROCEED PASS GLENHARVIE, THEN TURN RIGHT INTO A PRIVATE ROAD LEADING TO LEEUDORN MINE TAXI RANK, DROP OFF AND LOAD AND RETURN THE SAME ROUTE
- 7.1.1.6. BEKKERSDAL MAIN TAXI RANK KHOMO-EA-HLABA (Origin), RANDFONTEIN STATION MAIN TAXI RANK (Destination) - GPWRDMGWTS0525(1000141001G110050398)FROM KHOMO-EA-HLABA STREET, LOAD, TURN RIGHT INTO R28 TO RANDFONTEIN, PROCEED TO PELZVALLEY ROAD, DROP OFF AND PICK UP ALONG THE ROAD, PROCEED TO SEGAETSHO ROAD, DROP OFF AND PICK UP, PROCEED TO NGQONYELA STREET, DROP OFF AND PICK UP, PROCEED TO FOUR WAY STOP, DROP OFF, PROCEED TO RANDFONTEIN MAIN REEF ROAD, TURN LEFT INTO TWEEDE STREET, AND TURN RIGHT INTO VILLAGE STREET, DROP OFF, PROCEED TO SUTHERLAND STREET, TURN LEFT AND ENTER RANDFONTEIN STATION MAIN TAXI RANK, DROP OFF AND LOAD AND RETURN SAME ROUTE.
- 7.1.1.7. WESTONARIA MAIN TAXI RANK (DAVIES STREET) (Origin), KLOOF MINE TAXI RANK (Destination) -GPWRDMGWTS0510(1000VO1001GX00050404)FROM WESTONARIA DAVIES STREET TAXI RANK, LOAD, TURN LEFT INTO PRESIDENT STYN STREET, TURN RIGHT INTO VAN RIEBEECK STREET, TURN RIGHT INTO JAN BLIGNAUT STREET, THEN TURN RIGHT INTO N12 LEADING TO POTCHEFSTROOM, THEN TURN LEFT INTO A PRIVATE ROAD, DROP OFF AND PICK UP, TURN LEFT INTO BURNSKLOOF DRIVE, DROP OFF NEXT TO TOTAL GARAGE, PROCEED AND TURN LEFT INTO WATERKLOOF STREET, PROCEED PASS FOURWAY STOP, TURN 1

RIGHT INTO BLOMSKLOOF DRIVE, PROCEED AND DROP OFF AND PICK UP AT SPAR, PROCEED AND TURN RIGHT INTO DE VILLIERSKLOOF STREET, DROP OFF, PROCEED AND TURN LEFT INTO PROTEA AVENUE, DROP OFF, TURN BACK AT PINE STREET AND RETURN ALONG PROTEA AVENUE, TURN LEFT INTO GLENHARVIE ROAD, PROCEED PASS KLOOF MINE MAIN OFFICES, PROCEED AND TURN LEFT NEXT TO THE KLOOF OLD POST OFFICES, PROCEED AND TURN RIGHT INTO THE MINE MAIN GATE, PROCEED INTO THE MINE TAXI RANK, DROP OFF AND LOAD.RETURN THE SAME ROUTE

- 7.1.1.8. WESTONARIA MAIN TAXI RANK (EDWARD STREET) (Origin), COOKE 3 MINE TAXI RANK (Destination) -GPWRDMGWTS0527(1001GU1001HB10050405)FROM WESTONARIA EDWARD STREET MAIN TAXI RANK, LOAD, TURN RIGHT FORBES STREET, PROCEED AND TURN LEFT INTO VAN REEBIEK STREET, TURN LEFT INTO NEPTUNUS STREET, TURN RIGHT INTO R28, TURN LEFT INTO N12, PROCEED PASS SIMUNYE EXT 4, TURN LEFT INTO COOK SECTION PRIVATE RD, PROCEED ACROSS RAILWAY LINE, PROCEED AND ENTER COOK 3 MINE TAXI RANK, DROP OFF AND LOAD. RETURN THE SAME ROUTE
- 7.1.1.9. BEKKERSDAL MAIN TAXI RANK KHOMO-EA-HLABA (Origin), JOHANNESBURG WANDERES MAIN RANK (Destination) - GPWRDMGWTS0524(1000141001H600050394)FROM BEKKERSDAL TAXI RANK, LOAD, PROCEED INTO KHOMO-EA-HLABA STREET, PROCEED PASS BEKKERSDAL WEST CLINIC UNTIL STOP SIGN, TURN RIGHT INTO R28. AT THE FOUR-WAY STOP, TURN LEFT INTO N12, PROCEED PASS ZUURBEKOM GARAGE, DROP OFF AND PICK UP, PROCEED TO LENZ N12 ROBOT, DROP OFF ALONG THE ROAD, PROCEED PASS THE SOWETO TURN-OFF, PROCEED ON N12, TURN LEFT INTO M2 EAST AND THEN TURN INTO RISSIK STREET. TURN RIGHT INTO BREE STREET AND THEN TURN LEFT INTO WANDERERS STREET, PROCEED AND ENTER WANDERES TAXI RANK. DROP OFF AND LOAD AND BACK THE SAME ROUTE.
- 7.1.1.1 BEKKERSDAL MAIN TAXI RANK KHOMO-EA-HLABA (Origin), CARLETONVILLE MAIN TAXI RANK (Destination) -GPWRDMGWTS0529(10001410000M10050393)FROM BEKKERSDAL TAXI RANK ON KHOMO-EA-HLABA STREET, LOAD, TURN LEFT INTO R28, PROCEED PAST SIMUNYE SETTLEMENT UNTIL FOURWAY STOP (JOHANNESBURG-POTCHEFSTROOM). TURN RIGHT INTO N12 WEST, PROCEED AND TURN RIGHT INTO R501, PROCEED TO COROBRICK, DROP OFF, PROCEED TO EAST-DRIEFONTEIN ROAD, DROP OFF, PROCEED TO WEST-DRIEFONTEIN ROAD, DROP OFF, PROCEED TO FOURWAY STOP, TURN RIGHT INTO AGNEW ROAD, PROCEED OVER RAILWAY LINE INTO AGATE STREET, PROCEED PASS ANNAN ROAD, THEN TURN INTO ONXY AVENUE, AND THEN TURN LEFT INTO CARLETONVILLE TAXI RANK, DROP OFF AND LOAD AND BACK THE SAME ROUTE
- 7.1.1.1 BEKKERSDAL MAIN TAXI RANK KHOMO-EA-HLABA (Origin), WESTONARIA MAIN TAXI RANK (EDWARD STREET) (Destination) - GPWRDMGWTS0505(1000141001GU00050392)FROM BEKKERSDAL MAIN TAXI RANK, LOAD, TURN RIGHT INTO KHOMO-EA-HLABA STREET, PROCEED AND TURN LEFT INTO R28, PROCEED AND TURN RIGHT INTO VAN DER BEIJL STREET. DROP OFF AND PICK UP, PROCEED TO GRINAKER, DROP OFF AND PICK UP, THEN TURN LEFT TO RAILWAY CROSSING, THEN TURN RIGHT INTO INDUSTRIAL AREA INTO DARFCALL STREET, PROCEED AND TURN LEFT INTO EDWARD AVENUE, PROCEED AND TURN RIGHT INTO THE WESTONARIA EDWARD STREET TAXI RANK. DROP OFF AND LOAD.

RETURN THE SAM EROUTE

ALTERNATIVELY: FROM R28, DROP OFF AT REAKAGA ROAD, PROCEED AND TURN BACK INTO EDWARD STREET, PROCEED ON EDWARD AND DROP OFF ALONG THE ROAD, PROCEED UNTIL YOU EBTER THE WESTONARION EDWARD STREET TAXI RANK

RETURN: TURN RIGHT INTO FORBES STREET, TURN LEFT INTO BOTHA STREET, TURN RIGHT INTO EDWARD STREET, AND PROCEED THROUGH THE SAME ROUTE TO BEKKERSDAL MAIN TAXI RANK.

- 7.1.1.1 BEKKERSDAL MAIN TAXI RANK KHOMO-EA-HLABA (Origin), WESTERN AREAS MINE MAIN TAXI RANK (Destination) - GPWRDMGWTS0517(1000141001GV00050391)FROM BEKKERSDAL MAIN RANK KHOMO-EA-HLABA STREET, LOAD, TURN LEFT INTO R28 PROCEED, PROCEED PAST SIMUNYE SETTLEMENT, PROCEED TO FOUR WAY STOP, DROP OFF AND LOAD THEN TURN LEFT INTO N12, THEN TURN RIGHT INTO A PRIVATE ROAD LEADING STRAIGHT TO WESTERN AREAS MINE TAXI RANK, DROP OFF AND LOAD AND RETURN THE SAME ROUTE
- 7.1.1.1 BEKKERSDAL MAIN TAXI RANK KHOMO-EA-HLABA (Origin), LENASIA & BARA MAIN TAXI RANK (STATRADE ROUTE MALL) (Destination) - GPWRDMGWTS0521(1000141001H200050390)FROM BEKKERSDAL MAIN RANK, RIGHT INTO KHOMO-EA-HLABA STREET, LOAD, THEN TURN LEFT INTO R28, THEN TURN LEFT INTO N12 LEADING TO JOHANNESBURG, THEN TURN RIGHT INTO R558 LEADING TO LENASIA, THEN TURN LEFT AND PROCEED OVER THE RAILWAY CROSSING, PROCEED TO MAIN RANK TRADE ROUTE MALL, DROP OFF, THEN BACK TO N12 LEADING TO JOHANNESBURG, THEN TURN LEFT INTO OLD POTCHEFSTROOM ROAD, STRAIGHT, PASS PROTEA GARDENS MALL, DROP OFF, PROCEED TO MOROKA POLICE STATION, DROP OFF

ALONG THE ROAD, PROCEED TO PIMVILLE, DROP OFF, PROCEED TO BARAGWANATH TAXI RANK, DROP OFF AND LOAD AND RETURN THE SAME ROUTE.

- 7.1.1.1 BEKKERSDAL MAIN TAXI RANK KHOMO-EA-HLABA (Origin), COOKE 1, 2,3 & DOORNKOP MINE TAXI RANK (Destination) - GPWRDMGWTS0530(1000141001HA10050389)FROM BEKKERSDAL MAIN RANK, LOAD, TURN LEFT INTO KHOMO-EA-HLABA STREET, TURN LEFT INTO PANYA-PANYA STREET, THEN PROCEED TOWARDS THE NORTH-WEST, EXIT INTO THE ROAD BETWEEN R28 & R559, THEN TURN RIGHT INTO COOKE 2 MINE RANK, DROP OFF AND LOAD, PROCEED TO COOKE 3 MINE RANK, DROP OFF AND LOAD,PROCEED TO COOKE 1 MINE RANK, DROP OFF AND LOAD,RETURN BACK TO R559, PROCEED AND TURN LEFT INTO R558, PROCEED AND RETURN THE SAME ROUTE TO BEKKERSDAL
- 7.1.1.1 BEKKERSDAL MAIN TAXI RANK KHOMO-EA-HLABA (Origin), LERATON HOSPITAL TAXI RANK (Destination) -GPWRDMGWTS0531(1000141001H910050388)FROM BEKKERSDAL MAIN RANK, LOAD, TURN LEFT INTO KHOMO-EA-HLABA STREET, TURN LEFT INTO PANYA-PANYA STREET, PROCEED TO THE NORTH WEST EXIT, TURN RIGHT INTO THE ROAD BETWEEN R28 & R558, THEN STRAIGHT AND TURN LEFT INTO R559. THEN STRAIGHT AND PASS A FOURWAY STOP, AND LEFT INTO LERATONG HOSPITAL MAIN TAXI RANK, DROP OFF AND LOAD. AND RETURN SAME ROUTE
- 7.1.1.1 BEKKERSDAL MAIN TAXI RANK KHOMO-EA-HLABA (Origin), VENTERSPOST AND TOWNSHIP PICK UP POINT NEXT TO POST OFFICE (Destination) - GPWRDMGWTS0532(1000141001H100050387)FROM BEKKERSDAL MAIN RANK, LOAD, TURN LEFT INTO KHOMO-EA-HLABA STREET, PROCEED STRAIGHT AND PASS THE R28, TURN RIGHT INTO A ROAD LEADING TO VENTERSPOST, PROCEED AND DROP OFF AT STOP SIGN, TURN RIGHT INTO VENTERSPOST PRIVATE ROAD, PROCEED AND ENTER VENTERSPOST TOWNSHIP TEMPORARY TAXI RANK NEXT TO POST OFFICE, DROP OFF AND LOAD. RETURN BACK THE SAME ROUTE
- 7.1.1.1 BEKKERSDAL MAIN TAXI RANK KHOMO-EA-HLABA (Origin), ELISBURG MINE TAXI RANK (Destination) -GPWRDMGWTS0537(1000141001GW00050386)FROM BEKKERSDAL MAIN RANK, LOAD, TURN LEFT INTO KHOMO-EA-HLABA STREET, PROCEED AND TURN LEFT INTO R28,TURN RIGHT INTO N12, PROCEED STRAIGHT UNTIL TURNING RIGHT INTO ROAD PASSING HILLSHAVEN, TURN LEFT INTO ROAD LEADING TO ELISBURG MINE TAXI RANK, DROP OFF AND LOAD AND RETURN BACK TO BEKKERSDAL PASS WESTONARIA
- 7.1.1.1 BEKKERSDAL MAIN TAXI RANK KHOMO-EA-HLABA (Origin), CARLETONVILLE MAIN TAXI RANK (Destination) -GPWRDMGWTS0535(10001410000M10050385)FROM BEKKERSDAL MAIN RANK, LOAD, TURN LEFT INTO KHOMO-EA-HLABA STREET, PROCEED AND TURN LEFT INTO R28, PROCEED TILL FOUR-WAY STOP (JHB-POTCH), TURN RIGHT INTO N12 WEST, PROCEED AND TURN RIGHT INTO R501, PROCEED UNTIL FOUR-WAY STOP, TURN RIGHT INTO ADNEW STREET, PROCEED OVER RAILWAY LINE INTO AGATE STREET, PROCEED ACROSS ANNAN ROAD, PROCEED INTO ONXY AVENUE, THEN TURN LEFT INTO CARLETONVILLE TAXI RANK, DROP OFF AND LOAD AND BACK THE SAME ROUTE
- 7.1.1.1 BEKKERSDAL MAIN TAXI RANK KHOMO-EA-HLABA (Origin), KLOOF MINE TAXI RANK (Destination) -GWRDMGWTS0536(1000141001GX00050384)FROM BEKKERSDAL MAIN RANK, LOAD, TURN LEFT INTO KHOMO-EA-HLABA STREET, PROCEED AND TURN LEFT INTO R28, TURN RIGHT INTO N12, THEN TURN LEFT INTO ROAD PASSING GLENHARVIE, THEN TURN LEFT INTO PRIVATE ROAD LEADING STRAIGHT TO KLOOF MINE TAXI RANK, DROP OFF AND LOAD AND RETURN BACK SAME ROUTE
- 7.1.1.2 BEKKERSDAL MAIN TAXI RANK KHOMO-EA-HLABA (Origin), LIBANON MINE TAXI RANK (Destination) -GPWRDMGWTS0534(1000141001GZ00050383)FROM BEKEKRSDAL MAIN RANK, LOAD, TURN LEFT INTO KHOMO-EA-HLABA STREET, PROCEED AND TURN LEFT INTO R28, TURN RIGHT INTO VANDERBIJL STREET, TURN LEFT AND PROCEED OVER RAILWAY LINE, TURN RIGHT INTO BRIDGES STREET, THEN PROCEED STRAIGHT TO LIBANON MINE TAXI RANK, DROP OFF AND LOAD RETURN USING SAME ROUTE BACK TO BEKKERSDAL
- 7.1.1.2 BEKKERSDAL MAIN TAXI RANK KHOMO-EA-HLABA (Origin), LEEUDOORN MINE TAXI RANK (Destination) -GPWRDMGWTS0533(1000141001GY00050382)FROM BEKKERSDAL MAIN RANK, LOAD, TURN LEFT INTO KHOMO-EA-HLABA STREET, PROCEED AND TURN LEFT INTO R28, THEN TURN RIGHT INTO N12, TURN LEFT INTO PRIVATE ROAD PASSING GLENHARVIE, THEN TURN RIGHT INTO LEEUDORN MINE TAXI RANK, DROP OFF AND LOAD. AND RETURN SAME ROUTE

- 7.1.1.2 WESTONARIA MAIN TAXI RANK (DAVIES STREET) (Origin), WESTERN AREAS MINE MAIN TAXI RANK (Destination) - GPWRDMGWTS0508(1000141001GV00050381)FROM WESTONARIA DAVIES STREET RANK, LOAD, PROCEED INTO PRESIDENT STREET, PROCEED INTO VAN RIEBECK STREET, PROCEED INTO NEPTUNUS STREET, THEN TURN RIGHT INTO R28, PROCEED AND TURN LEFT INTO N12, THEN TURN RIGHT INTO A PRIVATE ROAD LEADING STRAIGHT TO WESTERN AREAS MINE TAXI RANK, DROP OFF AND LOAD AND RETURN THE SAME ROUTE.
- 7.1.1.2 BEKKERSDAL MAIN TAXI RANK KHOMO-EA-HLABA (Origin), POORTJIE MAIN TAXI RANK (Destination) -GPWRDMGWTS0516(1000141001H000050380)FROM BEKKERSDAL MAIN RANK KHOMO-EA-HLABA STREET, LOAD, TURN LEFT INTO R28, PROCEED PAST SIMUNYE SETTLEMENT, PROCEED PASS FOUR WAY STOP, PROCEED ALONG R28 TO ENGEN GARAGE, DROP OFF AND PICK UP, THEN PROCEED STRAIGHT ALONG A ROAD LEADING TO VEREENIGING THEN TURN LEFT INTO A ROAD LEADING TO POORTJIE TAXI RANK, DROP OFF AND LOAD AND RETURN THE SAME ROUTE.
- 7.1.1.2 BEKKERSDAL MAIN TAXI RANK KHOMO-EA-HLABA (Origin), ELISBURG MINE TAXI RANK (Destination) -GPWRDMGWTS0518(1000141001GW00050379)FROM BEKKERSDAL MAIN RANK INTO KHOMO-EA-HLABA STREET, LOAD; PROCEED TO R28 ROAD, TURN LEFT INTO R28, THEN PROCEED STRAIGHT AND CROSS THE FOUR WAY STOP, DROP OFF AND PICK UP, THEN TURN RIGHT INTO A ROAD WHICH PASSES HILLSHAVEN, THEN TURN LEFT INTO A ROAD LEADING TOWARD THE MINE AND TURN LEFT INTO A PRIVATE MINE ROAD LEADING TO ELISBURG MINE RANK AND RETURN THE SAME ROUTE
- 7.1.1.2 BEKKERSDAL MAIN TAXI RANK KHOMO-EA-HLABA (Origin), KLOOF MINE TAXI RANK (Destination) -GPWRDMGWTS0519(1001H51001GX00050378)FROM BEKKERSDAL MAIN RANK INTO KHOMO-EA-HLABA STREET, LOAD, TURN LEFT INTO R28, PROCEED PAST SIMUNYE SETTLEMENT INTO FOURWAY STOP, THEN TURN RIGHT INTO N12, PROCEED TILL PROTEA, DROP OFF AND LOAD ALONG THE ROAD, PROCEED TILL LIBANON PRIVATE ROAD, DROP OFF AND PICK UP ALONG THE ROAD, PROCEED AND TURN LEFT INTO GLENHARVIE PRIVATE ROAD, PROCEED AND TURN LEFT INTO BARNSKLOOF DRIVE, DROP OFF AND PICK UP NEXT TO TOTAL GARAGE, PROCEED AND DROP OFF ALONG THE ROAD TILL STOP SIGN, THEN TURN LEFT INTO WATERSKLOOF STREET, PROCEED PASSING FOUR-WAY STOP, TURN RIGHT INTO BLOMSKLOOF STREET, DROP OFF AND PICK UP AT SPAR, PROCEED AND TURN RIGHT INTO DEVILLIERS KLOOF STREET, DROP OFF AND PICK UP TILL T-JUNCTION, TURN LEFT INTO PROTEA STREET, PROCEED AND DROP OFF/PICK UP TILL PINE STREET AND RETURN THE SAME ROUTE, TURN LEFT INTO GLENHARVIE/KLOOF PRIVATE ROAD, PROCEED PASS KLOOF MINE OFFICES, DROP OFF AND PICK UP ALONG THE ROAD, PROCEED TO THREE WAY STOP AND TURN LEFT INTO KLOOF MINE TAXI RANK, DROP OFF AND LOAD AND BACK THE SAME ROUTE.
- 7.1.1.2 BEKKERSDAL MAIN TAXI RANK KHOMO-EA-HLABA (Origin), POORTJIE MAIN TAXI RANK (Destination) -GWRDMGWTS0539(1001H51001H000050377)FROM BEKKERSDAL KHOMO-EA-HLABA TAXI RANK, LOAD, TURN LEFT INTO KHOMO-EA-HLABA STREET, PROCEED AND TURN LEFT INTO R28, PROCEED PASS FOURWAY STOP (JHB-POTCH), PROCEED ON R28 AND ENTER POORTJIE MAIN TAXI RANK, DROP OFF AND LOAD AND BACK USING SAME ROUTE TO BEKKERSDAL VIA WESTONARIA
- 7.1.1.2 BEKKERSDAL MAIN TAXI RANK KHOMO-EA-HLABA (Origin), LIBANON MINE TAXI RANK (Destination) -GPWRDMGWTS0513(1001H51001GZ00050376)FROM BEKEKRSDAL MAIN RANK, LOAD, TURN LEFT INTO KHOMO-EA-HLABA STREET, PROCEED TO R28 ROAD,TURN LEFT INTO R28, TURN RIGHT INTO VANDERBIJL STREET, TURN LEFT AND PROCEED OVER THE RAIL-WAY CROSSING,THEN TURN RIGHT AND LEFT THEN PROCEED STRAIGHT AND TURN RIGHT INTO BRIDGES STREET, PROCEED STRAIGHT TO LIBANON MINE TAXI RANK, DROP OFF AND LOAD RETURN USING SAME ROUTE BACK TO BEKKERSDAL
- 7.1.1.2 WESTONARIA MAIN TAXI RANK (DAVIES STREET) (Origin), VENTERSPOST AND TOWNSHIP PICK UP POINT NEXT TO POST OFFICE (Destination) - GPWRDMGWTS0520(1001GU1001H100050406)FROM WESTONARIA FORBES RANK, LOAD, TURN LEFT INTO FORBES STREET, THEN LEFT INTO CONDRINGTON STREET, THEN RIGHT OVER THE RAILWAY CROSSING, PROCEED AND TURN LEFT INTO VANDERBIJL STREET, PROCEED STRAIGHT TO VENTERPOST MINE, DROP OFF AND LOAD, THEN PROCEED TO VENTERPOST TOWNSHIP, DROP OFF AND LOAD. AND RETURN THE SAME ROUTE.
- 7.1.1.2 WESTONARIA MAIN TAXI RANK (DAVIES STREET) (Origin), RANDFONTEIN STATION MAIN TAXI RANK (Destination) - GPWRDMGWTS0526(1001GT1001G110050407)FROM FORBES STREET TAXI RANK, LOAD, PROCEED INTO FORBES STREET, PROCEED INTO BOTHA STREET, PROCEED UP TO EDWARDS STREET, TURN RIGHT INTO R28, PROCEED TO PEZVALLEY ROAD, DROP OFF, PROCEED TO SEGAETSHO ROAD DROP OFF, PROCEED TO NGQONYELA STREET, DROP OFF, PROCEED TO FOUR-WAY STOP, DROP OFF, PROCEED

TO MAIN REEF ROAD IN RANDFONTEIN, TURN LEFT INTO TWEEDE STREET, TURN RIGHT INTO VILLAGE STREET, DROP OFF, PROCEED TO SUTHERLAND STREET, TURN LEFT INTO RANDFONTEIN STATION TAXI RANK, DROP OFF AND LOAD AND RETURN THE SAME ROUTE.

- 7.1.1.3 BEKKERSDAL MAIN TAXI RANK KHOMO-EA-HLABA (Origin), LEEUDOORN MINE TAXI RANK (Destination) -GPWRDMGWTS0511(1001H51001GY00051613)FROM BEKKERSDAL MAIN TAXI RANK, LOAD, TURN RIGHT INTO KHOMO-EA-HLABA STREET, PROCEED TO R28 ROAD, TURN LEFT INTO R28, THEN TURN RIGHT INTO N12, LEADING TO POTCHEFSTROOM, THEN TURN LEFT INTO A PRIVATE ROAD, DROP OFF AND LOAD, PROCEED PASS GLENHARVIE, THEN TURN RIGHT INTO A PRIVATE ROAD LEADING TO LEEUDORN MINE TAXI RANK DROP OFF AND LOAD AND RETURN THE SAME ROUTE.
- 7.1.1.3 WESTONARIA MAIN TAXI RANK (DAVIES STREET) (Origin), LIBANON MINE TAXI RANK (Destination) -GPWRDMGWTS0514(1000VO1001GZ00051614)FROM WESTONARIA DAVIES STREET TAXI RANK, LOAD, TURN LEFT INTO PRESIDENT STYN STREET, TURN RIGHT INTO BOTHA STREET WHICH JOINS BRIDGES STREET, THEN PROCEED STRAIGHT TO LIBANON MINE TAXI RANK. DROP OFF AND LOAD. AND RETURN THE SAME ROUTE
- 7.1.1.3 WESTONARIA MAIN TAXI RANK (DAVIES STREET) (Origin), CARLETONVILLE MAIN TAXI RANK (Destination) -GPWRDMGWTS0528(1000VO10000M10051617)FROM DAVIES STREET TAXI RANK, LOAD, PROCEED INTO ALLEN STREET, TURN RIGHT INTO BOTHA STREET, TURN LEFT INTO LIBANON GOLD MINE PRIVATE ROAD, THEN TURN RIGHT INTO N12 (JOHANNESBURG-POTCHEFSTROOM ROAD), THEN TURN RIGHT INTO R501, PROCEED PASS COROBRICK, DROP OFF, PROCEED TO EAST-DRIEFONTEIN ROAD, DROP OFF, PROCEED TO WEST-DRIEFONTEIN ROAD, DROP OFF, PROCEED TO FOUR WAY STOP, TURN INTO AGNEW STREET, PROCEED OVER RAILWAY LINE INTO AGATE STREET,PROCEED PASS ANNAN ROAD, THEN TURN INTO ONYX AVENUE, THEN TURN LEFT INTO CARLETONVILLE TAXI RANK, DROP OFF AND LOAD. AND BACK SAME ROUTE.
- 7.1.1.3 WESTONARIA MAIN TAXI RANK (FORGES STREET) (Origin), RANDFONTEIN STATION MAIN TAXI RANK (Destination) - GPWRDMGWTS0501(1001GT1001G110050397)FROM WESTONARIA FORBES STREET MAIN TAXI RANK, LOAD, PROCEED INTO FORBES STREET, PROCEED INTO BOTHA STREET, PROCEED TO EDWARD STREET, PROCEED INTO R28, DROP-OFF AND LOAD NEXT TO SEGAETSHO ROAD, PROCEED TO NGQONYELA STREET, DROP -OFF AND PICK UP, PROCEED TO FOUR WAYS STOP, DROP OFF, PROCEED TO RANDFONTEIN MAIN REEF ROAD AND THEN TURN LEFT INTO TWEEDE STREET, TURN RIGHT INTO VILLAGE STREET, DROP OFF, PROCEED TO SUTHERLAND STREET, TURN RIGHT INTO RANDFONTEIN STATION MAIN TAXI RANK, DROP OFF AND LOAD. RETURN THE SAME ROUTE
- 7.1.1.3 BEKKERSDAL MAIN TAXI RANK KHOMO-EA-HLABA (Origin), MACHAENENG TAXI RANK (Destination) -GPWRDMGWTS0547(1000141001H800050395)FROM BEKKERSDAL TAXI RANK, LOAD, TURN LEFT INTO KHOMO-EA-HLABA STREET, PROCEED AND TURN LEFT INTO R28 TO VEREENIGING, PROCEED AND PASS THE JHB-POTCH FOUR-WAY STOP. PROCEED ON R28 AND TURN LEFT INTO GOLDEN HIGHWAY, AND TURN RIGHT INTO EVATON. COLLECT HAWKERS FROM THE FOLLOWING ADDRESS – 293 AVENDAL RD, 276 BATES ROAD, 293 WEST ROAD, 380 AVONDAL ROAD, 277 AVONDAL RD BACK THE SAME ROUTE

GOODWOOD

Address to which representations must be submitted: The Secretary, Local Road Transportation Board, Private Bag X8, Goodwood, 7460, and the respective applicant.

Adres waarheen vertoë gerig moet word: Die Sekretaris, Plaaslike Padvervoerraad, Privaat Sak X8, Goodwood, 7460, en die betrokke applikant.

Full particulars in respect of each application are open to inspection at the Local Road Transportation Board's Office, 5 Magnolia, Valencia Park, 1201.

Volle besonderhede ten opsigte van elke aansoek lê ter insae by die Plaaslike Padvervoerraad se Kantoor, Magnolia 5, Valencia Park, 1201.

FROM/VAN: 2015/07/10	TO/TOT: 2015/07/10
FROM/VAN: 2015/07/10	TO/TOT: 2015/07/10

OP.8304684. (2) MLONYENI SIPHO S ID No 5212065204089. (3) District: WYNBERG. Postal address: A 251 B, SITE C, KHAYELITSHA, 7784 c/o CODETA -KHAYELITSHA CODETA KUWAIT RANK; SOLOMON, TSHUKU AVE; TRUST FUND OFFICE, SITE C; KHAYELITSHA, 7784. (4) Amendment of Route, Permit No. 1808302/0 from MLONYENI SIPHO S (15 x passengers, district: WYNBERG). (5) 1 x 15 passengers. (6) The conveyance of taxi passengers. (7) Authority:

Permit No. 1808302/0 977 Khayelitsha - Gatesville

From taxi rank at Site C Khayelitsha, right into Hoza Street, left into Lansdowne Ext, left into Mew Way, left onto N2, left into Vanguard Drive, right into Klipfontein Road, left into Old Klipfontein Road, left into taxi rank at Gatesville and return along the same route. 979 Khayelitsha - Athlone

From taxi rank at Site C Khayelitsha, right into Hoza Street, left into Lansdowne Ext, left into Mew Way, left onto N2, left into Vanguard Drive, right into Klipfontein Road, left into Old Klipfontein Road, left into taxi rank at Gatesville and return along the same route. E81 Kuwait - Macassar

From taxi rank in Site C Kuwait, right into Solomon Tshuku Street, left into Lansdowne Road, right into Mew Way, left into Pama Road, left into Bonga Drive (M45), into Sulani Drive, into Nyathi Ave, into Lansdowne Road, right into Fukutha Road, into Cekecha Road to Macassar and return along the same route.

E79 Kuwait - Harare

From taxi rank in Site C Kuwait, left into Solomon Tshuku Street, left into Maphongwana Ave, right into Lansdowne Road, into Luzuko and Driftsand, into Old Faure Road, back into Lansdowne Road, right into Mew Way, left into Pama Road, right into Kusana Road, right into Makabeni Road, left into Spine Road, left into Ntlazane Road, right into Steve Biko Road, left into Bukwayo Road, right into Ncumo Road, right into Funza Street, into Kuyasa, into Walter Sisulu Road, into Makaya Oscar Mpetha, into Tambo Road, into Batandwa Ndondo Road to Harare and return along the same route. E80 Kuwait - Makaza

From taxi rank in Site C Kuwait, right into Solomon Tshuku Street, left into Lansdowne Road, right into Mew Way, left into Pama Road, left into Bonga Drive (M45), into Sulani Drive, into Nyathi Ave, into Lansdowne Road, right into Fukutha Road, into Cekecha Road to Macassar and return along the same route.

Amendment of route

S17 Khayelitsha - Mowbray via Woodstock

From Khayelitsha Minibus Taxi Rank (Site C) situated off Solomon Tshuku Avenue left into Idada Avenue, left into Lansdowne Road, left into Mew Way then left onto the Mew Way Off - Ramp onto N2 proceed along the N2 left at Off - Ramp onto Raapenberg Road, right into Klipfontein Road, straight over Liesbeeck Parkway into Durban Road, which becomes St. Peters Road, right into the Main Road, proceed along the Main Road (drop offs only) which becomes Victoria Road, left into Searle Street, left onto the N2 (Eastern Boulevard) left into Browning Road, right into Main Road, proceed along the Main Road, left into Station Road to Mowbray Station Public Transport Interchange. Forward journey: on the forward journey from Khayelitsha Minibus Taxi Rank, that no passengers from Browning Road to Mowbray Station Public Transport Interchange be picked up.

S19 Khayelitsha - Mowbray via Woodstock

From Khayelitsha Minibus Taxi Rank (Site C) situated off Solomon Tshuku Avenue right into Idada Avenue, left into Lansdowne Road, left into Mew Way then left onto the Mew Way Off - Ramp onto N2 proceed along the N2 left at Off - Ramp onto Raapenberg Road, right into Klipfontein Road, straight over Liesbeeck Parkway into Durban Road, which becomes St. Peters Road, right into the Main Road, proceed along the Main Road (drop offs only) which becomes Victoria Road, left into Searle Street, left onto the N2 (Eastern Boulevard) proceed along the N2 left onto Mew Way Off - Ramp right into Mew Way, right into Lansdowne Road, right into Idada Avenue, left into Solomon Tshuku Avenue to Khayelitsha Minibus Taxi Rank (site c).

E98 Khayelitsha - Umtata

From the taxi rank at the Trek Garage in Lansdowne Road Khayelitsha, left into Mew Way, left onto R300, onto N1, along N1 to Beaufort West, into Donkin Street, right into Voortrekker Street, into R61, along R61 to Aberdeen, left onto R57 to Graaff Reinet, then along the R61 to Queenstown, right into Robertson Road, right into Calderwood Street to taxi rank in Calderwood Street Queenstown, into R61 to taxi rank in Umtata and return along the same route.

E97 Khayelitsha - Mdantsane

From taxi rank at the trek garage in Khayelitsha, into Lansdowne Road, left into Mew Way, right onto N2, along N2 to Port Elizabeth, into R72, along R72 to taxi rank in Mdantsane and return along the same route subject to the condition that on the forward journey no passengers are picked -up after leaving Khayelitsha and on the return journey no passengers are dropped-off before reaching Khayelitsha. E99 Khayelitsha - Mdantsane

From the Trek Garage in Lansdowne Road Khayelitsha, left into Mew Way, left onto N2, left onto R300, onto N1, along N1 to Beaufort West, right into R61, along R61 towards Graaff Reinette, turn right to Port Elizabeth, through Jansenville, Somerset East, Adelaide, Fort Beaufort, Madala, Alice, King Williams Town to Mdantsane and return along the same route subject to the condition that on the forward journey no passengers are picked -up after leaving Khayelitsha and on the return journey no passengers are dropped-off before reaching Khayelitsha. M51 Khayelitsha - Matatiele

From taxi rank at the Trek Garage in Lansdowne Road Khayelitsha, left into Mew-Way, left onto R300, onto N1 along N1 to Beaufort West, into Donkin Street, right into Voortrekker Street, into R61 to Aberdeen, left onto R57 to Graaf Reinet, left onto N10 to Middelburg, left onto R58 to Steynsburg, Molteno, Dordrecht, Elliot, Indwe, Maclaer, Mount Fletcher straight to Matatiele and return the same route.

E20 Khayelitsha - Tsolo

From taxi rank at the Trek Garage Khayelitsha, into Lansdowne Road, left into Mew Way, left onto N2, along N2, left onto R300 towards N1, onto N1,

along N1 to Richmond, right onto R398, along R398 to Middelburg, onto R56, along R56 to Indwe, right onto R396, along R396 to taxi rank at Tsolo and return along the same route. F61 Khayelitsha - Telle Bridge

From taxi rank at Trek Garage in Lansdowne Road Khayelitsha, left into Mew Way, left onto N2, along N2 to R300, onto R300 to N1, onto N1 to Colesberg, right onto R58 to Lady Grey, right onto R393 to Sterkspruit onto Palmiet at Telle Bridge and return along the same route. L80 Khayelitsha - Willowvale

From taxi rank at the Trek Garage in Lansdowne Road Khayelitsha, left into Mew Way, left onto R300, onto N1 along N1 to Beaufort West, into Donkin Street, right into Voortrekker Street, into R61, along R61 to Aberdeen, left onto R57 to Graaff Reinet, then along the R61 to Queenstown, Cofimvaba, Tsomo, Ngqamakhwe, Butterworth, Idutywa straight to Willowvale and return.

C38 Khayelitsha - Queenstown

From the taxi rank at the Trek Garage in Lansdowne Road Khayelitsha, left into Mew Way, left onto R300, onto N1, along N1 to Beaufort West, into Donkin Street, right into Voortrekker Street, into R61, along R61 to Aberdeen, left onto R57 to Graaff Reinet, then along the R61 to Queenstown, right into Robertson Road, right into Calderwood Street to taxi rank in Calderwood Street Queenstown and return along the same route.

M39 Khayelitsha - East London

From Khayelitsha via Somerset West, Swellendam, Riversdale, George, Knysna, Humansdorp, Port Elizabeth, Grahamstown, Peddie, King William's Town to East London and return subject to the condition that no persons may be picked up on the forward journey after leaving Khayelitsha and on the return journey no persons to be picked up after leaving East London and not set down before reaching Khayelitsha. F55 Khayelitsha - King Williamstown

From taxi rank at the Trek Garage in Khayelitsha, into Lansdowne Road, left into Mew Way, right onto N2, along N2 to King Williamstown and return along the same route. L79 Khayelitsha - Lady Frere

From taxi rank at the Trek Garage in Lansdowne Road Khayelitsha, left into Mew Way, left onto R300, onto N1 along N1 to Beaufort West into Donkin Street, right into Voortrekker Street, into R61, along R61 to Aberdeen, left onto R57 to Graaf Reinet, then along the R61 to Queenstown, straight to Lady Frere and return the same route. E09 Khayelitsha - East London

From taxi rank at the Trek Garage in Khayelitsha, into Lansdowne Road, left into Mew Way, right onto N2, along N2 to King Williams Town, along N2 to the Amalinda off-ramp in East London, proceed along the off-ramp to the stop street, turn right into Voortrekker Road and proceed along Voortrekker Road which becomes Amalinda Main Road to the Frere Hospital, turn right into Lennox Road and proceed to the 4 way stop at the Oriental Plaza, proceed along Milner Road to the stop street, turn right into St. John's Road to the robot, then turn left into North West Express Way, proceed along North West Express Way which becomes Buffalo Street, turn into East London taxi city rank and return. 060 Khayelitsha - Mdantsane ------From Khayelitsha left into Mew Way, left onto R300, right onto N1 along N1 to Beaufort West right onto R61 to Aberdeen, right onto R63 to Keiskammahoek, proceed along R352 to Tandala, left onto N2 to King Williams Town, right into Wellington Street to taxi rank in King Williams Town, Mdantsane and return the same route. 061 Khayelitsha - Mdantsane ------From Khayelitsha left into Mew Way, right onto N2, past Somerset West, Grabouw, Caledon, Swellendam, Riversdale, George, Knysna, Humansdorp, Port Elizabeth, Grahamstown to Fish River near Peddie and Ray to King Williams Town Mdantsane and return the same route. OP.8308986. (2) GOSSMANN RAYNER PAUL RP ID No 6704255183080. (3) District: WYNBERG. Postal address: 3 PRINCE WILLIAM STREET, SOUTHFIELD, 7800. (4) NEW APPLICATION. (5) 1 x 4 passengers. (6) The conveyance of other. (7) Authority: Tourist Service _____ From pick up points situated within a radius of 300 kilometres from place of business which is situated at 3 Pine William Street , South Field to points within the Western Cape and return OP.8311615. (2) JACOBS JOHN EDWARD JE ID No 7408275021085. (3) District: CAPE TOWN. Postal address: 50 MILLER ROAD, CLAREMONT, CAPE TOWN, 7708. (4) NEW APPLICATION. (5) 1 x 6 passengers. (6) The conveyance of other. (7) Authority: Charter service From pick-up points situated within a radius of 60 kilometres from place of business situated at 50 Miller Road, Claremont to points within the Republic of South Africa and return. OP.8311616. (2) JACOBS JOHN EDWARD JE ID No 7408275021085. (3) District: CAPE TOWN. Postal address: 50 MILLER ROAD, CLAREMONT, CAPE TOWN, 7708. (4) NEW APPLICATION. (5) 1 x 6 passengers. (6) The conveyance of other. (7) Authority: Charter service _____ From pick-up points situated within a radius of 60 kilometres from place of business situated at 50 Miller Road, Claremont to points within the Republic of South Africa and return. OP.8312089. (2) KARITAS SCHOOL ID No 0134324663. (3) District: VREDENBURG. Postal address: 20 HOSPITAL STREET, VREDENBURG, VREDENBURG, 7380. (4) NEW APPLICATION. (5) 1 x 32 passengers. (6) The conveyance of other. (7) Authority: Scholar service _____ The conveyance of scholars from their residences situated in Laingsville, St Helena Bay, Velddrif, Vredenburg. Saldhana, Langebaan, Langebaanweg and Jacobs Bay to Karitas Special School in Vredenburg and return as per timetable Timetable _____ Pick-up : 06h30 Drop-off: 14h00

OP.8312090. (2) KARITAS SCHOOL ID No 0134324663. (3) District: VREDENBURG. Postal address: 20 HOSPITAL STREET, VREDENBURG, VREDENBURG, 7380. (4) NEW APPLICATION. (5) 1 x 32 passengers. (6) The conveyance of other. (7) Authority: Scholar service _____ See reference number :8312089 for detailed route. OP.8312091. (2) KARITAS SCHOOL ID No 0134324663. (3) District: VREDENBURG. Postal address: 20 HOSPITAL STREET, VREDENBURG, VREDENBURG, 7380. (4) NEW APPLICATION. (5) 1 x 14 passengers. (6) The conveyance of other. (7) Authority: Scholar service -----See reference number :8312089 for detailed route OP.8312092. (2) KARITAS SCHOOL ID No 0134324663. (3) District: VREDENBURG. Postal address: 20 HOSPITAL STREET, VREDENBURG, VREDENBURG, 7380. (4) NEW APPLICATION. (5) 1 x 15 passengers. (6) The conveyance of other. (7) Authority: Scholar service _____ See reference number :8312089 for detailed route OP.8312093. (2) KARITAS SCHOOL ID No 0134324663. (3) District: VREDENBURG. Postal address: 20 HOSPITAL STREET, VREDENBURG, VREDENBURG, 7380. (4) NEW APPLICATION. (5) 1 x 15 passengers. (6) The conveyance of other. (7) Authority: Scholar service See reference number :8312089 for detailed route OP.8312186. (2) Nellodias transport ID No 201007132023. (3) District: CLANWILLIAM. Postal address: 9 Watsonia Street, Clanwilliam, Clanwilliam, 8135. (4) NEW APPLICATION. (5) 1 x 15 passengers. (6) The conveyance of other. (7) Authority: Charter From pick up points within a radius of 50 kilometres from place of business situated at No 9 Watsnia Street, Clanwilliam to points within the Republic of South Africa and return. Minibus Taxi Service ------S4 Clanwilliam - Klawervlei From taxi rank at Mark Plein, Visser Street, Clanwilliam, along the Main Road, left into R364 into N7 to Bokwater, Driehoekm kransvlei, Nooitgedacht, Aggenbagskraal, Holfontein, Sandfontein, De Kleine Schuur, Klawervlei and return along the same route. S5 Clanwilliam - Nardouwsberg From taxi rank at Mark Plein in Visser Street, along Main Road , right into R364, left into R363 to Farms , Grootpatrysvlei, Patrysvlei, Uwe Vlei, Warmhoekm Die Arend, Wes-Valen, Kleinvlei, Steenrug, Arcadia,

Radyn, Nadrouwsberg and return along the same route.

S6 Clanwilliam - Hopland _____ From taxi rank in Visser Street, right into Ou Kaapse Way , left into Bloekom Avenue Residential Area, to Hopland Clanwilliam and return along the same route. S7 Clanwilliam - Wupperthal -----From taxi rank at Mark Plein in Visser Street, along Main Road , right into R364 to farms at Pakhuis, Vleiplaas, Travelers Rest, Wupperthal and return along the same route. S8 Clanwilliam - Langberg Punt ------From taxi rank at mark Plein into Visser Street along Main Road , left into R364 to Farms, Ysterfontein, Seekoeivlei, De Berg, Kookfontein, Groenkol, Langerberg Punt and return along the same route. S9 Clanwilliam - Welverdiend _____ From taxi rank at mark Plein in Visser Street, along Main Road , left into R364, into N7 to Farms, Baksberg, Tierkloof, Zandrug and Welvwerdiend, Clanwilliam and return along the same route. OP.8312223. (2) LE Vervoer J ID No 5512015110082. (3) District: PIKETBERG. Postal address: 7 Kappertjie Straat, Piketberg, Piketberg, 7320. (4) NEW APPLICATION. (5) 1 x 4 passengers. (6) The conveyance of other. (7) Authority: Sedan taxi service _____ Transporting of passengers within a radius of 10 kilometres from place of business situated at 7 Kappertjie Street, Piketberg. OP.8312299. (2) NOGEMANI KHAYALETHU SAM KS ID No 6702285860081. (3) District: VREDENBURG. Postal address: 3392 TONTELBLOMSTRAAT, LAINGVILLE, ST HELENA BAY, 7390. (4) Additional Authority, Permit No. 1842259/0 from NOGEMANI KHAYALETHU SAM KS (15 x passengers, district: VREDENBURG). (5) 1 x 15 passengers. (6) The conveyance of taxi passengers. (7) Authority: Permit No. 1842259/0 925 Vredenburg - Malmesbury ------J41 Vredenburg - Engcobo ------J42 Vredenburg - Mount Fletcher T64 Laingville - Mossgas ------L44 Laingville - Willowvale Additional Authroity _____ Minibus Taxi Service -----792 Laingville - Stompneus Bay _____ From Main Street Laingville left into St Helena Road cross West Point cross Steenberg's Cove to Sandy Point, Mid- West, Verby Columbine to Stopneus Bay and return along the same route. F84 Laingville - Langebaan ------

From Main Street Lainqville left into MR533 right into TR21/3 to Vredenburg into MR238 left into TR85/1 right into MN0045 pass Saldanha Steel right into MN0536 to Club Mykonos into at parking area at Langebaan and return along the same route. 079 Vredenburg - Port Elizabeth -----From Vredenburg proceed to Langebaan Road Vredenburg, Hopefield, Malmesbury, Paarl, Swellendam, Rivierseonderend, Albertina, Mossel Bay, George, Knysna, Plettenberg Bay, Humansdorp, Port Elizabeth and return Along the same route. 791 Laingville - Vredenburg From Main Street Lainqville left into St Helena Road right at Velddrif Crossing onto Velddrif Road to Vredenburg right into Hill Street left into Mark Street to taxi rank in Mark Street Vredenburg and return along the same route. OP.8312317. (2) NOBLE JAMES J ID No 6808225304088. (3) District: SWELLENDAM. Postal address: P O Box 310, LOUISIANA, BONNIEVALE, 6730. (4) NEW APPLICATION. (5) 1 x 23 passengers. (6) The conveyance of other. (7) Authority: Charter Service _____ From pick up points within a 35 kilometre radius from place of business situated at 12 Panorama street, Louisiana, Bonnievale to points within the Republic of South Africa and return. OP.8312318. (2) NOBLE JAMES J ID No 6808225304088. (3) District: CAPE TOWN. Postal address: P O Box 310, LOUISIANA, BONNIEVALE, 6730. (4) Additional Authority, Permit No. 1836870/0 from NOBLE JAMES J (37 $\rm x$ passengers, district: CAPE TOWN). (5) 1 x 37 passengers. (6) The conveyance of other. (7) Authority: Permit No. 1836870/0 Scholar Service _____ Additional Authority ------Charter Service _____ From pick up points situated within a 35 kilometre radius from place of business situated at 12 Panorama Street, Louisiana, Bonnievale to points within the Republic of South Africa and return along the same route. OP.8312323. (2) BUSHULA SHWALAKE S ID No 5506145796083. (3) District: BELLVILLE. Postal address: 14929 VALENCIA STREET, BLOEKOMBOS, KRAAIFONTEIN, 7570 C/O MR P MLOTYWA P O BOX 12, MAIN ROAD, MFULENI, 7100. (4) NEW APPLICATION. (5) 1 x 15 passengers. (6) The conveyance of taxi passengers. (7) Authority: Minibus Taxi Service 172 Bloekombos - Wallacedene - Bellville _____ From taxi rank in Bloekombos in Old Paarl Road, right into Voortrekker Road, right into Station Street, left into 12th Ave till the station, left into Mark Street till 9th Ave, left into Kerk Street, right into Voortrekker Road, left into Botfontein Road, left into Boesak Street,

right into Laboheme Road, right into Botfontein Road, into Van Riebeeck Road, Brighton Road, Langberg Road tillDurbanville, left into Wellington till Nuwe Street, Durbanville return with Wellington, right with

Langeberg Road, Brighton Road, van Riebeeck Road, right into Van der Merwe Street, left into Petunia Street, right with Aanblom Street, left into Van der Merwe Street, right into Rembrandt Street, left into Milton Road, right into Milner Street, right into Graaf Street, right into Van der Merwe straight into Frans Conradie Ave, left into Okavango, right with Old Paarl Road, Bellville, right Voortrekker Road, left into Modderdam Road, right into Belrail Road till taxi rank in Bellville railway station and return along the same route. G14 Bloekombos - Durbanville _____ From Taxi rank in Old Paarl Road Bloekombos, into Old Paarl Road, along Old Paarl Road, right into Van Riebeeck Road, right onto N1, along N1, left at Joostenberg Vlakte turn-off, into Klipheuwel Road, into Fisantekraal Farm, left into Lichtenberg Road, left into Klipheuwel Road, along Klipheuwel Road which becomes Wellington Road, right into New street Durbanville to Taxi rank at Durbanville and return along the same route. G13 Bloekombos - Kraaifontein Station Kraaifontein From Taxi rank in Old Paarl Road Bloekombos, into Old Paarl Road, into Voortrekker Road, right into Station Road Kraaifontein , along Station Road to Kraaifontein Railway Station Kraaifontein and return along the same route. 466 Bloekombos - Wallacedene _____ From taxi rank in Old Paarl Road Bloekombos, into Voortrekker Road, right into Station Road Kraaifontein, back into Station Road, right into Old Paarl Road, left into Botfontein Road, left into Laboheme Road to taxi rank in Boesak Street Wallacedene and return along the same route. 467 Bloekombos - Bellville ------From taxi rank in Old Paarl Road Bloekombos, along Old Paarl Road, right into Voortrekker Road, left into Bellrail Street to taxi terminus Bellville and return as follows: into Bellrail Street, right into Voortrekker Road, left into Old Paarl Road, into Brackenfell Hypermarket, back into Old Paarl Road, right into Northpine Drive, left into Eastwood Drive, right into Howard Drive, right into Central Drive, left into Northpine Drive, into Buiten Crescent, right into Laboheme Street to taxi in Boesak Street Wallacedene, right into Botfontein Road, right into Old Paarl Road to taxi rank in Bloekombos. 468 Bloekombos - Durbanville _____ From taxi rank in Old Paarl Road Bloekombos, along Old Paarl Road, into Voortrekker Road, right into Van Riebeeck Road, into Brighton Road, into Langeberg Road, left into Wellington Road to taxi rank in Nuwe Street Durbanville and return along the same route subject to the condition that passengers are only dropped-off in Durbanville and not picked-up. OP.8312330. (2) Jet Touring Pty Ltd ID No 201305212207. (3) District: GANYESA. Postal address: 8 Egret Street, Rugby, Cape Town, 7405. (4) NEW APPLICATION. (5) 1 x 12 passengers. (6) The conveyance of other. (7) Authority: Charter Service _____ From pick up points situated within a radius of 50 kilometres from place of business which is situated at 8 Egret street, Rugby, to points within the Western Cape and return along the same route.

No. 38964 431

OP.8312341. (2) NQWENISO DANIEL SEBENZILE DS ID No 7011015293087. (3) District: KUILSRIVIER. Postal address: 32 LUYOLO SINGLE, HAPPY VALLEY, BLACKHEATH, 7580. (4) NEW APPLICATION. (5) 1 x 15 passengers. (6) The conveyance of taxi passengers. (7) Authority: Minibus Taxi Service ------K65 Happyvalley Blackheath - Bellville ------From taxi rank in Allen Boesak Road Happy Valley Blackheath, turn left into Wimbeldon Road, turn left into Range Road, turn left into Stellenbosch Arterial, turn right into R300, turn left into Strand Road which becomes Voortrekker Road, turn left into Bellrail Road in Stikland, along Bellrail Road over Modderdam Road into Bellville Taxi Rank and return along the same. D45 Happy Valley Blackheath - Kuilsriver _____ From Taxi Rank in Happy Valley Blackheath, left into Wimbledon Road, right into School Street, left into Range Road, right into Stellenbosch Arterial, left into Van Riebeeck Road, left into Carinus Street to Taxi Rank in Kuilsriver and return along the same route. OP.8312345. (2) Mqolo Gwenyela G ID No 5205155738081. (3) District: VREDENBURG. Postal address: George Kerridge 10417, Louwville, Vredenburg, 7385. (4) NEW APPLICATION. (5) 1 x 16 passengers. (6) The conveyance of taxi passengers. (7) Authority: Minibus Taxi Service _____ 925 Vredenburg - Malmesbury From taxi rank at Jacob Sadie Street Vredenburg left into Stephen Street left into Saldanha Road right into Main Road till R45 to Hopefield further up on R45 till N7 intersection onto N7 till Malmesbury and return along the same route. 078 Vredenburg - Mossgass _____ From Community Hall at Louwville right into Moclond Street right into Suikerbos Avenue left into Anemone Street right onto R45 proceed to Spoornet head office proceed to Portnet head office right to Duferco proceed to Mossgass Project and return along the same route. 849 Vredenburg - Langebaan ------From taxi rank at Jacob Sadie Street Vredenburg left into Stephen Street left into Salndanha Road right into Main Street till R45 right to Spoornet Head Office left into R27 right into Langebaan right into Main road Langebaan and return along the same route. U34 Vredenburg - Willowvale _____ From taxi rank in Vredenburg proceed to Langebaan, Hopefield, Riebeeck -West on the N1 to Worcester, Touwsriver, Laingsburg, Leeu Gamka, Beaufort West, Aberdeen, Graaf Reinet, Cradock, Tarkastad, Engcobo, Comfimvaba, Tsomo, Butterworth, Idutywa to Willowvale and return along the same route. J41 Vredenburg - Engcobo _____

From taxi rank at Vredenburg in Stephen Street right into Mark Street into Main Street till the R27 crossing cross R27 to Langebaan Road cross Hopefiled to Moorreesburg, Riebeeck West, Tulbagh, Ceres, Laingsburg, Leeu Gamka, Aberdeen, Graaff-Reinet, Cradock, Tarkastad, Queenstown, Cofimvaba to Engcobo to taxi and return along the same route. J42 Vredenburg - Mount Fletcher

From the taxi rank in Vredenburg into Stephan Street right into Mark Street to the Main Road proceed to the R27 intersection cross the R27 intersection proceed to Langebaan Road pass Hopefield to Moorreesburg, Riebeeck West, Tulbagh, Ceres, Laingsburg, leeu-Gamka, Aberdeen, Graaf-Reinett, Middleburg, Steynsburg, Molteno, Dordrecht, Inwe, Elliotsdale, Ugie, Maclear proceed to Mount Fletcher taxi rank and return. 079 Vredenburg - Port Elizabeth

From Vredenburg proceed to Langebaan Road Vredenburg, Hopefield, Malmesbury, Paarl, Swellendam, Rivierseonderend, Albertina, Mossel Bay, George, Knysna, Plettenberg Bay, Humansdorp, Port Elizabeth and return along the same route.

OP.8312369. (2) CAROLUS TREVOR T ID No 6405125145081. (3) District: KUILSRIVIER. Postal address: 7 MONTAGUE AVENUE, VOORBRUG, DELFT, 7100. (4) NEW APPLICATION. (5) 1 x 15 passengers. (6) The conveyance of taxi passengers. (7) Authority: Minibus Taxi Service

E94 Delft South - Parow

From bus terminus in Mozart Road Delft, left into Mango Drive, right into Delft Main Road, right into voorbrug Avenue, right into Delft Main Road, over Stellenbosch Arterial Road, into Belhar Drive, left into Bloemendal Road, left into Batavia Street, right into De Mist Avenue, right into Anreith Avenue, right into Alabama Avenue, left into Batavia Road, left into Heerengracht Avenue, left into Belhar Drive, left into Chestnut Way, over Erica Road, into Akkerboom Road, into Modderdam Road, into De La Rey Road, right into Sanlam Centre Parow, left into de la rey road, right into mark street, right into connaught road to Parow railway station Parow and return along the same route.

E95 Delft South - Parow

From bus terminus in Mozart Road Delft, left into Mango Drive, right into Delft Main Road, right into Voorbrug Avenue, right into Delft Main Road, left into Stellenbosch Arterial Road, into Erica Road, into Akkerboom Road, across Modderdam Road, into De La Rey Road, along De La Rey Road, right into Sanlam Centre, left into De La Rey Road, right into Mark Street, right into Connaught Road to Parow railway station Parow and return along the same route.

From Leiden (Delft) minibus taxi on the corner of Leiden Avenue and Barka Street, proceed along Leiden Avenue, right into Kuils Road, left into Orange Road, right into Hindle Road, straight over Symphony way into Blikkies Dorp 1st entrance, right into Symphony Way, right into Blikkies Dorp 2nd entrance proceed straight over Symphony Way into Baartman, turn around in the circle in Sandalhout Street, left into Sarah Baartman, right into Symphony Way, left into Stellenbosch Arterial, right into Erica Drive, left into Akkerboom Avenue, proceed straight over Modderdam Road into De La Rey Road, right into Parow Centre (Sanlam Centre) parow, left into De La Re Rey Road, right into Market Street, right into Connaught Road to Parow Station transport interchange (southern side). From Parow Station transport interchange (southern side) on the corner of Connaught and De Kock Street, right into Connaught Road, left into Market Street, right into De La Rey Street, proceed straight over Modderdam Road into Akkerboom Avenue, right into Erica Drive, left into Stellenbosch Arterial, right into Symphony Way, left Elands Road, right into Abate Street, left into Leiden Avenue to Leiden minibus taxi rank and return along the same route.

S60 Delft - Parow via Blikkies Dorp

From Surburban Bliss (Delft) MinibusTaxi on the corner of Delft Main Road and Tamarisk Court, rifgt into Delft Main Road, right into Symphony Way, left into Stellenbosch Arterial, right into Erica Drive, left into Akkerboom avenue, proceed straight over Modderdam Road into De La Rey Road, right into Parow Centre (Sanlam Centre) Parow, left into De La Rey Road, right into Market Street, right into Connaught Road Station Transport Interchange (Southern Side). From Parow Station Transport Interchange(Southern Side) on the corner of Connaught and De Kock Street, right into Connaught Road, left into Market Street, right into De La Rey Street, proceed straight over Modderdam Road into Akkerboom avenue, right into Erica Drive, left into Stellenbosch Arterial, right into Symphony Way, left into Delft Main Road to Surburban Bliss Minibus Taxi Rank and return along the same route.

OP.8312375. (2) MEMKE MAYANI ELLIOT ME ID No 6807135629089. (3) District: KUILSRIVIER. Postal address: P872 SITE B, MACASSAR, KHAYELITSHA, 7784. (4) NEW APPLICATION. (5) 1 x 15 passengers. (6) The conveyance of taxi passengers. (7) Authority: Minibus Taxi Service

S59 Delft - Parow via Blikkies Dorp S60 Delft - Parow via Blikkies Dorp

See reference number: 8312373 for detailed route.

See reference number: 8312373 for detailed route.

OP.8312382. (2) MAKADE SINGEPI ALFRED SA ID No 6103205305085. (3) District: KUILSRIVIER. Postal address: 76 ANREITH STREET, EXT 13, BELHAR, 7493. (4) NEW APPLICATION. (5) 1 x 16 passengers. (6) The conveyance of taxi passengers. (7) Authority: Minibus Taxi Service ------S59 Delft - Parow via Blikkies Dorp S60 Delft - Parow via Blikkies Dorp ------See reference number: 8312373 for detailed route. OP.8312384. (2) KUBE ANGELO DANIEL AD ID No 7711055110089. (3) District: KUILSRIVIER. Postal address: 13 GEORGIA CRESCENT, COLORADO PARK, MITCHELLS PLAIN, 7785. (4) NEW APPLICATION. (5) 1 x 13 passengers. (6) The conveyance of taxi passengers. (7) Authority: Minibus Taxi Service S59 Delft - Parow via Blikkies Dorp S60 Delft - Parow via Blikkies Dorp ------See reference number: 8312373 for detailed route. OP.8312386. (2) LAUBSCHER CLAYTON DUDLEY CD ID No 8407315101088. (3) District: KUILSRIVIER. Postal address: 3 BLAKE STREET, RAVENSMEAD, RAVENSMEAD, 7490. (4) NEW APPLICATION. (5) 1 x 16 passengers. (6) The conveyance of taxi passengers. (7) Authority: Minibus Taxi Service _____ E94 Delft South - Parow _____ E95 Delft South - Parow _____ See reference number: 8312369 for detailed route. OP.8312410. (2) OTTO JAN VALENTYN JV ID No 6604155246088. (3) District: MOORREESBURG. Postal address: PAUL KRUGER STRAAT 1, HOOIKRAAL, MOORREESBERG, 7310. (4) NEW APPLICATION. (5) 1 x 14 passengers. (6) The conveyance of taxi passengers. (7) Authority: Minibus Taxi Service _____ C51 Moorreesburg - Langkuil Dist Moorreesburg _____ From taxi rank at Sentraal Street Moorreesburg right into Sentraal Street right into Lang Street eft into Donkerkloof left into R311 right onto Drinkvlei Road to the following farms namely De Guns, Annyskop, Drinkvlei, Klipgat, Nuwerus, Langkuil situated within the district of Moorreesburg and return along the same route. C52 Moorreesburg - Kruispad Dist Moorreesburg _____ From taxi rank Sentraal Street Moorreesburg, right into Sentraal Street right into Lang Street left into Main Street into Section Road 1165 to following farms namely Bottelfontein, Langrug, Grasvlei, Ergbergvlei, Graanhof, Skilpadvlei, de Panne, Nuwerus, Uitkyk, Wolfgat en Kruispad situated within the district of Moorreesburg and return along the same route.

C53 Moorreesburg - Hardebeesfontein Dist Moorreesburg

From taxi rank Sentraal Street Moorreesburg, right into Sentraal Street left into Lang Street cross N7 into Section Road 1149 to following farms namely Groot Swartfontein, Klein Swartfontein, Uitsien, Biesiesvlei, Kraprivier, De Tong and Hardebeesfontein situated within the district of Moorreesburg and return along the same route. C54 Moorreesburg - Welgelegen Dist Moorreesburg

From taxi rank Sentraal Street Moorreesburg, right into Sentraal Street left into Lang Street right onto N7 left onto R311 to the following farms namely Setembersvlei, Welgesin, Korangsrug, Dagbreek, Skoonspruit, Leeukuil, Kanonberg, Tweefontein and Welgelegen situated within the district of Moorreesburg and return along the same route. C56 Moorreesburg - Grootvlei Dist Moorreesburg

From taxi rank Sentraal Street Moorreesburg, left into Sentraal Street right into Main Street left onto Section Road 1171 to the following farms namely Constatia, Kruisfontein, Biesiesfontein, Weldedaag, Bitterfontein, Wintersveld, Visserskraal, Klipvlei, Springersekraal, Middelpos, Langkloof, onto Section Road 1173 in the direction of Koperfontein till the following farms Pampoenkraal and Grootvlei situated within the district of Moorreesburg and return along the same route. R34 Morreesbury - Piketberg

From taxi rank at Centre Café in Sentrum way, left in Piketberg way left

in N7 in direction of Piketberg, left Ondergeskikte road 488 to Withoogte and return to N7 on ONdergeskikte road 448, left in N7, left on Roete Hoof road 236 to Koringberg and return on the same Roete Hoof roard 236 to N7 left in N7 in the direction of Piketberg, left from N7 in Lang street R365 left in Kerk street to the taxi rank in Kerk street Piketberg and return on the same route.

OP.8312411. (2) SIVE SETI S ID No 8802176146083. (3) District: BELLVILLE. Postal address: 4242 CHRIS HANI STREET, SAMORA MACHEL, PHILLIPHI, 7750. (4) Additional Authority, Permit No. 1532917/9 from SIVE SETI S (15 x passengers, district: BELLVILLE). (5) 1 x 15 passengers. (6) The conveyance of taxi passengers. (7) Authority:

Permit No. 1532917/9 2 Bellville- Nyanga ------4.Bellville - Mowbray _____ 40.Bellville - Wallacedene 175.Bellville - Eversdal 405.Bellville - Bloekombos _____ 602.Bellville - Welgemoed F77.Bellville - Mitchells Plain ------K57.Bellville - Lower Cross Roads ------Q56.Bellville - Lower Cross Roads -----P72.Bellville - Somara

Additrional Authroity _____ Minibus Taxi service _____ Q74 Bellville - Ceres _____ From Bellville taxi rank Charl Malan road, Voortrekker Road, R300, N1, Klapmuts road to Wellington road, R303 past Hermon, Tulbagh, Wolsely to Ceres and return along the same route. Drop off only. R94 Bellville - Robertson ------From Bellville station transport interchange off Bellrail Road, left into Bellrail Road, right into Charl Malan Street, left into Voortrekker Road, right into Durban Road (no pick up & drop offs) right onto N1 off-ramp onto the N1 via Hoog street, left into Hoog Street via Worcester via R60 right into Robertson taxi rank and return along the same route. H57 Bellville - Worcester From taxi rank at Bellville left into Charl Malan Street right into Voortrekker Street left into R300 Kuilsriver National Road right N1 pass Paarl till first robot till Worcester turn right into Brandweg Road along Rabie Avenue left into Tulbach Street till taxi rank at the corner of Baring and Tulbach Street at Worcester and return along the same route. K91 Bellville - George ------From Bellville interchange, right into Voortrekker Road, R300, N2, Somerset West, Grabouw, Caledon, Heidelberg, Mossel Bay to George taxi rank and return along the same route. M42 Bellville - East London -----From Bellville via Paarl, Worcester, touwsriver, Laingsburg, leeu gamka, Beaufort West, Aberdeen, pearston, Somerset east, cookhouse, Adelaide, Fort Beaufort, Alice, Middeldrift, Keiskammahoek, King William's Town, Bisho to East London and return along the same route. J23 Bellville - East London _____ From Bellville taxi rank into Charl Malan, right Voortrekker Road, right R300, left N2, proceed on N2 past Somerset West, Grabouw, Caledon, Riviersonderend, Riversdal, Mossel Bay, George, Knysna, Plettenberg Bay, Humansdorp, Port Elizabeth, Grahamstown into R72, along R72 to taxi rank in East London and return along the same route. G30 Bellville - Umtata _____ From taxi rank at Bellville, in Charl Malan Street, right into Voortrekker Street, left into R300, right in N1, along N1 to Beaufort West, right in R61, along R61 to Aberdeen, left in R57 to Graaff-Reinet, right in R62, in R61 to taxi rank in Umtata and back on the same route. T7 Bellville - Sterkspruit _____ From Bellville Station Transport Interchange off Bellrail Road, left into Bellrail Road, right into Charl Malan Street, left into Voortrekker Road, right into Durban Road, (No pick up and drop offs) right onto N1 off-ramp onto the N1, via Paarl, Worcester, Laingsburg, Beaufort West, Three Sisters, Richmond, Hanover, Venterstad, Burgersdorp, Aliwal North to Sterkspruit and return along the same route. T11 Bellville - Matatiele

From Bellville Station Transport Interchange off Bellrail Road, left into Bellrail Road, right into Charl Malan Street, left into Voortrekker Road, right into Durban Road, (No pick up and drop offs) right onto N1 off-ramp onto the N1, via Paarl, Worcester, Laingsburg, Beaufort West, Three Sisters, Richmond, Hanover, Middelburg, Steynsburg, Molteno, Dordrecht, Elliot, Ugie, Maclear, Mount Fletcher to Matatiele and return along the same route.

T12 Bellville - Cala

From Bellville Station Transport Interchange off Bellrail Road, left into Bellrail Road, right into Charl Malan Street, left into Voortrekker Road, right into Durban Road, (No pick up and drop offs) right onto N1 off-ramp onto the N1, via Paarl, Worcester, Laingsburg, Beaufort West, Aberdeen, Graaf Reinet, Cradock, Tarkastad, Queenstown, Lady Frere to Cala and return along the same route.

T13 Bellville - Willowvale

From Bellville Station Transport Interchange off Bellrail Road, left into Bellrail Road, right into Charl Malan Street, left into Voortrekker Road, right into Durban Road, (No pick up and drop offs) right onto N1 off-ramp onto the N1, via Paarl, Worcester, Laingsburg, Beaufort West, Aberdeen, Graaf Reinet, Cradock, Tarkastad, Queenstown, Cofimvaba, Tsomo, Ngqamakwe, Centane to Willowvale and return along the same route. T3 Bellville - Matatiele

From Bellville Station Transport Interchange off Bellrail Road, left into Bellrail Road, right into Charl Malan Street, left into Voortrekker Road, right into Durban Road, (No pick up and drop offs) right onto N1 off-ramp onto the N1 via Paarl, Worcester, Laingsburg, Beaufort West, Aberdeen, Graaff Reinet, Middelburg, Steynsburg, Molteno, Dordrecht, Indwe, Elliot, Ugie, Maclear, Mount Fletcher to Matatiele and return along the same route.

T4 Bellville - Matatiele

From Bellville Station Transport Interchange off Bellrail Road, left into Bellrail Road, right into Charl Malan Street, left into Voortrekker Road, right into Durban Road, (No pick up and drop offs) right onto N1 off-ramp onto the N1, via Paarl, Worcester, Laingsburg, Beaufort West, Aberdeen, Graaff Reinet, Cradock, Tarkastad, Queenstown, Lady Frere, Cala, Elliot, Ugie, Maclear, Mount Fletcher to Matatiele and return along the same route.

T5 Bellville - Umtata

From Bellville Station Transport Interchange off Bellrail Road, left into Bellrail Road, right into Charl Malan Street, left into Voortrekker Road, right into Durban Road, (No pick up and drop offs) right onto N1 offramp onto the N1, via Paarl, Worcester, Laingsburg, Beaufort West, Aberdeen, Graaff Reinet, Middelburg, Steynsburg, Cradock, Sada, Queenstown, Lady Frere, Cofimvaba, Tsomo, Engcobo, Dordrecht, Indwe, Ugie, Maclear, Tsolo, Qumbu, Mount Frere, Mount Fletcher, Matatiele, Kokstad, Pearston, Adelaide, Fort Beaufort, Alice, Peddie, King Williamstown, East London, Butterworth, Centane, Idutywa, Willowvale to Umtata and return along the same route. T6 Bellville - King Williams Town

From Bellville Station Transport Interchange off Bellrail Road, left into Bellrail Road, right into Charl Malan Street, left into Voortrekker Road, right into Durban Road, (No pick up and drop offs) right onto N1 off-ramp onto the N1, via Paarl, Worcester, Laingsburg, Beaufort West, Aberdeen, Graaff Reinet, Cradock, Tarkastad, Queenstown, Cathacart, Stutterheim to King Williams Town and return along the same route. K90 Bellville - King William's Town -----From Bellville - Interchange into Charl Malan (Rt) Voortrekker Road (Lt) R300 - (Rt) N1 proceed over N1 past Paarl, Worcester, De Doorns, Touwsriver, Laingsburg, Beaufort West, (Rt) into R61 past Aberdeen, Graaff Reinet, proceed past Bedford, Adelaide, Fort Beaufort, proceed over R63 turn - (Lt) High Street to Alice taxi rank. (Lt) R63 to Keiskammahoek taxi rank Opposite Post Office, Proceed with R352 to Tandala - (Lt) N2, proceed along N2 (Rt) to Wellington Street to King William's Town taxi rank and return along the same route. T8 Bellville - Lady Frere _____ From Bellville Station Transport Interchange off Bellrail Road, left into Bellrail Road, right into Charl Malan Street, left into Voortrekker Road, right into Durban Road, (No pick up and drop offs) right onto N1 off-ramp onto the N1, via Paarl, Worcester, Laingsburg, Beaufort West, Aberdeen, Graaff Reinet, Cradock, Tarkastad, Queenstown to Lady Frere and return along the same route. T10 Bellville - Idutywa -----From Bellville Station Transport Interchange off Bellrail Road, left into Bellrail Road, right into Charl Malan Street, left into Voortrekker Road, right into Durban Road, (No pick up and drop offs) right onto N1 off-ramp onto the N1, via Paarl, Worcester, Laingsburg, Beaufort West, Aberdeen, Graaff Reinet, Cradock, Tarkastad, Queenstown, Cofimvaba, Tsomo, Ngqamakwe, Butterworth to Idutywa and return along the same route. U63 Bellville - Polokwane _____ From Bellville Station Transport, left into Bellrail Road, right Charl Malan, left into Voortrekker Road, right into Durban Road, right onto N1 Off - Ramp onto N1 proceed straight along the N1 to Paarl, Worcester, Laingsburg, Beaufort West, Three Sisters, Richmond, Hanover, Colesburg, Bloemfontein, Kroonstad, Johannesburg, Pretoria to Polokwane and return along the same route. U64 Bellville - Durban _____ From Bellville Station Transport, left into Bellrail Road, right Charl Malan, left into Voortrekker Road, right into Durban Road, right onto N1 Off - Ramp onto N1 proceed straight along the N1 to Paarl, Worcester, Laingsburg, Beaufort West, Richmond, Hanover, Middelburg, Steynsburg, Molteno, Dodrecht, Indwe, Elliot, Ugie, Maclear, Mount Fletcher, Matatiele, Kokstad to Durban and return along the same route. OP.8312581. (2) Paternoster Vissery BPK ID No 19570359406. (3) District: VREDENBURG. Postal address: Posbus 1, Paternoster, Paternoster, 7381. (4) NEW APPLICATION. (5) 1 x 8 passengers. (6) The conveyance of other. (7)Authority: Staff _ _ _ _ _ The conveyance of employees from their residences situated in

Paternoster, Vredenburg, Saldanha, St Helenabaai and Velddrif to their work place namely Paternoster Vissery BPK which is situated in Kalkbaai, Houtbaai, Cape Town Habour, St Helenabaai, Saldanha, Laaiplek, Velddrif and Lamberbaai and return.

Time Table

24 hours OP.8312706. (2) Marcus John Hermanus JH ID No 6407155061089. (3) District: BELLVILLE. Postal address: 7 Koegelenberg Street, Parow-Valley, Cape Town, 7500. (4) NEW APPLICATION. (5) 1 x 4 passengers. (6) The conveyance of other. (7) Authority: Metered taxi service _____ From place of business situated at 7 Koegelenberg Street, Parow Valley within a radius of 30-50 kilometres to points within the boundaries of the City of Cape Town. Base operation no ranks required. Tarrifs _____ Start (flag fall) R2.00 Per kilometre R10.00 Waiting rate R48.00 per hour at hirer's request only No charge for the first 25kg Luggage R1.00 for every extra 25kg or part thereof OP.8313011. (2) MACDONALD MALCOM MARTIN MM ID No 7808255175084. (3) Distrik: VREDENBURG. Posadres: HENDRIK STEET 1038, LOUWVILLE, VREDENBURG, 7380. (4) NUWE AANSOEK. (5) 1 x 15 passasiers. (6) Die vervoer van taxi passasiers. (7) Magtiging: 925 Vredenburg - Malmesbury _____ From taxi rank at Jacob Sadie Street Vredenburg left into Stephen Street left into Saldanha Road right into Main Road till R45 to Hopefield further up on R45 till N7 intersection onto N7 till Malmesbury and return along the same route. 078 Vredenburg - Mossgass _____ From Community Hall at Louwville right into Moclond Street right into Suikerbos Avenue left into Anemone Street right onto R45 proceed to Spoornet head office proceed to Portnet head office right to Duferco proceed to Mossgass Project and return along the same route. H89 Vredenburg - Langebaan _____ From taxi rank at Vredenburg left into Stephen Street right into Hofo Road proceed to the R45 right to Spoornet Head Office left onto R27 right onto M233 proceed to the municipal suburbs at Langebaan and return along the same route. L45 Vredenburg - Elandsbaai ------From Vredenburg taxi rank in Mark Street, right into Hoof Street Vredenburg till pick-up point in Piketberg, left onto N7 to Citrusdal, to Clanwilliam, left to Graaf Watre, Lamberts Bay to Elandsbaai and return. 922 Vredenburg - Hopefield _____ From taxi rank at Jacob Sadie Street Vredenburg left into Stephen Street left into Saldanha Road right into Main Road into R45 to Hopefield and return along the same route. OP.8313064. (2) SASA NCEDISWA MIRRIAM MN NM ID No 6009260825083. (3) District: WYNBERG. Postal address: NO 20 CEDAR ROAD, FOREST VILLAGE, BLUE DOWNS, 7100. (4) Additional Authority, Permit No. 1805865/4 from SASA

NCEDISWA MIRRIAM MN NM (15 x passengers, district: WYNBERG). (5) 1 x 15 passengers. (6) The conveyance of taxi passengers. (7) Authority: Permit No. 1805865/4 170.Khayelitsha - Mfuleni 171.Khayelitsha - Grabouw ------183.Khayelitsha - Eerste River ------184.Khayelitsha - Blackheath _____ 185.Khayelitsha - Kuils River ------186.Khayelitsha - Lwandle _____ Additional Authority _____ C38 Khayelitsha - Queenstown _____ From the taxi rank at the Trek Garage in Lansdowne Road Khayelitsha, left

into Mew Way, left onto R300, onto N1, along N1 to Beaufort West, into Donkin Street, right into Voortrekker Street, into R61, along R61 to Aberdeen, left onto R57 to Graaff Reinet, then along the R61 to Queenstown, right into Robertson Road, right into Calderwood Street to taxi rank in Calderwood Street Queenstown and return along the same route.

F55 Khayelitsha - King Williamstown

From taxi rank at the Trek Garage in Khayelitsha, into Lansdowne Road, left into Mew Way, right onto N2, along N2 to King Williamstown and return along the same route.

L79 Khayelitsha - Lady Frere

From taxi rank at the Trek Garage in Lansdowne Road Khayelitsha, left into Mew Way, left onto R300, onto N1 along N1 to Beaufort West into Donkin Street, right into Voortrekker Street, into R61, along R61 to Aberdeen, left onto R57 to Graaf Reinet, then along the R61 to Queenstown, straight to Lady Frere and return the same route. E9 Khayelitsha - East London

From taxi rank at the Trek Garage in Khayelitsha, into Lansdowne Road, left into Mew Way, right onto N2, along N2 to King Williams Town, along N2 to the Amalinda off-ramp in East London, proceed along the off-ramp to the stop street, turn right into Voortrekker Road and proceed along Voortrekker Road which becomes Amalinda Main Road to the Frere Hospital, turn right into Lennox Road and proceed to the 4 way stop at the Oriental Plaza, proceed along Milner Road to the stop street, turn right into St. John's Road to the robot, then turn left into North West Express Way, proceed along North West Express Way which becomes Buffalo Street, turn into East London taxi city rank and return.

E98 Khayelitsha - Umtata

From the taxi rank at the Trek Garage in Lansdowne Road Khayelitsha, left into Mew Way, left onto R300, onto N1, along N1 to Beaufort West, into Donkin Street, right into Voortrekker Street, into R61, along R61 to Aberdeen, left onto R57 to Graaff Reinet, then along the R61 to Queenstown, right into Robertson Road, right into Calderwood Street to

taxi rank in Calderwood Street Queenstown, into R61 to taxi rank in Umtata and return along the same route. 060 Khayelitsha - Mdantsane _____ From Khayelitsha left into Mew Way, left onto R300, right onto N1 along N1 to Beaufort West right onto R61 to Aberdeen, right onto R63 to Keiskammahoek, proceed along R352 to Tandala, left onto N2 to King Williams Town, right into Wellington Street to taxi rank in King Williams Town, Mdantsane and return the same route. 061 Khayelitsha - Mdantsane _____ From Khayelitsha left into Mew Way, right onto N2, past Somerset West, Grabouw, Caledon, Swellendam, Riversdale, George, Knysna, Humansdorp, Port Elizabeth, Grahamstown to Fish River near Peddie and Ray to King Williams Town Mdantsane and return the same route. E97 Khayelitsha - Mdantsane _____ From taxi rank at the Trek Garage in Khayelitsha, into Lansdowne Road, left into Mew Way, right onto N2, along N2 to Port Elizabeth, into R72, along R72 to taxi rank in Mdantsane and return along the same route. Subject to the condition that on the forward journey no passengers are picked -up after leaving Khayelitsha and on the return journey no passengers are dropped-off before reaching Khayelitsha. M51 Khayelitsha - Matatiele _____ From taxi rank at the Trek Garage in Lansdowne Road Khayelitsha, left into Mew-Way, left onto R300, onto N1 along N1 to Beaufort West, into Donkin Street, right into Voortrekker Street, into R61 to Aberdeen, left onto R57 to Graaf Reinet, left onto N10 to Middelburg, left onto R58 to Steynsburg, Molteno, Dordrecht, Elliot, Indwe, Maclaer, Mount Fletcher straight to Matatiele and return the same route. E20 Khayelitsha - Tsolo _____ From taxi rank at the Trek Garage Khayelitsha, into Lansdowne Road, left into Mew Way, left onto N2, along N2, left onto R300 towards N1, onto N1, along N1 to Richmond, right onto R398, along R398 to Middelburg, onto R56, along R56 to Indwe, right onto R396, along R396 to taxi rank at Tsolo and return along the same route. F61 Khayelitsha - Telle Bridge ------From taxi rank at Trek Garage in Lansdowne Road Khayelitsha, left into Mew Way, left onto N2, along N2 to R300, onto R300 to N1, onto N1 to Colesberg, right onto R58 to Lady Grey, right onto R393 to Sterkspruit onto Palmiet at Telle Bridge and return along the same route. OP.8313066. (2) SERVEST MARINE A DIVISION OF SERVEST ID No 199700639107. (3) District: CAPE TOWN. Postal address: P O BOX 50314, WATERFRONT, CAPE TOWN, 8002. (4) NEW APPL(LATE RENEWAL). (5) 1 x 13 passengers. (6) The conveyance of other. (7) Authority: Charter Service _____ From pick up points within a radius of 35km from place of business situated at Sturrock Dock, South Arm Road, Port of Cape Town to points within the Republic of South Africa and return. Conveyance of Seamen ------

Seaman and staff of ship's agents and their companies and security

personnel and their personal belongings free of charge (a) From Cape Town Docks to Immigrations, Customs, Doctors, Dentists, Hospitals, Hostel and Hotels in Cape Town and to Cape Town International Airport and Saldanha Bay and Simonstown Docks and return. (b) From Cape Town International Airport to Immigration, Customs, Doctors, Dentists, Hospitals, Hotels and Hostels in Cape Town and to Cape Town Docks, Saldanha Bay and Simonstown Docks and return. (c) From Hotels and Hostels in Cape Town to Immigration, Customs, Doctors, Dentists, Hospital, Hotel and to Cape Town Docks and Cape Town International Airport, Saldanha Bay and Simonstown Docks and return. (d) From Saldanha to Immigration, Customs, Doctors, Dentists, Hospital, Hotels and Hostels in Cape Town and Cape Town International Airport and return. (e) From Simonstown Docks to Immigration, Customs, Doctors, Dentists, Hospitals, Hotels and Hostels in Cape Town and Cape International Airport and return. (f)From Assembly points in Cape Town Docks Simonstown Docks and Saldanha Bay to sites where they are to perform their duties as Security Personnel and reurn. Cape Town and Cape Town International Airport from assembly points in Cape Town Docks, Simonstown Docks and Saldanha Bay to sites where they are to perform their duties as security personnel. OP.8313067. (2) SERVEST MARINE A DIVISION OF SERVEST ID No 199700639107. (3) District: CAPE TOWN. Postal address: P O BOX 50314, WATERFRONT, CAPE TOWN, 8002. (4) NEW APPL(LATE RENEWAL). (5) 1 x 13 passengers. (6) The conveyance of other. (7) Authority: Charter Service Conveyance of Seamen _____ See reference number :8313066 for detailed route OP.8313068. (2) SERVEST MARINE A DIVISION OF SERVEST ID No 199700639107. (3) District: CAPE TOWN. Postal address: P O BOX 50314, WATERFRONT, CAPE TOWN, 8002. (4) NEW APPL(LATE RENEWAL). (5) 1 x 13 passengers. (6) The conveyance of other. (7) Authority: Charter Service _____ Conveyance of Seamen _____ See reference number :8313066 for detailed route OP.8313069. (2) MALINGA SIPHENNATHI S ID No 8101036162087. (3) District: HERMANUS. Postal address: 1507 White City, Zwelihle, Hermanus, 7200. (4) NEW APPLICATION. (5) 1 x 16 passengers. (6) The conveyance of other. (7) Authority: Scholar service _____ The conveyance of learners from their place of residence in Mzimhle, Hermanus to their respective school namely Qhayiya Senior Secondary School and return. Timetable _____ Morning 05h30 - 08h00 Afternoon 14h30 - 15h30 Charter service

From pick up points within a radius of 40 kilometres from place of business situated at No.1507 White City, Zwelihle, Hermanus to points within the Republic of South Africa and return. OP.8313071. (2) COENRAAD MUHAMAD ZAAHIR MZ ID No 7207125122089. (3) District: WYNBERG. Postal address: 27 MOSMAN ROAD, RONDEBOSCH EAST, RONDEBOSCH, 7780. (4) NEW APPLICATION. (5) 1 x 6 passengers. (6) The conveyance of other. (7) Authority: Charter service _____ From pick up points situated within a 10 kilometre radius from place of business situated at 27 Mosman Road, Rondebosch East to points within the Western Cape and return. Tourist service _____ From pick up points situated within a 30 kilometre radius from place of business situated at 27 Mosman Road, Rondebosch East to points within the Western Cape and return. OP.8313094. (2) STELLENBOSCH ADVENTURE CENTRE ID No 200004000023. (3) District: STELLENBOSCH. Postal address: 36 MARKET STREET, STELLENBOSCH, STELLENBOSCH, 7600. (4) NEW APPLICATION. (5) 1 x 13 passengers. (6) The conveyance of tourists. (7) Authority: Tourist service _____ From pick up points within a radius of 30 kilometres from place of business situated at Corner of Dorp & Mark Street, Stellenbosch to points within the Western Cape and return. OP.8313097. (2) Pondo Lucas Zuzekile L.Z ID No 6601185603080. (3) District: KUILSRIVIER. Postal address: 81 FLAMBOYAND ROAD, EERSTERIVER, BEVERLY PARK, 7100. (4) Additional Authority, Permit No. 1816016/1 from Pondo Lucas Zuzekile L.Z (15 x passengers, district: KUILSRIVIER). (5) 1 x 15 passengers. (6) The conveyance of taxi passengers. (7) Authority: Permit No. 1816016/1 M24 Mfuleni - Claremont _____ K32 Mfuleni - Wynberg _____ Additional Authority _____ E57 Mfuleni - Port Elizabeth _____ From taxi rank in Mfuleni, into Main Road, right into Eerste River Way, left onto N2, along N2 to Port Elizabeth, left into Ibhayi, over Uitenhage Road, into Ntshekisa Road, left into Norbongo Road to taxi rank at Njoli Square Port Elizabeth and return along the same route. E56 Mfuleni - Maclear _____ From taxi rank in Mfuleni, into Main Road, left into Eerste River Way, left into Rotterdam Road, left into Hindle Road, right onto R300, onto N1, along N1 to Hanover, right into R56, along R56 to taxi rank in Maclear and return along the same route. E55 Mfuleni - Umtata _____ From taxi rank in Mfuleni, into Main Road, left into Eerste River Way, left into Rotterdam Road, left into Hindle Road, right onto R300, onto

N1, along N1 to Beaufort West, right into R61, along R61 to Umtata which

becomes Main Road Umtata, to taxi rank in Main Road Umtata and return along the same route. M56 Mfuleni - Tsolo _____ From Mfuleni via Paarl, Worcester, Touwsriver, Laingsburg, Leeu-Gamka, Beaufort-West, Three Sisters, Richmond, Middleburg, Steynsburg, Molteno, Dordrecht, Indwe, Elliot, Maclear to Republic of South Africas/transkei border at Tsolo and return: Subject to the condition that no persons may be picked up on the forward Journey after leaving Mfuleni and on the return journey no persons may be set down before reaching Mfuleni. P95 Mfuleni - Gatyana ------From Mfuleni taxi rank in Eerste River then left into Hindle Road right onto R300 onto N1 along Graaff Reinet, Cradock, Tarkastad, Queenstown pass through turn left over the bridge into Cofimvaba right into Tsomo along Ngqamakhwe, Ndabkazi, Gcuma, Idutywa until Gatyana and return to the same place. Q78 Mfuleni - Idutywa ------From Mfuleni taxi rank in Main Road left into Eersteriver Way left into Rotterdam Road left into Middle Road right onto R300 onto N1 along into Beaufort West right onto R61, Cofimvaba turn right to Tsomo, Mgqamakwe, Butterworth, Idutywa and return along the same route. T83 Mfuleni - East London _____ From Mfuleni Public Transport Interchange, situated c/o Mfuleni Main Road and Nqubelani Road, right into Mfuleni Main Road, left into Eerste River Way, left into Faure - Klipfontein Road, left into Hindle Road, right onto the R300, onto the N1 proceed along the N1 to Beaufort West, right into R61 towards Graaff - Reinet, turn right into Port Elizabeth, through Jansenville, Somerset East, Adelaide, Alice, Fort Beaufort, Madala, King Williams Town, Bisho, Mdantshane, East London and return along the same route. T84 Mfuleni - Willowvale _____ From Mfuleni Public Transport Interchange, situated c/o Mfuleni Main Road and Nqubelani Road, right into Mfuleni Main Road, left into Eerste River Way, left into Faure - Klipfontein Road, left into Hindle Road, right onto the R300, onto the N1 proceed along the N1 to Beaufort West, right into R61 Cofimvaba, turn right into Tsomo, Ngqamakwe, Butterworth, Idutywa, turn right R410 Gatyane, Shunshine Rand Willowvale and return. Mfuleni - Matatiele From Mfuleni, R300, N1, Laingsburg, Beaufort West, Graaff Reinet, Cradock, Middleburg, Steynsburg, Molteno, Ugie, Elliot, Indwe, Maclear, Tsolo, Qumbu, Mount Fletcher, Matatiele. OP.8313107. (2) Pungupunge Benson Mthandazo BM ID No 6803037080083. (3) District: WYNBERG. Postal address: Site C, Khayelitsha, Khayelitsha, 7784. (4) NEW APPLICATION. (5) 1 x 15 passengers. (6) The conveyance of other. (7) Authority: Scholar Service

The conveyance of learners from their place of residence situated at Site C, Khayelitsha to their respective school namely Arthur Educare Centre and return along the same route. Timetable Morning: 06h30 - 07h45 Afternoon: 13h00 - 14h30 OP.8313120. (2) MQELE TYHILILE ELLIOT TE ID No 6904205728089. (3) District: BELLVILLE. Postal address: 2201 Mnyamanzi Street, Village 3, Phillipi, 7785. (4) NEW APPLICATION. (5) 1 x 16 passengers. (6) The conveyance of taxi passengers. (7) Authority: 4 Bellville - Mowbray _____ From the taxi rank at Bellville, right into Charl Malan Street, right into Bellrail Road, right into Modderdam Road which becomes Duinefontein Road, right into Klipfontein Road, along Klipfontein Road which becomes Durban Road to taxi rank at Mowbray railway station and return along the same route. H56 Bellville - Hermanus -----From taxi rank at Bellville Charl Malan Street right into Voortrekker Street right into R300 left into N2 along N2 to Somerset West, Grabouw, Botriver left into Hawston, Zwelihlena Hermanus taxi rank and return along the same route. H57 Bellville - Worcester _____ From taxi rank at Bellville left into Charl Malan Street right into Voortrekker Street left into R300 Kuilsriver National Road right N1 pass Paarl till first robot till Worcester turn right into Brandweg Road along Rabie Avenue left into Tulbach Street till taxi rank at the corner of Baring and Tulbach Streeet at Worcester and return along the same route. OP.8313143. (2) MPOFU SILINDILE S ID No 7010190854184. (3) District: CAPE TOWN. Postal address: 20 NORTHRIDGE CRESCENT, PARKLANDS, PARKLANDS, 7441. (4) NEW APPLICATION. (5) 1 x 4 passengers. (6) The conveyance of other. (7) Authority: Metered taxi service ------With a pick up radius of 10 kilometres from place of business situated at 20 Northridge Crescent, Parklands to points within 50 kilometres and return.Base operation no ranks required. Tarrifs _____ Start (flag fall) R2.00 Per kilometre R10.00 R48.00 per hour at hirer's request only Waiting rate No charge for the first 25kg Luggage R1.00 for every extra 25kg or part thereof OP.8313172. (2) LANGUZA JUWAWA EURRY JE ID No 3709125299084. (3) District: WYNBERG. Postal address: NY1 NO.133A, GUGULETU, 7750 c/o CATA EYONA CORNER NY1 AND NY 135, GUGULETHU, 7785. (4) NEW APPLICATION. (5) 1 x 15 passengers. (6) The conveyance of taxi passengers. (7) Authority: 6 Guguletu - Sea Point _____ From Eyona taxi rank at Guguletu, right into Ny 1, left into Ny 3, left into Ny 78, back into Ny 3, left into Ny 1, left into Ny 75, right into

into Ny 78, back into Ny 3, left into Ny 1, left into Ny 75, right into Ny72, right into Lansdowne Road, right into Duinefontein Road, left into Settlers Way, along Eastern Boulevard, left into Oswald Pirow Road, right to drop -off at Top Deck Cape Town railway station, left into Oswald Pirow Road, left into Hertzog Boulevard, left into Heerengracht, right into Strand Street, right into Chiappini Street, left into Somerset Road, along Somerset Road which becomes Main Road to Regent Street Sea Point (drop-off only) and return along the same route subject to the condition that passengers may only be picked up on the return journey at Top Deck Cape Town railway station.

C15 Guguletu - Sea Point

From Eyona taxi rank at Guguletu, right into Ny1, left into Ny3, left into Ny78, back into Ny3, left into Ny1, left into Ny75, right into Ny72, right into Lansdowne Road, right into Duinefontein Road, left into N2 which becomes Settlers Way, along Eastern Boulevard, left into Oswald Pirow Road, right to drop-off at Top Deck Cape Town railway station, left into Oswald Pirow Road, left into Hertzog Boulevard, left into Heerengracht, right into Hans Strydom Avenue, left into Buitengracht Street, right into Somerset Road, along Somerset Road which becomes Main Road to Regent Street Sea Point (drop-off only) and return along the same route subject to the condition that on the return trip passengers may only be picked up at Top Deck Cape Town railway station. C16 Guguletu - Cape Town

From Eyona taxi rank at Guguletu, right into Nyl, left into Klipfontein Road, right into Duinefontein Road, left into N2 which becomes Settlers Way, along Eastern Boulevard, left into Oswald Pirow Road, right to Top Deck Cape Town railway station and return along the same route. C17 Langa - Sea Point

From taxi rank at Langa opposite municipal offices, along Washington Drive, left into Dhunga Road, right into N2 which becomes Settlers Way, along Eastern Boulevard, left into Oswald Pirow Road, right into Top Deck Cape Town railway station Cape Town (drop-off only), left into Oswald Pirow Road, left into Hertzog Boulevard, left into Heerengracht, right into Hans Strydom Avenue, left into Buitengracht Street, right into Somerset Road, along Somerset Road which becomes Main Road to Regent Street Sea Point around circle in Queens Road Sea Point (drop-off only) and return along the same route subject to the condition that passengers may only be picked up from Top Deck Cape town railway station.

OP.8313181. (2) PRITCHARD TRADING AND PROJECTS (PTY) LTD ID No 201506286607. (3) District: WELLINGTON. Postal address: UNIT 12, STELLENBERG ROAD, PRETORIA, 0001. (4) NEW APPLICATION. (5) 1 x 22 passengers. (6) The conveyance of other. (7) Authority: Charter Service _____ From place of business situated at 6 Breedt Street, Wellington to places within the Republic of South Africa and return. Scholars Services _____ The conveyance of learners from their residences in Wellington to their respective schools namely Soetendal Primary and Our Little Peoples Pre-Primary and return. Timetable _____ Morning:07h00 - 08h00 Afternoon: 13h00 - 17h00

OP.8313185. (2) MAKAMBA MHLATSHANA PHILLEMON MP ID No 5410265710083. (3) District: BELLVILLE. Postal address: NO 32 1ST AVENUE, NEW CROSS ROADS,

NYANGA, 7755. (4) NEW APPLICATION. (5) 1 x 16 passengers. (6) The conveyance of taxi passengers. (7) Authority: P73 Bellivlle - Guguletu _____ From Bellville interchange, right Bellrail road, Modderdam road, left Borchards quarry right Ny 5, Ny 6, left Ny 108, left Ny 1 to Gugulethu taxi rank and return along the same route. P51 Bellville - Langa _____ From Bellville taxi rank, Charl Malan Street, left Voortrekker road, left Vanguard Drive, right to Langa taxi rank and return along the same route. OP.8313189. (2) Moroa Letsielo L ID No 7610135608080. (3) District: BELLVILLE. Postal address: 155 Fifth Ave, Fisant Kraal, Durbanville, 7580. (4) NEW APPLICATION. (5) 1 x 16 passengers. (6) The conveyance of other. (7) Authority: Charter service _____ From pick up points within a radius of 45 kilometres from place of business situated at Fisantekraal in Durbanville to points within the Republic of South Africa and return. OP.8313193. (2) GIBBON JEFFREY KENT JK ID No 5901045148081. (3) District: PAARL. Postal address: 16 ST FILLIANS ROAD, CAMPS BAY, CAMPS BAY, 8005. (4) NEW APPLICATION. (5) 1 x 4 passengers. (6) The conveyance of other. (7) Authority: Tourist service -----From pick-up points situated within a radius of 120 kilometres from place of business situated at La Bourgogne Farm, Excelsior Road, Franschoek to points within the Western Cape and return. OP.8313199. (2) D Kruger Transport Services ID No 200921140623. (3) District: WYNBERG. Postal address: 128 Myburgh Road, Diepriver, Cape Town, 7800. (4) NEW APPLICATION. (5) 1 x 11 passengers. (6) The conveyance of other. (7) Authority: Scholar service _____ The conveyance of learners from their residences situated in Diepriver, Bergvliet, Wynberg, Clarmemont, Rondebosch, Athlone, Observatory, Mowbray and Newlands to Westerford High School in Rondebosch and return as per timetable Timetable: _____ Mornings: 06h00 - 08h00 Afternoon: 12h00 to 17h00 Charter service _____ From pick-up points situated within a radius of 50 kilometres from place of business situated at 128 Myburgh Road, Diepriver to points within the Republic of South Africa and return. OP.8313218. (2) MBENYANA PHIWO P P ID No 8505115772089. (3) District: KUILSRIVIER. Postal address: 7 C ICHOZI STREET, EXT 3, MFULENI, 7100. (4) Additional Authority, Permit No. 1803186/1 from MBENYANA PHIWO P P (13 x passengers, district: KUILSRIVIER). (5) 1 x 13 passengers. (6) The conveyance of taxi passengers. (7) Authority: Permit No. 1803186/1

K65 Happy Valley Blackheath - Bellville D45 Happy Valley Blackheath - Kuilsriver _____ Additional Authority _____ E57 Mfuleni - Port Elizabeth _____ From taxi rank in Mfuleni, into Main Road, right into Eerste River Way, left onto N2, along N2 to Port Elizabeth, left into Ibhayi, over Uitenhage Road, into Ntshekisa Road, left into Norbongo Road to taxi rank at Njoli Square Port Elizabeth and return along the same route. E56 Mfuleni - Maclear ------From taxi rank in Mfuleni, into Main Road, left into Eerste River Way, left into Rotterdam Road, left into Hindle Road, right onto R300, onto N1, along N1 to Hanover, right into R56, along R56 to taxi rank in Maclear and return along the same route. E55 Mfuleni - Umtata _____ From taxi rank in Mfuleni, into Main Road, left into Eerste River Way, left into Rotterdam Road, left into Hindle Road, right onto R300, onto N1, along N1 to Beaufort West, right into R61, along R61 to Umtata which becomes Main Road Umtata, to taxi rank in Main Road Umtata and return along the same route. M56 Mfuleni - Tsolo _____ From Mfuleni Via Paarl, Worcester, Touwsriver, Laingsburg, Leeu-Gamka, Beaufort-West, Three Sisters, Richmond, Middleburg, Steynsburg, Molteno, Dordrecht, Indwe, Elliot, Maclear to RSA/Transkei Border at Tsolo and return.Subject to the condition that no persons may be picked up on the forward journey after leaving Mfuleni and on the return journey no persons may be set down before reaching Mfuleni. P95 Mfuleni - Gatyana _____ From Mfuleni taxi rank in Eerste River then left into Hindle Road right onto R300 onto N1 along Graaff Reinet, Cradock, Tarkastad, Queenstown pass through turn left over the bridge into Cofimvaba right into Tsomo along Ngqamakhwe, Ndabkazi, Gcuma, Idutywa until Gatyana and return to the same place. Q78 Mfuleni - Idutywa _____ From Mfuleni taxi rank in Main Road left into Eersteriver Way left into Rotterdam Road left into Middle Road right into R300 onto N1 along into Beuafort West right into R61, Cofimvaba turn right to Tsomo, Mgqamakwe, Butterworth, Idutywa and return along the same route. Mfuleni - Matatiele _____ From Mfuleni, R300, N1, Laingsburg, Beaufort West, Graaff Reinette, Cradock, Middleburg, Steynburg, Molteno, Ugie, Elliot, Indwe, Maclear, Tsolo, Qumbu, Mount Fletcher, Matatiele. T83 Mfuleni - East London From Mfuleni Public Transport Interchange, situated c/o Mfuleni Main Road and Nqubelani Road, right into Mfuleni Main Road, left into Eerste River Way, left into Faure - Klipfontein Road, left into Hindle Road, right onto the R300, onto the N1 proceed along the N1 to Beaufort West, right into R61 towards Graaff - Reinet, turn right into Port Elizabeth, through Jansenville, Somerset East, Adelaide, Alice, Fort Beaufort, Madala, King Williams Town, Bisho, Mdantshane, East London and return along the same route.

T84 Mfuleni - Willowvale

From Mfuleni Public Transport Interchange, situated c/o Mfuleni Main Road and Nqubelani Road, right into Mfuleni Main Road, left into Eerste River Way, left into Faure - Klipfontein Road, left into Hindle Road, right onto the R300, onto the N1 proceed along the N1 to Beaufort West, right into R61 Cofimvaba, turn right into Tsomo, Ngqamakwe, Butterworth, Idutywa, turn right R410 Gatyane, Shunshine Rand Willowvale and return.

OP.8313222. (2) MALGAS NDUMISO DAVID ND ID No 5410035736087. (3) District: WYNBERG. Postal address: 13 NTUTYANA STREET, LITHA PARK, KHAYELITSHA, 7784. (4) NEW APPLICATION. (5) 1 x 15 passengers. (6) The conveyance of taxi passengers. (7) Authority: Minibus taxi service

D29 Khayelitsha - Mowbray

From taxi rank in site C Khayelitsha, right into Hoza Street, left into Lansdowne extension, left onto N2, left into Raapenberg/Forest Drive, right into Klipfontein Road, Klipfontein road becomes Durban Road, along Durban Road into taxi rank at Mowbray and return along the same route. 977 Khayelitsha - Gatesville

From taxi rank at Site C Khayelitsha, right into Hoza Street, left into Lansdowne Ext, left into Mew Way, left onto N2, left into Vanguard Drive, right into Klipfontein Road, left into Old Klipfontein Road, left into taxi rank at Gatesville and return along the same route. 979 Khayelitsha - Athlone

From taxi rank at Site C Khayelitsha, right into Hoza Street, left into Lansdowne Ext, left into Mew Way, left onto N2, left into Vanguard Drive, right into Klipfontein Road, left into Old Klipfontein Road, right into Dobson Street to taxi rank at Athlone and return along the same route. S17 Khayelitsha - Mowbray via Woodstock

From Khayelitsa Minibus Taxi Rank (Site C) situated off Solomon Tshuku Avenue left into Idada Avenue, left into Lansdowne Road, left into Mew Way then left onto the Mew Way off - ramp onto N2 proceed along the N2 left at off - ramp onto Raapenberg Road, right into Klipfontein Road, straight over Liesbeeck Parkway into Durban Road, which becomes St. Peters Rad, right into the Main Road, proceed along the Main Road (drop offs only) which becomes Victoria Road, left into Searle Street, left onto the N2 (Eastern Boulevard) left into Browning Road, right into Main Road, proceed along the Main Road, left into Station Road to Mowbray Station Public Transport Interchange. Forward journey: On the forward journey from Khayelitsha Minibus Taxi Rank, that no passengers from Browning Road to Mowbray Station Public Transport Interchange be picked up.

S19 Khayelitsha - Mowbray via Woodstock

From Khayelitsha Minibus Taxi Rank (Site C) situated off Solomon Tshuku Avenue right into Idada Avenue, left into Lansdowne Road, left into Mew Way then left onto the Mew Way off - ramp onto N2 proceed along the N2 left at off - ramp onto Raapenberg Road, right into Klipfontein Road, straight over Liesbeeck Parkway into Durban Road, which becomes St. Peters Road, right into the Main Road, proceed along the Main Road (drop offs only) which becomes Victoria Road, left into Searle Street, left onto the N2 (Eastern Boulevard) proceed along the N2 left onto Mew Way off - ramp right into Mew Way, right into Lansdowne Road, right into Idada Avenue, left into Solomon Tshuku Avenue to Khayelitsha Minibus Taxi Rank (Site C).

OP.8313234. (2) Mntuyedwa Zolani Hamilton ZH ID No 6109285649086. (3) District: WYNBERG. Postal address: No 14 Leopolt Street, Mandalay, Mitchells Plain, 7785 c/o CATA EYONA CORNER NY1 AND NY 135, GUGULETHU, 7785. (4) NEW APPLICATION. (5) 1 x 15 passengers. (6) The conveyance of taxi passengers. (7) Authority: Minibus taxi service

E43 Samora Machel - Cape Town

From Samora Machel, into Chris Hani crescent, right into Oliver Thambo drive, right into Vanguard drive, left onto N2, along N2 which becomes Settlers Way, which becomes Eastern Boulevard, left into Oswald Pirow street, right onto Top Deck Cape Town Railway Station Cape Town and return along the same route subject to the condition that on the forward journey no passengers are picked -up after leaving Samora Machel and on the return journey no passengers are dropped -off before reaching Samora Machel.

I25 Samora Machel - Melkbosstrand - Killarney

From Samora Machel taxi rank inito Chris Hani Crescent, right into Oliver Drive, right into Vanguard Drive, left onto N2, right into Vanguard Drive, left at off-ramp to Bosmansdam Road, proceed along Bosmansdam Road, right into Montagu Drive, right at Koeberg Road, left into Blaauwberg Road, right into Marine Drive to Blue Peter Hotel, proceed along Otto Du Plessis Drive to Melkbosstrand and proceed over the R27, West Coast Road to N7, right into N7 along N7 to Potsdam Road, right into Potsdam Road along Potsdam Road to taxi rank at Killarney and return along the same route. Subject to the condition once the vehicle leaves Samora Machel no passengers are picked up and on return journey no passengers set down before Samora Machel is reached.

OP.8313241. (2) BLANCKENSEE RD ID No 6204235210087. (3) District: WYNBERG. Postal address: SILVER TREE ESTATE, 7945. (4) NEW APPLICATION. (5) 1 x 4 passengers. (6) The conveyance of other. (7) Authority: Metered Taxi -----Within a pick up radius of 30 - 50 kilometres from place of business situated at 16 Lothian Road, Rondebosch, Cape Town and return. (base of operation no ranks required) Tariffs _____ Start (flagfall)R2,00 for each kilometre....R10,00 Waiting time: for every hour waiting time.....R48,00 (only to be charged when the hirer requested the taxi to wait) Luggage: for the first 25 kilogramno charge for every extra 25 kilogram or part thereof ... R1,00

OP.8313242. (2) BLANCKENSEE RD ID No 6204235210087. (3) District: WYNBERG. Postal address: SILVER TREE ESTATE, 7945. (4) NEW APPLICATION. (5) 1 x 4 passengers. (6) The conveyance of other. (7) Authority: Metered Taxi _____ See reference number :8313241 for detailed route. OP.8313243. (2) BLANCKENSEE RD ID No 6204235210087. (3) District: WYNBERG. Postal address: SILVER TREE ESTATE, 7945. (4) NEW APPLICATION. (5) 1 x 4 passengers. (6) The conveyance of other. (7) Authority: Metered Taxi -----See reference number :8313241 for detailed route. OP.8313244. (2) BLANCKENSEE RD ID No 6204235210087. (3) District: WYNBERG. Postal address: SILVER TREE ESTATE, 7945. (4) NEW APPLICATION. (5) 1 x 4 passengers. (6) The conveyance of other. (7) Authority: Metered Taxi _ _ _ _ _ _ _ _ _ _ _ _ _ _ _ See reference number :8313241 for detailed route. OP.8313245. (2) BLANCKENSEE RD ID No 6204235210087. (3) District: WYNBERG. Postal address: SILVER TREE ESTATE, 7945. (4) NEW APPLICATION. (5) 1 x 5 passengers. (6) The conveyance of other. (7) Authority: Metered Taxi _____ See reference number :8313241 for detailed route. OP.8313261. (2) FUNO PHATHEKILE BETHWELL PB ID No 4406245437087. (3) District: BELLVILLE. Postal address: P O BOX 33052, NYANGA, 7755. (4) NEW APPLICATION. (5) 1 x 15 passengers. (6) The conveyance of taxi passengers. (7) Authority: Minibus _ _ _ _ _ _ _ 1 Bellville - Durbanville _____ From taxi rank at Bellville, left into Station Road, right into Durban Road which becomes Willie van Schoor Road, left into Bill Bezuidenhout Road, right into Tyger Valley centre, right into Old Oak Road, left into Durbanville Road, right into Wellington Road, left into New Street, right into Durbanville taxi rank and return along the same route. 2 Bellville - Nyanga _____ From taxi rank at Bellville, right into Charl Malan Street, right into Bellrail Road, right into Modderdam Road, left into Borchards Quarry Road, right into Ny 108, left into Owen Road, left into Millers Road, right into Zwelitsha Drive, right into Sithandathu Road to Nyanga taxi rank and return along the same route. 4 Bellville - Mowbray _____ From the taxi rank at Bellville, right into Charl Malan Street, right into Bellrail Road, right into Modderdam Road which becomes Duinefontein Road, right into Klipfontein Road, along Klipfontein Road which becomes Durban Road to taxi rank at Mowbray railway station and return along the same route. 40 Bellville - Wallacedene _____ From taxi rank at Bellville railway station, right into Charl Malan Street, right into Voortrekker Road, left into Old Paarl Road past Brackenfell, Northpine, Scottsdene to Wallacedene turn-off to taxi rank

Wallacedene and return along the same route.

175 Bellville - Eversdal

From taxi rank in Bellville, into Charl Malan Street, right into Voortrekker Road, left with Old Paarl Road, left into Bill Bezudenhout Avenue, right into Suikerbossie Street, left into Old Oak Road, right into Panorama Road, left into Mountainview, right into Edelweis Street, right into Kendal Road, right into Sondal cross Eversdal Road into Mopanie Street, left into Bethanie Street, right into Vyeboom Street, Eversdal and return as follow: right into Hebron Street cross Eversdal Road, into Chanteleur cross Mountanview into Panoram Road cross Old Paarl Road, into Sonneblom Street, left into Bill Bezuidenhout, right into Old Paarl Road, right into Voortrekker Road, left into Charl Malan Street to taxi rank in Bellville railway station. 405 Bellville - Bloekombos ------From Bellville taxi rank Bellville, into Charl Malan Street, right into Voortrekker Road, left into Old Paarl Road, right into Botfontein Road, left into Boesak Street, right into First Gate at Wallacedene, into Second Gate at Bloekombos and return along the same route. 602 Bellville - Welgemoed ------From taxi rank at Bellville, into Station Road, right into Durban Road, left into AJ West Road, left into Market Street, right into Landros Street, left into Voortrekker Road, right into Lincoln Avenue, left into Hendrik Vervoed Road, right into Jip de Jager Drive, right into van Riebeeckhof Road to Welgedacht, Welgemoed to drop-off and pick-up only and return along the same route. OP.8313263. (2) DANTILE SIPHETO S ID No 5212195669086. (3) District: WYNBERG. Postal address: T 569 DAMEN STREET, SITE B, KHAYELITSHA, 7784 c/o CODETA - KHAYELITSHA CODETA KUWAIT RANK; SOLOMON, TSHUKU AVE; TRUST FUND OFFICE, SITE C; KHAYELITSHA, 7784. (4) Additional authority, Permit No. 1805994/1 from DANTILE SIPHETO S (15 x passengers, district: WYNBERG). (5) 1 x 15 passengers. (6) The conveyance of taxi passengers. (7) Authority: Permit No. 1805994/1 132.Khayelitsha - Bellville _____ H87.Khayelitsha - Mbekweni via Kayamandi _____ E79.Kuwait - Harare _____ E80.Kuwait - Makaya ------E81.Kuwait - Macassar ------Additional authority _____ Long distance _____ E98 Khayelitsha - Umtata -------From the taxi rank at the Trek Garage in Lansdowne Road Khayelitsha, left into Mew Way, left onto R300, onto N1, along N1 to Beaufort West, into

into Mew Way, left onto R300, onto N1, along N1 to Beaufort West, into Donkin Street, right into Voortrekker Street, into R61, along R61 to Aberdeen, left onto R57 to Graaff Reinet, then along the R61 to Queenstown, right into Robertson Road, right into Calderwood Street to taxi rank in Calderwood Street Queenstown, into R61 to taxi rank in Umtata and return along the same route. 060 Khayelitsha - Mdantsane

From Khayelitsha left into Mew Way, left onto R300, right onto N1 along N1 to Beaufort West right onto R61 to Aberdeen, right onto R63 to Keiskammahoek, proceed along R352 to Tandala, left onto N2 to King Williams Town, right into Wellington Street to taxi rank in King Williams Town, Mdantsane and return the same route. E97 Khayelitsha - Mdantsane

From taxi rank at the Trek Garage in Khayelitsha, into Lansdowne Road, left into Mew Way, right onto N2, along N2 to Port Elizabeth, into R72, along R72 to taxi rank in Mdantsane and return along the same route. Subject to the condition that on the forward journey no passengers are picked -up after leaving Khayelitsha and on the return journey no passengers are dropped-off before reaching Khayelitsha. E99 Khayelitsha - Mdantsane

From the Trek Garage in Lansdowne Road Khayelitsha, left into Mew Way, left onto N2, left onto R300, onto N1, along N1 to Beaufort West, right into R61, along R61 towards Graaff Reinette, turn right to Port Elizabeth, through Jansenville, Somerset East, Adelaide, Fort Beaufort, Madala, Alice, King Williams Town to Mdantsane and return along the same route. Subject to the condition that on the forward journey no passengers are picked -up after leaving Khayelitsha and on the return journey no passengers are dropped-off before reaching Khayelitsha. M51 Khayelitsha - Matatiele

From taxi rank at the Trek Garage in Lansdowne Road Khayelitsha, left into Mew-Way, left onto R300, onto N1 along N1 to Beaufort West, into Donkin Street, right into Voortrekker Street, into R61 to Aberdeen, left onto R57 to Graaf Reinet, left onto N10 to Middelburg, left onto R58 to Steynsburg, Molteno, Dordrecht, Elliot, Indwe, Maclaer, Mount Fletcher straight to Matatiele and return the same route. E20 Khayelitsha - Tsolo

From taxi rank at the Trek Garage Khayelitsha, into Lansdowne Road, left into Mew Way, left onto N2, along N2, left onto R300 towards N1, onto N1, along N1 to Richmond, right onto R398, along R398 to Middelburg, onto R56, along R56 to Indwe, right onto R396, along R396 to taxi rank at Tsolo and return along the same route. F61 Khayelitsha - Telle Bridge

From taxi rank at Trek Garage in Lansdowne Road Khayelitsha, left into Mew Way, left onto N2, along N2 to R300, onto R300 to N1, onto N1 to Colesberg, right onto R58 to Lady Grey, right onto R393 to Sterkspruit onto Palmiet at Telle Bridge and return along the same route. L80 Khayelitsha - Willowvale

From taxi rank at the Trek Garage in Lansdowne Road Khayelitsha, left into Mew Way, left onto R300, onto N1 along N1 to Beaufort West, into Donkin Street, right into Voortrekker Street, into R61, along R61 to Aberdeen, left onto R57 to Graaff Reinet, then along the R61 to Queenstown, Cofimvaba, Tsomo, Ngqamakhwe, Butterworth, Idutywa straight to Willowvale and return. S37 Khayelitsha - East London

From Khayelitsha , left into Lansdowne Road, left into Mew Way, left onto N2 off-ramp to the R300, onto the N1 proceed along the N1 to Beaufort West, right into R61 towards Graaf Reinet, Pearson through Jansenville, Somerset East, Adelaide, Alice, Fort Beaufort, Madala, King Williams Town, Bisho, Mdantsane, East London and return along the same route. C38 Khayelitsha - Queenstown

From the taxi rank at the Trek Garage in Lansdowne Road Khayelitsha, left into Mew Way, left onto R300, onto N1, along N1 to Beaufort West, into Donkin Street, right into Voortrekker Street, into R61, along R61 to Aberdeen, left onto R57 to Graaff Reinet, then along the R61 to Queenstown, right into Robertson Road, right into Calderwood Street to taxi rank in Calderwood Street Queenstown and return along the same route.

M39 Khayelitsha - East London

From Khayelitsha via Somerset West, Swellendam, Riversdale, George, Knysna, Humansdorp, Port Elizabeth, Grahamstown, Peddie, King William's Town to East London and return subject to the condition that no persons may be picked up on the forward journey after leaving Khayelitsha and on the return journey no persons to be picked up after leaving East London and not set down before reaching Khayelitsha. F55 Khayelitsha - King Williamstown

From taxi rank at the Trek Garage in Khayelitsha, into Lansdowne Road, left into Mew Way, right onto N2, along N2 to King Williamstown and return along the same route. L79 Khayelitsha - Lady Frere

From taxi rank at the Trek Garage in Lansdowne Road Khayelitsha, left into Mew Way, left onto R300, onto N1 along N1 to Beaufort West into Donkin Street, right into Voortrekker Street, into R61, along R61 to Aberdeen, left onto R57 to Graaf Reinet, then along the R61 to Queenstown, straight to Lady Frere and return the same route. E9 Khayelitsha - East London

From taxi rank at the Trek Garage in Khayelitsha, into Lansdowne Road, left into Mew Way, right onto N2, along N2 to King Williams Town, along N2 to the Amalinda off-ramp in East London, proceed along the off-ramp to the stop street, turn right into Voortrekker Road and proceed along Voortrekker Road which becomes Amalinda Main Road to the Frere Hospital, turn right into Lennox Road and proceed to the 4 way stop at the Oriental Plaza, proceed along Milner Road to the stop street, turn right into St. John's Road to the robot, then turn left into North West Express Way, proceed along North West Express Way which becomes Buffalo Street, turn into East London taxi city rank and return.

OP.8313264. (2) DANTILE SIPHETO S ID No 5212195669086. (3) District: WYNBERG. Postal address: T 569 DAMEN STREET, SITE B, KHAYELITSHA, 7784 c/o CODETA - KHAYELITSHA CODETA KUWAIT RANK; SOLOMON, TSHUKU AVE; TRUST FUND OFFICE, SITE C; KHAYELITSHA, 7784. (4) Additional authority, Permit No. 1805707/2 from DANTILE SIPHETO S (15 x passengers, district: WYNBERG). (5) 1 x 15 passengers. (6) The conveyance of taxi passengers. (7) Authority:

Permit No. 1805707/2 132 Khayelitsha - Bellville H87.Khayelitsha - Mbekweni via Kayamandi

_____ E79.Kuwait - Harare _____ E80.Kuwait - Makaya _____ E81.Kuwait - Macassar _____ Additional authority ------Long distance _____ See reference number :8313263 for detailed route. OP.8313266. (2) Nela Phumza Portia PP ID No 6911280711088. (3) District: WYNBERG. Postal address: 40421 Khalipa Street, Makhaza, Khayelitsha, 7784 c/o XOLISWA LAMANI NO 53 GREAT DUTCH STR, NYANGA, 7755. (4) NEW APPLICATION. (5) 1 x 14 passengers. (6) The conveyance of other. (7)Authority: Charter service _____ From pick-up points situated within a radius of 40 kilometres from place of business situated in Khayelitsha to points within the Republic of South Africa and return. Scholar service _____ The conveyance of learners from their residences situated in Khayelitsha to Noxolo Xauka Public Primary School and return as per timetable. Timetable: _____ Mornings: 07h00 to 08h00 Afternoon: 13h00 to 16h00 OP.8313271. (2) Mpotololo Mziyakhiwa M ID No 7502175767084. (3) District: STELLENBOSCH. Postal address: Zone 0 Stand 387A, Kayamandi, Stellenbosch, 7600. (4) NEW APPLICATION. (5) 1 x 15 passengers. (6) The conveyance of other. (7) Authority: Charter service _____ From pick-up points situated within a radius of 45 kilometres from place of business situated in Kayamandi, Stellenbosch to points situated within the Republic of South Africa and return. Scholar service _____ The conveyance of learners from their residences situated in Kayamandi to Sizamile Creche and Zenzele Creche in Stellenbosch and return as per timatable Timetable: _____ Mornings: 06h00 to 07h30 Afternoon: 13h30 to 15h00 OP.8313272. (2) Mtini Jongisapho J ID No 6806016014080. (3) District: STELLENBOSCH. Postal address: Zone O 510c, Bhase Street, Kayamandi, 7599. (4) NEW APPLICATION. (5) 1 x 15 passengers. (6) The conveyance of other. (7) Authority: Scholar service _____ The conveyance of learners from their residences situated in Stellenbosch

to Zenzele Creche and return as per timetable. Timetable: _____ Mornings: 06h00 to 08h00 Afternoon: 14h00 to 16h00 Charter service _____ From pick-up points situated within a radius of 50 kilometres from place of business situated in Kayamandi to points within the Republic of South Africa and return. OP.8313277. (2) GERTSE PATRICK SANDON PS ID No 7201035126082. (3) District: BELLVILLE. Postal address: 45 EPPING AVENUE, ELSIES RIVER, 7490. (4) NEW APPLICATION. (5) 1 x 16 passengers. (6) The conveyance of taxi passengers. (7) Authority: Minibus service _____ 124 Bellville - Cape Town _____ From taxi rank in Suid Street Bellville, right into Charl Malan Street, left into Voortrekker Road, along Voortrekker Road through Parow, Goodwood, Maitland and Salt River, into Russel Street, right into Sir Lowry Road, right into Oswald Pirow Street to Top Deck Cape Town railway station Cape Town and return along the same route. (drop-off only) OP.8313278. (2) GERTSE PATRICK SANDON PS ID No 7201035126082. (3) District: BELLVILLE. Postal address: 45 EPPING AVENUE, ELSIES RIVER, 7490. (4) NEW APPLICATION. (5) 1 x 4 passengers. (6) The conveyance of taxi passengers. (7) Authority: Minibus service ------122 Bellville - Tygerberg Hospital ------From taxi rank in Suid Street Bellville, right into Durban Road, left AJ West Street, left into Mark Street, left Landdros Street, right into Tienie Meyer Ave / Mike Pienaar Blouevard, left into Tygerberg hospital and return along the same route. 123 Bellville - Karl Bremer Hospital -----From taxi rank at Suid Street Bellville, right into Durban Road, left into AJ West Street, left into Mark Street, right into Landdros Street, left into Voortrekker Road, right into Mike Pienaar Boulevard to Karl Bremer hospital and return along the same route. OP.8313279. (2) GERTSE PATRICK SANDON PS ID No 7201035126082. (3) District: BELLVILLE. Postal address: 45 EPPING AVENUE, ELSIES RIVER, 7490. (4) NEW APPLICATION. (5) 1 x 5 passengers. (6) The conveyance of taxi passengers. (7) Authority: Minibus service _____ See reference number :8313278 for detailed route. OP.8313281. (2) FUNISELO MTHANDABUZO M ID No 4707125549085. (3) District: WYNBERG. Postal address: 2064 BROWNS FARM, PHILIPPI, 7750. (4) NEW APPLICATION. (5) 1 x 16 passengers. (6) The conveyance of taxi passengers. (7) Authority: Minibus _____

15 Nyanga - Athlone

From taxi rank at Nyanga, right into Emms Drive, left into Terminus Road, right into Ny78, left into Ny5, right into Ny6, left into Ny108, into Klipfontein Road, left into Old Klipfontein Road to taxi rank at Athlone railway station Athlone and return along the same route. 16 Nyanga - Mowbray

From taxi rank at Nyanga, right into Emms Drive, left into Terminus Road, right into Ny78, left into Ny5, right into Ny6, left into Ny108, into Klipfontein Road which becomes Durban Road to taxi rank at the eastern side of Mowbray railway station Mowbray and return along the same route. 17 Nyanga - Cape Town

From taxi rank at Nyanga, right into Emms Drive, right into Sithandatu Street, left into Ntlangano Street, into Borchards Quarry Road, left onto N2, which becomes Settlers Way, Eastern Boulevard, left into Oswald Pirow Road, right into Top Deck Cape Town railway station and return along the same route.

171 Nyanga - Sea Point

From taxi rank at Nyanga, right into Emms Drive, right into Sithandatu Street, left into Ntlangano Street, left into Terminus Road, into Borchards Quarry Road, left onto N2, along N2 which becomes Settlers Way, Eastern Boulevard, left into Oswald Pirow Road, right into Top Deck Cape Town railway station off-loading only, left into Oswald Pirow Road, left into Hertzog Boulevard, left into Heerengracht, right into Hans Strydom Street, left into Buitenkant Street, right into Strand Street, right into Chiappini Street, left into Somerset Road, along Somerset Road which becomes Main Road Sea Point to Regent Street Sea Point around circle in Queens Road Sea Point and return along the same route.

OP.8313282. (2) FUNISELO MTHANDABUZO M ID No 4707125549085. (3) District: WYNBERG. Postal address: 2064 BROWNS FARM, PHILIPPI, 7750. (4) NEW APPLICATION. (5) 1 x 16 passengers. (6) The conveyance of taxi passengers. (7) Authority: Minibus

See reference number :8313281 for detailed route.

OP.8313286. (2) YAWA-MSUTWANA NTOMBENCINCI LILLIAN NL ID No 6707110618083. (3) District: KUILSRIVIER. Postal address: 40553 GQOBOKA STREET, MAKHAZA, KHAYELITSHA, 7785. (4) Additional authority, Permit No. 1842429/0 from YAWA-MSUTWANA NTOMBENCINCI LILLIAN NL (13 x passengers, district: KUILSRIVIER). (5) 1 x 13 passengers. (6) The conveyance of taxi passengers. (7) Authority: Permit No. 1842429/0 M24 Mfuleni - Claremont K32 Mfuleni - Wynberg _____ Additional authority ------Long distance _____ E57 Mfuleni - Port Elizabeth _____

From taxi rank in Mfuleni, into Main Road, right into Eerste River Way, left onto N2, along N2 to Port Elizabeth, left into Ibhayi, over Uitenhage Road, into Ntshekisa Road, left into Norbongo Road to taxi rank at Njoli Square Port Elizabeth and return along the same route. E56 Mfuleni - Maclear _____ From taxi rank in Mfuleni, into Main Road, left into Eerste River Way, left into Rotterdam Road, left into Hindle Road, right onto R300, onto N1, along N1 to Hanover, right into R56, along R56 to taxi rank in Maclear and return along the same route. E55 Mfuleni - Umtata ------From taxi rank in Mfuleni, into Main Road, left into Eerste River Way, left into Rotterdam Road, left into Hindle Road, right onto R300, onto N1, along N1 to Hanover, right into R56, along R56 to taxi rank in Maclear and return along the same route. M56 Mfuleni - Tsolo _____ From Mfuleni via Paarl, Worcester, Touwsriver, Laingsburg, Leeu-Gamka, Beaufort-West, Three Sisters, Richmond, Middleburg, Steynsburg, Molteno, Dordrecht, Indwe, Elliot, Maclear to RSA/Transkei border at Tsolo and Return. Subject to the condition that no persons may be picked up on the forward journey after leaving Mfuleni and on the return journey no persons may be set down before reaching Mfuleni. P95 Mfuleni - Gatyana _____ From Mfuleni taxi rank in Eerste River then left into Hindle Road right onto R300 onto N1 along Graaff Reinet, Cradock, Tarkastad, Queenstown pass through turn left over the bridge into Cofimvaba right into Tsomo along Ngqamakhwe, Ndabkazi, Gcuma, Idutywa until Gatyana and return to the same place. Q78 Mfuleni - Idutywa _____ From Mfuleni taxi rank in Main Road left into Eersteriver Way left into Rotterdam Road left into Middle Road right into R300 onto N1 along into Beaufort West right into R61, Cofimvaba turn right to Tsomo, Mggamakwe, Butterworth, Idutywa and return along the same route. T83 Mfuleni - East London _____ From Mfuleni Public Transport Interchange, situated c/o Mfuleni Main Road and Nqubelani Road, right into Mfuleni Main Road, left into Eerste River Way, left into Faure - Klipfontein Road, left into Hindle Road, right onto the R300, onto the N1 proceed along the N1 to Beaufort West, right into R61 towards Graaff - Reinet, turn right into Port Elizabeth, through Jansenville, Somerset East, Adelaide, Alice, Fort Beaufort, Madala, King Williams Town, Bisho, Mdantshane, East London and return along the same route. T84 Mfuleni - Willowvale _____ From Mfuleni Public Transport Interchange, situated c/o Mfuleni Main Road and Nqubelani Road, right into Mfuleni Main Road, left into Eerste River Way, left into Faure - Klipfontein Road,left into Hindle Road, right onto the R300, onto the N1 proceed along the N1 to Beaufort West, right into R61 Cofimvaba, turn right into Tsomo, Ngqamakwe, Butterworth, Idutywa, turn right R410 Gatyane, Shunshine Rand Willowvale and return.

Mfuleni - Matatiele

From Mfuleni, R300, N1, Laingsburg, Beaufort West, Graaffreinet,

Craddock, Middleburg, Steynsburg, Molteno, Elliot, Indwe, Maclear, Tsolo, Qumbu, Mount Fletcher, Mataiele. OP.8313291. (2) Mqikela Mtutuzeli Nelson MN ID No 7206225548086. (3) District: VREDENBURG. Postal address: P.O. BOX 1314, VREDENBURG, 7380. (4) NEW APPLICATION. (5) 1 x 16 passengers. (6) The conveyance of taxi passengers. (7) Authority: Minibus service _____ Long distance -----925 Vredenburg - Malmesbury From taxi rank at Jacob Sadie Street Vredenburg left into Stephen Street left into Saldanha Road right into Main Road till R45 to Hopefield further up on R45 till N7 intersection onto N7 till Malmesbury and return along the same route. 849 Vredenburg - Langebaan _____ From taxi rank at Jacob Sadie Street Vredenburg left into Stephen Street left into Salndanha Road right into Main Street till R45 right to Spoornet Head Office left into R27 right into Langebaan right into Main Road Langebaan and return along the same route. J42 Vredenburg - Mount Fletcher -------From the taxi rank in Vredenburg in Stephan street, right in Mark Street to the highway to the R27 crossing over the R27 intersection, Langebaan Way, over Hopefield, to Moorressburg, Riebeeck West, Tulbagh, Ceres, Laingsburg, Leeu-Gamka, Aberdeen, Graaff-Reinet, Middelburg, Steynsburg, Molteno, Dordrecht, Indwe, Elliotsdale, Ugie, Maclear to Mount Fletcher taxi rank and return. J41 Vredenburg - Engcobo _____ From taxi rank at Vredenburg in Stephen Street right into Mark Street into Main Street till the R27 crossing cross R27 to Langebaan Road cross Hopefiled to Moorreesburg, Riebeeck West, Tulbagh, Ceres, Laingsburg, Leeu Gamka, Aberdeen, Graaff-Reinet, Cradock, Tarkastad, Queenstown, Cofimvaba to Engcobo to taxi and return along the same route. 078 Vredenburg - Mossgass ------From Community Hall at Louwville right into Moclond Street right into Suikerbos Avenue left into Anemone Street right onto R45 proceed to Spoornet head office proceed to Portnet head office right to Duferco proceed to Mossgass Project and return along the same route. U34 Vredenburg - Willowvale _____ From taxi rank in Vredenburg proceed to Langebaan, Hopefield, Riebeeck -West on the N1 to Worcester, Touwsriver, Laingsburg, Leeu Gamka, Beaufort West, Aberdeen, Graaf Reinet, Cradock, Tarkastad, Engcobo, Comfimvaba, Tsomo, Butterworth, Idutywa to Willowvale and return along the same route. OP.8313306. (2) DYANI SIYABULELA S ID No 7403035676088. (3) District: KUILSRIVIER. Postal address: 42273 XELELA STREET, MAKHAZA, KHAYELITSHA, 7785. (4) Additional Authority, Permit No. 1782431/1 from DYANI SIYABULELA S (13 x passengers, district: KUILSRIVIER). (5) 1 x 13 passengers. (6) The conveyance of taxi passengers. (7) Authority:

Permit No. 1782431/1 K28 Mfuleni - Athlone K29 Mfuleni - Mowbray _____ K31 Mfuleni - Via Wynberg/Claremont ------K32 Mfuleni - Wynberg _____ Additional Authority -----E57 Mfuleni - Port Elizabeth From taxi rank in Mfuleni, into Main Road, right into Eerste River Way, left onto N2, along N2 to Port Elizabeth, left into Ibhayi, over Uitenhage Road, into Ntshekisa Road, left into Norbongo Road to taxi rank at Njoli Square Port Elizabeth and return along the same route. E56 Mfuleni - Maclear _____ From taxi rank in Mfuleni, into Main Road, left into Eerste River Way, left into Rotterdam Road, left into Hindle Road, right onto R300, onto N1, along N1 to Hanover, right into R56, along R56 to taxi rank in Maclear and return along the same route. E55 Mfuleni - Umtata _____ From taxi rank in Mfuleni, into Main Road, left into Eerste River Way, left into Rotterdam Road, left into Hindle Road, right onto R300, onto N1, along N1 to Beaufort West, right into R61, along R61 to Umtata which becomes Main Road Umtata, to taxi rank in Main Road Umtata and return along the same route. M56 Mfuleni - Tsolo _____ From Mfuleni Via Paarl, Worcester, Touwsriver, Laingsburg, Leeu-Gamka, Beaufort-West, Three Sisters, Richmond, Middleburg, Steynsburg, Molteno, Dordrecht, Indwe, Elliot, Maclear to RSA/Transkei Border at Tsolo and return.Subject to the condition that no persons may be picked up on the forward journey after leaving Mfuleni and on the return journey no persons may be set down before reaching Mfuleni. P95 Mfuleni - Gatyana _____ From Mfuleni taxi rank in Eerste River then left into Hindle Road right onto R300 onto N1 along Graaff Reinet, Cradock, Tarkastad, Queenstown pass through turn left over the bridge into Cofimvaba right into Tsomo along Ngqamakhwe, Ndabkazi, Gcuma, Idutywa until Gatyana and return to the same place. Q78 Mfuleni - Idutywa _____ From Mfuleni taxi rank in Main Road left into Eersteriver Way left into Rotterdam Road left into Middle Road right into R300 onto N1 along into Beaufort West right into R61, Cofimvaba turn right to Tsomo, Mgqamakwe, Butterworth, Idutywa and return along the same route. T83 Mfuleni - East London ------From Mfuleni Public Transport Interchange, situated c/o Mfuleni Main Road and Nqubelani Road, right into Mfuleni Main Road, left into Eerste River Way, left into Faure - Klipfontein Road, left into Hindle Road, right onto the R300, onto the N1 proceed along the N1 to Beaufort West, right into R61 towards Graaff - Reinet, turn right into Port Elizabeth, through

Jansenville, Somerset East, Adelaide, Alice, Fort Beaufort, Madala, King Williams Town, Bisho, Mdantshane, East London and return along the same route. T84 Mfuleni - Willowvale From Mfuleni Public Transport Interchange, situated c/o Mfuleni Main Road and Nqubelani Road, right into Mfuleni Main Road, left into Eerste River Way, left into Faure - Klipfontein Road, left into Hindle Road, right onto the R300, onto the N1 proceed along the N1 to Beaufort West, right into R61 Cofimvaba, turn right into Tsomo, Ngqamakwe, Butterworth, Idutywa, turn right R410 Gatyane, Shunshine Rand Willowvale and return. OP.8313307. (2) DYANI SIYABULELA S ID No 7403035676088. (3) District: KUILSRIVIER. Postal address: 42273 XELELA STREET, MAKHAZA, KHAYELITSHA, 7785. (4) Additional Authority, Permit No. 1784529/2 from DYANI SIYABULELA S (14 x passengers, district: KUILSRIVIER). (5) 1 x 14 passengers. (6) The conveyance of taxi passengers. (7) Authority: Permit No. 1784529/2 K28 Mfuleni - Athlone ------K29 Mfuleni - Mowbray _____ K32 Mfuleni - Wynberg -----Additional Authority _____ See Additional Authority reference number: 8313306 for detailed route. OP.8313308. (2) NEKU SIKHUMBUZO ADVOCATE SA ID No 6209105733084. (3) District: WYNBERG. Postal address: B1737 WHITE CITY, NYANGA, 7755. (4) NEW APPLICATION. (5) 1 x 22 passengers. (6) The conveyance of taxi passengers. (7) Authority: Minibus _____ 17 Nyanga - Cape Town _____ From taxi rank at Nyanga, right into Emms Drive, right into Sithandatu Street, left into Ntlangano Street, into Borchards Quarry Road, left onto N2, which becomes Settlers Way, Eastern Boulevard, left into Oswald Pirow Road, right into Top Deck Cape Town railway station and return along the same route. 171 Nyanga - Sea Point _____ From taxi rank at Nyanga, right into Emms Drive, right into Sithandatu Street, left into Ntlangano Street, left into Terminus Road, into Borchards Quarry Road, left onto N2, along N2 which becomes Settlers Way, Eastern Boulevard, left into Oswald Pirow Road, right into Top Deck Cape Town railway station off-loading only, left into Oswald Pirow Road, left into Hertzog Boulevard, left into Heerengracht, right into Hans Strydom

Street, left into Buitenkant Street, right into Strand Street, right into Chiappini Street, left into Somerset Road, along Somerset Road which becomes Main Road Sea Point to Regent Street Sea Point around circle in Queens Road Sea Point and return along the same route. 608 Nyanga - Mowbray

From taxi rank at Nyanga, right into Emms Drive, right into Terminus Road, left into Ntlangamiso Street, left into Ny5, right into Ny6, left into Ny108, into Klipfontein Road, along Klipfontein Road which becomes Durban Road, into Peters Road, right into Main Road, along Main Road which becomes Victoria Road along Victoria Road which becomes Sir Lowry Road to drop-off opposite Good Hope Centre Cape Town and return along the same route. OP.8313317. (2) Said Reshad S ID No 7701315112082. (3) District: WYNBERG. Postal address: 10 Winter Crescent, Greenhaven, Athlone, 7764. (4) NEW APPLICATION. (5) 1 x 6 passengers. (6) The conveyance of other. (7)Authority: Charter Services _____ From pick up points within a radius of 35 kilometres from place of business situated at 10 Winter Crescent, Greenhaven, Athlone to points within the Western Cape and return. Tourist Services _____ From pick up points within a radius of 35 kilometres from place of business situated at 10 Winter Crescent, Greenhaven, Athlone to points within the Western Cape and return. OP.8313319. (2) Said Reshad S ID No 7701315112082. (3) District: WYNBERG. Postal address: 10 Winter Crescent, Greenhaven, Athlone, 7764. (4) NEW APPLICATION. (5) 1 x 6 passengers. (6) The conveyance of other. (7)Authority: Charter Services _____ Tourist Services See reference number :8313317 for detailed route. OP.8313323. (2) BAM MZUVUMILE THEOD MT ID No 6709105813083. (3) District: CALEDON. Postal address: 62 MBEKA STREET, XOLA NALEDI, GRABOUW, 7160. (4) Additional Authority, Permit No. 514910/17 from BAM MZUVUMILE THEOD MT (15 x passengers, district: CALEDON). (5) 1 x 15 passengers. (6) The conveyance of taxi passengers. (7) Authority: Permit No. 514910/17 H71 Grabouw - Mqanduli _____ 627 Grabouw - Mount Fletcher -----N57 Grabouw - Umtata _____ 850 Grabouw - Matatiele ------T22 Grabouw - Qumbu ------964 Grabouw - Khayelitsha ------698 Grabouw - Hermanus _____ 848 Rooidakke Camp Grabouw - Grabouw _____ 847 Rooidakke Camp Grabouw - Grabouw ------F31 Grabouw - Grabouw _____ F32 Grabouw - Grabouw _____

844 Beverley Hill Camp Grabouw - Grabouw _____ F08 Grabouw - Somerset West _____ 699 Grabouw - Villiersdorp ------700 Grabouw - Viljoenshoop Road _____ E92 Molteno Farms Grabouw - Grabouw ------800 Grabouw - Houw Hoek _____ 981 Grabouw - Kleinmond _____ 981 Grabouw - Kleinmond _____ F46 Grabouw - Botriver _____ Charter Service ------Scholar service _____ Additional Authority _____ T52 Grabouw - Elliotdale _____ From Grabouw proceed to Villiersdorp left onto R321 along R321 through Villiersdopr along r43 right onto N1, R61, Laingsburg, Beaufort West, Graaf Reinet, Pearston, Somerset East, Bedfort, Adelaide, Fort Beaufort, Alice, Qonce, Qumrha, Butterworth, Idutywa, Umtata, Mqaunduli, Elliotdale and return via the same route. G32 Grabouw - Matatiele _____ From Taxi rank in Grabouw, into Main Road, along Main Road, left onto N2, along N2 to Kokstad, left into R56 to Taxi rank in Matatiele and return along the same route. Grabouw - Clanwilliam _____ From taxi rank at the plain to Worcester Street into Main Road to N2 right along N2 Somerset West N2, along N2 then left R44 Stellenbosch, along R44 Wellington Malan Soetendal R44, Hermon Hale Manshof, Porterville, R44 along to N7 then right to Citrusdal to N7 to Clanwilliam and return along the same route. Grabouw - Tsolo _____ From taxi rank at the Plain Grabouw, left into Main Road Grabouw along Main Road untill the N2, right into the N2 to left at R300 along joining N1 tollgate along to Worcester, De Doorns, Touwsriver, Laingsburg, Prince Albert Road, Leeu Gamka, Beaufort West, turn right on R61 Aberdeen, left to R396 along Lady Frere, Askeaton along R396 to Cala, Cala Pass R393 along to Elliot join R56 to Ugie right through to Maclear and turn right to R396 to Tsolo and return on the same route. Grabouw - Swellendam _____ From taxi rank in Grabouw into Main Road along, main Road left onto N2 Caledon, Riversonderend, N2, Swellendam left to Main Road Swellendam then right to Mall and return the same route.

OP.8313334. (2) GCINA SIBUSISO S ID No 8602105960087. (3) District: WYNBERG. Postal address: TR 403 BONGANI STREET, SITE B, KHAYELITSHA, 7784. (4) NEW APPLICATION. (5) 1 x 7 passengers. (6) The conveyance of other. (7) Authority: Scholars Services _____ From their places of residences in Khayelitsha, Guguletu to their respective school namely Shalom Kids Nursery and Aftercare and return along the same route. Timetable _____ Morning: 06h00 - 06h30 Afternoon: 14h00 - 18h00 OP.8313335. (2) ESAU CHARLENE JOYCE CJ ID No 6909290264080. (3) District: MALMESBURY. Postal address: B1 13TH AVENUE, DARLING, DARLING, 7345. (4) NEW APPLICATION. (5) 1 x 19 passengers. (6) The conveyance of other. (7)Authority: Charter Services _____ From pick up points within a radius of 35 kilometres from place of business situated at no.B1 13th Avenue , Darling to points within the Republic of South Africa and return. OP.8313351. (2) THOMPSON CAROLUS KAREL CK ID No 5707265175088. (3) District: VREDENDAL. Postal address: HAARLEMSTRAAT 33, VREDENDAL, VREDENDAL, 8160. (4) NEW APPLICATION. (5) 1 x 5 passengers. (6) The conveyance of taxi passengers. (7) Authority: Q15 Vredendal - Vanrhynsdorp From taxi rank in Waterkant Street left into Rivier Street right into Voortrekker Street which become the R27 and proceed into Vanrhynsdorp and return along the same route. D84 Vredendal - Lutzville Pad Vredendal _____ Vanaf Taxi Staanplek te Waterkantstraat Vredendal, in Loopstraat, links in Voortrekkerstraat, regs in Kerkstraat, langs Kerkstraat wat R363 word, langs R363, in by plase tot by Plaas Baklei geleë op die Lutzville Pad te Vredendal en terug oor dieselfde roete. D86 Vredendal - Klawer Road Vredendal ------From taxi rank at Waterkant Street, Vredendal proceed into Loop Street right into Voortrekker Street along Voor trekker Street which becomes R27 along the R27 right onto R362 proceed to farms until Kleinrivier Farm situated on the Klawer Road at Vredendal and return along the same route. OP.8313373. (2) SALI MKHOSELI DONALD M.D ID No 7207045865080. (3) District: BELLVILLE. Postal address: 748 HOBOHOBO STREET, BROWN'S FARM, PHILLIPI, 7785 C/O BLOEWATA P O BOX 1112, KRAAIFONTEIN, 7570. (4) Additional Authority, Permit No. 1788165/5 from SALI MKHOSELI DONALD M.D (13 x passengers, district: BELLVILLE). (5) 1 x 13 passengers. (6) The conveyance of taxi passengers. (7) Authority: Permit No. 1788165/5 1 Bellville - Durbanville ------2 Bellville - Nyanga -----4 Bellville - Mowbray

_____ 175 Bellville - Eversdal ------404 Bellville - Bloekombos _____ 405 Bellville - Bloekombos _____ 601 Bellville - Welgemoed 602 Bellville - Welgemoed -----P54 Bellville - Cape Gate Mall Long Distance Services _____ G30 Bellville - Umtata J24 Bellville - East London ------M42 Bellville - East London Additional Authority _____ F77 Bellville - Mitchells Plain _____ From taxi rank in Bellville, into Charl Malan Street, right into Voortrekker Road, right into R300, along R300, left into AZ Berman Road, right into Imperial Road, right into First Avenue to Mitchells Plain taxi rank Mitchells Plain and return along the same route. K92 Bellville - Stellenbosch _____ From taxi rank in Bellville, into Charl Malan Street, right into Voortrekker Road, right into R300, along R300, left into AZ Berman Road, right into Imperial Road, right into First Avenue to Mitchells Plain taxi rank Mitchells Plain and return along the same route. K57 Bellville - Lower Cross Roads ------From taxi rank at Bellville right into Charl Malan Street right into Belrail Road right into Modderdam Road left into Borchards Quarry Road right into Ny108 left into Owen Road left into M5 Drive proceed to Phillipi Ngulube Road left Symphony Road proceed right Stock Road left Ngwebeba Road and return the same route. Q56 Bellville - Lower Cross Roads From Bellville interchange Modderdam Road left Stellenbosch Road right to M171 to Symphony Way turn left Nondlwana Road Ntloyiya Road right Qaqnzi Street left to Lower Cross Roads taxi rank. P72 Bellville - Somara Machel ------From Bellville interchange right into Bellrail Road, Modderdam Road, left into Borchards Quarry, right Miller N5, right into Ny 6, left into Ny 108, left into Ny 1, right Lansdowne left in Duinefontein Ext, left into Vanguard Drive, left into Oliver tambo drive to rank and return along the same route. P55 Bellville - Tyger Valley Mall via Tyger Waterfront _____ From Bellville public transport interchange, left into Bellrail Road, right into Charl Malan, left Voortrekker Road, right into Durban Road, left into Bill Bezuidenhout, right into Frans Conradie, (drop off only at

Woodbridge Shopping Centre and Tyger Waterfront area, right into Tyger Valley Mall and return along the same route. P56 Bellville - Vredekloof ------From Bellville public transport interchange, Bellrail Road, left Modderdam Road, right Voortrekker Road, left into Old Paarl, left into Bill Bezuidenhout, right into Suikerbossie Road, left into Old Oak, right into Eversdal/Stellenryk, right into De Bron, right into Vredekloof, left into Boulevard Road, right into De Bron Road and return along the same route. 124 Bellville - Cape Town _____ From taxi rank in Suid Street Bellville, right into Charl Malan Street, left into Voortrekker Road, along Voortrekker Road through Parow, Goodwood, Maitland and Salt River, into Russel Street, right into Sir Lowry Road, right into Oswald Pirow Street to Top Deck Cape Town railway station Cape Town and return along the same route. (drop-off only) J33 Bellville - Century City Via N1 _____ From Bellville taxi rank into South Street, right into Durban Road, left onto N1 Freeway, left into Sable Road, right into Ratanga Road and right into Century City taxi rank and return along the same route. F43 Bellville - Atlantis _____ From taxi rank at Bellville railway station Bellville, into South Road, right into Durban Road, along Durban Road which becomes Willie van Schoor Road, along Willie van Schoor Road which becomes Durbanville Road, along Durbanville Road, at circle in Durbanville into Koeberg Road, into Adderley Street, into R304, along R304 to Atlantis, left into Reygersdal Road, right into Wesfleur circle, left into taxi rank at Wesfleur Atlantis and return along the same route. Q74 Bellville - Ceres _____ From Bellville taxi rank Charl Malan road, Voortrekker Road, R300, N1, Klapmuts road to Wellington road, R303 past Hermon, Tulbagh, Wolsely to Ceres and return along the same route. Drop off only. N73 Bellville - Du Noon _____ From Bellville taxi rank into Charl Malan left into Voortrekker right into Durban Road into Frans Conradie into McIntyre, into Plattekloof Road into Potsdam into Du Noon taxi rank and return along the same route. R94 Bellville - Robertson _____ From Bellville station transport interchange off Bellrail Road, left into Bellrail Road, right into Charl Malan Street, left into Voortrekker Road, right into Durban Road (no pick up & drop offs) right onto N1 off-ramp onto the N1 via Hoog street, left into Hoog Street via Worcester via R60 right into Robertson taxi rank and return along the same route. H56 Bellville - Hermanus From taxi rank at Bellville Charl Malan Street right into Voortrekker Street right into R300 left into N2 along N2 to Somerset West, Grabouw, Botriver left into Hawston, Zwelihlena Hermanus taxi rank and return along the same route. H57 Bellville - Worcester

From taxi rank at Bellville left into Charl Malan Street right into Voortrekker Street left into R300 Kuilsriver National Road right N1 pass

Paarl till first robot till Worcester turn right into Brandweg Road along Rabie Avenue left into Tulbach Street till taxi rank at the corner of Baring and Tulbach Street at Worcester and return along the same route. K91 Bellville - George _____ From Bellville interchange, right into Voortrekker Road, R300, N2, Somerset West, Grabouw, Caledon, Heidelberg, Mossel Bay to George taxi rank and return along the same route. T7 Bellville - Sterkspruit _____ From Bellville Station Transport Interchange off Bellrail Road, left into Bellrail Road, right into Charl Malan Street, left into Voortrekker Road, right into Durban Road, (No pick up and drop offs) right onto N1 off-ramp onto the N1, via Paarl, Worcester, Laingsburg, Beaufort West, Three Sisters, Richmond, Hanover, Venterstad, Burgersdorp, Aliwal North to Sterkspruit and return along the same route. T11 Bellville - Matatiele _____ From Bellville Station Transport Interchange off Bellrail Road, left into Bellrail Road, right into Charl Malan Street, left into Voortrekker Road, right into Durban Road, (No pick up and drop offs) right onto N1 off-ramp onto the N1, via Paarl, Worcester, Laingsburg, Beaufort West, Three Sisters, Richmond, Hanover, Middelburg, Steynsburg, Molteno, Dordrecht, Elliot, Ugie, Maclear, Mount Fletcher to Matatiele and return along the same route. T12 Bellville - Cala _____ From Bellville Station Transport Interchange off Bellrail Road, left into Bellrail Road, right into Charl Malan Street, left into Voortrekker Road, right into Durban Road, (No pick up and drop offs) right onto N1 off-ramp onto the N1, via Paarl, Worcester, Laingsburg, Beaufort West, Aberdeen, Graaf Reinet, Cradock, Tarkastad, Queenstown, Lady Frere to Cala and return along the same route. T13 Bellville - Willowvale _____ From Bellville Station Transport Interchange off Bellrail Road, left into Bellrail Road, right into Charl Malan Street, left into Voortrekker Road, right into Durban Road, (No pick up and drop offs) right onto N1 off-ramp onto the N1, via Paarl, Worcester, Laingsburg, Beaufort West, Aberdeen, Graaf Reinet, Cradock, Tarkastad, Queenstown, Cofimvaba, Tsomo, Ngqamakwe, Centane to Willowvale and return along the same route. T3 Bellville - Matatiele _____ From Bellville Station Transport Interchange off Bellrail Road, left into Bellrail Road, right into Charl Malan Street, left into Voortrekker Road, right into Durban Road, (No pick up and drop offs) right onto N1 off-ramp onto the N1 via Paarl, Worcester, Laingsburg, Beaufort West, Aberdeen, Graaff Reinet, Middelburg, Steynsburg, Molteno, Dordrecht, Indwe, Elliot, Ugie, Maclear, Mount Fletcher to Matatiele and return along the same route. T4 Bellville - Matatiele _____ From Bellville Station Transport Interchange off Bellrail Road, left into

From Bellville Station Transport Interchange off Bellrail Road, left into Bellrail Road, right into Charl Malan Street, left into Voortrekker Road, right into Durban Road, (No pick up and drop offs) right onto N1 off-ramp onto the N1, via Paarl, Worcester, Laingsburg, Beaufort West, Aberdeen, Graaff Reinet, Cradock, Tarkastad, Queenstown, Lady Frere, Cala, Elliot, Ugie, Maclear, Mount Fletcher to Matatiele and return along the same route. T5 Bellville - Umtata

From Bellville Station Transport Interchange off Bellrail Road, left into Bellrail Road, right into Charl Malan Street, left into Voortrekker Road, right into Durban Road, (No pick up and drop offs) right onto N1 offramp onto the N1, via Paarl, Worcester, Laingsburg, Beaufort West, Aberdeen, Graaff Reinet, Middelburg, Steynsburg, Cradock, Sada, Queenstown, Lady Frere, Cofimvaba, Tsomo, Engcobo, Dordrecht, Indwe, Ugie, Maclear, Tsolo, Qumbu, Mount Frere, Mount Fletcher, Matatiele, Kokstad, Pearston, Adelaide, Fort Beaufort, Alice, Peddie, King Williamstown, East London, Butterworth, Centane, Idutywa, Willowvale to Umtata and return along the same route. T6 Bellville - King Williams Town

~

From Bellville Station Transport Interchange off Bellrail Road, left into Bellrail Road, right into Charl Malan Street, left into Voortrekker Road, right into Durban Road, (No pick up and drop offs) right onto N1 off-ramp onto the N1, via Paarl, Worcester, Laingsburg, Beaufort West, Aberdeen, Graaff Reinet, Cradock, Tarkastad, Queenstown, Cathacart, Stutterheim to King Williams Town and return along the same route. K90 Bellville - King William's Town

From Bellville - Interchange into Charl Malan (Rt) Voortrekker Road (Lt) R300 - (Rt) N1 proceed over N1 past Paarl, Worcester, De Doorns, Touwsriver, Laingsburg, Beaufort West, (Rt) into R61 past Aberdeen, Graaff Reinet, proceed past Bedford, Adelaide, Fort Beaufort, proceed over R63 turn - (Lt) High Street to Alice taxi rank. (Lt) R63 to Keiskammahoek taxi rank Opposite Post Office, Proceed with R352 to Tandala - (Lt) N2. Proceed along N2 (Rt) to Wellington Street to King William's Town taxi rank and return along the same route. T8 Bellville - Lady Frere

From Bellville Station Transport Interchange off Bellrail Road, left into Bellrail Road, right into Charl Malan Street, left into Voortrekker Road, right into Durban Road, (No pick up and drop offs) right onto N1 off-ramp onto the N1, via Paarl, Worcester, Laingsburg, Beaufort West, Aberdeen, Graaff Reinet, Cradock, Tarkastad, Queenstown to Lady Frere and return along the same route.

T10 Bellville - Idutywa

From Bellville Station Transport Interchange off Bellrail Road, left into Bellrail Road, right into Charl Malan Street, left into Voortrekker Road, right into Durban Road, (No pick up and drop offs) right onto N1 off-ramp onto the N1, via Paarl, Worcester, Laingsburg, Beaufort West, Aberdeen, Graaff Reinet, Cradock, Tarkastad, Queenstown, Cofimvaba, Tsomo, Ngqamakwe, Butterworth to Idutywa and return along the same route. U61 Bellville - Bonnievale

From Bellville Station Transport, left into Bellrail Road, right Charl Malan, left into Voortrekker Road, right into Durban Road, right onto N1 Off - Ramp onto N1 proceed straight along the N1 to Paarl, Worcester, Robertson past Ashton turn right to Bonnievale and return along the same route.

U63 Bellville - Polokwane

From Bellville Station Transport, left into Bellrail Road, right Charl

No. 38964 469

Malan, left into Voortrekker Road, right into Durban Road, right onto N1 Off - Ramp onto N1 proceed straight along the N1 to Paarl, Worcester, Laingsburg, Beaufort West, Three Sisters, Richmond, Hanover, Colesburg, Bloemfontein, Kroonstad, Johannesburg, Pretoria to Polokwane and return along the same route. U64 Bellville - Durban From Bellville Station Transport, left into Bellrail Road, right Charl Malan, left into Voortrekker Road, right into Durban Road, right onto N1 Off - Ramp onto N1 proceed straight along the N1 to Paarl, Worcester, Laingsburg, Beaufort West, Richmond, Hanover, Middelburg, Steynsburg, Molteno, Dodrecht, Indwe, Elliot, Ugie, Maclear, Mount Fletcher, Matatiele, Kokstad to Durban and return along the same route. T16 Bellville - Port Elizabeth _____ From Bellville Station Transport Interchange off Bellrail Road, left into Bellrail Road, right into Charl Malan Street, left into Voortrekker Road, right into Durban Road, (No pick up and drop offs) right onto N1 off-ramp onto the N1, via Paarl, Worcester, Ashton, Swellendam, Heidelberg, George, Knysna, Plettenberg Bay to Port Elizabeth and return along the same route. Bellville - East London _____ From Bellville Interchange into Charl Malan street into Voortrekker road , left into R300, into the N1 pass Paarl, Worcester, Laingsburg, Beaufort West to Graaf Reinette, right to Port Elizabeth though Jansenville, Somerset East, Adelaide Fort Beaufort, Madala, Alice, King wiliams Town to East London and return along the same route Bellville - Moorreesburg From Bellville taxi rank join Durban road, Pass Durbanville to N7, Malmesbury to Moorreesburg and return R93 Bellville - Malmesbury _____ From Bellville taxi rank, Charl Malan Street, left Voortrekker road, left Vanguard drive, right to Langa taxi rank and return along the same route. U58 Bellville - Villiersdorp _____ From Bellville Station Transport, right into Bellrail Road, left into Robert Sobukwe Road, right into Voortrekker Road which becomes Strand Road, which becomes Van Riebeeck Road (R102) left onto the N2 proceed straight along the N2 to Grabouw to Villiersdorp and return along the same route. P51 Bellville - Langa ------From Bellville taxi rank, Charl Malan Street, left Voortrekker road, left Vanguard drive, right to Langa taxi rank and return along the same route. M42 Bellville - East London _____ From Bellville via Paarl, Worcester, Touwsriver, Laingsburg, Leeu Gamka, Beaufort West, Aberdeen, Pearston, Somerset East, Cookhouse, Adelaide, Fort Beaufort, Alice, Middeldrift, Keiskammahoek, King William's Town, Bisho to East London and return along the same route. R94 Bellville - Robertson _____ From Bellville station transport interchange off Bellrail Road, left into Bellrail Road, right into Charl Malan Street, left into Voortrekker Road,

right into Durban Road (no pick up & drop offs) right onto N1 off-ramp onto the N1 via Hoog street, left into Hoog Street via Worcester via R60 right into Robertson taxi rank and return along the same route. Bellville - Vredendal

From Bellville taxi rank join Durban road, pass Durbanville to N7, Malmesbury, Moorreesburg, Piketberg, Citrusdal, Clanwilliam, Klawer to Vredendal and return along the same route.

OP.8313374. (2) SOGA DE KOK D ID No 5804255455081. (3) District: BELLVILLE. Postal address: P O BOX 112, WALLACEDENE, KRAAIFONTEIN, 7750 c/o BLOEWATA P O BOX 1112, KRAAIFONTEIN, 7570. (4) Additional Authority, Permit No. 1793831/3 from SOGA DE KOK D (14 x passengers, district: BELLVILLE). (5) 1 x 14 passengers. (6) The conveyance of taxi passengers. (7) Authority:

Permit No. 1793831/3 40 Bellville - Wallacedene 1 Bellville - Durbanville 405 Bellville - Bloekombos 175 Bellville - Eversdal 56 Bellville - Vredekloof Additional Authority 174 Bellville - Matatiele

From Bellville Station Transport Interchange off Bellrail Road, left into Bellrail Road, right into Charl Malan Street, left into Voortrekker Road, right into Durban Road, (No pick up and drop offs) right onto N1 off-ramp onto the N1, via Paarl, Worcester, Laingsburg, Beaufort West, Aberdeen, Graaff Reinet, Cradock, Tarkastad, Queenstown, Lady Frere, Cala, Elliot, Ugie, Maclear, Mount Fletcher to Matatiele and return along the same route.

T5 Bellville - Umtata

From Bellville Station Transport Interchange off Bellrail Road, left into Bellrail Road, right into Charl Malan Street, left into Voortrekker Road, right into Durban Road, (No pick up and drop offs) right onto N1 offramp onto the N1, via Paarl, Worcester, Laingsburg, Beaufort West, Aberdeen, Graaff Reinet, Middelburg, Steynsburg, Cradock, Sada, Queenstown, Lady Frere, Cofimvaba, Tsomo, Engcobo, Dordrecht, Indwe, Ugie, Maclear, Tsolo, Qumbu, Mount Frere, Mount Fletcher, Matatiele, Kokstad, Pearston, Adelaide, Fort Beaufort, Alice, Peddie, King Williamstown, East London, Butterworth, Centane, Idutywa, Willowvale to Umtata and return along the same route. T6 Bellville - King Williams Town

TO DELLVITTE KING WITTIAMS TOWN

From Bellville Station Transport Interchange off Bellrail Road, left into Bellrail Road, right into Charl Malan Street, left into Voortrekker Road, right into Durban Road, (No pick up and drop offs) right onto N1 offramp onto the N1, via Paarl, Worcester, Laingsburg, Beaufort West, Aberdeen, Graaff Reinet, Cradock, Tarkastad, Queenstown, Cathacart, Stutterheim to King Williams Town and return along the same route. T7 Bellvile - Sterkspruit -----

From Bellville Station Transport Interchange off Bellrail Road, left into Bellrail Road, right into Charl Malan Street, left into Voortrekker Road, right into Durban Road (No pick up and drop offs) right onto N1 off-ramp onto the N1, via Paarl, Worcester, Laingsburg, Beaufort West, Three Sisters, Richmond, Hanover, Venterstad, Burgersdorp, Aliwal North to Sterkspruit and return along the same route. T8 Bellville - Lady Frere ------From Bellville Sation Transport Interchange off Bellrail Road, left into Bellrail Road, right into Charl Malan Street, left into Voortrekker Road, right into Durban Road, (No pick up and drop offs) right onto N1 off-ramp onto the N1, via Paarl, Worcester, Laingsburg, Beaufort West, Aberdeen, Graaff Reinet, Cradock, Tarkastad, Queenstown to Lady Frere and return along the same route. T10 Bellville - Idutywa ------From Bellville Station Transport Interchange off Bellrail Road, left into Bellrail Road, right into Charl Malan Street, left into Voortrekker Road, right into Durban Road, (No pick up and drop offs) right onto N1 offramp onto the N1, via Paarl, Worcester, Laingsburg, Beaufort West, Aberdeen, Graaff Reinet, Cradock, Tarkastad, Queenstown, Cofimvaba, Tsomo, Ngqamakwe, Butterworth to Idutywa and return along the same route. T11 Bellville - Matatiele _____ From Bellville Station Transport Interchange off Bellrail Road, left into Bellrail Road, right into Charl Malan Street, left into Voortrekker Road, right into Durban Road, (No pick up and drop offs) right onto n1 offramp onto N1, via Paarl, Worcester, Laingsburg, Beaufort West, Three Sisters, Richmond, Hanover, Middelburg, Steynsburg, Molteno, Dordrecht, Elliot, Ugie, Maclear, Mount Fletcher to Matatiele and return along the same route. T3 Bellville - Matatiele From Bellville Station Transport Interchange off Bellrail Road, left into Bellrail Road, right into Charl Malan Street, left into Voortrekker Road, right into Durban Road, (No pick up and drop offs) right onto N1 off-ramp onto the N1 via Paarl, Worcester, Laingsburg, Beaufort West, Aberdeen, Graaff Reinet, Middelburg, Steynsburg, Molteno, Dordrecht, Indwe, Elliot, Ugie, Maclear, Mount Fletcher to Matatiele and return along the same route. T12 Bellville - Cala _____ From Bellville Station Transport Interchange off Bellrail Road, left into Bellrail Road, right into Charl Malan Street, left into Voortrekker Road, right into Durban Road, (No pick up and drop offs) right onto N1 off-ramp onto the N1, via Paarl, Worcester, Laingsburg, Beaufort West, Aberdeen, Graaff Reinet, Cradock, Tarkastad, Queenstown, Lady Frere to Cala and return along the same route. T13 Bellville - Willowvale ------From Bellville StationTransport Interchange off Bellrail Road, left into Bellrail Road, right into Charl Malan Street, left into Voortrekker Road, right into Durban Road, (No pick up and drop offs) right onto N1 off-ramp onto the N1, via Paarl, Worcester, Laingsburg, Beaufort West, Aberdeen,

Graaff Reinet, Cradock, Tarkastad, Queenstown, Cofimvaba, Tsomo, Ngqamkwe, Centane to Willowvale and return along the same route. T14 Bellville - Umtata _____

From Bellville Station Transport INterchang off Bellrail Road, left into Bellrail Road, right into Charl Malan Street, left into Voortrekker Road, right into Durban Road, (No pick up and drop offs) right onto N1 offramp onto the N1, via Paarl, Worcester, Laingsburg, Beaufort West, Aberdeen, Graaff Reinet, Cradock, Tarkastad, Queenstown, Cofimvaba, Tsomo, Ngqamakwe, Centane, Willowvale, Idutywa, Elliotdale, Mqanduli to Umtata and return along the same route. J23 Bellville - East London From Bellville Station Transport INterchang off Bellrail Road, left into Bellrail Road, right into Charl Malan Street, left into Voortrekker Road, right into Durban Road, (No pick up and drop offs) right onto N1 offramp onto the N1, via Paarl, Worcester, Laingsburg, Beaufort West, Aberdeen, Graaff Reinet, Cradock, Tarkastad, Queenstown, Cofimvaba, Tsomo, Nggamakwe, Centane, Willowvale, Idutywa, Elliotdale, Mganduli to Umtata and return along the same route. G30 Bellville - Umtata -----From taxi rank at Bellville in Charl Malan Street right into Voortrekker Street left onto R300 right onto N1 along N1 proceed until Beaufort West right onto R61 along R61 and proceed until Aberdeen left onto R57 and proceed unti graaf-Reinet right onto R62 along R61 until taxi rank at Umtata and return along the same route. M42 Bellville - East London From Bellville interchange, right into Voortrekker Road, R300, N2, Somerset West, Grabouw, Caledon, Heidelberg, Mossel Bay to George taxi rank and return along the same route. Q74 Bellville - Ceres ------From Bellville taxi rank Charl Malan road, Voortrekker Road, R300, N1, Klapmuts road to Wellington road, R303 past Hermon, Tulbagh, Wolsely to Ceres and return along the same route. Drop off only. R94 Bellville - Robertson _____ From Bellville station transport interchange off Bellrail Road, left into Bellrail Road, right into Charl Malan Street, left into Voortrekker Road, right into Durban Road (no pick up & drop offs) right onto N1 off-ramp onto the N1 via Hoog street, left into Hoog Street via Worcester via R60 right into Robertson taxi rank and return along the same route. H56 Bellville - Hermanus _____ From taxi rank at Bellville Charl Malan Street right into Voortrekker Street right into R300 left into N2 along N2 to Somerset West, Grabouw, Botriver left into Hawston, Zwelihlena Hermanus taxi rank and return along the same route. K91 Bellville - George _____ From Bellville interchange, right into Voortrekker Road, R300, N2, Somerset West, Grabouw, Caledon, Heidelberg, Mossel Bay to George taxi rank and return along the same route. U63 Bellville - Polokwane _____ From Bellville Station Transport, left into Bellrail Road, right Charl Malan, left into Voortrekker Road, right into Durban Road, right onto N1 Off - Ramp onto N1 proceed straight along the N1 to Paarl, Worcester,

Laingsburg, Beaufort West, Three Sisters, Richmond, Hanover, Colesburg,

Bloemfontein, Kroonstad, Johannesburg, Pretoria to Polokwane and return along the same route. U64 Bellville - Durban _____ From Bellville Station Transport, left into Bellrail Road, right Charl Malan, left into Voortrekker Road, right into Durban Road, right onto N1 Off - Ramp onto N1 proceed straight along the N1 to Paarl, Worcester, Laingsburg, Beaufort West, Richmond, Hanover, Middelburg, Steynsburg, Molteno, Dodrecht, Indwe, Elliot, Ugie, Maclear, Mount Fletcher, Matatiele, Kokstad to Durban and return along the same route. OP.8313375. (2) CEKISO RUBIN R ID No 6903175811081. (3) District: BELLVILLE. Postal address: 14139 MTSHAWU STREET, WALLACEDENE, KRAAIFONTEIN, 7570 c/o BLOEWATA P O BOX 1112, KRAAIFONTEIN, 7570. (4) Additional Authority, Permit No. 1528638/8 from CEKISO RUBIN R (15 x passengers, district: BELLVILLE). (5) 1 x 15 passengers. (6) The conveyance of taxi passengers. (7) Authority: Permit No. 1528638/8 1 - BELLVILLE - DURBANVILLE _____ 2 - BELLVILLE - NYANGA _____ 4 - BELLVILLE - MOWBRAY ------40 - BELLVILLE - WALLACEDENE _____ 175 - BELLVILLE - EVERSDAL 405 - BELLVILLE - BLOEKOMBOS _____ 602 - BELLVILLE - WELGEMOED ------Additional Authority _____ T4 Bellville - Matatiele _____ From Bellville Station Transport Interchange off Bellrail Road, left into Bellrail Road, right into Charl Malan Street, left into Voortrekker Road, right into Durban Road, (No pick up and drop offs) right onto N1 off-ramp onto the N1, via Paarl, Worcester, Laingsburg, Beaufort West, Aberdeen, Graaff Reinet, Cradock, Tarkastad, Queenstown, Lady Frere, Cala, Elliot, Ugie, Maclear, Mount Fletcher to Matatiele and return along the same route. T5 Bellville - Umtata _____ From Bellville Station Transport Interchange off Bellrail Road, left into Bellrail Road, right into Charl Malan Street, left into Voortrekker Road, right into Durban Road, (No pick up and drop offs) right onto N1 offramp onto the N1, via Paarl, Worcester, Laingsburg, Beaufort West, Aberdeen, Graaff Reinet, Middelburg, Steynsburg, Cradock, Sada, Queenstown, Lady Frere, Cofimvaba, Tsomo, Engcobo, Dordrecht, Indwe, Ugie, Maclear, Tsolo, Qumbu, Mount Frere, Mount Fletcher, Matatiele, Kokstad, Pearston, Adelaide, Fort Beaufort, Alice, Peddie, King Williamstown, East London, Butterworth, Centane, Idutywa, Willowvale to Umtata and return along the same route. T6 Bellville - King Williams Town -----From Bellville Station Transport Interchange off Bellrail Road, left into

Bellrail Road, right into Charl Malan Street, left into Voortrekker Road, right into Durban Road, (No pick up and drop offs) right onto N1 offramp onto the N1, via Paarl, Worcester, Laingsburg, Beaufort West, Aberdeen, Graaff Reinet, Cradock, Tarkastad, Queenstown, Cathacart, Stutterheim to King Williams Town and return along the same route. T7 Bellville - Sterkspruit

From Bellville Station Transport Interchange off Bellrail Road, left into Bellrail Road, right into Charl Malan Street, left into Voortrekker Road, right into Durban Road (No pick up and drop offs) right onto N1 off-ramp onto the N1, via Paarl, Worcester, Laingsburg, Beaufort West, Three Sisters, Richmond, Hanover, Venterstad, Burgersdorp, Aliwal North to Sterkspruit and return along the same route.

T8 Bellville - Lady Frere

From Bellville Sation Transport Interchange off Bellrail Road, left into Bellrail Road, right into Charl Malan Street, left into Voortrekker Road, right into Durban Road, (No pick up and drop offs) right onto N1 off-ramp onto the N1, via Paarl, Worcester, Laingsburg, Beaufort West, Aberdeen, Graaff Reinet, Cradock, Tarkastad, Queenstown to Lady Frere and return along the same route.

T10 Bellville - Idutywa

From Bellville Station Transport Interchange off Bellrail Road, left into Bellrail Road, right into Charl Malan Street, left into Voortrekker Road, right into Durban Road, (No pick up and drop offs) right onto N1 offramp onto the N1, via Paarl, Worcester, Laingsburg, Beaufort West, Aberdeen, Graaff Reinet, Cradock, Tarkastad, Queenstown, Cofimvaba, Tsomo, Ngqamakwe, Butterworth to Idutywa and return along the same route. T11 Bellville - Matatiele

From Bellville Station Transport Interchange off Bellrail Road, left into Bellrail Road, right into Charl Malan Street, left into Voortrekker Road, right into Durban Road, (No pick up and drop offs) right onto n1 offramp onto N1, via Paarl, Worcester, Laingsburg, Beaufort West, Three Sisters, Richmond, Hanover, Middelburg, Steynsburg, Molteno, Dordrecht, Elliot, Ugie, Maclear, Mount Fletcher to Matatiele and return along the same route.

T3 Bellville - Matatiele

From Bellville Station Transport Interchange off Bellrail Road, left into Bellrail Road, right into Charl Malan Street, left into Voortrekker Road, right into Durban Road, (No pick up and drop offs) right onto N1 off-ramp onto the N1 via Paarl, Worcester, Laingsburg, Beaufort West, Aberdeen, Graaff Reinet, Middelburg, Steynsburg, Molteno, Dordrecht, Indwe, Elliot, Ugie, Maclear, Mount Fletcher to Matatiele and return along the same route.

T12 Bellville - Cala

From Bellville Station Transport Interchange off Bellrail Road, left into Bellrail Road, right into Charl Malan Street, left into Voortrekker Road, right into Durban Road, (No pick up and drop offs) right onto N1 off-ramp onto the N1, via Paarl, Worcester, Laingsburg, Beaufort West, Aberdeen, Graaff Reinet, Cradock, Tarkastad, Queenstown, Lady Frere to Cala and return along the same route.

T13 Bellville - Willowvale

From Bellville StationTransport Interchange off Bellrail Road, left into

Bellrail Road, right into Charl Malan Street, left into Voortrekker Road, right into Durban Road, (No pick up and drop offs) right onto N1 off-ramp onto the N1, via Paarl, Worcester, Laingsburg, Beaufort West, Aberdeen, Graaff Reinet, Cradock, Tarkastad, Queenstown, Cofimvaba, Tsomo, Ngqamkwe, Centane to Willowvale and return along the same route. T14 Bellville - Umtata

From Bellville Station Transport Interchange off Bellrail Road, left into Bellrail Road, right into Charl Malan Street, left into Voortrekker Road, right into Durban Road, (No pick up and drop offs) right onto N1 offramp onto the N1, via Paarl, Worcester, Laingsburg, Beaufort West, Aberdeen, Graaff Reinet, Cradock, Tarkastad, Queenstown, Cofimvaba, Tsomo, Ngqamakwe, Centane, Willowvale, Idutywa, Elliotdale, Mqanduli to Umtata and return along the same route. J23 Bellville - East London

From Bellville Station Transport INterchang off Bellrail Road, left into Bellrail Road, right into Charl Malan Street, left into Voortrekker Road, right into Durban Road, (No pick up and drop offs) right onto N1 offramp onto the N1, via Paarl, Worcester, Laingsburg, Beaufort West, Aberdeen, Graaff Reinet, Cradock, Tarkastad, Queenstown, Cofimvaba, Tsomo, Ngqamakwe, Centane, Willowvale, Idutywa, Elliotdale, Mqanduli to Umtata and return along the same route.

G30 Bellville - Umtata

From taxi rank at Bellville in Charl Malan Street right into Voortrekker Street left onto R300 right onto N1 along N1 proceed until Beaufort West right onto R61 along R61 and proceed until Aberdeen left onto R57 and proceed unti graaf-Reinet right onto R62 along R61 until taxi rank at Umtata and return along the same route.

M42 Bellville - East London

From Bellville interchange, right into Voortrekker Road, R300, N2, Somerset West, Grabouw, Caledon, Heidelberg, Mossel Bay to George taxi rank and return along the same route. Q74 Bellville - Ceres

From Bellville taxi rank Charl Malan road, Voortrekker Road, R300, N1, Klapmuts road to Wellington road, R303 past Hermon, Tulbagh, Wolsely to Ceres and return along the same route. Drop off only. R94 Bellville - Robertson

From Bellville station transport interchange off Bellrail Road, left into Bellrail Road, right into Charl Malan Street, left into Voortrekker Road, right into Durban Road (no pick up & drop offs) right onto N1 off-ramp onto the N1 via Hoog street, left into Hoog Street via Worcester via R60 right into Robertson taxi rank and return along the same route. H56 Bellville - Hermanus

From taxi rank at Bellville Charl Malan Street right into Voortrekker Street right into R300 left into N2 along N2 to Somerset West, Grabouw, Botriver left into Hawston, Zwelihlena Hermanus taxi rank and return along the same route.

K91 Bellville - George

From Bellville interchange, right into Voortrekker Road, R300, N2, Somerset West, Grabouw, Caledon, Heidelberg, Mossel Bay to George taxi rank and return along the same route. U63 Bellville - Polokwane

_____ From Bellville Station Transport, left into Bellrail Road, right Charl Malan, left into Voortrekker Road, right into Durban Road, right onto N1 Off - Ramp onto N1 proceed straight along the N1 to Paarl, Worcester, Laingsburg, Beaufort West, Three Sisters, Richmond, Hanover, Colesburg, Bloemfontein, Kroonstad, Johannesburg, Pretoria to Polokwane and return along the same route. U64 Bellville - Durban _____ From Bellville Station Transport, left into Bellrail Road, right Charl Malan, left into Voortrekker Road, right into Durban Road, right onto N1 Off - Ramp onto N1 proceed straight along the N1 to Paarl, Worcester, Laingsburg, Beaufort West, Richmond, Hanover, Middelburg, Steynsburg, Molteno, Dodrecht, Indwe, Elliot, Ugie, Maclear, Mount Fletcher, Matatiele, Kokstad to Durban and return along the same route. OP.8313376. (2) MNTUNA CAROL NTOMBANA CN ID No 6309300675088. (3) District: BELLVILLE. Postal address: PO BOX 33052, NYANGA EAST, NYANGA EAST, 7755 c/o BLOEWATA P O BOX 1112, KRAAIFONTEIN, 7570. (4) Additional Authority, Permit No. 1837090/0 from MNTUNA CAROL NTOMBANA CN (13 \times passengers, district: BELLVILLE). (5) 1 x 13 passengers. (6) The conveyance of taxi passengers. (7) Authority: Permit No. 1837090/0 172.Bloekombos - Wallacedene - Bellville -----G14.Bloekombos - Durbanville _____ G13.Bloekombos - Kraaifontein station Kraaifontein 466.Bloekombos - Wallacedene 467.Bloekombos - Bellville ------468.Bloekombos - Durbanville _____ Additional Authority -----Bloekombos - East London -----From Bloekombos taxi rank, via N2, Somerset, Heidelberg, Grabouw, Caledon, Swellendam, Riviersonderend, Mosselbay, George, and Port Elizabeth, Port Alfred to East London and return along the same route. Bloekombos - East London From Bloekombos taxi rank, via N1, Paarl, Worcester, Ashton, Robertson, Swellendam, Heidelberg, George, Kynsna, Plettenberg Bay, Port Elizabeth, Port Alfred to East London and return along the same route. Bloekombos - Matatiele _____ From Bloekombos taxi rank, Join N1, Paarl, Worcester, Laingsburg, Beaufort West, Aberdeen, Graaf - Reinet, Middelburg, Steynburg, Molteno, Dodrecht, Indwe, Elliot, Ugie, Maclear, Mount Fletcher to Matatiele and return along the same route. Bloekombos - Matatiele _____ From Bloekombos taxi rank, Join N1, Paarl, Worcester, Laingsburg, Beaufort West, Aberdeen, Graaf-Reinet, Cradock, Tarkastad, Queenstown,

Lady Frere, Cala, Elliot, Ugie, Maclear, Mount Fletcher to Matatiele and return along the same route. Bloekombos - Keiskamahoek _____ From Bloekombos taxi rank, join N1, Paarl, Worcester, Laingsburg, Beaufort West, Aberdeen, Graaf-Reinet, Pearston, Cookhouse, Fort Beaufort, Alice, Peddie to Keiskamahoek and return along the same route. Bloekombos - Cala _____ From Bloekombos taxi rank, join N1, Paarl, Worcester, Laingsburg, Beaufort West, Aberdeen, Graaf-Reinet, Cradock, Tarkastad, Queenstown, Lady Frere to Cala and return along the same route. Bloekombos - Umtata ------From Bloekombos taxi rank, join N1, Paarl, Worcester, Laingsburg, Beaufort West, Aberdeen, Graaf-Reinet, Cradock, Tarkastad, Queenstown, Cofimvaba, Tsomo, Ngqamakhwe, Butterworth, Centane, Idutywa, Elliotdale, Mqanduli to Umata and return along the same route. Bloekombos - Willowvale _____ From Bloekombos, join N1, Paarl, Worcester, Laingsburg, Beaufort West, Aberdeen, Graaf-Reinet, Cradock, Tarkastad, Queenstown, Cofimvaba, Tsomo, Gcuwa, Ngqamakhwe, Centane to Willowvale and return along the same route. Bloekombos - Port Elizabeth _____ From Bloekombos taxi rank, via N2, Kleinmond, Hermanus, Gans Bay, Riviersondered, Swellendam, Heidelberg, Riversdale, George, Knysna, Plettenberg Bay, Humansdorp to Port Elizabeth and return along the same route. Bloekombos - Kimberley ------From Bloekombos taxi rank, via N1, Paarl, Worcester, Laingsburg, Beaufort West, Three Sisters, Victoria West, Britstown, Strydenburg, Hopetown to Kimberley and return along the same route. Bloekombos - Umtata _____ From Bloekombos taxi rank, via N1, Paarl, Worcester, Laingsburg, Beaufort West, Aberdeen, Graaf-Reinet, Middelburg, Steynsburg, Three Sisters, Hanover, Colesburg, Burgersdorp, Aliwal North, Sterkspruit, Cradock, Sada, Queenstown, Lady Frere, Cofimvaba, Tsomo, Engcobo, Dodrecht, Indwe, Ugie, Maclear, Tsolo, Qumbu, Mount Frere, Mount Fletcher, Matatiele, Kokstad, Pearston, Adelaide, Fort Beaufort, Alice, Peddie, King William's Town, East London, Butterworth, Centane, Idutywa, Willowvale to Umtata and return along the same route. Bloekombos - Sterkspruit From Bloekombos taxi rank, via N1, Paarl, Worcester, Laingsburg, Beaufort West, Three Sisters, Richmond, Hanover, Colesburg, Venterstad, Burgersdorp, Aliwal North, Sterkspruit to Tele-Bridge and return along the same route. Bloekombos - Stutterheim From Bloekombos taxi rank, join N1, Paarl, Worcester, Laingsburg, Beaufort West, Aberdeen, Graaf-Reinet, Pearston, Somerset East, Cookhouse, Bedford, Adelaide, Fort Beaufort, Alice, King William's Town to Stutterheim and return along the same route. Bloekombos - Port Elizabeth _____

From Bloekombos taxi rank, join N1, Paarl, Worcester, Ashton, Robertson, Grabouw, Hermanus, Riviersonderend, Swellendam, Heidelberg, Riversdale, George, Knysna, Plettenberg Bay to Port Elizabeth and return along the same route. Bloekombos - Durban ------From Bloekombos taxi rank, join N1, Paarl, Worcester, Laingsburg, Beaufort West, Aberdeen, Graaf-Reinet, Cradock, Tarkastad, Queenstown, Cofimvaba, Engcobo, Umtata, Qumbu, Mount Frere, Mount Ayliff, Brooks Nek, Harding, Port Shepstone to Durban and return along the same route. Bloekombos - Matatiele ------From Bloekombos taxi rank, join N1, Paarl, Worcester, Laingsburg, Beaufort West, Three Sisters, Richmond, Hanover, Middelburg, Steynsburg, Molteno, Dodrecht, Elliot, Ugie, Maclear, Mount Fletcher to Matatiele and return along the same route. Bloekombos - Johannesburg _____ From Bloekombos taxi rank, join N1, Paarl, Worcestrer, Laingsburg, Beaufort West, Colesburg, Bloemfontein, Kroonstad to Johannesburg and return along the same route. Bloekombos - Worcester _____ From Bloekombos taxi rank, to N1, Paarl to Worcester taxi rank and return. Bloekombos - Hermanus _____ From Bloekombos taxi rank, left Old Paarl Road, straight and left into Kuis Road, right Protea Road join Cecil Morgan Road, straight to Amandel Road, to Diedrikkie Road right to Langverwacht Road, right Van Riebeeck Road, straight to N2 Somerset, Strand, Grabouw to Hermanus taxi rank and return. Bloekombos - George _____ From Bloekombos taxi rank, join N1, Paarl, Worcester, Robertson, Ashton, Swellendam, Heidelberg, Riversdale, Mossel Bay to George and return along the same route. OP.8313377. (2) DUDUMASHE ZINIKELE Z ID No 7406166515082. (3) District: CAPE TOWN. Postal address: 28-839 LEEDS STREET, DUNOON, MILNERTON, 7441. (4) NEW APPLICATION. (5) 1 x 16 passengers. (6) The conveyance of taxi passengers. (7) Authority: V4 Du Noon - Mthatha _____ From Du Noon taxi rank turn left to Potsdam Road via Koeberg Road to N1, Paarl, Worcester, Laingsburg, Beaufort West, Graaff Reinet, Cradock, Tarkastad, Queenstown, Lady Frere, Cala, Ngcobo, Cofimvaba, Tsomo, Ngqamakhwe, Butterworth, Centane, Willowvale, Idutywa, Mthatha and return. V5 Du Noon - Ugie From Du Noon taxi rank turn left to Potsdam Road via Koeberg Road to N1, Paarl, Worcester, Laingsburg, Beaufort West, Three Sisters, Richmond, Middleburg, Steynsburg, Molteno, Elliot, Ugie and return. V6 Du Noon - Tsolo _____ From Du Noon taxi rank turn left to Potsdam Road via Koeberg Road to N1, Paarl, Worcester, Laingsburg, Beaufort West, Graaff Reinet, Cradock,

Tarkastad, Queenstown, Lady Frere, Cala, Ngcobo, Elliot, Ugie, Maclear, Mthatha, Tsolo and return. V7 Du Noon - Mount Fletcher From Du Noon taxi rank turn left to Potsdam Road via Koeberg Road to N1, Paarl, Worcester, Laingsburg, Molteno, Indwe, Lady Frere, Cala, Elliot, Ugie, Mthatha, Tsolo, Maclear, Mount Fletcher and return. V8 Du Noon - Port Elizabeth ------From Du Noon taxi rank turn left to Potsdam Road via Koeberg Road to N2, Somerset West, Caledon, Riviersonderend, Swellendam, Mosselbay, George, Knysna, Plettenberg Bay, Port Elizabeth and return. V9 Du Noon - King Williamstown From Du Noon taxi rank turn left to Potsdam Road via Koeberg Road to N1, Paarl, Worcester, Laingsburg, Beaufort West, Cookhouse, Bedford, Adelaide, King Williamstown and return. V10 Du Noon - Willowvale ------From Du Noon taxi rank turn left to Potsdam Road via Koeberg Road to N1, Paarl, Worcester, Laingsburg, Beaufort West, Graaff Reinet, Queenstown, Sada, Cookhouse, Bedford, Adelaide, King Williamstown, Peddie, Kei River Butterworth, Cofimvaba, Tsomo, Ngcobo, Idutywa, Willowvale and return. V11 Du Noon - Sterkspruit -----From Du Noon taxi rank turn left to Potsdam Road via Koeberg Road to N1, Paarl, Laingsburg, Beaufort West, Richmond, Hanover, Colesburg, Venterstad, Burgerdorp, Aliwal North, Sterkspruit and return. V12 Du Noon - Taung ------From Du Noon taxi rank turn right to Potsdam Road to N7, Malmesbury, Morreesburg, Klawer, Van Rhynsdorp, Calvinia, Brandvlei, Keimos, Upington, Khathu, Kuruman, Vryburg, Taung and return. V13 Du Noon - Pretoria _____ From Du Noon taxi rank turn left to Potsdam Road via Koeberg Road to N1, Paarl, Worcester, Laingsburg, Beaufort West, Richmond, Hanover, Colesburg, Winburg, Bloemfontein, Venterburg, Kroonstad, Vandabuyl Park, Sasolburg, Johannesburg, Pretoria and return. OP.8313379. (2) SALI MKHOSELI DONALD M.D ID No 7207045865080. (3) District: BELLVILLE. Postal address: 748 HOBOHOBO STREET, BROWN'S FARM, PHILLIPI, 7785 C/O BLOEWATA P O BOX 1112, KRAAIFONTEIN, 7570. (4) Additional Authority, Permit No. 1796745/4 from SALI MKHOSELI DONALD M.D (15 x passengers, district: BELLVILLE). (5) 1 x 15 passengers. (6) The conveyance of taxi passengers. (7) Authority: Permit No. 1796745/4 MINIBUS-TAXI SERVICE 1 BELLVILLE - DURBANVILLE _____ 40 BELLVILLE - WALLACEDENE 404 BELLVILLE - BLOEKOMBOS ------2 BELLVILLE - NYANGA _____

4 Bellville - Mowbray _____ 601 Bellville - Welgemoed _____ 602 Bellville - Welgemoed H57 Bellville - Worcester _____ LONG DISTANCE SERVICE _____ G30 BELLVILLE - UMTATA ------Additional Authority _____ Bloekombos - East London _____ From Bloekombos taxi rank, via N2, Somerset, Heidelberg, Grabouw, Caledon, Swellendam, Riviersonderend, Mosselbay, George, and Port Elizabeth, Port Alfred to East London and return along the same route. Bloekombos - East London _____ From Bloekombos taxi rank, via N1, Paarl, Worcester, Ashton, Robertson, Swellendam, Heidelberg, George, Kynsna, Plettenberg Bay, Port Elizabeth, Port Alfred to East London and return along the same route. Bloekombos - Matatiele _____ From Bloekombos taxi rank, Join N1, Paarl, Worcester, Laingsburg, Beaufort West, Aberdeen, Graaf - Reinet, Middelburg, Steynburg, Molteno, Dodrecht, Indwe, Elliot, Ugie, Maclear, Mount Fletcher to Matatiele and return along the same route. Bloekombos - Matatiele _____ From Bloekombos taxi rank, Join N1, Paarl, Worcester, Laingsburg, Beaufort West, Aberdeen, Graaf-Reinet, Cradock, Tarkastad, Queenstown, Lady Frere, Cala, Elliot, Ugie, Maclear, Mount Fletcher to Matatiele and return along the same route. Bloekombos - Keiskamahoek _____ From Bloekombos taxi rank, join N1, Paarl, Worcester, Laingsburg, Beaufort West, Aberdeen, Graaf-Reinet, Pearston, Cookhouse, Fort Beaufort, Alice, Peddie to Keiskamahoek and return along the same route. Bloekombos - Cala _____ From Bloekombos taxi rank, join N1, Paarl, Worcester, Laingsburg, Beaufort West, Aberdeen, Graaf-Reinet, Cradock, Tarkastad, Queenstown, Lady Frere to Cala and return along the same route. Bloekombos - Umtata _____ From Bloekombos taxi rank, join N1, Paarl, Worcester, Laingsburg, Beaufort West, Aberdeen, Graaf-Reinet, Cradock, Tarkastad, Queenstown, Cofimvaba, Tsomo, Ngqamakhwe, Butterworth, Centane, Idutywa, Elliotdale, Mqanduli to Umata and return along the same route. Bloekombos - Willowvale From Bloekombos, join N1, Paarl, Worcester, Laingsburg, Beaufort West, Aberdeen, Graaf-Reinet, Cradock, Tarkastad, Queenstown, Cofimvaba, Tsomo, Gcuwa, Ngqamakhwe, Centane to Willowvale and return along the same route.

From Bloekombos taxi rank, via N2, Kleinmond, Hermanus, Gans Bay, Riviersondered, Swellendam, Heidelberg, Riversdale, George, Knysna, Plettenberg Bay, Humansdorp to Port Elizabeth and return along the same route. Bloekombos - Kimberley _____ From Bloekombos taxi rank, via N1, Paarl, Worcester, Laingsburg, Beaufort West, Three Sisters, Victoria West, Britstown, Strydenburg, Hopetown to Kimberley and return along the same route. Bloekombos - Umtata -----From Bloekombos taxi rank, via N1, Paarl, Worcester, Laingsburg, Beaufort West, Aberdeen, Graaf-Reinet, Middelburg, Steynsburg, Three Sisters, Hanover, Colesburg, Burgersdorp, Aliwal North, Sterkspruit, Cradock, Sada, Queenstown, Lady Frere, Cofimvaba, Tsomo, Engcobo, Dodrecht, Indwe, Ugie, Maclear, Tsolo, Qumbu, Mount Frere, Mount Fletcher, Matatiele, Kokstad, Pearston, Adelaide, Fort Beaufort, Alice, Peddie, King William's Town, East London, Butterworth, Centane, Idutywa, Willowvale to Umtata and return along the same route. Bloekombos - Sterkspruit _____ From Bloekombos taxi rank, via N1, Paarl, Worcester, Laingsburg, Beaufort West, Three Sisters, Richmond, Hanover, Colesburg, Venterstad, Burgersdorp, Aliwal North, Sterkspruit to Tele-Bridge and return along the same route. Bloekombos - Stutterheim _____ From Bloekombos taxi rank, join N1, Paarl, Worcester, Laingsburg, Beaufort West, Aberdeen, Graaf-Reinet, Pearston, Somerset East, Cookhouse, Bedford, Adelaide, Fort Beaufort, Alice, King William's Town to Stutterheim and return along the same route. Bloekombos - Port Elizabeth From Bloekombos taxi rank, join N1, Paarl, Worcester, Ashton, Robertson, Grabouw, Hermanus, Riviersonderend, Swellendam, Heidelberg, Riversdale, George, Knysna, Plettenberg Bay to Port Elizabeth and return along the same route. Bloekombos - Durban _____ From Bloekombos taxi rank, join N1, Paarl, Worcester, Laingsburg, Beaufort West, Aberdeen, Graaf-Reinet, Cradock, Tarkastad, Queenstown, Cofimvaba, Engcobo, Umtata, Qumbu, Mount Frere, Mount Ayliff, Brooks Nek, Harding, Port Shepstone to Durban and return along the same route. Bloekombos - Matatiele ------From Bloekombos taxi rank, join N1, Paarl, Worcester, Laingsburg, Beaufort West, Three Sisters, Richmond, Hanover, Middelburg, Steynsburg, Molteno, Dodrecht, Elliot, Ugie, Maclear, Mount Fletcher to Matatiele and return along the same route. Bloekombos - Johannesburg _____ From Bloekombos taxi rank, join N1, Paarl, Worcestrer, Laingsburg, Beaufort West, Colesburg, Bloemfontein, Kroonstad to Johannesburg and return along the same route. Bloekombos - Worcester ------

From Bloekombos taxi rank, to N1, Paarl to Worcester taxi rank and return. Bloekombos - Hermanus _____ From Bloekombos taxi rank, left Old Paarl Road, straight and left into Kuis Road, right Protea Road join Cecil Morgan Road, straight to Amandel Road, to Diedrikkie Road right to Langverwacht Road, right Van Riebeeck Road, straight to N2 Somerset, Strand, Grabouw to Hermanus taxi rank and return. Bloekombos - George _____ From Bloekombos taxi rank, join N1, Paarl, Worcester, Robertson, Ashton, Swellendam, Heidelberg, Riversdale, Mossel Bay to George and return along the same route. OP.8313380. (2) NGCANGO SIPHIWO S ID No 6206125285087. (3) District: BELLVILLE. Postal address: 4085 SAKHWATSHA STREET, LOWER CROSS ROADS, PHILLIPHI, 7785 C/O BLOEWATA P O BOX 1112, KRAAIFONTEIN, 7570. (4) Additional Authority, Permit No. 1785421/3 from NGCANGO SIPHIWO S (13 x passengers, district: BELLVILLE). (5) 1 x 13 passengers. (6) The conveyance of taxi passengers. (7) Authority: Permit No. 1785421/3 175 BELLVILLE - EVERSDAL ------404 BELLVILLE - BLOEKOMBOS _____ F77 BELLVILLE - MITCHELLS PLAIN _____ H56 BELLVILLE - HERMANUS _____ H57 BELLVILLE - WORCESTER 2 BELLVILLE - NYANGA _____ 4 BELLVILLE - MOWBRAY _____ K57 BELLVILLE - LOWER CROSS ROADS _____ Additional Authority _____ T4 Bellville - Matatiele _____ From Bellville Station Transport Interchange off Bellrail Road, left into Bellrail Road, right into Charl Malan Street, left into Voortrekker Road, right into Durban Road, (No pick up and drop offs) right onto N1 off-ramp onto the N1, via Paarl, Worcester, Laingsburg, Beaufort West, Aberdeen, Graaff Reinet, Cradock, Tarkastad, Queenstown, Lady Frere, Cala, Elliot, Ugie, Maclear, Mount Fletcher to Matatiele and return along the same route. T5 Bellville - Umtata

From Bellville Station Transport Interchange off Bellrail Road, left into Bellrail Road, right into Charl Malan Street, left into Voortrekker Road, right into Durban Road, (No pick up and drop offs) right onto N1 offramp onto the N1, via Paarl, Worcester, Laingsburg, Beaufort West, Aberdeen, Graaff Reinet, Middelburg, Steynsburg, Cradock, Sada, Queenstown, Lady Frere, Cofimvaba, Tsomo, Engcobo, Dordrecht, Indwe, Ugie, Maclear, Tsolo, Qumbu, Mount Frere, Mount Fletcher, Matatiele, Kokstad, Pearston, Adelaide, Fort Beaufort, Alice, Peddie, King Williamstown, East London, Butterworth, Centane, Idutywa, Willowvale to Umtata and return along the same route. T6 Bellville - King Williams Town

From Bellville Station Transport Interchange off Bellrail Road, left into Bellrail Road, right into Charl Malan Street, left into Voortrekker Road, right into Durban Road, (No pick up and drop offs) right onto N1 offramp onto the N1, via Paarl, Worcester, Laingsburg, Beaufort West, Aberdeen, Graaff Reinet, Cradock, Tarkastad, Queenstown, Cathacart, Stutterheim to King Williams Town and return along the same route. T7 Bellville - Sterkspruit

From Bellville Station Transport Interchange off Bellrail Road, left into Bellrail Road, right into Charl Malan Street, left into Voortrekker Road, right into Durban Road (No pick up and drop offs) right onto N1 off-ramp onto the N1, via Paarl, Worcester, Laingsburg, Beaufort West, Three Sisters, Richmond, Hanover, Venterstad, Burgersdorp, Aliwal North to Sterkspruit and return along the same route.

T8 Bellville - Lady Frere

From Bellville Sation Transport Interchange off Bellrail Road, left into Bellrail Road, right into Charl Malan Street, left into Voortrekker Road, right into Durban Road, (No pick up and drop offs) right onto N1 off-ramp onto the N1, via Paarl, Worcester, Laingsburg, Beaufort West, Aberdeen, Graaff Reinet, Cradock, Tarkastad, Queenstown to Lady Frere and return along the same route.

T10 Bellville - Idutywa

From Bellville Station Transport Interchange off Bellrail Road, left into Bellrail Road, right into Charl Malan Street, left into Voortrekker Road, right into Durban Road, (No pick up and drop offs) right onto N1 offramp onto the N1, via Paarl, Worcester, Laingsburg, Beaufort West, Aberdeen, Graaff Reinet, Cradock, Tarkastad, Queenstown, Cofimvaba, Tsomo, Ngqamakwe, Butterworth to Idutywa and return along the same route. T11 Bellville - Matatiele

From Bellville Station Transport Interchange off Bellrail Road, left into Bellrail Road, right into Charl Malan Street, left into Voortrekker Road, right into Durban Road, (No pick up and drop offs) right onto nl offramp onto Nl, via Paarl, Worcester, Laingsburg, Beaufort West, Three Sisters, Richmond, Hanover, Middelburg, Steynsburg, Molteno, Dordrecht, Elliot, Ugie, Maclear, Mount Fletcher to Matatiele and return along the same route.

T3 Bellville - Matatiele

From Bellville Station Transport Interchange off Bellrail Road, left into Bellrail Road, right into Charl Malan Street, left into Voortrekker Road, right into Durban Road, (No pick up and drop offs) right onto N1 off-ramp onto the N1 via Paarl, Worcester, Laingsburg, Beaufort West, Aberdeen, Graaff Reinet, Middelburg, Steynsburg, Molteno, Dordrecht, Indwe, Elliot, Ugie, Maclear, Mount Fletcher to Matatiele and return along the same route.

T12 Bellville - Cala

From Bellville Station Transport Interchange off Bellrail Road, left into Bellrail Road, right into Charl Malan Street, left into Voortrekker Road, right into Durban Road, (No pick up and drop offs) right onto N1 off-ramp onto the N1, via Paarl, Worcester, Laingsburg, Beaufort West, Aberdeen, Graaff Reinet, Cradock, Tarkastad, Queenstown, Lady Frere to Cala and return along the same route. T13 Bellville - Willowvale

From Bellville StationTransport Interchange off Bellrail Road, left into Bellrail Road, right into Charl Malan Street, left into Voortrekker Road, right into Durban Road, (No pick up and drop offs) right onto N1 off-ramp onto the N1, via Paarl, Worcester, Laingsburg, Beaufort West, Aberdeen, Graaff Reinet, Cradock, Tarkastad, Queenstown, Cofimvaba, Tsomo, Ngqamkwe, Centane to Willowvale and return along the same route. T14 Bellville - Umtata

From Bellville Station Transport Interchange off Bellrail Road, left into Bellrail Road, right into Charl Malan Street, left into Voortrekker Road, right into Durban Road, (No pick up and drop offs) right onto N1 offramp onto the N1, via Paarl, Worcester, Laingsburg, Beaufort West, Aberdeen, Graaff Reinet, Cradock, Tarkastad, Queenstown, Cofimvaba, Tsomo, Ngqamakwe, Centane, Willowvale, Idutywa, Elliotdale, Mqanduli to Umtata and return along the same route.

J23 Bellville - East London

From Bellville Station Transport Interchange off Bellrail Road, left into Bellrail Road, right into Charl Malan Street, left into Voortrekker Road, right into Durban Road, (No pick up and drop offs) right onto N1 offramp onto the N1, via Paarl, Worcester, Laingsburg, Beaufort West, Aberdeen, Graaff Reinet, Cradock, Tarkastad, Queenstown, Cofimvaba, Tsomo, Ngqamakwe, Centane, Willowvale, Idutywa, Elliotdale, Mqanduli to Umtata and return along the same route. G30 Bellville - Umtata

From taxi rank at Bellville in Charl Malan Street right into Voortrekker Street left onto R300 right onto N1 along N1 proceed until Beaufort West right onto R61 along R61 and proceed until Aberdeen left onto R57 and proceed unti graaf-Reinet right onto R62 along R61 until taxi rank at Umtata and return along the same route.

M42 Bellville - East London

From Bellville interchange, right into Voortrekker Road, R300, N2, Somerset West, Grabouw, Caledon, Heidelberg, Mossel Bay to George taxi rank and return along the same route. Q74 Bellville - Ceres

From Bellville taxi rank Charl Malan road, Voortrekker Road, R300, N1, Klapmuts road to Wellington road, R303 past Hermon, Tulbagh, Wolsely to Ceres and return along the same route. Drop off only. R94 Bellville - Robertson

From Bellville station transport interchange off Bellrail Road, left into Bellrail Road, right into Charl Malan Street, left into Voortrekker Road, right into Durban Road (no pick up & drop offs) right onto N1 off-ramp onto the N1 via Hoog street, left into Hoog Street via Worcester via R60 right into Robertson taxi rank and return along the same route. H56 Bellville - Hermanus

From taxi rank at Bellville Charl Malan Street right into Voortrekker Street right into R300 left into N2 along N2 to Somerset West, Grabouw, Botriver left into Hawston, Zwelihlena Hermanus taxi rank and return along the same route. K91 Bellville - George ------From Bellville interchange, right into Voortrekker Road, R300, N2, Somerset West, Grabouw, Caledon, Heidelberg, Mossel Bay to George taxi rank and return along the same route. U63 Bellville - Polokwane _____ From Bellville Station Transport, left into Bellrail Road, right Charl Malan, left into Voortrekker Road, right into Durban Road, right onto N1 Off - Ramp onto N1 proceed straight along the N1 to Paarl, Worcester, Laingsburg, Beaufort West, Three Sisters, Richmond, Hanover, Colesburg, Bloemfontein, Kroonstad, Johannesburg, Pretoria to Polokwane and return along the same route. U64 Bellville - Durban _____ From Bellville Station Transport, left into Bellrail Road, right Charl Malan, left into Voortrekker Road, right into Durban Road, right onto N1 Off - Ramp onto N1 proceed straight along the N1 to Paarl, Worcester, Laingsburg, Beaufort West, Richmond, Hanover, Middelburg, Steynsburg, Molteno, Dodrecht, Indwe, Elliot, Ugie, Maclear, Mount Fletcher, Matatiele, Kokstad to Durban and return along the same route. OP.8313381. (2) NTUNJA-LENGOBA NOMNIKELO N ID No 7409291192082. (3) District: BELLVILLE. Postal address: 14825 VALENTIA STREET, BLOEKOMBOS, KRAAIFONTEIN, 7570 c/o BLOEWATA P O BOX 1112, KRAAIFONTEIN, 7570. (4) Additional Authority, Permit No. 1790703/2 from NTUNJA-LENGOBA NOMNIKELO N (15 x passengers, district: BELLVILLE). (5) 1 x 15 passengers. (6) The conveyance of taxi passengers. (7) Authority: Permit No. 1790703/2 40 Bellville - Wallacedene _____ 175 Bellville - Eversdal _____ 404 Bellville - Bloekombos _____ From Bellville taxi rank Bellville, into Charl Malan Street, right into Voortrekker Road, left into Old Paarl Road, right into Northpine Drive, into Buitensingel, into Park Avenue, into Boesak Street, right into First Gate to Wallacedene, into Second Gate into Bloekombos and return along the same route. H56 Bellville - Hermanus -----_ _ _ _ _ _ . H57 Bellville - Worcester Additional Authority _____ T4 Bellville - Matatiele _____ From Bellville Station Transport Interchange off Bellrail Road, left into Bellrail Road, right into Charl Malan Street, left into Voortrekker Road, right into Durban Road, (No pick up and drop offs) right onto N1 off-ramp onto the N1, via Paarl, Worcester, Laingsburg, Beaufort West, Aberdeen, Graaff Reinet, Cradock, Tarkastad, Queenstown, Lady Frere, Cala, Elliot, Ugie, Maclear, Mount Fletcher to Matatiele and return along the same route.

T5 Bellville - Umtata

From Bellville Station Transport Interchange off Bellrail Road, left into Bellrail Road, right into Charl Malan Street, left into Voortrekker Road, right into Durban Road, (No pick up and drop offs) right onto N1 offramp onto the N1, via Paarl, Worcester, Laingsburg, Beaufort West, Aberdeen, Graaff Reinet, Middelburg, Steynsburg, Cradock, Sada, Queenstown, Lady Frere, Cofimvaba, Tsomo, Engcobo, Dordrecht, Indwe, Ugie, Maclear, Tsolo, Qumbu, Mount Frere, Mount Fletcher, Matatiele, Kokstad, Pearston, Adelaide, Fort Beaufort, Alice, Peddie, King Williamstown, East London, Butterworth, Centane, Idutywa, Willowvale to Umtata and return along the same route. T6 Bellville - King Williams Town

From Bellville Station Transport Interchange off Bellrail Road, left into Bellrail Road, right into Charl Malan Street, left into Voortrekker Road, right into Durban Road, (No pick up and drop offs) right onto N1 offramp onto the N1, via Paarl, Worcester, Laingsburg, Beaufort West, Aberdeen, Graaff Reinet, Cradock, Tarkastad, Queenstown, Cathacart, Stutterheim to King Williams Town and return along the same route.

T7 Bellville - Sterkspruit

-----.

From Bellville Station Transport Interchange off Bellrail Road, left into Bellrail Road, right into Charl Malan Street, left into Voortrekker Road, right into Durban Road (No pick up and drop offs) right onto N1 off-ramp onto the N1, via Paarl, Worcester, Laingsburg, Beaufort West, Three Sisters, Richmond, Hanover, Venterstad, Burgersdorp, Aliwal North to Sterkspruit and return along the same route. T8 Bellville - Lady Frere

From Bellville Sation Transport Interchange off Bellrail Road, left into Bellrail Road, right into Charl Malan Street, left into Voortrekker Road, right into Durban Road, (No pick up and drop offs) right onto N1 off-ramp onto the N1, via Paarl, Worcester, Laingsburg, Beaufort West, Aberdeen, Graaff Reinet, Cradock, Tarkastad, Queenstown to Lady Frere and return along the same route.

T10 Bellville - Idutywa

From Bellville Station Transport Interchange off Bellrail Road, left into Bellrail Road, right into Charl Malan Street, left into Voortrekker Road, right into Durban Road, (No pick up and drop offs) right onto N1 offramp onto the N1, via Paarl, Worcester, Laingsburg, Beaufort West, Aberdeen, Graaff Reinet, Cradock, Tarkastad, Queenstown, Cofimvaba, Tsomo, Ngqamakwe, Butterworth to Idutywa and return along the same route. T11 Bellville - Matatiele

From Bellville Station Transport Interchange off Bellrail Road, left into Bellrail Road, right into Charl Malan Street, left into Voortrekker Road, right into Durban Road, (No pick up and drop offs) right onto nl offramp onto N1, via Paarl, Worcester, Laingsburg, Beaufort West, Three Sisters, Richmond, Hanover, Middelburg, Steynsburg, Molteno, Dordrecht, Elliot, Ugie, Maclear, Mount Fletcher to Matatiele and return along the same route.

T3 Bellville - Matatiele

From Bellville Station Transport Interchange off Bellrail Road, left into Bellrail Road, right into Charl Malan Street, left into Voortrekker Road,

right into Durban Road, (No pick up and drop offs) right onto N1 off-ramp onto the N1 via Paarl, Worcester, Laingsburg, Beaufort West, Aberdeen, Graaff Reinet, Middelburg, Steynsburg, Molteno, Dordrecht, Indwe, Elliot, Ugie, Maclear, Mount Fletcher to Matatiele and return along the same route.

T12 Bellville - Cala

From Bellville Station Transport Interchange off Bellrail Road, left into Bellrail Road, right into Charl Malan Street, left into Voortrekker Road, right into Durban Road, (No pick up and drop offs) right onto N1 off-ramp onto the N1, via Paarl, Worcester, Laingsburg, Beaufort West, Aberdeen, Graaff Reinet, Cradock, Tarkastad, Queenstown, Lady Frere to Cala and return along the same route.

T13 Bellville - Willowvale

From Bellville StationTransport Interchange off Bellrail Road, left into Bellrail Road, right into Charl Malan Street, left into Voortrekker Road, right into Durban Road, (No pick up and drop offs) right onto N1 off-ramp onto the N1, via Paarl, Worcester, Laingsburg, Beaufort West, Aberdeen, Graaff Reinet, Cradock, Tarkastad, Queenstown, Cofimvaba, Tsomo, Ngqamkwe, Centane to Willowvale and return along the same route. T14 Bellville - Umtata

From Bellville Station Transport Interchange off Bellrail Road, left into Bellrail Road, right into Charl Malan Street, left into Voortrekker Road, right into Durban Road, (No pick up and drop offs) right onto N1 offramp onto the N1, via Paarl, Worcester, Laingsburg, Beaufort West, Aberdeen, Graaff Reinet, Cradock, Tarkastad, Queenstown, Cofimvaba, Tsomo, Ngqamakwe, Centane, Willowvale, Idutywa, Elliotdale, Mqanduli to Umtata and return along the same route. J23 Bellville - East London

From Bellville Station Transport Interchange off Bellrail Road, left into Bellrail Road, right into Charl Malan Street, left into Voortrekker Road, right into Durban Road, (No pick up and drop offs) right onto N1 offramp onto the N1, via Paarl, Worcester, Laingsburg, Beaufort West, Aberdeen, Graaff Reinet, Cradock, Tarkastad, Queenstown, Cofimvaba, Tsomo, Ngqamakwe, Centane, Willowvale, Idutywa, Elliotdale, Mqanduli to Umtata and return along the same route. G30 Bellville - Umtata

From taxi rank at Bellville in Charl Malan Street right into Voortrekker Street left onto R300 right onto N1 along N1 proceed until Beaufort West right onto R61 along R61 and proceed until Aberdeen left onto R57 and proceed unti graaf-Reinet right onto R62 along R61 until taxi rank at Umtata and return along the same route.

M42 Bellville - East London

From Bellville via Paarl, Worcester, Touwsriver, Laingsburg, Leeu Gamka, Beaufort West, Aberdeen, Pearston, Somerset East, Cookhouse, Adelaide, Fort Beaufort, Alice, Middeldrift, Keiskammahoek, King William's Town, Bisho to East London and return along the same route. Q74 Bellville - Ceres

From Bellville taxi rank Charl Malan road, Voortrekker Road, R300, N1, Klapmuts road to Wellington road, R303 past Hermon, Tulbagh, Wolsely to Ceres and return along the same route. Drop off only. R94 Bellville - Robertson -----

From Bellville station transport interchange off Bellrail Road, left into Bellrail Road, right into Charl Malan Street, left into Voortrekker Road, right into Durban Road (no pick up & drop offs) right onto N1 off-ramp onto the N1 via Hoog street, left into Hoog Street via Worcester via R60 right into Robertson taxi rank and return along the same route. H56 Bellville - Hermanus _____ From taxi rank at Bellville Charl Malan Street right into Voortrekker Street right into R300 left into N2 along N2 to Somerset West, Grabouw, Botriver left into Hawston, Zwelihlena Hermanus taxi rank and return along the same route. K91 Bellville - George _____ From Bellville interchange, right into Voortrekker Road, R300, N2, Somerset West, Grabouw, Caledon, Heidelberg, Mossel Bay to George taxi rank and return along the same route. U63 Bellville - Polokwane ------From Bellville Station Transport, left into Bellrail Road, right Charl Malan, left into Voortrekker Road, right into Durban Road, right onto N1 Off - Ramp onto N1 proceed straight along the N1 to Paarl, Worcester, Laingsburg, Beaufort West, Three Sisters, Richmond, Hanover, Colesburg, Bloemfontein, Kroonstad, Johannesburg, Pretoria to Polokwane and return along the same route. U64 Bellville - Durban _____ From Bellville Station Transport, left into Bellrail Road, right Charl Malan, left into Voortrekker Road, right into Durban Road, right onto N1 Off - Ramp onto N1 proceed straight along the N1 to Paarl, Worcester, Laingsburg, Beaufort West, Richmond, Hanover, Middelburg, Steynsburg, Molteno, Dodrecht, Indwe, Elliot, Ugie, Maclear, Mount Fletcher, Matatiele, Kokstad to Durban and return along the same route. OP.8313382. (2) Molwana Besuthu B ID No 6605025952086. (3) District: BELLVILLE. Postal address: Verdi Street, Room 21, Delft South, 7750 c/o BLOEWATA P O BOX 1112, KRAAIFONTEIN, 7570. (4) Additional Authority, Permit No. 1796131/0 from Molwana Besuthu B (14 x passengers, district: BELLVILLE). (5) 1 x 14 passengers. (6) The conveyance of taxi passengers. (7) Authority: Permit No. 1796131/0 1-BELLVILLE - DURBANVILLE _____ 2-BELLVILLE - NYANGA _____ 40-BELLVILLE - WALLACEDENE _____ 405-BELLVILLE - BLOEKOMBOS

175-BELLVILLE - EVERSDAL

F77-BELLVILLE - MITCHELLS PLAIN

601-BELLVILLE - WELGEMOED

602-BELLVILLE - WELGEMOED

Additional Authority

4 Bellville - Mowbray _____ From the taxi rank at Bellville, right into Charl Malan Street, right into Bellrail Road, right into Modderdam Road which becomes Duinefontein Road, right into Klipfontein Road, along Klipfontein Road which becomes Durban Road to taxi rank at Mowbray railway station and return along the same route. K92 Bellville - Stellenbosch From taxi rank in Bellville, into Charl Malan Street, right into Voortrekker Road, right into R300, along R300, left into AZ Berman Road, right into Imperial Road, right into First Avenue to Mitchells Plain taxi rank Mitchells Plain and return along the same route. K57 Bellville - Lower Cross Roads _____ From taxi rank at Bellville right into Charl Malan Street right into Belrail Road right into Modderdam Road left into Borchards Quarry Road right into Ny108 left into Owen Road left into M5 Drive proceed to Phillipi Ngulube Road left Symphony Road proceed right Stock Road left Ngwebeba Road and return the same route. Q56 Bellville - Lower Cross Roads -----From Bellville interchange Modderdam Road left Stellenbosch Road right to M171 to Symphony Way turn left Nondlwana Road Ntloyiya Road right Qaqnzi Street left to Lower Cross Roads taxi rank. P72 Bellville - Somara Machel _____ From Bellville interchange right into Bellrail Road, Modderdam Road, left into Borchards Quarry, right Miller N5, right into Ny 6, left into Ny 108, left into Ny 1, right Lansdowne left in Duinefontein Ext, left into Vanguard Drive, left into Oliver tambo drive to rank and return along the same route. P54 Bellville - Cape Gate Mall _____ From Bellville public transport interchange, right into Charl Malan left Voortrekker right into Durban Road, right into N1, left into Okavango Road, right into Cape Gate Centre and return along the same route. P55 Bellville - Tyger Valley Mall via Tyger Waterfront _____ From Bellville public transport interchange, left into Bellrail Road, right into Charl Malan, left Voortrekker Road, right into Durban Road, left into Bill Bezuidenhout, right into Frans Conradie, (drop off only at Woodbridge Shopping Centre and Tyger Waterfront area, right into Tyger Valley Mall and return along the same route. P56 Bellville - Vredekloof ------From Bellville public transport interchange, Bellrail Road, left Modderdam Road, right Voortrekker Road, left into Old Paarl, left into Bill Bezuidenhout, right into Suikerbossie Road, left into Old Oak, right into Eversdal/Stellenryk, right into De Bron, right into Vredekloof, left into Boulevard Road, right into De Bron Road and return along the same route. 124 Bellville - Cape Town From taxi rank in Suid Street Bellville, right into Charl Malan Street, left into Voortrekker Road, along Voortrekker Road through Parow,

Goodwood, Maitland and Salt River, into Russel Street, right into Sir

Lowry Road, right into Oswald Pirow Street to Top Deck Cape Town railway station Cape Town and return along the same route. (drop-off only) J33 Bellville - Century City Via N1 -----From Bellville taxi rank into South Street, right into Durban Road, left onto N1 Freeway, left into Sable Road, right into Ratanga Road and right into Century City taxi rank and return along the same route. F43 Bellville - Atlantis _____ From taxi rank at Bellville railway station Bellville, into South Road, right into Durban Road, along Durban Road which becomes Willie van Schoor Road, along Willie van Schoor Road which becomes Durbanville Road, along Durbanville Road, at circle in Durbanville into Koeberg Road, into Adderley Street, into R304, along R304 to Atlantis, left into Reygersdal Road, right into Wesfleur circle, left into taxi rank at Wesfleur Atlantis and return along the same route. Q74 Bellville - Ceres _____ From Bellville taxi rank Charl Malan road, Voortrekker Road, R300, N1, Klapmuts road to Wellington road, R303 past Hermon, Tulbagh, Wolsely to Ceres and return along the same route. Drop off only. N73 Bellville - Du Noon _____ From Bellville taxi rank into Charl Malan left into Voortrekker right into Durban Road into Frans Conradie into McIntyre, into Plattekloof Road into Potsdam into Du Noon taxi rank and return along the same route. R94 Bellville - Robertson From Bellville station transport interchange off Bellrail Road, left into Bellrail Road, right into Charl Malan Street, left into Voortrekker Road, right into Durban Road (no pick up & drop offs) right onto N1 off-ramp onto the N1 via Hoog street, left into Hoog Street via Worcester via R60 right into Robertson taxi rank and return along the same route. H56 Bellville - Hermanus _____ From taxi rank at Bellville Charl Malan Street right into Voortrekker Street right into R300 left into N2 along N2 to Somerset West, Grabouw, Botriver left into Hawston, Zwelihlena Hermanus taxi rank and return along the same route. H57 Bellville - Worcester _____ From taxi rank at Bellville left into Charl Malan Street right into Voortrekker Street left into R300 Kuilsriver National Road right N1 pass Paarl till first robot till Worcester turn right into Brandweg Road along Rabie Avenue left into Tulbach Street till taxi rank at the corner of Baring and Tulbach Street at Worcester and return along the same route. K91 Bellville - George ------From Bellville interchange, right into Voortrekker Road, R300, N2, Somerset West, Grabouw, Caledon, Heidelberg, Mossel Bay to George taxi rank and return along the same route. M42 Bellville - East London -----From Bellville via Paarl, Worcester, Touwsriver, Laingsburg, Leeu Gamka, Beaufort West, Aberdeen, Pearston, Somerset East, Cookhouse, Adelaide, Fort Beaufort, Alice, Middeldrift, Keiskammahoek, King William's Town, Bisho to East London and return along the same route. J23 Bellville - East London

From Bellville taxi rank into Charl Malan, right Voortrekker Road, right R300, left N2, proceed on N2 past Somerset West, Grabouw, Caledon, Riviersonderend, Riversdal, Mossel Bay, George, Knysna, Plettenberg Bay, Humansdorp, Port Elizabeth, Grahamstown into R72, along R72 to taxi rank in East London and return along the same route. G30 Bellville - Umtata

From taxi rank at Bellville in Charl Malan Street right into Voortrekker Street left onto R300 right onto N1 along N1 proceed until Beaufort West right onto R61 along R61 and proceed until Aberdeen left onto R57 and proceed unti graaf-Reinet right onto R62 along R61 until taxi rank at Umtata and return along the same route.

T7 Bellville - Sterkspruit

From Bellville Station Transport Interchange off Bellrail Road, left into Bellrail Road, right into Charl Malan Street, left into Voortrekker Road, right into Durban Road, (No pick up and drop offs) right onto N1 off-ramp onto the N1, via Paarl, Worcester, Laingsburg, Beaufort West, Three Sisters, Richmond, Hanover, Venterstad, Burgersdorp, Aliwal North to Sterkspruit and return along the same route. T11 Bellville - Matatiele

From Bellville Station Transport Interchange off Bellrail Road, left into Bellrail Road, right into Charl Malan Street, left into Voortrekker Road, right into Durban Road, (No pick up and drop offs) right onto N1 off-ramp onto the N1, via Paarl, Worcester, Laingsburg, Beaufort West, Three Sisters, Richmond, Hanover, Middelburg, Steynsburg, Molteno, Dordrecht, Elliot, Ugie, Maclear, Mount Fletcher to Matatiele and return along the same route.

T12 Bellville - Cala

From Bellville Station Transport Interchange off Bellrail Road, left into Bellrail Road, right into Charl Malan Street, left into Voortrekker Road, right into Durban Road, (No pick up and drop offs) right onto N1 off-ramp onto the N1, via Paarl, Worcester, Laingsburg, Beaufort West, Aberdeen, Graaf Reinet, Cradock, Tarkastad, Queenstown, Lady Frere to Cala and return along the same route.

T13 Bellville - Willowvale

From Bellville Station Transport Interchange off Bellrail Road, left into Bellrail Road, right into Charl Malan Street, left into Voortrekker Road, right into Durban Road, (No pick up and drop offs) right onto N1 off-ramp onto the N1, via Paarl, Worcester, Laingsburg, Beaufort West, Aberdeen, Graaf Reinet, Cradock, Tarkastad, Queenstown, Cofimvaba, Tsomo, Ngqamakwe, Centane to Willowvale and return along the same route. T3 Bellville - Matatiele

From Bellville Station Transport Interchange off Bellrail Road, left into Bellrail Road, right into Charl Malan Street, left into Voortrekker Road, right into Durban Road, (No pick up and drop offs) right onto N1 off-ramp onto the N1 via Paarl, Worcester, Laingsburg, Beaufort West, Aberdeen, Graaff Reinet, Middelburg, Steynsburg, Molteno, Dordrecht, Indwe, Elliot, Ugie, Maclear, Mount Fletcher to Matatiele and return along the same route.

T4 Bellville - Matatiele

From Bellville Station Transport Interchange off Bellrail Road, left into

Bellrail Road, right into Charl Malan Street, left into Voortrekker Road, right into Durban Road, (No pick up and drop offs) right onto N1 off-ramp onto the N1, via Paarl, Worcester, Laingsburg, Beaufort West, Aberdeen, Graaff Reinet, Cradock, Tarkastad, Queenstown, Lady Frere, Cala, Elliot, Ugie, Maclear, Mount Fletcher to Matatiele and return along the same route.

T5 Bellville - Umtata

From Bellville Station Transport Interchange off Bellrail Road, left into Bellrail Road, right into Charl Malan Street, left into Voortrekker Road, right into Durban Road, (No pick up and drop offs) right onto N1 offramp onto the N1, via Paarl, Worcester, Laingsburg, Beaufort West, Aberdeen, Graaff Reinet, Middelburg, Steynsburg, Cradock, Sada, Queenstown, Lady Frere, Cofimvaba, Tsomo, Engcobo, Dordrecht, Indwe, Ugie, Maclear, Tsolo, Qumbu, Mount Frere, Mount Fletcher, Matatiele, Kokstad, Pearston, Adelaide, Fort Beaufort, Alice, Peddie, King Williamstown, East London, Butterworth, Centane, Idutywa, Willowvale to Umtata and return along the same route. T6 Bellville - King Williams Town

From Bellville Station Transport Interchange off Bellrail Road, left into Bellrail Road, right into Charl Malan Street, left into Voortrekker Road, right into Durban Road, (No pick up and drop offs) right onto N1 off-ramp onto the N1, via Paarl, Worcester, Laingsburg, Beaufort West, Aberdeen, Graaff Reinet, Cradock, Tarkastad, Queenstown, Cathacart, Stutterheim to King Williams Town and return along the same route. K90 Bellville - King William's Town

~

From Bellville - Interchange into Charl Malan (Rt) Voortrekker Road (Lt) R300 - (Rt) N1 proceed over N1 past Paarl, Worcester, De Doorns, Touwsriver, Laingsburg, Beaufort West, (Rt) into R61 past Aberdeen, Graaff Reinet, proceed past Bedford, Adelaide, Fort Beaufort, proceed over R63 turn - (Lt) High Street to Alice taxi rank. (Lt) R63 to Keiskammahoek taxi rank Opposite Post Office, Proceed with R352 to Tandala - (Lt) N2. Proceed along N2 (Rt) to Wellington Street to King William's Town taxi rank and return along the same route. T8 Bellville - Lady Frere

From Bellville Station Transport Interchange off Bellrail Road, left into Bellrail Road, right into Charl Malan Street, left into Voortrekker Road, right into Durban Road, (No pick up and drop offs) right onto N1 off-ramp onto the N1, via Paarl, Worcester, Laingsburg, Beaufort West, Aberdeen, Graaff Reinet, Cradock, Tarkastad, Queenstown to Lady Frere and return along the same route.

T10 Bellville - Idutywa

From Bellville Station Transport Interchange off Bellrail Road, left into Bellrail Road, right into Charl Malan Street, left into Voortrekker Road, right into Durban Road, (No pick up and drop offs) right onto N1 off-ramp onto the N1, via Paarl, Worcester, Laingsburg, Beaufort West, Aberdeen, Graaff Reinet, Cradock, Tarkastad, Queenstown, Cofimvaba, Tsomo, Ngqamakwe, Butterworth to Idutywa and return along the same route. U61 Bellville - Bonnievale

From Bellville Station Transport, left into Bellrail Road, right Charl Malan, left into Voortrekker Road, right into Durban Road, right onto N1 Off - Ramp onto N1 proceed straight along the N1 to Paarl, Worcester, Robertson past Ashton turn right to Bonnievale and return along the same route. U63 Bellville - Polokwane

From Bellville Station Transport, left into Bellrail Road, right Charl Malan, left into Voortrekker Road, right into Durban Road, right onto N1 Off - Ramp onto N1 proceed straight along the N1 to Paarl, Worcester, Laingsburg, Beaufort West, Three Sisters, Richmond, Hanover, Colesburg, Bloemfontein, Kroonstad, Johannesburg, Pretoria to Polokwane and return along the same route. U64 Bellville - Durban

From Bellville Station Transport, left into Bellrail Road, right Charl Malan, left into Voortrekker Road, right into Durban Road, right onto N1 Off - Ramp onto N1 proceed straight along the N1 to Paarl, Worcester, Laingsburg, Beaufort West, Richmond, Hanover, Middelburg, Steynsburg, Molteno, Dodrecht, Indwe, Elliot, Ugie, Maclear, Mount Fletcher, Matatiele, Kokstad to Durban and return along the same route. T16 Bellville - Port Elizabeth

From Bellville Station Transport Interchange off Bellrail Road, left into Bellrail Road, right into Charl Malan Street, left into Voortrekker Road, right into Durban Road, (No pick up and drop offs) right onto N1 off-ramp onto the N1, via Paarl, Worcester, Ashton, Swellendam, Heidelberg, George, Knysna, Plettenberg Bay to Port Elizabeth and return along the same route.

R93 Bellville - Malmesbury

From Bellville taxi rank, Charl Malan Street, left Voortrekker road, left Vanguard drive, right to Langa taxi rank and return along the same route. R94 Bellville - Robertson

From Bellville station transport interchange off Bellrail Road, left into Bellrail Road, right into Charl Malan Street, left into Voortrekker Road, right into Durban Road (no pick up & drop offs) right onto N1 off-ramp onto the N1 via Hoog street, left into Hoog Street via Worcester via R60 right into Robertson taxi rank and return along the same route. U58 Bellville - Villiersdorp

From Bellville Station Transport, right into Bellrail Road, left into Robert Sobukwe Road, right into Voortrekker Road which becomes Strand Road, which becomes Van Riebeeck Road (R102) left onto the N2 proceed straight along the N2 to Grabouw to Villiersdorp and return along the same route.

P51 Bellville - Langa

From Bellville taxi rank, Charl Malan Street, left Voortrekker road, left Vanguard drive, right to Langa taxi rank and return along the same route.

404 Bellville - Bloekombos

-------405 Bellville - Bloekombos _____ 175 Bellville - Eversdal H56 Bellville - Hermanus _____ H57 Bellville - Worcester 2 Bellville - Nyanga G30 Bellville - Umtata _____ J23 Bellville - East London _____ Additional Authority ------Long Distance _____ See reference number: 8313381 for detailed route. OP.8313385. (2) MVULA MASOJA M ID No 5706095480080. (3) District: BELLVILLE. Postal address: NR 20321 HENZEKILE STREET, BLOEKOMBOS, KRAAIFONTEIN, 7570 c/o BLOEWATA P O BOX 1112, KRAAIFONTEIN, 7570. (4) Additional Authority, Permit No. 1785585/2 from MVULA MASOJA M (15 x passengers, district: BELLVILLE). (5) 1 x 15 passengers. (6) The conveyance of taxi passengers. (7) Authority: Permit No. 1785585/2 1 Bellville - Durbanville _____ 4 Bellville - Mowbray _____ 40 Bellville - Wallacedene ------175 Bellville - Eversdal ------602 Bellville - Welgemoed _____ 405 Bellville - Bloekombos _____ F77 Bellville - Mitchells Plain _____ H56 Bellville - Hermanus _____ H57 Bellville - Worcester 2 Bellville - Nyanga _____ Additional Authority ------Long Distance _____ See reference number :8313381 for detailed route.

OP.8313388. (2) NQABAYI VULITHUBA V ID No 7507305502087. (3) District: BELLVILLE. Postal address: 20574 MLENZANA STREET, BLOEKOMBOS, KRAAIFONTEIN, 7570 c/o BLOEWATA P O BOX 1112, KRAAIFONTEIN, 7570. (4) Additional Authority, Permit No. 1806946/1 from NQABAYI VULITHUBA V (15 x

```
passengers, district: BELLVILLE). (5) 1 x 15 passengers. (6) The
conveyance of taxi passengers. (7) Authority:
          Permit No. 1806946/1
E89 Wallacedene - Durbanville
   ------
N84 Wallacedene - Cape Gate
------
Additional Authority
_____
Wallacedene - East London
_____
From Wallacedene taxi rank, via N2, Somerset, Heidelberg, Grabouw,
Caledon, Swellendam, Riviersonderend, Mosselbay, George, and Port
Elizabeth, Port Alfred to East London and return along the same route.
Wallacedene - East London
_____
From Wallacedene taxi rank, via N1, Paarl, Worcester, Ashton, Robertson,
Swellendam, Heidelberg, George, Kynsna, Plettenberg Bay, Port Elizabeth,
Port Alfred to East London and return along the same route.
Wallacedene - Matatiele
_____
From Wallacedene taxi rank, Join N1, Paarl, Worcester, Laingsburg,
Beaufort West, Aberdeen, Graaf - Reinet, Middelburg, Steynburg, Molteno,
Dodrecht, Indwe, Elliot, Ugie, Maclear, Mount Fletcher to Matatiele and
return along the same route.
Wallacedene - Matatiele
_____
From Wallacedene taxi rank, Join N1, Paarl, Worcester, Laingsburg,
Beaufort West, Aberdeen, Graaf-Reinet, Cradock, Tarkastad, Queenstown,
Lady Frere, Cala, Elliot, Ugie, Maclear, Mount Fletcher to Matatiele and
return along the same route.
Wallacedene - Keiskamahoek
_____
From Wallacedene taxi rank, join N1, Paarl, Worcester, Laingsburg,
Beaufort West, Aberdeen, Graaf-Reinet, Pearston, Cookhouse, Fort
Beaufort, Alice, Peddie to Keiskamahoek and return along the same route.
Wallacedene - Cala
_____
From Wallacedene taxi rank, join N1, Paarl, Worcester, Laingsburg,
Beaufort West, Aberdeen, Graaf-Reinet, Cradock, Tarkastad, Queenstown,
Lady Frere to Cala and return along the same route.
Wallacedene - Umtata
_____
From Wallacedene taxi rank, join N1, Paarl, Worcester, Laingsburg,
Beaufort West, Aberdeen, Graaf-Reinet, Cradock, Tarkastad, Queenstown,
Cofimvaba, Tsomo, Ngqamakhwe, Butterworth, Centane, Idutywa, Elliotdale,
Mganduli to Umata and return along the same route.
Wallacedene - Willowvale
_____
From Wallacedene, join N1, Paarl, Worcester, Laingsburg, Beaufort West,
Aberdeen, Graaf-Reinet, Cradock, Tarkastad, Queenstown, Cofimvaba, Tsomo,
Gcuwa, Ngqamakhwe, Centane to Willowvale and return along the same route.
Wallacedene - Port Elizabeth
From Wallacedene taxi rank, via N2, Kleinmond, Hermanus, Gans Bay,
Riviersondered, Swellendam, Heidelberg, Riversdale, George, Knysna,
Plettenberg Bay, Humansdorp to Port Elizabeth and return along the same
route.
```

Wallacedene - Kimberley _____ From Wallacedene taxi rank, via N1, Paarl, Worcester, Laingsburg, Beaufort West, Three Sisters, Victoria West, Britstown, Strydenburg, Hopetown to Kimberley and return along the same route. Wallacedene - Umtata _____ From Wallacedene taxi rank, via N1, Paarl, Worcester, Laingsburg, Beaufort West, Aberdeen, Graaf-Reinet, Middelburg, Steynsburg, Three Sisters, Hanover, Colesburg, Burgersdorp, Aliwal North, Sterkspruit, Cradock, Sada, Queenstown, Lady Frere, Cofimvaba, Tsomo, Engcobo, Dodrecht, Indwe, Ugie, Maclear, Tsolo, Qumbu, Mount Frere, Mount Fletcher, Matatiele, Kokstad, Pearston, Adelaide, Fort Beaufort, Alice, Peddie, King William's Town, East London, Butterworth, Centane, Idutywa, Willowvale to Umtata and return along the same route. Wallacedene - Sterkspruit _____ From Wallacedene taxi rank, via N1, Paarl, Worcester, Laingsburg, Beaufort West, Three Sisters, Richmond, Hanover, Colesburg, Venterstad, Burgersdorp, Aliwal North, Sterkspruit to Tele-Bridge and return along the same route. Wallacedene - Stutterheim ------From Wallacedene taxi rank, join N1, Paarl, Worcester, Laingsburg, Beaufort West, Aberdeen, Graaf-Reinet, Pearston, Somerset East, Cookhouse, Bedford, Adelaide, Fort Beaufort, Alice, King William's Town to Stutterheim and return along the same route. Wallacedene - Port Elizabeth From Wallacedene taxi rank, join N1, Paarl, Worcester, Ashton, Robertson, Grabouw, Hermanus, Riviersonderend, Swellendam, Heidelberg, Riversdale, George, Knysna, Plettenberg Bay to Port Elizabeth and return along the same route. Wallacedene - Durban _____ From Wallacedene taxi rank, join N1, Paarl, Worcester, Laingsburg, Beaufort West, Aberdeen, Graaf-Reinet, Cradock, Tarkastad, Queenstown, Cofimvaba, Engcobo, Umtata, Qumbu, Mount Frere, Mount Ayliff, Brooks Nek, Harding, Port Shepstone to Durban and return along the same route. Wallacedene - Matatiele ------From Wallacedene taxi rank, join N1, Paarl, Worcester, Laingsburg, Beaufort West, Three Sisters, Richmond, Hanover, Middelburg, Steynsburg, Molteno, Dodrecht, Elliot, Ugie, Maclear, Mount Fletcher to Matatiele and return along the same route. Wallacedene - Johannesburg ------From Wallacedene taxi rank, join N1, Paarl, Worcestrer, Laingsburg, Beaufort West, Colesburg, Bloemfontein, Kroonstad to Johannesburg and return along the same route. Wallacedene - Worcester _____ From Wallacedene taxi rank, to N1, Paarl to Worcester taxi rank and return. Wallacedene - Hermanus _____ From Wallacedene taxi rank, left Old Paarl Road, straight and left into Kuis Road, right Protea Road join Cecil Morgan Road, straight to Amandel

Road, to Diedrikkie Road right to Langverwacht Road, right Van Riebeeck

Road, straight to N2 Somerset, Strand, Grabouw to Hermanus taxi rank and return. Wallacedene - George _____ From Wallacedene taxi rank, join N1, Paarl, Worcester, Robertson, Ashton, Swellendam, Heidelberg, Riversdale, Mossel Bay to George and return along the same route. OP.8313392. (2) TUMANA MANDLA M ID No 7411035448085. (3) District: BELLVILLE. Postal address: 28874 NO LIEDS STREET, DUNOON, MILNERTON, 7441 c/o BLOEWATA P O BOX 1112, KRAAIFONTEIN, 7570. (4) Additional Authority, Permit No. 1785491/3 from TUMANA MANDLA M (15 x passengers, district: BELLVILLE). (5) 1 x 15 passengers. (6) The conveyance of taxi passengers. (7) Authority: Permit No. 1785491/3 1 Bellville - Durbanville _____ 4 Bellville - Mowbray _____ F77 Bellville - Mitchells Plain ------P56 Bellville - Vredekloof ------2 Bellville - Nyanga _____ K57 Bellville - Lower Cross Roads _____ P72 Bellville - Somara ------Additional Authority _____ 40 Bellville - Wallacedene _____ From taxi rank at Bellville railway station, right into Charl Malan Street, right into Voortrekker Road, left into Old Paarl Road past Brackenfell, Northpine, Scottsdene to Wallacedene turn-off to taxi rank Wallacedene and return along the same route. 175 Bellville - Eversdal ------From taxi rank in Bellville, into Charl Malan Street, right into Voortrekker Road, left with Old Paarl Road, left into Bill Bezudenhout Avenue, right into Suikerbossie Street, left into Old Oak Road, right into Panorama Road, left into Mountainview, right into Edelweis Street, right into Kendal Road, right into Sondal cross Eversdal Road into Mopanie Street, left into Bethanie Street, right into Vyeboom Street, Eversdal and return as follow: right into Hebron Street cross Eversdal Road, into Chanteleur cross Mountanview into Panoram Road cross Old Paarl Road, into Sonneblom Street, left into Bill Bezuidenhout, right into Old Paarl Road, right into Voortrekker Road, left into Charl Malan Street to

taxi rank in Bellville railway station.
405 Bellville - Bloekombos

From Bellville taxi rank Bellville, into Charl Malan Street, right into Voortrekker Road, left into Old Paarl Road, right into Botfontein Road, left into Boesak Street, right into First Gate at Wallacedene, into Second Gate at Bloekombos and return along the same route.

601 Bellville - Welgemoed _____ From taxi rank at Bellville, into Station Road, right into Durban Road, left into AJ West Road, left into Market Street, right into Landros Street, left into Voortrekker Road, right into Lincoln Avenue, left into Frans Conradie Drive, right into Mike Pienaar Drive, left at Karl Bremer to drop-off and pick-up, left into Mike Pienaar, into Jip de Jager Drive, right into Van Riebeeckhof Road to Welgedacht, Welgemoed to drop-off and pick-up only and return along the same route. 602 Bellville - Welgemoed _____ From taxi rank at Bellville, into Station Road, right into Durban Road, left into AJ West Road, left into Market Street, right into Landros Street, left into Voortrekker Road, right into Lincoln Avenue, left into Hendrik Vervoed Road, right into Jip de Jager Drive, right into van Riebeeckhof Road to Welgedacht, Welgemoed to drop-off and pick-up only and return along the same route. K92 Bellville - Stellenbosch _____ From Bellville Interchange left into Modderdam Road, right into Voortrekker Road, that becomes Strand Street, left into Labella Road, right into Bottelary Road, right into R304, joins Bird Road, to taxi rank and return along the same route. Q56 Bellville - Lower Cross Roads -----From Bellville Interchange Modderdam Road left Stellenbosch Road right to M171 to Symphony Way turn left Nondlwana Road Ntloyiya Road right Qaqnzi Street left to Lower Cross Roads taxi rank. P54 Bellville - Cape Gate Mall ------From Bellville public transport interchange, right into Charl Malan left Voortrekker right into Durban Road, right into N1, left into Okavango Road, right into Cape Gate Centre and return along the same route. P55 Bellville - Tyger Valley Mall via Tyger Waterfront _____ From Bellville public transport interchange, left into Bellrail Road, right into Charl Malan, left Voortrekker Road, right into Durban Road, left into Bill Bezuidenhout, right into Frans Conradie, (drop off only at Woodbridge Shopping Centre and Tyger Waterfront area, right into Tyger Valley Mall and return along the same route. 124 Bellville - Cape Town _____ From taxi rank in Suid Street Bellville, right into Charl Malan Street, left into Voortrekker Road, along Voortrekker Road through Parow, Goodwood, Maitland and Salt River, into Russel Street, right into Sir Lowry Road, right into Oswald Pirow Street to Top Deck Cape Town railway station Cape Town and return along the same route. (drop-off only) J33 Bellville - Century City Via N1 ------From Bellville taxi rank into South Street, right into Durban Road, left onto N1 Freeway, left into Sable Road, right into Ratanga Road and right into Century City taxi rank and return along the same route. F43 Bellville - Atlantis

From taxi rank at Bellville railway station Bellville, into South Road, right into Durban Road, along Durban Road which becomes Willie van Schoor Road, along Willie van Schoor Road which becomes Durbanville Road, along

Durbanville Road, at circle in Durbanville into Koeberg Road, into Adderley Street, into R304, along R304 to Atlantis, left into Reygersdal Road, right into Wesfleur circle, left into taxi rank at Wesfleur Atlantis and return along the same route. Q74 Bellville - Ceres ------From Bellville taxi rank Charl Malan Road, Voortrekker Road, R300, N1, Klapmuts Road to Wellington Road, R303 past Hermon, Tulbagh, Wolsely to Ceres and return along the same route. drop off only. N73 Bellville - Du Noon _____ From Bellville taxi rank into Charl Malan left into Voortrekker right into Durban Road into Frans Conradie into McIntyre, into Plattekloof Road into Potsdam into Du Noon taxi rank and return along the same route. R94 Bellville - Robertson _____ From Bellville station transport interchange off Bellrail Road, left into Bellrail Road, right into Charl Malan Street, left into Voortrekker Road, right into Durban Road (no pick up & drop offs) right onto N1 off-ramp onto the N1 via Hoog street, left into Hoog Street via Worcester via R60 right into Robertson taxi rank and return along the same route. H56 Bellville - Hermanus _____ From taxi rank at Bellville Charl Malan Street right into Voortrekker Street right into R300 left into N2 along N2 to Somerset West, Grabouw, Botriver left into Hawston, Zwelihlena Hermanus taxi rank and return along the same route. H57 Bellville - Worcester From taxi rank at Bellville left into Charl Malan Street right into Voortrekker Street left into R300 Kuilsriver National Road right N1 pass Paarl till first robot till Worcester turn right into Brandweg Road along Rabie Avenue left into Tulbach Street till taxi rank at the corner of Baring and Tulbach Streeet at Worcester and return along the same route. K91 Bellville - George _____ From Bellville interchange, right into Voortrekker Road, R300, N2, Somerset West, Grabouw, Caledon, Heidelberg, Mossel Bay to George taxi rank and return along the same route. M42 Bellville - East London ------From Bellville via Paarl, Worcester, Touwsriver, Laingsburg, Leeu Gamka, Beaufort West, Aberdeen, Pearston, Somerset East, Cookhouse, Adelaide, Fort Beaufort, Alice, Middeldrift, Keiskammahoek, King William's Town, Bisho to East London and return along the same route. J23 Bellville - East London ------From Bellville taxi rank into Charl Malan, right Voortrekker Road, right R300, left N2, proceed on N2 past Somerst West, Grabouw, Caledon, Riviersonderend, Riversdal, Mossel Bay, George, Knysna, Plettenberg Bay, Humansdorp, Port Elizabeth, Grahamstown into R72, along R72 to taxi rank in East London and return along the same route. G30 Bellville - Umtata _____ From taxi rank at Bellville in Charl Malan Street right into Voortrekker Street left onto R300 right onto N1 along N1 proceed until Beaufort West

right onto R61 along R61 and proceed until Aberdeen left onto R57 and

proceed until Graaf-Reinet right onto R62 along R61 until taxi rank at Umtata and return along the same route. T7 Bellvile - Sterkspruit

From Bellville Station Transport Interchange off Bellrail Road, left into Bellrail Road, right into Charl Malan Street, left into Voortrekker Road, right into Durban Road (No pick up and drop offs) right onto N1 off-ramp onto the N1, via Paarl, Worcester, Laingsburg, Beaufort West, Three Sisters, Richmond, Hanover, Venterstad, Burgersdorp, Aliwal North to Sterkspruit and return along the same route.

T11 Bellville - Matatiele

From Bellville Station Transport Interchange off Bellrail Road, left into Bellrail Road, right into Charl Malan Street, left into Voortrekker Road, right into Durban Road, (No pick up and drop offs) right onto nl offramp onto Nl, via Paarl, Worcester, Laingsburg, Beaufort West, Three Sisters, Richmond, Hanover, Middelburg, Steynsburg, Molteno, Dordrecht, Elliot, Ugie, Maclear, Mount Fletcher to Matatiele and return along the same route.

T12 Bellville - Cala

From Bellville Station Transport Interchange off Bellrail Road, left into Bellrail Road, right into Charl Malan Street, left into Voortrekker Road, right into Durban Road, (No pick up and drop offs) right onto N1 off-ramp onto the N1, via Paarl, Worcester, Laingsburg, Beaufort West, Aberdeen, Graaff Reinet, Cradock, Tarkastad, Queenstown, Lady Frere to Cala and return along the same route. T13 Bellville - Willowvale

From Bellville StationTransport Interchange off Bellrail Road, left into Bellrail Road, right into Charl Malan Street, left into Voortrekker Road, right into Durban Road, (No pick up and drop offs) right onto N1 off-ramp onto the N1, via Paarl, Worcester, Laingsburg, Beaufort West, Aberdeen, Graaff Reinet, Cradock, Tarkastad, Queenstown, Cofimvaba, Tsomo, Ngqamkwe, Centane to Willowvale and return along the same route. T14 Bellville - Umtata

From Bellville Station Transport INterchang off Bellrail Road, left into Bellrail Road, right into Charl Malan Street, left into Voortrekker Road, right into Durban Road, (No pick up and drop offs) right onto N1 offramp onto the N1, via Paarl, Worcester, Laingsburg, Beaufort West, Aberdeen, Graaff Reinet, Cradock, Tarkastad, Queenstown, Cofimvaba, Tsomo, Ngqamakwe, Centane, Willowvale, Idutywa, Elliotdale, Mqanduli to Umtata and return along the same route.

T3 Bellville - Matatiele

From Bellville Station Transport Interchange off Bellrail Road, left into Bellrail Road, right into Charl Malan Street, left into Voortrekker Road, right into Durban Road, (No pick up and drop offs) right onto N1 off-ramp onto the N1 via Paarl, Worcester, Laingsburg, Beaufort West, Aberdeen, Graaff Reinet, Middelburg, Steynsburg, Molteno, Dordrecht, Indwe, Elliot, Ugie, Maclear, Mount Fletcher to Matatiele and return along the same route.

T4 Bellville - Matatiele

From Bellville Station Transport Interchange off Bellrail Road, left into Bellrail Road, right into Charl Malan Street, left into Voortrekker Road, right into Durban Road, (No pick up and drop offs) right onto N1 off-ramp onto the N1, via Paarl, Worcester, Laingsburg, Beaufort West, Aberdeen, Graaff Reinet, Cradock, Tarkastad, Queenstown, Lady Frere, Cala, Elliot, Ugie, Maclear, Mount Fletcher to Matatiele and return along the same route.

T5 Bellville - Umtata

From Bellville Station Transport Interchange off Bellrail Road, left into Bellrail Road, right into Charl Malan Street, left into Voortrekker Road, right into Durban Road, (No pick up and drop offs) right onto N1 offramp onto the N1, via Paarl, Worcester, Laingsburg, Beaufort West, Aberdeen, Graaff Reinet, Middelburg, Steynsburg, Cradock, Sada, Queenstown, Lady Frere, Cofimvaba, Tsomo, Engcobo, Dordrecht, Indwe, Ugie, Maclear, Tsolo, Qumbu, Mount Frere, Mount Fletcher, Matatiele, Kokstad, Pearston, Adelaide, Fort Beaufort, Alice, Peddie, King Williamstown, East London, Butterworth, Centane, Idutywa, Willowvale to Umtata and return along the same route. T6 Bellville - King Williams Town

From Bellville Station Transport Interchange off Bellrail Road, left into Bellrail Road, right into Charl Malan Street, left into Voortrekker Road, right into Durban Road, (No pick up and drop offs) right onto N1 offramp onto the N1, via Paarl, Worcester, Laingsburg, Beaufort West, Aberdeen, Graaff Reinet, Cradock, Tarkastad, Queenstown, Cathacart, Stutterheim to King Williams Town and return along the same route. K90 Bellville - King William's Town

Bellville - Charl Malan (rt) Voortrekker Road (lt) R300 - (rt) N1 proceed over N1 past Paarl, Worcester, De Doorns, Touwsriver, Laingsburg, Beaufort West, (rt) into R61 past Aberdeen, Graaff Reinet, proceed past Bedford, Adelaide, Fort Beaufort, proceed over R63 turn - (lt) High Street to Alice taxi rank. (lt) R63 to Keiskammahoek taxi rank opposite post office, proceed with R352 to Tandala - (lt) N2. Proceed along N2 (rt) to Wellington Street to King William's town taxi rank and return along the same route.

T7 Bellvile - Sterkspruit

From Bellville Station Transport Interchange off Bellrail Road, left into Bellrail Road, right into Charl Malan Street, left into Voortrekker Road, right into Durban Road (No pick up and drop offs) right onto N1 off-ramp onto the N1, via Paarl, Worcester, Laingsburg, Beaufort West, Three Sisters, Richmond, Hanover, Venterstad, Burgersdorp, Aliwal North to Sterkspruit and return along the same route. T8 Bellville - Lady Frere

______ Lady 11010

From Bellville Sation Transport Interchange off Bellrail Road, left into Bellrail Road, right into Charl Malan Street, left into Voortrekker Road, right into Durban Road, (No pick up and drop offs) right onto N1 off-ramp onto the N1, via Paarl, Worcester, Laingsburg, Beaufort West, Aberdeen, Graaff Reinet, Cradock, Tarkastad, Queenstown to Lady Frere and return along the same route. T10 Bellville - Idutywa

From Bellville Station Transport Interchange off Bellrail Road, left into Bellrail Road, right into Charl Malan Street, left into Voortrekker Road, right into Durban Road, (No pick up and drop offs) right onto N1 offramp onto the N1, via Paarl, Worcester, Laingsburg, Beaufort West, Aberdeen, Graaff Reinet, Cradock, Tarkastad, Queenstown, Cofimvaba, Tsomo, Ngqamakwe, Butterworth to Idutywa and return along the same route. R93 Bellville - Malmesbury

From Bellville Station Transport Interchange off Bellrail Road, left into Bellrail Road, right into Carl Malan Street left into Voortrekker Road, right into Durban Road (no pick and drop offs) left onto N1 off-ramp onto the N1 proceed along the N1 right onto N7 off-ramp proceed straight along the N7 towards Malmesbury taxi rank and return along the same route. N88 Bellville - Worcester

From Bellville Interchange, Voortrekker, right Durban Road via N1, Paarl, Worcester, Robertson, Montague to Ashton taxi rank and return along the same route.

U58 Bellville - Villiersdorp

From Bellville Station Transport, right into Bellrail Road, left into Robert Sobukwe Road, right into Voortrekker Road which becomes Strand Road, which becomes Van Riebeeck Road (R102) left onto the N2 proceed straight along the N2 to Grabouw to Villiersdorp and return along the same route.

P51 Bellville - Langa

From Bellville taxi rank, Charl Malan Street, left Voortrekker Road, left Vanguard Drive, right to Langa taxi rank and return along the same route. U61 Bellville - Bonnievale

From Bellville Station Transport, left into Bellrail Road, right Charl Malan, left into Voortrekker Road, right into Durban Road, right onto N1 Off - Ramp onto N1 proceed straight along the N1 to Paarl, Worcester, Robertson past Ashton turn right to Bonnievale and return along the same route.

U63 Bellville - Polokwane

From Bellville Station Transport, left into Bellrail Road, right Charl Malan, left into Voortrekker Road, right into Durban Road, right onto N1 Off - Ramp onto N1 proceed straight along the N1 to Paarl, Worcester, Laingsburg, Beaufort West, Three Sisters, Richmond, Hanover, Colesburg, Bloemfontein, Kroonstad, Johannesburg, Pretoria to Polokwane and return along the same route.

U64 Bellville - Durban

From Bellville Station Transport, left into Bellrail Road, right Charl Malan, left into Voortrekker Road, right into Durban Road, right onto N1 Off - Ramp onto N1 proceed straight along the N1 to Paarl, Worcester, Laingsburg, Beaufort West, Richmond, Hanover, Middelburg, Steynsburg, Molteno, Dodrecht, Indwe, Elliot, Ugie, Maclear, Mount Fletcher, Matatiele, Kokstad to Durban and return along the same route. T16 Bellville - Port Elizabeth

From Bellville Station Transport Interchange off Bellrail Road, left into Bellrail Road, right into Charl Malan Street, left into Voortrekker Road, right into Durban Road, (No pick up and drop offs) right onto N1 off-ramp onto the N1, via Paarl, Worcester, Ashton, Swellendam, Heidelberg, George, Knysna, Plettenberg Bay to Port Elizabeth and return along the same route.

Bellville - Vredendal

From Bellville taxi rank join Durban road, pass Durbanville to N7, Malmesbury, Moorreesburg, Piketberg, Citrusdal, Clanwilliam, Klawer to

Vredendal and return along the same route. Bellville - Moorreesburg _____ From Bellville taxi rank join Durban road, Pass Durbanville to N7, Malmesbury to Moorreesburg and return . Bellville - East London ------From Bellville Interchange into Charl Malan Street into Voortrekker Road ,left into R300, into the N1 pass Paarl, Worcester, Laingsburg, Beaufort West to Graaf Reinet, right to Port Elizabeth through Jansenville, Somerset East, Adelaide Fort Beaufort, Madala , Alice, King Williams Town to East London and return along the same route OP.8313393. (2) MAKALIMA MOMELEZI ISRAEL MI ID No 6806056319084. (3) District: BELLVILLE. Postal address: 24 DUIF STREET, DRIFT SANDS, EERSTERIVIER, 7100 c/o BLOEWATA P O BOX 1112, KRAAIFONTEIN, 7570. (4) Additional Authority, Permit No. 1776831/4 from MAKALIMA MOMELEZI ISRAEL MI (14 x passengers, district: BELLVILLE). (5) 1 x 14 passengers. (6) The conveyance of taxi passengers. (7) Authority: Permit No. 1776831/4 1 Bellville - Durbanville ------2 Bellville - Nyanga -----4 Bellville - Mowbrav _____ 40 Bellville - Wallacedene _____ 175 Bellville - Eversdal 405 Bellville - Bloekombos _____ 404 Bellville - Bloekombos 602 Bellville - Welgemoed _____ H56 Bellville - Hermanus H57 Bellville - Worcester _____ Additional Authority _____ 601 Bellville - Welgemoed ------From taxi rank at Bellville, into Station Road, right into Durban Road, left into AJ West Road, left into Market Street, right into Landros Street, left into Voortrekker Road, right into Lincoln Avenue, left into Frans Conradie Drive, right into Mike Pienaar Drive, left at Karl Bremer to drop-off and pick-up, left into Mike Pienaar, into Jip de Jager Drive, right into Van Riebeeckhof Road to Welgedacht, Welgemoed to drop-off and pick-up only and return along the same route. F77 Bellville - Mitchells Plain

From taxi rank in Bellville, into Charl Malan Street, right into Voortrekker Road, right into R300, along R300, left into AZ Berman Road, right into Imperial Road, right into First Avenue to Mitchells Plain taxi rank Mitchells Plain and return along the same route. K92 Bellville - Stellenbosch _____ From Bellville Interchange left into Modderdam Road, right into Voortrekker Road, that becomes Strand Street, left into Labella Road, right into Bottelary Road, right into R304, joins Bird Road, to taxi rank and return along the same route. K57 Bellville - Lower Cross roads ------From taxi rank at Bellville right into Charl Malan Street right into Belrail Road right into Modderdam Road left into Borchards Quarry Road right into NY108 left into Owen Road left into M5 Drive proceed to Phillipi Ngulube Road left Symphony Road proceed right Stock Road left Ngwebeba Road and return the same route. Q56 Bellville - Lower Cross Roads -----From Bellville Interchange Modderdam Road left Stellenbosch Road right to M171 to Symphony Way turn left Nondlwana Road Ntloyiya Road right Qaqnzi Street left to Lower Cross Roads taxi rank. P72 Bellville - Samora _____ From Bellville Interchange right into Bellrail Road, Modderdam Road, left into Borchards Quarry, right Miller N5, right NY 6, left NY 108, let NY 1, right Lansdowne left in Duinefontein Ext, left into Vanguard Drive, left into Oliver Tambo Drive to rank and return along the same route. P54 Bellville - Cape Gate Mall -----From Bellville public transport interchange, right into Charl Malan left Voortrekker right into Durban Road, right into N1, left into Okavango Road, right into Cape Gate Centre and return along the same route. P55 Bellville - Tyger Valley Mall via Tyger Waterfront _____ From Bellville public transport interchange, left into Bellrail Road, right into Charl Malan, left Voortrekker Road, right into Durban Road, left into Bill Bezuidenhout, right into Frans Conradie, (drop off only at Woodbridge Shopping Centre and Tyger Waterfront area, right into Tyger Valley Mall and return along the same route. P56 Bellville - Vredekloof _____ From Bellville public transport interchange, Bellrail Road, left Modderdam Road, right Voortrekker Road, left into Old Paarl, left into Bill Bezuidenhout, right into Suikerbossie Road, left into Old Oak, right into Eversdal/Stellenryk, right into De Bron, right into Vredekloof, left into Boulevard Road, right into De Bron Road and return along the same route. 124 Bellville - Cape Town ------From taxi rank in Suid Street Bellville, right into Charl Malan Street, left into Voortrekker Road, along Voortrekker Road through Parow, Goodwood, Maitland and Salt River, into Russel Street, right into Sir Lowry Road, right into Oswald Pirow Street to Top Deck Cape Town railway station Cape Town and return along the same route. (drop-off only) J33 Bellville - Century City Via N1 ------From Bellville taxi rank into South Street, right into Durban Road, left onto N1 Freeway, left into Sable Road, right into Ratanga Road and right

into Century City taxi rank and return along the same route.

F43 Bellville - Atlantis _____ From taxi rank at Bellville railway station Bellville, into South Road, right into Durban Road, along Durban Road which becomes Willie van Schoor Road, along Willie van Schoor Road which becomes Durbanville Road, along Durbanville Road, at circle in Durbanville into Koeberg Road, into Adderley Street, into R304, along R304 to Atlantis, left into Reygersdal Road, right into Wesfleur circle, left into taxi rank at Wesfleur Atlantis and return along the same route. Q74 Bellville - Ceres _____ From Bellville taxi rank Charl Malan Road, Voortrekker Road, R300, N1, Klapmuts Road to Wellington Road, R303 past Hermon, Tulbagh, Wolsely to Ceres and return along the same route. drop off only. R94 Bellville - Robertson _____ From Bellville station transport interchange off Bellrail Road, left into Bellrail Road, right into Charl Malan Street, left into Voortrekker Road, right into Durban Road (no pick up & drop offs) right onto N1 off-ramp onto the N1 via Hoog street, left into Hoog Street via Worcester via R60 right into Robertson taxi rank and return along the same route. P51 Bellville - Langa _____ From Bellville taxi rank, Charl Malan Street, left Voortrekker road, left Vanguard drive, right to Langa taxi rank and return along the same route. N73 Bellville - Du Noon From Bellville taxi rank into Charl Malan left into Voortrekker right into Durban Road into Frans Conradie into McIntyre, into Plattekloof Road into Potsdam into Du Noon taxi rank and return along the same route. K91 Bellville - George _____ From Bellville interchange, right into Voortrekker Road, R300, N2, Somerset West, Grabouw, Caledon, Heidelberg, Mossel Bay to George taxi rank and return along the same route. M42 Bellville - East London From Bellville via Paarl, Worcester, Touwsriver, Laingsburg, Leeu Gamka, Beaufort West, Aberdeen, Pearston, Somerset East, Cookhouse, Adelaide, Fort Beaufort, Alice, Middeldrift, Keiskammahoek, King William's Town, Bisho to East London and return along the same route. J23 Bellville - East London _____ From Bellville taxi rank into Charl Malan, right Voortrekker Road, right R300, left N2, proceed on N2 past Somerst West, Grabouw, Caledon, Riviersonderend, Riversdal, Mossel Bay, George, Knysna, Plettenberg Bay, Humansdorp, Port Elizabeth, Grahamstown into R72, along R72 to taxi rank in East London and return along the same route. G30 Bellville - Umtata _____ From taxi rank at Bellville in Charl Malan Street right into Voortrekker Street left onto R300 right onto N1 along N1 proceed until Beaufort West right onto R61 along R61 and proceed until Aberdeen left onto R57 and proceed until Graaf-Reinet right onto R62 along R61 until taxi rank at Umtata and return along the same route. T7 Bellvile - Sterkspruit -----From Bellville Station Transport Interchange off Bellrail Road, left into Bellrail Road, right into Charl Malan Street, left into Voortrekker Road, right into Durban Road (No pick up and drop offs) right onto N1 off-ramp onto the N1, via Paarl, Worcester, Laingsburg, Beaufort West, Three Sisters, Richmond, Hanover, Venterstad, Burgersdorp, Aliwal North to Sterkspruit and return along the same route. T11 Bellville - Matatiele

From Bellville Station Transport Interchange off Bellrail Road, left into Bellrail Road, right into Charl Malan Street, left into Voortrekker Road, right into Durban Road, (No pick up and drop offs) right onto nl offramp onto N1, via Paarl, Worcester, Laingsburg, Beaufort West, Three Sisters, Richmond, Hanover, Middelburg, Steynsburg, Molteno, Dordrecht, Elliot, Ugie, Maclear, Mount Fletcher to Matatiele and return along the same route. T12 Bellville - Cala

From Bellville Station Transport Interchange off Bellrail Road, left into Bellrail Road, right into Charl Malan Street, left into Voortrekker Road, right into Durban Road, (No pick up and drop offs) right onto N1 off-ramp onto the N1, via Paarl, Worcester, Laingsburg, Beaufort West, Aberdeen, Graaff Reinet, Cradock, Tarkastad, Queenstown, Lady Frere to Cala and return along the same route. T13 Bellville - Willowvale

From Bellville StationTransport Interchange off Bellrail Road, left into Bellrail Road, right into Charl Malan Street, left into Voortrekker Road, right into Durban Road, (No pick up and drop offs) right onto N1 off-ramp onto the N1, via Paarl, Worcester, Laingsburg, Beaufort West, Aberdeen, Graaff Reinet, Cradock, Tarkastad, Queenstown, Cofimvaba, Tsomo, Ngqamkwe, Centane to Willowvale and return along the same route. T14 Bellville - Umtata

From Bellville Station Transport INterchang off Bellrail Road, left into Bellrail Road, right into Charl Malan Street, left into Voortrekker Road, right into Durban Road, (No pick up and drop offs) right onto N1 offramp onto the N1, via Paarl, Worcester, Laingsburg, Beaufort West, Aberdeen, Graaff Reinet, Cradock, Tarkastad, Queenstown, Cofimvaba, Tsomo, Ngqamakwe, Centane, Willowvale, Idutywa, Elliotdale, Mqanduli to Umtata and return along the same route.

T3 Bellville - Matatiele

From Bellville Station Transport Interchange off Bellrail Road, left into Bellrail Road, right into Charl Malan Street, left into Voortrekker Road, right into Durban Road, (No pick up and drop offs) right onto N1 off-ramp onto the N1 via Paarl, Worcester, Laingsburg, Beaufort West, Aberdeen, Graaff Reinet, Middelburg, Steynsburg, Molteno, Dordrecht, Indwe, Elliot, Ugie, Maclear, Mount Fletcher to Matatiele and return along the same route.

T4 Bellville - Matatiele

From Bellville Station Transport Interchange off Bellrail Road, left into Bellrail Road, right into Charl Malan Street, left into Voortrekker Road, right into Durban Road, (No pick up and drop offs) right onto N1 off-ramp onto the N1, via Paarl, Worcester, Laingsburg, Beaufort West, Aberdeen, Graaff Reinet, Cradock, Tarkastad, Queenstown, Lady Frere, Cala, Elliot, Ugie, Maclear, Mount Fletcher to Matatiele and return along the same route. T5 Bellville - Umtata

From Bellville Station Transport Interchange off Bellrail Road, left into Bellrail Road, right into Charl Malan Street, left into Voortrekker Road, right into Durban Road, (No pick up and drop offs) right onto N1 offramp onto the N1, via Paarl, Worcester, Laingsburg, Beaufort West, Aberdeen, Graaff Reinet, Middelburg, Steynsburg, Cradock, Sada, Queenstown, Lady Frere, Cofimvaba, Tsomo, Engcobo, Dordrecht, Indwe, Ugie, Maclear, Tsolo, Qumbu, Mount Frere, Mount Fletcher, Matatiele, Kokstad, Pearston, Adelaide, Fort Beaufort, Alice, Peddie, King Williamstown, East London, Butterworth, Centane, Idutywa, Willowvale to Umtata and return along the same route. T6 Bellville - King Williams Town

From Bellville Station Transport Interchange off Bellrail Road, left into Bellrail Road, right into Charl Malan Street, left into Voortrekker Road, right into Durban Road, (No pick up and drop offs) right onto N1 offramp onto the N1, via Paarl, Worcester, Laingsburg, Beaufort West, Aberdeen, Graaff Reinet, Cradock, Tarkastad, Queenstown, Cathacart, Stutterheim to King Williams Town and return along the same route. K90 Bellville - King William's Town

Bellville - Charl Malan (rt) Voortrekker Road (lt) R300 - (rt) N1 proceed over N1 past Paarl, Worcester, De Doorns, Touwsriver, Laingsburg, Beaufort West, (rt) into R61 past Aberdeen, Graaff Reinet, proceed past Bedford, Adelaide, Fort Beaufort, proceed over R63 turn - (lt) High Street to Alice taxi rank. (lt) R63 to Keiskammahoek taxi rank opposite post office, proceed with R352 to Tandala - (lt) N2. Proceed along N2 (rt) to Wellington Street to King William's town taxi rank and return along the same route.

T8 Bellville - Lady Frere

From Bellville Sation Transport Interchange off Bellrail Road, left into Bellrail Road, right into Charl Malan Street, left into Voortrekker Road, right into Durban Road, (No pick up and drop offs) right onto N1 off-ramp onto the N1, via Paarl, Worcester, Laingsburg, Beaufort West, Aberdeen, Graaff Reinet, Cradock, Tarkastad, Queenstown to Lady Frere and return along the same route.

T10 Bellville - Idutywa

From Bellville Station Transport Interchange off Bellrail Road, left into Bellrail Road, right into Charl Malan Street, left into Voortrekker Road, right into Durban Road, (No pick up and drop offs) right onto N1 offramp onto the N1, via Paarl, Worcester, Laingsburg, Beaufort West, Aberdeen, Graaff Reinet, Cradock, Tarkastad, Queenstown, Cofimvaba, Tsomo, Ngqamakwe, Butterworth to Idutywa and return along the same route. R93 Bellville - Malmesbury

From Bellville Station Transport Interchange off Bellrail Road, left into Bellrail Road, right into Carl Malan Street left into Voortrekker Road, right into Durban Road (no pick and drop offs) left onto N1 off-ramp onto the N1 proceed along the N1 right onto N7 off-ramp proceed straight along the N7 towards Malmesbury taxi rank and return along the same route. N88 Bellville - Worcester

From Bellville Interchange, Voortrekker, right Durban Road via N1, Paarl, Worcester, Robertson, Montague to Ashton taxi rank and return along the same route.

U58 Bellville - Villiersdorp

From Bellville Station Transport, right into Bellrail Road, left into Robert Sobukwe Road, right into Voortrekker Road which becomes Strand Road, which becomes Van Riebeeck Road (R102) left onto the N2 proceed straight along the N2 to Grabouw to Villiersdorp and return along the same route.

U61 Bellville - Bonnievale

From Bellville Station Transport, left into Bellrail Road, right Charl Malan, left into Voortrekker Road, right into Durban Road, right onto N1 Off - Ramp onto N1 proceed straight along the N1 to Paarl, Worcester, Robertson past Ashton turn right to Bonnievale and return along the same route.

U63 Bellville - Polokwane

From Bellville Station Transport, left into Bellrail Road, right Charl Malan, left into Voortrekker Road, right into Durban Road, right onto N1 Off - Ramp onto N1 proceed straight along the N1 to Paarl, Worcester, Laingsburg, Beaufort West, Three Sisters, Richmond, Hanover, Colesburg, Bloemfontein, Kroonstad, Johannesburg, Pretoria to Polokwane and return along the same route. U64 Bellville - Durban

From Bellville Station Transport, left into Bellrail Road, right Charl Malan, left into Voortrekker Road, right into Durban Road, right onto N1 Off - Ramp onto N1 proceed straight along the N1 to Paarl, Worcester, Laingsburg, Beaufort West, Richmond, Hanover, Middelburg, Steynsburg, Molteno, Dodrecht, Indwe, Elliot, Ugie, Maclear, Mount Fletcher, Matatiele, Kokstad to Durban and return along the same route. T16 Bellville - Port Elizabeth

From Bellville Station Transport Interchange off Bellrail Road, left into Bellrail Road, right into Charl Malan Street, left into Voortrekker Road, right into Durban Road, (No pick up and drop offs) right onto N1 off-ramp onto the N1, via Paarl, Worcester, Ashton, Swellendam, Heidelberg, George, Knysna, Plettenberg Bay to Port Elizabeth and return along the same route.

Bellville - Moorreesburg

From Bellville taxi rank join Durban road, Pass Durbanville to N7, Malmesbury to Moorreesburg and return . Bellville - Vredendal

From Bellville taxi rank join Durban road, pass Durbanville to N7,Malmesbury, Moorreesburg, Piketberg,Citrusdal, Clanwilliam, Klawer to Vredendal and return along the same route. Bellville - East London

From Bellville Interchange into Charl Malan Street into Voortrekker Road ,left into R300, into the N1 pass Paarl, Worcester, Laingsburg, Beaufort West to Graaf Reinet, right to Port Elizabeth through Jansenville, Somerset East, Adelaide Fort Beaufort, Madala, Alice, King Williams Town to East London and return along the same route

OP.8313394. (2) MADOLO ZAMUBUNTU PATRIC ZP ID No 5904265329084. (3) District: BELLVILLE. Postal address: 14669 MALIFA STREET, BLOEKOMBOS, KRAAIFONTEIN, 7570 c/o BLOEWATA P O BOX 1112, KRAAIFONTEIN, 7570. (4) Additional Authority, Permit No. 1766609/3 from MADOLO ZAMUBUNTU PATRIC ZP (15 x passengers, district: BELLVILLE). (5) 1 x 15 passengers. (6) The conveyance of taxi passengers. (7) Authority: Permit No. 1766609/3 1 Bellville - Durbanville ------2 Bellville - Nyanga ------4 Bellville - Mowbray ------40 Bellville - Wallacedene -------175 Bellville - Eversdal _____ 405 Bellville- Bloekombos 601 Bellville - Welgemoed ------602 Bellville - Welgemoed F77 Bellville - Mitchell's Plain _____ P54 Bellville - Cape Gate Mall _____ Additional Authority See reference number: 8313381 for detailed route. OP.8313397. (2) SEGERS ALISTAIR WILLIAM AW ID No 6805045324080. (3) District: WYNBERG. Postal address: 42 3RD AVENUE, RETREAT, 7945. (4) NEW APPLICATION. (5) 1 x 14 passengers. (6) The conveyance of other. (7)Authority: Scholar service _____ The conveyance of learners from their residences situated in Muizenberg, Vrygrond, Seawinds, Lavender Hill, Steenberg, Cafda, Retreat, Grassy Park to their respective schools namely Muizenberg High, St Anthonys Catholic Primary and Steenberg High and return. Timetable _____ Morning 06h00 - 08h00 Afternoon 12h00 - 16h00 Staff service _____ The conveyance of staff from their workplace namely Sign & Seal Trading 99 Pty Ltd T/A Jonkershuis Constantia and Frobisher Trading 72 Pty Ltd T/A The Brasserie to their residences situated in the following areas: Khayelitsha, Bonteheuwel, Manenberg, Samora, Langa, Delft, Nyanga, Crossroads, Westlake, Capricorn, Steenberg and Retreat. Timetable _____ Evening 18h00 - 21h00 21h30 - 02h00 OP.8313398. (2) SAM WELILE ALBERT WA ID No 4404285403085. (3) District: BELLVILLE. Postal address: 3654 NTOKOZWENI STREET, CROSS ROADS, NYANGA, 7750. (4) NEW APPLICATION. (5) 1 x 16 passengers. (6) The conveyance of

taxi passengers. (7) Authority:

2 Bellville - Nyanga

From taxi rank at Bellville, right into Charl Malan Street, right into Bellrail Road, right into Modderdam Road, left into Borchards Quarry Road, right into Ny 108, left into Owen Road, left into Millers Road, right into Zwelitsha Drive, right into Sithandathu Road to Nyanga taxi rank and return along the same route.

OP.8313399. (2) SAM WELILE ALBERT WA ID No 4404285403085. (3) District: BELLVILLE. Postal address: 3654 NTOKOZWENI STREET, CROSS ROADS, NYANGA, 7750. (4) NEW APPLICATION. (5) 1 x 16 passengers. (6) The conveyance of taxi passengers. (7) Authority: 1 Bellville - Durbanville

From taxi rank at Bellville, left into Station Road, right into Durban Road which becomes Willie van Schoor Road, left into Bill Bezuidenhout Road, right into Tyger Valley centre, right into Old Oak Road, left into Durbanville Road, right into Wellington Road, left into New Street, right into Durbanville taxi rank and return along the same route. 2 Bellville - Nyanga

From taxi rank at Bellville, right into Charl Malan Street, right into Bellrail Road, right into Modderdam Road, left into Borchards Quarry Road, right into Ny 108, left into Owen Road, left into Millers Road, right into Zwelitsha Drive, right into Sithandathu Road to Nyanga taxi rank and return along the same route.

4 Bellville - Mowbray

From the taxi rank at Bellville, right into Charl Malan Street, right into Bellrail Road, right into Modderdam Road which becomes Duinefontein Road, right into Klipfontein Road, along Klipfontein Road which becomes Durban Road to taxi rank at Mowbray railway station and return along the same route.

40 Bellville - Wallacedene

From taxi rank at Bellville railway station, right into Charl Malan Street, right into Voortrekker Road, left into Old Paarl Road past Brackenfell, Northpine, Scottsdene to Wallacedene turn-off to taxi rank Wallacedene and return along the same route. 175 Bellville - Eversdal

From taxi rank in Bellville, into Charl Malan Street, right into Voortrekker Road, left with Old Paarl Road, left into Bill Bezudenhout Avenue, right into Suikerbossie Street, left into Old Oak Road, right into Panorama Road, left into Mountainview, right into Edelweis Street, right into Kendal Road, right into Sondal cross Eversdal Road into Mopanie Street, left into Bethanie Street, right into Vyeboom Street, Eversdal and return as follow: right into Hebron Street cross Eversdal Road, into Chanteleur cross Mountanview into Panoram Road cross Old Paarl Road, into Sonneblom Street, left into Bill Bezuidenhout, right into Old Paarl Road, right into Voortrekker Road, left into Charl Malan Street to taxi rank in Bellville railway station.

404 Bellville - Bloekombos

From Bellville taxi rank Bellville, into Charl Malan Street, right into Voortrekker Road, left into Old Paarl Road, right into Northpine Drive, into Buitensingel, into Park Avenue, into Boesak Street, right into First Gate to Wallacedene, into Second Gate into Bloekombos and return along

the same route. 405 Bellville - Bloekombos _____ From Bellville taxi rank Bellville, into Charl Malan Street, right into Voortrekker Road, left into Old Paarl Road, right into Botfontein Road, left into Boesak Street, right into First Gate at Wallacedene, into Second Gate at Bloekombos and return along the same route. 601 Bellville - Welgemoed _____ From taxi rank at Bellville, into Station Road, right into Durban Road, left into AJ West Road, left into Market Street, right into Landros Street, left into Voortrekker Road, right into Lincoln Avenue, left into Frans Conradie Drive, right into Mike Pienaar Drive, left at Karl Bremer to drop-off and pick-up, left into Mike Pienaar, into Jip de Jager Drive, right into Van Riebeeckhof Road to Welgedacht, Welgemoed to drop-off and pick-up only and return along the same route. 602 Bellville - Welgemoed _____ From taxi rank at Bellville, into Station Road, right into Durban Road, left into AJ West Road, left into Market Street, right into Landros Street, left into Voortrekker Road, right into Lincoln Avenue, left into Hendrik Vervoed Road, right into Jip de Jager Drive, right into van Riebeeckhof Road to Welgedacht, Welgemoed to drop-off and pick-up only and return along the same route. F77 Bellville - Mitchells Plain _____ From taxi rank in Bellville, into Charl Malan Street, right into Voortrekker Road, right into R300, along R300, left into AZ Berman Road, right into Imperial Road, right into First Avenue to Mitchells Plain taxi rank Mitchells Plain and return along the same route. H57 Bellville - Worcester _____ From taxi rank at Bellville left into Charl Malan Street right into Voortrekker Street left into R300 Kuilsriver National Road right N1 pass Paarl till first robot till Worcester turn right into Brandweg Road along Rabie Avenue left into Tulbach Street till taxi rank at the corner of Baring and Tulbach Streeet at Worcester and return along the same route. OP.8313400. (2) SEGERS COLLEEN CAROL CC ID No 7211070201088. (3) District: WYNBERG. Postal address: 42 3RD AVENUE, RETREAT, 7945. (4) NEW APPLICATION. (5) 1 x 14 passengers. (6) The conveyance of other. (7)Authority: Scholar service _____ Staff service _____ See reference number:8313397 for detailed route. OP.8313401. (2) SEGERS COLLEEN CAROL CC ID No 7211070201088. (3) District: WYNBERG. Postal address: 42 3RD AVENUE, RETREAT, 7945. (4) NEW APPLICATION. (5) 1 x 14 passengers. (6) The conveyance of other. (7)Authority: Scholar service _____ Staff service _____ See reference number:8313397 for detailed route.

WYNBERG. Postal address: NY1 N027, GUGULETHU, 7160. (4) NEW APPLICATION. (5) 1 x 15 passengers. (6) The conveyance of taxi passengers. (7) Authority: E79 Kuwait - Harare

From taxi rank in Site C Kuwait, left into Solomon Tshuku Street, left into Maphongwana Avenue, right into Lansdowne Road, into Luzuko and Driftsand, into Old Faure Road, back into Lansdowne Road, right into Mew Way, left into Pama Road, right into Kusana Road, right into Makabeni Road, left into Spine Road, left into Ntlazane Road, right into Steve Biko Road, left into Bukwayo Road, right into Ncumo Road, right into Funza Street, into Kuyasa, into Walter Sisulu Road, into Makaya Oscar Mpetha, into Tambo Road, into Batandwa Ndondo Road to Harare and return along the same route. E80 Kuwait - Makaza

From taxi rank in Site C Kuwait, left into Solomon Tshuku Street, left into Maphongwana Avenue, right into Lansdowne Road, into Luzuko and Driftsand, into Old Faure Road, back into Lansdowne Road, right into Mew Way, left into Pama Road, right into Kusana Road, right into Makabeni Road, left into Spine Road, into Lwandle Drive, into Albertina Sisulu, into Mongezi Road, into Lawulo, right into Lansdowne Road, into Tutu Avenue, right into Lindela Road to Makaza and return along the same route.

E81 Kuwait - Macassar

From taxi rank in Site C Kuwait, right into Solomon Tshuku Street, left into Lansdowne Road, right into Mew Way, left into Pama Road, left into Bonga Drive (M45), into Sulani Drive, into Nyathi Avenue, into Lansdowne Road, right into Fukutha Road, into Cekecha Road to Macassar and return along the same route.

132 Khayelitsha - Bellville


From Taxi rank at Khayelitsha, left at traffic signal, left onto N2, proceed along N2, left at R300 off-ramp, along R300 towards Bellville, left at Kuilsriver / Bellville off-ramp, left into Strand Street, which becomes Voortrekker Road Bellville, left into Modderdam Road, right into Belrail Road to Bellville Taxi rank Bellville and return along the same route.

H87 Khayelitsha - Mbekweni Via Kayamandi

From Khayelitsha taxi rank turn right into Hoza Road, left into Lansdowne Road, left into Mew Way, right into N2, left into R310 Baden Powell Drive, right into M12, left into Adam Tas Road, lef tinto Bird Road R304, left into Matsithandane Road to Kayamandi taxi rankproceed to Paarl, through to Kayamandi turn back left into Bird Road, R304, lef tinto N1, left into Jan Van Riebeeck Drive, R301, left into Oosbosch Street, right into Drommedaris Street joining Madikane Street, left into Sun Street to Mbekweni taxi rank and return via the same route subject to the conditions: (a) that no passengers to embark in the Stellenbosch areas. (b) not more thatn five (5) vehicles per day on this route. (c) this authority is only valid on Saturdays and Sundays.

OP.8313408. (2) MPAHLENI SANDI THEO ST ID No 6712245904085. (3) District: WYNBERG. Postal address: NY1 N027, GUGULETHU, 7160. (4) NEW APPLICATION.

CONTINUES ON PAGE 514—PART 5



(5) 1 x 15 passengers. (6) The conveyance of taxi passengers. (7) Authority: See reference number: 8313407 for detailed route. OP.8313411. (2) S MOGODA TRANSPORT PTY LTD ID No 201427476307. (3) District: WYNBERG. Postal address: B1800, WHITE CITY, NYANGA, 7750. (4) NEW APPLICATION. (5) 1 x 13 passengers. (6) The conveyance of other. (7) Authority: Staff service _____ The conveyance of staff from their workplace namely Banana Jam situated in Kenilworth to their places of residence situated in Wynberg, Lansdowne, Ottery, Rylands, Observatory, Woodstock, Gugulethu and Nyanga. Timetable _____ Pick up 23h30 Drop off 01h00 Scholar service _____ The conveyance of learners from their places of residence situated in Nyanga, Phillipi, Crossroads, Gugulethu and Heideveld to their respective schools namely St Theresa Cyprus Primary, Athlone North Primary and Kewtown Primary and return. Timetable _____ Morning 05h45 - 07h55 Afternoon 14h00 - 16h00 OP.8313433. (2) BUSHULA SHWALAKE S ID No 5506145796083. (3) District: BELLVILLE. Postal address: 14929 VALENCIA STREET, BLOEKOMBOS, KRAAIFONTEIN, 7570. (4) NEW APPLICATION. (5) 1 x 13 passengers. (6) The conveyance of taxi passengers. (7) Authority: E89 Wallacedene - Durbanville From Taxi rank in Boesak Street Wallacedene, right into La Boheme Street, right into Botfontein Road, into Van Riebeeck Road, into Brighton Road, into Langeberg Road, left into Wellington Road to Taxi rank in Nuwe Street Durbanville and return along the same route. F16 Wallacedene - Bellville From taxi rank at Wallacedene in Laboheme Road right into Botfontein Road left into Ou Paarl Road proceed to Bellville right into Voortrekker Road left into Modderdam Road right into Belrail Road proceed to taxi rank at Bellville railway station and return along the same route. OP.8313447. (2) MOSELE THOBILE SYDNEY TS ID No 6809265702082. (3) District: WYNBERG. Postal address: 18431 CRESCENT 58, PHILLIPHI PARK, PHILLIPHI, 7785. (4) NEW APPLICATION. (5) 1 x 7 passengers. (6) The conveyance of other. (7) Authority: Scholar service _____ The conveyance of learners from their residences situated in Phillipi and Lower Crossroads to their respective schools namely Imbasa Public School, Cornflower Primary School, Weltevreden Valley Core Primary and Lantana Primary School and return. Timetable _____

No. 38964 515

```
Morning 06h00 - 09h00
Afternoon 13h00 - 17h00
OP.8313468. (2) LUMKO BOOYSEN B ID No 5803305472088. (3) District:
BELLVILLE. Postal address: 12120 NTONGANA STREET, WALLACEDENE,
KRAAIFONTEIN, 7570. (4) Additional Authority, Permit No. 1789703/2 from
LUMKO BOOYSEN B (15 x passengers, district: BELLVILLE). (5) 1 x 15
passengers. (6) The conveyance of taxi passengers. (7) Authority:
          Permit No. 1789703/2
2 Bellville - Nyanga
H56 Bellville - Hermanus
 _____
Additional Authority
______
1 Bellville - Durbanville
_____
From taxi rank at Bellville, left into Station Road, right into Durban
Road which becomes Willie van Schoor Road, left into Bill Bezuidenhout
Road, right into Tyger Valley centre, right into Old Oak Road, left into
Durbanville Road, right intoAD, Wellington Road, left into New Street,
right into Durbanville taxi rank and return along the same route.
601 Bellville - Welgemoed
______
From taxi rank at Bellville, into Station Road, right into Durban Road,
left into AJ West Road, left into Market Street, right into
Landros Street, left into Voortrekker Road, right into Lincoln Avenue,
left into Frans Conradie Drive, right into Mike Pienaar
Drive, left at Karl Bremer to drop-off and pick-up, left into Mike
Pienaar, into Jip de Jager Drive, right into Van RiebeeckhofJIP DE
Road to Welgedacht, Welgemoed to drop-off and pick-up only and return
along the same route.
602 Bellville - Welgemoed
------
From taxi rank at Bellville, into Station Road, right into Durban Road,
left into AJ West Road, left into Market Street, right into
Landros Street, left into Voortrekker Road, right into Lincoln Avenue,
left into Hendrik Vervoed Road, right into Jip de Jager Drive, right into
van Riebeeckhof Road to Welgedacht, Welgemoed to drop-off and pick-up
only and return along the same route.
4 Bellville - Mowbray
_____
From the taxi rank at Bellville, right into Charl Malan Street, right
into Bellrail Road, right into Modderdam Road which becomes Duinefontein
Road, right into Klipfontein Road, along Klipfontein Road which becomes
Durban Road to taxi rank at Mowbray railway station and return along the
same route.
40 Bellville - Wallacedene
________________
From taxi rank at Bellville railway station, right into Charl Malan
Street, right into Voortrekker Road, left into Old Paarl Road past
Brackenfell, Northpine, Scottsdene to Wallacedene turn-off to taxi rank
Wallacedene and return along the same route.
175 Bellville - Eversdal
______
From taxi rank in Bellville, into Charl Malan Street, right into
Voortrekker Road, left with Old Paarl Road, left into Bill Bezudenhout
```

Avenue, right into Suikerbossie Street, left into Old Oak Road, right into Panorama Road, left into Mountainview, right into Edelweis Street, right into Kendal Road, right into Sondal cross Eversdal Road into Mopanie Street, left into Bethanie Street, right into Vyeboom Street, Eversdal and return as follow: right into Hebron Street cross Eversdal Road, into Chanteleur cross Mountanview into Panoram Road cross Old Paarl Road, into Sonneblom Street, left into Bill Bezuidenhout, right into Old Paarl Road, right into Voortrekker Road, left into Charl Malan Street to taxi rank in Bellville railway station. 405 Bellville - Bloekombos

From Bellville taxi rank Bellville, into Charl Malan Street, right into Voortrekker Road, left into Old Paarl Road, right into Botfontein Road, left into Boesak Street, right into First Gate at Wallacedene, into Second Gate at Bloekombos and return along the same route. F77 Bellville - Mitchells Plain

From taxi rank in Bellville, into Charl Malan Street, right into Voortrekker Road, right into R300, along R300, left into AZ Berman Road, right into Imperial Road, right into First Avenue to Mitchells Plain taxi rank Mitchells Plain and return along the same route. N73 Bellville - Du Noon

From Bellville taxi rank into Charl Malan left into Voortrekker right into Durban Road into Frans Conradie into McIntyre, into Plattekloof Road into Potsdam into Du Noon taxi rank and return along the same route. K92 Bellville - Stellenbosch

From Bellville Interchange left into Modderdam Road, right into Voortrekker Road, that becomes Strand Street, left into Labella Road, right into Bottelary Road, right into R304, joins Bird Road, to taxi rank and return along the same route.

K57 Bellville - Lower Cross Roads

From taxi rank at Bellville right into Charl Malan Street right into Belrail Road right into Modderdam Road left into Borchards Quarry Road right into NY108 left into Owen Road left into M5 Drive proceed to Phillipi Ngulube Road left Symphony Road proceed right Stock Road left Ngwebeba Road and return the same route. Q56 Bellville - Lower Cross Roads

From Bellville Interchange Modderdam Road left Stellenbosch Road right to M171 to Symphony Way turn left Nondlwana Road Ntloyiya Road right Qaqnzi Street left to Lower Cross Roads taxi rank.

P72 Bellville - Samora

From Bellville Interchange right into Bellrail Road, Modderdam Road, left into Borchards Quarry, right Miller N5, right NY 6, left NY 108, let NY 1, right Lansdowne left in Duinefontein Ext, left into Vanguard Drive, left into Oliver Tambo Drive to rank and return along the same route. P51 Bellville - Langa

From Bellville taxi rank, Charl Malan Street, left Voortrekker Road, left Vanguard Drive, right to Langa taxi rank and return along the same route. P54 Bellville - Cape Gate Mall

From Bellville public transport interchange, right into Charl Malan left

Voortrekker right into Durban Road, right into N1, left into Okavango Road, right into Cape Gate Centre and return along the same route. P55 Bellville - Tyger Valley Mall via Tyger Waterfront

From Bellville public transport interchange, left into Bellrail Road, right into Charl Malan, left Voortrekker Road, right into Durban Road, left into Bill Bezuidenhout, right into Frans Conradie, (drop off only at Woodbridge Shopping Centre and Tyger Waterfront area, right into Tyger Valley Mall and return along the same route. P56 Bellville - Vredekloof

From Bellville public transport interchange, Bellrail Road, left Modderdam Road, right Voortrekker Road, left into Old Paarl, left into Bill Bezuidenhout, right into Suikerbossie Road, left into Old Oak, right into Eversdal/Stellenryk, right into De Bron, right into Vredekloof, left into Boulevard Road, right into De Bron Road and return along the same route.

124 Bellville - Cape Town

From taxi rank in Suid Street Bellville, right into Charl Malan Street, left into Voortrekker Road, along Voortrekker Road through Parow, Goodwood, Maitland and Salt River, into Russel Street, right into Sir Lowry Road, right into Oswald Pirow Street to Top Deck Cape Town railway station Cape Town and return along the same route. (drop-off only) J33 Bellville - Century City Via N1

From Bellville taxi rank into South Street, right into Durban Road, left onto N1 Freeway, left into Sable Road, right into Ratanga Road and right into Century City taxi rank and return along the same route. F43 Bellville - Atlantis

From taxi rank at Bellville railway station Bellville, into South Road, right into Durban Road, along Durban Road which becomes Willie van Schoor Road, along Willie van Schoor Road which becomes Durbanville Road, along Durbanville Road, at circle in Durbanville into Koeberg Road, into Adderley Street, into R304, along R304 to Atlantis, left into Reygersdal Road, right into Wesfleur circle, left into taxi rank at Wesfleur Atlantis and return along the same route.

Q74 Bellville - Ceres

From Bellville taxi rank Charl Malan Road, Voortrekker Road, R300, N1, Klapmuts Road to Wellington Road, R303 past Hermon, Tulbagh, Wolsely to Ceres and return along the same route. drop off only. N88 Bellville - Worcester

From Bellville Interchange, Voortrekker, right Durban Road via N1, Paarl, Worcester, Robertson, Montague to Ashton taxi rank and return along the same route.

R94 Bellville - Robertson

From Bellville station transport interchange off Bellrail Road, left into Bellrail Road, right into Charl Malan Street, left into Voortrekker Road, right into Durban Road (no pick up & drop offs) right onto N1 off-ramp onto the N1 via Hoog street, left into Hoog Street via Worcester via R60 right into Robertson taxi rank and return along the same route. R93 Bellville - Malmesbury

From Bellville Station Transport Interchange off Bellrail Road, left into

Bellrail Road, right into Carl Malan Street left into Voortrekker Road, right into Durban Road (no pick and drop offs) left onto N1 off-ramp onto the N1 proceed along the N1 right onto N7 off-ramp proceed straight along the N7 towards Malmesbury taxi rank and return along the same route. H57 Bellville - Worcester

From taxi rank at Bellville left into Charl Malan Street right into Voortrekker Street left into R300 Kuilsriver National Road right N1 pass Paarl till first robot till Worcester turn right into Brandweg Road along Rabie Avenue left into Tulbach Street till taxi rank at the corner of Baring and Tulbach Streeet at Worcester and return along the same route. K91 Bellville - George

From Bellville interchange, right into Voortrekker Road, R300, N2, Somerset West, Grabouw, Caledon, Heidelberg, Mossel Bay to George taxi rank and return along the same route. M42 Bellville - East London

From Bellville via Paarl, Worcester, Touwsriver, Laingsburg, Leeu Gamka, Beaufort West, Aberdeen, Pearston, Somerset East, Cookhouse, Adelaide, Fort Beaufort, Alice, Middeldrift, Keiskammahoek, King William's Town, Bisho to East London and return along the same route. J23 Bellville - East London

From Bellville taxi rank into Charl Malan, right Voortrekker Road, right R300, left N2, proceed on N2 past Somerst West, Grabouw, Caledon, Riviersonderend, Riversdal, Mossel Bay, George, Knysna, Plettenberg Bay, Humansdorp, Port Elizabeth, Grahamstown into R72, along R72 to taxi rank in East London and return along the same route. G30 Bellville - Umtata

From taxi rank at Bellville in Charl Malan Street right into Voortrekker Street left onto R300 right onto N1 along N1 proceed until Beaufort West right onto R61 along R61 and proceed until Aberdeen left onto R57 and proceed until Graaf-Reinet right onto R62 along R61 until taxi rank at Umtata and return along the same route. T7 Bellvile - Sterkspruit

From Bellville Station Transport Interchange off Bellrail Road, left into Bellrail Road, right into Charl Malan Street, left into Voortrekker Road, right into Durban Road (No pick up and drop offs) right onto N1 off-ramp onto the N1, via Paarl, Worcester, Laingsburg, Beaufort West, Three Sisters, Richmond, Hanover, Venterstad, Burgersdorp, Aliwal North to Sterkspruit and return along the same route.

```
T11 Bellville - Matatiele
```

From Bellville Station Transport Interchange off Bellrail Road, left into Bellrail Road, right into Charl Malan Street, left into Voortrekker Road, right into Durban Road, (No pick up and drop offs) right onto nl offramp onto N1, via Paarl, Worcester, Laingsburg, Beaufort West, Three Sisters, Richmond, Hanover, Middelburg, Steynsburg, Molteno, Dordrecht, Elliot, Ugie, Maclear, Mount Fletcher to Matatiele and return along the same route.

T12 Bellville - Cala

From Bellville Station Transport Interchange off Bellrail Road, left into Bellrail Road, right into Charl Malan Street, left into Voortrekker Road, right into Durban Road, (No pick up and drop offs) right onto N1 off-ramp onto the N1, via Paarl, Worcester, Laingsburg, Beaufort West, Aberdeen, Graaff Reinet, Cradock, Tarkastad, Queenstown, Lady Frere to Cala and return along the same route. T13 Bellville - Willowvale

From Bellville StationTransport Interchange off Bellrail Road, left into Bellrail Road, right into Charl Malan Street, left into Voortrekker Road, right into Durban Road, (No pick up and drop offs) right onto N1 off-ramp onto the N1, via Paarl, Worcester, Laingsburg, Beaufort West, Aberdeen, Graaff Reinet, Cradock, Tarkastad, Queenstown, Cofimvaba, Tsomo, Ngqamkwe, Centane to Willowvale and return along the same route. T3 Bellville - Matatiele

From Bellville Station Transport Interchange off Bellrail Road, left into Bellrail Road, right into Charl Malan Street, left into Voortrekker Road, right into Durban Road, (No pick up and drop offs) right onto N1 off-ramp onto the N1 via Paarl, Worcester, Laingsburg, Beaufort West, Aberdeen, Graaff Reinet, Middelburg, Steynsburg, Molteno,Dordrecht, Indwe, Elliot, Ugie, Maclear, Mount Fletcher to Matatiele and return along the same route.

T4 Bellville - Matatiele

From Bellville Station Transport Interchange off Bellrail Road, left into Bellrail Road, right into Charl Malan Street, left into Voortrekker Road, right into Durban Road, (No pick up and drop offs) right onto N1 off-ramp onto the N1, via Paarl, Worcester, Laingsburg, Beaufort West, Aberdeen, Graaff Reinet, Cradock, Tarkastad, Queenstown, Lady Frere, Cala, Elliot, Ugie, Maclear, Mount Fletcher to Matatiele and return along the same route.

T5 Bellville - Umtata

From Bellville Station Transport Interchange off Bellrail Road, left into Bellrail Road, right into Charl Malan Street, left into Voortrekker Road, right into Durban Road, (No pick up and drop offs) right onto N1 offramp onto the N1, via Paarl, Worcester, Laingsburg, Beaufort West, Aberdeen, Graaff Reinet, Middelburg, Steynsburg, Cradock, Sada, Queenstown, Lady Frere, Cofimvaba, Tsomo, Engcobo, Dordrecht, Indwe, Ugie, Maclear, Tsolo, Qumbu, Mount Frere, Mount Fletcher, Matatiele, Kokstad, Pearston, Adelaide, Fort Beaufort, Alice, Peddie, King Williamstown, East London, Butterworth, Centane, Idutywa, Willowvale to Umtata and return along the same route.

T6 Bellville - King Williams Town

From Bellville Station Transport Interchange off Bellrail Road, left into Bellrail Road, right into Charl Malan Street, left into Voortrekker Road, right into Durban Road, (No pick up and drop offs) right onto N1 offramp onto the N1, via Paarl, Worcester, Laingsburg, Beaufort West, Aberdeen, Graaff Reinet, Cradock, Tarkastad, Queenstown, Cathacart, Stutterheim to King Williams Town and return along the same route. K90 Bellville - King William's Town

Bellville - Charl Malan (rt) Voortrekker Road (lt) R300 - (rt) N1 proceed over N1 past Paarl, Worcester, De Doorns, Touwsriver, Laingsburg, Beaufort West, (rt) into R61 past Aberdeen, Graaff Reinet, proceed past Bedford, Adelaide, Fort Beaufort, proceed over R63 turn - (lt) High Street to Alice taxi rank. (lt) R63 to Keiskammahoek taxi rank opposite post office, proceed with R352 to Tandala - (lt) N2. Proceed along N2 (rt) to Wellington Street to King William's town taxi rank and return

along the same route. T8 Bellville - Lady Frere _____ From Bellville Sation Transport Interchange off Bellrail Road, left into Bellrail Road, right into Charl Malan Street, left into Voortrekker Road, right into Durban Road, (No pick up and drop offs) right onto N1 off-ramp onto the N1, via Paarl, Worcester, Laingsburg, Beaufort West, Aberdeen, Graaff Reinet, Cradock, Tarkastad, Queenstown to Lady Frere and return along the same route. T10 Bellville - Idutywa ------From Bellville Station Transport Interchange off Bellrail Road, left into Bellrail Road, right into Charl Malan Street, left into Voortrekker Road, right into Durban Road, (No pick up and drop offs) right onto N1 offramp onto the N1, via Paarl, Worcester, Laingsburg, Beaufort West, Aberdeen, Graaff Reinet, Cradock, Tarkastad, Queenstown, Cofimvaba, Tsomo, Ngqamakwe, Butterworth to Idutywa and return along the same route. U61 Bellville - Bonnievale _____ From Bellville Station Transport, left into Bellrail Road, right Charl Malan, left into Voortrekker Road, right into Durban Road, right onto N1 Off - Ramp onto N1 proceed straight along the N1 to Paarl, Worcester, Robertson past Ashton turn right to Bonnievale and return along the same route. U63 Bellville - Polokwane _____ From Bellville Station Transport, left into Bellrail Road, right Charl Malan, left into Voortrekker Road, right into Durban Road, right onto N1 Off - Ramp onto N1 proceed straight along the N1 to Paarl, Worcester, Laingsburg, Beaufort West, Three Sisters, Richmond, Hanover, Colesburg, Bloemfontein, Kroonstad, Johannesburg, Pretoria to Polokwane and return along the same route. U64 Bellville - Durban _____ From Bellville Station Transport, left into Bellrail Road, right Charl Malan, left into Voortrekker Road, right into Durban Road, right onto N1 Off - Ramp onto N1 proceed straight along the N1 to Paarl, Worcester, Laingsburg, Beaufort West, Richmond, Hanover, Middelburg, Steynsburg, Molteno, Dodrecht, Indwe, Elliot, Ugie, Maclear, Mount Fletcher, Matatiele, Kokstad to Durban and return along the same route. T16 Bellville - Port Elizabeth _____ From Bellville Station Transport Interchange off Bellrail Road, left into Bellrail Road, right into Charl Malan Street, left into Voortrekker Road, right into Durban Road, (No pick up and drop offs) right onto N1 off-ramp onto the N1, via Paarl, Worcester, Ashton, Swellendam, Heidelberg, George, Knysna, Plettenberg Bay to Port Elizabeth and return along the same route. U58 Bellville - Villiersdorp _____ From Bellville Station Transport, right into Bellrail Road, left into Robert Sobukwe Road, right into Voortrekker Road which becomes Strand Road, which becomes Van Riebeeck Road (R102) left onto the N2 proceed straight along the N2 to Grabouw to Villiersdorp and return along the same route.

Bellville - Vredendal

From Bellville taxi rank join Durban road, pass Durbanville to N7, Malmesbury, Moorreesburg, Piketberg, Citrusdal, Clanwilliam, Klawer to Vredendal and return along the same route. Bellville - Moorreesburg ------From Bellville taxi rank join Durban road, Pass Durbanville to N7, Malmesbury to Moorreesburg and return. Bellville - East London _____ From Bellville Interchange into Charl Malan Street into Voortrekker Road ,left into R300, into the N1 pass Paarl, Worcester, Laingsburg, Beaufort West to Graaf Reinet, right to Port Elizabeth through Jansenville, Somerset East, Adelaide Fort Beaufort, Madala , Alice, King Williams Town to East London and return along the same route OP.8313470. (2) NDOKO TEMBISILE CLIFFORD TC ID No 5602135766085. (3) District: WYNBERG. Postal address: NY 126 NO.27, GUGULETU, 7750 c/o CATA EYONA CORNER NY1 AND NY 135, GUGULETHU, 7785. (4) Additional Authority, Permit No. 1532059/8 from NDOKO TEMBISILE CLIFFORD TC (13 x passengers, district: WYNBERG). (5) 1 x 13 passengers. (6) The conveyance of taxi passengers. (7) Authority: Permit No. 1532059/8 C16 Guguletu - Cape Town ------K36 Guquletu - Killarney _____ D16 Guguletu - Cape Town J80 Guguletu - Killarney Via Melkbosstrand M74 Guguletu - Mowbray _____ U74 Guqulethu - Umtata _____ U75 Gugulethu - Queenstown ------U76 Gugulethu - Tsolo ------U77 Gugulethu - Tsolo _____ U78 Guqulethu - Mount Fletcher ------U79 Gugulethu - King Williams Town ------U80 Gugulethu - Lusikisiki U81 Gugulethu - Port St.Johns -----U82 Guqulethu - Coffi Bay _____ U83 Gugulethu - Lady Frere _____ U84 Gugulethu - Bhizana _____ U85 Gugulethu - Elliotdale (Xhorha) ------U86 Gugulethu - Mdantsane

```
-----
```

U87 Gugulethu - Mdantsane _____ U88 Gugulethu - Matatiele _____ U89 Gugulethu - Telle Bridge ------U90 Gugulethu - Johannesburg _____ U91 Gugulethu - Durban _____ U92 Gugulethu - Durban _____ Additional Authority Point A-Eyona Taxi Rank - Butterworth _____ From Eyona rank Gugulethu, right into Steve Biko Street, left into

Klipfontein Road, right into Duinefontein Road, right into N2 left onto R300, right into N1, Paarl, Worcester, Laingsburg, Prince Albert, Leeu Gamka, Beaufort West, Aberdeen, Graaff Reinet, Somerset East, Fort Beaufort, Alice, King William's Town, Bisho to Butterworth and return same route.

Eyona - East London

From Eyona rank Gugulethu, right into Steve Biko Street, left into Klipfontein Road, right into Duinefontein Road, right into N2 left onto R300, right into N1, Somerset, Heidelberg, Grabouw, Caledon, Swellendam, Riviersonderend, Mosselbay, George, Knysna, Port Elizabeth, Port Alfred, to East London and return along the same route. Eyona - East London

From Eyona rank Gugulethu, right into Steve Biko Street, left into Klipfontien Road, right into Duinefontein Road, right into n2, left onto R300, right into N1, Paarl, Worcester, Ashton, Swellendam, Heidelberg, George, Knysna, Pletternberg bay, Port Elizabeth, Port Alfred to East London and return along the same route. Eyona - Matatiele

From Eyona rank Gugulethu, right into Steve Biko Street, left into Klipfontein Road, right into Duinefontein Road, right into N2, left onto R300, right into N1, Worcester, Laingsburg, Beaufort West, Aberdeen, Graaff Reinet, Middelburg, Steynsburg, Molteno, Dordrecht, Indwe, Elliot, Ugie, Maclear, Mount Fletcher to Matatiele and return along the same route. Eyona - Matatiele

From Eyona rank Gugulethu, right into Steve Biko Street, left into Klipfontein Road, right into Duinefontein Road, right into N2, left onto R300, right into N1, Paarl, Worcetser, Laingsburg, Beaufort West, Aberdeen, Graaff Reinet, Cradock, Tarkastad, Queenstown, Lady Frere, Cala, Elliot, Ugie, Maclear, Mount Fletcher to Matatiele and return along the same route. Eyona - Keiskamahoek

From Eyona rank Gugulethu, right into Steve Biko Street, left into Klipfontein Road, right into Duinefontein Road, right into N2, left onto

No. 38964 523

R300, right into N1, Paarl, Worcester, Laingsburg, Beaufort West, Aberdeen, Graaff Reinet, Pearston, Cookhouse, Fort Beaufort, Alice , Peddie to Keiskamahoek and return along the same route. Eyona - Cala -----From Eyona rank Gugulethu, right into Steve Biko Street, left into Klipfontein Road, right into Duinefontein Road, right into N2, left onto R300, right into N1, Paarl, Worcester, Laingsburg, Beaufort West, Aberdeen, Graaff Reinet, Cradock, Tarkastad, Queenstown, Lady Frere to Cala and return the same route. Eyona - Umtata -----From Eyona rank Gugulethu, right into Steve Biko Street, left into Klipfontein Road, right into Duinefontein Road, right into N2, left onto R300, right into N1, Paarl, Worcester, Laingsburg, Beaufort west, Aberdeen, Graaff Reinet, Cradock, Tarkastad, Queenstown, Cofimvaba, Tsomo, Ngqamakhwe, Butterworth, Centane, Iduytwa, Elliotdale, Mqanduli to Umtata and return along the same route. Eyona - Willowvale _____ From Eyona rank Gugulethu, right into Steve Biko Street, left into Klipfontein Road, right into Duinefontein Road, right into N2, left onto R300, right into N1, Paarl, Worcester, Laingsburg, Beaufort West, Aberdeen, Graaff Reinet, Cradock, Tarkastad, Queenstown, Cofimvaba, Tsomo, Ngqamakhwe, Butterworth, Centane to Willowvale and return along the same route. Eyona - Port Elizabeth _____ From Eyona rank Gugulethu, right into Steve Biko Street, left into Klipfontein Road, right into Duinefontein Road, right into N2, left onto R300, right into N1, Kleinmond, Hermanus, Gansbay, Riviersonderend, Swellendam, Heidelberg, Riversdale, George, Knysna, Pletternberg bay, Humansdorp to Port Elizabeth and return along the same route. Eyona - Kimberley _____ From Eyona rank Guqulethu, right into Steve Biko Street, left into Kipfontein Road, right into Duinefontein Road, right into N2, left onto R300, right into N1, Paarl, Worcester, Laingsburg, Beaufort West, Three Sisters, Victoria West, Bristown, Strydenburg, Hopetown to Kimberley and return along the same route. Eyona - Umtata _____ From Eyona rank Gugulethu, right into Steve Biko Street, left into Klipfontein Road, right into Duinefontein Road, right into N2, left onto R300, right into N1, Paarl, Worcester, Laingsburg, Beaufort West, Aberdeen, Graaff Reinet, Middelburg, Steynberg, Three Sisters, Hanover, Colesberg, Burgedorp, Aliwal North, Sterkspruit, Cradock, Sada, Queenstown, Lady Frere, Cofimvaba, Tsomo, Engcobo, Dordrecht, Indwe, Ugie, Maclear, Tsolo, Qumbu, Mount Frere, Mount Fletcher, Matatiele, Kokstad, Pearston, Adelaide, Fort Beaufort, Alice, Peddie, King Williams town, East London, Butterworth, Centane, Idutywa, Willowvale to Umtata and return along the same route. Eyona - Sterkspruit ------From Eyona rank Gugulethu, right into Steve Biko Street, left into Klipfontein Road, right into Duinefontein Road, right into N2, left onto R300, right into N1, Paarl, Worcester, Laingsburg, Beaufort West, Three

Sisters, Richmond, Hanover, Coleserg, Venter stand, Burgedorp, Aliwal

North, Rockville, Bloemfontein, Kroonstad, Sterkspruit to Tele-Bridge and return along the same route. Eyona - Stutterheim _____ From Eyona rank Gugulethu, right into Steve Biko Street, left into Klipfontein Road, right into Duinefontein Road, right into N2, left onto R300, right into N1, Paarl, Worcester, Laingsburg, Beaufort West, Aberdeen, Graaff Reinet, Pearston, Somerset East, Cookhouse, Bedford, Adelaide, Fort Beaufort, Alice, King Williams town to Stutterheim and return along the same route. Eyona - Port Elizabeth ------From Eyona rank Gugulethu, right into Steve Biko Street, left into Klipfontein Road, right into Duinefontein Road, right into N2, left onto R300, right into N1, Paarl, Worcester, Ashton, Robertson, Grabouw, Hermanus, Riviersonderend, Swellendam, Heidelberg, Riversdale, George, Knysna, Pletternberg bay to Port Elizabeth and return along the same route. Eyona - Durban _____ From Eyona rank Gugulethu, right into Steve Biko Street, left into Kipfontein Road, right into Duinefontein Road, right into N2, left onto R300, right into N1, Paarl, Worcester, Laingsburg, Beaufort West, Aberdeen, Graaff Reinet, Cradock, Tarkastad, Queenstown, Cofimvaba, Engcobo, Umtata, Qumbu, Mount Frere, Mount Ayliff, Brooks Nek, Harding, Port Shepstone to Durban return along the same route. Eyona - Robertson _____ From Eyona rank Gugulethu, right into Steve Biko Street, left into Klipfontein Road, right into Duinefontein Road, right into N2, left onto R300, right into N1, Paarl and Worcester and Robertson and return along the same route. Eyona - Ashton _____ From Eyona rank Guqulethu, right into Steve Biko Street, left into Klipfontein Road, right into Duinefontein Road, right into N2, left onto R300, right into N1, Paarl , Worcester and Robertson to Ashton and return along the same route. Eyona - Montagu -----From Eyona rank Gugulethu, right into Steve Biko Street, left into Klipfontein Road, right into Duinefontein Road, right into N2, left onto R300, right into N1, Paarl, Worcester and Robertson Pass by Ashton to Montagu and return along the same route. Eyona - Worcester ------From Eyona rank Gugulethu, right into Steve Biko Street, left into Klipfontein Road, right into Duinefontein Road, right into N2, left onto R300, right into N1, Paarl, Worcester and Robertson Pass by Ashton to Montagu and return along the same route. Eyona - Hermanus _____ From Eyona rank Gugulethu, right into Steve Biko Street, left into Klipfontein Road, right into Duinefontein Road, right into N2, left onto R300, right into N1, Somerset West, Strand, Grabouw to Hermanus and return. Eyona - George _____

From Eyona rank Gugulethu, right into Steve Biko Street, left into Klipfontein Road, right into Duinefontein Road, right into N2, left onto R300, right into N1, Paarl, Worcester and Robertson to Ashton, Swellendam, Heidelberg, Riversdale and Mosselbay to George along the same route.

Eyona - Johannesburg

From Eyona rank Gugulethu, right into Steve Biko Street, left into Klipfontein Road, right into Duinefontein Road, right into N2, left onto R300, right into N1, Paarl, Worcester, Laingsburg, Beaufort West, Three Sisters, Richmond, Hanover, Colesberg, Bloemfontein, Kroonstad, Germiston to Johannesburg and return same route. Eyona - Bizzana

From Eyona rank Gugulethu, right into Steve Biko Street, left into Klipfontein Road, right into Duinefontein Road, right into N2, left onto R300, right into N1, Paarl, Worcester, Laingsburg, Beaufort West, turn right R61, Graaff Reinet, Cradock, Tarkastad, Queenstown, Cofimvaba, Engcobo, Umtata, Qumbu, Mount Frere, Mount Fletcher, Mount Ayliff to Bizana and return same route. Eyona - Johannesburg via Sterkspruit

From Eyona rank Gugulethu, right into Steve Biko Street, left into Klipfontein Road, right into Duinefontein Road, right into N2, left onto R300, right into N1, Paarl, Worcester, Laingsburg, Beaufort West, Three Sisters, Richmond, Hanover, Colesberg, Venter stand, Burgedorp, Aliwal North, Rockville, Bloemfontein, Kroonstad, Sterkspruit to Tele-Bridge and return along the same route.

OP.8313471. (2) DEBESE MZUNZIMA M ID No 7007156224089. (3) District: CAPE TOWN. Postal address: 7415 SHARPVILLE, SAMORA MACHEL, 7785 c/o CATA EYONA CORNER NY1 AND NY 135, GUGULETHU, 7785. (4) Additional Authority, Permit No. 1756344/2 from DEBESE MZUNZIMA M (15 x passengers, district: CAPE TOWN). (5) 1 x 15 passengers. (6) The conveyance of taxi passengers. (7) Authority:

Permit No. 1756344/2 E43 Samora Machel - Cape Town

Additional Authority

See reference number: 8313470 for detailed route.

OP.8313472. (2) Mbangula Victor Mpiliso VM ID No 6407135735083. (3) District: CERES. Postal address: 19 Zola Avenue, Nduli, Ceres, 6835 c/o CERES NDULI TAXI ASSOCIATION P.O. BOX 621, CERES, 6835. (4) Additional Authority, Permit No. 1813217/1 from Mbangula Victor Mpiliso VM (15 x passengers, district: CERES). (5) 1 x 15 passengers. (6) The conveyance of taxi passengers. (7) Authority: Permit No. 1813217/1

822 Nduli - Ceres 823 Nduli - Ceres H16 Nduli - Niewedorp (Ceres) K1 Nduli - Sterkspruit

Additional Authority

_____ Minibus Taxi Service _____ U93 Ceres - Wellington _____ From the taxi rank in Voortrekker Street, Ceres, turn left into Voortrekker Street, proceed along Voortrekker Street onto the R46, and precede on the R46 passing the towns of Wolseley, Tulbagh, Gouda, Hermon, to Wellington Railway Station and return along the same route. Please note that this authority should not allow operators to deviate from the R46 to pick up passengers in the towns of Wolseley, Tulbagh, Gouda and Hermon. Thus operators must remain on R46 from Ceres to Wellington. T93 Ceres - Zastron _____ From Nduli Taxi Rank turn right into Chris Hani Drive, turn left into R46 then into Voortrekker Road Ceres, then into R46 turn left into R301, turn left into R43, turn into N1(Near Worcester) proceed with N1 through De Doorns, Touwsriver, Laingsburg, Prince Albert, Leeu - Gamka via Beaufort West to Three Sisters, Richmond, Hanover to Colesburg proceed to Venterstaat, Burgersdorp to Aliwal North cross Orange River to Rouxville to Zastron and return along the same route. Charter Service _____ From pick up points situated within a radius of 50 kilometres from place of business situated at 19 Zola Avenue, Nduli, Ceres to points within the Republic of South Africa and return. OP.8313475. (2) Mbangula Victor Mpiliso VM ID No 6407135735083. (3) District: CERES. Postal address: 19 Zola Avenue, Nduli, Ceres, 6835 c/o CERES NDULI TAXI ASSOCIATION P.O. BOX 621, CERES, 6835. (4) Additional Authority, Permit No. 1842346/0 from Mbangula Victor Mpiliso VM (15 x passengers, district: CERES). (5) 1 x 15 passengers. (6) The conveyance of taxi passengers. (7) Authority: Permit No. 1842346/0 822 Nduli - Ceres _____ 823 Nduli - Ceres _____ H16 Nduli - Niewedorp (Ceres) _____ K01 Nduli - Sterkspruit _____ M98 Nduli, Ceres - Sterkspruit _____ T93 Ceres - Zastron _____ Additional Authority _____ Minibus Taxi Service _____ U93 Ceres - Wellington _____ From the taxi rank in Voortrekker Street, Ceres, turn left into Voortrekker Street, proceed along Voortrekker Street onto the R46, and

Voortrekker Street, proceed along Voortrekker Street onto the R46, and precede on the R46 passing the towns of Wolseley, Tulbagh, Gouda, Hermon, to Wellington Railway Station and return along the same route. Please note that this authority should not allow operators to deviate from the R46 to pick up passengers in the towns of Wolseley, Tulbagh, Gouda and Hermon. Thus operators must remain on R46 from Ceres to Wellington. Charter Service _____ From pick up points situated within a radius of 50 kiloemtres from place of business situated at 19 Zola Avenue, Nduli, Ceres to points within the Republic of South Africa and return. OP.8313476. (2) Hlati Vukile V ID No 6503115727080. (3) District: WYNBERG. Postal address: 19436 GOOGOOTA CRESENT, BROWNS FARM, PHILLIPI, 7750 c/o CATA EYONA CORNER NY1 AND NY 135, GUGULETHU, 7785. (4) Additional Authority, Permit No. 1572324/6 from Hlati Vukile V (15 x passengers, district: WYNBERG). (5) 1 x 15 passengers. (6) The conveyance of taxi passengers. (7) Authority: Permit No. 1572324/6 6 Guguletu - Sea Point _____ D16 Guguletu - Cape Town K36 Guguletu - Killarney Additional Authority _____ See reference number: 8313470 for detailed route. OP.8313478. (2) NKAMANI FUMANEKILE ERNEST FE ID No 5608185760084. (3) District: CERES. Postal address: 5815 ELUYOLWENI, NDULI LOCATION, CERES, 6835 c/o CERES NDULI TAXI ASSOCIATION P.O. BOX 621, CERES, 6835. (4) Additional Authority, Permit No. 1626708/4 from NKAMANI FUMANEKILE ERNEST FE (13 x passengers, district: CERES). (5) 1 x 13 passengers. (6) The conveyance of taxi passengers. (7) Authority: Permit No. 1626708/4 822 Nduli - Ceres _____ 823 Nduli - Ceres _____ H16 Nduli - Niewedorp (Ceres) _____ K01 Nduli - Sterkspruit ------Additional Authority _____ Minibus Taxi Service _____ U93 Ceres - Wellington From the taxi rank in Voortrekker Street, Ceres, turn left into Voortrekker Street, proceed along Voortrekker Street onto the R46, and precede on the R46 passing the towns of Wolseley, Tulbagh, Gouda, Hermon, to Wellington Railway Station and return along the same route. Please note that this authority should not allow operators to deviate from the R46 to pick up passengers in the towns of Wolseley, Tulbagh, Gouda and Hermon. Thus operators must remain on R46 from Ceres to Wellington Charter Service _____ From pick up points situated within a radius of 50 kilometres from place

From pick up points situated within a radius of 50 kilometres from place of business which is situated at 5315 Eluyolweni, Nduli, Ceres to points within the Republic of South Africa and return OP.8313479. (2) MANJIYA NKULULEKO LIBERATOR NL ID No 7309145674089. (3) District: CERES. Postal address: 29 Thando Street, NDULI, CERES, 6835 c/o CERES NDULI TAXI ASSOCIATION P.O. BOX 621, CERES, 6835. (4) Additional Authority, Permit No. 1837536/0 from MANJIYA NKULULEKO LIBERATOR NL (13 x passengers, district: CERES). (5) 1 x 13 passengers. (6) The conveyance of taxi passengers. (7) Authority: Permit No. 1837536/0

822 Nduli - Ceres ------823 Nduli - Ceres _____ H16 Nduli - Niewedorp (Ceres) _____ T93 Ceres - Zastron _____ J85 Ceres - Sterkspruit _____ M98 Nduli, Ceres - Sterkspruit _____ Additional Authority Minibus Taxi Service _____ U93 Ceres - Wellington _____

From the taxi rank in Voortrekker Street, Ceres, turn left into Voortrekker Street, proceed along Voortrekker Street onto the R46, and precede on the R46 passing the towns of Wolseley, Tulbagh, Gouda, Hermon, to Wellington Railway Station and return along the same route. Please note that this authority should not allow operators to deviate from the R46 to pick up passengers in the towns of Wolseley, Tulbagh, Gouda and Hermon. Thus operators must remain on R46 from Ceres to Wellington. Charter Service

From pick up points situated within a radius of 50 kilometres from place of business situated at 29 Thando Street, Nduli, Ceres to points within the Republic of South Africa and return.

OP.8313480. (2) NKAMANI FUMANEKILE ERNEST FE ID No 5608185760084. (3) District: CERES. Postal address: 5815 ELUYOLWENI, NDULI LOCATION, CERES, 6835 c/o CERES NDULI TAXI ASSOCIATION P.O. BOX 621, CERES, 6835. (4) Additional Authroity, Permit No. 1790795/2 from NKAMANI FUMANEKILE ERNEST FE (15 x passengers, district: CERES). (5) 1 x 15 passengers. (6) The conveyance of taxi passengers. (7) Authority: Permit No. 1790795/2 822 NDULI - CERES _____ 823 NDULI - CERES -----H16 NDULI - NIEWEDORP (CERES) _____ J85 CERES - STERKSPRUIT Additional Authority -------Minibus Taxi Service -----U93 Ceres - Wellington

From the taxi rank in Voortrekker Street, Ceres, turn left into Voortrekker Street, proceed along Voortrekker Street onto the R46, and precede on the R46 passing the towns of Wolseley, Tulbagh, Gouda, Hermon, to Wellington Railway Station and return along the same route. Please note that this authority should not allow operators to deviate from the R46 to pick up passengers in the towns of Wolseley, Tulbagh, Gouda and Hermon. Thus operators must remain on R46 from Ceres to Wellington. Charter Service ------From pick up points situated within a radius of 50 kilometres from place of business situated at 5815 Eluvolweni, Nduli, Ceres to points within the Republic of South Africa and return OP.8313481. (2) NCEDANI DANILE HOWARD DH ID No 6503235723084. (3) District: WYNBERG. Postal address: NY 61, ROOM 88, GUGULETU, 7750 c/o CATA EYONA CORNER NY1 AND NY 135, GUGULETHU, 7785. (4) Additional Authority, Permit No. 1587134/5 from NCEDANI DANILE HOWARD DH (15 $\rm x$ passengers, district: WYNBERG). (5) 1 x 15 passengers. (6) The conveyance of taxi passengers. (7) Authority: Permit No. 1587134/5 J80 Guguletu via Melkbosstrand _____ C16 Guguletu - Cape Town _____ M74 Guguletu- Mowbray _____ Additional Authority See reference number: 8313470 for detailed route. _____ OP.8313482. (2) NCEDANI DANILE HOWARD DH ID No 6503235723084. (3) District: WYNBERG. Postal address: NY 61, ROOM 88, GUGULETU, 7750 c/o CATA EYONA CORNER NY1 AND NY 135, GUGULETHU, 7785. (4) Additional Authority, Permit No. 1742043/1 from NCEDANI DANILE HOWARD DH (15 $\rm x$ passengers, district: WYNBERG). (5) 1 x 15 passengers. (6) The conveyance of taxi passengers. (7) Authority: Permit No. 1742043/1 D16 Guguletu - Cape Town C16 Guguletu - Cape Town _____ J80 Guguletu - Killarney via Melkbosstrand _____ Additional Authority _____ See reference number: 8313470 for detailed route. OP.8313516. (2) Private Chauffeur Service (Pty) Ltd ID No 201501270907. (3) District: CAPE TOWN. Postal address: 2 Glenside Court, 40 High Level Road, Greenpoint, 8501. (4) NEW APPLICATION. (5) 1 x 4 passengers. (6) The conveyance of other. (7) Authority: Metered taxi service _____ From place of business situated at 2 Glenside Court, 40 High Level Road, Greenpoint to points within the boundaries of 30-50 kilometre radius of the City of Cape Town.Base operation no ranks required. Tarrifs;

Start (flag fall)R2.00Per kilometreR10.00Waiting rateR48.00 per hour at hirer's request onlyLuggageNo charge for the first 25kgR1.00 for every extra 25kg or part thereof

OP.8313547. (2) Welani Phuthumile ID No 7810025926085. (3) District: WYNBERG. Postal address: 55T55 TOWN TWO, KHAYELITSHA, 7784. (4) NEW APPLICATION. (5) 1 x 15 passengers. (6) The conveyance of taxi passengers. (7) Authority: K33 Joburg (Cross Roads) - Wynberg

From Joe-Burg taxi rank into Lansdowne Road around Wetton Circle into Wetton Road, left into Morom Road, left into Thomas Road to the Wynberg taxi rank and return.

OP.8313592. (2) PITSO SEKHOANE DOCTOR SD ID No 3608155176081. (3) District: KUILSRIVIER. Postal address: 137 LUKHANYO STREET, MFULENI, BLACKHEATH, 7581 c/o MR P MLOTYWA P O BOX 12, MAIN ROAD, MFULENI, 7100. (4) INC IN PASS 15 - 23. (5) 1 x 22 passengers. (6) The conveyance of taxi passengers. (7) Authority: Minibus Taxi Service L40 Mfuleni - Cape Town

From Mfuleni Taxi Rank, right into Main Road, right into Luydo Street, left into School Street, right into Incube Street, left into Ingilo Street,right into Old Faure Road, left into Mew Way, right into N2 proceed along N2, into Settlers Way, Eastern Boulevard, Oswald Pirow Street to Cape Town Railway Station Top Deck, Cape Town and return along the same route.

OP.8313627. (2) MVULA MASOJA M ID No 5706095480080. (3) District: BELLVILLE. Postal address: NR 20321 HENZEKILE STREET, BLOEKOMBOS, KRAAIFONTEIN, 7570 c/o Kholiwe Nxhowa J7 Naledi Crescent, Mfuleni. (4) NEW APPLICATION. (5) 1 x 16 passengers. (6) The conveyance of taxi passengers. (7) Authority: Minibus Taxi Service

467 Bloekombos - Bellville

From taxi rank in Old Paarl Road Bloekombos, along Old Paarl Road, right into Voortrekker Road, left into Bellrail Street to taxi terminus Bellville and return as follows: into Bellrail Street, right into Voortrekker Road, left into Old Paarl Road, into Brackenfell Hypermarket, back into Old Paarl Road, right into Northpine Drive, left into Eastwood Drive, right into Howard Drive, right into Central Drive, left into Northpine Drive, into Buiten Crescent, right into Laboheme Street to taxi in Boesak Street Wallacedene, right into Botfontein Road, right into Old Paarl Road to taxi rank in Bloekombos. 466 Bloekombos - Wallacedene

From taxi rank in Old Paarl Road Bloekombos, into Voortrekker Road, right into Station Road Kraaifontein, back into Station Road, right into Old Paarl Road, left into Botfontein Road, left into Laboheme Road to taxi rank in Boesak Street Wallacedene and return along the same route. G14 Bloekombos - Durbanville

From taxi rank In Old Paarl Road Bloekombos, into Old Paarl Road, along Old Paarl Road, right into Van Riebeeck Road, right onto N1, along N1, left at Joostenberg Vlakte turn-off, into Klipheuwel Road, into Fisantekraal Farm, left into Lichtenberg Road, left into Klipheuwel Road, along Klipheuwel Road which becomes Wellington Road, right into New Street Durbanville to taxi rank at Durbanville and return Along the same route.

OP.8313670. (2) Fredericks Brandon B ID No 7901045213081. (3) District: MONTAGU. Postal address: 23 Doringboom Street, Ashbury, Montagu, 6720. (4) Additional Authority, Permit No. 1839210/1 from Fredericks Brandon B (15 x passengers, district: MONTAGU). (5) 1 x 15 passengers. (6) The conveyance of taxi passengers. (7) Authority:

Minibus Taxi Service N52 Robertson - Bellville

From taxi rank at Voortrekker street Robertson, across from the Police station, left on R60 too Worcester, Main Road, right along Main Road until the N1, with the N1, left with Durban way to Voortrekker street, left in Voortekker street, right in Charl Malan too Bellville taxi rank and return the same route. Scholar Service

The conveyance of staff from their residence situated in Montagy to their place of work namley Langeberg and Ashton Food(pty)ltd and return. Time Table _____ 06h00 - 14h00 Morning: Afternoon: 14h00 - 22h00 22h00 - 06h00 Night: OP.8313680. (2) Sisonkona Services Pty Ltd ID No 201202038307. (3) District: WYNBERG. Postal address: 30 Dickens Drive, Mandalay, 7785. (4) NEW APPLICATION. (5) 1 x 13 passengers. (6) The conveyance of other. (7) Authority: Charter Service From pick up points situated within a radius of 50 kilometres from place of business situated at 30 Dickens Road, Mandaley, Micthell's Plain to points within the Republic of South Africa and return Staff Service _____ The conveyance of staff from their residences situated in areas namley Mitchell's Plain, Elsiesriver, Khayelitsha, Belhar, Delft, Athlone, Parkwood, Grassy Park, Hanover Park, Bonteheuwel, Kensington, Manenberg, Valhalla Park, Bishop Lavis, Langa, Heideveld, Crossroad, Blue Downs and Somerset Wes to their place of employment namley Paarl Coldset situated in Paarden Island and Africa Compass Trading situated in athlone and return Time Table _ _ _ _ _ _ _ _ _ _ _ _ 04h00am - 08h00am 08h30am - 10h00am 12h00pm - 14h00pm 16h00pm - 19h30pm 20h30pm - 23h30pm 00h00am - 02h00am 02h30am - 04h00am OP.8313681. (2) Sisonkona Services Pty Ltd ID No 201202038307. (3) District: WYNBERG. Postal address: 30 Dickens Drive, Mandalay, 7785. (4) NEW APPLICATION. (5) 1 x 13 passengers. (6) The conveyance of other. (7) Authority: Charter Service ------Staff Service _____ See reference number: 8313680 for detailed route. OP.8313682. (2) Sisonkona Services Pty Ltd ID No 201202038307. (3) District: WYNBERG. Postal address: 30 Dickens Drive, Mandalay, 7785. (4) NEW APPLICATION. (5) 1 x 13 passengers. (6) The conveyance of other. (7) Authority: Charter Service ------Staff Service -----See reference number: 8313680 for detailed route. OP.8313683. (2) Sisonkona Services Pty Ltd ID No 201202038307. (3) District: WYNBERG. Postal address: 30 Dickens Drive, Mandalay, 7785. (4)

NEW APPLICATION. (5) 1 x 13 passengers. (6) The conveyance of other. (7) Authority: Charter Service ------Staff Service -----See reference number: 8313680 for detailed route. OP.8313684. (2) Sisonkona Services Pty Ltd ID No 201202038307. (3) District: WYNBERG. Postal address: 30 Dickens Drive, Mandalay, 7785. (4) NEW APPLICATION. (5) 1 x 13 passengers. (6) The conveyance of other. (7) Authority: Charter Service ------Staff Service _____ See reference number: 8313680 for detailed route. OP.8313699. (2) Stellenbosch University ID No 9302025020017. (3) District: STELLENBOSCH. Postal address: Private Bag X1, Matieland, 7600. (4) NEW APPLICATION. (5) 1 x 22 passengers. (6) The conveyance of other. (7) Authority: Scholar Service _____ The Conveyance of Students from their place of residence to their respective school University of Stellenbosch at different campuses situated at Stellenbosch, Tygerberg and Bellville Park and return. Time Table 06h30 and 18h00 Approximate 3 return trips per day Staff Service _____ The Conveyance of Employees from their place of residence to their place of work University of Stellenbosch at different campuses situated at Stellenbosch, Tygerberg and Bellville Park and return. Time Table _____ 06h30 and 18h00 Approximate 3 return trips per day OP.8313700. (2) Stellenbosch University ID No 9302025020017. (3) District: STELLENBOSCH. Postal address: Private Bag X1, Matieland, 7600. (4) NEW APPLICATION. (5) 1 x 22 passengers. (6) The conveyance of other. (7) Authority: Scholar Service The Conveyance of Students from their place of residence situated at Helderberg and Somerset West to University of Stellenbosch, Stellenbosch Campus and return. Time Table _____ 06h30 - 09h00 16h00 - 18h00 Approximate 2 return trips pe day Staff Service _____ The Conveyance of Employees from their place of residence situated at

Helderberg and Somerset West to their working place Stellenbosch University of Stellenbosch, at Stellenbosch Campus and return. Time Table _____ 06h30 - 09h00 16h00 - 18h00 Approximate 2 return trips per day OP.8313701. (2) Stellenbosch University ID No 9302025020017. (3) District: STELLENBOSCH. Postal address: Private Bag X1, Matieland, 7600. (4) NEW APPLICATION. (5) 1 x 22 passengers. (6) The conveyance of other. (7) Authority: Scholar Service _____ The Conveyance of Students from their place of residence to their respective school University of Stellenbosch at different campuses situated at Stellenbosch, Tygerberg and Bellville Park and return. Time Table 06h30 and 18h00 Approximate 3 return trips per day Staff Service _____ The Conveyance of Employees from their place of residence to their place of work University of Stellenbosch at different campuses situated at Stellenbosch, Tygerberg and Bellville Park and return. Time Table _____ 06h30 and 18h00 Approximate 3 return trips per day OP.8313703. (2) BARNES PATRICK MARIO P.M ID No 7103235071086. (3) District: WYNBERG. Postal address: NO 129 NY1, GUGULETU, 7752 c/o CATA EYONA CORNER NY1 AND NY 135, GUGULETHU, 7785. (4) Additional Authority, Permit No. 1800789/1 from BARNES PATRICK MARIO P.M (15 x passengers, district: WYNBERG). (5) 1 x 15 passengers. (6) The conveyance of taxi passengers. (7) Authority: Permit No. 1800789/1 6-GUGULETU - SEA POINT _____ C15-GUGULETU - SEA POINT -------C16- GUGULETU - CAPE TOWN ------K36-GUGULETU - KILLARNEY _____ Additional Authority _____ MInibus Taxi Service ------U81 Gugulethu - Port St Johns From Gugulethu Eyona Public Interchange, right into Steve Biko Street, left into Klipfontein Road, right into Duinefontein Road, right into N2 along N2 left onto R300 proceed straight along the R300 right into N1 along N1 to Beaufort West right into R61, left onto N9 to Graaff - Reinet

right into N10 to Cradock from N10 right into R61 to Tarkastad right into N6 to Queenstown into Cathcart right into Cofimvaba into Engcobo into

Umtata right into Bandingville into Libode via Ntlaza to Port St.John and return along the same route.

U82 Gugulethu - Coffi Bay

From Gugulethu Eyona Public Interchange, right into Steve Biko Street, left into Klipfontein Road, right into Duinefontein Road, right into N2 along N2 left onto R300 proceed straight along the R300 right into N1 along N1 to Beaufort West right into R61, left onto N9 to Graaff -Reinet, right into N10 to Cradock from N10 right into R61 to Tarkastad, right into N6 to Queenstown into Cathcart right into Cofimvaba into Engcobo into Umtata right into N2 left into Viedgersville Road to Coffi Bay and return along the same route. U83 Gugulethu - Lady Frere

From Gugulethu Eyona Public Interchange, right into Steve Biko Street, left into Klipfontein Road, right into Duinefontein Road, right into N2 along N2 left onto R300 proceed straight along the R300 right into N1 along N1 to Beaufort West right into R61 to Aberdeen, left onto R57 to Graaf Reinet right onto R61 to Queenstown into Calderwood Street to taxi rank in Calderwood Street, Queenstown right into Cathcart Street along R61 to taxi rank in Lady Frere and return along the same route. U84 Gugulethu - Bhizana

From Gugulethu Eyona Public Interchange, right into Steve Biko Street, left into Klipfontein Road, right into Duinefontein Road, right into N2 along N2 left onto R300 proceed straight along the R300 right into N1 along N1 to Beaufort West right into R61, left onto N9 to Graaff - Reinet right into N10 to Cradock from N10 right into R61 to Tarkastad right into N6 to Queenstown into Cathcart right into Cofimvaba into Engcobo into Umtata left into N2 to Mount Ayliff right into R61 to Bhizana and return along the same route.

U85 Gugulethu - Elliotdale (Xhorha)

From Gugulethu Eyona Public Interchange, right into Steve Biko Street, left into Klipfontein Road, right into Duinefontein Road, right into N2 along N2 left onto R300 proceed straight along the R300 right into N1 along N1 to Beaufort West right into R61, left onto N9 to Graaff - Reinet right into N10 to Cradock from N10 right into R61 to Tarkastad right into N6 to Queenstown into Cathcart right into R61 to Cofimvaba right to Tsomo into Ngqamakhwe to Ndabakazi left into N2 to Butterworth into Idutywa along N2 right into Viedgersville into Mqanduli to Elliotdale and return along the same route.

U86 Gugulethu - Mdantsane

From Gugulethu Eyona Public Interchange, right into Steve Biko Street, left into Klipfontein Road, right into Duinefontein Road, right into N2 along N2 to Mdantsane and return along the same route. U87 Gugulethu - Mdantsane

From Gugulethu Eyona Public Interchange, right into Steve Biko Street, left into Klipfontein Road, right into Duinefontein Road, right into N2 along N2 left onto R300 proceed straight along the R300 right into N1 along N1 to Beaufort West right into R61, right into R61 to Aberdeen right onto R63 to Keiskammahoek proceed along R352 to Tandala left into N2 to King Williams Town, Mdantsane and return along the same route. U88 Gugulethu - Matatiele

From Gugulethu Eyona Public Interchange, right into Steve Biko Street, left into Klipfontein Road, right into Duinefontein Road, right into N2 along N2 left onto R300 proceed straight along the R300 right into N1 along N1 to Beaufort West right into R61, left onto N9 to Graaff - Reinet along N9 to Middelburg left into R56 to Steynburg into Molteno into dodrecht into Indwe into Ugie into Maclear left into R410 to Mount Fletcher to Matatiele and return along the same route. U89 Gugulethu - Telle Bridge

From Gugulethu Eyona Public Interchange, right into Steve Biko Street, left into Klipfontein Road, right into Duinefontein Road, right into N2 along N2 left onto R300 proceed straight along the R300 right into N1 along N1 to Beaufort West, Three Sisters, Richmond, Colesberg, Venterstad, Burgersdorp, Aliwal North, Lady Grey right onto R393 to Sterkspruit, Palmiet to Telle Bridge and return along the same route. U91 Gugulethu - Durban

From Gugulethu Eyona Public Interchange, right into Steve Biko Street, left into Klipfontein Road, right into Duinefontein Road, right into N2 along N2 left onto R300 proceed straight along the R300 right into N1 along N1 to Beaufort West into Colesburg to Bloemfontein into Kopies into Parys into Villiers into Springs into N3 into Harrismith along N3 to Pietermaritzburg into N3 via Ethekwini to Durban and return along the same route.

U92 Gugulethu - Durban

From Gugulethu Eyona Public Interchange, right into Steve Biko Street, left into Klipfontein Road, right into Duinefontein Road, right into N2 along N2 left onto R300 proceed straight along the R300 right into N1 along N1 to Beaufort West right into R61 along R61 to Umtata left into N2 to Kokstad into Port Shepstone along N2 via Xopo into Pietermaritzburg to Durban and return along the same route.

U90 Gugulethu - Johannesburg

From Gugulethu Eyona Public Interchange, right into Steve Biko Street, left into Klipfontein Road, right into Duinefontein Road, right into N2 along N2 left onto R300 proceed straight along the R300 right into N1 along N1 to Beaufort West, Three Sisters left N12 Victoria West, Britstown, Hope Town, Kimberley, Warenton, Bloemhof, Ventersdorp, Potchefstroom, Johannesburg straight to Pretoria and return along the same route.

U74 Gugulethu - Umtata

From Gugulethu Eyona Public Interchange, right into Steve Biko Street, left into Klipfontein Road, right into Duinefontein Road, right into N2 along N2 to taxi rank Umtata and return along the same route. U75 Gugulethu - Queenstown

From Gugulethu Eyona Public Interchange, right into Steve Biko Street, left into Klipfontein Road, right into Duinefontein Road, right into N2 along N2, left onto R300 proceed straight along the R300, right into N1, along N1 to Beaufort West, right into R61 along R61 to Aberdeen, left onto R57 to Graaff - Reinet right to Queenstown, right onto R61 to Queenstown right into Robinson Street, right into Caldewood Street to taxi rank in Calderwood Street, Queenstown and return along the same route. U77 Gugulethu - Tsolo

From Gugulethu Eyona Public Interchange, right into Steve Biko Street, left into Klipfontein Road, right into Duinefontein Road, right into N2 along N2 left onto R300 proceed straight along the R300 right into N1 along N1 to Beaufort West right into R61, left onto N9 to Graaff - Reinet along N9 to Middelburg left into R56 to Steynburg into Molteno, into Dodrecht into Indwe into Ugie into Maclear to Tsolo and return along the same route.

U76 Gugulethu - Tsolo

From Gugulethu Eyona Public Interchange, right into Steve Biko Street, left into Klipfontein Road, right into Duinefontein Road, right into N2 along N2 left onto R300 proceed straight along the R300 right into N1 along N1 to Beaufort West right into R61, left onto N9 to Graaff - Reinet along N9 to Middelburg right at R56 to Steynsburg along R56 to Indwe via Maclear along R56 to Tsolo and return along the same route. U78 Gugulethu - Mount Fletcher

From Gugulethu Eyona Public Interchange, right into Steve Biko Street, left into Klipfontein Road, right into Duinefontein Road, right into N2 along N2 left onto R300 proceed straight along the R300 right into N1 along N1 to Beaufort West right into R61, left onto N9 to Graaff -Reinet, right into N10 to Cradock, left into R61 to Tarkastad, right into N6 to Queenstown, right into Robinson Street, right into Calderwood Street, into Lady Frere into Cala right into R56 to Elliot into Maclear, left to Mount Fletcher and return along the same route. U79 Gugulethu - King Williams Town

From Gugulethu Eyona Public Interchange, right into Steve Biko Street, left into Klipfontein Road, right into Duinefontein Road, right into N2 along N2 to King Williams Town and return along the same route. U80 Gugulethu - Lusikisiki

From Gugulethu Eyona Public Interchange, right into Steve Biko Street, left into Klipfontein Road, right into Duinefontein Road, right into N2 along N2 left onto R300 proceed straight along the R300 right into N1 along N1 to Beaufort West, right into R61, left onto N9 to Graaf-Reinet, right into N10 to Cradock, left into R61 to Tarkastad, right into N6 to Queenstwon into Cathcart right into Cofimvaba into Engcobo into Umtata left into N2 to Qumbu into Mount Ayliff, Mount Fletcher into Flagstaff to Lusikisiki and return along the same route.

OP.8313706. (2) BUSHULA SHWALAKE S ID No 5506145796083. (3) District: BELLVILLE. Postal address: 14929 VALENCIA STREET, BLOEKOMBOS, KRAAIFONTEIN, 7570 c/o MR P MLOTYWA P O BOX 12, MAIN ROAD, MFULENI, 7100. (4) Additional Authority, Permit No. 1650495/3 from BUSHULA SHWALAKE S (15 x passengers, district: BELLVILLE). (5) 1 x 15 passengers. (6) The conveyance of taxi passengers. (7) Authority:

Permit No. 1650495/3 468. BLOEKOMBOS - DURBANVILLE

Additional Authority

See reference number: 8313376 for detailed route.

OP.8313707. (2) NTABENI BONGANI B B ID No 6911255635080. (3) District: BELLVILLE. Postal address: 20735 HOBOYI STREET, BLOEKOMBOS, KRAAIFONTEIN, 7570 c/o MR P MLOTYWA P O BOX 12, MAIN ROAD, MFULENI, 7100. (4)

```
Additional Authority, Permit No. 1785745/0 from NTABENI BONGANI B B (13 x
passengers, district: BELLVILLE). (5) 1 x 13 passengers. (6) The
conveyance of taxi passengers. (7) Authority:
         Permit No. 1785745/0
172 BLOEKOMBOS - WALLACEDENE - BELLVILLE
_____
467 BLOEKOMBOS - BELLVILLE
_____
468 BLOEKOMBOS - DURBANVILLE
G14 BLOEKOMBOS - DURBANVILLE
 _____
Additional Authority
_____
See reference number: 8313376 for detailed route.
OP.8313709. (2) NTABENI BONGANI B B ID No 6911255635080. (3) District:
BELLVILLE. Postal address: 20735 HOBOYI STREET, BLOEKOMBOS, KRAAIFONTEIN,
7570 c/o MR P MLOTYWA P O BOX 12, MAIN ROAD, MFULENI, 7100. (4)
Additional Authority, Permit No. 1785781/0 from NTABENI BONGANI B B (15 x
passengers, district: BELLVILLE). (5) 1 x 15 passengers. (6) The
conveyance of taxi passengers. (7) Authority:
        Permit No. 1785781/0
172 BLOEKOMBOS - WALLACEDENE - BELLVILLE
-----
467 BLOEKOMBOS - BELLVILLE
468 BLOEKOMBOS - DURBANVILLE
G14 BLOEKOMBOS - DURBANVILLE
_____
466 BLOEKOMBOS - WALLACEDENE
_____
N87 BLOEKOMBOS - CAPE GATE
------
G13 BLOEKOMBOS - KRAAIFONTEIN STATION KRAAIFONTEIN
_____
Additional Authority
_____
See reference number: 8313376 for detailed route.
OP.8313712. (2) TWETISO TATISE T ID No 4805195585086. (3) District:
BELLVILLE. Postal address: NY 78 NO 1334, NEW CROSS ROADS, NYANGA, 7755
c/o MR P MLOTYWA P O BOX 12, MAIN ROAD, MFULENI, 7100. (4) Additional
Authority, Permit No. 506870/5 from TWETISO TATISE T (15 x passengers,
district: BELLVILLE). (5) 1 x 15 passengers. (6) The conveyance of taxi
passengers. (7) Authority:
        Permit No. 506870/5
1 Bellville - Durbanville
    _____
Additional Authority
-------
Minibus Taxi Service
------
2 Bellville - Nyanga
_____
From taxi rank at Bellville, right into Charl Malan Street, right into
Belrail Road, right into Modderdam Road, left into Borchards Quarry Road,
```

right into Ny 108, left into Owen Road, left into Millers Road, right into Zwelitsha Drive, right into Sithandathu Road to Nyanga taxi rank and return along the same route. 4 Bellville - Mowbray

From the taxi rank at Bellville, right into Charl Malan Street, right into Belrail Road, right into Modderdam Road which becomes Duinefontein Road, right into Klipfontein Road, along Klipfontein Road which becomes Durban Road to taxi rank at Mowbray railway station and return along the same route.

40 Bellville - Wallacedene

From taxi rank at Bellville railway station, right into Charl Malan Street, right into Voortrekker Road, left into Old Paarl Road past Brackenfell, Northpine, Scottsdene to Wallacedene turn-off to taxi rank Wallacedene and return along the same route. 175 Bellville - Eversdal

From taxi rank in Bellville, into Charl Malan Street, right into Voortrekker Road, left with Old Paarl Road, left into Bill Bezudenhout Ave, right into Suikerbossie Street, left into Old Oak Road, right into Panorama Road, left into Mountainview, right into Edelweis Street, right into Kendal Road, right into Sondal cross Eversdal Road into Mopanie Street, left into Bethanie Street, right into Vyeboom Street, Eversdal and return as follow: right into Hebron Street cross Eversdal Road, into Chanteleur cross Mountanview into Panoram Road cross Old Paarl Road, into Sonneblom Street, left into Bill Bezuidenhout, right into Old Paarl Road, right into Voortrekker Road, left into Charl Malan Street to taxi rank in Bellville railway station. 405 Bellville - Bloekombos

From Bellville taxi rank Bellville, into Charl Malan Street, right into Voortrekker Road, left into Old Paarl Road, right into Botfontein Road, left into Boesak Street, right into First Gate at Wallacedene, into Second Gate at Bloekombos and return along the same route. 601 Bellville - Welgemoed

From taxi rank at Bellville, into Station Road, right into Durban Road, left into AJ West Road, left into Market Street, right into Landros Street, left into Voortrekker Road, right into Lincoln Ave, left into Frans Conradie Drive, right into Mike Pienaar Drive, left at Karl Bremer to drop-off and pick-up, left into Mike Pienaar, into Jip de Jager Drive, right into Van Riebeeckhof Road to Welgedacht, Welgemoed to drop-off and pick-up only and return along the same route.

```
602 Bellville - Welgemoed
```

From taxi rank at Bellville, into Station Road, right into Durban Road, left into AJ West Road, left into Market Street, right into Landros Street, left into Voortrekker Road, right into Lincoln Ave, left into Hendrik Vervoed Road, right into Jip de Jager Drive, right into van Riebeeckhof Road to Welgedacht, Welgemoed to drop-off and pick-up only and return along the same route.

F77 Bellville - Mitchells Plain

From taxi rank in Bellville, into Charl Malan Street, right into Voortrekker Road, right into R300, along R300, left into AZ Berman Road, right into Imperial Road, right into First Avenue to Mitchells Plain taxi rank Mitchells Plain and return along the same route. Bellville - Moorreesburg ------From Bellville taxi rank join Durban road, Pass Durbanville to N7, Malmesbury to Moorreesburg and return . K92 Bellville - Stellenbosch

From Bellville Interchange left into Modderdam road, right into Voortrekker Road, that becomes Strand Street, left into Labella road, right into Bottelary road, right into R304, joins Bird road, to taxi rank and return along the same route. K57 Bellville - Lower Cross Roads

From taxi rank at Bellville right into Charl Malan Street right into Belrail road right into Modderdam road left into Borchards Quarry road right into Ny108 left into Owen road left into M5 Drive proceed to Phillipi Ngulube road left Symphony road proceed right Stock road left Ngwebeba road and return the same route Q56 Bellville - Lower Cross Roads

From Bellville Interchange Modderdam Road left Stellenbosch Road right to M171 to Symphony Way turn left Nondlwana Road Ntloyiya Road right Gaqnzi Street left to Lower Cross Roads taxi rank. Q56 Bellville - Lower Cross Roads

From Bellville Interchange Modderdam Road left Stellenbosch Road right to M171 to Symphony Way turn left Nondlwana Road Ntloyiya Road right Gaqnzi Street left to Lower Cross Roads taxi rank. P72 Bellville - Somara

From Bellville interchange right into Bellrail road, Modderdam road, left into Borchards Quarry, right Miller N5, right Ny 6, left Ny 108, left Ny 1, right Lansdowne left in Duinefontein Ext, left into Vanguard Drive, left into Oliver Tambo Drive to rank and return along the same route. P54 Bellville - Cape Gate Mall

From Bellville public transport interchange, right into Charl Malan left Voortrekker right into Durban Road, right into N1, left into Okavango Road, right into Cape Gate Centre and return along the same route. P55 Bellville - Tyger Valley Mall Via Tyger Waterfront

From Bellville public transport interchange, left into Bellrail road, right into Charl Malan, left Voortrekker road, right into Durban road, left into Bill Bezuidenhout, right into Frans Conradie, (drop off only at Woodbridge Shopping Centre and Tyger Waterfront Area, right into Tyger valley Mall and return along the same route. P56 Bellville - Vredekloof

From Bellville public transport interchange, Bellrail Road, left Modderdam Road, right Voortrekker Road, left into Old Paarl, left into Bill Bezuidenhout, right into Suikerbossie Road, left into Old Oak, right into Eversdal/Stellenryk, right into De Bron, right into Vredekloof, left into Boulevard Road, right into De Bron Road and return along the same route.

124 Bellville - Cape Town

From taxi rank in Suid Street Bellville, right into Charl Malan Street, left into Voortrekker Road, along Voortrekker Road through Parow, Goodwood, Maitland and Salt River, into Russel Street, right into Sir Lowry Road, right into Oswald Pirow Street to Top Deck Cape Town railway station Cape Town and return along the same route. (drop-off only) J33 Bellville - Century City via N1 -----From bellville taxi rank into south street, right into durban road, left onto n1 freeway, left into sable road, right into ratanga road and right into century city taxi rank and return along the same route. F43 Bellville - Atlantis _____ From taxi rank at Bellville Railway Station Bellville, into South Road, right into Durban Road, along Durban Road which becomes Willie Van Schoor Road, along Willie Van Schoor Road which becomes Durbanville Road, along Durbanville Road, at circle in Durbanville into Koeberg Road, into Adderley Street, into R304, along R304 to Atlantis, left into Reygersdal Road, right into Wesfleur Circle, left into taxi rank at Wesfleur Atlantis and return along the same Route. Q74 Bellville - Ceres _____ From Bellville taxi rank Charl Malan road, Voortrekker Road, R300, n1, Klapmuts road to Wellington road, R303 past Hermon, Tulbagh, Wolsely to Ceres and return along the same route. Drop off only. N73 Bellville - Du Noon _____ From Bellville taxi rank into Charl Malan left into Voortrekker right into Durban Road into Frans Conradie into Mcintyre, into Plattekloof Road into Potsdam into Du Noon taxi rank and return along the same route. R94 Bellville - Robertson From Bellville station transport interchange off Bellrail Road, left into Bellrail Road, right into Charl Malan Street, left into Voortrekker Road, right into Durban Road (no pick up & drop offs) right onto N1 off-ramp onto the N1 via Hoog street, left into Hoog Street via Worcester via R60 right into Robertson taxi rank and return along the same route. H56 Bellville - Hermanus _____ From taxi rank at Bellville Charl Malan Street right into Voortrekker Street right into R300 left into N2 along N2 to Somerset West, Grabouw, Botriver left into Hawston, Zwelihlena Hermanus taxi rank and return along the same route. H57 Bellville - Worcester _____ From taxi rank at Bellville left into Charl Malan Street right into

Voortrekker Street left into R300 Kuilsriver National Road right N1 pass Paarl till first robot till Worcester turn right into Brandweg Road along Rabie Avenue left into Tulbach Street till taxi rank at the corner of Baring and Tulbach Street at Worcester and return along the same route. K91 Bellville - George

From Bellville interchange, right into Voortrekker Road, R300, N2, Somerset West, Grabouw, Caledon, Heidelberg, Mossel Bay to George taxi rank and return along the same route. M42 Bellville - East London

From Bellville via Paarl, Worcester, Touwsriver, Laingsburg, Leeu Gamka, beaufort West, Aberdeen, Pearston, Somerset East, Cookhouse, Adelaide, Fort Beaufort, Alice, middeldrift, Keiskammahoek, King William's Town, Bisho to East London and return along the same route. J23 Bellville - East London From Bellville taxi rank into Charl Malan, right Voortrekker Road, right R300, left N2, proceed on N2 past Somerset West, Grabouw, Caledon, Riviersonderend, Riversdal, Mossel Bay, George, Knysna, Plettenberg Bay, Humansdorp, Port Elizabeth, Grahamstown into R72, along R72 to taxi rank in East London and return along the same route. G30 Bellville - Umtata _____ From taxi rank at Bellville, in Charl Malan Street, right into Voortrekker Street, left into R300, right in N1, along N1 to Beaufort West, right in R61, along R61 to Aberdeen, left in R57 to Graaff-Reinet, right in R62, in R61 to taxi rank in Umtata and back on the same route. T7 Bellville - Sterkspruit _____ From Bellville Station Transport Interchange off Bellrail Road, left into Bellrail Road, right into Charl Malan Street, left into Voortrekker Road, right into Durban Road, (No pick up and drop offs) right onto N1 off-ramp onto the N1, via Paarl, Worcester, Laingsburg, Beaufort West, Three Sisters, Richmond, Hanover, Venterstad, Burgersdorp, Aliwal North to Sterkspruit and return along the same route T11 Bellville - Matatiele ------From Bellville Station Transport Interchange off Bellrail Road, left into Bellrail Road, right into Charl Malan Street, left into Voortrekker Road, right into Durban Road, (No pick up and drop offs) right onto N1 off-ramp onto the N1, via Paarl, Worcester, Laingsburg, Beaufort West, Three Sisters, Richmond, Hanover, Middelburg, Steynsburg, Molteno, Dordrecht, Elliot, Ugie, Maclear, Mount Fletcher to Matatiele and return along the same route. T12 Bellville - Cala _____ From Bellville Station Transport Interchange off Bellrail Road, left into Bellrail Road, right into Charl Malan Street, left into Voortrekker Road, right into Durban Road, (No pick up and drop offs) right onto N1 off-ramp onto the N1, via Paarl, Worcester, Laingsburg, Beaufort West, Aberdeen, Graaf Reinet, Cradock, Tarkastad, Queenstown, Lady Frere to Cala and return along the same route. T13 Bellville - Willowvale From Bellville Station Transport Interchange off Bellrail Road, left into Bellrail Road, right into Charl Malan Street, left into Voortrekker Road, right into Durban Road, (No pick up and drop offs) right onto N1 off-ramp onto the N1, via Paarl, Worcester, Laingsburg, Beaufort West, Aberdeen, Graaf Reinet, Cradock, Tarkastad, Queenstown, Cofimvaba, Tsomo, Ngqamakwe, Centane to Willowvale and return along the same route. T3 Bellville - Matatiele ------From Bellville Station Transport Interchange off Bellrail Road, left into Bellrail Road, right into Charl Malan Street, left into Voortrekker Road, right into Durban Road, (No pick up and drop offs) right onto N1 off-ramp onto the N1 via Paarl, Worcester, Laingsburg, Beaufort West, Aberdeen, Graaff Reinet, Middelburg, Steynsburg, Molteno, Dordrecht, Indwe, Elliot, Ugie, Maclear, Mount Fletcher to Matatiele and return along the same route.

T4 Bellville - Matatiele

From Bellville Station Transport Interchange off Bellrail Road, left into

Bellrail Road, right into Charl Malan Street, left into Voortrekker Road, right into Durban Road, (No pick up and drop offs) right onto N1 off-ramp onto the N1, via Paarl, Worcester, Laingsburg, Beaufort West, Aberdeen, Graaff Reinet, Cradock, Tarkastad, Queenstown, Lady Frere, Cala, Elliot, Ugie, Maclear, Mount Fletcher to Matatiele and return along the same route.

T5 Bellville - Umtata

From Bellville Station Transport Interchange off Bellrail Road, left into Bellrail Road, right into Charl Malan Street, left into Voortrekker Road, right into Durban Road, (No pick up and drop offs) right onto N1 offramp onto the N1, via Paarl, Worcester, Laingsburg, Beaufort West, Aberdeen, Graaff Reinet, Middelburg, Steynsburg, Cradock, Sada, Queenstown, Lady Frere, Cofimvaba, Tsomo, Engcobo, Dordrecht, Indwe, Ugie, Maclear, Tsolo, Qumbu, Mount Frere, Mount Fletcher, Matatiele, Kokstad, Pearston, Adelaide, Fort Beaufort, Alice, Peddie, King Williamstown, East London, Butterworth, Centane, Idutywa, Willowvale to Umtata and return along the same route. T6 Bellville - King Williams Town

From Bellville Station Transport Interchange off Bellrail Road, left into Bellrail Road, right into Charl Malan Street, left into Voortrekker Road, right into Durban Road, (No pick up and drop offs) right onto N1 off-ramp onto the N1, via Paarl, Worcester, Laingsburg, Beaufort West, Aberdeen, Graaff Reinet, Cradock, Tarkastad, Queenstown, Cathacart, Stutterheim to King Williams Town and return along the same route.

K90 Bellville - King William's Town

From Bellville - Interchange into Charl Malan (Rt) Voortrekker Road (Lt) R300 - (Rt) N1 proceed over N1 past Paarl, Worcester, De Doorns, Touwsriver, Laingsburg, Beaufort West, (Rt) into R61 past Aberdeen, Graaff Reinet, proceed past Bedford, Adelaide, Fort Beaufort, proceed over R63 turn - (Lt) High Street to Alice taxi rank. (Lt) R63 to Keiskammahoek taxi rank Opposite Post Office, Proceed with R352 to Tandala - (Lt) N2. Proceed along N2 (Rt) to Wellington Street to King William's Town taxi rank and return along the same route. T8 Bellville - Lady Frere

From Bellville Station Transport Interchange off Bellrail Road, left into Bellrail Road, right into Charl Malan Street, left into Voortrekker Road, right into Durban Road, (No pick up and drop offs) right onto N1 off-ramp onto the N1, via Paarl, Worcester, Laingsburg, Beaufort West, Aberdeen, Graaff Reinet, Cradock, Tarkastad, Queenstown to Lady Frere and return along the same route. T10 Bellville - Idutywa

From Bellville Station Transport Interchange off Bellrail Road, left into Bellrail Road, right into Charl Malan Street, left into Voortrekker Road, right into Durban Road, (No pick up and drop offs) right onto N1 off-ramp onto the N1, via Paarl, Worcester, Laingsburg, Beaufort West, Aberdeen, Graaff Reinet, Cradock, Tarkastad, Queenstown, Cofimvaba, Tsomo, Ngqamakwe, Butterworth to Idutywa and return along the same route. Bellville - Vredendal

From Bellville taxi rank join Durban road, pass Durbanville to N7, Malmesbury, Moorreesburg, Piketberg, Citrusdal, Clanwilliam, Klawer to Vredendal and return along the same route. U61 Bellville - Bonnievale

From Bellville Station Transport, left into Bellrail Road, right Charl Malan, left into Voortrekker Road, right into Durban Road, right onto N1 Off - Ramp onto N1 proceed straight along the N1 to Paarl, Worcester, Robertson past Ashton turn right to Bonnievale and return along the same route

U63 Bellville - Polokwane

From Bellville Station Transport, left into Bellrail Road, right Charl Malan, left into Voortrekker Road, right into Durban Road, right onto N1 Off - Ramp onto N1 proceed straight along the N1 to Paarl, Worcester, Laingsburg, Beaufort West, Three Sisters, Richmond, Hanover, Colesburg, Bloemfontein, Kroonstad, Johannesburg, Pretoria to Polokwane and return along the same route.

U64 Bellville - Durban

From Bellville Station Transport, left into Bellrail Road, right Charl Malan, left into Voortrekker Road, right into Durban Road, right onto N1 Off - Ramp onto N1 proceed straight along the N1 to Paarl, Worcester, Laingsburg, Beaufort West, Richmond, Hanover, Middelburg, Steynsburg, Molteno, Dodrecht, Indwe, Elliot, Ugie, Maclear, Mount Fletcher, Matatiele, Kokstad to Durban and return along the same route. T16 Bellville - Port Elizabeth

From Bellville Station Transport Interchange off Bellrail Road, left into Bellrail Road, right into Charl Malan Street, left into Voortrekker Road, right into Durban Road, (No pick up and drop offs) right onto N1 off-ramp onto the N1, via Paarl, Worcester, Ashton, Swellendam, Heidelberg, George, Knysna, Plettenberg Bay to Port Elizabeth and return along the same route.

Bellville - East London

From Bellville Interchange into Charl Malan Street into Voortrekker Road ,left into R300, into the N1 pass Paarl, Worcester, Laingsburg, Beaufort West to Graaf Reinet, right to Port Elizabeth through Jansenville, Somerset East, Adelaide Fort Beaufort, Madala, Alice, King Williams Town to East London and return along the same route

R93 Bellville - Malmesbury

From Bellville Station Transport Interchange off Bellrail Road, left into Bellrail Road, right into Carl Malan Street left into Voortrekker Road, right into Durban Road (no pick and drop offs) left onto N1 off-ramp onto the N1 Proceed along the N1 right onto N7 off-ramp proceed straight along the N7 towards Malmesbury taxi rank and return along the same route. N88 Bellville - Worcester

From Bellville Interchange, Voortrekker, right Durban Road via N1, Paarl, Worcester, Robertson, Montague to Ashton taxi rank and return along the same route.

U58 Bellville - Villiersdorp

From Bellville Station Transport, right into Bellrail Road, left into Robert Sobukwe Road, right into Voortrekker Road which becomes Strand Road, which becomes Van Riebeeck Road (R102) left onto the N2 proceed straight along the N2 to Grabouw to Villiersdorp and return along the same route.

P51 Bellville - Langa

From Bellville taxi rank, Charl Malan Street, left Voortrekker road, left Vanguard drive, right to Langa taxi rank and return along the same route. OP.8313713. (2) SITHELO NKOSIVUMILE N ID No 7809175384087. (3) District: BELLVILLE. Postal address: 22 VOLKS CENTRE, CROSS STREET, BELLVILLE, 7530 c/o MR P MLOTYWA P O BOX 12, MAIN ROAD, MFULENI, 7100. (4) Additional Authority, Permit No. 1818062/1 from SITHELO NKOSIVUMILE N (15 $\rm x$ passengers, district: BELLVILLE). (5) 1 x 15 passengers. (6) The conveyance of taxi passengers. (7) Authority: Permit No. 1818062/1 E89 Wallacedene - Durbanville N84 Wallacedene - Cape Gate _____ Additional Authority See reference number: 8313388 for detailed route. ------OP.8313715. (2) MZOTSHO NKULULEKO N ID No 7610265893080. (3) District: BELLVILLE. Postal address: G142 BUSSACK STREET, WALLACEDENE, KRAAIFONTEIN, 7570 C/O MR P MLOTYWA P O BOX 12, MAIN ROAD, MFULENI, 7100. (4) Additional Authority, Permit No. 1805273/1 from MZOTSHO NKULULEKO N (15 x passengers, district: BELLVILLE). (5) 1 x 15 passengers. (6) The conveyance of taxi passengers. (7) Authority: Permit No. 1805273/1 E89 Wallacedene - Durbanville ------N84 Wallacedene - Cape Gate -----Additional Authority -----See reference number: 8313388 for detailed route. OP.8313716. (2) MARABELA NTSIKELELO ARTHUR NA ID No 7308025959081. (3) District: BELLVILLE. Postal address: ROOM 14442, WALLACEDENE, KRAAIFONTEIN, 7570 C/O MR P MLOTYWA P O BOX 12, MAIN ROAD, MFULENI, 7100. (4) Additional Authority, Permit No. 1745780/4 from MARABELA NTSIKELELO ARTHUR NA (15 x passengers, district: BELLVILLE). (5) 1 x 15 passengers. (6) The conveyance of taxi passengers. (7) Authority: Permit No. 1745780/4 404 BELLVILLE-BLOEKOMBOS _____ 405 BELLVILLE-BLOEKOMBOS _____ Additional Authority _____ Minibus Taxi Service _____ T4 Bellville - Matatiele _____ From Bellville Station Transport Interchange off Bellrail Road, left into Bellrail Road, right into Charl Malan Street, left into Voortrekker Road, right into Durban Road, (No pick up and drop offs) right onto N1 off-ramp onto the N1, via Paarl, Worcester, Laingsburg, Beaufort West, Aberdeen,

Graaff Reinet, Cradock, Tarkastad, Queenstown, Lady Frere, Cala, Elliot,

Ugie, Maclear, Mount Fletcher to Matatiele and return along the same route. T5 Bellville - Umtata

From Bellville Station Transport Interchange off Bellrail Road, left into Bellrail Road, right into Charl Malan Street, left into Voortrekker Road, right into Durban Road, (No pick up and drop offs) right onto N1 offramp onto the N1, via Paarl, Worcester, Laingsburg, Beaufort West, Aberdeen, Graaff Reinet, Middelburg, Steynsburg, Cradock, Sada, Queenstown, Lady Frere, Cofimvaba, Tsomo, Engcobo, Dordrecht, Indwe, Ugie, Maclear, Tsolo, Qumbu, Mount Frere, Mount Fletcher, Matatiele, Kokstad, Pearston, Adelaide, Fort Beaufort, Alice, Peddie, King Williamstown, East London, Butterworth, Centane, Idutywa, Willowvale to Umtata and return along the same route. T6 Bellville - King Williams Town

From Bellville Station Transport Interchange off Bellrail Road, left into Bellrail Road, right into Charl Malan Street, left into Voortrekker Road, right into Durban Road, (No pick up and drop offs) right onto N1 off-ramp onto the N1, via Paarl, Worcester, Laingsburg, Beaufort West, Aberdeen, Graaff Reinet, Cradock, Tarkastad, Queenstown, Cathacart, Stutterheim to King Williams Town and return along the same route.

T7 Bellville - Sterkspruit

From Bellville Station Transport Interchange off Bellrail Road, left into Bellrail Road, right into Charl Malan Street, left into Voortrekker Road, right into Durban Road, (No pick up and drop offs) right onto N1 off-ramp onto the N1, via Paarl, Worcester, Laingsburg, Beaufort West, Three Sisters, Richmond, Hanover, Venterstad, Burgersdorp, Aliwal North to Sterkspruit and return along the same route.

T8 Bellville - Lady Frere

From Bellville Station Transport Interchange off Bellrail Road, left into Bellrail Road, right into Charl Malan Street, left into Voortrekker Road, right into Durban Road, (No pick up and drop offs) right onto N1 off-ramp onto the N1, via Paarl, Worcester, Laingsburg, Beaufort West, Aberdeen, Graaff Reinet, Cradock, Tarkastad, Queenstown to Lady Frere and return along the same route.

T10 Bellville - Idutywa

From Bellville Station Transport Interchange off Bellrail Road, left into Bellrail Road, right into Charl Malan Street, left into Voortrekker Road, right into Durban Road, (No pick up and drop offs) right onto N1 off-ramp onto the N1, via Paarl, Worcester, Laingsburg, Beaufort West, Aberdeen, Graaff Reinet, Cradock, Tarkastad, Queenstown, Cofimvaba, Tsomo, Ngqamakwe, Butterworth to Idutywa and return along the same route. T11 Bellville - Matatiele

From Bellville Station Transport Interchange off Bellrail Road, left into Bellrail Road, right into Charl Malan Street, left into Voortrekker Road, right into Durban Road, (No pick up and drop offs) right onto N1 off-ramp onto the N1, via Paarl, Worcester, Laingsburg, Beaufort West, Three Sisters, Richmond, Hanover, Middelburg, Steynsburg, Molteno, Dordrecht, Elliot, Ugie, Maclear, Mount Fletcher to Matatiele and return along the same route. T3 Bellville - Matatiele

From Bellville Station Transport Interchange off Bellrail Road, left into Bellrail Road, right into Charl Malan Street, left into Voortrekker Road, right into Durban Road, (No pick up and drop offs) right onto N1 off-ramp onto the N1 via Paarl, Worcester, Laingsburg, Beaufort West, Aberdeen, Graaff Reinet, Middelburg, Steynsburg, Molteno, Dordrecht, Indwe, Elliot, Ugie, Maclear, Mount Fletcher to Matatiele and return along the same route.

T12 Bellville - Cala

From Bellville Station Transport Interchange off Bellrail Road, left into Bellrail Road, right into Charl Malan Street, left into Voortrekker Road, right into Durban Road, (No pick up and drop offs) right onto N1 off-ramp onto the N1, via Paarl, Worcester, Laingsburg, Beaufort West, Aberdeen, Graaf Reinet, Cradock, Tarkastad, Queenstown, Lady Frere to Cala and return along the same route.

T13 Bellville - Willowvale

From Bellville Station Transport Interchange off Bellrail Road, left into Bellrail Road, right into Charl Malan Street, left into Voortrekker Road, right into Durban Road, (No pick up and drop offs) right onto N1 off-ramp onto the N1, via Paarl, Worcester, Laingsburg, Beaufort West, Aberdeen, Graaf Reinet, Cradock, Tarkastad, Queenstown, Cofimvaba, Tsomo, Ngqamakwe, Centane to Willowvale and return along the same route. T14 Bellville - Umtata

From Bellville Station Transport INterchang off Bellrail Road, left into Bellrail Road, right into Charl Malan Street, left into Voortrekker Road, right into Durban Road, (No pick up and drop offs) right onto N1 offramp onto the N1, via Paarl, Worcester, Laingsburg, Beaufort West, Aberdeen, Graaff Reinet, Cradock, Tarkastad, Queenstown, Cofimvaba, Tsomo, Ngqamakwe, Centane, Willowvale, Idutywa, Elliotdale, Mqanduli to Umtata and return along the same route.

J23 Bellville - East London

From Bellville taxi rank into Charl Malan, right Voortrekker Road, right R300, left N2, proceed on N2 past Somerset West, Grabouw, Caledon, Riviersonderend, Riversdal, Mossel Bay, George, Knysna, Plettenberg Bay, Humansdorp, Port Elizabeth, Grahamstown into R72, along R72 to taxi rank in East London and return along the same route. G30 Bellville - Umtata

From taxi rank at Bellville, in Charl Malan street, right into Voortrekker Street, left into R300, right in N1, along N1 to Beaufort West, right in R61, along R61 to Aberdeen, left in R57 to Graaff-Reinet, right in R62, in R61 to taxi rank in Umtata and back on the same route. M42 Bellville - East London

From Bellville via Paarl, Worcester, Touwsriver, Laingsburg, Leeu Gamka, Beaufort West, Aberdeen, Pearston, Somerset East, Cookhouse, Adelaide, Fort Beaufort, Alice, Middeldrift, Keiskammahoek, King William's Town, Bisho to East London and return along the same route.

Q74 Bellville - Ceres

From Bellville taxi rank Charl Malan road, Voortrekker Road, R300, n1, Klapmuts road to Wellington road, R303 past Hermon, Tulbagh, Wolsely to Ceres and return along the same route. Drop off only. R94 Bellville - Robertson

From Bellville station transport interchange off Bellrail Road, left into Bellrail Road, right into Charl Malan Street, left into Voortrekker Road, right into Durban Road (no pick up & drop offs) right onto N1 off-ramp onto the N1 via Hoog street, left into Hoog Street via Worcester via R60 right into Robertson taxi rank and return along the same route. H56 Bellville - Hermanus _____ From taxi rank at Bellville Charl Malan Street right into Voortrekker Street right into R300 left into N2 along N2 to Somerset West, Grabouw, Botriver left into Hawston, Zwelihlena Hermanus taxi rank and return along the same route. K91 Bellville - George ------From Bellville interchange, right into Voortrekker Road, R300, N2, Somerset West, Grabouw, Caledon, Heidelberg, Mossel Bay to George taxi rank and return along the same route. U63 Bellville - Polokwane _____ From Bellville Station Transport, left into Bellrail Road, right Charl Malan, left into Voortrekker Road, right into Durban Road, right onto N1 Off - Ramp onto N1 proceed straight along the N1 to Paarl, Worcester, Laingsburg, Beaufort West, Three Sisters, Richmond, Hanover, Colesburg, Bloemfontein, Kroonstad, Johannesburg, Pretoria to Polokwane and return along the same route. U64 Bellville - Durban _____ From Bellville Station Transport, left into Bellrail Road, right Charl Malan, left into Voortrekker Road, right into Durban Road, right onto N1 Off - Ramp onto N1 proceed straight along the N1 to Paarl, Worcester, Laingsburg, Beaufort West, Richmond, Hanover, Middelburg, Steynsburg, Molteno, Dodrecht, Indwe, Elliot, Ugie, Maclear, Mount Fletcher, Matatiele, Kokstad to Durban and return along the same route. OP.8313748. (2) WATKINS ADRIAAN JACOBUS AJ ID No 5307015106085. (3) District: BOCHUM. Postal address: 16 STADLER STREET, BLOUBERGSTRAND, 7441 C/O MR G J SPEELMAN P O BOX 328, ELSIES RIVER, 7490. (4) NEW APPLICATION. (5) 1 x 22 passengers. (6) The conveyance of other. (7) Authority: Charter Services _____ From pick up points within a radius of 50 kilometres from place of business situated at 16 Stadler Street, Bloubergstrand to points within the Republic of South Africa and return. OP.8313806. (2) NGCANGO SIPHIWO S ID No 6206125285087. (3) District: BELLVILLE. Postal address: 4085 SAKHWATSHA STREET, LOWER CROSS ROADS, PHILLIPHI, 7785 C/O MR P MLOTYWA P O BOX 12, MAIN ROAD, MFULENI, 7100. (4) Additional Authority, Permit No. 1787079/1 from NGCANGO SIPHIWO S (15 x passengers, district: BELLVILLE). (5) 1 x 15 passengers. (6) The conveyance of taxi passengers. (7) Authority: Permit No. 1787079/1 1 - BELLVILLE - DURBANVILLE 4 - BELLVILLE - MOWBRAY _____ 175 Bellville - Eversdal _____ G30 Bellville - Umtata _____

2 BELLVILLE - NYANGA _____ F77 BELLVILLE - MITCHELLS PLAIN _____ Additional Authority _____ 40 Bellville - Wallacedene _____ From taxi rank at Bellville railway station, right into Charl Malan Street, right into Voortrekker Road, left into Old Paarl Road past Brackenfell, Northpine, Scottsdene to Wallacedene turn-off to taxi rank Wallacedene and return along the same route. 405 Bellville - Bloekombos _____ From Bellville taxi rank Bellville, into Charl Malan Street, right into Voortrekker Road, left into Old Paarl Road, right into Botfontein Road, left into Boesak Street, right into First Gate at Wallacedene, into Second Gate at Bloekombos and return along the same route. 601 Bellville - Welgemoed ------From taxi rank at Bellville, into Station Road, right into Durban Road, left into AJ West Road, left into Market Street, right into Landros Street, left into Voortrekker Road, right into Lincoln Avenue, left into Frans Conradie Drive, right into Mike Pienaar Drive, left at Karl Bremer to drop-off and pick-up, left into Mike Pienaar, into Jip de Jager Drive, right into Van Riebeeckhof Road to Welgedacht, Welgemoed to drop-off and pick-up only and return along the same route. K92 Bellville - Stellenbosch From taxi rank in Bellville, into Charl Malan Street, right into Voortrekker Road, right into R300, along R300, left into AZ Berman Road, right into Imperial Road, right into First Avenue to Mitchells Plain taxi rank Mitchells Plain and return along the same route. Q56 Bellville - Lower Cross Roads _____ From Bellville interchange Modderdam Road left Stellenbosch Road right to M171 to Symphony Way turn left Nondlwana Road Ntloyiya Road right Qaqnzi Street left to Lower Cross Roads taxi rank. P72 Bellville - Somara Machel ------From Bellville interchange right into Bellrail Road, Modderdam Road, left into Borchards Quarry, right Miller N5, right into Ny 6, left into Ny 108, left into Ny 1, right Lansdowne left in Duinefontein Ext, left into Vanguard Drive, left into Oliver tambo drive to rank and return along the same route. P54 Bellville - Cape Gate Mall -----From Bellville public transport interchange, right into Charl Malan left Voortrekker right into Durban Road, right into N1, left into Okavango Road, right into Cape Gate Centre and return along the same route. P55 Bellville - Tyger Valley Mall via Tyger Waterfront _____ From Bellville public transport interchange, left into Bellrail Road, right into Charl Malan, left Voortrekker Road, right into Durban Road, left into Bill Bezuidenhout, right into Frans Conradie, (drop off only at Woodbridge Shopping Centre and Tyger Waterfront area, right into Tyger Valley Mall and return along the same route. P56 Bellville - Vredekloof

From Bellville public transport interchange, Bellrail Road, left Modderdam Road, right Voortrekker Road, left into Old Paarl, left into Bill Bezuidenhout, right into Suikerbossie Road, left into Old Oak, right into Eversdal/Stellenryk, right into De Bron, right into Vredekloof, left into Boulevard Road, right into De Bron Road and return along the same route.

124 Bellville - Cape Town

From taxi rank in Suid Street Bellville, right into Charl Malan Street, left into Voortrekker Road, along Voortrekker Road through Parow, Goodwood, Maitland and Salt River, into Russel Street, right into Sir Lowry Road, right into Oswald Pirow Street to Top Deck Cape Town railway station Cape Town and return along the same route. (drop-off only) J33 Bellville - Century City Via N1

From Bellville taxi rank into South Street, right into Durban Road, left onto N1 Freeway, left into Sable Road, right into Ratanga Road and right into Century City taxi rank and return along the same route. F43 Bellville - Atlantis

From taxi rank at Bellville railway station Bellville, into South Road, right into Durban Road, along Durban Road which becomes Willie van Schoor Road, along Willie van Schoor Road which becomes Durbanville Road, along Durbanville Road, at circle in Durbanville into Koeberg Road, into Adderley Street, into R304, along R304 to Atlantis, left into Reygersdal Road, right into Wesfleur circle, left into taxi rank at Wesfleur Atlantis and return along the same route. Q74 Bellville - Ceres

From Bellville taxi rank Charl Malan road, Voortrekker Road, R300, N1, Klapmuts road to Wellington road, R303 past Hermon, Tulbagh, Wolsely to Ceres and return along the same route. Drop off only. N73 Bellville - Du Noon

From Bellville taxi rank into Charl Malan left into Voortrekker right into Durban Road into Frans Conradie into McIntyre, into Plattekloof Road into Potsdam into Du Noon taxi rank and return along the same route. R94 Bellville - Robertson

From Bellville station transport interchange off Bellrail Road, left into Bellrail Road, right into Charl Malan Street, left into Voortrekker Road, right into Durban Road (no pick up & drop offs) right onto N1 off-ramp onto the N1 via Hoog street, left into Hoog Street via Worcester via R60 right into Robertson taxi rank and return along the same route. H57 Bellville - Worcester

From taxi rank at Bellville left into Charl Malan Street right into Voortrekker Street left into R300 Kuilsriver National Road right N1 pass Paarl till first robot till Worcester turn right into Brandweg Road along Rabie Avenue left into Tulbach Street till taxi rank at the corner of Baring and Tulbach Street at Worcester and return along the same route. K91 Bellville - George

From Bellville interchange, right into Voortrekker Road, R300, N2, Somerset West, Grabouw, Caledon, Heidelberg, Mossel Bay to George taxi rank and return along the same route. M42 Bellville - East London

From Bellville via Paarl, Worcester, Touwsriver, Laingsburg, Leeu Gamka, Beaufort West, Aberdeen, Pearston, Somerset East, Cookhouse, Adelaide, Fort Beaufort, Alice, Middeldrift, Keiskammahoek, King William's Town, Bisho to East London and return along the same route. J23 Bellville - East London ------From Bellville taxi rank into Charl Malan, right Voortrekker Road, right R300, left N2, proceed on N2 past Somerset West, Grabouw, Caledon, Riviersonderend, Riversdal, Mossel Bay, George, Knysna, Plettenberg Bay, Humansdorp, Port Elizabeth, Grahamstown into R72, along R72 to taxi rank in East London and return along the same route. G30 Bellville - Umtata _____ From taxi rank at Bellville, in Charl Malan Street, right into Voortrekker Street, left into R300, right in N1, along N1 to Beaufort West, right in R61, along R61 to Aberdeen, left in R57 to Graaff-Reinet, right in R62, in R61 to taxi rank in Umtata and back on the same route. T7 Bellville - Sterkspruit _____ From Bellville Station Transport Interchange off Bellrail Road, left into Bellrail Road, right into Charl Malan Street, left into Voortrekker Road, right into Durban Road, (No pick up and drop offs) right onto N1 off-ramp onto the N1, via Paarl, Worcester, Laingsburg, Beaufort West, Three Sisters, Richmond, Hanover, Venterstad, Burgersdorp, Aliwal North to Sterkspruit and return along the same route. T11 Bellville - Matatiele _____ From Bellville Station Transport Interchange off Bellrail Road, left into Bellrail Road, right into Charl Malan Street, left into Voortrekker Road, right into Durban Road, (No pick up and drop offs) right onto N1 off-ramp onto the N1, via Paarl, Worcester, Laingsburg, Beaufort West, Three Sisters, Richmond, Hanover, Middelburg, Steynsburg, Molteno, Dordrecht, Elliot, Ugie, Maclear, Mount Fletcher to Matatiele and return along the same route. T12 Bellville - Cala _____ From Bellville Station Transport Interchange off Bellrail Road, left into Bellrail Road, right into Charl Malan Street, left into Voortrekker Road, right into Durban Road, (No pick up and drop offs) right onto N1 off-ramp onto the N1, via Paarl, Worcester, Laingsburg, Beaufort West, Aberdeen, Graaf Reinet, Cradock, Tarkastad, Queenstown, Lady Frere to Cala and return along the same route. T13 Bellville - Willowvale From Bellville Station Transport Interchange off Bellrail Road, left into Bellrail Road, right into Charl Malan Street, left into Voortrekker Road, right into Durban Road, (No pick up and drop offs) right onto N1 off-ramp onto the N1, via Paarl, Worcester, Laingsburg, Beaufort West, Aberdeen, Graaf Reinet, Cradock, Tarkastad, Queenstown, Cofimvaba, Tsomo,

Ngqamakwe, Centane to Willowvale and return along the same route. T3 Bellville - Matatiele

From Bellville Station Transport Interchange off Bellrail Road, left into Bellrail Road, right into Charl Malan Street, left into Voortrekker Road, right into Durban Road, (No pick up and drop offs) right onto N1 off-ramp onto the N1 via Paarl, Worcester, Laingsburg, Beaufort West, Aberdeen, Graaff Reinet, Middelburg, Steynsburg, Molteno, Dordrecht, Indwe, Elliot, Ugie, Maclear, Mount Fletcher to Matatiele and return along the same route. T4 Bellville - Matatiele

From Bellville Station Transport Interchange off Bellrail Road, left into Bellrail Road, right into Charl Malan Street, left into Voortrekker Road, right into Durban Road, (No pick up and drop offs) right onto N1 off-ramp onto the N1, via Paarl, Worcester, Laingsburg, Beaufort West, Aberdeen, Graaff Reinet, Cradock, Tarkastad, Queenstown, Lady Frere, Cala, Elliot, Ugie, Maclear, Mount Fletcher to Matatiele and return along the same route. T5 Bellville - Umtata

io Dell'Ville Onteaca

From Bellville Station Transport Interchange off Bellrail Road, left into Bellrail Road, right into Charl Malan Street, left into Voortrekker Road, right into Durban Road, (No pick up and drop offs) right onto N1 offramp onto the N1, via Paarl, Worcester, Laingsburg, Beaufort West, Aberdeen, Graaff Reinet, Middelburg, Steynsburg, Cradock, Sada, Queenstown, Lady Frere, Cofimvaba, Tsomo, Engcobo, Dordrecht, Indwe, Ugie, Maclear, Tsolo, Qumbu, Mount Frere, Mount Fletcher, Matatiele, Kokstad, Pearston, Adelaide, Fort Beaufort, Alice, Peddie, King Williamstown, East London, Butterworth, Centane, Idutywa, Willowvale to Umtata and return along the same route. T6 Bellville - King Williams Town

From Bellville Station Transport Interchange off Bellrail Road, left into Bellrail Road, right into Charl Malan Street, left into Voortrekker Road, right into Durban Road, (No pick up and drop offs) right onto N1 off-ramp onto the N1, via Paarl, Worcester, Laingsburg, Beaufort West, Aberdeen, Graaff Reinet, Cradock, Tarkastad, Queenstown, Cathacart, Stutterheim to King Williams Town and return along the same route. K90 Bellville - King William's Town

From Bellville - Interchange into Charl Malan (Rt) Voortrekker Road (Lt) R300 - (Rt) N1 proceed over N1 past Paarl, Worcester, De Doorns, Touwsriver, Laingsburg, Beaufort West, (Rt) into R61 past Aberdeen, Graaff Reinet, proceed past Bedford, Adelaide, Fort Beaufort, proceed over R63 turn - (Lt) High Street to Alice taxi rank. (Lt) R63 to Keiskammahoek taxi rank Opposite Post Office, Proceed with R352 to Tandala - (Lt) N2. Proceed along N2 (Rt) to Wellington Street to King William's Town taxi rank and return along the same route. T8 Bellville - Lady Frere

From Bellville Station Transport Interchange off Bellrail Road, left into Bellrail Road, right into Charl Malan Street, left into Voortrekker Road, right into Durban Road, (No pick up and drop offs) right onto N1 off-ramp onto the N1, via Paarl, Worcester, Laingsburg, Beaufort West, Aberdeen, Graaff Reinet, Cradock, Tarkastad, Queenstown to Lady Frere and return along the same route.

T10 Bellville - Idutywa

From Bellville Station Transport Interchange off Bellrail Road, left into Bellrail Road, right into Charl Malan Street, left into Voortrekker Road, right into Durban Road, (No pick up and drop offs) right onto N1 off-ramp onto the N1, via Paarl, Worcester, Laingsburg, Beaufort West, Aberdeen, Graaff Reinet, Cradock, Tarkastad, Queenstown, Cofimvaba, Tsomo, Ngqamakwe, Butterworth to Idutywa and return along the same route. U61 Bellville - Bonnievale -----

From Bellville Station Transport, left into Bellrail Road, right Charl Malan, left into Voortrekker Road, right into Durban Road, right onto N1 Off - Ramp onto N1 proceed straight along the N1 to Paarl, Worcester, Robertson past Ashton turn right to Bonnievale and return along the same route.

U63 Bellville - Polokwane

From Bellville Station Transport, left into Bellrail Road, right Charl Malan, left into Voortrekker Road, right into Durban Road, right onto N1 Off - Ramp onto N1 proceed straight along the N1 to Paarl, Worcester, Laingsburg, Beaufort West, Three Sisters, Richmond, Hanover, Colesburg, Bloemfontein, Kroonstad, Johannesburg, Pretoria to Polokwane and return along the same route. U64 Bellville - Durban

From Bellville Station Transport, left into Bellrail Road, right Charl Malan, left into Voortrekker Road, right into Durban Road, right onto N1 Off - Ramp onto N1 proceed straight along the N1 to Paarl, Worcester, Laingsburg, Beaufort West, Richmond, Hanover, Middelburg, Steynsburg, Molteno, Dodrecht, Indwe, Elliot, Ugie, Maclear, Mount Fletcher, Matatiele, Kokstad to Durban and return along the same route.

T16 Bellville - Port Elizabeth

From Bellville Station Transport Interchange off Bellrail Road, left into Bellrail Road, right into Charl Malan Street, left into Voortrekker Road, right into Durban Road, (No pick up and drop offs) right onto N1 off-ramp onto the N1, via Paarl, Worcester, Ashton, Swellendam, Heidelberg, George, Knysna, Plettenberg Bay to Port Elizabeth and return along the same route.

Bellville - Vredendal

From Bellville taxi rank join Durban road, pass Durbanville to N7, Malmesbury, Moorreesburg, Piketberg, Citrusdal, Clanwilliam, Klawer to Vredendal and return along the same route. Bellville - East London

From Bellville Interchange into Charl Malan street into Voortrekker road , left into R300, into the N1 pass Paarl, Worcester, Laingsburg, Beaufort West to Graaf Reinette, right to Port Elizabeth though Jansenville, Somerset East, Adelaide Fort Beaufort, Madala, Alice, King wiliams Town to East London and return along the same route R93 Bellville - Malmesbury

From Bellville taxi rank, Charl Malan Street, left Voortrekker road, left Vanguard drive, right to Langa taxi rank and return along the same route. R94 Bellville - Robertson

From Bellville station transport interchange off Bellrail Road, left into Bellrail Road, right into Charl Malan Street, left into Voortrekker Road, right into Durban Road (no pick up & drop offs) right onto N1 off-ramp onto the N1 via Hoog street, left into Hoog Street via Worcester via R60 right into Robertson taxi rank and return along the same route. U58 Bellville - Villiersdorp

From Bellville Station Transport, right into Bellrail Road, left into

Robert Sobukwe Road, right into Voortrekker Road which becomes Strand Road, which becomes Van Riebeeck Road (R102) left onto the N2 proceed straight along the N2 to Grabouw to Villiersdorp and return along the same route.

P51 Bellville - Langa

From Bellville taxi rank, Charl Malan Street, left Voortrekker road, left Vanguard drive, right to Langa taxi rank and return along the same route. J23 Bellville - East London

From Bellville Station Transport Interchange off Bellrail Road, left into Bellrail Road, right into Charl Malan Street, left into Voortrekker Road, right into Durban Road, (No pick up and drop offs) right onto N1 offramp onto the N1, via Paarl, Worcester, Laingsburg, Beaufort West, Aberdeen, Graaff Reinet, Cradock, Tarkastad, Queenstown, Cofimvaba, Tsomo, Ngqamakwe, Centane, Willowvale, Idutywa, Elliotdale, Mqanduli to Umtata and return along the same route. T14 Bellville - Umtata

From Bellville Station Transport Interchange off Bellrail Road, left into Bellrail Road, right into Charl Malan Street, left into Voortrekker Road, right into Durban Road, (No pick up and drop offs) right onto N1 offramp onto the N1, via Paarl, Worcester, Laingsburg, Beaufort West, Aberdeen, Graaff Reinet, Cradock, Tarkastad, Queenstown, Cofimvaba, Tsomo, Ngqamakwe, Centane, Willowvale, Idutywa, Elliotdale, Mqanduli to Umtata and return along the same route.

OP.8313807. (2) MHLAMBELI MTUTUZELI M ID No 6404265850089. (3) District: BELLVILLE. Postal address: 5403 QAWAWULI STR, SAMORA MACHEL, PHILIPPI, 7784 c/o MR P MLOTYWA P O BOX 12, MAIN ROAD, MFULENI, 7100. (4) Additional Authority, Permit No. 1785409/4 from MHLAMBELI MTUTUZELI M (15 x passengers, district: BELLVILLE). (5) 1 x 15 passengers. (6) The conveyance of taxi passengers. (7) Authority:

Permit No. 1785409/4 1 Bellville - Durbanville -----2 Bellville - Nyanga _____ 4 Bellville - Mowbray _____ 40 Bellville - Wallacedene ------175 Bellville - Eversdal ------404 Bellville - Bloekombos ------405 Bellville - Bloekombos ------601 Bellville - Welgemoed 602 Bellville - Welgemoed _____ F77 BELLVILLE - MITCHELLS PLAIN P72 BELLVILLE - SAMORA _____ K57 BELLVILLE - LOWER CROSS ROADS _____

Additional Authority _____ K92 Bellville - Stellenbosch From taxi rank in Bellville, into Charl Malan Street, right into Voortrekker Road, right into R300, along R300, left into AZ Berman Road, right into Imperial Road, right into First Avenue to Mitchells Plain taxi rank Mitchells Plain and return along the same route. Q56 Bellville - Lower Cross Roads ------From Bellville interchange Modderdam Road left Stellenbosch Road right to M171 to Symphony Way turn left Nondlwana Road Ntloyiya Road right Qaqnzi Street left to Lower Cross Roads taxi rank. P54 Bellville - Cape Gate Mall ------From Bellville public transport interchange, right into Charl Malan left Voortrekker right into Durban Road, right into N1, left into Okavango Road, right into Cape Gate Centre and return along the same route. P55 Bellville - Tyger Valley Mall via Tyger Waterfront _____ From Bellville public transport interchange, left into Bellrail Road, right into Charl Malan, left Voortrekker Road, right into Durban Road, left into Bill Bezuidenhout, right into Frans Conradie, (drop off only at Woodbridge Shopping Centre and Tyger Waterfront area, right into Tyger Valley Mall and return along the same route. P56 Bellville - Vredekloof _____ From Bellville public transport interchange, Bellrail Road, left Modderdam Road, right Voortrekker Road, left into Old Paarl, left into Bill Bezuidenhout, right into Suikerbossie Road, left into Old Oak, right into Eversdal/Stellenryk, right into De Bron, right into Vredekloof, left into Boulevard Road, right into De Bron Road and return along the same route. 124 Bellville - Cape Town _____ From taxi rank in Suid Street Bellville, right into Charl Malan Street, left into Voortrekker Road, along Voortrekker Road through Parow, Goodwood, Maitland and Salt River, into Russel Street, right into Sir Lowry Road, right into Oswald Pirow Street to Top Deck Cape Town railway station Cape Town and return along the same route. (drop-off only) J33 Bellville - Century City Via N1 ------From Bellville taxi rank into South Street, right into Durban Road, left onto N1 Freeway, left into Sable Road, right into Ratanga Road and right into Century City taxi rank and return along the same route. F43 Bellville - Atlantis _____ From taxi rank at Bellville railway station Bellville, into South Road, right into Durban Road, along Durban Road which becomes Willie van Schoor Road, along Willie van Schoor Road which becomes Durbanville Road, along Durbanville Road, at circle in Durbanville into Koeberg Road, into Adderley Street, into R304, along R304 to Atlantis, left into Reygersdal Road, right into Wesfleur circle, left into taxi rank at Wesfleur Atlantis and return along the same route. Q74 Bellville - Ceres _____ From Bellville taxi rank Charl Malan road, Voortrekker Road, R300, N1, Klapmuts road to Wellington road, R303 past Hermon, Tulbagh, Wolsely to

Ceres and return along the same route. Drop off only. N73 Bellville - Du Noon _____ From Bellville taxi rank into Charl Malan left into Voortrekker right into Durban Road into Frans Conradie into McIntyre, into Plattekloof Road into Potsdam into Du Noon taxi rank and return along the same route. R94 Bellville - Robertson -------From Bellville station transport interchange off Bellrail Road, left into Bellrail Road, right into Charl Malan Street, left into Voortrekker Road, right into Durban Road (no pick up & drop offs) right onto N1 off-ramp onto the N1 via Hoog street, left into Hoog Street via Worcester via R60 right into Robertson taxi rank and return along the same route. H56 Bellville - Hermanus _____ From taxi rank at Bellville Charl Malan Street right into Voortrekker Street right into R300 left into N2 along N2 to Somerset West, Grabouw, Botriver left into Hawston, Zwelihlena Hermanus taxi rank and return along the same route. H57 Bellville - Worcester From taxi rank at Bellville left into Charl Malan Street right into Voortrekker Street left into R300 Kuilsriver National Road right N1 pass Paarl till first robot till Worcester turn right into Brandweg Road along Rabie Avenue left into Tulbach Street till taxi rank at the corner of Baring and Tulbach Street at Worcester and return along the same route. K91 Bellville - George ------From Bellville interchange, right into Voortrekker Road, R300, N2, Somerset West, Grabouw, Caledon, Heidelberg, Mossel Bay to George taxi rank and return along the same route. M42 Bellville - East London From Bellville via Paarl, Worcester, Touwsriver, Laingsburg, Leeu Gamka, Beaufort West, Aberdeen, Pearston, Somerset East, Cookhouse, Adelaide, Fort Beaufort, Alice, Middeldrift, Keiskammahoek, King William's Town, Bisho to East London and return along the same route. J23 Bellville - East London ------From Bellville taxi rank into Charl Malan, right Voortrekker Road, right R300, left N2, proceed on N2 past Somerset West, Grabouw, Caledon, Riviersonderend, Riversdal, Mossel Bay, George, Knysna, Plettenberg Bay, Humansdorp, Port Elizabeth, Grahamstown into R72, along R72 to taxi rank in East London and return along the same route. G30 Bellville - Umtata From taxi rank at Bellville, in Charl Malan Street, right into Voortrekker Street, left into R300, right in N1, along N1 to Beaufort West, right in R61, along R61 to Aberdeen, left in R57 to Graaff-Reinet, right in R62, in R61 to taxi rank in Umtata and back on the same route. T7 Bellville - Sterkspruit _____ From Bellville Station Transport Interchange off Bellrail Road, left into Bellrail Road, right into Charl Malan Street, left into Voortrekker Road, right into Durban Road, (No pick up and drop offs) right onto N1 off-ramp onto the N1, via Paarl, Worcester, Laingsburg, Beaufort West, Three Sisters, Richmond, Hanover, Venterstad, Burgersdorp, Aliwal North to Sterkspruit and return along the same route.

T11 Bellville - Matatiele

From Bellville Station Transport Interchange off Bellrail Road, left into Bellrail Road, right into Charl Malan Street, left into Voortrekker Road, right into Durban Road, (No pick up and drop offs) right onto N1 off-ramp onto the N1, via Paarl, Worcester, Laingsburg, Beaufort West, Three Sisters, Richmond, Hanover, Middelburg, Steynsburg, Molteno, Dordrecht, Elliot, Ugie, Maclear, Mount Fletcher to Matatiele and return along the same route.

T12 Bellville - Cala

From Bellville Station Transport Interchange off Bellrail Road, left into Bellrail Road, right into Charl Malan Street, left into Voortrekker Road, right into Durban Road, (No pick up and drop offs) right onto N1 off-ramp onto the N1, via Paarl, Worcester, Laingsburg, Beaufort West, Aberdeen, Graaf Reinet, Cradock, Tarkastad, Queenstown, Lady Frere to Cala and return along the same route.

T13 Bellville - Willowvale

From Bellville Station Transport Interchange off Bellrail Road, left into Bellrail Road, right into Charl Malan Street, left into Voortrekker Road, right into Durban Road, (No pick up and drop offs) right onto N1 off-ramp onto the N1, via Paarl, Worcester, Laingsburg, Beaufort West, Aberdeen, Graaf Reinet, Cradock, Tarkastad, Queenstown, Cofimvaba, Tsomo, Ngqamakwe, Centane to Willowvale and return along the same route. T3 Bellville - Matatiele

From Bellville Station Transport Interchange off Bellrail Road, left into Bellrail Road, right into Charl Malan Street, left into Voortrekker Road, right into Durban Road, (No pick up and drop offs) right onto N1 off-ramp onto the N1 via Paarl, Worcester, Laingsburg, Beaufort West, Aberdeen, Graaff Reinet, Middelburg, Steynsburg, Molteno, Dordrecht, Indwe, Elliot, Ugie, Maclear, Mount Fletcher to Matatiele and return along the same route.

T4 Bellville - Matatiele

From Bellville Station Transport Interchange off Bellrail Road, left into Bellrail Road, right into Charl Malan Street, left into Voortrekker Road, right into Durban Road, (No pick up and drop offs) right onto N1 off-ramp onto the N1, via Paarl, Worcester, Laingsburg, Beaufort West, Aberdeen, Graaff Reinet, Cradock, Tarkastad, Queenstown, Lady Frere, Cala, Elliot, Ugie, Maclear, Mount Fletcher to Matatiele and return along the same route.

T5 Bellville - Umtata

From Bellville Station Transport Interchange off Bellrail Road, left into Bellrail Road, right into Charl Malan Street, left into Voortrekker Road, right into Durban Road, (No pick up and drop offs) right onto N1 offramp onto the N1, via Paarl, Worcester, Laingsburg, Beaufort West, Aberdeen, Graaff Reinet, Middelburg, Steynsburg, Cradock, Sada, Queenstown, Lady Frere, Cofimvaba, Tsomo, Engcobo, Dordrecht, Indwe, Ugie, Maclear, Tsolo, Qumbu, Mount Frere, Mount Fletcher, Matatiele, Kokstad, Pearston, Adelaide, Fort Beaufort, Alice, Peddie, King Williamstown, East London, Butterworth, Centane, Idutywa, Willowvale to Umtata and return along the same route. T6 Bellville - King Williams Town

From Bellville Station Transport Interchange off Bellrail Road, left into

Bellrail Road, right into Charl Malan Street, left into Voortrekker Road, right into Durban Road, (No pick up and drop offs) right onto N1 off-ramp onto the N1, via Paarl, Worcester, Laingsburg, Beaufort West, Aberdeen, Graaff Reinet, Cradock, Tarkastad, Queenstown, Cathacart, Stutterheim to King Williams Town and return along the same route. K90 Bellville - King William's Town

From Bellville - Interchange into Charl Malan (Rt) Voortrekker Road (Lt) R300 - (Rt) N1 proceed over N1 past Paarl, Worcester, De Doorns, Touwsriver, Laingsburg, Beaufort West, (Rt) into R61 past Aberdeen, Graaff Reinet, proceed past Bedford, Adelaide, Fort Beaufort, proceed over R63 turn - (Lt) High Street to Alice taxi rank. (Lt) R63 to Keiskammahoek taxi rank Opposite Post Office, Proceed with R352 to Tandala - (Lt) N2. Proceed along N2 (Rt) to Wellington Street to King William's Town taxi rank and return along the same route. T8 Bellville - Lady Frere

From Bellville Station Transport Interchange off Bellrail Road, left into Bellrail Road, right into Charl Malan Street, left into Voortrekker Road, right into Durban Road, (No pick up and drop offs) right onto N1 off-ramp onto the N1, via Paarl, Worcester, Laingsburg, Beaufort West, Aberdeen, Graaff Reinet, Cradock, Tarkastad, Queenstown to Lady Frere and return along the same route.

T10 Bellville - Idutywa

From Bellville Station Transport Interchange off Bellrail Road, left into Bellrail Road, right into Charl Malan Street, left into Voortrekker Road, right into Durban Road, (No pick up and drop offs) right onto N1 off-ramp onto the N1, via Paarl, Worcester, Laingsburg, Beaufort West, Aberdeen, Graaff Reinet, Cradock, Tarkastad, Queenstown, Cofimvaba, Tsomo, Ngqamakwe, Butterworth to Idutywa and return along the same route. Bellville - Vredendal

From Bellville taxi rank join Durban Road, pass Durbanville to N7, Malmesbury, Moorreesburg, Piketberg, Citrusdal, Clanwilliam, Klawer to Vredendal and return along the same route. U61 Bellville - Bonnievale

From Bellville Station Transport, left into Bellrail Road, right Charl Malan, left into Voortrekker Road, right into Durban Road, right onto N1 Off - Ramp onto N1 proceed straight along the N1 to Paarl, Worcester, Robertson past Ashton turn right to Bonnievale and return along the same route.

U63 Bellville - Polokwane

From Bellville Station Transport, left into Bellrail Road, right Charl Malan, left into Voortrekker Road, right into Durban Road, right onto N1 Off - Ramp onto N1 proceed straight along the N1 to Paarl, Worcester, Laingsburg, Beaufort West, Three Sisters, Richmond, Hanover, Colesburg, Bloemfontein, Kroonstad, Johannesburg, Pretoria to Polokwane and return along the same route.

U64 Bellville - Durban

From Bellville Station Transport, left into Bellrail Road, right Charl Malan, left into Voortrekker Road, right into Durban Road, right onto N1 Off - Ramp onto N1 proceed straight along the N1 to Paarl, Worcester, Laingsburg, Beaufort West, Richmond, Hanover, Middelburg, Steynsburg, Molteno, Dodrecht, Indwe, Elliot, Ugie, Maclear, Mount Fletcher, Matatiele, Kokstad to Durban and return along the same route. Bellville - East London _____ From Bellville Interchange into Charl Malan street into Voortrekker road , left into R300, into the N1 pass Paarl, Worcester, Laingsburg, Beaufort West to Graaf Reinette, right to Port Elizabeth though Jansenville, Somerset East, Adelaide Fort Beaufort, Madala, Alice, King wiliams Town to East London and return along the same route Bellville - Moorreesburg _____ From Bellville taxi rank join Durban Road, pass Durbanville to N7, Malmesbury to Moorreesburg and return R93 Bellville - Malmesbury ------From Bellville taxi rank, Charl Malan Street, left Voortrekker road, left Vanguard drive, right to Langa taxi rank and return along the same route. R94 Bellville - Robertson _____ From Bellville station transport interchange off Bellrail Road, left into Bellrail Road, right into Charl Malan Street, left into Voortrekker Road, right into Durban Road (no pick up & drop offs) right onto N1 off-ramp onto the N1 via Hoog street, left into Hoog Street via Worcester via R60 right into Robertson taxi rank and return along the same route. U58 Bellville - Villiersdorp ------From Bellville Station Transport, right into Bellrail Road, left into Robert Sobukwe Road, right into Voortrekker Road which becomes Strand Road, which becomes Van Riebeeck Road (R102) left onto the N2 proceed straight along the N2 to Grabouw to Villiersdorp and return along the same route. P51 Bellville - Langa _____ From Bellville taxi rank, Charl Malan Street, left Voortrekker road, left Vanguard drive, right to Langa taxi rank and return along the same route. OP.8313808. (2) MOLWANA MARTIN ZINGISILE MZ ID No 6906016042089. (3) District: BELLVILLE. Postal address: 157 SIKELELA STREET, KALKFONTEIN, KUILSRIVIER, 7580 c/o MR P MLOTYWA P O BOX 12, MAIN ROAD, MFULENI, 7100. (4) Additional Authority, Permit No. 1619007/4 from MOLWANA MARTIN ZINGISILE MZ (14 x passengers, district: BELLVILLE). (5) 1 x 14 passengers. (6) The conveyance of taxi passengers. (7) Authority: Permit No. 1619007/4 P54 Bellville - Cape Gate Mall -----175 Bellville - Eversdal F77 Bellville - Mitchells Plain ------H57 Bellville - Worcester _____ 1 Bellville - Durbanville 602 Bellville - Welgemoed _____ H56 Bellville - Hermanus -----G30 Bellville - Umtata

```
J23 Bellville - East London
------
2 Bellville - Nyanga
_____
4 Bellville - Mowbray
_____
40 Bellville - Wallacedene
-----
405 Bellville - Bloekombos
A76 Tygervalley Shopping Centre Bellville - Bellville
_____
Q56 Bellville - Lower Cross Roads
------
P72 Bellville - Somara Machel
T11 Bellville - Matatiele
Additional Authority
_____
2 Bellville - Nyanga
_____
From taxi rank at Bellville, right into Charl Malan Street, right into
Bellrail Road, right into Modderdam Road, left into Borchards Quarry
Road, right into Ny 108, left into Owen Road, left into Millers Road,
right into Zwelitsha Drive, right into Sithandathu Road to Nyanga taxi
rank and return along the same route.
4 Bellville - Mowbray
_____
From the taxi rank at Bellville, right into Charl Malan Street, right
into Bellrail Road, right into Modderdam Road which becomes Duinefontein
Road, right into Klipfontein Road, along Klipfontein Road which becomes
Durban Road to taxi rank at Mowbray railway station and return along the
same route.
405 Bellville - Bloekombos
_____
From Bellville taxi rank Bellville, into Charl Malan Street, right into
Voortrekker Road, left into Old Paarl Road, right into Botfontein Road,
left into Boesak Street, right into First Gate at Wallacedene, into
Second Gate at Bloekombos and return along the same route.
601 Bellville - Welgemoed
------
From taxi rank at Bellville, into Station Road, right into Durban Road,
left into AJ West Road, left into Market Street, right into Landros
Street, left into Voortrekker Road, right into Lincoln Avenue, left into
Frans Conradie Drive, right into Mike Pienaar Drive, left at Karl Bremer
to drop-off and pick-up, left into Mike Pienaar, into Jip de Jager Drive,
right into Van Riebeeckhof Road to Welgedacht, Welgemoed to drop-off and
pick-up only and return along the same route.
K92 Bellville - Stellenbosch
-------
From taxi rank in Bellville, into Charl Malan Street, right into
Voortrekker Road, right into R300, along R300, left into AZ Berman Road,
right into Imperial Road, right into First Avenue to Mitchells Plain taxi
rank Mitchells Plain and return along the same route.
K57 Bellville - Lower Cross Roads
```

No. 38964 561

From taxi rank at Bellville right into Charl Malan Street right into Belrail Road right into Modderdam Road left into Borchards Quarry Road right into Ny108 left into Owen Road left into M5 Drive proceed to Phillipi Ngulube Road left Symphony Road proceed right Stock Road left Ngwebeba Road and return the same route.

Q56 Bellville - Lower Cross Roads

From Bellville interchange Modderdam Road left Stellenbosch Road right to M171 to Symphony Way turn left Nondlwana Road Ntloyiya Road right Qaqnzi Street left to Lower Cross Roads taxi rank.

P72 Bellville - Somara Machel

From Bellville interchange right into Bellrail Road, Modderdam Road, left into Borchards Quarry, right Miller N5, right into Ny 6, left into Ny 108, left into Ny 1, right Lansdowne left in Duinefontein Ext, left into Vanguard Drive, left into Oliver tambo drive to rank and return along the same route.

P55 Bellville - Tyger Valley Mall via Tyger Waterfront

From Bellville public transport interchange, left into Bellrail Road, right into Charl Malan, left Voortrekker Road, right into Durban Road, left into Bill Bezuidenhout, right into Frans Conradie, (drop off only at Woodbridge Shopping Centre and Tyger Waterfront area, right into Tyger Valley Mall and return along the same route. P56 Bellville - Vredekloof

From Bellville public transport interchange, Bellrail Road, left Modderdam Road, right Voortrekker Road, left into Old Paarl, left into Bill Bezuidenhout, right into Suikerbossie Road, left into Old Oak, right into Eversdal/Stellenryk, right into De Bron, right into Vredekloof, left into Boulevard Road, right into De Bron Road and return along the same route.

124 Bellville - Cape Town

From taxi rank in Suid Street Bellville, right into Charl Malan Street, left into Voortrekker Road, along Voortrekker Road through Parow, Goodwood, Maitland and Salt River, into Russel Street, right into Sir Lowry Road, right into Oswald Pirow Street to Top Deck Cape Town railway station Cape Town and return along the same route. (drop-off only) J23 Bellville - East London

From Bellville Station Transport Interchange off Bellrail Road, left into Bellrail Road, right into Charl Malan Street, left into Voortrekker Road, right into Durban Road, (No pick up and drop offs) right onto N1 offramp onto the N1, via Paarl, Worcester, Laingsburg, Beaufort West, Aberdeen, Graaff Reinet, Cradock, Tarkastad, Queenstown, Cofimvaba, Tsomo, Ngqamakwe, Centane, Willowvale, Idutywa, Elliotdale, Mqanduli to Umtata and return along the same route.

F43 Bellville - Atlantis

From taxi rank at Bellville railway station Bellville, into South Road, right into Durban Road, along Durban Road which becomes Willie van Schoor Road, along Willie van Schoor Road which becomes Durbanville Road, along Durbanville Road, at circle in Durbanville into Koeberg Road, into Adderley Street, into R304, along R304 to Atlantis, left into Reygersdal Road, right into Wesfleur circle, left into taxi rank at Wesfleur Atlantis and return along the same route. Q74 Bellville - Ceres From Bellville taxi rank Charl Malan road, Voortrekker Road, R300, N1, Klapmuts road to Wellington road, R303 past Hermon, Tulbagh, Wolsely to Ceres and return along the same route. Drop off only. R94 Bellville - Robertson

From Bellville station transport interchange off Bellrail Road, left into Bellrail Road, right into Charl Malan Street, left into Voortrekker Road, right into Durban Road (no pick up & drop offs) right onto N1 off-ramp onto the N1 via Hoog street, left into Hoog Street via Worcester via R60 right into Robertson taxi rank and return along the same route. K91 Bellville - George

From Bellville interchange, right into Voortrekker Road, R300, N2, Somerset West, Grabouw, Caledon, Heidelberg, Mossel Bay to George taxi rank and return along the same route.

M42 Bellville - East London

From Bellville via Paarl, Worcester, Touwsriver, Laingsburg, Leeu Gamka, Beaufort West, Aberdeen, Pearston, Somerset East, Cookhouse, Adelaide, Fort Beaufort, Alice, Middeldrift, Keiskammahoek, King William's Town, Bisho to East London and return along the same route.

J23 Bellville - East London

From Bellville taxi rank into Charl Malan, right Voortrekker Road, right R300, left N2, proceed on N2 past Somerset West, Grabouw, Caledon, Riviersonderend, Riversdal, Mossel Bay, George, Knysna, Plettenberg Bay, Humansdorp, Port Elizabeth, Grahamstown into R72, along R72 to taxi rank in East London and return along the same route.

G30 Bellville - Umtata

From taxi rank at Bellville, in Charl Malan Street, right into Voortrekker Street, left into R300, right in N1, along N1 to Beaufort West, right in R61, along R61 to Aberdeen, left in R57 to Graaff-Reinet, right in R62, in R61 to taxi rank in Umtata and back on the same route. T7 Bellville - Sterkspruit

From Bellville Station Transport Interchange off Bellrail Road, left into Bellrail Road, right into Charl Malan Street, left into Voortrekker Road, right into Durban Road, (No pick up and drop offs) right onto N1 off-ramp onto the N1, via Paarl, Worcester, Laingsburg, Beaufort West, Three Sisters, Richmond, Hanover, Venterstad, Burgersdorp, Aliwal North to Sterkspruit and return along the same route. T11 Bellville - Matatiele

From Bellville Station Transport Interchange off Bellrail Road, left into Bellrail Road, right into Charl Malan Street, left into Voortrekker Road, right into Durban Road, (No pick up and drop offs) right onto N1 off-ramp onto the N1, via Paarl, Worcester, Laingsburg, Beaufort West, Three Sisters, Richmond, Hanover, Middelburg, Steynsburg, Molteno, Dordrecht, Elliot, Ugie, Maclear, Mount Fletcher to Matatiele and return along the same route. T12 Bellville - Cala

From Bellville Station Transport Interchange off Bellrail Road, left into Bellrail Road, right into Charl Malan Street, left into Voortrekker Road,

right into Durban Road, (No pick up and drop offs) right onto N1 off-ramp onto the N1, via Paarl, Worcester, Laingsburg, Beaufort West, Aberdeen, Graaf Reinet, Cradock, Tarkastad, Queenstown, Lady Frere to Cala and return along the same route.

T13 Bellville - Willowvale

From Bellville Station Transport Interchange off Bellrail Road, left into Bellrail Road, right into Charl Malan Street, left into Voortrekker Road, right into Durban Road, (No pick up and drop offs) right onto N1 off-ramp onto the N1, via Paarl, Worcester, Laingsburg, Beaufort West, Aberdeen, Graaf Reinet, Cradock, Tarkastad, Queenstown, Cofimvaba, Tsomo, Ngqamakwe, Centane to Willowvale and return along the same route. T3 Bellville - Matatiele

From Bellville Station Transport Interchange off Bellrail Road, left into Bellrail Road, right into Charl Malan Street, left into Voortrekker Road, right into Durban Road, (No pick up and drop offs) right onto N1 off-ramp onto the N1 via Paarl, Worcester, Laingsburg, Beaufort West, Aberdeen, Graaff Reinet, Middelburg, Steynsburg, Molteno, Dordrecht, Indwe, Elliot, Ugie, Maclear, Mount Fletcher to Matatiele and return along the same route.

T4 Bellville - Matatiele

From Bellville Station Transport Interchange off Bellrail Road, left into Bellrail Road, right into Charl Malan Street, left into Voortrekker Road, right into Durban Road, (No pick up and drop offs) right onto N1 off-ramp onto the N1, via Paarl, Worcester, Laingsburg, Beaufort West, Aberdeen, Graaff Reinet, Cradock, Tarkastad, Queenstown, Lady Frere, Cala, Elliot, Ugie, Maclear, Mount Fletcher to Matatiele and return along the same route.

T5 Bellville - Umtata

From Bellville Station Transport Interchange off Bellrail Road, left into Bellrail Road, right into Charl Malan Street, left into Voortrekker Road, right into Durban Road, (No pick up and drop offs) right onto N1 offramp onto the N1, via Paarl, Worcester, Laingsburg, Beaufort West, Aberdeen, Graaff Reinet, Middelburg, Steynsburg, Cradock, Sada, Queenstown, Lady Frere, Cofimvaba, Tsomo, Engcobo, Dordrecht, Indwe, Ugie, Maclear, Tsolo, Qumbu, Mount Frere, Mount Fletcher, Matatiele, Kokstad, Pearston, Adelaide, Fort Beaufort, Alice, Peddie, King Williamstown, East London, Butterworth, Centane, Idutywa, Willowvale to Umtata and return along the same route. T6 Bellville - King Williams Town

From Bellville Station Transport Interchange off Bellrail Road, left into Bellrail Road, right into Charl Malan Street, left into Voortrekker Road, right into Durban Road, (No pick up and drop offs) right onto N1 off-ramp onto the N1, via Paarl, Worcester, Laingsburg, Beaufort West, Aberdeen, Graaff Reinet, Cradock, Tarkastad, Queenstown, Cathacart, Stutterheim to King Williams Town and return along the same route. K90 Bellville - King William's Town

From Bellville - Interchange into Charl Malan (Rt) Voortrekker Road (Lt) R300 - (Rt) N1 proceed over N1 past Paarl, Worcester, De Doorns, Touwsriver, Laingsburg, Beaufort West, (Rt) into R61 past Aberdeen, Graaff Reinet, proceed past Bedford, Adelaide, Fort Beaufort, proceed over R63 turn - (Lt) High Street to Alice taxi rank. (Lt) R63 to Keiskammahoek taxi rank Opposite Post Office, Proceed with R352 to

Tandala - (Lt) N2. Proceed along N2 (Rt) to Wellington Street to King William's Town taxi rank and return along the same route. T8 Bellville - Lady Frere _____ From Bellville Station Transport Interchange off Bellrail Road, left into Bellrail Road, right into Charl Malan Street, left into Voortrekker Road, right into Durban Road, (No pick up and drop offs) right onto N1 off-ramp onto the N1, via Paarl, Worcester, Laingsburg, Beaufort West, Aberdeen, Graaff Reinet, Cradock, Tarkastad, Queenstown to Lady Frere and return along the same route. T10 Bellville - Idutywa From Bellville Station Transport Interchange off Bellrail Road, left into Bellrail Road, right into Charl Malan Street, left into Voortrekker Road, right into Durban Road, (No pick up and drop offs) right onto N1 off-ramp onto the N1, via Paarl, Worcester, Laingsburg, Beaufort West, Aberdeen, Graaff Reinet, Cradock, Tarkastad, Queenstown, Cofimvaba, Tsomo, Ngqamakwe, Butterworth to Idutywa and return along the same route. R93 Bellville - Malmesbury From Bellville taxi rank, Charl Malan Street, left Voortrekker road, left Vanguard drive, right to Langa taxi rank and return along the same route. R94 Bellville - Robertson

From Bellville station transport interchange off Bellrail Road, left into Bellrail Road, right into Charl Malan Street, left into Voortrekker Road, right into Durban Road (no pick up & drop offs) right onto N1 off-ramp onto the N1 via Hoog street, left into Hoog Street via Worcester via R60 right into Robertson taxi rank and return along the same route. U58 Bellville - Villiersdorp

From Bellville Station Transport, right into Bellrail Road, left into Robert Sobukwe Road, right into Voortrekker Road which becomes Strand Road, which becomes Van Riebeeck Road (R102) left onto the N2 proceed straight along the N2 to Grabouw to Villiersdorp and return along the same route.

P51 Bellville - Langa

From Bellville taxi rank, Charl Malan Street, left Voortrekker Road, left Vanguard Drive, right to Langa taxi rank and return along the same route. U64 Bellville - Durban

From Bellville Station Transport, left into Bellrail Road, right Charl Malan, left into Voortrekker Road, right into Durban Road, right onto N1 Off - Ramp onto N1 proceed straight along the N1 to Paarl, Worcester, Laingsburg, Beaufort West, Richmond, Hanover, Middelburg, Steynsburg, Molteno, Dodrecht, Indwe, Elliot, Ugie, Maclear, Mount Fletcher, Matatiele, Kokstad to Durban and return along the same route. U63 Bellville - Polokwane

From Bellville Station Transport, left into Bellrail Road, right Charl Malan, left into Voortrekker Road, right into Durban Road, right onto N1 Off - Ramp onto N1 proceed straight along the N1 to Paarl, Worcester, Laingsburg, Beaufort West, Three Sisters, Richmond, Hanover, Colesburg, Bloemfontein, Kroonstad, Johannesburg, Pretoria to Polokwane and return along the same route. U61 Bellville - Bonnievale ------From Bellville Station Transport, left into Bellrail Road, right Charl Malan, left into Voortrekker Road, right into Durban Road, right onto N1 Off - Ramp onto N1 proceed straight along the N1 to Paarl, Worcester, Robertson past Ashton turn right to Bonnievale and return along the same route. Bellville - Moorreesburg _____ From Bellville taxi rank join Durban road, pass Durbanville to N7, Malmesbury to Moorreesburg and return Bellville - East London _____ From Bellville Interchange into Charl Malan street into Voortrekker road , left into R300, into the N1 pass Paarl, Worcester, Laingsburg, Beaufort West to Graaf Reinette, right to Port Elizabeth though Jansenville, Somerset East, Adelaide Fort Beaufort, Madala , Alice, King wiliams Town to East London and return along the same route Bellville - Vredendal _____ From Bellville taxi rank join Durban road, pass Durbanville to N7, Malmesbury, Moorreesburg, Piketberg, Citrusdal, Clanwilliam, Klawer to Vredendal and return along the same route. OP.8313809. (2) NGCANGO SIPHIWO S ID No 6206125285087. (3) District: BELLVILLE. Postal address: 4085 SAKHWATSHA STREET, LOWER CROSS ROADS, PHILLIPHI, 7785 C/O MR P MLOTYWA P O BOX 12, MAIN ROAD, MFULENI, 7100. (4) Additional Authority, Permit No. 1785425/3 from NGCANGO SIPHIWO S (13 x passengers, district: BELLVILLE). (5) 1 x 13 passengers. (6) The conveyance of taxi passengers. (7) Authority: Permit No. 1785425/3 1 - BELLVILLE - DURBANVILLE ------4 - BELLVILLE - MOWBRAY _____ H57 Bellville - Worcester _____ K57 BELLVILLE - LOWER CROSS ROADS 2 BELLVILLE - NYANGA _____ H56 BELLVILLE - HERMANUS _____ F77 BELLVILLE - MITCHELLS PLAIN _____ Additional Authority _____ 40 Bellville - Wallacedene _____ From taxi rank at Bellville railway station, right into Charl Malan Street, right into Voortrekker Road, left into Old Paarl Road past Brackenfell, Northpine, Scottsdene to Wallacedene turn-off to taxi rank Wallacedene and return along the same route. 405 Bellville - Bloekombos ------From Bellville taxi rank Bellville, into Charl Malan Street, right into

Voortrekker Road, left into Old Paarl Road, right into Botfontein Road,

left into Boesak Street, right into First Gate at Wallacedene, into Second Gate at Bloekombos and return along the same route. 601 Bellville - Welgemoed

From taxi rank at Bellville, into Station Road, right into Durban Road, left into AJ West Road, left into Market Street, right into Landros Street, left into Voortrekker Road, right into Lincoln Avenue, left into Frans Conradie Drive, right into Mike Pienaar Drive, left at Karl Bremer to drop-off and pick-up, left into Mike Pienaar, into Jip de Jager Drive, right into Van Riebeeckhof Road to Welgedacht, Welgemoed to drop-off and pick-up only and return along the same route. K92 Bellville - Stellenbosch

From taxi rank in Bellville, into Charl Malan Street, right into Voortrekker Road, right into R300, along R300, left into AZ Berman Road, right into Imperial Road, right into First Avenue to Mitchells Plain taxi rank Mitchells Plain and return along the same route. Q56 Bellville - Lower Cross Roads

From Bellville interchange Modderdam Road left Stellenbosch Road right to M171 to Symphony Way turn left Nondlwana Road Ntloyiya Road right Qaqnzi Street left to Lower Cross Roads taxi rank. P72 Bellville - Somara Machel

From Bellville interchange right into Bellrail Road, Modderdam Road, left into Borchards Quarry, right Miller N5, right into Ny 6, left into Ny 108, left into Ny 1, right Lansdowne left in Duinefontein Ext, left into Vanguard Drive, left into Oliver tambo drive to rank and return along the same route.

P54 Bellville - Cape Gate Mall

From Bellville public transport interchange, right into Charl Malan left Voortrekker right into Durban Road, right into N1, left into Okavango Road, right into Cape Gate Centre and return along the same route. P55 Bellville - Tyger Valley Mall via Tyger Waterfront

From Bellville public transport interchange, left into Bellrail Road, right into Charl Malan, left Voortrekker Road, right into Durban Road, left into Bill Bezuidenhout, right into Frans Conradie, (drop off only at Woodbridge Shopping Centre and Tyger Waterfront area, right into Tyger Valley Mall and return along the same route.

P56 Bellville - Vredekloof

From Bellville public transport interchange, Bellrail Road, left Modderdam Road, right Voortrekker Road, left into Old Paarl, left into Bill Bezuidenhout, right into Suikerbossie Road, left into Old Oak, right into Eversdal/Stellenryk, right into De Bron, right into Vredekloof, left into Boulevard Road, right into De Bron Road and return along the same route.

124 Bellville - Cape Town

From taxi rank in Suid Street Bellville, right into Charl Malan Street, left into Voortrekker Road, along Voortrekker Road through Parow, Goodwood, Maitland and Salt River, into Russel Street, right into Sir Lowry Road, right into Oswald Pirow Street to Top Deck Cape Town railway station Cape Town and return along the same route. (drop-off only) J33 Bellville - Century City Via N1

From Bellville taxi rank into South Street, right into Durban Road, left onto N1 Freeway, left into Sable Road, right into Ratanga Road and right into Century City taxi rank and return along the same route. F43 Bellville - Atlantis From taxi rank at Bellville railway station Bellville, into South Road, right into Durban Road, along Durban Road which becomes Willie van Schoor Road, along Willie van Schoor Road which becomes Durbanville Road, along Durbanville Road, at circle in Durbanville into Koeberg Road, into Adderley Street, into R304, along R304 to Atlantis, left into Reygersdal Road, right into Wesfleur circle, left into taxi rank at Wesfleur Atlantis and return along the same route. Q74 Bellville - Ceres ------From Bellville taxi rank Charl Malan road, Voortrekker Road, R300, N1, Klapmuts road to Wellington road, R303 past Hermon, Tulbagh, Wolsely to Ceres and return along the same route. Drop off only. N73 Bellville - Du Noon _____ From Bellville taxi rank into Charl Malan left into Voortrekker right into Durban Road into Frans Conradie into McIntyre, into Plattekloof Road into Potsdam into Du Noon taxi rank and return along the same route. R94 Bellville - Robertson _____ From Bellville station transport interchange off Bellrail Road, left into Bellrail Road, right into Charl Malan Street, left into Voortrekker Road, right into Durban Road (no pick up & drop offs) right onto N1 off-ramp onto the N1 via Hoog street, left into Hoog Street via Worcester via R60 right into Robertson taxi rank and return along the same route. H57 Bellville - Worcester From taxi rank at Bellville left into Charl Malan Street right into Voortrekker Street left into R300 Kuilsriver National Road right N1 pass Paarl till first robot till Worcester turn right into Brandweg Road along Rabie Avenue left into Tulbach Street till taxi rank at the corner of Baring and Tulbach Street at Worcester and return along the same route. K91 Bellville - George ------From Bellville interchange, right into Voortrekker Road, R300, N2, Somerset West, Grabouw, Caledon, Heidelberg, Mossel Bay to George taxi rank and return along the same route. M42 Bellville - East London ------From Bellville via Paarl, Worcester, Touwsriver, Laingsburg, Leeu Gamka, Beaufort West, Aberdeen, Pearston, Somerset East, Cookhouse, Adelaide, Fort Beaufort, Alice, Middeldrift, Keiskammahoek, King William's Town, Bisho to East London and return along the same route. J23 Bellville - East London _____ From Bellville taxi rank into Charl Malan, right Voortrekker Road, right R300, left N2, proceed on N2 past Somerset West, Grabouw, Caledon, Riviersonderend, Riversdal, Mossel Bay, George, Knysna, Plettenberg Bay, Humansdorp, Port Elizabeth, Grahamstown into R72, along R72 to taxi rank in East London and return along the same route. G30 Bellville - Umtata _____ From taxi rank at Bellville, in Charl Malan Street, right into Voortrekker Street, left into R300, right in N1, along N1 to Beaufort

West, right in R61, along R61 to Aberdeen, left in R57 to Graaff-Reinet, right in R62, in R61 to taxi rank in Umtata and back on the same route. T7 Bellville - Sterkspruit

From Bellville Station Transport Interchange off Bellrail Road, left into Bellrail Road, right into Charl Malan Street, left into Voortrekker Road, right into Durban Road, (No pick up and drop offs) right onto N1 off-ramp onto the N1, via Paarl, Worcester, Laingsburg, Beaufort West, Three Sisters, Richmond, Hanover, Venterstad, Burgersdorp, Aliwal North to Sterkspruit and return along the same route.

```
T11 Bellville - Matatiele
```

From Bellville Station Transport Interchange off Bellrail Road, left into Bellrail Road, right into Charl Malan Street, left into Voortrekker Road, right into Durban Road, (No pick up and drop offs) right onto N1 off-ramp onto the N1, via Paarl, Worcester, Laingsburg, Beaufort West, Three Sisters, Richmond, Hanover, Middelburg, Steynsburg, Molteno, Dordrecht, Elliot, Ugie, Maclear, Mount Fletcher to Matatiele and return along the same route.

T12 Bellville - Cala

From Bellville Station Transport Interchange off Bellrail Road, left into Bellrail Road, right into Charl Malan Street, left into Voortrekker Road, right into Durban Road, (No pick up and drop offs) right onto N1 off-ramp onto the N1, via Paarl, Worcester, Laingsburg, Beaufort West, Aberdeen, Graaf Reinet, Cradock, Tarkastad, Queenstown, Lady Frere to Cala and return along the same route. T13 Bellville - Willowvale

From Bellville Station Transport Interchange off Bellrail Road, left into Bellrail Road, right into Charl Malan Street, left into Voortrekker Road, right into Durban Road, (No pick up and drop offs) right onto N1 off-ramp onto the N1, via Paarl, Worcester, Laingsburg, Beaufort West, Aberdeen, Graaf Reinet, Cradock, Tarkastad, Queenstown, Cofimvaba, Tsomo, Ngqamakwe, Centane to Willowvale and return along the same route. T3 Bellville - Matatiele

From Bellville Station Transport Interchange off Bellrail Road, left into Bellrail Road, right into Charl Malan Street, left into Voortrekker Road, right into Durban Road, (No pick up and drop offs) right onto N1 off-ramp onto the N1 via Paarl, Worcester, Laingsburg, Beaufort West, Aberdeen, Graaff Reinet, Middelburg, Steynsburg, Molteno, Dordrecht, Indwe, Elliot, Ugie, Maclear, Mount Fletcher to Matatiele and return along the same route.

T4 Bellville - Matatiele

From Bellville Station Transport Interchange off Bellrail Road, left into Bellrail Road, right into Charl Malan Street, left into Voortrekker Road, right into Durban Road, (No pick up and drop offs) right onto N1 off-ramp onto the N1, via Paarl, Worcester, Laingsburg, Beaufort West, Aberdeen, Graaff Reinet, Cradock, Tarkastad, Queenstown, Lady Frere, Cala, Elliot, Ugie, Maclear, Mount Fletcher to Matatiele and return along the same route.

T5 Bellville - Umtata

From Bellville Station Transport Interchange off Bellrail Road, left into Bellrail Road, right into Charl Malan Street, left into Voortrekker Road,

right into Durban Road, (No pick up and drop offs) right onto N1 offramp onto the N1, via Paarl, Worcester, Laingsburg, Beaufort West, Aberdeen, Graaff Reinet, Middelburg, Steynsburg, Cradock, Sada, Queenstown, Lady Frere, Cofimvaba, Tsomo, Engcobo, Dordrecht, Indwe, Ugie, Maclear, Tsolo, Qumbu, Mount Frere, Mount Fletcher, Matatiele, Kokstad, Pearston, Adelaide, Fort Beaufort, Alice, Peddie, King Williamstown, East London, Butterworth, Centane, Idutywa, Willowvale to Umtata and return along the same route. T6 Bellville - King Williams Town

From Bellville Station Transport Interchange off Bellrail Road, left into Bellrail Road, right into Charl Malan Street, left into Voortrekker Road, right into Durban Road, (No pick up and drop offs) right onto N1 off-ramp onto the N1, via Paarl, Worcester, Laingsburg, Beaufort West, Aberdeen, Graaff Reinet, Cradock, Tarkastad, Queenstown, Cathacart, Stutterheim to King Williams Town and return along the same route. K90 Bellville - King William's Town

From Bellville - Interchange into Charl Malan (Rt) Voortrekker Road (Lt) R300 - (Rt) N1 proceed over N1 past Paarl, Worcester, De Doorns, Touwsriver, Laingsburg, Beaufort West, (Rt) into R61 past Aberdeen, Graaff Reinet, proceed past Bedford, Adelaide, Fort Beaufort, proceed over R63 turn - (Lt) High Street to Alice taxi rank. (Lt) R63 to Keiskammahoek taxi rank Opposite Post Office, Proceed with R352 to Tandala - (Lt) N2. Proceed along N2 (Rt) to Wellington Street to King William's Town taxi rank and return along the same route. T8 Bellville - Lady Frere

From Bellville Station Transport Interchange off Bellrail Road, left into Bellrail Road, right into Charl Malan Street, left into Voortrekker Road, right into Durban Road, (No pick up and drop offs) right onto N1 off-ramp onto the N1, via Paarl, Worcester, Laingsburg, Beaufort West, Aberdeen, Graaff Reinet, Cradock, Tarkastad, Queenstown to Lady Frere and return along the same route. T10 Bellville - Idutywa

From Bellville Station Transport Interchange off Bellrail Road, left into Bellrail Road, right into Charl Malan Street, left into Voortrekker Road, right into Durban Road, (No pick up and drop offs) right onto N1 off-ramp onto the N1, via Paarl, Worcester, Laingsburg, Beaufort West, Aberdeen, Graaff Reinet, Cradock, Tarkastad, Queenstown, Cofimvaba, Tsomo, Ngqamakwe, Butterworth to Idutywa and return along the same route. U61 Bellville - Bonnievale

From Bellville Station Transport, left into Bellrail Road, right Charl Malan, left into Voortrekker Road, right into Durban Road, right onto N1 Off - Ramp onto N1 proceed straight along the N1 to Paarl, Worcester, Robertson past Ashton turn right to Bonnievale and return along the same route.

U63 Bellville - Polokwane

From Bellville Station Transport, left into Bellrail Road, right Charl Malan, left into Voortrekker Road, right into Durban Road, right onto N1 Off - Ramp onto N1 proceed straight along the N1 to Paarl, Worcester, Laingsburg, Beaufort West, Three Sisters, Richmond, Hanover, Colesburg, Bloemfontein, Kroonstad, Johannesburg, Pretoria to Polokwane and return along the same route. U64 Bellville - Durban From Bellville Station Transport, left into Bellrail Road, right Charl

Malan, left into Voortrekker Road, right into Durban Road, right onto N1 Off - Ramp onto N1 proceed straight along the N1 to Paarl, Worcester, Laingsburg, Beaufort West, Richmond, Hanover, Middelburg, Steynsburg, Molteno, Dodrecht, Indwe, Elliot, Ugie, Maclear, Mount Fletcher, Matatiele, Kokstad to Durban and return along the same route. T16 Bellville - Port Elizabeth From Bellville Station Transport Interchange off Bellrail Road, left into Bellrail Road, right into Charl Malan Street, left into Voortrekker Road, right into Durban Road, (No pick up and drop offs) right onto N1 off-ramp onto the N1, via Paarl, Worcester, Ashton, Swellendam, Heidelberg, George, Knysna, Plettenberg Bay to Port Elizabeth and return along the same route. Bellville - Vredendal -----From Bellville taxi rank join Durban road, pass Durbanville to N7, Malmesbury, Moorreesburg, Piketberg, Citrusdal, Clanwilliam, Klawer to Vredendal and return along the same route. Bellville - East London _____ From Bellville Interchange into Charl Malan street into Voortrekker road , left into R300, into the N1 pass Paarl, Worcester, Laingsburg, Beaufort West to Graaf Reinette, right to Port Elizabeth though Jansenville, Somerset East, Adelaide Fort Beaufort, Madala , Alice, King wiliams Town to East London and return along the same route R93 Bellville - Malmesbury ------From Bellville taxi rank, Charl Malan Street, left Voortrekker road, left Vanguard drive, right to Langa taxi rank and return along the same route. R94 Bellville - Robertson From Bellville station transport interchange off Bellrail Road, left into Bellrail Road, right into Charl Malan Street, left into Voortrekker Road, right into Durban Road (no pick up & drop offs) right onto N1 off-ramp onto the N1 via Hoog street, left into Hoog Street via Worcester via R60 right into Robertson taxi rank and return along the same route. U58 Bellville - Villiersdorp _____ From Bellville Station Transport, right into Bellrail Road, left into Robert Sobukwe Road, right into Voortrekker Road which becomes Strand Road, which becomes Van Riebeeck Road (R102) left onto the N2 proceed straight along the N2 to Grabouw to Villiersdorp and return along the same route. P51 Bellville - Langa _____ From Bellville taxi rank, Charl Malan Street, left Voortrekker road, left Vanguard drive, right to Langa taxi rank and return along the same route. J23 Bellville - East London -----From Bellville Station Transport Interchange off Bellrail Road, left into Bellrail Road, right into Charl Malan Street, left into Voortrekker Road, right into Durban Road, (No pick up and drop offs) right onto N1 offramp onto the N1, via Paarl, Worcester, Laingsburg, Beaufort West, Aberdeen, Graaff Reinet, Cradock, Tarkastad, Queenstown, Cofimvaba, Tsomo, Ngqamakwe, Centane, Willowvale, Idutywa, Elliotdale, Mqanduli to Umtata and return along the same route.

T14 Bellville - Umtata

From Bellville Station Transport Interchange off Bellrail Road, left into Bellrail Road, right into Charl Malan Street, left into Voortrekker Road, right into Durban Road, (No pick up and drop offs) right onto N1 offramp onto the N1, via Paarl, Worcester, Laingsburg, Beaufort West, Aberdeen, Graaff Reinet, Cradock, Tarkastad, Queenstown, Cofimvaba, Tsomo, Ngqamakwe, Centane, Willowvale, Idutywa, Elliotdale, Mqanduli to Umtata and return along the same route.

OP.8313810. (2) NGCANGO SIPHIWO S ID No 6206125285087. (3) District: BELLVILLE. Postal address: 4085 SAKHWATSHA STREET, LOWER CROSS ROADS, PHILLIPHI, 7785 c/o MR P MLOTYWA P O BOX 12, MAIN ROAD, MFULENI, 7100. (4) Additional Authority, Permit No. 1620734/6 from NGCANGO SIPHIWO S (15 x passengers, district: BELLVILLE). (5) 1 x 15 passengers. (6) The conveyance of taxi passengers. (7) Authority:

Permit No. 1620734/6 1 - BELLVILLE - DURBANVILLE 4 - BELLVILLE - MOWBRAY

K57 BELLVILLE - LOWER CROSS ROADS

2 BELLVILLE - NYANGA

175 BELLVILLE - EVERSDAL

602 BELLVILLE - WELGEMOED

H56 BELLVILLE - HERMANUS

F77 BELLVILLE - MITCHELLS PLAIN

Additional Authority

40 Bellville - Wallacedene

From taxi rank at Bellville railway station, right into Charl Malan Street, right into Voortrekker Road, left into Old Paarl Road past Brackenfell, Northpine, Scottsdene to Wallacedene turn-off to taxi rank Wallacedene and return along the same route. 405 Bellville - Bloekombos

From Bellville taxi rank Bellville, into Charl Malan Street, right into Voortrekker Road, left into Old Paarl Road, right into Botfontein Road, left into Boesak Street, right into First Gate at Wallacedene, into Second Gate at Bloekombos and return along the same route. 601 Bellville - Welgemoed

From taxi rank at Bellville, into Station Road, right into Durban Road, left into AJ West Road, left into Market Street, right into Landros Street, left into Voortrekker Road, right into Lincoln Avenue, left into Frans Conradie Drive, right into Mike Pienaar Drive, left at Karl Bremer to drop-off and pick-up, left into Mike Pienaar, into Jip de Jager Drive, right into Van Riebeeckhof Road to Welgedacht, Welgemoed to drop-off and pick-up only and return along the same route. K92 Bellville - Stellenbosch

From taxi rank in Bellville, into Charl Malan Street, right into Voortrekker Road, right into R300, along R300, left into AZ Berman Road, right into Imperial Road, right into First Avenue to Mitchells Plain taxi rank Mitchells Plain and return along the same route. Q56 Bellville - Lower Cross Roads

From Bellville interchange Modderdam Road left Stellenbosch Road right to M171 to Symphony Way turn left Nondlwana Road Ntloyiya Road right Qaqnzi Street left to Lower Cross Roads taxi rank. P72 Bellville - Somara Machel

From Bellville interchange right into Bellrail Road, Modderdam Road, left into Borchards Quarry, right Miller N5, right into Ny 6, left into Ny 108, left into Ny 1, right Lansdowne left in Duinefontein Ext, left into Vanguard Drive, left into Oliver tambo drive to rank and return along the same route.

P54 Bellville - Cape Gate Mall

From Bellville public transport interchange, right into Charl Malan left Voortrekker right into Durban Road, right into N1, left into Okavango Road, right into Cape Gate Centre and return along the same route. P55 Bellville - Tyger Valley Mall via Tyger Waterfront

From Bellville public transport interchange, left into Bellrail Road, right into Charl Malan, left Voortrekker Road, right into Durban Road, left into Bill Bezuidenhout, right into Frans Conradie, (drop off only at Woodbridge Shopping Centre and Tyger Waterfront area, right into Tyger Valley Mall and return along the same route. P56 Bellville - Vredekloof

From Bellville public transport interchange, Bellrail Road, left Modderdam Road, right Voortrekker Road, left into Old Paarl, left into Bill Bezuidenhout, right into Suikerbossie Road, left into Old Oak, right into Eversdal/Stellenryk, right into De Bron, right into Vredekloof, left into Boulevard Road, right into De Bron Road and return along the same route.

124 Bellville - Cape Town

From taxi rank in Suid Street Bellville, right into Charl Malan Street, left into Voortrekker Road, along Voortrekker Road through Parow, Goodwood, Maitland and Salt River, into Russel Street, right into Sir Lowry Road, right into Oswald Pirow Street to Top Deck Cape Town railway station Cape Town and return along the same route. (drop-off only) J33 Bellville - Century City Via N1

From Bellville taxi rank into South Street, right into Durban Road, left onto N1 Freeway, left into Sable Road, right into Ratanga Road and right into Century City taxi rank and return along the same route. F43 Bellville - Atlantis

From taxi rank at Bellville railway station Bellville, into South Road, right into Durban Road, along Durban Road which becomes Willie van Schoor Road, along Willie van Schoor Road which becomes Durbanville Road, along Durbanville Road, at circle in Durbanville into Koeberg Road, into Adderley Street, into R304, along R304 to Atlantis, left into Reygersdal Road, right into Wesfleur circle, left into taxi rank at Wesfleur Atlantis and return along the same route. Q74 Bellville - Ceres

From Bellville taxi rank Charl Malan road, Voortrekker Road, R300, N1, Klapmuts road to Wellington road, R303 past Hermon, Tulbagh, Wolsely to Ceres and return along the same route. Drop off only. N73 Bellville - Du Noon _____ From Bellville taxi rank into Charl Malan left into Voortrekker right into Durban Road into Frans Conradie into McIntyre, into Plattekloof Road into Potsdam into Du Noon taxi rank and return along the same route. R94 Bellville - Robertson From Bellville station transport interchange off Bellrail Road, left into Bellrail Road, right into Charl Malan Street, left into Voortrekker Road, right into Durban Road (no pick up & drop offs) right onto N1 off-ramp onto the N1 via Hoog street, left into Hoog Street via Worcester via R60 right into Robertson taxi rank and return along the same route. H57 Bellville - Worcester _____ From taxi rank at Bellville left into Charl Malan Street right into Voortrekker Street left into R300 Kuilsriver National Road right N1 pass Paarl till first robot till Worcester turn right into Brandweg Road along Rabie Avenue left into Tulbach Street till taxi rank at the corner of Baring and Tulbach Street at Worcester and return along the same route. K91 Bellville - George _____ From Bellville interchange, right into Voortrekker Road, R300, N2, Somerset West, Grabouw, Caledon, Heidelberg, Mossel Bay to George taxi rank and return along the same route. M42 Bellville - East London _____ From Bellville via Paarl, Worcester, Touwsriver, Laingsburg, Leeu Gamka, Beaufort West, Aberdeen, Pearston, Somerset East, Cookhouse, Adelaide, Fort Beaufort, Alice, Middeldrift, Keiskammahoek, King William's Town, Bisho to East London and return along the same route. J23 Bellville - East London ------From Bellville taxi rank into Charl Malan, right Voortrekker Road, right R300, left N2, proceed on N2 past Somerset West, Grabouw, Caledon, Riviersonderend, Riversdal, Mossel Bay, George, Knysna, Plettenberg Bay, Humansdorp, Port Elizabeth, Grahamstown into R72, along R72 to taxi rank in East London and return along the same route. G30 Bellville - Umtata ------From taxi rank at Bellville, in Charl Malan Street, right into Voortrekker Street, left into R300, right in N1, along N1 to Beaufort West, right in R61, along R61 to Aberdeen, left in R57 to Graaff-Reinet, right in R62, in R61 to taxi rank in Umtata and back on the same route. T7 Bellville - Sterkspruit ------From Bellville Station Transport Interchange off Bellrail Road, left into Bellrail Road, right into Charl Malan Street, left into Voortrekker Road, right into Durban Road, (No pick up and drop offs) right onto N1 off-ramp onto the N1, via Paarl, Worcester, Laingsburg, Beaufort West, Three Sisters, Richmond, Hanover, Venterstad, Burgersdorp, Aliwal North to Sterkspruit and return along the same route. T11 Bellville - Matatiele From Bellville Station Transport Interchange off Bellrail Road, left into Bellrail Road, right into Charl Malan Street, left into Voortrekker Road, right into Durban Road, (No pick up and drop offs) right onto N1 off-ramp onto the N1, via Paarl, Worcester, Laingsburg, Beaufort West, Three Sisters, Richmond, Hanover, Middelburg, Steynsburg, Molteno, Dordrecht, Elliot, Ugie, Maclear, Mount Fletcher to Matatiele and return along the same route.

T12 Bellville - Cala

From Bellville Station Transport Interchange off Bellrail Road, left into Bellrail Road, right into Charl Malan Street, left into Voortrekker Road, right into Durban Road, (No pick up and drop offs) right onto N1 off-ramp onto the N1, via Paarl, Worcester, Laingsburg, Beaufort West, Aberdeen, Graaf Reinet, Cradock, Tarkastad, Queenstown, Lady Frere to Cala and return along the same route.

T13 Bellville - Willowvale

From Bellville Station Transport Interchange off Bellrail Road, left into Bellrail Road, right into Charl Malan Street, left into Voortrekker Road, right into Durban Road, (No pick up and drop offs) right onto N1 off-ramp onto the N1, via Paarl, Worcester, Laingsburg, Beaufort West, Aberdeen, Graaf Reinet, Cradock, Tarkastad, Queenstown, Cofimvaba, Tsomo, Ngqamakwe, Centane to Willowvale and return along the same route.

T3 Bellville - Matatiele

From Bellville Station Transport Interchange off Bellrail Road, left into Bellrail Road, right into Charl Malan Street, left into Voortrekker Road, right into Durban Road, (No pick up and drop offs) right onto N1 off-ramp onto the N1 via Paarl, Worcester, Laingsburg, Beaufort West, Aberdeen, Graaff Reinet, Middelburg, Steynsburg, Molteno, Dordrecht, Indwe, Elliot, Ugie, Maclear, Mount Fletcher to Matatiele and return along the same route.

T4 Bellville - Matatiele

From Bellville Station Transport Interchange off Bellrail Road, left into Bellrail Road, right into Charl Malan Street, left into Voortrekker Road, right into Durban Road, (No pick up and drop offs) right onto N1 off-ramp onto the N1, via Paarl, Worcester, Laingsburg, Beaufort West, Aberdeen, Graaff Reinet, Cradock, Tarkastad, Queenstown, Lady Frere, Cala, Elliot, Ugie, Maclear, Mount Fletcher to Matatiele and return along the same route.

T5 Bellville - Umtata

From Bellville Station Transport Interchange off Bellrail Road, left into Bellrail Road, right into Charl Malan Street, left into Voortrekker Road, right into Durban Road, (No pick up and drop offs) right onto N1 offramp onto the N1, via Paarl, Worcester, Laingsburg, Beaufort West, Aberdeen, Graaff Reinet, Middelburg, Steynsburg, Cradock, Sada, Queenstown, Lady Frere, Cofimvaba, Tsomo, Engcobo, Dordrecht, Indwe, Ugie, Maclear, Tsolo, Qumbu, Mount Frere, Mount Fletcher, Matatiele, Kokstad, Pearston, Adelaide, Fort Beaufort, Alice, Peddie, King Williamstown, East London, Butterworth, Centane, Idutywa, Willowvale to Umtata and return along the same route. T6 Bellville - King Williams Town

From Bellville Station Transport Interchange off Bellrail Road, left into Bellrail Road, right into Charl Malan Street, left into Voortrekker Road, right into Durban Road, (No pick up and drop offs) right onto N1 off-ramp onto the N1, via Paarl, Worcester, Laingsburg, Beaufort West, Aberdeen, Graaff Reinet, Cradock, Tarkastad, Queenstown, Cathacart, Stutterheim to King Williams Town and return along the same route. K90 Bellville - King William's Town

From Bellville - Interchange into Charl Malan (Rt) Voortrekker Road (Lt) R300 - (Rt) N1 proceed over N1 past Paarl, Worcester, De Doorns, Touwsriver, Laingsburg, Beaufort West, (Rt) into R61 past Aberdeen, Graaff Reinet, proceed past Bedford, Adelaide, Fort Beaufort, proceed over R63 turn - (Lt) High Street to Alice taxi rank. (Lt) R63 to Keiskammahoek taxi rank Opposite Post Office, Proceed with R352 to Tandala - (Lt) N2. Proceed along N2 (Rt) to Wellington Street to King William's Town taxi rank and return along the same route. T8 Bellville - Lady Frere

From Bellville Station Transport Interchange off Bellrail Road, left into Bellrail Road, right into Charl Malan Street, left into Voortrekker Road, right into Durban Road, (No pick up and drop offs) right onto N1 off-ramp onto the N1, via Paarl, Worcester, Laingsburg, Beaufort West, Aberdeen, Graaff Reinet, Cradock, Tarkastad, Queenstown to Lady Frere and return along the same route. T10 Bellville - Idutywa

From Bellville Station Transport Interchange off Bellrail Road, left into Bellrail Road, right into Charl Malan Street, left into Voortrekker Road, right into Durban Road, (No pick up and drop offs) right onto N1 off-ramp onto the N1, via Paarl, Worcester, Laingsburg, Beaufort West, Aberdeen, Graaff Reinet, Cradock, Tarkastad, Queenstown, Cofimvaba, Tsomo, Ngqamakwe, Butterworth to Idutywa and return along the same route. U61 Bellville - Bonnievale

From Bellville Station Transport, left into Bellrail Road, right Charl Malan, left into Voortrekker Road, right into Durban Road, right onto N1 Off - Ramp onto N1 proceed straight along the N1 to Paarl, Worcester, Robertson past Ashton turn right to Bonnievale and return along the same route.

U63 Bellville - Polokwane

From Bellville Station Transport, left into Bellrail Road, right Charl Malan, left into Voortrekker Road, right into Durban Road, right onto N1 Off - Ramp onto N1 proceed straight along the N1 to Paarl, Worcester, Laingsburg, Beaufort West, Three Sisters, Richmond, Hanover, Colesburg, Bloemfontein, Kroonstad, Johannesburg, Pretoria to Polokwane and return along the same route.

U64 Bellville - Durban

From Bellville Station Transport, left into Bellrail Road, right Charl Malan, left into Voortrekker Road, right into Durban Road, right onto N1 Off - Ramp onto N1 proceed straight along the N1 to Paarl, Worcester, Laingsburg, Beaufort West, Richmond, Hanover, Middelburg, Steynsburg, Molteno, Dodrecht, Indwe, Elliot, Ugie, Maclear, Mount Fletcher, Matatiele, Kokstad to Durban and return along the same route. T16 Bellville - Port Elizabeth

From Bellville Station Transport Interchange off Bellrail Road, left into Bellrail Road, right into Charl Malan Street, left into Voortrekker Road, right into Durban Road, (No pick up and drop offs) right onto N1 off-ramp onto the N1, via Paarl, Worcester, Ashton, Swellendam, Heidelberg, George, Knysna, Plettenberg Bay to Port Elizabeth and return along the same route. Bellville - Vredendal

From Bellville taxi rank join Durban road, pass Durbanville to N7, Malmesbury, Moorreesburg, Piketberg, Citrusdal, Clanwilliam, Klawer to Vredendal and return along the same route. Bellville - East London

From Bellville Interchange into Charl Malan street into Voortrekker road , left into R300, into the N1 pass Paarl, Worcester, Laingsburg, Beaufort West to Graaf Reinette, right to Port Elizabeth though Jansenville, Somerset East, Adelaide Fort Beaufort, Madala , Alice, King wiliams Town to East London and return along the same route R93 Bellville - Malmesbury

From Bellville taxi rank, Charl Malan Street, left Voortrekker road, left Vanguard drive, right to Langa taxi rank and return along the same route. R94 Bellville - Robertson

From Bellville station transport interchange off Bellrail Road, left into Bellrail Road, right into Charl Malan Street, left into Voortrekker Road, right into Durban Road (no pick up & drop offs) right onto N1 off-ramp onto the N1 via Hoog street, left into Hoog Street via Worcester via R60 right into Robertson taxi rank and return along the same route. U58 Bellville - Villiersdorp

From Bellville Station Transport, right into Bellrail Road, left into Robert Sobukwe Road, right into Voortrekker Road which becomes Strand Road, which becomes Van Riebeeck Road (R102) left onto the N2 proceed straight along the N2 to Grabouw to Villiersdorp and return along the same route.

P51 Bellville - Langa

From Bellville taxi rank, Charl Malan Street, left Voortrekker road, left Vanguard drive, right to Langa taxi rank and return along the same route.

OP.8313813. (2) MBEMBA PHINDILE COLUMBUS PC ID No 6909165536083. (3) District: BELLVILLE. Postal address: 265 SPEAKER STREET, MILLER CAMP, NYANGA, 7750 c/o MR P MLOTYWA P O BOX 12, MAIN ROAD, MFULENI, 7100. (4) Additional Authority, Permit No. 1789194/1 from MBEMBA PHINDILE COLUMBUS PC (15 x passengers, district: BELLVILLE). (5) 1 x 15 passengers. (6) The conveyance of taxi passengers. (7) Authority:

```
Permit No. 1789194/1

1 Bellville - Durbanville

2 Bellville - Nyanga

4 Bellville - Mowbray

175 Bellville - Eversdal

F77 Bellville - Mitchells Plain

601 Bellville - Welgemoed

602 Bellville - Welgemoed
```

```
P56 Bellville - Vredekloof
_____
Additional Authority
------
Long Distance
_____
T11 Bellville - Matatiele
-------
From Bellville Station Transport Interchange off Bellrail Road, left into
Bellrail Road, right into Charl Malan Street, left into Voortrekker Road,
right into Durban Road, (No pick up and drop offs) right onto N1 off-ramp
onto the N1, via Paarl, Worcester, Laingsburg, Beaufort West, Three
Sisters, Richmond, Hanover, Middelburg, Steynsburg, Molteno, Dordrecht,
Elliot, Ugie, Maclear, Mount Fletcher to Matatiele and return along the
same route.
T12 Bellville - Cala
_____
From Bellville Station Transport Interchange off Bellrail Road, left into
Bellrail Road, right into Charl Malan Street, left into Voortrekker Road,
right into Durban Road, (No pick up and drop offs) right onto N1 off-ramp
onto the N1, via Paarl, Worcester, Laingsburg, Beaufort West, Aberdeen,
Graaf Reinet, Cradock, Tarkastad, Queenstown, Lady Frere to Cala and
return along the same route.
T13 Bellville - Willowvale
From Bellville Station Transport Interchange off Bellrail Road, left into
Bellrail Road, right into Charl Malan Street, left into Voortrekker Road,
right into Durban Road, (No pick up and drop offs) right onto N1 off-ramp
onto the N1, via Paarl, Worcester, Laingsburg, Beaufort West, Aberdeen,
Graaf Reinet, Cradock, Tarkastad, Queenstown, Cofimvaba, Tsomo,
Ngqamakwe, Centane to Willowvale and return along the same route.
T3 Bellville - Matatiele
From Bellville Station Transport Interchange off Bellrail Road, left into
Bellrail Road, right into Charl Malan Street, left into Voortrekker Road,
right into Durban Road, (No pick up and drop offs) right onto N1 off-ramp
onto the N1 via Paarl, Worcester, Laingsburg, Beaufort West, Aberdeen,
Graaff Reinet, Middelburg, Steynsburg, Molteno, Dordrecht, Indwe, Elliot,
Ugie, Maclear, Mount Fletcher to Matatiele and return along the same
route.
T4 Bellville - Matatiele
_____
From Bellville Station Transport Interchange off Bellrail Road, left into
Bellrail Road, right into Charl Malan Street, left into Voortrekker Road,
right into Durban Road, (No pick up and drop offs) right onto N1 off-ramp
onto the N1, via Paarl, Worcester, Laingsburg, Beaufort West, Aberdeen,
Graaff Reinet, Cradock, Tarkastad, Queenstown, Lady Frere, Cala, Elliot,
Ugie, Maclear, Mount Fletcher to Matatiele and return along the same
route.
T5 Bellville - Umtata
------
From Bellville Station Transport Interchange off Bellrail Road, left into
Bellrail Road, right into Charl Malan Street, left into Voortrekker Road,
right into Durban Road, ( No pick up and drop offs) right onto N1 off-
ramp onto the N1, via Paarl, Worcester, Laingsburg, Beaufort West,
Aberdeen, Graaff Reinet, Middelburg, Steynsburg, Cradock, Sada,
```

Queenstown, Lady Frere, Cofimvaba, Tsomo, Engcobo, Dordrecht, Indwe,

Ugie, Maclear, Tsolo, Qumbu, Mount Frere, Mount Fletcher, Matatiele, Kokstad, Pearston, Adelaide, Fort Beaufort, Alice, Peddie, King Williamstown, East London, Butterworth, Centane, Idutywa, Willowvale to Umtata and return along the same route. T6 Bellville - King Williams Town

From Bellville Station Transport Interchange off Bellrail Road, left into Bellrail Road, right into Charl Malan Street, left into Voortrekker Road, right into Durban Road, (No pick up and drop offs) right onto N1 off-ramp onto the N1, via Paarl, Worcester, Laingsburg, Beaufort West, Aberdeen, Graaff Reinet, Cradock, Tarkastad, Queenstown, Cathacart, Stutterheim to King Williams Town and return along the same route. K90 Bellville - King William's Town

From Bellville - Interchange into Charl Malan (Rt) Voortrekker Road (Lt) R300 - (Rt) N1 proceed over N1 past Paarl, Worcester, De Doorns, Touwsriver, Laingsburg, Beaufort West, (Rt) into R61 past Aberdeen, Graaff Reinet, proceed past Bedford, Adelaide, Fort Beaufort, proceed over R63 turn - (Lt) High Street to Alice taxi rank. (Lt) R63 to Keiskammahoek taxi rank Opposite Post Office, Proceed with R352 to Tandala - (Lt) N2. Proceed along N2 (Rt) to Wellington Street to King William's Town taxi rank and return along the same route. T8 Bellville - Lady Frere

From Bellville Station Transport Interchange off Bellrail Road, left into Bellrail Road, right into Charl Malan Street, left into Voortrekker Road, right into Durban Road, (No pick up and drop offs) right onto N1 off-ramp onto the N1, via Paarl, Worcester, Laingsburg, Beaufort West, Aberdeen, Graaff Reinet, Cradock, Tarkastad, Queenstown to Lady Frere and return along the same route. T10 Bellville - Idutywa

From Bellville Station Transport Interchange off Bellrail Road, left into Bellrail Road, right into Charl Malan Street, left into Voortrekker Road, right into Durban Road, (No pick up and drop offs) right onto N1 off-ramp onto the N1, via Paarl, Worcester, Laingsburg, Beaufort West, Aberdeen, Graaff Reinet, Cradock, Tarkastad, Queenstown, Cofimvaba, Tsomo, Ngqamakwe, Butterworth to Idutywa and return along the same route. Bellville - Vredendal

From Bellville taxi rank join Durban road, pass Durbanville to N7, Malmesbury, Moorreesburg, Piketberg, Citrusdal, Clanwilliam, Klawer to Vredendal and return along the same route. U61 Bellville - Bonnievale

From Bellville Station Transport, left into Bellrail Road, right Charl Malan, left into Voortrekker Road, right into Durban Road, right onto N1 Off - Ramp onto N1 proceed straight along the N1 to Paarl, Worcester, Robertson past Ashton turn right to Bonnievale and return along the same route.

U63 Bellville - Polokwane

From Bellville Station Transport, left into Bellrail Road, right Charl Malan, left into Voortrekker Road, right into Durban Road, right onto N1 Off - Ramp onto N1 proceed straight along the N1 to Paarl, Worcester, Laingsburg, Beaufort West, Three Sisters, Richmond, Hanover, Colesburg, Bloemfontein, Kroonstad, Johannesburg, Pretoria to Polokwane and return along the same route. U64 Bellville - Durban

_____ From Bellville Station Transport, left into Bellrail Road, right Charl Malan, left into Voortrekker Road, right into Durban Road, right onto N1 Off - Ramp onto N1 proceed straight along the N1 to Paarl, Worcester, Laingsburg, Beaufort West, Richmond, Hanover, Middelburg, Steynsburg, Molteno, Dodrecht, Indwe, Elliot, Ugie, Maclear, Mount Fletcher, Matatiele, Kokstad to Durban and return along the same route. T16 Bellville - Port Elizabeth ------From Bellville Station Transport Interchange off Bellrail Road, left into Bellrail Road, right into Charl Malan Street, left into Voortrekker Road, right into Durban Road, (No pick up and drop offs) right onto N1 off-ramp onto the N1, via Paarl, Worcester, Ashton, Swellendam, Heidelberg, George, Knysna, Plettenberg Bay to Port Elizabeth and return along the same route. M42 Bellville - East London _____ From Bellville via Paarl, Worcester, Touwsriver, Laingsburg, Leeu Gamka, Beaufort West, Aberdeen, Pearston, Somerset East, Cookhouse, Adelaide, Fort Beaufort, Alice, Middeldrift, Keiskammahoek, King William's Town, Bisho to East London and return along the same route. R93 Bellville - Malmesbury ------From Bellville taxi rank, Charl Malan Street, left Voortrekker Road, left Vanguard Drive, right to Langa taxi rank and return along the same route. R94 Bellville - Robertson _____ From Bellville station transport interchange off Bellrail Road, left into Bellrail Road, right into Charl Malan Street, left into Voortrekker Road, right into Durban Road (no pick up & drop offs) right onto N1 off-ramp onto the N1 via Hoog street, left into Hoog Street via Worcester via R60 right into Robertson taxi rank and return along the same route. U58 Bellville - Villiersdorp _____ From Bellville Station Transport, right into Bellrail Road, left into Robert Sobukwe Road, right into Voortrekker Road which becomes Strand Road, which becomes Van Riebeeck Road (R102) left onto the N2 proceed straight along the N2 to Grabouw to Villiersdorp and return along the same route. P51 Bellville - Langa _____ From Bellville taxi rank, Charl Malan Street, left Voortrekker road, left Vanguard drive, right to Langa taxi rank and return along the same route. OP.8313814. (2) MOLWANA MARTIN ZINGISILE MZ ID No 6906016042089. (3) District: BELLVILLE. Postal address: 157 SIKELELA STREET, KALKFONTEIN, KUILSRIVIER, 7580 c/o MR P MLOTYWA P O BOX 12, MAIN ROAD, MFULENI, 7100. (4) Additional Authority, Permit No. 1781550/5 from MOLWANA MARTIN ZINGISILE MZ (14 x passengers, district: BELLVILLE). (5) 1 x 14 passengers. (6) The conveyance of taxi passengers. (7) Authority: Permit No. 1781550/5 P54 Bellville - Cape Gate Mall ------175 Bellville - Eversdal _____ F77 Bellville - Mitchells Plain ------

```
H57 Bellville - Worcester
------
1 Bellville - Durbanville
_____
602 Bellville - Welgemoed
------
P55 Bellville - Tyger Valley Mall via Tyger Waterfront
_____
H56 Bellville - Hermanus
_____
G30 Bellville - Umtata
J23 Bellville - East London
-------
2 Bellville - Nyanga
_____
4 Bellville - Mowbray
------
40 Bellville - Wallacedene
_____
405 Bellville - Bloekombos
_____
A76 Tygervalley Shopping Centre Bellville - Bellville
_____
Additional Authority
_____
2 Bellville - Nyanga
 ------
From taxi rank at Bellville, right into Charl Malan Street, right into
Bellrail Road, right into Modderdam Road, left into Borchards Quarry
Road, right into Ny 108, left into Owen Road, left into Millers Road,
right into Zwelitsha Drive, right into Sithandathu Road to Nyanga taxi
rank and return along the same route.
4 Bellville - Mowbray
_____
From the taxi rank at Bellville, right into Charl Malan Street, right
into Bellrail Road, right into Modderdam Road which becomes Duinefontein
Road, right into Klipfontein Road, along Klipfontein Road which becomes
Durban Road to taxi rank at Mowbray railway station and return along the
same route.
405 Bellville - Bloekombos
_____
From Bellville taxi rank Bellville, into Charl Malan Street, right into
Voortrekker Road, left into Old Paarl Road, right into Botfontein Road,
left into Boesak Street, right into First Gate at Wallacedene, into
Second Gate at Bloekombos and return along the same route.
601 Bellville - Welgemoed
_____
From taxi rank at Bellville, into Station Road, right into Durban Road,
left into AJ West Road, left into Market Street, right into Landros
Street, left into Voortrekker Road, right into Lincoln Avenue, left into
Frans Conradie Drive, right into Mike Pienaar Drive, left at Karl Bremer
to drop-off and pick-up, left into Mike Pienaar, into Jip de Jager Drive,
right into Van Riebeeckhof Road to Welgedacht, Welgemoed to drop-off and
pick-up only and return along the same route.
K92 Bellville - Stellenbosch
```

From taxi rank in Bellville, into Charl Malan Street, right into

Voortrekker Road, right into R300, along R300, left into AZ Berman Road, right into Imperial Road, right into First Avenue to Mitchells Plain taxi rank Mitchells Plain and return along the same route. K57 Bellville - Lower Cross Roads

From taxi rank at Bellville right into Charl Malan Street right into Belrail Road right into Modderdam Road left into Borchards Quarry Road right into Ny108 left into Owen Road left into M5 Drive proceed to Phillipi Ngulube Road left Symphony Road proceed right Stock Road left Ngwebeba Road and return the same route.

Q56 Bellville - Lower Cross Roads

From Bellville interchange Modderdam Road left Stellenbosch Road right to M171 to Symphony Way turn left Nondlwana Road Ntloyiya Road right Qaqnzi Street left to Lower Cross Roads taxi rank. P72 Bellville - Somara Machel

From Bellville interchange right into Bellrail Road, Modderdam Road, left into Borchards Quarry, right Miller N5, right into Ny 6, left into Ny 108, left into Ny 1, right Lansdowne left in Duinefontein Ext, left into Vanguard Drive, left into Oliver tambo drive to rank and return along the same route.

P55 Bellville - Tyger Valley Mall via Tyger Waterfront

From Bellville public transport interchange, left into Bellrail Road, right into Charl Malan, left Voortrekker Road, right into Durban Road, left into Bill Bezuidenhout, right into Frans Conradie, (drop off only at Woodbridge Shopping Centre and Tyger Waterfront area, right into Tyger Valley Mall and return along the same route. P56 Bellville - Vredekloof

From Bellville public transport interchange, Bellrail Road, left Modderdam Road, right Voortrekker Road, left into Old Paarl, left into Bill Bezuidenhout, right into Suikerbossie Road, left into Old Oak, right into Eversdal/Stellenryk, right into De Bron, right into Vredekloof, left into Boulevard Road, right into De Bron Road and return along the same route.

124 Bellville - Cape Town

From taxi rank in Suid Street Bellville, right into Charl Malan Street, left into Voortrekker Road, along Voortrekker Road through Parow, Goodwood, Maitland and Salt River, into Russel Street, right into Sir Lowry Road, right into Oswald Pirow Street to Top Deck Cape Town railway station Cape Town and return along the same route. (drop-off only) J23 Bellville - East London

From Bellville Station Transport Interchange off Bellrail Road, left into Bellrail Road, right into Charl Malan Street, left into Voortrekker Road, right into Durban Road, (No pick up and drop offs) right onto N1 offramp onto the N1, via Paarl, Worcester, Laingsburg, Beaufort West, Aberdeen, Graaff Reinet, Cradock, Tarkastad, Queenstown, Cofimvaba, Tsomo, Ngqamakwe, Centane, Willowvale, Idutywa, Elliotdale, Mqanduli to Umtata and return along the same route.

F43 Bellville - Atlantis

From taxi rank at Bellville railway station Bellville, into South Road, right into Durban Road, along Durban Road which becomes Willie van Schoor Road, along Willie van Schoor Road which becomes Durbanville Road, along

Durbanville Road, at circle in Durbanville into Koeberg Road, into Adderley Street, into R304, along R304 to Atlantis, left into Reygersdal Road, right into Wesfleur circle, left into taxi rank at Wesfleur Atlantis and return along the same route. Q74 Bellville - Ceres ------From Bellville taxi rank Charl Malan road, Voortrekker Road, R300, N1, Klapmuts road to Wellington road, R303 past Hermon, Tulbagh, Wolsely to Ceres and return along the same route. Drop off only. R94 Bellville - Robertson _____ From Bellville station transport interchange off Bellrail Road, left into Bellrail Road, right into Charl Malan Street, left into Voortrekker Road, right into Durban Road (no pick up & drop offs) right onto N1 off-ramp onto the N1 via Hoog street, left into Hoog Street via Worcester via R60 right into Robertson taxi rank and return along the same route. K91 Bellville - George _____ From Bellville interchange, right into Voortrekker Road, R300, N2, Somerset West, Grabouw, Caledon, Heidelberg, Mossel Bay to George taxi rank and return along the same route. M42 Bellville - East London -----From Bellville via Paarl, Worcester, Touwsriver, Laingsburg, Leeu Gamka, Beaufort West, Aberdeen, Pearston, Somerset East, Cookhouse, Adelaide, Fort Beaufort, Alice, Middeldrift, Keiskammahoek, King William's Town, Bisho to East London and return along the same route. J23 Bellville - East London From Bellville taxi rank into Charl Malan, right Voortrekker Road, right R300, left N2, proceed on N2 past Somerset West, Grabouw, Caledon, Riviersonderend, Riversdal, Mossel Bay, George, Knysna, Plettenberg Bay, Humansdorp, Port Elizabeth, Grahamstown into R72, along R72 to taxi rank in East London and return along the same route. G30 Bellville - Umtata _____ From taxi rank at Bellville, in Charl Malan Street, right into Voortrekker Street, left into R300, right in N1, along N1 to Beaufort West, right in R61, along R61 to Aberdeen, left in R57 to Graaff-Reinet, right in R62, in R61 to taxi rank in Umtata and back on the same route. T7 Bellville - Sterkspruit _____ From Bellville Station Transport Interchange off Bellrail Road, left into Bellrail Road, right into Charl Malan Street, left into Voortrekker Road, right into Durban Road, (No pick up and drop offs) right onto N1 off-ramp onto the N1, via Paarl, Worcester, Laingsburg, Beaufort West, Three Sisters, Richmond, Hanover, Venterstad, Burgersdorp, Aliwal North to Sterkspruit and return along the same route. T11 Bellville - Matatiele From Bellville Station Transport Interchange off Bellrail Road, left into Bellrail Road, right into Charl Malan Street, left into Voortrekker Road, right into Durban Road, (No pick up and drop offs) right onto N1 off-ramp onto the N1, via Paarl, Worcester, Laingsburg, Beaufort West, Three Sisters, Richmond, Hanover, Middelburg, Steynsburg, Molteno, Dordrecht, Elliot, Ugie, Maclear, Mount Fletcher to Matatiele and return along the same route.

T12 Bellville - Cala

From Bellville Station Transport Interchange off Bellrail Road, left into Bellrail Road, right into Charl Malan Street, left into Voortrekker Road, right into Durban Road, (No pick up and drop offs) right onto N1 off-ramp onto the N1, via Paarl, Worcester, Laingsburg, Beaufort West, Aberdeen, Graaf Reinet, Cradock, Tarkastad, Queenstown, Lady Frere to Cala and return along the same route. T13 Bellville - Willowvale

From Bellville Station Transport Interchange off Bellrail Road, left into Bellrail Road, right into Charl Malan Street, left into Voortrekker Road, right into Durban Road, (No pick up and drop offs) right onto N1 off-ramp onto the N1, via Paarl, Worcester, Laingsburg, Beaufort West, Aberdeen, Graaf Reinet, Cradock, Tarkastad, Queenstown, Cofimvaba, Tsomo, Ngqamakwe, Centane to Willowvale and return along the same route. T3 Bellville - Matatiele

From Bellville Station Transport Interchange off Bellrail Road, left into Bellrail Road, right into Charl Malan Street, left into Voortrekker Road, right into Durban Road, (No pick up and drop offs) right onto N1 off-ramp onto the N1 via Paarl, Worcester, Laingsburg, Beaufort West, Aberdeen, Graaff Reinet, Middelburg, Steynsburg, Molteno, Dordrecht, Indwe, Elliot, Ugie, Maclear, Mount Fletcher to Matatiele and return along the same route.

T4 Bellville - Matatiele

From Bellville Station Transport Interchange off Bellrail Road, left into Bellrail Road, right into Charl Malan Street, left into Voortrekker Road, right into Durban Road, (No pick up and drop offs) right onto N1 off-ramp onto the N1, via Paarl, Worcester, Laingsburg, Beaufort West, Aberdeen, Graaff Reinet, Cradock, Tarkastad, Queenstown, Lady Frere, Cala, Elliot, Ugie, Maclear, Mount Fletcher to Matatiele and return along the same route.

T5 Bellville - Umtata

From Bellville Station Transport Interchange off Bellrail Road, left into Bellrail Road, right into Charl Malan Street, left into Voortrekker Road, right into Durban Road, (No pick up and drop offs) right onto N1 offramp onto the N1, via Paarl, Worcester, Laingsburg, Beaufort West, Aberdeen, Graaff Reinet, Middelburg, Steynsburg, Cradock, Sada, Queenstown, Lady Frere, Cofimvaba, Tsomo, Engcobo, Dordrecht, Indwe, Ugie, Maclear, Tsolo, Qumbu, Mount Frere, Mount Fletcher, Matatiele, Kokstad, Pearston, Adelaide, Fort Beaufort, Alice, Peddie, King Williamstown, East London, Butterworth, Centane, Idutywa, Willowvale to Umtata and return along the same route. T6 Bellville - King Williams Town

From Bellville Station Transport Interchange off Bellrail Road, left into Bellrail Road, right into Charl Malan Street, left into Voortrekker Road, right into Durban Road, (No pick up and drop offs) right onto N1 off-ramp onto the N1, via Paarl, Worcester, Laingsburg, Beaufort West, Aberdeen, Graaff Reinet, Cradock, Tarkastad, Queenstown, Cathacart, Stutterheim to King Williams Town and return along the same route. K90 Bellville - King William's Town

From Bellville - Interchange into Charl Malan (Rt) Voortrekker Road (Lt) R300 - (Rt) N1 proceed over N1 past Paarl, Worcester, De Doorns,

Touwsriver, Laingsburg, Beaufort West, (Rt) into R61 past Aberdeen, Graaff Reinet, proceed past Bedford, Adelaide, Fort Beaufort, proceed over R63 turn - (Lt) High Street to Alice taxi rank. (Lt) R63 to Keiskammahoek taxi rank Opposite Post Office, Proceed with R352 to Tandala - (Lt) N2. Proceed along N2 (Rt) to Wellington Street to King William's Town taxi rank and return along the same route. T8 Bellville - Lady Frere _____ From Bellville Station Transport Interchange off Bellrail Road, left into Bellrail Road, right into Charl Malan Street, left into Voortrekker Road, right into Durban Road, (No pick up and drop offs) right onto N1 off-ramp onto the N1, via Paarl, Worcester, Laingsburg, Beaufort West, Aberdeen, Graaff Reinet, Cradock, Tarkastad, Queenstown to Lady Frere and return along the same route. T10 Bellville - Idutywa _____ From Bellville Station Transport Interchange off Bellrail Road, left into Bellrail Road, right into Charl Malan Street, left into Voortrekker Road, right into Durban Road, (No pick up and drop offs) right onto N1 off-ramp onto the N1, via Paarl, Worcester, Laingsburg, Beaufort West, Aberdeen, Graaff Reinet, Cradock, Tarkastad, Queenstown, Cofimvaba, Tsomo, Ngqamakwe, Butterworth to Idutywa and return along the same route. R93 Bellville - Malmesbury ------From Bellville taxi rank, Charl Malan Street, left Voortrekker road, left Vanguard drive, right to Langa taxi rank and return along the same route. R94 Bellville - Robertson _____ From Bellville station transport interchange off Bellrail Road, left into Bellrail Road, right into Charl Malan Street, left into Voortrekker Road, right into Durban Road (no pick up & drop offs) right onto N1 off-ramp onto the N1 via Hoog street, left into Hoog Street via Worcester via R60 right into Robertson taxi rank and return along the same route. U58 Bellville - Villiersdorp _____ From Bellville Station Transport, right into Bellrail Road, left into Robert Sobukwe Road, right into Voortrekker Road which becomes Strand Road, which becomes Van Riebeeck Road (R102) left onto the N2 proceed straight along the N2 to Grabouw to Villiersdorp and return along the same route. P51 Bellville - Langa _____ From Bellville taxi rank, Charl Malan Street, left Voortrekker Road, left Vanguard Drive, right to Langa taxi rank and return along the same route. U64 Bellville - Durban -----From Bellville Station Transport, left into Bellrail Road, right Charl Malan, left into Voortrekker Road, right into Durban Road, right onto N1 Off - Ramp onto N1 proceed straight along the N1 to Paarl, Worcester, Laingsburg, Beaufort West, Richmond, Hanover, Middelburg, Steynsburg, Molteno, Dodrecht, Indwe, Elliot, Ugie, Maclear, Mount Fletcher, Matatiele, Kokstad to Durban and return along the same route. U63 Bellville - Polokwane From Bellville Station Transport, left into Bellrail Road, right Charl Malan, left into Voortrekker Road, right into Durban Road, right onto N1 Off - Ramp onto N1 proceed straight along the N1 to Paarl, Worcester, Laingsburg, Beaufort West, Three Sisters, Richmond, Hanover, Colesburg,

Bloemfontein, Kroonstad, Johannesburg, Pretoria to Polokwane and return along the same route. U61 Bellville - Bonnievale _____ From Bellville Station Transport, left into Bellrail Road, right Charl Malan, left into Voortrekker Road, right into Durban Road, right onto N1 Off - Ramp onto N1 proceed straight along the N1 to Paarl, Worcester, Robertson past Ashton turn right to Bonnievale and return along the same route. Bellville - Moorreesburg _____ From Bellville taxi rank join Durban road, pass Durbanville to N7, Malmesbury to Moorreesburg and return Bellville - East London _____ From Bellville Interchange into Charl Malan street into Voortrekker road , left into R300, into the N1 pass Paarl, Worcester, Laingsburg, Beaufort West to Graaf Reinette, right to Port Elizabeth though Jansenville, Somerset East, Adelaide Fort Beaufort, Madala, Alice, King wiliams Town to East London and return along the same route Bellville - Vredendal _____ From Bellville taxi rank join Durban road, pass Durbanville to N7, Malmesbury, Moorreesburg, Piketberg, Citrusdal, Clanwilliam, Klawer to Vredendal and return along the same route. OP.8313815. (2) RANELO WELCOME AYANDA WA ID No 7707215509087. (3) District: BELLVILLE. Postal address: 35 SYCAMORE CRESCENT, HIGHBURY PARK, KUILSRIVER, 7580 c/o MR P MLOTYWA P O BOX 12, MAIN ROAD, MFULENI, 7100. (4) Additional Authority, Permit No. 1743721/4 from RANELO WELCOME AYANDA WA (15 x passengers, district: BELLVILLE). (5) 1 x 15 passengers. (6) The conveyance of taxi passengers. (7) Authority: Permit No. 1743721/4 4 BELLVILLE - MOWBRAY _____ 175 Bellville - Eversdal _____ F77 BELLVILLE - MITCHELLS PLAIN ------H57 Bellville - Worcester _____ J23 Bellville - East London G30 Bellville - Umtata Additional Authority _____ 2 Bellville - Nyanga _____ From taxi rank at Bellville, right into Charl Malan Street, right into Bellrail Road, right into Modderdam Road, left into Borchards Quarry Road, right into Ny 108, left into Owen Road, left into Millers Road, right into Zwelitsha Drive, right into Sithandathu Road to Nyanga taxi rank and return along the same route. K57 Bellville - Lower Cross Roads _____

From taxi rank at Bellville right into Charl Malan Street right into Belrail Road right into Modderdam Road left into Borchards Quarry Road right into Ny108 left into Owen Road left into M5 Drive proceed to Phillipi Ngulube Road left Symphony Road proceed right Stock Road left Ngwebeba Road and return the same route.

Q56 Bellville - Lower Cross Roads

From Bellville interchange Modderdam Road left Stellenbosch Road right to M171 to Symphony Way turn left Nondlwana Road Ntloyiya Road right Qaqnzi Street left to Lower Cross Roads taxi rank.

P72 Bellville - Somara Machel

From Bellville interchange right into Bellrail Road, Modderdam Road, left into Borchards Quarry, right Miller N5, right into Ny 6, left into Ny 108, left into Ny 1, right Lansdowne left in Duinefontein Ext, left into Vanguard Drive, left into Oliver tambo drive to rank and return along the same route.

T4 Bellville - Matatiele

From Bellville Station Transport Interchange off Bellrail Road, left into Bellrail Road, right into Charl Malan Street, left into Voortrekker Road, right into Durban Road, (No pick up and drop offs) right onto N1 off-ramp onto the N1, via Paarl, Worcester, Laingsburg, Beaufort West, Aberdeen, Graaff Reinet, Cradock, Tarkastad, Queenstown, Lady Frere, Cala, Elliot, Ugie, Maclear, Mount Fletcher to Matatiele and return along the same route.

T3 Bellville - Matatiele

From Bellville Station Transport Interchange off Bellrail Road, left into Bellrail Road, right into Charl Malan Street, left into Voortrekker Road, right into Durban Road, (No pick up and drop offs) right onto N1 off-ramp onto the N1 via Paarl, Worcester, Laingsburg, Beaufort West, Aberdeen, Graaff Reinet, Middelburg, Steynsburg, Molteno, Dordrecht, Indwe, Elliot, Ugie, Maclear, Mount Fletcher to Matatiele and return along the same route.

M42 Bellville - East London

From Bellville via Paarl, Worcester, Touwsriver, Laingsburg, Leeu Gamka, Beaufort West, Aberdeen, Pearston, Somerset East, Cookhouse, Adelaide, Fort Beaufort, Alice, Middeldrift, Keiskammahoek, King William's Town, Bisho to East London and return along the same route.

OP.8313816. (2) FUNO PHATHEKILE BETHWELL PB ID No 4406245437087. (3) District: BELLVILLE. Postal address: P O BOX 33052, NYANGA, 7755 c/o MR P MLOTYWA P O BOX 12, MAIN ROAD, MFULENI, 7100. (4) Additional Authority, Permit No. 1528115/8 from FUNO PHATHEKILE BETHWELL PB (14 x passengers, district: BELLVILLE). (5) 1 x 14 passengers. (6) The conveyance of taxi passengers. (7) Authority:

405 - BELLVILLE - BLOEKOMBOS 602 - BELLVILLE - WELGEMOED G30 BELLVILLE - UMTATA ------M42 BELLVILLE - EAST LONDON J23 BELLVILLE - EAST LONDON _____ Additional Authority ------601 Bellville - Welgemoed ------From taxi rank at Bellville, into Station Road, right into Durban Road, left into AJ West Road, left into Market Street, right into Landros Street, left into Voortrekker Road, right into Lincoln Avenue, left into Frans Conradie Drive, right into Mike Pienaar Drive, left at Karl Bremer to drop-off and pick-up, left into Mike Pienaar, into Jip de Jager Drive, right into Van Riebeeckhof Road to Welgedacht, Welgemoed to drop-off and pick-up only and return along the same route. 405 Bellville - Bloekombos _____ From Bellville taxi rank Bellville, into Charl Malan Street, right into Voortrekker Road, left into Old Paarl Road, right into Botfontein Road, left into Boesak Street, right into First Gate at Wallacedene, into Second Gate at Bloekombos and return along the same route. 601 Bellville - Welgemoed -----From taxi rank at Bellville, into Station Road, right into Durban Road, left into AJ West Road, left into Market Street, right into Landros Street, left into Voortrekker Road, right into Lincoln Avenue, left into Frans Conradie Drive, right into Mike Pienaar Drive, left at Karl Bremer to drop-off and pick-up, left into Mike Pienaar, into Jip de Jager Drive, right into Van Riebeeckhof Road to Welgedacht, Welgemoed to drop-off and pick-up only and return along the same route. 602 Bellville - Welgemoed _____ From taxi rank at Bellville, into Station Road, right into Durban Road, left into AJ West Road, left into Market Street, right into Landros Street, left into Voortrekker Road, right into Lincoln Avenue, left into

Hendrik Vervoed Road, right into Jip de Jager Drive, right into van Riebeeckhof Road to Welgedacht, Welgemoed to drop-off and pick-up only and return along the same route. F77 Bellville - Mitchells Plain

From taxi rank in Bellville, into Charl Malan Street, right into Voortrekker Road, right into R300, along R300, left into AZ Berman Road, right into Imperial Road, right into First Avenue to Mitchells Plain taxi rank Mitchells Plain and return along the same route. K92 Bellville - Stellenbosch

From taxi rank in Bellville, into Charl Malan Street, right into Voortrekker Road, right into R300, along R300, left into AZ Berman Road, right into Imperial Road, right into First Avenue to Mitchells Plain taxi rank Mitchells Plain and return along the same route. K57 Bellville - Lower Cross Roads

From taxi rank at Bellville right into Charl Malan Street right into Belrail Road right into Modderdam Road left into Borchards Quarry Road right into Ny108 left into Owen Road left into M5 Drive proceed to Phillipi Ngulube Road left Symphony Road proceed right Stock Road left Ngwebeba Road and return the same route. Q56 Bellville - Lower Cross Roads

From Bellville interchange Modderdam Road left Stellenbosch Road right to M171 to Symphony Way turn left Nondlwana Road Ntloyiya Road right Qaqnzi Street left to Lower Cross Roads taxi rank.

P72 Bellville - Somara Machel

From Bellville interchange right into Bellrail Road, Modderdam Road, left into Borchards Quarry, right Miller N5, right into Ny 6, left into Ny 108, left into Ny 1, right Lansdowne left in Duinefontein Ext, left into Vanguard Drive, left into Oliver tambo drive to rank and return along the same route.

P54 Bellville - Cape Gate Mall

From Bellville public transport interchange, right into Charl Malan left Voortrekker right into Durban Road, right into N1, left into Okavango Road, right into Cape Gate Centre and return along the same route. P55 Bellville - Tyger Valley Mall via Tyger Waterfront

From Bellville public transport interchange, left into Bellrail Road, right into Charl Malan, left Voortrekker Road, right into Durban Road, left into Bill Bezuidenhout, right into Frans Conradie, (drop off only at Woodbridge Shopping Centre and Tyger Waterfront area, right into Tyger Valley Mall and return along the same route.

P56 Bellville - Vredekloof

From Bellville public transport interchange, Bellrail Road, left Modderdam Road, right Voortrekker Road, left into Old Paarl, left into Bill Bezuidenhout, right into Suikerbossie Road, left into Old Oak, right into Eversdal/Stellenryk, right into De Bron, right into Vredekloof, left into Boulevard Road, right into De Bron Road and return along the same route.

124 Bellville - Cape Town

From taxi rank in Suid Street Bellville, right into Charl Malan Street, left into Voortrekker Road, along Voortrekker Road through Parow, Goodwood, Maitland and Salt River, into Russel Street, right into Sir Lowry Road, right into Oswald Pirow Street to Top Deck Cape Town railway station Cape Town and return along the same route. (drop-off only) J33 Bellville - Century City Via N1

From Bellville taxi rank into South Street, right into Durban Road, left onto N1 Freeway, left into Sable Road, right into Ratanga Road and right into Century City taxi rank and return along the same route. F43 Bellville - Atlantis

From taxi rank at Bellville railway station Bellville, into South Road, right into Durban Road, along Durban Road which becomes Willie van Schoor Road, along Willie van Schoor Road which becomes Durbanville Road, along Durbanville Road, at circle in Durbanville into Koeberg Road, into Adderley Street, into R304, along R304 to Atlantis, left into Reygersdal Road, right into Wesfleur circle, left into taxi rank at Wesfleur Atlantis and return along the same route. Q74 Bellville - Ceres _____ From Bellville taxi rank Charl Malan road, Voortrekker Road, R300, N1, Klapmuts road to Wellington road, R303 past Hermon, Tulbagh, Wolsely to Ceres and return along the same route. Drop off only. N73 Bellville - Du Noon _____ From Bellville taxi rank into Charl Malan left into Voortrekker right into Durban Road into Frans Conradie into McIntyre, into Plattekloof Road into Potsdam into Du Noon taxi rank and return along the same route. R94 Bellville - Robertson From Bellville station transport interchange off Bellrail Road, left into Bellrail Road, right into Charl Malan Street, left into Voortrekker Road, right into Durban Road (no pick up & drop offs) right onto N1 off-ramp onto the N1 via Hoog street, left into Hoog Street via Worcester via R60 right into Robertson taxi rank and return along the same route. H56 Bellville - Hermanus _____ From taxi rank at Bellville Charl Malan Street right into Voortrekker Street right into R300 left into N2 along N2 to Somerset West, Grabouw, Botriver left into Hawston, Zwelihlena Hermanus taxi rank and return along the same route. H57 Bellville - Worcester _____ From taxi rank at Bellville left into Charl Malan Street right into Voortrekker Street left into R300 Kuilsriver National Road right N1 pass Paarl till first robot till Worcester turn right into Brandweg Road along Rabie Avenue left into Tulbach Street till taxi rank at the corner of Baring and Tulbach Streeet at Worcester and return along the same route. K91 Bellville - George _____ From Bellville interchange, right into Voortrekker Road, R300, N2, Somerset West, Grabouw, Caledon, Heidelberg, Mossel Bay to George taxi rank and return along the same route. T7 Bellville - Sterkspruit From Bellville Station Transport Interchange off Bellrail Road, left into Bellrail Road, right into Charl Malan Street, left into Voortrekker Road, right into Durban Road (No pick up and drop offs) right onto N1 off-ramp onto the N1, via Paarl, Worcester, Laingsburg, Beaufort West, Three Sisters, Richmond, Hanover, Venterstad, Burgersdorp, Aliwal North to Sterkspruit and return along the same route. T11 Bellville - Matatiele ------From Bellville Station Transport Interchange off Bellrail Road, left into Bellrail Road, right into Charl Malan Street, left into Voortrekker Road, right into Durban Road, (No pick up and drop offs) right onto n1 offramp onto N1, via Paarl, Worcester, Laingsburg, Beaufort West, Three Sisters, Richmond, Hanover, Middelburg, Steynsburg, Molteno, Dordrecht, Elliot, Ugie, Maclear, Mount Fletcher to Matatiele and return along the same route. T12 Bellville - Cala _____ From Bellville Station Transport Interchange off Bellrail Road, left into Bellrail Road, right into Charl Malan Street, left into Voortrekker Road,

right into Durban Road, (No pick up and drop offs) right onto N1 off-ramp onto the N1, via Paarl, Worcester, Laingsburg, Beaufort West, Aberdeen, Graaff Reinet, Cradock, Tarkastad, Queenstown, Lady Frere to Cala and return along the same route.

T13 Bellville - Willowvale

From Bellville StationTransport Interchange off Bellrail Road, left into Bellrail Road, right into Charl Malan Street, left into Voortrekker Road, right into Durban Road, (No pick up and drop offs) right onto N1 off-ramp onto the N1, via Paarl, Worcester, Laingsburg, Beaufort West, Aberdeen, Graaff Reinet, Cradock, Tarkastad, Queenstown, Cofimvaba, Tsomo, Ngqamkwe, Centane to Willowvale and return along the same route. T3 Bellville - Matatiele

From Bellville Station Transport Interchange off Bellrail Road, left into Bellrail Road, right into Charl Malan Street, left into Voortrekker Road, right into Durban Road, (No pick up and drop offs) right onto N1 off-ramp onto the N1 via Paarl, Worcester, Laingsburg, Beaufort West, Aberdeen, Graaff Reinet, Middelburg, Steynsburg, Molteno, Dordrecht, Indwe, Elliot, Ugie, Maclear, Mount Fletcher to Matatiele and return along the same route.

T4 Bellville - Matatiele

From Bellville Station Transport Interchange off Bellrail Road, left into Bellrail Road, right into Charl Malan Street, left into Voortrekker Road, right into Durban Road, (No pick up and drop offs) right onto N1 off-ramp onto the N1, via Paarl, Worcester, Laingsburg, Beaufort West, Aberdeen, Graaff Reinet, Cradock, Tarkastad, Queenstown, Lady Frere, Cala, Elliot, Ugie, Maclear, Mount Fletcher to Matatiele and return along the same route.

T5 Bellville - Umtata

Juan Delluille Otation Mue

From Bellville Station Transport Interchange off Bellrail Road, left into Bellrail Road, right into Charl Malan Street, left into Voortrekker Road, right into Durban Road, (No pick up and drop offs) right onto N1 offramp onto the N1, via Paarl, Worcester, Laingsburg, Beaufort West, Aberdeen, Graaff Reinet, Middelburg, Steynsburg, Cradock, Sada, Queenstown, Lady Frere, Cofimvaba, Tsomo, Engcobo, Dordrecht, Indwe, Ugie, Maclear, Tsolo, Qumbu, Mount Frere, Mount Fletcher, Matatiele, Kokstad, Pearston, Adelaide, Fort Beaufort, Alice, Peddie, King Williamstown, East London, Butterworth, Centane, Idutywa, Willowvale to Umtata and return along the same route. T6 Bellville - King Williams Town

From Bellville Station Transport Interchange off Bellrail Road, left into Bellrail Road, right into Charl Malan Street, left into Voortrekker Road, right into Durban Road, (No pick up and drop offs) right onto N1 offramp onto the N1, via Paarl, Worcester, Laingsburg, Beaufort West, Aberdeen, Graaff Reinet, Cradock, Tarkastad, Queenstown, Cathacart, Stutterheim to King Williams Town and return along the same route. K90 Bellville - King William's Town

From Bellville - Interchange into Charl Malan (Rt) Voortrekker Road (Lt) R300 - (Rt) N1 proceed over N1 past Paarl, Worcester, De Doorns, Touwsriver, Laingsburg, Beaufort West, (Rt) into R61 past Aberdeen, Graaff Reinet, proceed past Bedford, Adelaide, Fort Beaufort, proceed over R63 turn - (Lt) High Street to Alice taxi rank. (Lt) R63 to Keiskammahoek taxi rank Opposite Post Office, Proceed with R352 to Tandala - (Lt) N2. Proceed along N2 (Rt) to Wellington Street to King William's Town taxi rank and return along the same route. T8 Bellville - Lady Frere _____ From Bellville Station Transport Interchange off Bellrail Road, left into Bellrail Road, right into Charl Malan Street, left into Voortrekker Road, right into Durban Road, (No pick up and drop offs) right onto N1 off-ramp onto the N1, via Paarl, Worcester, Laingsburg, Beaufort West, Aberdeen, Graaff Reinet, Cradock, Tarkastad, Queenstown to Lady Frere and return along the same route. T10 Bellville - Idutywa -----From Bellville Station Transport Interchange off Bellrail Road, left into Bellrail Road, right into Charl Malan Street, left into Voortrekker Road, right into Durban Road, (No pick up and drop offs) right onto N1 off-ramp onto the N1, via Paarl, Worcester, Laingsburg, Beaufort West, Aberdeen, Graaff Reinet, Cradock, Tarkastad, Queenstown, Cofimvaba, Tsomo, Ngqamakwe, Butterworth to Idutywa and return along the same route. U61 Bellville - Bonnievale -----From Bellville Station Transport, left into Bellrail Road, right Charl Malan, left into Voortrekker Road, right into Durban Road, right onto N1 Off - Ramp onto N1 proceed straight along the N1 to Paarl, Worcester, Robertson past Ashton turn right to Bonnievale and return along the same route. U63 Bellville - Polokwane From Bellville Station Transport, left into Bellrail Road, right Charl Malan, left into Voortrekker Road, right into Durban Road, right onto N1 Off - Ramp onto N1 proceed straight along the N1 to Paarl, Worcester, Laingsburg, Beaufort West, Three Sisters, Richmond, Hanover, Colesburg, Bloemfontein, Kroonstad, Johannesburg, Pretoria to Polokwane and return along the same route. U64 Bellville - Durban _____ From Bellville Station Transport, left into Bellrail Road, right Charl Malan, left into Voortrekker Road, right into Durban Road, right onto N1 Off - Ramp onto N1 proceed straight along the N1 to Paarl, Worcester, Laingsburg, Beaufort West, Richmond, Hanover, Middelburg, Steynsburg, Molteno, Dodrecht, Indwe, Elliot, Ugie, Maclear, Mount Fletcher, Matatiele, Kokstad to Durban and return along the same route. T16 Bellville - Port Elizabeth From Bellville Station Transport Interchange off Bellrail Road, left into Bellrail Road, right into Charl Malan Street, left into Voortrekker Road, right into Durban Road, (No pick up and drop offs) right onto N1 off-ramp onto the N1, via Paarl, Worcester, Ashton, Swellendam, Heidelberg, George, Knysna, Plettenberg Bay to Port Elizabeth and return along the same route. M42 Bellville - East London From Bellville via Paarl, Worcester, Touwsriver, Laingsburg, Leeu Gamka, Beaufort West, Aberdeen, Pearston, Somerset East, Cookhouse, Adelaide, Fort Beaufort, Alice, Middeldrift, Keiskammahoek, King William's Town, Bisho to East London and return along the same route. R93 Bellville - Malmesbury _____

From Bellville taxi rank, Charl Malan Street, left Voortrekker road, left Vanguard drive, right to Langa taxi rank and return along the same route. R94 Bellville - Robertson _____ From Bellville station transport interchange off Bellrail Road, left into Bellrail Road, right into Charl Malan Street, left into Voortrekker Road, right into Durban Road (no pick up & drop offs) right onto N1 off-ramp onto the N1 via Hoog street, left into Hoog Street via Worcester via R60 right into Robertson taxi rank and return along the same route. U58 Bellville - Villiersdorp _____ From Bellville Station Transport, right into Bellrail Road, left into Robert Sobukwe Road, right into Voortrekker Road which becomes Strand Road, which becomes Van Riebeeck Road (R102) left onto the N2 proceed straight along the N2 to Grabouw to Villiersdorp and return along the same route. P51 Bellville - Langa _____ From Bellville taxi rank, Charl Malan Street, left Voortrekker road, left Vanguard Drive, right to Langa taxi rank and return along the same route. Bellville - Vredendal -------From Bellville taxi rank join Durban road, pass Durbanville to N7, Malmesbury, Moorreesburg, Piketberg, Citrusdal, Clanwilliam, Klawer to Vredendal and return along the same route. Bellville - Moorreesburg _____ From Bellville taxi rank join Durban road, pass Durbanville to N7, Malmesbury to Moorreesburg and return OP.8313817. (2) RANELO WELCOME AYANDA WA ID No 7707215509087. (3) District: BELLVILLE. Postal address: 35 SYCAMORE CRESCENT, HIGHBURY PARK, KUILSRIVER, 7580 C/O MR P MLOTYWA P O BOX 12, MAIN ROAD, MFULENI, 7100. (4) Additional Authority, Permit No. 1785471/1 from RANELO WELCOME AYANDA WA (22 x passengers, district: BELLVILLE). (5) 1 x 22 passengers. (6) The conveyance of taxi passengers. (7) Authority: Permit No. 1785471/1 2 Bellville - Nyanga _____ K57 Bellville - Lower Cross Roads ------175 Bellville - Eversdal _____ F77 Bellville - Mitchells Plain 1 Bellville - Durbanville P72 Bellville - Somara _____ 405 Bellville - Bloekombos _____ Q56 Bellville - Lower Cross Roads 40 Bellville - Wallacedene _____ Additional Authority _____ Q56 Bellville - Lower Cross Roads

From Bellville interchange Modderdam Road left Stellenbosch Road right to M171 to Symphony Way turn left Nondlwana Road Ntloyiya Road right Qaqnzi Street left to Lower Cross Roads taxi rank. P72 Bellville - Somara Machel

From Bellville interchange right into Bellrail Road, Modderdam Road, left into Borchards Quarry, right Miller N5, right into Ny 6, left into Ny 108, left into Ny 1, right Lansdowne left in Duinefontein Ext, left into Vanguard Drive, left into Oliver tambo drive to rank and return along the same route.

T4 Bellville - Matatiele

From Bellville Station Transport Interchange off Bellrail Road, left into Bellrail Road, right into Charl Malan Street, left into Voortrekker Road, right into Durban Road, (No pick up and drop offs) right onto N1 off-ramp onto the N1, via Paarl, Worcester, Laingsburg, Beaufort West, Aberdeen, Graaff Reinet, Cradock, Tarkastad, Queenstown, Lady Frere, Cala, Elliot, Ugie, Maclear, Mount Fletcher to Matatiele and return along the same route.

T3 Bellville - Matatiele

From Bellville Station Transport Interchange off Bellrail Road, left into Bellrail Road, right into Charl Malan Street, left into Voortrekker Road, right into Durban Road, (No pick up and drop offs) right onto N1 off-ramp onto the N1 via Paarl, Worcester, Laingsburg, Beaufort West, Aberdeen, Graaff Reinet, Middelburg, Steynsburg, Molteno, Dordrecht, Indwe, Elliot, Ugie, Maclear, Mount Fletcher to Matatiele and return along the same route.

J23 Bellville - East London

From Bellville taxi rank into Charl Malan, right Voortrekker Road, right R300, left N2, proceed on N2 past Somerset West, Grabouw, Caledon, Riviersonderend, Riversdal, Mossel Bay, George, Knysna, Plettenberg Bay, Humansdorp, Port Elizabeth, Grahamstown into R72, along R72 to taxi rank in East London and return along the same route. G30 Bellville - Umtata

From taxi rank at Bellville, in Charl Malan Street, right into Voortrekker Street, left into R300, right in N1, along N1 to Beaufort West, right in R61, along R61 to Aberdeen, left in R57 to Graaff-Reinet, right in R62, in R61 to taxi rank in Umtata and back on the same route. M42 Bellville - East London

From Bellville via Paarl, Worcester, Touwsriver, Laingsburg, Leeu Gamka, Beaufort West, Aberdeen, Pearston, Somerset East, Cookhouse, Adelaide, Fort Beaufort, Alice, Middeldrift, Keiskammahoek, King William's Town, Bisho to East London and return along the same route.

4 BELLVILLE - MOWBRAY 40 BELLVILLE - WALLACEDENE 405 BELLVILLE - BLOEKOMBOS _____ 175 BELLVILLE - EVERSDAL _____ P56 Bellville - Vredekloof 601 BELLVILLE - WELGEMOED _____ 602 BELLVILLE - WELGEMOED ------G30 Bellville - Umtata _____ J23 Bellville - East London _____ Additional Authority ------Long Distance _____

T4 Bellville - Matatiele

From Bellville Station Transport Interchange off Bellrail Road, left into Bellrail Road, right into Charl Malan Street, left into Voortrekker Road, right into Durban Road, (No pick up and drop offs) right onto N1 off-ramp onto the N1, via Paarl, Worcester, Laingsburg, Beaufort West, Aberdeen, Graaff Reinet, Cradock, Tarkastad, Queenstown, Lady Frere, Cala, Elliot, Ugie, Maclear, Mount Fletcher to Matatiele and return along the same route.

T5 Bellville - Umtata

From Bellville Station Transport Interchange off Bellrail Road, left into Bellrail Road, right into Charl Malan Street, left into Voortrekker Road, right into Durban Road, (No pick up and drop offs) right onto N1 offramp onto the N1, via Paarl, Worcester, Laingsburg, Beaufort West, Aberdeen, Graaff Reinet, Middelburg, Steynsburg, Cradock, Sada, Queenstown, Lady Frere, Cofimvaba, Tsomo, Engcobo, Dordrecht, Indwe, Ugie, Maclear, Tsolo, Qumbu, Mount Frere, Mount Fletcher, Matatiele, Kokstad, Pearston, Adelaide, Fort Beaufort, Alice, Peddie, King Williamstown, East London, Butterworth, Centane, Idutywa, Willowvale to Umtata and return along the same route.

T6 Bellville - King Williams Town

From Bellville Station Transport Interchange off Bellrail Road, left into Bellrail Road, right into Charl Malan Street, left into Voortrekker Road, right into Durban Road, (No pick up and drop offs) right onto N1 off-ramp onto the N1, via Paarl, Worcester, Laingsburg, Beaufort West, Aberdeen, Graaff Reinet, Cradock, Tarkastad, Queenstown, Cathacart, Stutterheim to King Williams Town and return along the same route.

T7 Bellville - Sterkspruit

From Bellville Station Transport Interchange off Bellrail Road, left into Bellrail Road, right into Charl Malan Street, left into Voortrekker Road, right into Durban Road, (No pick up and drop offs) right onto N1 off-ramp onto the N1, via Paarl, Worcester, Laingsburg, Beaufort West, Three Sisters, Richmond, Hanover, Venterstad, Burgersdorp, Aliwal North to Sterkspruit and return along the same route. T8 Bellville - Lady Frere

From Bellville Station Transport Interchange off Bellrail Road, left into Bellrail Road, right into Charl Malan Street, left into Voortrekker Road, right into Durban Road, (No pick up and drop offs) right onto N1 off-ramp onto the N1, via Paarl, Worcester, Laingsburg, Beaufort West, Aberdeen, Graaff Reinet, Cradock, Tarkastad, Queenstown to Lady Frere and return along the same route. T10 Bellville - Idutywa

From Bellville Station Transport Interchange off Bellrail Road, left into Bellrail Road, right into Charl Malan Street, left into Voortrekker Road, right into Durban Road, (No pick up and drop offs) right onto N1 off-ramp onto the N1, via Paarl, Worcester, Laingsburg, Beaufort West, Aberdeen, Graaff Reinet, Cradock, Tarkastad, Queenstown, Cofimvaba, Tsomo, Ngqamakwe, Butterworth to Idutywa and return along the same route. T11 Bellville - Matatiele

From Bellville Station Transport Interchange off Bellrail Road, left into Bellrail Road, right into Charl Malan Street, left into Voortrekker Road, right into Durban Road, (No pick up and drop offs) right onto N1 off-ramp onto the N1, via Paarl, Worcester, Laingsburg, Beaufort West, Three Sisters, Richmond, Hanover, Middelburg, Steynsburg, Molteno, Dordrecht, Elliot, Ugie, Maclear, Mount Fletcher to Matatiele and return along the same route.

T3 Bellville - Matatiele

From Bellville Station Transport Interchange off Bellrail Road, left into Bellrail Road, right into Charl Malan Street, left into Voortrekker Road, right into Durban Road, (No pick up and drop offs) right onto N1 off-ramp onto the N1 via Paarl, Worcester, Laingsburg, Beaufort West, Aberdeen, Graaff Reinet, Middelburg, Steynsburg, Molteno, Dordrecht, Indwe, Elliot, Ugie, Maclear, Mount Fletcher to Matatiele and return along the same route.

T12 Bellville - Cala

From Bellville Station Transport Interchange off Bellrail Road, left into Bellrail Road, right into Charl Malan Street, left into Voortrekker Road, right into Durban Road, (No pick up and drop offs) right onto N1 off-ramp onto the N1, via Paarl, Worcester, Laingsburg, Beaufort West, Aberdeen, Graaff Reinet, Cradock, Tarkastad, Queenstown, Lady Frere to Cala and return along the same route.

T13 Bellville - Willowvale

From Bellville StationTransport Interchange off Bellrail Road, left into Bellrail Road, right into Charl Malan Street, left into Voortrekker Road, right into Durban Road, (No pick up and drop offs) right onto N1 off-ramp onto the N1, via Paarl, Worcester, Laingsburg, Beaufort West, Aberdeen, Graaff Reinet, Cradock, Tarkastad, Queenstown, Cofimvaba, Tsomo, Ngqamkwe, Centane to Willowvale and return along the same route. T14 Bellville - Umtata

From Bellville Station Transport Interchange off Bellrail Road, left into Bellrail Road, right into Charl Malan Street, left into Voortrekker Road, right into Durban Road, (No pick up and drop offs) right onto N1 offramp onto the N1, via Paarl, Worcester, Laingsburg, Beaufort West, Aberdeen, Graaff Reinet, Cradock, Tarkastad, Queenstown, Cofimvaba,

Tsomo, Ngqamakwe, Centane, Willowvale, Idutywa, Elliotdale, Mqanduli to Umtata and return along the same route. J23 Bellville - East London _____ From Bellville taxi rank into Charl Malan, right Voortrekker Road, right R300, left N2, proceed on N2 past Somerset West, Grabouw, Caledon, Riviersonderend, Riversdal, Mossel Bay, George, Knysna, Plettenberg Bay, Humansdorp, Port Elizabeth, Grahamstown into R72, along R72 to taxi rank in East London and return along the same route. G30 Bellville - Umtata _____ From taxi rank at Bellville, in Charl Malan Street, right into Voortrekker Street, left into R300, right in N1, along N1 to Beaufort West, right in R61, along R61 to Aberdeen, left in R57 to Graaff-Reinet, right in R62, in R61 to taxi rank in Umtata and back on the same route. M42 Bellville - East London _____ From Bellville via Paarl, Worcester, Touwsriver, Laingsburg, Leeu Gamka, Beaufort West, Aberdeen, Pearston, Somerset East, Cookhouse, Adelaide, Fort Beaufort, Alice, Middeldrift, Keiskammahoek, King William's Town, Bisho to East London and return along the same route. Q74 Bellville - Ceres _____ From Bellville taxi rank Charl Malan road, Voortrekker Road, R300, N1, Klapmuts road to Wellington road, R303 past Hermon, Tulbagh, Wolsely to Ceres and return along the same route. Drop off only. R94 Bellville - Robertson From Bellville station transport interchange off Bellrail Road, left into Bellrail Road, right into Charl Malan Street, left into Voortrekker Road, right into Durban Road (no pick up & drop offs) right onto N1 off-ramp onto the N1 via Hoog street, left into Hoog Street via Worcester via R60 right into Robertson taxi rank and return along the same route. H56 Bellville - Hermanus _____ From taxi rank at Bellville Charl Malan Street right into Voortrekker Street right into R300 left into N2 along N2 to Somerset West, Grabouw, Botriver left into Hawston, Zwelihlena Hermanus taxi rank and return along the same route. K91 Bellville - George _____ From Bellville interchange, right into Voortrekker Road, R300, N2, Somerset West, Grabouw, Caledon, Heidelberg, Mossel Bay to George taxi rank and return along the same route. U63 Bellville - Polokwane ------From Bellville Station Transport, left into Bellrail Road, right Charl Malan, left into Voortrekker Road, right into Durban Road, right onto N1 Off - Ramp onto N1 proceed straight along the N1 to Paarl, Worcester, Laingsburg, Beaufort West, Three Sisters, Richmond, Hanover, Colesburg, Bloemfontein, Kroonstad, Johannesburg, Pretoria to Polokwane and return along the same route.

U64 Bellville - Durban

From Bellville Station Transport, left into Bellrail Road, right Charl Malan, left into Voortrekker Road, right into Durban Road, right onto N1 Off - Ramp onto N1 proceed straight along the N1 to Paarl, Worcester, Laingsburg, Beaufort West, Richmond, Hanover, Middelburg, Steynsburg, Molteno, Dodrecht, Indwe, Elliot, Ugie, Maclear, Mount Fletcher, Matatiele, Kokstad to Durban and return along the same route. 2 Bellville - Nyanga _____ From taxi rank at Bellville, right into Charl Malan Street, right into Bellrail Road, right into Modderdam Road, left into Borchards Quarry Road, right into Ny 108, left into Owen Road, left into Millers Road, right into Zwelitsha Drive, right into Sithandathu Road to Nyanga taxi rank and return along the same route. 405 Bellville - Bloekombos ------From Bellville taxi rank Bellville, into Charl Malan Street, right into Voortrekker Road, left into Old Paarl Road, right into Botfontein Road, left into Boesak Street, right into First Gate at Wallacedene, into Second Gate at Bloekombos and return along the same route. 601 Bellville - Welgemoed _____ From taxi rank at Bellville, into Station Road, right into Durban Road, left into AJ West Road, left into Market Street, right into Landros Street, left into Voortrekker Road, right into Lincoln Avenue, left into Frans Conradie Drive, right into Mike Pienaar Drive, left at Karl Bremer to drop-off and pick-up, left into Mike Pienaar, into Jip de Jager Drive, right into Van Riebeeckhof Road to Welgedacht, Welgemoed to drop-off and pick-up only and return along the same route. 602 Bellville - Welgemoed _____ From taxi rank at Bellville, into Station Road, right into Durban Road, left into AJ West Road, left into Market Street, right into Landros Street, left into Voortrekker Road, right into Lincoln Avenue, left into Hendrik Vervoed Road, right into Jip de Jager Drive, right into van Riebeeckhof Road to Welgedacht, Welgemoed to drop-off and pick-up only and return along the same route. F77 Bellville - Mitchells Plain _____ From taxi rank in Bellville, into Charl Malan Street, right into Voortrekker Road, right into R300, along R300, left into AZ Berman Road, right into Imperial Road, right into First Avenue to Mitchells Plain taxi rank Mitchells Plain and return along the same route. K92 Bellville - Stellenbosch ------From taxi rank in Bellville, into Charl Malan Street, right into Voortrekker Road, right into R300, along R300, left into AZ Berman Road, right into Imperial Road, right into First Avenue to Mitchells Plain taxi rank Mitchells Plain and return along the same route. K57 Bellville - Lower Cross Roads _____ From taxi rank at Bellville right into Charl Malan Street right into Belrail Road right into Modderdam Road left into Borchards Quarry Road right into Ny108 left into Owen Road left into M5 Drive proceed to Phillipi Ngulube Road left Symphony Road proceed right Stock Road left Ngwebeba Road and return the same route. Q56 Bellville - Lower Cross Roads ------From Bellville interchange Modderdam Road left Stellenbosch Road right to M171 to Symphony Way turn left Nondlwana Road Ntloyiya Road right Qaqnzi Street left to Lower Cross Roads taxi rank. P72 Bellville - Somara Machel

From Bellville interchange right into Bellrail Road, Modderdam Road, left into Borchards Quarry, right Miller N5, right into Ny 6, left into Ny 108, left into Ny 1, right Lansdowne left in Duinefontein Ext, left into Vanguard Drive, left into Oliver tambo drive to rank and return along the same route.

P54 Bellville - Cape Gate Mall

From Bellville public transport interchange, right into Charl Malan left Voortrekker right into Durban Road, right into N1, left into Okavango Road, right into Cape Gate Centre and return along the same route. P55 Bellville - Tyger Valley Mall via Tyger Waterfront

From Bellville public transport interchange, left into Bellrail Road, right into Charl Malan, left Voortrekker Road, right into Durban Road, left into Bill Bezuidenhout, right into Frans Conradie, (drop off only at Woodbridge Shopping Centre and Tyger Waterfront area, right into Tyger Valley Mall and return along the same route.

P56 Bellville - Vredekloof

From Bellville public transport interchange, Bellrail Road, left Modderdam Road, right Voortrekker Road, left into Old Paarl, left into Bill Bezuidenhout, right into Suikerbossie Road, left into Old Oak, right into Eversdal/Stellenryk, right into De Bron, right into Vredekloof, left into Boulevard Road, right into De Bron Road and return along the same route.

124 Bellville - Cape Town

From taxi rank in Suid Street Bellville, right into Charl Malan Street, left into Voortrekker Road, along Voortrekker Road through Parow, Goodwood, Maitland and Salt River, into Russel Street, right into Sir Lowry Road, right into Oswald Pirow Street to Top Deck Cape Town railway station Cape Town and return along the same route. (drop-off only) J33 Bellville - Century City Via N1

From Bellville taxi rank into South Street, right into Durban Road, left onto N1 Freeway, left into Sable Road, right into Ratanga Road and right into Century City taxi rank and return along the same route. F43 Bellville - Atlantis

From taxi rank at Bellville railway station Bellville, into South Road, right into Durban Road, along Durban Road which becomes Willie van Schoor Road, along Willie van Schoor Road which becomes Durbanville Road, along Durbanville Road, at circle in Durbanville into Koeberg Road, into Adderley Street, into R304, along R304 to Atlantis, left into Reygersdal Road, right into Wesfleur circle, left into taxi rank at Wesfleur Atlantis and return along the same route.

Q74 Bellville - Ceres

From Bellville taxi rank Charl Malan road, Voortrekker Road, R300, N1, Klapmuts road to Wellington road, R303 past Hermon, Tulbagh, Wolsely to Ceres and return along the same route. Drop off only. N73 Bellville - Du Noon

From Bellville taxi rank into Charl Malan left into Voortrekker right into Durban Road into Frans Conradie into McIntyre, into Plattekloof Road into Potsdam into Du Noon taxi rank and return along the same route. R94 Bellville - Robertson -----

From Bellville station transport interchange off Bellrail Road, left into Bellrail Road, right into Charl Malan Street, left into Voortrekker Road, right into Durban Road (no pick up & drop offs) right onto N1 off-ramp onto the N1 via Hoog street, left into Hoog Street via Worcester via R60 right into Robertson taxi rank and return along the same route. H56 Bellville - Hermanus

From taxi rank at Bellville Charl Malan Street right into Voortrekker Street right into R300 left into N2 along N2 to Somerset West, Grabouw, Botriver left into Hawston, Zwelihlena Hermanus taxi rank and return along the same route.

H57 Bellville - Worcester

From taxi rank at Bellville left into Charl Malan Street right into Voortrekker Street left into R300 Kuilsriver National Road right N1 pass Paarl till first robot till Worcester turn right into Brandweg Road along Rabie Avenue left into Tulbach Street till taxi rank at the corner of Baring and Tulbach Street at Worcester and return along the same route.

OP.8313819. (2) QWANTI SIDIMA S ID No 6504175690085. (3) District: BELLVILLE. Postal address: 13103 LUPUWANA STREET, WALLACEDENE, KRAAIFONTEIN, 7570 c/o MR P MLOTYWA P O BOX 12, MAIN ROAD, MFULENI, 7100. (4) Additional Authority, Permit No. 1749587/5 from QWANTI SIDIMA S (15 x passengers, district: BELLVILLE). (5) 1 x 15 passengers. (6) The conveyance of taxi passengers. (7) Authority:

Permit No. 1749587/5 1 BELLVILLE-DURBANVILLE

_____ 2 BELLVILLE-NYANGA _____ 4-BELLVILLE-MOWBRAY _____ 40-BELLVILLE-WALLACEDENE 405-BELLVILLE-BLOEKOMBOS _____ 404-BELLVILLE-BLOEKOMBOS _____ 602-BELLVILLE-WELGEMOED _____ 175-BELLVILLE-EVERSDAL _____ H57-BELLVILLE-WORCESTER _____ Additional Authority _____

T4 Bellville - Matatiele

From Bellville Station Transport Interchange off Bellrail Road, left into Bellrail Road, right into Charl Malan Street, left into Voortrekker Road, right into Durban Road, (No pick up and drop offs) right onto N1 off-ramp onto the N1, via Paarl, Worcester, Laingsburg, Beaufort West, Aberdeen, Graaff Reinet, Cradock, Tarkastad, Queenstown, Lady Frere, Cala, Elliot, Ugie, Maclear, Mount Fletcher to Matatiele and return along the same route. T5 Bellville - Umtata From Bellville Station Transport Interchange off Bellrail Road, left into Bellrail Road, right into Charl Malan Street, left into Voortrekker Road, right into Durban Road, (No pick up and drop offs) right onto N1 offramp onto the N1, via Paarl, Worcester, Laingsburg, Beaufort West, Aberdeen, Graaff Reinet, Middelburg, Steynsburg, Cradock, Sada, Queenstown, Lady Frere, Cofimvaba, Tsomo, Engcobo, Dordrecht, Indwe, Ugie, Maclear, Tsolo, Qumbu, Mount Frere, Mount Fletcher, Matatiele, Kokstad, Pearston, Adelaide, Fort Beaufort, Alice, Peddie, King Williamstown, East London, Butterworth, Centane, Idutywa, Willowvale to Umtata and return along the same route.

T6 Bellville - King Williams Town

From Bellville Station Transport Interchange off Bellrail Road, left into Bellrail Road, right into Charl Malan Street, left into Voortrekker Road, right into Durban Road, (No pick up and drop offs) right onto N1 off-ramp onto the N1, via Paarl, Worcester, Laingsburg, Beaufort West, Aberdeen, Graaff Reinet, Cradock, Tarkastad, Queenstown, Cathacart, Stutterheim to King Williams Town and return along the same route. T7 Bellville - Sterkspruit

From Bellville Station Transport Interchange off Bellrail Road, left into Bellrail Road, right into Charl Malan Street, left into Voortrekker Road, right into Durban Road, (No pick up and drop offs) right onto N1 off-ramp onto the N1, via Paarl, Worcester, Laingsburg, Beaufort West, Three Sisters, Richmond, Hanover, Venterstad, Burgersdorp, Aliwal North to Sterkspruit and return along the same route.

T8 Bellville - Lady Frere

From Bellville Station Transport Interchange off Bellrail Road, left into Bellrail Road, right into Charl Malan Street, left into Voortrekker Road, right into Durban Road, (No pick up and drop offs) right onto N1 off-ramp onto the N1, via Paarl, Worcester, Laingsburg, Beaufort West, Aberdeen, Graaff Reinet, Cradock, Tarkastad, Queenstown to Lady Frere and return along the same route. T10 Bellville - Idutywa

From Bellville Station Transport Interchange off Bellrail Road, left into Bellrail Road, right into Charl Malan Street, left into Voortrekker Road, right into Durban Road, (No pick up and drop offs) right onto N1 off-ramp onto the N1, via Paarl, Worcester, Laingsburg, Beaufort West, Aberdeen, Graaff Reinet, Cradock, Tarkastad, Queenstown, Cofimvaba, Tsomo, Ngqamakwe, Butterworth to Idutywa and return along the same route. T11 Bellville - Matatiele

From Bellville Station Transport Interchange off Bellrail Road, left into Bellrail Road, right into Charl Malan Street, left into Voortrekker Road, right into Durban Road, (No pick up and drop offs) right onto N1 off-ramp onto the N1, via Paarl, Worcester, Laingsburg, Beaufort West, Three Sisters, Richmond, Hanover, Middelburg, Steynsburg, Molteno, Dordrecht, Elliot, Ugie, Maclear, Mount Fletcher to Matatiele and return along the same route.

T3 Bellville - Matatiele

From Bellville Station Transport Interchange off Bellrail Road, left into Bellrail Road, right into Charl Malan Street, left into Voortrekker Road, right into Durban Road, (No pick up and drop offs) right onto N1 off-ramp onto the N1 via Paarl, Worcester, Laingsburg, Beaufort West, Aberdeen, Graaff Reinet, Middelburg, Steynsburg, Molteno, Dordrecht, Indwe, Elliot, Ugie, Maclear, Mount Fletcher to Matatiele and return along the same route. T12 Bellville - Cala ------From Bellville Station Transport Interchange off Bellrail Road, left into Bellrail Road, right into Charl Malan Street, left into Voortrekker Road, right into Durban Road, (No pick up and drop offs) right onto N1 off-ramp onto the N1, via Paarl, Worcester, Laingsburg, Beaufort West, Aberdeen, Graaf Reinet, Cradock, Tarkastad, Queenstown, Lady Frere to Cala and return along the same route. T13 Bellville - Willowvale _____ From Bellville Station Transport Interchange off Bellrail Road, left into Bellrail Road, right into Charl Malan Street, left into Voortrekker Road, right into Durban Road, (No pick up and drop offs) right onto N1 off-ramp onto the N1, via Paarl, Worcester, Laingsburg, Beaufort West, Aberdeen, Graaf Reinet, Cradock, Tarkastad, Queenstown, Cofimvaba, Tsomo, Ngqamakwe, Centane to Willowvale and return along the same route. T14 Bellville - Umtata ------From Bellville Station Transport Interchange off Bellrail Road, left into Bellrail Road, right into Charl Malan Street, left into Voortrekker Road, right into Durban Road, (No pick up and drop offs) right onto N1 offramp onto the N1, via Paarl, Worcester, Laingsburg, Beaufort West, Aberdeen, Graaff Reinet, Cradock, Tarkastad, Queenstown, Cofimvaba, Tsomo, Ngqamakwe, Centane, Willowvale, Idutywa, Elliotdale, Mqanduli to Umtata and return along the same route. J23 Bellville - East London From Bellville taxi rank into Charl Malan, right Voortrekker Road, right R300, left N2, proceed on N2 past Somerset West, Grabouw, Caledon, Riviersonderend, Riversdal, Mossel Bay, George, Knysna, Plettenberg Bay, Humansdorp, Port Elizabeth, Grahamstown into R72, along R72 to taxi rank in East London and return along the same route. G30 Bellville - Umtata _____ From taxi rank at Bellville, in Charl Malan Street, right into Voortrekker Street, left into R300, right in N1, along N1 to Beaufort West, right in R61, along R61 to Aberdeen, left in R57 to Graaff-Reinet, right in R62, in R61 to taxi rank in Umtata and back on the same route. M42 Bellville - East London ------From Bellville via Paarl, Worcester, Touwsriver, Laingsburg, Leeu Gamka, Beaufort West, Aberdeen, Pearston, Somerset East, Cookhouse, Adelaide, Fort Beaufort, Alice, Middeldrift, Keiskammahoek, King William's Town, Bisho to East London and return along the same route. Q74 Bellville - Ceres _____ From Bellville taxi rank Charl Malan road, Voortrekker Road, R300, N1, Klapmuts road to Wellington road, R303 past Hermon, Tulbagh, Wolsely to Ceres and return along the same route. Drop off only. R94 Bellville - Robertson From Bellville station transport interchange off Bellrail Road, left into Bellrail Road, right into Charl Malan Street, left into Voortrekker Road, right into Durban Road (no pick up & drop offs) right onto N1 off-ramp onto the N1 via Hoog street, left into Hoog Street via Worcester via R60 right into Robertson taxi rank and return along the same route.

U63 Bellville - Polokwane

From Bellville Station Transport, left into Bellrail Road, right Charl Malan, left into Voortrekker Road, right into Durban Road, right onto N1 Off - Ramp onto N1 proceed straight along the N1 to Paarl, Worcester, Laingsburg, Beaufort West, Three Sisters, Richmond, Hanover, Colesburg, Bloemfontein, Kroonstad, Johannesburg, Pretoria to Polokwane and return along the same route. U64 Bellville - Durban

From Bellville Station Transport, left into Bellrail Road, right Charl Malan, left into Voortrekker Road, right into Durban Road, right onto N1 Off - Ramp onto N1 proceed straight along the N1 to Paarl, Worcester, Laingsburg, Beaufort West, Richmond, Hanover, Middelburg, Steynsburg, Molteno, Dodrecht, Indwe, Elliot, Ugie, Maclear, Mount Fletcher, Matatiele, Kokstad to Durban and return along the same route.

OP.8313865. (2) BUSIKA KHIMISH K ID No 6602195688087. (3) District: WYNBERG. Postal address: 4284 SOMTSUEWU STREET, OLD CROSS ROADS, NYANGE EAST, 7755 c/o CATA EYONA CORNER NY1 AND NY 135, GUGULETHU, 7785. (4) Additional Authority, Permit No. 1806956/0 from BUSIKA KHIMISH K (14 x passengers, district: WYNBERG). (5) 1 x 14 passengers. (6) The conveyance of taxi passengers. (7) Authority:

Permit No. 1806956/0

D16 Guguletu - Cape Town

J80 Guguletu - Killarney Via Melkbosstrand

Additional Authority

-----C15 Guguletu - Sea Point

From Eyona taxi rank at Guguletu, right into Ny1, left into Ny3, left into Ny78, back into Ny3, left into Ny1, left into Ny75, right into Ny72, right into Lansdowne Road, right into Duinefontein Road, left into N2 which becomes Settlers Way, along Eastern Boulevard, left into Oswald Pirow Road, right to drop-off at Top Deck Cape Town railway station, left into Oswald Pirow Road, left into Hertzog Boulevard, left into Heerengracht, right into Hans Strydom Avenue, left into Buitengracht Street, right into Somerset Road, along Somerset Road which becomes Main Road to Regent Street Sea Point (drop-off only) and return along the same route. Subject to the condition that on the return trip passengers may only be picked up at Top Deck Cape Town railway station. M74 Guguletu - Mowbray From taxi rank at Eyona, right into Nyl, left into Klipfontein Road, along Klipfontein Road which becomes Durban Road into Peters Road at the Eastern Side of Mowbray and return. K36 Guguletu - Killarney

From Eyona taxi rank, right into Ny1, left into Klipfontein Road, right into Duinefontein Road, left into N2, right into Vanguard Drive, right into Viking Way, left into Showground Avenue and drop-off, back to Showground Avenue, right into Viking Way, right into Vanguard Drive, join and continue with N7, left Bosmansdamweg, left into Century Avenue and drop-off at Ratanga Junction, return back to Century Avenue join and proceed with Montague Drive, right at Koeberg Road, left into Blaauwberg, proceed along Marine Drive to Melkbosstrand, proceed over the R27, West Coast Road to N7, right into N7, along N7 to Potsdam Road, right into Potsdam Road, along Potsdam Road to taxi rank at Killarney and return from Killarney right Koeberg Road, left Plattekloof Road, right N7 continue and join Vanguard Drive, left N2, left Duinefontein, right Ny1, left Ny108, right Ny6, left Ny5, right Ny78, right into Ny3a, right into Ny1, right into Eyona rank. P65 Guguletu - Athlone

From Guguletu Eyona taxi rank, right into Ny1, left into Ny108, which becomes Klipfontein Road, turn right into Dobson Street, into Athlone and return the same route. C16 Guguletu - Cape Town

From Eyona taxi rank at Guguletu, right into Ny1, left into Klipfontein Road, right into Duinefontein Road, left into N2 which becomes Settlers Way, along Eastern Boulevard, left into Oswald Pirow Road, right to Top Deck Cape Town railway station and return along the same route.

OP.8314204. (2) Wehr John Andrew JA ID No 5002285062080. (3) District: STRAND. Postal address: 59 Rubensweg, Macassar, Macassar, 7130. (4) NEW APPLICATION. (5) 1 x 14 passengers. (6) The conveyance of other. (7) Authority: Scholar service

The conveyance of learners from their residences situated in Macassar and Firgrove to their respective schools namely Hottentots Holland High School, Somerset West Methodist Primary School and Gordon High School in Somerset West and return as per timetable. Timetable:

Mornings: 06h00 to 08h00 Afternoon: 12h00 to 16h00 Charter service

From pick-up points situated within a radius of 35 kilometres from place of business situated at 59 Rubens Road, Macassar to points within the Republic of South Africa and return along the same route.

```
738 Middelpos Saldanha - Saldanha
------
739 Middelpos Saldanha - Saldanha
_____
E75 Saldanha - Cape Town
_____
H88 Saldanha - Langebaan
J41 Vredenburg - Engcobo
------
J42 Vredenburg - Mount Fletcher
Additional Authority
_____
L51 Saldanha - Willowvale
-------
From Saldanha proceed to Vredenburg cross Langebaan Road, Hopefield,
```

Moorreessburg, Riebeeck West, Tulbach cross Ceres, Laingsburg, Leeu Gamka, Beuafort West proceed to Aberdeen, Graaf Reinet, Cradock, Tarkastad, Queenstown, Cofimvaba cross Tsomo, Butterworth, Idutywa proceed to Willowvale and return along the same route. 079 Vredenburg - Port Elizabeth

From Vredenburg to Langebaan Road, Hopefield ,Malmesbury, Paarl, Swellendam, Riviersonderend, Albertina, Mosselbay, George, Knysna, Plettenberg Bay, Humansdorp, Port Elizabeth and return along the same route.

OP.8314330. (2) Premium Care Holdings P ID No 201509257107. (3) District: PAARL. Postal address: 6 School Street, Northern Paarl, Northern Paarl, 7646. (4) Additional authority, Permit No. 1843604/0 from Premium Care Holdings P (6 x passengers, district: PAARL). (5) 1 x 6 passengers. (6) The conveyance of other. (7) Authority:

Permit No. 1843604/0

Staff Services -----Additional authority

Charter service (Transportation of patients of St Stephen Oncology Centre)

_ _

From place of business situated at 6 School Street, Northern Paarl to points within the Western Cape and return.

E80 Kuwait - Makaza E74 Khayelitsha - Table View Additional Authority L80 Khayelitsha - Willowvale From taxi rank at the trek garage in Lansdowne Road Khayelitsha, left into Mew Way, left onto R300, onto N1 along N1 to Beaufort West, into Donkin Street, right into Voortrekker Street, into R61, along R61 to Aberdeen, left onto R57 to Graaff Reinet, then along the R61 to Queenstown, Cofimvaba, Tsomo, Ngqamakhwe, Butterworth, Idutywa straight to Willowvale and return.

537 Khayelitsha - East London

From the Trek Garage in Lansdowne Road Khayelitsha, left into Mew Way, left onto N2, left onto R300, onto N1, along N1 until Beaufort West, right into R61, along R61 towards Graaff Reinette, turn right to Port Elizabeth, through Jansenville, Somerset East, Adelaide, Fort Beaufort, Madala, Alice, King Williams Town to East London and return along the same route.

C38 Khayelitsha - Queenstown

From the taxi rank at the trek garage in Lansdowne Road Khayelitsha, left into Mew Way, left onto R300, onto N1, along N1 to Beaufort West, into Donkin Street, right into Voortrekker Street, into R61, along R61 to Aberdeen, left onto R57 to Graaff Reinet, then along the R61 to Queenstown, right into Robertson Road, right into Calderwood Street to taxi rank in Calderwood Street Queenstown and return along the same route.

F55 Khayelitsha - King Williamstown

From taxi rank at the trek garage in Khayelitsha, into Lansdowne Road, left into Mew Way, right onto N2, along N2 to King Williamstown and return along the same route. L79 Khayelitsha - Lady Frere

From taxi rank at the trek garage in Lansdowne Road Khayelitsha, left into Mew Way, left onto R300, onto N1 along N1 to Beaufort West into Donkin Street, right into Voortrekker Street, into R61, along R61 to Aberdeen, left onto R57 to Graaf Reinet, then along the R61 to Queenstown, straight to Lady Frere and return the same route. E9 Khayelitsha - East London

From taxi rank at the trek garage in Khayelitsha, into Lansdowne Road, left into Mew Way, right onto N2, along N2 to King Williamstown, along N2 to the Amalinda off-ramp in East London, proceed along the off-ramp to the Stop Street, turn right into Voortrekker Road and proceed along Voortrekker Road which becomes Amalinda Main Road to the Frere Hospital, turn right into Lennox Road and proceed to the 4 way stop at the Oriental Plaza, proceed along Milner Road to the Stop Street, turn right into St. John's Road to the robot, then turn left into North West Express Way, proceed along North West Express Way which becomes Buffalo Street, turn into East London taxi city rank and return. E98 Khayelitsha - Umtata

From the taxi rank at the trek garage in Lansdowne Road Khayelitsha, left

into Mew Way, left onto R300, onto N1, along N1 to Beaufort West, into Donkin Street, right into Voortrekker Street, into R61, along R61 to Aberdeen, left onto R57 to Graaff Reinet, then along the R61 to Queenstown, right into Robertson Road, right into Calderwood Street to taxi rank in Calderwood Street Queenstown, into R61 to taxi rank in Umtata and return along the same route. O60 Khayelitsha - Mdantsane

From Khayelitsha left into Mew Way, left onto R300, right onto N1 along N1 to Beaufort West right onto R61 to Aberdeen, right onto R63 to Keiskammahoek, proceed along R352 to Tandala, left onto N2 to King Williams Town, right into Wellington Street to taxi rank in King Williams Town, Mdantsane and return the same route.

O61 Khayelitsha - Mdantsane

From Khayelitsha left into Mew Way, right onto N2, past Somerset West, Grabouw, Caledon, Swellendam, Riversdale, George, Knysna, Humansdorp, Port Elizabeth, Grahamstown to Fish River near Peddie and Ray to King Williams Town Mdantsane and return the same route. E97 Khayelitsha - Mdantsane

From taxi rank at the trek garage in Khayelitsha, into Lansdowne Road, left into Mew Way, right onto N2, along N2 to Port Elizabeth, into R72, along R72 to taxi rank in Mdantsane and return along the same route. Subject to the condition that on the forward journey no passengers are picked -up after leaving Khayelitsha and on the return journey no passengers are dropped-off before reaching Khayelitsha. M51 Khayelitsha - Matatiele

From taxi rank at the trek garage in Lansdowne Road Khayelitsha, left into Mew-Way, left onto R300, onto N1 along N1 to Beaufort West, into Donkin Street, right into Voortrekker Street, into R61 to Aberdeen, left onto R57 to Graaf Reinet, left onto N10 to Middelburg, left onto R58 to Steynsburg, Molteno, Dordrecht, Elliot, Indwe, Maclaer, Mount Fletcher straight to Matatiele and return the same route. E20 Khayelitsha - Tsolo

From taxi rank at the trek garage Khayelitsha, into Lansdowne Road, left into Mew Way, left onto N2, along N2, left onto R300 towards N1, onto N1, along N1 to Richmond, right onto R398, along R398 to Middelburg, onto R56, along R56 to Indwe, right onto R396, along R396 to taxi rank at Tsolo and return along the same route. F61 Khayelitsha - Telle Bridge

From taxi rank at trek garage in Lansdowne Road Khayelitsha, left into Mew Way, left onto N2, along N2 to R300, onto R300 to N1, onto N1 to Colesberg, right onto R58 to Lady Grey, right onto R393 to Sterkspruit onto Palmiet at Telle Bridge and return along the same route. Khayelitsha - East London

From Khayelitsha, left onto R300, onto N1, along N1, to Beaufort West, right into R61 towards Graaf Reinet, Peaston, through Jansenville, Somerset, Bisho, Mdantsane, East London and return the same route.

OP.8314402. (2) Gagela Mziwamadoda Alfred ID No 5205135682086. (3) District: KUILSRIVIER. Postal address: P O Box 3004, Voorbrug, Delft, 7100. (4) Additional Authority, Permit No. 1758318/4 from Gagela Mziwamadoda Alfred (15 x passengers, district: KUILSRIVIER). (5) 1 x 15 passengers. (6) The conveyance of taxi passengers. (7) Authority: Permit No. 1758318/4 A97 Delft South - Bellville Additional Authority ------L80 Khayelitsha - Willowvale _____ From taxi rank at the trek garage in Lansdowne Road Khayelitsha, left into Mew Way, left onto R300, onto N1 along N1 to Beaufort West, into Donkin Street, right into Voortrekker Street, into R61, along R61 to Aberdeen, left onto R57 to Graaff Reinet, then along the R61 to Queenstown, Cofimvaba, Tsomo, Ngqamakhwe, Butterworth, Idutywa straight to Willowvale and return. 537 Khayelitsha - East London _____ From the Trek Garage in Lansdowne Road Khayelitsha, left into Mew Way, left onto N2, left onto R300, onto N1, along N1 until Beaufort West, right into R61, along R61 towards Graaff Reinette, turn right to Port Elizabeth, through Jansenville, Somerset East, Adelaide, Fort Beaufort, Madala, Alice, King Williams Town to East London and return along the same route. C38 Khayelitsha - Queenstown ------From the taxi rank at the trek garage in Lansdowne Road Khayelitsha, left into Mew Way, left onto R300, onto N1, along N1 to Beaufort West, into Donkin Street, right into Voortrekker Street, into R61, along R61 to Aberdeen, left onto R57 to Graaff Reinet, then along the R61 to Queenstown, right into Robertson Road, right into Calderwood Street to taxi rank in Calderwood Street Queenstown and return along the same route. F55 Khayelitsha - King Williamstown ------From taxi rank at the trek garage in Khayelitsha, into Lansdowne Road, left into Mew Way, right onto N2, along N2 to King Williamstown and return along the same route. L79 Khayelitsha - Lady Frere _____ From taxi rank at the trek garage in Lansdowne Road Khayelitsha, left into Mew Way, left onto R300, onto N1 along N1 to Beaufort West into Donkin Street, right into Voortrekker Street, into R61, along R61 to Aberdeen, left onto R57 to Graaf Reinet, then along the R61 to Queenstown, straight to Lady Frere and return the same route. E9 Khayelitsha - East London From taxi rank at the trek garage in Khayelitsha, into Lansdowne Road, left into Mew Way, right onto N2, along N2 to King Williamstown, along N2 to the Amalinda off-ramp in East London, proceed along the off-ramp to the Stop Street, turn right into Voortrekker Road and proceed along Voortrekker Road which becomes Amalinda Main Road to the Frere Hospital, turn right into Lennox Road and proceed to the 4 way stop at the Oriental Plaza, proceed along Milner Road to the Stop Street, turn right into St. John's Road to the robot, then turn left into North West Express Way, proceed along North West Express Way which becomes Buffalo Street, turn into East London taxi city rank and return. E98 Khayelitsha - Umtata _____

From the taxi rank at the trek garage in Lansdowne Road Khayelitsha, left into Mew Way, left onto R300, onto N1, along N1 to Beaufort West, into Donkin Street, right into Voortrekker Street, into R61, along R61 to Aberdeen, left onto R57 to Graaff Reinet, then along the R61 to Queenstown, right into Robertson Road, right into Calderwood Street to taxi rank in Calderwood Street Queenstown, into R61 to taxi rank in Umtata and return along the same route.

060 Khayelitsha - Mdantsane

From Khayelitsha left into Mew Way, left onto R300, right onto N1 along N1 to Beaufort West right onto R61 to Aberdeen, right onto R63 to Keiskammahoek, proceed along R352 to Tandala, left onto N2 to King Williams Town, right into Wellington Street to taxi rank in King Williams Town, Mdantsane and return the same route. O61 Khayelitsha - Mdantsane

From Khayelitsha left into Mew Way, right onto N2, past Somerset West, Grabouw, Caledon, Swellendam, Riversdale, George, Knysna, Humansdorp, Port Elizabeth, Grahamstown to Fish River near Peddie and Ray to King Williams Town Mdantsane and return the same route.

E97 Khayelitsha - Mdantsane

From taxi rank at the trek garage in Khayelitsha, into Lansdowne Road, left into Mew Way, right onto N2, along N2 to Port Elizabeth, into R72, along R72 to taxi rank in Mdantsane and return along the same route. Subject to the condition that on the forward journey no passengers are picked -up after leaving Khayelitsha and on the return journey no passengers are dropped-off before reaching Khayelitsha. M51 Khayelitsha - Matatiele

From taxi rank at the trek garage in Lansdowne Road Khayelitsha, left into Mew-Way, left onto R300, onto N1 along N1 to Beaufort West, into Donkin Street, right into Voortrekker Street, into R61 to Aberdeen, left onto R57 to Graaf Reinet, left onto N10 to Middelburg, left onto R58 to Steynsburg, Molteno, Dordrecht, Elliot, Indwe, Maclaer, Mount Fletcher straight to Matatiele and return the same route. E20 Khayelitsha - Tsolo

From taxi rank at the trek garage Khayelitsha, into Lansdowne Road, left into Mew Way, left onto N2, along N2, left onto R300 towards N1, onto N1, along N1 to Richmond, right onto R398, along R398 to Middelburg, onto R56, along R56 to Indwe, right onto R396, along R396 to taxi rank at Tsolo and return along the same route.

F61 Khayelitsha - Telle Bridge

From taxi rank at trek garage in Lansdowne Road Khayelitsha, left into Mew Way, left onto N2, along N2 to R300, onto R300 to N1, onto N1 to Colesberg, right onto R58 to Lady Grey, right onto R393 to Sterkspruit onto Palmiet at Telle Bridge and return along the same route. Khayelitsha - East London

From Khayelitsha, left onto R300, onto N1, along N1, to Beaufort West, right into R61 towards Graaf Reinet, Peaston, through Jansenville, Somerset, Bisho, Mdantsane, East London and return the same route.

OP.8314421. (2) KLINK CHARLTON VICTOR CV ID No 7004165240081. (3) District: WORCESTER. Postal address: TAAMBAY STRAAT 23, ROODEWAL,

WORCESTER, 6850. (4) NEW APPLICATION. (5) 1 x 15 passengers. (6) The conveyance of taxi passengers. (7) Authority: H65 Rawsonville - Slanghoek _____ From Rawsonville Post Office into Riebeeck Street left onto the DR1398 route cross the old N1 to Slanghoek and return. H66 Rawsonville - Voorsorg - Louwshoek ------From Rawsonville Post Office cross into Riebeeck Street onto the R43 Worcester Road, right with DR1389 to Voorsorg and Louwshoek and return. H67 Rawsonville - Goudini ------From Rawsonville Post Office cross into Riebeeck Street cross into old N1 till Main road 298 Goudini and return. H68 Rawsonville - Worcester _____ From Rawsonville Post Office into Riebeeck Street to Worcester with R43 which becomes Durban Street right into grey Street to taxi rank at Munniks Engin Centre, Worcester and return. 972 Worcester - Worcester _____ From taxi rank at Munnikenjin Centre Worcester to Blochs into Durban Street to OK Bazaars into Main Street into Grey Street left into Allister Road straight into West Minister Street left into Excelsior Road right into Fischer Street right into Mark Street right into Daniel Street left into Springveld Street left Neetling Street left into Huysteen Street right into Viljoen Street left into Hoog Street and return to Munniksenjin Centre return into Durban Street down into Le Seuer Street right into Sampson Street into Villiersdorp Road right into Albatros Street left into Fisant Street right into Albatros Street left into Villiersdorp Road right into Durban Street and return to Munniksenjin Centre. A87 Worcester - Bellville _____ From taxi rank at Tulbach Street into Trappe Street right into Trappe Street till N1 intersection left onto N1 along N1 through the tunnel till Bellville/Durbanville turn off left into into Durban Road along Durban Road left into Stasie Road till taxi rank at Bellville and return along the same route. OP.8314433. (2) MBAMBO ANDILE CHRISTOPHER AC ID No 7208245540085. (3) District: KUILSRIVIER. Postal address: NO 30 MBANE STREET, EXTENSION 4, MFULENI, 7100 C/O MR P MLOTYWA P O BOX 12, MAIN ROAD, MFULENI, 7100. (4) NEW APPLICATION. (5) 1 x 15 passengers. (6) The conveyance of taxi passengers. (7) Authority: 407 Mfuleni - Khayelitsha _____ From taxi rank at Main Road Mfuleni, right into Eerste River Way, right into Spine Road, right into Lansdowne Road, into taxi rank at Site C Khayelitsha and return along the same route. OP.8314446. (2) GWE SICELO S ID No 4212105190083. (3) District: PAARL. Postal address: M162 MOHANJANE STREET, MBEKWENI, PAARL, 7626. (4) NEW APPLICATION. (5) 1 x 15 passengers. (6) The conveyance of taxi passengers. (7) Authority: 642 Mbekweni - Indwe -----

From Taxi rank in Mbekweni, into Mphakalasi Street, into Phokeng Street,

right into R101, left into Jan Van Riebeeck, right into Huguenot Station to Klein Drakenstein Road, right into Springbok B P Garage, into N1, along N1 to Hanover, right into R32 to Middelburg, into R56 to Lady Frere, into R396 to Indwe and return along the same route. 643 Mbekweni - King Williams Town

From Taxi rank in Mbekweni, into Mphakalasi Street, right into Phokeng Street, left into Drommedaris Street, into Oosbosch Street, left into Bergriver Boulevard, right into Lady Grey Street, left into Waterkant Street, into Nuwe Street, into Breda Street, into R303, into N1 to Worcester, into High Street, right into R60 to Ashton, right at Swellendam turn-off, along to Swellendam, left into N2, along N2 to King Williams Town and return along the same route.

A7 Mbekweni - Queenstown

From taxi rank in Mbekweni, right into Mphakalasi Street, right into Mafila Street, left into Sand Street, right at Max Garage, right onto R303, onto N1, along N1 to Beaufort West, into Donkin Street, right into Voortrekker Street, onto R61, along R61 to Aberdeen, left onto R57 to Graaff Reinet, into Kollege Street to Church Street Graaff Reinet, right to Caledon Street, along R57, then along the R61 to Cradock, into Mortimer Street Cradock, along R32 to Cookhouse, back along R32 to Cradock, then along R61 to Queenstown, right into Robertson Road, right into Calderwood Street to taxi rank in Calderwood Street Queenstown and return along the same route.

A8 Mbekweni - Coffee Bay

From taxi rank in Mbekweni, right into Mphakalasi Street, right into Mafila Street, left into Sand Street, right at Max Garage, right onto R303, onto N1, along N1 to Beaufort West, into Donkin Street, right into Voortrekker Street, into R61, along R61 to Aberdeen, left onto R57 to Graaff Reinet, into Kollege Street to Church Street Graaff Reinet, right to Caledon Street, along R57, then along the R61 to Cradock, into Mortimer Street Cradock, along R32 to Cookhouse, back along R32 to Cradock, then along R61 to Queenstown, right into Robertson Road, right into Calderwood Street to Taxi rank in Calderwood Street Queenstown, right into Cathcart Road, along R61 through Cofimvaba, Encobo, Umtata to Coffee Bay and return along the same route.

A9 Mbekweni - Umtata

From taxi rank in Mbekweni, right into Mphakalasi Street, right into Mafila Street, left into Sand Street, right at Max Garage, right onto R303, left onto R44, along R44 to Somerset West, onto N2, along N2 to Shell Ultra City Umtata and return along the same route. A10 Mbekweni - Cala

From taxi rank in Mbekweni, right into Mphakalasi Street, right into Mafila Street, left into Sand Street, right at Max Garage, right onto R303, onto N1, along N1 to Beaufort West, into Donkin Street, right into Voortrekker Street, onto R61, along R61 to Graaff Reinett, along R63 to Dimbaza, onto N2 to King William's Town, along R30 to Queenstown, along R393 to Cala and return along the same route.

I13 Mbekweni - Umzimkhulu

From Mbekweni taxi rank left into Mohajane Street, right into Sand Street, right into R44, turn left into R43, turn right into N1 to Hanover, turn right into R32 to Middelburg, turn left into R56 through Kokstad to Umzimkhulu in Main Street, turn left to Uncedo Service taxi rank at Umzimkhulu and return with the same route. I14 Mbekweni - Centane

From Mbekweni taxi rank, left into Mohajane Street, turn left into Madikane Street, right into Sand Street, turn right into R44 in Jan van Riebeeck Road, turn left into Drakenstein Road, turn right at Spes Bona Garage, and turn left into N1 to Beaufort West in Donkin Street, right into Voortrekker Road, left into R61 along R61 to Aberdeen, Keep left into N1 to Graaff Reinet along N9 turn right into R32 on way to Cookhouse, turn left into R61 to Cradock into Motimmer Street, Cradock turn right to R32 on the way to Cookhouse turn left into R61, turn right into N1 turn left into N2, turn left into Centane Road to Centane through Main Street, turn left into Uncedo Service Taxi Association and return with the same route. K51 Mbekweni - Sterkspruit

From Mbekweni taxi rank, left into Mphakalasi Street, left into Ntshamba Street, left into Drommedaris Road, right into Oosbosch Street, left into Bergriver Boulevard Street, left into Lady Grey Street, turn left into Main Street turn left into N1 via Worcester, Touwsriver, Laingsburg, Beaufort West into Donkin Street and turn left joining N1 national road at Colesberg turn right into R58 via Burgersdorp, Aliwal North on the way to Lady Grey turn left into R392 to Sterkspruit through main street, turn left into Sterkspruit taxi rank and return with the same route. All Mbekweni - Mount Fletcher

From taxi rank in Mbekweni, right into Mphakalasi Street, right into Mafila Street, left into Sand Street, right at Max Garage, right onto R303, onto N1, along N1 to Hanover, right onto R32 to Middleburg, along the R56 to Maclear, right on R396 to Tsolo, left onto N2 to Harding, return onto N2 to Kokstad, onto R56 to Mount Fletcher and return along the same route.

K54 Mbekweni - Lusikisiki

From Mbekweni taxi rank, left into Mohajane Street, left into Madikane Street, right into Sand Street, right into Jan Van Riebeeck Road in R303, national road, left into N1 through Huguenot Tunnel along N1 to Beaufort West into Donkin Street, turn right into Voortrekker Road, into R61 to Aberdeen, turn left into R57 to Graaff Reinet into Kollege Street, through to Church Street, Graaff Reinet turn right into Caledon Street joining R57, turn, right to R61 to Cradock through Mortimer Street in Cradock along R32 to Cookhouse turn left to R61 To Tarkastad via Queenstown through Robertson Road, right into Calderwood Street, turn right into Cathcart Road, along R61 via Cofimvaba, Engcobo, Umtata, Libode, Port St Johns, left into Main Street at Lusikisiki taxi rank and return with the same route. K55 Mbekweni - Willowvale

From Mbekweni taxi rank left into Mphakalasi Street, left into Ntshamba Street left into Dromedaris Road, right into Oosbosch Street, left into Berg River Boulevard road, joining R101 Old Paarl Road at off ramp at Stellenbosch joining R101 turn left into N2 national road via George, Knysna, Port Elizabeth, King William's Town, Butterworth, at Idutywa turn left with R34 to Willowvale turn left into main street in Willowvale taxi rank and return with the same. Charter From pick up points within a radius of 60 kilometres from place of business situated at M162 Mohanjane Street, Mbekweni, Paarl yo points within the Republic of South Africa and return.

OP.8314514. (2) Zevoli Cleaning ID No 200001791407. (3) District: VREDENBURG. Postal address: P.O.Box 18565, Sunward Park, Boksburg, 1460. (4) NEW APPLICATION. (5) 1 x 65 passengers. (6) The conveyance of own employees. (7) Authority: Staff service _____ The conveyance of staff from their places of residence situated in Saldanha, Louwville and Vredenburg to their workplace Zevoli Industrial Supplies Pty Ltd in Saldanha and return. Timetable _____ Monday - Friday: 06h00 - 07h00 16h00 - 18h00 OP.8314669. (2) STEVENS HEINRICH EMMANUEL HE ID No 6412195082087. (3) District: VREDENDAL. Postal address: 16 Lang straat, VREDENDAL, 8160. (4) NEW APPLICATION. (5) 1 x 14 passengers. (6) The conveyance of other. (7)Authority: Charter service _____

From pick up points within a radius of 50 kilometres from place of business situated at 16 Long Street, Vredendal to points situated within the Republic of South Africa and return.

614 No. 38964

This gazette is also available free online at www.gpwonline.co.za

616 No. 38964

Printed by and obtainable from the Government Printer, Bosman Street, Private Bag X85, Pretoria, 0001 Publications: Tel: (012) 748 6052, 748 6053, 748 6058 Advertisements: Tel: (012) 748 6205, 748 6209, 748 6210, 748 6211 Subscriptions: Tel: (012) 748 6054, 748 6055, 748 6057 Gedruk deur en verkrygbaar by die Staatsdrukker, Bosmanstraat, Privaatsak X85, Pretoria, 0001 Publikasies: Tel: (012) 748 6052, 748 6053, 748 6058 Advertensies: Tel: (012) 748 6205, 748 6209, 748 6210, 748 6211 Subskripsies: Tel: (012) 748 6054, 748 6055, 748 6057

This gazette is also available free online at www.gpwonline.co.za