

Government Gazette Staatskoerant

EPUBLIEK VAN SUID AFRIKA

Vol. 605

13 November November

2015

No. 39389

Part 1 of 6

N.B. The Government Printing Works will not be held responsible for the quality of "Hard Copies" or "Electronic Files" submitted for publication purposes





AIDS HELPLINE: 0800-0123-22 Prevention is the cure

IMPORTANT

Information

from Government Printing Works

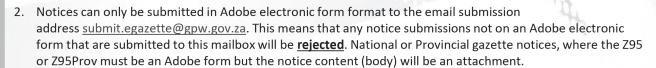
Dear Valued Customers,

Government Printing Works has implemented rules for completing and submitting the electronic Adobe Forms when you, the customer, submits your notice request.

Please take note of these guidelines when completing your form.

GPW Business Rules

1. No hand written notices will be accepted for processing, this includes Adobe forms which have been completed by hand.



- 3. Notices brought into GPW by "walk-in" customers on electronic media can only be submitted in Adobe electronic form format. This means that any notice submissions not on an Adobe electronic form that are submitted by the customer on electronic media will be <u>rejected</u>. National or Provincial gazette notices, where the Z95 or Z95Prov must be an Adobe form but the notice content (body) will be an attachment.
- 4. All customers who walk in to GPW that wish to submit a notice that is not on an electronic Adobe form will be routed to the Contact Centre where the customer will be taken through the completion of the form by a GPW representative. Where a customer walks into GPW with a stack of hard copy notices delivered by a messenger on behalf of a newspaper the messenger must be referred back to the sender as the submission does not adhere to the submission rules.
- 5. All notice submissions that do not comply with point 2 will be charged full price for the notice submission.
- 6. The current cut-off of all Gazette's remains unchanged for all channels. (Refer to the GPW website for submission deadlines www.gpwonline.co.za)
- 7. Incorrectly completed forms and notices submitted in the wrong format will be rejected to the customer to be corrected and resubmitted. Assistance will be available through the Contact Centre should help be required when completing the forms. (012-748 6200 or email info.egazette@gpw.gov.za)
- 8. All re-submissions by customers will be subject to the above cut-off times.
- 9. All submissions and re-submissions that miss the cut-off will be rejected to the customer to be submitted with a new publication date.
- 10. Information on forms will be taken as the primary source of the notice to be published. Any instructions that are on the email body or covering letter that contradicts the notice form content will be ignored.

You are therefore advised that effective from **Monday**, **18 May 2015** should you not comply with our new rules of engagement, all notice requests will be rejected by our new system.

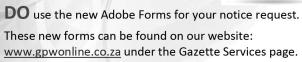
Furthermore, the fax number **012-748 6030** will also be <u>discontinued</u> from this date and customers will only be able to submit notice requests through the email address <u>submit.egazette@gpw.gov.za.</u>











DO attach documents separately in your email to GPW. (In other words, your email should have an Adobe Form plus proof of payment – 2 separate attachments – where notice content is applicable, it should also be a 3rd separate attachment)

DO specify your requested publication date.

DO send us the electronic Adobe form. (There is no need to print and scan it).



DON'T submit request as a single PDF containing all other documents, i.e. form, proof of payment & notice content, it will be **FAILED** by our new system.

DON'T print and scan the electronic Adobe form.

DON'T send queries or RFQ's to the submit.egazette mailbox.

DON'T send bad quality documents to GPW. (Check that documents are clear and can be read)

Form Completion Rules

No.	Rule Description	Explanation/example
1.	All forms must be completed in the chosen	GPW does not take responsibility for translation of notice
	language.	content.
2.	All forms must be completed in sentence case, i.e. No fields should be completed in all uppercase.	e.g. "The company is called XYZ Production Works"
3.	No single line text fields should end with any punctuation, unless the last word is an abbreviation.	e.g. "Pty Ltd.", e.g. Do not end an address field, company name, etc. with a period (.) comma (,) etc.
4.	Multi line fields should not have additional hard returns at the end of lines or the field itself.	This causes unwanted line breaks in the final output, e.g. • <u>Do not</u> type as: 43 Bloubokrand Street Putsonderwater 1923 • <u>Text should be entered</u> as: 43 Bloubokrand Street, Putsonderwater, 1923
5.	Grid fields (Used for dates, ID Numbers, Telephone No., etc.)	 Date fields are verified against format CCYY-MM-DD Time fields are verified against format HH:MM Telephone/Fax Numbers are not verified and allow for any of the following formats limited to 13 characters: including brackets, hyphens, and spaces 0123679089 (012) 367-9089
6.	Copy/Paste from other documents/text editors into the text blocks on forms.	 Avoid using this option as it carries the original formatting, i.e. font type, size, line spacing, etc. Do not include company letterheads, logos, headers, footers, etc. in text block fields.

important!







 Explanation/example Font type should remain as Arial Font size should remain unchanged at 9pt Line spacing should remain at the default of 1.0 The following formatting is allowed: Bold
 Italic Underline Superscript Subscript Do not use tabs and bullets, or repeated spaces in lieu of tabs and indents Text justification is allowed: Left Right Center Full Do not use additional hard or soft returns at the end of line/paragraphs. The paragraph breaks are automatically applied by the output software Allow the text to wrap automatically to the next line only use single hard return to indicate the next paragraph Numbered lists are allowed, but no special formatting is applied. It maintain the standard paragraph styling of the gazette, i.e. first line is indented.
_



You can find the **new electronic Adobe Forms** on the website

<u>www.gpwonline.co.za</u> under the

Gazette Services page.

For any **queries** or **quotations**, please contact the **eGazette Contact Centre** on 012-748 6200 or email info.egazette@gpw.gov.za

Disclaimer

Government Printing Works does not accept responsibility for notice requests submitted through the discontinued channels as well as for the quality and accuracy of information, or incorrectly captured information and will not amend information supplied.

GPW will not be held responsible for notices not published due to non-compliance and/or late submission.







DISCLAIMER:

Government Printing Works reserves the right to apply the 25% discount to all Legal and Liquor notices that comply with the business rules for notice submissions for publication in gazettes.

National, Provincial, Road Carrier Permits and Tender notices will pay the price as published in the Government Gazettes.

For any information, please contact the eGazette Contact Centre on 012-748 6200 or email <u>info.egazette@gpw.gov.za</u>

Contents

	Pag No
Transport, Department of	IVO.
Cross Border Road Transport Agency: Applications for Permits	
Menlyn	6
Applications concerning Operating Licences	
East London- G346	15
Goodwood	69
Johannesburg – B221	155
Port Elizabeth – GGECWD237	
Port Elizabeth – GGECWD238	255
Queenswood—Chris Hani District	324

CROSS-BORDER ROAD TRANSPORT AGENCY APPLICATIONS FOR PERMITS

Particulars in respect of applications for permits as submitted to the Cross-Border Road Transport Agency, indicating, firstly, the reference number, and then-

- (i) the name of the applicant and the name of the applicant's representative, if applicable;
- (iii) the applicant's postal address or, in the case of a representative applying on behalf of the applicant, the representative's postal address;
- (iv) the number and type of vehicles, including the carrying capacity of each vehicle; and
- (v) a full route description

Particulars concerning any existing authorization of the applicant must be available for scrutiny at the offices of the Agency.

In terms of the regulation 3 of the Cross-Border Road Transport Regulations, 1998, if any interested party wants to object to an application being granted, he or she has to do so by putting the reasons therefor in writing and handing over five copies thereof personally, or by posting them by registered post, to the Regulatory Committee, and so handing over or posting one copy thereof to the applicant or his or her representative, within 21 days of the publication in the Gazette.

MENLYN

Address to which representations must be submitted:

The Chief Executive Officer, PO Box 560, Menlyn, 0063 and the respective applicant.

Full particulars in respect of each applicant are open to inspection at the Regulatory Committee, Glen Manor Office Block, Building No 3, Frikkie de Beer Street, Menlyn, Pretoria, 0063.

O.P. 773753(2) CHAMBAL LJ I.N. 4058012520006(3) Regions: Republic of South Africa/Mozambique (4) C/O RUNGULANI-SALANI GAZA LONG DISTANCE TAXI ASSOCIATION (5) New Permit (6) 1 x 16 passenger Micro bus (7) Taxi Passengers and their personal effects from Mogwase Taxi Rank in Rustenburg, into Station Road, into President Avenue, pass Mabelapodi and Sun Village, onto the R556, onto the N4, onto the N1, onto the N4 pass Bronkhorstspruit, Witbank, Middelburg, Waterval Boven, Ngodwana, Nelspruit, Kaapmuiden, Malelane, Hectorspruit and Komatipoort to the RSA/Mozambique border at Lebombo/Ressano Garcia border post, onto the EN4, pass Moamba Tollgate, Matola Tollgate and Maputo onto the EN4 pass Macia, Xai-Xai, Inharrime and Maxixe to Massinga Taxi Rank in Mozambique. Return via the same route in reverse. Subject to the condition that on the forward journey passengers may only be picked up from Mogwase Taxi Rank in Rustenburg and set down at Massinga Taxi Rank and on the return journey passengers may be picked up from Massinga Taxi Rank and set down at Mogwase Taxi Rank, Rustenburg. No intermediate passengers may be conveyed on the route.

O.P. 773900(2) GOLDENSANDS 22 TRADING CC T/A ACACIA AFRICA I.N. 200400804423 (3) Regions: Republic of South Africa - Tourism (4) UNIT 4 23 KILLARNEY AVENUE KILLARNEY GARDENS CAPE TOWN 7551(5) New Permit (6) 1 x 27 passenger Midi-Bus (7) SOUTH AFRICA-SWAZILAND: Tourists and their personal effects from points within South Africa to points within Swaziland through the RSA/Swaziland border at (see list below); and/or tourists from points within Swaziland to points within South Africa through the Swaziland/RSA border at (see border post list below): South Africa/Swaziland: Mananga Border Gate; Jeppe's Reef/Matsamo; Josefsdal/Bulembu; Oshoek/Ngwenya; Waverley/Lunatsi; Nerston/Sandlane; Houtkop; Bothashoop/Gege; Onverwacht/Salitje; Mahamba; Emahlathini/Sicunusa; Golela/Lavumisa. SWAZILAND - MOZAMBIQUE: Tourists and their personal effects from points within Swaziland to points within Mozambique through the Swaziland/Mozambique border at border post (see list below); and/or tourists and their personal effects from points within Mozambique to points within Swaziland through the Mozambique/Swaziland border at (see border post list below): Swaziland/Mozambique: Lomahasha/Namaacha; Mhlumeni/Goba Fronteira. MOZAMBIQUE-MALAWI: Tourists and their personal effects from points within Mozambique to points within Malawi through the Mozambique/Malawi border at (see border post list below); and/or tourists and their personal effects from points within Malawi to points within Mozambique through the Malawi/Mozambique border at (see border post list below): Mozambique/Malawi: Ulongwe/Dedza; Zobue/Mwanza; Milange/Mulanje; Mandimba/Chiponde. MOZAMBIQUE-ZIMBABWE: Tourists and their personal effects from points within Mozambique to points within Zimbabwe through the Mozambique/Zimbabwe border at (see border post list below); and/or tourists and their personal effects from points within Zimbabwe to points within Mozambique through the Mozambique/Zimbabwe border at: (see border post list below): Mozambique/Zimbabwe: Chicualacuala/Sango; Espungabera/Mount Machipanda/Forbes-Mutare; Rotanda/Cashel; Cochemane/Nyamapanda; Mukumbura/Mukumbura; Zomba/Kanyemba. SOUTH AFRICA-MOZAMBIQUE: Tourists and their personal effects from points within South Africa to points within Mozambique through the RSA/Mozambique border at (see border post list below); and/or tourists and their personal effects from points within Mozambique to points within South Africa through the Mozambique/RSA border at (see border post list below): South Africa/Mozambique: Lebombo/Ressano Garcia; Kosi Bay (Tourist use only); Giriyondo (Tourist use only); Pafuri (Tourist use only). SOUTH AFRICA-ZIMBABWE: Tourists and their personal effects from points within South Africa to points within Zimbabwe through the RSA/Zimbabwe border at (see border post list below); and/or tourists and their personal effects from points within Zimbabwe to points within South Africa through the Zimbabwe/RSA border at (see border post list below): South Africa/Zimbabwe: Beit Bridge/Beit Bridge. ZIMBABWE-ZAMBIA: Tourists and their personal effects from points within Zimbabwe to points within Zambia through the Zimbabwe/Zambia border at (see border post list below); and/or tourists and their personal effects from points within Zambia to points within Zimbabwe through the Zambia/Zimbabwe border at (see border post list below): Zimbabwe/Zambia: Victoria Falls/Livingstone; Kariba; Chirundu. ZAMBIA-MALAWI: Tourists and their personal effects from points within Zambia to points within Malawi through the Zambia/Malawi border at (see border post list below); and/or tourists and their personal effects from points within Malawi to points within Zambia through the Malawi/Zambia border at (see border post list below): Zambia/Malawi: Chipata/Mchinga: Chitipa/Nyika Plateau. ZIMBABWE-BOTSWANA: Tourists and their personal effects from points within Zimbabwe to points within Botswana through the Zimbabwe/Botswana border at (see border post list below); and/or tourists and their personal effects from points within Botswana to points within Zimbabwe through the Botswana/Zimbabwe border at (see border post list below): Zimbabwe/Botswana: Kazungula/Kazungula Road; Pandamatenga; Plumtree/Ramokawebana. SOUTH AFRICA-BOTSWANA: Tourists and their personal effects from points within South Africa to points within Botswana through the RSA/Botswana border at (see border post list below); and/or tourists and their personal effects from points within Botswana to points within South Africa through the Botswana/RSA border at (see border post list below): South Africa/Botswana: Boshoek; Bray; Derdepoort/Sikwane; Gemsbok; Groblersbrug/Martin's Drift; Kopfontein/Tlokweng; Makgobistad; McCarthysrust; Middelputs; Makopong; Platjan/Baine's Drift; Pontdrift/Mashatu; Ramatlabama; Skilpadshek/Pioneer Gate; Stockpoort/Parr's Halt; Swartkoppiesfontein/Ramotswa; Zanzibar. BOTSWANA-ZAMBIA: Tourists and their personal effects from points within Botswana to points within Zambia through the Botswana/Zambia border at (see border post list below); and/or tourists and their personal effects from points within Zambia to points within Botswana through the Zambia/Botswana border at (see border post list below): Botswana/ Zambia: Kazungula Ferry/Kazungula Ferry; Ferry/Kazungula Ferry. **BOTSWANA-NAMIBIA**: Tourists and their personal effects from points within Botswana to points within Namibia through the Botswana/Namibia border at (see border post list below); and/or tourists and their personal effects from points within Namibia to points within Botswana through the Namibia/Botswana border at (see border post list below):

Botswana/Namibia: Ngoma Bridge/Ngoma; Shakawe/Muhembo; Buitepos/Mamuno. NAMIBIA-ZAMBIA: Tourists and their personal effects from points within Namibia to points within Zambia through the Namibia/Zambia border at (see border post list below); and/or tourists and their personal effects from points within Zambia to points within Namibia through the Zambia/Namibia border at (see border post list below): Namibia/Zambia: Katima Mulilo/Sesheke. SOUTH AFRICA-NAMIBIA: Tourists and their personal effects from points within South Africa to points within Namibia through the RSA/Namibia border at: (see border post list below); and/or tourists and their personal effects from points within Namibia to points within South Africa through the Namibia/RSA border at (see border post list below): South Africa/Namibia: Klein Menasse/Rietfontein; Nakop/Ariamsvlei; Noenieput; Onseepkans/Velloorsdrift; Vioolsdrift/Noordoewer; Mata-Mata (Tourist use only); Welverdiend; Sendelingsdrif (Tourist use only). SOUTH AFRICA-LESOTHO: Tourists and their personal effects from points within South Africa to points within Lesotho through the RSA/Lesotho border at: (see border post list below); and/or tourists and their personal effects from points within Lesotho to points within South Africa through the Lesotho/RSA border at (see border post list below): South Africa/Lesotho: Caledonspoort; Ficksburg Bridge/Maputsoe; Makhaleen Bridge; Maseru Bridge; Monantsa's Pass; Ongeluksnek; Peka Bridge; Qacha's Nek; Ramatseliso's Gate; Sani Pass; Sepapu's Gate; Bushman's Nek/Nkonkoana; Tele Bridge; Van Rooyen's Gate/Mafeteng. General Condition: Any tour conducted in terms of this permit and route description must start and/or end within the Republic of South Africa.

- O.P. 774009(2) SITOE JS I.N. 40242CCZX0003(3) Regions: Republic of South Africa/Mozambique (4) C/O HLANGANANI SOWETO- MOZAMBIQUE TAXI ASSOCIATION 216 2ND FLOOR CITY CENTRE BLDG LUTTING STREET ROODEPOORT 1725 (5) New Permit (6) 1 x 16 passenger Micro bus (7) Taxi Passengers and their personal effects from Ebareni Rank in Eben Cuyler Drive, Diepkloof, into Immink Drive, onto the Soweto Highway, onto the N12, onto the N4 pass Witbank, Nelspruit and Malelane to the RSA/Mozambique Border at Lebombo/Ressano Garcia Border Post, onto the EN4 pass Moamba Tollgate, Matola Tollgate and Maputo onto EN1 pass Macia, Xai-Xai, Inharrime, and Maxixe to Massinga Taxi Rank. Return via the same route in reverse. Subject to the condition that on the forward journey passengers may be picked up only from Ebareni Taxi Rank and set down at Massinga Taxi Rank in Mozambique and that on the return journey passengers may be picked up only from Massinga Taxi Rank and set down at Ebareni Taxi Rank. No intermediate passengers may be conveyed on route.
- O.P. 774010(2) NGOBENI E I.N. 6510205860085(3) Regions: Republic of South Africa/Mozambique (4) C/O HLANGANANI SOWETO- MOZAMBIQUE TAXI ASSOCIATION 216 2ND FLOOR CITY CENTRE BLDG LUTTING STREET ROODEPOORT 1725(5) New Permit (6) 1 x 22 passenger Midi-Bus (7) Taxi Passengers and their personal effects from Ebareni Rank in Eben Cuyler Drive, Diepkloof, into Immink Drive, onto the Soweto Highway, onto N12, onto the N4 pass Witbank, Nelspruit and Malelane to the RSA/Mozambique Border at Lebombo/Ressano Garcia Border Post, onto the EN4 pass Moamba Tollgate, Matola Tollgate and Maputo onto EN1 pass Macia, Xai-Xai, Inharrime, and Maxixe to Massinga Taxi Rank. Return via the same route in reverse. Subject to the condition that on the forward journey passengers may be picked up only from Ebareni Taxi Rank and set down at Massinga Taxi Rank in Mozambique and that on the return journey passengers may be picked up only from Massinga Taxi Rank and set down at Ebareni Taxi Rank. No intermediate passengers may be conveyed on route.
- O.P. 774033(2) SANI PASS TOURS CC I.N. 200310846323(3) Regions: Republic of South Africa Tourism Lesotho (4) PO BOX 548 UNDERBERG KZN 3257(5) New Permit (6) 1 x 11 passenger Micro bus (7) Tourists and their personal effects from: SOUTH AFRICA-LESOTHO: Tourists and their personal effects from points within South Africa to points within Lesotho through the RSA/Lesotho border at (see border post list below); and/or Tourists and their personal effects from points within Lesotho to points within South Africa through the Lesotho/RSA border at (see border post list below): South Africa/Lesotho: Caledonspoort/Caledonspoort Ficksburg Bridge/Maputsoe Makhaleen Bridge/Makhaleen Bridge Maseru Bridge/Maseru Bridge Monantsa's Pass/Monantsa's Pass Ongeluksnek/Ongeluksnek Peka Bridge/Peka Bridge Qacha's Nek/Qacha's Nek Ramatseliso's Gate/Ramatseliso's Gate Sani Pass Sepapu's Gate/Sepapu's Gate Bushman's Nek/Nkonkoana Tele Bridge/Tele Bridge Van Rooyen's Gate/Mafeteng General Conditions: Any tour conducted in terms of this permit and route description must start and/or end within the Republic of South Africa.
- O.P. 774041(2) NGWENYA J I.N. 6901036198086(3) Regions: Republic of South Africa/Mozambique (4) C/O TSHWANE CROSS-BORDER TAXI ASSOCIATION PO BOX 576 DENNEBOOM 0160(5) New Permit-AMENDMENT OF ROUTE (6) 1 x 14 passenger Micro bus (7) EXISTING ROUTE: Taxi Passengers and their personal effects from Belle-Ombre Taxi Rank into Boom Street, turn into Schubart Street, turn into Bosman Street turn right into Skinner Street, turn right into Schoeman Street continue onto the N4 Highway pass Bronkhorstspruit, Witbank, Middelburg, Belfast, Machadodorp, Nelspruit, Kaapmuiden, Malelane, Hectorspruit and Komatipoort to the RSA/Mozambique border at Lebombo/Ressano Garcia border post onto the EN4 pass Moamba Tollgate ,Maputo onto EN1 Pass Macia, Xai-Xai , Inharrime and Maxixe Massinga Taxi Rank, return via the same route in reverse. Subject to the condition that on the forward journey passengers may only be picked up from Belle-Ombre Taxi Rank in Pretoria and set down at Massinga Taxi Rank in Mozambique and that on the return journey and that passengers may only be picked up from Massinga Taxi Rank in Mozambique and set down at Belle-Ombre Taxi Rank in Pretoria. No intermediate passengers may be conveyed on the route. AMENDMENT OF ROUTE: Taxi Passengers and their personal effects from 7TH Avenue and Barber Street, Marabastad, into Boom Street, into Schubart Street, into Schoeman Street, onto the N4 Highway pass Bronkhorstspruit, Witbank, Middelburg, Belfast,

Machadodorp, Nelspruit, Kaapmuiden, Malelane, Hectorspruit and Komatipoort to the RSA/Mozambique border at Lebombo/Ressano Garcia Border Post pass Macia and Xai-Xai to Massinga Taxi Rank. Return via the same route in reverse. Subject to the condition that on the forward journey passengers may only be picked up from 7TH Avenue and Barber Street, Marabastad and set down at Massinga Taxi Rank in Mozambique and that on the return journey passengers may only be picked up from Massinga Taxi Rank in Mozambique and set down at 7TH Avenue and Barber Street, Marabastad. No intermediate passengers may be conveyed on the route.

- O.P. 774042(2) COSSA J F I.N. 7001126494187(3) Regions: Republic of South Africa/Mozambique (4) C/O TSHWANE CROSS-BORDER TAXI ASSOCIATION PO BOX 576 DENNEBOOM 0160(5) New Permit-AMENDMENT OF ROUTE (6) 1 x 24 passenger Midi-Bus (7) EXISTING ROUTE: Taxi Passengers and their personal effects from Belle-Ombre Taxi Rank into Boom Street, turn into Schubart Street, turn into Bosman Street turn right into Skinner Street, turn right into Schoeman Street continue onto the N4 Highway pass Bronkhorstspruit, Witbank, Middelburg, Belfast, Machadodorp, Nelspruit, Kaapmuiden, Malelane, Hectorspruit and Komatipoort to the RSA/Mozambique border at Lebombo/Ressano Garcia border post onto the EN4 pass Moamba Tollgate, Maputo onto EN1 Pass Macia, Xai-Xai, Inharrime and Maxixe Massinga Taxi Rank, return via the same route in reverse. Subject to the condition that on the forward journey passengers may only be picked up from Belle-Ombre Taxi Rank in Pretoria and set down at Massinga Taxi Rank in Mozambique and that on the return journey and that passengers may only be picked up from Massinga Taxi Rank in Mozambique and set down at Belle-Ombre Taxi Rank in Pretoria. No intermediate passengers may be conveyed on the route. AMENDMENT OF ROUTE: Taxi Passengers and their personal effects from 7TH Avenue and Barber Street, Marabastad, into Boom Street, into Schubart Street, into Schoeman Street, onto the N4 Highway pass Bronkhorstspruit, Witbank, Middelburg, Belfast, Machadodorp, Nelspruit, Kaapmuiden, Malelane, Hectorspruit and Komatipoort RSA/Mozambique border at Lebombo/Ressano Garcia Border Post pass Macia and Xai-Xai to Massinga Taxi Rank. Return via the same route in reverse. Subject to the condition that on the forward journey passengers may only be picked up from 7TH Avenue and Barber Street, Marabastad and set down at Massinga Taxi Rank in Mozambique and that on the return journey passengers may only be picked up from Massinga Taxi Rank in Mozambique and set down at 7TH Avenue and Barber Street, Marabastad. No intermediate passengers may be conveyed on the route.
- O.P. **774051**(2) MARIO A I.N. 6703235124081(3) Regions: Republic of South Africa/Mozambique (4) C/O TSHWANE CROSS-BORDER TAXI ASSOCIATION PO BOX 576 DENNEBOOM 0160(5) New Permit - AMENDMENT OF ROUTE (6) 2 x 16 passenger Micro bus (7) EXISTING ROUTE: Taxi Passengers and their personal effects from Belle-Ombre Taxi Rank into Boom Street, into Schubart Street, turn into Bosman Street turn right into Skinner Street, turn right into Schoeman Street continue onto the N4 Highway pass Bronkhorstspruit, Witbank, Middelburg, Belfast, Machadodorp, Nelspruit, Kaapmuiden, Malelane, Hectorspruit and Komatipoort to the RSA/Mozambique border at Lebombo/Ressano Garcia border post onto the EN4 pass Moamba Tollgate ,Maputo onto EN1 Pass Macia, Xai-Xai, Inharrime and Maxixe Massinga Taxi Rank, return via the same route in reverse. Subject to the condition that on the forward journey passengers may only be picked up from Belle-Ombre Taxi Rank in Pretoria and set down at Massinga Taxi Rank in Mozambique and that on the return journey and that passengers may only be picked up from Massinga Taxi Rank in Mozambique and set down at Belle-Ombre Taxi Rank in Pretoria. No intermediate passengers may be conveyed on the route. AMENDMENT OF ROUTE: Taxi Passengers and their personal effects from 7TH Avenue and Barber Street, Marabastad, into Boom Street, into Schubart Street, into Schoeman Street, onto the N4 Highway pass Bronkhorstspruit, Witbank, Middelburg, Belfast, Machadodorp, Nelspruit, Kaapmuiden, Malelane, Hectorspruit and Komatipoort to the RSA/Mozambique border at Lebombo/Ressano Garcia Border Post pass Macia and Xai-Xai to Massinga Taxi Rank. Return via the same route in reverse. Subject to the condition that on the forward journey passengers may only be picked up from 7TH Avenue and Barber Street, Marabastad and set down at Massinga Taxi Rank in Mozambique and that on the return journey passengers may only be picked up from Massinga Taxi Rank in Mozambique and set down at 7TH Avenue and Barber Street, Marabastad. No intermediate passengers may be conveyed on the route.
- O.P. 774061(2) KUNA JB I.N. 8307105496088(3) Regions: Republic of South Africa/Mozambique (4) C/O TSHWANE CROSS-BORDER TAXI ASSOCIATION PO BOX 576 DENNEBOOM 0160(5) New Permit - AMENDMENT OF ROUTE (6) 2 x 16 passenger Micro bus (7) EXISTING ROUTE: Taxi Passengers and their personal effects from Belle-Ombre Taxi Rank into Boom Street, turn into Schubart Street, turn into Bosman Street turn right into Skinner Street, turn right into Schoeman Street continue onto the N4 Highway pass Bronkhorstspruit, Witbank, Middelburg, Belfast, Machadodorp, Nelspruit, Kaapmuiden, Malelane, Hectorspruit and Komatipoort to the RSA/Mozambique border at Lebombo/Ressano Garcia border post onto the EN4 pass Moamba Tollgate ,Maputo onto EN1 Pass Macia, Xai-Xai , Inharrime and Maxixe Massinga Taxi Rank, return via the same route in reverse. Subject to the condition that on the forward journey passengers may only be picked up from Belle-Ombre Taxi Rank in Pretoria and set down at Massinga Taxi Rank in Mozambique and that on the return journey and that passengers may only be picked up from Massinga Taxi Rank in Mozambique and set down at Belle-Ombre Taxi Rank in Pretoria. No intermediate passengers may be conveyed on the route. AMENDMENT OF ROUTE: Taxi Passengers and their personal effects from 7TH Avenue and Barber Street, Marabastad, into Boom Street, turn into Schubart Street, turn into Schoeman Street, onto the N4 Highway pass Bronkhorstspruit, Witbank, Middelburg, Belfast, Machadodorp, Nelspruit, Kaapmuiden, Malelane, Hectorspruit and Komatipoort to the RSA/Mozambique border at Lebombo/Ressano Garcia Border Post pass Macia and Xai-Xai to Massinga Taxi Rank. Return via the same route in reverse. Subject to the condition that on the forward journey passengers may only be picked up from 7TH Avenue and Barber Street, Marabastad and set down at Massinga Taxi Rank in Mozambique and that on the return journey passengers may only be

picked up from Massinga Taxi Rank in Mozambique and set down at 7TH Avenue and Barber Street, Marabastad. No intermediate passengers may be conveyed on the route.

- O.P. 774064(2) MAPHOSA T I.N. 7905205842084(3) Regions: Republic of South Africa/Zimbabwe (4) C/O MOGALE CITY CROSS BORDER TRANSPORT P O BOX 9481 TOEKOMRUS 1739(5) New Permit (6) 1 x 16 passenger Micro bus (7) Taxi Passengers and their personal effects from Mogale City Taxi Rank, into Market Street, into Luipaard Street, onto the R28, onto the N14, pass Muldersdrift, onto the N1, pass Pretoria, Naboomspruit, Potgietersrus, Pietersburg, Louis Trichardt and Musina to the RSA/Zimbabwe Border at Beit Bridge Border Post, onto the A4, pass Bubi, Mwenezi and Ngundu to Masvingo, onto the A9, pass Nyika, Nyanyadzi to Muzviti Taxi Rank in Mutare in Zimbabwe. Return via the same route in reverse. Subject to the condition that on the forward journey passengers may be picked up from Mogale City Taxi Rank and set down at Muzviti Taxi Rank, Mutare in Zimbabwe and that on the return journey passengers may be picked up from Muzviti Taxi Rank, Mutare in Zimbabwe and set down at Mogale City Taxi Rank. No intermediate passengers may be conveyed on the route.
- O.P. 774068(2) NDHLOVU T I.N. 8709275220083(3) Regions: Republic of South Africa/Zimbabwe (4) C/O MOGALE CITY CROSS BORDER TRANSPORT P O BOX 9481 TOEKOMRUS 1739(5) New Permit (6) 1 x 16 passenger Micro bus (7) Taxi Passengers and their personal effects from Mogale City Taxi Rank, into Market Street, into Luipaard Street, onto the R28, onto the N14, pass Muldersdrift, onto the N1, pass Pretoria, Naboomspruit, Potgietersrus, Pietersburg, Louis Trichardt and Musina to the RSA/Zimbabwe Border at Beit Bridge Border Post, onto the A4, pass Bubi, Mwenezi, and Ngundu to Masvingo, onto the A9, pass Nyika, Nyanyadzi to Muzviti Taxi Rank in Mutare in Zimbabwe. Return via the same route in reverse. Subject to the condition that on the forward journey passengers may be picked up from Mogale City Taxi Rank and set down at Muzviti Taxi Rank, Mutare in Zimbabwe and that on the return journey passengers may be picked up from Muzviti Taxi Rank, Mutare in Zimbabwe and set down at Mogale City Taxi Rank. No intermediate passengers may be conveyed on the route.
- O.P. 774179(2) SANI PASS TOURS CC I.N. 200310846323(3) Regions: Republic of South Africa Tourism (4) PO BOX 548 UNDERBERG KZN 3257(5) New Permit (6) 1 x 5 passenger Other (truck)(7) Tourists and their personal effects from: SOUTH AFRICA-LESOTHO Tourists and their personal effects from points within South Africa to points within Lesotho through the RSA/Lesotho border at (see border post list below); and/or Tourists and their personal effects from points within Lesotho to points within South Africa through the Lesotho/RSA border at (see border post list below): South Africa/Lesotho: Caledonspoort/Caledonspoort Ficksburg Bridge/Maputsoe Makhaleen Bridge/Makhaleen Bridge Maseru Bridge/Maseru Bridge Monantsa's Pass/Monantsa's Pass Ongeluksnek/Ongeluksnek Peka Bridge/Peka Bridge Qacha's Nek/Qacha's Nek Ramatseliso's Gate/Ramatseliso's Gate Sani Pass Sepapu's Gate/Sepapu's Gate Bushman's Nek/Nkonkoana Tele Bridge/Tele Bridge Van Rooyen's Gate/Mafeteng General Conditions: Any tour conducted in terms of this permit and route description must start and/or end within the Republic of South Africa.
- O.P. 774352(2) HLABANE B J I.N. 6404265521086(3) Regions: Republic of South Africa/Mozambique (4) C/O LEBOMBO TAXI ASSOCIATION PO BOX 165 KOMATIPOORT 1340(5) New Permit (6) 1 x 16 passenger Micro bus (7) Taxi passengers and their personal effects from Lourens Street Taxi Rank in Komatipoort, into Rissik Street, onto the N4 to the RSA/Mozambique Border at Lebombo/Ressano Garcia Border Post, onto the EN4 pass Moamba Tollgate and Matola Tollgate, into 24 De Julho Street, into Olvero Street, into Juta Street to Basha Taxi Rank in Maputo. Return via the same route in return. Subject to the condition that on the forward journey passengers will be picked up from Lourens Street Taxi Rank and set down at Basha Taxi Rank, Maputo and that on the return journey passengers will be picked up from Basha Taxi Rank, Maputo and set down at Lourens Street Taxi Rank, Komatipoort. No intermediate passengers may be conveyed on the route.
- O.P. 774362(2) BILA A I.N. 5508255158088(3) Regions: Republic of South Africa/Mozambique (4) C/O THUSANO TAXI ASSOCIATION PO BOX 1191 ORKNEY 2620(5) New Permit (6) 1 x 14 passenger Micro bus (7) Taxi passengers and their personal effects from Orkney Taxi Rank, onto R50, into Waal Reef Road, onto N12 pass Potchefstroom, Johannesburg, Witbank, Middleburg, Machadodorp, Nelspruit, Malelane to the RSA/Mozambique Border at Lebombo/Ressano Garcia Border Post, onto the EN4 pass Moamba Tollgate, Matola Tollgate and Maputo, onto the EN1 pass Macia, Xai-Xai, Inharrime and Maxixe to Massinga Taxi Rank. Return via the same route in reverse. Subject to the condition that on the forward journey passengers will only be picked up from Orkney Taxi Rank and set down at Massinga Taxi Rank and that on the return journey passengers will be picked up from Massinga Taxi Rank and set down at Orkney Taxi Rank. No intermediate passengers may be picked up on the route.
- O.P. 774365(2) SHUNGUBE GENERAL COMPANY PTY LTD I.N. 201416166407(3) Regions: Republic of South Africa/Mozambique (4) C/O LEBOMBO TAXI ASSOCIATION PO BOX 165 KOMATIPOORT 1340 (5) New Permit (6) 1 x 15 passenger Micro bus (7) Taxi passengers and their personal effects from Lourens Street Taxi Rank in Komatipoort, into Rissik Street, onto the N4 through the RSA/Mozambique Border at Lebombo/Ressano Garcia Border Post to the RSA/Mozambique Border at Lebombo/Ressano Garcia Border Post, onto the EN4 pass Moamba Tollgate, Matola Tollgate and Maputo onto EN1 pass Macia, Xai-Xai, Inharrime and Maxixe to Massinga Taxi Rank. Mozambique. Return via the same route in reverse. Subject to the condition that on the forward journey passengers may be picked up only from Lourens Street Taxi Rank in Komatipoort and set down at Massinga Taxi Rank and on the return journey passengers may be picked up only from Massinga

Taxi Rank and set down at the Lourens Street Taxi Rank in Komatipoort. No intermediate passengers may be picked up on the route.

- O.P. 774558(2) BILA HT I.N. 9204045238085(3) Regions: Republic of South Africa/Mozambique (4) C/O THUSANO CROSS BORDER TRANSPORT PO BOX 1191 ORKNEY 2620 (5) New Permit (6) 1 x 16 passenger Micro bus (7) Taxi passengers and their personal effects from Orkney Taxi Rank, onto R50, into Waal Reef Road, onto N12 pass Potchefstroom, Johannesburg, Witbank, Middleburg, Machadodorp, Nelspruit, Malelane to the RSA/Mozambique Border at Lebombo/Ressano Garcia Border Post, onto the EN4 pass Moamba Tollgate, Matola Tollgate and Maputo, onto the EN1 pass Macia, Xai-Xai, Inharrime and Maxixe to Massinga Taxi Rank. Return via the same route in reverse. Subject to the condition that on the forward journey passengers will only be picked up from Orkney Taxi Rank and set down at Massinga Taxi Rank and that on the return journey passengers will be picked up from Massinga Taxi Rank and set down at Orkney Taxi Rank. No intermediate passengers may be picked up on the route.
- O.P. 774749(2) MAHARAGWE T I.N. 103706BXF0004(3) Regions: Republic of South Africa/Zimbabwe (4) C/O VAAL MAPUTO TAXI ASSOCIATION P O BOX 357 ZONE 11 SEBOKENG 1982(5) New Permit (6) 1 x 21 passenger Midi-Bus (7) Taxi passengers and their personal effects from Burgersfort Taxi Rank, into Dirk Winterbach Street, onto the R37, pass Polokwane, onto the N1 North pass Makhado and Musina to the RSA/Zimbabwe Border at Beit Bridge border post, onto the A4 pass Bubi Village, Lundi and Masvingo, onto A9 pass Zvishavane, Mansava to Gweru Bus and Taxi Rank in Main Street in Zimbabwe. Return via same route in reverse. Subject to the condition that on the forward journey passengers may be picked up only from Burgersfort Taxi Rank and set down at Gweru Bus and Taxi Rank and that on the return journey passengers may be picked up only from Gweru Bus and Taxi Rank and set down at Burgersfort Taxi Rank. No intermediate passengers may be conveyed on the route.
- O.P. 775066(2) MHLANGA J T I.N. 5302055708080(3) Regions: Republic of South Africa Tourism (4) 430 BEKISWAYO STREET HAZYVIEW 1242(5) New Permit (6) 1 x 23 passenger Midi-Bus 1 x 14 passenger Micro bus (7) SOUTH AFRICA-SWAZILAND: Tourists and their personal effects from points within South Africa to points within Swaziland through the RSA/Swaziland border at (see list below); and/or tourists from points within Swaziland to points within South Africa through the Swaziland/RSA border at (see border post list below): South Africa/Swaziland: Border Gate; Jeppe's Reef/Matsamo; Josefsdal/Bulembu; Oshoek/Ngwenya; Waverley/Lunatsi; Nerston/Sandlane; Houtkop; Bothashoop/Gege; Onverwacht/Salitje; Mahamba; Emahlathini/Sicunusa; Golela/Lavumisa. SWAZILAND - MOZAMBIQUE: Tourists and their personal effects from points within Swaziland to points within Mozambique through the Swaziland/Mozambique border at border post (see list below); and/or tourists and their personal effects from points within Mozambique to points within Swaziland through the Mozambique/Swaziland border at (see border post list below): Swaziland/Mozambique: Lomahasha/Namaacha; Mhlumeni/Goba Fronteira. MOZAMBIQUE-MALAWI: Tourists and their personal effects from points within Mozambique to points within Malawi through the Mozambique/Malawi border at (see border post list below); and/or tourists and their personal effects from points within Malawi to points within Mozambique through the Malawi/Mozambique border at (see border post list below): Mozambique/Malawi: Ulongwe/Dedza; Zobue/Mwanza; Milange/Mulanje; Mandimba/Chiponde. MOZAMBIQUE-ZIMBABWE: Tourists and their personal effects from points within Mozambique to points within Zimbabwe through the Mozambique/Zimbabwe border at (see border post list below); and/or tourists and their personal effects from points within Zimbabwe to points within Mozambique through the Mozambique/Zimbabwe border at: (see border post list below): Mozambique/Zimbabwe: Chicualacuala/Sango; Espungabera/Mount Selinda; Machipanda/Forbes-Mutare; Rotanda/Cashel; Cochemane/Nyamapanda; Mukumbura/Mukumbura; Zomba/Kanyemba. SOUTH AFRICA-MOZAMBIQUE: Tourists and their personal effects from points within South Africa to points within Mozambique through the RSA/Mozambique border at (see border post list below); and/or tourists and their personal effects from points within Mozambique to points within South Africa through the Mozambique/RSA border at (see border post list below): South Africa/Mozambique: Lebombo/Ressano Garcia; Kosi Bay (Tourist use only); Giriyondo (Tourist use only); Pafuri (Tourist use only). SOUTH AFRICA-ZIMBABWE: Tourists and their personal effects from points within South Africa to points within Zimbabwe through the RSA/Zimbabwe border at (see border post list below); and/or tourists and their personal effects from points within Zimbabwe to points within South Africa through the Zimbabwe/RSA border at (see border post list below): South Africa/Zimbabwe: Beit Bridge/Beit Bridge. ZIMBABWE-ZAMBIA: Tourists and their personal effects from points within Zimbabwe to points within Zambia through the Zimbabwe/Zambia border at (see border post list below); and/or tourists and their personal effects from points within Zambia to points within Zimbabwe through the Zambia/Zimbabwe border at (see border post list below): Zimbabwe/Zambia: Victoria Falls/Livingstone; Kariba; Chirundu. ZAMBIA-MALAWI: Tourists and their personal effects from points within Zambia to points within Malawi through the Zambia/Malawi border at (see border post list below); and/or tourists and their personal effects from points within Malawi to points within Zambia through the Malawi/Zambia border at (see border post list below): Zambia/Malawi: Chipata/Mchinga: Chitipa/Nyika Plateau. **ZIMBABWE-BOTSWANA**: Tourists and their personal effects from points within Zimbabwe to points within Botswana through the Zimbabwe/Botswana border at (see border post list below); and/or tourists and their personal effects from points within Botswana to points within Zimbabwe through the Botswana/Zimbabwe border at (see border post list below): Zimbabwe/Botswana: Kazungula/Kazungula Road; Pandamatenga; Plumtree/Ramokawebana. **SOUTH AFRICA-BOTSWANA**: Tourists and their personal effects from points within South Africa to points within Botswana through the RSA/Botswana border at (see border post list below); and/or tourists and their personal effects from points

within Botswana to points within South Africa through the Botswana/RSA border at (see border post list below): South Africa/Botswana: Boshoek; Bray; Derdepoort/Sikwane; Gemsbok; Groblersbrug/Martin's Drift; Kopfontein/Tlokweng; Makgobistad; McCarthysrust; Middelputs; Makopong; Platjan/Baine's Drift; Pontdrift/Mashatu; Ramatlabama; Skilpadshek/Pioneer Gate; Stockpoort/Parr's Halt; Swartkoppiesfontein/Ramotswa; Zanzibar. BOTSWANA-ZAMBIA: Tourists and their personal effects from points within Botswana to points within Zambia through the Botswana/Zambia border at (see border post list below); and/or tourists and their personal effects from points within Zambia to points within Botswana through the Zambia/Botswana border at (see border post list below): Botswana/ Zambia: Kazungula Ferry/Kazungula Ferry; Ferry/Kazungula Ferry. BOTSWANA-NAMIBIA: Tourists and their personal effects from points within Botswana to points within Namibia through the Botswana/Namibia border at (see border post list below); and/or tourists and their personal effects from points within Namibia to points within Botswana through the Namibia/Botswana border at (see border post list below): Botswana/Namibia: Ngoma Bridge/Ngoma; Shakawe/Muhembo; Buitepos/Mamuno. NAMIBIA-ZAMBIA: Tourists and their personal effects from points within Namibia to points within Zambia through the Namibia/Zambia border at (see border post list below); and/or tourists and their personal effects from points within Zambia to points within Namibia through the Zambia/Namibia border at (see border post list below): Namibia/Zambia: Katima Mulilo/Sesheke. SOUTH AFRICA-NAMIBIA: Tourists and their personal effects from points within South Africa to points within Namibia through the RSA/Namibia border at: (see border post list below); and/or tourists and their personal effects from points within Namibia to points within South Africa through the Namibia/RSA border at (see border post list below): South Africa/Namibia: Klein Menasse/Rietfontein; Nakop/Ariamsvlei; Noenieput; Onseepkans/Velloorsdrift; Vioolsdrift/Noordoewer; Mata-Mata (Tourist use only); Welverdiend; Sendelingsdrif (Tourist use only). SOUTH AFRICA-LESOTHO: Tourists and their personal effects from points within South Africa to points within Lesotho through the RSA/Lesotho border at: (see border post list below); and/or tourists and their personal effects from points within Lesotho to points within South Africa through the Lesotho/RSA border at (see border post list below): South Africa/Lesotho: Caledonspoort; Ficksburg Bridge/Maputsoe; Makhaleen Bridge; Maseru Bridge; Monantsa's Pass; Ongeluksnek; Peka Bridge; Qacha's Nek; Ramatseliso's Gate; Sani Pass; Sepapu's Gate; Bushman's Nek/Nkonkoana; Tele Bridge; Van Rooyen's Gate/Mafeteng. General Condition: Any tour conducted in terms of this permit and route description must start and/or end within the Republic of South Africa.

- O.P. 775083(2) SEKHUKHUNE K M I.N. 6212300799082(3) Regions: Republic of South Africa/Zimbabwe (4) C/O GREATER TUBATSE CROSS BORDER TAXI ASSOCIATION P O BOX 1314 BURGERSFORT 1150(5) New Permit (6) 1 x 15 passenger Micro bus (7) Taxi passengers and their personal effects from Burgersfort Taxi Rank, into Dirk Winterbach Street, onto the R37, pass Polokwane, onto the N1 North pass Makhado and Musina to the RSA/Zimbabwe Border at Beit Bridge border post, onto the A4 pass Bubi Village, Lundi and Masvingo, onto A9 pass Zvishavane, Mansava to Gweru Bus and Taxi Rank in Main Street in Zimbabwe. Return via same route in reverse. Subject to the condition that on the forward journey passengers may be picked up only from Burgersfort Taxi Rank and set down at Gweru Bus and Taxi Rank and that on the return journey passengers may be picked up only from Gweru Bus and Taxi Rank and set down at Burgersfort Taxi Rank. No intermediate passengers may be conveyed on the route.
- O.P. 775092(2) SMART LIONS TRADING ENTERPRISE (PTY) LTD I.N. 201304170307(3) Regions: Republic of South Africa/Zimbabwe (4) C/O GREATER TUBATSE CROSS BORDER TAXI ASSOCIATION P O BOX 1314 BURGERSFORT 1150(5) New Permit (6) 1 x 16 passenger Micro bus (7) Taxi passengers and their personal effects from Burgersfort Taxi Rank, into Dirk Winterbach Street, onto the R37, pass Polokwane, onto the N1 North pass Makhado and Musina to the RSA/Zimbabwe Border at Beit Bridge border post, onto the A4 pass Bubi Village, Lundi and Masvingo, onto A9 pass Zvishavane, Mansava to Gweru Bus and Taxi Rank in Main Street in Zimbabwe. Return via same route in reverse. Subject to the condition that on the forward journey passengers may be picked up only from Burgersfort Taxi Rank and set down at Gweru Bus and Taxi Rank and that on the return journey passengers may be picked up only from Gweru Bus and Taxi Rank and set down at Burgersfort Taxi Rank. No intermediate passengers may be conveyed on the route.
- O.P. 775121(2) BEST ENOUGH LOGISTICS PTY LTD I.N. 201527814207(3) Regions: Republic of South Africa/Zimbabwe (4) C/O BOKSBURG CROSS BORDER TAXI ASSOCIATION KIMAX BUILDING 69 MARKET STREET 1ST FLOOR 2 BOKSBURG 1460(5) New Permit (6) 1 x 23 passenger Midi-Bus (7) Taxi Passengers and their personal effects from Market Street Taxi Rank in Boksburg onto the R21, onto the N1 pass Pretoria, Hammanskraal, Modimolle, Mookgophong, Polokwane, Makhado and Musina through the RSA/Zimbabwe Border at Beit Bridge border post pass West Nicholson, Bawu, Gwanda, Esigodini to Bulawayo Taxi Rank in Zimbabwe. Return via the same route in reverse. Subject to the condition that on the forward journey passengers will only be picked up from Market Street Taxi Rank in Boksburg and set down at Bulawayo Taxi Rank and that on the return journey passengers will only be picked up from Bulawayo Taxi Rank and set down at Market Street Taxi Rank in Boksburg. No intermediate passengers may be conveyed on route.
- O.P. 775129(2) SHAMISO INVESTMENT HOLDINGS I.N. 201111970507(3) Regions: Republic of South Africa/Zimbabwe (4) 87 ST GEORGE LEVER AND GEORGE ROAD NOORWYK MIDRAND 1680(5) New Permit (6) 4 x 70 passenger BUS LUXURY (Above 30 Passengers)(7) Bus Passengers and their personal effects from Fleet Africa Bus Rank, New Town, Johannesburg, on to M1 and then N1 North pass Midrand, Pretoria stop at the Engen Garage Zebediëla (refreshments), proceed onto the N1 North and pass Polokwane, Louis Trichardt and Musina to the RSA/Zimbabwe Border at Beit Bridge Border Post onto Proceed on A4 pass Mvuma, Chivhu, and Beatrice and enter Harare with Simon Mazordze Road

turn left into 5th Street to the Road Port Luxury Coach Station in Harare, Zimbabwe. Return via the same route in reverse. Subject to the condition that on the forward journey passengers may only be picked up from Fleet Africa Bus Rank, New Town, Johannesburg and set down at Road Port Luxury Coach Station in Harare, Zimbabwe and that on the return journey passengers may only be picked up from Road Port Luxury Coach Station and set down at Fleet Africa Bus Rank, New Town, Johannesburg. No intermediate passengers may be conveyed on the route. Notwithstanding the time table set out in this permit, the holder shall be entitled to depart from the departure and the arrival time recorded in such time table by a period of 2 hours due to unforeseen circumstances beyond the holder's control, including delays at border post, delays caused by road maintenance/Construction en route and by accidents whereby the free flow of traffic is impeded, provided that the above grace period shall not apply to the commencement time at the starting point of the rote concerned. Time table: 626/ HARARE ROAD PORT SHIMANGO INVESTMENT

```
Forward Time Table Details DAILY
Category Time Dist(km) Place
                                         Description
                     Johannesburg Fleet Africa
D
    14:00 0
                       Beit Bridge border post
Beit Bridge border post
     22:00 500
                                                         S.A.- Immigration
                       Beit Bridge border post 21
Beit Bridge border post 21
Thabwe Harare-Road Port
                                                        S.A.-Immigration
                                         border post Zimbabwe -Immigration border post Zimbabwe-Immigration
     23:15 505
Α
     00:00 0
D
    08:00 1125
Ά
Return Time Table Details DAILY
                                       Description
Category Time Dist(km) Place
                    Zimbabwe
    06:30 0
                                         Harare Road Port
     14:00 655
                        Beit Bridge border post Zimbabwe-immigration
Α
D
    15;00 0
                       Beit Bridge border post
Beit Bridge border post
                                                        Zimbabwe-Immigration S.A.-Immigration
     15:15 660
Α
                       Beit Bridge border post S.A - Immigration
    16:00 0
     22:00 1125
                        Johannesburg
                                        Fleet Africa
```

O.P. 775450(2) REIGN OF FIRE LOGISTICS (PTY) LTD T/A REIGN OF FIRE LOGISTICS I.N. 201400589207 (3) Regions: Republic of South Africa/Zimbabwe (4) 2A LOURENS STREET HAZELDENE GERMISTON 1401 (5) New Permit (6) 2 x 70 passenger BUS LUXURY (Above 30 Passengers) (7) Passengers on a particular bus route and their personal effects from Fleet Africa Bus Rank in Newtown in Johannesburg, turn left into Wolmarans Street into Smith Street, turn right onto M1 North, onto N1 North pass Midrand, Pretoria, along N1 pass Pietersburg(Polokwane) with Grobler Street, left into the Musina Road to Louis Trichardt (Makhado) through the RSA/Zimbabwe border at Beit Bridge border post into Al into the Caltex Garage, Gwanda, onto Al pass Mbalabala, Sigidini into 7th Street, turn right into George Silundikat at Renkini Country Bus Terminal Bulawayo. Return via the same route in reverse. Subject to the condition that on the forward journey passengers may be picked up only from Fleet Africa Bus Rank in Newtown, Johannesburg and set down at Bus Terminal in Bulawayo on the return journey passengers may be picked up from Bus Terminal in Bulawayo and set down at Fleet Africa Bus Rank in Newtown Johannesburg. No intermediate passengers may be conveyed on the route. Notwithstanding the time table set out in this permit, the holder shall be entitled to depart from the departure and the arrival time recorded in such time table by a period of 2 hours due to unforeseen circumstances beyond the holder's control, including delays at border post, delays caused by road maintenance/Construction en route and by accidents whereby the free flow of traffic is impeded, provided that the above grace period shall not apply to the commencement time at the starting point of the rote concerned. TIMETABLE NO 628/REIGN OF FIRE LOGISTICS Forward Time Table Details DATLY

```
Category Time Dist(km) Place
                                    Description
  16:00 0
21:00 500
D
                   Johannesburg Fleet Africa
                    Beit Bridge border post
Beit Bridge Border Post
                                                   S.A.- Immigration
    23:00 0
                                                  S.A.- Immigration
                                    border post
                     Beit Bridge
Beit Bridge
    23:30 0
                                                   Zimbabwe-Immigration
A
                                                  Zimbabwe-Immigration
    01:30 0
                                    border post
D
A 06:30 250
                     Bulawayo
                                   Renkini Bus Terminal
Return Time Table Details DAILY
Category Time Dist(km) Place
                                    Description
    16:00 0
                     Bulawayo
                                     Renkini Bus Terminal
D
    23:00 250
                     Beit Bridge
                                     border post Zimbabwe-Immigration
Α
    01:00 0
01:30 0
03:30 0
                     Beit Bridge
D
                                    border post
                                                   Zimbabwe-Immigration
                      Beit Bridge
                                     border post
                                                   S.A.- Immigration
Α
                      Beit Bridge
                                    Border post S.A.- Immigration
    08:30 880
                      Johannesburg
                                    Fleet Africa
```

O.P. 775808(2) ARANZA TRAVEL & TOURS I.N. 200802801023(3) Regions: Republic of South Africa - Tourism (4) P O BOX 509 ROTHDENE 1964(5) New Permit (6) 1 x 18 passenger Midi-Bus(7) SOUTH AFRICA-SWAZILAND: Tourists and their personal effects from points within South Africa to points within Swaziland through the RSA/Swaziland border at (see list below); and/or tourists from points within Swaziland to points within South Africa through the Swaziland/RSA border at (see border post list below): South Africa/Swaziland: Mananga Border Gate; Jeppe's Reef/Matsamo; Josefsdal/Bulembu; Oshoek/Ngwenya; Waverley/Lunatsi; Nerston/Sandlane; Houtkop; Bothashoop/Gege; Onverwacht/Salitje; Mahamba; Emahlathini/Sicunusa; Golela/Lavumisa. SWAZILAND - MOZAMBIQUE: Tourists and their personal effects from points within Swaziland to points within Mozambique through the Swaziland/Mozambique border at border post (see list below);

and/or tourists and their personal effects from points within Mozambique to points within Swaziland through the Mozambique/Swaziland border at (see border post list below): Swaziland/Mozambique: Lomahasha/Namaacha; Mhlumeni/Goba Fronteira. MOZAMBIQUE-MALAWI: Tourists and their personal effects from points within Mozambique to points within Malawi through the Mozambique/Malawi border at (see border post list below); and/or tourists and their personal effects from points within Malawi to points within Mozambique through the Malawi/Mozambique border at (see border post list below): Mozambique/Malawi: Ulongwe/Dedza; Zobue/Mwanza; Milange/Mulanje; Mandimba/Chiponde. MOZAMBIQUE-ZIMBABWE: Tourists and their personal effects from points within Mozambique to points within Zimbabwe through the Mozambique/Zimbabwe border at (see border post list below); and/or tourists and their personal effects from points within Zimbabwe to points within Mozambique through the Mozambique/Zimbabwe border at: (see border below): Mozambique/Zimbabwe: Chicualacuala/Sango; Espungabera/Mount Selinda; Machipanda/Forbes-Mutare; Rotanda/Cashel; Cochemane/Nyamapanda; Mukumbura/Mukumbura; Zomba/Kanyemba. **SOUTH AFRICA-MOZAMBIQUE:** Tourists and their personal effects from points within South Africa to points within Mozambique through the RSA/Mozambique border at (see border post list below); and/or tourists and their personal effects from points within Mozambique to points within South Africa through the Mozambique/RSA border at (see border post list below): South Africa/Mozambique: Lebombo/Ressano Garcia; Kosi Bay (Tourist use only); Giriyondo (Tourist use only); Pafuri (Tourist use only). SOUTH AFRICA-ZIMBABWE: Tourists and their personal effects from points within South Africa to points within Zimbabwe through the RSA/Zimbabwe border at (see border post list below); and/or tourists and their personal effects from points within Zimbabwe to points within South Africa through the Zimbabwe/RSA border at (see border post list below): South Africa/Zimbabwe: Beit Bridge/Beit Bridge. ZIMBABWE-ZAMBIA: Tourists and their personal effects from points within Zimbabwe to points within Zambia through the Zimbabwe/Zambia border at (see border post list below); tourists and their personal effects from points within Zambia to points within Zimbabwe through the Zambia/Zimbabwe border at (see border post list below): Zimbabwe/Zambia: Victoria Falls/Livingstone; Kariba; Chirundu. ZAMBIA-MALAWI: Tourists and their personal effects from points within Zambia to points within Malawi through the Zambia/Malawi border at (see border post list below); and/or tourists and their personal effects from points within Malawi to points within Zambia through the Malawi/Zambia border at (see border post list below): Zambia/Malawi: Chipata/Mchinga: Chitipa/Nyika Plateau. ZIMBABWE-BOTSWANA: Tourists and their personal effects from points within Zimbabwe to points within Botswana through the Zimbabwe/Botswana border at (see border post list below); and/or tourists and their personal effects from points within Botswana to points within Zimbabwe through the Botswana/Zimbabwe border at (see border post list below): Zimbabwe/Botswana: Kazungula/Kazungula Road; Pandamatenga; Plumtree/Ramokawebana. **SOUTH AFRICA-BOTSWANA**: Tourists and their personal effects from points within South Africa to points within Botswana through the RSA/Botswana border at (see border post list below); and/or tourists and their personal effects from points within Botswana to points within South Africa through the Botswana/RSA border at (see border post list below): South Africa/Botswana: Boshoek; Bray; Derdepoort/Sikwane; Gemsbok; Groblersbrug/Martin's Drift; Kopfontein/Tlokweng; Makgobistad; McCarthysrust; Middelputs; Makopong; Platjan/Baine's Drift; Pontdrift/Mashatu; Ramatlabama; Skilpadshek/Pioneer Gate; Stockpoort/Parr's Halt; Swartkoppiesfontein/Ramotswa; Zanzibar. BOTSWANA-ZAMBIA: Tourists and their personal effects from points within Botswana to points within Zambia through the Botswana/Zambia border at (see border post list below); and/or tourists and their personal effects from points within Zambia to points within Botswana through the Zambia/Botswana border at (see border post list below): Botswana/ Zambia: Kazungula Ferry/Kazungula Ferry; Ferry/Kazungula Ferry. BOTSWANA-NAMIBIA: Tourists and their personal effects from points within Botswana to points within Namibia through the Botswana/Namibia border at (see border post list below); and/or tourists and their personal effects from points within Namibia to points within Botswana through the Namibia/Botswana border at (see border post list below): Botswana/Namibia: Ngoma Bridge/Ngoma; Shakawe/Muhembo; Buitepos/Mamuno. NAMIBIA-ZAMBIA: Tourists and their personal effects from points within Namibia to points within Zambia through the Namibia/Zambia border at (see border post list below); and/or tourists and their personal effects from points within Zambia to points within Namibia through the Zambia/Namibia border at (see border post list below): Namibia/Zambia: Katima Mulilo/Sesheke. SOUTH AFRICA-NAMIBIA: Tourists and their personal effects from points within South Africa to points within Namibia through the RSA/Namibia border at: (see border post list below); and/or tourists and their personal effects from points within Namibia to points within South Africa through the Namibia/RSA border at (see border post list below): South Africa/Namibia: Klein Menasse/Rietfontein; Nakop/Ariamsvlei; Noenieput; Onseepkans/Velloorsdrift; Vioolsdrift/Noordoewer; Mata-Mata (Tourist use only); Welverdiend; Sendelingsdrif (Tourist use only). SOUTH AFRICA-LESOTHO: Tourists and their personal effects from points within South Africa to points within Lesotho through the RSA/Lesotho border at: (see border post list below); and/or tourists and their personal effects from points within Lesotho to points within South Africa through the Lesotho/RSA border at (see border post list below): South Africa/Lesotho: Caledonspoort; Ficksburg Bridge/Maputsoe; Makhaleen Bridge; Maseru Bridge; Monantsa's Pass; Ongeluksnek; Peka Bridge; Qacha's Nek; Ramatseliso's Gate; Sani Pass; Sepapu's Gate; Bushman's Nek/Nkonkoana; Tele Bridge; Van Rooyen's Gate/Mafeteng. General Condition: Any tour conducted in terms of this permit and route description must start and/or end within the Republic of South Africa.

EAST LONDON • OOS-LONDEN

Address to which representations must be submitted: The Secretary, Local Road Transportation Board, Private Bag X9009, East London, 5200, and the respective applicant.

Adres waarheen vertoë gerig moet word: Die Sekretaris, Plaaslike Padvervoerraad, Privaat Sak X9009, Oos-Londen, 5200, en die betrokke applikant.

Full particulars in respect of each application are open to inspection at the Local Road Transportation Board's office.

Volle besonderhede ten opsigte van elke aansoek lê ter insae by die Plaaslike Padvervoerraad se kantoor.

G346

- 1) AOECALB112331 2) MPUMELELO SOKOYI 77040860220843) 2258 Zone 9, ZWELITSHA, 5600 Bisho King Taxi Association
- 4) New OL 5) 1 x 15 (Seating)
- 6) Gazette Number: BCMTaxis011115 (01 Nov 2015)
- 7.1.) Proposed List of Routes
- 7.1.1.) Minibus taxi-type service ANNEXURE BIKITA
- 1) AOECALB112355 2) DAMBILE CHRISTOPHER MAZALENI 4407175150088 3) 567 ZONE4, ZWELITSHA, 5600 Bisho King Taxi Association
- 4) LECOLBEC6168 Transfer of OL 5) 1 x 15 (Seating)
- 6) Gazette Number: BCMTaxis011115 (01 Nov 2015)
- 7.1.) Proposed List of Routes
- 7.1.1.) Minibus taxi-type service

King Williams Town (Origin), Port Elizabeth (Destination) - ecbrcad222(31009P3100NP10045057)From authorized King Williams Town Rank, along N2 via Grahamstown to authorized Port Elizabeth Rank and return.

King Williams Town (Origin), Butterworth (Destination) - ecbrcad215(31009P31002F10045049)From authorized King Williams Town Rank, along R63 to Komga, along N2 to authorized Butterworth Rank and return.

King Williams Town (Origin), Queenstown Taxi Rank (Destination) - ecbrcad214(31009P30012K10045048)From authorized King Williams Town Rank, along R346 to join N6, continue via Stutterheim and Cathcart, turn left into R345 to Whittlesea, along R67 to authorized Queenstown Rank and return.

King Williams Town (Origin), Queenstown Taxi Rank (Destination) - ecbrcad213(31009P30012K10045046)From authorized King Williams Town Rank, along R346 to join N6, continue via Stutterheim and Cathcart to authorized Queenstown Rank and return.

7114

King Williams Town (Origin), Bisho (Destination) - ecbrcad206(31009P3100NQ00045037)From authorized King Williams Town Rank, along Maitland Road into R63 to authorized Bisho Rank and return.

King Williams Town (Origin), East London Taxi Rank (Destination) - ecbrcad204(31009P30012M00045034)From authorized King Williams Town Rank along N2 to authorized East London Rank and return. 7.1.1.6.

7.1.1.7. King Williams Town (Origin), Mdantsane (East London) (Destination) - ecbrcad203(31009P3204IW00045033)From authorized King Williams Town Rank, along R102 to authorized Mdantsane Rank and return.

King Williams Town (Origin), Border Technikon (East London) (Destination)

ecbrcad201(31009P320AFK00045031)From authorized King Williams Town Rank, along N2 to Border Technikon, Berlin and return.

7.1.1.8.

King Williams Town (Origin), Berlin (East London) (Destination) - ecbrcad200(31009P3204K500045030)From authorized King Williams Town Rank, along N2 to Berlin Rank and return.

King Williams Town (Origin), King Williams Town (Destination) - ecbrcad199(31009P31009P00045029)From authorized King Williams Town Rank to Ndakana, Peelton, Skobeni, Rhamyiba, Luphondweni, Cwengcwe, Kwamxhalanga, Mxhalanga, Zinyoka, Kwanyande, Balazi, Ethembeni, Liefeld, Nkqantosi, Debe Nek, Gubevu, Bulembu, Kwaqwele, Mamata, Handasi, Masingata, Pirrie, Modaka, Zigodlo, Bonke, Godidi, Kwajubisa, Zimbaba, Mtyolo, Kwalini, Rhayi, Noncampa, Gwaba, Gxwalane, Bhele, Qaga, Masele, Qugqwala, Tyata, Kalana, Tamarha, Dolomba, Zalarha, Mtati, Dubu, Zwelitsha, Machibini, Mimosa Park, Welcome Wood, Gwili-Gwili, Qongqotha, Gwethu, Twecu, Mlakalaka, Phakamisa, Breidbach, Mount Coke and Ndileka return.

7.1.1.1 King Williams Town (Origin), King Williams Town (Destination) - ecbrcad198(31009P31009P00045028)From authorized King Williams Town Rank to any designated Taxi Stop/Rank within King Williams Town and return.

- 1) AOECALB112386 2) NKULULO MZANA 7509225950081 3) P.O.BOX 402, KING WILLIAM'S TOWN, 5600 Bisho King Taxi Association
- 4) New OL 5) 1 x 9 (Seating)
- 6) Gazette Number: BCMTaxis011115 (01 Nov 2015)
- 7.1.) Proposed List of Routes
- 7.1.1.) Minibus taxi-type service ANNEXURE BIKITA
- 1) AOECALB112440 2) NKULULO MZANA 7509225950081 3) P.O.BOX 402, KING WILLIAM'S TOWN, 5600, Bisho King Taxi Association
- 4) LECALB60371 Transfer of OL 5) 1 x 14 (Seating)
- 6) Gazette Number: BCMTaxis011115 (01 Nov 2015)
- 7.1.) Proposed List of Routes
- 7.1.1.) Minibus taxi-type service

King Williams Town (Origin), Secunda (Highveld Ridge) (Destination) - ecbrcad229(31009P12059J10047709)From authorized King Williams Town Rank, along R346 to join N6, along the N6 to Bloemfontein, join R30 to Klerksdorp, join N12 to Potchefstroom, turn right to Carletonville and Johannesburg, join N3 to authorized Secunda Rank and return.

King Williams Town (Origin), Peddie (Destination) - ecbrcad220(31009P3100GP10045055)From authorized King Williams Town Rank, along N2 to authorized Peddie Rank and return.

King Williams Town (Origin), Welkom (Destination) - ecbrcad226(31009P7100MF10045061)From authorized King Williams Town Rank, along R346 to join N6, along the N6 to Bloemfontein, join R30 to authorized Welkom Rank and return.

7.1.1.3

King Williams Town (Origin), Carletonville (Destination) - ecbrcad228(31009P11002P10045063)From authorized King Williams Town Rank, along R346 to join N6, along the N6 to Bloemfontein, join R30 to Klerksdorp, join N12 to Potchefstroom, turn right to authorized Carletonville Rank and return. 7.1.1.4.

King Williams Town Taxi Rank (Origin), Standerton NU (Lekwa Rural) (Destination) - ecbrcad580(30012U8203DL10148567)From authorized King William's Town along R346 towards Stutterheim, join N6 towards Queenstown, Jamestown, Alwal North, Rouxville turn right towards Zastron, Wepennar, turn right towards Hobhouse, turn right towards Ladybrandt, Forriesburg, Chlocolan, Bethlehem, join N3 towards Wadden, Vrede, Standarton to Secunda authorised rank and return the same direction (off-loading without loading enroute both directions) 7 1 1 5

King Williams Town (Origin), Middeldrift (Middeldrift) (Destination) - ecbrcad219(31009P3204EF10045053)From authorized King Williams Town Rank, along R63 to Middledrift and return.

7.1.1.6.

King Williams Town (Origin), Alice (Destination) - ecbrcad217(31009P31000B10045051)From authorized King Williams Town Rank, along R63 to authorized Alice Rank and return.

7.1.1.7.

King Williams Town (Origin), Keiskammahoek (Amahlati Rural) (Destination) -

ecbrcad216(31009P3203WN10045050)From authorized King Williams Town Rank, along R63, turn off to authorized Keiskammahoek Rank and return.

7118

King Williams Town (Origin), Butterworth (Destination) - ecbrcad215(31009P31002F10045049)From authorized King Williams Town Rank, along R63 to Komga, along N2 to authorized Butterworth Rank and return.

King Williams Town (Origin), Queenstown Taxi Rank (Destination) - ecbrcad214(31009P30012K10045048)From authorized King Williams Town Rank, along R346 to join N6, continue via Stutterheim and Cathcart, turn left into R345 to Whittlesea, along R67 to authorized Queenstown Rank and return.

7.1.1.1

King Williams Town (Origin), Queenstown Taxi Rank (Destination) - ecbrcad213(31009P30012K10045046)From authorized King Williams Town Rank, along R346 to join N6, continue via Stutterheim and Cathcart to authorized Queenstown Rank and return.

7.1.1.1

King Williams Town (Origin), Whittlesea/Sada (Destination) - ecbrcad211(31009P3100MO10045044)From authorized King Williams Town Rank, along R346 to join N6, continue via Stutterheim and Cathcart, turn left into R345 to authorized Whittlesea Rank and return.

711

- 1) AOECALB112979 2) N.M Nogaga 5109050691082 3) P.O. Box 28, Zone 10, ZWELITSHA, 5608 Bisho King Taxi Association
- 4) New OL 5) 1 x 21 (Seating)
- 6) Gazette Number: BCMTaxis011115 (01 Nov 2015)
- 7.1.) Proposed List of Routes
- 7.1.1.) Minibus taxi-type service ANNEXURE BIKITA
- 1) AOECALB113374 2) LOYISO JAMES STEBE 70072559210803) 119 Zone 2, ZWELITSHA, ZWELITSHA, 5608 Bisho King Taxi Association
- 4) LECOLBEC5209 Additional Authority 5) 1 x 15 (Seating)
- 6) Gazette Number: BCM051115 (05 Nov 2015)

7.1.) Proposed List of Routes

- 7.1.1.) Minibus taxi-type service ANNEXURE BIKITA
- 7.2.) Current List of Routes
- 7.2.1.) Minibus taxi-type service

King Williams Town (Origin), King Williams Town (Destination) - ecbrcad198(31009P31009P00045028)From authorized King Williams Town Rank to any designated Taxi Stop/Rank within King Williams Town and return. 7.2.1.1.

King Williams Town (Origin), King Williams Town (Destination) - ecbrcad199(31009P31009P00045029)From authorized King Williams Town Rank to Ndakana, Peelton, Skobeni, Rhamyiba, Luphondweni, Cwengcwe, Kwamxhalanga, Mxhalanga, Zinyoka, Kwanyande, Balazi, Ethembeni, Liefeld, Nkqantosi, Debe Nek, Gubevu, Bulembu, Kwaqwele, Mamata, Handasi, Masingata, Pirrie, Modaka, Zigodlo, Bonke, Godidi, Kwajubisa, Zimbaba, Mtyolo, Kwalini, Rhayi, Noncampa, Gwaba, Gxwalane, Bhele, Qaga, Masele, Qugqwala, Tyata, Kalana, Tamarha, Dolomba, Zalarha, Mtati, Dubu, Zwelitsha, Machibini, Mimosa Park, Welcome Wood, Gwili-Gwili, Qongqotha, Gwethu, Twecu, Mlakalaka, Phakamisa, Breidbach, Mount Coke and Ndileka return. 7.2.1.2.

King Williams Town (Origin), Berlin (East London) (Destination) - ecbrcad200(31009P3204K500045030)From authorized King Williams Town Rank, along N2 to Berlin Rank and return.

King Williams Town (Origin), Border Technikon (East London) (Destination) -

ecbrcad201(31009P320AFK00045031)From authorized King Williams Town Rank, along N2 to Border Technikon, Berlin and return

7.2.1.4.

King Williams Town (Origin), Mdantsane (East London) (Destination) - ecbrcad203(31009P3204IW00045033)From authorized King Williams Town Rank, along R102 to authorized Mdantsane Rank and return.

King Williams Town (Origin), East London Taxi Rank (Destination) - ecbrcad204(31009P30012M00045034)From authorized King Williams Town Rank along N2 to authorized East London Rank and return. 7.2.1.6.

King Williams Town (Origin), Bisho (Destination) - ecbrcad206(31009P3100NQ00045037)From authorized King Williams Town Rank, along Maitland Road into R63 to authorized Bisho Rank and return. 7.2.1.7.

King Williams Town (Origin), Stutterheim (Destination) - ecbrcad210(31009P3100KA10045042)From authorized King Williams Town Rank, along R346 to join N6, continue to authorized Stutterheim Rank and return.

King Williams Town (Origin), Whittlesea/Sada (Destination) - ecbrcad211(31009P3100MO10045044)From authorized King Williams Town Rank, along R346 to join N6, continue via Stutterheim and Cathcart, turn left into R345 to authorized Whittlesea Rank and return.

7.2.1.9.

King Williams Town (Origin), Queenstown Taxi Rank (Destination) - ecbrcad213(31009P30012K10045046)From authorized King Williams Town Rank, along R346 to join N6, continue via Stutterheim and Cathcart to authorized Queenstown Rank and return.

King Williams Town (Origin), Queenstown Taxi Rank (Destination) - ecbrcad214(31009P30012K10045048)From authorized King Williams Town Rank, along R346 to join N6, continue via Stutterheim and Cathcart, turn left into R345 to Whittlesea, along R67 to authorized Queenstown Rank and return.

King Williams Town (Origin), Butterworth (Destination) - ecbrcad215(31009P31002F10045049)From authorized King Williams Town Rank, along R63 to Komga, along N2 to authorized Butterworth Rank and return. 7.2.1.1

King Williams Town (Origin), Keiskammahoek (Amahlati Rural) (Destination) -

ecbrcad216(31009P3203WN10045050)From authorized King Williams Town Rank, along R63, turn off to authorized Keiskammahoek Rank and return.

King Williams Town (Origin), Alice (Destination) - ecbrcad217(31009P31000B10045051)From authorized King Williams Town Rank, along R63 to authorized Alice Rank and return.

King Williams Town (Origin), Middeldrift (Middeldrift) (Destination) - ecbrcad219(31009P3204EF10045053)From authorized King Williams Town Rank, along R63 to Middledrift and return.

King Williams Town (Origin), Peddie (Destination) - ecbrcad220(31009P3100GP10045055)From authorized King Williams Town Rank, along N2 to authorized Peddie Rank and return. 7.2.1.1

King Williams Town (Origin), Port Elizabeth (Destination) - ecbrcad222(31009P3100NP10045057)From authorized King Williams Town Rank, along N2 via Grahamstown to authorized Port Elizabeth Rank and return. 7.2.1.1

King Williams Town (Origin), Welkom (Destination) - ecbrcad226(31009P7100MF10045061)From authorized King Williams Town Rank, along R346 to join N6, along the N6 to Bloemfontein, join R30 to authorized Welkom Rank and return

7.2.1.1

King Williams Town (Origin), Carletonville (Destination) - ecbrcad228(31009P11002P10045063)From authorized King Williams Town Rank, along R346 to join N6, along the N6 to Bloemfontein, join R30 to Klerksdorp, join N12 to Potchefstroom, turn right to authorized Carletonville Rank and return.

King Williams Town (Origin), Johannesburg Taxi Rank (Destination) - ecbrcad233(31009P1000Z310045068)From authorized King Williams Town Rank, along R346 to Stutterheim, along N6 to Bloemfontein, join N1 via Kroonstad to authorized Johannesburg Rank and return

King Williams Town (Origin), Durban Taxi Rank (Destination) - ecbrcad237(31009P20018410045072)From authorized King Williams Town Rank, along R63 via Komga to join N2, along N2 authorized Durban Rank and return.

King Williams Town (Origin), Secunda (Highveld Ridge) (Destination) - ecbrcad229(31009P12059J10047709)From authorized King Williams Town Rank, along R346 to join N6, along the N6 to Bloemfontein, join R30 to Klerksdorp, join N12 to Potchefstroom, turn right to Carletonville and Johannesburg, join N3 to authorized Secunda Rank and return.

- 1) AOECALB113375 2) LOYISO JAMES STEBE 70072559210803) 119 Zone 2, ZWELITSHA, 5608 Bisho King Taxi Association
- 4) LECOLBEC9301 Additional Authority 5) 1 x 15 (Seating)
- 6) Gazette Number: BCM051115 (05 Nov 2015)

7.1.) Proposed List of Routes

7.1.1.) Minibus taxi-type service - ANNEXURE BIKITA

7.2.) Current List of Routes

7.2.1.) Minibus taxi-type service

King Williams Town (Origin), Port Elizabeth (Destination) - ecbrcad222(31009P3100NP10045057)From authorized King Williams Town Rank, along N2 via Grahamstown to authorized Port Elizabeth Rank and return.

King Williams Town (Origin), Cape Town Taxi Rank(Cape Town) (Destination) -

ecbrcad223(31009P4000WB10045058)From authorized King Williams Town Rank, along N2 via Port Elizabeth, George, Riversdale and Somerset West to authorized Cape Town Rank and return.

King Williams Town (Origin), Cape Town Taxi Rank(Cape Town) (Destination) -

ecbrcad224(31009P4000WB10045059)From authorized King Williams Town Rank, join R63, continue along R63 via Fort Beaufort, Cookhouse and Somerset East to N9, along N9 to Aberdeen, along R61 to Beaufort West, along N1 through Laingsburg and Paarl to authorized Cape Town Rank and return. 7.2.1.3

King Williams Town (Origin), Johannesburg Taxi Rank (Destination) - ecbrcad231(31009P1000Z310045066)From authorized King Williams Town Rank, along R346 to join N6, along the N6 to Bloemfontein, join R30 to Klerksdorp, join N12 to Potchefstroom, turn right to Carletonville, then right to authorized Johannesburg Rank and return.

7214 King Williams Town (Origin), Johannesburg Taxi Rank (Destination) - ecbrcad233(31009P1000Z310045068)From authorized King Williams Town Rank, along R346 to Stutterheim, along N6 to Bloemfontein, join N1 via Kroonstad to authorized Johannesburg Rank and return.

King Williams Town (Origin), Durban Taxi Rank (Destination) - ecbrcad237(31009P20018410045072)From authorized King Williams Town Rank, along R63 via Komga to join N2, along N2 authorized Durban Rank and return.

King Williams Town (Origin), King Williams Town (Destination) - ecbrcad198(31009P31009P00045028)From authorized King Williams Town Rank to any designated Taxi Stop/Rank within King Williams Town and return.

No. 39389

7.2.1.7

King Williams Town (Origin), King Williams Town (Destination) - ecbrcad199(31009P31009P00045029)From authorized King Williams Town Rank to Ndakana, Peelton, Skobeni, Rhamyiba, Luphondweni, Cwengcwe, Kwamxhalanga, Mxhalanga, Zinyoka, Kwanyande, Balazi, Ethembeni, Liefeld, Nkqantosi, Debe Nek, Gubevu, Bulembu, Kwaqwele, Mamata, Handasi, Masingata, Pirrie, Modaka, Zigodlo, Bonke, Godidi, Kwajubisa, Zimbaba, Mtyolo, Kwalini, Rhayi, Noncampa, Gwaba, Gxwalane, Bhele, Qaga, Masele, Qugqwala, Tyata, Kalana, Tamarha, Dolomba, Zalarha, Mtati, Dubu, Zwelitsha, Machibini, Mimosa Park, Welcome Wood, Gwili-Gwili, Qongqotha, Gwethu, Twecu, Mlakalaka, Phakamisa, Breidbach, Mount Coke and Ndileka return.

7218

King Williams Town (Origin), Berlin (East London) (Destination) - ecbrcad200(31009P3204K500045030)From authorized King Williams Town Rank, along N2 to Berlin Rank and return. 7.2.1.9.

King Williams Town (Origin), Border Technikon (East London) (Destination) -

ecbrcad201(31009P320AFK00045031)From authorized King Williams Town Rank, along N2 to Border Technikon, Berlin and return.

7.2.1.1

King Williams Town (Origin), Mdantsane (East London) (Destination) - ecbrcad203(31009P3204IW00045033)From authorized King Williams Town Rank, along R102 to authorized Mdantsane Rank and return.

7.2.1.1

King Williams Town (Origin), East London Taxi Rank (Destination) - ecbrcad204(31009P30012M00045034)From authorized King Williams Town Rank along N2 to authorized East London Rank and return.

1.2.1.1

King Williams Town (Origin), Bisho (Destination) - ecbrcad206(31009P3100NQ00045037)From authorized King Williams Town Rank, along Maitland Road into R63 to authorized Bisho Rank and return.

King Williams Town (Origin), Stutterheim (Destination) - ecbrcad210(31009P3100KA10045042)From authorized King Williams Town Rank, along R346 to join N6, continue to authorized Stutterheim Rank and return.

7.2.1.1

King Williams Town (Origin), Keiskammahoek (Amahlati Rural) (Destination) -

ecbrcad216(31009P3203WN10045050)From authorized King Williams Town Rank, along R63, turn off to authorized Keiskammahoek Rank and return.

7211

King Williams Town (Origin), Alice (Destination) - ecbrcad217(31009P31000B10045051)From authorized King Williams Town Rank, along R63 to authorized Alice Rank and return.

7.2.1.1

King Williams Town (Origin), Middeldrift (Middeldrift) (Destination) - ecbrcad219(31009P3204EF10045053)From authorized King Williams Town Rank, along R63 to Middledrift and return.

7211

King Williams Town (Origin), Peddie (Destination) - ecbrcad220(31009P3100GP10045055)From authorized King Williams Town Rank, along N2 to authorized Peddie Rank and return.

- 1) AOECALB113443 2) V HLALATU 7712275506080 3) P.O. BOX 1656, KING WILLIAMS TOWN, 5600 Bisho King Taxi Association
- 4) New OL 5) 1 x 15 (Seating)
- 6) Gazette Number: BCM051115 (05 Nov 2015)
- 7.1.) Proposed List of Routes
- 7.1.1.) Minibus taxi-type service ANNEXURE BIKITA
- 1) AOECALB113444 2) KJ DLANGAMANDLA 5209145578086 3) PO BOX 366, KING WILLIAM'S TOWN, 5600 Bisho King Taxi Association
- 4) LECOLBEC12158 Additional Authority 5) 1 x 13 (Seating)
- 6) Gazette Number: BCM051115 (05 Nov 2015)
- 7.1.) Proposed List of Routes
- 7.1.1.) Minibus taxi-type service ANNEXURE BIKITA
- 7.2.) Current List of Routes
- 7.2.1.) Minibus taxi-type service

King Williams Town Taxi Rank (Origin), Standerton NU (Lekwa Rural) (Destination) -

ecbrcad580(30012U8203DL10148567)From authorized King William's Town along R346 towards Stutterheim, join N6 towards Queenstown, Jamestown, Alwal North, Rouxville turn right towards Zastron, Wepennar, turn right towards Hobhouse, turn right towards Ladybrandt, Forriesburg, Chlocolan, Bethlehem, join N3 towards Wadden, Vrede, Standarton to Secunda authorised rank and return the same direction (off-loading without loading enroute both directions) 7.2.1.1.

King Williams Town (Origin), Johannesburg Taxi Rank (Destination) - ecbrcad233(31009P1000Z310045068)From authorized King Williams Town Rank, along R346 to Stutterheim, along N6 to Bloemfontein, join N1 via Kroonstad to authorized Johannesburg Rank and return.

7.2.1.2

King Williams Town (Origin), Johannesburg Taxi Rank (Destination) - ecbrcad231(31009P1000Z310045066)From authorized King Williams Town Rank, along R346 to join N6, along the N6 to Bloemfontein, join R30 to Klerksdorp, join N12 to Potchefstroom, turn right to Carletonville, then right to authorized Johannesburg Rank and return.

King Williams Town (Origin), Carletonville (Destination) - ecbrcad228(31009P11002P10045063)From authorized King Williams Town Rank, along R346 to join N6, along the N6 to Bloemfontein, join R30 to Klerksdorp, join N12 to Potchefstroom, turn right to authorized Carletonville Rank and return.

King Williams Town (Origin), Welkom (Destination) - ecbrcad226(31009P7100MF10045061)From authorized King Williams Town Rank, along R346 to join N6, along the N6 to Bloemfontein, join R30 to authorized Welkom Rank and return.

7.2.1.5

King Williams Town (Origin), Durban Taxi Rank (Destination) - ecbrcad237(31009P20018410045072)From authorized

King Williams Town Rank, along R63 via Komga to join N2, along N2 authorized Durban Rank and return.

King Williams Town (Origin), Cape Town Taxi Rank(Cape Town) (Destination) -

ecbrcad224(31009P4000WB10045059)From authorized King Williams Town Rank, join R63, continue along R63 via Fort Beaufort, Cookhouse and Somerset East to N9, along N9 to Aberdeen, along R61 to Beaufort West, along N1 through Laingsburg and Paarl to authorized Cape Town Rank and return.

7.2.1.7.

King Williams Town (Origin), Cape Town Taxi Rank(Cape Town) (Destination) -

ecbrcad223(31009P4000WB10045058)From authorized King Williams Town Rank, along N2 via Port Elizabeth, George, Riversdale and Somerset West to authorized Cape Town Rank and return. 7.2.1.8.

King Williams Town (Origin), Port Elizabeth (Destination) - ecbrcad222(31009P3100NP10045057)From authorized King Williams Town Rank, along N2 via Grahamstown to authorized Port Elizabeth Rank and return. 7.2.1.9.

King Williams Town (Origin), Peddie (Destination) - ecbrcad220(31009P3100GP10045055)From authorized King Williams Town Rank, along N2 to authorized Peddie Rank and return.

7044

King Williams Town (Origin), Middeldrift (Middeldrift) (Destination) - ecbrcad219(31009P3204EF10045053)From authorized King Williams Town Rank, along R63 to Middledrift and return.

King Williams Town (Origin), Alice (Destination) - ecbrcad217(31009P31000B10045051)From authorized King Williams Town Rank, along R63 to authorized Alice Rank and return.

7.2.1.1

King Williams Town (Origin), Keiskammahoek (Amahlati Rural) (Destination) -

ecbrcad216(31009P3203WN10045050)From authorized King Williams Town Rank, along R63, turn off to authorized Keiskammahoek Rank and return.

7.2.1.1

King Williams Town (Origin), Butterworth (Destination) - ecbrcad215(31009P31002F10045049)From authorized King Williams Town Rank, along R63 to Komga, along N2 to authorized Butterworth Rank and return.

7211

King Williams Town (Origin), Queenstown Taxi Rank (Destination) - ecbrcad214(31009P30012K10045048)From authorized King Williams Town Rank, along R346 to join N6, continue via Stutterheim and Cathcart, turn left into R345 to Whittlesea, along R67 to authorized Queenstown Rank and return. 7.2.1.1

King Williams Town (Origin), Stutterheim (Destination) - ecbrcad210(31009P3100KA10045042)From authorized King Town Rank, along R346 to join N6, continue to authorized Stutterheim Rank and return.

King Williams Town (Origin), Bisho (Destination) - ecbrcad206(31009P3100NQ00045037)From authorized King Williams Town Rank, along Maitland Road into R63 to authorized Bisho Rank and return.

King Williams Town (Origin), East London Taxi Rank (Destination) - ecbrcad204(31009P30012M00045034)From authorized King Williams Town Rank along N2 to authorized East London Rank and return.

7.2.1.1

King Williams Town (Origin), Mdantsane (East London) (Destination) - ecbrcad203(31009P3204IW00045033)From authorized King Williams Town Rank, along R102 to authorized Mdantsane Rank and return. 7.2.1.1

King Williams Town (Origin), Border Technikon (East London) (Destination) -

ecbrcad201(31009P320AFK00045031)From authorized King Williams Town Rank, along N2 to Border Technikon, Berlin and return.

7.2.1.2 King W

King Williams Town (Origin), Berlin (East London) (Destination) - ecbrcad200(31009P3204K500045030)From authorized King Williams Town Rank, along N2 to Berlin Rank and return.

7.2.1.2

King Williams Town (Origin), King Williams Town (Destination) - ecbrcad199(31009P31009P00045029)From authorized King Williams Town Rank to Ndakana, Peelton, Skobeni, Rhamyiba, Luphondweni, Cwengcwe, Kwamxhalanga, Mxhalanga, Zinyoka, Kwanyande, Balazi, Ethembeni, Liefeld, Nkqantosi, Debe Nek, Gubevu, Bulembu, Kwaqwele, Mamata, Handasi, Masingata, Pirrie, Modaka, Zigodlo, Bonke, Godidi, Kwajubisa, Zimbaba, Mtyolo, Kwalini, Rhayi, Noncampa, Gwaba, Gxwalane, Bhele, Qaga, Masele, Qugqwala, Tyata, Kalana, Tamarha, Dolomba, Zalarha, Mtati, Dubu, Zwelitsha, Machibini, Mimosa Park, Welcome Wood, Gwili-Gwili, Qongqotha, Gwethu, Twecu, Mlakalaka, Phakamisa, Breidbach, Mount Coke and Ndileka return.

7.2.1.2

King Williams Town (Origin), King Williams Town (Destination) - ecbrcad198(31009P31009P00045028)From authorized King Williams Town Rank to any designated Taxi Stop/Rank within King Williams Town and return. 7.2.1.2

King Williams Town (Origin), Queenstown Taxi Rank (Destination) - ecbrcad213(31009P30012K10045046)From authorized King Williams Town Rank, along R346 to join N6, continue via Stutterheim and Cathcart to authorized Queenstown Rank and return.

7.2.1.2

King Williams Town (Origin), Whittlesea/Sada (Destination) - ecbrcad211(31009P3100MO10045044)From authorized King Williams Town Rank, along R346 to join N6, continue via Stutterheim and Cathcart, turn left into R345 to authorized Whittlesea Rank and return.

7.2.1.2

King Williams Town (Origin), Secunda (Highveld Ridge) (Destination) - ecbrcad229(31009P12059J10047709)From authorized King Williams Town Rank, along R346 to join N6, along the N6 to Bloemfontein, join R30 to Klerksdorp, join N12 to Potchefstroom, turn right to Carletonville and Johannesburg, join N3 to authorized Secunda Rank and return. 7 2 1 2

1) AOECALB113581 2) NKOSIZILE SAM 6404145712087 3) P.O. Box 402, KING WILLIAMS TOWN, 5600 Bisho King Taxi Association 4) New OL 5) 1 x 9 (Seating)

- 6) Gazette Number: BCM051115 (05 Nov 2015)
- 7.1.) Proposed List of Routes
- 7.1.1.) Minibus taxi-type service ANNEXURE BIKITA
- 1) AOECALB113718 2) Vincent Danile NKUNKUMA 6908055344087 3) 1718 Zone 8, ZWELITSHA, 5608 Bisho King Taxi Association
- 4) New OL 5) 1 x 9 (Seating)
- 6) Gazette Number: BCM051115 (05 Nov 2015)
- 7.1.) Proposed List of Routes
- 7.1.1.) Minibus taxi-type service ANNEXURE BIKITA
- 1) AOECALB113767 2) M.J. Tshona 6104175773088 3) Skobeni Location, P.O. Box 2035, Bhisho, 5605 Bisho King Taxi Association
- 4) New OL 5) 1 x 13 (Seating)
- 6) Gazette Number: BCM051115 (05 Nov 2015)
- 7.1.) Proposed List of Routes
- 7.1.1.) Minibus taxi-type service ANNEXURE BIKITA
- 1) AOECALB113771 2) SICELO WILSON TAWUZENI 4101215215080 3) P.O. Box 3020, KING WILLIAMS TOWN, 5600 Bisho King Taxi Association
- 4) New OL 5) 1 x 13 (Seating)
- 6) Gazette Number: BCM051115 (05 Nov 2015)
- 7.1.) Proposed List of Routes
- 7.1.1.) Minibus taxi-type service ANNEXURE BIKITA
- 1) AOECALB113784 2) M MATINISE 6112095578081 3) 4882 TYUTYU LOCATION, BISHO, 5604 Bisho King Taxi Association
- 4) New OL 5) 1 x 15 (Seating)
- 6) Gazette Number: BCM051115 (05 Nov 2015)
- 7.1.) Proposed List of Routes
- 7.1.1.) Minibus taxi-type service ANNEXURE BIKITA
- 1) AOECALB114002 2) Khayaletu Christopher Hloyi 6710155679085 3) 86 MALUTI ROAD, WEST BANK, KING WILLIAMS TOWN, 5600 Bisho King Taxi Association 4) New OL 5) 1 x 15 (Seating)
- 6) Gazette Number: BCM051115 (05 Nov 2015)
- 7.1.) Proposed List of Routes
- 7.1.1.) Minibus taxi-type service ANNEXURE BIKITA
- 1) AOECALB114082 2) TEMBEKILE ELVIS SIDIKI 5806145251083 3) 3791 ZONE 8, ZWELITSHA, 5608 Bisho King Taxi Association
- 4) New OL 5) 1 x 14 (Seating)
- 6) Gazette Number: BCM051115 (05 Nov 2015)
- 7.1.) Proposed List of Routes
- 7.1.1.) Minibus taxi-type service ANNEXURE BIKITA
- 1) AOECALB114083 2) ND BOTOMANE 6908105989089 3) 66 HINTSA CRESCENT, BISHO, BISHO, 5608 Bisho King Taxi Association
- 4) New OL 5) 1 x 15 (Seating)
- 6) Gazette Number: BCM051115 (05 Nov 2015)
- 7.1.) Proposed List of Routes
- 7.1.1.) Minibus taxi-type service ANNEXURE BIKITA

ANNEXURE BIKITA

- King Williams Town (Origin), King Williams Town (Destination) ecbrcad198(31009P31009P00045028)From authorized King Williams Town Rank to any designated Taxi Stop/Rank within King Williams Town and return.
- King Williams Town (Origin), King Williams Town (Destination) ecbrcad199(31009P31009P00045029)From authorized King Williams Town Rank to Ndakana, Peelton, Skobeni, Rhamyiba, Luphondweni, Cwengcwe, Kwamxhalanga, Mxhalanga, Zinyoka, Kwanyande, Balazi, Ethembeni, Liefeld, Nkqantosi, Debe Nek, Gubevu, Bulembu, Kwaqwele, Mamata, Handasi, Masingata, Pirrie, Modaka, Zigodlo, Bonke, Godidi, Kwajubisa, Zimbaba, Mtyolo, Kwalini, Rhayi, Noncampa, Gwaba, Gxwalane, Bhele, Qaga, Masele, Qugqwala, Tyata, Kalana, Tamarha, Dolomba, Zalarha, Mtati, Dubu, Zwelitsha, Machibini, Mimosa Park, Welcome Wood, Gwili-Gwili, Qongqotha, Gwethu, Twecu, Mlakalaka, Phakamisa, Breidbach, Mount Coke and Ndileka return.
- King Williams Town (Origin), Berlin (East London) (Destination) ecbrcad200(31009P3204K500045030)From authorized King Williams Town Rank, along N2 to Berlin Rank and return.
- King Williams Town (Origin), Border Technikon (East London) (Destination) ecbrcad201(31009P320AFK00045031)From authorized King Williams Town Rank, along N2 to Border Technikon, Berlin and return.
- King Williams Town (Origin), Mdantsane (East London) (Destination) ecbrcad203(31009P3204lW00045033)From authorized King Williams Town Rank, along R102 to authorized Mdantsane Rank and return.
- King Williams Town (Origin), East London Taxi Rank (Destination) ecbrcad204(31009P30012M00045034)From authorized King Williams Town Rank along N2 to authorized East London Rank and return.
- King Williams Town (Origin), Bisho (Destination) ecbrcad206(31009P3100NQ00045037)From authorized King Williams Town Rank, along Maitland Road into R63 to authorized Bisho Rank and return.

- King Williams Town (Origin), Stutterheim (Destination) ecbrcad210(31009P3100KA10045042)From authorized King Williams Town Rank, along R346 to join N6, continue to authorized Stutterheim Rank and return.
- King Williams Town (Origin), Whittlesea/Sada (Destination) ecbrcad211(31009P3100MO10045044)From authorized King Williams Town Rank, along R346 to join N6, continue via Stutterheim and Cathcart, turn left into R345 to authorized Whittlesea Rank and return.
- King Williams Town (Origin), Queenstown Taxi Rank (Destination) ecbrcad213(31009P30012K10045046)From authorized King Williams Town Rank, along R346 to join N6, continue via Stutterheim and Cathcart to authorized Queenstown Rank and return.
- King Williams Town (Origin), Queenstown Taxi Rank (Destination) ecbrcad214(31009P30012K10045048)From authorized King Williams Town Rank, along R346 to join N6, continue via Stutterheim and Cathcart, turn left into R345 to Whittlesea, along R67 to authorized Queenstown Rank and return.
- 12. King Williams Town (Origin), Butterworth (Destination) ecbrcad215(31009P31002F10045049)From authorized King Williams Town Rank, along R63 to Komga, along N2 to authorized Butterworth Rank and return.
- King Williams Town (Origin), Keiskammahoek (Amahlati Rural) (Destination) ecbrcad216(31009P3203WN10045050)From authorized King Williams Town Rank, along R63, turn off to authorized
 Keiskammahoek Rank and return.
- King Williams Town (Origin), Alice (Destination) ecbrcad217(31009P31000B10045051)From authorized King Williams Town Rank, along R63 to authorized Alice Rank and return.
- King Williams Town (Origin), Middeldrift (Middeldrift) (Destination) ecbrcad219(31009P3204EF10045053)From authorized King Williams Town Rank, along R63 to Middledrift and return.
- King Williams Town (Origin), Peddie (Destination) ecbrcad220(31009P3100GP10045055)From authorized King Williams Town Rank, along N2 to authorized Peddie Rank and return.
- 17. King Williams Town (Origin), Port Elizabeth (Destination) ecbrcad222(31009P3100NP10045057)From authorized King Williams Town Rank, along N2 via Grahamstown to authorized Port Elizabeth Rank and return.
- 18. King Williams Town (Origin), Cape Town Taxi Rank(Cape Town) (Destination) ecbrcad223(31009P4000WB10045058)From authorized King Williams Town Rank, along N2 via Port Elizabeth, George, Riversdale and Somerset West to authorized Cape Town Rank and return.
- 19. King Williams Town (Origin), Cape Town Taxi Rank(Cape Town) (Destination) ecbrcad224(31009P4000WB10045059)From authorized King Williams Town Rank, join R63, continue along R63 via Fort Beaufort, Cookhouse and Somerset East to N9, along N9 to Aberdeen, along R61 to Beaufort West, along N1 through Laingsburg and Paarl to authorized Cape Town Rank and return.
- King Williams Town (Origin), Welkom (Destination) ecbrcad226(31009P7100MF10045061)From authorized King Williams Town Rank, along R346 to join N6, along the N6 to Bloemfontein, join R30 to authorized Welkom Rank and return.
- 21. King Williams Town (Origin), Carletonville (Destination) ecbrcad228(31009P11002P10045063)From authorized King Williams Town Rank, along R346 to join N6, along the N6 to Bloemfontein, join R30 to Klerksdorp, join N12 to Potchefstroom, turn right to authorized Carletonville Rank and return.
- 22. King Williams Town (Origin), Johannesburg Taxi Rank (Destination) ecbrcad231(31009P1000Z310045066)From authorized King Williams Town Rank, along R346 to join N6, along the N6 to Bloemfontein, join R30 to Klerksdorp, join N12 to Potchefstroom, turn right to Carletonville, then right to authorized Johannesburg Rank and return.
- 23. King Williams Town (Origin), Johannesburg Taxi Rank (Destination) ecbrcad233(31009P1000Z310045068)From authorized King Williams Town Rank, along R346 to Stutterheim, along N6 to Bloemfontein, join N1 via Kroonstad to authorized Johannesburg Rank and return.
- 24. King Williams Town (Origin), Durban Taxi Rank (Destination) ecbrcad237(31009P20018410045072)From authorized King Williams Town Rank, along R63 via Komga to join N2, along N2 authorized Durban Rank and return.
- 25. King Williams Town (Origin), Secunda (Highveld Ridge) (Destination) ecbrcad229(31009P12059J10047709)From authorized King Williams Town Rank, along R346 to join N6, along the N6 to Bloemfontein, join R30 to Klerksdorp, join N12 to Potchefstroom, turn right to Carletonville and Johannesburg, join N3 to authorized Secunda Rank and return.
- 26. King Williams Town Taxi Rank (Origin), Standerton NU (Lekwa Rural) (Destination) ecbrcad580(30012U8203DL10148567)From authorized King William's Town along R346 towards Stutterheim, join N6 towards Queenstown, Jamestown, Alwal North, Rouxville turn right towards Zastron, Wepennar, turn right towards Hobhouse, turn right towards Ladybrandt, Forriesburg, Chlocolan, Bethlehem, join N3 towards Wadden, Vrede, Standarton to Secunda authorised rank and return the same direction (off-loading without loading en route both directions).
- 1) AOECALB112387 2) Nomalungelo Olive Diko 58012109360803) 1143 NU 16, Mdantsane, East London, 5219 MDANTSANE EAST LONDON AND DISTRICTS TAXI ASSOCIATION
- 4) New OL 5) 1 x 15 (Seating)
- 6) Gazette Number: BCMTaxis011115 (01 Nov 2015)
- 7.1.) Proposed List of Routes
- 7.1.1.) Minibus taxi-type service ANNEXURE MELTA

```
1) AOECALB112388 2) ZJ APRIL 6010275371089 3) 41611 PHASE 1 SANTA, GREENFIELDS, EAST LONDON, 5201
MDANTSANE EAST LONDON AND DISTRICTS TAXI ASSOCIATION
4) New OL 5) 1 x 15 (Seating)
6) Gazette Number: BCMTaxis011115 (01 Nov 2015)
7.1.) Proposed List of Routes
7.1.1.) Minibus taxi-type service – ANNEXURE MELTA
1) AOECALB112389 2) NOBUZWE NOTSHE 7701110618085 3) 34 SHERWOOD AVENUE, BEACON BAY, EAST LONDON, 5200
MDANTSANE EAST LONDON AND DISTRICTS TAXI ASSOCIATION
4) New OL 5) 1 x 15 (Seating)
6) Gazette Number: BCMTaxis011115 (01 Nov 2015)
7.1.) Proposed List of Routes
7.1.1.) Minibus taxi-type service - ANNEXURE MELTA
1) AOECALB112455 2) LS NKUMBI 8412235743084 3) 4556 NU8, MDANTSANE, EAST LONDON, 5219
MDANTSANE EAST LONDON AND DISTRICTS TAXI ASSOCIATION
4) New OL 5) 1 x 15 (Seating)
6) Gazette Number: BCMTaxis011115 (01 Nov 2015)
7.1.) Proposed List of Routes
7.1.1.) Minibus taxi-type service – ANNEXURE MELTA
1) AOECALB112457 2) Lindelwa Patricia Monti 6208041019087 3) 4556 Nu8, Mdantsane, 5219
MDANTSANE EAST LONDON AND DISTRICTS TAXI ASSOCIATION
4) New OL 5) 1 x 15 (Seating)
6) Gazette Number: BCMTaxis011115 (01 Nov 2015)
7.1.) Proposed List of Routes
7.1.1.) Minibus taxi-type service – ANNEXURE MELTA
1) AOECALB112482 2) L. MJADU 7810225553085 3) 52067 DICE STREET, RESTON, EAST LONDON, 5201
MDANTSANE EAST LONDON AND DISTRICTS TAXI ASSOCIATION
4) New OL 5) 1 x 15 (Seating)
6) Gazette Number: BCMTaxis011115 (01 Nov 2015)
7.1.) Proposed List of Routes
7.1.1.) Minibus taxi-type service - ANNEXURE MELTA
1) AOECALB112591 2) Luvuyo D Baliso 7803235557089 3) 1317 Nu 13, Mdantsane, 5219
MDANTSANE EAST LONDON AND DISTRICTS TAXI ASSOCIATION
4) LECALB61129 Additional Authority 5) 1 x 15 (Seating)
6) Gazette Number: BCMTaxis011115 (01 Nov 2015)
7.1.) Proposed List of Routes
7.1.1.) Minibus taxi-type service - ANNEXURE MELTA
7.2.) Current List of Routes
7.2.1.) Minibus taxi-type service
East London Taxi Rank (Origin), N2 (East London) (Via Point 1), Kei Mouth (East London) (Destination) -
ecbrcad012(30012M320AEV00043023)From authorized East London Rank, along N2 to Kei Mouth and return.
East London Taxi Rank (Origin), COMMERCIAL (Quigney) (Via Point 1), North East Expressway (East London) (Via Point 2), N2 (East London) (Via Point 3), Butterworth (Destination) - ecbrcad013(30012M31002F10043027)From
authorized East London Rank, along Commercial Road, join Northeast Expressway, along N2 to Butterworth Taxi Rank
```

and return 7.2.1.2.
East London Taxi Rank (Origin), COMMERCIAL (Quigney) (Via Point 1), North East Expressway (East London) (Via Point 2), N2 (East London) (Via Point 3), Butterworth (Via Point 4), Kentani (Destination) -

ecbrcad014(30012M31009Ġ10043029)From authorized East London Rank, along Commercial Road, join Northeast Expressway, along N2 to Butterworth, along Kentani Road to Kentani Rank and return.

East London Taxi Rank (Origin), Idutywa (Destination) - ecbrcad015(30012M31008B10043030)From authorized East London Rank, along Commercial Road, join Northeast Expressway, along N2 to Butterworth to Idutywa Rank and return.

East London Taxi Rank (Origin), Queenstown Taxi Rank (Destination) - ecbrcad018(30012M30012K10043033)From authorized East London Rank to Western Ave, left into Grenville Road, right onto the N2 to King Williams Town, along R346 to join N6, continue via Stutterheim and Cathcart to authorized Queenstown Rank and return. 7.2.1.5.

East London Taxi Rank (Origin), Peddie (Destination) - ecbrcad022(30012M3100GP10043043)From authorized East London Rank, along R72 to Peddie Rank and return.

East London Taxi Rank (Origin), Mooiplaas (Great Kei Rural) (Destination) - ecbrcad011(30012M3204DA10043045)From authorized East London Rank, along Northeast Expressway, join N2 to Mooiplaas and return.

East London Taxi Rank (Origin), Siwalala Taxi Rank (Destination) - ecbrcad029(30012M30014I10043051)From authorized East London Rank to Commercial Road, left into North East Expressway, right onto the N2 to authorized Umtata Rank and return.

7.2.1.8.

Mdantsane (East London) (Origin), Queenstown (Destination) - ecbrcad260(3204IW3100HT10045102)From authorized Mdantsane Rank, along N2 to King Williams Town, along R346 to Stutterheim, along N6 to authorized Queenstown Rank and return.

7.2.1.9.

Mdantsane (East London) (Origin), Butterworth (Destination) - ecbrcad261(3204IW31002F10045103)From Mdantsane

```
Rank, along R102 to Voortrekker Road, along N2 to Butterworth Taxi Rank and return.
Mdantsane (East London) (Origin), Kentani (Destination) - ecbrcad262(3204IW31009G10045104)From Mdantsane Rank,
along R102 to Voortrekker Road, along N2 to Butterworth, along Kentani Road to Kentani Taxi Rank and return.
7211
Mdantsane (East London) (Origin), Idutywa (Destination) - ecbrcad263(3204IW31008B10045105)From Mdantsane Rank,
along R102 to Voortrekker Road, along N2 to Idutywa Taxi Rank and return.
7211
Mdantsane (East London) (Origin), Siwalala Taxi Rank (Destination) - ecbrcad267(3204IW30014I10045111)From
Mdantsane Rank, along R102 to Voortrekker Road, along N2 to Umtata Rank and return.
1) AOECALB112681 2) N.N. MAGILA 7412260545082 3) 97634 NU3, MDANTSANE, 5219
MDANTSANE EAST LONDON AND DISTRICTS TAXI ASSOCIATION
4) New OL 5) 1 x 13 (Seating)
6) Gazette Number: BCMTaxis011115 (01 Nov 2015)
7.1.) Proposed List of Routes
7.1.1.) Minibus taxi-type service - ANNEXURE MELTA
1) AOECALB112783 2) NOVATINE, GLORY TUTU 6303170622080 3) 30140 ST MARY, NEWLANDS, EAST LONDON, 5200
MDANTSANE EAST LONDON AND DISTRICTS TAXI ASSOCIATION
4) New OL 5) 1 x 11 (Seating)
6) Gazette Number: BCMTaxis011115 (01 Nov 2015)
7.1.) Proposed List of Routes
7.1.1.) Minibus taxi-type service – ANNEXURE MELTA
1) AOECALB112929 2) ZAMEKILE, ANELE NCEDE 6303185491083 3) 1016 NU 9, MDANTSANE, 5201 MDANTSANE EAST LONDON AND DISTRICTS TAXI ASSOCIATION 4) New OL 5) 1 x 15 (Seating)
6) Gazette Number: BCMTaxis011115 (01 Nov 2015)
7.1.) Proposed List of Routes
7.1.1.) Minibus taxi-type service – ANNEXURE MELTA
1) AOECALB112977 2) SINDISWA CYNTHIA MALDAKI 5810090191088 3) 1113 NU 14, MDANTSANE, EAST LONDON, 5219
MDANTSANE EAST LONDON AND DISTRICTS TAXI ASSOCIATION
4) New OL 5) 1 x 14 (Seating)
6) Gazette Number: BCMTaxis011115 (01 Nov 2015)
7.1.) Proposed List of Routes
7.1.1.) Minibus taxi-type service - ANNEXURE MELTA
1) AOECALB112978 2) N. TILOLO 5403295299086 3) P.O. Box 57, Mooiplaas, MOOIPLAAS, 5201
MDANTSANE EAST LONDON AND DISTRICTS TAXI ASSOCIATION
4) New OL 5) 1 x 15 (Seating)
6) Gazette Number: BCMTaxis011115 (01 Nov 2015)
7.1.) Proposed List of Routes
7.1.1.) Minibus taxi-type service – ANNEXURE MELTA
1) AOECALB113086 2) Douglas Livingstone Booysen 6106205254088 3) 10 Angus Crescent, Buffalo Flats, East London, 5201 MDANTSANE EAST LONDON AND DISTRICTS TAXI ASSOCIATION
4) New OL 5) 1 x 14 (Seating)
6) Gazette Number: BCMTaxis011115 (01 Nov 2015)
7.1.) Proposed List of Routes
7.1.1.) Minibus taxi-type service - ANNEXURE MELTA
1) AOECALB113317 2) TR QABO 5608215358081 3) 887 NU 15, MDANTSANE, 5219
MDANTSANE EAST LONDON AND DISTRICTS TAXI ASSOCIATION
4) New OL 5) 1 x 15 (Seating)
6) Gazette Number: BCMTaxis011115 (01 Nov 2015)
7.1.) Proposed List of Routes
7.1.1.) Minibus taxi-type service - ANNEXURE MELTA
1) AOECALB113430 2) V. MADOLO 8006075561083 3) 19 PRIOR CRESCENT, QUIGNEY, EAST LONDON, 5200
MDANTSANE EAST LONDON AND DISTRICTS TAXI ASSOCIATION
4) New OL 5) 1 x 15 (Seating)
6) Gazette Number: BCM051115 (05 Nov 2015)
7.1.) Proposed List of Routes
7.1.1.) Minibus taxi-type service – ANNEXURE MELTA
1) AOECALB113507 2) V.G. MAQALEKANE 7810275476088 3) 903 NU.9, MDANTSANE, EAST LONDON, 5219 MDANTSANE EAST LONDON AND DISTRICTS TAXI ASSOCIATION
4) New OL 5) 1 x 15 (Seating)
6) Gazette Number: BCM051115 (05 Nov 2015)
7.1.) Proposed List of Routes
7.1.1.) Minibus taxi-type service – ANNEXURE MELTA
1) AOECALB113586 2) TE ROJI 6804046254081 3) NO 60504 KWETYANA LOC, NEWLANDS, EAST LONDON, 5201
MDANTSANE EAST LONDON AND DISTRICTS TAXI ASSOCIATION
4) New OL 5) 1 x 13 (Seating)
6) Gazette Number: BCM051115 (05 Nov 2015)
```

```
7.1.) Proposed List of Routes
```

7.1.1.) Minibus taxi-type service - ANNEXURE MELTA

1) AOECALB113619 2) D. SIKO 6312255524087 3) 554 NU9, MDANTSANE, EAST LONDON, 5219 MDANTSANE EAST LONDON AND DISTRICTS TAXI ASSOCIATION

4) New OL 5) 1 x 6 (Seating)

6) Gazette Number: BCM051115 (05 Nov 2015)

7.1.) Proposed List of Routes

7.1.1.) Minibus taxi-type service – ANNEXURE MELTA

1) AOECALB113769 2) XOLILE KOBOLANI 7302045666081 3) 245 D Section, Duncan Village, EAST LONDON, 5201 MDANTSANE EAST LONDON AND DISTRICTS TAXI ASSOCIATION

4) New OL 5) 1 x 15 (Seating)

6) Gazette Number: BCM051115 (05 Nov 2015)

7.1.) Proposed List of Routes

7.1.1.) Minibus taxi-type service – ANNEXURE MELTA

1) AOECALB113865 2) SINDISWA CYNTHIA MALDAKI 5810090191088 3) 1113 NU 14, MDANTSANE, EAST LONDON, 5219 MDANTSANE EAST LONDON AND DISTRICTS TAXI ASSOCIATION

4) New OL 5) 1 x 14 (Seating)

6) Gazette Number: BCM051115 (05 Nov 2015)

7.1.) Proposed List of Routes

7.1.1.) Minibus taxi-type service – ANNEXURE MELTA

1) AOECALB113971 2) X. MKENTANE 7607155777084 3) PHUMLANI LOCATION, NEEDS CAMP, EAST LONDON, 5201 MDANTSANE EAST LONDON AND DISTRICTS TAXI ASSOCIATION

4) New OL 5) 1 x 15 (Seating) 6) Gazette Number: BCM051115 (05 Nov 2015)

7.1.) Proposed List of Routes

7.1.1.) Minibus taxi-type service - ANNEXURE MELTA

1) AOECALB114006 2) NTOMBIZILUNGILE CORRAH SOCOSA 6312241018087 3) VILLAGE 9, GOOD HOPE, EAST LONDON, 5201 MDANTSANE EAST LONDON AND DISTRICTS TAXI ASSOCIATION

4) New OL 5) 1 x 15 (Seating)

6) Gazette Number: BCM051115 (05 Nov 2015)

7.1.) Proposed List of Routes

7.1.1.) Minibus taxi-type service - ANNEXURE MELTA

1) AOECALB114086 2) NP Jaxa 5309060834082 3) 3557 NU2, MDANTSANE, 5219

MDANTSANE EAST LONDON AND DISTRICTS TAXI ASSOCIATION

4) LECOLBEC5757 Transfer of OL 5) 1 x 15 (Seating)

6) Gazette Number: BCM051115 (05 Nov 2015)

7.1.) Proposed List of Routes

7.1.1.) Minibus taxi-type service

East London Taxi Rank (Origin), N2 (East London) (Via Point 1), Kei Mouth (East London) (Destination) ecbrcad012(30012M320AEV00043023)From authorized East London Rank, along N2 to Kei Mouth and return.

East London Taxi Rank (Origin), East London Taxi Rank (Destination) - ecbrcad009(30012M30012M00043003)From authorized East London Rank, along N2 to authorized King Williams Town Rank and return.

Area of Operation - From Border Technikon to locations along R102, incl. Dongwe, Nkqonkqweni, Mncotsho and Pakamisa and return. - ecbrcad086(EC0ecbrcad0860044813)From Border Technikon to locations along R102, incl. Dongwe, Nkgonkgweni, Mncotsho and Pakamisa and return.

Area of Operation - From Berlin Rank to locations along R102, incl. Dongwe, Nkgonkgweni, Mncotsho and Pakamisa and return. - ecbrcad077(EC0ecbrcad0770044800)From Berlin Rank to locations along R102, incl. Dongwe, Nkqonkqweni, Mncotsho and Pakamisa and return.

Area of Operation - From authorized East London Rank to any Location/Squater Camp within 20 km of East London, incl. Kwelera, Esanthini, Kwetyana, Grey Hospital, Needs Camp, Mount Coke and Newlands and return.

ecbrcad002(EC0ecbrcad0020042996)From authorized East London Rank to any Location/Squater Camp within 20 km of East London, incl. Kwelera, Esanthini, Kwetyana, Grey Hospital, Needs Camp, Mount Coke and Newlands and return.

East London Taxi Rank (Origin), East London Taxi Rank (Destination) - ecbrcad006(30012M30012M00043000)From authorized East London Rank, along Ziphunzana Bypass to Mdantsane Rank and return

East London Taxi Rank (Origin), East London Taxi Rank (Destination) - ecbrcad007(30012M30012M00043001)From authorized East London Rank, along Amalinda Main Road and Voortrekker Road, join R102 to Mdantsane Rank and return.

7117

East London Taxi Rank (Origin), East London (Destination) - ecbrcad004(30012M31004U00042998)From authorized East London Rank, along Settlersway and R72 to Ncera and/or Chalumna and return. 7.1.1.8.

East London Taxi Rank (Origin), East London (Destination) - ecbrcad005(30012M31004U00042999)From authorized East London Rank, along Mdantsane Access Road to Mdantsane Rank and return.

Area of Operation - From any designated Taxi Stop in Gonubie to locations/resorts within 20 km and return. ecbrcad152(EC0ecbrcad1520044927)From any designated Taxi Stop in Gonubie to locations/resorts within 20 km and 7.1.1.1

Mdantsane (East London) (Origin), Ilitha Township (Buffalo City Rural) (Destination) -

ecbrcad256(3204IW3204K400045097)From authorized Mdantsane Rank, along R102 to Ilitha/Ndevana and return.

Mdantsane (East London) (Origin), Berlin (East London) (Destination) - ecbrcad257(3204IW3204K500045099)From authorized Mdantsane Rank, along N2 to Berlin Rank/Border Technikon and return.

7.1.1.1

Mdantsane (East London) (Origin), Mdantsane (East London) (Destination) - ecbrcad239(3204IW3204IW00045075)From Mdantsane Rank to any location within 20 km, incl. Emncotsho, Noncedo, Liberty, Mount Ruth, Kewuti and Newlands. 7.1.1.1

Mdantsane (East London) (Origin), East London (Destination) - ecbrcad248(3204IW31004U00045085)From authorized Mdantsane Rank, along R102 to any authorized Taxi Rank/Taxi Stop in East London and return.

Mdantsane (East London) (Origin), King Williams Town (Destination) - ecbrcad259(3204IW31009P00045101)From authorized Mdantsane Rank, along R102 and N2 to authorized Taxi Rank in King Williams Town and return.

Mdantsane (East London) (Origin), Mdantsane (East London) (Destination) - ecbrcad246(3204IW3204IW00045083)From authorized Mdantsane Rank, along Mdantsane Access Road to any authorized Taxi Rank/Taxi Stop in East London and return.

7.1.1.1

Mdantsane (East London) (Origin), East London (Destination) - ecbrcad247(3204IW31004U00045084)From authorized Mdantsane Rank, along Ziphunzana Bypass to any authorized Taxi Rank/Taxi Stop in East London and return.

7.1.1.1

Mdantsane (East London) (Origin), Gonubie (East London) (Destination) - ecbrcad250(3204IW3204CX00045088)From authorized Mdantsane Rank, along R102, Western Ave. and N2 to Gonubie Main Road to authorized Taxi Rank/Taxi Stop in Gonubie and return.

7.1.1.1

Mdantsane (East London) (Origin), Mdantsane (East London) (Destination) - ecbrcad238(3204IW3204IW00045073)From authorized Mdantsane Rank to any point within Mdantsane and return.

7.1.1.1

East London Taxi Rank (Origin), East London (Stopping Point 1), East London (Destination) - ecbrcad001(30012M31004U00042984)From authorized East London Rank to any designated Taxi Stops within East London and return.

7.1.1.2

East London Taxi Rank (Origin), Mooiplaas (Great Kei Rural) (Destination) - ecbrcad011(30012M3204DA10043045)From authorized East London Rank, along Northeast Expressway, join N2 to Mooiplaas and return.

ANNEXURE MELTA

- East London Taxi Rank (Origin), Mooiplaas (Great Kei Rural) (Destination) ecbrcad011(30012M3204DA10043045)From authorized East London Rank, along Northeast Expressway, join N2 to Mooiplaas and return.
- East London Taxi Rank (Origin), Peddie (Destination) ecbrcad022(30012M3100GP10043043)From authorized East London Rank, along R72 to Peddie Rank and return.
- East London Taxi Rank (Origin), Queenstown Taxi Rank (Destination) ecbrcad018(30012M30012K10043033)From authorized East London Rank to Western Ave, left into Grenville Road, right onto the N2 to King Williams Town, along R346 to join N6, continue via Stutterheim and Cathcart to authorized Queenstown Rank and return.
- East London Taxi Rank (Origin), Idutywa (Destination) ecbrcad015(30012M31008B10043030)From authorized East London Rank, along Commercial Road, join Northeast Expressway, along N2 to Butterworth to Idutywa Rank and return.
- East London Taxi Rank (Origin), East London Taxi Rank (Destination) ecbrcad009(30012M30012M00043003)From authorized East London Rank, along N2 to authorized King Williams Town Rank and return.
- East London Taxi Rank (Origin), N2 (East London) (Via Point 1), Kei Mouth (East London) (Destination) ecbrcad012(30012M320AEV00043023)From authorized East London Rank, along N2 to Kei Mouth and return.
- East London Taxi Rank (Origin), COMMERCIAL (Quigney) (Via Point 1), North East Expressway (East London) (Via Point 2), N2 (East London) (Via Point 3), Butterworth (Via Point 4), Kentani (Destination) ecbrcad014(30012M31009G10043029)From authorized East London Rank, along Commercial Road, join Northeast Expressway, along N2 to Butterworth, along Kentani Road to Kentani Rank and return.
- East London Taxi Rank (Origin), COMMERCIAL (Quigney) (Via Point 1), North East Expressway (East London) (Via Point 2), N2 (East London) (Via Point 3), Butterworth (Destination) - ecbrcad013(30012M31002F10043027)From authorized East London Rank, along Commercial Road, join Northeast Expressway, along N2 to Butterworth Taxi Rank and return
- 9. East London Taxi Rank (Origin), East London (Destination) ecbrcad004(30012M31004U00042998)From authorized East London Rank, along Settlersway and R72 to Ncera and/or Chalumna and return.
- East London Taxi Rank (Origin), East London Taxi Rank (Destination) ecbrcad006(30012M30012M00043000)From authorized East London Rank, along Ziphunzana Bypass to Mdantsane Rank and return
- East London Taxi Rank (Origin), East London (Destination) ecbrcad005(30012M31004U00042999)From authorized East London Rank, along Mdantsane Access Road to Mdantsane Rank and return.

- East London Taxi Rank (Origin), East London Taxi Rank (Destination) ecbrcad007(30012M30012M00043001)From authorized East London Rank, along Amalinda Main Road and Voortrekker Road, join R102 to Mdantsane Rank and return.
- 13. Mdantsane (East London) (Origin), Durban Taxi Rank (Destination) ecbrcad268(3204IW20018410045112)From Mdantsane Rank, along R102 to Voortrekker Road, along N2 to authorized Durban Rank and return.
- Mdantsane (East London) (Origin), Johannesburg Taxi Rank (Destination) ecbrcad269(3204IW1000Z310045113)From Mdantsane Rank, along N2 to King Williams Town, along R346 to Stutterheim, along N6 to Bloemfontein, join N1 to authorized Johannesburg Rank and return.
- East London (Origin), Buffalo City Rural (Destination) ECBRCAD002a(31004U31002A00162660)From authorized East London Rank any Location/Squater Camp within 20 km of East London, incl. Kwelera, Esanthini, Kwetyana, Grey Hospital, Needs Camp, Mount Coke and Newlands and return.
- Berlin (East London) (Origin), Buffalo City Rural (Destination) ecbrcad077a(3204K531002A00162682)From Berlin Rank to locations along R102, incl. Dongwe, Nkqonkqweni, Mncotsho and Pakamisa and return.
- Gonubie (East London) (Origin), Buffalo City Rural (Destination) ecbrcad152a(3204CX31002A00162689)From any designated Taxi Stop in Gonubie to locations/resorts within 20 km and return.
- 18. Border Technikon (East London) (Origin), Buffalo City Rural (Destination) ecbrcad086a(320AFK31002A00162687)From Border Technikon to locations along R102, incl. Dongwe, Nkqonkqweni, Mncotsho and Pakamisa and return.
- 19. Mdantsane (East London) (Origin), Cape Town Taxi Rank(Cape Town) (Destination) ecbrcad266(3204IW4000WB10045110)From Mdantsane Rank, along N2 to King Williams Town, join R63 via Somerset East, along R75, join N9 to Aberdeen, along R61 to Beaufort West, along N1 through Paarl to authorized Taxi Rank in Cape Town and return.
- 20. Mdantsane (East London) (Origin), Siwalala Taxi Rank (Destination) ecbrcad267(3204lW30014l10045111)From Mdantsane Rank, along R102 to Voortrekker Road, along N2 to Umtata Rank and return.
- 21. Mdantsane (East London) (Origin), Cape Town Taxi Rank(Cape Town) (Destination) ecbrcad265(3204IW4000WB10045109)From Mdantsane Rank, along N2 via King Williams Town and Somerset West to authorized Taxi Rank in Cape Town and return.
- 22. Mdantsane (East London) (Origin), Port Elizabeth (Destination) ecbrcad264(3204IW3100NP10045106)From Mdantsane Rank, along N2 to authorized Taxi Rank in Port Elizabeth and return.
- 23. Mdantsane (East London) (Origin), Kentani (Destination) ecbrcad262(3204IW31009G10045104)From Mdantsane Rank, along R102 to Voortrekker Road, along N2 to Butterworth, along Kentani Road to Kentani Taxi Rank and return.
- 24. Mdantsane (East London) (Origin), Idutywa (Destination) ecbrcad263(3204IW31008B10045105)From Mdantsane Rank, along R102 to Voortrekker Road, along N2 to Idutywa Taxi Rank and return.
- Mdantsane (East London) (Origin), Queenstown (Destination) ecbrcad260(3204IW3100HT10045102)From authorized Mdantsane Rank, along N2 to King Williams Town, along R346 to Stutterheim, along N6 to authorized Queenstown Rank and return
- 26. Mdantsane (East London) (Origin), Butterworth (Destination) ecbrcad261(3204IW31002F10045103)From Mdantsane Rank, along R102 to Voortrekker Road, along N2 to Butterworth Taxi Rank and return.
- 27. Mdantsane (East London) (Origin), Ilitha Township (Buffalo City Rural) (Destination) ecbrcad256(3204IW3204K400045097)From authorized Mdantsane Rank, along R102 to Ilitha/Ndevana and return.
- 28. Mdantsane (East London) (Origin), Berlin (East London) (Destination) ecbrcad257(3204IW3204K500045099)From authorized Mdantsane Rank, along N2 to Berlin Rank/Border Technikon and return.
- 29. Mdantsane (East London) (Origin), King Williams Town (Destination) ecbrcad259(3204IW31009P00045101)From authorized Mdantsane Rank, along R102 and N2 to authorized Taxi Rank in King Williams Town and return.
- East London Taxi Rank (Origin), Siwalala Taxi Rank (Destination) ecbrcad029(30012M30014I10043051)From
 authorized East London Rank to Commercial Road, left into North East Expressway, right onto the N2 to authorized
 Umtata Rank and return.
- 31. East London Taxi Rank (Origin), Port Elizabeth (Destination) ecbrcad025(30012M3100NP10043047)From authorized East London Rank to Western Ave, left into Grenville Road, right onto the N2 to authorized Port Elizabeth Rank and return
- 32. East London Taxi Rank (Origin), East London (Stopping Point 1), East London (Destination) ecbrcad001(30012M31004U00042984)From authorized East London Rank to any designated Taxi Stops within East London and return.
- 33. Mdantsane (East London) (Origin), Mdantsane (East London) (Destination) ecbrcad238(3204IW3204IW00045073)From authorized Mdantsane Rank to any point within Mdantsane and return.
- 34. Mdantsane (East London) (Origin), Mdantsane (East London) (Destination) ecbrcad239(3204IW3204IW00045075)From

Mdantsane Rank to any location within 20 km, incl. Emncotsho, Noncedo, Liberty, Mount Ruth, Kewuti and Newlands.

- 35. Mdantsane (East London) (Origin), East London (Destination) ecbrcad247(3204IW31004U00045084)From authorized Mdantsane Rank, along Ziphunzana Bypass to any authorized Taxi Rank/Taxi Stop in East London and return.
- 36. Mdantsane (East London) (Origin), Mdantsane (East London) (Destination) ecbrcad246(3204IW3204IW00045083)From authorized Mdantsane Rank, along Mdantsane Access Road to any authorized Taxi Rank/Taxi Stop in East London and return.
- 37. Mdantsane (East London) (Origin), East London (Destination) ecbrcad248(3204IW31004U00045085)From authorized Mdantsane Rank, along R102 to any authorized Taxi Rank/Taxi Stop in East London and return.
- Mdantsane (East London) (Origin), Gonubie (East London) (Destination) ecbrcad250(3204IW3204CX00045088)From authorized Mdantsane Rank, along R102, Western Ave. and N2 to Gonubie Main Road to authorized Taxi Rank/Taxi Stop in Gonubie and return.
- 1) AOECALB112528 2) ARMSTRONG LANGA 6206055493081 3) 2185 Dimbaza, DIMBAZA, 5671 Dimbaza and Districts Taxi Association
- 4) New OL 5) 1 x 15 (Seating)
- 6) Gazette Number: BCMTaxis011115 (01 Nov 2015)
- 7.1.) Proposed List of Routes
- 7.1.1.) Minibus taxi-type service ANNEXURE DIDITA
- 1) AOECALB112592 2) Aurelio Chipissane Machava 5112075173185 3) 1446 Dimbaza Township, DIMBAZA, 5671 Dimbaza and Districts Taxi Association
- 4) New OL 5) 1 x 15 (Seating)
- 6) Gazette Number: BCMTaxis011115 (01 Nov 2015)
- 7.1.) Proposed List of Routes
- 7.1.1.) Minibus taxi-type service ANNEXURE DIDITA
- 1) AOECALB112775 2) M MBILASE 6903156427089 3) Box 212, Dimbaza, 5671 Dimbaza and Districts Taxi Association
- 4) New OL 5) 1 x 13 (Seating)
- 6) Gazette Number: BCMTaxis011115 (01 Nov 2015)
- 7.1.) Proposed List of Routes
- 7.1.1.) Minibus taxi-type service ANNEXURE DIDITA
- 1) AOECALB113195 2) L LUCAS 9304265959087 3) 21 Zuurberg Street, West Bank, King William's Town, 5600 Dimbaza and Districts Taxi Association
- 4) New OL 5) 1 x 14 (Seating)
- 6) Gazette Number: BCMTaxis011115 (01 Nov 2015)
- 7.1.) Proposed List of Routes
- 7.1.1.) Minibus taxi-type service ANNEXURE DIDITA
- 1) AOECALB113197 2) LUYANDA TUKAYI 8908175916085 3) P.O. Box 212, KING WILLIAM'S TOWN, 5600 Dimbaza and Districts Taxi Association
- 4) New OL 5) 1 x 21 (Seating)
- 6) Gazette Number: BCMTaxis011115 (01 Nov 2015)
- 7.1.) Proposed List of Routes
- 7.1.1.) Minibus taxi-type service ANNEXURE DIDITA
- 1) AOECALB113857 2) MONDE VERNON MARWANQA 6808106093081 3) 215 MAIN STREET, DIMBAZA, 5671 Dimbaza and Districts Taxi Association
- 4) LECALB63684 Additional Authority 5) 1 x 14 (Seating)
- 6) Gazette Number: BCM051115 (05 Nov 2015)
- 7.1.) Proposed List of Routes
- 7.1.1.) Minibus taxi-type service ANNEXURE DIDITA
- 7.2.) Current List of Routes
- 7.2.1.) Minibus taxi-type service

King Williams Town (Origin), Butterworth (Destination) - ecbrcad215(31009P31002F10045049)From authorized King Williams Town Rank, along R63 to Komga, along N2 to authorized Butterworth Rank and return. 7.2.1.1.

King Williams Town (Origin), Queenstown Taxi Rank (Destination) - ecbrcad214(31009P30012K10045048)From authorized King Williams Town Rank, along R346 to join N6, continue via Stutterheim and Cathcart, turn left into R345 to Whittlesea, along R67 to authorized Queenstown Rank and return. 7.2.1.2.

King Williams Town (Origin), Queenstown Taxi Rank (Destination) - ecbrcad213(31009P30012K10045046)From authorized King Williams Town Rank, along R346 to join N6, continue via Stutterheim and Cathcart to authorized Queenstown Rank and return.

7.2.1.3.

King Williams Town (Origin), Whittlesea/Sada (Destination) - ecbrcad211(31009P3100MO10045044)From authorized King Williams Town Rank, along R346 to join N6, continue via Stutterheim and Cathcart, turn left into R345 to authorized Whittlesea Rank and return.

7.2.1.4.

King Williams Town (Origin), Peddie (Destination) - ecbrcad220(31009P3100GP10045055)From authorized King Williams Town Rank, along N2 to authorized Peddie Rank and return.

King Williams Town (Origin), Middeldrift (Middeldrift) (Destination) - ecbrcad219(31009P3204EF10045053)From authorized King Williams Town Rank, along R63 to Middledrift and return. 7.2.1.6.

No. 39389

7.2.1.7.

King Williams Town (Origin), Keiskammahoek (Amahlati Rural) (Destination) -

ecbrcad216(31009P3203WN10045050)From authorized King Williams Town Rank, along R63, turn off to authorized Keiskammahoek Rank and return.

7.2.1.8.

King Williams Town (Origin), Grahamstown (Destination) - ecbrcad221(31009P31006E10045056)From authorized King Williams Town Rank, along N2 via Peddie to authorized Grahamstown Rank and return.

King Williams Town (Origin), Welkom (Destination) - ecbrcad226(31009P7100MF10045061)From authorized King Williams Town Rank, along R346 to join N6, along the N6 to Bloemfontein, join R30 to authorized Welkom Rank and return.

7.2.1.1

King Williams Town (Origin), Johannesburg Taxi Rank (Destination) - ecbrcad231(31009P1000Z310045066)From authorized King Williams Town Rank, along R346 to join N6, along the N6 to Bloemfontein, join R30 to Klerksdorp, join N12 to Potchefstroom, turn right to Carletonville, then right to authorized Johannesburg Rank and return.

King Williams Town (Origin), Johannesburg Taxi Rank (Destination) - ecbrcad232(31009P1000Z310045067)From authorized King Williams Town Rank, along R346 to join N6, along the N6 to Rouxville, along R26 via Bethlehem, Vanderbijlpark and Vereeniging to authorized Johannesburg Rank and return.

King Williams Town (Origin), Johannesburg Taxi Rank (Destination) - ecbrcad233(31009P1000Z310045068)From authorized King Williams Town Rank, along R346 to Stutterheim, along N6 to Bloemfontein, join N1 via Kroonstad to authorized Johannesburg Rank and return.

King Williams Town (Origin), Durban Taxi Rank (Destination) - ecbrcad237(31009P20018410045072)From authorized King Williams Town Rank, along R63 via Komga to join N2, along N2 authorized Durban Rank and return. 7.2.1.1

- 1) AOECALB113861 2) MONDE VERNON MARWANQA 6808106093081 3) 215 MAIN STREET, DIMBAZA, 5671 Dimbaza and Districts Taxi Association
- 4) LECALB63678 Additional Authority 5) 1 x 15 (Seating)
- 6) Gazette Number: BCM051115 (05 Nov 2015)
- 7.1.) Proposed List of Routes
- 7.1.1.) Minibus taxi-type service ANNEXURE DIDITA
- 7.2.) Current List of Routes
- 7.2.1.) Minibus taxi-type service

King Williams Town (Origin), Johannesburg Taxi Rank (Destination) - ecbrcad231(31009P1000Z310045066)From authorized King Williams Town Rank, along R346 to join N6, along the N6 to Bloemfontein, join R30 to Klerksdorp, join N12 to Potchefstroom, turn right to Carletonville, then right to authorized Johannesburg Rank and return.

King Williams Town (Origin), Johannesburg Taxi Rank (Destination) - ecbrcad232(31009P1000Z310045067)From authorized King Williams Town Rank, along R346 to join N6, along the N6 to Rouxville, along R26 via Bethlehem, Vanderbijlpark and Vereeniging to authorized Johannesburg Rank and return.

King Williams Town (Origin), Johannesburg Taxi Rank (Destination) - ecbrcad233(31009P1000Z310045068)From authorized King Williams Town Rank, along R346 to Stutterheim, along N6 to Bloemfontein, join N1 via Kroonstad to authorized Johannesburg Rank and return.

7.2.1.3.

King Williams Town (Origin), Durban Taxi Rank (Destination) - ecbrcad237(31009P20018410045072)From authorized King Williams Town Rank, along R63 via Komga to join N2, along N2 authorized Durban Rank and return. 7.2.1.4.

King Williams Town (Origin), Middeldrift (Middeldrift) (Destination) - ecbrcad219(31009P3204EF10045053)From authorized King Williams Town Rank, along R63 to Middledrift and return.

King Williams Town (Origin), Peddie (Destination) - ecbrcad220(31009P3100GP10045055)From authorized King Williams Town Rank, along N2 to authorized Peddie Rank and return.

King Williams Town (Origin), Grahamstown (Destination) - ecbrcad221(31009P31006E10045056)From authorized King Williams Town Rank, along N2 via Peddie to authorized Grahamstown Rank and return.

King Williams Town (Origin), Welkom (Destination) - ecbrcad226(31009P7100MF10045061)From authorized King Williams Town Rank, along R346 to join N6, along the N6 to Bloemfontein, join R30 to authorized Welkom Rank and return.

7.2.1.8 King Williams Town (Origin), Alice (Destination) - ecbrcad217(31009P31000B10045051)From authorized King Williams Town Rank, along R63 to authorized Alice Rank and return.

7.2.1.9.

King Williams Town (Origin), Keiskammahoek (Amahlati Rural) (Destination) - ecbrcad216(31009P3203WN10045050)From authorized King Williams Town Rank, along R63, turn off to authorized Keiskammahoek Rank and return.

7.2.1.1

King Williams Town (Origin), Butterworth (Destination) - ecbrcad215(31009P31002F10045049)From authorized King Williams Town Rank, along R63 to Komga, along N2 to authorized Butterworth Rank and return.

King Williams Town (Origin), Queenstown Taxi Rank (Destination) - ecbrcad214(31009P30012K10045048)From authorized King Williams Town Rank, along R346 to join N6, continue via Stutterheim and Cathcart, turn left into R345 to Whittlesea, along R67 to authorized Queenstown Rank and return.

7.2.1.1

King Williams Town (Origin), Queenstown Taxi Rank (Destination) - ecbrcad213(31009P30012K10045046)From authorized King Williams Town Rank, along R346 to join N6, continue via Stutterheim and Cathcart to authorized Queenstown Rank and return.

7.2.1.1

King Williams Town (Origin), Whittlesea/Sada (Destination) - ecbrcad211(31009P3100MO10045044)From authorized King Williams Town Rank, along R346 to join N6, continue via Stutterheim and Cathcart, turn left into R345 to authorized Whittlesea Rank and return.

7211

ANNEXURE DIDITA

- King Williams Town (Origin), Secunda (Highveld Ridge) (Destination) ecbrcad229(31009P12059J10047709)From
 authorized King Williams Town Rank, along R346 to join N6, along the N6 to Bloemfontein, join R30 to Klerksdorp, join
 N12 to Potchefstroom, turn right to Carletonville and Johannesburg, join N3 to authorized Secunda Rank and return.
- Bisho (Origin), Mdantsane (East London) (Destination) ecbrcad083(3100NQ3204IW00044809)From authorized Bisho Rank, along N2 and R102 to authorized Mdantsane Rank and return.
- Bisho (Origin), Berlin (East London) (Destination) ecbrcad084(3100NQ3204K500044810) From authorized Bisho Rank, along N2 to authorized Berlin Rank and return.
- Bisho (Origin), Border Technikon (Buffalo City Rural) (Destination) ecbrcad085(3100NQ3204KD00044812)From authorized Bisho Rank, along N2 to Border Technikon, Berlin and return.
- Dimbaza (Buffalo City Rural) (Origin), Dimbaza (Buffalo City Rural) (Destination) ecbrcad120(3203T43203T400044882)From authorized Dimbaza Rank to any designated Taxi Stop/Rank within Dimbaza and return
- Dimbaza (Buffalo City Rural) (Origin), King Williams Town (Destination) ecbrcad121(3203T431009P00044883)From authorized Dimbaza Rank, along R63 to authorized King Williams Town Rank and return.
- King Williams Town (Origin), Bethlehem (Destination) ecbrcad230(31009P71001B10047726)From authorised King William's Rank, along R346 to join N6, along N6 to Rouxville along R26 via Wepener and Bethlehem to 57, along 57 via Heilbron to authorised Secunda rank and return.
- 8. Dimbaza (Buffalo City Rural) (Origin), Buffalo City Rural (Destination) ecbrcad122a(3203T431002A00162703)From authorized Dimbaza Rank, along R63 to Zihlaleni and return.
- 9. King Williams Town (Origin), King Williams Town (Destination) ecbrcad198(31009P31009P00045028)From authorized King Williams Town Rank to any designated Taxi Stop/Rank within King Williams Town and return.
- 10. King Williams Town (Origin), King Williams Town (Destination) ecbrcad199(31009P31009P00045029)From authorized King Williams Town Rank to Ndakana, Peelton, Skobeni, Rhamyiba, Luphondweni, Cwengcwe, Kwamxhalanga, Mxhalanga, Zinyoka, Kwanyande, Balazi, Ethembeni, Liefeld, Nkqantosi, Debe Nek, Gubevu, Bulembu, Kwaqwele, Mamata, Handasi, Masingata, Pirrie, Modaka, Zigodlo, Bonke, Godidi, Kwajubisa, Zimbaba, Mtyolo, Kwalini, Rhayi, Noncampa, Gwaba, Gxwalane, Bhele, Qaga, Masele, Qugqwala, Tyata, Kalana, Tamarha, Dolomba, Zalarha, Mtati, Dubu, Zwelitsha, Machibini, Mimosa Park, Welcome Wood, Gwili-Gwili, Qongqotha, Gwethu, Twecu, Mlakalaka, Phakamisa, Breidbach, Mount Coke and Ndileka return.
- 11. King Williams Town (Origin), Berlin (East London) (Destination) ecbrcad200(31009P3204K500045030)From authorized King Williams Town Rank, along N2 to Berlin Rank and return.
- King Williams Town (Origin), Border Technikon (East London) (Destination) ecbrcad201(31009P320AFK00045031)From authorized King Williams Town Rank, along N2 to Border Technikon, Berlin and return.
- 13. King Williams Town (Origin), Mdantsane (East London) (Destination) ecbrcad203(31009P3204IW00045033)From authorized King Williams Town Rank, along R102 to authorized Mdantsane Rank and return.
- King Williams Town (Origin), East London Taxi Rank (Destination) ecbrcad204(31009P30012M00045034)From authorized King Williams Town Rank along N2 to authorized East London Rank and return.
- 15. King Williams Town (Origin), East London Taxi Rank (Destination) ecbrcad205(31009P30012M00045035)From authorized King Williams Town Rank, along N2 to Berlin, then proceed along N2 to authorized East London Rank and return.
- King Williams Town (Origin), Bisho (Destination) ecbrcad206(31009P3100NQ00045037)From authorized King Williams Town Rank, along Maitland Road into R63 to authorized Bisho Rank and return.
- 17. King Williams Town (Origin), Stutterheim (Destination) ecbrcad210(31009P3100KA10045042)From authorized King Williams Town Rank, along R346 to join N6, continue to authorized Stutterheim Rank and return.
- 18. King Williams Town (Origin), Whittlesea/Sada (Destination) ecbrcad211(31009P3100MO10045044)From authorized King Williams Town Rank, along R346 to join N6, continue via Stutterheim and Cathcart, turn left into R345 to authorized Whittlesea Rank and return.

- King Williams Town (Origin), Queenstown Taxi Rank (Destination) ecbrcad213(31009P30012K10045046)From authorized King Williams Town Rank, along R346 to join N6, continue via Stutterheim and Cathcart to authorized Queenstown Rank and return.
- 20. King Williams Town (Origin), Queenstown Taxi Rank (Destination) ecbrcad214(31009P30012K10045048)From authorized King Williams Town Rank, along R346 to join N6, continue via Stutterheim and Cathcart, turn left into R345 to Whittlesea, along R67 to authorized Queenstown Rank and return.
- 21. King Williams Town (Origin), Butterworth (Destination) ecbrcad215(31009P31002F10045049)From authorized King Williams Town Rank, along R63 to Komga, along N2 to authorized Butterworth Rank and return.
- King Williams Town (Origin), Keiskammahoek (Amahlati Rural) (Destination) ecbrcad216(31009P3203WN10045050)From authorized King Williams Town Rank, along R63, turn off to authorized Keiskammahoek Rank and return.
- 23. King Williams Town (Origin), Alice (Destination) ecbrcad217(31009P31000B10045051)From authorized King Williams Town Rank, along R63 to authorized Alice Rank and return.
- King Williams Town (Origin), Middeldrift (Middeldrift) (Destination) ecbrcad219(31009P3204EF10045053)From authorized King Williams Town Rank, along R63 to Middledrift and return.
- 25. King Williams Town (Origin), Peddie (Destination) ecbrcad220(31009P3100GP10045055)From authorized King Williams Town Rank, along N2 to authorized Peddie Rank and return.
- 26. King Williams Town (Origin), Grahamstown (Destination) ecbrcad221(31009P31006E10045056)From authorized King Williams Town Rank, along N2 via Peddie to authorized Grahamstown Rank and return.
- 27. King Williams Town (Origin), Port Elizabeth (Destination) ecbrcad222(31009P3100NP10045057)From authorized King Williams Town Rank, along N2 via Grahamstown to authorized Port Elizabeth Rank and return.
- 28. King Williams Town (Origin), Cape Town Taxi Rank(Cape Town) (Destination) ecbrcad223(31009P4000WB10045058)From authorized King Williams Town Rank, along N2 via Port Elizabeth, George, Riversdale and Somerset West to authorized Cape Town Rank and return.
- 29. King Williams Town (Origin), Cape Town Taxi Rank(Cape Town) (Destination) ecbrcad224(31009P4000WB10045059)From authorized King Williams Town Rank, join R63, continue along R63 via Fort Beaufort, Cookhouse and Somerset East to N9, along N9 to Aberdeen, along R61 to Beaufort West, along N1 through Laingsburg and Paarl to authorized Cape Town Rank and return.
- 30. King Williams Town (Origin), Welkom (Destination) ecbrcad226(31009P7100MF10045061)From authorized King Williams Town Rank, along R346 to join N6, along the N6 to Bloemfontein, join R30 to authorized Welkom Rank and
- 31. King Williams Town (Origin), Johannesburg Taxi Rank (Destination) ecbrcad231(31009P1000Z310045066)From authorized King Williams Town Rank, along R346 to join N6, along the N6 to Bloemfontein, join R30 to Klerksdorp, join N12 to Potchefstroom, turn right to Carletonville, then right to authorized Johannesburg Rank and return.
- 32. King Williams Town (Origin), Johannesburg Taxi Rank (Destination) ecbrcad232(31009P1000Z310045067)From authorized King Williams Town Rank, along R346 to join N6, along the N6 to Rouxville, along R26 via Bethlehem, Vanderbijlpark and Vereeniging to authorized Johannesburg Rank and return.
- 33. King Williams Town (Origin), Johannesburg Taxi Rank (Destination) ecbrcad233(31009P1000Z310045068)From authorized King Williams Town Rank, along R346 to Stutterheim, along N6 to Bloemfontein, join N1 via Kroonstad to authorized Johannesburg Rank and return.
- 34. King Williams Town (Origin), Siwalala Taxi Rank (Destination) ecbrcad236(31009P30014I10045071)From authorized King Williams Town Rank, along R63 via Komga to join N2, along N2 authorized Umtata Rank and return.
- 35. King Williams Town (Origin), Durban Taxi Rank (Destination) ecbrcad237(31009P20018410045072)From authorized King Williams Town Rank, along R63 via Komga to join N2, along N2 authorized Durban Rank and return.
- 1) AOECALB112773 2) N.S. CHAGI 6501150118082 3) 22 Ostrich Street, Amalinda Forest, EAST LONDON, 5201 MDANTSANE UNCEDO SERVICE TAXI ASSOCIATION
- 4) New OL 5) 1 x 21 (Seating)
- 6) Gazette Number: BCMTaxis011115 (01 Nov 2015)
- 7.1.) Proposed List of Routes
- 7.1.1.) Minibus taxi-type service ANNEXURE MUSTA
- 1) AOECALB112774 2) N.S. CHAGI 6501150118082 3) 22 Ostrich Street, Amalinda Forest, EAST LONDON, 5201 MDANTSANE UNCEDO SERVICE TAXI ASSOCIATION
- 4) New OL 5) 1 x 15 (Seating)
- 6) Gazette Number: BCMTaxis011115 (01 Nov 2015)
- 7.1.) Proposed List of Routes
- 7.1.1.) Minibus taxi-type service ANNEXURE MUSTA
- 1) AOECALB113103 2) L.P. TOM 7911110536084 3) 2080 NU 9, MDANTSANE, 5600 MDANTSANE UNCEDO SERVICE TAXI ASSOCIATION

```
4) New OL 5) 1 x 15 (Seating)
6) Gazette Number: BCMTaxis011115 (01 Nov 2015)
7.1.) Proposed List of Routes
7.1.1.) Minibus taxi-type service – ANNEXURE MUSTA
1) AOECALB113164 2) Zamile Wilton Dom 5801035818083 3) 2009 NU 9, MDANTSANE, 5219 MDANTSANE UNCEDO SERVICE TAXI ASSOCIATION
4) New OL 5) 1 x 15 (Seating)
6) Gazette Number: BCMTaxis011115 (01 Nov 2015)
7.1.) Proposed List of Routes
7.1.1.) Minibus taxi-type service - ANNEXURE MUSTA
1) AOECALB113169 2) Mandlonke Edmund Mboni, 4605305492086 3) 102 Davbermann Street, BERLIN, 5660
MDANTSANE UNCEDO SERVICE TAXI ASSOCIATION
4) New OL 5) 1 x 15 (Seating)
6) Gazette Number: BCMTaxis011115 (01 Nov 2015)
7.1.) Proposed List of Routes
7.1.1.) Minibus taxi-type service - ANNEXURE MUSTA
1) AOECALB113179 2) SONWABO MBONISWA 83062454340823) 634 NU 17, MDANTSANE, 5219
MDANTSANE UNCEDO SERVICE TAXI ASSOCIATION
4) New OL 5) 1 x 15 (Seating)
6) Gazette Number: BCMTaxis011115 (01 Nov 2015)
7.1.) Proposed List of Routes
7.1.1.) Minibus taxi-type service – ANNEXURE MUSTA
1) AOECALB113194 2) Lungiswa Mfana-Mabija 71061606710853) 513 NU 17, MDANTSANE 5219 MDANTSANE UNCEDO SERVICE TAXI ASSOCIATION
4) New OL 5) 1 x 21 (Seating)
6) Gazette Number: BCMTaxis011115 (01 Nov 2015)
7.1.) Proposed List of Routes
7.1.1.) Minibus taxi-type service – ANNEXURE MUSTA
1) AOECALB113384 2) MONDE NGANGANI 5605055904081 3) 3635 NU2, MDANTSANE, 5219
MDANTSANE UNCEDO SERVICE TAXI ASSOCIATION
4) New OL 5) 1 x 15 (Seating)
6) Gazette Number: BCM051115 (05 Nov 2015)
7.1.) Proposed List of Routes
7.1.1.) Minibus taxi-type service - ANNEXURE MUSTA
1) AOECALB113727 2) Nkosinathi Mnyapa 8003015354083 3) 4703 NU 8, Mdantsane, 5219
MDANTSANE UNCEDO SERVICE TAXI ASSOCIATION
4) LECALB67517 Additional Authority 5) 1 x 15 (Seating)
6) Gazette Number: BCM051115 (05 Nov 2015)
7.1.) Proposed List of Routes
7.1.1.) Minibus taxi-type service – ANNEXURE MUSTA
7.2.) Current List of Routes
```

7.2.) Current List of Routes

7.2.1.) Minibus taxi-type service

East London Taxi Rank (Origin), COMMERCIAL (Quigney) (Via Point 1), North East Expressway (East London) (Via Point 2), N2 (East London) (Via Point 3), Butterworth (Destination) - ecbrcad013(30012M31002F10043027)From authorized East London Rank, along Commercial Road, join Northeast Expressway, along N2 to Butterworth Taxi Rank and return

7.2.1.1.

East London Taxi Rank (Origin), Idutywa (Destination) - ecbrcad015(30012M31008B10043030)From authorized East London Rank, along Commercial Road, join Northeast Expressway, along N2 to Butterworth to Idutywa Rank and return. 7 2 1 2

East London Taxi Rank (Origin), Queenstown Taxi Rank (Destination) - ecbrcad016(30012M30012K10043031)From authorized East London Rank to Commercial Road, left onto the North East Expressway, left at the Traffic Circle, along the N6 to authorized Queenstown Rank and return.

7.2.1.3.

East London Taxi Rank (Origin), Fort Beaufort (Destination) - ecbrcad020(30012M31005Q10043041)From authorized East London Rank to Western Ave, left into Grenville Road, right onto the N2 to King Williams Town, join R63 to authorized Fort Beaufort Rank and return.

7.2.1.4.

East London Taxi Rank (Origin), Queenstown Taxi Rank (Destination) - ecbrcad018(30012M30012K10043033)From authorized East London Rank to Western Ave, left into Grenville Road, right onto the N2 to King Williams Town, along R346 to join N6, continue via Stutterheim and Cathcart to authorized Queenstown Rank and return. 7.2.1.5.

East London Taxi Rank (Origin), Port Alfred (Destination) - ecbrcad019(30012M3100HC10043034)From authorized East London Rank, along R72 to authorized Port Alfred Rank and return 7.2.1.6.

East London Taxi Rank (Origin), Queenstown Taxi Rank (Destination) - ecbrcad017(30012M30012K10043032)From authorized East London Rank to Western Ave, left into Grenville Road, right onto the N2 to King Williams Town, along R346 to join N6, continue via Stutterheim and Cathcart, turn left into R345 to Whittlesea, along R67 to authorized Queenstown Rank and return.

7.2.1.7.

East London Taxi Rank (Origin), Peddie (Destination) - ecbrcad021(30012M3100GP10043042)From authorized East London Rank, along N2 to Peddie Rank and return. 7.2.1.8.

East London Taxi Rank (Origin), Grahamstown (Destination) - ecbrcad023(30012M31006E10043044)From authorized East London Rank to Western Ave, left into Grenville Road, right onto the N2 to authorized Grahamstown Rank and return.

7.2.1.9

East London Taxi Rank (Origin), Port Elizabeth (Destination) - ecbrcad024(30012M3100NP10043046)From authorized East London Rank, along R72 via Port Alfred, then along N2 to authorized Port Elizabeth Rank and return. 7.2.1.1

East London Taxi Rank (Origin), Port Elizabeth (Destination) - ecbrcad025(30012M3100NP10043047)From authorized East London Rank to Western Ave, left into Grenville Road, right onto the N2 to authorized Port Elizabeth Rank and return.

7.2.1.1

East London Taxi Rank (Origin), Siwalala Taxi Rank (Destination) - ecbrcad029(30012M30014I10043051)From authorized East London Rank to Commercial Road, left into North East Expressway, right onto the N2 to authorized Umtata Rank and return.

7.2.1.1

East London Taxi Rank (Origin), Durban Taxi Rank (Destination) - ecbrcad030(30012M20018410043052)From authorized East London Rank to Commercial Road, left into North East Expressway, right onto the N2 to authorized Durban Rank and return.

7.2.1.1

East London Taxi Rank (Origin), Bloemfontein (Destination) - ecbrcad031(30012M71001G10043053)From authorized East London Rank to Commercial Road, left onto the North East Expressway, left at the Traffic Circle, along the N6 to authorized Bloemfontein Rank and return.

7.2.1.1

East London Taxi Rank (Origin), Bloemfontein (Destination) - ecbrcad032(30012M71001G10043054)From authorized East London Rank to Western Ave, left into Grenville Road, right onto the N2 to King Williams Town, along R346 to join N6, continue via Stutterheim to authorized Bloemfontein Rank and return.

7.2.1.1

East London Taxi Rank (Origin), Welkom (Destination) - ecbrcad033(30012M7100MF10043055)From authorized East London Rank to Commercial Road, left onto the North East Expressway, left at the Traffic Circle, along the N6 to Bloemfontein, join R30 through Theunissen to authorized Welkom Rank and return. 7.2.1.1

East London Taxi Rank (Origin), Johannesburg Taxi Rank (Destination) - ecbrcad035(30012M1000Z310043057)From authorized East London Rank to Commercial Road, left onto the North East Expressway, left at the Traffic Circle, along the N6 to Bloemfontein, join R30 through Welkom to Klerksdorp, join N12 via Potchefstroom, turn right to Carletonville, then right to authorized Johannesburg Rank and return.

Mdantsane (East London) (Origin), Mdantsane (East London) (Destination) - ecbrcad238(3204IW3204IW00045073)From authorized Mdantsane Rank to any point within Mdantsane and return.

7.2.1.1

Mdantsane (East London) (Origin), Mdantsane (East London) (Destination) - ecbrcad239(3204IW3204IW00045075)From Mdantsane Rank to any location within 20 km, incl. Emncotsho, Noncedo, Liberty, Mount Ruth, Kewuti and Newlands. 7 2 1 1

Mdantsane (East London) (Origin), Potsdam (East London) (Destination) - ecbrcad241(3204IW320AFC00045077)From Mdantsane Rank, along R102 to Potsdam and return.

7.2.1.2

Mdantsane (East London) (Origin), Fort Jackson (East London) (Destination) -

ecbrcad242(3204IW3204IS00045078)From Mdantsane Rank, along R102 and N2 to Fort Jackson and return.

7.2.1.2

Mdantsane (East London) (Origin), Embekweni (King Williams Town) (Destination) -

ecbrcad245(3204IW320AFZ00045082)From Mdantsane Rank, along N2 to King Williams Town, join R63 to Embekweni 7.2.1.2

and return.

Mdantsane (East London) (Origin), Mdantsane (East London) (Destination) - ecbrcad246(3204IW3204IW00045083)From authorized Mdantsane Rank, along Mdantsane Access Road to any authorized Taxi Rank/Taxi Stop in East London and return.

7.2.1.2

Mdantsane (East London) (Origin), Ilitha Township (Buffalo City Rural) (Destination) -

ecbrcad256(3204IW3204K400045097)From authorized Mdantsane Rank, along R102 to Ilitha/Ndevana and return.

7.2.1.2

Mdantsane (East London) (Origin), Berlin (East London) (Destination) - ecbrcad258(3204IW3204K500045100)From authorized Mdantsane Rank, along R102 to Berlin Rank/Border Technikon and return.

Mdantsane (East London) (Origin), King Williams Town (Destination) - ecbrcad259(3204IW31009P00045101)From authorized Mdantsane Rank, along R102 and N2 to authorized Taxi Rank in King Williams Town and return.

1) AOECALB113764 2) F.V. SOFUTE 6001150176081 3) 23 NU 17, MDANTSANE, 5219

MDANTSANE UNCEDO SERVICE TAXI ASSOCIATION

4) New OL 5) 1 x 15 (Seating)

6) Gazette Number: BCM051115 (05 Nov 2015)

7.1.) Proposed List of Routes

7.1.1.) Minibus taxi-type service – ANNEXURE MUSTA

1) AOECALB113779 2) Mzawandile Charly Willie 57040255310803) 40449 Phase 2, Scenery Park, East London, 5200 MDANTSANE UNCEDO SERVICE TAXI ASSOCIATION

4) New OL 5) 1 x 15 (Seating)

6) Gazette Number: BCM051115 (05 Nov 2015)

7.1.) Proposed List of Routes

7.1.1.) Minibus taxi-type service – ANNEXURE MUSTA

1) AOECALB113856 2) NI LUFELE 6909035395082 3) 1531 NU 9, MDANTSANE, EAST LONDON, 5219 MDANTSANE UNCEDO SERVICE TAXI ASSOCIATION

4) New OL 5) 1 x 13 (Seating)

6) Gazette Number: BCM051115 (05 Nov 2015)

7.1.) Proposed List of Routes

7.1.1.) Minibus taxi-type service – ANNEXURE MUSTA

1) AOECALB113860 2) NI LUFELE 6909035395082 3) 1531 NU 9, MDANTSANE, EAST LONDON, 5219 MDANTSANE UNCEDO SERVICE TAXI ASSOCIATION

4) New OL 5) 1 x 15 (Seating)

6) Gazette Number: BCM051115 (05 Nov 2015)

7.1.) Proposed List of Routes

7.1.1.) Minibus taxi-type service - ANNEXURE MUSTA

1) AOECALB113984 2) A. ZITUMANE 7902286147087 3) 3047 NU 7, MDANTSANE, 5219

MDANTSANE UNCEDO SERVICE TAXI ASSOCIATION

4) New OL 5) 1 x 6 (Seating)

6) Gazette Number: BCM051115 (05 Nov 2015)

7.1.) Proposed List of Routes

7.1.1.) Minibus taxi-type service – ANNEXURE MUSTA

ANNEXURE MUSTA

- East London (Origin), Cape Town CBD (City of Cape Town) (Destination) ecbrcad373(31004U4209SS10049924)From
 authorized East London Rank to Western Ave, left into Grenville Road, right onto the N2 via King Williams Town, Port
 Elizabeth, George, Riversdale and Somerset West to authorized Cape Town Rank and return.
- East London Taxi Rank (Origin), COMMERCIAL (Quigney) (Via Point 1), North East Expressway (East London) (Via Point 2), N2 (East London) (Via Point 3), Butterworth (Destination) - ecbrcad013(30012M31002F10043027)From authorized East London Rank, along Commercial Road, join Northeast Expressway, along N2 to Butterworth Taxi Rank and return
- 3. East London (Origin), Cape Town CBD (City of Cape Town) (Destination) ecbrcad372(31004U4209SS10049923)From authorized East London Rank, along R72 via Port Alfred, then along N2 via Port Elizabeth, George, Riversdale and Somerset West to authorized Cape Town Rank and return.
- Mdantsane (East London) (Origin), Berlin (East London) (Destination) ecbrcad258(3204IW3204K500045100)From authorized Mdantsane Rank, along R102 to Berlin Rank/Border Technikon and return.
- Mdantsane (East London) (Origin), King Williams Town (Destination) ecbrcad259(3204lW31009P00045101)From authorized Mdantsane Rank, along R102 and N2 to authorized Taxi Rank in King Williams Town and return.
- Mdantsane (East London) (Origin), Potsdam (East London) (Destination) ecbrcad241(3204IW320AFC00045077)From Mdantsane Rank, along R102 to Potsdam and return.
- Mdantsane (East London) (Origin), Fort Jackson (East London) (Destination) ecbrcad242(3204lW3204lS00045078)From Mdantsane Rank, along R102 and N2 to Fort Jackson and return.
- Mdantsane (East London) (Origin), Embekweni (King Williams Town) (Destination) ecbrcad245(3204IW320AFZ00045082)From Mdantsane Rank, along N2 to King Williams Town, join R63 to Embekweni and return.
- Mdantsane (East London) (Origin), Mdantsane (East London) (Destination) ecbrcad246(3204IW3204IW00045083)From authorized Mdantsane Rank, along Mdantsane Access Road to any authorized Taxi Rank/Taxi Stop in East London and return.
- Mdantsane (East London) (Origin), Ilitha Township (Buffalo City Rural) (Destination) ecbrcad256(3204IW3204K400045097)From authorized Mdantsane Rank, along R102 to Ilitha/Ndevana and return.
- 11. Mdantsane (East London) (Origin), Mdantsane (East London) (Destination) ecbrcad238(3204lW3204lW00045073)From authorized Mdantsane Rank to any point within Mdantsane and return.
- 12. Mdantsane (East London) (Origin), Mdantsane (East London) (Destination) ecbrcad239(3204lW3204lW00045075)From Mdantsane Rank to any location within 20 km, incl. Emncotsho, Noncedo, Liberty, Mount Ruth, Kewuti and Newlands.
- 13. East London Taxi Rank (Origin), Johannesburg Taxi Rank (Destination) ecbrcad035(30012M1000Z310043057)From authorized East London Rank to Commercial Road, left onto the North East Expressway, left at the Traffic Circle, along the N6 to Bloemfontein, join R30 through Welkom to Klerksdorp, join N12 via Potchefstroom, turn right to Carletonville, then right to authorized Johannesburg Rank and return.
- 14. East London Taxi Rank (Origin), Fort Beaufort (Destination) ecbrcad020(30012M31005Q10043041)From authorized East London Rank to Western Ave, left into Grenville Road, right onto the N2 to King Williams Town, join R63 to authorized Fort Beaufort Rank and return.
- 15. East London Taxi Rank (Origin), Peddie (Destination) ecbrcad021(30012M3100GP10043042)From authorized East London Rank, along N2 to Peddie Rank and return.

- 16. East London Taxi Rank (Origin), Grahamstown (Destination) ecbrcad023(30012M31006E10043044)From authorized East London Rank to Western Ave, left into Grenville Road, right onto the N2 to authorized Grahamstown Rank and
- 17. East London Taxi Rank (Origin), Port Elizabeth (Destination) ecbrcad024(30012M3100NP10043046)From authorized East London Rank, along R72 via Port Alfred, then along N2 to authorized Port Elizabeth Rank and return.
- 18. East London Taxi Rank (Origin), Port Elizabeth (Destination) ecbrcad025(30012M3100NP10043047)From authorized East London Rank to Western Ave, left into Grenville Road, right onto the N2 to authorized Port Elizabeth Rank and return.
- 19. East London Taxi Rank (Origin), Cape Town Taxi Rank (Cape Town) (Destination) ecbrcad028(30012M4000WB10043050)From authorized East London Rank to Western Ave, left into Grenville Road, right onto the N2 to King Williams Town, join R63 via Fort Beaufort and Somerset East to N9, along N9 to Aberdeen, along R61 to Beaufort West, along N1 through Laingsburg and Paarl to authorized Cape Town Rank and return.
- 20. East London Taxi Rank (Origin), Siwalala Taxi Rank (Destination) ecbrcad029(30012M30014I10043051)From authorized East London Rank to Commercial Road, left into North East Expressway, right onto the N2 to authorized
- 21. East London Taxi Rank (Origin), Durban Taxi Rank (Destination) ecbrcad030(30012M20018410043052)From authorized East London Rank to Commercial Road, left into North East Expressway, right onto the N2 to authorized Durban Rank and return
- 22. East London Taxi Rank (Origin), Bloemfontein (Destination) ecbrcad031(30012M71001G10043053)From authorized East London Rank to Commercial Road, left onto the North East Expressway, left at the Traffic Circle, along the N6 to authorized Bloemfontein Rank and return.
- 23. East London Taxi Rank (Origin), Bloemfontein (Destination) ecbrcad032(30012M71001G10043054)From authorized East London Rank to Western Ave, left into Grenville Road, right onto the N2 to King Williams Town, along R346 to join N6. continue via Stutterheim to authorized Bloemfontein Rank and return.
- 24. East London Taxi Rank (Origin), Welkom (Destination) ecbrcad033(30012M7100MF10043055)From authorized East London Rank to Commercial Road, left onto the North East Expressway, left at the Traffic Circle, along the N6 to Bloemfontein, join R30 through Theunissen to authorized Welkom Rank and return.
- 25. East London Taxi Rank (Origin), Idutywa (Destination) ecbrcad015(30012M31008B10043030)From authorized East London Rank, along Commercial Road, join Northeast Expressway, along N2 to Butterworth to Idutywa Rank and return.
- East London Taxi Rank (Origin), Queenstown Taxi Rank (Destination) ecbrcad016(30012M30012K10043031)From authorized East London Rank to Commercial Road, left onto the North East Expressway, left at the Traffic Circle, along the N6 to authorized Queenstown Rank and return.
- 27. East London Taxi Rank (Origin), Queenstown Taxi Rank (Destination) ecbrcad017(30012M30012K10043032)From authorized East London Rank to Western Ave, left into Grenville Road, right onto the N2 to King Williams Town, along R346 to join N6, continue via Stutterheim and Cathcart, turn left into R345 to Whittlesea, along R67 to authorized Queenstown Rank and return.
- 28. East London Taxi Rank (Origin), Queenstown Taxi Rank (Destination) ecbrcad018(30012M30012K10043033)From authorized East London Rank to Western Ave, left into Grenville Road, right onto the N2 to King Williams Town, along R346 to join N6, continue via Stutterheim and Cathcart to authorized Queenstown Rank and return
- 29. East London Taxi Rank (Origin), Port Alfred (Destination) ecbrcad019(30012M3100HC10043034)From authorized East London Rank, along R72 to authorized Port Alfred Rank and return.
- 1) AOECALB113070 2) NTOMBEKAYA NONYUBELA 7104150631086 3) 1243 NU 6, MDANTSANE 5219

Mdantsane East London taxi Association

- 4) New OL 5) 1 x 15 (Seating)
- 6) Gazette Number: BCMTaxis011115 (01 Nov 2015)
- 7.1.) Proposed List of Routes
- 7.1.1.) Minibus taxi-type service ANNEXURE META
- 1) AOECALB113231 2) LWANDISO ZOYA 9011035066081 3) 387 MSIMANGO STREET, DUNCAN VILLAGE, EAST LONDON, 5219 Mdantsane East London taxi Association
- 4) New OL 5) 1 x 6 (Seating)
- 6) Gazette Number: BCMTaxis011115 (01 Nov 2015)
- 7.1.) Proposed List of Routes
- 7.1.1.) Minibus taxi-type service ANNEXURE META
- 1) AOECALB113500 2) Maurice Ndaliso 5204125525082 3) 1958 NU 11, MDANTSANE, 5219 Mdantsane East London Taxi Association
- 4) New OL 5) 1 x 11 (Seating) 6) Gazette Number: BCM051115 (05 Nov 2015)
- 7.1.) Proposed List of Routes
- 7.1.1.) Minibus taxi-type service ANNEXURE META
- 1) AOECALB113768 2) M. Qwayiza 6803037235083 3) 238 NU16, Mdantsane, 5219 Mdantsane East London Taxi Association
- 4) New OL 5) 1 x 13 (Seating)
- 6) Gazette Number: BCM051115 (05 Nov 2015)

7.1.) Proposed List of Routes
7.1.1.) Minibus taxi-type service – ANNEXURE META

ANNEXURE META

- East London Taxi Rank (Origin), Cape Town Taxi Rank(Cape Town) (Destination) ecbrcad026(30012M4000WB10043048)From authorized East London Rank, along R72 via Port Alfred, then along N2 via Port Elizabeth and Somerset West to authorized Cape Town Rank and return.
- East London Taxi Rank (Origin), Cape Town Taxi Rank(Cape Town) (Destination) ecbrcad027(30012M4000WB10043049)From
 authorized East London Rank to Western Ave, left into Grenville Road, right onto the N2 via King Williams Town and Somerset West
 to authorized Cape Town Rank and return.
- 3. East London Taxi Rank (Origin), Durban Taxi Rank (Destination) ecbrcad030(30012M20018410043052)From authorized East London Rank to Commercial Road, left into North East Expressway, right onto the N2 to authorized Durban Rank and return.
- East London Taxi Rank (Origin), Bloemfontein (Destination) ecbrcad031(30012M71001G10043053)From authorized East London Rank to Commercial Road, left onto the North East Expressway, left at the Traffic Circle, along the N6 to authorized Bloemfontein Rank and return
- East London Taxi Rank (Origin), Johannesburg Taxi Rank (Destination) ecbrcad035(30012M1000Z310043057)From
 authorized East London Rank to Commercial Road, left onto the North East Expressway, left at the Traffic Circle, along
 the N6 to Bloemfontein, join R30 through Welkom to Klerksdorp, join N12 via Potchefstroom, turn right to Carletonville,
 then right to authorized Johannesburg Rank and return.
- Mdantsane (East London) (Origin), East London (Destination) ecbrcad248(3204lW31004U00045085)From authorized Mdantsane Rank, along R102 to any authorized Taxi Rank/Taxi Stop in East London and return.
- Berlin (East London) (Origin), Buffalo City Rural (Destination) ecbrcad077a(3204K531002A00162682)From Berlin Rank to locations along R102, incl. Dongwe, Nkqonkqweni, Mncotsho and Pakamisa and return.
- 8. Border Technikon (East London) (Origin), Buffalo City Rural (Destination) ecbrcad086a(320AFK31002A00162687)From Border Technikon to locations along R102, incl. Dongwe, Nkqonkqweni, Mncotsho and Pakamisa and return.
- Gonubie (East London) (Origin), Buffalo City Rural (Destination) ecbrcad152a(3204CX31002A00162689)From any designated Taxi Stop in Gonubie to locations/resorts within 20 km and return.
- East London Taxi Rank (Origin), COMMERCIAL (Quigney) (Via Point 1), North East Expressway (East London) (Via Point 2), N2 (East London) (Via Point 3), Butterworth (Destination) - ecbrcad013(30012M31002F10043027)From authorized East London Rank, along Commercial Road, join Northeast Expressway, along N2 to Butterworth Taxi Rank and return
- East London Taxi Rank (Origin), Queenstown Taxi Rank (Destination) ecbrcad016(30012M30012K10043031)From authorized East London Rank to Commercial Road, left onto the North East Expressway, left at the Traffic Circle, along the N6 to authorized Queenstown Rank and return.
- 12. East London Taxi Rank (Origin), Port Elizabeth (Destination) ecbrcad024(30012M3100NP10043046)From authorized East London Rank, along R72 via Port Alfred, then along N2 to authorized Port Elizabeth Rank and return.
- 13. East London Taxi Rank (Origin), Port Elizabeth (Destination) ecbrcad025(30012M3100NP10043047)From authorized East London Rank to Western Ave, left into Grenville Road, right onto the N2 to authorized Port Elizabeth Rank and return.
- East London Taxi Rank (Origin), Siwalala Taxi Rank (Destination) ecbrcad029(30012M30014I10043051)From authorized East London Rank to Commercial Road, left into North East Expressway, right onto the N2 to authorized Umtata Rank and return.
- return. ecbrcad077(EC0ecbrcad0770044800)From Berlin Rank to locations along R102, incl. Dongwe, Nkqonkqweni, Mncotsho and Pakamisa and return.
- Area of Operation From any designated Taxi Stop in Gonubie to locations/resorts within 20 km and return. ecbrcad152(EC0ecbrcad1520044927)From any designated Taxi Stop in Gonubie to locations/resorts within 20 km and return.
- 17. Mdantsane (East London) (Origin), Mdantsane (East London) (Destination) ecbrcad238(3204IW3204IW00045073)From authorized Mdantsane Rank to any point within Mdantsane and return.
- Mdantsane (East London) (Origin), Mdantsane (East London) (Destination) ecbrcad239(3204IW3204IW00045075)From Mdantsane Rank to any location within 20 km, incl. Emncotsho, Noncedo, Liberty, Mount Ruth, Kewuti and Newlands.
- 19. Mdantsane (East London) (Origin), Mdantsane (East London) (Destination) ecbrcad240(3204lW3204lW00045076)From authorized Mdantsane Rank, along Mdantsane Access Road to East London, join Buffalo Street, Parkgates Road, Settlersway and R72 to Gulu, Kidds Beach, Charlton Kiwane Shelford, Sandile, Ncera, Tyushu, Bodiam, Hamburg, Openshaw, Xesi-B, Twecana, Mpongo, Tsaba, Twecu, Cwecweni-B, Thafeni, Altile, Hill, Gqala, Enkampini, Xhama, Zikhova, Ngqinisa, Mazikhanya, Dow, Dyam Dyam and KwaPhozi and return.
- 20. Mdantsane (East London) (Origin), Potsdam (East London) (Destination) ecbrcad241(3204IW320AFC00045077)From Mdantsane Rank, along R102 to Potsdam and return.

- 21. Mdantsane (East London) (Origin), Fort Jackson (East London) (Destination) ecbrcad242(3204IW3204IS00045078)From Mdantsane Rank, along R102 and N2 to Fort Jackson and return.
- 22. Mdantsane (East London) (Origin), Da Gama (East London) (Destination) ecbrcad243(3204IW320AFX00045080)From Mdantsane Rank, along R102 to Da Gama and return.
- 23. Mdantsane (East London) (Origin), Mouberg (East London) (Destination) ecbrcad244(3204lW320AFY00045081)From Mdantsane Rank, along R102 to Mouberg and return.
- Mdantsane (East London) (Origin), Embekweni (King Williams Town) (Destination) ecbrcad245(3204IW320AFZ00045082)From Mdantsane Rank, along N2 to King Williams Town, join R63 to Embekweni and return.
- 25. Mdantsane (East London) (Origin), Mdantsane (East London) (Destination) ecbrcad246(3204IW3204IW00045083)From authorized Mdantsane Rank, along Mdantsane Access Road to any authorized Taxi Rank/Taxi Stop in East London and return
- 26. Mdantsane (East London) (Origin), East London (Destination) ecbrcad249(3204IW31004U00045086)From authorized Mdantsane Rank, along N2 to any authorized Taxi Rank/Taxi Stop in East London and return.
- 27. Mdantsane (East London) (Origin), Gonubie (East London) (Destination) ecbrcad250(3204IW3204CX00045088)From authorized Mdantsane Rank, along R102, Western Ave. and N2 to Gonubie Main Road to authorized Taxi Rank/Taxi Stop in Gonubie and return.
- 28. Mdantsane (East London) (Origin), Gonubie (East London) (Destination) ecbrcad251(3204IW3204CX00045089)From authorized Mdantsane Rank, along R102, Western Ave., N2, Northeast Expressway, Old Transkei Road, which becomes Gonubie Main Road to authorized Taxi Rank/Taxi Stop in Gonubie and return.
- Mdantsane (East London) (Origin), Chalumna (Buffalo City Rural) (Destination) ecbrcad252(3204IW32048L00045090)From authorized Mdantsane Rank, along Mdantsane Access Road to Settlersway, proceed to Chalumna and return.
- Mdantsane (East London) (Origin), Macleantown (Buffalo City Rural) (Destination) ecbrcad253(3204IW3204KJ00045093)From authorized Mdantsane Rank, along N6 to Macleantown/Kwetyana and return
- 31. Mdantsane (East London) (Origin), Mooiplaas (Great Kei Rural) (Destination) ecbrcad254(3204IW3204DA10045095)From authorized Mdantsane Rank, along R102 and N2 to Mooiplaas and return.
- 32. Mdantsane (East London) (Origin), Mdantsane (East London) (Destination) ecbrcad255(3204lW3204lW00045096)From authorized Mdantsane Rank, along R102 and N2 to East Coast resorts/locations and return.
- 33. Mdantsane (East London) (Origin), Ilitha Township (Buffalo City Rural) (Destination) ecbrcad256(3204IW3204K400045097)From authorized Mdantsane Rank, along R102 to Ilitha/Ndevana and return.
- 34. Mdantsane (East London) (Origin), Berlin (East London) (Destination) ecbrcad257(3204lW3204K500045099)From authorized Mdantsane Rank, along N2 to Berlin Rank/Border Technikon and return.
- 35. Mdantsane (East London) (Origin), Berlin (East London) (Destination) ecbrcad258(3204IW3204K500045100)From authorized Mdantsane Rank, along R102 to Berlin Rank/Border Technikon and return.
- 36. Mdantsane (East London) (Origin), King Williams Town (Destination) ecbrcad259(3204IW31009P00045101)From authorized Mdantsane Rank, along R102 and N2 to authorized Taxi Rank in King Williams Town and return.
- 1) AOECALB112771 2) MAKWEDINI FIOSE MESANI 6506165478082 3) P.O.Box 47, Mooiplaas, East London, 5201 East London Taxi Association
- 4) New OL 5) 1 x 15 (Seating)
- 6) Gazette Number: BCMTaxis011115 (01 Nov 2015)
- 7.1.) Proposed List of Routes
- 7.1.1.) Minibus taxi-type service ANNEXURE ELTA
- 1) AOECALB113314 2) S MGAQELWA 7002255638081 3) G51 GONUBIE, Mzamomhle Township, EAST LONDON, 5257 East London Taxi Association
- 4) New OL 5) 1 x 13 (Seating)
- 6) Gazette Number: BCMTaxis011115 (01 Nov 2015)
- 7.1.) Proposed List of Routes
- 7.1.1.) Minibus taxi-type service ANNEXURE ELTA
- 1) AOECALB113442 2) LINDINGWANE MGUDLWA 6604046662089 3) 36 Cooper Crescent, Beacon Bay, EAST LONDON, 5247 East London Taxi Association
- 4) New OL 5) 1 x 13 (Seating)
- 6) Gazette Number: BCM051115 (05 Nov 2015)
- 7.1.) Proposed List of Routes
- 7.1.1.) Minibus taxi-type service ANNEXURE ELTA
- 1) AOECALB113510 2) MAXOBAYAKAWULEZA KUZANE 8011305293085 3) 25 FINCH CRESCENT, GONUBIE, EAST LONDON, 5257 East London Taxi Association

- 4) New OL 5) 1 x 15 (Seating)
- 6) Gazette Number: BCM051115 (05 Nov 2015)
- 7.1.) Proposed List of Routes
- 7.1.1.) Minibus taxi-type service ANNEXURE ELTA
- 1) AOECALB113790 2) M A Fuba 6202225729082 3) P.O. Box 92, Haga Haga, MOOIPLAAS, 5201 East London Taxi Association
- 4) New OL 5) 1 x 15 (Seating)
- 6) Gazette Number: BCM051115 (05 Nov 2015)
- 7.1.) Proposed List of Routes
- 7.1.1.) Minibus taxi-type service ANNEXURE ELTA
- 1) AOECALB114005 2) A.N. MJAYEZI 6109095820083 3) 6 Landa Avenue, Sunnyridge Extention, EAST LONDON, 5201 East London Taxi Association
- 4) New OL 5) 1 x 14 (Seating) 6) Gazette Number: BCM051115 (05 Nov 2015)
- 7.1.) Proposed List of Routes
- 7.1.1.) Minibus taxi-type service ANNEXURE ELTA

ANNEXURE ELTA

- East London Taxi Rank (Origin), Mooiplaas (Great Kei Rural) (Destination) ecbrcad011(30012M3204DA10043045)From authorized East London Rank, along Northeast Expressway, join N2 to Mooiplaas and return.
- East London Taxi Rank (Origin), Port Elizabeth (Destination) ecbrcad024(30012M3100NP10043046)From authorized East London Rank, along R72 via Port Alfred, then along N2 to authorized Port Elizabeth Rank and return
- East London Taxi Rank (Origin), Port Elizabeth (Destination) ecbrcad025(30012M3100NP10043047)From authorized East London Rank to Western Ave, left into Grenville Road, right onto the N2 to authorized Port Elizabeth Rank and
- East London Taxi Rank (Origin), Cape Town Taxi Rank(Cape Town) (Destination) ecbrcad026(30012M4000WB10043048)From authorized East London Rank, along R72 via Port Alfred, then along N2 via Port Elizabeth and Somerset West to authorized Cape Town Rank and return.
- East London Taxi Rank (Origin), Siwalala Taxi Rank (Destination) ecbrcad029(30012M30014l10043051)From authorized East London Rank to Commercial Road, left into North East Expressway, right onto the N2 to authorized Umtata Rank and return.
- East London Taxi Rank (Origin), Cape Town Taxi Rank(Cape Town) (Destination) ecbrcad027(30012M4000WB10043049)From authorized East London Rank to Western Ave, left into Grenville Road, right onto the N2 via King Williams Town and Somerset West to authorized Cape Town Rank and return.
- East London Taxi Rank (Origin), Durban Taxi Rank (Destination) ecbrcad030(30012M20018410043052)From authorized East London Rank to Commercial Road, left into North East Expressway, right onto the N2 to authorized
- East London Taxi Rank (Origin), Bloemfontein (Destination) ecbrcad031(30012M71001G10043053)From authorized East London Rank to Commercial Road, left onto the North East Expressway, left at the Traffic Circle, along the N6 to authorized Bloemfontein Rank and return.
- East London Taxi Rank (Origin), Bloemfontein (Destination) ecbrcad032(30012M71001G10043054)From authorized East London Rank to Western Ave, left into Grenville Road, right onto the N2 to King Williams Town, along R346 to join N6, continue via Stutterheim to authorized Bloemfontein Rank and return.
- East London Taxi Rank (Origin), Johannesburg Taxi Rank (Destination) ecbrcad034(30012M1000Z310043056)From authorized East London Rank to Commercial Road, left onto the North East Expressway, left at the Traffic Circle, along the N6 towards Bloemfontein, join N1 and bypass Bloemfontein to authorized Johannesburg Rank and return.
- 11. East London Taxi Rank (Origin), Johannesburg Taxi Rank (Destination) ecbrcad035(30012M1000Z310043057)From authorized East London Rank to Commercial Road, left onto the North East Expressway, left at the Traffic Circle, along the N6 to Bloemfontein, join R30 through Welkom to Klerksdorp, join N12 via Potchefstroom, turn right to Carletonville, then right to authorized Johannesburg Rank and return.
- 12. East London (Origin), Buffalo City Rural (Destination) ECBRCAD002a(31004U31002A00162660)From authorized East London Rank any Location/Squater Camp within 20 km of East London, incl. Kwelera, Esanthini, Kwetyana, Grey Hospital, Needs Camp, Mount Coke and Newlands and return.
- 13. East London Taxi Rank (Origin), East London (Stopping Point 1), East London (Destination) ecbrcad001(30012M31004U00042984)From authorized East London Rank to any designated Taxi Stops within East London and return.
- East London Taxi Rank (Origin), East London (Via Point 1), East London (Destination) -ecbrcad003(30012M31004U00042997)From authorized East London Rank, along Northeast Expressway, join N2 and Old Transkei Road to Gonubie and return.
- 15. East London Taxi Rank (Origin), East London (Destination) ecbrcad005(30012M31004U00042999)From authorized East London Rank, along Mdantsane Access Road to Mdantsane Rank and return.

- East London Taxi Rank (Origin), East London Taxi Rank (Destination) ecbrcad006(30012M30012M00043000)From authorized East London Rank, along Ziphunzana Bypass to Mdantsane Rank and return
- East London Taxi Rank (Origin), East London (Destination) ecbrcad008(30012M31004U00043002)From East London Rank, along Western Ave, Grenville Road and N2 to Berlin and return.
- 18. East London Taxi Rank (Origin), East London Taxi Rank (Destination) ecbrcad009(30012M30012M00043003)From authorized East London Rank, along N2 to authorized King Williams Town Rank and return.
- 19. East London Taxi Rank (Origin), North East Expressway (East London) (Via Point 1), N2 (East London) (Via Point 2), Cintsa (East London) (Stopping Point 1), East London Taxi Rank (Destination) ecbrcad010(30012M30012M00043012)From authorized East London Rank, along Northeast Expressway, join N2 and East Coast Resorts Road to Cintsa and return.
- East London Taxi Rank (Origin), COMMERCIAL (Quigney) (Via Point 1), North East Expressway (East London) (Via Point 2), N2 (East London) (Via Point 3), Butterworth (Destination) - ecbrcad013(30012M31002F10043027)From authorized East London Rank, along Commercial Road, join Northeast Expressway, along N2 to Butterworth Taxi Rank and return
- East London Taxi Rank (Origin), Queenstown Taxi Rank (Destination) ecbrcad016(30012M30012K10043031)From
 authorized East London Rank to Commercial Road, left onto the North East Expressway, left at the Traffic Circle, along
 the N6 to authorized Queenstown Rank and return.
- 22. East London Taxi Rank (Origin), Queenstown Taxi Rank (Destination) ecbrcad017(30012M30012K10043032)From authorized East London Rank to Western Ave, left into Grenville Road, right onto the N2 to King Williams Town, along R346 to join N6, continue via Stutterheim and Cathcart, turn left into R345 to Whittlesea, along R67 to authorized Queenstown Rank and return.
- 23. East London Taxi Rank (Origin), Queenstown Taxi Rank (Destination) ecbrcad018(30012M30012K10043033)From authorized East London Rank to Western Ave, left into Grenville Road, right onto the N2 to King Williams Town, along R346 to join N6, continue via Stutterheim and Cathcart to authorized Queenstown Rank and return.
- 24. East London Taxi Rank (Origin), Port Alfred (Destination) ecbrcad019(30012M3100HC10043034)From authorized East London Rank, along R72 to authorized Port Alfred Rank and return
- 1) AOECALB113968 2) MBULELO BENETT NOMBAKUSE 7407225650084 3) P.O. BOX 852, KING WILLIAMS TOWN, 5600 GINSBERG TAXI ASSOCIATION
- 4) LECALB64438 Additional Authority 5) 1 x 15 (Seating)
- 6) Gazette Number: BCM051115 (05 Nov 2015)
- 7.1.) Proposed List of Routes
- 7.1.1.) Minibus taxi-type service ANNEXURE GITA
- 7.2.) Current List of Routes
- 7.2.1.) Minibus taxi-type service

King Williams Town (Origin), Whittlesea/Sada (Destination) - ecbrcad211(31009P3100MO10045044)From authorized King Williams Town Rank, along R346 to join N6, continue via Stutterheim and Cathcart, turn left into R345 to authorized Whittlesea Rank and return.

7.2.1.1.

King Williams Town (Origin), Whittlesea (Whittlesea/Sada) (Destination) - ecbrcad212(31009P3203ZP10045045)From authorized King Williams Town Rank, along R63 to Fort Beaufort, along R67 to authorized Whittlesea Rank and return. 7.2.1.2.

King Williams Town (Origin), Queenstown Taxi Rank (Destination) - ecbrcad213(31009P30012K10045046)From authorized King Williams Town Rank, along R346 to join N6, continue via Stutterheim and Cathcart to authorized Queenstown Rank and return.

7.2.1.3.

King Williams Town (Origin), Butterworth (Destination) - ecbrcad215(31009P31002F10045049)From authorized King Williams Town Rank, along R63 to Komga, along N2 to authorized Butterworth Rank and return.

King Williams Town (Origin), Keiskammahoek (Amahlati Rural) (Destination) -

ecbrcad216(31009P3203WN10045050)From authorized King Williams Town Rank, along R63, turn off to authorized Keiskammahoek Rank and return.

7.2.1.5.

King Williams Town (Origin), Alice (Destination) - ecbrcad217(31009P31000B10045051)From authorized King Williams Town Rank, along R63 to authorized Alice Rank and return.

7.2.1.6.

King Williams Town (Origin), Middeldrift (Middeldrift) (Destination) - ecbrcad219(31009P3204EF10045053)From authorized King Williams Town Rank, along R63 to Middledrift and return. 7.2.1.7.

King Williams Town (Origin), Peddie (Destination) - ecbrcad220(31009P3100GP10045055)From authorized King Williams Town Rank, along N2 to authorized Peddie Rank and return. 7.2.1.8.

King Williams Town (Origin), Welkom (Destination) - ecbrcad226(31009P7100MF10045061)From authorized King Williams Town Rank, along R346 to join N6, along the N6 to Bloemfontein, join R30 to authorized Welkom Rank and return.

7.2.1.9

King Williams Town (Origin), Johannesburg Taxi Rank (Destination) - ecbrcad231(31009P1000Z310045066)From authorized King Williams Town Rank, along R346 to join N6, along the N6 to Bloemfontein, join R30 to Klerksdorp, join N12 to Potchefstroom, turn right to Carletonville, then right to authorized Johannesburg Rank and return. 7.2.1.1

King Williams Town (Origin), Johannesburg Taxi Rank (Destination) - ecbrcad233(31009P1000Z310045068)From authorized King Williams Town Rank, along R346 to Stutterheim, along N6 to Bloemfontein, join N1 via Kroonstad to authorized Johannesburg Rank and return.

7.2.1.1

King Williams Town (Origin), Durban Taxi Rank (Destination) - ecbrcad237(31009P20018410045072)From authorized King Williams Town Rank, along R63 via Komga to join N2, along N2 authorized Durban Rank and return. 7.2.1.1

ANNEXURE GITA

- King Williams Town (Origin), Berlin (East London) (Destination) ecbrcad200(31009P3204K500045030) From authorized King Williams Town Rank, along N2 to Berlin Rank and return.
- King Williams Town (Origin), Border Technikon (East London) (Destination) ecbrcad201(31009P320AFK00045031)From authorized King Williams Town Rank, along N2 to Border Technikon, Berlin and return.
- King Williams Town (Origin), Ilitha Township (Buffalo City Rural) (Destination) ecbrcad202(31009P3204K400045032)From authorized King Williams Town Rank, along N2 to Ilitha-Ndevana and return.
- 4. King Williams Town (Origin), Mdantsane (East London) (Destination) ecbrcad203(31009P3204IW00045033)From authorized King Williams Town Rank, along R102 to authorized Mdantsane Rank and return.
- 5. King Williams Town (Origin), King Williams Town (Destination) ecbrcad199(31009P31009P00045029)From authorized King Williams Town Rank to Ndakana, Peelton, Skobeni, Rhamyiba, Luphondweni, Cwengcwe, Kwamxhalanga, Mxhalanga, Zinyoka, Kwanyande, Balazi, Ethembeni, Liefeld, Nkqantosi, Debe Nek, Gubevu, Bulembu, Kwaqwele, Mamata, Handasi, Masingata, Pirrie, Modaka, Zigodlo, Bonke, Godidi, Kwajubisa, Zimbaba, Mtyolo, Kwalini, Rhayi, Noncampa, Gwaba, Gxwalane, Bhele, Qaga, Masele, Qugqwala, Tyata, Kalana, Tamarha, Dolomba, Zalarha, Mtati, Dubu, Zwelitsha, Machibini, Mimosa Park, Welcome Wood, Gwili-Gwili, Qongqotha, Gwethu, Twecu, Mlakalaka, Phakamisa, Breidbach, Mount Coke and Ndileka return.
- King Williams Town (Origin), East London Taxi Rank (Destination) ecbrcad204(31009P30012M00045034)From authorized King Williams Town Rank along N2 to authorized East London Rank and return.
- King Williams Town (Origin), East London Taxi Rank (Destination) ecbrcad205(31009P30012M00045035)From authorized King Williams Town Rank, along N2 to Berlin, then proceed along N2 to authorized East London Rank and return
- 8. Bisho (Origin), Mdantsane (East London) (Destination) ecbrcad083(3100NQ3204IW00044809)From authorized Bisho Rank, along N2 and R102 to authorized Mdantsane Rank and return.
- 9. Bisho (Origin), Berlin (East London) (Destination) ecbrcad084(3100NQ3204K500044810)From authorized Bisho Rank, along N2 to authorized Berlin Rank and return.
- Bisho (Origin), Border Technikon (Buffalo City Rural) (Destination) ecbrcad085(3100NQ3204KD00044812)From authorized Bisho Rank, along N2 to Border Technikon, Berlin and return.
- King Williams Town (Origin), King Williams Town (Destination) ecbrcad198(31009P31009P00045028) From authorized King Williams Town Rank to any designated Taxi Stop/Rank within King Williams Town and return.
- 12. King Williams Town (Origin), Whittlesea/Sada (Destination) ecbrcad211(31009P3100MO10045044)From authorized King Williams Town Rank, along R346 to join N6, continue via Stutterheim and Cathcart, turn left into R345 to authorized Whittlesea Rank and return
- 13. King Williams Town (Origin), Whittlesea (Whittlesea/Sada) (Destination) ecbrcad212(31009P3203ZP10045045)From authorized King Williams Town Rank, along R63 to Fort Beaufort, along R67 to authorized Whittlesea Rank and return.
- 14. King Williams Town (Origin), Queenstown Taxi Rank (Destination) ecbrcad213(31009P30012K10045046)From authorized King Williams Town Rank, along R346 to join N6, continue via Stutterheim and Cathcart to authorized Queenstown Rank and return.
- King Williams Town (Origin), Bisho (Destination) ecbrcad206(31009P3100NQ00045037)From authorized King Williams Town Rank, along Maitland Road into R63 to authorized Bisho Rank and return.
- 16. King Williams Town (Origin), Bisho (Destination) ecbrcad207(31009P3100NQ00045038)From authorized King Williams Town Rank, along R63 to Skobeni-B, join R63 to authorized Bisho Rank and return.
- 17. King Williams Town (Origin), Butterworth (Destination) ecbrcad215(31009P31002F10045049)From authorized King Williams Town Rank, along R63 to Komga, along N2 to authorized Butterworth Rank and return.
- King Williams Town (Origin), Keiskammahoek (Amahlati Rural) (Destination) ecbrcad216(31009P3203WN10045050)From authorized King Williams Town Rank, along R63, turn off to authorized Keiskammahoek Rank and return.
- 19. King Williams Town (Origin), Alice (Destination) ecbrcad217(31009P31000B10045051)From authorized King Williams Town Rank, along R63 to authorized Alice Rank and return.
- 20. King Williams Town (Origin), Middeldrift (Middeldrift) (Destination) ecbrcad219(31009P3204EF10045053)From

- authorized King Williams Town Rank, along R63 to Middledrift and return.
- 21. King Williams Town (Origin), Dimbaza (Buffalo City Rural) (Destination) ecbrcad208(31009P3203T400045040)From authorized King Williams Town Rank, along R63 to Dimbaza Rank and return.
- 22. King Williams Town (Origin), Ginsberg (King Williams Town) (Destination) ecbrcad209(31009P3204BE00045041)From authorized King Williams Town Rank, along N2, join Wodehouse Street to Ginsberg and return.
- 23. King Williams Town (Origin), Peddie (Destination) ecbrcad220(31009P3100GP10045055)From authorized King Williams Town Rank, along N2 to authorized Peddie Rank and return.
- 24. King Williams Town (Origin), Port Elizabeth (Destination) ecbrcad222(31009P3100NP10045057)From authorized King Williams Town Rank, along N2 via Grahamstown to authorized Port Elizabeth Rank and return.
- 25. King Williams Town (Origin), Cape Town Taxi Rank(Cape Town) (Destination) ecbrcad223(31009P4000WB10045058)From authorized King Williams Town Rank, along N2 via Port Elizabeth, George, Riversdale and Somerset West to authorized Cape Town Rank and return.
- 26. King Williams Town (Origin), Cape Town Taxi Rank(Cape Town) (Destination) ecbrcad224(31009P4000WB10045059)From authorized King Williams Town Rank, join R63, continue along R63 via Fort Beaufort, Cookhouse and Somerset East to N9, along N9 to Aberdeen, along R61 to Beaufort West, along N1 through Laingsburg and Paarl to authorized Cape Town Rank and return.
- 27. King Williams Town (Origin), Welkom (Destination) ecbrcad226(31009P7100MF10045061)From authorized King Williams Town Rank, along R346 to join N6, along the N6 to Bloemfontein, join R30 to authorized Welkom Rank and return.
- 28. King Williams Town (Origin), Carletonville (Destination) ecbrcad228(31009P11002P10045063)From authorized King Williams Town Rank, along R346 to join N6, along the N6 to Bloemfontein, join R30 to Klerksdorp, join N12 to Potchefstroom, turn right to authorized Carletonville Rank and return.
- 29. King Williams Town (Origin), Johannesburg Taxi Rank (Destination) ecbrcad231(31009P1000Z310045066)From authorized King Williams Town Rank, along R346 to join N6, along the N6 to Bloemfontein, join R30 to Klerksdorp, join N12 to Potchefstroom, turn right to Carletonville, then right to authorized Johannesburg Rank and return.
- 30. King Williams Town (Origin), Stutterheim (Destination) ecbrcad210(31009P3100KA10045042)From authorized King Williams Town Rank, along R346 to join N6, continue to authorized Stutterheim Rank and return.
- 31. King Williams Town (Origin), Johannesburg Taxi Rank (Destination) ecbrcad233(31009P1000Z310045068)From authorized King Williams Town Rank, along R346 to Stutterheim, along N6 to Bloemfontein, join N1 via Kroonstad to authorized Johannesburg Rank and return.
- 32. King Williams Town (Origin), Secunda (Highveld Ridge) (Destination) ecbrcad229(31009P12059J10047709)From authorized King Williams Town Rank, along R346 to join N6, along the N6 to Bloemfontein, join R30 to Klerksdorp, join N12 to Potchefstroom, turn right to Carletonville and Johannesburg, join N3 to authorized Secunda Rank and return.
- 33. King Williams Town (Origin), Durban Taxi Rank (Destination) ecbrcad237(31009P20018410045072)From authorized King Williams Town Rank, along R63 via Komga to join N2, along N2 authorized Durban Rank and return.
- 1) AOECALB113320 2) M. Ndibaza 6603106261089 3) 10 Ilitha Township, ILITHA, 5606 ILITHA NDEVANA TAXI ASSOCIATION
- 4) New OL 5) 1 x 13 (Seating)
- 6) Gazette Number: BCMTaxis011115 (01 Nov 2015)
- 7.1.) Proposed List of Routes
- 7.1.1.) Minibus taxi-type service ANNEXURE IVTA

ANNEXURE IVTA

- King Williams Town (Origin), Carletonville (Destination) ecbrcad228(31009P11002P10045063)From authorized King Williams Town Rank, along R346 to join N6, along the N6 to Bloemfontein, join R30 to Klerksdorp, join N12 to Potchefstroom, turn right to authorized Carletonville Rank and return.
- King Williams Town (Origin), Johannesburg Taxi Rank (Destination) ecbrcad231(31009P1000Z310045066)From authorized King Williams Town Rank, along R346 to join N6, along the N6 to Bloemfontein, join R30 to Klerksdorp, join N12 to Potchefstroom, turn right to Carletonville, then right to authorized Johannesburg Rank and return.
- 3. King Williams Town (Origin), Johannesburg Taxi Rank (Destination) ecbrcad233(31009P1000Z310045068)From authorized King Williams Town Rank, along R346 to Stutterheim, along N6 to Bloemfontein, join N1 via Kroonstad to authorized Johannesburg Rank and return.
- 4. King Williams Town (Origin), Pretorius & Van Der Waldt (Pretorius & Van Der Waldt) (Destination) ecbrcad234(31009P1000L810045069)From authorized King Williams Town Rank, along R346 to join N6, along the N6 to Bloemfontein, join R30 to Klerksdorp, join N12 to Potchefstroom, turn right to Carletonville and Johannesburg, along N1 to authorized Pretoria Rank and return.
- King Williams Town (Origin), Pietersburg (Destination) ecbrcad235(31009P5100H410045070)From authorized King Williams Town Rank, along R346 to join N6, along the N6 to Bloemfontein, join R30 to Klerksdorp, join N12 to Potchefstroom, turn right to Carletonville and Johannesburg, along N1 via Pretoria and Potgietersrus to authorized

- Pietersburg Rank and return.
- King Williams Town (Origin), Siwalala Taxi Rank (Destination) ecbrcad236(31009P30014I10045071)From authorized King Williams Town Rank, along R63 via Komga to join N2, along N2 authorized Umtata Rank and return.
- King Williams Town (Origin), Durban Taxi Rank (Destination) ecbrcad237(31009P20018410045072)From authorized King Williams Town Rank, along R63 via Komga to join N2, along N2 authorized Durban Rank and return.
- 8. Berlin (East London) (Origin), Buffalo City Rural (Destination) ecbrcad077a(3204K531002A00162682)From Berlin Rank to locations along R102. incl. Dongwe. Nkgonkgweni. Mncotsho and Pakamisa and return.
- Border Technikon (East London) (Origin), Buffalo City Rural (Destination) ecbrcad086a(320AFK31002A00162687)From Border Technikon to locations along R102, incl. Dongwe, Nkqonkqweni, Mncotsho and Pakamisa and return.
- 10. King Williams Town (Origin), Mdantsane (East London) (Destination) ecbrcad203(31009P3204IW00045033)From authorized King Williams Town Rank, along R102 to authorized Mdantsane Rank and return.
- Ilitha Township (Buffalo City Rural) (Origin), Mdantsane (East London) (Destination) ecbrcad172(3204K43204IW00044990)From authorized Ilitha-Ndevana Rank, along R102 to authorized Mdantsane Rank and return.
- Ilitha Township (Buffalo City Rural) (Origin), King Williams Town (Destination) ecbrcad171(3204K431009P00044989)From authorized Ilitha-Ndevana Rank, along R346, along Buffalo Road to authorized King Williams Town Rank and return.
- Ilitha Township (Buffalo City Rural) (Origin), East London Taxi Rank (Destination) ecbrcad170(3204K430012M00044988)From authorized Ilitha-Ndevana Rank, along N2 and Western Ave to authorized East London Rank and return.
- 14. Ilitha Township (Buffalo City Rural) (Origin), Berlin (East London) (Destination) ecbrcad169(3204K43204K500044987)From authorized Ilitha-Ndevana Rank, along R346, along N2 up to Berlin.
- 15. Ilitha Township (Buffalo City Rural) (Origin), Phakamisa (Buffalo City Rural) (Destination) ecbrcad168(3204K43204DU00044986)From authorized Ilitha-Ndevana Rank to Tshabo, Mncotsho, Fort Maree and along R346 to Phakamisa and return.
- Ilitha Township (Buffalo City Rural) (Origin), Ilitha Township (Buffalo City Rural) (Destination) ecbrcad167(3204K43204K400044985)From authorized Ilitha-Ndevana Rank to any point within Ilitha-Ndevana and return
- Border Technikon (Buffalo City Rural) (Origin), Bisho (Destination) ecbrcad091(3204KD3100NQ00044824)From Border Technikon, along N2 and R63 to authorized Bisho Rank and return.
- Border Technikon (Buffalo City Rural) (Origin), King Williams Town (Destination) ecbrcad090(3204KD31009P00044822)From Border Techikon, along N2 to authorized King Williams Town Rank and return.
- Border Technikon (Buffalo City Rural) (Origin), East London Taxi Rank (Destination) ecbrcad089(3204KD30012M00044821)From Border Technikon, along N2 and Western Ave to authorized East London Rank and return.
- Border Technikon (Buffalo City Rural) (Origin), Mdantsane (East London) (Destination) ecbrcad088(3204KD3204IW00044820)From Border Technikon, along N2 to authorized Mdantsane Rank and return.
- 21. Border Technikon (Buffalo City Rural) (Origin), Potsdam (East London) (Destination) ecbrcad087(3204KD320AFC00044815)From Border Technikon, along R102 to Potsdam and return.
- 22. Berlin (East London) (Origin), Bisho (Destination) ecbrcad082(3204K53100NQ00044807)From authorized Berlin Rank, along N2 and R63 to authorized Bisho Rank and return.
- 23. Berlin (East London) (Origin), King Williams Town Taxi Rank (Destination) ecbrcad081(3204K530012U00044806)From authorized Berlin Rank, along N2 to authorized King Williams Town Rank and return.
- 24. Berlin (East London) (Origin), East London Taxi Rank (Destination) ecbrcad080(3204K530012M00044805)From authorized Berlin Rank, along N2 and Western Ave to authorized East London Rank and return.
- 25. Berlin (East London) (Origin), Mdantsane Taxi Rank (Destination) ecbrcad079(3204K530014X00044804)From authorized Berlin Rank, along N2 to authorized Mdantsane Rank and return.
- Berlin (East London) (Origin), Potsdam (East London) (Destination) ecbrcad078(3204K5320AFC00044802)From Berlin Rank, along R102 to Potsdam and return.
- King Williams Town (Origin), East London Taxi Rank (Destination) ecbrcad204(31009P30012M00045034)From authorized King Williams Town Rank along N2 to authorized East London Rank and return.
- King Williams Town (Origin), East London Taxi Rank (Destination) ecbrcad205(31009P30012M00045035)From
 authorized King Williams Town Rank, along N2 to Berlin, then proceed along N2 to authorized East London Rank and
 return.

- 29. King Williams Town (Origin), Stutterheim (Destination) ecbrcad210(31009P3100KA10045042)From authorized King Williams Town Rank, along R346 to join N6, continue to authorized Stutterheim Rank and return.
- 30. King Williams Town (Origin), Queenstown Taxi Rank (Destination) ecbrcad213(31009P30012K10045046)From authorized King Williams Town Rank, along R346 to join N6, continue via Stutterheim and Cathcart to authorized Queenstown Rank and return.
- 31. King Williams Town (Origin), Queenstown Taxi Rank (Destination) ecbrcad214(31009P30012K10045048)From authorized King Williams Town Rank, along R346 to join N6, continue via Stutterheim and Cathcart, turn left into R345 to Whittlesea, along R67 to authorized Queenstown Rank and return.
- 32. King Williams Town (Origin), Butterworth (Destination) ecbrcad215(31009P31002F10045049)From authorized King Williams Town Rank, along R63 to Komga, along N2 to authorized Butterworth Rank and return.
- 33. King Williams Town (Origin), Port Elizabeth (Destination) ecbrcad222(31009P3100NP10045057)From authorized King Williams Town Rank, along N2 via Grahamstown to authorized Port Elizabeth Rank and return.
- 34. King Williams Town (Origin), Cape Town Taxi Rank(Cape Town) (Destination) ecbrcad223(31009P4000WB10045058)From authorized King Williams Town Rank, along N2 via Port Elizabeth, George, Riversdale and Somerset West to authorized Cape Town Rank and return.
- 35. King Williams Town (Origin), Cape Town Taxi Rank(Cape Town) (Destination) ecbrcad224(31009P4000WB10045059)From authorized King Williams Town Rank, join R63, continue along R63 via Fort Beaufort, Cookhouse and Somerset East to N9, along N9 to Aberdeen, along R61 to Beaufort West, along N1 through Laingsburg and Paarl to authorized Cape Town Rank and return.
- 36. King Williams Town (Origin), Bloemfontein (Destination) ecbrcad225(31009P71001G10045060)From authorized King Williams Town Rank, along R346 to join N6, along the N6 to authorized Bloemfontein Rank and return.
- King Williams Town (Origin), Welkom (Destination) ecbrcad226(31009P7100MF10045061)From authorized King Williams Town Rank, along R346 to join N6, along the N6 to Bloemfontein, join R30 to authorized Welkom Rank and return
- 1) AOECALB113555 2) MBUZELI JACKSON TSANI 6501045621084 3) P.O. BOX 33, ADELAIDE, 5760

ADELAIDE UNCEDO SERVICE TAXI ASSOCIATION

- 4) New OL 5) 1 x 9 (Seating)
- 6) Gazette Number: Taxis081115 (08 Nov 2015)
- 7.1.) Proposed List of Routes
- 7.1.1.) Minibus taxi-type service ANNEXURE ADUTA
- 1) AOECALB113854 2) DUMO VOYI 8903066168086 3) 56 DAHLIA STREET, BEZIVILLE, ADELAIDE, 6570

ADELAIDE UNCEDO SERVICE TAXI ASSOCIATION

- 4) New OL 5) 1 x 14 (Seating)
- 6) Gazette Number: Taxis081115 (08 Nov 2015)
- 7.1.) Proposed List of Routes
- 7.1.1.) Minibus taxi-type service ANNEXURE ADUTA
- 1) AOECALB113868 2) M L MANGALI 7109035920083 3) 92 MANGWA STREET, ADELAIDE, 6570

ADELAIDE UNCEDO SERVICE TAXI ASSOCIATION

- 4) New OL 5) 1 x 14 (Seating)
- 6) Gazette Number: Taxis081115 (08 Nov 2015)
- 7.1.) Proposed List of Routes
- 7.1.1.) Minibus taxi-type service ANNEXURE ADUTA

ANNEXURE ADUTA

- Adelaide (Origin), King Williams Town (Destination) ecbrcad040(31000331009P10044740)From authorized Adelaide Rank, along R63, join N2 to authorized King Williams Town Rank and return.
- 2. Adelaide (Origin), Cradock (Destination) ecbrcad041(31000331003H10044742)From authorized Adelaide Rank, along R63, join N10 to authorized Cradock Rank and return.
- 3. Adelaide (Origin), Somerset East (Destination) ecbrcad042(3100033100JI10044744)From authorized Adelaide Rank, along R63, join N10 to Cookhouse, along R63 to authorized Somerset East Rank and return.
- Adelaide (Origin), Port Elizabeth (Destination) ecbrcad043(3100033100NP10044745)From authorized Adelaide Rank, along R63, join N10 via Paterson, along N2 to authorized Port Elizabeth Rank and return.
- Adelaide (Origin), Cape Town Taxi Rank(Cape Town) (Destination) ecbrcad044(3100034000WB10044747)From Adelaide Rank, along R63 via Somerset East, right into the R75 to Graaff Reinet, along N9 to Aberdeen, along R61 to Beaufort West, along N1 via Laingsburg and Paarl to authorized Cape Town Rank and return.
- Adelaide (Origin), Middelburg EC (Destination) ecbrcad045(3100033100DM10044748)From authorized Adelaide Rank, along R63, along N10 via Cradock to N9, along N9, along R398 to authorized Middelburg Rank and return.
- Adelaide (Origin), Colesberg (Destination) ecbrcad046(31000391003B10044754) From authorized Adelaide Rank, along R63, along N10 via Cradock to N9, along N9, join N1 to authorized Colesberg Rank and return.

- Adelaide (Origin), Johannesburg Taxi Rank (Destination) ecbrcad047(3100031000Z310044755)From Adelaide Rank, along R63 to Fort Beaufort, along R67, join R61 to Queenstown, along N6 via Aliwal North, join N1 bypassing Bloemfontein via Kroonstad and Vanderbijlpark to authorized Johannesburg Rank and return.
- Adelaide (Origin), Johannesburg Taxi Rank (Destination) ecbrcad048(3100031000Z310044756)From authorized Adelaide Rank, along R63, along N10, along N9, along N1 to authorized Johannesburg Rank and return
- 10. Adelaide (Origin), Durban Taxi Rank (Destination) ecbrcad049(31000320018410044758)From authorized Adelaide Rank, along R63, join N2 to King Williams Town, along R63 via Kei Road to Komga, along N2 to authorized Durban Rank and return.
- 11. Adelaide (Origin), Adelaide (Adelaide) (Destination) ecbrcad036(31000332008H00044734)From Adelaide Rank to Katanga, Ligalethu Location, Red Location and Makanzana Farms and return.
- 12. Adelaide (Origin), Fort Beaufort (Destination) ecbrcad037(31000331005Q10044736)From Adelaide Rank, along R63 to authorized Fort Beaufort Rank and return.
- Adelaide (Origin), Bedford (Destination) ecbrcad038(31000331001100044737)From Adelaide Rank, along R63 to
- 14. Adelaide (Origin), Alice (Destination) ecbrcad039(31000331000B10044738)From Adelaide Rank, along R63 to Alice Rank and return.
- 1) AOECALB112453 2) LL Ndlazi 6709281008086 3) 29 Bell Street, Railway Cottage, Butterworth, 4960

Butterworth Uncedo Service Taxi Association

- 4) New OL 5) 1 x 15 (Seating)
- 6) Gazette Number: Taxis031115 (03 Nov 2015) 7.1.) Proposed List of Routes
- 7.1.1.) Minibus taxi-type service ANNEXURE BTUTA
- 1) AOECALB112658 2) V Silinga 6803195696084 3) 7054 ZIZAMELE TOWNSHIP, BUTTERWORTH, 4960 Butterworth Uncedo Service Taxi Association
- 4) New OL 5) 1 x 14 (Seating)
- 6) Gazette Number: Taxis031115 (03 Nov 2015)
- 7.1.) Proposed List of Routes
- 7.1.1.) Minibus taxi-type service ANNEXURE BTUTA
- 1) AOECALB112938 2) E N SANQELA 7307315377087 3) P.O. BOX 575, BUTTERWORTH, 4960 Butterworth Uncedo Service Taxi Association
- 4) New OL 5) 1 x 15 (Seating)
- 6) Gazette Number: Taxis031115 (03 Nov 2015)
- 7.1.) Proposed List of Routes
- 7.1.1.) Minibus taxi-type service ANNEXURE BTUTA
- 1) AOECALB113218 2) NOKUZOLA ALAKHE YAWA 7911230741085 3) 1902 Cuba Township, BUTTERWORTH, 4960

Butterworth Uncedo Service Taxi Association

- 4) New OL 5) 1 x 15 (Seating)
- 6) Gazette Number: Taxis031115 (03 Nov 2015) 7.1.) Proposed List of Routes
- 7.1.1.) Minibus taxi-type service ANNEXURE BTUTA
- 1) AOECALB113221 2) NOKUZOLA ALAKHE YAWA 7911230741085 3) 1902 Cuba Township, BUTTERWORTH, 4960 Butterworth Uncedo Service Taxi Association
- 4) New OL 5) 1 x 6 (Seating)
- 6) Gazette Number: Taxis031115 (03 Nov 2015)
- 7.1.) Proposed List of Routes
- 7.1.1.) Minibus taxi-type service ANNEXURE BTUTA

ANNEXURE BTUTA

- Butterworth (Origin), Mnquma Rural (Destination) ecbrcad092a(31002F3100DZ00162693)From authorized Butterworth Rank to Locations within 15 km, as well as to Msobomvu, Cuba, Ibika, Ndabakazi, Mission Location and Zagwityi and return.
- Butterworth (Origin), Cape Town Taxi Rank(Cape Town) (Destination) ecbrcad0920(31002F4000WB10201448)From Butterworth Taxi Rank join N2 via East London, join R72 via Port Alfred, Alexandria, or take R63 via Komga, Bisho join N2 via Port King William's Town, Peddie, Grahamstown, Port Elizabeth, Humansdorp, Plettenbergbay, Knysna, Wilderness, George, Mosselbay, Albertina, Riversdale, Heidelberg, Swellendam, Riversonderend, Caledon, Botrivier, Grabouw, Strand, Somerset West, Khayelitsha, or via Hermanus along R320 or along N2 join R60 via Ashton, Robertson, Worcester, or along R43 via Villersdorp, or towards Alice, Fort Beautfort, Adelaide, Bedford, Cookhouse, Somerset East, Pearston, Graaff-Reinet, join N9 towards Aberdeen, join R61 towards Beaufort West, join N1 via Laingsburg, Touws River, Worcester, Paarl, Bellville, or along N2 via Peddie, Grahamstown, or at Ndabakazi Junction, join R409 via Ngqamakhwe, Tsomo, join R61 via Queenstown, Tarkastard, Cradock, join N10 take R61 and join N9 towards Graaff-Reinet to Cape Town Taxi Rank and return either way on the same routes.

- Butterworth (Origin), Durban Taxi Rank (Destination) ecbrcad0922(31002F20018410201452)From Butterworth Taxi
 Rank via Idutywa join N2 via Umtata, Tsolo, Qumbu, Mount Frere, Mount Aliff, Kokstad, Harding, Port Shepstone, or
 along R61 via Port st Johns, Lusikisiki, Flagstaff, Bizana, Port Edward, or along via, Umzikhulu, Ixopo, Richmond,
 Pietermaritzburg, join N3 to Durban and either way on the same way.
- 4. Butterworth (Origin), Johannesburg Taxi Rank (Destination) ecbrcad0923(31002F1000Z310201453)From Butterworth Taxi Rank via Idutywa, join R408 towards Ngcobo, join R61 via Cofimvaba, Queenstown, join N6 via Jamestown, Aliwal North, Rouxville, Smithfield, Reddersburg, Bloemfontein, join N1 via Kronstad, or join R721 via Parys, join R500 via Fouchville, Carletonville, join N12 or join R30 via Bramfort, Theunnissen, Virginia, Welkom, Odendaalsrus, Bothaville, Orkney, Klerksdorp, Ventersdorp, Derby, Rustenburg, join R510 towards Northam, join N12 or via Potchefstroom or via Rouxville along R26 via Zastron, Wepener, Hobhouse, join N8 towards Ladybrand, via Bethlehem, join R714 towards Warden, along N3 join R103 towards Vrede, join R546 via Standerton, Secunda, join N17 or along N2 via Mthatha, Mount Frere, Kokstad, join R617 via Franklin, Underberg, Bulwer, join N3 via Howick, Mooi River, Escourt, Van Renen, Harrismith, Warden, Villiers, or join R393 towards, Elliot, via Barkly East, along R58 turn off R392 towards Sterkspruit, join R726 towards N1 join N5 via Winburg, Senekal to Johannesburg and return either way on the same route.
- Butterworth (Origin), Kentani (Destination) ecbrcad093(31002F31009G00044830)From authorized Butterworth Rank, along unmarked road to Kentani Rank and return.
- Butterworth (Origin), Nqamakwe (Destination) ecbrcad094(31002F3100FQ00044831)From authorized Butterworth Rank, along N2, join R409 to Nqamakwe and return.
- Butterworth (Origin), Idutywa (Destination) ecbrcad096(31002F31008B10044837)From authorized Butterworth Rank, along N2 to Idutywa Rank and return.
- 8. Butterworth (Origin), Willowvale (Destination) ecbrcad097(31002F3100MS10044838)From authorized Butterworth Rank, along N2 to Idutywa, along unmarked road Willowvale Rank and return.
- Butterworth (Origin), Siwalala Taxi Rank (Destination) ecbrcad098(31002F30014I10044839)From authorized Butterworth Rank, along N2 to authorized Umtata Rank and return.
- Butterworth (Origin), Tsomo (Destination) ecbrcad100(31002F3100L210044842)From authorized Butterworth Rank, along N2, join R409 via Ngamakwe to Tsomo and return.
- 11. Butterworth (Origin), Queenstown Taxi Rank (Destination) ecbrcad102(31002F30012K10044845)From Butterworth Rank, along N2, join R409 via Tsomo, join R61, join N6 to authorized Queenstown Rank and return.
- 12. Butterworth (Origin), King Williams Town Taxi Rank (Destination) ecbrcad103(31002F30012U10044846)From authorized Butterworth Rank, along N2 to Komga, along R63 via Kei Road to authorized King Williams Town Rank and return
- Butterworth (Origin), East London Taxi Rank (Destination) ecbrcad104(31002F30012M10044848)From authorized Butterworth Rank, along N2, join Northeast Expressway to authorized East London Rank and return.
- Butterworth (Origin), Port Elizabeth (Destination) ecbrcad105(31002F3100NP10044850)From authorized Butterworth Rank, along N2 to East London, join R72 via Port Alfred, join N2 to authorized Port Elizabeth Rank and return.
- 15. Butterworth (Origin), Port Elizabeth (Destination) ecbrcad106(31002F3100NP10044851)From authorized Butterworth Rank, along N2 to Komga, join R63 to King Williams Town, join N2 to authorized Port Elizabeth Rank and return.
- 16. Butterworth (Origin), Cape Town Taxi Rank(Cape Town) (Destination) ecbrcad108(31002F4000WB10044854)From authorized Butterworth Rank, along N2 to East London, join R72 via Port Alfred, join N2 via Port Elizabeth and Somerset West to authorized Cape Town Rank and return.
- 17. Butterworth (Origin), Cape Town Taxi Rank(Cape Town) (Destination) ecbrcad109(31002F4000WB10044855)From authorized Butterworth Rank, along N2 to Komga, join R63 via King Williams Town and Somerset East, join R75 to N9, along N9 to Aberdeen, along R61 to Beaufort West, along N1 through Laingsburg and Paarl to authorized Cape Town
- 18. Butterworth (Origin), Welkom (Destination) ecbrcad111(31002F7100MF10044858)From authorized Butterworth Rank, join R409 via Nqamakwe to R61, along R61, join N6 to Bloemfontein, join R30 to authorized Welkom Rank and return.
- Butterworth (Origin), Klerksdorp Taxi Rank(Klerksdorp) (Destination) ecbrcad112(31002F6000XZ10044860)From authorized Butterworth Rank, join R409 via Nqamakwe R61, along R61, join N6 to Bloemfontein, join R30 to authorized Klerksdorp Rank and return.
- Butterworth (Origin), Carletonville (Destination) ecbrcad113(31002F11002P10044863)From authorized Butterworth Rank, join R409 via Nqamakwe to R61, along R61, join N6 to Bloemfontein, join R30 to Klerksdorp, along N12 via Potchefstroom to authorized Carletonville Rank and return.
- 21. Butterworth (Origin), Johannesburg Taxi Rank (Destination) ecbrcad114(31002F1000Z310044864)From authorized Butterworth Rank, join R409 via Nqamakwe to R61, along R61, join N6 via Queenstown, join N1 bypassing Bloemfontein via Kroonstad to authorized Johannesburg Rank and return.
- 22. Butterworth (Origin), Johannesburg Taxi Rank (Destination) ecbrcad115(31002F1000Z310044866)From authorized Butterworth Rank, join R409 via Nqamakwe to R61, along R61, join N6 to Bloemfontein, join R30 to Klerksdorp, join N12 to Potchefstroom, turn right to Carletonville, then right to authorized Johannesburg Rank and return.
- 23. Butterworth (Origin), Durban Taxi Rank (Destination) ecbrcad118(31002F20018410044879)From authorized

Butterworth Rank, along N2 to authorized Durban Rank and return.

- 1) AOECALB112522 2) Patrick Masumpa Fipaza 65021856820843) P.O. Box 324, Willowvale, 5040 WILLOWVALE UNCEDO SERVICE TAXI ASSOCIATION
- 4) New OL 5) 1 x 15 (Seating)
- 6) Gazette Number: Taxis031115 (03 Nov 2015)
- 7.1.) Proposed List of Routes
- 7.1.1.) Minibus taxi-type service WVUTA
- 1) AOECALB112529 2) Patrick Masumpa Fipaza 65021856820843) P.O. Box 324, Willowvale, 5040 WILLOWVALE **UNCEDO SERVICE TAXI ASSOCIATION**
- 4) LECALB68626 Additional Authority 5) 1 x 15 (Seating)
- 6) Gazette Number: Taxis031115 (03 Nov 2015)
- 7.1.) Proposed List of Routes
- 7.1.1.) Minibus taxi-type service WVUTA
- 7.2.) Current List of Routes
- 7.2.1.) Minibus taxi-type service

Willowvale (Origin), Cape Town Taxi Rank(Cape Town) (Destination) - ecbrcad338(3100MS4000WB10045228)From Willowvale Rank, along R408 to Idutywa, along N2 to Komga, along R63 to King Williams Town, along N2 via Port Elizabeth and Somerset West to authorized Cape Town Rank and return.

7.2.1.1.

Willowvale (Origin), Cape Town Taxi Rank(Cape Town) (Destination) - ecbrcad339(3100MS4000WB10045229)From Willowvale Rank, along R408 to Idutywa, along N2 via Butterworth, right along R409 via Nqamakwe, along R61, along N6 to Queenstown, along R61 via Cradock, along N9 to Aberdeen, along R61 to Beaufort West, along N1 via Paarl to authorized Cape Town Rank and return.

7.2.1.2.

Willowvale (Origin), Saldanha Taxi Rank(Saldanha Road) (Destination) - ecbrcad340(3100MS40014G10045231)From Willowvale Rank, along R408 to Idutywa, along N2 to Komga, along R63 to King Williams Town, along N2 via Port Elizabeth and Somerset West to Cape Town, along N7 to Malmesbury, along R45 to Vredenburg, along R27 to authorized Saldanha Bay Rank and return.

7.2.1.3

Willowvale (Origin), Johannesburg Taxi Rank (Destination) - ecbrcad341(3100MS1000Z310045232)From Willowvale Rank, along R408 to Idutywa, along N2 via Butterworth, along R409 via Ngamakwe, along R61 to Engcobo, along road via Cala Pass to Elliot, along R58 via Barkly East and Lady Grey, along R392 via Sterkspruit, along R726 via Zastron, along R26 via Wepener, Hobhouse, Lady Brand to Clocolan, along R708 to Marquard, along R707 to Senekal, along R720 via Steynsrus, along R34 to Heilbron, along R57 to authorized Johannesburg Rank and return. 7.2.1.4.

Idutywa (Origin), Pretorius & Van Der Waldt (Pretorius & Van Der Waldt) (Destination)

ecbrcad342(31008B1000L810045233)From Willowvale Rank, along R408 to Idutywa, along N2 via Butterworth, right along R409 via Nqamakwe, along R61, along N6 via Queenstown, bypass Bloemfontein along N1 to Kroonstad, along R76 via Orkney to Klerksdorp, along N12 via Potchefstroom to Johannesburg, along N1 to authorized Pretoria Rank and return.

7.2.1.5

Willowvale (Origin), Durban Taxi Rank (Destination) - ecbrcad343(3100MS20018410045236)From Willowvale Rank, along R408 to Idutywa, along N2 via Mount Frere, along R56 via Richmond to Pietermaritzburg, along N3 to authorized Durban Rank and return.

7.2.1.6

7.2.1.7. Willowvale (Origin), Port Elizabeth (Destination) - ecbrcad337(3100MS3100NP10045227)From Willowvale Rank, along R408 to Idutywa, along N2 to Komga, join R63 via King Williams Town, along N2 to authorized Port Elizabeth Rank and return

Willowvale (Origin), King Williams Town (Destination) - ecbrcad336(3100MS31009P10045226)From Willowvale Rank, along R408 to Idutywa, along N2 to Komga, along R63 via Kei Road to authorized King Williams Town Rank and return.

Willowvale (Origin), Idutywa (Destination) - ecbrcad335(3100MS31008B00045225)From Willowvale Rank, along R408 via Townships to Idutywa Rank and return.

Willowvale (Origin), Butterworth (Destination) - ecbrcad334(3100MS31002F10045224)From Willowvale Rank, along unmarked roads via Weza, Nqadu, Quaninge, Cofutweni, Qora, Magalakengqe and Bika to Butterowrth Rank and return.

Willowvale (Origin), Butterworth (Destination) - ecbrcad333(3100MS31002F10045223)From Willowvale Rank, along R408 to Idutywa, along N2 to Butterworth Rank and return.

Willowvale (Origin), Willowvale (Destination) - ecbrcad332(3100MS3100MS00045222)From Willowvale Rank to Locations within the Mbashe/Mnquma Municipal area and return. 7.2.1.1

Willowvale (Origin), Willowvale (Destination) - ecbrcad331(3100MS3100MS00045221)From Willowvale Rank to any point within Willowvale and return.

7211

- 1) AOECALB112523 2) MHLALI MICHAEL NOMBEWU 6901056553087 3) P.O. Box 324, WILLOWVALE, 5040 WILLOWVALE **UNCEDO SERVICE TÁXI ASSOCIATION**
- 4) New OL 5) 1 x 15 (Seating)
- 6) Gazette Number: Taxis031115 (03 Nov 2015)
- 7.1.) Proposed List of Routes
- 7.1.1.) Minibus taxi-type service WVUTA
- 1) AOECALB113324 2) LUNGA BADI 7203086176081 3) P.O BOX 1929, IDUTYWA, 5000 WILLOWVALE UNCEDO SERVICE TAXI ASSOCIATION

```
4) New OL 5) 1 x 13 (Seating)
```

6) Gazette Number: Taxis081115 (08 Nov 2015)

7.1.) Proposed List of Routes

7.1.1.) Minibus taxi-type service - ANNEXURE WVUTA

1) AOECALB113513 2) X ZUMA 5802085612087 3) PO BOX 470, WILLOWVALE, 5040 WILLOWVALE UNCEDO SERVICE TAXI ASSOCIATION

4) New OL 5) 1 x 21 (Seating)

6) Gazette Number: Taxis081115 (08 Nov 2015)

7.1.) Proposed List of Routes

7.1.1.) Minibus taxi-type service - ANNEXURE WVUTA

1) AOECALB113775 2) LUNGA BADI 7203086176081 3) P.O BOX 1929, IDUTYWA, 5000

WILLOWVALE UNCEDO SERVICE TAXI ASSOCIATION

4) New OL 5) 1 x 15 (Seating)

6) Gazette Number: Taxis081115 (08 Nov 2015)

7.1.) Proposed List of Routes

7.1.1.) Minibus taxi-type service - ANNEXURE WVUTA

1) AOECALB113791 2) ANDISWA FIPHAZA 8111070363087 3) P.O BOX 324, WILLOWVALE, 5040

WILLOWVALE UNCEDO SERVICE TAXI ASSOCIATION

4) New OL 5) 1 x 15 (Seating)

6) Gazette Number: Taxis081115 (08 Nov 2015)

7.1.) Proposed List of Routes

7.1.1.) Minibus taxi-type service – ANNEXURE WVUTA

1) AOECALB113792 2) LUFEFE ADOLPHUS TSENGWA 5911285749084 3) P.O. Box 58, WILLOWVALE, 5040 WILLOWVALE UNCEDO SERVICE TAXI ASSOCIATION

4) New OL 5) 1 x 15 (Seating)

6) Gazette Number: Taxis081115 (08 Nov 2015)

7.1.) Proposed List of Routes

7.1.1.) Minibus taxi-type service – ANNEXURE WVUTA

ANNEXURE WVUTA

- Willowvale (Origin), Johannesburg Taxi Rank (Destination) ecbrcad341(3100MS1000Z310045232)From Willowvale Rank, along R408 to Idutywa, along N2 via Butterworth, along R409 via Ngamakwe, along R61 to Engcobo, along road via Cala Pass to Elliot, along R58 via Barkly East and Lady Grey, along R392 via Sterkspruit, along R726 via Zastron, along R26 via Wepener, Hobhouse, Lady Brand to Clocolan, along R708 to Marquard, along R707 to Senekal, along R720 via Steynsrus, along R34 to Heilbron, along R57 to authorized Johannesburg Rank and return.
- Idutywa (Origin), Pretorius & Van Der Waldt (Pretorius & Van Der Waldt) (Destination) ecbrcad342(31008B1000L810045233)From Willowvale Rank, along R408 to Idutywa, along N2 via Butterworth, right along R409 via Nqamakwe, along R61, along N6 via Queenstown, bypass Bloemfontein along N1 to Kroonstad, along R76 via Orkney to Klerksdorp, along N12 via Potchefstroom to Johannesburg, along N1 to authorized Pretoria Rank and return.
- Willowvale (Origin), Durban Taxi Rank (Destination) ecbrcad343(3100MS20018410045236)From Willowvale Rank, along R408 to Idutywa, along N2 via Mount Frere, along R56 via Richmond to Pietermaritzburg, along N3 to authorized Durban Rank and return.
- Willowvale (Origin), Willowvale (Destination) ecbrcad331(3100MS3100MS00045221)From Willowvale Rank to any point within Willowvale and return
- Willowvale (Origin), Willowvale (Destination) ecbrcad332(3100MS3100MS00045222)From Willowvale Rank to Locations within the Mbashe/Mnguma Municipal area and return.
- Willowvale (Origin), Butterworth (Destination) ecbrcad333(3100MS31002F10045223)From Willowvale Rank, along R408 to Idutywa, along N2 to Butterworth Rank and return.
- Willowvale (Origin), Butterworth (Destination) ecbrcad334(3100MS31002F10045224)From Willowvale Rank, along unmarked roads via Weza, Nqadu, Quaninge, Cofutweni, Qora, Magalakengqe and Bika to Butterowrth Rank and return.
- Willowvale (Origin), Port Elizabeth (Destination) ecbrcad337(3100MS3100NP10045227)From Willowvale Rank, along R408 to Idutywa, along N2 to Komga, join R63 via King Williams Town, along N2 to authorized Port Elizabeth Rank and
- Willowvale (Origin), Cape Town Taxi Rank(Cape Town) (Destination) ecbrcad338(3100MS4000WB10045228)From Willowvale Rank, along R408 to Idutywa, along N2 to Komga, along R63 to King Williams Town, along N2 via Port Elizabeth and Somerset West to authorized Cape Town Rank and return.
- 10. Willowvale (Origin), King Williams Town (Destination) ecbrcad336(3100MS31009P10045226)From Willowvale Rank, along R408 to Idutywa, along N2 to Komga, along R63 via Kei Road to authorized King Williams Town Rank and return.
- 11. Willowvale (Origin), Idutywa (Destination) ecbrcad335(3100MS31008B00045225)From Willowvale Rank, along R408 via Townships to Idutywa Rank and return.
- 12. Willowvale (Origin), Cape Town Taxi Rank(Cape Town) (Destination) ecbrcad339(3100MS4000WB10045229)From Willowvale Rank, álong R408 to Idutywa, along N2 via Butterworth, ríght along R409 via Ngamakwe, along R61, along

- N6 to Queenstown, along R61 via Cradock, along N9 to Aberdeen, along R61 to Beaufort West, along N1 via Paarl to authorized Cape Town Rank and return.
- 13. Willowvale (Origin), Saldanha Taxi Rank(Saldanha Road) (Destination) ecbrcad340(3100MS40014G10045231)From Willowvale Rank, along R408 to Idutywa, along N2 to Komga, along R63 to King Williams Town, along N2 via Port Elizabeth and Somerset West to Cape Town, along N7 to Malmesbury, along R45 to Vredenburg, along R27 to authorized Saldanha Bay Rank and return.
- 1) AOECALB112524 2) N L MLAMBISA 8306175722084 3) P.O. BOX 1061, BUTTERWORTH, 4960 KENTANE UNCEDO SERVICE TAXI ASSOCIATION
- 4) New OL 5) 1 x 6 (Seating)
- 6) Gazette Number: Taxis031115 (03 Nov 2015)
- 7.1.) Proposed List of Routes
- 7.1.1.) Minibus taxi-type service KTUTA
- 1) AOECALB113020 2) POZI POZI HENDRIC MKHOHLAKALI 6210135881083 3) P.O. BOX 221, KENTANE, 4980 KENTANE UNCEDO SERVICE TAXI ASSOCIATION
- 4) New OL 5) 1 x 15 (Seating)
- 6) Gazette Number: Taxis031115 (03 Nov 2015)
- 7.1.) Proposed List of Routes
- 7.1.1.) Minibus taxi-type service ANNEXURE KTUTA

ANNEXURE KTUTA

- Kentane Taxi Rank (Origin), Durban Taxi Rank (Destination) ecbrcad0372(3001BZ20018410192933)From authorized Kentane Taxi Rank to Durban join N2 towards mthatha, join R61 towards Libode, Port st Johns, Lusikisiki, Flagstaff, via Emagusheni Junction towards Bizana, Mzamba, Margate, Port Edward, or N2 towards Qumbu, Mt Frere, Mt Ayliff, Kokstad, Umzimkhulu, IXopo, Richmond, Pietermaritzburg, Pine Town to Durban Taxi Rank and return either way.
- 2. Kentane Taxi Rank (Origin), Cape Town Taxi Rank(Cape Town) (Destination) ecbrcad0371(3001BZ4000WB10192932)From authorized Kentane Taxi Rank to Cape Town towards Butterworth, join N2 towrds East London, join R72 towards Port Alfred, Alexandria, or towards Komga, King William's Town, Peddie, Grahamstown, Port elizabeth, Humansdorp, Storms River, Plettenburg Bay, Knysna, George, or towards Alice, Fort Beautfort, Bedford, Adealaide, Somerset East, or towards Ngqamakwe, Tsomo, Cofimvaba, Queenstown, Tarkastad, Cradock, Graaf Reinet, Aberdeen, Pearston, Mosselbay, Riversdale, Swellendam, Somerset West or Leinsburg, Worceter, Robertson, Paarl, Stellenbosch, Belville, Khayelitsha, Nyanga, Phillipi, Langa, to Cape Town and return either way.
- 3. Kentane Taxi Rank (Origin), Rustenburg Taxi Rank(Rustenburg) (Destination) ecbrcad0370(3001BZ6000YJ10192930)From authorized Kentane Taxi Rank to Rustenburg along T34 towards Butterworth turn left join N2 towards Dutywa, turn left towards Engcobo, join R50 via Elliot, Barkly East, Sterkspruit, Zastron, Wepenaar, Lady Brand, Clocolan, Marquad, or towards Ngqamakwe, Tsomo, Cofimvaba, Queenstown, along N6 towards Jamestown, Aliwal North, Rouxville, Smithfield, Reddersburg, Bloemfontein via Kroonstad, Heidelberg, Nigel, Germiston, Springs, Johannesburg, Krugersdorp, or towrds Brandfort, Theunessen, Virginia, Welkom, Odendaalrus, Bothaville, Wolmaranstad, Orkney, Klerksdorp, Stilfontein, Potchefstroom, Ventersdorp to Rustenburg mines and return either way.
- Kentani (Origin), Kentani (Destination) ecbrcad0361(31009G31009G00192929)From Wavecrest, Nguzele, Ncirhana, Nombanjana, Qolora, Cebe, Tafalofefe, Qombolo, Qina, Teko-Fihla, Nkondwana, Xobani, Fama, Feni, Mazeppa, Rwantsana, Teko-Springs, Qobo-Qobo, Gobe, Ngunduza, Centule, Holela, Gqunge, Msintsana, Himile, Teko-Kona to authorized Kentane Taxi Rank and return.
- Kentani (Origin), Butterworth (Via Point 1), Umtata (Via Point 2), Port Shepstone (Via Point 3), Durban Taxi Rank (Destination) - ecbrcad371(31009G20018410048166)From Kentani Rank, along gravel road to Butterworth, along N2 via Umtata and Port Shepstone to authorized Durban Rank and return.
- 6. Kentani (Origin), Butterworth (Via Point 1), Tsomo (Via Point 2), Queenstown (Via Point 3), Kroonstad (Via Point 4), Johannesburg Taxi Rank (Destination) ecbrcad370(31009G1000Z310048165)From Kentani Rank, along gravel road to Butterworth, along N2, along R409 via Nqamakwe and Tsomo to R61, along R61, join N6 via Queenstown, join N1 bypassing Bloemfontein via Kroonstad to authorized Johannesburg Rank and return.
- 7. Kentani (Origin), Butterworth (Via Point 1), Tsomo (Via Point 2), Queenstown (Via Point 3), Aliwal North (Via Point 4), Bloemfontein (Via Point 5), Theunissen (Via Point 6), Welkom (Destination) ecbrcad369(31009G7100MF10048163)From Kentani Rank, along gravel road to Butterworth, along N2, along R409 via Nqamakwe and Tsomo to R61, along R61, along N6 via Queenstown and Aliwal North to Bloemfontein, join R30, continue through Theunissen to authorized Welkom Rank and return.
- 8. Kentani (Origin), Komga (Via Point 1), King Williams Town (Via Point 2), Grahamstown (Via Point 3), Port Elizabeth (Destination) ecbrcad368(31009G3100NP10048162)From Kentani Rank, along gravel road to Butterworth, along N2 to Komga, join R63 via King Williams Town, along N2 via Grahamstown to authorized Port Elizabeth Rank and return.
- 9. Kentani (Origin), East London (Destination) ecbrcad367(31009G31004U10048161)From Kentani Rank, along gravel road to Butterworth, along N2, join Northeast Expressway to authorized East London Rank and return.
- Kentani (Origin), Butterworth (Via Point 1), Komga (Via Point 2), King Williams Town (Destination) ecbrcad366(31009G31009P10048160)From Kentani Rank, along gravel road to Butterworth, along N2 to Komga, along

- 11. Kentani (Origin), Tsomo (Via Point 1), Queenstown (Destination) ecbrcad365(31009G3100HT10048159)From Kentani Rank, along gravel road to Butterworth, along N2, along R409 via Nqamakwe and Tsomo, along R61, along N6 to authorized Queenstown Rank and return.
- 12. Kentani (Origin), Siwalala Taxi Rank (Destination) ecbrcad364(31009G30014I10048157)From Kentani Rank, along gravel road to Butterworth, along N2 to Umtata Rank and return.
- 13. Kentani (Origin), Idutywa (Destination) ecbrcad363(31009G31008B10048156)From Kentani Rank, along gravel road to Butterworth, along N2 to Idutywa Rank and return.
- 14. Kentani (Origin), Butterworth (Destination) ecbrcad362(31009G31002F00048155)From Kentani Rank, along unmarked gravel road to Butterworth Rank and return
- Kentani (Origin), Qobo-Qobo AA (Mnquma Rural) (Destination) ecbrcad361(31009G3204H000048154)From Kentani Rank, along unmarked gravel roads to Qolora, Ngcizele, Cere, Qombolo, Tafalofefe, Sigangala, Qina, Qobo-qobo or Teko Springs and return.
- 1) AOECALB112526 2) K. MXOKOZELI 8701195877084 3) 6416 Ext 24, BUTTERWORTH, 4960 Butterworth Taxi Association
- 4) New OL 5) 1 x 13 (Seating)
- 6) Gazette Number: Taxis031115 (03 Nov 2015)
- 7.1.) Proposed List of Routes
- 7.1.1.) Minibus taxi-type service ANNEXURE BTTA
- 1) AOECALB113862 2) Zama Lele 7507015875088 3) 2530 Cuba Township, BUTTERWORTH, 4960 Butterworth Taxi Association
- 4) New OL 5) 1 x 14 (Seating)
- 6) Gazette Number: Taxis081115 (08 Nov 2015)
- 7.1.) Proposed List of Routes
- 7.1.1.) Minibus taxi-type service ANNEXURE BTTA

ANNEXURE BTTA

- Butterworth (Origin), Siwalala Taxi Rank (Destination) ecbrcad098(31002F30014I10044839)From authorized Butterworth Rank, along N2 to authorized Umtata Rank and return.
- Butterworth (Origin), Ngqeleni (Destination) ecbrcad099(31002F3100F710044840)From authorized Butterworth Rank, along N2 to Umtata, along R61, turn right to Ngqeleni and return.
- 3. Butterworth (Origin), Nqamakwe (Destination) ecbrcad094(31002F3100FQ00044831)From authorized Butterworth Rank, along N2, join R409 to Nqamakwe and return.
- 4. Butterworth (Origin), Mazeppa Bay (Destination) ecbrcad095(31002F3100NR00044836)From authorized Butterworth Rank, along N2, turn right at Ibika Junction via Tafalofefe to Mazeppa Bay and return.
- 5. Butterworth (Origin), Durban Taxi Rank (Destination) ecbrcad0928(31002F20018410207953)From Butterworth taxi rank via Idutywa join N2 proceed to Umtata drop and pickup,Tsolo,Qumbu, Mt.Frere drop and pickup, proceed to Mt Ayliff,Kokstad,drop and pickup,proceed to Harding,PortSherpstone,drop and pickup or along R61 via Port St. Johns,Lusikisiki, Flagstaff, Bizana,drop and pickup proceed to Port Edward, or along R56 via Umzimkhulu, Ixopo,Richmond, drop and pickup,proceed to Pietermaritzburg,drop and pickup,join N3 to Durban and return on the same route
- 6. Butterworth (Origin), Johannesburg Taxi Rank (Destination) ecbrcad0929(31002F1000Z310207956)From Butterworth taxi rank via Idutywa join R408 towards Engcobo join R61 via Cofimvaba, Queenstown drop and pickup proceed to N6 via Jamestown, aliwal North, drop and pickup proceed to Rouxville, Smithfield, Reddensburg, Bloemfonterin drop and pickup join N1 via Kroonstad or join R30 via Bramfort, Theunissen, Virginia, Welkom, drop and pickup proceed to
- 7. Odendaalsrus,Bothaville, Orkney, Klerksdorp drop and pickup proceed to Ventersdorp drop and pickup proceed to Derby, Rustenburg, drop and pickup proceed to join R510 towards Northham join N12 Potchstroom take R26 via Zastron, Wepener, Hobhouse, join N8 towards LadyBrand via Bethlehem join N8 towards Ladybrand, via Bethlehem join R417 towards Warden along N3 join R103 towards Vrede join R546 via Standerton, Secunda join N17 or along N2 via Umtata, Mt.Frere, Kokstad, join R617 via Franklin, Underberg, Bulweni join N3 via Howick, Mooi Rver, Escourt,Van Reneen, Harrismith,Warden, villiers, or joinR393 towards Elliot via Barkly east alon R58 turn off R392 towards Sterkspruit join R726 towards Sterkspruit join R726 towards N1 join N5 via Winburg ,Senekal to Johannesburg and return on the same route.
- Butterworth (Origin), Kentani (Destination) ecbrcad093(31002F31009G00044830)From authorized Butterworth Rank, along unmarked road to Kentani Rank and return.
- Butterworth (Origin), Tsomo (Destination) ecbrcad100(31002F3100L210044842)From authorized Butterworth Rank, along N2, join R409 via Nqamakwe to Tsomo and return.
- 10. Butterworth (Origin), Engcobo (Destination) ecbrcad101(31002F31005D10044843)From Butterworth Rank, along N2, right along R409 via Ngqamakwe, Tsomo, join R61 to Engcobo and return.
- 11. Butterworth (Origin), King Williams Town Taxi Rank (Destination) ecbrcad103(31002F30012U10044846)From authorized Butterworth Rank, along N2 to Komga, along R63 via Kei Road to authorized King Williams Town Rank and

return.

- 12. Butterworth (Origin), East London Taxi Rank (Destination) ecbrcad104(31002F30012M10044848)From authorized Butterworth Rank, along N2, join Northeast Expressway to authorized East London Rank and return.
- 13. Butterworth (Origin), Port Elizabeth (Destination) ecbrcad105(31002F3100NP10044850)From authorized Butterworth Rank, along N2 to East London, join R72 via Port Alfred, join N2 to authorized Port Elizabeth Rank and return.
- 14. Butterworth (Origin), Port Elizabeth (Destination) ecbrcad106(31002F3100NP10044851)From authorized Butterworth Rank, along N2 to Komga, join R63 to King Williams Town, join N2 to authorized Port Elizabeth Rank and return.
- 15. Butterworth (Origin), Graaff-Reinet (Destination) ecbrcad107(31002F31006B10044853)From authorized Butterworth Rank, along N2 to Komga, join R63 via King Williams Town Somerset East, join R75 to N9, along N9 to authorized Graaff-Reinet Rank and return.
- Butterworth (Origin), Cape Town Taxi Rank(Cape Town) (Destination) ecbrcad108(31002F4000WB10044854)From
 authorized Butterworth Rank, along N2 to East London, join R72 via Port Alfred, join N2 via Port Elizabeth and Somerset
 West to authorized Cape Town Rank and return.
- 17. Butterworth (Origin), Cape Town Taxi Rank(Cape Town) (Destination) ecbrcad109(31002F4000WB10044855)From authorized Butterworth Rank, along N2 to Komga, join R63 via King Williams Town and Somerset East, join R75 to N9, along N9 to Aberdeen, along R61 to Beaufort West, along N1 through Laingsburg and Paarl to authorized Cape Town Rank and return.
- 18. Butterworth (Origin), Bloemfontein (Destination) ecbrcad110(31002F71001G10044856)From Butterworth Rank, along N2, right along R409 via Nqamakwe, join R61 to Engcobo, along R50 to Elliot, along R58 via Barkly East, right along R392, R393, then R726 via Zastron, join R26 and R702 via Dewetsdorp to authorized Bloemfontein Rank and return.
- 19. Butterworth (Origin), Johannesburg Taxi Rank (Destination) ecbrcad114(31002F1000Z310044864)From authorized Butterworth Rank, join R409 via Nqamakwe to R61, along R61, join N6 via Queenstown, join N1 bypassing Bloemfontein via Kroonstad to authorized Johannesburg Rank and return.
- Butterworth (Origin), Johannesburg Taxi Rank (Destination) ecbrcad115(31002F1000Z310044866)From authorized Butterworth Rank, join R409 via Nqamakwe to R61, along R61, join N6 to Bloemfontein, join R30 to Klerksdorp, join N12 to Potchefstroom, turn right to Carletonville, then right to authorized Johannesburg Rank and return.
- 21. Butterworth (Origin), Johannesburg Taxi Rank (Destination) ecbrcad116(31002F1000Z310044872)From authorized Butterworth Rank, along N2 through Mount Frere, join R56 to Kokstad, then along R617 via Franklin and Edendale towards Pietermaritzburg, join N3 via Howick, join R34, then R26 via Frankfort to Heilbron, along R57 via Sasolburg to authorized Johannesburg Rank and return.
- Butterworth (Origin), Port St. Johns (Destination) ecbrcad117(31002F3100NS10044878)From authorized Butterworth Rank, along N2 to Umtata, along R61 to Libode and Port St Johns and return.
- 23. Butterworth (Origin), Durban Taxi Rank (Destination) ecbrcad118(31002F20018410044879)From authorized Butterworth Rank, along N2 to authorized Durban Rank and return.
- 24. Butterworth (Origin), Durban Taxi Rank (Destination) ecbrcad119(31002F20018410044881)From authorized Butterworth Rank, along N2 through Mount Frere, join R56 to Kokstad, turn back to N2, join R56 via Umzimkulu and Richmond to Pietermaritzburg, join N3 to authorized Durban Rank and return.
- Butterworth (Origin), Mnquma Rural (Destination) ecbrcad092a(31002F3100DZ00162693)From authorized Butterworth Rank to Locations within 15 km, as well as to Msobomvu, Cuba, Ibika, Ndabakazi, Mission Location and Zagwityi and return.
- 26. Butterworth (Origin), Cape Town Taxi Rank(Cape Town) (Destination) ecbrcad0924(31002F4000WB10201454)From Butterworth Taxi Rank join N2 via East London, join R72 via Port Alfred, Alendria, or take R63 via Komga, Bisho, King William's Town, Peddie, Grahamstown, Port Elizabeth, Humansdorp, Plettenbergbay, Knysna, Wilderness, George, Mosselbay, Albertina, Riversdale, Heidelberg, Swellendam, Riversonderend, Caledon, Botrivier, Grabouw, Strand, Somerset West, Khayelitsha, or via Hermanus along R320 or along N2 join R60 via Ashton, Robertson, Worcester, or along R43 via Villersdorp, or towards Alice, Fort Beautfort, Adelaide, Bedford, Cookhouse, Somerset East, Pearston, Graaff-Reinet, join N9 towards Aberdeen, join R61 via Beaufort West, join N1 via Laingsburg, Touws River, Worcester, Paarl, Bellville, or towards Ndabakazi Junction, join R409 via Ngqamakwe, Tsomo, join R61 via Queenstown, Tarkastad, Cradock, join N10 take R61 and join N9 towards Graaff-Reinet to Cape Town and return either way on the same route.
- 27. Butterworth (Origin), Durban Taxi Rank (Destination) ecbrcad0925(31002F20018410201455)From Butterworth Taxi Rank via Idutywa join N2 via Mthatha, Tsolo, Qumbu, Mount Frere, Mount Ayliff, Kokstad, Harding, Port Shepstone, or along R61 via Port st Johns, Lusikisiki, Flagstaff, Bizana, Port Edward, or along R56 via UMzimkhulu, Ixopo, Richmond, Pietermaritzburg, join N3 to Durban and return either way on the same route.
- 28. Butterworth (Origin), Johannesburg Taxi Rank (Destination) ecbrcad0926(31002F1000Z310201456)From Butterworth Taxi Rank via Idutywa, join R408 towards Ngcobo, join R61 via Cofimvaba, Queenstown, join N6 via Jamestown, Aliwal North, Rouxville, Smithfield, Reddersburg, Bloemfontein, join N1 via Kroonstad, or join R30 via Braamfort, Theunissen, Virginia, Welkom, Odendaalsrus, Bothaville, Orkney, Klerksdorp, Ventersdorp, Derby, Rustenburg, join R510 towards, Northam, join N12 or via Potchefstroom, take R26 via Zastron, Wepener, Hobhouse, join N8 towards Ladybrand, via Bethlehem, join R714 towards Warden, along N3 join R103 towards Vrede, join R546 via Standerton, Secunda, join N17 or along N2 via Mthatha, Mount Frere, Kokstad, join R617 via Franklin, Underberg, Bulwer, join N3 via Howick, Mooi River, Escourt, Van Renen, Harrismith, Warden, Villiers, or join R393 towards Elliot, via Barkly East, Along R58 turn off R392 towards Sterkspruit, join R726 towards N1 join N5 via Winburg, Senekal to Johannesburg and return either on the

same route.

- 29. Butterworth (Origin), Bellville taxi rank (Destination) ecbrcad0927(31002F4000S610207952)From Butterworth taxi rank join N2 via East London drop and pickup, proceed and join R72 via Port Alfred drop and pickup proceed to Alexandria or take R63 via Komga, Bisho, King Williamstown, Peddie, Grahamstown, drop and pickup proceed to Port Elizabeth drop and pickup proceed to Humansdorp, Plettenburgbay drop and pickup proceed to Knysna, Wilderness, George drop and pickup, Mosselbay drop and pickup proceed to Albertina, Riversondered, Caledon, Botrivier, Grabowdrp[amd [ocli [rpceed to Strand ,Somerset West,Khayelitsha drop and pickup via Hermanus along R320 or along N2 join R60 via Ashton, Robertson, Worcester, or along R43 via Villiersdorp, or towards Alice, Fort Beaufort, Adelaide Bedford, Cookhouse, Somerset East, drop and pickup proceed to Pearson, GraafReinet drop and pickup, proceed or join N9 towards Aberdeen, join R61 via Beaufort West, join N1 via Lainsburg, TouwsRiver, Worcester, Paarl drop and pickup, proceed to Belville drop and pickup and return on the same route
- 1) AOECALB112586 2) SANDILE MAGQUZU 7010255716088 3) P.O. BOX 36, TSHOXA LOCATION, KEISKAMMAHOEK, 5670 KEISKAMMAHOEK TAXI ASSOCIATION
- 4) New OL 5) 1 x 15 (Seating)
- 6) Gazette Number: Taxis031115 (03 Nov 2015)
- 7.1.) Proposed List of Routes
- 7.1.1.) Minibus taxi-type service ANNEXURE KHTA
- 1) AOECALB113171 2) PC MABILWANA 6307115807086 3) P.O. Box 214, KEISKAMMAHOEK 5670 KEISKAMMAHOEK TAXI ASSOCIATION
- 4) New OL 5) 1 x 13 (Seating)
- 6) Gazette Number: Taxis031115 (03 Nov 2015)
- 7.1.) Proposed List of Routes
- 7.1.1.) Minibus taxi-type service ANNEXURE KHTA
- 1) AOECALB113583 2) LUNGA KENNETH MAGAMA 5702095761082 3) P.O. BOX 361, KIESKAMAHOEK, 5670 KEISKAMMAHOEK TÁXI ASSOCIATION
- 4) New OL 5) 1 x 14 (Seating)
- 6) Gazette Number: Taxis081115 (08 Nov 2015)
- 7.1.) Proposed List of Routes
- 7.1.1.) Minibus taxi-type service ANNEXURE KHTA

ANNEXURE KHTA

- Keiskammahoek (Origin), Keiskammahoek (Destination) ecbrcad173(31009D31009D00044993)From Keiskammahoek Rank to Gxulu, Mnyamneni, Cata, Mqukwana, Kom, Mthwaku, Gwili Gwili, Zingcuka, Ngqumeya, Zanyokwe, Lenye Burnshill, Tshoxa, Rabula, Magcumeni and Gongqo.
- Keiskammahoek (Origin), Queenstown Taxi Rank (Destination) ecbrcad174(31009D30012K10044995)From Keiskammahoek Rank, along R352 to Stutterheim, join N6 to authorized Queenstown Rank and return.
- Keiskammahoek (Origin), Queenstown Taxi Rank (Destination) ecbrcad175(31009D30012K10044997)From authorized Keiskammahoek Rank, along R352, along R63 to King Williams Town, where passengers may be picked up, along R346, join N6 to authorized Queenstown Rank and return.
- Keiskammahoek (Origin), King Williams Town (Destination) ecbrcad176(31009D31009P10044998)From Keiskammahoek Rank, along R352, join R63 to authorized King Williams Town Rank and return.
- Keiskammahoek (Origin), Port Elizabeth (Destination) ecbrcad177(31009D3100NP10045000)From authorized Keiskammahoek Rank, along R352, along R63 to authorized King Williams Town Rank, where more passengers may be picked up (no drop offs), then along N2 via Grahamstown to authorized Port Elizabeth Rank and return.
- Keiskammahoek (Origin), Cape Town Taxi Rank(Cape Town) (Destination) ecbrcad178(31009D4000WB10045001)From authorized Keiskammahoek Rank, along R352, along R63 to authorized King Williams Town Rank, where more passengers may be picked up (no drop offs), then along N2 via Port Elizabeth and Somerset West to authorized Cape Town Rank and return.
- Keiskammahoek (Origin), Cape Town Taxi Rank(Cape Town) (Destination) ecbrcad179(31009D4000WB10045002)From authorized Keiskammahoek Rank, along R352, along R63 to via Cookhouse and Pearston to Graaff-Reinet, along N9 to Aberdeen, along R61 to Beaufort West, along N1 through Laingsburg and Paarl to authorized Cape Town and Rank and return.
- Keiskammahoek (Origin), Johannesburg Taxi Rank (Destination) ecbrcad180(31009D1000Z310045003)From authorized Keiskammahoek Rank, along R352, along R63 to authorized King Williams Town Rank, where more passengers may be picked up (no drop offs), then along R346, join N6 via Queenstown and Aliwal North, join N1 and bypass Bloemfontein via Kroonstad to authorized Johannesburg Rank and return.
- 1) AOECALB112678 2) SS Mletshe 6704165759086 3) P.O. Box 12, Ngqamakwe, 4990 Ngqamakwe Taxi Association
- 4) New OL 5) 1 x 15 (Seating)
- 6) Gazette Number: Taxis031115 (03 Nov 2015)
- 7.1.) Proposed List of Routes
- 7.1.1.) Minibus taxi-type service ANNEXURE NQTA
- 1) AOECALB112772 2) Mbuleli Churchill Fedeni 64031360970863) PO Box 11, NQAMAKWE, 4990 Ngqamakwe Taxi Association
- 4) LECALB71725 Additional Authority 5) 1 x 21 (Seating)

6) Gazette Number: Taxis031115 (03 Nov 2015)

7.1.) Proposed List of Routes

7.1.1.) Minibus taxi-type service - ANNEXURE NQTA

7.2.) Current List of Routes

7.2.1.) Minibus taxi-type service

Nqamakwe (Origin), Tsomo (Destination) - ecbrcad285(3100FQ3100L210045134)From Nqamakwe Rank, along R409 to Tsomo and return.

7.2.1.1.

Nqamakwe (Origin), Johannesburg Taxi Rank (Destination) - ecbrcad292(3100FQ1000Z310045173)From Nqamakwe Rank, along R409 via Tsomo to R61, along R61, join N6 via Aliwal North to Bloemfontein, join R30 to Klerksdorp, join N12 to Potchefstroom, turn right to Carletonville, then right to authorized Johannesburg Rank and return. 7.2.1.2.

Nqamakwe (Origin), East London Taxi Rank (Destination) - ecbrcad287(3100FQ30012M10045136)From Nqamakwe Rank, along R409, along N2, join Northeast Expressway to authorized East London Rank and return.

Nqamakwe (Origin), Idutywa (Destination) - ecbrcad284(3100FQ31008B10045133)From Nqamakwe Rank, along R409, join N2 to Idutywa Rank and return.

7214

Nqamakwe (Origin), Butterworth (Destination) - ecbrcad283(3100FQ31002F00045131)From Nqamakwe Rank, along R409, join N2 to Butterworth and return.

Nqamakwe (Origin), Nqamakwe (Destination) - ecbrcad282(3100FQ3100FQ00045130)From Nqamakwe Rank to Locations within 15 km, including Hlobo, Nyidlana and Kotane and return. 7.2.1.6.

Nqamakwe (Origin), Stutterheim (Destination) - ecbrcad286(3100FQ3100KA10045135)From Nqamakwe Rank, along R409 to Tsomo, join unmarked road via Bolo Reserve to Stutterheim Rank and return.

Nqamakwe (Origin), Johannesburg Taxi Rank (Destination) - ecbrcad291(3100FQ1000Z310045172)From Nqamakwe Rank, along R409 via Tsomo to R61, along R61, join N6 via Aliwal North, join N1 bypassing Bloemfontein via Kroonstad to authorized Johannesburg Rank and return. 7.2.1.8.

Nqamakwe (Origin), Port Elizabeth (Destination) - ecbrcad289(3100FQ3100NP10045170)From Nqamakwe Rank, along R409, join N2 to Komga, along R63 to King Williams Town, join N2 to authorized Port Elizabeth Rank and return.

Nqamakwe (Origin), Port Elizabeth (Destination) - ecbrcad288(3100FQ3100NP10045169)From Nqamakwe Rank, along R409, join N2 to East London, join R72 via Port Alfred, join N2 to authorized Port Elizabeth Rank and return.

ANNEXURE NQTA

- Nqamakwe (Origin), Nqamakwe (Destination) ecbrcad282(3100FQ3100FQ00045130)From Nqamakwe Rank to Locations within 15 km, including Hlobo, Nyidlana and Kotane and return.
- Nqamakwe (Origin), Butterworth (Destination) ecbrcad283(3100FQ31002F00045131)From Nqamakwe Rank, along R409, join N2 to Butterworth and return.
- Nqamakwe (Origin), Idutywa (Destination) ecbrcad284(3100FQ31008B10045133)From Nqamakwe Rank, along R409, join N2 to Idutywa Rank and return.
- Nqamakwe (Origin), Tsomo (Destination) ecbrcad285(3100FQ3100L210045134)From Nqamakwe Rank, along R409 to Tsomo and return.
- Nqamakwe (Origin), Stutterheim (Destination) ecbrcad286(3100FQ3100KA10045135)From Nqamakwe Rank, along R409 to Tsomo, join unmarked road via Bolo Reserve to Stutterheim Rank and return.
- Nqamakwe (Origin), East London Taxi Rank (Destination) ecbrcad287(3100FQ30012M10045136)From Nqamakwe Rank, along R409, along N2, join Northeast Expressway to authorized East London Rank and return.
- 7. Nqamakwe (Origin), Port Elizabeth (Destination) ecbrcad288(3100FQ3100NP10045169)From Nqamakwe Rank, along R409, join N2 to East London, join R72 via Port Alfred, join N2 to authorized Port Elizabeth Rank and return.
- 8. Nqamakwe (Origin), Port Elizabeth (Destination) ecbrcad289(3100FQ3100NP10045170)From Nqamakwe Rank, along R409, join N2 to Komga, along R63 to King Williams Town, join N2 to authorized Port Elizabeth Rank and return.
- Nqamakwe (Origin), Cape Town Taxi Rank(Cape Town) (Destination) ecbrcad290(3100FQ4000WB10045171)From Nqamakwe Rank, along R409, join N2 to Komga, join R63 via King Williams Town, join R63 via Somerset East, join R75 to N9, along N9 to Aberdeen, along R61 to Beaufort West, along N1 via Paarl to authorized Cape Town Rank and return.
- Nqamakwe (Origin), Johannesburg Taxi Rank (Destination) ecbrcad291(3100FQ1000Z310045172)From Nqamakwe Rank, along R409 via Tsomo to R61, along R61, join N6 via Aliwal North, join N1 bypassing Bloemfontein via Kroonstad to authorized Johannesburg Rank and return.
- 11. Nqamakwe (Origin), Johannesburg Taxi Rank (Destination) ecbrcad292(3100FQ1000Z310045173)From Nqamakwe Rank, along R409 via Tsomo to R61, along R61, join N6 via Aliwal North to Bloemfontein, join R30 to Klerksdorp, join N12 to Potchefstroom, turn right to Carletonville, then right to authorized Johannesburg Rank and return.
- 12. Nqamakwe (Origin), Johannesburg Taxi Rank (Destination) ecbrcad2870(3100FQ1000Z310216143)From Ngqamakwe taxi rank proceed straight to N6 to Tsomo,Cofimvaba,Queenstown,Jamestown, drop and pickup proceed to Aliwal North

drop and pickup proceed to M2 Rouxville drop and pickup, Smithfield drop and pickup, Riedersburg, drop and pickup, Bloemfontein station, drop and pickup, Wynburg, M2 East, turn left into Rissik street and turn left in N1 into Ventersburg, Kroonstad proceed straight and join De Villiers street into Johannesburg Park city taxi rank and return on the same route. Or from Ngqamakwe taxi rank turn left to Ndabakazi to join N2 to Butterworth, proceed to Idutywa, Umtata, Tsolo, Qumbu, Mt.Frere, Mt.Ayliff, Kokstad, Mzimkhulu, Xopo, proceed straight and turn left into R52 in Richmond, turn left into Duncan street proceed straight into Mooi river Escort, Harrismith, Warden, Villers, Heidelburg, or Along R393 towards Elliot via Barkly East, join R58 and turn off along R392 towards Sterkspruit, join R726 towards Zastron or along N1 join N5 via Winburg, Senekal, Bethlehem to Johannesburg taxi rank and return on the same route

- 1) AOECALB113019 2) Mziwabantu KOTA 8304155624081 3) P.O.Box 47, SEYMOUR, 5750 Fort Beaufort Uncedo Service Taxi Association
- 4) New OL 5) 1 x 15 (Seating)
- 6) Gazette Number: Taxis031115 (03 Nov 2015)
- 7.1.) Proposed List of Routes
- 7.1.1.) Minibus taxi-type service ANNEXURE FBUTA
- 1) AOECALB113023 2) M Oyies 5702215642089 3) 2038 Matyhila Str, New Tinis Location, Fort Beaufort, 5720

Fort Beaufort Uncedo Service Taxi Association

- 4) New OL 5) 1 x 14 (Seating)
- 6) Gazette Number: Taxis031115 (03 Nov 2015)
- 7.1.) Proposed List of Routes
- 7.1.1.) Minibus taxi-type service ANNEXURE FBUTA
- 1) AOECALB113318 2) ZV Klaas 6001045884089 3) 1062 Yoyo Street, Tinis Location, Fort Beaufort, 5720

Fort Beaufort Uncedo Service Taxi Association

- 4) New OL 5) 1 x 21 (Seating)
- 6) Gazette Number: Taxis031115 (03 Nov 2015)
- 7.1.) Proposed List of Routes
- 7.1.1.) Minibus taxi-type service ANNEXURE FBUTA
- 1) AOECALB113321 2) JOSEPH NKOSINKULU MATIKINCA 5509125693080 3) P.O. Box 767, FORT BEAUFORT, 5720 Fort Beaufort Uncedo Service Taxi Association
- 4) New OL 5) 1 x 13 (Seating)
- 6) Gazette Number: Taxis031115 (03 Nov 2015)
- 7.1.) Proposed List of Routes
- 7.1.1.) Minibus taxi-type service ANNEXURE FBUTA

ANNEXURE FBUTA

- 1. Fort Beaufort (Origin), Humansdorp (Destination) ecbrcad145(31005Q31008810044920)From authorized Fort Beaufort Rank, along R67, join N2 to authorized Humansdorp Rank and return.
- Fort Beaufort (Origin), Cape Town Taxi Rank(Cape Town) (Destination) ecbrcad146(31005Q4000WB10044921)From authorized Fort Beaufort Rank, along R67, join N2 via Port Elizabeth and Somerset West to authorized Cape Town Rank and return.
- 3. Fort Beaufort (Origin), Cape Town Taxi Rank(Cape Town) (Destination) ecbrcad147(31005Q4000WB10044922)From authorized Fort Beaufort Rank, along R63 via Somerset East, right into the R75 to Graaff Reinet, along N9 to Aberdeen, along R61 to Beaufort West, along N1 via Paarl to authorized Cape Town Rank and return.
- 4. Fort Beaufort (Origin), Johannesburg Taxi Rank (Destination) ecbrcad148(31005Q1000Z310044923)From authorized Fort Beaufort Rank, along R67 via Whittlesea, join R61 to Queenstown, along N6 via Aliwal North, join N1 bypassing Bloemfontein via Kroonstad and Vanderbijlpark to authorized Johannesburg Rank and return.
- Fort Beaufort (Origin), Johannesburg Taxi Rank (Destination) ecbrcad149(31005Q1000Z310044924)From authorized Fort Beaufort Rank, along R63, along N10 via Cradock, along N9, along N1 via Edenburg to authorized Johannesburg Rank and return.
- Fort Beaufort (Origin), Kokstad (Destination) ecbrcad150(31005Q21009Z10044925)From authorized Fort Beaufort Rank, along R63, join N2 to King Williams Town, along R63 via Kei Road to Komga, along N2 via Mount Frere, join R56 to authorized Kokstad Rank and return.
- Fort Beaufort (Origin), Durban Taxi Rank (Destination) ecbrcad151(31005Q20018410044926)From authorized Fort Beaufort Rank, along R63, join N2 to King Williams Town, along R63 via Kei Road to Komga, along N2 to authorized Durban Rank and return.
- Fort Beaufort (Origin), Nkonkobe Rural (Destination) ecbrcad134a(31005Q3100Fl00162783)From authorized Fort Beaufort Rank to Cape College, Thubalethu, Healdtown Villages, Tinis, Zwide, Dorrington and Newtown and return.
- Fort Beaufort (Origin), Alice (Destination) ecbrcad135(31005Q31000B00044907) From authorized Fort Beaufort Rank, along R63 to Alice Rank and return.
- 10. Fort Beaufort (Origin), Adelaide (Destination) ecbrcad136(31005Q31000310044908)From authorized Fort Beaufort Rank, along R63 to Adelaide Rank and return.
- Fort Beaufort (Origin), Seymore (Destination) ecbrcad137(31005Q3100JE00044909)From authorized Fort Beaufort Rank, along R67 to Seymour Rank and return.

- 12. Fort Beaufort (Origin), King Williams Town (Destination) ecbrcad138(31005Q31009P10044910)From authorized Fort Beaufort Rank, along R63, join N2 to authorized King Williams Town Rank and return.
- 13. Fort Beaufort (Origin), Whittlesea/Sada (Destination) ecbrcad139(31005Q3100MO10044911)From authorized Fort Beaufort Rank, along R67 to authorized Whittlesea Rank and return.
- 14. Fort Beaufort (Origin), Queenstown (Destination) ecbrcad140(31005Q3100HT10044913)From authorized Fort Beaufort Rank, along R67 via Whittlesea, join R61 to authorized Queenstown Rank and return.
- 15. Fort Beaufort (Origin), Cradock (Destination) ecbrcad141(31005Q31003H10044914)From authorized Fort Beaufort Rank, along R63, join N10 to authorized Cradock Rank and return.
- 16. Fort Beaufort (Origin), Somerset East (Destination) ecbrcad142(31005Q3100JI10044916)From authorized Fort Beaufort Rank, along R63, join N10 to Cookhouse, along R63 to authorized Somerset East Rank and return.
- 17. Fort Beaufort (Origin), Grahamstown (Destination) ecbrcad143(31005Q31006E10044917)From authorized Fort Beaufort Rank, along R67, join N2 to authorized Grahamstown Rank and return.
- 18. Fort Beaufort (Origin), Port Elizabeth (Destination) ecbrcad144(31005Q3100NP10044918)From authorized Fort Beaufort Rank, along R67, join N2 to authorized Port Elizabeth Rank and return.
- 1) AOECALB112680 2) S MPAYIPHELI 6306275810088 3) P.O. BOX 182, IDUTYWA, 5000 Idutywa Taxi Association
- 4) New OL 5) 1 x 21 (Seating)
- 6) Gazette Number: Taxis031115 (03 Nov 2015)
- 7.1.) Proposed List of Routes
- 7.1.1.) Minibus taxi-type service ANNEXURE IDTA
- 1) AOECALB113022 2) Siyamcela Potelwa 7003286054082 3) P.O. Box 2029, DUTYWA, 5000 Idutywa Taxi Association
- 4) New OL 5) 1 x 15 (Seating)
- 6) Gazette Number: Taxis031115 (03 Nov 2015)
- 7.1.) Proposed List of Routes
- 7.1.1.) Minibus taxi-type service ANNEXURE IDTA
- 1) AOECALB113025 2) VUSUMZI MKHOSANA 86052257620853) P.O. BOX 2029, IDUTYWA, 5000 Idutywa Taxi Association
- 4) New OL 5) 1 x 15 (Seating)
- 6) Gazette Number: Taxis031115 (03 Nov 2015)
- 7.1.) Proposed List of Routes
- 7.1.1.) Minibus taxi-type service ANNEXURE IDTA
- 1) AOECALB113585 2) BONGANI GLADSTONE JWAMBI 7506135269081 3) P.O. BOX 70801, IDUTYWA, 5000 Idutywa Taxi Association
- 4) New OL 5) 1 x 21 (Seating)
- 6) Gazette Number: Taxis081115 (08 Nov 2015)
- 7.1.) Proposed List of Routes
- 7.1.1.) Minibus taxi-type service ANNEXURE IDTA
- 1) AOECALB113717 2) X. Molosi 8804285913080 3) P.O. Box 2021, Idutywa, Idutywa, 5000 Idutywa Taxi Association
- 4) New OL 5) 1 x 21 (Seating) 6) Gazette Number: Taxis081115 (08 Nov 2015)
- 7.1.) Proposed List of Routes
- 7.1.1.) Minibus taxi-type service ANNEXURE IDTA
- 1) AOECALB113867 2) BAQEKILE NGXUBAZA 58122552750863) P.O. BOX 304, IDUTYWA, 5000 Idutywa Taxi Association
- 4) New OL 5) 1 x 13 (Seating)
- 6) Gazette Number: Taxis081115 (08 Nov 2015)
- 7.1.) Proposed List of Routes
- 7.1.1.) Minibus taxi-type service ANNEXURE IDTA

ANNEXURE IDTA

- Idutywa (Origin), Cape Town Taxi Rank(Cape Town) (Destination) ecbrcad163(31008B4000WB10044979)From authorized ldutywa Rank, along N2 to East London, join R72 via Port Alfred, join N2 via Port Elizabeth, Plettenberg Bay, Knysna, by-pass George, Mossel Bay, and Somerset West to Cape Town Taxi Rank and return.
- Idutywa (Origin), Cape Town Taxi Rank(Cape Town) (Destination) ecbrcad164(31008B4000WB10044981)From Idutywa Taxi Rank, join N2 towards Butterworth, turn right at Ndabakazi at the junction towards Ngqamakwe, pass Tsomo, join R61 towards Queenstown, along R61 towards Tarkastad, Cradock, Graaf-Reinet, Aberdeen, join N1 at Beaufort West, pass through Laingsburg, Worcester, Paarl to Cape Town Taxi Rank and return the same route.
- Idutywa (Origin), Cape Town Taxi Rank(Cape Town) (Destination) ECBRCAD01667(31008B4000WB10192694)From Dutywa Taxi Rank join N2 via Butterworth, East London, join R72 via Port Alfred, Alexandria, join N2 via Port Elizabeth, Humansdorp, Plettenberg Bay, Knysna, George, Mossel Bay, Albertinia, Riversdale, Heidelberg, Swellendam, Riviersonderend, Caledon, Botrivier, Grabouw, Strand, Somerset West, Khayelitsha, or via Hermanus along R320 or along N2 join R60 via Ashton, Robertson, Worceter, or along R43 via Villisdorp, or along N2 join R63 via Komga, King William's Town, Alice, Fort Beautfort, Adelaide, Bedford, Cookhouse, Somerset East, Pearston, Graaff-Reinet, join N9 towards Aberdeen, join R61 towards Beaufort West, join N1 via Lainsburg, Touws Rivier, Worcester, Paarl, Bellville, or along N2 via Peddie, Grahamstown or at Ndabakazi Junction join R409 via Nggamakhwe, Tsomo, join R61 via

- Queenstown, Tarkastad, Cradock, join N10, take R61 and join N9 towards Graaff-Reinet to Cape Town Taxi Rank and return either way on the same routes.
- 4. Idutywa (Origin), Durban Taxi Rank (Destination) ECBRCAD01668(31008B20018410192695)From Dutywa Taxi Rank join N2 via Mthatha, Tsolo, Qumbu, Mount Frere, Mount Ayliff, Kokstad, Harding, Port Shepstone, or along R61 via Port St. Johns, Lusikisiki, Flagstaff, Bizana, Port Edward, or along R56 via Umzimkhulu, Ixopo, Richmond, Pietermaritzburg, join N3 to Durban and return either way on the same routes
- Idutywa (Origin), Elliotdale (Destination) ECBRCAD01669(31008B31005500192697)From Dutywa Taxi Rank join N2 via Viedgesville, Mqanduli, or along N2 turn right at Bityi Junction to Elliotdale Taxi Rank and return either way on the same route.
- 6. Idutywa (Origin), JOHANNESBURG PARK CITY MAIN TAXI RANK (Destination) ECBRCAD01700(31008B1001010192698)From Dutywa Taxi Rank join R408 towards Ngcobo, join R61 via Cofimvaba, Queenstown, join N6 via Jamestown, Aliwal North, Rouxville, Smithvield, Reddersburg, Bloemfontein, join N1 via Kroonstad, or join R721 via Parys, join R500 via Fochville, Carletonville, join N12 or jon R30 via Braandfort, Theunissen, Virginia, Welkom, Odendaaalsrus, Bothaville, Orkney, Klerksdorp, Ventersdorp, Derby, Rustenburg, join R510 towards Northam, join N12 or via Klerksdorp, join N12 via Pochefstroom, or via Rouxville along R26 via Zastron, Wepener, Hobhouse, join N8 towards Ladybrand via Bethlehem, join R714 towards Warden along N3 join R103 towards Vrede join R546 via Standerton, Seccunda, join N17 or along N2 via Mthatha, Mount Frere, Kokstad, join R617 via Franklin, Underberg, Bulwer, join N3 via Howick, Mooi River, Escourt, Van Reenen, Harrismith, Warden, Villiers, or join R393 towards Elliot via Barkly East along R58 turn off R392 towards Sterkspruit, join R726 towards Zastron or along N1 join N5 via Winburg, Senekal, Bethlehem to Johannesburg Taxi Rank and return either way on the same routes.
- Idutywa AA (Idutywa) (Origin), Idutywa (Destination) ECBRCAD01701(3203Y131008B00192700)From Doti, Colosa, Govan Mbeki, Timane, Xhomo, Mazwayi, Candu, Mtentu, Chizele, Collywobles or via Goodhope, Sofute, Ngcingwana, Malingatshoni, Taleni, Bobeni, or via Ggxakaxa, Wakeni, Emgcwe, Qhorha, or via Mputi, Zingcuka, Mapipa, Xeni, Sinqumeni, Hlobo, Mbewuleni, Ziwundwana, Kukhethi, Sikhobeni, Kumlindini, Mqonci, Ngonyama, Tshazibana, Gwadana, Dadamba, Clarkebury to Dutywa and return.
- 8. Idutywa (Origin), Idutywa (Destination) ecbrcad153(31008B31008B00044928)From authorized Idutywa Rank to any point within Idutywa and return.
- Idutywa (Origin), Willowvale AA (Willowvale) (Destination) ecbrcad155(31008B3203XT00044930)From authorized Idutywa Rank, along unmarked road to Willowvale Rank and return.
- Idutywa (Origin), East London Taxi Rank (Destination) ecbrcad158(31008B30012M10044933)From authorized Idutywa Rank, along N2, join Northeast Expressway to authorized East London Rank and return.
- 11. Idutywa (Origin), Siwalala Taxi Rank (Destination) ecbrcad159(31008B30014I10044934)From authorized Idutywa Rank, along N2 to authorized Umtata Rank and return.
- 12. Idutywa (Origin), Butterworth (Destination) ecbrcad156(31008B31002F10044931)From authorized Idutywa Rank, along N2 to Butterworth Rank and return.
- 13. Idutywa (Origin), Engcobo (Destination) ecbrcad160(31008B31005D10044935)From Idutywa Rank, along N2, right along R409 via Ngqamakwe to R61, along R61 to Engcobo Rank and return.
- Idutywa (Origin), Johannesburg Taxi Rank (Destination) ecbrcad165(31008B1000Z310044982)From authorized Idutywa Rank, turn-off via Nqamakwe and Tsomo to R61, along R61, join N6 via Queenstown, join N1 bypassing Bloemfontein via Kroonstad to authorized Johannesburg Rank and return
- 15. Idutywa (Origin), Durban Taxi Rank (Destination) ecbrcad166(31008B20018410044984)From authorized Idutywa Rank, along N2 to authorized Durban Rank and return.
- 16. Idutywa (Origin), Mbhashe Rural (Destination) ecbrcad154a(31008B3100DA00162690)From authorized Idutywa Rank to Locations within 15 km, as well as to Xhora(Elliotdale),Coughlan, Weza, Gwadana, Cizele and Mputi and return.
- 1) AOECALB113184 2) NOSANDISO TINI 65011110172088 3) P.O. BOX 112, KENTANE, 4980 KENTANE TAXI ASSOCIATION
- 4) LECOLBEC5256 Transfer of OL 5) 1 x 13 (Seating)
- 6) Gazette Number: Taxis031115 (03 Nov 2015)
- 7.1.) Proposed List of Routes
- 7.1.1.) Minibus taxi-type service

Kentani (Origin), King Williams Town (Destination) - ecbrcad189(31009G31009P10045017)From authorized Kentani Rank, along gravel road to Butterworth, along N2 to Komga, along R63 via Kei Road to authorized King Williams Town Rank and return.

7.1.1.1.

Kentani (Origin), East London Taxi Rank (Destination) - ecbrcad190(31009G30012M10045018)From authorized Kentani Rank, along gravel road to Butterworth, along N2, join Northeast Expressway to authorized East London Rank and return. 7.1.1.2.

Kentani (Origin), Port Elizabeth (Destination) - ecbrcad191(31009G3100NP10045019)From authorized Kentani Rank, along gravel road to Butterworth, along N2 to Komga, join R63 via King Williams Town, along N2 via Grahamstown to authorized Port Elizabeth Rank and return.

7.1.1.3.

Kentani (Origin), Cape Town Taxi Rank(Cape Town) (Destination) - ecbrcad192(31009G4000WB10045020)From authorized Kentani Rank, along gravel road to Butterworth, along N2 to Komga, join R63 via King Williams Town and 7.1.1.4.

Pearston, join R75, join N9 to Aberdeen, along R61 to Beaufort West, along N1 via Paarl to authorized Cape Town Rank

and return

Kentani (Origin), Bloemfontein (Destination) - ecbrcad193(31009G71001G10045021)From authorized Kentani Rank along gravel road to Butterworth, along N2, join R409 via via Nqamakwe, along R61, join N6 to authorized Bloemfontein Rank and return.

7115

Kentani (Origin), Johannesburg Taxi Rank (Destination) - ecbrcad194(31009G1000Z310045022)From authorized Kentani Rank, along gravel road to Butterworth, along N2, join R409 via Nqamakwe, along R61, join N6 via Queenstown, join N1 bypassing Bloemfontein via Kroonstad to authorized Johannesburg Rank and return. 7116

Kentani (Origin), Rustenburg (Destination) - ecbrcad195(31009G6100IN10045023)From authorized Kentani Rank, along gravel road to Butterworth, along N2, join R409 via Nqamakwe, along R61, join N6 to Bloemfontein, join R30 via Klerksdorp and Ventersburg to authorized Rustenburg Rank and return.

Kentani (Origin), Kokstad Taxi Rank (Destination) - ecbrcad196(31009G20018910045025)From authorized Kentani Rank, along gravel road to Butterworth, along N2 via Mount Frere, join R56 to authorized Kokstad Rank and return.

Kentani (Origin), Durban Taxi Rank (Destination) - ecbrcad197(31009G20018410045026)From authorized Kentani Rank, along gravel road to Butterworth, along N2 to authorized Durban Rank and return.

Kentani (Origin), Kentani (Destination) - ecbrcad181(31009G31009G00045008)From Kentani Rank, along unmarked gravel roads to Wavecrest, Nguzela, Nombanjana, Nurana, Qolora, Cebe, Tafalofefe, Qombolo and Fama and return. 7.1.1.1

Kentani (Origin), Butterworth (Destination) - ecbrcad182(31009G31002F00045009)From Kentani Rank, along unmarked gravel road to authorized Butterworth Rank and return.

7.1.1.1

Kentani (Origin), Idutywa (Destination) - ecbrcad183(31009G31008B10045010)From authorized Kentani Rank, along gravel road to Butterworth, along N2 to Idutywa Rank and return. 7.1.1.1

Kentani (Origin), Siwalala Taxi Rank (Destination) - ecbrcad184(31009G30014I10045011)From authorized Kentani Rank, along gravel road to Butterworth, along N2 to authorized Umtata Rank and return.

Kentani (Origin), Ngamakwe (Destination) - ecbrcad185(31009G3100FQ00045012)From authorized Kentani Rank, along gravel road to Butterworth, along N2, join R409 to Nqamakwe Rank and return. 7.1.1.1

Kentani (Origin), Tsomo (Destination) - ecbrcad186(31009G3100L210045013)From authorized Kentani Rank, along gravel road to Butterworth, along N2, join R409 via Nqamakwe to Tsomo and return.

Kentani (Origin), Engcobo (Destination) - ecbrcad187(31009G31005D10045014)From authorized Kentani Rank, along unmarked road to Butterworth, along N2, join R409 via Ngamakwe, join R61 to Engcobo Rank and return.

Kentani (Origin), Queenstown (Destination) - ecbrcad188(31009G3100HT10045016)From authorized Kentani Rank, along gravel road to Butterworth, along N2, join R409 via Nqamakwe, join R61, join N6 to authorized Queenstown Rank

- 1) AOECALB113232 2) NONZUKISO BENI 6809161202088 3) P.O. Box 575, DUTYWA, 5000 IDUTYWA Uncedo Service Taxi Association
- 4) LECALB59268 Additional Authority 5) 1 x 14 (Seating)
- 6) Gazette Number: Taxis031115 (03 Nov 2015) 7.1.) Proposed List of Routes
- 7.1.1.) Minibus taxi-type service ANNEXURE IDUTA
- 7.2.) Current List of Routes
- 7.2.1.) Minibus taxi-type service

Idutywa (Origin), Johannesburg Taxi Rank (Destination) - ecbrcad0156(31008B1000Z310186185)From Dutywa Taxi Rank along R408 towards Ngcobo and join R61 via Cofimvaba, Queenstown, join N6 via Jamestown, Aliwal North Rouxbille, Smithfield, Reddersburg, Bloemfontein, join N1 via Kroonstad or join R721 via Parys, join R500 via Fochville, Carletonville, join N12 or join R30 via Brandfort, Theunissen, Virginia, Welkom, Odendaalsrus, Bothaville, Orkney, Klerksdorp, Ventersdorp, Derby, Rustenburg, join R510 via Northam, join N12 via Klerksdorp, Potchefstroom or via Rouxville along R26 via Zastron, Wepenaar, Hobhouse, join N8 towards Ladybrand, via Bethlehem, join R714 towards Warden, along N3 join R103 towards Vrede join R546 via Standerton, Secuunda, join N17 or along N2 via Mthatha, Mount Frere, Kokstad, join R617, via Franklin, Underberg, Bulwer, join N3 via Howick, Mooi River, Escourt, Van Reenen, Harrismith, Warden, Villiers or along R393 towards Elliot via Barkly East, join R58 and turn off along R392 towards Sterkspruit, join R726 towards Zastron or along N1, join N5 via Winburg, Senekal, Bethlehem to Jonannesburg Taxi Rank and return either way on the same routes.

7.2.1.1.

Idutywa (Origin), Durban Taxi Rank (Destination) - ecbrcad0155(31008B20018410186184)From Dutywa Taxi Rank along N2 via Mthatha, Tsolo, Qumbu, Mount Frere, Mount Ayliff, Kokstad, Harding, Port Shepstone or along R61 via Port st. Johns, Lusikisiki, Flagstaff, Bizana, Port Edward or along R56 via Umzimkhulu, Ixopo, Richmond, Pietermaritzburg, join N3 to Durban and return either way on the same routes.

7212

Idutywa (Origin), Durban Taxi Rank (Destination) - ecbrcad166(31008B20018410044984)From authorized Idutywa Rank, along N2 to authorized Durban Rank and return. 7.2.1.3.

Idutywa (Origin), Port Elizabeth (Destination) - ecbrcad162(31008B3100NP10044978)From authorized Idutywa Rank, along N2 to Komga, join R63 via King Williams Town, along N2 to authorized Port Elizabeth Rank and return.

Idutywa (Origin), Port Elizabeth (Destination) - ecbrcad161(31008B3100NP10044977)From authorized Idutywa Rank, along N2 to East London, join R72 via Port Alfred, join N2 to authorized Port Elizabeth Rank and return.

Idutywa (Origin), Johannesburg Taxi Rank (Destination) - ecbrcad165(31008B1000Z310044982)From authorized Idutywa

Rank, turn-off via Ngamakwe and Tsomo to R61, along R61, join N6 via Queenstown, join N1 bypassing Bloemfontein via Kroonstad to authorized Johannesburg Rank and return. 7.2.1.6.

Idutywa AA (Idutywa) (Origin), Idutywa (Destination) - ecbrcad0153(3203Y131008B00186182)From Doti,Colosa, Govan Mbeki, Timane, Xhomo, Mazwayi, Candu, Mtentu, Chizele, Collywobles or towards Good Hope, Sofute, Ngcingwana, Malingatshoni, Taleni, Bobeni, or towards Ngxakaxa, Wakeni, emgcwe, Sinqumeni, Hlobo, Mbewuleni, Ziwundwana, Kukhethi, Sikhobeni, Kulindini, Mqonci, Ngonyama, Tshazibana, Khothana, Gwadand, Dadamba, Clarkebury, or towards Bende, Fort Malan, Dakland, Lubomvini to Dutywa Taxi Rank and return either way on the same routes 7217

Idutywa (Origin), East London Taxi Rank (Destination) - ecbrcad158(31008B30012M10044933)From authorized Idutywa Rank, along N2, join Northeast Expressway to authorized East London Rank and return. 7218

Idutywa (Origin), King Williams Town (Destination) - ecbrcad157(31008B31009P10044932)From authorized Idutywa Rank, along N2 to Komga, along R63 via Kei Road to authorized King Williams Town Rank and return.

Idutywa (Origin), Butterworth (Destination) - ecbrcad156(31008B31002F10044931)From authorized Idutywa Rank, along N2 to Butterworth Rank and return.

Idutywa (Origin), Willowvale AA (Willowvale) (Destination) - ecbrcad155(31008B3203XT00044930)From authorized Idutywa Rank, along unmarked road to Willowvale Rank and return.

Idutywa (Origin), Idutywa (Destination) - ecbrcad153(31008B31008B00044928)From authorized Idutywa Rank to any point within Idutywa and return.

7.2.1.1

Idutywa (Origin), Mbhashe Rural (Destination) - ecbrcad154a(31008B3100DA00162690)From authorized Idutywa Rank to Locations within 15 km, as well as to Xhora(Elliotdale), Coughlan, Weza, Gwadana, Cizele and Mputi and return.

Idutywa (Origin), Engcobo (Destination) - ecbrcad160(31008B31005D10044935)From Idutywa Rank, along N2, right along R409 via Ngqamakwe to R61, along R61 to Engcobo Rank and return. 7211

Idutywa (Origin), Siwalala Taxi Rank (Destination) - ecbrcad159(31008B30014I10044934)From authorized Idutywa Rank, along N2 to authorized Umtata Rank and return.

- 1) AOECALB113376 2) MBUZELI JACK NKQWILISO 5902035300088 3) P.O. Box 163, DUTYWA, 5000
- IDUTYWA Uncedo Service Taxi Association
- 4) New OL 5) 1 x 13 (Seating)
- 6) Gazette Number: Taxis081115 (08 Nov 2015)
- 7.1.) Proposed List of Routes
- 7.1.1.) Minibus taxi-type service ANNEXURE IDUTA
- 1) AOECALB113380 2) L. MATSHAYA 8508165911086 3) P.O. Box 330, WILLOWVALE, 5040 IDUTYWA Uncedo Service Taxi Association
- 4) New OL 5) 1 x 9 (Seating)
- 6) Gazette Number: Taxis081115 (08 Nov 2015)
- 7.1.) Proposed List of Routes
- 7.1.1.) Minibus taxi-type service ANNEXURE IDUTA

ANNEXURE IDUTA

- Idutywa (Origin), Port Elizabeth (Destination) ecbrcad161(31008B3100NP10044977)From authorized Idutywa Rank, along N2 to East London, join R72 via Port Alfred, join N2 to authorized Port Elizabeth Rank and return.
- Idutywa (Origin), Port Elizabeth (Destination) ecbrcad162(31008B3100NP10044978)From authorized Idutywa Rank, along N2 to Komga, join R63 via King Williams Town, along N2 to authorized Port Elizabeth Rank and return.
- Idutywa (Origin), Cape Town Taxi Rank(Cape Town) (Destination) ecbrcad163(31008B4000WB10044979)From authorized Idutywa Rank, along N2 to East London, join R72 via Port Alfred, join N2 via Port Elizabeth, Plettenberg Bay, Knysna, by-pass George, Mossel Bay, and Somerset West to Cape Town Taxi Rank and return.
- Idutywa (Origin), Idutywa AA (Idutywa) (Destination) ecbrcad0173(31008B3203Y100209225) From Idutywa taxi rank to Doti, Colosa, Govan Mbeki, drop and pickup, Timane, Xhomo, Mazwai, Candy, Mthentu drop and pickup, chizele, Collywobbles or towards Goodhope, Sofute, Ngcingwana drop and pickup, Malingatshoni, Taleni, Bobenior towards Ngxakaxa, Wakeni Emgcwe, Sinqumeni, Hlobo, Mbewuleni Ziwundwane drop and pickup, Khethu, Sikhobeni, Lindini, Mqonci drop and pickup, Ngonyama, Tshazibana, Khothana, Gwadana drop and pickup Dodamba, Clarkbury or towards Bende, Fort Malan, Auckland, Lubomvini drop and pickup and return on the same route
- Idutywa (Origin), Klerksdorp (Destination) ecbrcad0169(31008B61009S10209218)From Idutywa taxi rank along R408to Engcobo and joinR393 to Elliot take R58 to Barkly East, proceed to Aliwal North join N6 to Rouxville, Smithfield, Reddersburg to Bloemfontein drop and pickup, join N1 and take R30 to Brandfort, Thennissen, Virginia to Welkom proceed to Odendaalsrus along R30 to Orkney proceed to R30 to Klerksdorp pick and drop and return at the same route.
- Idutywa (Origin), Rustenburg (Destination) ecbrcad0165(31008B6100IN10209213)From Idutywa taxi rank along R408 to Engcobo join R393 at Cala junction to Elliot,take R58 to Barkly East proceed to Aliwal North, join N6 to Rouxville. Smithfield. Reddersburg. to Bloemfontein drop and pickup take N1 by-pass join R30 to Karee. Brandfort Thennissen, Virginia to Virginia to Welkom, take R70 to Reebeckstad, proceed to R30 to Odendaalsrus, Bothaville along R30 to Orkney to Klerksdorp proceed to R30 to Brakspruit, bypass N14 to Ventersdorp, Swartplaas, Derby cross R509 to Rustenburg, join R510 to Northam drop and pickup and return on the same route
- Idutywa (Origin), Johannesburg South (Destination) ecbrcad0168(31008B11008Z10209217)From Idutywa taxi rank

along R408 to Engcobo, proceed to Cala junction join R58 to Elliot, proceed to R508 tp Barkly East, Aliwal North, join N6 to Rouxville, Smithfiels, Reddrsburg to Bloemfontein join R30 tp Brandford, Thennissen, Virginia, proceed to R30 Welkom, Reenecstad and join R721 to Vredefort and join R59 to Parys and join R500 to Foschville and join N12 to Johannesburg drop and pickup and return on the same route. Or From Idutywa taxi along N2 to Butterworth join R409 to Nqamakwe, Tsomo join R61 to Cofimvaba join N6 to Queenstown proceed to N6 Jamestown, Aliwal North Rouxville, Smithfield, Redderburg to Bloemfontein and join Ventersburg, Kroonstad to Johannesburg drop and pickup and return on the same route

- 8. Idutywa (Origin), Carletonville (Destination) ecbrcad0167(31008B11002P10209215)From Idutywa taxi rank along r408 to Engcobo proceed to r393 at Cala join r56 tp Elliot. Take R58 to Barkly East proceed to Aliwal North join N6 to Rouxville, Smithfield, Reddersburg to Bloemfontein take N1 by-passing join R30 tp Karee, Brandfort Thennissen, Virginia to Kroonstad join r721 to Vredefort join R59 to Parys.take R500 tp Foschivlle to Carletonville drop and pickup and return on the same route
- 9. Idutywa (Origin), Johannesburg Taxi Rank (Destination) ecbrcad0156(31008B1000Z310186185)From Dutywa Taxi Rank along R408 towards Ngcobo and join R61 via Cofimvaba, Queenstown, join N6 via Jamestown, Aliwal North, Rouxbille, Smithfield, Reddersburg, Bloemfontein, join N1 via Kroonstad or join R721 via Parys, join R500 via Fochville, Carletonville, join N12 or join R30 via Brandfort, Theunissen, Virginia, Welkom, Odendaalsrus, Bothaville, Orkney, Klerksdorp, Ventersdorp, Derby, Rustenburg, join R510 via Northam, join N12 via Klerksdorp, Potchefstroom or via Rouxville along R26 via Zastron, Wepenaar, Hobhouse, join N8 towards Ladybrand, via Bethlehem, join R714 towards Warden, along N3 join R103 towards Vrede join R546 via Standerton, Secuunda, join N17 or along N2 via Mthatha, Mount Frere, Kokstad, join R617,via Franklin, Underberg, Bulwer, join N3 via Howick, Mooi River, Escourt, Van Reenen, Harrismith, Warden, Villiers or along R393 towards Elliot via Barkly East, join R58 and turn off along R392 towards Sterkspruit, join R726 towards Zastron or along N1, join N5 via Winburg, Senekal, Bethlehem to Johannesburg Taxi Rank and return either way on the same routes.
- 10. Idutywa (Origin), Durban Taxi Rank (Destination) ecbrcad0155(31008B20018410186184)From Dutywa Taxi Rank along N2 via Mthatha, Tsolo, Qumbu, Mount Frere, Mount Ayliff, Kokstad, Harding, Port Shepstone or along R61 via Port st. Johns, Lusikisiki, Flagstaff, Bizana, Port Edward or along R56 via Umzimkhulu, Ixopo, Richmond, Pietermaritzburg, join N3 to Durban and return either way on the same routes.
- 11. Idutywa (Origin), Willowvale (Destination) ecbrcad0157(31008B3100MS00209127)From Dutywa Taxi Rank along unmarked road to Willowvale Taxi Rank and return the same route.
- 12. Idutywa (Origin), East London (Destination) ecbrcad0159(31008B31004U10209196)From Idutywa taxi along N2 to Butterworth join North East Expres to East London drop and pick up and return on the same route.
- 13. Idutywa (Origin), Elliotdale (Destination) ecbrcad0158(31008B31005500209128)From Dutywa Taxi Rank join N2 via Viedgesville, Mqanduli or turn right at Bityi Junction to Elliotdale Taxi Rank, drop off and pick up and return either way on the same routes.
- 14. Idutywa (Origin), Durban Metro (Destination) ecbrcad0161(31008B21004R10209201)from Idutywa taxi rank along N2 to Umtata,Tsolo Qumbu,Mt.Frere,Mt.Ayliff,Kokstad Harding, Port Shepstone or along R1 tp Port St. Johns, Lusikisiki,Flagstaff,Bizana, Port Edward or along R56 to Mzimkhulu,Ixopo,Richmond,Pietermaritzburg,join N3 to Durban drop and pickup and return on the same route
- 15. Idutywa (Origin), Port Elizabeth (Destination) ecbrcad0163(31008B3100NP10209210)From Idutywa taxi rank along N2 to Butterworth, East London join N2 at Ncanara, Colchester, Cogega to Port Elizabeth drop and pick up and return on the
- 16. Idutywa (Origin), Port Elizabeth (Destination) ecbrcad0164(31008B3100NP10209211)From Idutywa taxi rank along N2 to Butterworth,join R63 to Komga, Bisho,King Williamstown, join N2 to Peddie, Grahamstown,Colchester,Coega to Port Elizabeth drop and pickup and return on the same route
- 17. Idutywa (Origin), King Williams Town (Destination) ecbrcad0162(31008B31009P10209209)From Idutywa taxi rank along N2 to Butterworth turn off R63 to Komga, King Williamstown drop and pickup and return on the same route
- 18. Idutywa (Origin), Elliotdale (Destination) ecbrcad0160(31008B31005500209197)From Idutywa taxi rand along N2 to by passing to Elliotdale drop and pickup and return on the same route
- 19. Idutywa (Origin), Mbhashe Rural (Destination) ecbrcad154a(31008B3100DA00162690)From authorized Idutywa Rank to Locations within 15 km, as well as to Xhora(Elliotdale),Coughlan, Weza, Gwadana, Cizele and Mputi and return.
- 20. Idutywa (Origin), Cape Town Taxi Rank(Cape Town) (Destination) ecbrcad164(31008B4000WB10044981)From Idutywa Taxi Rank, join N2 towards Butterworth, turn right at Ndabakazi at the junction towards Ngqamakwe, pass Tsomo, join R61 towards Queenstown, along R61 towards Tarkastad, Cradock, Graaf-Reinet, Aberdeen,join N1 at Beaufort West, pass through Laingsburg, Worcester, Paarl to Cape Town Taxi Rank and return the same route.
- 21. Idutywa (Origin), Johannesburg Taxi Rank (Destination) ecbrcad165(31008B1000Z310044982)From authorized Idutywa Rank, turn-off via Nqamakwe and Tsomo to R61, along R61, join N6 via Queenstown, join N1 bypassing Bloemfontein via Kroonstad to authorized Johannesburg Rank and return.
- 22. Idutywa AA (Idutywa) (Origin), Idutywa (Destination) ecbrcad0153(3203Y131008B00186182)From Doti,Colosa, Govan Mbeki, Timane, Xhomo, Mazwayi, Candu, Mtentu, Chizele, Collywobles or towards Good Hope, Sofute, Ngcingwana, Malingatshoni, Taleni, Bobeni, or towards Ngxakaxa, Wakeni, emgcwe, Sinqumeni, Hlobo, Mbewuleni, Ziwundwana, Kukhethi, Sikhobeni, Kulindini, Mqonci, Ngonyama, Tshazibana, Khothana, Gwadand, Dadamba, Clarkebury, or towards Bende, Fort Malan, Dakland, Lubomvini to Dutywa Taxi Rank and return either way on the same routes.
- 23. Idutywa (Origin), Cape Town Taxi Rank(Cape Town) (Destination) ecbrcad0154(31008B4000WB10186183)From

Dutywa Taxi Rank along N2 via Butterworth, East London, join R72 via Port Alfred, Alexandria, join N2 via Port Elizabeth, Humansdorp, Plettenberg Bay, Knysna, George, Mossel Bay, Albertinia, Riversdale, Heidelberg, Swellendam, Riverssonderend, Caledon, Botrivier, Grabouw, Strand, Somerset West, Khayelitsha or via Hermanus along R320 or alond N2 join R60 via Ashton, Robertson, Worceter, or along R43 via Villiesdorp or along N2 jon R63 via Komga, King William's Town, Alice, Fort Beautfort, Adelaide, Bedford, Cookhouse, Somerset East, Pearston, Graaff-Reinet, join N9 towards Aberdee, join R61 towards Beaufort West, join N1 via Lainsburg, Touws Rivier, Worcerter, Paarl, Bellville, or along N2 via Peddie, Grahamstown or towards Ndabakazi Junction join R409 via Ngqamakhwe, Tsomo, join R61 via Queenstown, Tarkastad, Cradock, join N10 and take R61 and join N9 to Cape Town Taxi Rank and return either way on the same routes.

- 24. Idutywa (Origin), Durban Taxi Rank (Destination) ecbrcad166(31008B20018410044984)From authorized Idutywa Rank, along N2 to authorized Durban Rank and return.
- 25. Idutywa (Origin), Engcobo (Destination) ecbrcad0170(31008B31005D10209219)From Idutywa taxi rank along R61 to Engcobo drop and pick up and return on the same route
- Idutywa (Origin), Secunda Taxi Rank(Secunda) (Destination) ecbrcad0172(31008B8000RL10209224)From Idutywa taxi rank take R408 to Engcobo and proceed to join R393 to Elliot,take R58 t[Barkly East, Aliwal North, Take N6 to Rouxville take r26 and join N8 to Ladybrand proceed along R26 to Ficksburg Fourisburg to Bethelehem take R714 to Kransfontein proceed to Warden join R103 and proceed to Vrede, take R546 to Mayorville, Standerton, Charlescillirs to Secunda drop and pickup and return on the same route. Or From Idutywa taxi rank take r408 to Engcobo proceed along R408 and join R393 to Elliot.From Elliot take R58 tp Barkly East and proceed Lady Grey, Hersche, Blue Gums, Sterkspruit, proceed to R726 to Zastron, join R26 to Vanstandensrus Wepener, Hobhouse proceed along R26 join N8 to Ladybrand, proceed along R26 to Ficksburg, Fourisburg to Bethlehem take R471 to Bethlehem, take R741 to Kransfontein proceed to Warden along N3 from WardenjoinR103 and turn to Vrede,take R546 to Mayorville,Standerton,Charlescillirs to Secunda drop and pickup and return on the same route
- 27. Idutywa (Origin), Willowvale (Destination) ecbrcad0171(31008B3100MS00209220)From Idutywa taxi rank along unmarked road to Willowvale drop and pickup and return on the same route.
- 28. Idutywa (Origin), Idutywa (Destination) ecbrcad153(31008B31008B00044928)From authorized Idutywa Rank to any point within Idutywa and return.
- Idutywa (Origin), Willowvale AA (Willowvale) (Destination) ecbrcad155(31008B3203XT00044930)From authorized Idutywa Rank, along unmarked road to Willowvale Rank and return.
- Idutywa (Origin), Butterworth (Destination) ecbrcad156(31008B31002F10044931)From authorized Idutywa Rank, along N2 to Butterworth Rank and return.
- 31. Idutywa (Origin), King Williams Town (Destination) ecbrcad157(31008B31009P10044932)From authorized Idutywa Rank, along N2 to Komga, along R63 via Kei Road to authorized King Williams Town Rank and return.
- 32. Idutywa (Origin), East London Taxi Rank (Destination) ecbrcad158(31008B30012M10044933)From authorized Idutywa Rank, along N2, join Northeast Expressway to authorized East London Rank and return.
- Idutywa (Origin), Siwalala Taxi Rank (Destination) ecbrcad159(31008B30014I10044934)From authorized Idutywa Rank, along N2 to authorized Umtata Rank and return.
- Idutywa (Origin), Engcobo (Destination) ecbrcad160(31008B31005D10044935)From Idutywa Rank, along N2, right along R409 via Ngqamakwe to R61, along R61 to Engcobo Rank and return.
- 1) AOECALB113521 2) Z.H Hewu 7103075402086 3) P.O Box 663, Ndakana Village, STUTTERHEIM, 4930 Stutterheim Taxi Association
- 4) New OL 5) 1 x 13 (Seating)
- 6) Gazette Number: Taxis081115 (08 Nov 2015)
- 7.1.) Proposed List of Routes
- 7.1.1.) Minibus taxi-type service ANNEXURE SHTA
- 1) AOECALB113773 2) GANDA NDONDO 5710055523087 3) P.O. Box 1147, STUTTERHEIM, 4930 Stutterheim Taxi Association
- 4) New OL 5) 1 x 15 (Seating)
- 6) Gazette Number: Taxis081115 (08 Nov 2015)
- 7.1.) Proposed List of Routes
- 7.1.1.) Minibus taxi-type service ANNEXURE SHTA

ANNEXURE SHTA

- Stutterheim (Origin), Stutterheim (Destination) ecbrcad318(3100KA3100KA30045204)From authorized Stutterheim Rank, Freshwater, Stanhope, Jersyvalle, Ezizeni, Ndlovini, Ndumangeni, Bamvana, Bongweni, Rawini, Ngqanda, Dohne, Heckel Villages, Joe Lentz Forest Products, Izidengu New Sites, Kubusie and Nothenga Villages and return.
- Stutterheim (Origin), Cathcart (Destination) ecbrcad319(3100KA31002T00045206)From authorized Stutterheim Rank, along N6 to Cathcart Rank and return.
- Stutterheim (Origin), Queenstown Taxi Rank (Destination) ecbrcad320(3100KA30012K10045207)From authorized Stutterheim Rank, along N6 to authorized Queenstown Rank and return.
- Stutterheim (Origin), King Williams Town (Destination) ecbrcad321(3100KA31009P10045208)From authorized Stutterheim Rank, along R346 to authorized King Williams Town Rank and return.

- Stutterheim (Origin), East London Taxi Rank (Destination) ecbrcad322(3100KA30012M10045210)From authorized Stutterheim Rank, along N6, join Northeast Expressway to authorized East London Rank and return.
- Stutterheim (Origin), Grahamstown (Destination) ecbrcad323(3100KA31006E10045211)From authorized Stutterheim Rank, along R346 to King Williams Town Rank, along N2 to authorized Grahamstown Rank and return.
- Stutterheim (Origin), Port Elizabeth (Destination) ecbrcad324(3100KA3100NP10045212)From authorized Stutterheim Rank, along R346 to King Williams Town, along N2 to authorized Port Elizabeth Rank and return.
- 8. Stutterheim (Origin), George (Destination) ecbrcad325(3100KA41006410045213)From authorized Stutterheim Rank, along R346 to King Williams Town, along N2 via Port Elizabeth to authorized George Rank and return.
- Stutterheim (Origin), Cape Town Taxi Rank(Cape Town) (Destination) ecbrcad326(3100KA4000WB10045215)From authorized Stutterheim Rank, along R346 to King Williams Town, along N2 via Port Elizabeth and Somerset West to authorized Cape Town Rank and return.
- Stutterheim (Origin), Aliwal North (Destination) ecbrcad327(3100KA31000D10045216)From authorized Stutterheim Rank, along N6 to authorized Aliwal North Rank and return.
- 11. Stutterheim (Origin), Bloemfontein (Destination) ecbrcad328(3100KA71001G10045217)From authorized Stutterheim Rank, along N6 to authorized Bloemfontein Rank and return.
- 12. Stutterheim (Origin), Welkom (Destination) ecbrcad329(3100KA7100MF10045218)From authorized Stutterheim Rank, along N6 via to Bloemfontein, join N1, along R30 to authorized Welkom Rank and return.
- 13. Stutterheim (Origin), Johannesburg Taxi Rank (Destination) ecbrcad330(3100KA1000Z310045220)From authorized Stutterheim Rank, along N6 towards Bloemfontein, join the N1 and bypass Bloemfontein, along N1 via Kroonstad and the Kroonval Toll Gate to authorized Johannesburg Rank and return.
- 14. Stutterheim (Origin), Johannesburg Taxi Rank (Destination) ECBRC1129(3100KA1000Z310207759)From Stutterheim taxi rank along N6 to Cathcart, Queenstown, Jamestown, Aliwal North, Rouxville, Smithfield, Reddensburg, via Bloemfontein drop and pickup join N1 to Kroonstad, Parys, Sasolburg drop and pickup,Klerksdorp,drop and pickup,Portchefstroom drop and pickup, Caltonville,drop and pickup,to Johannesburg Park Station, drop and pickup and return on the same route
- 15. Stutterheim (Origin), Rustenburg Taxi Rank(Rustenburg) (Destination) ECBRC11221(3100KA6000YJ10207760)From Stutterheim taxi rank join N6 to Cathcart,Queenstown,Jamestown Aliwal North,drop and pickup, Rouxville, Smithfield, Reddensburg, via Bloemfontein, Randfort, Theunissen, Welkom, Odendaalsrus,drop and pickup, Bothaville, Orkney, drop and pickup, Klerksdorp, Ventersdorp, drop and pickup, derby,join R24 to N4 to Rustenburg drop and pickup and return in the same route
- 16. Stutterheim (Origin), Cape Town Taxi Rank(Cape Town) (Destination) ECBRC11222(3100KA4000WB10207761)From Stutterheim taxi rank join R346 to KingWilliamstown,join N2 to Peddie,Grahamstown,Port Elizabeth taxi rank,drop and pickup,Hermanus, JeffreysBay,Knysna, Plettenburg Bay drop and pickup,Mosselbay drop and pickup,Riversdale, Hieldeburg,Swellendam,Riviersonderend,Caledon drop and pickup,Strand, Somerset west,drop and pickup,to Cape Town taxi rank drop and pickup and return in the same route
- 17. Stutterheim (Origin), Durban Taxi Rank (Destination) ECBRC11223(3100KA20018410207762)From Stutterheim taxi rank join R63 to Komga join N2 to Butterworth,drop and pickup,Idutywa, Umtata,drop and pickup, Tsolo, Qumbu,drop and pickup, Mt.Frere, Mt.Ayliff,Kokstad drop and pickup,Harding, PortSherpston drop and pickup,Scottburg, drop and pickup, Amanzimtoti, drop and pickup,Port Edward, drop and pickup,to Durban taxi rank drop and pickup to Stanger, drop and pickup to Mpangeni drop and pickup to RichardsBay, drop and pickup to Hluhluwe, drop and pickup to Bhayela, drop and pickup join R66 to Lundi drop and pickup to Nongoma drop and pickup to join R33 and join N2 to Piet Retief drop and pickup and return in the same route.
- 1) AOECALB113580 2) BR Nonyukela 6604105846086 3) P.O. BOX 291, PEDDIE, 5640 PEDDIE TAXI ASSOCIATION
- 4) New OL 5) 1 x 15 (Seating)
- 6) Gazette Number: Taxis081115 (08 Nov 2015)
- 7.1.) Proposed List of Routes
- 7.1.1.) Minibus taxi-type service ANNEXURE PDTA

ANNEXURE PDTA

- Peddie (Origin), Cape Town Taxi Rank(Cape Town) (Destination) ecbrcad302(3100GP4000WB10045185)From authorized Peddie Rank, along N2 via Port Elizabeth and Somerset West to authorized Cape Town Rank and return.
- Peddie (Origin), Johannesburg Taxi Rank (Destination) ecbrcad309(3100GP1000Z310045193)From authorized Peddie Rank, along N2 to King Williams Town Rank, along R346 to join N6 via Queenstown, join N1 bypassing Bloemfontein via Kroonstad to authorized Johannesburg Rank and return.
- Peddie (Origin), Johannesburg Taxi Rank (Destination) ecbrcad310(3100GP1000Z310045194)From authorized Peddie Rank, along N2 to King Williams Town, along R346, along N6 to Bloemfontein, join R30 to Klerksdorp, join N12 to Potchefstroom, turn right to Carletonville, then right to authorized Johannesburg Rank and return.
- Peddie (Origin), Durban Taxi Rank (Destination) ecbrcad314(3100GP20018410045200)From authorized Peddie Rank, along N2 to King Williams Town Rank, along R63 via Komga, join N2 to authorized Durban Rank and return.

- Peddie (Origin), Cape Town Taxi Rank(Cape Town) (Destination) ecbrcad303(3100GP4000WB10045186)From authorized Peddie Rank, along N2, join R67 to Fort Beaufort, along R63 via Cookhouse and Somerset East, join N9 to Aberdeen, along R61 to Beaufort West, along N1 via Paarl to authorized Cape Town Rank and return.
- 6. Peddie (Origin), King Williams Town (Destination) ecbrcad297(3100GP31009P10045178)From authorized Peddie Rank, along N2 to King Williams Town and return.
- 7. Peddie (Origin), Peddie (Destination) ecbrcad294(3100GP3100GP00045175)From authorized Peddie Rank to Jaman Village, Runlets, Hlosini, Mqwashu, Mankone, Horton, Rufa, Lubalele, Breadfast Vley, Qomnyena, Baltein, Gciniso, Lewiswood, Qeto, Lower, Gwalana, Mpeko, Mgebaba, Prudhoe, Sigingqini, Ngqowa, Nyeleni, Tuba, Benton, Soweto, Neer, Mahlubini, Dabane, Feni, Nompumelelo Hosp., Nobumba, Lewiswood, Woodlands, Pikoli, Ndalmbe, Ndweyana, Glenmore, Ntoloko, Moxhegweni, Ntshamanzi, Lujiko, Mission, Cisirha, Crossmana, Ngqwenerhana, NtsinekanaTuku and Wesley and return.

F151836430017

1) AOECALB113431 2) RISE AGAIN FOREVER (PYT) LTD 3) 76 St Peters Road, Southernwood, EAST LONDON,

5201

4) not available

New OL

5) 1 x 32 (Seating)

6)

Gazette Number: Other101115 (10 Nov 2015)

- 7.1.) Proposed List of Routes
- 7.1.1.) Charter service
- 7.1.1.1. East London (Origin), East London (Destination) ecbrcadchar0005(31004U31004U00125825)The conveyence of persons and their personal effect on pre-arranged trips from East London to points situated within the Republic of South Africa and return with the same persons, subject to specified conditions.

1) AOECALB113546 2) LUYANDA 8110155500084

8110155500084

3) 7333 NU 3, MDANTSANE, 5219

4) not available

New OL

5) 1 x 21 (Seating)

Gazette Number: Other101115 (10 Nov 2015)

- 7.1.) Proposed List of Routes
- 7.1.1.) Educational Transport
- 7.1.1.1 Mdantsane (East London) (Origin), Wilsonia (East London) (Destination) ecbrcadle300(3204lW3204L700219248)Conveyance of Learners and their personal effects from Mdantsane Sasol Garage, NU 15, joining Qumza Highway, Mdantsane Access Road, Addleton Street to Advance for Life Christian Academy in Bert Kipling Street, Wilsonia and return with the same passengers, as per current agreement attached.
- 7.1.2.) Charter service
- 7.1.2.1. Mdantsane (East London) (Origin), Mdantsane (East London) (Destination) ecbrcadchar0014(3204IW3204IW00126464)The conveyence of persons and their personal effect on pre-arranged trips from Mdantsane to points situated within the Republic of South Africa and return with the same persons, subject to specified conditions.
- 1) AOECALB113582 2) Vuyani Christian Mshiywa 5603135811037 1700 NU 17, MDANTSANE, 5219

4) not available

5) 1 x 11 (Seating)

Gazette Number: Other101115 (10 Nov 2015)

Gazette Number: Other101115 (10 Nov 2015)

- 7.1.) Proposed List of Routes
- 7.1.1.) Charter service
- 7.1.1.1. Mdantsane (East London) (Origin), Mdantsane (East London) (Destination) ecbrcadchar0014(3204IW3204IW00126464)The conveyence of persons and their personal effect on pre-arranged trips from Mdantsane to points situated within the Republic of South Africa and return with the same persons, subject to specified conditions.
- 1) AOECALB113584 2) BULUGHA TRANSPORT Z072355770035 14 Kelly Road, Saxilby, EAST LONDON, 5214

4) not available

6)

New OL

5) 1 x 60 (Seating)

7.1.) Proposed List of Routes

- 7.1.1.) Unscheduled service
- 7.1.1.1. Great Kei Rural (Origin), Cintsa East (Amatola Coastal) (Destination) ecbrcadother21(31006G3204BL00219238)Persons and their personal effects from Cefane to Byletts and return with the same passengers, subject to specified conditions.
- 7.1.2.) Charter service
- 7.1.2.1. Great Kei Rural (Origin), Great Kei Rural (Destination) ecbrcadchar0369(31006G31006G00219239)The conveyance of persons and their personal effects on a pre-arranged trips from Cefane to points within the Republic of South Africa and return with the same passengers, subject to specified conditions.
- 1) AOECALB113753 2) AYANDA NTOYAKE 8604185494086 3) 1205 Phakamisa Township, ZWELITSHA, 5620

4) not available New OL 5) 1 x 15 (Seating)

6) Gazette Number: Other101115 (10 Nov 2015)

7.1.) Proposed List of Routes

7.1.1.) Charter service

7.1.1.1. Phakamisa (Buffalo City Rural) (Origin), Phakamisa (Buffalo City Rural) (Destination) - ecbrcadchar0036(3204DU3204DU00129583)The conveyence of persons and their personal effect on pre-arranged trips from Phakamisa to points situated within the Republic of South Africa and return with the same persons, subject to specified conditions.

1) AOECALB113757 2) WALMER RD LODGE CO-OPERATIVE3) P.O. Box 2873, Beacon Bay, EAST LONDON, 5241

LTD 2013/020435/24

4) not available New OL

5) 1 x 4 (Seating)

6) Gazette Number: Other101115 (10 Nov 2015)

7.1.) Proposed List of Routes

7.1.1.) Metered taxi

7.1.1.1. Area of Operation - Conveyance of persons and their personal effects in a meter taxi on a call-out basis from place of residence within Buffalo City to points within Buffalo City. - ecbrcadmtaxi0105(ECecbrcadmtax0201836)Conveyance of persons and their personal effects in a meter taxi on a call-out basis from place of residence within Buffalo City to points within Buffalo City.

7.1.2.) Charter service

7.1.2.1. East London (Origin), East London (Destination) - ecbrcadchar0016(31004U31004U00126560)The conveyence of persons and their personal effect on pre-arranged trips from East London to points situated within the Eastern Cape and return with the same persons, subject to specified conditions.

1) AOECALB113853 2) Fezile Ngobo 4908165708082

3) D523 NU 9, MDANTSANE, 5219

4) not available New OL

5) 1 x 26 (Seating)

6) Gazette Nu

Gazette Number: Other101115 (10 Nov 2015)

7.1.) Proposed List of Routes

7.1.1.) Scheduled service

7.1.1.1. Breidbach (King Williams Town) (Origin), King Williams Town (Destination) - ecbrcadbus0008(3204LJ31009P00127176)Persons and their personal effects on a particular bus route from Breidbach to King Williams Town, down Alexander Street to Ayliff Street, down Walker Street. Return back to Ayliff Street, down Alexander Street to Breidbach.

1) AOECALB113880 2) COUNT THE SILVER 80 CC

Z030218110019

3) 14 Kelly Road, Amalinda, EAST LONDON, 5247

4) not available New OL

OL 5) 1 x 59 (Seating)

6) Gazette Number: Other101115 (10 Nov 2015)

7.1.) Proposed List of Routes

7.1.1.) Charter service

7.1.1.1. East London (Origin), East London (Destination) - ecbrcadchar0005(31004U31004U00125825)The conveyence of persons and their personal effect on pre-arranged trips from East London to points situated within the Republic of South Africa and return with the same persons, subject to specified conditions.

1) AOECALB114003 2) PHELIWE YVONNE MBATYOTI

6907090503087

3) P.O. Box 909, ALICE, 5700

4) not available New OL

5) 1 x 3 (Seating)

6)

Gazette Number: Other101115 (10 Nov 2015)

7.1.) Proposed List of Routes

7.1.1.) Unscheduled service

2

7.1.1.1. Alice (Alice) (Origin), Alice (Alice) (Destination) - ecbrcadother22(3203S53203S500219244)The conveyance of persons and their personal effects from Alice to any point within Alice and return, subject to specified conditions.

1) AOECALB114173 2) OBEZWE TOURS AND TRADING (PTY3) 2118 NU 14, MDANTSANE, 5219

LTD 2015/089299/07

4) not available New OL 5) 1 x 6 (Seating)

6) Gazette Number: Other101115 (10 Nov 2015)

- 7.1.) Proposed List of Routes
- 7.1.1.) Unscheduled service
- 7.1.1.1. East London (Buffalo City Rural) (Origin), East London (Buffalo City Rural) (Destination) ecbrcadother23(3204D23204D200219251)Persons and their personal effects from any point within Buffalo City to any point within Buffalo City by means of a Tuk- Tuk Service, subject to specified conditions.
- 7.1.2.) Tourist service
- 7.1.2.1. East London (Buffalo City Rural) (Origin), East London (Buffalo City Rural) (Destination) ecbrcadtour0017(3204D23204D200219252)Tourists and their personal effects on pre-arranged trips from any point in Buffalo City to any point in Buffalo City, subject to specified conditions
- 1) AOECALB114175 2) OBEZWE TOURS AND TRADING (PTY3) 2118 NU 14, MDANTSANE, 5219

LTD 2015/089299/07

4) not available New OL 5) 1 x 6 (Seating)

6) Gazette Number: Other101115 (10 Nov 2015)

- 7.1.) Proposed List of Routes
- 7.1.1.) Unscheduled service
- 7.1.1.1. East London (Buffalo City Rural) (Origin), East London (Buffalo City Rural) (Destination) ecbrcadother23(3204D23204D200219251)Persons and their personal effects from any point within Buffalo City to any point within Buffalo City by means of a Tuk- Tuk Service, subject to specified conditions.
- 7.1.2.) Tourist service
- 7.1.2.1. East London (Buffalo City Rural) (Origin), East London (Buffalo City Rural) (Destination) ecbrcadtour0017(3204D23204D200219252)Tourists and their personal effects on pre-arranged trips from any point in Buffalo City to any point in Buffalo City, subject to specified conditions

- 1) AOECALB110417 2) NDILAMBILE TRADING 2012/210956/03) 35559 Phase 1, Scenery Park, EAST LONDON, 5209
- 4) not available New OL 5) 1 x 21 (Seating)
- 6) Gazette Number: Other251015 (25 Oct 2015)
- 7.1.) Proposed List of Routes
- 7.1.1.) Educational Transport
- 7.1.1.1. Scenery Park (East London) (Origin), Scenery Park (East London) (Destination) ecbrcadle295(3204L63204L600216392)Conveyance of Learners and their personal effects from Scenery Park to Cranberry, Aspiranza, Nontuthuzelo, Buffalo Flats, Parkside, AW Barnes, Pefferville, St Johns College, Street College, Kings College, Centre of Excellence, President, St Annes, Southernwood Primary and Ariston Primary Schools and return with the same passengers, as per current contract/agreement attached.
- 7.1.2.) Charter service
- 7.1.2.1. East London (Origin), East London (Destination) ecbrcadchar0005(31004U31004U00125825)The conveyence of persons and their personal effect on pre-arranged trips from East London to points situated within the Republic of South Africa and return with the same persons, subject to specified conditions.

1) AOECALB112051 2) XOLISA CAMAGU 7601175747086

3) 2311 Cuba Township, BUTTERWORTH, 4960

4) not available

6)

New OL

5) 1 x 6 (Seating)

Gazette Number:

Other251015 (25 Oct 2015)

- 7.1.) Proposed List of Routes
- 7.1.1.) Unscheduled service
- 7.1.1.1. Butterworth AA (Mnquma Rural) (Origin), Willowvale AA (Willowvale) (Destination) ecbrcadother20(3202OR3203XT10218214)Nqadu S.P.S. Staff and their personal effects from Butterworth to Nqadu Senior Primary School and return with the same passengers, subject to specified conditions.

1) AOECALB112107 2) Mhlanganisi Ambros MKUTU 5604115680088

3) P.O. Box 4006, KING WILLIAMS TOWN, 5600

4) LECALB45653

Transfer of OL

5) 1 x 21 (Seating)

6)

Gazette Number: Other251015 (25 Oct 2015)

- 7.1.) Proposed List of Routes
- 7.1.1.) Scheduled service
- 7.1.1.1. King Williams Town (Origin), Aberdeen (Via Point 1), Beaufort West Rural (Via Point 2), Graaff-Reinet (Via Point 3), Laingsburg (Via Point 4), Philippi (City of Cape Town) (Destination) ecbrcadbus0002(31009P4200OG10126615)Persons on a particular bus route and their personal effects from King William's Town Bus Rank, turn left into Wellington Street to the robot, turn right along Cathcart Street, join R63, via Alice and Adelaide, join N10 to Cookhouse, join R63, join R75 to Graaff-Reinet, along N9 to Aberdeen, along R61 to Beaufort West, along N1 via Laingsburg, join M7 then R300 and Stock Road to New Bus Rank at Joe Gqabi and return along the same route in the oppposite direction
- 7.1.1.2. King Williams Town (Origin), Johannesburg Other (Johannesburg South) (Destination) ecbrcadbus0022(31009P12059J10132196)FROM KING WILLIAMS TOWN BUS RANK, LEFT INTO WELLINGTON STREET TO THE ROBOT RIGHT INTO CATHCART STREET, LEFT INTO ALEXANDER ROAD, PROCEED ALONG N6 THROUGH STUTTERHEIM TO QUEENSTOWN. DEPART QUEENSTOWN ALONG N6 TO ALIWAL NORTH, THEN TO REDDERSBURG BUS RANK, PROCEED ALONG N6 TO BLOEMFONTEIN, JOIN N1, JOIN R54 TO PARYS, THEN PROCEED TO FOCHVILLE AND TO BARAGWANATH BUS RANK, JOHANNESBURG. RETURN ALONG SAME ROUTE.

1) AOECALB112109 2) Mhlanganisi Ambros MKUTU 5604115680088

3) P.O. Box 4006, KING WILLIAMS TOWN, 5600

4) not available New OL 5) 1 x 19 (Seating)

6)

Gazette Number: Other251015 (25 Oct 2015)

- 7.1.) Proposed List of Routes
- 7.1.1.) Scheduled service
- 7.1.1.1. King Williams Town (Origin), Aberdeen (Via Point 1), Beaufort West Rural (Via Point 2), Graaff-Reinet (Via Point 3), Laingsburg (Via Point 4), Philippi (City of Cape Town) (Destination) -

ecbrcadbus0002(31009P4200OG10126615)Persons on a particular bus route and their personal effects from King William's Town Bus Rank, turn left into Wellington Street to the robot, turn right along Cathcart Street, join R63, via Alice and Adelaide, join N10 to Cookhouse, join R63, join R75 to Graaff-Reinet, along N9 to Aberdeen, along R61 to Beaufort West, along N1 via Laingsburg, join M7 then R300 and Stock Road to New Bus Rank at Joe Gqabi and return along the same route in the oppposite direction

7.1.2.) Charter service

7.1.2.1. King Williams Town (Origin), King Williams Town (Destination) - ecbrcadchar0009(31009P31009P00125875)The conveyence of persons and their personal effect on pre-arranged trips from King William's Town to points situated within the Republic of South Africa and return with the same persons, subject to specified conditions.

1) AOECALB112327 2) NOCOCEKO BRITANIA DLAMINI

3) P.O. Box 1336, EAST LONDON, 5200

6608300758087

4) not available New OL 5) 1 x 4 (Seating)

6)

Gazette Number: Other251015 (25 Oct 2015)

7.1.) Proposed List of Routes

7.1.1.) Metered taxi

7.1.1.1. Area of Operation - Conveyance of persons and their personal effects in a meter taxi on a call-out basis from place of residence within Buffalo City to points within Buffalo City. - ecbrcadmtaxi0105(ECecbrcadmtax0201836)Conveyance of persons and their personal effects in a meter taxi on a call-out basis from place of residence within Buffalo City to points within Buffalo City.

1) AOECALB112328 2) NOCOCEKO BRITANIA DLAMINI

3) P.O. Box 1336, EAST LONDON, 5200

6608300758087

4) not available New OL 5) 1 x 4 (Seating)

6) Gazette Number: Other251015 (25 Oct 2015)

- 7.1.) Proposed List of Routes
- 7.1.1.) Metered taxi
- 7.1.1.1. Area of Operation Conveyance of persons and their personal effects in a meter taxi on a call-out basis from place of residence within Buffalo City to points within Buffalo City. - ecbrcadmtaxi0105(ECecbrcadmtax0201836)Conveyance of persons and their personal effects in a meter taxi on a call-out basis from place of residence within Buffalo City to points within Buffalo City.

1) AOECALB112332 2) SANDLA GODLO 7103165801080

3) P.O. Box 82, NQAMAKWE, 4990

4) not available New OL 5) 1 x 6 (Seating)

6)

Gazette Number: Other251015 (25 Oct 2015)

- 7.1.) Proposed List of Routes
- 7.1.1.) Educational Transport
- 7.1.1.1. Nqamakwe AA (Mnquma Rural) (Origin), Tsomo Town (Tsomo) (Destination) ecbrcadle296(3202OK3204NY10218223)Conveyance of Learners and their personal effects from Ngamakwe Dudumashe Admin Area to Tsomo Rainbow Preparatory Academy and return with the same passengers, as per current agreement attached.
- 7.1.2.) Charter service
- 7.1.2.1. Ngamakwe AA (Mnguma Rural) (Origin), Ngamakwe AA (Mnguma Rural) (Destination) ecbrcadchar0220(3202OK3202OK00154528)Organised Party and their personal effect from Ngamakwe to any point within the Republic of South Africa and return with the same passengers, subject to specified conditions.

1) AOECALB112333 2) SANDLA GODLO 7103165801080

3) P.O. Box 82, NQAMAKWE, 4990

4) not available New OL 5) 1 x 15 (Seating)

Gazette Number: Other251015 (25 Oct 2015)

7.1.) Proposed List of Routes

2

7.1.1.) Educational Transport

7.1.1.1. Nqamakwe AA (Mnquma Rural) (Origin), Tsomo Town (Tsomo) (Destination) - ecbrcadle296(3202OK3204NY10218223)Conveyance of Learners and their personal effects from Nqamakwe Dudumashe Admin Area to Tsomo Rainbow Preparatory Academy and return with the same passengers, as per current agreement attached.

7.1.2.) Charter service

7.1.2.1. Nqamakwe AA (Mnquma Rural) (Origin), Nqamakwe AA (Mnquma Rural) (Destination) - ecbrcadchar0220(3202OK3202OK00154528)Organised Party and their personal effect from Nqamakwe to any point within the Republic of South Africa and return with the same passengers, subject to specified conditions.

1) AOECALB112447 2) KHULEKILE SOBEKETHE

3) P.O. Box 4765, KING WILLIAMS TOWN, 5600

5801215856085

4) not available New OL 5) 1 x 45 (Seating)

6) Gazette Number: Other251015 (25 Oct 2015)

7.1.) Proposed List of Routes

7.1.1.) Scheduled service

7.1.1.1. King Williams Town (King Williams Town) (Origin), Philippi (City of Cape Town) (Destination) - ecbrcadbus0119(3204LH4209J210199656)Persons and their personal effects on a particular bus route from King Williams Town Bus Rank (pick up/set down) at Market Square along R63 to the R352 turn into R352 to pick up at Keiskammahoek and return to the R63 and proceed to pick up at Alice, Fort Beaufort, Adelaide, Bedford, Cookhouse, Somerset East, Pearston, join R75 to pick up at Graaff-Reinet, along N9 to pick up at Aberdeen, then along the R61 to Beaufort West, along the N1 to Touwsriver, De Doorns, Worcester, Goodwood, along M7 then R300 to Joe Gqabi Bus Terminus in Stock Road, Philippi and return along the same route.

1) AOECALB112587 2) NEILLYON TOURS AND SAFARIS

3) P.O. Box 15107, Beacon Bay, EAST LONDON, 5205

Z080598790013

New OL 5) 1 x 4 (Seating)

6) Gazette Number: Other251015 (25 Oct 2015)

- 7.1.) Proposed List of Routes
- 7.1.1.) Tourist service

4) not available

- 7.1.1.1. Area of Operation The conveyence of Tourists and their personal effects on pre-arranged trips from Buffalo City to points of interest to the Tourist situated within the Eastern Cape and return with the same persons, subject to specified conditions. ecbrcadtour0005(ECecbrcadtour0136533)The conveyence of Tourists and their personal effects on pre-arranged trips from Buffalo City to points of interest to the Tourist situated within the Eastern Cape and return with the same persons, subject to specified conditions.
- 7.1.2.) Charter service
- 7.1.2.1. East London (Origin), East London (Destination) ecbrcadchar0016(31004U31004U00126560)The conveyence of persons and their personal effect on pre-arranged trips from East London to points situated within the Eastern Cape and return with the same persons, subject to specified conditions.

1) AOECALB113165 2) NOMSA PRIMROSE HAWKER 6604190733082

 10 Freshwater Road, Rosedale Park, EAST LONDON, 5247

4) not available New OL

5) 1 x 9 (Seating)

6) Gazette Number: Other251015 (25 Oct 2015)

- 7.1.) Proposed List of Routes
- 7.1.1.) Educational Transport
- 7.1.1.1. East London (Buffalo City Rural) (Origin), East London (Buffalo City Rural) (Destination) ecbrcadle297(3204D23204D200218231)Conveyance of Learners and their personal effects from points within East London to Crewe Primary School, Carleen's Day Care, Creative Kidz Educare, Voorpos Primary School, Althorpe Primary School, Cambridge High School, Care and Share Educare and Buffalo City College and return with the same passengers, as per current agreement attached.

- 7.1.2.) Charter service
- 7.1.2.1. East London (Origin), East London (Destination) ecbrcadchar0005(31004U31004U00125825)The conveyence of persons and their personal effect on pre-arranged trips from East London to points situated within the Republic of South Africa and return with the same persons, subject to specified conditions.
- 1) AOECALB113199 2) NTSIKA LINDOKUHLE BOMELA

3) P.O. Box 81, Mboya Admin Area, WILLOWVALE, 5040

9604226308088

4) not available New OI 5) 1 x 11 (Seating)

Gazette Number: Other251015 (25 Oct 2015) 6)

- 7.1.) Proposed List of Routes
- 7.1.1.) Charter service
- 7.1.1.1. Willowvale (Origin), Willowvale (Destination) ecbrcadchar0004(3100MS3100MS00125196)The conveyence of persons and their personal effect on pre-arranged trips from Willowvale to points situated within the Republic of South Africa and return with the same persons, subject to specified conditions.

1) AOECALB113227 2) THABISA GONIWE-MAFANYA

3) P.O. Box 202, DUTYWA, 5000

7603310018084

4) not available New OI 5) 1 x 15 (Seating)

Gazette Number: Other251015 (25 Oct 2015) 6)

- 7.1.) Proposed List of Routes
- 7.1.1.) Charter service
- 7.1.1.1. Willowvale (Origin), Willowvale (Destination) ecbrcadchar0004(3100MS3100MS00125196)The conveyence of persons and their personal effect on pre-arranged trips from Willowvale to points situated within the Republic of South Africa and return with the same persons, subject to specified conditions.
- 1) AOECALB113272 2) ZIBELE NTONGANA 6310065180082 3) 6456 Ext. 24, BUTTERWORTH, 4960

4) not available New OL 5) 1 x 15 (Seating)

6)

6)

Gazette Number: Other251015 (25 Oct 2015)

- 7.1.) Proposed List of Routes
- 7.1.1.) Charter service
- 7.1.1.1. Butterworth (Origin), Butterworth (Destination) ecbrcadchar0003(31002F31002F00125194)The conveyence of persons and their personal effect on pre-arranged trips from Butterworth to points situated within the Republic of South Africa and return with the same persons, subject to specified conditions.

1) AOECALB113273 2) B.ka. M TOURS 2005/170229/23

3) P.O. Box 4006, KING WILLIAMS TOWN, 5600

Gazette Number: Other251015 (25 Oct 2015)

4) not available New OI 5) 1 x 60 (Seating)

7.1.) Proposed List of Routes

- 7.1.1.) Scheduled service
- 7.1.1.1. King Williams Town (Origin), Aberdeen (Via Point 1), Beaufort West Rural (Via Point 2), Graaff-Reinet (Via Point 3), Laingsburg (Via Point 4), Philippi (City of Cape Town) (Destination) ecbrcadbus0002(31009P4200OG10126615)Persons on a particular bus route and their personal effects from King William's Town Bus Rank, turn left into Wellington Street to the robot, turn right along Cathcart Street, join R63, via Alice and Adelaide, join N10 to Cookhouse, join R63, join R75 to Graaff-Reinet, along N9 to Aberdeen, along R61 to Beaufort West, along N1 via Laingsburg, join M7 then R300 and Stock Road to New Bus Rank at Joe Gqabi and return along the same route in the oppposite direction
- 7.1.2.) Charter service
- 7.1.2.1. King Williams Town (Origin), King Williams Town (Destination) ecbrcadchar0009(31009P31009P00125875)The conveyence of persons and their personal effect on pre-arranged trips from King William's Town to points situated within the Republic of South Africa and return with the same persons, subject to specified conditions.

4

APPLICATIONS CONCERNING OPERATING LICENCES

Particulars in respect of applications concerning operating licences and permits (as submitted to the respective Provincial Regulatory Entities/Operating Licensing Boards or the National Public Transport Regulator) indicating, firstly, the reference number, and then—

- (a) the name of the applicant;
- (b) the place where the applicant conducts his/her/its business or wishes to conduct such business, as well as his/her/its postal address;
- (c) the nature of the application, that is whether it is an application for-
 - (i) the granting of an operating licence;
 - (ii) the granting of additional authority;
 - (iii) the amendment of a route;
 - (iv) the amendment of a time-table;
 - (v) the amendment of tariffs;
 - (vi) the transfer of an operating licence or permit;
 - (vii) the change of the name of the undertaking concerned;
 - (viii) an additional vehicle with existing authorisation; or,
 - (ix) the conversion of a permit to an operating licence (conversion from radius/area based permit to route specific operating licence in case of a minibus taxi-type or scheduled service);

as well as, in the case of an application contemplated in (ii) to (ix)-

- (x) the number of the operating licence or permit concerned.
- (d) the number and type of the vehicle or vehicles, including the passenger carrying capacity of the vehicle or vehicles involved in the application;
- (e) the nature of the public transport or proposed public transport; and
- (f) the points between or the route or routes along or the area or areas within which the public transport is conducted or the proposed public transport is to be conducted,

where any of (a) to (f) above are applicable, are published below in terms of section 59 of the National Land Transport Act, 2009 (Act No. 5 of 2009).

In terms of regulation 17 (4) of the National Land Transport Regulations, 2009, written representations supporting or opposing these applications must be lodged by hand with, or sent by registered post, electronic mail (e-mail) or fax to, the Provincial Regulatory Entity/Operating Licensing Board concerned/Public Transport Regulatory Entity, in quadruplicate and lodged by hand with, or sent by registered post, e-mail or fax to, the applicant at his/her/its advertised address [see (b) above], in single copy, within 21 (twenty-one) days from the date of this publication.

AANSOEKE AANGAANDE BEDRYFSLISENSIES

Besonderhede ten opsigte van aansoeke om bedryfslisensies en permitte (soos by die onderskeie Provinsiale Reguleringsentiteite/Bedryfslisensierade of die Nasionale Openbare Vervoerreguleerder), met aanduiding van, eerstens die verwysingsnommer, en dan—

- (a) die naam van die aansoeker;
- (b) die plek waar die aansoeker sy/haar besigheid dryf of wil dryf, asook sy/haar posadres;
- (c) die aard van die aansoek, dit wil sê of dit 'n aansoek is om-
 - (i) die toestaan van 'n bedryfslisensie;
 - (ii) die toestaan van bykomende magtiging;
 - (iii) die wysiging van 'n roete;

- (iv) die wysiging van 'n tydtafel;
- (v) die wysiging van tariewe;
- (vi) die oordrag van 'n bedryfslisensie of permit;
- (vii) die verandering van die naam van die betrokke onderneming;
- (viii) 'n bykomende voertuig met bestaande magtiging; of
- (ix) die omskakeling van 'n permit in 'n bedryfslisensie (omskakeling van radius/gebiedgebaseerde permit na roetespesifieke bedryfslisensie in die geval van 'n minibus taxitipe of geskeduleerde diens);

asook in die geval van 'n aansoek in (ii) tot (ix) bedoel-

- (x) die nommer van die betrokke bedryfslisensie of permit;
- (d) die getal en tipe voertuig of voertuie, met inbegrip van die passasierdravermoë van die voertuig of voertuie wat by die aansoek betrokke is;
- (e) die aard van die openbare vervoer of voorgenome openbare vervoer; en,
- (f) die punte waartussen, die roete of roetes waaroor, of die gebied of geiede waarbinne die openbare vervoer of voorgestelde openbare vervoer onderneem word of staan te word,

waar enige van (a) tot (f) hierbo van toepassing is, word ingevolge artikel 59 van die Wet op Nasionale Landvervoer, 2009 (Wet No. 5 van 2009), hieronder gepubliseer.

Ingevolge regulasie 17 (4) van die Nasionale Landvervoerregulasies, 2009, moet skriftelike vertoë ter ondersteuning of bestryding van hierdie aansoeke, binne 21 (een-en-twintig) dae vanaf die datum van hierdie publikasie, in viervoud, óf per hand ingedien word by, óf per geregistreerde pos gestuur word aan, die betrokke Provinsiale Reguleringsentiteit/Bedryfslisensieraad of die Nasionale Openbare Vervoerreguleerder en in enkelvoud óf per hand ingedien word óf per geregistreerde pos gestuur word aan die aansoeker by sy gepubliseerde adres [kyk (b) hierbo].

GOODWOOD

Address to which representations must be submitted: The Secretary, Local Road Transportation Board, Private Bag X8, Goodwood, 7460, and the respective applicant.

Adres waarheen vertoë gerig moet word: Die Sekretaris, Plaaslike Padvervoerraad, Privaat Sak X8, Goodwood, 7460, en die betrokke applikant.

Full particulars in respect of each application are open to inspection at the Local Road Transportation Board's Office, 5 Magnolia, Valencia Park, 1201.

Volle besonderhede ten opsigte van elke aansoek lê ter insae by die Plaaslike Padvervoerraad se Kantoor, Magnolia 5, Valencia Park, 1201.

FROM/VAN: 2015/11/13 TO/TOT: 2015/11/13 FROM/VAN: 2015/11/13 TO/TOT: 2015/11/13 OP.8319382. (2) JAMES EDWARD JOHN EJ ID NO 6702125166087. (3) DISTRICT: BELLVILLE. POSTAL ADDRESS: 37 LISBOA STREET, RUYTERWACHT, 7460. (4) NEW APPLICATION. (5) 1 X 13 PASSENGERS. (6) THE CONVEYANCE OF TAXI PASSENGERS. (7) AUTHORITY:

124 BELLVILLE - CAPE TOWN

FROM TAXI RANK IN SUID STREET BELLVILLE, RIGHT INTO CHARL MALAN STREET, LEFT INTO VOORTREKKER ROAD, ALONG VOORTREKKER ROAD THROUGH PAROW, GOODWOOD, MAITLAND AND SALT RIVER, INTO RUSSEL STREET, RIGHT INTO SIR LOWRY ROAD, RIGHT INTO OSWALD PIROW STREET TO TOP DECK CAPE TOWN RAILWAY STATION CAPE TOWN AND RETURN ALONG THE SAME ROUTE. (DROP-OFF ONLY)

OP.8323118. (2) SEBUSHUMBA FRANKA F ID NO 6806126910268. (3) DISTRICT: CAPE TOWN. POSTAL ADDRESS: 12 BONCROFT STREET, RUGBY, 7405. (4) NEW APPLICATION. (5) 1 X 4 PASSENGERS. (6) THE CONVEYANCE OF OTHER. (7) AUTHORITY:

METERED TAXI SERVICES

THE PROVISION OF BASE METERED TAXI SERVICES BY MEANS OF HAILING WHILE ROAMING, BY TELEPHONE (CALL CENTRE) OR OTHERWISE; WITH A PICK UP RADIUS OF 15 KM FROM PLACE OF BUSINESS SITUATED AT 12 BONCROFT STREET RUGBY TO POINTS WITHIN A RADIUS OF 35 KM FROM PLACE OF BUSINESS AND RETURN. TARIFF INFORMATION:

FLAG FALL : R2.00 RATE PER KILOMETRE : R10.00 WAITING TIME PER HOUR : R48.00

WAITING TIME:

FOR EVERY HOUR WAITING TIME......R48,00 (ONLY TO BE CHARGED WHEN THE HIRER REQUESTED THE TAXI TO WAIT)

LUGGAGE:

FOR THE FIRST 25 KILOGRAM NO CHARGE FOR EVERY EXTRA 25 KILOGRAM OR PART THEREOF :R1,00

TIME-BASED TARIFFS OR ANY TYPE / FORM OF SURCHARGING ARE STRICTLY PROHIBITED.

OP.8323408. (2) MEHLWENKOMO SIVI S S ID NO 8305056837086. (3) DISTRICT: HERMANUS. POSTAL ADDRESS: HBJT 6 ZIPHUNZANA, ZWELIHLE, HERMANUS, 7200. (4) NEW APPLICATION. (5) 1 X 16 PASSENGERS. (6) THE CONVEYANCE OF TAXI PASSENGERS. (7) AUTHORITY:

769 MOUNT PLEASANT HERMANUS - HERMANUS

FROM MOUNT PLEASANT INTO ASTER STREET INTO MALVA STREET INTO MAIN ROAD INTO HIBISCUSS STREET INTO ALWYN STREET INTO MAIN ROAD INTO ALWYN STREET INTO ANGELIER STREET INTO MALVA STREET INTO MAIN STREET INTO LORD ROBERTSON STREET INTO MAIN ROAD TILL TAXI RANK AT MITCHELL STREET HERMANUS AND RETURN ALONG THE SAME ROUTE.

768 HAWSTON - HERMANUS

FROM HAWSTON INTO KERK STREET INTO WOODLANDS STREET INTO ESSEX STREET INTO CHESTER STREET INTO GEORGE VILJOEN STREET INTO R43 INTO ONRUS MAIN ROAD RETURN INTO R43 INTO SANDBAAI MAIN ROAD RETURN INTO R43 INTO MAIN ROAD HERMANUS INTO LORD ROBERTSON STREET INTO MITCHELL STREET TO TAXI RANK AT HERMANUS AND RETURN ALONG THE SAME ROUTE.

770 ZWELIHLE HERMANUS - HERMANUS

FROM ZWELIHLE HERMANUS INTO SWARTDAM ROAD INTO MAIN ROAD INTO STILL STREET INTO WESTCLIFF MAIN STREET INTO PATTERSON STREET TO TAXI RANK AT HERMANUS AND RETURN AS FOLLOW INTO ABERDEEN STREET INTO MITCHELL STREET INTO LORD ROBERTSON STREET INTO MAIN STREET INTO 7TH STREET INTO 18TH AVENUE INTO 10TH STREET.

M15 HERMANUS - BELLVILLE STASIE

FROM HERMANUS TAXI RANK LEFT TO SPENCE STREET ONTO MAIN ROAD PROCEED RIGHT TO R43 FROM R43 PROCEED LEFT N2 FROM N2 PROCEED RIGHT TO R300 LEFT VOORTREKKER ROAD LEFT TO CHARL MALAN STREET PROCEED TO STOP STREET AT THE MINIBUS TAXI RANK NO 12 AND RETURN ALONG THE SAME ROUTE.

M16 HERMANUS - MOANDULI

FROM HERMANUS TAXI RANK LEFT TO SPENCE STREET ONTO MAIN ROAD RIGHT ONTO R43 PROCEED TO N2 LEFT TO R43 PROCEED TO WORCESTER RIGHT ONTO N1, BEAUFORT WEST RIGHT ONTO R61, ABERDEEN TURN LEFT ONTO R57 PROCEES TO GRAAF REINET RIGHT RO CRADOCK PROCEED ONTO R61 TARKASTAD PROCEED TO QUEENSTOWN PROCEED TO R61 PROCEED TO MQANDULI TAXI RANK AND RETURN ALONG THE SAME ROUTE.

OP.8325156. (2) CAPE TOWN PHOTO TOURS (PTY) LTD ID NO 201514433607. (3) DISTRICT: CAPE TOWN. POSTAL ADDRESS: POSTNET SUITE 275, PRIVATE BAG X1, VLAEBERG, 8015 C/O MR B I MISKEY 6 TIERHOUT STREET, BLOMMENDAL, BELLVILLE, 7530. (4) NEW APPLICATION. (5) 1 X 6 PASSENGERS. (6) THE CONVEYANCE OF TOURISTS. (7) AUTHORITY:

TOURIST SERVICE

FROM POINTS SITUATED WITHIN A RADIUS OF 40 KILOMETRES FROM HOLDERS PLACE OF BUSINESS WHICH IS SITUATED AT OLD MARINE DRIVE, FORESHORE, CAPE TOWN TO POINTS SITUATED WITHIN THE BOUNDARIES OF THE REPUBLIC OF SOUTH AFRICA AND RETURN ALONG THE SAME ROUTE.

OP.8325157. (2) KRIEL ALTUS A ID NO 6002035102086. (3) DISTRICT: BELLVILLE. POSTAL ADDRESS: P.O. BOX 6549, WELGEMOED, 7538 C/O MR B I MISKEY 6 TIERHOUT STREET, BLOMMENDAL, BELLVILLE, 7530. (4) NEW APPLICATION. (5) 1 X 6 PASSENGERS. (6) THE CONVEYANCE OF TOURISTS. (7) AUTHORITY:

TOURIST SERVICE

FROM POINTS SITUATED WITHIN A RADIUS OF 40 KILOMETRES FROM HOLDERS PLACE OF BUSINESS WHICH IS SITUATED AT NO 7 BELLBUSK CRESENT, VREDENBERG, BELLVILLE TO POINTS SITUATED WITHIN THE BOUNDRIES OF THE REPUBLIC OF SOUTH AFRICA AND RETURN ALONG THE SAME ROUTE.

OP.8325182. (2) NUKWA THEMBINKOSI T ID NO 7402025926081. (3) DISTRICT: CAPE TOWN. POSTAL ADDRESS: 7502 CHRIS HANI STREET, SAMORA MICHELLE, PHILLIPI, 7550. (4) NEW APPLICATION. (5) 1 X 16 PASSENGERS. (6) THE CONVEYANCE OF TAXI PASSENGERS. (7) AUTHORITY:

V4 V4 DU NOON - MTHATHA

FROM DU NOON TAXI RANK TURN LEFT TO POTSDAM ROAD VIA KOEBERG ROAD TO N1, PAARL, WORCESTER, LAINGSBURG, BEAUFORT WEST, GRAAFF REINET, CRADOCK, TARKASTAD, QUEENSTOWN, LADY FRERE, CALA, NQGOBO, COFIMVABA, TSOMO, NGQAMAKHWE, BUTTERWORTH, CENTANE, WILLOWVALE, IDUTYWA, MTHATHA AND RETURN.

V5 DU NOON - UGIE

FROM DU NOON TAXI RANK TURN LEFT TO POTSDAM ROAD VIA KOEBERG ROAD TO N1,

PAARL, WORCESTER, LAINGSBURG, BEAUFORT WEST, THREE SISTERS, RICHMOND, MIDDLEBURG, STEYNSBURG, MOLTENO, ELLIOT, UGIE AND RETURN.
V6 DU NOON - TSOLO

FROM DU NOON TAXI RANK TURN LEFT TO POTSDAM ROAD VIA KOEBERG ROAD TO N1, PAARL, WORCESTER, LAINGSBURG, BEAUFORT WEST, GRAAFF REINET, CRADOCK, TARKASTAD, QUEENSTOWN, LADY FRERE, CALA, NQGOBO, ELLIOT, UGIE, MACLEAR, MTHATHA, TSOLO AND RETURN.

V7 DU NOON - MOUNT FLETCHER

FROM DU NOON TAXI RANK TURN LEFT TO POTSDAM ROAD VIA KOEBERG ROAD TO N1, PAARL, WORCESTER, LAINGSBURG, MOLTENO, INDWE, LADY FRERE, CALA, ELLIOT, UGIE, MTHATHA, TSOLO, MACLEAR, MOUNT FLETCHER AND RETURN.
V8 DU NOON - PORT ELIZABETH

FROM DU NOON TAXI RANK TURN LEFT TO POTSDAM ROAD VIA KOEBERG ROAD TO N2, SOMERSET WEST, CALEDON, RIVIERSONDEREND, SWELLENDAM, MOSSELBAY, GEORGE, KNYSNA, PLETTENBERG BAY, PORT ELIZABETH AND RETURN. V9 DU NOON - KING WILLIAMSTOWN

FROM DU NOON TAXI RANK TURN LEFT TO POTSDAM ROAD VIA KOEBERG ROAD TO N1, PAARL, WORCESTER, LAINGSBURG, BEAUFORT WEST, COOKHOUSE, BEDFORD, ADELAIDE, KING WILLIAMSTOWN AND RETURN.

V10 DU NOON - WILLOWVALE

FROM DU NOON TAXI RANK TURN LEFT TO POTSDAM ROAD VIA KOEBERG ROAD TO N1, PAARL, WORCESTER, LAINGSBURG, BEAUFORT WEST, GRAAFF REINET, QUEENSTOWN, SADA, COOKHOUSE, BEDFORD, ADELAIDE, KING WILLIAMSTOWN, PEDDIE, KEI RIVER, BUTTERWORTH, COFIMVABA, TSOMO, NGCOBO, IDUTYWA, WILLOWVALE AND RETURN. V11 DU NOON - STERKSPRUIT

FROM DU NOON TAXI RANK TURN LEFT TO POTSDAM ROAD VIA KOEBERG ROAD TO N1, PAARL, LAINGSBURG, BEAUFORT WEST, RICHMOND, HANOVER, COLESBURG, VENTERSTAD, BURGERDORP, ALIWAL NORTH, STERKSPRUIT AND RETURN.
V12 DU NOON - TAUNG

FROM DU NOON TAXI RANK TURN RIGHT TO POTSDAM ROAD TO N7, MALMESBURY, MORREESBURG, KLAWER, VAN RHYNSDORP, CALVINIA, BRANDVLEI, KEIMOS, UPINGTON, KHATHU, KURUMAN, VRYBURG, TAUNG AND RETURN.
V13 DU NOON - PRETORIA

FROM DU NOON TAXI RANK TURN LEFT TO POTSDAM ROAD VIA KOEBERG ROAD TO N1, PAARL, WORCESTER, LAINGSBURG, BEAUFORT WEST, RICHMOND, HANOVER, COLESBURG, WINBURG, BLOEMFONTEIN, VENTERBURG, KROONSTAD, VANDABUYL PARK, SASOLBURG, JOHANNESBURG, PRETORIA AND RETURN.

OP.8325184. (2) WAYI SIMTEMBILE AFILE SA ID NO 7401155662086. (3) DISTRICT: CAPE TOWN. POSTAL ADDRESS: 96 DOMOCRACY DRIVE, JOE SLOVO, MILNERTON, 7441. (4) NEW APPLICATION. (5) 1 X 15 PASSENGERS. (6) THE CONVEYANCE OF TAXI PASSENGERS. (7) AUTHORITY: V4 V4 DU NOON - MTHATHA

FROM DU NOON TAXI RANK TURN LEFT TO POTSDAM ROAD VIA KOEBERG ROAD TO N1, PAARL, WORCESTER, LAINGSBURG, BEAUFORT WEST, GRAAFF REINET, CRADOCK, TARKASTAD, QUEENSTOWN, LADY FRERE, CALA, NQGOBO, COFIMVABA, TSOMO, NGQAMAKHWE, BUTTERWORTH, CENTANE, WILLOWVALE, IDUTYWA, MTHATHA AND RETURN.

V5 DU NOON - UGIE

FROM DU NOON TAXI RANK TURN LEFT TO POTSDAM ROAD VIA KOEBERG ROAD TO N1, PAARL, WORCESTER, LAINGSBURG, BEAUFORT WEST, THREE SISTERS, RICHMOND, MIDDLEBURG, STEYNSBURG, MOLTENO, ELLIOT, UGIE AND RETURN.
V6 DU NOON - TSOLO

FROM DU NOON TAXI RANK TURN LEFT TO POTSDAM ROAD VIA KOEBERG ROAD TO N1, PAARL, WORCESTER, LAINGSBURG, BEAUFORT WEST, GRAAFF REINET, CRADOCK, TARKASTAD, QUEENSTOWN, LADY FRERE, CALA, NQGOBO, ELLIOT, UGIE, MACLEAR, MTHATHA, TSOLO AND RETURN.

V7 DU NOON - MOUNT FLETCHER

FROM DU NOON TAXI RANK TURN LEFT TO POTSDAM ROAD VIA KOEBERG ROAD TO N1, PAARL, WORCESTER, LAINGSBURG, MOLTENO, INDWE, LADY FRERE, CALA, ELLIOT, UGIE, MTHATHA, TSOLO, MACLEAR, MOUNT FLETCHER AND RETURN.
V8 DU NOON - PORT ELIZABETH

FROM DU NOON TAXI RANK TURN LEFT TO POTSDAM ROAD VIA KOEBERG ROAD TO N2, SOMERSET WEST, CALEDON, RIVIERSONDEREND, SWELLENDAM, MOSSELBAY, GEORGE, KNYSNA, PLETTENBERG BAY, PORT ELIZABETH AND RETURN. V9 DU NOON - KING WILLIAMSTOWN

FROM DU NOON TAXI RANK TURN LEFT TO POTSDAM ROAD VIA KOEBERG ROAD TO N1, PAARL, WORCESTER, LAINGSBURG, BEAUFORT WEST, COOKHOUSE, BEDFORD, ADELAIDE, KING WILLIAMSTOWN AND RETURN.

V10 DU NOON - WILLOWVALE

FROM DU NOON TAXI RANK TURN LEFT TO POTSDAM ROAD VIA KOEBERG ROAD TO N1, PAARL, WORCESTER, LAINGSBURG, BEAUFORT WEST, GRAAFF REINET, QUEENSTOWN, SADA, COOKHOUSE, BEDFORD, ADELAIDE, KING WILLIAMSTOWN, PEDDIE, KEI RIVER, BUTTERWORTH, COFIMVABA, TSOMO, NGCOBO, IDUTYWA, WILLOWVALE AND RETURN. V11 DU NOON - STERKSPRUIT

FROM DU NOON TAXI RANK TURN LEFT TO POTSDAM ROAD VIA KOEBERG ROAD TO N1, PAARL, LAINGSBURG, BEAUFORT WEST, RICHMOND, HANOVER, COLESBURG, VENTERSTAD, BURGERDORP, ALIWAL NORTH, STERKSPRUIT AND RETURN. V12 DU NOON - TAUNG

FROM DU NOON TAXI RANK TURN RIGHT TO POTSDAM ROAD TO N7, MALMESBURY, MORREESBURG, KLAWER, VAN RHYNSDORP, CALVINIA, BRANDVLEI, KEIMOS, UPINGTON, KHATHU, KURUMAN, VRYBURG, TAUNG AND RETURN.

V13 DU NOON - PRETORIA

FROM DU NOON TAXI RANK TURN LEFT TO POTSDAM ROAD VIA KOEBERG ROAD TO N1, PAARL, WORCESTER, LAINGSBURG, BEAUFORT WEST, RICHMOND, HANOVER, COLESBURG, WINBURG, BLOEMFONTEIN, VENTERBURG, KROONSTAD, VANDABUYL PARK, SASOLBURG, JOHANNESBURG, PRETORIA AND RETURN.

119 DU NOON - TABLE VIEW - MELKBOSSTRAND

FROM TAXI RANK DU NOON, LEFT INTO POTSDAM ROAD, RIGHT INTO BLAAUWBERG ROAD THEN RIGHT INTO MARINE DRIVE WHICH BECOMES OTTO DU PLESSIS DRIVE, TILL 6^{TH} AVENUE, MELKBOSSTRAND AND RETURN ALONG THE SAME ROUTE. I20 DU NOON - TABLE VIEW - MELKBOSSTRAND

FROM TAXI RANK DU NOON, LEFT INTO POTSDAM ROAD, RIGHT INTO BLAAUWBERG ROAD, THEN RIGHT INTO MARINE DRIVE, WHICH BECOMES OTTO DU PLESSIS DRIVE TILL 6^{TH} AVENUE, MELKBOSSTRAND, THEN PROCEED ALONG OTTO DU PLESSIS DRIVE, TILL R27 WEST COAST ROAD, PROCEED OVER R27 WEST COAST ROAD, TILL N7

INTERSECTION THEN TURN RIGHT INTO N7, THEN RIGHT INTO POTSDAM ROAD TO DU NOON RANK

I21 DU NOON - MONTAGUE GARDENS

FROM DU NOON TAXI RANK, LEFT INTO POTSDAM ROAD, WHICH BECOMES KOEBERG ROAD, THEN LEFT IN MONTAGUE DRIVE, MONTAGUE GARDENS AND RETURN ALONG THE SAME ROUTE.

F25 DU NOON - BOTHASIG

FROM TAXI RANK IN DU NOON, LEFT INTO POTSDAM ROAD, INTO KOEBERG ROAD, LEFT INTO MONTAGUE DRIVE, LEFT INTO BOSMANSDAM ROAD, LEFT INTO VRYBURGER ROAD TO BOTHASIG SHOPPING CENTRE BOTHASIG AND RETURN ALONG THE SAME ROUTE SUBJECT TO THE CONDITION THAT ON THE FORWARD JOURNEY ONCE THE VEHICLE HAS LEFT DU NOON NO FURTHER PASSENGERS WILL BE PICKED-UP AND ON THE RETURN JOURNEY NO PASSENGERS TO BE DROPPED-OFF BEFORE REACHING DU NOON.

F26 DU NOON - MAITLAND RAILWAY STATION MAITLAND

FROM TAXI RANK IN DU NOON LEFT INTO POTSDAM ROAD, WHICH BECOMES KOEBERG ROAD, ALONG KOEBERG ROAD, LEFT INTO CORONATION ROAD, RIGHT INTO STATION ROAD TO MAITLAND RAILWAY STATION, MAITLAND AND RETURN ALONG THE SAME ROUTE SUBJECT TO THE CONDITION THAT ON THE FORWARD JOURNEY ONCE THE VEHICLE HAS LEFT DU NOON NO FURTHER PASSENGERS WILL BE PICKED UP AND ON THE RETURN JOURNEY NO PASSENGERS TO BE DROPPED OFF BEFORE REACHING DU NOON.

F27 DU NOON - FRANKDALE

FROM TAXI RANK IN DU NOON, LEFT INTO POTSDAM ROAD, LEFT INTO N7, ALONG THE N7, LEFT INTO FRANKDALE AND RETURN ALONG THE SAME ROUTE. SUBJECT TO THE CONDITION THAT ON THE FORWARD JOURNEY, ONCE THE VEHICLE HAS LEFT DU NOON NO FURTHER PASSENGERS WILL BE PICKED UP AND ON THE RETURN JOURNEY NO PASSENGERS TO BE DROPPED OFF BEFORE REACHING DU NOON.

OP.8325185. (2) TSHAKA SIVUYILE S ID NO 7410165809082. (3) DISTRICT: CAPE TOWN. POSTAL ADDRESS: 21 ORCHARD ROAD, DUNOON, MILNERTON, 7441. (4) NEW APPLICATION. (5) 1 X 15 PASSENGERS. (6) THE CONVEYANCE OF TAXI PASSENGERS. (7) AUTHORITY:

V4 V4 DU NOON - MTHATHA

FROM DU NOON TAXI RANK TURN LEFT TO POTSDAM ROAD VIA KOEBERG ROAD TO N1, PAARL, WORCESTER, LAINGSBURG, BEAUFORT WEST, GRAAFF REINET, CRADOCK, TARKASTAD, QUEENSTOWN, LADY FRERE, CALA, NQGOBO, COFIMVABA, TSOMO, NGQAMAKHWE, BUTTERWORTH, CENTANE, WILLOWVALE, IDUTYWA, MTHATHA AND RETURN.

V5 DU NOON - UGIE

FROM DU NOON TAXI RANK TURN LEFT TO POTSDAM ROAD VIA KOEBERG ROAD TO N1, PAARL, WORCESTER, LAINGSBURG, BEAUFORT WEST, THREE SISTERS, RICHMOND, MIDDLEBURG, STEYNSBURG, MOLTENO, ELLIOT, UGIE AND RETURN.

V6 DU NOON - TSOLO

FROM DU NOON TAXI RANK TURN LEFT TO POTSDAM ROAD VIA KOEBERG ROAD TO N1, PAARL, WORCESTER, LAINGSBURG, BEAUFORT WEST, GRAAFF REINET, CRADOCK, TARKASTAD, QUEENSTOWN, LADY FRERE, CALA, NQGOBO, ELLIOT, UGIE, MACLEAR, MTHATHA, TSOLO AND RETURN.

V7 DU NOON - MOUNT FLETCHER

FROM DU NOON TAXI RANK TURN LEFT TO POTSDAM ROAD VIA KOEBERG ROAD TO N1, PAARL, WORCESTER, LAINGSBURG, MOLTENO, INDWE, LADY FRERE, CALA, ELLIOT,

UGIE, MTHATHA, TSOLO, MACLEAR, MOUNT FLETCHER AND RETURN. V8 DU NOON - PORT ELIZABETH

FROM DU NOON TAXI RANK TURN LEFT TO POTSDAM ROAD VIA KOEBERG ROAD TO N2, SOMERSET WEST, CALEDON, RIVIERSONDEREND, SWELLENDAM, MOSSELBAY, GEORGE, KNYSNA, PLETTENBERG BAY, PORT ELIZABETH AND RETURN.

V9 DU NOON - KING WILLIAMSTOWN

FROM DU NOON TAXI RANK TURN LEFT TO POTSDAM ROAD VIA KOEBERG ROAD TO N1, PAARL, WORCESTER, LAINGSBURG, BEAUFORT WEST, COOKHOUSE, BEDFORD, ADELAIDE, KING WILLIAMSTOWN AND RETURN.

V10 DU NOON - WILLOWVALE

FROM DU NOON TAXI RANK TURN LEFT TO POTSDAM ROAD VIA KOEBERG ROAD TO N1, PAARL, WORCESTER, LAINGSBURG, BEAUFORT WEST, GRAAFF REINET, QUEENSTOWN, SADA, COOKHOUSE, BEDFORD, ADELAIDE, KING WILLIAMSTOWN, PEDDIE, KEI RIVER, BUTTERWORTH, COFIMVABA, TSOMO, NGCOBO, IDUTYWA, WILLOWVALE AND RETURN. V11 DU NOON - STERKSPRUIT

FROM DU NOON TAXI RANK TURN LEFT TO POTSDAM ROAD VIA KOEBERG ROAD TO N1, PAARL, LAINGSBURG, BEAUFORT WEST, RICHMOND, HANOVER, COLESBURG, VENTERSTAD, BURGERDORP, ALIWAL NORTH, STERKSPRUIT AND RETURN. V12 DU NOON - TAUNG

FROM DU NOON TAXI RANK TURN RIGHT TO POTSDAM ROAD TO N7, MALMESBURY, MORREESBURG, KLAWER, VAN RHYNSDORP, CALVINIA, BRANDVLEI, KEIMOS, UPINGTON, KHATHU, KURUMAN, VRYBURG, TAUNG AND RETURN.
V13 DU NOON - PRETORIA

FROM DU NOON TAXI RANK TURN LEFT TO POTSDAM ROAD VIA KOEBERG ROAD TO N1, PAARL, WORCESTER, LAINGSBURG, BEAUFORT WEST, RICHMOND, HANOVER, COLESBURG, WINBURG, BLOEMFONTEIN, VENTERBURG, KROONSTAD, VANDABUYL PARK, SASOLBURG, JOHANNESBURG, PRETORIA AND RETURN.

- OP.8325190. (2) WINDWARD COACH CC T/A WINDWARD CHARTERS ID NO 903146623.
- (3) DISTRICT: CAPE TOWN. POSTAL ADDRESS: P.O. BOX 26591, HOUT BAY, 7872.
- (4) NEW APPLICATION. (5) 1 X 28 PASSENGERS. (6) THE CONVEYANCE OF OTHER.
- (7) AUTHORITY:

CHARTER SERVICE

FROM PICK UP POINTS SITUATED WITHIN THE BOUNDREIS OF THE REPUBLIC OF SOUTH AFRICA AND RETURN ALONG THE SAME ROUTE.

OP.8325195. (2) ROSS ASHLEY A ID NO 7108035209083. (3) DISTRICT: CAPE TOWN. POSTAL ADDRESS: 23 JULIANA COURT, HEIDEVELD, ATHLONE, 7764. (4) NEW APPLICATION. (5) 1 X 14 PASSENGERS. (6) THE CONVEYANCE OF OTHER. (7) AUTHORITY:

SCHOLAR SERVICE

THE CONVEYANCE OF LEARNERS FROM THEIR RESIDENCES WHICH IS SITUATED IN HEIDEVELD TO THEIR RESPECTIVE SCHOOL NAMELY HEIDEVELD SENIOR SECONDARY SCHOOL, ST THERESA PRIMARY SCHOOL AND CATHKIN HIGH SCHOOL AND RETURN ALONG THE SAME ROUTE.

TIME TABLE

MORNING: 07H00 - 08H00 AFTERNOON: 15H00 - 16H30

STAFF SERVICE

THE CONVEYANCE OF STAFF FROM THEIR RESIDENCES IN HEIDEVELD TO THEIR RESPECTIVE PLACE OF EMPLOYEMENT NAMELY PALS CLOTHING CORNER OF POLUX AND POLARIS ROAD LANDSDOWNE AND RETURN ALONG THE SAME ROUTE. TIME TABLE

MORNING: 05H00 - 06H30 AFTERNOON: 17H00 - 18H00

CHARTER SERVICE

FROM PICK UP POINTS WITHIN A RADIUS OF 50 KILOMETRES FROM PLACE OF BUSINESS WHICH IS SITUATED AT NO 23 JULIANNA COURT HEIDEVELD TO POINTS WITHIN THE REPUBLIC OF SOUTH AFRICA AND RETURN ALONG THE SAME ROUTE.

OP.8325198. (2) TASANA LUNGISWA L ID NO 7806080895082. (3) DISTRICT: WYNBERG. POSTAL ADDRESS: 6372 GIYO GIYO ROAD, PHILIPPI EAST, 7750. (4) NEW APPLICATION. (5) 1 X 15 PASSENGERS. (6) THE CONVEYANCE OF OTHER. (7) AUTHORITY:

SCHOLAR SERVICE

THE CONVEYANCE OF LEARNERS FROM THEIR RESIDENCES WHICH IS SITUATED AT LOWER CROSS ROADS TO THEIR RESPECTIVE SCHOOL NAMELY MEADOWRIDGE PRIMARY SCHOOL AND RETURN ALONG THE SAME ROUTE.

TIME TABLE

MORNING 07H10 - 07H55 AFTERNOON 13H30 - 15H20

CHARTER SERVICE

FROM PICK UP POINTS WITHINA RADIUS OF 25 KILOMETRES FROM PLACE OF BUSINESS WHICH IS SITUATED AT 6372 GIYOGIYO ROAD LOWER CROSS ROAD TO POINTS WITHIN THE REPUBLIC OF SOUTH AFRICA AND RETURN ALONG THE SAME ROUTE.

OP.8325199. (2) ERASMUS JONATHAN J ID NO 6705165613082. (3) DISTRICT: TULBAGH. POSTAL ADDRESS: PALM STREET 4, TULBAGH, 6820. (4) NEW APPLICATION. (5) 1 X 14 PASSENGERS. (6) THE CONVEYANCE OF OTHER. (7) AUTHORITY:

CHARTER SERVICE

FROM PICK UP POINTS WITHIN A RADIUS OF 30 KILOMETRES FROM PLACE OF BUSINESS WHICH IS SITUATED AT NO 4 PALM STREET, TULBAGH TO POINTS WITHIN THE REPUBLIC OF SOUTH AFRICA AND RETURN ALONG THE SAME ROUTE. SCHOLAR SERVICE

THE CONVEYANCE OF LEARNERS FROM THEIR PLACE OF RESIDENCES SITUATED AT NUWE HELPMEKEER, TULBAGH TO THEIR RESPECTIVE SCHOOL NAMELY WAVEREN HIGH SCHOOL AND RETURN ALONG THE SAME ROUTE.

TIEM TABLE

MORNING 07H00 - 08H00 AFTERNOON 13H00 - 16H30

STAFF SERVICE

THE CONVEYANCE OF STAFF FROM THEIR RESIDENCES WHICH IS SITAUTED AT NUWE HELPMEKEER, TULBAGH TO THEIR PLACE OF EMPLOYMENT NAMELY RHODES FOOD GROUP AND RETURN ALONG THE SAME ROUTE.

TIME TABLE

MORNING 05H00 - 05H50 AFTERNOON 13H00 - 13H50 EVENING 21H00 - 21H50

OP.8325201. (2) DIDIER TOURS AND TRANSFERS ID NO 201105079823. (3) DISTRICT: CAPE TOWN. POSTAL ADDRESS: 802 LYNWOL COURT, 13 HOPE STREET, GARDENS, 8001. (4) NEW APPLICATION. (5) 1 X 6 PASSENGERS. (6) THE CONVEYANCE OF TOURISTS. (7) AUTHORITY:

TOURIST SERVICE

FROM PICK UP POINTS WITHIN A RADIUS OF 50 KILOMETRES FROM PLACE OF BUSINESS WHICH IS SITUATED AT NO 802 LYNWOL COURT 13 HOPE STREET, GARDENS 8001 CAPE TOWN TO POINTS WITHIN THE WESTERN CAPE AND RETURN ALONG THE SAME ROUTE.

OP.8325202. (2) DIDIER TOURS AND TRANSFERS ID NO 201105079823. (3) DISTRICT: CAPE TOWN. POSTAL ADDRESS: 802 LYNWOL COURT, 13 HOPE STREET, GARDENS, 8001. (4) NEW APPLICATION. (5) 1 X 13 PASSENGERS. (6) THE CONVEYANCE OF TOURISTS. (7) AUTHORITY: TOURIST SERVICE

SEE APPLICATION NUMBER 8325201 FOR DETAILED ROUTE DESCRIPTION OP.8325203. (2) DIDIER TOURS AND TRANSFERS ID NO 201105079823. (3) DISTRICT: CAPE TOWN. POSTAL ADDRESS: 802 LYNWOL COURT, 13 HOPE STREET, GARDENS, 8001. (4) NEW APPLICATION. (5) 1 X 6 PASSENGERS. (6) THE CONVEYANCE OF TOURISTS. (7) AUTHORITY: TOURIST SERVICE

SEE APPLICATION NUMBER 8325201 FOR DETAILED ROUTE DESCRIPTION

OP.8325269. (2) LEHATA LIYEMISA LENNOX LL ID NO 6502045650081. (3) DISTRICT: BELLVILLE. POSTAL ADDRESS: P.O. BOX 46, KRAAIFONTEIN, 7569. (4) ADDITIONAL AUTHORITY, PERMIT NO. 508512/8 FROM LEHATA LIYEMISA LENNOX LL (15 X PASSENGERS, DISTRICT: BELLVILLE). (5) 1 X 15 PASSENGERS. (6) THE CONVEYANCE OF TAXI PASSENGERS. (7) AUTHORITY:

Permit No. 508512/8

1 BELLVILLE - DURBANVILLE

F77 BELLVILLE - MITCHELLS PLAIN

602 BELLVILLE - WELGEMOED

007 PETTAITTE - METGEWOEL

40 BELLVILLE - WALLACEDENE

175 BELLVILLE - EVERSDAL

H57 BELLVILLE - WORCESTER

P54 BELLVILLE - CAPE GATE MALL

ADDITIONAL AUTHORITY

G30 BELLVILLE - UMTATA

FROM TAXI RANK AT BELLVILLE IN CHARL MALAN STREET RIGHT INTO VOORTREKKER STREET LEFT ONTO R300 RIGHT ONTO N1 ALONG N1 PROCEED UNTIL BEAUFORT WEST

RIGHT ONTO R61 ALONG R61 AND PROCEED UNTIL ABERDEEN LEFT ONTO R57 AND PROCEED UNTI GRAAF-REINET RIGHT ONTO R62 ALONG R61 UNTIL TAXI RANK AT UMTATA AND RETURN ALONG THE SAME ROUTE.

J23 BELLVILLE - EAST LONDON

FROM BELLVILLE TAXI RANK INTO CHARL MALAN, RIGHT VOORTREKKER ROAD, RIGHT R300, LEFT N2, PROCEED ON N2 PAST SOMERST WEST, GRABOUW, CALEDON, RIVIERSONDEREND, RIVERSDAL, MOSSEL BAY, GEORGE, KNYSNA, PLETTENBERG BAY, HUMANSDORP, PORT ELIZABETH, GRAHAMSTOWN INTO R72, ALONG R72 TO TAXI RANK IN EAST LONDON AND RETURN ALONG THE SAME ROUTE.

N73 BELLVILLE - DU NOON

FROM BELLVILLE TAXI RANK INTO CHARL MALAN LEFT INTO VOORTREKKER RIGHT INTO DURBAN ROAD INTO FRANS CONRADIE INTO MCINTYRE, INTO PLATTEKLOOF ROAD INTO POTSDAM INTO DU NOON TAXI RANK AND RETURN ALONG THE SAME ROUTE. 2 BELLVILLE - NYANGA

FROM TAXI RANK AT BELLVILLE, RIGHT INTO CHARL MALAN STREET, RIGHT INTO BELLRAIL ROAD, RIGHT INTO MODDERDAM ROAD, LEFT INTO BORCHARDS QUARRY ROAD, RIGHT INTO NY 108, LEFT INTO OWEN ROAD, LEFT INTO MILLERS ROAD, RIGHT INTO ZWELITSHA DRIVE, RIGHT INTO SITHANDATHU ROAD TO NYANGA TAXI RANK AND RETURN ALONG THE SAME ROUTE.

P55 BELLVILLE - TYGER VALLEY MALL VIA TYGER WATERFRONT

FROM BELLVILLE PUBLIC TRANSPORT INTERCHANGE, LEFT INTO BELLRAIL ROAD, RIGHT INTO CHARL MALAN, LEFT VOORTREKKER ROAD, RIGHT INTO DURBAN ROAD, LEFT INTO BILL BEZUIDENHOUT, RIGHT INTO FRANS CONRADIE, (DROP OFF ONLY AT WOODBRIDGE SHOPPING CENTRE AND TYGER WATERFRONT AREA, RIGHT INTO TYGER VALLEY MALL AND RETURN ALONG THE SAME ROUTE.

4 BELLVILLE - MOWBRAY

FROM THE TAXI RANK AT BELLVILLE, RIGHT INTO CHARL MALAN STREET, RIGHT INTO BELLRAIL ROAD, RIGHT INTO MODDERDAM ROAD WHICH BECOMES DUINEFONTEIN ROAD, RIGHT INTO KLIPFONTEIN ROAD, ALONG KLIPFONTEIN ROAD WHICH BECOMES DURBAN ROAD TO TAXI RANK AT MOWBRAY RAILWAY STATION AND RETURN ALONG THE SAME ROUTE.

405 BELLVILLE - BLOEKOMBOS

FROM BELLVILLE TAXI RANK BELLVILLE, INTO CHARL MALAN STREET, RIGHT INTO VOORTREKKER ROAD, LEFT INTO OLD PAARL ROAD, RIGHT INTO BOTFONTEIN ROAD, LEFT INTO BOESAK STREET, RIGHT INTO FIRST GATE AT WALLACEDENE, INTO SECOND GATE AT BLOEKOMBOS AND RETURN ALONG THE SAME ROUTE.

R93 BELLVILLE - MALMESBURY

FROM BELLVILLE STATION TRANSPORT INTERCHANGE OFF BELLRAIL ROAD, LEFT INTO BELLRAIL ROAD, RIGHT INTO CARL MALAN STREET LEFT INTO VOORTREKKER ROAD, RIGHT INTO DURBAN ROAD (NO PICK AND DROP OFFS) LEFT ONTO N1 OFF-RAMP ONTO THE N1 PROCEED ALONG THE N1 RIGHT ONTO N7 OFF-RAMP PROCEED STRAIGHT ALONG THE N7 TOWARDS MALMESBURY TAXI RANK AND RETURN ALONG THE SAME ROUTE.

R94 BELLVILLE - ROBERTSON

FROM BELLVILLE STATION TRANSPORT INTERCHANGE OFF BELLRAIL ROAD, LEFT INTO BELLRAIL ROAD, RIGHT INTO CHARL MALAN STREET, LEFT INTO VOORTREKKER ROAD, RIGHT INTO DURBAN ROAD (NO PICK UP & DROP OFFS) RIGHT ONTO N1 OFF-RAMP ONTO THE N1 VIA HOOG STREET, LEFT INTO HOOG STREET VIA WORCESTER VIA R60 RIGHT INTO ROBERTSON TAXI RANK AND RETURN ALONG THE SAME ROUTE.

N88 BELLVILLE - ROBERTSON VIA ASHTON

FROM BELLVILLE INTERCHANGE, VOORTREKKER, RIGHT DURBAN ROAD VIA N1, PAARL, WORCESTER, ROBERTSON, MONTAGUE TO ASHTON TAXI RANK AND RETURN ALONG THE SAME ROUTE.

K92 BELLVILLE - STELLENBOSCH

FROM BELLVILLE INTERCHANGE LEFT INTO MODDERDAM ROAD, RIGHT INTO VOORTREKKER ROAD, THAT BECOMES STRAND STREET, LEFT INTO LABELLA ROAD, RIGHT INTO BOTTELARY ROAD, RIGHT INTO R304, JOINS BIRD ROAD, TO TAXI RANK AND RETURN ALONG THE SAME ROUTE.

U58 BELLVILLE - VILLIERSDORP

FROM BELLVILLE STATION TRANSPORT, RIGHT INTO BELLRAIL ROAD, LEFT INTO ROBERT SOBUKWE ROAD, RIGHT INTO VOORTREKKER ROAD WHICH BECOMES STRAND ROAD, WHICH BECOMES VAN RIEBEECK ROAD (R102) LEFT ONTO THE N2 PROCEED STRAIGHT ALONG THE N2 TO GRABOUW TO VILLIERSDORP AND RETURN ALONG THE SAME ROUTE.

U59 BELLVILLE - MOORREESBURG

FROM BELLVILLE STATION TRANSPORT, LEFT INTO BELLRAIL ROAD, RIGHT CHARL MALAN, LEFT INTO VOORTREKKER ROAD, RIGHT INTO DURBAN ROAD, LEFT ONTO N1 OFF- RAMP ONTO N1 PROCEED STRAIGHT ALONG THE N1, RIGHT ONTO N7 OFF- RAMP ONTO THE N7 PROCEED STRAIGHT ALONG THE N7 TO MALMESBURY TO MOORREESBURG AND RETURN ALONG THE SAME ROUTE.

P72 BELLVILLE - SOMARA

FROM BELLVILLE INTERCHANGE RIGHT INTO BELLRAIL ROAD, MODDERDAM ROAD, LEFT INTO BORCHARDS QUARRY, RIGHT MILLER N5, RIGHT NY 6, LEFT NY 108, LET NY 1, RIGHT LANSDOWNE LEFT IN DUINEFONTEIN EXT, LEFT INTO VANGUARD DRIVE, LEFT INTO OLIVER TAMBO DRIVE TO RANK AND RETURN ALONG THE SAME ROUTE. P51 BELLVILLE - LANGA

FROM BELLVILLE TAXI RANK, CHARL MALAN STREET, LEFT VOORTREKKER ROAD, LEFT VANGUARD DRIVE, RIGHT TO LANGA TAXI RANK AND RETURN ALONG THE SAME ROUTE. P56 BELLVILLE - VREDEKLOOF

FROM BELLVILLE PUBLIC TRANSPORT INTERCHANGE, BELLRAIL ROAD, LEFT MODDERDAM ROAD, RIGHT VOORTREKKER ROAD, LEFT INTO OLD PAARL, LEFT INTO BILL BEZUIDENHOUT, RIGHT INTO SUIKERBOSSIE ROAD, LEFT INTO OLD OAK, RIGHT INTO EVERSDAL/STELLENRYK, RIGHT INTO DE BRON, RIGHT INTO VREDEKLOOF, LEFT INTO BOULEVARD ROAD, RIGHT INTO DE BRON ROAD AND RETURN ALONG THE SAME ROUTE.

K91 BELLVILLE - GEORGE

FROM BELLVILLE INTERCHANGE, RIGHT INTO VOORTREKKER ROAD, R300, N2, SOMERSET WEST, GRABOUW, CALEDON, HEIDELBERG, MOSSEL BAY TO GEORGE TAXI RANK AND RETURN ALONG THE SAME ROUTE.

124 BELLVILLE - CAPE TOWN

FROM TAXI RANK IN SUID STREET BELLVILLE, RIGHT INTO CHARL MALAN STREET, LEFT INTO VOORTREKKER ROAD, ALONG VOORTREKKER ROAD THROUGH PAROW, GOODWOOD, MAITLAND AND SALT RIVER, INTO RUSSEL STREET, RIGHT INTO SIR LOWRY ROAD, RIGHT INTO OSWALD PIROW STREET TO TOP DECK CAPE TOWN RAILWAY STATION CAPE TOWN AND RETURN ALONG THE SAME ROUTE. (DROP-OFF ONLY) M42 BELLVILLE - EAST LONDON

FROM BELLVILLE VIA PAARL, WORCESTER, TOUWSRIVER, LAINGSBURG, LEEU GAMKA,

BEAUFORT WEST, ABERDEEN, PEARSTON, SOMERSET EAST, COOKHOUSE, ADELAIDE, FORT BEAUFORT, ALICE, MIDDELDRIFT, KEISKAMMAHOEK, KING WILLIAM'S TOWN, BISHO TO EAST LONDON AND RETURN ALONG THE SAME ROUTE.

T7 BELLVILLE - STERKSPRUIT

FROM BELLVILLE STATION TRANSPORT INTERCHANGE OFF BELLRAIL ROAD, LEFT INTO BELLRAIL ROAD, RIGHT INTO CHARL MALAN STREET, LEFT INTO VOORTREKKER ROAD, RIGHT INTO DURBAN ROAD, (NO PICK UP AND DROP OFFS) RIGHT ONTO N1 OFF-RAMP ONTO THE N1, VIA PAARL, WORCESTER, LAINGSBURG, BEAUFORT WEST, THREE SISTERS, RICHMOND, HANOVER, VENTERSTAD, BURGERSDORP, ALIWAL NORTH TO STERKSPRUIT AND RETURN ALONG THE SAME ROUTE.

T11 BELLVILLE - MATATIELE

FROM BELLVILLE STATION TRANSPORT INTERCHANGE OFF BELLRAIL ROAD, LEFT INTO BELLRAIL ROAD, RIGHT INTO CHARL MALAN STREET, LEFT INTO VOORTREKKER ROAD, RIGHT INTO DURBAN ROAD, (NO PICK UP AND DROP OFFS) RIGHT ONTO N1 OFF-RAMP ONTO THE N1, VIA PAARL, WORCESTER, LAINGSBURG, BEAUFORT WEST, THREE SISTERS, RICHMOND, HANOVER, MIDDELBURG, STEYNSBURG, MOLTENO, DORDRECHT, ELLIOT, UGIE, MACLEAR, MOUNT FLETCHER TO MATATIELE AND RETURN ALONG THE SAME ROUTE.

T12 BELLVILLE - CALA

FROM BELLVILLE STATION TRANSPORT INTERCHANGE OFF BELLRAIL ROAD, LEFT INTO BELLRAIL ROAD, RIGHT INTO CHARL MALAN STREET, LEFT INTO VOORTREKKER ROAD, RIGHT INTO DURBAN ROAD, (NO PICK UP AND DROP OFFS) RIGHT ONTO N1 OFF-RAMP ONTO THE N1, VIA PAARL, WORCESTER, LAINGSBURG, BEAUFORT WEST, ABERDEEN, GRAAF REINET, CRADOCK, TARKASTAD, QUEENSTOWN, LADY FRERE TO CALA AND RETURN ALONG THE SAME ROUTE.

T13 BELLVILLE - WILLOWVALE

FROM BELLVILLE STATION TRANSPORT INTERCHANGE OFF BELLRAIL ROAD, LEFT INTO BELLRAIL ROAD, RIGHT INTO CHARL MALAN STREET, LEFT INTO VOORTREKKER ROAD, RIGHT INTO DURBAN ROAD, (NO PICK UP AND DROP OFFS) RIGHT ONTO N1 OFF-RAMP ONTO THE N1, VIA PAARL, WORCESTER, LAINGSBURG, BEAUFORT WEST, ABERDEEN, GRAAF REINET, CRADOCK, TARKASTAD, QUEENSTOWN, COFIMVABA, TSOMO, NGQAMAKWE, CENTANE TO WILLOWVALE AND RETURN ALONG THE SAME ROUTE.

T3 BELLVILLE - MATATIELE

FROM BELLVILLE STATION TRANSPORT INTERCHANGE OFF BELLRAIL ROAD, LEFT INTO BELLRAIL ROAD, RIGHT INTO CHARL MALAN STREET, LEFT INTO VOORTREKKER ROAD, RIGHT INTO DURBAN ROAD, (NO PICK UP AND DROP OFFS) RIGHT ONTO N1 OFF-RAMP ONTO THE N1 VIA PAARL, WORCESTER, LAINGSBURG, BEAUFORT WEST, ABERDEEN, GRAAFF REINET, MIDDELBURG, STEYNSBURG, MOLTENO, DORDRECHT, INDWE, ELLIOT, UGIE, MACLEAR, MOUNT FLETCHER TO MATATIELE AND RETURN ALONG THE SAME ROUTE.

T4 BELLVILLE - MATATIELE

FROM BELLVILLE STATION TRANSPORT INTERCHANGE OFF BELLRAIL ROAD, LEFT INTO BELLRAIL ROAD, RIGHT INTO CHARL MALAN STREET, LEFT INTO VOORTREKKER ROAD, RIGHT INTO DURBAN ROAD, (NO PICK UP AND DROP OFFS) RIGHT ONTO N1 OFF-RAMP ONTO THE N1, VIA PAARL, WORCESTER, LAINGSBURG, BEAUFORT WEST, ABERDEEN, GRAAFF REINET, CRADOCK, TARKASTAD, QUEENSTOWN, LADY FRERE, CALA, ELLIOT, UGIE, MACLEAR, MOUNT FLETCHER TO MATATIELE AND RETURN ALONG THE SAME ROUTE.

T5 BELLVILLE - UMTATA

FROM BELLVILLE STATION TRANSPORT INTERCHANGE OFF BELLRAIL ROAD, LEFT INTO BELLRAIL ROAD, RIGHT INTO CHARL MALAN STREET, LEFT INTO VOORTREKKER ROAD,

RIGHT INTO DURBAN ROAD, (NO PICK UP AND DROP OFFS) RIGHT ONTO N1 OFF-RAMP ONTO THE N1, VIA PAARL, WORCESTER, LAINGSBURG, BEAUFORT WEST, ABERDEEN, GRAAFF REINET, MIDDELBURG, STEYNSBURG, CRADOCK, SADA, QUEENSTOWN, LADY FRERE, COFIMVABA, TSOMO, ENGCOBO, DORDRECHT, INDWE, UGIE, MACLEAR, TSOLO, QUMBU, MOUNT FRERE, MOUNT FLETCHER, MATATIELE, KOKSTAD, PEARSTON, ADELAIDE, FORT BEAUFORT, ALICE, PEDDIE, KING WILLIAMSTOWN, EAST LONDON, BUTTERWORTH, CENTANE, IDUTYWA, WILLOWVALE TO UMTATA AND RETURN ALONG THE SAME ROUTE.

K90 BELLVILLE - KING WILLIAM'S TOWN

FROM BELLVILLE - INTERCHANGE INTO CHARL MALAN (RT) VOORTREKKER ROAD (LT) R300 - (RT) N1 PROCEED OVER N1 PAST PAARL, WORCESTER, DE DOORNS, TOUWSRIVER, LAINGSBURG, BEAUFORT WEST, (RT) INTO R61 PAST ABERDEEN, GRAAFF REINET, PROCEED PAST BEDFORD, ADELAIDE, FORT BEAUFORT, PROCEED OVER R63 TURN - (LT) HIGH STREET TO ALICE TAXI RANK. (LT) R63 TO KEISKAMMAHOEK TAXI RANK OPPOSITE POST OFFICE, PROCEED WITH R352 TO TANDALA - (LT) N2. PROCEED ALONG N2 (RT) TO WELLINGTON STREET TO KING

WILLIAM'S TOWN TAXI RANK AND RETURN ALONG THE SAME ROUTE.

T6 BELLVILLE - KING WILLIAMS TOWN

FROM BELLVILLE STATION TRANSPORT INTERCHANGE OFF BELLRAIL ROAD, LEFT INTO BELLRAIL ROAD, RIGHT INTO CHARL MALAN STREET, LEFT INTO VOORTREKKER ROAD, RIGHT INTO DURBAN ROAD, (NO PICK UP AND DROP OFFS) RIGHT ONTO N1 OFF-RAMP ONTO THE N1, VIA PAARL, WORCESTER, LAINGSBURG, BEAUFORT WEST, ABERDEEN, GRAAFF REINET, CRADOCK, TARKASTAD, QUEENSTOWN, CATHACART, STUTTERHEIM TO KING WILLIAMS TOWN AND RETURN ALONG THE SAME ROUTE.

T8 BELLVILLE - LADY FRERE

FROM BELLVILLE STATION TRANSPORT INTERCHANGE OFF BELLRAIL ROAD, LEFT INTO BELLRAIL ROAD, RIGHT INTO CHARL MALAN STREET, LEFT INTO VOORTREKKER ROAD, RIGHT INTO DURBAN ROAD, (NO PICK UP AND DROP OFFS) RIGHT ONTO N1 OFF-RAMP ONTO THE N1, VIA PAARL, WORCESTER, LAINGSBURG, BEAUFORT WEST, ABERDEEN, GRAAFF REINET, CRADOCK, TARKASTAD, QUEENSTOWN TO LADY FRERE AND RETURN ALONG THE SAME ROUTE.

T10 BELLVILLE - IDUTYWA

FROM BELLVILLE STATION TRANSPORT INTERCHANGE OFF BELLRAIL ROAD, LEFT INTO BELLRAIL ROAD, RIGHT INTO CHARL MALAN STREET, LEFT INTO VOORTREKKER ROAD, RIGHT INTO DURBAN ROAD, (NO PICK UP AND DROP OFFS) RIGHT ONTO N1 OFF-RAMP ONTO THE N1, VIA PAARL, WORCESTER, LAINGSBURG, BEAUFORT WEST, ABERDEEN, GRAAFF REINET, CRADOCK, TARKASTAD, QUEENSTOWN, COFIMVABA, TSOMO, NGQAMAKWE, BUTTERWORTH TO IDUTYWA AND RETURN ALONG THE SAME ROUTE. Q74 BELLVILLE - CERES

~

FROM BELLVILLE TAXI RANK CHARL MALAN ROAD, VOORTREKKER ROAD, R300, N1, KLAPMUTS ROAD TO WELLINGTON ROAD, R303 PAST HERMON, TULBAGH, WOLSELY TO CERES AND RETURN ALONG THE SAME ROUTE. DROP OFF ONLY.
BELLVILLE - VREDENDAL

FROM BELLVILLE TAXI RANK JOIN DURBAN ROAD, PASS DURBANVILLE TO N7, MALMESBURY, MOORREESBURG, PIKETBERG, CITRUSDAL, CLANWILLIAM, KLAWER TO VREDENDAL AND RETURN ALONG THE SAME ROUTE.

Q56 BELLVILLE - LOWER CROSS ROADS

FROM BELLVILLE INTERCHANGE MODDERDAM ROAD LEFT STELLENBOSCH ROAD RIGHT TO M171 TO SYMPHONY WAY TURN LEFT NONDLWANA ROAD NTLOYIYA ROAD RIGHT QAQNZI STREET LEFT TO LOWER CROSS ROADS TAXI RANK.

J33 BELLVILLE - CENTURY CITY VIA N1

FROM BELLVILLE TAXI RANK INTO SOUTH STREET, RIGHT INTO DURBAN ROAD, LEFT ONTO N1 FREEWAY, LEFT INTO SABLE ROAD, RIGHT INTO RATANGA ROAD AND RIGHT INTO CENTURY CITY TAXI RANK AND RETURN ALONG THE SAME ROUTE.

F43 BELLVILLE - ATLANTIS

FROM TAXI RANK AT BELLVILLE RAILWAY STATION BELLVILLE, INTO SOUTH ROAD, RIGHT INTO DURBAN ROAD, ALONG DURBAN ROAD WHICH BECOMES WILLIE VAN SCHOOR ROAD, ALONG WILLIE VAN SCHOOR ROAD WHICH BECOMES DURBANVILLE ROAD, ALONG DURBANVILLE ROAD, AT CIRCLE IN DURBANVILLE INTO KOEBERG ROAD, INTO ADDERLEY STREET, INTO R304, ALONG R304 TO ATLANTIS, LEFT INTO REYGERSDAL ROAD, RIGHT INTO WESFLEUR CIRCLE, LEFT INTO TAXI RANK AT WESFLEUR ATLANTIS AND RETURN ALONG THE SAME ROUTE.

H56 BELLVILLE - HERMANUS

FROM TAXI RANK AT BELLVILLE CHARL MALAN STREET RIGHT INTO VOORTREKKER STREET RIGHT INTO R300 LEFT INTO N2 ALONG N2 TO SOMERSET WEST, GRABOUW, BOTRIVER LEFT INTO HAWSTON, ZWELIHLENA HERMANUS TAXI RANK AND RETURN ALONG THE SAME ROUTE.

U61 BELLVILLE - BONNIEVALE

FROM BELLVILLE STATION TRANSPORT, LEFT INTO BELLRAIL ROAD, RIGHT CHARL MALAN, LEFT INTO VOORTREKKER ROAD, RIGHT INTO DURBAN ROAD, RIGHT ONTO N1 OFF - RAMP ONTO N1 PROCEED STRAIGHT ALONG THE N1 TO PAARL, WORCESTER, ROBERTSON PAST ASHTON TURN RIGHT TO BONNIEVALE AND RETURN ALONG THE SAME ROUTE.

U64 BELLVILLE - DURBAN

FROM BELLVILLE STATION TRANSPORT, LEFT INTO BELLRAIL ROAD, RIGHT CHARL MALAN, LEFT INTO VOORTREKKER ROAD, RIGHT INTO DURBAN ROAD, RIGHT ONTO N1 OFF - RAMP ONTO N1 PROCEED STRAIGHT ALONG THE N1 TO PAARL, WORCESTER, LAINGSBURG, BEAUFORT WEST, RICHMOND, HANOVER, MIDDELBURG, STEYNSBURG, MOLTENO, DODRECHT, INDWE, ELLIOT, UGIE, MACLEAR, MOUNT FLETCHER, MATATIELE, KOKSTAD TO DURBAN AND RETURN ALONG THE SAME ROUTE.

BELLVILLE - POLOKWANE - VIA JOHANNESBURG

FROM BELLVILLE DURBAN ROAD TO N1, PAARL, WORCESTER, LAINGSBURG, BEAUFORT WEST, THREE SISTERS, RICHMOND, HANOVER, COLSEBURG, BLOEMFONTEIN, KROONSTAD, JOHANNESBURG, PRETORIA TO POLOKWANE AND RETURN ALONG THE SAME ROUTE.

BELLVILLE - PORT ELIZABETH

FROM BELLVILLE TAXI RANK INTO CHARL MALAN, RIGHT VOORTREKKER ROAD, RIGHT R300, LEFT N2, PROCEED ON N2 PAST SOMERST WEST, GRABOUW, CALEDON, RIVIERSONDEREND, RIVERSDAL, MOSSEL BAY, GEORGE, KNYSNA, PLETTENBERG BAY HUMANSDORP, UITENHAGE TO PORT ELIZABETH AND RETURN ALONG THE SAME ROUTE. BELLVILLE - EAST LONDON

FROM BELLVILLE INTERCHANGE INTO CHARL MALAN STREET INTO VOORTREKKER ROAD, LEFT INTO R300, INTO THE N1 PASS PAARL, WORCESTER, LAINGSBURG, BEAUFORT WEST TO GRAAF REINET, RIGHT TO PORT ELIZABETH THROUGH JANSENVILLE, SOMERSET EAST, ADELAIDE FORT BEAUFORT, MADALA, ALICE, KING WILLIAMS TOWN TO EAST LONDON AND RETURN ALONG THE SAME ROUTE.

BELLVILLE - GRAHAMSTOWN

FROM BELLVILLE JOIN VOORTREKKER ROAD, RIGHT INTO R300, LEFT INTO N2, PAST SOMERSET WEST, GRABOUW, BOTRIVER, ALONG THE N2 PAST CALEDON, RIVIERSONDEREND, RIVERSDALE, ABBERTINIA, MOSSELBAY, GEORGE, SEDGEFIELD,

KYNSNA, PLETTENBERG BAY, HUMANSDORP, UITENHAGE TO PORT ELIZABETH, ALONG THE N2 TO GRAHAMSTOWN AND RETURN ALONG THE SAME ROUTE.

K57 BELLVILLE - LOWER CROSS ROADS

FROM TAXI RANK AT BELLVILLE RIGHT INTO CHARL MALAN STREET RIGHT INTO BELRAIL ROAD RIGHT INTO MODDERDAM ROAD LEFT INTO BORCHARDS QUARRY ROAD RIGHT INTO NY108 LEFT INTO OWEN ROAD LEFT INTO M5 DRIVE PROCEED TO PHILLIPI NGULUBE ROAD LEFT SYMPHONY ROAD PROCEED RIGHT STOCK ROAD LEFT NGWEBEBA ROAD AND RETURN THE SAME ROUTE.

601 BELLVILLE - WELGEMOED

FROM TAXI RANK AT BELLVILLE, INTO STATION ROAD, RIGHT INTO DURBAN ROAD, LEFT INTO AJ WEST ROAD, LEFT INTO MARKET STREET, RIGHT INTO LANDROS STREET, LEFT INTO VOORTREKKER ROAD, RIGHT INTO LINCOLN AVENUE, LEFT INTO FRANS CONRADIE DRIVE, RIGHT INTO MIKE PIENAAR DRIVE, LEFT AT KARL BREMER TO DROP-OFF AND PICK-UP, LEFT INTO MIKE PIENAAR, INTO JIP DE JAGER DRIVE, RIGHT INTO VAN RIEBEECKHOF ROAD TO WELGEDACHT, WELGEMOED TO DROP-OFF AND PICK-UP ONLY AND RETURN ALONG THE SAME ROUTE.

OP.8325281. (2) VELEM ZOLILE FREDDY ZF ID NO 7404125795085. (3) DISTRICT: WORCESTER. POSTAL ADDRESS: P.O. BOX 1134, WORCESTER, 6850. (4) NEW APPLICATION. (5) 1 X 16 PASSENGERS. (6) THE CONVEYANCE OF TAXI PASSENGERS. (7) AUTHORITY:

629 WORCESTER - WORCESTER

FROM TAXI RANK IN MUNNIKS ENGINE CENTRE AT GREY STREET WORCESTER TO POINTS WITHIN THE MUNICIPALITY OF WORCESTER AND RETURN TO MUNNIKS ENGINE CENTRE WORCESTER.

A87 WORCESTER - BELLVILLE

FROM TAXI RANK AT TULBACH STREET INTO TRAPPE STREET RIGHT INTO TRAPPE STREET TILL N1 INTERSECTION LEFT ONTO N1 ALONG N1 THROUGH THE TUNNEL TILL BELLVILLE/DURBANVILLE TURN OFF LEFT INTO INTO DURBAN ROAD ALONG DURBAN ROAD LEFT INTO STASIE ROAD TILL TAXI RANK AT BELLVILLE AND RETURN ALONG THE SAME ROUTE.

972 WORCESTER - WORCESTER

FROM TAXI RANK AT MUNNIKENJIN CENTRE WORCESTER TO BLOCHS INTO DURBAN STREET TO OK BAZAARS INTO MAIN STREET INTO GREY STREET LEFT INTO ALLISTER ROAD STRAIGHT INTO WEST MINISTER STREET LEFT INTO EXCELSIOR ROAD RIGHT INTO FISCHER STREET RIGHT INTO MARK STREET RIGHT INTO DANIEL STREET LEFT INTO SPRINGVELD STREET LEFT NEETLING STREET LEFT INTO HUYSTEEN STREET RIGHT INTO VILJOEN STREET LEFT INTO HOOG STREET AND RETURN TO MUNNIKSENJIN CENTRE RETURN INTO DURBAN STREET DOWN INTO LE SEUER STREET RIGHT INTO SAMPSON STREET INTO VILLIERSDORP ROAD RIGHT INTO ALBATROS STREET LEFT INTO VILLIERSDORP ROAD RIGHT INTO DURBAN STREET AND RETURN TO MUNNIKSENJIN CENTRE.

OP.8325292. (2) SIPHANGO ZWELANDILE Z ID NO 7101046009089. (3) DISTRICT: WYNBERG. POSTAL ADDRESS: B968B, SITE C, KHAYELITSHA, 7784. (4) NEW APPLICATION. (5) 1 X 15 PASSENGERS. (6) THE CONVEYANCE OF TAXI PASSENGERS. (7) AUTHORITY:

E79 KUWAIT - HARARE

FROM TAXI RANK IN SITE C KUWAIT, LEFT INTO SOLOMON TSHUKU STREET, LEFT INTO MAPHONGWANA AVENUE, RIGHT INTO LANSDOWNE ROAD, INTO LUZUKO AND DRIFTSAND, INTO OLD FAURE ROAD, BACK INTO LANSDOWNE ROAD, RIGHT INTO MEW

WAY, LEFT INTO PAMA ROAD, RIGHT INTO KUSANA ROAD, RIGHT INTO MAKABENI ROAD, LEFT INTO SPINE ROAD, LEFT INTO NTLAZANE ROAD, RIGHT INTO STEVE BIKO ROAD, LEFT INTO BUKWAYO ROAD, RIGHT INTO NCUMO ROAD, RIGHT INTO FUNZA STREET, INTO KUYASA, INTO WALTER SISULU ROAD, INTO MAKAYA OSCAR MPETHA, INTO TAMBO ROAD, INTO BATANDWA NDONDO ROAD TO HARARE AND RETURN ALONG THE SAME ROUTE.

E80 KUWAIT - MAKAZA

FROM TAXI RANK IN SITE C KUWAIT, LEFT INTO SOLOMON TSHUKU STREET, LEFT INTO MAPHONGWANA AVENUE, RIGHT INTO LANSDOWNE ROAD, INTO LUZUKO AND DRIFTSAND, INTO OLD FAURE ROAD, BACK INTO LANSDOWNE ROAD, RIGHT INTO MEW WAY, LEFT INTO PAMA ROAD, RIGHT INTO KUSANA ROAD, RIGHT INTO MAKABENI ROAD, LEFT INTO SPINE ROAD, INTO LWANDLE DRIVE, INTO ALBERTINA SISULU, INTO MONGEZI ROAD, INTO LAWULO, RIGHT INTO LANSDOWNE ROAD, INTO TUTU AVENUE, RIGHT INTO LINDELA ROAD TO MAKAZA AND RETURN ALONG THE SAME ROUTE.

E81 KUWAIT - MACASSAR

FROM TAXI RANK IN SITE C KUWAIT, RIGHT INTO SOLOMON TSHUKU STREET, LEFT INTO LANSDOWNE ROAD, RIGHT INTO MEW WAY, LEFT INTO PAMA ROAD, LEFT INTO BONGA DRIVE (M45), INTO SULANI DRIVE, INTO NYATHI AVENUE, INTO LANSDOWNE ROAD, RIGHT INTO FUKUTHA ROAD, INTO CEKECHA ROAD TO MACASSAR AND RETURN ALONG THE SAME ROUTE.

7 KHAYELITSHA - WYNBERG

FROM SITE C KHAYELITSHA VIA LANSDOWNE ROAD, INTO WETTON ROAD, LEFT INTO MORON ROAD TO TAXI RANK AT WYNBERG RAILWAY STATION AND RETURN AS FOLLOWS: INTO CHURCH STREET, RIGHT INTO EGHAM ROAD, RIGHT INTO WETTON ROAD, INTO LANSDOWNE ROAD TO SITE C KHAYELITSHA.

131 KHAYELITSHA - CLAREMONT

FROM TAXI RANK AT KHAYELITSHA, LEFT INTO LANSDOWNE ROAD, ALONG LANSDOWNE ROAD, RIGHT INTO JAN SMUTS DRIVE, LEFT INTO TURFHALL ROAD, RIGHT INTO PRINCE ARTHUR ROAD, LEFT INTO LANSDOWNE ROAD WHICH BECOMES STANHOPE ROAD, RIGHT INTO STATION ROAD TO TAXI RANK AT CLAREMONT RAILWAY STATION AND RETURN ALONG THE SAME ROUTE.

J06 KHAYELITSHA - FISH HOEK

FROM SITE C TAXI RANK, TURN LEFT INTO LANSDOWNE ROAD, RIGHT INTO STEVE BIKO ROAD, LEFT TO SWARTKLIP ROAD, RIGHT TO BADEN POWELL DRIVE AROUND TRAFFIC CIRCLE AT PRINCE GEORGE DRIVE, INTO ROYAL ROAD, INTO BEACH ROAD INTO ATLANTIC ROAD MUIZENBERG, LEFT INTO MAIN ROAD TO FISH HOEK MAIN ROAD, LEFT INTO SURRAY, INTO BEACH ROAD, LEFT INTO TAXI RANK AT FISH HOEK STATION AND RETURN FROM TAXI RANK FISH HOEK STATION, RIGHT INTO STATION ROAD AND RIGHT INTO MAIN ROAD TO KHAYELITSHA TRANS VERSING THE SAME ROUTE ON THE RETURN JOURNEY SUBJECT TO THE FOLLOWING CONDITION: NO PICKING UP OF PASSENGERS AFTER LEAVING THE TAXI RANK ON THE FORWARD AND RETURN JOURNEY AND NO RANKING.

E98 KHAYELITSHA - UMTATA

FROM THE TAXI RANK AT THE TREK GARAGE IN LANSDOWNE ROAD KHAYELITSHA, LEFT INTO MEW WAY, LEFT ONTO R300, ONTO N1, ALONG N1 TO BEAUFORT WEST, INTO DONKIN STREET, RIGHT INTO VOORTREKKER STREET, INTO R61, ALONG R61 TO ABERDEEN, LEFT ONTO R57 TO GRAAFF REINET, THEN ALONG THE R61 TO QUEENSTOWN, RIGHT INTO ROBERTSON ROAD, RIGHT INTO CALDERWOOD STREET TO TAXI RANK IN CALDERWOOD STREET QUEENSTOWN, INTO R61 TO TAXI RANK IN UMTATA AND RETURN ALONG THE SAME ROUTE.

L79 KHAYELITSHA - LADY FRERE

FROM TAXI RANK AT THE TREK GARAGE IN LANSDOWNE ROAD KHAYELITSHA, LEFT INTO MEW WAY, LEFT ONTO R300, ONTO N1 ALONG N1 TO BEAUFORT WEST INTO DONKIN STREET, RIGHT INTO VOORTREKKER STREET, INTO R61, ALONG R61 TO ABERDEEN, LEFT ONTO R57 TO GRAAF REINET, THEN ALONG THE R61 TO QUEENSTOWN, STRAIGHT TO LADY FRERE AND RETURN THE SAME ROUTE. F55 KHAYELITSHA - KING WILLIAMS TOWN

FROM TAXI RANK AT THE TREK GARAGE IN KHAYELITSHA, INTO LANSDOWNE ROAD, LEFT INTO MEW WAY, RIGHT ONTO N2, ALONG N2 TO KING WILLIAMSTOWN AND RETURN ALONG THE SAME ROUTE.

060 KHAYELITSHA - MDANTSANE

FROM KHAYELITSHA LEFT INTO MEW WAY, LEFT ONTO R300, RIGHT ONTO N1 ALONG N1 TO BEAUFORT WEST RIGHT ONTO R61 TO ABERDEEN, RIGHT ONTO R63 TO KEISKAMMAHOEK, PROCEED ALONG R352 TO TANDALA, LEFT ONTO N2 TO KING WILLIAMS TOWN, RIGHT INTO WELLINGTON STREET TO TAXI RANK IN KING WILLIAMS TOWN, MDANTSANE AND RETURN THE SAME ROUTE.

M44 KHAYELITSHA - MATATIELE

FROM THE TAXI RANK AT THE TREK GARAGE IN LANSDOWNE ROAD KHAYELITSHA, LEFT INTO MEW WAY, LEFT ONTO R300, ONTO N1 ALONG N1 TO BEAUFORT WEST, INTO DONKIN STREET, RIGHT INTO VOORTREKKER STREET, ONTO R61 TO ABERDEEN, LEFT ONTO R57 TO GRAAF REINETT, LEFT ONTO N10 TO MIDDELBURG, LEFT ONTO R58 TO STEYNSBURG, MOLTENO, DORDRECHT, ELLIOT, INDWE, MACLEAR, MOUNT FLETCHER STRAIGHT TO MATATIELE AND RETURN THE SAME ROUTE.

N89 KHAYELITSHA - CALA

FROM TAXI RANK AT THE TREK GARAGE IN LANSDOWNE ROAD KHAYELITSHA LEFT INTO MEW WAY ONTO R300, ONTO N1 ALONG N1 VIA BEAUFORT WEST INTO DONKIN STREET, RIGHT INTO VOORTREKKER ROAD STREET, INTO R61 ALONG R61 VIA ABERDEEN LEFT ONTO R57 VIA GRAAF REINET, LEFT ONTO N10 VIA MIDDLEBURG, LEFT ONTO R58 VIA STEYNSBURG, MOLTENO, DORDRECHT, ELLIOT, INDWE TO CALA AND RETURN ALONG THE SAME ROUTE.

E20 KHAYELITSHA - TSOLO

FROM TAXI RANK AT THE TREK GARAGE KHAYELITSHA, INTO LANSDOWNE ROAD, LEFT INTO MEW WAY, LEFT ONTO N2, ALONG N2, LEFT ONTO R300 TOWARDS N1, ONTO N1, ALONG N1 TO RICHMOND, RIGHT ONTO R398, ALONG R398 TO MIDDELBURG, ONTO R56, ALONG R56 TO INDWE, RIGHT ONTO R396, ALONG R396 TO TAXI RANK AT TSOLO AND RETURN ALONG THE SAME ROUTE.

F61 KHAYELITSHA - TELLE BRIDGE

FROM TAXI RANK AT TREK GARAGE IN LANSDOWNE ROAD KHAYELITSHA, LEFT INTO MEW WAY, LEFT ONTO N2, ALONG N2 TO R300, ONTO R300 TO N1, ONTO N1 TO COLESBERG, RIGHT ONTO R58 TO LADY GREY, RIGHT ONTO R393 TO STERKSPRUIT ONTO PALMIET AT TELLE BRIDGE AND RETURN ALONG THE SAME ROUTE.

L80 KHAYELITSHA - WILLOWVALE

FROM TAXI RANK AT THE TREK GARAGE IN LANSDOWNE ROAD KHAYELITSHA, LEFT INTO MEW WAY, LEFT ONTO R300, ONTO N1 ALONG N1 TO BEAUFORT WEST, INTO DONKIN STREET, RIGHT INTO VOORTREKKER STREET, INTO R61, ALONG R61 TO ABERDEEN, LEFT ONTO R57 TO GRAAFF REINET, THEN ALONG THE R61 TO QUEENSTOWN, COFIMVABA, TSOMO, NGQAMAKHWE, BUTTERWORTH, IDUTYWA STRAIGHT TO WILLOWVALE AND RETURN.

M39 KHAYELITSHA - EAST LONDON

FROM KHAYELITSHA VIA SOMERSET WEST, SWELLENDAM, RIVERSDALE, GEORGE, KNYSNA, HUMANSDORP, PORT ELIZABETH, GRAHAMSTOWN, PEDDIE, KING WILLIAM'S TOWN TO EAST LONDON AND RETURN SUBJECT TO THE CONDITION THAT NO PERSONS MAY BE PICKED UP ON THE FORWARD JOURNEY AFTER LEAVING KHAYELITSHA AND ON THE RETURN JOURNEY NO PERSONS TO BE PICKED UP AFTER LEAVING EAST LONDON AND NOT SET DOWN BEFORE REACHING KHAYELITSHA.

OP.8325294. (2) PUKWANA MALANDILE SYDWELL MS ID NO 7503126009089. (3) DISTRICT: BELLVILLE. POSTAL ADDRESS: 12097 MPONTOYI STREET, WALLACDENE, KRAAIFONTEIN, 7570. (4) NEW APPLICATION. (5) 1 X 15 PASSENGERS. (6) THE CONVEYANCE OF OTHER. (7) AUTHORITY:

CHARTER

FROM PICK UP POINTS WITHIN A RADIUS OF 50 KILOMETRES FROM PLACE OF BUSINESS SITUATED AT NO 12097 MPONTOYI STREET, WALLECEDENE, KRAAIFONTEIN TO POINTS WITHI THE REPUBLIC OF SOUTH AFRICA AND RETURN.

OP.8325301. (2) FENAKWE ANDREW LUNGA AL ID NO 7611095349087. (3) DISTRICT: BELLVILLE. POSTAL ADDRESS: NO 39530 BOLEKA STREET, MAKAZA, KHAYELITSHA, 7784 C/O KHOLIWE NXHOWA J7 NALEDI CRESCENT, MFULENI. (4) ADDITIONAL AUTHORITY, PERMIT NO. 1746509/5 FROM FENAKWE ANDREW LUNGA AL (15 X PASSENGERS, DISTRICT: BELLVILLE). (5) 1 X 15 PASSENGERS. (6) THE CONVEYANCE OF TAXI PASSENGERS. (7) AUTHORITY:

Permit No. 1746509/5

2 BELLVILLE - NYANGA

F77 BELLVILLE - MITCHELLS PLAIN

601 BELLVILLE - WELGEMOED

602 BELLVILLE - WELGEMOED

175 BELLVILLE - EVERSDAL

H57 BELLVILLE - WORCESTER

no / Belliville Workeleilik

K57 BELLVILLE - LOWER CROSS ROADS

G30 BELLVILLE - UMTATA

J23 BELLVILLE - EAST LONDON

ADDITIONAL AUTHORITY

N73 BELLVILLE - DU NOON

FROM BELLVILLE TAXI RANK INTO CHARL MALAN LEFT INTO VOORTREKKER RIGHT INTO DURBAN ROAD INTO FRANS CONRADIE INTO MCINTYRE, INTO PLATTEKLOOF ROAD INTO POTSDAM INTO DU NOON TAXI RANK AND RETURN ALONG THE SAME ROUTE.

1 BELLVILLE - DURBANVILLE

FROM TAXI RANK AT BELLVILLE, LEFT INTO STATION ROAD, RIGHT INTO DURBAN ROAD WHICH BECOMES WILLIE VAN SCHOOR ROAD, LEFT INTO BILL BEZUIDENHOUT ROAD, RIGHT INTO TYGER VALLEY CENTRE, RIGHT INTO OLD OAK ROAD, LEFT INTO DURBANVILLE ROAD, RIGHT INTO WELLINGTON ROAD, LEFT INTO NEW STREET, RIGHT INTO DURBANVILLE TAXI RANK AND RETURN ALONG THE SAME ROUTE.

P55 BELLVILLE - TYGER VALLEY MALL VIA TYGER WATERFRONT

FROM BELLVILLE PUBLIC TRANSPORT INTERCHANGE, LEFT INTO BELLRAIL ROAD, RIGHT INTO CHARL MALAN, LEFT VOORTREKKER ROAD, RIGHT INTO DURBAN ROAD, LEFT INTO BILL BEZUIDENHOUT, RIGHT INTO FRANS CONRADIE, (DROP OFF ONLY AT WOODBRIDGE SHOPPING CENTRE AND TYGER WATERFRONT AREA, RIGHT INTO TYGER VALLEY MALL AND RETURN ALONG THE SAME ROUTE.

4 BELLVILLE - MOWBRAY

FROM THE TAXI RANK AT BELLVILLE, RIGHT INTO CHARL MALAN STREET, RIGHT INTO BELLRAIL ROAD, RIGHT INTO MODDERDAM ROAD WHICH BECOMES DUINEFONTEIN ROAD, RIGHT INTO KLIPFONTEIN ROAD, ALONG KLIPFONTEIN ROAD WHICH BECOMES DURBAN ROAD TO TAXI RANK AT MOWBRAY RAILWAY STATION AND RETURN ALONG THE SAME ROUTE.

40 BELLVILLE - WALLACEDENE

FROM TAXI RANK AT BELLVILLE RAILWAY STATION, RIGHT INTO CHARL MALAN STREET, RIGHT INTO VOORTREKKER ROAD, LEFT INTO OLD PAARL ROAD PAST BRACKENFELL, NORTHPINE, SCOTTSDENE TO WALLACEDENE TURN-OFF TO TAXI RANK WALLACEDENE AND RETURN ALONG THE SAME ROUTE.

405 BELLVILLE - BLOEKOMBOS

FROM BELLVILLE TAXI RANK BELLVILLE, INTO CHARL MALAN STREET, RIGHT INTO VOORTREKKER ROAD, LEFT INTO OLD PAARL ROAD, RIGHT INTO BOTFONTEIN ROAD, LEFT INTO BOESAK STREET, RIGHT INTO FIRST GATE AT WALLACEDENE, INTO SECOND GATE AT BLOEKOMBOS AND RETURN ALONG THE SAME ROUTE.

R93 BELLVILLE - MALMESBURY

FROM BELLVILLE STATION TRANSPORT INTERCHANGE OFF BELLRAIL ROAD, LEFT INTO BELLRAIL ROAD, RIGHT INTO CARL MALAN STREET LEFT INTO VOORTREKKER ROAD, RIGHT INTO DURBAN ROAD (NO PICK AND DROP OFFS) LEFT ONTO N1 OFF-RAMP ONTO THE N1 PROCEED ALONG THE N1 RIGHT ONTO N7 OFF-RAMP PROCEED STRAIGHT ALONG THE N7 TOWARDS MALMESBURY TAXI RANK AND RETURN ALONG THE SAME ROUTE. R94 BELLVILLE - ROBERTSON

FROM BELLVILLE STATION TRANSPORT INTERCHANGE OFF BELLRAIL ROAD, LEFT INTO BELLRAIL ROAD, RIGHT INTO CHARL MALAN STREET, LEFT INTO VOORTREKKER ROAD, RIGHT INTO DURBAN ROAD (NO PICK UP & DROP OFFS) RIGHT ONTO N1 OFF-RAMP ONTO THE N1 VIA HOOG STREET, LEFT INTO HOOG STREET VIA WORCESTER VIA R60 RIGHT INTO ROBERTSON TAXI RANK AND RETURN ALONG THE SAME ROUTE.

N88 BELLVILLE - ROBERTSON VIA ASHTON

FROM BELLVILLE INTERCHANGE, VOORTREKKER, RIGHT DURBAN ROAD VIA N1, PAARL, WORCESTER, ROBERTSON, MONTAGUE TO ASHTON TAXI RANK AND RETURN ALONG THE SAME ROUTE.

K92 BELLVILLE - STELLENBOSCH

FROM BELLVILLE INTERCHANGE LEFT INTO MODDERDAM ROAD, RIGHT INTO VOORTREKKER ROAD, THAT BECOMES STRAND STREET, LEFT INTO LABELLA ROAD, RIGHT INTO BOTTELARY ROAD, RIGHT INTO R304, JOINS BIRD ROAD, TO TAXI RANK AND RETURN ALONG THE SAME ROUTE.

U58 BELLVILLE - VILLIERSDORP

FROM BELLVILLE STATION TRANSPORT, RIGHT INTO BELLRAIL ROAD, LEFT INTO ROBERT SOBUKWE ROAD, RIGHT INTO VOORTREKKER ROAD WHICH BECOMES STRAND ROAD, WHICH BECOMES VAN RIEBEECK ROAD (R102) LEFT ONTO THE N2 PROCEED STRAIGHT ALONG THE N2 TO GRABOUW TO VILLIERSDORP AND RETURN ALONG THE SAME ROUTE.

U59 BELLVILLE - MOORREESBURG

FROM BELLVILLE STATION TRANSPORT, LEFT INTO BELLRAIL ROAD, RIGHT CHARL MALAN, LEFT INTO VOORTREKKER ROAD, RIGHT INTO DURBAN ROAD, LEFT ONTO N1 OFF- RAMP ONTO N1 PROCEED STRAIGHT ALONG THE N1, RIGHT ONTO N7 OFF- RAMP ONTO THE N7 PROCEED STRAIGHT ALONG THE N7 TO MALMESBURY TO MOORREESBURG AND RETURN ALONG THE SAME ROUTE.

P54 BELLVILLE - CAPE GATE MALL

FROM BELLVILLE PUBLIC TRANSPORT INTERCHANGE, RIGHT INTO CHARL MALAN LEFT VOORTREKKER RIGHT INTO DURBAN ROAD, RIGHT INTO N1, LEFT INTO OKAVANGO ROAD, RIGHT INTO CAPE GATE CENTRE AND RETURN ALONG THE SAME ROUTE. P72 BELLVILLE - SOMARA

FROM BELLVILLE INTERCHANGE RIGHT INTO BELLRAIL ROAD, MODDERDAM ROAD, LEFT INTO BORCHARDS QUARRY, RIGHT MILLER N5, RIGHT NY 6, LEFT NY 108, LET NY 1, RIGHT LANSDOWNE LEFT IN DUINEFONTEIN EXT, LEFT INTO VANGUARD DRIVE, LEFT INTO OLIVER TAMBO DRIVE TO RANK AND RETURN ALONG THE SAME ROUTE. P51 BELLVILLE - LANGA

FROM BELLVILLE TAXI RANK, CHARL MALAN STREET, LEFT VOORTREKKER ROAD, LEFT VANGUARD DRIVE, RIGHT TO LANGA TAXI RANK AND RETURN ALONG THE SAME ROUTE. P56 BELLVILLE - VREDEKLOOF

FROM BELLVILLE PUBLIC TRANSPORT INTERCHANGE, BELLRAIL ROAD, LEFT MODDERDAM ROAD, RIGHT VOORTREKKER ROAD, LEFT INTO OLD PAARL, LEFT INTO BILL BEZUIDENHOUT, RIGHT INTO SUIKERBOSSIE ROAD, LEFT INTO OLD OAK, RIGHT INTO EVERSDAL/STELLENRYK, RIGHT INTO DE BRON, RIGHT INTO VREDEKLOOF, LEFT INTO BOULEVARD ROAD, RIGHT INTO DE BRON ROAD AND RETURN ALONG THE SAME ROUTE.

K91 BELLVILLE - GEORGE

FROM BELLVILLE INTERCHANGE, RIGHT INTO VOORTREKKER ROAD, R300, N2, SOMERSET WEST, GRABOUW, CALEDON, HEIDELBERG, MOSSEL BAY TO GEORGE TAXI RANK AND RETURN ALONG THE SAME ROUTE.

124 BELLVILLE - CAPE TOWN

FROM TAXI RANK IN SUID STREET BELLVILLE, RIGHT INTO CHARL MALAN STREET, LEFT INTO VOORTREKKER ROAD, ALONG VOORTREKKER ROAD THROUGH PAROW, GOODWOOD, MAITLAND AND SALT RIVER, INTO RUSSEL STREET, RIGHT INTO SIR LOWRY ROAD, RIGHT INTO OSWALD PIROW STREET TO TOP DECK CAPE TOWN RAILWAY STATION CAPE TOWN AND RETURN ALONG THE SAME ROUTE. (DROP-OFF ONLY) M42 BELLVILLE - EAST LONDON

FROM BELLVILLE VIA PAARL, WORCESTER, TOUWSRIVER, LAINGSBURG, LEEU GAMKA, BEAUFORT WEST, ABERDEEN, PEARSTON, SOMERSET EAST, COOKHOUSE, ADELAIDE, FORT BEAUFORT, ALICE, MIDDELDRIFT, KEISKAMMAHOEK, KING WILLIAM'S TOWN, BISHO TO EAST LONDON AND RETURN ALONG THE SAME ROUTE.

T7 BELLVILLE - STERKSPRUIT

FROM BELLVILLE STATION TRANSPORT INTERCHANGE OFF BELLRAIL ROAD, LEFT INTO BELLRAIL ROAD, RIGHT INTO CHARL MALAN STREET, LEFT INTO VOORTREKKER ROAD, RIGHT INTO DURBAN ROAD, (NO PICK UP AND DROP OFFS) RIGHT ONTO N1 OFF-RAMP ONTO THE N1, VIA PAARL, WORCESTER, LAINGSBURG, BEAUFORT WEST, THREE SISTERS, RICHMOND, HANOVER, VENTERSTAD, BURGERSDORP, ALIWAL NORTH TO STERKSPRUIT AND RETURN ALONG THE SAME ROUTE.

T11 BELLVILLE - MATATIELE

FROM BELLVILLE STATION TRANSPORT INTERCHANGE OFF BELLRAIL ROAD, LEFT INTO BELLRAIL ROAD, RIGHT INTO CHARL MALAN STREET, LEFT INTO VOORTREKKER ROAD,

RIGHT INTO DURBAN ROAD, (NO PICK UP AND DROP OFFS) RIGHT ONTO N1 OFF-RAMP ONTO THE N1, VIA PAARL, WORCESTER, LAINGSBURG, BEAUFORT WEST, THREE SISTERS, RICHMOND, HANOVER, MIDDELBURG, STEYNSBURG, MOLTENO, DORDRECHT, ELLIOT, UGIE, MACLEAR, MOUNT FLETCHER TO MATATIELE AND RETURN ALONG THE SAME ROUTE.

T12 BELLVILLE - CALA

FROM BELLVILLE STATION TRANSPORT INTERCHANGE OFF BELLRAIL ROAD, LEFT INTO BELLRAIL ROAD, RIGHT INTO CHARL MALAN STREET, LEFT INTO VOORTREKKER ROAD, RIGHT INTO DURBAN ROAD, (NO PICK UP AND DROP OFFS) RIGHT ONTO N1 OFF-RAMP ONTO THE N1, VIA PAARL, WORCESTER, LAINGSBURG, BEAUFORT WEST, ABERDEEN, GRAAF REINET, CRADOCK, TARKASTAD, QUEENSTOWN, LADY FRERE TO CALA AND RETURN ALONG THE SAME ROUTE.

T13 BELLVILLE - WILLOWVALE

FROM BELLVILLE STATION TRANSPORT INTERCHANGE OFF BELLRAIL ROAD, LEFT INTO BELLRAIL ROAD, RIGHT INTO CHARL MALAN STREET, LEFT INTO VOORTREKKER ROAD, RIGHT INTO DURBAN ROAD, (NO PICK UP AND DROP OFFS) RIGHT ONTO N1 OFF-RAMP ONTO THE N1, VIA PAARL, WORCESTER, LAINGSBURG, BEAUFORT WEST, ABERDEEN, GRAAF REINET, CRADOCK, TARKASTAD, QUEENSTOWN, COFIMVABA, TSOMO, NGQAMAKWE, CENTANE TO WILLOWVALE AND RETURN ALONG THE SAME ROUTE.

T3 BELLVILLE - MATATIELE

FROM BELLVILLE STATION TRANSPORT INTERCHANGE OFF BELLRAIL ROAD, LEFT INTO BELLRAIL ROAD, RIGHT INTO CHARL MALAN STREET, LEFT INTO VOORTREKKER ROAD, RIGHT INTO DURBAN ROAD, (NO PICK UP AND DROP OFFS) RIGHT ONTO N1 OFF-RAMP ONTO THE N1 VIA PAARL, WORCESTER, LAINGSBURG, BEAUFORT WEST, ABERDEEN, GRAAFF REINET, MIDDELBURG, STEYNSBURG, MOLTENO, DORDRECHT, INDWE, ELLIOT, UGIE, MACLEAR, MOUNT FLETCHER TO MATATIELE AND RETURN ALONG THE SAME ROUTE.

T4 BELLVILLE - MATATIELE

FROM BELLVILLE STATION TRANSPORT INTERCHANGE OFF BELLRAIL ROAD, LEFT INTO BELLRAIL ROAD, RIGHT INTO CHARL MALAN STREET, LEFT INTO VOORTREKKER ROAD, RIGHT INTO DURBAN ROAD, (NO PICK UP AND DROP OFFS) RIGHT ONTO N1 OFF-RAMP ONTO THE N1, VIA PAARL, WORCESTER, LAINGSBURG, BEAUFORT WEST, ABERDEEN, GRAAFF REINET, CRADOCK, TARKASTAD, QUEENSTOWN, LADY FRERE, CALA, ELLIOT, UGIE, MACLEAR, MOUNT FLETCHER TO MATATIELE AND RETURN ALONG THE SAME ROUTE.

T5 BELLVILLE - UMTATA

FROM BELLVILLE STATION TRANSPORT INTERCHANGE OFF BELLRAIL ROAD, LEFT INTO BELLRAIL ROAD, RIGHT INTO CHARL MALAN STREET, LEFT INTO VOORTREKKER ROAD, RIGHT INTO DURBAN ROAD, (NO PICK UP AND DROP OFFS) RIGHT ONTO N1 OFF-RAMP ONTO THE N1, VIA PAARL, WORCESTER, LAINGSBURG, BEAUFORT WEST, ABERDEEN, GRAAFF REINET, MIDDELBURG, STEYNSBURG, CRADOCK, SADA, QUEENSTOWN, LADY FRERE, COFIMVABA, TSOMO, ENGCOBO, DORDRECHT, INDWE, UGIE, MACLEAR, TSOLO, QUMBU, MOUNT FRERE, MOUNT FLETCHER, MATATIELE, KOKSTAD, PEARSTON, ADELAIDE, FORT BEAUFORT, ALICE, PEDDIE, KING WILLIAMSTOWN, EAST LONDON, BUTTERWORTH, CENTANE, IDUTYWA, WILLOWVALE TO UMTATA AND RETURN ALONG THE SAME ROUTE.

K90 BELLVILLE - KING WILLIAM'S TOWN

FROM BELLVILLE - INTERCHANGE INTO CHARL MALAN (RT) VOORTREKKER ROAD (LT) R300 - (RT) N1 PROCEED OVER N1 PAST PAARL, WORCESTER, DE DOORNS, TOUWSRIVER, LAINGSBURG, BEAUFORT WEST, (RT) INTO R61 PAST ABERDEEN, GRAAFF REINET, PROCEED PAST BEDFORD, ADELAIDE, FORT BEAUFORT, PROCEED OVER R63 TURN - (LT) HIGH STREET TO ALICE TAXI RANK. (LT) R63 TO

KEISKAMMAHOEK TAXI RANK OPPOSITE POST OFFICE, PROCEED WITH R352 TO TANDALA - (LT) N2. PROCEED ALONG N2 (RT) TO WELLINGTON STREET TO KING WILLIAM'S TOWN TAXI RANK AND RETURN ALONG THE SAME ROUTE.

T6 BELLVILLE - KING WILLIAMS TOWN

FROM BELLVILLE STATION TRANSPORT INTERCHANGE OFF BELLRAIL ROAD, LEFT INTO BELLRAIL ROAD, RIGHT INTO CHARL MALAN STREET, LEFT INTO VOORTREKKER ROAD, RIGHT INTO DURBAN ROAD, (NO PICK UP AND DROP OFFS) RIGHT ONTO N1 OFF-RAMP ONTO THE N1, VIA PAARL, WORCESTER, LAINGSBURG, BEAUFORT WEST, ABERDEEN, GRAAFF REINET, CRADOCK, TARKASTAD, QUEENSTOWN, CATHACART, STUTTERHEIM TO KING WILLIAMS TOWN AND RETURN ALONG THE SAME ROUTE.

T8 BELLVILLE - LADY FRERE

FROM BELLVILLE STATION TRANSPORT INTERCHANGE OFF BELLRAIL ROAD, LEFT INTO BELLRAIL ROAD, RIGHT INTO CHARL MALAN STREET, LEFT INTO VOORTREKKER ROAD, RIGHT INTO DURBAN ROAD, (NO PICK UP AND DROP OFFS) RIGHT ONTO N1 OFF-RAMP ONTO THE N1, VIA PAARL, WORCESTER, LAINGSBURG, BEAUFORT WEST, ABERDEEN, GRAAFF REINET, CRADOCK, TARKASTAD, QUEENSTOWN TO LADY FRERE AND RETURN ALONG THE SAME ROUTE.

T10 BELLVILLE - IDUTYWA

FROM BELLVILLE STATION TRANSPORT INTERCHANGE OFF BELLRAIL ROAD, LEFT INTO BELLRAIL ROAD, RIGHT INTO CHARL MALAN STREET, LEFT INTO VOORTREKKER ROAD, RIGHT INTO DURBAN ROAD, (NO PICK UP AND DROP OFFS) RIGHT ONTO N1 OFF-RAMP ONTO THE N1, VIA PAARL, WORCESTER, LAINGSBURG, BEAUFORT WEST, ABERDEEN, GRAAFF REINET, CRADOCK, TARKASTAD, QUEENSTOWN, COFIMVABA, TSOMO, NGQAMAKWE, BUTTERWORTH TO IDUTYWA AND RETURN ALONG THE SAME ROUTE. Q74 BELLVILLE - CERES

FROM BELLVILLE TAXI RANK CHARL MALAN ROAD, VOORTREKKER ROAD, R300, N1, KLAPMUTS ROAD TO WELLINGTON ROAD, R303 PAST HERMON, TULBAGH, WOLSELY TO CERES AND RETURN ALONG THE SAME ROUTE. DROP OFF ONLY.

BELLVILLE - VREDENDAL

FROM BELLVILLE TAXI RANK JOIN DURBAN ROAD, PASS DURBANVILLE TO N7, MALMESBURY, MOORREESBURG, PIKETBERG, CITRUSDAL, CLANWILLIAM, KLAWER TO VREDENDAL AND RETURN ALONG THE SAME ROUTE.

Q56 BELLVILLE - LOWER CROSS ROADS

FROM BELLVILLE INTERCHANGE MODDERDAM ROAD LEFT STELLENBOSCH ROAD RIGHT TO M171 TO SYMPHONY WAY TURN LEFT NONDLWANA ROAD NTLOYIYA ROAD RIGHT QAQNZI STREET LEFT TO LOWER CROSS ROADS TAXI RANK.

J33 BELLVILLE - CENTURY CITY VIA N1

FROM BELLVILLE TAXI RANK INTO SOUTH STREET, RIGHT INTO DURBAN ROAD, LEFT ONTO N1 FREEWAY, LEFT INTO SABLE ROAD, RIGHT INTO RATANGA ROAD AND RIGHT INTO CENTURY CITY TAXI RANK AND RETURN ALONG THE SAME ROUTE. F43 BELLVILLE - ATLANTIS

FROM TAXI RANK AT BELLVILLE RAILWAY STATION BELLVILLE, INTO SOUTH ROAD, RIGHT INTO DURBAN ROAD, ALONG DURBAN ROAD WHICH BECOMES WILLIE VAN SCHOOR ROAD, ALONG WILLIE VAN SCHOOR ROAD WHICH BECOMES DURBANVILLE ROAD, ALONG DURBANVILLE ROAD, AT CIRCLE IN DURBANVILLE INTO KOEBERG ROAD, INTO ADDERLEY STREET, INTO R304, ALONG R304 TO ATLANTIS, LEFT INTO REYGERSDAL ROAD, RIGHT INTO WESFLEUR CIRCLE, LEFT INTO TAXI RANK AT WESFLEUR ATLANTIS AND RETURN ALONG THE SAME ROUTE.

H56 BELLVILLE - HERMANUS

FROM TAXI RANK AT BELLVILLE CHARL MALAN STREET RIGHT INTO VOORTREKKER STREET RIGHT INTO R300 LEFT INTO N2 ALONG N2 TO SOMERSET WEST, GRABOUW, BOTRIVER LEFT INTO HAWSTON, ZWELIHLENA HERMANUS TAXI RANK AND RETURN ALONG THE SAME ROUTE.

U61 BELLVILLE - BONNIEVALE

FROM BELLVILLE STATION TRANSPORT, LEFT INTO BELLRAIL ROAD, RIGHT CHARL MALAN, LEFT INTO VOORTREKKER ROAD, RIGHT INTO DURBAN ROAD, RIGHT ONTO N1 OFF - RAMP ONTO N1 PROCEED STRAIGHT ALONG THE N1 TO PAARL, WORCESTER, ROBERTSON PAST ASHTON TURN RIGHT TO BONNIEVALE AND RETURN ALONG THE SAME ROUTE

U64 BELLVILLE - DURBAN

FROM BELLVILLE STATION TRANSPORT, LEFT INTO BELLRAIL ROAD, RIGHT CHARL MALAN, LEFT INTO VOORTREKKER ROAD, RIGHT INTO DURBAN ROAD, RIGHT ONTO N1 OFF - RAMP ONTO N1 PROCEED STRAIGHT ALONG THE N1 TO PAARL, WORCESTER, LAINGSBURG, BEAUFORT WEST, RICHMOND, HANOVER, MIDDELBURG, STEYNSBURG, MOLTENO, DODRECHT, INDWE, ELLIOT, UGIE, MACLEAR, MOUNT FLETCHER, MATATIELE, KOKSTAD TO DURBAN AND RETURN ALONG THE SAME ROUTE.

BELLVILLE - POLOKWANE - VIA JOHANNESBURG _____

FROM BELLVILLE DURBAN ROAD TO N1, PAARL, WORCESTER, LAINGSBURG, BEAUFORT WEST, THREE SISTERS , RICHMOND, HANOVER , COLSEBURG, BLOEMFONTEIN, KROONSTAD, JOHANNESBURG, PRETORIA TO POLOKWANE AND RETURN ALONG THE SAME ROUTE.

BELLVILLE - PORT ELIZABETH

FROM BELLVILLE TAXI RANK INTO CHARL MALAN, RIGHT VOORTREKKER ROAD, RIGHT R300, LEFT N2, PROCEED ON N2 PAST SOMERST WEST, GRABOUW, CALEDON, RIVIERSONDEREND, RIVERSDAL, MOSSEL BAY, GEORGE, KNYSNA, PLETTENBERG BAY HUMANSDORP, UITENHAGE TO PORT ELIZABETH AND RETURN ALONG THE SAME ROUTE. BELLVILLE - EAST LONDON

FROM BELLVILLE INTERCHANGE INTO CHARL MALAN STREET INTO VOORTREKKER ROAD, LEFT INTO R300, INTO THE N1 PASS PAARL, WORCESTER, LAINGSBURG, BEAUFORT WEST TO GRAAF REINET, RIGHT TO PORT ELIZABETH THROUGH JANSENVILLE, SOMERSET EAST, ADELAIDE FORT BEAUFORT, MADALA , ALICE, KING WILLIAMS TOWN TO EAST LONDON AND RETURN ALONG THE SAME ROUTE.

BELLVILLE - GRAHAMSTOWN

FROM BELLVILLE JOIN VOORTREKKER ROAD, RIGHT INTO R300, LEFT INTO N2, PAST SOMERSET WEST, GRABOUW, BOTRIVER, ALONG THE N2 PAST CALEDON, RIVIERSONDEREND, RIVERSDALE, ABBERTINIA, MOSSELBAY, GEORGE, SEDGEFIELD, KYNSNA, PLETTENBERG BAY, HUMANSDORP, UITENHAGE TO PORT ELIZABETH, ALONG THE N2 TO GRAHAMSTOWN AND RETURN ALONG THE SAME ROUTE.

OP.8325306. (2) BAARDMAN JANETTA MARIA JM ID NO 6507070164080. (3) DISTRICT: VREDENDAL. POSTAL ADDRESS: PANORAMA SINGEL 9, VREDENDAL NOORD, 8160. (4) NEW APPLICATION. (5) 1 X 15 PASSENGERS. (6) THE CONVEYANCE OF OTHER. (7) AUTHORITY:

SCHOLAR SERVICE

THE CONVEYANCE OF LEARNERS OF KLEINRIVIER DRC PRIMARY SCHOOL, MOEMFIE KLEUTERSKOOL, WES - KERK AFTERCARE CENTRE AND JAKKERLAND SPEELKRING FROM THEIR RESIDENCES IN VREDENDAL TO THEIR RESPECTIVE SCHOOLS AND RETURN ALONG THE SAME ROUTE.

TIME TABLE

06H30 (MORNING) PICK UP

08H40 (MORNING) DROP OFF

12H00 (AFTERNOON) PICK UP

16H30 (AFTERNOON) DROP OFF

CHARTER SERVICE

FROM PICK UP POINTS WITHIN THE MATZIKAMA MUNICIPALITY AREA TO POINTS WITHIN THE REPUBLIC OF SOUTH AFRICA AND RETURN ALONG THE SAME ROUTE.

OP.8325312. (2) DON JOHNNY J ID NO 4301025140086. (3) DISTRICT: VREDENDAL. POSTAL ADDRESS: 83 LOUIS STREET, NUWESTASIE, EBENHAESER, 8149 C/O MENZI MHLATI 3 CARLIE CRESCENT, HUNTERS RETEAT, KUILSRIVER, 7580. (4) NEW APPLICATION. (5) 1 X 22 PASSENGERS. (6) THE CONVEYANCE OF OTHER. (7) AUTHORITY:

CHARTER SERVICE

FROM PICK UP POINTS SITUATED WITHIN A RADIUS OF 50 KILOMETRES FROM PLACE OF BUSINESS SITUATED AT 83 NUWE STASIE, EBENHAESER TO POINTS WITHIN THE REPUBLIC OF SOUTH AFRICA AND RETURN.

OP.8325314. (2) MPALA LIBERTY L ID NO BN861250. (3) DISTRICT: GANYESA. POSTAL ADDRESS: 6 WIENER SQUARE, GOODWOOD, CAPE TOWN, 7460. (4) NEW APPLICATION. (5) 1 X 6 PASSENGERS. (6) THE CONVEYANCE OF OTHER. (7) AUTHORITY:

METERED TAXI SERVICE

FROM PICK UP POINTS SITUATED WITHIN A RADIUS OF 10 KILOMETRES FROM PLACE OF BUSINESS SITUATED AT 6 WIENER SQUARE, GOODWOOD TO POINTS WITHIN A 50 KILOMETRE RADIUS AND RETURN.

OP.8325315. (2) MPALA LIBERTY L ID NO BN861250. (3) DISTRICT: GANYESA. POSTAL ADDRESS: 6 WIENER SQUARE, GOODWOOD, CAPE TOWN, 7460. (4) NEW APPLICATION. (5) 1 X 4 PASSENGERS. (6) THE CONVEYANCE OF OTHER. (7) AUTHORITY:

METERED TAXI SERVICE

SEE APPLICATION NUMBER 8325314 FOR DETAILED ROUTE DESCRIPTION

OP.8325321. (2) DAVIDS HENRIETTA H ID NO 6906160151082. (3) DISTRICT: KUILSRIVIER. POSTAL ADDRESS: 11 ARCHER SQUARE, CORMACK PARK, KUILSRIVER, 7580. (4) NEW APPLICATION. (5) 1 X 16 PASSENGERS. (6) THE CONVEYANCE OF OTHER. (7) AUTHORITY:

SCHOLARS SERVICES

THE CONVEYANCE OF LEARNERS FROM THEIR PLACE OF RESIDENCES IN BARDALE, KUILS RIVER, VREDELUS, SUMMERVILLE TO THEIR RESPECTIVE SCHOOL NAMELY ALTA DU TOIT, SAREPTA PRIMARY AND ROUXVILLE PRIMARY SCHOOL AND RETURN.
TIMETABLE

MORNING: 06H00 - 08H00 AFTERNOON: 12H00 - 17H00

OP.8325335. (2) METUSO VICTOR SINDILE VS ID NO 6210145778089. (3) DISTRICT: WYNBERG. POSTAL ADDRESS: 13 NGXANGXOSI STRETT, ILITHA PARK, KHAYELITSHA, 7784. (4) NEW APPLICATION. (5) 1 X 14 PASSENGERS. (6) THE CONVEYANCE OF TAXI PASSENGERS. (7) AUTHORITY:

MINIBUS TAXI SERVICE

C94 KHAYELITSHA - MITCHELLS PLAIN

FROM TAXI RANK IN KHAYELITSHA, LEFT INTO SPINE ROAD, RIGHT INTO SWARTKLIP ROAD, INTO LUZUKO AND DRIFTSAND, INTO SWARTKLIP ROAD, RIGHT INTO IMPERIAL ROAD TO TOWN CENTRE MITCHELLS PLAIN AND RETURN ALONG THE SAME ROUTE. E47 KUWAIT KHAYELITSHA - MITCHELLS PLAIN

FROM THE TAXI RANK IN KUWAIT KHAYELITSHA, RIGHT INTO SOLOMON TSHUKU DRIVE, RIGHT INTO LANSDOWNE ROAD, RIGHT INTO MEW WAY, RIGHT INTO SPINE ROAD, RIGHT INTO AZ BERMAN ROAD, LEFT INTO IMPERIAL ROAD, LEFT INTO 1ST AVENUE, LEFT INTO TAXI RANK AT MITCHELLS PLAIN AND RETURN ALONG THE SAME ROUTE

E48 KUWAIT KHAYELITSHA - MITCHELLS PLAIN

FROM THE TAXI RANK IN KUWAIT KHAYELITSHA, RIGHT INTO SOLOMON TSHUKU DRIVE, RIGHT INTO LANSDOWNE ROAD, RIGHT INTO MEW WAY, RIGHT INTO SPINE ROAD, RIGHT INTO AZ BERMAN ROAD, LEFT INTO IMPERIAL ROAD, LEFT INTO 1ST AVENUE, LEFT INTO TAXI RANK AT MITCHELLS PLAIN AND RETURN ALONG THE SAME ROUTE.

E49 SITE B KHAYELITSHA - MITCHELLS PLAIN

FROM TAXI RANK AT SITE B KHAYELITSHA, LEFT INTO SULANI DRIVE, RIGHT INTO BONGA DRIVE, LEFT INTO PAMA ROAD, LEFT INTO MONGEZI STREET, LEFT INTO BONGA DRIVE, RIGHT INTO SPINE ROAD, RIGHT INTO SWARTKLIP ROAD, LEFT INTO IMPERIAL ROAD, LEFT INTO 1ST AVENUE, RIGHT INTO 4TH AVENUE, LEFT INTO TAXI RANK AT MITCHELLS PLAIN AND RETURN ALONG THE SAME ROUTE.

E50 MACASSAR KHAYELITSHA - MITCHELLS PLAIN

FROM TAXI RANK AT NUWAYS MACASSAR KHAYELITSHA, RIGHT INTO FUKUTHA STREET, RIGHT INTO WALTER SISULU ROAD, LEFT INTO STEVE BIKO ROAD, RIGHT INTO SWARTKLIP ROAD, LEFT INTO KATDORING STREET, INTO 1ST AVENUE, LEFT INTO $4^{\rm TH}$ AVENUE, LEFT INTO TAXI RANK AT MITCHELLS PLAIN AND RETURN ALONG THE SAME ROUTE.

E51 TOWN TWO KHAYELITSHA - MITCHELLS PLAIN

FROM TAXI RANK IN TOWN TWO KHAYELITSHA, RIGHT INTO LANSDOWNE ROAD, LEFT INTO SPINE ROAD, RIGHT INTO 1ST AVENUE, LEFT INTO NABOOM ROAD MITCHELLS PLAIN AND RETURN ALONG THE SAME ROUTE.

E52 LUZUKO RANK KHAYELITSHA - MITCHELLS PLAIN

FROM THE LUZUKO TAXI RANK KHAYELITSHA, RIGHT INTO SWARTKLIP ROAD, LEFT INTO SHERFIELD ROAD, INTO AZ BERMAN ROAD, RIGHT INTO 8TH AVENUE, LEFT INTO $1^{\rm ST}$ AVENUE, RIGHT INTO NABOOM ROAD MITCHELLS PLAIN AND RETURN ALONG THE SAME ROUTE.

E53 HARARE KHAYELITSHA - MITCHELLS PLAIN

FROM TAXI RANK AT HARARE KHAYELITSHA, LEFT INTO NCUMO ROAD, LEFT INTO NTLAZANE ROAD, LEFT INTO NCUMO ROAD, RIGHT INTO BUKWAYO STREET, LEFT INTO STEVE BIKO ROAD, RIGHT INTO MEW WAY, LEFT INTO SPINE ROAD, RIGHT INTO 1ST AVENUE, LEFT INTO NABOOM ROAD MITCHELLS PLAIN AND RETURN ALONG THE SAME ROUTE.

E54 MAKAYA KHAYELITSHA - MITCHELLS PLAIN

FROM TAXI RANK AT MAKAYA KHAYELITSHA, RIGHT INTO OSCAR MPETA ROAD, RIGHT INTO JOE GQABI STREET, RIGHT INTO GOVAN MBEKI STREET, LEFT INTO OSCAR MPETA ROAD, RIGHT INTO THAMBO ROAD, LEFT INTO BATANDWA NDONDO ROAD, RIGHT INTO WALTER SISULU ROAD, LEFT INTO SPINE ROAD, RIGHT INTO 1ST AVENUE, LEFT INTO NABOOM ROAD MITCHELLS PLAIN AND RETURN ALONG THE SAME ROUTE.

OP.8325342. (2) ADOONS SIZWE S ID NO 7906125540089. (3) DISTRICT: CERES. POSTAL ADDRESS: CHRIS HANI AVE 189, NDULI, CERES, 6835 C/O KHOLIWE NXHOWA J7 NALEDI CRESCENT, MFULENI. (4) NEW APPLICATION. (5) 1 X 14 PASSENGERS. (6) THE CONVEYANCE OF OTHER. (7) AUTHORITY: 822 NDULI - CERES

FROM TAXI RANK AT CHRIS HANI DRIVE NDULI STRAIGHT INTO VOORTREKKER STREET RIGHT INTO OWEN STREET LEFT INTO RIVIERKANT STREET LEFT INTO HUGO STREET LEFT INTO 4TH AVE RIGHT INTO FAURE STREET LEFT INTO VOS STREET TILL CPP FACTORY TURN AROUND TO VOS STREET LEFT INTO JOUBERT STREET LEFT INTO CILLIER STREET RIGHT INTO RETIEF STREET LEFT INTO VOS STREET CERES AND RETURN ALONG THE SAME ROUTE.

823 NDULI - CERES

FROM TAXI RANK AT CHRIS HANI DRIVE NDULI STRAIGHT INTO VOORTREKKER STREET TILL TAXI RANK AT CERES AND RETURN ALONG THE SAME ROUTE.
K1 NDULI - STERKSPRUIT

111 113021 0121110111011

FROM NDULI TAXI RANK NDULI, TURN RIGHT INTO CHRIS HANI DRIVE, TURN LEFT INTO R46 THEN INTO VOORTREKKER ROAD, CERES, THEN INTO R46, TURN LEFT INTO R301, TURN LEFT INTO R43, TURN LEFT INTO N1 (NEAR WORCESTER), PROCEED WITH N1 THROUGH DE DOORNS, TOUWSRIVER, LAINGSBURG, PRINCE ALBERT, LEEU-GAMKA, VIA BEAUFORT WEST, TURN RIGHT INTO R61, TURN LEFT INTO N9 (NEAR ABERDEEN), PROCEED ON N9 VIA GRAAFF-REINET, PROCEED ON N9 VIA BETHESDAWEG, TURN RIGHT INTO R61 VIA CRADOCK, PROCEED ON R61 THROUGH TARKASTAD, PROCEED ON R61 VIA QUEENSTOWN, TURN LEFT INTO N6 VIA JAMESTOWN, ALIWAL NOORD, TURN RIGHT INTO R58 VIA LADY GREY, TURN LEFT OR R58 VIA LADY GREY, TURN LEFT INTO R392 TO STERKSPRUIT, RETURN WITH R392, RIGHT INTO R58 VIA ALIWAL NOORD, PROCEED ON R58 VIA BURGERSDORP, TURN RIGHT AND PROCEED ON R58 VIA VENTERSTAD, PROCEED ON

R58 VIA COLESBERG, TURN LEFT ON N1 (NEAR COLESBERG), PROCEED ON N1 VIA HANOVER, RICHMOND, THREE SISTERS, BEAUFORT WEST, LEEU GAMKA, PRINCE ALBERT, LAINGSBURG, TOUWSRIVER, DE DOORNS, TURN RIGHT INTO R43 (NEAR WORCESTER), RIGHT INTO R301, RIGHT INTO R46 THROUGH VOORTREKKER ROAD, CERES, PROCEED ON R46, TURN RIGHT INTO CHRIS HANI DRIVE, NDULI TO THE NDULI TAXI RANK.

M98 NDULI, CERES - STERKSPRUIT

FROM NDULI CERES TAXI RANK TO TOUWSRIVER, LAINSBURG, BEAUFORT WEST, THREE SISTERS, RICHMOND, HANOVER, COLESBERG, VENTERSTAD, BURGERSDORP, ALIWAL-NORTH, STERKSPRUIT, AND RETURN ALONG THE SAME ROUTE.

H16 NDULI - NIEWEDORP (CERES)

FROM TAXI RANK IN CHRIS HANI ROAD NDULI, LEFT VOORTREKKER, RIGHT VOS STREET INTO NIEUWEDORP TAXI RANK, CERES AND RETURN ALONG THE SAME ROUTE. J85 CERES - STERKSPRUIT

FROM CERES NDULI TAXI RANK, CHRIS HANI STREET, LEFT INTO CERES PROCEED UNTIL WORCESTER ONTO N1, DE DOORNS, TOUWSRIVER, LAINGSBURG, LEEU GAMKA, BEAUFORT WEST, RIGHT ONTO R61, ABERDEEN (N9), GRAAFF-REINET, BETHESDA ROAD, PROCEED ALONG THE R61 UNTIL QUEENSTOWN, LEFT ONTO N6, ALONG N6 UNTIL ALIWAL NORTH, RIGHT INTO LADY GREY, LEFT TO STERKSPRUIT AND RETURN. T93 CERES - ZASTRON

FROM NDULI TAXI RANK TURN RIGHT INTO CHRIS HANI DRIVE, TURN LEFT INTO R46 THEN INTO VOORTREKKER ROAD CERES, THEN INTO R46 TURN LEFT INTO R301, TURN LEFT INTO R43, TURN INTO N1 (NEAR WORCESTER) PROCEED WITH N1 THROUGH DE

DOORNS, TOUWSRIVER, LAINGSBURG, PRINCE ALBERT, LEEU - GAMKA VIA BEAUFORT WEST TO THREE SISTERS, RICHMOND, HANOVER TO COLESBURG PROCEED TO VENTERSTAAT, BURGERSDORP TO ALIWAL NORTH CROSS ORANGE RIVER TO ROUXVILLE TO ZASTRON AND RETURN ALONG THE SAME ROUTE.

U93 CERES - WELLINGTON

FROM THE TAXI RANK IN VOORTREKKER STREET, CERES, TURN LEFT INTO VOORTREKKER STREET, PROCEED ALONG VOORTREKKER STREET ONTO THE R46, AND PRECEDE ON THE R46 PASSING THE TOWNS OF WOLSELEY, TULBAGH, GOUDA, HERMON, TO WELLINGTON RAILWAY STATION AND RETURN ALONG THE SAME ROUTE. PLEASE NOTE THAT THIS AUTHORITY SHOULD NOT ALLOW OPERATORS TO DEVIATE FROM THE R46 TO PICK UP PASSENGERS IN THE TOWNS OF WOLSELEY, TULBAGH, GOUDA AND HERMON. THUS OPERATORS MUST REMAIN ON R46 FROM CERES TO WELLINGTON.

OP.8325343. (2) ADOONS SIZWE S ID NO 7906125540089. (3) DISTRICT: CERES. POSTAL ADDRESS: CHRIS HANI AVE 189, NDULI, CERES, 6835 C/O KHOLIWE NXHOWA J7 NALEDI CRESCENT, MFULENI. (4) NEW APPLICATION. (5) 1 X 16 PASSENGERS. (6) THE CONVEYANCE OF TAXI PASSENGERS. (7) AUTHORITY: 822 NDULI - CERES

FROM TAXI RANK AT CHRIS HANI DRIVE NDULI STRAIGHT INTO VOORTREKKER STREET RIGHT INTO OWEN STREET LEFT INTO RIVIERKANT STREET LEFT INTO HUGO STREET LEFT INTO 4TH AVE RIGHT INTO FAURE STREET LEFT INTO VOS STREET TILL CPP FACTORY TURN AROUND TO VOS STREET LEFT INTO JOUBERT STREET LEFT INTO CILLIER STREET RIGHT INTO RETIEF STREET LEFT INTO VOS STREET CERES AND RETURN ALONG THE SAME ROUTE.

823 NDULI - CERES

FROM TAXI RANK AT CHRIS HANI DRIVE NDULI STRAIGHT INTO VOORTREKKER STREET TILL TAXI RANK AT CERES AND RETURN ALONG THE SAME ROUTE.
K1 NDULI - STERKSPRUIT

FROM NDULI TAXI RANK NDULI, TURN RIGHT INTO CHRIS HANI DRIVE, TURN LEFT INTO R46 THEN INTO VOORTREKKER ROAD, CERES, THEN INTO R46, TURN LEFT INTO R301, TURN LEFT INTO R43, TURN LEFT INTO N1 (NEAR WORCESTER), PROCEED WITH N1 THROUGH DE DOORNS, TOUWSRIVER, LAINGSBURG, PRINCE ALBERT, LEEU-GAMKA, VIA BEAUFORT WEST, TURN RIGHT INTO R61, TURN LEFT INTO N9 (NEAR ABERDEEN), PROCEED ON N9 VIA GRAAFF-REINET, PROCEED ON N9 VIA BETHESDAWEG, TURN RIGHT INTO R61 VIA CRADOCK, PROCEED ON R61 THROUGH TARKASTAD, PROCEED ON R61 VIA QUEENSTOWN, TURN LEFT INTO N6 VIA JAMESTOWN, ALIWAL NOORD, TURN RIGHT INTO R58 VIA LADY GREY, TURN LEFT O R58 VIA LADY GREY, TURN LEFT INTO R392 TO INTO R392 TO STERKSPRUIT, RETURN WITH R392, RIGHT INTO R58 VIA ALIWAL NOORD, PROCEED ON R58 VIA BURGERSDORP, TURN RIGHT AND PROCEED ON R58 VIA VENTERSTAD, PROCEED ON R58 VIA COLESBERG, TURN LEFT ON N1 (NEAR COLESBERG), PROCEED ON N1 VIA HANOVER, RICHMOND, THREE SISTERS, BEAUFORT WEST, LEEU GAMKA, PRINCE ALBERT, LAINGSBURG, TOUWSRIVER, DE DOORNS, TURN RIGHT INTO R43 (NEAR WORCESTER), RIGHT INTO R301, RIGHT INTO R46 THROUGH VOORTREKKER ROAD, CERES, PROCEED ON R46, TURN RIGHT INTO CHRIS HANI DRIVE, NDULI TO THE NDULI TAXI RANK.

M98 NDULI, CERES - STERKSPRUIT

FROM NDULI CERES TAXI RANK TO TOUWSRIVER, LAINSBURG, BEAUFORT WEST, THREE SISTERS, RICHMOND, HANOVER, COLESBERG, VENTERSTAD, BURGERSDORP, ALIWAL-NORTH, STERKSPRUIT, AND RETURN ALONG THE SAME ROUTE.
H16 NDULI - NIEWEDORP (CERES)

FROM TAXI RANK IN CHRIS HANI ROAD NDULI, LEFT VOORTREKKER, RIGHT VOS STREET INTO NIEUWEDORP TAXI RANK, CERES AND RETURN ALONG THE SAME ROUTE. J85 CERES - STERKSPRUIT

FROM CERES NDULI TAXI RANK, CHRIS HANI STREET, LEFT INTO CERES PROCEED UNTIL WORCESTER ONTO N1, DE DOORNS, TOUWSRIVER, LAINGSBURG, LEEU GAMKA, BEAUFORT WEST, RIGHT ONTO R61, ABERDEEN (N9), GRAAFF-REINET, BETHESDA ROAD, PROCEED ALONG THE R61 UNTIL QUEENSTOWN, LEFT ONTO N6, ALONG N6 UNTIL ALIWAL NORTH, RIGHT INTO LADY GREY, LEFT TO STERKSPRUIT AND RETURN. T93 CERES - ZASTRON

FROM NDULI TAXI RANK TURN RIGHT INTO CHRIS HANI DRIVE, TURN LEFT INTO R46 THEN INTO VOORTREKKER ROAD CERES, THEN INTO R46 TURN LEFT INTO R301, TURN LEFT INTO R43, TURN INTO N1 (NEAR WORCESTER) PROCEED WITH N1 THROUGH DE DOORNS, TOUWSRIVER, LAINGSBURG, PRINCE ALBERT, LEEU - GAMKA VIA BEAUFORT WEST TO THREE SISTERS, RICHMOND, HANOVER TO COLESBURG PROCEED TO VENTERSTAAT, BURGERSDORP TO ALIWAL NORTH CROSS ORANGE RIVER TO ROUXVILLE TO ZASTRON AND RETURN ALONG THE SAME ROUTE.

U93 CERES - WELLINGTON

FROM THE TAXI RANK IN VOORTREKKER STREET, CERES, TURN LEFT INTO VOORTREKKER STREET, PROCEED ALONG VOORTREKKER STREET ONTO THE R46, AND PRECEDE ON THE R46 PASSING THE TOWNS OF WOLSELEY, TULBAGH, GOUDA, HERMON, TO WELLINGTON RAILWAY STATION AND RETURN ALONG THE SAME ROUTE. PLEASE NOTE THAT THIS AUTHORITY SHOULD NOT ALLOW OPERATORS TO DEVIATE FROM THE R46 TO PICK UP PASSENGERS IN THE TOWNS OF WOLSELEY, TULBAGH, GOUDA AND HERMON. THUS OPERATORS MUST REMAIN ON R46 FROM CERES TO WELLINGTON.

OP.8325344. (2) STANFIELD HARVEY H ID NO 5702245170085. (3) DISTRICT: WYNBERG. POSTAL ADDRESS: 7 NATALIE CRESCENT, MONTROSE PARK, MITCHELLS PLAIN, 7785. (4) NEW APPLICATION. (5) 1 X 10 PASSENGERS. (6) THE CONVEYANCE OF OTHER. (7) AUTHORITY:

SCHOLAR SERVICE

THE CONVEYANCE OF LEARNERS FROM THEIR RESIDENCES WHICH IS SITUATED IN THE FARM MITCHELL'S PLAIN LENTEGEUR TO THEIR RESPECTIVE SCHOOL NAMELY THE FARM WESPOORT PRIMARY SCHOOL AND RETURN ALONG THE SAME ROUTE.

TIME TABLE

MORNING 06H30 - 08H00 AFTERNOON 13H30 - 15H00

OP.8325346. (2) HLOYI BONAKELE MICHAEL BN ID NO 6203185872086. (3) DISTRICT: WYNBERG. POSTAL ADDRESS: NO 7 KHONZA STREET, MANDELA PARK, KHAYELITSHA, 7784. (4) ADDITIONAL AUTHORITY, PERMIT NO. 1841546/1 FROM HLOYI BONAKELE MICHAEL BN (15 X PASSENGERS, DISTRICT: WYNBERG). (5) 1 X 15 PASSENGERS. (6) THE CONVEYANCE OF TAXI PASSENGERS. (7) AUTHORITY: Permit No. 1841546/1

EXISTING

170 KHAYELITSHA - MFULENI

183 KHAYELITSHA - EERSTE RIVER

184 KHAYELITSHA - BLACKHEATH

I85 KHAYELITSHA - KUILS RIVER

ADDITIONAL AUTHORITY

S75 KHAYELITSHA - UMTATA

FROM KHAYELITSHA, LEFT INTO LANSDOWNE ROAD, LEFT INTO MEW WAY, LEFT ONTO N2 OFF-RAMP TO THE R300, ONTO N1 TO BEAUFORT WEST INTO DONKIN STREET, RIGHT INTO VOORTREKKER ROAD INTO R61 ALONG R61 TO ABERDEEN, LEFT ONTO R57 TO GRAAFF REINET THEN ALONG THE R61 TO QUEENSTOWN, COFIMVABA, ENGCOBO STRAIGHT TO UMTATA AND RETURN.

060 KHAYELITSHA - MDANTSANE

FROM KHAYELITSHA LEFT INTO MEW WAY, LEFT ONTO R300, RIGHT ONTO N1 ALONG N1 TO BEAUFORT WEST RIGHT ONTO R61 TO ABERDEEN, RIGHT ONTO R63 TO KEISKAMMAHOEK, PROCEED ALONG R352 TO TANDALA, LEFT ONTO N2 TO KING WILLIAMS TOWN, RIGHT INTO WELLINGTON STREET TO TAXI RANK IN KING WILLIAMS TOWN, MDANTSANE AND RETURN THE SAME ROUTE.

O61 KHAYELITSHA - MDANTSANE

FROM KHAYELITSHA LEFT INTO MEW WAY, RIGHT ONTO N2, PAST SOMERSET WEST, GRABOUW, CALEDON, SWELLENDAM, RIVERSDALE, GEORGE, KNYSNA, HUMANSDORP, PORT ELIZABETH, GRAHAMSTOWN TO FISH RIVER NEAR PEDDIE AND RAY TO KING WILLIAMS TOWN MDANTSANE AND RETURN THE SAME ROUTE.

E99 KHAYELITSHA - MDANTSANE

FROM THE TREK GARAGE IN LANSDOWNE ROAD KHAYELITSHA, LEFT INTO MEW WAY, LEFT ONTO N2, LEFT ONTO R300, ONTO N1, ALONG N1 TO BEAUFORT WEST, RIGHT INTO R61, ALONG R61 TOWARDS GRAAFF REINETTE, TURN RIGHT TO PORT ELIZABETH, THROUGH JANSENVILLE, SOMERSET EAST, ADELAIDE, FORT BEAUFORT, MADALA, ALICE, KING WILLIAMS TOWN TO MDANTSANE AND RETURN ALONG THE SAME ROUTE SUBJECT TO THE CONDITION THAT ON THE FORWARD JOURNEY NO PASSENGERS ARE PICKED -UP AFTER LEAVING KHAYELITSHA AND ON THE RETURN JOURNEY NO PASSENGERS ARE DROPPED-OFF BEFORE REACHING KHAYELITSHA.

M51 KHAYELITSHA - MATATIELE

FROM TAXI RANK AT THE TREK GARAGE IN LANSDOWNE ROAD KHAYELITSHA, LEFT INTO MEW-WAY, LEFT ONTO R300, ONTO N1 ALONG N1 TO BEAUFORT WEST, INTO DONKIN STREET, RIGHT INTO VOORTREKKER STREET, INTO R61 TO ABERDEEN, LEFT ONTO R57 TO GRAAF REINET, LEFT ONTO N10 TO MIDDELBURG, LEFT ONTO R58 TO STEYNSBURG, MOLTENO, DORDRECHT, ELLIOT, INDWE, MACLAER, MOUNT FLETCHER STRAIGHT TO MATATIELE AND RETURN THE SAME ROUTE.

S61 KHAYELITSHA - TSOLO

FROM KHAYELITSHA, LEFT INTO LANSDOWNE ROAD, LEFT INTO MEW WAY, LEFT ONTO N2 OFF-RAMP TO THE R300, ONTO N1 TO BEAUFORT WEST INTO DONKIN STREET, RIGHT INTO VOORTREKKER ROAD INTO R61 TO ABERDEEN, LEFT ONTO R57 TO GRAAFF REINET LEFT ONTO N10 TO MIDDELBURG, LEFT ONOT R58 TO STEYNBURG, MOLTENO, DORDRECHT, ELLIOT, INDWE, MACLEAR, TSOLO AND RETURN ALONG THE SAME ROUTE. S74 KHAYELITSHA - TELLE BRIDGE

FROM KHAYELITSHA, LEFT INTO LANSDOWNE ROAD, LEFT INTO MEW WAY, LEFT ONTO N2 OFF-RAMP TO THE R300, ONTO THE N1 PROCEED ALONG THE N1 TO BEAUFORT WEST, THREE SISTERS, RICHMOND, HANOVER, COLESBURG, VENTERSTAD, BURGERSDORP, ALIWAL NORTH, LADY GREY, RIGHT ONTO R393 TO STERKSPRUIT, PALMIET AT TELLE BRIDGE AND RETURN.

L80 KHAYELITSHA - WILLOWVALE

FROM TAXI RANK AT THE TREK GARAGE IN LANSDOWNE ROAD KHAYELITSHA, LEFT INTO MEW WAY, LEFT ONTO R300, ONTO N1 ALONG N1 TO BEAUFORT WEST, INTO

DONKIN STREET, RIGHT INTO VOORTREKKER STREET, INTO R61, ALONG R61 TO ABERDEEN, LEFT ONTO R57 TO GRAAFF REINET, THEN ALONG THE R61 TO QUEENSTOWN, COFIMVABA, TSOMO, NGQAMAKHWE, BUTTERWORTH, IDUTYWA STRAIGHT TO WILLOWVALE AND RETURN.

S37 KHAYELITSHA - EAST LONDON

FROM KHAYELITSHA, LEFT INTO LANSDOWNE ROAD, LEFT INTO MEW WAY, LEFT ONTO N2 OFF-RAMP TO THE R300, ONTO THE N1 PROCEED ALONG THE N1 TO BEAUFORT WEST, RIGHT INTO R61 TOWARDS GRAAF REINET, PEARSON THROUGH JANSENVILLE, SOMERSET EAST, ADELAIDE, ALICE, FORT BEAUFORT, MADALA, KING WILLIAMS TOWN, BISHO, MDANTSANE, EAST LONDON AND RETURN ALONG THE SAME ROUTE. C38 KHAYELITSHA - QUEENSTOWN

FROM THE TAXI RANK AT THE TREK GARAGE IN LANSDOWNE ROAD KHAYELITSHA, LEFT INTO MEW WAY, LEFT ONTO R300, ONTO N1, ALONG N1 TO BEAUFORT WEST, INTO DONKIN STREET, RIGHT INTO VOORTREKKER STREET, INTO R61, ALONG R61 TO ABERDEEN, LEFT ONTO R57 TO GRAAFF REINET, THEN ALONG THE R61 TO QUEENSTOWN, RIGHT INTO ROBERTSON ROAD, RIGHT INTO CALDERWOOD STREET TO TAXI RANK IN CALDERWOOD STREET QUEENSTOWN AND RETURN ALONG THE SAME ROUTE.

064 KHAYELITSHA - EAST LONDON

FROM KHAYELITSHA, LEFT INTO MEW WAY, RIGHT ONTO N2, PAST SOMERSET WEST, GRABOUW, CALEDON, SWELLENDAM, RIVERSDALE, GEORGE, KNYSNA, HUMANSDORP, PORT ELIZABETH, GRAHAMSTOWN, FORT BEAUFORT, ALICE, KING WILLIAMS TOWN, MDANTSANE TO EAST LONDON AND RETURN THE SAME ROUTE.

F55 KHAYELITSHA - KING WILLIAMSTOWN

FROM TAXI RANK AT THE TREK GARAGE IN KHAYELITSHA, INTO LANSDOWNE ROAD, LEFT INTO MEW WAY, RIGHT ONTO N2, ALONG N2 TO KING WILLIAMSTOWN AND RETURN ALONG THE SAME ROUTE.

L79 KHAYELITSHA - LADY FRERE

FROM TAXI RANK AT THE TREK GARAGE IN LANSDOWNE ROAD KHAYELITSHA, LEFT INTO MEW WAY, LEFT ONTO R300, ONTO N1 ALONG N1 TO BEAUFORT WEST INTO DONKIN STREET, RIGHT INTO VOORTREKKER STREET, INTO R61, ALONG R61 TO ABERDEEN, LEFT ONTO R57 TO GRAAF REINET, THEN ALONG THE R61 TO QUEENSTOWN, STRAIGHT TO LADY FRERE AND RETURN THE SAME ROUTE. E9 KHAYELITSHA - EAST LONDON

FROM TAXI RANK AT THE TREK GARAGE IN KHAYELITSHA, INTO LANSDOWNE ROAD, LEFT INTO MEW WAY, RIGHT ONTO N2, ALONG N2 TO KING WILLIAMS TOWN, ALONG N2 TO THE AMALINDA OFF-RAMP IN EAST LONDON, PROCEED ALONG THE OFF-RAMP TO THE STOP STREET, TURN RIGHT INTO VOORTREKKER ROAD AND PROCEED ALONG VOORTREKKER ROAD WHICH BECOMES AMALINDA MAIN ROAD TO THE FRERE HOSPITAL, TURN RIGHT INTO LENNOX ROAD AND PROCEED TO THE 4 WAY STOP AT THE ORIENTAL PLAZA, PROCEED ALONG MILNER ROAD TO THE STOP STREET, TURN RIGHT INTO ST. JOHN'S ROAD TO THE ROBOT, THEN TURN LEFT INTO NORTH WEST EXPRESS WAY, PROCEED ALONG NORTH WEST EXPRESS WAY WHICH BECOMES BUFFALO STREET, TURN INTO EAST LONDON TAXI CITY RANK AND RETURN.

OP.8325359. (2) MZUZU LUVO L ID NO 8702226002080. (3) DISTRICT: BELLVILLE. POSTAL ADDRESS: 14688 NTYATYEKA STREET, BLOEKOMBOS, KRAAIFONTEIN, 7785. (4) NEW APPLICATION. (5) 1 X 15 PASSENGERS. (6) THE CONVEYANCE OF OTHER. (7) AUTHORITY: CHARTER SERVICES

FROM PICK UP POINTS WITHIN A RADIUS OF 40 KILOMETRES FROM PLACE OF BUSINESS SITUATED AT 14688 TYATYEKA STREET, BLOEKOMBOS, KRAAIFONTEIN TO POINTS WITHIN THE REPUBLIC OF SOUTH AFRICA AND RETURN.

OP.8325366. (2) DLALUHLAZA LUNCEDO L ID NO 8409145872086. (3) DISTRICT: BELLVILLE. POSTAL ADDRESS: HOUSE 14723 MALIFA STREET, BLOEKOMBOS, KRAAIFONTEIN, 7570. (4) ADDITIONAL AUTHORITY, PERMIT NO. 1782600/3 FROM DLALUHLAZA LUNCEDO L (14 X PASSENGERS, DISTRICT: BELLVILLE). (5) 1 X 14 PASSENGERS. (6) THE CONVEYANCE OF TAXI PASSENGERS. (7) AUTHORITY:

Permit No. 1782600/3

F15 BLOEKOMBOS - BELLVILLE

ADDITIONAL AUTHORITY

Q74 BELLVILLE - CERES

FROM BELLVILLE TAXI RANK CHARL MALAN ROAD, VOORTREKKER ROAD, R300, N1, KLAPMUTS ROAD TO WELLINGTON ROAD, R303 PAST HERMON, TULBAGH, WOLSELY TO CERES AND RETURN ALONG THE SAME ROUTE. DROP OFF ONLY.

R94 BELLVILLE - ROBERTSON

FROM BELLVILLE STATION TRANSPORT INTERCHANGE OFF BELLRAIL ROAD, LEFT INTO BELLRAIL ROAD, RIGHT INTO CHARL MALAN STREET, LEFT INTO VOORTREKKER ROAD, RIGHT INTO DURBAN ROAD (NO PICK UP & DROP OFFS) RIGHT ONTO N1 OFF-RAMP ONTO THE N1 VIA HOOG STREET, LEFT INTO HOOG STREET VIA WORCESTER VIA R60 RIGHT INTO ROBERTSON TAXI RANK AND RETURN ALONG THE SAME ROUTE.

H56 BELLVILLE - HERMANUS

FROM TAXI RANK AT BELLVILLE CHARL MALAN STREET RIGHT INTO VOORTREKKER STREET RIGHT INTO R300 LEFT INTO N2 ALONG N2 TO SOMERSET WEST, GRABOUW, BOTRIVER LEFT INTO HAWSTON, ZWELIHLENA HERMANUS TAXI RANK AND RETURN ALONG THE SAME ROUTE.

K91 BELLVILLE - GEORGE

FROM BELLVILLE INTERCHANGE, RIGHT INTO VOORTREKKER ROAD, R300, N2, SOMERSET WEST, GRABOUW, CALEDON, HEIDELBERG, MOSSEL BAY TO GEORGE TAXI RANK AND RETURN ALONG THE SAME ROUTE.

40 BELLVILLE - WALLACEDENE

FROM TAXI RANK AT BELLVILLE RAILWAY STATION, RIGHT INTO CHARL MALAN STREET, RIGHT INTO VOORTREKKER ROAD, LEFT INTO OLD PAARL ROAD PAST BRACKENFELL, NORTHPINE, SCOTTSDENE TO WALLACEDENE TURN-OFF TO TAXI RANK WALLACEDENE AND RETURN ALONG THE SAME ROUTE.

G30 BELLVILLE - UMTATA

FROM TAXI RANK AT BELLVILLE IN CHARL MALAN STREET RIGHT INTO VOORTREKKER STREET LEFT ONTO R300 RIGHT ONTO N1 ALONG N1 PROCEED UNTIL BEAUFORT WEST RIGHT ONTO R61 ALONG R61 AND PROCEED UNTIL ABERDEEN LEFT ONTO R57 AND PROCEED UNTIL GRAAF-REINET RIGHT ONTO R62 ALONG R61 UNTIL TAXI RANK AT UMTATA AND RETURN ALONG THE SAME ROUTE.

J23 BELLVILLE - EAST LONDON

FROM BELLVILLE TAXI RANK INTO CHARL MALAN, RIGHT VOORTREKKER ROAD, RIGHT R300, LEFT N2, PROCEED ON N2 PAST SOMERST WEST, GRABOUW, CALEDON, RIVIERSONDEREND, RIVERSDAL, MOSSEL BAY, GEORGE, KNYSNA, PLETTENBERG BAY, HUMANSDORP, PORT ELIZABETH, GRAHAMSTOWN INTO R72, ALONG R72 TO TAXI RANK IN EAST LONDON AND RETURN ALONG THE SAME ROUTE.

T7 BELLVILLE - STERKSPRUIT

FROM BELLVILLE STATION TRANSPORT INTERCHANGE OFF BELLRAIL ROAD, LEFT INTO BELLRAIL ROAD, RIGHT INTO CHARL MALAN STREET, LEFT INTO VOORTREKKER ROAD, RIGHT INTO DURBAN ROAD (NO PICK UP AND DROP OFFS) RIGHT ONTO N1 OFF-RAMP ONTO THE N1, VIA PAARL, WORCESTER, LAINGSBURG, BEAUFORT WEST, THREE SISTERS, RICHMOND, HANOVER, VENTERSTAD, BURGERSDORP, ALIWAL NORTH TO STERKSPRUIT AND RETURN ALONG THE SAME ROUTE.

T11 BELLVILLE - MATATIELE

FROM BELLVILLE STATION TRANSPORT INTERCHANGE OFF BELLRAIL ROAD, LEFT INTO BELLRAIL ROAD, RIGHT INTO CHARL MALAN STREET, LEFT INTO VOORTREKKER ROAD, RIGHT INTO DURBAN ROAD, (NO PICK UP AND DROP OFFS) RIGHT ONTO N1 OFF-RAMP ONTO N1, VIA PAARL, WORCESTER, LAINGSBURG, BEAUFORT WEST, THREE SISTERS, RICHMOND, HANOVER, MIDDELBURG, STEYNSBURG, MOLTENO, DORDRECHT, ELLIOT, UGIE, MACLEAR, MOUNT FLETCHER TO MATATIELE AND RETURN ALONG THE SAME ROUTE.

T12 BELLVILLE - CALA

FROM BELLVILLE STATION TRANSPORT INTERCHANGE OFF BELLRAIL ROAD, LEFT INTO BELLRAIL ROAD, RIGHT INTO CHARL MALAN STREET, LEFT INTO VOORTREKKER ROAD, RIGHT INTO DURBAN ROAD, (NO PICK UP AND DROP OFFS) RIGHT ONTO N1 OFF-RAMP ONTO THE N1, VIA PAARL, WORCESTER, LAINGSBURG, BEAUFORT WEST, ABERDEEN, GRAAFF REINET, CRADOCK, TARKASTAD, QUEENSTOWN, LADY FRERE TO CALA AND RETURN ALONG THE SAME ROUTE.

T13 BELLVILLE - WILLOWVALE

FROM BELLVILLE STATIONTRANSPORT INTERCHANGE OFF BELLRAIL ROAD, LEFT INTO BELLRAIL ROAD, RIGHT INTO CHARL MALAN STREET, LEFT INTO VOORTREKKER ROAD, RIGHT INTO DURBAN ROAD, (NO PICK UP AND DROP OFFS) RIGHT ONTO N1 OFF-RAMP ONTO THE N1, VIA PAARL, WORCESTER, LAINGSBURG, BEAUFORT WEST, ABERDEEN, GRAAFF REINET, CRADOCK, TARKASTAD, QUEENSTOWN, COFIMVABA, TSOMO, NGQAMKWE, CENTANE TO WILLOWVALE AND RETURN ALONG THE SAME ROUTE. T3 BELLVILLE - MATATIELE

FROM BELLVILLE STATION TRANSPORT INTERCHANGE OFF BELLRAIL ROAD, LEFT INTO BELLRAIL ROAD, RIGHT INTO CHARL MALAN STREET, LEFT INTO VOORTREKKER ROAD, RIGHT INTO DURBAN ROAD, (NO PICK UP AND DROP OFFS) RIGHT ONTO N1 OFF-RAMP ONTO THE N1 VIA PAARL, WORCESTER, LAINGSBURG, BEAUFORT WEST, ABERDEEN, GRAAFF REINET, MIDDELBURG, STEYNSBURG, MOLTENO, DORDRECHT, INDWE, ELLIOT, UGIE, MACLEAR, MOUNT FLETCHER TO MATATIELE AND RETURN ALONG THE SAME ROUTE.

T4 BELLVILLE - MATATIELE

FROM BELLVILLE STATION TRANSPORT INTERCHANGE OFF BELLRAIL ROAD, LEFT INTO BELLRAIL ROAD, RIGHT INTO CHARL MALAN STREET, LEFT INTO VOORTREKKER ROAD, RIGHT INTO DURBAN ROAD, (NO PICK UP AND DROP OFFS) RIGHT ONTO N1 OFF-RAMP ONTO THE N1, VIA PAARL, WORCESTER, LAINGSBURG, BEAUFORT WEST, ABERDEEN, GRAAFF REINET, CRADOCK, TARKASTAD, QUEENSTOWN, LADY FRERE, CALA, ELLIOT, UGIE, MACLEAR, MOUNT FLETCHER TO MATATIELE AND RETURN ALONG THE SAME ROUTE.

T5 BELLVILLE - UMTATA

FROM BELLVILLE STATION TRANSPORT INTERCHANGE OFF BELLRAIL ROAD, LEFT INTO BELLRAIL ROAD, RIGHT INTO CHARL MALAN STREET, LEFT INTO VOORTREKKER ROAD, RIGHT INTO DURBAN ROAD, (NO PICK UP AND DROP OFFS) RIGHT ONTO N1 OFF-RAMP ONTO THE N1, VIA PAARL, WORCESTER, LAINGSBURG, BEAUFORT WEST, ABERDEEN, GRAAFF REINET, MIDDELBURG, STEYNSBURG, CRADOCK, SADA, QUEENSTOWN, LADY FRERE, COFIMVABA, TSOMO, ENGCOBO, DORDRECHT, INDWE,

UGIE, MACLEAR, TSOLO, QUMBU, MOUNT FRERE, MOUNT FLETCHER, MATATIELE, KOKSTAD, PEARSTON, ADELAIDE, FORT BEAUFORT, ALICE, PEDDIE, KING WILLIAMSTOWN, EAST LONDON, BUTTERWORTH, CENTANE, IDUTYWA, WILLOWVALE TO UMTATA AND RETURN ALONG THE SAME ROUTE.

T6 BELLVILLE - KING WILLIAMS TOWN

FROM BELLVILLE STATION TRANSPORT INTERCHANGE OFF BELLRAIL ROAD, LEFT INTO BELLRAIL ROAD, RIGHT INTO CHARL MALAN STREET, LEFT INTO VOORTREKKER ROAD, RIGHT INTO DURBAN ROAD, (NO PICK UP AND DROP OFFS) RIGHT ONTO N1 OFF-RAMP ONTO THE N1, VIA PAARL, WORCESTER, LAINGSBURG, BEAUFORT WEST, ABERDEEN, GRAAFF REINET, CRADOCK, TARKASTAD, QUEENSTOWN, CATHACART, STUTTERHEIM TO KING WILLIAMS TOWN AND RETURN ALONG THE SAME ROUTE. T8 BELLVILLE - LADY FRERE

FROM BELLVILLE SATION TRANSPORT INTERCHANGE OFF BELLRAIL ROAD, LEFT INTO BELLRAIL ROAD, RIGHT INTO CHARL MALAN STREET, LEFT INTO VOORTREKKER ROAD, RIGHT INTO DURBAN ROAD, (NO PICK UP AND DROP OFFS) RIGHT ONTO N1 OFF-RAMP ONTO THE N1, VIA PAARL, WORCESTER, LAINGSBURG, BEAUFORT WEST, ABERDEEN, GRAAFF REINET, CRADOCK, TARKASTAD, QUEENSTOWN TO LADY FRERE AND RETURN ALONG THE SAME ROUTE.

T10 BELLVILLE - IDUTYWA

FROM BELLVILLE STATION TRANSPORT INTERCHANGE OFF BELLRAIL ROAD, LEFT INTO BELLRAIL ROAD, RIGHT INTO CHARL MALAN STREET, LEFT INTO VOORTREKKER ROAD, RIGHT INTO DURBAN ROAD, (NO PICK UP AND DROP OFFS) RIGHT ONTO N1 OFF-RAMP ONTO THE N1, VIA PAARL, WORCESTER, LAINGSBURG, BEAUFORT WEST, ABERDEEN, GRAAFF REINET, CRADOCK, TARKASTAD, QUEENSTOWN, COFIMVABA, TSOMO, NGQAMAKWE, BUTTERWORTH TO IDUTYWA AND RETURN ALONG THE SAME ROUTE. T14 BELLVILLE - UMTATA

FROM BELLVILLE STATION TRANSPORT INTERCHANG OFF BELLRAIL ROAD, LEFT INTO BELLRAIL ROAD, RIGHT INTO CHARL MALAN STREET, LEFT INTO VOORTREKKER ROAD, RIGHT INTO DURBAN ROAD, (NO PICK UP AND DROP OFFS) RIGHT ONTO N1 OFF-RAMP ONTO THE N1, VIA PAARL, WORCESTER, LAINGSBURG, BEAUFORT WEST, ABERDEEN, GRAAFF REINET, CRADOCK, TARKASTAD, QUEENSTOWN, COFIMVABA, TSOMO, NGQAMAKWE, CENTANE, WILLOWVALE, IDUTYWA, ELLIOTDALE, MQANDULI TO UMTATA AND RETURN ALONG THE SAME ROUTE.

OP.8325368. (2) PARKER FAGHRIE F ID NO 7707175089088. (3) DISTRICT: CAPE TOWN. POSTAL ADDRESS: 103 KIMBERLEY STREET, GOODWOOD, 7460. (4) NEW APPLICATION. (5) 1 X 4 PASSENGERS. (6) THE CONVEYANCE OF OTHER. (7) AUTHORITY:

METERED TAXI SERVICE

WITH PICK UP RADIUS OF 50 KILOMETRES FROM PLACE OF BUSINESS WHICH IS SITUATED AT NO 103 KIMBERLY STREET GOODWOOD TO POINTS SITUATED WITHIN A 50 KILOMETRES RADIUS AND RETURN.

TARIFFS

START (FLAG FALL).....R2, 00 FOR EACH KILOMETRE....R10, 00

WAITING TIME

FOR EVERY HOUR WAITING TIME.....R48, 00

(ONLY TO BE CHARGED WHEN THE HIRER REQUESTED THE TAXI TO WAIT) LUGGAGE

FOR THE FIRST 25 KILOGRAMSNO CHARGE FOR EVERY EXTRA 25 KILOGRAMS OR PART THEREOF ... R1, 00

OP.8325369. (2) WILLIAMS MUSTAPHA M ID NO 7009265304083. (3) DISTRICT: WYNBERG. POSTAL ADDRESS: 21 PINEWOOD ROAD, BONTEHEUWEL, 7764. (4) NEW APPLICATION. (5) 1 X 7 PASSENGERS. (6) THE CONVEYANCE OF OTHER. (7) AUTHORITY:

METERED TAXI SERVICES

WITHIN A RADIUS OF 50 KILOMETRES FROM PLACE OF BUSINESS SITUATED AT 21 PINEWOOD ROAD, BONTEHEUWEL AND RETURN.

TARIFFS

START (FLAG FALL).....R2, 00 FOR EACH KILOMETRE....R10, 00

WAITING TIME: FOR EVERY HOUR WAITING TIME....R48, 00 (ONLY TO BE CHARGED WHEN THE HIRER REQUESTED THE TAXI TO WAIT) LUGGAGE: FOR THE FIRST 25 KILOGRAMNO CHARGE FOR EVERY EXTRA 25 KILOGRAM OR PART THEREOF ... R1, 00

OP.8325400. (2) JEFTHAS BERENICE BM ID NO 7409120213083. (3) DISTRICT: PAARL. POSTAL ADDRESS: POS BUS 359, FRANSCHHOEK, 7490. (4) NEW APPLICATION. (5) 1 X 8 PASSENGERS. (6) THE CONVEYANCE OF OTHER. (7) AUTHORITY:

CHARTER SERVICE

FROM PLACE OF BUSINESS WHICH IS SITUATED AT NO 5 ROBERTSVLEI ROAD, FRANSCH HOEK WITH A PICK UP RADIUS OF 35 KILOMETRES WITHIN THE REPUBLIC OF SOUTH AFRICA AND RETURN ALONG THE SAME ROUTE. STAFF SERVICE

THE CONVEYANCE OF STAFF FROM THEIR RESIDENCES WHICH IS SITUATED AT FRANSCHOEK, PAARL, STELLENBOSCH, WOODSTOCK, MALMESBURY, BARRYDALE, STANFORD, NAPIER, CALEDON, SWELLENDAM, ASHTON, WORCESTER AND WELLINGTON TO THEIR RESPECTIVE PLACE OF EMPLOYMENT NAMELY MASIQHAME TRADING AND FRANSCHOEK ESTATE SECURITY AND RETURN ALONG THE SAME ROUTE. TIME TABLE

MORNING 05H00 - 07H00 EVENING 18H00 - 20H00

OP.8325401. (2) JEFTHAS BERENICE BM ID NO 7409120213083. (3) DISTRICT: PAARL. POSTAL ADDRESS: POS BUS 359, FRANSCHHOEK, 7490. (4) NEW APPLICATION. (5) 1 X 5 PASSENGERS. (6) THE CONVEYANCE OF OTHER. (7) AUTHORITY:

SEE APPLICATION NUMBER 8325400 FOR DETAILED ROUTE DESCRIPTION

OP.8325402. (2) JEFTHAS BERENICE BM ID NO 7409120213083. (3) DISTRICT: PAARL. POSTAL ADDRESS: POS BUS 359, FRANSCHHOEK, 7490. (4) NEW APPLICATION. (5) 1 X 8 PASSENGERS. (6) THE CONVEYANCE OF OTHER. (7) AUTHORITY:

SEE APPLICATION NUMBER 8325400 FOR DETAILED ROUTE DESCRIPTION

OP.8325403. (2) JEFTHAS BERENICE BM ID NO 7409120213083. (3) DISTRICT: PAARL. POSTAL ADDRESS: POS BUS 359, FRANSCHHOEK, 7490. (4) NEW APPLICATION. (5) 1 X 22 PASSENGERS. (6) THE CONVEYANCE OF OTHER. (7) AUTHORITY:

SEE APPLICATION NUMBER 8325400 FOR DETAILED ROUTE DESCRIPTION

OP.8325421. (2) MHUKANE SIBONELO DAVID SD ID NO 6910205718087. (3) DISTRICT: WYNBERG. POSTAL ADDRESS: ZONE 27 - 14, LANGA, 7455. (4) NEW APPLICATION. (5) 1 X 14 PASSENGERS. (6) THE CONVEYANCE OF TAXI PASSENGERS. (7) AUTHORITY:

9 LANGA - CAPE TOWN

FROM TAXI RANK AT LANGA OPPOSITE MUNICIPAL OFFICES, ALONG WASHINGTON DRIVE, LEFT INTO BHUNGA ROAD, RIGHT ONTO N2, SETTLERS WAY, ALONG EASTERN BOULEVARD, LEFT INTO OSWALD PIROW ROAD, RIGHT INTO TOP DECK CAPE TOWN RAILWAY STATION CAPE TOWN AND RETURN ALONG THE SAME ROUTE.

C49 LANGA - UMTATA

FROM TAXI RANK IN LANGA, RIGHT INTO WASHINGTON STREET, LEFT INTO VANGUARD DRIVE, LEFT ONTO OFF-RAMP ONTO N1 TOWARD PAARL, ALONG N1 TO BEAUFORT WEST, IN DONKIN STREET, RIGHT INTO VOORTEKKER STREET, INTO R61, ALONG R61 TO ABERDEEN, LEFT ONTO R57 TO GRAAFF REINET, THEN ALONG THE R61 TO CRADOCK, ALONG R61 TO QUEENSTOWN, ALONG R61 THROUGH ST MARKS, LEFT INTO MAHALA ROAD, INTO COFIMVABA STREET, INTO R61 TO UMTATA, LEFT INTO MADELA STREET TO TAXI RANK IN UMTATA AND RETURN ALONG THE SAME ROUTE.

FROM TAXI RANK IN WASHINGTON STREET LANGA, INTO WASHINGTON STREET, LEFT INTO VANGUARD DRIVE, ONTO N7, LEFT INTO BOSMANSDAM ROAD, RIGHT INTO MONTAGUE DRIVE, RIGHT INTO KOEBERG ROAD, ALONG KOEBERG ROAD TO TAXI RANK AT KILLARNEY AND RETURN ALONG THE SAME ROUTE.

OP.8325424. (2) FAYINDLALA MZWABANTU M M ID NO 8004215511084. (3)
DISTRICT: KUILSRIVIER. POSTAL ADDRESS: 36 NDINISA STREET, EXTENSION 5,
MFULENI, 7100. (4) ADDITIONAL AUTHORITY, PERMIT NO. 1848857/0 FROM
FAYINDLALA MZWABANTU M M (15 X PASSENGERS, DISTRICT: KUILSRIVIER). (5) 1
X 15 PASSENGERS. (6) THE CONVEYANCE OF TAXI PASSENGERS. (7) AUTHORITY:
Permit No. 1848857/0

V49 MFULENI - NYANGA

.

ADDITIONAL AUTHORITY

LONG DISTANCE SERVICES

D89 MFULENI - EAST LONDON

FROM TAXI RANK IN MAIN ROAD MFULENI, INTO MAIN ROAD, LEFT INTO EERSTE RIVER WAY, LEFT INTO ROTTERDAM ROAD, LEFT INTO HINDLE ROAD, RIGHT ONTO R300, ONTO N1, ALONG N1 TO BEAUFORT WEST, RIGHT INTO R61, ALONG R61 TO EAST LONDON AND RETURN ALONG THE SAME ROUTE.

E55 MFULENI - UMTATA

FROM TAXI RANK IN MFULENI, INTO MAIN ROAD, LEFT INTO EERSTE RIVER WAY, LEFT INTO ROTTERDAM ROAD, LEFT INTO HINDLE ROAD, RIGHT ONTO R300, ONTO N1, ALONG N1 TO BEAUFORT WEST, RIGHT INTO R61, ALONG R61 TO UMTATA WHICH BECOMES MAIN ROAD UMTATA, TO TAXI RANK IN MAIN ROAD UMTATA AND RETURN ALONG THE SAME ROUTE.

E56 MFULENI - MACLEAR

FROM TAXI RANK IN MFULENI, INTO MAIN ROAD, LEFT INTO EERSTE RIVER WAY, LEFT INTO ROTTERDAM ROAD, LEFT INTO HINDLE ROAD, RIGHT ONTO R300, ONTO N1, ALONG N1 TO HANOVER, RIGHT INTO R56, ALONG R56 TO TAXI RANK IN MACLEAR AND RETURN ALONG THE SAME ROUTE.

E57 MFULENI - PORT ELIZABETH

FROM TAXI RANK IN MFULENI, INTO MAIN ROAD, RIGHT INTO EERSTE RIVER WAY, LEFT ONTO N2, ALONG N2 TO PORT ELIZABETH, LEFT INTO IBHAYI, OVER UITENHAGE ROAD, INTO NTSHEKISA ROAD, LEFT INTO NORBONGO ROAD TO TAXI RANK AT NJOLI SQUARE PORT ELIZABETH AND RETURN ALONG THE SAME ROUTE. P95 MFULENI - GATYANA

FROM MFULENI TAXI RANK IN EERSTE RIVER THEN LEFT INTO HINDLE ROAD RIGHT ONTO R300 ONTO N1 ALONG GRAAFF REINET, CRADOCK, TARKASTAD, QUEENSTOWN PASS THROUGH TURN LEFT OVER THE BRIDGE INTO COFIMVABA RIGHT INTO TSOMO ALONG NGQAMAKHWE, NDABKAZI, GCUMA, IDUTYWA UNTIL GATYANA AND RETURN TO THE SAME PLACE.

078 MFULENI - IDUTYWA

FROM MFULENI TAXI RANK IN MAIN ROAD LEFT INTO EERSTERIVER WAY LEFT INTO ROTTERDAM ROAD LEFT INTO MIDDLE ROAD RIGHT ONTO R300 ONTO N1 ALONG INTO BEAUFORT WEST RIGHT ONTO R61, COFIMVABA TURN RIGHT TO TSOMO, MGQAMAKWE, BUTTERWORTH, IDUTYWA AND RETURN ALONG THE SAME ROUTE.

T83 MFULENI - EAST LONDON

FROM MFULENI PUBLIC TRANSPORT INTERCHANGE, SITUATED C/O MFULENI MAIN ROAD AND NQUBELANI ROAD, RIGHT INTO MFULENI MAIN ROAD, LEFT INTO EERSTE RIVER WAY, LEFT INTO FAURE - KLIPFONTEIN ROAD, LEFT INTO HINDLE ROAD, RIGHT ONTO THE R300, ONTO THE N1 PROCEED ALONG THE N1 TO BEAUFORT WEST, RIGHT INTO R61 TOWARDS GRAAFF - REINET, TURN RIGHT INTO PORT ELIZABETH, THROUGH JANSENVILLE, SOMERSET EAST, ADELAIDE, ALICE, FORT BEAUFORT, MADALA, KING WILLIAMS TOWN, BISHO, MDANTSHANE, EAST LONDON AND RETURN ALONG THE SAME ROUTE.

T84 MFULENI - WILLOWVALE

FROM MFULENI PUBLIC TRANSPORT INTERCHANGE, SITUATED C/O MFULENI MAIN ROAD AND NQUBELANI ROAD, RIGHT INTO MFULENI MAIN ROAD, LEFT INTO EERSTE RIVER WAY, LEFT INTO FAURE - KLIPFONTEIN ROAD, LEFT INTO HINDLE ROAD, RIGHT ONTO THE R300, ONTO THE N1 PROCEED ALONG THE N1 TO BEAUFORT WEST, RIGHT INTO R61 COFIMVABA, TURN RIGHT INTO TSOMO, NGQAMAKWE, BUTTERWORTH, IDUTYWA, TURN RIGHT R410 GATYANE, SHUNSHINE RAND WILLOWVALE AND RETURN.

OP.8325444. (2) SIDAKWA ZALENI Z ID NO 5310205723081. (3) DISTRICT: WYNBERG. POSTAL ADDRESS: 55205 KUYASA, KHAYELITSHA, 7784. (4) NEW APPLICATION. (5) 1 X 16 PASSENGERS. (6) THE CONVEYANCE OF TAXI PASSENGERS. (7) AUTHORITY:

E10 KHAYELITSHA - ELSIES RIVER

FROM TAXI RANK IN KHAYELITSHA, INTO HOZA AVENUE, INTO LANSDOWNE ROAD, LEFT INTO TUNGWANE ROAD, LEFT ONTO N2, ALONG N2, ONTO BORCHARDS QUARRY OFF-RAMP, RIGHT INTO MODDERDAM ROAD, LEFT INTO 35TH STREET WHICH BECOMES VAN RIEBEECK ROAD, LEFT INTO EPPING AVENUE, OVER 21ST AVENUE, INTO CONSANI ROAD TO TAXI RANK AT ELSIES RIVER TERMINUS AND RETURN ALONG THE SAME ROUTE.

E11 KHAYELITSHA - PAROW RAILWAY STATION PAROW

FROM TAXI RANK IN KHAYELITSHA, INTO HOZA AVENUE, INTO LANSDOWNE ROAD, LEFT INTO TUNGWANE ROAD, LEFT ONTO N2, ALONG N2, ONTO BORCHARDS QUARRY OFF-RAMP, RIGHT INTO MODDERDAM ROAD, LEFT INTO 35TH STREET WHICH BECOMES VAN RIEBEECK ROAD, LEFT INTO EPPING AVENUE, OVER 21ST AVENUE, INTO CONSANI ROAD TO TAXI RANK AT ELSIES RIVER TERMINUS, RIGHT INTO HALT ROAD, RIGHT INTO VOORTREKKER ROAD, RIGHT INTO JAN VAN RIEBEECK ROAD, LEFT INTO ALEXANDER ROAD, RIGHT INTO STEENBRAS STREET, LEFT INTO CLOETE STREET TO

PAROW RAILWAY STATION PAROW AND RETURN AS FOLLOWS: INTO CLOETE STREET, RIGHT INTO STEENBRAS STREET, LEFT INTO ALEXANDER ROAD, LEFT INTO JAN VAN RIEBEECK ROAD WHICH BECOMES 35TH STREET, RIGHT INTO MODDERDAM ROAD, LEFT INTO BORCHARDS QUARRY ROAD, LEFT ONTO N2, ALONG N2, LEFT AT MEW WAY OFF-RAMP, RIGHT INTO MEW WAY, RIGHT INTO LANSDOWNE ROAD, RIGHT INTO HOZA AVENUE TO TAXI RANK IN KHAYELITSHA.

E12 KHAYELITSHA - TYGERBERG RAILWAY STATION PAROW

FROM TAXI RANK IN KHAYELITSHA, INTO HOZA AVENUE, INTO LANSDOWNE ROAD, LEFT INTO TUNGWANE ROAD, LEFT ONTO N2, ALONG N2, ONTO BORCHARDS QUARRY OFF-RAMP, RIGHT INTO MODDERDAM ROAD, LEFT INTO 35TH STREET WHICH BECOMES VAN RIEBEECK ROAD, LEFT INTO EPPING AVENUE, OVER 21ST AVENUE, INTO CONSANI ROAD TO TAXI RANK AT ELSIES RIVER TERMINUS, RIGHT INTO HALT ROAD, RIGHT INTO VOORTREKKER ROAD, RIGHT INTO JAN VAN RIEBEECK ROAD, LEFT INTO ALEXANDER ROAD, RIGHT INTO STEENBRAS STREET, LEFT INTO CLOETE STREET TO PAROW RAILWAY STATION PAROW, LEFT INTO PICTON STREET, INTO PAROW STREET, RIGHT INTO JEAN SIMONS STREET TOWARDS SANLAM CENTRE, LINK UP WITH RAILWAY STREET TO DROP-OFF ONLY, THROUGH SANLAM CENTRE PARKING AREA, LEFT INTO DE LA REY STREET, LEFT INTO FRANSIE VAN ZYL DRIVE, LEFT INTO TYGERBERG HOSPITAL TO DROP-OFF ONLY, LEFT INTO FRANSIE VAN ZYL DRIVE, LEFT INTO INDUSTRIAL RING ROAD, LEFT INTO STELLENBERG ROAD, RIGHT INTO RADNOR STREET TO PEP STORES HEAD OFFICE, LEFT INTO DE LA REY ROAD, RIGHT INTO MODDERDAM ROAD, LEFT INTO BORCHARDS QUARRY ROAD, LEFT ONTO N2, ALONG N2, LEFT AT MEW WAY OFF-RAMP, RIGHT INTO MEW WAY, RIGHT INTO LANSDOWNE ROAD, RIGHT INTO HOZA AVENUE TO TAXI RANK IN KHAYELITSHA. E79 KUWAIT - HARARE

FROM TAXI RANK IN SITE C KUWAIT, LEFT INTO SOLOMON TSHUKU STREET, LEFT INTO MAPHONGWANA AVENUE, RIGHT INTO LANSDOWNE ROAD, INTO LUZUKO AND DRIFTSAND, INTO OLD FAURE ROAD, BACK INTO LANSDOWNE ROAD, RIGHT INTO MEW WAY, LEFT INTO PAMA ROAD, RIGHT INTO KUSANA ROAD, RIGHT INTO MAKABENI ROAD, LEFT INTO SPINE ROAD, LEFT INTO NTLAZANE ROAD, RIGHT INTO STEVE BIKO ROAD, LEFT INTO BUKWAYO ROAD, RIGHT INTO NCUMO ROAD, RIGHT INTO FUNZA STREET, INTO KUYASA, INTO WALTER SISULU ROAD, INTO MAKAYA OSCAR MPETHA, INTO TAMBO ROAD, INTO BATANDWA NDONDO ROAD TO HARARE AND RETURN ALONG THE SAME ROUTE.

E80 KUWAIT - MAKAZA

FROM TAXI RANK IN SITE C KUWAIT, LEFT INTO SOLOMON TSHUKU STREET, LEFT INTO MAPHONGWANA AVENUE, RIGHT INTO LANSDOWNE ROAD, INTO LUZUKO AND DRIFTSAND, INTO OLD FAURE ROAD, BACK INTO LANSDOWNE ROAD, RIGHT INTO MEW WAY, LEFT INTO PAMA ROAD, RIGHT INTO KUSANA ROAD, RIGHT INTO MAKABENI ROAD, LEFT INTO SPINE ROAD, INTO LWANDLE DRIVE, INTO ALBERTINA SISULU, INTO MONGEZI ROAD, INTO LAWULO, RIGHT INTO LANSDOWNE ROAD, INTO TUTU AVENUE, RIGHT INTO LINDELA ROAD TO MAKAZA AND RETURN ALONG THE SAME ROUTE.

E81 KUWAIT - MACASSAR

FROM TAXI RANK IN SITE C KUWAIT, RIGHT INTO SOLOMON TSHUKU STREET, LEFT INTO LANSDOWNE ROAD, RIGHT INTO MEW WAY, LEFT INTO PAMA ROAD, LEFT INTO BONGA DRIVE (M45), INTO SULANI DRIVE, INTO NYATHI AVENUE, INTO LANSDOWNE ROAD, RIGHT INTO FUKUTHA ROAD, INTO CEKECHA ROAD TO MACASSAR AND RETURN ALONG THE SAME ROUTE.

K58 KHAYELITSHA - MONTE VISTA

FROM SITE C TAXI RANK INTO SOLOMON TSHUKU AVENUE, TURN LEFT TO LANSDOWNE ROAD, LEFT INTO TUNGWANE ROAD LEFT INTO N2, ALONG N2 ONTO BORCHARDS QUARRY OFF RAMP INTO MODDERDAM ROAD, LEFT ONTO 35TH STREET WHICH BECOMES

VAN RIEBEECK ROAD, LEFT INTO EPPING AVENUE, OVER 21ST AVENUE INTO CONSANI ROAD TO TAXI RANK AT ELSIES RIVER TERMINUS RIGHT IN TO HALT ROAD TURN LEFT TO VOORTREKKER. FROM VOORTREKKER ROAD TURN RIGHT TO VASCO BOULEVARD. PASS ROBOTS THEN TO MONTE VISTA BOULEVARD, FROM THE MONTE VISTA BOULEVARD TURN LEFT TO GLENKUILEN AVENUE THEN TURN RIGHT TO DE ALMEIDA, TURN RIGHT LETCHWORTH DRIVE, TURN LEFT TO KASTEEL STREET, VRYBURGER AVENUE DE GRENDEL AVENUE TURN RIGHT CIRCLE THEN TURN TO DE GRENDEL AGAIN TURN LEFT VRYBURGER TURN RIGHT WYLAND ROAD, TURN RIGHT SPILBERGEN STREET, TURN LEFT TO COORNHOP STREET, TURN LEFT TO DE ALMEIDA THEN TURN LEFT MONTAGUE WAY, TURN RIGHT TO MONTE VISTA BOULEVARD AND RETURN VIA THE SAME ROUTE. M45 KHAYELITSHA - PANORAMA

FROM SITE C TAXI RANK INTO SOLOMON TSHUKU AVENUE LEFT INTO LANSDOWNE ROAD LEFT INTO TUNGWANA ROAD LEFT INTO N2 ALONG N2 ONTO BORCHARDS QUARRY OFF RAMP INTO MODDERDAM ROAD LEFT INTO 35TH STREET WHICH BECOMES VAN RIEBEECK ROAD WHICH BECOMES GIEL BASSON ROAD RIGHT TO FRANS CONRADIE LEFT AT MC INTYRE ROAD WHICH BECOMES PLATTEKLOOF ROAD LEFT INTO HENDRIK VERWOERD RIGHT INTO HENNIE WINTERBACH AND RETURN.

K60 KHAYELITSHA - GOODWOOD

FROM SITE C TAXI RANK INTO SOLOMON TSHUKU AVENUE, TURN LEFT TO LANSDOWNE ROAD, LEFT INTO TUNGWANE ROAD, LEFT INTO N2, ALONG N2, ONTO BORCHARDS QUARRY OFF RAMP INTO MODDERDAM ROAD, LEFT ONTO 35TH STREET WHICH BECOMES VAN RIEBEECK ROAD, LEFT INTO EPPING AVENUE, OVER 21ST AVENUE INTO CONSANI ROAD TO TAXI RANK AT ELSIES RIVER TERMINUS RIGHT INTO HALT ROAD AND TURN LEFT TO VOORTREKKER ROAD. FROM VOORTREKKER ROAD TURN LEFT TO ANDERSON ROAD TO GOODWOOD STATION AND TURN RIGHT TO FITZROY ROAD TURN LEFT TO VOORTREKKER ROAD AND TURN LEFT TO VANGUARD DRIVE ONTO N7 ONTO N2 TURN RIGHT MEW WAY AND TURN RIGHT TO LANSDOWNE ROAD ONTO SOLOMON TSHUKU TO SITE C RANK RETURN VIA THE SAME ROUTE.

L80 KHAYELITSHA - WILLOWVALE

FROM TAXI RANK AT THE TREK GARAGE IN LANSDOWNE ROAD KHAYELITSHA, LEFT INTO MEW WAY, LEFT ONTO R300, ONTO N1 ALONG N1 TO BEAUFORT WEST, INTO DONKIN STREET, RIGHT INTO VOORTREKKER STREET, INTO R61, ALONG R61 TO ABERDEEN, LEFT ONTO R57 TO GRAAFF REINET, THEN ALONG THE R61 TO QUEENSTOWN, COFIMVABA, TSOMO, NGQAMAKHWE, BUTTERWORTH, IDUTYWA STRAIGHT TO WILLOWVALE AND RETURN.

537 KHAYELITSHA - EAST LONDON

FROM THE TREK GARAGE IN LANSDOWNE ROAD KHAYELITSHA, LEFT INTO MEW WAY, LEFT ONTO N2, LEFT ONTO R300, ONTO N1, ALONG N1 UNTIL BEAUFORT WEST, RIGHT INTO R61, ALONG R61 TOWARDS GRAAFF REINETTE, TURN RIGHT TO PORT ELIZABETH, THROUGH JANSENVILLE, SOMERSET EAST, ADELAIDE, FORT BEAUFORT, MADALA, ALICE, KING WILLIAMS TOWN TO EAST LONDON AND RETURN ALONG THE SAME ROUTE.

C38 KHAYELITSHA - QUEENSTOWN

FROM THE TAXI RANK AT THE TREK GARAGE IN LANSDOWNE ROAD KHAYELITSHA, LEFT INTO MEW WAY, LEFT ONTO R300, ONTO N1, ALONG N1 TO BEAUFORT WEST, INTO DONKIN STREET, RIGHT INTO VOORTREKKER STREET, INTO R61, ALONG R61 TO ABERDEEN, LEFT ONTO R57 TO GRAAFF REINET, THEN ALONG THE R61 TO QUEENSTOWN, RIGHT INTO ROBERTSON ROAD, RIGHT INTO CALDERWOOD STREET TO TAXI RANK IN CALDERWOOD STREET QUEENSTOWN AND RETURN ALONG THE SAME ROUTE.

F55 KHAYELITSHA - KING WILLIAMSTOWN

FROM TAXI RANK AT THE TREK GARAGE IN KHAYELITSHA, INTO LANSDOWNE ROAD, LEFT INTO MEW WAY, RIGHT ONTO N2, ALONG N2 TO KING WILLIAMSTOWN AND RETURN ALONG THE SAME ROUTE.

L79 KHAYELITSHA - LADY FRERE

FROM TAXI RANK AT THE TREK GARAGE IN LANSDOWNE ROAD KHAYELITSHA, LEFT INTO MEW WAY, LEFT ONTO R300, ONTO N1 ALONG N1 TO BEAUFORT WEST INTO DONKIN STREET, RIGHT INTO VOORTREKKER STREET, INTO R61, ALONG R61 TO ABERDEEN, LEFT ONTO R57 TO GRAAF REINET, THEN ALONG THE R61 TO QUEENSTOWN, STRAIGHT TO LADY FRERE AND RETURN THE SAME ROUTE. E9 KHAYELITSHA - EAST LONDON

FROM TAXI RANK AT THE TREK GARAGE IN KHAYELITSHA, INTO LANSDOWNE ROAD, LEFT INTO MEW WAY, RIGHT ONTO N2, ALONG N2 TO KING WILLIAMSTOWN, ALONG N2 TO THE AMALINDA OFF-RAMP IN EAST LONDON, PROCEED ALONG THE OFF-RAMP TO THE STOP STREET, TURN RIGHT INTO VOORTREKKER ROAD AND PROCEED ALONG VOORTREKKER ROAD WHICH BECOMES AMALINDA MAIN ROAD TO THE FRERE HOSPITAL, TURN RIGHT INTO LENNOX ROAD AND PROCEED TO THE 4 WAY STOP AT THE ORIENTAL PLAZA, PROCEED ALONG MILNER ROAD TO THE STOP STREET, TURN RIGHT INTO ST. JOHN'S ROAD TO THE ROBOT, THEN TURN LEFT INTO NORTH WEST EXPRESS WAY, PROCEED ALONG NORTH WEST EXPRESS WAY WHICH BECOMES BUFFALO STREET, TURN INTO EAST LONDON TAXI CITY RANK AND RETURN.

E98 KHAYELITSHA - UMTATA

FROM THE TAXI RANK AT THE TREK GARAGE IN LANSDOWNE ROAD KHAYELITSHA, LEFT INTO MEW WAY, LEFT ONTO R300, ONTO N1, ALONG N1 TO BEAUFORT WEST, INTO DONKIN STREET, RIGHT INTO VOORTREKKER STREET, INTO R61, ALONG R61 TO ABERDEEN, LEFT ONTO R57 TO GRAAFF REINET, THEN ALONG THE R61 TO QUEENSTOWN, RIGHT INTO ROBERTSON ROAD, RIGHT INTO CALDERWOOD STREET TO TAXI RANK IN CALDERWOOD STREET QUEENSTOWN, INTO R61 TO TAXI RANK IN UMTATA AND RETURN ALONG THE SAME ROUTE.

O60 KHAYELITSHA - MDANTSANE

FROM KHAYELITSHA LEFT INTO MEW WAY, LEFT ONTO R300, RIGHT ONTO N1 ALONG N1 TO BEAUFORT WEST RIGHT ONTO R61 TO ABERDEEN, RIGHT ONTO R63 TO KEISKAMMAHOEK, PROCEED ALONG R352 TO TANDALA, LEFT ONTO N2 TO KING WILLIAMS TOWN, RIGHT INTO WELLINGTON STREET TO TAXI RANK IN KING WILLIAMS TOWN, MDANTSANE AND RETURN THE SAME ROUTE.

O61 KHAYELITSHA - MDANTSANE

FROM KHAYELITSHA LEFT INTO MEW WAY, RIGHT ONTO N2, PAST SOMERSET WEST, GRABOUW, CALEDON, SWELLENDAM, RIVERSDALE, GEORGE, KNYSNA, HUMANSDORP, PORT ELIZABETH, GRAHAMSTOWN TO FISH RIVER NEAR PEDDIE AND RAY TO KING WILLIAMS TOWN MDANTSANE AND RETURN THE SAME ROUTE.

E97 KHAYELITSHA - MDANTSANE

FROM TAXI RANK AT THE TREK GARAGE IN KHAYELITSHA, INTO LANSDOWNE ROAD, LEFT INTO MEW WAY, RIGHT ONTO N2, ALONG N2 TO PORT ELIZABETH, INTO R72, ALONG R72 TO TAXI RANK IN MDANTSANE AND RETURN ALONG THE SAME ROUTE SUBJECT TO THE CONDITION THAT ON THE FORWARD JOURNEY NO PASSENGERS ARE PICKED -UP AFTER LEAVING KHAYELITSHA AND ON THE RETURN JOURNEY NO PASSENGERS ARE DROPPED-OFF BEFORE REACHING KHAYELITSHA.

M51 KHAYELITSHA - MATATIELE

FROM TAXI RANK AT THE TREK GARAGE IN LANSDOWNE ROAD KHAYELITSHA, LEFT INTO MEW-WAY, LEFT ONTO R300, ONTO N1 ALONG N1 TO BEAUFORT WEST, INTO DONKIN STREET, RIGHT INTO VOORTREKKER STREET, INTO R61 TO ABERDEEN, LEFT ONTO R57 TO GRAAF REINET, LEFT ONTO N10 TO MIDDELBURG, LEFT ONTO R58 TO

STEYNSBURG, MOLTENO, DORDRECHT, ELLIOT, INDWE, MACLAER, MOUNT FLETCHER STRAIGHT TO MATATIELE AND RETURN THE SAME ROUTE.

E20 KHAYELITSHA - TSOLO

FROM TAXI RANK AT THE TREK GARAGE KHAYELITSHA, INTO LANSDOWNE ROAD, LEFT INTO MEW WAY, LEFT ONTO N2, ALONG N2, LEFT ONTO R300 TOWARDS N1, ONTO N1, ALONG N1 TO RICHMOND, RIGHT ONTO R398, ALONG R398 TO MIDDELBURG, ONTO R56, ALONG R56 TO INDWE, RIGHT ONTO R396, ALONG R396 TO TAXI RANK AT TSOLO AND RETURN ALONG THE SAME ROUTE.

F61 KHAYELITSHA - TELLE BRIDGE

FROM TAXI RANK AT TREK GARAGE IN LANSDOWNE ROAD KHAYELITSHA, LEFT INTO MEW WAY, LEFT ONTO N2, ALONG N2 TO R300, ONTO R300 TO N1, ONTO N1 TO COLESBERG, RIGHT ONTO R58 TO LADY GREY, RIGHT ONTO R393 TO STERKSPRUIT ONTO PALMIET AT TELLE BRIDGE AND RETURN ALONG THE SAME ROUTE.

OP.8325460. (2) JOHNS SHAFIEK S ID NO 6709095195087. (3) DISTRICT: WYNBERG. POSTAL ADDRESS: 60 RIVERSDALE ROAD, LANSDOWNE, 7780. (4) NEW APPLICATION. (5) 1 X 6 PASSENGERS. (6) THE CONVEYANCE OF OTHER. (7) AUTHORITY:

CHARTER SERVICE

FROM PICK UP POINTS WITHIN A RADIUS OF 50 KILOMETRES FROM PLACE OF BUSINESS WHICH IS SITUATED AT NO 60 RIVERSDALE ROAD LANSDOWNE TO POINTS WITHIN THE REPUBLIC OF SOUTH AFRICA AND RETURN ALONG THE SAME ROUTE.

OP.8325461. (2) JOHNS SHAFIEK S ID NO 6709095195087. (3) DISTRICT: CAPE TOWN. POSTAL ADDRESS: 60 RIVERSDALE ROAD, LANSDOWNE, 7780. (4) NEW APPLICATION. (5) 1 X 6 PASSENGERS. (6) THE CONVEYANCE OF OTHER. (7) AUTHORITY:

SEE APPLICATION NUMBER 8325460 FOR DETAILED ROUTE DESCRIPTION

OP.8325462. (2) STEENKAMP KATJA K ID NO CA88XPW82. (3) DISTRICT: CAPE TOWN. POSTAL ADDRESS: BEACH ROAD 22A PARILION, PLACE 8005, SEA POINT, 8005. (4) NEW APPLICATION. (5) 1 X 5 PASSENGERS. (6) THE CONVEYANCE OF OTHER. (7) AUTHORITY:

CHARTER SERVICE

FROM PICK UP POINTS WITHIN A RADIUS OF 50 KILOMETRES FROM PLACE OF BUSINESS WHICH IS SITUATED IN WOODSTOCK TO POINTS WITHIN THE WESTERN CAPE PROVINCE AND RETURN ALONG THE SAME ROUTE. TOURIST SERVICE

FROM PICK UP POINTS WITHIN A RADIUS OF 50 KILOMETRES FROM PLACE OF BUSINESS WHICH SITUATED IN WOODSTOCK TO POINTS WITHIN THE WESTERN CAPE PROVINCE AND RETURN ALONG THE SAME ROUTE.

OP.8325465. (2) CHASE CHRISTOPHER FINLAY CENTLIVRES CFC ID NO 8607235117086. (3) DISTRICT: CAPE TOWN. POSTAL ADDRESS: A202 THE WOODSTOCK, EXHANGE 66 ALBERT ROAD, WOODSTOCK, 7925. (4) NEW APPLICATION. (5) 1 X 5 PASSENGERS. (6) THE CONVEYANCE OF OTHER. (7) AUTHORITY: CHARTER SERVICE

FROM PICK UP POINTS WITHIN A RADIUS OF 50 KILOMETRES FROM PLACE OF BUSINESS WHICH IS SITUATED IN WOODSTOCK TO POINTS WITHIN THE WESTERN CAPE PROVINCE AND RETURN ALONG THE SAME ROUTE. TOURIST SERVICE

FROM PICK UP POINTS WITHIN A RADIUS OF 50 KILOMETRES FROM PLACE OF BUSINESS WHICH SITUATED IN WOODSTOCK TO POINTS WITHIN THE WESTERN CAPE PROVINCE AND RETURN ALONG THE SAME ROUTE.

OP.8325468. (2) UNITRANS PASSENGER PTY LTD ID NO 680869907. (3) DISTRICT: GANYESA. POSTAL ADDRESS: P.O. BOX 817, EPPING INDUSTRIA, 7475. (4) NEW APPL(LATE RENEWAL). (5) 1 X 34 PASSENGERS. (6) THE CONVEYANCE OF OTHER. (7) AUTHORITY:

TOURIST SERVICES

FROM PICK UP POINTS WITHIN A RADIUS OF 50 KILOMETRES FROM PLACE OF BUSINESS SITUATED IN EPPING INDUSTRIA TO POINTS WITHIN THE REPUBLIC OF SOUTH AFRICA AND RETURN.

OP.8325504. (2) ANWARY NABEEL N ID NO 9308245374085. (3) DISTRICT: WYNBERG. POSTAL ADDRESS: 22 FRANCOLIN ROAD, PELICAN PARK, 7945. (4) NEW APPLICATION. (5) 1 X 16 PASSENGERS. (6) THE CONVEYANCE OF OTHER. (7) AUTHORITY:

SCHOLAR SERVICE

THE CONVEYANCE OF LEARNERS FROM THEIR RESIDENCES WHICH SITUATED AT PELICAN HEIGHTS , PEACOCK CLOSE, PELICAN PARK, PELICAN NEW HORIZON, EAGLE PARK, SCHAAPKRAAL, ZEEKOEIVLEI, GRASSY PARK TO THEIR RESPECTIVE SCHOOL NAMELY MAHAMMADEYAH IN WYNBERG AND RETURN.

TIME TABLE

MORNING 06H00 - 08H30 AFTERNOON 15H15 - 16H30

OP.8325505. (2) TRAVEL JUNKIE ID NO 200922056523. (3) DISTRICT: CAPE TOWN. POSTAL ADDRESS: 2 VILLA ROZALLE, 96 NEW CHURCH STREET, TAMBOERSKLOOF CAPE TOWN, 8001. (4) NEW APPLICATION. (5) 1 X 8 PASSENGERS. (6) THE CONVEYANCE OF OTHER. (7) AUTHORITY: TOURIST SERVICES

FROM PICK UP POINTS WITHIN A RADIUS OF 50 KILOMETRES FROM PLACE OF BUSINESS SITUATED AT 2 VILLA ROZALLE, 96 NEW CHURCH STREET, TAMBOERSKLOOF, CAPE TOWN TO POINTS WITHIN THE REPUBLIC OF SOUTH AFRICA AND RETURN.

OP.8325510. (2) EUROPA WILLEM WESSELS WW ID NO 7311115215083. (3) DISTRICT: HERMANUS. POSTAL ADDRESS: 99 VROOL STREET, BLOM PARK, GANSBAAI, 7220. (4) NEW APPLICATION. (5) 1 X 16 PASSENGERS. (6) THE CONVEYANCE OF OTHER. (7) AUTHORITY:

MINIBUS TAXI SERVICE

775 MASAKHANE TOWNSHIP GANS BAY - GANS BAY

FROM TAXI RANK IN TAMBO STREET MASAKHANE TOWNSHIP GANS BAY, LEFT INTO THANDABANTU STREET, RIGHT INTO CHRIS HANI CRESCENT, LEFT INTO THANDABANTU STREET, RIGHT INTO NISSEN STREET, LEFT INTO MANDELA ROAD, RIGHT ONTO R43, INTO MAIN ROAD GANS BAY, LEFT INTO FABRIEK STREET, RIGHT INTO DIRKIE UYS STREET, LEFT INTO MARK STREET GANS BAY AND RETURN ALONG THE SAME ROUTE. M97 GANSBAAI - HERMANUS

DEPART FROM MAIN STREET GANSBAAI, ONTO THE R43 VIA STANFORD, GO STRAIGHT INTO HERMANUS, TURN RIGHT TO HERMANUS TAXI RANK AND RETURN ALONG THE SAME ROUTE.

Q47 GANSBAAI - BELLVILLE

FROM MASAKHANE TAXI RANK LEFT ONTO HIGHWAY TO STOP STREET LEFT INTO THE MAIN ROAD EN ROUTE TO HERMANUS TO R43 LEFT ONTO N2 FROM N2 RIGHT ONTO R300 LEFT VOORTREKKER ROAD LEFT TO CHARL MALAN STREET TO THE STOP STREET AT THE MINIBUS TAXI RANK NO12 AND RETURN ALONG THE SAME ROUTE. CHARTER SERVICE

FROM PICK UP POINTS SITUATED WITHIN A RADIUS OF 50 KILOMETRES FROMPLACE OF BUSINESS SITUATED IN GANSBAAI TO POINTS WITHIN THE REPUBLIC OF SOUTH AFRICA AND RETURN.

OP.8325528. (2) SOCISHE ZANEMVULA Z ID NO 7504245892082. (3) DISTRICT: WYNBERG. POSTAL ADDRESS: 4196 STEVETSHWETE STREET, BROWNS FARMS, PHILLIPI, 7785. (4) NEW APPLICATION. (5) 1 X 15 PASSENGERS. (6) THE CONVEYANCE OF OTHER. (7) AUTHORITY: SCHOLARS SERVICES

THE CONVEYANCE OF LERANERS FROM THEIR PLACE OF RESIDENCES IN PHILLIPI TO THEIR RESPECTIVE SCHOOLS NAMELY BELTHORN PRIMARY SCHOOL AND ROSMEAD CENTRAL PRIMARY AND RETURN ALONG THE SAME ROUTE.

TIMETABLE

MORNING: 06H00 - 08H00 AFTERNOON: 12H00 - 16H00

OP.8325531. (2) CEKISO RUBIN R ID NO 6903175811081. (3) DISTRICT: BELLVILLE. POSTAL ADDRESS: 14139 MTSHAWU STREET, WALLACEDENE, KRAAIFONTEIN, 7570 C/O MR P MLOTYWA P O BOX 12, MAIN ROAD, MFULENI, 7100. (4) ADDITIONAL AUTHORITY, PERMIT NO. 1843211/0 FROM CEKISO RUBIN R (14 X PASSENGERS, DISTRICT: BELLVILLE). (5) 1 X 14 PASSENGERS. (6) THE CONVEYANCE OF TAXI PASSENGERS. (7) AUTHORITY:

Permit No. 1843211/0

MINIBUS TAXI SERVICE

002 BELLVILLE - NYANGA

004 BELLVILLE - MOWBRAY

175 BELLVILLE - EVERSDAL

__

F77 BELLVILLE - MITCHELLS PLAIN

405 BELLVILLE - BLOEKOMBOS

404 BELLVILLE - BLOEKOMBOS

H56 BELLVILLE - HERMANUS

P54 BELLVILLE - CAPE GATE MALL

ADDITIONAL AUTHORITY

Q74 BELLVILLE - CERES

FROM BELLVILLE TAXI RANK CHARL MALAN ROAD, VOORTREKKER ROAD, R300, N1, KLAPMUTS ROAD TO WELLINGTON ROAD, R303 PAST HERMON, TULBAGH, WOLSELY TO CERES AND RETURN ALONG THE SAME ROUTE. DROP OFF ONLY.

R94 BELLVILLE - ROBERTSON

FROM BELLVILLE STATION TRANSPORT INTERCHANGE OFF BELLRAIL ROAD, LEFT INTO BELLRAIL ROAD, RIGHT INTO CHARL MALAN STREET, LEFT INTO VOORTREKKER ROAD, RIGHT INTO DURBAN ROAD (NO PICK UP & DROP OFFS) RIGHT ONTO N1 OFF-RAMP ONTO THE N1 VIA HOOG STREET, LEFT INTO HOOG STREET VIA WORCESTER VIA R60 RIGHT INTO ROBERTSON TAXI RANK AND RETURN ALONG THE SAME ROUTE.

K91 BELLVILLE - GEORGE

FROM BELLVILLE INTERCHANGE, RIGHT INTO VOORTREKKER ROAD, R300, N2, SOMERSET WEST, GRABOUW, CALEDON, HEIDELBERG, MOSSEL BAY TO GEORGE TAXI RANK AND RETURN ALONG THE SAME ROUTE.

40 BELLVILLE - WALLACEDENE

FROM TAXI RANK AT BELLVILLE RAILWAY STATION, RIGHT INTO CHARL MALAN STREET, RIGHT INTO VOORTREKKER ROAD, LEFT INTO OLD PAARL ROAD PAST BRACKENFELL, NORTHPINE, SCOTTSDENE TO WALLACEDENE TURN-OFF TO TAXI RANK WALLACEDENE AND RETURN ALONG THE SAME ROUTE.

G30 BELLVILLE - UMTATA

FROM TAXI RANK AT BELLVILLE IN CHARL MALAN STREET RIGHT INTO VOORTREKKER STREET LEFT ONTO R300 RIGHT ONTO N1 ALONG N1 PROCEED UNTIL BEAUFORT WEST RIGHT ONTO R61 ALONG R61 AND PROCEED UNTIL ABERDEEN LEFT ONTO R57 AND PROCEED UNTIL GRAAF-REINET RIGHT ONTO R62 ALONG R61 UNTIL TAXI RANK AT UMTATA AND RETURN ALONG THE SAME ROUTE.

J23 BELLVILLE - EAST LONDON

FROM BELLVILLE TAXI RANK INTO CHARL MALAN, RIGHT VOORTREKKER ROAD, RIGHT R300, LEFT N2, PROCEED ON N2 PAST SOMERST WEST, GRABOUW, CALEDON, RIVIERSONDEREND, RIVERSDAL, MOSSEL BAY, GEORGE, KNYSNA, PLETTENBERG BAY, HUMANSDORP, PORT ELIZABETH, GRAHAMSTOWN ONTO R72, ALONG R72 TO TAXI RANK IN EAST LONDON AND RETURN ALONG THE SAME ROUTE.

T7 BELLVILE - STERKSPRUIT

FROM BELLVILLE STATION TRANSPORT INTERCHANGE OFF BELLRAIL ROAD, LEFT INTO BELLRAIL ROAD, RIGHT INTO CHARL MALAN STREET, LEFT INTO VOORTREKKER ROAD, RIGHT INTO DURBAN ROAD (NO PICK UP AND DROP OFFS) RIGHT ONTO N1 OFF-RAMP ONTO THE N1, VIA PAARL, WORCESTER, LAINGSBURG, BEAUFORT WEST, THREE SISTERS, RICHMOND, HANOVER, VENTERSTAD, BURGERSDORP, ALIWAL NORTH TO STERKSPRUIT AND RETURN ALONG THE SAME ROUTE.

T11 BELLVILLE - MATATIELE

FROM BELLVILLE STATION TRANSPORT INTERCHANGE OFF BELLRAIL ROAD, LEFT INTO BELLRAIL ROAD, RIGHT INTO CHARL MALAN STREET, LEFT INTO VOORTREKKER ROAD, RIGHT INTO DURBAN ROAD, (NO PICK UP AND DROP OFFS) RIGHT ONTO N1 OFF-RAMP ONTO N1, VIA PAARL, WORCESTER, LAINGSBURG, BEAUFORT WEST, THREE SISTERS, RICHMOND, HANOVER, MIDDELBURG, STEYNSBURG, MOLTENO, DORDRECHT, ELLIOT, UGIE, MACLEAR, MOUNT FLETCHER TO MATATIELE AND RETURN ALONG THE SAME ROUTE.

T12 BELLVILLE - CALA

FROM BELLVILLE STATION TRANSPORT INTERCHANGE OFF BELLRAIL ROAD, LEFT INTO BELLRAIL ROAD, RIGHT INTO CHARL MALAN STREET, LEFT INTO VOORTREKKER ROAD, RIGHT INTO DURBAN ROAD, (NO PICK UP AND DROP OFFS) RIGHT ONTO N1 OFF-RAMP ONTO THE N1, VIA PAARL, WORCESTER, LAINGSBURG, BEAUFORT WEST, ABERDEEN, GRAAFF REINET, CRADOCK, TARKASTAD, QUEENSTOWN, LADY FRERE TO CALA AND RETURN ALONG THE SAME ROUTE.

T13 BELLVILLE - WILLOWVALE

FROM BELLVILLE STATIONTRANSPORT INTERCHANGE OFF BELLRAIL ROAD, LEFT INTO BELLRAIL ROAD, RIGHT INTO CHARL MALAN STREET, LEFT INTO VOORTREKKER ROAD, RIGHT INTO DURBAN ROAD, (NO PICK UP AND DROP OFFS) RIGHT ONTO N1 OFF-RAMP ONTO THE N1, VIA PAARL, WORCESTER, LAINGSBURG, BEAUFORT WEST, ABERDEEN, GRAAFF REINET, CRADOCK, TARKASTAD, QUEENSTOWN, COFIMVABA, TSOMO, NGQAMKWE, CENTANE TO WILLOWVALE AND RETURN ALONG THE SAME ROUTE.

T3 BELLVILLE - MATATIELE

FROM BELLVILLE STATION TRANSPORT INTERCHANGE OFF BELLRAIL ROAD, LEFT INTO BELLRAIL ROAD, RIGHT INTO CHARL MALAN STREET, LEFT INTO VOORTREKKER ROAD, RIGHT INTO DURBAN ROAD, (NO PICK UP AND DROP OFFS) RIGHT ONTO N1 OFF-RAMP ONTO THE N1 VIA PAARL, WORCESTER, LAINGSBURG, BEAUFORT WEST, ABERDEEN, GRAAFF REINET, MIDDELBURG, STEYNSBURG, MOLTENO, DORDRECHT, INDWE, ELLIOT, UGIE, MACLEAR, MOUNT FLETCHER TO MATATIELE AND RETURN ALONG THE SAME ROUTE.

T4 BELLVILLE - MATATIELE

FROM BELLVILLE STATION TRANSPORT INTERCHANGE OFF BELLRAIL ROAD, LEFT INTO BELLRAIL ROAD, RIGHT INTO CHARL MALAN STREET, LEFT INTO VOORTREKKER ROAD, RIGHT INTO DURBAN ROAD, (NO PICK UP AND DROP OFFS) RIGHT ONTO N1 OFF-RAMP ONTO THE N1, VIA PAARL, WORCESTER, LAINGSBURG, BEAUFORT WEST, ABERDEEN, GRAAFF REINET, CRADOCK, TARKASTAD, QUEENSTOWN, LADY FRERE, CALA, ELLIOT, UGIE, MACLEAR, MOUNT FLETCHER TO MATATIELE AND RETURN ALONG THE SAME ROUTE.

T5 BELLVILLE - UMTATA

FROM BELLVILLE STATION TRANSPORT INTERCHANGE OFF BELLRAIL ROAD, LEFT INTO BELLRAIL ROAD, RIGHT INTO CHARL MALAN STREET, LEFT INTO VOORTREKKER ROAD, RIGHT INTO DURBAN ROAD, (NO PICK UP AND DROP OFFS) RIGHT ONTO N1 OFF-RAMP ONTO THE N1, VIA PAARL, WORCESTER, LAINGSBURG, BEAUFORT WEST, ABERDEEN, GRAAFF REINET, MIDDELBURG, STEYNSBURG, CRADOCK, SADA, QUEENSTOWN, LADY FRERE, COFIMVABA, TSOMO, ENGCOBO, DORDRECHT, INDWE, UGIE, MACLEAR, TSOLO, QUMBU, MOUNT FRERE, MOUNT FLETCHER, MATATIELE, KOKSTAD, PEARSTON, ADELAIDE, FORT BEAUFORT, ALICE, PEDDIE, KING WILLIAMSTOWN, EAST LONDON, BUTTERWORTH, CENTANE, IDUTYWA, WILLOWVALE TO UMTATA AND RETURN ALONG THE SAME ROUTE.

T6 BELLVILLE - KING WILLIAMS TOWN

FROM BELLVILLE STATION TRANSPORT INTERCHANGE OFF BELLRAIL ROAD, LEFT INTO BELLRAIL ROAD, RIGHT INTO CHARL MALAN STREET, LEFT INTO VOORTREKKER ROAD, RIGHT INTO DURBAN ROAD, (NO PICK UP AND DROP OFFS) RIGHT ONTO N1 OFF-RAMP ONTO THE N1, VIA PAARL, WORCESTER, LAINGSBURG, BEAUFORT WEST, ABERDEEN, GRAAFF REINET, CRADOCK, TARKASTAD, QUEENSTOWN, CATHACART, STUTTERHEIM TO KING WILLIAMS TOWN AND RETURN ALONG THE SAME ROUTE.

T8 BELLVILLE - LADY FRERE

FROM BELLVILLE SATION TRANSPORT INTERCHANGE OFF BELLRAIL ROAD, LEFT INTO BELLRAIL ROAD, RIGHT INTO CHARL MALAN STREET, LEFT INTO VOORTREKKER ROAD, RIGHT INTO DURBAN ROAD, (NO PICK UP AND DROP OFFS) RIGHT ONTO N1 OFF-RAMP ONTO THE N1, VIA PAARL, WORCESTER, LAINGSBURG, BEAUFORT WEST, ABERDEEN, GRAAFF REINET, CRADOCK, TARKASTAD, QUEENSTOWN TO LADY FRERE AND RETURN ALONG THE SAME ROUTE.

T10 BELLVILLE - IDUTYWA

FROM BELLVILLE STATION TRANSPORT INTERCHANGE OFF BELLRAIL ROAD, LEFT INTO BELLRAIL ROAD, RIGHT INTO CHARL MALAN STREET, LEFT INTO VOORTREKKER ROAD,

RIGHT INTO DURBAN ROAD, (NO PICK UP AND DROP OFFS) RIGHT ONTO N1 OFF-RAMP ONTO THE N1, VIA PAARL, WORCESTER, LAINGSBURG, BEAUFORT WEST, ABERDEEN, GRAAFF REINET, CRADOCK, TARKASTAD, QUEENSTOWN, COFIMVABA, TSOMO, NGQAMAKWE, BUTTERWORTH TO IDUTYWA AND RETURN ALONG THE SAME ROUTE. T14 BELLVILEE - UMTATA

FROM BELLVILLE STATION TRANSPORT INTERCHANG OFF BELLRAIL ROAD, LEFT INTO BELLRAIL ROAD, RIGHT INTO CHARL MALAN STREET, LEFT INTO VOORTREKKER ROAD, RIGHT INTO DURBAN ROAD, (NO PICK UP AND DROP OFFS) RIGHT ONTO N1 OFF-RAMP ONTO THE N1, VIA PAARL, WORCESTER, LAINGSBURG, BEAUFORT WEST, ABERDEEN, GRAAFF REINET, CRADOCK, TARKASTAD, QUEENSTOWN, COFIMVABA, TSOMO, NGQAMAKWE, CENTANE, WILLOWVALE, IDUTYWA, ELLIOTDALE, MQANDULI TO UMTATA AND RETURN ALONG THE SAME ROUTE.

OP.8325559. (2) GAFFLEYS COACH TOURS (PTY) LTD ID NO 200301459807. (3) DISTRICT: CAPE TOWN. POSTAL ADDRESS: PO BOX 19, CAPE TOWN AIRPORT, 7525. (4) NEW APPLICATION. (5) 1 X 53 PASSENGERS. (6) THE CONVEYANCE OF OTHER. (7) AUTHORITY:

TOURIST SERVICE

FROM PICK UP POINTS WITHIN THE CAPE METROPOLITAN AREA TO POINTS WITHIN THE REPUBLIC OF SOUTH AFRICA AND RETURN.

OP.8325560. (2) GAFFLEYS COACH TOURS (PTY) LTD ID NO 200301459807. (3) DISTRICT: CAPE TOWN. POSTAL ADDRESS: PO BOX 19, CAPE TOWN AIRPORT, 7525. (4) NEW APPLICATION. (5) 1 X 63 PASSENGERS. (6) THE CONVEYANCE OF OTHER. (7) AUTHORITY:

SEE APPLICATION NUMBER 8325559 FOR DETAILED ROUTE DESCRIPTION

OP.8325567. (2) DYUBHELE MLANDELI SIDWELL SM SM ID NO 7907195693089. (3) DISTRICT: WYNBERG. POSTAL ADDRESS: 1766 MTENGWANE STREET, ZWELHLE, HERMANUS, 7200. (4) ADDITIONAL AUTHORITY, PERMIT NO. 1813584/1 FROM DYUBHELE MLANDELI SIDWELL SM SM (22 X PASSENGERS, DISTRICT: WYNBERG). (5) 1 X 22 PASSENGERS. (6) THE CONVEYANCE OF OTHER. (7) AUTHORITY: Permit No. 1813584/1

CHARTER

FROM POINTS WITHIN A RADIUS OF 30 KILOMETRES FROM PLACE OF BUSINESS SITUATED AT M566 SITE B, KHAYELITSHA TO POINTS WITHIN THE REPUBLIC OF SOUTH AFRICA AND RETURN.

AMENDMENT OF ROUTE OR AREA

FROM PICK UP POINTS SITUATED WITHIN A RADIUS OF 30 KILOMETRES FROM PLACE OF BUSINESS SITUATED AT 1766 MNTENGWANE STREET, HERMANUS TO POINTS WITHIN THE REPUBLIC OF SOUTH AFRICA AND RETURN.

OP.8325569. (2) VAN REENEN CLINT BREVEN CB ID NO 7203175139081. (3) DISTRICT: WYNBERG. POSTAL ADDRESS: 35 FIFTH RD, HEATHFIELD, 7945. (4) NEW APPLICATION. (5) 1 X 14 PASSENGERS. (6) THE CONVEYANCE OF TAXI PASSENGERS. (7) AUTHORITY:

C96 RETREAT - HANOVER PARK

FROM TAXI RANK AT RETREAT RAILWAY STATION RETREAT, LEFT INTO ZWAANS ROAD, INTO CONCERT BOULEVARD, LEFT INTO RETREAT ROAD, INTO 5TH AVENUE, LEFT INTO STRANDFONTEIN ROAD, LEFT INTO OTTERY ROAD, RIGHT INTO OLD STRANDFONTEIN ROAD, LEFT INTO OTTERY ROAD, INTO OTTERY HYPERMARKET, RIGHT INTO OLD OTTERY ROAD, LEFT INTO OLD STRANDFONTEIN ROAD, INTO LANSDOWNE ROAD, RIGHT INTO BLOMVLEI ROAD, RIGHT INTO HANOVER PARK AVENUE, LEFT INTO

SURRAN ROAD TO TAXI IN HANOVER PARK AND RETURN ALONG THE SAME ROUTE SUBJECT TO THE CONDITION THAT PASSENGERS ARE ONLY DROPPED-OFF AT HANOVER PARK TAXI RANK AND NOT PICKED-UP AT HANOVER PARK TAXI RANK.

OP.8325576. (2) CAPE ROBIN TOURS ID NO 200711474623. (3) DISTRICT: CAPE TOWN. POSTAL ADDRESS: 17 LOWESTOFT STREET, PAARDEN EILAND, 7420. (4) NEW APPLICATION. (5) 1 X 6 PASSENGERS. (6) THE CONVEYANCE OF OTHER. (7) AUTHORITY:

TOURIST SERVICE

FROM PICK UP POINTS SITUATED WITHIN A RADIUS OF 35 KILOMETRES FROM PLACE OF BUSINESS SITUATED AT UNITE 3, FORGATE SQUARE, TABLE BAY BOULEVARD, CAPE TOWN TO POINTS WITHIN THE WESTERN CAPE AND RETURN.

OP.8325577. (2) CAPE ROBIN TOURS ID NO 200711474623. (3) DISTRICT: CAPE TOWN. POSTAL ADDRESS: 17 LOWESTOFT STREET, PAARDEN EILAND, 7420. (4) NEW APPLICATION. (5) 1 X 6 PASSENGERS. (6) THE CONVEYANCE OF OTHER. (7) AUTHORITY:

SEE APPLICATION NUMBER 8325576 FOR DETAILED ROUTE DESCRIPTION

OP.8325588. (2) ARAI MUJAHID GULAM MOHAMED MGM ID NO 7202016002086. (3) DISTRICT: CAPE TOWN. POSTAL ADDRESS: 6 4TH AVENUE, CRAVENBY ESTATE, CAPE TOWN, 7493. (4) NEW APPLICATION. (5) 1 X 7 PASSENGERS. (6) THE CONVEYANCE OF OTHER. (7) AUTHORITY:

CHARTER SERVICES

FROM PICK UP POINTS WITHIN A RADIUS OF 50 KILOMETRES FROM PLACE OF BUSINESS SITUATED AT 6,4TH AVENUE, CRAVENBY ESTATE TO POINTS WITHIN THE REPUBLIC OF SOUTH AFRICA AND RETURN.

TOURIST SERVICES

FROM PICK UP POINTS WITHIN A RADIUS OF 50 KILOMETRES FROM PLACE OF BUSINESS SITUATED AT 6, 4TH AVENUE, CRAVENBY ESTATE TO POINTS WITHIN THE REPUBLIC OF SOUTH AFRICA AND RETURN.

OP.8325589. (2) DAVIDS FERNANDO F ID NO 7703285243087. (3) DISTRICT: WELLINGTON. POSTAL ADDRESS: RIBBOK STR 52, NEW ORLEANS, PAARL OOS, 7646. (4) ADDITIONAL AUTHORITY, PERMIT NO. 506929/8 FROM DAVIDS FERNANDO F (13 X PASSENGERS, DISTRICT: WELLINGTON). (5) 1 X 13 PASSENGERS. (6) THE CONVEYANCE OF TAXI PASSENGERS. (7) AUTHORITY:

Permit No. 506929/8

943 WELLINGTON - PAARL

970 WELLINGTON - PAARL

ADDITIONAL AUTHORITY

STAFF SERVICES

THE CONVEYANCE OF STAFF OR EMPLOYEES FROM THEIR PLACE OF RESIDENCES IN DRAKENSTEIN AREA TO THEIR WORKPLACE BOSCHENMEER GOLF AND COUNTRY ESTATE AND RETURN.

TIMETABLE

MORNING: 07H00 - 07H30 AFTERNOON: 15H00 - 15H30

CHARTER SERVICES

FROM PICK UP POINTS WITHIN A RADIUS OF 40 KILOMETRES FROM PLACE OF BUSINESS SITUATED AT WELLINGTON TO POINTS WITHIN THE REPUBLIC OF SOUTH AFRICA AND RETURN.

OP.8325591. (2) SASA NCEDISWA MIRRIAM MN NM ID NO 6009260825083. (3) DISTRICT: WYNBERG. POSTAL ADDRESS: NO 20 CEDAR ROAD, FOREST VILLAGE, BLUE DOWNS, 7100. (4) ADDITIONAL AUTHORITY, PERMIT NO. 1805865/4 FROM SASA NCEDISWA MIRRIAM MN NM (15 X PASSENGERS, DISTRICT: WYNBERG). (5) 1 X 15 PASSENGERS. (6) THE CONVEYANCE OF TAXI PASSENGERS. (7) AUTHORITY:

Permit No. 1805865/4

170.KHAYELITSHA - MFULENI

171.KHAYELITSHA - GRABOUW

183.KHAYELITSHA - EERSTE RIVER

184.KHAYELITSHA - BLACKHEATH

185.KHAYELITSHA - KUILS RIVER

186.KHAYELITSHA - LWANDLE

ADDITIONAL AUTHORITY

MINIBUS TAXI SERVICE

C38 KHAYELITSHA - QUEENSTOWN

FROM THE TAXI RANK AT THE TREK GARAGE IN LANSDOWNE ROAD KHAYELITSHA, LEFT INTO MEW WAY, LEFT ONTO R300, ONTO N1, ALONG N1 TO BEAUFORT WEST, INTO DONKIN STREET, RIGHT INTO VOORTREKKER STREET, INTO R61, ALONG R61 TO ABERDEEN, LEFT ONTO R57 TO GRAAFF REINET, THEN ALONG THE R61 TO QUEENSTOWN, RIGHT INTO ROBERTSON ROAD, RIGHT INTO CALDERWOOD STREET TO TAXI RANK IN CALDERWOOD STREET QUEENSTOWN AND RETURN ALONG THE SAME ROUTE.

F55 KHAYELITSHA - KING WILLIAMSTOWN

FROM TAXI RANK AT THE TREK GARAGE IN KHAYELITSHA, INTO LANSDOWNE ROAD, LEFT INTO MEW WAY, RIGHT ONTO N2, ALONG N2 TO KING WILLIAMSTOWN AND RETURN ALONG THE SAME ROUTE.

L79 KHAYELITSHA - LADY FRERE

FROM TAXI RANK AT THE TREK GARAGE IN LANSDOWNE ROAD KHAYELITSHA, LEFT INTO MEW WAY, LEFT ONTO R300, ONTO N1 ALONG N1 TO BEAUFORT WEST INTO DONKIN STREET, RIGHT INTO VOORTREKKER STREET, INTO R61, ALONG R61 TO ABERDEEN, LEFT ONTO R57 TO GRAAF REINET, THEN ALONG THE R61 TO QUEENSTOWN, STRAIGHT TO LADY FRERE AND RETURN THE SAME ROUTE.

E9 KHAYELITSHA - EAST LONDON

FROM TAXI RANK AT THE TREK GARAGE IN KHAYELITSHA, INTO LANSDOWNE ROAD, LEFT INTO MEW WAY, RIGHT ONTO N2, ALONG N2 TO KING WILLIAMS TOWN, ALONG N2 TO THE AMALINDA OFF-RAMP IN EAST LONDON, PROCEED ALONG THE OFF-RAMP TO THE STOP STREET, TURN RIGHT INTO VOORTREKKER ROAD AND PROCEED ALONG VOORTREKKER ROAD WHICH BECOMES AMALINDA MAIN ROAD TO THE FRERE HOSPITAL, TURN RIGHT INTO LENNOX ROAD AND PROCEED TO THE 4 WAY STOP AT THE ORIENTAL PLAZA, PROCEED ALONG MILNER ROAD TO THE STOP STREET, TURN RIGHT INTO ST. JOHN'S ROAD TO THE ROBOT, THEN TURN LEFT INTO NORTH WEST EXPRESS WAY, PROCEED ALONG NORTH WEST EXPRESS WAY WHICH BECOMES BUFFALO STREET, TURN INTO EAST LONDON TAXI CITY RANK AND RETURN.

E98 KHAYELITSHA - UMTATA

FROM THE TAXI RANK AT THE TREK GARAGE IN LANSDOWNE ROAD KHAYELITSHA, LEFT INTO MEW WAY, LEFT ONTO R300, ONTO N1, ALONG N1 TO BEAUFORT WEST, INTO DONKIN STREET, RIGHT INTO VOORTREKKER STREET, INTO R61, ALONG R61 TO ABERDEEN, LEFT ONTO R57 TO GRAAFF REINET, THEN ALONG THE R61 TO QUEENSTOWN, RIGHT INTO ROBERTSON ROAD, RIGHT INTO CALDERWOOD STREET TO TAXI RANK IN CALDERWOOD STREET QUEENSTOWN, INTO R61 TO TAXI RANK IN UMTATA AND RETURN ALONG THE SAME ROUTE.

060 KHAYELITSHA - MDANTSANE

FROM KHAYELITSHA LEFT INTO MEW WAY, LEFT ONTO R300, RIGHT ONTO N1 ALONG N1 TO BEAUFORT WEST RIGHT ONTO R61 TO ABERDEEN, RIGHT ONTO R63 TO KEISKAMMAHOEK, PROCEED ALONG R352 TO TANDALA, LEFT ONTO N2 TO KING WILLIAMS TOWN, RIGHT INTO WELLINGTON STREET TO TAXI RANK IN KING WILLIAMS TOWN, MDANTSANE AND RETURN THE SAME ROUTE.

061 KHAYELITSHA - MDANTSANE

FROM KHAYELITSHA LEFT INTO MEW WAY, RIGHT ONTO N2, PAST SOMERSET WEST, GRABOUW, CALEDON, SWELLENDAM, RIVERSDALE, GEORGE, KNYSNA, HUMANSDORP, PORT ELIZABETH, GRAHAMSTOWN TO FISH RIVER NEAR PEDDIE AND RAY TO KING WILLIAMS TOWN MDANTSANE AND RETURN THE SAME ROUTE.

E97 KHAYELITSHA - MDANTSANE

FROM TAXI RANK AT THE TREK GARAGE IN KHAYELITSHA, INTO LANSDOWNE ROAD, LEFT INTO MEW WAY, RIGHT ONTO N2, ALONG N2 TO PORT ELIZABETH, INTO R72, ALONG R72 TO TAXI RANK IN MDANTSANE AND RETURN ALONG THE SAME ROUTE SUBJECT TO THE CONDITION THAT ON THE FORWARD JOURNEY NO PASSENGERS ARE PICKED -UP AFTER LEAVING KHAYELITSHA AND ON THE RETURN JOURNEY NO PASSENGERS ARE DROPPED-OFF BEFORE REACHING KHAYELITSHA.

M51 KHAYELITSHA - MATATIELE

FROM TAXI RANK AT THE TREK GARAGE IN LANSDOWNE ROAD KHAYELITSHA, LEFT INTO MEW-WAY, LEFT ONTO R300, ONTO N1 ALONG N1 TO BEAUFORT WEST, INTO DONKIN STREET, RIGHT INTO VOORTREKKER STREET, INTO R61 TO ABERDEEN, LEFT ONTO R57 TO GRAAF REINET, LEFT ONTO N10 TO MIDDELBURG, LEFT ONTO R58 TO STEYNSBURG, MOLTENO, DORDRECHT, ELLIOT, INDWE, MACLAER, MOUNT FLETCHER STRAIGHT TO MATATIELE AND RETURN THE SAME ROUTE.

E20 KHAYELITSHA - TSOLO

FROM TAXI RANK AT THE TREK GARAGE KHAYELITSHA, INTO LANSDOWNE ROAD, LEFT INTO MEW WAY, LEFT ONTO N2, ALONG N2, LEFT ONTO R300 TOWARDS N1, ONTO N1, ALONG N1 TO RICHMOND, RIGHT ONTO R398, ALONG R398 TO MIDDELBURG, ONTO R56, ALONG R56 TO INDWE, RIGHT ONTO R396, ALONG R396 TO TAXI RANK AT TSOLO AND RETURN ALONG THE SAME ROUTE.

F61 KHAYELITSHA - TELLE BRIDGE

FROM TAXI RANK AT TREK GARAGE IN LANSDOWNE ROAD KHAYELITSHA, LEFT INTO MEW WAY, LEFT ONTO N2, ALONG N2 TO R300, ONTO R300 TO N1, ONTO N1 TO COLESBERG, RIGHT ONTO R58 TO LADY GREY, RIGHT ONTO R393 TO STERKSPRUIT ONTO PALMIET AT TELLE BRIDGE AND RETURN ALONG THE SAME ROUTE.

OP.8325592. (2) DU PLESSIS JEAN LATEGAN JL ID NO 6706025051083. (3) DISTRICT: CAPE TOWN. POSTAL ADDRESS: 7 KENALI CLOSE, NOORDHOEK, 7979. (4) NEW APPLICATION. (5) 1 X 6 PASSENGERS. (6) THE CONVEYANCE OF OTHER. (7) AUTHORITY:

TOURIST SERVICE

FROM PICK UP POINTS SITUATED WITHIN A RADIUS OF 35 KILOMETRES FROM PLACE OF BUSINESS SITUATED IN CAPE TOWN TO POINTS WITHIN THE WESTERN CAPE AND RETURN.

OP.8325593. (2) SOLOMONS KEENAN CLINT KC ID NO 8703275147081. (3) DISTRICT: WYNBERG. POSTAL ADDRESS: 1 CASINO STREET, WELTEVREDEN VALLEY, MITCHELLS PLAIN, 7785. (4) NEW APPLICATION. (5) 1 X 16 PASSENGERS. (6) THE CONVEYANCE OF OTHER. (7) AUTHORITY: SCHOLAR SERVICE

THE CONVEYANCE OF SCHOLARS FROM THEIR RESIDENCE SITUATED IN MITCHELL'S PLAIN TO THEIR RESPECTIVE SCHOOL NAMLEY WITTEBOME HIGH SCHOOL AND RETURN. TIME TABLE

MORNING: 06H00 - 08H00 AFTERNOON:12H00 - 15H00

OP.8325605. (2) MBAMBO ANDILE CHRISTOPHER AC ID NO 7208245540085. (3) DISTRICT: KUILSRIVIER. POSTAL ADDRESS: NO 30 MBANE STREET, EXTENSION 4, MFULENI, 7100 C/O KHOLIWE NXHOWA J7 NALEDI CRESCENT, MFULENI. (4) ADDITIONAL AUTHORITY, PERMIT NO. 1848621/O FROM MBAMBO ANDILE CHRISTOPHER AC (15 X PASSENGERS, DISTRICT: KUILSRIVIER). (5) 1 X 15 PASSENGERS. (6) THE CONVEYANCE OF TAXI PASSENGERS. (7) AUTHORITY:

Permit No. 1848621/0

407 MFULENI - KHAYELITSHA

ADDITIONAL AUTHORITY

L17 MFULENI - TOWN CENTRE MITCHELL'S PLAIN

FROM TAXI RANK IN MAIN ROAD, MFULENI TURN RIGHT INTO LOYOLO STREET, TURN LEFT INTO NKOHLA STREET, TURN LEFT INTO SCHOOL STREET, TURN RIGHT INTO INCINIBA STREET, TURN LEFT INTO INQILO STREET, TURN RIGHT INTO OLD FAURE ROAD WHICH BECOMES SWARTKLIP ROAD, TURN RIGHT INTO IMPERIAL ROAD, TURN LEFT INTO FIRST AVENUE, TURN RIGHT INTO 4TH AVENUE INTO TOWN CENTRE TAXI

RANK AND RETURN ALONG THE SAME ROUTE.

435 MFULENI - EERSTE RIVER

FROM TAXI RANK IN MAIN ROAD MFULENI, RIGHT INTO EERSTE RIVER ROAD, LEFT INTO FOREST DRIVE, RIGHT ONTO R102, LEFT INTO RYNEVELD ROAD TO EERSTE RIVER RAILWAY STATION EERSTE RIVER AND RETURN ALONG THE SAME ROUTE. E57 MFULENI - PORT ELIZABETH

FROM TAXI RANK IN MFULENI, INTO MAIN ROAD, RIGHT INTO EERSTE RIVER WAY, LEFT ONTO N2, ALONG N2 TO PORT ELIZABETH, LEFT INTO IBHAYI, OVER UITENHAGE ROAD, INTO NTSHEKISA ROAD, LEFT INTO NORBONGO ROAD TO TAXI RANK AT NJOLI SQUARE PORT ELIZABETH AND RETURN ALONG THE SAME ROUTE. E56 MFULENI - MACLEAR

FROM TAXI RANK IN MFULENI, INTO MAIN ROAD, LEFT INTO EERSTE RIVER WAY, LEFT INTO ROTTERDAM ROAD, LEFT INTO HINDLE ROAD, RIGHT ONTO R300, ONTO N1, ALONG N1 TO HANOVER, RIGHT INTO R56, ALONG R56 TO TAXI RANK IN MACLEAR AND RETURN ALONG THE SAME ROUTE.

E55 MFULENI - UMTATA

FROM TAXI RANK IN MFULENI, INTO MAIN ROAD, LEFT INTO EERSTE RIVER WAY, LEFT INTO ROTTERDAM ROAD, LEFT INTO HINDLE ROAD, RIGHT ONTO R300, ONTO N1, ALONG N1 TO BEAUFORT WEST, RIGHT INTO R61, ALONG R61 TO UMTATA WHICH

BECOMES MAIN ROAD UMTATA, TO TAXI RANK IN MAIN ROAD UMTATA AND RETURN ALONG THE

M56 MFULENI - TSOLO

FROM MFULENI VIA PAARL, WORCESTER, TOUWSRIVER, LAINGSBURG, LEEU-GAMKA, BEAUFORT-WEST, THREE SISTERS, RICHMOND, MIDDLEBURG, STEYNSBURG, MOLTENO, DORDRECHT, INDWE, ELLIOT, MACLEAR TO REPUBLIC OF SOUTH AFRICAS/TRANSKEI BORDER AT TSOLO AND RETURN: SUBJECT TO THE CONDITION THAT NO PERSONS MAY BE PICKED UP ON THE FORWARD JOURNEY AFTER LEAVING MFULENI AND ON THE RETURN JOURNEY NO PERSONS MAY BE SET DOWN BEFORE REACHING MFULENI. P95 MFULENI - GATYANA

FROM MFULENI TAXI RANK IN EERSTE RIVER THEN LEFT INTO HINDLE ROAD RIGHT ONTO R300 ONTO N1 ALONG GRAAFF REINET, CRADOCK, TARKASTAD, QUEENSTOWN PASS THROUGH TURN LEFT OVER THE BRIDGE INTO COFIMVABA RIGHT INTO TSOMO ALONG NGQAMAKHWE, NDABKAZI, GCUMA, IDUTYWA UNTIL GATYANA AND RETURN TO THE SAME PLACE.

Q78 MFULENI - IDUTYWA

FROM MFULENI TAXI RANK IN MAIN ROAD LEFT INTO EERSTERIVER WAY LEFT INTO ROTTERDAM ROAD LEFT INTO MIDDLE ROAD RIGHT ONTO R300 ONTO N1 ALONG INTO BEAUFORT WEST RIGHT ONTO R61, COFIMVABA TURN RIGHT TO TSOMO, MGQAMAKWE, BUTTERWORTH, IDUTYWA AND RETURN ALONG THE SAME ROUTE.

D89 MFULENI - EAST LONDON

FROM TAXI RANK IN MAIN ROAD MFULENI, INTO MAIN ROAD, LEFT INTO EERSTE RIVER WAY, LEFT INTO ROTTERDAM ROAD, LEFT INTO HINDLE ROAD, RIGHT ONTO R300, ONTO N1, ALONG N1 TO BEAUFORT WEST, RIGHT INTO R61, ALONG R61 TO EAST LONDON AND RETURN ALONG THE SAME ROUTE.

T83 MFULENI - EAST LONDON

FROM MFULENI PUBLIC TRANSPORT INTERCHANGE, SITUATED C/O MFULENI MAIN ROAD AND NQUBELANI ROAD, RIGHT INTO MFULENI MAIN ROAD, LEFT INTO EERSTE RIVER WAY, LEFT INTO FAURE - KLIPFONTEIN ROAD, LEFT INTO HINDLE ROAD, RIGHT ONTO THE R300, ONTO THE N1 PROCEED ALONG THE N1 TO BEAUFORT WEST, RIGHT INTO R61 TOWARDS GRAAFF - REINET, TURN RIGHT INTO PORT ELIZABETH, THROUGH JANSENVILLE, SOMERSET EAST, ADELAIDE, ALICE, FORT BEAUFORT, MADALA, KING WILLIAMS TOWN, BISHO, MDANTSHANE, EAST LONDON AND RETURN ALONG THE SAME ROUTE.

T84 MFULENI - WILLOWVALE

FROM MFULENI PUBLIC TRANSPORT INTERCHANGE, SITUATED C/O MFULENI MAIN ROAD AND NQUBELANI ROAD, RIGHT INTO MFULENI MAIN ROAD, LEFT INTO EERSTE RIVER WAY, LEFT INTO FAURE - KLIPFONTEIN ROAD, LEFT INTO HINDLE ROAD, RIGHT ONTO THE R300, ONTO THE N1 PROCEED ALONG THE N1 TO BEAUFORT WEST, RIGHT INTO R61 COFIMVABA, TURN RIGHT INTO TSOMO, NGQAMAKWE, BUTTERWORTH, IDUTYWA, TURN RIGHT R410 GATYANE, SHUNSHINE RAND WILLOWVALE AND RETURN.

OP.8325606. (2) MBAMBO ANDILE CHRISTOPHER AC ID NO 7208245540085. (3) DISTRICT: KUILSRIVIER. POSTAL ADDRESS: NO 30 MBANE STREET, EXTENSION 4, MFULENI, 7100 C/O KHOLIWE NXHOWA J7 NALEDI CRESCENT, MFULENI. (4) ADDITIONAL AUTHORITY, PERMIT NO. 1746487/1 FROM MBAMBO ANDILE CHRISTOPHER AC (15 X PASSENGERS, DISTRICT: KUILSRIVIER). (5) 1 X 15 PASSENGERS. (6) THE CONVEYANCE OF TAXI PASSENGERS. (7) AUTHORITY:

Permit No. 1746487/1

435 MFULENI - EERSTE RIVER

M57 MFULENI - KEI BRIDGE

ADDITIONAL AUTHORITY

E57 MFULENI - PORT ELIZABETH

FROM TAXI RANK IN MFULENI, INTO MAIN ROAD, RIGHT INTO EERSTE RIVER WAY, LEFT ONTO N2, ALONG N2 TO PORT ELIZABETH, LEFT INTO IBHAYI, OVER UITENHAGE ROAD, INTO NTSHEKISA ROAD, LEFT INTO NORBONGO ROAD TO TAXI RANK AT NJOLI SQUARE PORT ELIZABETH AND RETURN ALONG THE SAME ROUTE. E56 MFULENI - MACLEAR

FROM TAXI RANK IN MFULENI, INTO MAIN ROAD, LEFT INTO EERSTE RIVER WAY, LEFT INTO ROTTERDAM ROAD, LEFT INTO HINDLE ROAD, RIGHT ONTO R300, ONTO N1, ALONG N1 TO HANOVER, RIGHT INTO R56, ALONG R56 TO TAXI RANK IN MACLEAR AND RETURN ALONG THE SAME ROUTE.

E55 MFULENI - UMTATA

FROM TAXI RANK IN MFULENI, INTO MAIN ROAD, LEFT INTO EERSTE RIVER WAY, LEFT INTO ROTTERDAM ROAD, LEFT INTO HINDLE ROAD, RIGHT ONTO R300, ONTO N1, ALONG N1 TO BEAUFORT WEST, RIGHT INTO R61, ALONG R61 TO UMTATA WHICH BECOMES MAIN ROAD UMTATA, TO TAXI RANK IN MAIN ROAD UMTATA AND RETURN ALONG THE SAME ROUTE.

M56 MFULENI - TSOLO

FROM MFULENI VIA PAARL, WORCESTER, TOUWSRIVER, LAINGSBURG, LEEU-GAMKA, BEAUFORT-WEST, THREE SISTERS, RICHMOND, MIDDLEBURG, STEYNSBURG, MOLTENO, DORDRECHT, INDWE, ELLIOT, MACLEAR TO REPUBLIC OF SOUTH AFRICAS/TRANSKEI BORDER AT TSOLO AND RETURN: SUBJECT TO THE CONDITION THAT NO PERSONS MAY BE PICKED UP ON THE FORWARD JOURNEY AFTER LEAVING MFULENI AND ON THE RETURN JOURNEY NO PERSONS MAY BE SET DOWN BEFORE REACHING MFULENI. P95 MFULENI - GATYANA

FROM MFULENI TAXI RANK IN EERSTE RIVER THEN LEFT INTO HINDLE ROAD RIGHT ONTO R300 ONTO N1 ALONG GRAAFF REINET, CRADOCK, TARKASTAD, QUEENSTOWN PASS THROUGH TURN LEFT OVER THE BRIDGE INTO COFIMVABA RIGHT INTO TSOMO ALONG NGQAMAKHWE, NDABKAZI, GCUMA, IDUTYWA UNTIL GATYANA AND RETURN TO THE SAME PLACE.

Q78 MFULENI - IDUTYWA

FROM MFULENI TAXI RANK IN MAIN ROAD LEFT INTO EERSTERIVER WAY LEFT INTO ROTTERDAM ROAD LEFT INTO MIDDLE ROAD RIGHT ONTO R300 ONTO N1 ALONG INTO BEAUFORT WEST RIGHT ONTO R61, COFIMVABA TURN RIGHT TO TSOMO, MGQAMAKWE, BUTTERWORTH, IDUTYWA AND RETURN ALONG THE SAME ROUTE.

D89 MFULENI - EAST LONDON

FROM TAXI RANK IN MAIN ROAD MFULENI, INTO MAIN ROAD, LEFT INTO EERSTE RIVER WAY, LEFT INTO ROTTERDAM ROAD, LEFT INTO HINDLE ROAD, RIGHT ONTO R300, ONTO N1, ALONG N1 TO BEAUFORT WEST, RIGHT INTO R61, ALONG R61 TO EAST LONDON AND RETURN ALONG THE SAME ROUTE.

T83 MFULENI - EAST LONDON

FROM MFULENI PUBLIC TRANSPORT INTERCHANGE, SITUATED C/O MFULENI MAIN ROAD AND NQUBELANI ROAD, RIGHT INTO MFULENI MAIN ROAD, LEFT INTO EERSTE RIVER WAY, LEFT INTO FAURE - KLIPFONTEIN ROAD, LEFT INTO HINDLE ROAD, RIGHT ONTO THE R300, ONTO THE N1 PROCEED ALONG THE N1 TO BEAUFORT WEST, RIGHT INTO R61 TOWARDS GRAAFF - REINET, TURN RIGHT INTO PORT ELIZABETH, THROUGH JANSENVILLE, SOMERSET EAST, ADELAIDE, ALICE, FORT BEAUFORT, MADALA, KING WILLIAMS TOWN, BISHO, MDANTSHANE, EAST LONDON AND RETURN ALONG THE SAME

ROUTE.

T84 MFULENI - WILLOWVALE

FROM MFULENI PUBLIC TRANSPORT INTERCHANGE, SITUATED C/O MFULENI MAIN ROAD AND NQUBELANI ROAD, RIGHT INTO MFULENI MAIN ROAD, LEFT INTO EERSTE RIVER WAY, LEFT INTO FAURE - KLIPFONTEIN ROAD, LEFT INTO HINDLE ROAD, RIGHT ONTO THE R300, ONTO THE N1 PROCEED ALONG THE N1 TO BEAUFORT WEST, RIGHT INTO R61 COFIMVABA, TURN RIGHT INTO TSOMO, NGQAMAKWE, BUTTERWORTH, IDUTYWA, TURN RIGHT R410 GATYANE, SHUNSHINE RAND WILLOWVALE AND RETURN. V49 MFULENI - NYANGA

FROM MFULENI PUBLIC TRANSPORT INTERCHANGE, SITUATED ON THE CORNER OF MFULENI MAIN ROAD AND O NQUBELANI ROAD, RIGHT INTO MFULENI MAIN ROAD RIGHT INTO LUYOLO STREET, LEFT INTO SCHOOL STREET, RIGHT INTO INCINIBA DRIVE, LEFT INTO INQILO STREET, RIGHT INTO OLD FAURE ROAD, RIGHT INTO GOVAN MBEKI ROAD, LEFT INTO LUZUKO DRIVE, WHICH BECOMES NGQWANGI DRIVE, RIGHT MARKET DRIVE STRAIGHT OVER STOCK ROAD INTO MARKET DRIVE, LEFT INTO SHEFFIELD ROAD, RIGHT INTO AMSTERDAM STREET STRAIGHT OVER GOVAN MBEKI ROAD INTO EMMS DRIVE RIGHT INTO NYANGA PUBLIC TRANSPORT INTERCHANGE DROP OFF ONLY, LEFT INTO EMMS DRIVE, LEFT INTO GOVAN MBEKI ROAD, PROCEED STRAIGHT ALONG GOVAN MBEKI ROAD, LEFT INTO OLD FAURE ROAD, LEFT INTO INQILO STREET, RIGHT INTO INCINIBA STREET, LEFT MAIN ROAD, LEFT INTO MFULENI PUBLIC TRANSPORT INTERCHANGE.

OP.8325607. (2) MBAMBO ANDILE CHRISTOPHER AC ID NO 7208245540085. (3) DISTRICT: KUILSRIVIER. POSTAL ADDRESS: NO 30 MBANE STREET, EXTENSION 4, MFULENI, 7100 C/O KHOLIWE NXHOWA J7 NALEDI CRESCENT, MFULENI. (4) ADDITIONAL AUTHORITY, PERMIT NO. 1746493/4 FROM MBAMBO ANDILE CHRISTOPHER AC (15 X PASSENGERS, DISTRICT: KUILSRIVIER). (5) 1 X 15 PASSENGERS. (6) THE CONVEYANCE OF TAXI PASSENGERS. (7) AUTHORITY:

Permit No. 1746493/4

L17 MFULENI - MITCHELLS PLAIN

ADDITIONAL AUTHORITY

407 MFULENI - KHAYELITSHA

FROM TAXI RANK AT MAIN ROAD MFULENI, RIGHT INTO EERSTE RIVER WAY, RIGHT INTO SPINE ROAD, RIGHT INTO LANSDOWNE ROAD, INTO TAXI RANK AT SITE C KHAYELITSHA AND RETURN ALONG THE SAME ROUTE.

435 MFULENI - EERSTE RIVER

FROM TAXI RANK IN MAIN ROAD MFULENI, RIGHT INTO EERSTE RIVER ROAD, LEFT INTO FOREST DRIVE, RIGHT ONTO R102, LEFT INTO RYNEVELD ROAD TO EERSTE RIVER RAILWAY STATION EERSTE RIVER AND RETURN ALONG THE SAME ROUTE. E57 MFULENI - PORT ELIZABETH

FROM TAXI RANK IN MFULENI, INTO MAIN ROAD, RIGHT INTO EERSTE RIVER WAY, LEFT ONTO N2, ALONG N2 TO PORT ELIZABETH, LEFT INTO IBHAYI, OVER UITENHAGE ROAD, INTO NTSHEKISA ROAD, LEFT INTO NORBONGO ROAD TO TAXI RANK AT NJOLI SQUARE PORT ELIZABETH AND RETURN ALONG THE SAME ROUTE. E56 MFULENI - MACLEAR

FROM TAXI RANK IN MFULENI, INTO MAIN ROAD, LEFT INTO EERSTE RIVER WAY, LEFT INTO ROTTERDAM ROAD, LEFT INTO HINDLE ROAD, RIGHT ONTO R300, ONTO N1, ALONG N1 TO HANOVER, RIGHT INTO R56, ALONG R56 TO TAXI RANK IN MACLEAR AND RETURN ALONG THE SAME ROUTE.
E55 MFULENI - UMTATA

FROM TAXI RANK IN MFULENI, INTO MAIN ROAD, LEFT INTO EERSTE RIVER WAY, LEFT INTO ROTTERDAM ROAD, LEFT INTO HINDLE ROAD, RIGHT ONTO R300, ONTO N1, ALONG N1 TO BEAUFORT WEST, RIGHT INTO R61, ALONG R61 TO UMTATA WHICH BECOMES MAIN ROAD UMTATA, TO TAXI RANK IN MAIN ROAD UMTATA AND RETURN ALONG THE SAME ROUTE.

M56 MFULENI - TSOLO

FROM MFULENI VIA PAARL, WORCESTER, TOUWSRIVER, LAINGSBURG, LEEU-GAMKA, BEAUFORT-WEST, THREE SISTERS, RICHMOND, MIDDLEBURG, STEYNSBURG, MOLTENO, DORDRECHT, INDWE, ELLIOT, MACLEAR TO REPUBLIC OF SOUTH AFRICAS/TRANSKEI BORDER AT TSOLO AND RETURN: SUBJECT TO THE CONDITION THAT NO PERSONS MAY BE PICKED UP ON THE FORWARD JOURNEY AFTER LEAVING MFULENI AND ON THE RETURN JOURNEY NO PERSONS MAY BE SET DOWN BEFORE REACHING MFULENI. P95 MFULENI - GATYANA

FROM MFULENI TAXI RANK IN EERSTE RIVER THEN LEFT INTO HINDLE ROAD RIGHT ONTO R300 ONTO N1 ALONG GRAAFF REINET, CRADOCK, TARKASTAD, QUEENSTOWN PASS THROUGH TURN LEFT OVER THE BRIDGE INTO COFIMVABA RIGHT INTO TSOMO ALONG NGQAMAKHWE, NDABKAZI, GCUMA, IDUTYWA UNTIL GATYANA AND RETURN TO THE SAME PLACE.

Q78 MFULENI - IDUTYWA

FROM MFULENI TAXI RANK IN MAIN ROAD LEFT INTO EERSTERIVER WAY LEFT INTO ROTTERDAM ROAD LEFT INTO MIDDLE ROAD RIGHT ONTO R300 ONTO N1 ALONG INTO BEAUFORT WEST RIGHT ONTO R61, COFIMVABA TURN RIGHT TO TSOMO, MGQAMAKWE, BUTTERWORTH, IDUTYWA AND RETURN ALONG THE SAME ROUTE.

D89 MFULENI - EAST LONDON

FROM TAXI RANK IN MAIN ROAD MFULENI, INTO MAIN ROAD, LEFT INTO EERSTE RIVER WAY, LEFT INTO ROTTERDAM ROAD, LEFT INTO HINDLE ROAD, RIGHT ONTO R300, ONTO N1, ALONG N1 TO BEAUFORT WEST, RIGHT INTO R61, ALONG R61 TO EAST LONDON AND RETURN ALONG THE SAME ROUTE.

T83 MFULENI - EAST LONDON

FROM MFULENI PUBLIC TRANSPORT INTERCHANGE, SITUATED C/O MFULENI MAIN ROAD AND NQUBELANI ROAD, RIGHT INTO MFULENI MAIN ROAD, LEFT INTO EERSTE RIVER WAY, LEFT INTO FAURE - KLIPFONTEIN ROAD, LEFT INTO HINDLE ROAD, RIGHT ONTO THE R300, ONTO THE N1 PROCEED ALONG THE N1 TO BEAUFORT WEST, RIGHT INTO R61 TOWARDS GRAAFF - REINET, TURN RIGHT INTO PORT ELIZABETH, THROUGH JANSENVILLE, SOMERSET EAST, ADELAIDE, ALICE, FORT BEAUFORT, MADALA, KING WILLIAMS TOWN, BISHO, MDANTSHANE, EAST LONDON AND RETURN ALONG THE SAME ROUTE.

T84 MFULENI - WILLOWVALE

FROM MFULENI PUBLIC TRANSPORT INTERCHANGE, SITUATED C/O MFULENI MAIN ROAD AND NQUBELANI ROAD, RIGHT INTO MFULENI MAIN ROAD, LEFT INTO EERSTE RIVER WAY, LEFT INTO FAURE - KLIPFONTEIN ROAD, LEFT INTO HINDLE ROAD, RIGHT ONTO THE R300, ONTO THE N1 PROCEED ALONG THE N1 TO BEAUFORT WEST, RIGHT INTO R61 COFIMVABA, TURN RIGHT INTO TSOMO, NGQAMAKWE, BUTTERWORTH, IDUTYWA, TURN RIGHT R410 GATYANE, SHUNSHINE RAND WILLOWVALE AND RETURN.

OP.8325612. (2) HARTLEY RICHARD JOHN RJ ID NO 6203075270086. (3) DISTRICT: CAPE TOWN. POSTAL ADDRESS: 9 EARL STREET, HOUT BAY, CAPE TOWN, 7806. (4) NEW APPLICATION. (5) 1 X 4 PASSENGERS. (6) THE CONVEYANCE OF OTHER. (7) AUTHORITY:

METERED TAXI SERVICE

FROM PLACE OF BUSINESS WHICH IS SITUATED AT EARL STREET, HOUTBAY TO POINTS WITHIN THE BOUNDARIES OF THE CITY OF CAPE TOWN AND RETURN. TARIFF

OP.8325613. (2) HARTLEY RICHARD JOHN RJ ID NO 6203075270086. (3) DISTRICT: CAPE TOWN. POSTAL ADDRESS: 9 EARL STREET, HOUT BAY, CAPE TOWN, 7806. (4) NEW APPLICATION. (5) 1 X 4 PASSENGERS. (6) THE CONVEYANCE OF OTHER. (7) AUTHORITY:

SEE APPLICATION NUMBER 8325612 FOR DETAILED ROUTE DESCRIPTION

OP.8325614. (2) SPOGTER MARK EFRIAM ME ID NO 6812225003088. (3) DISTRICT: CAPE TOWN. POSTAL ADDRESS: 4 DUIKER AVENUE, LOTUS RIVER, CAPE TOWN, 7945. (4) NEW APPLICATION. (5) 1 X 13 PASSENGERS. (6) THE CONVEYANCE OF OTHER. (7) AUTHORITY:

CHARTER SERVICE

FROM PLACE OF BUSINESS WHICH IS SITUATED A NO 4 DUIKER AVENUE, LOTUS RIVER WITHIN A PICK UP RADIUS OF 35 KILOMETRES WITHIN THE REPUBLIC OF SOUTH AFRICA AND RETURN ALONG THE SAME ROUTE.

OP.8325617. (2) VAN DER WESTHUIZEN ANTONIO JEROME AJ ID NO 7203285254085. (3) DISTRICT: CAPE TOWN. POSTAL ADDRESS: 5 DAVID ATKINS STREET, CHARLES VILLE, CHARLES VILLE, 7490. (4) NEW APPLICATION. (5) 1 X 15 PASSENGERS. (6) THE CONVEYANCE OF OTHER. (7) AUTHORITY: CHARTER SERVICE

FROM PICK UP POINTS WITHINA RADIUS OF 40 KILOMETRES FROM PLACE OF BUSINESS WHICH IS SITAUTED AT NO 5 DAVID ATKINS STREET, CHARLESVILLE TO POINTS WITHIN THE WESTERN CAPE AND RETURN ALONG THE SAME ROUTE.

OP.8325619. (2) KHANI MBUYISELI ALBERT MA ID NO 6808205379084. (3) DISTRICT: WORCESTER. POSTAL ADDRESS: PRIVAATSAK X3064, BRAMDVLEI GEVANGENIS, WORCESTER, 6549. (4) NEW APPLICATION. (5) 1 X 13 PASSENGERS. (6) THE CONVEYANCE OF TAXI PASSENGERS. (7) AUTHORITY: H77 DE DOORNS N1 - WORCESTER

FROM STATION ROAD DE DOORNS LEFT INTO RETIEF STREET, RIGHT IN VOORTREKKER ROAD, LEFT IN MALHERBE ROAD ON R1435 RIGHT IN R1438 TO N1, RIGHT IN N1 TO WORCESTER LEFT HIGH STREET, LEFT IN ADDERLEY STREET TO THE BACK OF POST OFFICE RANK WORCESTER AND RETURN.

OP.8325628. (2) CANARIO LUIS ANTONIO FURTADO DE OLIVEIRA LAF ID NO 4812175134083. (3) DISTRICT: CAPE TOWN. POSTAL ADDRESS: 301 DEVONSHIRE APARTMENTS, 7 MAIN ROAD, GREEN POINT, 8005. (4) NEW APP(LATE RENEWAL). (5) 1 X 8 PASSENGERS. (6) THE CONVEYANCE OF TOURISTS. (7) AUTHORITY: TOURIST SERVICE

FROM PICK UP POINTS WITHIN A RADIUS OF 40 KILOMETRES FROM PLACE OF BUSINESS SITUATED AT 301 DEVONSHIRE APARTMENTS, MAIN ROAD, GREEN POINT TO POINTS WITHIN THE REPUBLIC OF SOUTH AFRICA AND RETURN ALONG THE SAME ROUTE.

OP.8325629. (2) DIDI VUYOKAZI VIVIANNE VV ID NO 8512310834086. (3) DISTRICT: WYNBERG. POSTAL ADDRESS: NY 66-G71-NO 1, GUGULETHU, 7750. (4)

NEW APPLICATION. (5) 1 X 7 PASSENGERS. (6) THE CONVEYANCE OF OTHER. (7) AUTHORITY:

SCHOLAR SERVICE

THE CONVEYANCE OF LEARNERS FROM THEIR RESIDENCES WHICH IS SITUATED IN GUGULETHU TO THEIR RESPECTIVE SCHOOLS NAMELY PORTAVUE PRIMARY SCHOOL AND RETURN ALONG THE SAME ROUTE.

TIME TABLE

MORNING 06H00 - 08H00 AFTERNOON 12H30 - 16H00

STAFF SERVICE

THE CONVEYANCE OF STAFF FROM THEIR RESIDENCES WHICH IS SITUATED IN GUGULETHU, PHILLIPI AND NYANGA TO THEIR PLACE OF EMPLOYMENT WHICH IS VALKENBERG HOSPITAL AND RETURN ALONG THE SAME ROUTE.

TIME TABLE

MORNING 07H00 - 08H00 AFTERNOON 16H00 - 19H00

OP.8325636. (2) MRABULI MANDISA M ID NO 8808281742088. (3) DISTRICT: TULBAGH. POSTAL ADDRESS: 55 SIPHUNELELE STREET, WOLSELEY, 6830. (4) NEW APPLICATION. (5) 1 X 14 PASSENGERS. (6) THE CONVEYANCE OF OTHER. (7) AUTHORITY:

STAFF SERVICE

THE CONVEYANCE OF STAFF FROM THEIR RESIDENCE IN WOLSELEY TO THEIR PLACE OF EMPLOYMENT NAMLEY SPAR AND PICK N PAY SITUATED IN CERES AND RETURN. TIME TABLE

MORNING: 05H30 - 06H30 AFTERNOON: 17H30 - 19H30

SCHOLAR SERVICE

THE CONVEYANCE OF LEARNERS FROM THEIR PLACE OF RESIDENCE SITUATED IN WOLSELEY TO THEIR RESPECTIVE SCHOOL NAMLEY W.F LOOTS PRIMARY SCHOOL AND RETURN.

TIME TABLE

MORNING: 08H00 - 08H30 AFTERNOON: 14H00 - 14H30

OP.8325638. (2) SIZANI SOBUKWE RICHMAN SR ID NO 6806016083085. (3) DISTRICT: VREDENBURG. POSTAL ADDRESS: 10518 TIMBERCITY, ONGENGUND, 7380. (4) NEW APPLICATION. (5) 1 X 16 PASSENGERS. (6) THE CONVEYANCE OF OTHER. (7) AUTHORITY:

CHARTER SERVICE

FROM PICK UP POINTS SITUATED WITHIN A RADIUS OF 50 KILOMETRES FROM PLACE OF BUSINESS SITUATED AT 10518 TIMBERCITY , VREDENBURG TO POINTS WITHIN THE REPUBLIC OF SOUTH AFRICA AND RETURN.

OP.8325640. (2) UNITRANS PASSENGER PTY LTD ID NO 680869907. (3) DISTRICT: GANYESA. POSTAL ADDRESS: P.O. BOX 817, EPPING INDUSTRIA, 7475. (4) NEW APPLICATION. (5) 1 X 4 PASSENGERS. (6) THE CONVEYANCE OF OTHER. (7) AUTHORITY:

TOURIST SERVICE

FROM PICK UP POINTS WITHIN A RADIUS OF 50 KILOMETRES FROM PLACE OF BUSINESS SITUATED AT EPPING INDUSTIA TO POINTS WITHIN THE REPUBLIC OF SOUTH AFRICA AND RETURN.

OP.8325649. (2) DLAZA MTHENJWA GENERAL MG ID NO 6106015797086. (3) DISTRICT: BELLVILLE. POSTAL ADDRESS: 28 10TH AVENUE, BELMONT PARK, KRAAIFONTEIN, 7570 C/O MR P MLOTYWA P O BOX 12, MAIN ROAD, MFULENI, 7100. (4) ADDITIONAL AUTHROITY, PERMIT NO. 1587818/5 FROM DLAZA MTHENJWA GENERAL MG (15 X PASSENGERS, DISTRICT: BELLVILLE). (5) 1 X 15 PASSENGERS. (6) THE CONVEYANCE OF TAXI PASSENGERS. (7) AUTHORITY: Permit No. 1587818/5

E89 WALLACEDENE - DURBANVILLE

N84 WALLACEDENE - CAPE GATE

ADDITIONAL AUTHORITY

MINIBUS TAXI SERVICE

Q74 BELLVILLE - CERES

FROM BELLVILLE TAXI RANK CHARL MALAN ROAD, VOORTREKKER ROAD, R300, N1, KLAPMUTS ROAD TO WELLINGTON ROAD, R303 PAST HERMON, TULBAGH, WOLSELY TO CERES AND RETURN ALONG THE SAME ROUTE. DROP OFF ONLY.

R94 BELLVILLE - ROBERTSON

FROM BELLVILLE STATION TRANSPORT INTERCHANGE OFF BELLRAIL ROAD, LEFT INTO BELLRAIL ROAD, RIGHT INTO CHARL MALAN STREET, LEFT INTO VOORTREKKER ROAD, RIGHT INTO DURBAN ROAD (NO PICK UP & DROP OFFS) RIGHT ONTO N1 OFF-RAMP ONTO THE N1 VIA HOOG STREET, LEFT INTO HOOG STREET VIA WORCESTER VIA R60 RIGHT INTO ROBERTSON TAXI RANK AND RETURN ALONG THE SAME ROUTE. H56 BELLVILLE - HERMANUS

FROM TAXI RANK AT BELLVILLE CHARL MALAN STREET RIGHT INTO VOORTREKKER STREET RIGHT INTO R300 LEFT INTO N2 ALONG N2 TO SOMERSET WEST, GRABOUW, BOTRIVER LEFT INTO HAWSTON, ZWELIHLENA HERMANUS TAXI RANK AND RETURN ALONG THE SAME ROUTE.

K91 BELLVILLE - GEORGE

FROM BELLVILLE INTERCHANGE, RIGHT INTO VOORTREKKER ROAD, R300, N2, SOMERSET WEST, GRABOUW, CALEDON, HEIDELBERG, MOSSEL BAY TO GEORGE TAXI RANK AND RETURN ALONG THE SAME ROUTE.

40 BELLVILLE - WALLACEDENE

FROM TAXI RANK AT BELLVILLE RAILWAY STATION, RIGHT INTO CHARL MALAN STREET, RIGHT INTO VOORTREKKER ROAD, LEFT INTO OLD PAARL ROAD PAST BRACKENFELL, NORTHPINE, SCOTTSDENE TO WALLACEDENE TURN-OFF TO TAXI RANK WALLACEDENE AND RETURN ALONG THE SAME ROUTE.

G30 BELLVILLE - UMTATA

FROM TAXI RANK AT BELLVILLE, IN CHARL MALAN STREET, RIGHT INTO VOORTREKKER STREET, LEFT INTO R300, RIGHT IN N1, ALONG N1 TO BEAUFORT WEST, RIGHT IN R61, ALONG R61 TO ABERDEEN, LEFT IN R57 TO GRAAFF-REINET, RIGHT IN R62, IN R61 TO TAXI RANK IN UMTATA AND BACK ON THE SAME ROUTE. J23 BELLVILLE - EAST LONDON

FROM BELLVILLE TAXI RANK INTO CHARL MALAN, RIGHT VOORTREKKER ROAD, RIGHT

R300, LEFT N2, PROCEED ON N2 PAST SOMERSET WEST, GRABOUW, CALEDON, RIVIERSONDEREND, RIVERSDAL, MOSSEL BAY, GEORGE, KNYSNA, PLETTENBERG BAY, HUMANSDORP, PORT ELIZABETH, GRAHAMSTOWN INTO R72, ALONG R72 TO TAXI RANK IN EAST LONDON AND RETURN ALONG THE SAME ROUTE.

T7 BELLVILE - STERKSPRUIT

FROM BELLVILLE STATION TRANSPORT INTERCHANGE OFF BELLRAIL ROAD, LEFT INTO BELLRAIL ROAD, RIGHT INTO CHARL MALAN STREET, LEFT INTO VOORTREKKER ROAD, RIGHT INTO DURBAN ROAD (NO PICK UP AND DROP OFFS) RIGHT ONTO N1 OFF-RAMP ONTO THE N1, VIA PAARL, WORCESTER, LAINGSBURG, BEAUFORT WEST, THREE SISTERS, RICHMOND, HANOVER, VENTERSTAD, BURGERSDORP, ALIWAL NORTH TO STERKSPRUIT AND RETURN ALONG THE SAME ROUTE.

T11 BELLVILLE - MATATIELE

FROM BELLVILLE STATION TRANSPORT INTERCHANGE OFF BELLRAIL ROAD, LEFT INTO BELLRAIL ROAD, RIGHT INTO CHARL MALAN STREET, LEFT INTO VOORTREKKER ROAD, RIGHT INTO DURBAN ROAD, (NO PICK UP AND DROP OFFS) RIGHT ONTO N1 OFF-RAMP ONTO N1, VIA PAARL, WORCESTER, LAINGSBURG, BEAUFORT WEST, THREE SISTERS, RICHMOND, HANOVER, MIDDELBURG, STEYNSBURG, MOLTENO, DORDRECHT, ELLIOT, UGIE, MACLEAR, MOUNT FLETCHER TO MATATIELE AND RETURN ALONG THE SAME ROUTE.

T12 BELLVILLE - CALA

--- -----

FROM BELLVILLE STATION TRANSPORT INTERCHANGE OFF BELLRAIL ROAD, LEFT INTO BELLRAIL ROAD, RIGHT INTO CHARL MALAN STREET, LEFT INTO VOORTREKKER ROAD, RIGHT INTO DURBAN ROAD, (NO PICK UP AND DROP OFFS) RIGHT ONTO N1 OFF-RAMP ONTO THE N1, VIA PAARL, WORCESTER, LAINGSBURG, BEAUFORT WEST, ABERDEEN, GRAAFF REINET, CRADOCK, TARKASTAD, QUEENSTOWN, LADY FRERE TO CALA AND RETURN ALONG THE SAME ROUTE.

T13 BELLVILLE - WILLOWVALE

FROM BELLVILLE STATIONTRANSPORT INTERCHANGE OFF BELLRAIL ROAD, LEFT INTO BELLRAIL ROAD, RIGHT INTO CHARL MALAN STREET, LEFT INTO VOORTREKKER ROAD, RIGHT INTO DURBAN ROAD, (NO PICK UP AND DROP OFFS) RIGHT ONTO N1 OFF-RAMP ONTO THE N1, VIA PAARL, WORCESTER, LAINGSBURG, BEAUFORT WEST, ABERDEEN, GRAAFF REINET, CRADOCK, TARKASTAD, QUEENSTOWN, COFIMVABA, TSOMO, NGQAMKWE, CENTANE TO WILLOWVALE AND RETURN ALONG THE SAME ROUTE.

T3 BELLVILLE - MATATIELE

FROM BELLVILLE STATION TRANSPORT INTERCHANGE OFF BELLRAIL ROAD, LEFT INTO BELLRAIL ROAD, RIGHT INTO CHARL MALAN STREET, LEFT INTO VOORTREKKER ROAD, RIGHT INTO DURBAN ROAD, (NO PICK UP AND DROP OFFS) RIGHT ONTO N1 OFF-RAMP ONTO THE N1 VIA PAARL, WORCESTER, LAINGSBURG, BEAUFORT WEST, ABERDEEN,

ONTO THE N1 VIA PAARL, WORCESTER, LAINGSBURG, BEAUFORT WEST, ABERDEEN, GRAAFF REINET, MIDDELBURG, STEYNSBURG, MOLTENO, DORDRECHT, INDWE, ELLIOT, UGIE, MACLEAR, MOUNT FLETCHER TO MATATIELE AND RETURN ALONG THE SAME ROUTE.

T4 BELLVILLE - MATATIELE

FROM BELLVILLE STATION TRANSPORT INTERCHANGE OFF BELLRAIL ROAD, LEFT INTO BELLRAIL ROAD, RIGHT INTO CHARL MALAN STREET, LEFT INTO VOORTREKKER ROAD, RIGHT INTO DURBAN ROAD, (NO PICK UP AND DROP OFFS) RIGHT ONTO N1 OFF-RAMP ONTO THE N1, VIA PAARL, WORCESTER, LAINGSBURG, BEAUFORT WEST, ABERDEEN, GRAAFF REINET, CRADOCK, TARKASTAD, QUEENSTOWN, LADY FRERE, CALA, ELLIOT, UGIE, MACLEAR, MOUNT FLETCHER TO MATATIELE AND RETURN ALONG THE SAME ROUTE.

T5 BELLVILLE - UMTATA

FROM BELLVILLE STATION TRANSPORT INTERCHANGE OFF BELLRAIL ROAD, LEFT INTO

CONTINUES ON PAGE 130 - PART 2



Government Gazette Staatskoerant

REPUBLIC OF SOUTH AFRICA REPUBLIEK VAN SUID AFRIKA

Vol. 605

November November 2015

No. 39389

Part 2 of 6

N.B. The Government Printing Works will not be held responsible for the quality of "Hard Copies" or "Electronic Files" submitted for publication purposes ISSN 1682-5843





AIDS HELPLINE: 0800-0123-22 Prevention is the cure

BELLRAIL ROAD, RIGHT INTO CHARL MALAN STREET, LEFT INTO VOORTREKKER ROAD, RIGHT INTO DURBAN ROAD, (NO PICK UP AND DROP OFFS) RIGHT ONTO N1 OFF-RAMP ONTO THE N1, VIA PAARL, WORCESTER, LAINGSBURG, BEAUFORT WEST, ABERDEEN, GRAAFF REINET, MIDDELBURG, STEYNSBURG, CRADOCK, SADA, QUEENSTOWN, LADY FRERE, COFIMVABA, TSOMO, ENGCOBO, DORDRECHT, INDWE, UGIE, MACLEAR, TSOLO, QUMBU, MOUNT FRERE, MOUNT FLETCHER, MATATIELE, KOKSTAD, PEARSTON, ADELAIDE, FORT BEAUFORT, ALICE, PEDDIE, KING WILLIAMSTOWN, EAST LONDON, BUTTERWORTH, CENTANE, IDUTYWA, WILLOWVALE TO UMTATA AND RETURN ALONG THE SAME ROUTE.

T6 BELLVILLE - KING WILLIAMS TOWN

FROM BELLVILLE STATION TRANSPORT INTERCHANGE OFF BELLRAIL ROAD, LEFT INTO BELLRAIL ROAD, RIGHT INTO CHARL MALAN STREET, LEFT INTO VOORTREKKER ROAD, RIGHT INTO DURBAN ROAD, (NO PICK UP AND DROP OFFS) RIGHT ONTO N1 OFF-RAMP ONTO THE N1, VIA PAARL, WORCESTER, LAINGSBURG, BEAUFORT WEST, ABERDEEN, GRAAFF REINET, CRADOCK, TARKASTAD, QUEENSTOWN, CATHACART, STUTTERHEIM TO KING WILLIAMS TOWN AND RETURN ALONG THE SAME ROUTE. T8 BELLVILLE - LADY FRERE

FROM BELLVILLE SATION TRANSPORT INTERCHANGE OFF BELLRAIL ROAD, LEFT INTO BELLRAIL ROAD, RIGHT INTO CHARL MALAN STREET, LEFT INTO VOORTREKKER ROAD, RIGHT INTO DURBAN ROAD, (NO PICK UP AND DROP OFFS) RIGHT ONTO N1 OFF-RAMP ONTO THE N1, VIA PAARL, WORCESTER, LAINGSBURG, BEAUFORT WEST, ABERDEEN, GRAAFF REINET, CRADOCK, TARKASTAD, QUEENSTOWN TO LADY FRERE AND RETURN ALONG THE SAME ROUTE.

T10 BELLVILLE - IDUTYWA

FROM BELLVILLE STATION TRANSPORT INTERCHANGE OFF BELLRAIL ROAD, LEFT INTO BELLRAIL ROAD, RIGHT INTO CHARL MALAN STREET, LEFT INTO VOORTREKKER ROAD, RIGHT INTO DURBAN ROAD, (NO PICK UP AND DROP OFFS) RIGHT ONTO N1 OFF-RAMP ONTO THE N1, VIA PAARL, WORCESTER, LAINGSBURG, BEAUFORT WEST, ABERDEEN, GRAAFF REINET, CRADOCK, TARKASTAD, QUEENSTOWN, COFIMVABA, TSOMO, NGQAMAKWE, BUTTERWORTH TO IDUTYWA AND RETURN ALONG THE SAME ROUTE. T14 BELLVILLE - UMTATA

FROM BELLVILLE STATION TRANSPORT INTERCHANG OFF BELLRAIL ROAD, LEFT INTO BELLRAIL ROAD, RIGHT INTO CHARL MALAN STREET, LEFT INTO VOORTREKKER ROAD, RIGHT INTO DURBAN ROAD, (NO PICK UP AND DROP OFFS) RIGHT ONTO N1 OFF-RAMP ONTO THE N1, VIA PAARL, WORCESTER, LAINGSBURG, BEAUFORT WEST, ABERDEEN, GRAAFF REINET, CRADOCK, TARKASTAD, QUEENSTOWN, COFIMVABA, TSOMO, NGQAMAKWE, CENTANE, WILLOWVALE, IDUTYWA, ELLIOTDALE, MQANDULI TO UMTATA AND RETURN ALONG THE SAME ROUTE.

OP.8325650. (2) DLAZA MTHENJWA GENERAL MG ID NO 6106015797086. (3) DISTRICT: BELLVILLE. POSTAL ADDRESS: 28 10TH AVENUE, BELMONT PARK, KRAAIFONTEIN, 7570 C/O MR P MLOTYWA P O BOX 12, MAIN ROAD, MFULENI, 7100. (4) ADDITIONAL AUTHROITY, PERMIT NO. 602627/13 FROM DLAZA MTHENJWA GENERAL MG (15 X PASSENGERS, DISTRICT: BELLVILLE). (5) 1 X 15 PASSENGERS. (6) THE CONVEYANCE OF TAXI PASSENGERS. (7) AUTHORITY: Permit No. 602627/13

E89 WALLACEDENE - DURBANVILLE

F16 WALLACEDENE - BELLVILLE

ADDITIONAL AUTHORITY

MINITURE MANY CERTIFICA

MINIBUS TAXI SERVICE

Q74 BELLVILLE - CERES

FROM BELLVILLE TAXI RANK CHARL MALAN ROAD, VOORTREKKER ROAD, R300, N1, KLAPMUTS ROAD TO WELLINGTON ROAD, R303 PAST HERMON, TULBAGH, WOLSELY TO CERES AND RETURN ALONG THE SAME ROUTE. DROP OFF ONLY.

R94 BELLVILLE - ROBERTSON

FROM BELLVILLE STATION TRANSPORT INTERCHANGE OFF BELLRAIL ROAD, LEFT INTO BELLRAIL ROAD, RIGHT INTO CHARL MALAN STREET, LEFT INTO VOORTREKKER ROAD, RIGHT INTO DURBAN ROAD (NO PICK UP & DROP OFFS) RIGHT ONTO N1 OFF-RAMP ONTO THE N1 VIA HOOG STREET, LEFT INTO HOOG STREET VIA WORCESTER VIA R60 RIGHT INTO ROBERTSON TAXI RANK AND RETURN ALONG THE SAME ROUTE.

FROM TAXI RANK AT BELLVILLE CHARL MALAN STREET RIGHT INTO VOORTREKKER STREET RIGHT INTO R300 LEFT INTO N2 ALONG N2 TO SOMERSET WEST, GRABOUW, BOTRIVER LEFT INTO HAWSTON, ZWELIHLENA HERMANUS TAXI RANK AND RETURN ALONG THE SAME ROUTE.

K91 BELLVILLE - GEORGE

FROM BELLVILLE INTERCHANGE, RIGHT INTO VOORTREKKER ROAD, R300, N2, SOMERSET WEST, GRABOUW, CALEDON, HEIDELBERG, MOSSEL BAY TO GEORGE TAXI RANK AND RETURN ALONG THE SAME ROUTE.

40 BELLVILLE - WALLACEDENE

FROM TAXI RANK AT BELLVILLE RAILWAY STATION, RIGHT INTO CHARL MALAN STREET, RIGHT INTO VOORTREKKER ROAD, LEFT INTO OLD PAARL ROAD PAST BRACKENFELL, NORTHPINE, SCOTTSDENE TO WALLACEDENE TURN-OFF TO TAXI RANK WALLACEDENE AND RETURN ALONG THE SAME ROUTE.

G30 BELLVILLE - UMTATA

FROM TAXI RANK AT BELLVILLE, IN CHARL MALAN STREET, RIGHT INTO VOORTREKKER STREET, LEFT INTO R300, RIGHT IN N1, ALONG N1 TO BEAUFORT WEST, RIGHT IN R61, ALONG R61 TO ABERDEEN, LEFT IN R57 TO GRAAFF-REINET, RIGHT IN R62, IN R61 TO TAXI RANK IN UMTATA AND BACK ON THE SAME ROUTE. J23 BELLVILLE - EAST LONDON

FROM BELLVILLE TAXI RANK INTO CHARL MALAN, RIGHT VOORTREKKER ROAD, RIGHT R300, LEFT N2, PROCEED ON N2 PAST SOMERSET WEST, GRABOUW, CALEDON, RIVIERSONDEREND, RIVERSDAL, MOSSEL BAY, GEORGE, KNYSNA, PLETTENBERG BAY, HUMANSDORP, PORT ELIZABETH, GRAHAMSTOWN INTO R72, ALONG R72 TO TAXI RANK IN EAST LONDON AND RETURN ALONG THE SAME ROUTE.

T7 BELLVILE - STERKSPRUIT

FROM BELLVILLE STATION TRANSPORT INTERCHANGE OFF BELLRAIL ROAD, LEFT INTO BELLRAIL ROAD, RIGHT INTO CHARL MALAN STREET, LEFT INTO VOORTREKKER ROAD, RIGHT INTO DURBAN ROAD (NO PICK UP AND DROP OFFS) RIGHT ONTO N1 OFF-RAMP ONTO THE N1, VIA PAARL, WORCESTER, LAINGSBURG, BEAUFORT WEST, THREE SISTERS, RICHMOND, HANOVER, VENTERSTAD, BURGERSDORP, ALIWAL NORTH TO STERKSPRUIT AND RETURN ALONG THE SAME ROUTE.

T11 BELLVILLE - MATATIELE

FROM BELLVILLE STATION TRANSPORT INTERCHANGE OFF BELLRAIL ROAD, LEFT INTO BELLRAIL ROAD, RIGHT INTO CHARL MALAN STREET, LEFT INTO VOORTREKKER ROAD, RIGHT INTO DURBAN ROAD, (NO PICK UP AND DROP OFFS) RIGHT ONTO N1 OFF-RAMP ONTO N1, VIA PAARL, WORCESTER, LAINGSBURG, BEAUFORT WEST, THREE SISTERS, RICHMOND, HANOVER, MIDDELBURG, STEYNSBURG, MOLTENO, DORDRECHT,

ELLIOT, UGIE, MACLEAR, MOUNT FLETCHER TO MATATIELE AND RETURN ALONG THE SAME ROUTE.

T12 BELLVILLE - CALA

FROM BELLVILLE STATION TRANSPORT INTERCHANGE OFF BELLRAIL ROAD, LEFT INTO BELLRAIL ROAD, RIGHT INTO CHARL MALAN STREET, LEFT INTO VOORTREKKER ROAD, RIGHT INTO DURBAN ROAD, (NO PICK UP AND DROP OFFS) RIGHT ONTO N1 OFF-RAMP ONTO THE N1, VIA PAARL, WORCESTER, LAINGSBURG, BEAUFORT WEST, ABERDEEN, GRAAFF REINET, CRADOCK, TARKASTAD, QUEENSTOWN, LADY FRERE TO CALA AND RETURN ALONG THE SAME ROUTE.

T13 BELLVILLE - WILLOWVALE

FROM BELLVILLE STATIONTRANSPORT INTERCHANGE OFF BELLRAIL ROAD, LEFT INTO BELLRAIL ROAD, RIGHT INTO CHARL MALAN STREET, LEFT INTO VOORTREKKER ROAD, RIGHT INTO DURBAN ROAD, (NO PICK UP AND DROP OFFS) RIGHT ONTO N1 OFF-RAMP ONTO THE N1, VIA PAARL, WORCESTER, LAINGSBURG, BEAUFORT WEST, ABERDEEN, GRAAFF REINET, CRADOCK, TARKASTAD, QUEENSTOWN, COFIMVABA, TSOMO, NGQAMKWE, CENTANE TO WILLOWVALE AND RETURN ALONG THE SAME ROUTE. T3 BELLVILLE - MATATIELE

FROM BELLVILLE STATION TRANSPORT INTERCHANGE OFF BELLRAIL ROAD, LEFT INTO BELLRAIL ROAD, RIGHT INTO CHARL MALAN STREET, LEFT INTO VOORTREKKER ROAD, RIGHT INTO DURBAN ROAD, (NO PICK UP AND DROP OFFS) RIGHT ONTO N1 OFF-RAMP ONTO THE N1 VIA PAARL, WORCESTER, LAINGSBURG, BEAUFORT WEST, ABERDEEN, GRAAFF REINET, MIDDELBURG, STEYNSBURG, MOLTENO, DORDRECHT, INDWE, ELLIOT, UGIE, MACLEAR, MOUNT FLETCHER TO MATATIELE AND RETURN ALONG THE SAME ROUTE.

T4 BELLVILLE - MATATIELE

FROM BELLVILLE STATION TRANSPORT INTERCHANGE OFF BELLRAIL ROAD, LEFT INTO BELLRAIL ROAD, RIGHT INTO CHARL MALAN STREET, LEFT INTO VOORTREKKER ROAD, RIGHT INTO DURBAN ROAD, (NO PICK UP AND DROP OFFS) RIGHT ONTO N1 OFF-RAMP ONTO THE N1, VIA PAARL, WORCESTER, LAINGSBURG, BEAUFORT WEST, ABERDEEN, GRAAFF REINET, CRADOCK, TARKASTAD, QUEENSTOWN, LADY FRERE, CALA, ELLIOT, UGIE, MACLEAR, MOUNT FLETCHER TO MATATIELE AND RETURN ALONG THE SAME ROUTE.

T5 BELLVILLE - UMTATA

FROM BELLVILLE STATION TRANSPORT INTERCHANGE OFF BELLRAIL ROAD, LEFT INTO BELLRAIL ROAD, RIGHT INTO CHARL MALAN STREET, LEFT INTO VOORTREKKER ROAD, RIGHT INTO DURBAN ROAD, (NO PICK UP AND DROP OFFS) RIGHT ONTO N1 OFF-RAMP ONTO THE N1, VIA PAARL, WORCESTER, LAINGSBURG, BEAUFORT WEST, ABERDEEN, GRAAFF REINET, MIDDELBURG, STEYNSBURG, CRADOCK, SADA, QUEENSTOWN, LADY FRERE, COFIMVABA, TSOMO, ENGCOBO, DORDRECHT, INDWE, UGIE, MACLEAR, TSOLO, QUMBU, MOUNT FRERE, MOUNT FLETCHER, MATATIELE, KOKSTAD, PEARSTON, ADELAIDE, FORT BEAUFORT, ALICE, PEDDIE, KING WILLIAMSTOWN, EAST LONDON, BUTTERWORTH, CENTANE, IDUTYWA, WILLOWVALE TO UMTATA AND RETURN ALONG THE SAME ROUTE.

T6 BELLVILLE - KING WILLIAMS TOWN

FROM BELLVILLE STATION TRANSPORT INTERCHANGE OFF BELLRAIL ROAD, LEFT INTO BELLRAIL ROAD, RIGHT INTO CHARL MALAN STREET, LEFT INTO VOORTREKKER ROAD, RIGHT INTO DURBAN ROAD, (NO PICK UP AND DROP OFFS) RIGHT ONTO N1 OFF-RAMP ONTO THE N1, VIA PAARL, WORCESTER, LAINGSBURG, BEAUFORT WEST, ABERDEEN, GRAAFF REINET, CRADOCK, TARKASTAD, QUEENSTOWN, CATHACART, STUTTERHEIM TO KING WILLIAMS TOWN AND RETURN ALONG THE SAME ROUTE. T8 BELLVILLE - LADY FRERE

FROM BELLVILLE SATION TRANSPORT INTERCHANGE OFF BELLRAIL ROAD, LEFT INTO BELLRAIL ROAD, RIGHT INTO CHARL MALAN STREET, LEFT INTO VOORTREKKER ROAD, RIGHT INTO DURBAN ROAD, (NO PICK UP AND DROP OFFS) RIGHT ONTO N1 OFF-RAMP ONTO THE N1, VIA PAARL, WORCESTER, LAINGSBURG, BEAUFORT WEST, ABERDEEN, GRAAFF REINET, CRADOCK, TARKASTAD, QUEENSTOWN TO LADY FRERE AND RETURN ALONG THE SAME ROUTE.

T10 BELLVILLE - IDUTYWA

FROM BELLVILLE STATION TRANSPORT INTERCHANGE OFF BELLRAIL ROAD, LEFT INTO BELLRAIL ROAD, RIGHT INTO CHARL MALAN STREET, LEFT INTO VOORTREKKER ROAD, RIGHT INTO DURBAN ROAD, (NO PICK UP AND DROP OFFS) RIGHT ONTO N1 OFF-RAMP ONTO THE N1, VIA PAARL, WORCESTER, LAINGSBURG, BEAUFORT WEST, ABERDEEN, GRAAFF REINET, CRADOCK, TARKASTAD, QUEENSTOWN, COFIMVABA, TSOMO, NGQAMAKWE, BUTTERWORTH TO IDUTYWA AND RETURN ALONG THE SAME ROUTE. T14 BELLVILLE - UMTATA

FROM BELLVILLE STATION TRANSPORT INTERCHANG OFF BELLRAIL ROAD, LEFT INTO BELLRAIL ROAD, RIGHT INTO CHARL MALAN STREET, LEFT INTO VOORTREKKER ROAD, RIGHT INTO DURBAN ROAD, (NO PICK UP AND DROP OFFS) RIGHT ONTO N1 OFF-RAMP ONTO THE N1, VIA PAARL, WORCESTER, LAINGSBURG, BEAUFORT WEST, ABERDEEN, GRAAFF REINET, CRADOCK, TARKASTAD, QUEENSTOWN, COFIMVABA, TSOMO, NGQAMAKWE, CENTANE, WILLOWVALE, IDUTYWA, ELLIOTDALE, MQANDULI TO UMTATA AND RETURN ALONG THE SAME ROUTE.

OP.8325651. (2) BEECH KAREN K K ID NO 6603050102081. (3) DISTRICT: CAPE TOWN. POSTAL ADDRESS: 91 SPENCER STREET, GOODWOOD, 7506. (4) NEW APPLICATION. (5) 1 X 4 PASSENGERS. (6) THE CONVEYANCE OF TOURISTS. (7) AUTHORITY:

METERED TAXI SERVICE

FROM PICK UP POINTS WITHIN A RADIUS OF 5 KILOMETRES FROM PLACE OF BUSINESS SITUATED AT GRAND CENTRAL, CAPE TOWN TO POINTS WITHIN A RADIUS OF 35 KILOMETRES AND RETURN.

TARIFFS

START (FLAG FALL) R2.00 RATE PER KILOMETRE R10.00

WAITING RATE PER HOUR R48.00 (ONLY TO BE CHARGED WHERE THE

PASSENGER REQUESTS THE DRIVER/OPERATOR TO WAIT)

LUGGAGE

80 CENTS FOR EVERY ADDITIONAL 25 KILOGRAMS OF PART THEREOF.

OP.8325659. (2) MASEBENI THEMBANI T ID NO 7301165788089. (3) DISTRICT: KUILSRIVIER. POSTAL ADDRESS: P6 MFULENI FLATS, SIZAKHELE CRES, MFULENI, 7100 C/O XOLISWA LAMANI NO 53 GREAT DUTCH STR, NYANGA, 7755. (4) ADDITIONAL AUTHORITY, PERMIT NO. 1803216/2 FROM MASEBENI THEMBANI T (15 X PASSENGERS, DISTRICT: KUILSRIVIER). (5) 1 X 15 PASSENGERS. (6) THE CONVEYANCE OF TAXI PASSENGERS. (7) AUTHORITY:

Permit No. 1803216/2

407 MFULENI - KHAYELITSHA

435 MFULENI - EERSTE RIVER

L17 MFULENI - TOWN CENTRE MITCHELL'S PLAIN

ADDITIONAL AUTHORITY

E55 MFULENI - UMTATA

FROM TAXI RANK IN MFULENI, INTO MAIN ROAD, LEFT INTO EERSTE RIVER WAY, LEFT INTO ROTTERDAM ROAD, LEFT INTO HINDLE ROAD, RIGHT ONTO R300, ONTO N1, ALONG N1 TO BEAUFORT WEST, RIGHT INTO R61, ALONG R61 TO UMTATA WHICH BECOMES MAIN ROAD UMTATA, TO TAXI RANK IN MAIN ROAD UMTATA AND RETURN ALONG THE SAME ROUTE.

E56 MFULENI - MACLEAR

FROM TAXI RANK IN MFULENI, INTO MAIN ROAD, LEFT INTO EERSTE RIVER WAY, LEFT INTO ROTTERDAM ROAD, LEFT INTO HINDLE ROAD, RIGHT ONTO R300, ONTO N1, ALONG N1 TO HANOVER, RIGHT INTO R56, ALONG R56 TO TAXI RANK IN MACLEAR AND RETURN ALONG THE SAME ROUTE.

E57 MFULENI - PORT ELIZABETH

FROM TAXI RANK IN MFULENI, INTO MAIN ROAD, RIGHT INTO EERSTE RIVER WAY, LEFT ONTO N2, ALONG N2 TO PORT ELIZABETH, LEFT INTO IBHAYI, OVER UITENHAGE ROAD, INTO NTSHEKISA ROAD, LEFT INTO NORBONGO ROAD TO TAXI RANK AT NJOLI SQUARE PORT ELIZABETH AND RETURN ALONG THE SAME ROUTE. P95 MFULENI - GATYANA

FROM MFULENI TAXI RANK IN EERSTE RIVER THEN LEFT INTO HINDLE ROAD RIGHT ONTO R300 ONTO N1 ALONG GRAAFF REINET, CRADOCK, TARKASTAD, QUEENSTOWN PASS THROUGH TURN LEFT OVER THE BRIDGE INTO COFIMVABA RIGHT INTO TSOMO ALONG NGQAMAKHWE, NDABKAZI, GCUMA, IDUTYWA UNTIL GATYANA AND RETURN TO THE SAME PLACE.

Q78 MFULENI - IDUTYWA

FROM MFULENI TAXI RANK IN MAIN ROAD LEFT INTO EERSTERIVER WAY LEFT INTO ROTTERDAM ROAD LEFT INTO MIDDLE ROAD RIGHT ONTO R300 ONTO N1 ALONG INTO BEAUFORT WEST RIGHT ONTO R61, COFIMVABA TURN RIGHT TO TSOMO, MGQAMAKWE, BUTTERWORTH, IDUTYWA AND RETURN ALONG THE SAME ROUTE.

OP.8325661. (2) GOSPEL CHURCH OF POWER ID NO 560034707. (3) DISTRICT: WYNBERG. POSTAL ADDRESS: B 7805, WHITE CITY, NYANGA EAST, 7755. (4) NEW APPLICATION. (5) 1 X 19 PASSENGERS. (6) THE CONVEYANCE OF OTHER. (7) AUTHORITY:

CHARTER SERVICE

FROM PICK UP POINTS SITUATED WITHIN A RADIUS OF 10 KILOMETRES FROM PLACE OF BUSINESS SITUATED AT 154 THORNTON, CRAWFORD TO POINTS WITHIN THE REPUBLIC OF SOUTH AFRICA AND RETURN.

OP.8325676. (2) ROYAL CAPE TOURING ID NO 6603295183086. (3) DISTRICT: WYNBERG. POSTAL ADDRESS: 14 LIBRA RD, SURREY ESTATE, ATHLONE, 7764. (4) NEW APPLICATION. (5) 1 X 7 PASSENGERS. (6) THE CONVEYANCE OF OTHER. (7) AUTHORITY:

CHARTER SERVICE

FROM PICK UP POINTS SITUATED WITHIN A RADIUS OF 20 KILOMETRES FROM PLACE OF BUSINESS SITUATED IN ATHLONE TO POINTS WITHIN THE WESTERN CAPE AND RETURN.

OP.8325682. (2) SOUTHGATE FREDDIE RUDOLPH FR ID NO 5702065160083. (3) DISTRICT: WYNBERG. POSTAL ADDRESS: 8 DERWENT CRESCENT, CONISTON PARK, STEENBERG, 7945. (4) NEW APPLICATION. (5) 1 X 13 PASSENGERS. (6) THE CONVEYANCE OF OTHER. (7) AUTHORITY: CHARTER SERVICE

FROM PICK UP POINTS WITHIN A RADIUS OF 2 KILOMETRES FROM PLACE OF BUSINESS SITUATED AT 8 DERWENT CRESCENT, CONISTON PARK, STEENBERG TO POINTS WITHIN THE REPUBLIC OF SOUTH AFRICA AND RETURN. STAFF SERVICE

THE CONVEYANCE OF STAFF IN THE EMPLOYMENT OF LONGBEACH PICK N PAY FROM THEIR PLACE OF EMPLOYMENT AT LONGBEACH STORE PICK N PAY TO THEIR RESIDENCE

AND RETURN.

TIME TABLE

PICK UP : 20H00 DROP OFF: 23H00

OP.8325687. (2) PEACH TOURS ID NO 200703854123. (3) DISTRICT: CAPE TOWN. POSTAL ADDRESS: 99 QUEENS ROAD, WOODSTOCK, 8001. (4) NEW APPLICATION. (5) 1 X 7 PASSENGERS. (6) THE CONVEYANCE OF OTHER. (7) AUTHORITY: TOURIST SERVICES

FROM PICK UP POINTS WITHIN A RADIUS OF 40 KILOMETRES FROM PLACE OF BUSINESS SITUATED AT 99 QUEENS ROAD, WOODSTOCK TO POINTS WITHIN THE WESTERN CAPE AND RETURN.

OP.8325692. (2) NDLAMHLABA BULELANI B ID NO 7711105554088. (3) DISTRICT: CLANWILLIAM. POSTAL ADDRESS: PROTEA SINGEL 35, CITRUSDAL, CITRUSDAL, 7334. (4) NEW APPLICATION. (5) 1 X 15 PASSENGERS. (6) THE CONVEYANCE OF OTHER. (7) AUTHORITY:

CHARTER SERVICES

FROM PICK UP POINTS WITHIN A RADIUS OF 55 KILOMETRES FROM PLACE OF BUSINESS SITUATED AT 35 PROTEA SINGEL, CITRUSDAL TO POINTS WITHIN THE REPUBLIC OF SOUTH AFRICA AND RETURN.

OP.8325694. (2) TISANI ZOLISWA PATIENCE ZP ID NO 6902200402080. (3) DISTRICT: KUILSRIVIER. POSTAL ADDRESS: CC 191, TOWN Z, KHAYELITSHA, 7784. (4) NEW APPLICATION. (5) 1 X 15 PASSENGERS. (6) THE CONVEYANCE OF TAXI PASSENGERS. (7) AUTHORITY:

MINIBUS TAXI SERVICE

014 LEIDEN DELFT - CAPE TOWN

FROM TAXI RANK IN LEIDEN TO DELFT MAIN ROAD, INTO VOORBRUG AVENUE AND LEFT AT DELFT MAIN ROAD LEFT INTO HINDLE ROAD, RIGHT ONTO THE R300 ONTO THE N2 TOWARDS CAPE TOWN, LEFT AT MOWBRAY OFF RAMP, RIGHT INTO MAIN ROAD, MOWBRAY, ALONG MAIN ROAD WHICH BECOMES VICTORIA ROAD, WHICH BECOMES SIR LOWRY'S ROAD, RIGHT INTO OSWALD PIROW STREET, LEFT ONTO TOP DECK, CAPE TOWN RAILWAY STATION, CAPE TOWN AND RETURN THE SAME ROUTE.

OP.8325696. (2) QUINTON GERALDINE MARIA GM ID NO 7004130244085. (3) DISTRICT: EERSTE RIVER. POSTAL ADDRESS: 18 DEODAR FOREST VILLAGE, EERSTERIVER, EERSTERIVER, 7100. (4) NEW APPLICATION. (5) 1 X 14 PASSENGERS. (6) THE CONVEYANCE OF OTHER. (7) AUTHORITY: SCHOLAR SERVICE

THE CONVEYANCE OF LEARNERS FROM THEIR RESIDENCES SITUATED IN EERTSE RIVER TO FOREST HEIGHTS PRIMARY SCHOOL IN EERSTE RIVER AND RETURN. TIMETABLE:

MORNINGS: 05H30 TO 09H00 AFTERNOON: 12H00 TO 16H00

OP.8325698. (2) KRUGER FRANCOIS F ID NO 5704165023088. (3) DISTRICT: ROBERTSON. POSTAL ADDRESS: 64 VICTORIA STREET, ROBERTSON, 6705. (4) NEW APPLICATION. (5) 1 X 22 PASSENGERS. (6) THE CONVEYANCE OF OTHER. (7)

AUTHORITY:

CHARTER SERVICE

FROM PICK UP POINTS SITUATED WITHIN A RADIUS OF 35 KILOMETRES FROM PLACE OF BUSINESS SITUATED IN ROBERTSON TO POINTS WITHIN THE REPUBLIC OF SOUTH AFRICA AND RETURN.

TOURIST SERVICE

FROM PICK UP POINTS SITUATED WITHIN A RADIUS OF 35 KILOMETRES FROMPLACE OF BUSINESS SITUATED AT ROBERTSON TO POINTS WITHIN THE WESTERN CAPE AND RETURN.

OP.8325712. (2) GEYER GERSHON AUBREY GA ID NO 6903015271082. (3) DISTRICT: KUILSRIVIER. POSTAL ADDRESS: P O BOX 438, KUILSRIVER, 7579. (4) ADDITIONAL AUTHORITY, PERMIT NO. 520965/7 FROM GEYER GERSHON AUBREY GA (15 X PASSENGERS, DISTRICT: KUILSRIVIER). (5) 1 X 15 PASSENGERS. (6) THE CONVEYANCE OF TAXI PASSENGERS. (7) AUTHORITY:

Permit No. 520965/7

133 EINDHOVEN DELFT - BELLVILLE

ADDITIONAL AUTHORITY

L52 LEIDEN/DELFT - BELLVILLE

FROM TAXI RANK IN LEIDEN, CORNER OF LEIDEN AVENUE AND BARKA STREET VIA LEIDEN AVENUE, LEFT INTO DELFT MAIN ROAD, LEFT AT STELLENBOSCH ARTERIAL ROAD, RIGHT INTO SYMPHONY WAY, VIA MODDERDAM ROAD, LEFT AT BELRAIL ROAD, LEFT INTO TRAFFIC CIRCLE INTO TAXI INTERCHANGE AND BACK VIA THE SAME ROUTE IN THE OPPOSITE DIRECTION.

A97 DELFT SOUTH - BELLVILLE

FROM TAXI RANK AT MANGO STREET DELFT SOUTH INTO DELFT MAIN ROAD RIGHT INTO VOORBRUG DRIVE RIGHT INTO DELFT MAIN ROAD LEFT INTO STELLENBOSCH ARTERIAL ROAD RIGHT INTO SYMPHONY ROAD INTO MODDERDAM ROAD LEFT INTO BELLRAIL ROAD LEFT INTO CHARL MALAN STREET TILL TAXI RANK AT BELLVILLE AND RETURN ALONG THE SAME ROUTE.

115 VOORBRUG DELFT - BELLVILLE

FROM TAXI RANK AT VOORBRUG DELFT ALONG MAIN ROAD DELFT, LEFT INTO STELLENBOSCH ARTERIAL, RIGHT INTO ERICA DRIVE, LEFT INTO AKKERBOOM AVENUE, RIGHT INTO AMANDEL AVENUE, RIGHT INTO MODDERDAM ROAD, LEFT INTO BELRAIL ROAD TO TAXI FACILITY AT BELLVILLE RAILWAY STATION BELLVILLE AND RETURN ALONG THE SAME ROUTE.

520 THE HAGUE DELFT - BELLVILLE

FROM TAXI RANK AT THE HAGUE DELFT LEFT INTO DELFT MAIN ROAD LEFT INTO STELLENBOSCH ARTERIAL ROAD RIGHT INTO SYMPHONY ROAD CROSS ERICA AVENUE INTO MODDERDAM ROAD LEFT INTO BELLRAIL ROAD LEFT INTO CHARL MALAN STREET TILL BELLVILLE RAILWAY STATOP BELLVILLE AND RETURN ALONG THE SAME ROUTE.

OP.8325717. (2) SIYOKO NTANDAZO N ID NO 6110255730088. (3) DISTRICT: KUILSRIVIER. POSTAL ADDRESS: 33 SIKELELA STREET, KALKFONTEIN, KUILSRIVER, 7580. (4) NEW APPLICATION. (5) 1 X 15 PASSENGERS. (6) THE CONVEYANCE OF TAXI PASSENGERS. (7) AUTHORITY:

G4 KALKFONTEIN - BELLVILLE

FROM THE TAXI RANK AT MOUNT FLETCHER STREET, KALKFONTEIN, LEFT INTO REUTERS STREET, RIGHT INTO BELHAR DRIVE, LEFT INTO NOOIENSFONTEIN ROAD, LEFT INTO STRAND ROAD/VOORTREKKER ROAD, LEFT INTO CHARL MALAN STREET TO THE TAXI RANK AT BELLRAIL, BELLVILLE AND RETURN TO KALKFONTEIN ALONG THE SAME ROUTE WITH THE RESTRICTION THAT NO PERSONS ARE PICKED UP AFTER THE BOUNDARY OF KALKFONTEIN IS LEFT ON THE FORWARD JOURNEY AND NO PERSONS ARE SET DOWN BEFORE THE BOUNDARY OF KALKFONTEIN IS REACHED ON THE RETURN JOURNEY.

L66 KALKFONTEIN - KUILSRIVER

FROM TAXI RANK AT MOUNT FLETCHER STREET, KALKFONTEIN, LEFT INTO REUTERS STREET, RIGHT INTO BELHAR DRIVE, LEFT INTO NOOIENSFONTEIN ROAD, RIGHT ALONG STATION ROAD INTO TAXI RANK AT KUILSRIVER RAILWAY STATION. RETURN ALONG STATION ROAD IN THE REVERSE DIRECTION, RIGHT INTO NOOIENSFONTEIN ROAD, RIGHT INTO CARINUS STREET, LEFT INTO TAXI RANK AT SHOPRITE, KUILSRIVER. RETURN ALONG THE SAME ROUTE IN THE REVERSE DIRECTION. M99 KALKFONTEIN - SHOPRITE KUILSRIVER

FROM THE TAXI RANK AT MOUNT FLETCHER STREET, KALKFONTEIN, LEFT INTO REUTERS STREET, RIGHT INTO BELHAR ROAD, RIGHT INTO NOOIENSFONTEIN ROAD, LEFT INTO MOISEL ROAD, RIGHT INTO EXCELSIOR ROAD, RIGHT INTO HIGHBURY ROAD, RIGHT INTO NOOIENSFONTEIN ROAD, TO TAXI RANK AT SHOPRITE, KUILSRIVER AND RETURN ALONG THE SAME ROUTE.

Q33 SHOPRITE KUILSRIVER - ZEVENWACHT MALL

FROM THE TAXI RANK AT SHOPRITE KUILSRIVER RIGHT INTO CARINUS STREET LEFT INTO NOOINSFONTEIN ROAD LEFT INTO STELLENBOSCH ARTERIAL ROAD OVER THE INTERSECTION WITH VAN RIEBEECK ROAD WHERE THIS BECOMES POLKA DRAAI INTO THE ZEVENWACHT MALL AND BACK ALONG THE SAME ROUTE.

577 SAREPTA - KUILSRIVER

FROM TAXI RANK AT MIMOSA STREET SAREPTA, RIGHT INTO IRIS STREET, RIGHT INTO MISSION ROAD, LEFT INTO RIETVLEI ROAD, LEFT INTO GROVE STREET, LEFT INTO NOOIENSFONTEIN ROAD, RIGHT INTO CARINUS LEFT TO THE TAXI RANK AT SHOPRITE KUILSRIVER AND RETURN ALONG THE SAME ROUTE.

578 SAREPTA - BELLVILLE

FROM TAXI RANK AT MIMOSA ROAD SAREPTA, RIGHT INTO IRIS ROAD, LEFT INTO MISSION ROAD, LEFT INTO SAREPTA ROAD, LEFT INTO STRAND ROAD, INTO VOORTREKKER ROAD LEFT INTO MODDERDAM ROAD, RIGHT INTO BELLRAIL ROAD TO THE LOADING / OFF LOADING FACILITY BELLVILLE AND RETURN ALONG THE SAME. 580 KUILSRIVER - KALKFONTEIN

FROM TAXI RANK AT SHOPRITE KUILSRIVER, RIGHT INTO CARINUS, LEFT INTO NOOIENSFONTEIN, LEFT INTO HIGHBURY ROAD, RIGHT INTO EXCELSIOR ROAD, LEFT INTO MAISEL ROAD, RIGHT INTO NOOIENSFONTEIN ROAD, LEFT INTO BELHAR DRIVE, LEFT INTO ISABEL ROAD, RIGHT INTO VERENIGDE STREET, INTO MOUNT FLETCHER STREET, INTO SIKELELA CIRCLE INTO MOUNT FLETCHER STREET, KALKFONTEIN AND RETURN ALONG THE SAME ROUTE.

581 KUILSRIVER - KALKFONTEIN

FROM TAXI RANK AT SHOPRITE KUILSRIVER, RIGHT INTO CARINUS STREET, INTO

GROVE STREET, RIGHT INTO RIETVLEI STREET, INTO MISSION ROAD, LEFT INTO IRIS STREET TO THE TAXI RANK AT MIMOSA STREET, SAREPTA, PROCEED ALONG ISABEL ROAD ACROSS BELHAR DRIVE, INTO VERENIGDE STREET, MOUNT FLETCHER STREET INTO SIKELELA CIRCLE, INTO MOUNT FLETCHER STREET KALKFONTEIN AND RETURN ALONG THE SAME ROUTE.

604 SAREPTA - KUILSRIVER STATION KUILSRIVER

FROM TAXI RANK AT MIMOSA STREET SAREPTA, INTO IRIS STREET, RIGHT INTO MISSION ROAD, INTO RIETVLEI STREET, LEFT INTO GROVE STREET TO TAXI RANK AT KUILSRIVER STATION KUILSRIVER AND RETURN ALONG THE SAME ROUTE.

OP.8325725. (2) DUNGA PHINDIWE PRINCESS PP ID NO 7706250363087. (3) DISTRICT: VREDENBURG. POSTAL ADDRESS: 10287 TIN STREET, LOUWVILLE, VREDENBURG, 7380. (4) NEW APPLICATION. (5) 1 X 16 PASSENGERS. (6) THE CONVEYANCE OF OTHER. (7) AUTHORITY: CHARTER SERVICES

FROM PICK UP POINTS WITHIN A RADIUS OF 50 KILOMETRES FROM PLACE OF BUSINESS SITUATED AT 10287 TIN STREET, LOUWVILLE, VREDENBURG TO POINTS WITHIN THE REPUBLIC OF SOUTH AFRICA AND RETURN.

OP.8325729. (2) MOBALI OLIVIER ID NO 7401019524084. (3) DISTRICT: CAPE TOWN. POSTAL ADDRESS: SUMMERGREENS, MILNERTON, MILNERTON, 7441. (4) NEW APPLICATION. (5) 1 X 7 PASSENGERS. (6) THE CONVEYANCE OF OTHER. (7) AUTHORITY:

STAFF SERVICES

THE CONVEYANCE OF STAFF OR EMPLOYEES FROM THEIR PLACE OF RESIDENCES SITUATED IN DU NOON, JOE SLOVO, DELFT, PHILLIPI, EERSTE RIVER, BELLVILLE AND KHAYELITSHA TO THEIR WORKPLACE NANDO'S SUNNINGDALE AND RETURN. TIMETABLE

MORNING: 03H30 - 05H00 AFTERNOON: 23H00 - 01H00

SCHOLARS SERVICES

THE CONVEYANCE OF LEARNERS FROM THEIR PLACE OF RESIDENCES IN SUMMERGREENS, MILNERTON, BOTHASIG TO THEIR RESPECTIVE SCHOOLS NAMELY HOLY CROSS CONVENT, AND TYGERHOF PRIMARY SCHOOL AND RETURN.

TIMETABLE

MORNING: 06H00 - 08H00 AFTERNOON: 12H00 - 16H30

OP.8325735. (2) VAN DAYAR BRIAN B ID NO 6604305196084. (3) DISTRICT: WYNBERG. POSTAL ADDRESS: 73 DAPHNE CRESCENT, WOODLANDS, MITCHELLS PLAIN, 7785. (4) NEW APPLICATION. (5) 1 X 4 PASSENGERS. (6) THE CONVEYANCE OF OTHER. (7) AUTHORITY:

TOURIST SERVICE

PICK UP POINTS WITHIN A RADIUS OF 40 KILOMETRES FROM PLACE OF BUSINESS SITUATED AT 73 DAPHINE CRESCENT, WOODLANDS, MITCHELL, S PLAIN TO POINTS SITUATED WITHIN THE WESTERN CAPE AND RETURN.

OP.8325736. (2) VAN DAYAR BRIAN B ID NO 6604305196084. (3) DISTRICT: WYNBERG. POSTAL ADDRESS: 73 DAPHNE CRESCENT, WOODLANDS, MITCHELLS PLAIN, 7785. (4) NEW APPLICATION. (5) 1 X 8 PASSENGERS. (6) THE CONVEYANCE OF OTHER. (7) AUTHORITY:

TOURIST SERVICE

PICK UP POINTS WITHIN A RADIUS OF 25 KILOMETRES FROM PLACE OF BUSINESS SITUATED AT 73 DAPHINE CRESCENT, WOODLANDS, MITCHELL, S PLAIN TO POINTS SITUATED WITHIN THE REPUBLIC OF SOUTH AFRICA AND RETURN.

OP.8325744. (2) SEPTEMBER ROSINA WILHELMINA RW ID NO 6005060224089. (3) DISTRICT: GANYESA. POSTAL ADDRESS: 17-13TH STREET, BISHOP LAVIS, CAPE TOWN, 7490. (4) NEW APPLICATION. (5) 1 X 16 PASSENGERS. (6) THE CONVEYANCE OF OTHER. (7) AUTHORITY:

CHARTER SERVICES

FROM PICK UP POINTS WITHIN A RADIUS OF 35 KILOMETRES FROM PLACE OF BUSINESS SITUATED AT 17 - 13TH STREET, BISHOP LAVIS TO POINTS WITHIN THE REPUBLIC OF SOUTH AFRICA AND RETURN.

SCHOLARS SERVICES

THE CONVEYANCE OF LEARNERS FROM THEIR PLACE OF RESIDENCE IN BISHOP LAVIS TO THEIR RESPECTIVE SCHOOLS NAMELY BELHAR PRIMARY AND PAROW WEST AND RETURN.

TIMETABLE

MORNING; 06H15 - 08H00 AFTERNOON: 13H00 - 16H00

OP.8325751. (2) BARLOWORLD MOTOR (PTY) LTD ID NO 194602166107. (3) DISTRICT: CAPE TOWN. POSTAL ADDRESS: P.O BOX 340, CAPE TOWN, CAPE TOWN, 8000. (4) NEW APP(LATE REN). (5) 1 X 4 PASSENGERS. (6) THE CONVEYANCE OF OTHER. (7) AUTHORITY:

CHARTER SERVICE

PRE BOOKED BUSINESS PEOPLE AND THEIR PERSONAL EFFECTS BY MEANS OF AN AIR CONDITIONED VEHICLE DRIVEN BY A UNIFORMED CHAUFFEUR - FROM POINTS SITUATED WITHIN THE WESTERN CAPE PROVINCE TO POINTS WITHIN THE REPUBLIC OF SOUTH AFRICA AND RETURN ALONG THE SAME ROUTE.

TOURIST SERVICE

FROM PICK UP POINTS WITHIN THE WESTERN CAPE PROVINCE TO POINTS WITHIN THE REPUBLIC OF SOUTH AFRICA AND RETURN ALONG THE SAME ROUTE.

OP.8325752. (2) BARLOWORLD MOTOR (PTY) LTD ID NO 194602166107. (3) DISTRICT: CAPE TOWN. POSTAL ADDRESS: P.O BOX 340, CAPE TOWN, CAPE TOWN, 8000. (4) NEW APP(LATE REN). (5) 1 X 4 PASSENGERS. (6) THE CONVEYANCE OF OTHER. (7) AUTHORITY:

SEE APPLICATION NUMBER 8325751 FOR DETAILED ROUTE DESCRIPTION

OP.8325753. (2) BARLOWORLD MOTOR (PTY) LTD ID NO 194602166107. (3) DISTRICT: CAPE TOWN. POSTAL ADDRESS: P.O BOX 340, CAPE TOWN, CAPE TOWN, 8000. (4) NEW APP(LATE REN). (5) 1 X 4 PASSENGERS. (6) THE CONVEYANCE OF OTHER. (7) AUTHORITY:

SEE APPLICATION NUMBER 8325751 FOR DETAILED ROUTE DESCRIPTION

OP.8325754. (2) BARLOWORLD MOTOR (PTY) LTD ID NO 194602166107. (3) DISTRICT: CAPE TOWN. POSTAL ADDRESS: P.O BOX 340, CAPE TOWN, CAPE TOWN, 8000. (4) NEW APP(LATE REN). (5) 1 X 4 PASSENGERS. (6) THE CONVEYANCE OF OTHER. (7) AUTHORITY:

SEE APPLICATION NUMBER 8325751 FOR DETAILED ROUTE DESCRIPTION

OP.8325755. (2) BARLOWORLD MOTOR (PTY) LTD ID NO 194602166107. (3) DISTRICT: CAPE TOWN. POSTAL ADDRESS: P.O BOX 340, CAPE TOWN, CAPE TOWN, 8000. (4) NEW APP(LATE REN). (5) 1 X 4 PASSENGERS. (6) THE CONVEYANCE OF OTHER. (7) AUTHORITY:

SEE APPLICATION NUMBER 8325751 FOR DETAILED ROUTE DESCRIPTION

OP.8325756. (2) BARLOWORLD MOTOR (PTY) LTD ID NO 194602166107. (3) DISTRICT: CAPE TOWN. POSTAL ADDRESS: P.O BOX 340, CAPE TOWN, CAPE TOWN, 8000. (4) NEW APP(LATE REN). (5) 1 X 4 PASSENGERS. (6) THE CONVEYANCE OF OTHER. (7) AUTHORITY:

SEE APPLICATION NUMBER 8325751 FOR DETAILED ROUTE DESCRIPTION

OP.8325757. (2) BARLOWORLD MOTOR (PTY) LTD ID NO 194602166107. (3) DISTRICT: CAPE TOWN. POSTAL ADDRESS: P.O BOX 340, CAPE TOWN, CAPE TOWN, 8000. (4) NEW APP(LATE REN). (5) 1 X 4 PASSENGERS. (6) THE CONVEYANCE OF OTHER. (7) AUTHORITY:

SEE APPLICATION NUMBER 8325751 FOR DETAILED ROUTE DESCRIPTION

OP.8325758. (2) BARLOWORLD MOTOR (PTY) LTD ID NO 194602166107. (3) DISTRICT: CAPE TOWN. POSTAL ADDRESS: P.O BOX 340, CAPE TOWN, CAPE TOWN, 8000. (4) NEW APP(LATE REN). (5) 1 X 4 PASSENGERS. (6) THE CONVEYANCE OF OTHER. (7) AUTHORITY:

SEE APPLICATION NUMBER 8325751 FOR DETAILED ROUTE DESCRIPTION

OP.8325760. (2) BARLOWORLD MOTOR (PTY) LTD ID NO 194602166107. (3) DISTRICT: CAPE TOWN. POSTAL ADDRESS: P.O BOX 340, CAPE TOWN, CAPE TOWN, 8000. (4) NEW APP(LATE REN). (5) 1 X 4 PASSENGERS. (6) THE CONVEYANCE OF OTHER. (7) AUTHORITY:

SEE APPLICATION NUMBER 8325751 FOR DETAILED ROUTE DESCRIPTION

OP.8325761. (2) BARLOWORLD MOTOR (PTY) LTD ID NO 194602166107. (3) DISTRICT: CAPE TOWN. POSTAL ADDRESS: P.O BOX 340, CAPE TOWN, CAPE TOWN, 8000. (4) NEW APP(LATE REN). (5) 1 X 4 PASSENGERS. (6) THE CONVEYANCE OF OTHER. (7) AUTHORITY:

SEE APPLICATION NUMBER 8325751 FOR DETAILED ROUTE DESCRIPTION

OP.8325762. (2) BARLOWORLD MOTOR (PTY) LTD ID NO 194602166107. (3) DISTRICT: CAPE TOWN. POSTAL ADDRESS: P.O BOX 340, CAPE TOWN, CAPE TOWN, 8000. (4) NEW APP(LATE REN). (5) 1 X 4 PASSENGERS. (6) THE CONVEYANCE OF OTHER. (7) AUTHORITY:

SEE APPLICATION NUMBER 8325751 FOR DETAILED ROUTE DESCRIPTION

OP.8325763. (2) BARLOWORLD MOTOR (PTY) LTD ID NO 194602166107. (3) DISTRICT: CAPE TOWN. POSTAL ADDRESS: P.O BOX 340, CAPE TOWN, CAPE TOWN, 8000. (4) NEW APPL(LATE REN). (5) 1 X 4 PASSENGERS. (6) THE CONVEYANCE OF OTHER. (7) AUTHORITY:

SEE APPLICATION NUMBER 8325751 FOR DETAILED ROUTE DESCRIPTION

OP.8325764. (2) BARLOWORLD MOTOR (PTY) LTD ID NO 194602166107. (3) DISTRICT: CAPE TOWN. POSTAL ADDRESS: P.O BOX 340, CAPE TOWN, CAPE TOWN, 8000. (4) NEW APP(LATE REN). (5) 1 X 4 PASSENGERS. (6) THE CONVEYANCE OF OTHER. (7) AUTHORITY:

SEE APPLICATION NUMBER 8325751 FOR DETAILED ROUTE DESCRIPTION

OP.8325766. (2) PIETER LUXOLO LAWRENCE LL ID NO 8604195609087. (3) DISTRICT: CAPE TOWN. POSTAL ADDRESS: 18 MZONDI STREET, DUNOON, MILNERTON, 7441 C/O YTA CAPE TOWN LOCAL & LONG DISTANCE P.O. BOX 1076, MILNERTON,

7441. (4) NEW APPLICATION. (5) 1 \times 16 PASSENGERS. (6) THE CONVEYANCE OF OTHER. (7) AUTHORITY:

CHARTER SERVICES

FROM PICK UP POINTS WITHIN A RADIUS OF 30 KILOMETRES FROM PLACE OF BUSINESS SITUATED AT 18 MZONDI STREET, DU NOON, MILNERTON TO POINTS WITHIN THE REPUBLIC OF SOUTH AFRICA AND RETURN.

OP.8325776. (2) NGCANGO SIPHIWO S ID NO 6206125285087. (3) DISTRICT: BELLVILLE. POSTAL ADDRESS: 4085 SAKHWATSHA STREET, LOWER CROSS ROADS, PHILLIPHI, 7785. (4) NEW APPLICATION. (5) 1 X 16 PASSENGERS. (6) THE CONVEYANCE OF TAXI PASSENGERS. (7) AUTHORITY:

1 - BELLVILLE - DURBANVILLE

FROM TAXI RANK AT BELLVILLE, LEFT INTO STATION ROAD, RIGHT INTO DURBAN ROAD WHICH BECOMES WILLIE VAN SCHOOR ROAD, LEFT INTO BILL BEZUIDENHOUT ROAD, RIGHT INTO TYGER VALLEY CENTRE, RIGHT INTO OLD OAK ROAD, LEFT INTO DURBANVILLE ROAD, RIGHT INTO WELLINGTON ROAD, LEFT INTO NEW STREET, RIGHT INTO DURBANVILLE TAXI RANK AND RETURN ALONG THE SAME ROUTE.

4 - BELLVILLE - MOWBRAY

FROM THE TAXI RANK AT BELLVILLE, RIGHT INTO CHARL MALAN STREET, RIGHT INTO BELLRAIL ROAD, RIGHT INTO MODDERDAM ROAD WHICH BECOMES DUINEFONTEIN ROAD, RIGHT INTO KLIPFONTEIN ROAD, ALONG KLIPFONTEIN ROAD WHICH BECOMES DURBAN ROAD TO TAXI RANK AT MOWBRAY RAILWAY STATION AND RETURN ALONG THE SAME ROUTE.

K57 BELLVILLE - LOWER CROSS ROADS

FROM TAXI RANK AT BELLVILLE RIGHT INTO CHARL MALAN STREET RIGHT INTO BELRAIL ROAD RIGHT INTO MODDERDAM ROAD LEFT INTO BORCHARDS QUARRY ROAD RIGHT INTO NY108 LEFT INTO OWEN ROAD LEFT INTO M5 DRIVE PROCEED TO PHILLIPI NGULUBE ROAD LEFT SYMPHONY ROAD PROCEED RIGHT STOCK ROAD LEFT NGWEBEBA ROAD AND RETURN THE SAME ROUTE.

2 BELLVILLE - NYANGA

FROM TAXI RANK AT BELLVILLE, RIGHT INTO CHARL MALAN STREET, RIGHT INTO BELLRAIL ROAD, RIGHT INTO MODDERDAM ROAD, LEFT INTO BORCHARDS QUARRY ROAD, RIGHT INTO NY 108, LEFT INTO OWEN ROAD, LEFT INTO MILLERS ROAD, RIGHT INTO ZWELITSHA DRIVE, RIGHT INTO SITHANDATHU ROAD TO NYANGA TAXI RANK AND RETURN ALONG THE SAME ROUTE.

175 BELLVILLE - EVERSDAL

FROM TAXI RANK IN BELLVILLE, INTO CHARL MALAN STREET, RIGHT INTO VOORTREKKER ROAD, LEFT WITH OLD PAARL ROAD, LEFT INTO BILL BEZUDENHOUT AVENUE, RIGHT INTO SUIKERBOSSIE STREET, LEFT INTO OLD OAK ROAD, RIGHT INTO PANORAMA ROAD, LEFT INTO MOUNTAINVIEW, RIGHT INTO EDELWEIS STREET, RIGHT INTO KENDAL ROAD, RIGHT INTO SONDAL CROSS EVERSDAL ROAD INTO MOPANIE STREET, LEFT INTO BETHANIE STREET, RIGHT INTO VYEBOOM STREET, EVERSDAL AND RETURN AS FOLLOW: RIGHT INTO HEBRON STREET CROSS EVERSDAL ROAD, INTO CHANTELEUR CROSS MOUNTANVIEW INTO PANORAM ROAD CROSS OLD PAARL ROAD, INTO SONNEBLOM STREET, LEFT INTO BILL BEZUIDENHOUT, RIGHT INTO OLD PAARL ROAD, RIGHT INTO VOORTREKKER ROAD, LEFT INTO CHARL MALAN STREET TO TAXI RANK IN BELLVILLE RAILWAY STATION.

602 BELLVILLE - WELGEMOED

FROM TAXI RANK AT BELLVILLE, INTO STATION ROAD, RIGHT INTO DURBAN ROAD, LEFT INTO AJ WEST ROAD, LEFT INTO MARKET STREET, RIGHT INTO LANDROS STREET, LEFT INTO VOORTREKKER ROAD, RIGHT INTO LINCOLN AVENUE, LEFT INTO

HENDRIK VERVOED ROAD, RIGHT INTO JIP DE JAGER DRIVE, RIGHT INTO VAN RIEBEECKHOF ROAD TO WELGEDACHT, WELGEMOED TO DROP-OFF AND PICK-UP ONLY AND RETURN ALONG THE SAME ROUTE.

H56 BELLVILLE - HERMANUS

FROM TAXI RANK AT BELLVILLE CHARL MALAN STREET RIGHT INTO VOORTREKKER STREET RIGHT INTO R300 LEFT INTO N2 ALONG N2 TO SOMERSET WEST, GRABOUW, BOTRIVER LEFT INTO HAWSTON, ZWELIHLENA HERMANUS TAXI RANK AND RETURN ALONG THE SAME ROUTE.

F77 BELLVILLE - MITCHELLS PLAIN

FROM TAXI RANK IN BELLVILLE, INTO CHARL MALAN STREET, RIGHT INTO VOORTREKKER ROAD, RIGHT INTO R300, ALONG R300, LEFT INTO AZ BERMAN ROAD, RIGHT INTO IMPERIAL ROAD, RIGHT INTO FIRST AVENUE TO MITCHELLS PLAIN TAXI RANK MITCHELLS PLAIN AND RETURN ALONG THE SAME ROUTE.

OP.8325777. (2) MQELE MZWANDILE AARON MA ID NO 4506125552085. (3) DISTRICT: BELLVILLE. POSTAL ADDRESS: 15878 MQHWATO STREET, BLOEKOMBOS, KRAAIFONTEIN, 7570. (4) NEW APPLICATION. (5) 1 X 15 PASSENGERS. (6) THE CONVEYANCE OF TAXI PASSENGERS. (7) AUTHORITY: MINIBUS TAXI SERVICE

F15 BLOEKOMBOS - BELLVILLE

FROM TAXI RANK IN OLD PAARL ROAD BLOEKOMBOS, ALONG OLD PAARL ROAD, RIGHT INTO VOORTREKKER ROAD, LEFT INTO MODDERDAM ROAD, RIGHT INTO BELLRAIL STREET TO TAXI TERMINUS BELLVILLE AND RETURN AS FOLLOWS: INTO BELLRAIL STREET, RIGHT INTO VOORTREKKER ROAD, LEFT INTO OLD PAARL ROAD, ALONG OLD PAARL ROAD TO TAXI RANK IN BLOEKOMBOS.

468 BLOEKOMBOS - DURBANVILLE

FROM TAXI RANK IN OLD PAARL ROAD BLOEKOMBOS, ALONG OLD PAARL ROAD, INTO VOORTREKKER ROAD, RIGHT INTO VAN RIEBEECK ROAD, INTO BRIGHTON ROAD, INTO LANGEBERG ROAD, LEFT INTO WELLINGTON ROAD TO TAXI RANK IN NUWE STREET DURBANVILLE AND RETURN ALONG THE SAME ROUTE SUBJECT TO THE CONDITION THAT PASSENGERS ARE ONLY DROPPED-OFF IN DURBANVILLE AND NOT PICKED-UP.

OP.8325784. (2) MLANJENI MZIKAYISE PATRIC MP ID NO 7711225279087. (3) DISTRICT: CALEDON. POSTAL ADDRESS: PO BOX 2, VYEBOOM, VILLIERSDORP, 7171. (4) NEW APPLICATION. (5) 1 X 15 PASSENGERS. (6) THE CONVEYANCE OF TAXI PASSENGERS. (7) AUTHORITY:

D97 VILLIERSDORP - STETYN FARMS VILLIERSDORP

FROM TAXI RANK AT MAIN STREET AT VILLIERSDORP TO FARMS SITUATED ON THE R321 AND R43 TILL FARMS AT STETYN FARMS AT VILLIERSDORP AND RETURN ALONG THE SAME ROUTE.

E38 VILLIERSDORP - HIGH NOON

FROM TAXI RANK IN MAIN ROAD VILLIERSDORP, ONTO R43, ALONG R43 TO TURN-OFF TO HIGH NOON, LEFT AT TURN-OFF TO FARM HIGH NOON AND RETURN ALONG THE SAME ROUTE.

D82 VILLIERSDORP - GONIWE PARK

FROM TAXI RANK AT MAIN STREET VILLIERSDORP INTO MAIN STREET LEFT INTO VAN RINEBBECK STREET LEFT INTO VICTORIA STRET RIGHT INTO BUITEKANT STREET LEFT INTO GRAAFF STREET RIGHT INTO PROTEA STREET RIGHT INTO BEGONIA STREET LEFT INTO SERRURIA STREET INTO SERRURIA STREET TILL TELEPHONE BOOTH OUTSIDE GONIWE PARK AND RETURN ALONG THE SAME ROUTE.

G29 GONIWE PARK VILLIERSDORP - WORCESTER

FROM TAXI RANK AT TELEPHONE BOOTH AT GONIWE PARK VILLIERSDORP RIGHT INTO MAMESILLA STREET LEFT INTO BUITEKANT STREET ALONG VILLIERSDORP ROAD (R43) ALONG MAIN ROAD 298 (OLD RAWSONVILLE ROAD ALONG DURBAN STREET RIGHT INTO LESUER STREET TILL TAXI RANK AT LESUEUR STREET WORCESTER AND RETURN ALONG THE SAME ROUTE.

K95 GONIWE PARK VILLIERSDORP - CALEDON

FROM TAXI RANK VILLIERSDORP ALONG RIGHT SIDE R43, LEFT THEEWATERSKLOOFDAM TO N2 ALONG N2 LEFT SIDE TO CALEDON TAXI RANK DROP OFF AND RETURN ALONG THE SAME ROUTE TO VILLIERSDORP.

K94 GONIWE PARK VILLIERSDORP - GRABOUW

FROM TAXI RANK IN BEGONIA STREET, GONIWE PARK, VILLIERSDORP ALONG BUITEKANT STREET, RIGHT INTO R321, ALONG R321 TO GRABOUW IN TAXI RANK DROP OFF RETURN ALONG THE SAME ROUTE TO VILLIERSDORP TAXI RANK. E18 GONIWE PARK VILLIERSDORP - SOMERSET WEST

FROM TAXI RANK IN BEGONIA STREET GONIWE PARK VILLIERSDORP, ALONG BUITEKANT STREET, RIGHT INTO R321, ALONG R321 TO GRABOUW, RIGHT INTO MAIN ROAD GRABOUW, ALONG MAIN ROAD WHICH BECOMES OU KAAPSE ROAD, RIGHT INTO N2, ALONG N2, RIGHT INTO VICTORIA ROAD SOMERSET WEST, INTO ANDRIES PRETORIUS STREET, INTO CHURCH STREET TO TAXI RANK AT OK BAZAARS SOMERSET WEST AND RETURN ALONG THE SAME ROUTE.

D74 GONIWE PARK VILLIERSDORP - MATATIELE

FROM TAXI RANK IN GONIWE PARK VILLIERSDORP, INTO TAXI RANK AT VILLIERSDORP, LEFT INTO R43, ALONG R43 INTO DURBAN STREET WORCESTER, INTO N1, ALONG N1 TO BEAUFORT WEST, RIGHT INTO R61, ALONG R61 TO QUEENSTOWN, LEFT INTO R396 TO INDWE, RIGHT INTO R56 TO MACLEAR, RIGHT INTO R396 TO TSOLO, INTO N2, ALONG N2 TO KOKSTAD, LEFT INTO R56 TO TAXI RANK AT MATATIELE AND RETURN ALONG THE SAME ROUTE.

V41 VILLIERSDORP - MOUNT FLETCHER

FROM TAXI RANK IN VILLIERSDORP ALONG THE R43 ONTO THE N1ALONG THE N1 TO BEAUFORT WEST RIGHT ONTO R61 THROUGH GRAAFF REINET ALONG THE N9 TO MIDDELBURG TO R56 THROUGH STEYNSBURG, MOLTENO, DORDRECHT, INDWE, ELLIOT, UGIE, MACLEAR TO MOUNT FLETCHER AND RETURN ALONG THE SAME ROUTE. V39 VILLIERSDORP - MQANDULI

FROM TAXI RANK IN VILLIERSDORP LEFT ONTO R321 TO N2 TO CALEDON, SWELLENDAM, GEORGE, KNYSNA, PORT ELIZABETH, GRAHAMSTOWN, KING WILLIAMSTOWN TO R63, KOMGA, TURN LEFT TO N2 TO BUTTERWORTH, INDUTWA TURN RIGHT TO VIEDGESVILLE ONTO UNKNOWN ROAD TO MQANDULI TAXI RANK AND RETURN ALONG SAME ROUTE.

V40 VILLIERSDORP - UMTATA

FROM TAXI RANK IN VILLIERSDORP ALONG THE R321 TO WORCESTER AND RIGHT ONTO THE N1 TO BEAUFORT WEST, RIGHT ONTO R61 TO ABERDEEN, LEFT ONTO N10 TO GRAAFF-REINET PROCEED TO CRADOCK, COFIMVABA, NGCOBO, UMTATA AND RETURN ALONG THE SAME ROUTE.

V42 VILLIERSDORP - ELLIOTSDALE

FROM TAXI RANK IN VILLIERSDORP RIGHT ONTO R43 TO N1, R61, LAINGSBURG, BEAUFORT WEST, GRAAFF REINET, PEARSON, SOMERSET EAST, ADELAINE, FORT BEAUFORT, ALICE, QONCE, QUMRHA, BUTTERWORTH, IDUTYWA, UMTATA, MQANDULI, ELLIOTDALE AND RETURN ALONG THE SAME ROUTE.

965 VILLIERSDORP - GRABOUW VIA VYEBOOM

FROM TAXI RANK IN VILLIERSDORP ALONG THE VYEBOOM ROAD TO VYEBOOM BACK ALONG THE VYEBOOM ROAD TO GRABOUW AND RETURN ALONG THE SAME ROUTE.

N59 VILLIERSDORP - HERMANUS AND KLEINMOND

FROM TAXI RANK RIGHT SIDE INTO R43, TURN LEFT SIDE TO CALEDON ROAD RIGHT TO HERMANUS IN ZWELITSHA DROP OFF.

N60 VILLIERSDORP - FRANSHOEK

FROM TAXI RANK RIGHT R43 TURN RIGHT TO FRANSHOEK DROP OFF AND RETURN TO SAME ROAD VILLIERSDORP.

J47 VILLIERSDORP - GRABOUW

FROM TAXI RANK IN MAIN STREET, VILLIERSDORP ONTO R43 PROCEED TO TAXI RANK AT GRABOUW AND RETURN EMPTY.

V43 VILLIERSDORP - MATATIELE

FROM TAXI RANK IN VILLIERSDORP ONTO R43 TO N1, R61, LAINGSBURG, BEAUFORT WEST, GRAAFF-REINET ALONG THE N9 TO MIDDELBURG, ALONG R56 THROUGH STEYNSBURG, MOLTENO, DORDRECHT, INDWE, ELLIOT, UGIE, MACLEAR, MOUNT FLETCHER TO MATATIELE AND RETURN ALONG THE SAME ROUTE.

OP.8325788. (2) RENENE NTUTUZELO N ID NO 7903015890088. (3) DISTRICT: WYNBERG. POSTAL ADDRESS: NY 61 NO.9, GUGULETHU, CAPE TOWN, 7750. (4) NEW APPLICATION. (5) 1 X 15 PASSENGERS. (6) THE CONVEYANCE OF OTHER. (7) AUTHORITY:

CHARTER SERVICES

FROM PICK UP POINTS WITHIN A RADIUS OF 50 KILOMETRES FROM PLACE OF BUSINESS SITUATED AT NY61 NO.79 GUGULETU TO POINTS WITHIN THE REPUBLIC OF SOUTH AFRICA AND RETURN.

OP.8325794. (2) WESCAPE CHARTERS AND TOURS CC ID NO 200207208123. (3) DISTRICT: WYNBERG. POSTAL ADDRESS: 71 ARIES ROAD, SURREY ESTATE, ATHLONE, 7764. (4) ADDITIONAL AUTHORITY, PERMIT NO. 1850443/0 FROM WESCAPE CHARTERS AND TOURS CC (69 X PASSENGERS, DISTRICT: WYNBERG). (5) 1 X 69 PASSENGERS. (6) THE CONVEYANCE OF OTHER. (7) AUTHORITY:

Permit No. 1850443/0

CHARTER

ADDITIONAL AUTHORITY

SCHOLARS SERVICES

THE CONVEYANCE OF LEARNERS FROM THEIR RESIDENCES SITUATED IN DELFT, HANOVER PARK, MANENBERG AND PHILIPPI TO THEIR RESPECTIVE SCHOOL NAMELY CHRISTEL HOUSE SOUTH AFRICA IN OTTERY AND RETURN.

TIMETABLE

MORNING: 06H00 - 08H30 AFTERNOON: 16H30 - 18H00

OP.8325796. (2) WESCAPE CHARTERS AND TOURS CC ID NO 200207208123. (3) DISTRICT: WYNBERG. POSTAL ADDRESS: 71 ARIES ROAD, SURREY ESTATE, ATHLONE, 7764. (4) ADDITIONAL AUTHORITY, PERMIT NO. 1813327/0 FROM WESCAPE CHARTERS AND TOURS CC (60 X PASSENGERS, DISTRICT: WYNBERG). (5) 1 X 60 PASSENGERS. (6) THE CONVEYANCE OF OTHER. (7) AUTHORITY:

Permit No. 1813327/0

SCHOLAR SERVICE

CHARTER SERVICE

ADDITIONAL AUTHORITY

SCHOLARS SERVICES

THE CONVEYANCE OF LEARNERS FROM THEIR PLACE OF RESIDENCES SITUATED IN DELFT, HANOVER PARK, MANENBERG AND PHILIPPI TO THEIR RESPECTIVE SCHOOL NAMELY CHRISTEL HOUSE SOUTH AFRICA IN OTTERY AND RETURN.
TIMETABLE

MORNING: 06H00 - 08H30 AFTERNOON: 16H30 - 18H00

OP.8325798. (2) WESCAPE CHARTERS AND TOURS CC ID NO 200207208123. (3) DISTRICT: WYNBERG. POSTAL ADDRESS: 71 ARIES ROAD, SURREY ESTATE, ATHLONE, 7764. (4) ADDITIONAL AUTHORITY, PERMIT NO. 1811728/0 FROM WESCAPE CHARTERS AND TOURS CC (60 X PASSENGERS, DISTRICT: WYNBERG). (5) 1 X 60 PASSENGERS. (6) THE CONVEYANCE OF OTHER. (7) AUTHORITY:

Permit No. 1811728/0

SCHOLAR SERVICE

CHARTER SERVICE

ADDITIONAL AUTHORITY

SCHOLARS SERVICES

THE CONVEYANCE OF LEARNERS FROM THEIR PLACE OF RESIDENCES SITUATED IN DELFT, HANOVER PARK, MANENBERG AND PHILIPPI TO THEIR RESPECTIVE SCHOOL NAMELY CHRISTEL HOUSE SOUTH AFRICA IN OTTERY AND RETURN.

TIMETABLE

MORNING: 06H00 - 08H30 AFTERNOON: 16H30 - 18H00

OP.8325800. (2) WESCAPE CHARTERS AND TOURS CC ID NO 200207208123. (3) DISTRICT: WYNBERG. POSTAL ADDRESS: 71 ARIES ROAD, SURREY ESTATE, ATHLONE, 7764. (4) NEW APPLICATION. (5) 1 X 60 PASSENGERS. (6) THE CONVEYANCE OF OTHER. (7) AUTHORITY:

SCHOLARS SERVICES

THE CONVEYANCE OF LEARNERS FROM THEIR PLACE OF RESIDENCES SITUATED IN DELFT, HANOVER PARK, MANENBERG AND PHILIPPI TO THEIR RESPECTIVE SCHOOL NAMELY CHRISTEL HOUSE SOUTH AFRICA IN OTTERY AND RETURN.

TIMETABLE

MORNING: 06H00 - 08H30 AFTERNOON: 16H30 - 18H00

OP.8325812. (2) MAMBUMBU QONDIKAYA Q ID NO 6910106617081. (3) DISTRICT: BELLVILLE. POSTAL ADDRESS: 14651 FARRINGTON STR, BLOEKOMBOS, KRAAIFONTEIN, 7570. (4) NEW APPLICATION. (5) 1 X 14 PASSENGERS. (6) THE CONVEYANCE OF TAXI PASSENGERS. (7) AUTHORITY: MINIBUS TAXI SERVICE

1 BELLVILLE - DURBANVILLE

FROM TAXI RANK AT BELLVILLE, LEFT INTO STATION ROAD, RIGHT INTO DURBAN ROAD WHICH BECOMES WILLIE VAN SCHOOR ROAD, LEFT INTO BILL BEZUIDENHOUT ROAD, RIGHT INTO TYGER VALLEY CENTRE, RIGHT INTO OLD OAK ROAD, LEFT INTO DURBANVILLE ROAD, RIGHT INTO WELLINGTON ROAD, LEFT INTO NEW STREET, RIGHT INTO DURBANVILLE TAXI RANK AND RETURN ALONG THE SAME ROUTE.

40 BELLVILLE - WALLACEDENE

FROM TAXI RANK AT BELLVILLE RAILWAY STATION, RIGHT INTO CHARL MALAN STREET, RIGHT INTO VOORTREKKER ROAD, LEFT INTO OLD PAARL ROAD PAST BRACKENFELL, NORTHPINE, SCOTTSDENE TO WALLACEDENE TURN-OFF TO TAXI RANK WALLACEDENE AND RETURN ALONG THE SAME ROUTE.

175 BELLVILLE - EVERSDAL

FROM TAXI RANK IN BELLVILLE, INTO CHARL MALAN STREET, RIGHT INTO VOORTREKKER ROAD, LEFT WITH OLD PAARL ROAD, LEFT INTO BILL BEZUDENHOUT AVENUE, RIGHT INTO SUIKERBOSSIE STREET, LEFT INTO OLD OAK ROAD, RIGHT INTO PANORAMA ROAD, LEFT INTO MOUNTAINVIEW, RIGHT INTO EDELWEIS STREET, RIGHT INTO KENDAL ROAD, RIGHT INTO SONDAL CROSS EVERSDAL ROAD INTO MOPANIE STREET, LEFT INTO BETHANIE STREET, RIGHT INTO VYEBOOM STREET, EVERSDAL AND RETURN AS FOLLOW: RIGHT INTO HEBRON STREET CROSS EVERSDAL ROAD, INTO CHANTELEUR CROSS MOUNTANVIEW INTO PANORAM ROAD CROSS OLD PAARL ROAD, INTO SONNEBLOM STREET, LEFT INTO BILL BEZUIDENHOUT, RIGHT INTO OLD PAARL ROAD, RIGHT INTO VOORTREKKER ROAD, LEFT INTO CHARL MALAN STREET TO TAXI RANK IN BELLVILLE RAILWAY STATION.

405 BELLVILLE - BLOEKOMBOS

FROM BELLVILLE TAXI RANK BELLVILLE, INTO CHARL MALAN STREET, RIGHT INTO VOORTREKKER ROAD, LEFT INTO OLD PAARL ROAD, RIGHT INTO BOTFONTEIN ROAD, LEFT INTO BOESAK STREET, RIGHT INTO FIRST GATE AT WALLACEDENE, INTO SECOND GATE AT BLOEKOMBOS AND RETURN ALONG THE SAME ROUTE.

OP.8325818. (2) NOBAKADA MAWETU ERIC M E ME ID NO 6906235447085. (3) DISTRICT: WYNBERG. POSTAL ADDRESS: 3895 BONGOLWETHU, OLD CROSSROADS, NYANGA, 7755 C/O CATA WYNBERG/CLAREMONT BRANCH NYANGA TERMINUS, 06 SITHANDATHU AVENUE, NYANGA EAST, 7755. (4) NEW APPLICATION. (5) 1 X 22 PASSENGERS. (6) THE CONVEYANCE OF TAXI PASSENGERS. (7) AUTHORITY: T30 NYANGA - COFFI BAY

FROM THE TAXI RANK IN NYANGA, INTO SITHANDU AVENUE, LEFT INTO NTLANGANO CRESCENT, INTO BORCHERDS QUARRY ROAD, RIGHT INTO SETTLERS WAY, LEFT ONTO N2, LEFT ONTO R300, RIGHT ONTO N1 ALONG N1 TO BEAUFORT WEST, RIGHT INTO R61 LEFT ONTO N9 TO GRAAFF - REINET, RIGHT ONTO N10 TO CRADOCK, FROM N10 RIGHT INTO R61 TO TARKASTAD RIGHT ONTO N6 TO QUEENSTOWN INTO CATHCART ROAD, RIGHT INTO COFIMVABA, INTO ENGCOBO INTO UMTATA LEFT INTO N2 LEFT INTO VIEDGERSVILLE ROAD TO MQUANDULI TO COFFI BAY AND RETURN ALONG THE SAME ROUTE.

T31 NYANGA - BHIZANA

FROM THE TAXI RANK IN NYANGA, INTO SITHANDATHU AVENUE, LEFT INTO NTLANGANO CRESCENT, INTO BORCHERDS QUARRY ROAD, RIGHT INTO SETTLERS WAY, LEFT ONTO N2, LEFT ONTO R300, RIGHT ONTO N1 ALONG N1 TO BEAUFORT WEST, RIGHT ONTO R61, LEFT ONTO N9 GRAAFF - REINET, RIGHT ONTO N10 TO CRADOCK, FROM N10 RIGHT ONTO R61 TO UMTATA, LEFT ONTO N2 TO MOUNT AYLIFF RIGHT ONTO R61 TO BHIZANA AND RETURN ALONG THE SAME ROUTE.

T32 NYANGA - ELLIOTDALE (XHORHA)

FROM THE TAXI RANK IN NYANGA, INTO SITHANDATHU AVENUE, LEFT INTO NTLANGANO CRESCENT, INTO BORCHERDS QUARRY ROAD, RIGHT INTO SETTLERS WAY, LEFT ONTO N2, LEFT ONTO R300, RIGHT ONTO N1 ALONG N1 TO BEAUFORT WEST, RIGHT ONTO R61, LEFT ONTO N9 TO GRAAFF - REINET, RIGHT ONTO N10 TO CRADOCK, FROM N10 RIGHT ONTO R61 TO TARKASTAD RIGHT ONTO N6 TO QUEENSTOWN INTO CATHCART ROAD, RIGHT INTO R61 TO COFIMVABA RIGHT TO TSOMO INTO NGQAMAKHWE TO NDABAKAZI LEFT ONTO N2 TO B UTTERWORTH INTO IDUTYWA ALONG N2 RIGHT INTO VIEDGESVILLE INTO MQUANDULI TO ELLIOTDALE AND RETURN ALONG THE SAME ROUTE

T33 NYANGA - PORT ELIZABETH

FROM THE TAXI RANK IN NYANGA, INTO SITHANDATHU AVENUE, LEFT INTO NTLANGANO CRESCENT, INTO BORCHERDS QUARRY ROAD, RIGHT INTO SETTLERS WAY (N2) VIA GRABOUW VIA CALEDON ALONG N2 INTO RIVIERSENDEREND INTO SWELLENDAM INTO RIVERSDALE VIA MOSSEL BAY BACK TO N2 VIA GEORGE BACK TO N2 INTO UITENHAGE TO PORT ELIZABETH AND RETURN ALONG THE SAME ROUTE T34 NYANGA - EAST LONDON

FROM THE TAXI RANK IN NYANGA, INTO SITHANDATHU AVENUE, LEFT INTO NLANGANO CRESCENT, INTO BORCHERDS QUARRY ROAD, RIGHT INTO SETTLERS WAY (N2) ALONG N2 TO PORT ELIZABETH INTO GRAHAMSTOWN, SETTLERS WAY, BACK TO N2 ALONG N2 INTO PEDDIE IN KING WILLIAMS TOWN INTO MDANTSANE INTO EAST LONDON AND RETURN ALONG THE SAME ROUTE.

196 NYANGA - GAUTENG

FROM NYANGA TAXI RANK, TURN RIGHT INTO EMM'S DRIVE, TURN RIGHT INTO TERMINUS ROAD, TURN LEFT INTO NTLANGANISO ROAD PROCEED STRAIGHT INTO M22, TURN RIGHT INTO R300, TURN RIGHT INTO N1 PAARL, INTO HUGUENOT TUNNEL INTO WORCESTER, INTO TOUWS RIVER, INTO N1 LAINGSBURG, INTO N1 BEAUFORT WEST, INTO N1 THREE SISTERS, TURN LEFT INTO N12 VICTORIA WEST, INTO N12 BRITS TOWN, INTO N12 HOPE TOWN, INTO N12 KIMBERLEY, INTO N12 WARRENTON, INTO CARLTONVILLE, TURN RIGHT INTO M1 PROCEED STRAIGHT INTO SMITH STREET, TURN RIGHT INTO WANDERES STREET TO TAXI RANK IN GAUTENG AND RETURN.

197 NYANGA - GAUTENG

FROM NYANGA TAXI RANK, TURN RIGHT INTO EMM'S DRIVE, TURN RIGHT INTO TERMINUS ROAD, TURN LEFT INTO NTLANGANISO ROAD, PROCEED STRAIGHT INTO M22, TURN RIGHT INTO R300, TURN RIGHT INTO N1 PAARL, INTO HUGUENOT TUNNEL, INTO WORCESTER INTO TOUWS RIVER INTO N1 LAINGSBURG, INTO N1 BEAUFORT WEST, INTO N1 THEE SISTERS, INTO N1 RICHMOND, INTO HANOVER INTO COLESBURG, TURN LEFT INTO N1 INTO BLOEMFONTEIN, TURN RIGHT INTO CHURCH STREET, PROCEED STRAIGHT INTO TAXI RANK IN BLOEMFONTEIN DROP-OFF BACK INTO CHURCH STREET, TURN RIGHT INTO N1 INTO N5 INTO WINBURG, TURN LEFT INTO N1 INTO VENTERSBURG, INTO KROONSTAD N1, INTO THE TOLLGATE INTO SMITH STREET AND RETURN RIGHT INTO WANDERES STREET TO TAXI RANK IN GAUTENG AND RETURN.

5 GUGULETU - CLAREMONT

FROM TAXI RANK AT NY 1 AND KLIPFONTEIN ROAD GUGULETU, RIGHT INTO NY 1, LEFT INTO NY 75, RIGHT INTO NY 72, RIGHT INTO LANSDOWNE ROAD, RIGHT INTO JAN SMUTS DRIVE, LEFT INTO TURFHALL ROAD, RIGHT INTO PRINCE ARTHUR ROAD, LEFT INTO LANSDOWNE ROAD, ALONG LANSDOWNE ROAD WHICH BECOMES STANHOPE ROAD, RIGHT INTO STATION ROAD TO TAXI RANK AT RAILWAY STATION CLAREMONT AND RETURN ALONG THE SAME ROUTE.

12 NYANGA - WYNBERG

FROM TAXI RANK AT NYANGA, ALONG EMMS DRIVE, RIGHT INTO LANSDOWNE ROAD TO

WETTON CIRCLE, ALONG WETTON ROAD, LEFT INTO MORON ROAD TO TAXI RANK AT WYNBERG AND RETURN AS FOLLOWS: RIGHT INTO CHURCH STREET, RIGHT INTO EGHAM STREET, RIGHT INTO WETTON ROAD, ALONG WETTON ROAD TO WETTON CIRCLE, INTO LANSDOWNE ROAD, INTO EMMS DRIVE TO NYANGA TAXI RANK NYANGA.

13 NYANGA - CLAREMONT

FROM TAXI RANK AT NYANGA, ALONG EMMS DRIVE, RIGHT INTO LANSDOWNE ROAD, RIGHT INTO JAN SMUTS DRIVE, LEFT INTO TURFHALL ROAD, RIGHT INTO PRINCE ARTHUR ROAD, LEFT INTO LANSDOWNE ROAD WHICH BECOMES STANHOPE ROAD, RIGHT INTO STATION ROAD TO TAXI RANK AT CLAREMONT RAILWAY STATION AND RETURN ALONG THE SAME ROUTE.

160 CROSS ROADS - WYNBERG

FROM TAXI TERMINUS AT CROSS ROADS INTO STOCK ROAD, INTO LANSDOWNE ROAD TO WETTON CIRCLE, INTO WETTON ROAD, LEFT INTO MOROM ROAD TO TAXI FACILITY AT WYNBERG AND RETURN AS FOLLOWS: INTO CHURCH ROAD, INTO EGHAM ROAD, RIGHT INTO WETTON ROAD, REST OF ROUTE IS THEN THE SAME AS THE FORWARD JOURNEY. 397 GUGULETU - WYNBERG

FROM TAXI RANK IN GUGULETU ONTO NY 1, ALONG NY 1 TO LANSDOWNE ROAD, AROUND WETTON CIRCLE, INTO WETTON ROAD, ALONG WETTON ROAD, OVER ROSMEAD AVENUE, LEFT INTO MORON ROAD TO TAXI RANK IN WYNBERG AND RETURN AS FOLLOWS: INTO CHURCH STREET, RIGHT INTO EGHAM ROAD, RIGHT INTO WETTON ROAD, AROUND WETTON CIRCLE, INTO LANSDOWNE ROAD, ONTO NY 1.

FROM TAXI RANK IN CROSS ROADS, INTO LANSDOWNE ROAD, RIGHT INTO JAN SMUTS DRIVE, LEFT INTO TURFHALL ROAD, RIGHT INTO PRINCE ARTHUR STREET, LEFT INTO LANSDOWNE ROAD, ALONG LANSDOWNE ROAD, LEFT INTO STANHOPE ROAD, RIGHT INTO STATION ROAD TO TAXI RANK IN STATION ROAD CLAREMONT AND RETURN ALONG THE SAME ROUTE.

A53 NYANGA - UMTATA

FROM THE TAXI RANK IN NYANGA, INTO SITHANDDATU DRIVE, LEFT INTO ZWELITSHA DRIVE, LEFT INTO MILLER ROAD, RIGHT INTO OWEN ROAD, RIGHT INTO KLIPFONTEIN ROAD, LEFT INTO QUARRY ROAD, RIGHT INTO SETTLERS WAY (N2), LEFT ONTO R300, RIGHT ONTO N1, ALONG N1 TO BEAUFORT WEST, RIGHT ONTO R61, ALONG R61 TO ABERDEEN, LEFT ONTO R57 TO GRAAF-REINET, RIGHT ONTO R61 TO TAXI RANK IN UMTATA AND RETURN ALONG THE SAME ROUTE.

A54 NYANGA - TELLE BRIDGE

FROM THE TAXI RANK IN NYANGA, INTO SITHANDDATU DRIVE, LEFT INTO ZWELITSHA DRIVE, LEFT INTO MILLER ROAD, RIGHT INTO OWEN ROAD, RIGHT INTO KLIPFONTEIN ROAD, LEFT INTO QUARRY ROAD, RIGHT INTO SETTLERS WAY (N2), LEFT ONTO R300, RIGHT ONTO N1, ALONG N1 TO COLESBERG, RIGHT ONTO R58 TO LADY GREY, RIGHT ONTO R393 TO STERKSPRUIT ONTO PALMIET AT TELLE BRIDGE AND RETURN ALONG THE SAME ROUTE.

A55 NYANGA - KING WILLIAMSTOWN

FROM THE TAXI RANK IN NYANGA, INTO SITHANDDATU DRIVE, LEFT INTO ZWELITSHA DRIVE, LEFT INTO MILLER ROAD, RIGHT INTO OWEN ROAD, RIGHT INTO KLIPFONTEIN ROAD, LEFT INTO QUARRY ROAD, RIGHT INTO SETTLERS WAY (N2), LEFT ONTO R300, RIGHT ONTO N1, ALONG N1 TO BEAUFORT WEST, RIGHT ONTO R61, ALONG R61 TO ABERDEEN, LEFT ONTO R57 TO GRAAF-REINET, RIGHT ONTO R63 TO KEISKAMMAHOEK, PROCEED ALONG R352 TO TANDALA, LEFT ONTO N2 TO KING WILLIAMS TOWN, RIGHT INTO WELLINGTON STREET TO TAXI RANK IN KING WILLIAMS TOWN AND RETURN ALONG THE SAME ROUTE.

A56 NYANGA - EAST LONDON

FROM THE TAXI RANK IN NYANGA, INTO SITHANDDATU DRIVE, LEFT INTO ZWELITSHA DRIVE, LEFT INTO MILLER ROAD, RIGHT INTO OWEN ROAD, RIGHT INTO KLIPFONTEIN ROAD, LEFT INTO QUARRY ROAD, RIGHT INTO SETTLERS WAY (N2), ALONG N2 TO EAST LONDON AND RETURN ALONG THE SAME ROUTE.

C12 PHILIPPI - CLAREMONT

FROM PHILLIPI STATION, INTO NGULUBE ROAD, LEFT INTO LANSDOWNE ROAD, RIGHT INTO JAN SMUTS DRIVE, LEFT INTO TURFHALL ROAD, RIGHT INTO PRINCE ARTHUR ROAD, LEFT INTO LANSDOWNE ROAD, INTO STANHOPE ROAD, RIGHT INTO STATION ROAD TO TAXI RANK AT CLAREMONT RAILWAY STATION CLAREMONT AND RETURN ALONG THE SAME ROUTE.

C60 NYANGA - MATATIELE

FROM THE TAXI RANK IN NYANGA, INTO SITHANDDATU DRIVE, LEFT INTO ZWELITSHA DRIVE, LEFT INTO MILLER ROAD, RIGHT INTO OWEN ROAD, RIGHT INTO KLIPFONTEIN ROAD, LEFT INTO QUARRY ROAD, RIGHT INTO SETTLERS WAY (N2), LEFT ONTO R300, RIGHT ONTO N1, ALONG N1 TO HANOVER, LEFT ONTO N10 TO MIDDELBURG, LEFT ONTO R58 TO MATATIELE AND RETURN ALONG THE SAME ROUTE. F52 CROSS ROADS - WYNBERG VIA CLAREMONT

FROM TAXI RANK IN CROSS ROADS, INTO LANSDOWNE ROAD, RIGHT INTO JAN SMUTS DRIVE, LEFT INTO TURFHALL ROAD, RIGHT INTO PRINCE ARTHUR STREET, LEFT INTO LANSDOWNE ROAD, ALONG LANSDOWNE ROAD, LEFT INTO STANHOPE ROAD, RIGHT INTO STATION ROAD TO TAXI RANK IN STATION ROAD CLAREMONT, FROM TAXI RANK IN CLAREMONT, INTO NEWRY ROAD, LEFT INTO MAIN ROAD, ALONG MAIN ROAD, LEFT INTO WETTON ROAD WYNBERG, ALONG WETTON ROAD, INTO OLD WETTON ROAD, RIGHT INTO THOMAS ROAD TO TAXI RANK IN WYNBERG SUBJECT TO THE CONDITION THAT NO PASSENGERS ARE PICKED-UP IN MAIN ROAD BETWEEN CLAREMONT AND WYNBERG AND FURTHER THAT PASSENGERS ARE ONLY DROPPED-OFF IN WYNBERG AND NOT PICKED-UP.

F53 GUGULETU - CLAREMONT VIA WYNBERG

FROM TAXI RANK IN GUGULETU. INTO NY 1, ALONG NY 1 TO LANSDOWNE ROAD, AROUND WETTON CIRCLE, INTO WETTON ROAD, ALONG WETTON ROAD, OVER ROSMEAD AVENUE, LEFT INTO MORON ROAD TO TAXI RANK IN WYNBERG, FROM TAXI RANK IN MOROM ROAD WYNBERG, RIGHT INTO CHURCH STREET, RIGHT INTO EGHAM ROAD, LEFT INTO WETTON ROAD, RIGHT INTO MAIN ROAD, ALONG MAIN ROAD, RIGHT INTO RALPH STREET CLAREMONT, LEFT INTO FIR STREET TO TAXI RANK IN CLAREMONT SUBJECT TO THE CONDITION THAT NO PASSENGERS ARE PICKED-UP IN MAIN ROAD BETWEEN WYNBERG AND CLAREMONT AND FURTHER THAT PASSENGERS ARE ONLY DROPPED-OFF IN WYNBERG AND NOT PICKED-UP.

F54 CROSS ROADS - CLAREMONT VIA WYNBERG

FROM TAXI TERMINUS AT CROSS ROADS INTO STOCK ROAD, INTO LANSDOWNE ROAD TO WETTON CIRCLE, INTO WETTON ROAD, LEFT INTO MOROM ROAD TO TAXI FACILITY AT WYNBERG FROM TAXI RANK IN MOROM ROAD WYNBERG, RIGHT INTO CHURCH STREET, RIGHT INTO EGHAM ROAD, LEFT INTO WETTON ROAD, RIGHT INTO MAIN ROAD, ALONG MAIN ROAD, RIGHT INTO RALPH STREET CLAREMONT, LEFT INTO FIR STREET TO TAXI RANK IN CLAREMONT SUBJECT TO THE CONDITION THAT NO PASSENGERS ARE PICKED-UP IN MAIN ROAD BETWEEN WYNBERG AND CLAREMONT AND FURTHER THAT PASSENGERS ARE ONLY DROPPED-OFF IN CLAREMONT AND NOT PICKED-UP.

FROM TAXI RANK AT NYANGA, ALONG EMMS DRIVE, RIGHT INTO LANSDOWNE ROAD TO WETTON CIRCLE, ALONG WETTON ROAD, LEFT INTO MOROM ROAD TO TAXI RANK AT WYNBERG, FROM TAXI RANK IN MOROM ROAD WYNBERG, RIGHT INTO CHURCH STREET,

RIGHT INTO EGHAM ROAD, LEFT INTO WETTON ROAD, RIGHT INTO MAIN ROAD, ALONG MAIN ROAD, RIGHT INTO RALPH STREET, CLAREMONT, LEFT INTO FIR STREET TO TAXI RANK IN CLAREMONT SUBJECT TO THE CONDITION THAT NO PASSENGERS ARE PICKED UP IN MAIN ROAD BETWEEN WYNBERG AND CLAREMONT AND FURTHER THAT PASSENGERS ARE ONLY DROPPED OFF IN CLAREMONT AND NOT PICKED UP. H10 NYANGA - LADY FRERE

FROM TAXI RANK AT NYANGA, RIGHT INTO EMMS DRIVE, RIGHT INTO SITHANDATHU STREET, LEFT INTO NTLANGANO STREET, INTO BORCHARDS QUARRY ROAD, LEFT ONTO N2 ONTO R300 ONTO N1, ALONG N1 TO BEAUFORT WEST, IN DONKIN STREET, RIGHT INTO VOORTREKKER STREET, INTO R61, ALONG R61 TO ABERDEEN, LEFT ONTO R57 TO GRAAFF- REINET, INTO KOLLEGE STREET TO CHURCH STREET GRAAFF- REINET, RIGHT TO CALEDON STREET, ALONG R57 THEN ALONG THE R61 TO CRADOCK, INTO MORTIMER STREET, CRADOCK, ALONG R32 TO COOKHOUSE BACK ALONG R32 TO CRADOCK, THEN ALONG R61 TO QUEENSTOWN, RIGHT INTO ROBERTSON ROAD, RIGHT INTO CALDERWOOD STREET TO TAXI RANK IN CALDERWOOD STREET, QUEENSTOWN RIGHT INTO CATHCART ROAD, ALONG R61 TO TAXI RANK IN LADY FRERE AND RETURN ALONG THE SAME ROUTE.

160 NYANGA - GUGULETU

FROM NYANGA INTO EMMS DRIVE, LEFT INTO TERMINUS ROAD, RIGHT INTO NY78, LEFT INTO NY5, RIGHT INTO NY6, LEFT INTO NY108, LEFT INTO NY1, LEFT INTO NY3 WHICH BECOMES TERMINUS ROAD, RIGHT INTO TERMINUS ROAD TO NYANGA TAXI RANK.

161 NYANGA - PHILIPPI - LOWER CROSS ROADS

FROM NYANGA TAXI RANK, LEFT INTO EMMS DRIVE, WHICH BECOMES NOWEBEBE ROAD, RIGHT INTO INGULUBE ROAD, RIGHT INTO SHELVIT ROAD, LEFT INTO GUNFLOWER ROAD TO THE TEMPORAL TAXI RANK NEXT TO THE POLICE STATION AND RETURN. 162 GUGULETU - NYANGA

FROM EYONA TAXI RANK, INTO NY1 LEFT INTO NY3, RIGHT INTO EMMS DRIVE TO THE NYANGA TAXI RANK AND RETURN.

163 GUGULETU - PHILIPPI - LOWER CROSS ROADS

FROM GUGULETU EYONA TAXI RANK, LEFT INTO NY1, LEFT INTO LANSDOWNE ROAD, RIGHT INTO MOWOOD ROAD, RIGHT INTO RUTH FIRST ROAD, RIGHT INTO NQWEBEBA, RIGHT INTO INGULUBE ROAD RIGHT INTO SHELVIT ROAD, LEFT INTO GUNFLOWER ROAD, TO THE TEMPORAL RANK NEXT TO THE POLICE STATION AND RETURN.

J7 JOE-BURG (CROSS ROAD) - CLAREMONT

FROM JOE-BURG TAXI RANK LANSDOWNE ROAD, PROCEED DOWN LANSDOWNE ROAD, TURN RIGHT INTO JAN SMUTS DRIVE, THEN LEFT INTO TURFHALL ROAD, THEN RIGHT INTO PRINCE ARTHUR ROAD, THEN LEFT INTO LANSDOWNE ROAD, THEN RIGHT INTO FIR ROAD TO THE CLAREMONT TAXI RANK AND RETURN.

J15 SAMORA MACHEL - CLAREMONT

FROM SAMORA MACHEL INTO OLIVER TAMBO DRIVE, RIGHT INTO VANGUARD DRIVE, LEFT INTO LANSDOWNE ROAD, RIGHT INTO JAN SMUTS DRIVE, LEFT INTO TURFHALL ROAD, RIGHT INTO PRINCE ARTHUR ROAD, LEFT INTO LANSDOWNE ROAD, RIGHT INTO FIR STREET TO TAXI RANK IN CLAREMONT AND RETURN.

J25 NYANGA - MOUNT FLETCHER

FROM NYANGA RANK ONTO VANGUARD DRIVE ONTO N1, PAARL ROUTE VIA MBEKWENI PAARL VIA WORCESTER, LAINGSBURG, BEAUFORT WEST TO GRAAFF-REINET ONTO R61 TO CRADOCK, TARKASTAD, QUEENSTOWN, LADY FRERE ONTO R56 TO ELLIOT, MACLEAR TO MOUNT FLETCHER AND RETURN.

J98 NYANGA - QUEENSTOWN

FROM TAXI RANK IN NYANGA, INTO SITHANDDATU DRIVE, LEFT INTO ZWELITSHA DRIVE, LEFT INTO MILLER ROAD, RIGHT INTO OWEN ROAD, RIGHT INTO KLIPFONTEIN ROAD, LEFT INTO QUARRY ROAD, RIGHT INTO SETTLERS WAY (N2), LEFT ONTO R300, RIGHT ONTO N1, ALONG N1 TO BEAUFORT WEST, RIGHT ONTO R61, ALONG R61 TO ABERDEEN, LEFT ONTO R57 TO GRAAFF REINET, RIGHT ONTO R61 TO QUEENSTOWN, RIGHT INTO ROBERTSON ROAD, RIGHT INTO CALDERWOOD STREET TO TAXI RANK IN CALDERWOOD STREET, QUEENSTOWN AND RETURN ALONG THE SAME ROUTE.

K33 JOBURG (CROSS ROADS) - WYNBERG

FROM JOE-BURG TAXI RANK INTO LANSDOWNE ROAD AROUND WETTON CIRCLE INTO WETTON ROAD, LEFT INTO MOROM ROAD, LEFT INTO THOMAS ROAD TO THE WYNBERG TAXI RANK AND RETURN.

K34 JOBURG (CROSS ROADS) - WYNBERG VIA CLAREMONT

FROM JOBURG TAXI RANK INTO LANSDOWNE ROAD, RIGHT INTO JAN SMUTS DRIVE, LEFT INTO TURFHALL ROAD, RIGHT INTO PRINCE ARTHUR, LEFT INTO LANSDOWNE ROAD OVER THE BRIDGE, RIGHT INTO FIR STREET TO THE CLAREMONT TAXI RANK DROP-OFF INTO FIR STREET, RIGHT INTO STATION ROAD, LEFT INTO MAIN ROAD, LEFT INTO WETTON ROAD ALONG OLD WETTON ROAD, RIGHT INTO THOMAS ROAD TO THE WYNBERG TAXI RANK AND RETURN SUBJECT TO THE FOLLOWING CONDITION: THAT NO PASSENGERS ARE TO BE PICKED-UP BETWEEN WYNBERG AND CLAREMONT. K35 JOBURG (CROSS ROADS) - CLAREMONT VIA WYNBERG

FROM JOBURG TAXI RANK INTO LANSDOWNE ROAD AROUND THE WETTON CIRCLE, INTO WETTON ROAD, LEFT INTO MOROM ROAD, LEF TINTO THOMAS ROAD TO THE WYNBERG TAXI RANK DROP-OFF INTO CHURCH STREET, RIGHT INTO EGHAM ROAD, LEF TINTO WETTON ROAD, RIGHT INTO THE MAIN ROAD, RIGHT INTO FIR STREET TO THE CLAREMONT TAXI RANK AND RETURN SUBJECT TO THE FOLLOWING CONDITION: THAT NO PASSENGERS ARE TO BE PICKED-UP BETWEEN WYNBERG AND CLAREMONT.

L5 DELFT - WYNBERG VIA CLAREMONT

FROM THE TAXI RANK BETWEEN MANGO ROAD AND DELFT MAIN ROAD, LEFT INTO DELFT MAIN ROAD, TURN LEFT INTO SHEFFIELD ROAD, TURN RIGHT INTO LANSDOWNE ROAD, TURN RIGHT INTO JAN SMUTS DRIVE, LEFT INTO TURFHALL ROAD, RIGHT INTO PRINCE ARTHUR ROAD, RIGHT INTO LANSDOWNE ROAD WHICH BECOMES STANHOPE ROAD, RIGHT INTO STATION ROAD TO TAXI RANK AT CLAREMONT RAILWAY STATION. FROM TAXI RANK IN CLAREMONT INTO NEWRY ROAD, LEFT INTO MAIN ROAD, ALONG THE MAIN ROAD, LEFT INTO WETTON ROAD, WYNBERG ALONG WETTON ROAD, INTO OLD WETTON ROAD, RIGHT INTO THOMAS ROAD TO TAXI RANK IN MORON ROAD WYNBERG. L35 LOWER CROSSROADS - WYNBERG

FROM THE TAXI RANK IN QWANGI STREET, TURN RIGHT INTO STOCK ROAD, TURN LEFT INTO LANSDOWNE ROAD TO WETTON CIRCLE ALONG WETTON ROAD, TURN LEFT INTO MORON ROAD TO TAXI RANK AT WYNBERG AND RETURN AS FOLLOWS: RIGHT INTO CHURCH STREET INTO EGHAM STREET, INTO WETTON ROAD ALONG WETTON ROAD TO WETTON CIRCLE INTO LANSDOWNE ROAD, TURN RIGHT INTO EISLEBEN ROAD, TURN LEFT INTO SYMPHONY WAY, TURN RIGHT INTO SPORT ROAD, TURN LEFT INTO NONDLWANA ROAD, TURN RIGHT INTO THEKWANE ROAD, TURN LEFT INTO LANSDOWNE ROAD LEFT TO INDWE STREET, TURN LEFT INTO MYEZO DRIVE, TURN RIGHT INTO LUZUKO DRIVE, INTO NGQWANGI ROAD TO LOWER CROSS ROADS TAXI RANK.

FROM PHILLIPI STATION, INTO NGULUBE ROAD, LEFT INTO LANSDOWNE ROAD TO WETTON CIRCLE ALONG WETTON ROAD, LEFT INTO MORON ROAD TO TAXI RANK AT

WYNBERG AND RETURN AS FOLLOWS: RIGHT INTO CHURCH STREET, RIGHT INTO EGHAM, RIGHT INTO WETTON ROAD, ALONG WETTON ROAD TO WETTON CIRCLE INTO LANSDOWNE ROAD, RIGHT INTO MONWOOD ROAD, TURN RIGHT TO RUTHFIRST ROAD, TURN RIGHT TO NQWEBEBA STREET, LEFT TO NGULUBE ROAD, TURN LEFT TO NGQWANGI ROAD, TURN LEFT TO NTLOYIYA ROAD, TURN LEFT INTO SYMPHONY WAY, TURN LEFT INTO NGULUBE ROAD TO PHILLIPI TAXI RANK.

L37 DELFT - WYNBERG AND RETURN

FROM THE TAXI RANK BETWEEN MANGO ROAD AND DELFT MAIN ROAD, LEFT INTO DELFT MAIN ROAD, TURN LEFT INTO SHEFFIELD ROAD, TURN RIGHT INTO LANSDOWNE ROAD TO WETTON CIRCLE INTO WETTON ROAD, LEFT INTO MORON ROAD TO TAXI RANK AT WYNBERG AND RETURN AS FOLLOWS: TURN RIGHT INTO MONWOOD ROAD, TURN RIGHT TO RUTHFIRST ROAD, TURN RIGHT TO NQWEBEBA STREET, LEFT TO NGULUBE ROAD, TURN RIGHT INTO SHEFFIELD ROAD INTO DELFT MAIN ROAD TO THE DELFT TAXI RANK.

L38 LOWER CROSSROADS - WYNBERG VIA CLAREMONT

FROM THE TAXI RANK IN NGQWANGI STREET, TURN RIGHT INTO STOCK ROAD, TURN LEFT INTO LANSDOWNE ROAD, RIGHT INTO JAN SMUTS DRIVE, LEFT INTO TURFHALL ROAD, RIGHT INTO PRINCE ARTHUR ROAD, LEFT INTO LANSDOWNE ROAD WHICH BECOMES STANHOPE ROAD, RIGHT INTO STATION ROAD TO TAXI RANK AT CLAREMONT RAILWAY STATION. FROM THE TAXI RANK IN CLAREMONT INTO NEWRY ROAD, TURN LEFT INTO MAIN ROAD, ALONG MAIN ROAD, LEFT INTO WETTON ROAD WYNBERG, ALONG WETTON ROAD, INTO OLD WETTON ROAD, RIGHT INTO THOMAS ROAD TO TAXI RANK IN WYNBERG.

L41 SAMORA MACHEL - WYNBERG

FROM SAMORA MACHEL INFORMAL TAXI RANK INTO OLIVER TAMBO DRIVE RIGHT INTO VANGUARD DRIVE LEFT INTO LANSDOWNE ROAD AROUND THE CIRCLE INTO WETTON LEFT INTO MAROM ROAD LEFT INTO THOMAS ROAD TO THE WYNBERG TAXI RANK AND RETURN.

M27 SAMORA MACHEL - CLAREMONT

FROM SAMORA MACHEL INTO OLIVER TAMBO DRIVE RIGHT INTO VANGUARD DRIVE RIGHT INTO LANSDOWNE ROAD LEFT INTO NY1 LEFT INTO KLIPFONTEIN ROAD LEFT INTO SILVERSTREAM ROAD RIGHT INTO DOROTHY MAHLANGU STREET LEFT INTO DUINEFONTEIN ROAD RIGHT TURFHALL ROAD RIGHT INTO PRINCE ARTHUR ROAD LEFT INTO LANSDOWNE ROAD WHICH BECOMES STANHOPE ROAD RIGHT INTO FIR STREET TO CLAREMONT TAXI RANK AND RETURN.

M52 NYANGA - ST. MARKS

FROM NYANGA RANK VIA PAARL, TOUWSRIVER, LAINGSBURG, BEAUFORT WEST, ABERDEEN, GRAAF REINETT, TARKASTAD, QUEENSTOWN TO ST MARKS AND RETURN. N41 GUGULETU - CLAREMONT

FROM GUGULETU TAXI RANK TURN RIGHT INTO NY1, LANSDOWNE ROAD THEN FLAMINGO CRESCENT THEN TURFHALL ROAD TO CLAREMONT TAXI RANK AND RETURN ALONG THE SAME ROUTE.

P45 JOE BURG - WYNBERG

FROM JOE BURG TAXI RANK INTO LANSDOWNE ROAD AROUND WETTEN CIRCLE INTO WETTON ROAD, LEFT INTO MOROM ROAD TO THE WYNBERG TAXI RANK AND RETURN. S91 NYANGA - TSOLO

FROM THE TAXI RANK IN NYANGA, INTO SITHANDATHU AVENUE, LEFT INTO ZWELITSHA DRIVE, LEFT INTO MILLER ROAD, RIGHT INTO OWEN ROAD, RIGHT INTO KLIPFONTEIN ROAD, LEFT INTO BORCHERDS QUARRY ROAD LEFT INTO SETTLERS WAY ONTO N2, LEFT ONTO R300 RIGHT ONTO N1 ALONG THE N1 TO BEAUFORT WEST,

RIGHT ONTO R61 LEFT ONTO N9 TO GRAAFF REINET ALONG N9 TO MIDDELBURG RIGHT AT R56 TO STEYNSBURG ALONG R56 TO INDWE VIA MACLEAR ALONG R56 TO TSOLO AND RETURN ALONG THE SAME ROUTE.

T27 NYANGA - TSOLO

FROM THE TAXI RANK NYANGA, INTO SITHANDATHU AVENUE, LEFT INTO NTLANGANO CRESCENT, INTO BORCHERDS QUARRY ROAD, RIGHT INTO SETTLERS WAY, LEFT ONTO N2, LEFT ONTO R300, RIGHT ONTO N1 ALONG N1 TO BEAUFORT WEST, RIGHT INTO R61, LEFT ONTO N9 TO GRAAFF - REINET ALONG N9 ONTO R56 TO STEYNSBURG INTO MOLTENO, INTO DODRECHT, INTO INDWE, INTO UGIE INTO MCLEAR TO TSOLO AND RETURN ALONG THE SAME ROUTE.

T28 NYANGA - LUSIKISIKI

FROM THE TAXI RANK IN NYANGA, INTO SITHANDATHU AVENUE, LEFT INTO NTLANGANO CRESCENT, INTO BORCHERDS QUARRY ROAD, RIGHT INTO SETTLERS WAY, LEFT ONTO N2, LEFT ONTO R300, RIGHT ONTO N1 ALONG N1 TO BEAUFORT WEST, RIGHT ONTO R61, LEFT ONTO N9 TO GRAAFF - REINET, RIGHT ONTO N10 TO CRADOCK, FROM N10 RIGHT ONTO R61 TO TARKASTAD RIGHT ONTO N6 TO QUEENSTOWN INTO CATHCART RIGHT INTO COFIMVABE INTO ENGCOBO INTO UMTATA, LEFT INTO N2 TO QUMBU, INTO MOUNT FLETCHER, INTO FLAGSTAFF TO LUSISKISIKI AND RETURN ALONG THE SAME ROUTE.

T29 NYANGA - PORT ST. JOHNS

FROM THE TAXI RANK IN NYANGA, INTO SITHANDATHU AVENUE, LEFT INTO NTLANGANO CRESCENT, INTO BORCHERDS QUARRY ROAD, RIGHT INTO SETTLERS WAY, LEFT INTO R300, RIGHT ONTO N1 ALONG N1 TO BEAUFORT WEST, RIGHT INTO R61, LEFT ONTO N9 TO GRAAF - REINET, RIGHT INTO N10 TO CRADOCK, FROM N10 RIGHT INTO R61 TO TARKASTAD RIGHT ONTO N6 TO QUEENSTOWN INTO CATHCART ROAD, RIGHT INTO R61 TO COFIMVABA INTO ENGCOBO INTO UMTATA INTO BANDINGVILLE INTO LIBODE VIA NTLAZA TO PORT ST.JOHNS AND RETURN ALONG THE SAME ROUTE.

OP.8325831. (2) SEBASTIAN KEVIN ANDREW KA ID NO 6303225032087. (3) DISTRICT: GOODWOOD. POSTAL ADDRESS: 35 MARULAND STREET, KENGSTON, KENGSTON, 7405. (4) NEW APPLICATION. (5) 1 X 15 PASSENGERS. (6) THE CONVEYANCE OF TAXI PASSENGERS. (7) AUTHORITY: SCHOLARS SERVICE

THE CONVEYANCE OF SCHOLARS FROM THEIR RESIDENCE SITUATED IN KENSINGTON, FRECTRETON TO THEIR RESPECTIVE SCHOOL NAMNLEY WINDEMERE HIGH SCHOOL AND RETURN

TIME TABLE

MORNING: 06H00 - 08H00 AFTERNOON: 12H00 - 16H00

CHARTER SERVICE

FROM PICK UP POINTS SITUATED WITHIN A RADIUS OF 50 KILOMETRES FROM OF BUSINESS SITUATED AT 35 MARYLAND STREET, FRACTRETON TO POINTS WITHIN THE WESTERN CAPE AND RETURN.

OP.8325832. (2) SEBASTIAN KEVIN ANDREW KA ID NO 6303225032087. (3) DISTRICT: GOODWOOD. POSTAL ADDRESS: 35 MARULAND STREET, KENGSTON, KENGSTON, 7405. (4) NEW APPLICATION. (5) 1 X 15 PASSENGERS. (6) THE CONVEYANCE OF OTHER. (7) AUTHORITY:

SCHOLARS SERVICE

THE CONVEYANCE OF SCHOLARS FROM THEIR RESIDENCE SITUATED IN KENSINGTON, FRECTRETON TO THEIR RESPECTIVE SCHOOL NAMNLEY WINDEMERE HIGH SCHOOL AND

RETURN

TIME TABLE

MORNING: 06H00 - 08H00 AFTERNOON: 12H00 - 16H00

CHARTER SERVICE

FROM PICK UP POINTS SITUATED WITHIN A RADIUS OF 50 KILOMETRES FROM OF BUSINESS SITUATED AT 35 MARYLAND STREET, FRACTRETON TO POINTS WITHIN THE WESTERN CAPE AND RETURN.

OP.8325833. (2) SEBASTIAN KEVIN ANDREW KA ID NO 6303225032087. (3) DISTRICT: GOODWOOD. POSTAL ADDRESS: 35 MARULAND STREET, KENGSTON, KENGSTON, 7405. (4) NEW APPLICATION. (5) 1 X 15 PASSENGERS. (6) THE CONVEYANCE OF OTHER. (7) AUTHORITY: SCHOLARS SERVICE

THE CONVEYANCE OF SCHOLARS FROM THEIR RESIDENCE SITUATED IN KENSINGTON, FRECTRETON TO THEIR RESPECTIVE SCHOOL NAMNLEY WINDEMERE HIGH SCHOOL AND RETURN

TIME TABLE

MORNING: 06H00 - 08H00 AFTERNOON: 12H00 - 16H00

CHARTER SERVICE

FROM PICK UP POINTS SITUATED WITHIN A RADIUS OF 50 KILOMETRES FROM OF BUSINESS SITUATED AT 35 MARYLAND STREET, FRACTRETON TO POINTS WITHIN THE WESTERN CAPE AND RETURN.

JOHANNESBURG

Address to which representations must be submitted: The Secretary, Local Road Transportation Board, Private Bag X12, Johannesburg, 2000, and the respective applicant.

Adres waarheen vertoë gerig moet word: Die Sekretaris, Plaaslike Padvervoerraad, Privaat Sak X12, Johannesburg, 2000, en die betrokke applikant.

Full particulars in respect of each application are open to inspection at the Local Road Transportation Board's office.

Volle besonderhede ten opsigte van elke aansoek lê ter insae by die Plaaslike Padvervoerraad se kantoor.

> from/van : 2015/07/23 from/van : b221 to/tot : 2015/07/23 to/tot : b221

```
OP.8401502. (2) PHOLA COACHES CC ID NO 200202069007. POSTAL ADDRESS: POSTAL AD
   THE CONVEYANCE:
                                                                                              TOURISTS SERVICE
  NATIONAL ROUTE CODE :
   BOARD CODE:
   DESTINATION : TO ALL TOURRIST ATTRACTIONS WITHIN THE REPUBLIC OF SOUTH
   AFRICA.
   ORIGIN:
                                        FROM POINTS WITHIN GAUTENG
DESCRIPTION: TOURIST AND THEIR PERSONAL EFFECTS FROM POINTS WITHIN GAUTENG TO TOURIST ATTRACTIONS WITHIN THE REPUBLIC OF SOUTH AFRICA AND RETURN. TIME TABLES: ON PRE-ARRANGED TRIPS.
SERVICE CONDITIONS IMPOSED BY THE BOARD:

1. THIS OPERATING LICENCE IS SUBJECT TO ALL THE RELEVANT PROVISIONS OF THE GAUTENG PUBLIC PASSENGER ROAD TRANSPORT ACT 7 OF 2001, THE GAUTENG PUBLIC PASSENGER ROAD TRANSPORT REGULATIONS OF 2002, THE NATIONNAL LAND TRANSPORT TRANSITION ACT ACT 22 OF 2000, ROAD TRAFFIC ACT 93 OF 1996, REGULATION IN TERMS OF NATIONAL ROAD TRAFFIC ACT, 1996AND ALL THE RELEVANT LOCAL AUTHORITIES BY LAWS WITHIN APPLICANTS AREA OF OPERATION.

2.A VALID CERTIFICATE OF FITNESS ( COF) MUST BE SUMBMITTED TO THE BOARD ON AN ANNUAL BASIS, ONE YEAR FROM THE DATE OF ISSUE.

3. THE PERMIT HOLDER SHALL HAVE PUBLIC PASSENGER INSURANCE TO THE VALUE DERTEMINED BY THE BOARD, WHICH SHALL BE VALID FOR THE DURATION OF THE OPERATING LICENCE.
  DESCRIPTION: TOURIST AND THEIR PERSONAL EFFECTS FROM POINTS WITHIN GAUTENG
   OPERATING LICENCE
                 THE PUBLIC PASSENGER LIABILITY INSURACE SHALL BE AVAILABLE IN THE
 VEHICLE FOR INSPECTION AT ALL TIMES.

5.THE DISTIGUISHING MARK ISSUED WITH
DISPLAYED ON THE VEHICLE AT ALL TIMES.

6. THE DRIVER OF THE VEHICLE MUST
                                                                          THE VEHICLE AT ALL TIMES IN THE MANNER PRESCRIBED OF THE VEHICLE MUST BE IN POSSESSION OF A VALID DRIVING PERMIT ( PRDP)
                                                                                                                                                                                                                                                                                                                                     MUST BE
PROFFESSIONAL DRIVING PERMIT (PRDP)
7.NO DAILY SCHEDULED SERVICES OPERATION IN ACCORDANCE WITH A WILL BE UNDERTATEN BY THE HOLDER OF THIS OPERATING LICENCE IN TERMS OF THIS AUTHORITY FROM ANY POINT REFERRED TO IN THE SAID AUTHORITY TO ANY OTHER POINT REFERRED TO HEREIN.
8.THE SAME TOURIST SHALL EMBARK AND DIGENORAL EMBARKING NOW WITH A WILL BE EMBARKING NOW WITH A WILL BE EMBARKING NOW WITH A WILL BE TOURIST SHALL EMBARK AND DIGENORAL EMBARKING NOW WITH A WILL BE TOURIST SHALL EMBARK AND DIGENORAL EMBARKING NOW WITH A WILL BE TOURIST SHALL EMBARK AND DIGENORAL EMBARKING NOW WITH A WILL BE TOURIST SHALL EMBARK AND DIGENORAL EMBARKING NOW WITH A WILL BE TOURIST SHALL EMBARK AND DIGENORAL EMBARKING NOW WITH A WILL BE TOURIST SHALL EMBARK AND DIGENORAL EMBARK EMBARK
                                                            TOURIST SHALL EMBARK AND DISEMBARK AT THE SAME POINT OF OT WITHSTANDING THAT THE POINT OF EMBARKING MAY DIFFE
  EMBARKING NOT WITHSTANDING
                                                                                                                                                                                                                                                                                                                                DIFFER FROM
 THE THE POINT REFERRED TO HEREIN.

9. THE TOURIST TRAVEL AS A GROUP AND THE TOURISTS COMPRISING SUCH A GI
SHALL EMBARK AND DISEMBARK AS A GROUP AT THE SAME POINT OF EMBARKING
WITHSTANDING THAT THE POINT OF EMBARKING MAY DIFFER FROM THE POINT OF
 DISEMBARKING
                                                   ING .
IST ARE CONVEYED THE DRIVER OF THE VEHICLE TO WHICH THIS
LICENCE RELATES OR ANY OTHER PERSON ACCOMPANYING THE TOURIST,
SUCH TOURISTS WITH INFORMATION OR COMMENTS WITH REGARD TO
  WHEN TOURIST ARE CONVEYED
  OPERATING
FURNISHES SUCH TOURISTS WITH INFORMATION OR COMMENTS WITH REGARD TO ANY MATTER, SUCH A DRIVER OR ANY OTHER PERSON MUST BE REGISTERED AS A TOURIST GUIDE FOR THE RELEVANT GEOGRAPHICAL AREA IN WHICH THE CONVEYANCE TAKES PLACE OR BE REGISTERED AS A SPECIALIST TOUR GUIDE (SECTION 21 OF THE TOURISM ACT) TOUR GUIDE APPROPRIATE TO THAT AREA OR RELEVANT MATTER. 10.IN THE CASE OF A VEHICLE TRANSPORTING LESS THAN NINE PASSENGERS THE DRIVER CAN ALSO ACT AS THE TOUR GUIDE PROVIDED THAT HE/SHE IS QUALIFIED TO DO SO.
 11. THE VEHICLE THAT WAS APPROVED FOR THE OPERATIONS SHALL NOT ALTERED WITHOUT THE BOARDS APPROVAL.
  12. THE AUTHORITY AND
                                                                                                                 CONDITIONS CONTAINED
                                                                                                                                                                                                                                 HEREIN MAY BE REVEIWED AT
  ANY TIME.
 NOTE THESE CONDITIONS MUST BE DISPL
THR CONVEYANCE : CHARTER TYPE SERVICE
NATIONAL ROUTE CODE
                                                                                                                                                                     DISPLAYED WITHIN THE VEHICLE AT ALL TIMES
 BOARD CODE:
 DESTINATION: TO POINTS WITH A COMMON DESTINATION WITHIN THE BONDARIES OF THE REPUBLIC OF SOUTH AFRICA AND BACK TO POINTS WITHIN THE PROVINCE OF
  GAUTENG.
 ORIGN: FROM POINTS SITUATED WITHIN THE PROVINCE OF GAUTENG
DESCRIPTION :TRIPS MUST BE BETWEEN POINTS SITUATED WITHIN THE PROVINCE GAUTENG TO POINTS WITH A COMMON DESTINATION WITHIN THE BOUNDARIES OF THUE REPUBLIC OF SOUTH AFRICA AND TRANSPORTING THE SAME GROUP BACK TO THE STARTING POINTS WITHIN THE PROVINCE OF GAUTENG.
 TIME TABLES : PRE-ARRANGED TRIPS.
TIME TABLES :PRE-ARRANGED TRIPS.
SERVICE CONDITIONS IMPOSED BY THE BOARD:
1.THIS OPERATING LICENCE IS SUBJECT TO ALL THE RELEVANT PROVISIONS OF THE GAUTENG PUBLIC PASSENGER ROAD TRANSPORT ACT 7 OF 2001, THE GAUTENG PUBLIC PASSENGERROAD TRANSPORT REGULATIONS OF 2002, THE NATIONAL LAND TRANSPORT TRANSITION ACT 22 OF 2000, NATIONAL ROAD TRAFFIC ACT 93 OF 1996, REGULATIONS IN TERMS OF NATIONAL ROAD TRAFFIC ACT ,1996 AND ALL THE RELEVENT LOCAL; AUTHORIES BY-LAWS WITHIN THE APPLICANTS AREA OF OPERATION.
```

- STAATSKOERANT, 13 NOVEMBER 2015 No. 39389 157 2.A VALID CERTIFICATE OF FITNESS (COF)MUST BE SUBMITTED TO THE BOARD ON AN ANNUAL BASIS, THAT IS, ONE YEAR FROM THE DATE OF ISSUE.

 3. THE VEHICLE THAT WAS APPROVED FOR THE OPERATIONS SHALL NOT BE ALTERED WITHOUT THE BOARDS APPROVAL. 4. THE PERMIT HOLDER SHALL HAVE PUBLIC PASSENGER LIABILITY INSURANCE TO THE VALUE DETERMINED BY THE BOARD, WHICH SHALL BE VALID FOR THE DURATION OF THE OPERATING LICENCE. 5.THE PUBLIC PASSENGER LIABILITY INSURANCE SHALL BE AVAILABLE IN THE VEHICLE GFOR INSPECTION AT ALL TIMES.
 6.THE DISTINGUISHING MARK ISSUED WITH THE OPERATING LICENCE MUST BE DISPLAYED ON THE VEHICLE AT ALL TIMES IN THE MANNER PRESCRIBED
 7.THE DRIVER OF THE VEHICLE MUST BE IN POSSESSION AF A VALID PROFESSIONAL DRIVING PERMIT (PRDP)
 8.THIS SERVICE IS FOR THE CONVEYANCE OF GROUPS OF PASSENGERS ON PRE-ARRANGE TRIPS INCLUDING SPECIAL EVENTS WITH A CHAUFFER DRIVENVEHICLE. SPECIAL EVENT" MEANS A CULTURAL , MARRIAGE, FUNERALS, SPORTING (SUPPORTERS OR (SUPPORTERS OR PARTICIPANTS), RECREATIONAL EVENTS , OR ANY ENTERTAINTMENT , CONFERENCE, EXHIBITION OR SHOW , WHICH IS TO OCCUR OR BE HELD ON A SPECIFICDAY OR A NUMBER OF SPECIFIC CONECUTIVE DAYS AT A PREDETERMINED VENUE OR VENUES. 10.THE VEHICLE MUST BE MARKED IN THE PRESCRIBED MANNER. 11.IN THE CASE OF LONG DISTANCE SERVICE THE HOLDER MUST KEEP IN THE VEHICLE A COMPLETE PASSENGER LIST AS PRESCRIBED, NAMELY NAME OF PASSENGER, CONTACT PERSON, CONTACT NUMBER AND ADRESS.

 12. THE AUTHORITY AND CONDITIONS CONTAINED HEREIN MAY BE REVIEWED AT ANY NOTE : THESE CONDITIONS MUST BE DISPLAYED WITHIN THE VEHICLE AT ALL TIMES. OP.8401557. (2) MAMABOLO SA ID NO 6201295660086. (3) DISTRICT: JOHANNESBURG. POSTAL ADDRESS: 114F ZOMKHELE STREET, EXT 4, MEADOWLANDS 1852. (4) NEW APPLICATION. (5) 1 X 4 PASSENGERS. (6) THE CONVEYANCE OF MEADOWLANDS, TAXI PASSENGERS. (7) AUTHORITY:
 THE CONVEYANCE OF A METERED TAXI SERVICE:
 NATIONAL ROUTE CODE:
 BOARD ROUTE CODE: 8954945
 DESTINATION: TO ANY WHERE IN THE REPUBLIC OF SOUTH AFRICA. (THIS MUST BE IN ACCORDANCE WITH APPLICATION MADE BEFORE THE GAUTENG PROVINCIAL REGULATORY ENTITY. ORIGIN: THE OPERATOR ISALLOWED TO PICK UP FROM ANYWHERE IN JHB USE CORNER KRUIS STREET ATCARLTON CENTRECORNER COMMISIONER AND KRUIS GAUTENG PROVINCE DESCRIPTION: MY STAND FOR HIRE AT A RANK AS DEFINED ABOVE AND IS AVAILABLE TIME TABLE : NOT APPLICABLE TIME TABLE :NOT APPLICABLE
 SERVICE CONDITIONS IMPOSED BY THE GAUTENG PROVINCIAL ENTITY:

 1. THIS OPERATING LICENSE IS SUBJECT TO ALL PROVISIONS OF THE NATIONALLAND
 TRANSPORT ACT 05 OF 2009, THE NATIONAL LAND TRANSPORT REGULATIONS OF 2009,
 THE REGULATIONS OF GAUTENG PUBLIC TRANSPORT REGULATORY ENTITY OF
 2011, NATIONAL ROAD TRAFFIC ACT 93 OF 1996, REGULATIONS IN TERMS OF THE
 NATIONAL ROAD TRAFFIC ACT, 1996 AND ALL THE BY -LAWS RELEVANT TO THE LOCAL
 AUTHORITIES WHERE THE OPERATOR OPERATES.
 2. A VALID CERTIFICATE OF FITNESS (COF) MUST BE SUBMITTED TO THE GAUTENG
 PROVINCIAL REGULATORY ENTITY, ON AN ANNUAL BASIS THAT IS, ONE YEAR FROM DATE
 OF ISSUE
- PROVINCIAL REGULATORY ENTITY, ON AN ANNUAL BASIS THAT IS, ONE YEAR FROM DATE OF ISSUE.

 3. THE DISTINGUISHING MARK ISSUED WITH THE OPERATING LICENCE MUST BE DISPLAYED ON THE VEHICLE AT ALL TIMES IN THE MANNER PRESCRIBED 4.6. THE OPERATOR ALLOWED TO OPERATE A PUBLIC TRANSPORT SERVICE BY MEANS OF MOTOR VEHICLE IS DESIGNED, OR LAWFULLY ADAPTED, IN COMPLIANCE WITH THE NATIONAL ROAD TRAFFIC ACT, (ACT93 OF 1996), TO CARRY FEWER THAN (05) SEATED PERSONS, INCLUDING THE DRIVER, WHERE THAT VEHICLE:

 (A) IS AVAILABLE FOR HIRE BY HAILING, BY TELEPHONE OR OTHERWISE;

 (B) MAY STAND FOR HIRE AT A RANK AS DEFINED ABOVE; AND

 (C) IS EQUIPPED WITH A SEALED METER CALIBRATED TO THE SPECIFIC VEHICLE IN USE, IN GOOD WORKING ORDER, FOR THE PURPOSE OF DETERMINING THE FARE PAYABLE 7. METERED TAXIS MAY LEAVE THEIR DEFINED AREAS OF OPERATING IF:

 > THEY CARRY THE SAME PASSENGERS TO AND FROM THEIR DESTINATIONS OF OR IF

 > THE TAXI RETURNS EMPTY.

 8. THE VEHICLE MUST BE MARKED IN THE PRESCRIBED MANNER.

- > THE TAXI RETURNS EMPTY.

 8. THE VEHICLE MUST BE MARKED IN THE PRESCRIBED MANNER.

 9.THE VEHICLE THAT WAS APPROVED FOR THE OPERATIONS SHALL NOT BE ALTERED WITHOUT THE GAUTENG PROVINCIAL REGULATORY ENTITYS APPROVAL.

 10.A METERET TAXI MAY BE OPERATED AT A FARE NOT DETERMINED BY THE METER IF THE FARE FOR THE PARTICULAR JOURNEY IS AGREED BEFORE THE JOURNEY BEGINS.

 9.THE AUTHORITY AND CONDITIONS CONTAINED HEREIN MY BE REVEIWED AT ANY TIME NOTE: THESE CONDITIONS MUST BE DISPLAYED WITHIN THE VEHICLE AT ALL TIMES 9. THE VEHICLE THAT WAS APPROVED FOR THE OPERATIONS MAY NOT BE ALTERED WITHOUT BOARD'S APPROVAL.
- 10. A METERED TAXI MAY BE OPERATED AT A FARE DETEREMINED BY THE METER IF THE FARE FOR THE PARTICULAR JOURNEY IS AGREED BEFORE THE JOURNEY BEGINS.
 11. THE AUTHORITIES AND CONDITIONS CONTAINED HEREIN MAY BE REVIEWED AT ANY

TIME. THESE CONDITIONS MUST BE DISPLAYED WITHIN THE VEHICLE NOTE: OP.8401639. (2) DLOMO M ID NO 6212155653087. (3) DISTRICT: JOHANNESBURG. POSTAL ADDRESS: 148 2ND AVENUE, ALEXANDRA, ALEXANDRA, 2 (4) NEW APPLICATION. (5) 1 X 4 PASSENGERS. (6) THE CONVEYANCE OF TAXI PASSENGERS. (7) AUTHORITY: THE CONVEYANCE OF A METERED TAXI SERVICE: NATIONAL ROUTE CODE: BOARD ROUTE CODE: 8955177
DESTINATION: TO ANY WHERE IN THE REPUBLIC OF SOUTH AFRICA. (THIS MUST BE IN ACCORDANCE WITH APPLICATION MADE BEFORE THE GAUTENG PROVINCIAL REGULATORY ENTITY. ORIGIN: THE OPERATOR ISALLOWED TO PICK UP FROM ALICE LANE STREET SANDTON CONVENTION RANKING, PARKING, HOLDING, FACILITY DESCRIPTION: MY STAND FOR HIRE AT A RANK AS DEFINED ABOVE AND IS AVAILABLE TIME TABLE: NOT APPLICABLE
SERVICE CONDITIONS IMPOSED BY THE GAUTENG PROVINCIAL ENTITY:

1. THIS OPERATING LICENSE IS SUBJECT TO ALL PROVISIONS OF THE NATIONALLAND TRANSPORT ACT 05 OF 2009, THE NATIONAL LAND TRANSPORT REGULATIONS OF 2009, THE REGULATIONS OF GAUTENG PUBLIC TRANSPORT REGULATORY ENTITY OF THE REGULATIONS OF GAUTENG PUBLIC TRANSPORT REGULATORY ENTITY OF 2011, NATIONAL ROAD TRAFFIC ACT 93 OF 1996, REGULATIONS IN TERMS OF THE NATIONAL ROAD TRAFFIC ACT, 1996 AND ALL THE BY -LAWS RELEVANT TO THE LOCAL AUTHORITIES WHERE THE OPERATOR OPERATES.

2. A VALID CERTIFICATE OF FITNESS (COF) MUST BE SUBMITTED TO THE GAUTENG PROVINCIAL REGULATORY ENTITY, ON AN ANNUAL BASIS THAT IS, ONE YEAR FROM DATE OF ISSUE.

3. THE DISTINGUISHING MARK ISSUED WITH THE OPERATING LICENCE MUST BE DISPLAYED ON THE VEHICLE AT ALL TIMES IN THE MANNER PRESCRIBED 4.6. THE OPERATOR ALLOWED TO OPERATE A PUBLIC TRANSPORT SERVICE BY MEANS OF MOTOR VEHICLE IS DESIGNED, OR LAWFULLY ADAPTED, IN COMPLIANCE WITH THE NATIONAL ROAD TRAFFIC ACT, (ACT93 OF 1996), TO CARRY FEWER THAN (05) SEATED PERSONS, INCLUDING THE DRIVER, WHERE THAT VEHICLE:

(A) IS AVAILABLE FOR HIRE BY HAILING, BY TELEPHONE OR OTHERWISE;

(B) MAY STAND FOR HIRE AT A RANK AS DEFINED ABOVE; AND

(C) IS EQUIPPED WITH A SEALED METER CALIBRATED TO THE SPECIFIC VEHICLE IN USE, IN GOOD WORKING ORDER, FOR THE PURPOSE OF DETERMINING THE FARE PAYABLE 7. METERED TAXIS MAY LEAVE THEIR DEFINED AREAS OF OPERATING IF:

> THEY CARRY THE SAME PASSENGERS TO AND FROM THEIR DESTINATIONS OF OR IF

> THE TAXI RETURNS EMPTY. OF ISSUE THE TAXI RETURNS EMPTY. > THE TAXI RETURNS EMPTY.

8. THE VEHICLE MUST BE MARKED IN THE PRESCRIBED MANNER.

9.THE VEHICLE THAT WAS APPROVED FOR THE OPERATIONS SHALL NOT BE ALTERED WITHOUT THE GAUTENG PROVINCIAL REGULATORY ENTITYS APPROVAL.

10.A METERET TAXI MAY BE OPERATED AT A FARE NOT DETERMINED BY THE METER IF THE FARE FOR THE PARTICULAR JOURNEY IS AGREED BEFORE THE JOURNEY BEGINS.

9.THE AUTHORITY AND CONDITIONS CONTAINED HEREIN MY BE REVEIWED AT ANY TIME NOTE: THESE CONDITIONS MUST BE DISPLAYED WITHIN THE VEHICLE AT ALL TIMES 9. THE VEHICLE THAT WAS APPROVED FOR THE OPERATIONS MAY NOT BE ALTERED WITHOUT BOARD'S APPROVAL. WITHOUT BOARD'S APPROVAL. 10. A METERED TAXI MAY BE OPERATED AT A FARE DETEREMINED BY THE METER IF THE FARE FOR THE PARTICULAR JOURNEY IS AGREED BEFORE THE JOURNEY BEGINS. THE AUTHORITIES AND CONDITIONS CONTAINED HEREIN MAY BE REVIEWED AT ANY 11. NOTE:

THESE CONDITIONS MUST BE DISPLAYED WITHIN THE VEHICLE OP.8401641. (2) MOROPODI E ID NO 5902105815080. (3) DISTRICT: JOHANNESBURG. POSTAL ADDRESS: 10217 ORLANDO WEST, P O ORLANDO, POKA STREET SOWETO, 1804. (4) NEW APPLICATION. (5) 1 X 4 PASSENGERS. (6) THE CONVEYANCE OF TAXI PASSENGERS. (7) AUTHORITY: THE CONVEYANCE OF A METERED TAXI SERVICE:
NATIONAL ROUTE CODE: BOARD ROUTE CODE: 8965121 DESTINATION: TO ANY WHERE IN THE REPUBLIC OF SOUTH AFRICA. (THIS MUST BE IN ACCORDANCE WITH APPLICATION MADE BEFORE THE GAUTENG PROVINCIAL REGULATORY ORIGIN: THE OPERATOR ISALLOWED TO PICK UP FROM ANYWHERE IN JHB USE CORNER RISSIK STREET AND COMMISSIONRT IN GAUTENG PROVINCE DESCRIPTION:MY STAND FOR HIRE AT A RANK AS DEFINED ABOVE AND IS AVAILABLE DESCRIPTION: MY STAND FOR HIRE AT A RANK AS DEFINED ABOVE AND IS AVAILABLE TIME TABLE: NOT APPLICABLE
SERVICE CONDITIONS IMPOSED BY THE GAUTENG PROVINCIAL ENTITY:

1. THIS OPERATING LICENSE IS SUBJECT TO ALL PROVISIONS OF THE NATIONALLAND TRANSPORT ACT 05 OF 2009, THE NATIONAL LAND TRANSPORT REGULATIONS OF2009, THE REGULATIONS OF GAUTENG PUBLIC TRANSPORT REGULATORY ENTITY OF
2011, NATIONAL ROAD TRAFFIC ACT 93 OF 1996, REGULATIONS IN TERMS OF THE NATIONAL ROAD TRAFFIC ACT, 1996 AND ALL THE BY -LAWS RELEVANT TO THE LOCAL AUTHORITIES WHERE THE OPERATOR OPERATES.

2. A VALID CERTIFICATE OF FITNESS (COF) MUST BE SUBMITTED TO THE GAUTENG PROVINCIAL REGULATORY ENTITY, ON AN ANNUAL BASIS THAT IS, ONE YEAR FROM DATE

```
THE DISTINGUISHING MARK ISSUED WITH THE OPERATING LICENCE MUST BE
 DISPLAYED ON THE VEHICLE AT ALL TIMES IN THE MANNER PRESCRIBED

4.6. THE OPERATOR ALLOWED TO OPERATE A PUBLIC TRANSPORT SERVICE BY MEANS OF
MOTOR VEHICLE IS DESIGNED, OR LAWFULLY ADAPTED, IN COMPLIANCE WITH THE
NATIONAL ROAD TRAFFIC ACT, (ACT93 OF 1996), TO CARRY FEWER THAN (05) SEATED
PERSONS, INCLUDING THE DRIVER, WHERE THAT VEHICLE:
   PERSONS, INCLUDING THE DRIVER, WHERE THAT VEHICLE:

(A) IS AVAILABLE FOR HIRE BY HAILING, BY TELEPHONE OR OTHERWISE;

(B) MAY STAND FOR HIRE AT A RANK AS DEFINED ABOVE; AND

(C) IS EQUIPPED WITH A SEALED METER CALIBRATED TO THE SPECIFIC VEHICLE IN USE, IN GOOD WORKING ORDER, FOR THE PURPOSE OF DETERMINING THE FARE PAYABLE 7. METERED TAXIS MAY LEAVE THEIR DEFINED AREAS OF OPERATING IF:
           THEY CARRY THE SAME PASSENGERS TO AND FROM THEIR DESTINATIONS OF OR IF
           THE TAXI RETURNS EMPTY.
              THE VEHICLE MUST BE MARKED IN THE PRESCRIBED MANNER.
8. THE VEHICLE MUST BE MARKED IN THE PRESCRIBED MANNER.
9.THE VEHICLE THAT WAS APPROVED FOR THE OPERATIONS SHALL NOT BE ALTERED WITHOUT THE GAUTENG PROVINCIAL REGULATORY ENTITYS APPROVAL.
10.A METERET TAXI MAY BE OPERATED AT A FARE NOT DETERMINED BY THE METER IF THE FARE FOR THE PARTICULAR JOURNEY IS AGREED BEFORE THE JOURNEY BEGINS.
9.THE AUTHORITY AND CONDITIONS CONTAINED HEREIN MY BE REVEIWED AT ANY TIME NOTE: THESE CONDITIONS MUST BE DISPLAYED WITHIN THE VEHICLE AT ALL TIMES 9. THE VEHICLE THAT WAS APPROVED FOR THE OPERATIONS MAY NOT BE ALTERED WITHOUT BOARD'S APPROVAL.
10. A METERED TAXI MAY BE OPERATED AT A FARE DETEREMINED BY THE METER IF
 10. A METERED TAXI MAY BE OPERATED AT A FARE DETEREMINED BY THE METER IF THE FARE FOR THE PARTICULAR JOURNEY IS AGREED BEFORE THE JOURNEY BEGINS.
              THE AUTHORITIES AND CONDITIONS CONTAINED HEREIN MAY BE REVIEWED AT ANY
 NOTE:
                        THESE CONDITIONS MUST BE DISPLAYED WITHIN THE VEHICLE
OP.8402144. (2) MKHALANDODA TRADING (PTY) LTD ID NO 201418127507. (3) DISTRICT: JOHANNESBURG. POSTAL ADDRESS: 11 MACKAY AVE, BLAIRGOWRIE, RANDBURG, 2194. (4) NEW APPLICATION. (5) 1 X 4 PASSENGERS. (6) THE CONVEYANCE OF TAXI PASSENGERS. (7) AUTHORITY: THE CONVEYANCE OF A METERED TAXI SERVICE: NATIONAL ROUTE CODE:
 BOARD ROUTE CODE: 8955413
DESTINATION: TO ANY WHERE IN THE REPUBLIC OF SOUTH AFRICA. (THIS MUST BE IN
ACCORDANCE WITH APPLICATION MADE BEFORE THE GAUTENG PROVINCIAL REGULATORY
 ORIGIN: THE OPERATOR IS ALLOWED TO PICK UP CNR RIVONIA AND GRAYNSTON
  SANDTON IN GAUTENG PROVINCE
 DESCRIPTION: MY STAND FOR HIRE AT A RANK AS DEFINED ABOVE AND IS AVAILABLE
  TIME TABLE : NOT APPLICABLE
 SERVICE CONDITIONS IMPOSED BY THE GAUTENG PROVINCIAL ENTITY:
SERVICE CONDITIONS IMPOSED BY THE GAUTENG PROVINCIAL ENTITY:

1. THIS OPERATING LICENSE IS SUBJECT TO ALL PROVISIONS OF THE NATIONALLAND TRANSPORT ACT 05 OF 2009, THE NATIONAL LAND TRANSPORT REGULATIONS OF2009, THE REGULATIONS OF GAUTENG PUBLIC TRANSPORT REGULATORY ENTITY OF2011, NATIONAL ROAD TRAFFIC ACT 93 OF 1996, REGULATIONS IN TERMS OF THE NATIONAL ROAD TRAFFIC ACT, 1996 AND ALL THE BY -LAWS RELEVANT TO THE LOCAL AUTHORITIES WHERE THE OPERATOR OPERATES.

2. A VALID CERTIFICATE OF FITNESS (COF) MUST BE SUBMITTED TO THE GAUTENG PROVINCIAL REGULATORY ENTITY, ON AN ANNUAL BASIS THAT IS, ONE YEAR FROM DATE
OF ISSUE.

3. THE DISTINGUISHING MARK ISSUED WITH THE OPERATING LICENCE MUST BE DISPLAYED ON THE VEHICLE AT ALL TIMES IN THE MANNER PRESCRIBED 4.6. THE OPERATOR ALLOWED TO OPERATE A PUBLIC TRANSPORT SERVICE BY MEANS OF MOTOR VEHICLE IS DESIGNED, OR LAWFULLY ADAPTED, IN COMPLIANCE WITH THE NATIONAL ROAD TRAFFIC ACT, (ACT93 OF 1996), TO CARRY FEWER THAN (05) SEATED PERSONS, INCLUDING THE DRIVER, WHERE THAT VEHICLE:

(A) IS AVAILABLE FOR HIRE BY HAILING, BY TELEPHONE OR OTHERWISE;

(B) MAY STAND FOR HIRE AT A RANK AS DEFINED ABOVE; AND

(C) IS EQUIPPED WITH A SEALED METER CALIBRATED TO THE SPECIFIC VEHICLE IN USE, IN GOOD WORKING ORDER, FOR THE PURPOSE OF DETERMINING THE FARE PAYABLE 7. METERED TAXIS MAY LEAVE THEIR DEFINED AREAS OF OPERATING IF: > THEY CARRY THE SAME PASSENGERS TO AND FROM THEIR DESTINATIONS OF OR IF > THE TAXI RETURNS EMPTY.
 OF ISSUE.
         THE TAXI RETURNS EMPTY.
THE VEHICLE MUST BE MARKED IN THE PRESCRIBED MANNER.
 9. THE VEHICLE THAT WAS APPROVED FOR THE OPERATIONS SHALL NOT BE ALTERED WITHOUT THE GAUTENG PROVINCIAL REGULATORY ENTITYS APPROVAL.
 10.A METERET TAXI MAY BE OPERATED AT A FARE NOT DETERMINED BY THE METER IF THE FARE FOR THE PARTICULAR JOURNEY IS AGREED BEFORE THE JOURNEY BEGINS.

9. THE AUTHORITY AND CONDITIONS CONTAINED HEREIN MY BE REVEIWED AT ANY TIME NOTE: THESE CONDITIONS MUST BE DISPLAYED WITHIN THE VEHICLE AT ALL TIMES 9. THE VEHICLE THAT WAS APPROVED FOR THE OPERATIONS MAY NOT BE ALTERED
 WITHOUT BOARD'S APPROVAL.
10. A METERED TAXI MAY BE OPERATED AT A FARE DETEREMINED BY THE METER IF THE FARE FOR THE PARTICULAR JOURNEY IS AGREED BEFORE THE JOURNEY BEGINS.

11. THE AUTHORITIES AND CONDITIONS CONTAINED HEREIN MAY BE REVIEWED AT ANY
```

```
TIME.
 NOTE:
                             THESE CONDITIONS MUST BE DISPLAYED WITHIN THE VEHICLE
  OP.8402150. (2) TSHABALALA P ID NO 4611145479085. (3) JOHANNESBURG. POSTAL ADDRESS: 12443-28 KERSIEBOOM STREET,
                                                                                                                                                                                                                                         ORMONDE,
 EXTENTION 20 JHB, 2091. (4) NEW APPLICATION. (5) 1 X 4 PASSENGERS. THE CONVEYANCE OF TAXI PASSENGERS. (7) AUTHORITY:
THE CONVEYANCE OF A METERED TAXI SERVICE:
NATIONAL ROUTE CODE:
 BOARD ROUTE CODE: 8965121
DESTINATION: TO ANY WHERE IN THE REPUBLIC OF SOUTH AFRICA. (THIS MUST BE IN
ACCORDANCE WITH APPLICATION MADE BEFORE THE GAUTENG PROVINCIAL REGULATORY
  ENTITY.
  ORIGIN: THE OPERATOR ISALLOWED TO PICK UP FROM ANYWHERE IN JHB USE CORNER RISSIK STREET AND COMMISSIONRT IN GAUTENG PROVINCE DESCRIPTION: MY STAND FOR HIRE AT A RANK AS DEFINED ABOVE AND IS AVAILABLE
  TIME TABLE : NOT APPLICABLE
 TIME TABLE :NOT APPLICABLE
SERVICE CONDITIONS IMPOSED BY THE GAUTENG PROVINCIAL ENTITY:

1. THIS OPERATING LICENSE IS SUBJECT TO ALL PROVISIONS OF THE NATIONALLAND
TRANSPORT ACT 05 OF 2009, THE NATIONAL LAND TRANSPORT REGULATIONS OF2009
,THE REGULATIONS OF GAUTENG PUBLIC TRANSPORT REGULATORY ENTITY OF
2011,NATIONAL ROAD TRAFFIC ACT 93 OF 1996 ,REGULATIONS IN TERMS OF THE
NATIONAL ROAD TRAFFIC ACT,1996 AND ALL THE BY -LAWS RELEVANT TO THE LOCAL
AUTHORITIES WHERE THE OPERATOR OPERATES.
2. A VALID CERTIFICATE OF FITNESS (COF) MUST BE SUBMITTED TO THE GAUTENG
PROVINCIAL REGULATORY ENTITY, ON AN ANNUAL BASIS THAT IS, ONE YEAR FROM DATE
OF ISSUE.

3. THE DISTINGUISHING MARK ISSUED WITH THE OPERATING LICENCE MUST BE DISPLAYED ON THE VEHICLE AT ALL TIMES IN THE MANNER PRESCRIBED 4.6. THE OPERATOR ALLOWED TO OPERATE A PUBLIC TRANSPORT SERVICE BY MEANS OF MOTOR VEHICLE IS DESIGNED, OR LAWFULLY ADAPTED, IN COMPLIANCE WITH THE NATIONAL ROAD TRAFFIC ACT, (ACT93 OF 1996), TO CARRY FEWER THAN (05) SEATED PERSONS, INCLUDING THE DRIVER, WHERE THAT VEHICLE:

(A) IS AVAILABLE FOR HIRE BY HAILING, BY TELEPHONE OR OTHERWISE;
(B) MAY STAND FOR HIRE AT A RANK AS DEFINED ABOVE; AND
(C) IS EQUIPPED WITH A SEALED METER CALIBRATED TO THE SPECIFIC VEHICLE IN USE, IN GOOD WORKING ORDER, FOR THE PURPOSE OF DETERMINING THE FARE PAYABLE 7. METERED TAXIS MAY LEAVE THEIR DEFINED AREAS OF OPERATING IF:

> THEY CARRY THE SAME PASSENGERS TO AND FROM THEIR DESTINATIONS OF OR IF

> THE TAXI RETURNS EMPTY.

8. THE VEHICLE MUST BE MARKED IN THE PRESCRIBED MANNER.

9.THE VEHICLE THAT WAS APPROVED FOR THE OPERATIONS SHALL NOT BE ALTERED WITHOUT THE GAUTENG PROVINCIAL REGULATORY ENTITYS APPROVAL.

10.A METERET TAXI MAY BE OPERATED AT A FARE NOT DETERMINED BY THE METER IF THE FARE FOR THE PARTICULAR JOURNEY IS AGREED BEFORE THE JOURNEY BEGINS.

9.THE AUTHORITY AND CONDITIONS CONTAINED HEREIN MY BE REVEIWED AT ANY TIME
  OF ISSUE
 9. THE AUTHORITY AND CONDITIONS CONTAINED HEREIN MY BE REVEIWED AT ANY TIME NOTE: THESE CONDITIONS MUST BE DISPLAYED WITHIN THE VEHICLE AT ALL TIMES 9. THE VEHICLE THAT WAS APPROVED FOR THE OPERATIONS MAY NOT BE ALTERED WITHOUT BOARD'S APPROVAL.
  10. A METERED TAXI MAY BE OPERATED AT A FARE DETEREMINED BY THE METER IF THE FARE FOR THE PARTICULAR JOURNEY IS AGREED BEFORE THE JOURNEY BEGINS.
                 THE AUTHORITIES AND CONDITIONS CONTAINED HEREIN MAY BE REVIEWED AT ANY
  11.
  TIME.
                             THESE CONDITIONS MUST BE DISPLAYED WITHIN THE VEHICLE
 NOTE .
 OP.8402151. (2) THAKEDI TA ID NO 6702055437086. (3) DISTRICT: JOHANNESBURG. POSTAL ADDRESS: 124 TRUVAL HOUSE, PRESINDENT STREET, JOHANNESBURG, 2001. (4) NEW APPLICATION. (5) 1 X 4 PASSENGERS. (6) THE CONVEYANCE OF TAXI PASSENGERS. (7) AUTHORITY:
 THE CONVEYANCE OF A METERED TAXI SERVICE:
NATIONAL ROUTE CODE:
 BOARD ROUTE CODE: 8959036
DESTINATION: TO ANY WHERE IN THE REPUBLIC OF SOUTH AFRICA. (THIS MUST BE IN
ACCORDANCE WITH APPLICATION MADE BEFORE THE GAUTENG PROVINCIAL REGULATORY
 ENTITY.
 ORIGIN: THE OPERATOR ISALLOWED TO PICK UP FROM ANYWHERE IN WESTGATE SHOPPING CENTER ROODEPOORT TAXI RANK IN GAUTEBG PROVINCE DESCRIPTION: MY STAND FOR HIRE AT A RANK AS DEFINED ABOVE AND IS AVAILABLE
DESCRIPTION: MY STAND FOR HIRE AT A RANK AS DEFINED ABOVE AND IS AVAILABLE TIME TABLE: NOT APPLICABLE
SERVICE CONDITIONS IMPOSED BY THE GAUTENG PROVINCIAL ENTITY:

1. THIS OPERATING LICENSE IS SUBJECT TO ALL PROVISIONS OF THE NATIONALLAND TRANSPORT ACT 05 OF 2009, THE NATIONAL LAND TRANSPORT REGULATIONS OF 2009, THE REGULATIONS OF GAUTENG PUBLIC TRANSPORT REGULATORY ENTITY OF 2011, NATIONAL ROAD TRAFFIC ACT 93 OF 1996, REGULATIONS IN TERMS OF THE NATIONAL ROAD TRAFFIC ACT, 1996 AND ALL THE BY -LAWS RELEVANT TO THE LOCAL AUTHORITIES WHERE THE OPERATOR OPERATES.

2. A VALID CERTIFICATE OF FITNESS (COF) MUST BE SUBMITTED TO THE GAUTENG PROVINCIAL REGULATORY ENTITY, ON AN ANNUAL BASIS THAT IS, ONE YEAR FROM DATE
```

STAATSKOERANT, 13 NOVEMBER 2015 No. 39389 161 OF ISSUE.

3. THE DISTINGUISHING MARK ISSUED WITH THE OPERATING LICENCE MUST BE DISPLAYED ON THE VEHICLE AT ALL TIMES IN THE MANNER PRESCRIBED 4.6. THE OPERATOR ALLOWED TO OPERATE A PUBLIC TRANSPORT SERVICE BY MEANS OF MOTOR VEHICLE IS DESIGNED, OR LAWFULLY ADAPTED, IN COMPLIANCE WITH THE NATIONAL ROAD TRAFFIC ACT, (ACT93 OF 1996), TO CARRY FEWER THAN (05) SEATED PERSONS, INCLUDING THE DRIVER, WHERE THAT VEHICLE:

(A) IS AVAILABLE FOR HIRE BY HAILING, BY TELEPHONE OR OTHERWISE;

(B) MAY STAND FOR HIRE AT A RANK AS DEFINED ABOVE; AND

(C) IS EQUIPPED WITH A SEALED METER CALIBRATED TO THE SPECIFIC VEHICLE IN USE, IN GOOD WORKING ORDER, FOR THE PURPOSE OF DETERMINING THE FARE PAYABLE 7. METERED TAXIS MAY LEAVE THEIR DEFINED AREAS OF OPERATING IF:

> THEY CARRY THE SAME PASSENGERS TO AND FROM THEIR DESTINATIONS OF OR IF

> THE TAXI RETURNS EMPTY. > THE TAXI RETURNS EMPTY.

8. THE VEHICLE MUST BE MARKED IN THE PRESCRIBED MANNER.

9.THE VEHICLE THAT WAS APPROVED FOR THE OPERATIONS SHALL NOT BE ALTERED WITHOUT THE GAUTENG PROVINCIAL REGULATORY ENTITYS APPROVAL. WILLOUT THE GAUTENG PROVINCIAL REGULATORY ENTITYS APPROVAL.

10.A METERET TAXI MAY BE OPERATED AT A FARE NOT DETERMINED BY THE METER IF THE FARE FOR THE PARTICULAR JOURNEY IS AGREED BEFORE THE JOURNEY BEGINS.

9.THE AUTHORITY AND CONDITIONS CONTAINED HEREIN MY BE REVEIWED AT ANY TIME NOTE: THESE CONDITIONS MUST BE DISPLAYED WITHIN THE VEHICLE AT ALL TIMES

9. THE VEHICLE THAT WAS APPROVED FOR THE OPERATIONS MAY NOT BE ALTERED WITHOUT BOARD'S APPROVAL. 10. A METERED TAXI MAY BE OPERATED AT A FARE DETEREMINED BY THE METER IF THE FARE FOR THE PARTICULAR JOURNEY IS AGREED BEFORE THE JOURNEY BEGINS.
11. THE AUTHORITIES AND CONDITIONS CONTAINED HEREIN MAY BE REVIEWED AT ANY TIME. NOTE: THESE CONDITIONS MUST BE DISPLAYED WITHIN THE VEHICLE OP.8402157. (2) JACOBS GG ID NO 7704245073085. POSTAL ADDRESS: GOLF COURSE, KLIPTOWN, JOHANNESBURG, 1811. (4) TRANSFER OF PERMIT , PERMIT NO. 122756/2 FROM BRITTO AD (4 X PASSENGERS, DISTRICT: JOHANNESBURG). (7) AUTHORITY AS IN LAST MENTIONED PERMIT(S). (2) JACOBS GG ID NO 7704245073085. POSTAL ADDRESS: 8393 OP.8402158. (2) T N DYANTJI TRANSPORT CC ID NO 200509081623. POSTAL ADDRESS: 2883 MALANDELA STREET, TSAKANE, TSAKANE, 1550. (4) TRANSFER OF PERMIT, PERMIT NO. 7089329/0 FROM DYANTJI TN (40 X PASSENGERS, DISTRICT: JOHANNESBURG). (7) AUTHORITY AS IN LAST MENTIONED PERMIT(S). OP.8402159. (2) T N DYANTJI TRANSPORT CC ID NO 200509081623. POSTAL ADDRESS: 2883 MALANDELA STREET, TSAKANE, TSAKANE, 1550. (4) TRANSFER OF PERMIT, PERMIT NO. 7050978/2 FROM DYANTJI TN (64 X PASSENGERS, DISTRICT: JOHANNESBURG). (7) AUTHORITY AS IN LAST MENTIONED PERMIT(S).

OP.8402160. (2) T N DYANTJI TRANSPORT CC ID NO 200509081623. POSTAL ADDRESS: 2883 MALANDELA STREET, TSAKANE, TSAKANE, 1550. (4) TRANSFER OF PERMIT, PERMIT NO. 7048360/4 FROM DYANTJI TN (75 X PASSENGERS, DISTRICT: PRETORIA). (7) AUTHORITY AS IN LAST MENTIONED PERMIT(S).

OP.8402161. (2) PHEEGA AM ID NO 5001155428082. (3) DISTRICT:
JOHANNESBURG. POSTAL ADDRESS: 10 GOLREICH STREET, 54 EVEREST, HILLBROW,
2001. (4) NEW APPLICATION. (5) 1 X 8 PASSENGERS. (6) THE CONVEYANCE OF
TAXI PASSENGERS. (7) AUTHORITY:
THE CONVEYANCE OF A METERED TAXI SERVICE:
NATIONAL ROUTE CODE:
BOARD ROUTE CODE: BOARD ROUTE CODE: 8954788

DESTINATION: TO ANY WHERE IN THE REPUBLIC OF SOUTH AFRICA. (THIS MUST BE IN ACCORDANCE WITH APPLICATION MADE BEFORE THE GAUTENG PROVINCIAL REGULATORY ENTITY.
ORIGIN: THE OPERATOR ISALLOWED TO PICK UP FROM ANYWHERE IN JHB USE CORNER HARISON & COMMISSIONER STREET TAXI RANK IN GAUTENG PROVINCE AT RANKING DESCRIPTION: MY STAND FOR HIRE AT A RANK AS DEFINED ABOVE AND IS AVAILABLE TIME TABLE: NOT APPLICABLE SERVICE CONDITIONS IMPOSED BY THE GAUTENG PROVINCIAL ENTITY:

1. THIS OPERATING LICENSE IS SUBJECT TO ALL PROVISIONS OF THE NATIONALLAND TRANSPORT ACT 05 OF 2009, THE NATIONAL LAND TRANSPORT REGULATIONS OF2009, THE REGULATIONS OF GAUTENG PUBLIC TRANSPORT REGULATORY ENTITY OF 2011, NATIONAL ROAD TRAFFIC ACT 93 OF 1996, REGULATIONS IN TERMS OF THE NATIONAL ROAD TRAFFIC ACT, 1996 AND ALL THE BY -LAWS RELEVANT TO THE LOCAL AUTHORITIES WHERE THE OPERATOR OPERATES.

2. A VALID CERTIFICATE OF FITNESS (COF) MUST BE SUBMITTED TO THE GAUTENG PROVINCIAL REGULATORY ENTITY, ON AN ANNUAL BASIS THAT IS, ONE YEAR FROM DATE OF ISSUE. ENTITY

OF ISSUE.
3. THE DISTINGUISHING MARK ISSUED WITH THE OPERATING LICENCE MUST BE

DISPLAYED ON THE VEHICLE AT ALL TIMES IN THE MANNER PRESCRIBED

4.6. THE OPERATOR ALLOWED TO OPERATE A PUBLIC TRANSPORT SERVICE BY MEANS OF
MOTOR VEHICLE IS DESIGNED, OR LAWFULLY ADAPTED, IN COMPLIANCE WITH THE
NATIONAL ROAD TRAFFIC ACT, (ACT93 OF 1996), TO CARRY FEWER THAN (05) SEATED

INCLUDING THE DRIVER, WHERE THAT VEHICLE: PERSONS, PERSONS, INCLUDING THE DRIVER, WHERE THAT VEHICLE:

(A) IS AVAILABLE FOR HIRE BY HAILING, BY TELEPHONE OR OTHERWISE;

(B) MAY STAND FOR HIRE AT A RANK AS DEFINED ABOVE; AND

(C) IS EQUIPPED WITH A SEALED METER CALIBRATED TO THE SPECIFIC VEHICLE IN USE, IN GOOD WORKING ORDER, FOR THE PURPOSE OF DETERMINING THE FARE PAYABLE 7. METERED TAXIS MAY LEAVE THEIR DEFINED AREAS OF OPERATING IF:

> THEY CARRY THE SAME PASSENGERS TO AND FROM THEIR DESTINATIONS OF OR IF > THE TAXI RETURNS EMPTY. THE VEHICLE MUST BE MARKED IN THE PRESCRIBED MANNER. 9. THE VEHICLE THAT WAS APPROVED FOR THE OPERATIONS SHALL NOT BE ALTERED WITHOUT THE GAUTENG PROVINCIAL REGULATORY ENTITYS APPROVAL. WITHOUT THE GAUTENG PROVINCIAL REGULATORY ENTITYS APPROVAL.

10.A METERET TAXI MAY BE OPERATED AT A FARE NOT DETERMINED BY THE METER IF THE FARE FOR THE PARTICULAR JOURNEY IS AGREED BEFORE THE JOURNEY BEGINS.

9.THE AUTHORITY AND CONDITIONS CONTAINED HEREIN MY BE REVEIWED AT ANY TIME NOTE: THESE CONDITIONS MUST BE DISPLAYED WITHIN THE VEHICLE AT ALL TIMES

9. THE VEHICLE THAT WAS APPROVED FOR THE OPERATIONS MAY NOT BE ALTERED WITHOUT BOARD'S APPROVAL. 10. A METERED TAXI MAY BE OPERATED AT A FARE DETEREMINED BY THE METER IF THE FARE FOR THE PARTICULAR JOURNEY IS AGREED BEFORE THE JOURNEY BEGINS.
11. THE AUTHORITIES AND CONDITIONS CONTAINED HEREIN MAY BE REVIEWED AT ANY TIME. NOTE: THESE CONDITIONS MUST BE DISPLAYED WITHIN THE VEHICLE OP.8402162. (2) MOTLOUNG MD ID NO 6605166017087. (3) DISTRICT:
JOHANNESBURG. POSTAL ADDRESS: 123 THE BOULEVARDS, SE 10, VANDERBIJLPARK,
1911. (4) NEW APPLICATION. (5) 1 X 3 PASSENGERS. (6) THE CONVEYANCE OF
TAXI PASSENGERS. (7) AUTHORITY:
THE CONVEYANCE OF A METERED TAXI SERVICE:
NATIONAL ROUTE CODE: 2057407 BOARD ROUTE CODE: 8957427
DESTINATION: TO ANY WHERE IN THE REPUBLIC OF SOUTH AFRICA. (THIS MUST BE IN ACCORDANCE WITH APPLICATION MADE BEFORE THE GAUTENG PROVINCIAL REGULATORY ENTITY. ORIGIN: THE OPERATOR ISALLOWED TO PICK UP FROM BOTHA AVENUE CHECKERS HYPER VANDERBIJL PARK IN SEDIBENG DESCRIPTION:MY STAND FOR HIRE AT A RANK AS DEFINED ABOVE AND IS AVAILABLE TIME TABLE :NOT APPLICABLE SERVICE CONDITIONS IMPOSED BY THE GAUTENG PROVINCIAL ENTITY: SERVICE CONDITIONS IMPOSED BY THE GAUTENG PROVINCIAL ENTITY:

1. THIS OPERATING LICENSE IS SUBJECT TO ALL PROVISIONS OF THE NATIONALLAND TRANSPORT ACT 05 OF 2009, THE NATIONAL LAND TRANSPORT REGULATIONS OF2009, THE REGULATIONS OF GAUTENG PUBLIC TRANSPORT REGULATORY ENTITY OF2011, NATIONAL ROAD TRAFFIC ACT 93 OF 1996, REGULATIONS IN TERMS OF THE NATIONAL ROAD TRAFFIC ACT, 1996 AND ALL THE BY -LAWS RELEVANT TO THE LOCAL AUTHORITIES WHERE THE OPERATOR OPERATES.

2. A VALID CERTIFICATE OF FITNESS (COF) MUST BE SUBMITTED TO THE GAUTENG PROVINCIAL REGULATORY ENTITY, ON AN ANNUAL BASIS THAT IS, ONE YEAR FROM DATE OF ISSUE. 3. THE DISTINGUISHING MARK ISSUED WITH THE OPERATING LICENCE MUST BE DISPLAYED ON THE VEHICLE AT ALL TIMES IN THE MANNER PRESCRIBED 4.6. THE OPERATOR ALLOWED TO OPERATE A PUBLIC TRANSPORT SERVICE BY MEANS OF MOTOR VEHICLE IS DESIGNED, OR LAWFULLY ADAPTED, IN COMPLIANCE WITH THE NATIONAL ROAD TRAFFIC ACT, (ACT93 OF 1996), TO CARRY FEWER THAN (05) SEATED PERSONS, INCLUDING THE DRIVER, WHERE THAT VEHICLE:

(A) IS AVAILABLE FOR HIRE BY HAILING, BY TELEPHONE OR OTHERWISE;

(B) MAY STAND FOR HIRE AT A RANK AS DEFINED ABOVE; AND

(C) IS EQUIPPED WITH A SEALED METER CALIBRATED TO THE SPECIFIC VEHICLE IN USE, IN GOOD WORKING ORDER, FOR THE PURPOSE OF DETERMINING THE FARE PAYABLE 7. METERED TAXIS MAY LEAVE THEIR DEFINED AREAS OF OPERATING IF:

> THEY CARRY THE SAME PASSENGERS TO AND FROM THEIR DESTINATIONS OF OR IF

> THE TAXI RETURNS EMPTY. THE DISTINGUISHING MARK ISSUED WITH THE OPERATING LICENCE MUST BE > THE TAXI RETURNS EMPTY. 8. THE VEHICLE MUST BE MARKED IN THE PRESCRIBED MANNER.
9. THE VEHICLE THAT WAS APPROVED FOR THE OPERATIONS SHALL NOT BE ALTERED WITHOUT THE GAUTENG PROVINCIAL REGULATORY ENTITYS APPROVAL.
10. A METERET TAXI MAY BE OPERATED AT A FARE NOT DETERMINED BY THE METER IF THE FARE FOR THE PARTICULAR JOURNEY IS AGREED BEFORE THE JOURNEY BEGINS. 9.THE AUTHORITY AND CONDITIONS CONTAINED HEREIN MY BE REVEIWED AT ANY TIME NOTE: THESE CONDITIONS MUST BE DISPLAYED WITHIN THE VEHICLE AT ALL TIMES 9. THE VEHICLE THAT WAS APPROVED FOR THE OPERATIONS MAY NOT BE ALTERED NOTE: WITHOUT BOARD'S APPROVAL. 10. A METERED TAXI MAY BE OPERATED AT A FARE DETEREMINED BY THE METER IF THE FARE FOR THE PARTICULAR JOURNEY IS AGREED BEFORE THE JOURNEY BEGINS.
11. THE AUTHORITIES AND CONDITIONS CONTAINED HEREIN MAY BE REVIEWED AT ANY TIME. THESE CONDITIONS MUST BE DISPLAYED WITHIN THE VEHICLE NOTE: OP.8402163. (2) DUBULE SS ID NO 6001025916083. (3) DISTRICT: JOHANNESBURG. POSTAL ADDRESS: 605 LEHOLISIANE STREET, EMDENI EXT TWO KWA XUMA, 1861. (4) NEW APPLICATION. (5) 1 X 4 PASSENGERS. (6) THE (3) DISTRICT: T, EMDENI EXT TWO, PO

AUTHORITY:

(7)

CONVEYANCE OF TAXI PASSENGERS.

```
THE CONVEYANCE OF A METERED TAXI SERVICE: NATIONAL ROUTE CODE:
  BOARD ROUTE CODE: 8954788
  DESTINATION: TO ANY WHERE IN THE REPUBLIC OF SOUTH AFRICA. (THIS MUST BE IN ACCORDANCE WITH APPLICATION MADE BEFORE THE GAUTENG PROVINCIAL REGULATORY
 ENTITY.
ORIGIN: THE OPERATOR ISALLOWED TO PICK UP FROM ANYWHERE IN JHB USE CORNER HARRISON & COMMISSIONER STREET TAXI RANK IN GAUTENG PROVINCE AT RANKING DESCRIPTION: MY STAND FOR HIRE AT A RANK AS DEFINED ABOVE AND IS AVAILABLE TIME TABLE: NOT APPLICABLE
SERVICE CONDITIONS IMPOSED BY THE GAUTENG PROVINCIAL ENTITY:
1. THIS OPERATING LICENSE IS SUBJECT TO ALL PROVISIONS OF THE NATIONALLAND TRANSPORT ACT 05 OF 2009, THE NATIONAL LAND TRANSPORT REGULATIONS OF2009, THE REGULATIONS OF GAUTENG PUBLIC TRANSPORT REGULATORY ENTITY OF2011, NATIONAL ROAD TRAFFIC ACT 93 OF 1996, REGULATIONS IN TERMS OF THE NATIONAL ROAD TRAFFIC ACT, 1996 AND ALL THE BY -LAWS RELEVANT TO THE LOCAL AUTHORITIES WHERE THE OPERATOR OPERATES.
2. A VALID CERTIFICATE OF FITNESS (COF) MUST BE SUBMITTED TO THE GAUTENG PROVINCIAL REGULATORY ENTITY, ON AN ANNUAL BASIS THAT IS, ONE YEAR FROM DATE OF ISSUE.
  ENTITY
PROVINCIAL REGULATORY ENTITY, ON AN ANNUAL BASIS THAT IS, ONE YEAR FROM DATE OF ISSUE.

3. THE DISTINGUISHING MARK ISSUED WITH THE OPERATING LICENCE MUST BE DISPLAYED ON THE VEHICLE AT ALL TIMES IN THE MANNER PRESCRIBED 4.6. THE OPERATOR ALLOWED TO OPERATE A PUBLIC TRANSPORT SERVICE BY MEANS OF MOTOR VEHICLE IS DESIGNED, OR LAWFULLY ADAPTED, IN COMPLIANCE WITH THE NATIONAL ROAD TRAFFIC ACT, (ACT93 OF 1996), TO CARRY FEWER THAN (05) SEATED PERSONS, INCLUDING THE DRIVER, WHERE THAT VEHICLE:

(A) IS AVAILABLE FOR HIRE BY HAILING, BY TELEPHONE OR OTHERWISE;

(B) MAY STAND FOR HIRE AT A RANK AS DEFINED ABOVE; AND

(C) IS EQUIPPED WITH A SEALED METER CALIBRATED TO THE SPECIFIC VEHICLE IN USE, IN GOOD WORKING ORDER, FOR THE PURPOSE OF DETERMINING THE FARE PAYABLE 7. METERED TAXIS MAY LEAVE THEIR DEFINED AREAS OF OPERATING IF:

> THEY CARRY THE SAME PASSENGERS TO AND FROM THEIR DESTINATIONS OF OR IF

> THE TAXI RETURNS EMPTY.

8. THE VEHICLE MUST BE MARKED IN THE PRESCRIBED MANNER.
  8. THE VEHICLE MUST BE MARKED IN THE PRESCRIBED MANNER.
9. THE VEHICLE THAT WAS APPROVED FOR THE OPERATIONS SHALL NOT BE ALTERED
 9. THE VEHICLE THAT WAS APPROVED FOR THE OPERATIONS SHALL NOT BE ALTERED WITHOUT THE GAUTENG PROVINCIAL REGULATORY ENTITYS APPROVAL.

10.A METERET TAXI MAY BE OPERATED AT A FARE NOT DETERMINED BY THE METER IF THE FARE FOR THE PARTICULAR JOURNEY IS AGREED BEFORE THE JOURNEY BEGINS.

9. THE AUTHORITY AND CONDITIONS CONTAINED HEREIN MY BE REVEIWED AT ANY TIME NOTE: THESE CONDITIONS MUST BE DISPLAYED WITHIN THE VEHICLE AT ALL TIMES
  9. THE VEHICLE THAT WAS APPROVED FOR THE OPERATIONS MAY NOT BE ALTERED WITHOUT BOARD'S APPROVAL.
  10. A METERED TAXI MAY BE OPERATED AT A FARE DETEREMINED BY THE METER IF THE FARE FOR THE PARTICULAR JOURNEY IS AGREED BEFORE THE JOURNEY BEGINS.
11. THE AUTHORITIES AND CONDITIONS CONTAINED HEREIN MAY BE REVIEWED AT ANY
  TIME.
  NOTE:
                                  THESE CONDITIONS MUST BE DISPLAYED WITHIN THE VEHICLE
OP.8402165. (2) BERNER NJ ID NO 8405080760088. (3) DISTRICT:
JOHANNESBURG. POSTAL ADDRESS: 5 CASTLE ROCK ESTATE, NAIVASHA ROAD,
NAIVASHA ROAD, 2066. (4) NEW APPLICATION. (5) 1 x 4 PASSENGERS. (6) THE
CONVEYANCE OF TAXI PASSENGERS. (7) AUTHORITY:
THE CONVEYANCE OF A METERED TAXI SERVICE:
NATIONAL ROUTE CODE:
POARD ROUTE CODE:
 BOARD ROUTE CODE: 8965121
DESTINATION: TO ANY WHERE IN THE REPUBLIC OF SOUTH AFRICA. (THIS MUST BE IN ACCORDANCE WITH APPLICATION MADE BEFORE THE GAUTENG PROVINCIAL REGULATORY
ENTITY.
ORIGIN: THE OPERATOR ISALLOWED TO PICK UP FROM ANYWHERE IN JHB USE CORNER RISSIK STREET AND COMMISSIONER IN GAUTENG PROVINCE
DESCRIPTION: MY STAND FOR HIRE AT A RANK AS DEFINED ABOVE AND IS AVAILABLE TIME TABLE: NOT APPLICABLE
SERVICE CONDITIONS IMPOSED BY THE GAUTENG PROVINCIAL ENTITY:
1. THIS OPERATING LICENSE IS SUBJECT TO ALL PROVISIONS OF THE NATIONALLAND TRANSPORT ACT 05 OF 2009, THE NATIONAL LAND TRANSPORT REGULATIONS OF2009, THE REGULATIONS OF GAUTENG PUBLIC TRANSPORT REGULATORY ENTITY OF 2011, NATIONAL ROAD TRAFFIC ACT 93 OF 1996, REGULATIONS IN TERMS OF THE NATIONAL ROAD TRAFFIC ACT, 1996 AND ALL THE BY -LAWS RELEVANT TO THE LOCAL AUTHORITIES WHERE THE OPERATOR OPERATES.
2. A VALID CERTIFICATE OF FITNESS (COF) MUST BE SUBMITTED TO THE GAUTENG PROVINCIAL REGULATORY ENTITY, ON AN ANNUAL BASIS THAT IS, ONE YEAR FROM DATE OF ISSUE.
 OF ISSUE.
3. THE DISTINGUISHING MARK ISSUED WITH THE OPERATING LICENCE MUST BE
 DISPLAYED ON THE VEHICLE AT ALL TIMES IN THE MANNER PRESCRIBED

4.6. THE OPERATOR ALLOWED TO OPERATE A PUBLIC TRANSPORT SERVICE BY MEANS OF MOTOR VEHICLE IS DESIGNED, OR LAWFULLY ADAPTED, IN COMPLIANCE WITH THE NATIONAL ROAD TRAFFIC ACT, (ACT93 OF 1996), TO CARRY FEWER THAN (05) SEATED
```

```
INCLUDING THE DRIVER, WHERE THAT VEHICLE:
 PERSONS, INCLUDING THE DRIVER, WHERE THAT VEHICLE:

(A) IS AVAILABLE FOR HIRE BY HAILING, BY TELEPHONE OR OTHERWISE;

(B) MAY STAND FOR HIRE AT A RANK AS DEFINED ABOVE; AND

(C) IS EQUIPPED WITH A SEALED METER CALIBRATED TO THE SPECIFIC VEHICLE IN

USE, IN GOOD WORKING ORDER, FOR THE PURPOSE OF DETERMINING THE FARE PAYABLE

7. METERED TAXIS MAY LEAVE THEIR DEFINED AREAS OF OPERATING IF:

> THEY CARRY THE SAME PASSENGERS TO AND FROM THEIR DESTINATIONS OF OR IF
      > THE TAXI RETURNS EMPTY.
                  THE VEHICLE MUST BE MARKED IN THE PRESCRIBED MANNER.
8. THE VEHICLE MUST BE MARKED IN THE PRESCRIBED MANNER.
9.THE VEHICLE THAT WAS APPROVED FOR THE OPERATIONS SHALL NOT BE ALTERED WITHOUT THE GAUTENG PROVINCIAL REGULATORY ENTITYS APPROVAL.
10.A METERET TAXI MAY BE OPERATED AT A FARE NOT DETERMINED BY THE METER IF THE FARE FOR THE PARTICULAR JOURNEY IS AGREED BEFORE THE JOURNEY BEGINS.
9.THE AUTHORITY AND CONDITIONS CONTAINED HEREIN MY BE REVEIWED AT ANY TIME NOTE: THESE CONDITIONS MUST BE DISPLAYED WITHIN THE VEHICLE AT ALL TIMES 9. THE VEHICLE THAT WAS APPROVED FOR THE OPERATIONS MAY NOT BE ALTERED WITHOUT BOARD'S APPROVAL.
10. A METERED TAXI MAY BE OPERATED AT A FARE DETEREMENTED BY THE METER TE
 10. A METERED TAXI MAY BE OPERATED AT A FARE DETEREMINED BY THE METER IF THE FARE FOR THE PARTICULAR JOURNEY IS AGREED BEFORE THE JOURNEY BEGINS.
11. THE AUTHORITIES AND CONDITIONS CONTAINED HEREIN MAY BE REVIEWED AT ANY
  TIME.
 NOTE:
                              THESE CONDITIONS MUST BE DISPLAYED WITHIN THE VEHICLE
OP.8402166. (2) LUNGENI TRANSPORT SOLUTION (PTY) LTD ID NO 201317469207. (3) DISTRICT: JOHANNESBURG. POSTAL ADDRESS: 1805 B KOMA RD, MOLAPO, SOWETO, 1818. (4) NEW APPLICATION. (5) 1 X 8 PASSENGERS. (6) THE CONVEYANCE OF TAXI PASSENGERS. (7) AUTHORITY: THE CONVEYANCE OF A METERED TAXI SERVICE: NATIONAL ROUTE CODE: 2066220
 BOARD ROUTE CODE: 8966290
DESTINATION: TO ANY WHERE IN THE REPUBLIC OF SOUTH AFRICA. (THIS MUST BE IN
ACCORDANCE WITH APPLICATION MADE BEFORE THE GAUTENG PROVINCIAL REGULATORY
  ENTITY
 ORIGIN: THE OPERATOR ISALLOWED TO PICK UP FROM CORNER JORRISON AND STATION STREET IN BRAMFONTEIN JOHANNESBURG RANKING DESCRIPTION: MY STAND FOR HIRE AT A RANK AS DEFINED ABOVE AND IS
RANKING DESCRIPTION:MY STAND FOR HIRE AT A RANK AS DEFINED ABOVE AND IS AVAILABLE TIME TABLE:NOT APPLICABLE
SERVICE CONDITIONS IMPOSED BY THE GAUTENG PROVINCIAL ENTITY:

1. THIS OPERATING LICENSE IS SUBJECT TO ALL PROVISIONS OF THE NATIONALLAND TRANSPORT ACT 05 OF 2009, THE NATIONAL LAND TRANSPORT REGULATIONS OF2009, THE REGULATIONS OF GAUTENG PUBLIC TRANSPORT REGULATORY ENTITY OF 2011, NATIONAL ROAD TRAFFIC ACT 93 OF 1996, REGULATIONS IN TERMS OF THE NATIONAL ROAD TRAFFIC ACT, 1996 AND ALL THE BY -LAWS RELEVANT TO THE LOCAL AUTHORITIES WHERE THE OPERATOR OPERATES.

2. A VALID CERTIFICATE OF FITNESS (COF) MUST BE SUBMITTED TO THE GAUTENG PROVINCIAL REGULATORY ENTITY, ON AN ANNUAL BASIS THAT IS, ONE YEAR FROM DATE OF ISSUE.
 OF ISSUE.
3. THE DISTINGUISHING MARK ISSUED WITH THE OPERATING LICENCE MUST BE DISPLAYED ON THE VEHICLE AT ALL TIMES IN THE MANNER PRESCRIBED 4.6. THE OPERATOR ALLOWED TO OPERATE A PUBLIC TRANSPORT SERVICE BY MEANS OF MOTOR VEHICLE IS DESIGNED, OR LAWFULLY ADAPTED, IN COMPLIANCE WITH THE NATIONAL ROAD TRAFFIC ACT, (ACT93 OF 1996), TO CARRY FEWER THAN (05) SEATED PERSONS, INCLUDING THE DRIVER, WHERE THAT VEHICLE:

(A) IS AVAILABLE FOR HIRE BY HAILING, BY TELEPHONE OR OTHERWISE;

(B) MAY STAND FOR HIRE AT A RANK AS DEFINED ABOVE; AND

(C) IS EQUIPPED WITH A SEALED METER CALIBRATED TO THE SPECIFIC VEHICLE IN USE, IN GOOD WORKING ORDER, FOR THE PURPOSE OF DETERMINING THE FARE PAYABLE 7. METERED TAXIS MAY LEAVE THEIR DEFINED AREAS OF OPERATING IF:

> THEY CARRY THE SAME PASSENGERS TO AND FROM THEIR DESTINATIONS OF OR IF

> THE TAXI RETURNS EMPTY.

8. THE VEHICLE MUST BE MARKED IN THE PRESCRIBED MANNER.
             THE DISTINGUISHING MARK ISSUED WITH THE OPERATING LICENCE MUST BE
                 THE VEHICLE MUST BE MARKED IN THE PRESCRIBED
                                                                                                                                                                                                        MANNER.
 8. THE VEHICLE MUST BE MARKED IN THE PRESCRIBED MANNER.
9.THE VEHICLE THAT WAS APPROVED FOR THE OPERATIONS SHALL NOT BE ALTERED WITHOUT THE GAUTENG PROVINCIAL REGULATORY ENTITYS APPROVAL.
10.A METERET TAXI MAY BE OPERATED AT A FARE NOT DETERMINED BY THE METER IF THE FARE FOR THE PARTICULAR JOURNEY IS AGREED BEFORE THE JOURNEY BEGINS.
  9. THE AUTHORITY AND CONDITIONS CONTAINED HEREIN MY BE REVEIWED AT ANY TIME
                              THESE CONDITIONS MUST BE DISPLAYED WITHIN THE VEHICLE AT ALL TIMES
OP.8402167. (2) MANGWALE AM ID NO 8211155571081. (3) DISTRICT:
JOHANNESBURG. POSTAL ADDRESS: 19 GARY PLAYER, UNITAS PARK, VEREENIGING,
1930. (4) NEW APPLICATION. (5) 1 X 0 PASSENGERS. (6) THE CONVEYANCE OF
OWN GOODS. (7) AUTHORITY:
THE CONVEYANCE OF A METERED TAXI SERVICE:
NATIONAL ROUTE CODE:
BOARD ROUTE CODE:
BOARD ROUTE CODE: 8966290
DESTINATION: TO ANY WHERE IN THE REPUBLIC OF SOUTH AFRICA. (THIS MUST BE IN
ACCORDANCE WITH APPLICATION MADE BEFORE THE GAUTENG PROVINCIAL REGULATORY
 ENTITY.
```

ORIGIN: THE OPERATOR ISALLOWED TO PICK UP FROM CORNER JORRISON AND STATION

STREET IN BRAAMFOTEIN GAUTENG RANKING DESCRIPTION: MY STAND FOR HIRE AT A RANK AS DEFINED ABOVE AND IS AVAILABLE TIME TABLE : NOT APPLICABLE

- SERVICE CONDITIONS IMPOSED BY THE GAUTENG PROVINCIAL ENTITY:
- SERVICE CONDITIONS IMPOSED BY THE GAUTENG PROVINCIAL ENTITY:

 1. THIS OPERATING LICENSE IS SUBJECT TO ALL PROVISIONS OF THE NATIONALLAND TRANSPORT ACT 05 OF 2009, THE NATIONAL LAND TRANSPORT REGULATIONS OF 2009, THE REGULATIONS OF GAUTENG PUBLIC TRANSPORT REGULATORY ENTITY OF 2011, NATIONAL ROAD TRAFFIC ACT 93 OF 1996, REGULATIONS IN TERMS OF THE NATIONAL ROAD TRAFFIC ACT, 1996 AND ALL THE BY -LAWS RELEVANT TO THE LOCAL AUTHORITIES WHERE THE OPERATOR OPERATES.

 2. A VALID CERTIFICATE OF FITNESS (COF) MUST BE SUBMITTED TO THE GAUTENG PROVINCIAL REGULATORY ENTITY, ON AN ANNUAL BASIS THAT IS, ONE YEAR FROM DATE OF ISSUE
- OF ISSUE.
- OF ISSUE.

 3. THE DISTINGUISHING MARK ISSUED WITH THE OPERATING LICENCE MUST BE DISPLAYED ON THE VEHICLE AT ALL TIMES IN THE MANNER PRESCRIBED 4.6. THE OPERATOR ALLOWED TO OPERATE A PUBLIC TRANSPORT SERVICE BY MEANS OF MOTOR VEHICLE IS DESIGNED, OR LAWFULLY ADAPTED, IN COMPLIANCE WITH THE NATIONAL ROAD TRAFFIC ACT, (ACT93 OF 1996), TO CARRY FEWER THAN (05) SEATED PERSONS, INCLUDING THE DRIVER, WHERE THAT VEHICLE:

 (A) IS AVAILABLE FOR HIRE BY HAILING, BY TELEPHONE OR OTHERWISE;

 (B) MAY STAND FOR HIRE AT A RANK AS DEFINED ABOVE; AND

 (C) IS EQUIPPED WITH A SEALED METER CALIBRATED TO THE SPECIFIC VEHICLE IN USE, IN GOOD WORKING ORDER, FOR THE PURPOSE OF DETERMINING THE FARE PAYABLE 7. METERED TAXIS MAY LEAVE THEIR DEFINED AREAS OF OPERATING IF:

 > THEY CARRY THE SAME PASSENGERS TO AND FROM THEIR DESTINATIONS OF OR IF

- > THEY CARRY THE SAME PASSENGERS TO AND FROM THEIR DESTINATIONS OF OR IF
 > THE TAXI RETURNS EMPTY.

 3. THE VEHICLE MUST BE MARKED IN THE PRESCRIBED MANNER.

- 8. THE VEHICLE MUST BE MARKED IN THE PRESCRIBED MANNER.
 9. THE VEHICLE THAT WAS APPROVED FOR THE OPERATIONS SHALL NOT BE ALTERED WITHOUT THE GAUTENG PROVINCIAL REGULATORY ENTITYS APPROVAL.
 10.A METERET TAXI MAY BE OPERATED AT A FARE NOT DETERMINED BY THE METER IF THE FARE FOR THE PARTICULAR JOURNEY IS AGREED BEFORE THE JOURNEY BEGINS. 9. THE AUTHORITY AND CONDITIONS CONTAINED HEREIN MY BE REVEIWED AT ANY NOTE: THESE CONDITIONS MUST BE DISPLAYED WITHIN THE VEHICLE AT ALL TIMES 9. THE VEHICLE THAT WAS APPROVED FOR THE OPERATIONS MAY NOT BE ALTERED WITHOUT BOARD'S APPROVAL.
- 10. A METERED TAXI MAY BE OPERATED AT A FARE DETEREMINED BY THE METER IF THE FARE FOR THE PARTICULAR JOURNEY IS AGREED BEFORE THE JOURNEY BEGINS.
 11. THE AUTHORITIES AND CONDITIONS CONTAINED HEREIN MAY BE REVIEWED AT ANY TIME.
- NOTE: THESE CONDITIONS MUST BE DISPLAYED WITHIN THE VEHICLE
- OP.8402191. (2) NKOMO KM ID NO 7405076004088. POSTAL ADDRESS: 2072 CADMIUM LANE, EXTENTION 26, CLAYVILLE OLIFANTSFONTEIN, 1666. (4) TRANSFER OF PERMIT, PERMIT NO. 7096446/0 FROM SIKHWENI MS (23 X PASSENGERS, DISTRICT: JOHANNESBURG). (7) AUTHORITY AS IN LAST MENTIONED PERMIT(S).

PORT ELIZABETH

Address to which representations must be submitted: The Secretary, Local Road Transportation Board, Private Bag X6010, Port Elizabeth, 6056, and the respective applicant.

Adres waarheen vertoë gerig moet word: Die Sekretaris, Plaaslike Padvervoerraad, Privaat Sak X6010, Port Elizabeth, 6056, en die betrokke applikant.

Full particulars in respect of each application are open to inspection at the Local Road Transportation Board's office.

Volle besonderhede ten opsigte van elke aansoek lê ter insae by die Plaaslike Padvervoerraad se kantoor.

GGECWD237

1) AOECWDLB11092) MPELEKI ENOCH NDYOKO 3701017623083

3) 13 MAKI STREET, ZWIDE, PORT ELIZABETH, 6201 PORT ELIZABETH AND DISTRICTS TAXI ASSOCIATION

4) not available New OI

6) PORT ELIZABETH AND DISTRICTS TAXI ASSOCIATION 801 CORNER HOUSE, MAIN STREET, PORT ELIZABETH, 5) 1 x 15 (Seating) Gazette Number: GGECWD237 (13 Nov 2015)

7.1.) Proposed List of Routes

7.1.1.) Minibus taxi-type service

7.1.1.1. Njoli Square (Nelson Mandela Rural) (Origin), Griffin Street Taxi Rank (Port Elizabeth) (Destination) ecbrcwd021(3209UO320AG900045298)From Njoli Square, Kwazakhele along Njoli Rd into Ntshekisa Str into

Govan Mbeki Ave to Griffen Str Taxi Rank and return via Holland Str into Govan Mbeki Ave onto Settlers Freeway into Burman Road into Old Grahamstown Rd into Ferguson via Mendi Rd into Ngesi str into Ntshekisa Rd into Njoli Road to Njoli Square, Kwazakhele.

- 7.1.1.2. Griffin Street Taxi Rank (Port Elizabeth) (Origin), East London (Destination) ecbrcwd055(320AG931004U10045358)From Griffen Str taxi rank Holland Str into Govan Mbeki Avenue onto Settlers Freeway, N2 north via Colchester, via Grahamstown, via Beaufort Street taxi rank (drop off) via Peddie taxi rank (drop off) to Cathcart Str taxi rank, King William's Town (pick up & drop off) proceed onto N2 to Mdantsane, Qumza High Way taxi rank, East London (pick up & drop off) and return via the same route.
- 7.1.1.3. NJOLI (Kwazakhele) (Origin), Siwalala Taxi Rank (Destination) ecbrcwd057(332GEE30014I10045360)From Singlemen's Quarters taxi rank, Njoli Rd, Kwazakhele into Ntshekisa Str into Ferguson Rd into old Grahamstown rd onto N2 via Nanaga via Grahamstown via Peddie via King William's Town via Komga via Butterworth (drop off) via Idutywa (drop off), via Umtata Main rank, York rd (pick up & drop off) and return via the same route.
- 7.1.1.4. Griffin Street Taxi Rank (Port Elizabeth) (Origin), Humansdorp (Destination) ecbrcwd062(320AG931008810045366)From Griffin Str taxi rank Holland Str into Govan Mbeki Ave onto Settlers Freeway, onto N2 via R330 to Hankey Main Rd taxi rank (pick up & drop off) proceed R330 to Meerblock taxi rank, Jeffreys Bay (pick up & drop off) back onto R330 onto R102 to Humansdorp taxi rank (pick up & drop off) and return via R102 onto N2 to Griffen Str taxi rank, Port Elizabeth.
- 7.1.1.5. GOVAN MBEKI (PE-Central) (Origin), UPE (Urban) (Nelson Mandela Rural) (Destination) ecbrcwd042(332AG83209UN00045342)From Griffen str taxi rank, Holland Str into Govan Mbeki Ave onto Settlers freeway into Humewood Dr into 2nd Ave into College Campus, into 3rd Ave into Erasmus dr into Admirelity Dr into University Drive and turn at UPE Entrance and return via the same route.
- 7.1.1.6. DURBAN (Korsten) (Origin), St. Albans Prison (Nelson Mandela Rural) (Destination) ecbrcwd048(332AQQ32001O00045351)From Durban rd taxi rank, Korsten into Kempston rd into Bird Dr into Cape Rd to St. Albans Prison taxi rank and return via the same route.
- 7.1.1.7. Soweto-on-Sea (Nelson Mandela Rural) (Origin), DURBAN (Korsten) (Destination) ecbrcwd026(3200D9332AQQ00045304)From Soweto taxi rank, Johnson Rd, Zwide along Johnson Road into Koyana Str into Spondo Str into Uitenhage Rd into Chase Str into Keeton Str into Lindsay Rd into Standford Rd into Durban Rd taxi rank, Korsten and return via the same route.
- 7.1.1.8. NU6 Motherwell (Nelson Mandela Rural) (Origin), Griffin Street Taxi Rank (Port Elizabeth) (Destination) ecbrcwd038(3209UR320AG900045315)From NU6 taxi rank, Weza Str, Motherwell into Nzunga Str onto M17 into old Grahamstown Rd through Swartkops, onto N2 freeway through to Griffen Str taxi rank and return via M17 into Nzunga Str into Weza Str into Nyara str into Kaulela Str into Tyityaba Str into Nkcembe Str to Xhama str taxi rank, N12, Motherwell.

1) AOECWDLB11092) DALUXOLO ATTWELL PASIWE 7309095402085 42

3) 44 ROCHESTER STR, ALGOA PARK, PORT ELIZABETH, 6001

5) 1 x 36 (Seating)

4) not available New OL

Gazette Number: GGECWD237 (13 Nov 2015)

7.1.) Proposed List of Routes

7.1.1.) Charter service

7.1.1.1. Nelson Mandela Metropolitan area (Origin), Nelson Mandela Metropolitan area (Destination) -ECBRCWDCHART001(3100P03100P000128167)FROM POINTS SITUATED WITHIN THE NELSON MANDELA METROPOLITAN AREA OF PORT ELIZABETH TO POINTS SITUATED WITHIN THE REPUBLIC OF SOUTH AFRICA AND RETURN.

1

1) AOECWDLB11092) DALUXOLO ATTWELL PASIWE 43 7309095402085

4) not available New OI

3) 44 ROCHESTER STR, ALGOA PARK, PORT ELIZABETH, 6001

5) 1 x 63 (Seating)

Gazette Number: GGECWD237 (13 Nov 2015)

7.1.) Proposed List of Routes

7.1.1.) Charter service

7.1.1.1. Nelson Mandela Metropolitan area (Origin), Nelson Mandela Metropolitan area (Destination) -ECBRCWDCHART001(3100P03100P000128167)FROM POINTS SITUATED WITHIN THE NELSON MANDELA METROPOLITAN AREA OF PORT ELIZABETH TO POINTS SITUATED WITHIN THE REPUBLIC OF SOUTH AFRICA AND RETURN.

1) AOECWDLB11092) DALUXOLO ATTWELL PASIWE 44

7309095402085

4) not available New OL

6)

3) 44 ROCHESTER STR, ALGOA PARK, PORT

ELIZABETH, 6001

5) 1 x 65 (Seating)

Gazette Number: GGECWD237 (13 Nov 2015)

7.1.) Proposed List of Routes

7.1.1.) Charter service

7.1.1.1. Nelson Mandela Metropolitan area (Origin), Nelson Mandela Metropolitan area (Destination) -ECBRCWDCHART001(3100P03100P000128167)FROM POINTS SITUATED WITHIN THE NELSON MANDELA METROPOLITAN AREÀ OF PORT ELIZABETH TO POINTS SITUATED WITHIN THE REPUBLIC OF SOUTH AFRICA AND RETURN.

1) AOECWDLB11092) CASSIUS RICARDO VERHOOG 53 7601105184087

3) 20 MULLEIN CRESCENT, EXT 30 BETHESDORP, PORT ELIZABETH, 6059 NORWICH LONG DISTANCE TAXI ASSOCIATION

5) 1 x 15 (Seating) 4) not available New OL

6) NORWICH LONG DISTANCE TAXI ASSOCIATION PO BOX Gazette Number: GGECWD237 (13 Nov 2015) 22078, MAIN STREET, PORT ELIZABETH, 6001

7.1.) Proposed List of Routes

7.1.1.) Minibus taxi-type service

- 7.1.1.1. Norwich (Nelson Mandela Rural) (Origin), East London Taxi City Rank (Destination) ecbrcwd204(3209UM30013F10045595)From Norwich Taxi Rank into Strand Str into Victoria Quay into Manchester Str. into Govan Mbeki Ave, onto N2 north via Colchester, Grahamstown, Peddie, King William's Town to East London City Taxi Rank (drop off only) and return via the same route.
- 7.1.1.2. Norwich (Nelson Mandela Rural) (Origin), East London Taxi City Rank (Destination) ecbrcwd205(3209UM30013F10045596)From Norwich Taxi Rank into Strand Str into Victoria Quay into Manchester Str, into Govan Mbeki Ave, onto N2 north via Colchester, Alexandria, Port Alfred to East London City Taxi Rank (drop off only) and return via the same route.
- 7.1.1.3. Norwich (Nelson Mandela Rural) (Origin), Upington (Destination) ecbrcwd206(3209UM9100LS10045598)From Norwich Taxi Rank into Strand Str into Victoria Quay into Manchester Str, into Govan Mbeki Ave, to Uitenhage Rd into Despatch then via Constitution taxi rank, Uitenhage, via Springbok str, Jansenville (R75)(pick up & drop off), via taxi rank on corner of Narsing & Snowdrop Str, Graaff-Reinet (R63), via Middelburg station(N9) via De Aar station (N10), via Britstown (N10), via Prieska (N10), to Good Hope taxi rank, Upington (pick up & drop off) and return via the same route.
- 7.1.1.4. Norwich (Nelson Mandela Rural) (Origin), Cape Town CBD (City of Cape Town) (Destination) ecbrcwd199(3209UM4209SS10045588)From Norwich Taxi Rank into Strand Str into Victoria Quay, into Manchester Str, into Govan Mbeki Ave into Mount Rd onto the N2, via Humansdorp Taxi Rank (drop off & pick up) via the New Horizons taxi rank, Plettenberg Bay (drop off & pick up) via Knysna Taxi Rank in Nelson Street (drop off & pick up) via Norwich Taxi Rank, St. Marks Square, George (pick up & drop off) via Mossel Bay Taxi rank in Bill Jeffrey Dr (pick up & drop off) to Belhar taxi rank on the corner of Alabama & Hanover Str, Cape Town (pick up & drop off) and return via the same
- 7.1.1.5. Norwich (Nelson Mandela Rural) (Origin), Walmer (Nelson Mandela Rural) (Destination) ecbrcwd198(3209UM3200CH00045586)From Norwich rank along Strand Str into Baakens str into Whites str into Rink str into Cape rd into William Moffet rd into Walmer main rd into 6th ave into De Villiers str into 5th ave into Hugh rd into Walmer rd onto M9 into Strand str to Norwich taxi rank.
- 7.1.1.6. Norwich (Nelson Mandela Rural) (Origin), Greenacres (Nelson Mandela Rural) (Destination) -

- ecbrcwd197(3209UM3209PF00045585)From Norwich rank along Strand Str into Baakens str into Whites str into Rink str into Cape rd into Hospitaal str into Buckingham str into Mount rd into Cape rd into Greyville str into Rink str to Greenacres taxi rank and return via the same route.
- 7.1.1.7. Norwich (Nelson Mandela Rural) (Origin), Missionvale (Nelson Mandela Rural) (Destination) ecbrcwd196(3209UM32007W00045584)From Norwich rank along Strand Str into Russell Rd into Govan Mbeki Ave into
 Uitenhage Rd into Commercial Rd into Uitenhage Rd into Dyke Rd into Rottingdean Rd into St. Leonards Rd into Dyke
 Road into Old Bethelsdorp Rd into Old Uitenhage Rd (Missionvale) to bus shelters at Vista University and return via the
 same route.
- 7.1.1.8. Norwich (Nelson Mandela Rural) (Origin), Seaview (Seaview) (Destination) ecbrcwd195(3209UM32001J00045583)From Norwich rank along Strand Str into M9 into Walmer Boulevard into Fifth Ave, into Villiers Rd into Sixth Ave into Main Rd (Walmer) into 17th Ave into Harold Str (Charlo) into Walter Rd into Buffelsfontein Rd (Mount Pleasant) into Seaview Rd into Old Seaview Road Bus shelters and return via the same route.
- 7.1.1.9. Norwich (Nelson Mandela Rural) (Origin), Uitenhage (Destination) ecbrcwd194(3209UM3100L900045581)From Norwich rank along Strand Street into Russell Rd, into Govan Mbeki Ave, Along Commercial Rd, into Uitenhage Rd, into Dyke Rd, into Old Uitenhage Rd, into Constitution rank, Uitenhage and return via the same route.
- 7.1.1.1 Norwich (Nelson Mandela Rural) (Origin), Forest Hill (Nelson Mandela Rural) (Destination) ecbrcwd193(3209UM3200CR00045580)From Norwich rank along Strand Street into Walmer Boulevard into Mitchell Str, along Forest Hill Drive until end at bus shelters and return via the same route.
- 7.1.1.1 Norwich (Nelson Mandela Rural) (Origin), UPE (Urban) (Nelson Mandela Rural) (Destination) ecbrcwd192(3209UM3209UN00045579)From Norwich rank along Strand Str into Humewood Dr right on 2nd Avenue, into College Campus into 3rd Avenue, into Erasmus Dr into Admirelity Dr into University Dr turn into rank at UPE and return via the same route.
- 7.1.1.1 Norwich (Nelson Mandela Rural) (Origin), UPE (Urban) (Nelson Mandela Rural) (Destination) ecbrcwd191(3209UM3209UN00045578)From Norwich rank along Strand Str into Humewood Dr into Admirelity Dr into University dr and turn into rank at UPE and return via the same route.
- 7.1.1.1 Norwich (Nelson Mandela Rural) (Origin), Cradock (Destination) ecbrcwd203(3209UM31003H10045594)From Norwich Taxi Rank into Strand Str into Victoria Quay into Manchester Str, into Govan Mbeki Ave onto N2 via Colchester, via Paterson rank (pick up & drop off), via Cookhouse Station (pick up & drop off) via Norwich Long Distance Taxi Rank, Francis Str, Somerset East (pick up & drop off) to Beeren Str taxi rank, Cradock (pick up & drop off) and return via the same route.
- 7.1.1.1 Norwich (Nelson Mandela Rural) (Origin), Aberdeen (Destination) ecbrcwd201(3209UM31000110045591)From Norwich Taxi Rank into Strand Str into Victoria Quay, into Manchester Str, into Govan Mbeki Aven into Commercial Rd into Uitenhage Rd via Constitution taxi rank, Uitenhage (pick up & drop off) via Glenconnor (R75) via Springbok Str, Jansenville (pick up & drop off) via taxi rank on corner of Narsing & Snowdrop Str, Graaff-Reinet (pick up & drop off) via the N9 to Jones Str, Aberdeen (pick up & drop off) and return via the same route.
- 7.1.1.1 Norwich (Nelson Mandela Rural) (Origin), Middelburg EC (Destination) ecbrcwd202(3209UM3100DM10045592)From Norwich Taxi Rank into Strand Str into Victoria Quay into Manchester Str, into Govan Mbeki Ave via Uitenhage Rd to Despatch, Constitution taxi rank, Uitenhage (pick up & drop off), Glenconnor (R75), via Springbok Str, Jansenville (pick up & drop off) via taxi rank on corner of Narsing & Snowdrop Str, Graaff-Reinet (pick up & drop off) onto N9 to Middelburg Station (pick up & drop off) and return via the same route.
- 7.1.1.1 Norwich (Nelson Mandela Rural) (Origin), Cape Town CBD (City of Cape Town) (Destination) ecbrcwd200(3209UM4209SS10045590)From Norwich taxi rank into Strand Str into Victoria Quay, into Manchester Str, into Govan Mbeki Ave into Mount Rd, onto the N2 via Kareedouw (pick up & drop off) via Canvada Str bus shelters, Joubertina (pick up & drop off) via Krakeel via Louterwater (pick up & drop off) via Misgund (pick up & drop off) via Haarlem (pick up & drop off) via Avontuur (pick up & drop off) via Uniondale (R62) (pick up & drop off) via De Rust (R339) (pick up & drop off) via Dysselsdorp (N12) via Springbok Avenue Circle, Oudtshoorn (pick up & drop off) via Calitzdorp (R62) via Ladismith via Barrydale via Montagu via Ashton (N15) via Robertson via Worcester (N1) via Paarl to Belhar taxi rank on the corner of Alabama & Hanover Str, Cape Town (pick up & drop off) and return via the same route.
- 7.1.1.1 Norwich (Nelson Mandela Rural) (Origin), Graaff-Reinet (Destination) ecbrcwd208(3209UM31006B10045606)From Norwich Taxi Rank into Strand Str into Victoria Quay into Manchester Str, Into Govan Mbeki Ave onto N2 North via Colchester via Paterson rank (pick up & drop off)(N10) via Cookhouse station (pick up & drop off) via Francis Str taxi rank, Somerset East (pick up & drop off) via Pearston (pick up & drop off) to taxi rank on corner of Narsing & Snowdrop Str, Graaff-Reinet (pick up & drop off) and return via Jansenville, Glenconnor, Uitenhage to Strand Str, Port Elizabeth.
- 1) AOECWDLB11092) FR ANDREWS 7310225237086 55
- 3) 105B NORTHRIDGE, PIGEON STREET, COTSWOLD, PORT ELIZABETH, 6025 NORWICH LONG DISTANCE TAXI ASSOCIATION

- 4) not available New OL 5) 1 x 15 (Seating)
- 6) NORWICH LONG DISTANCE TAXI ASSOCIATION PO BOX Gazette Number: GGECWD237 (13 Nov 2015) 22078, MAIN STREET, PORT ELIZABETH, 6001
- 7.1.) Proposed List of Routes
- 7.1.1.) Minibus taxi-type service
- 7.1.1.1. Norwich (Nelson Mandela Rural) (Origin), UPE (Urban) (Nelson Mandela Rural) (Destination) ecbrcwd191(3209UM3209UN00045578)From Norwich rank along Strand Str into Humewood Dr into Admirelity Dr into University dr and turn into rank at UPE and return via the same route.
- 7.1.1.2. Norwich (Nelson Mandela Rural) (Origin), UPE (Urban) (Nelson Mandela Rural) (Destination) ecbrcwd192(3209UM3209UN00045579)From Norwich rank along Strand Str into Humewood Dr right on 2nd Avenue, into College Campus into 3rd Avenue, into Erasmus Dr into Admirelity Dr into University Dr turn into rank at UPE and return via the same route.
- 7.1.1.3. Norwich (Nelson Mandela Rural) (Origin), Forest Hill (Nelson Mandela Rural) (Destination) ecbrcwd193(3209UM3200CR00045580)From Norwich rank along Strand Street into Walmer Boulevard into Mitchell Str, along Forest Hill Drive until end at bus shelters and return via the same route.
- 7.1.1.4. Norwich (Nelson Mandela Rural) (Origin), Uitenhage (Destination) ecbrcwd194(3209UM3100L900045581)From Norwich rank along Strand Street into Russell Rd, into Govan Mbeki Ave, Along Commercial Rd, into Uitenhage Rd, into Dyke Rd, into Old Uitenhage Rd, into Constitution rank, Uitenhage and return via the same route.
- 7.1.1.5. Norwich (Nelson Mandela Rural) (Origin), Seaview (Seaview) (Destination) ecbrcwd195(3209UM32001J00045583)From Norwich rank along Strand Str into M9 into Walmer Boulevard into Fifth Ave, into Villiers Rd into Sixth Ave into Main Rd (Walmer) into 17th Ave into Harold Str (Charlo) into Walter Rd into Buffelsfontein Rd (Mount Pleasant) into Seaview Rd into Old Seaview Road Bus shelters and return via the same route.
- 7.1.1.6. Norwich (Nelson Mandela Rural) (Origin), Missionvale (Nelson Mandela Rural) (Destination) ecbrcwd196(3209UM32007W00045584)From Norwich rank along Strand Str into Russell Rd into Govan Mbeki Ave into Uitenhage Rd into Commercial Rd into Uitenhage Rd into Dyke Rd into Rottingdean Rd into St. Leonards Rd into Dyke Road into Old Bethelsdorp Rd into Old Uitenhage Rd (Missionvale) to bus shelters at Vista University and return via the same route.
- 7.1.1.7. Norwich (Nelson Mandela Rural) (Origin), Greenacres (Nelson Mandela Rural) (Destination) ecbrcwd197(3209UM3209PF00045585)From Norwich rank along Strand Str into Baakens str into Whites str into Rink str into Cape rd into Hospitaal str into Buckingham str into Mount rd into Cape rd into Greyville str into Rink str to Greenacres taxi rank and return via the same route.
- 7.1.1.8. Norwich (Nelson Mandela Rural) (Origin), Upington (Destination) ecbrcwd206(3209UM9100LS10045598)From Norwich Taxi Rank into Strand Str into Victoria Quay into Manchester Str, into Govan Mbeki Ave, to Uitenhage Rd into Despatch then via Constitution taxi rank, Uitenhage, via Springbok str, Jansenville (R75)(pick up & drop off), via taxi rank on corner of Narsing & Snowdrop Str, Graaff-Reinet (R63), via Middelburg station(N9) via De Aar station (N10), via Britstown (N10), via Prieska (N10), to Good Hope taxi rank, Upington (pick up & drop off) and return via the same route.
- 7.1.1.9. Norwich (Nelson Mandela Rural) (Origin), Walmer (Nelson Mandela Rural) (Destination) ecbrcwd198(3209UM3200CH00045586)From Norwich rank along Strand Str into Baakens str into Whites str into Rink str into Cape rd into William Moffet rd into Walmer main rd into 6th ave into De Villiers str into 5th ave into Hugh rd into Walmer rd onto M9 into Strand str to Norwich taxi rank.
- 7.1.1.1 Norwich (Nelson Mandela Rural) (Origin), Cape Town CBD (City of Cape Town) (Destination) ecbrcwd199(3209UM4209SS10045588)From Norwich Taxi Rank into Strand Str into Victoria Quay, into Manchester Str, into Govan Mbeki Ave into Mount Rd onto the N2, via Humansdorp Taxi Rank (drop off & pick up) via the New Horizons taxi rank, Plettenberg Bay (drop off & pick up) via Knysna Taxi Rank in Nelson Street (drop off & pick up) via Norwich Taxi Rank, St. Marks Square, George (pick up & drop off) via Mossel Bay Taxi rank in Bill Jeffrey Dr (pick up & drop off) to Belhar taxi rank on the corner of Alabama & Hanover Str, Cape Town (pick up & drop off) and return via the same route.
- 7.1.1.1 Norwich (Nelson Mandela Rural) (Origin), Cape Town CBD (City of Cape Town) (Destination) ecbrcwd200(3209UM4209SS10045590)From Norwich taxi rank into Strand Str into Victoria Quay, into Manchester Str, into Govan Mbeki Ave into Mount Rd, onto the N2 via Kareedouw (pick up & drop off) via Canvada Str bus shelters, Joubertina (pick up & drop off) via Krakeel via Louterwater (pick up & drop off) via Misgund (pick up & drop off) via Haarlem (pick up & drop off) via Avontuur (pick up & drop off) via Uniondale (R62) (pick up & drop off) via De Rust (R339) (pick up & drop off) via Dysselsdorp (N12) via Springbok Avenue Circle, Oudtshoorn (pick up & drop off) via Calitzdorp (R62) via Ladismith via Barrydale via Montagu via Ashton (N15) via Robertson via Worcester (N1) via Paarl to Belhar taxi rank on the corner of Alabama & Hanover Str, Cape Town (pick up & drop off) and return via the same route.
- 7.1.1.1 Norwich (Nelson Mandela Rural) (Origin), Aberdeen (Destination) ecbrcwd201(3209UM31000110045591)From Norwich Taxi Rank into Strand Str into Victoria Quay, into Manchester Str, into Govan Mbeki Aven into Commercial Rd into

- Uitenhage Rd via Constitution taxi rank, Uitenhage (pick up & drop off) via Glenconnor (R75) via Springbok Str, Jansenville (pick up & drop off) via taxi rank on corner of Narsing & Snowdrop Str, Graaff-Reinet (pick up & drop off) via the N9 to Jones Str, Aberdeen (pick up & drop off) and return via the same route.
- 7.1.1.1 Norwich (Nelson Mandela Rural) (Origin), Middelburg EC (Destination) ecbrcwd202(3209UM3100DM10045592)From Norwich Taxi Rank into Strand Str into Victoria Quay into Manchester Str, into Govan Mbeki Ave via Uitenhage Rd to Despatch, Constitution taxi rank, Uitenhage (pick up & drop off), Glenconnor (R75), via Springbok Str, Jansenville (pick up & drop off) via taxi rank on corner of Narsing & Snowdrop Str, Graaff-Reinet (pick up & drop off) onto N9 to Middelburg Station (pick up & drop off) and return via the same route.
- 7.1.1.1 Norwich (Nelson Mandela Rural) (Origin), Cradock (Destination) ecbrcwd203(3209UM31003H10045594)From Norwich Taxi Rank into Strand Str into Victoria Quay into Manchester Str, into Govan Mbeki Ave onto N2 via Colchester, via Paterson rank (pick up & drop off), via Cookhouse Station (pick up & drop off) via Norwich Long Distance Taxi Rank, Francis Str, Somerset East (pick up & drop off) to Beeren Str taxi rank, Cradock (pick up & drop off) and return via the same route.
- 7.1.1.1 Norwich (Nelson Mandela Rural) (Origin), East London Taxi City Rank (Destination) ecbrcwd204(3209UM30013F10045595)From Norwich Taxi Rank into Strand Str into Victoria Quay into Manchester Str, into Govan Mbeki Ave, onto N2 north via Colchester, Grahamstown, Peddie, King William's Town to East London City Taxi Rank (drop off only) and return via the same route.
- 7.1.1.1 Norwich (Nelson Mandela Rural) (Origin), East London Taxi City Rank (Destination) ecbrcwd205(3209UM30013F10045596)From Norwich Taxi Rank into Strand Str into Victoria Quay into Manchester Str, into Govan Mbeki Ave, onto N2 north via Colchester, Alexandria, Port Alfred to East London City Taxi Rank (drop off only) and return via the same route.
- 7.1.1.1 Norwich (Nelson Mandela Rural) (Origin), Graaff-Reinet (Destination) ecbrcwd208(3209UM31006B10045606)From Norwich Taxi Rank into Strand Str into Victoria Quay into Manchester Str, Into Govan Mbeki Ave onto N2 North via Colchester via Paterson rank (pick up & drop off)(N10) via Cookhouse station (pick up & drop off) via Francis Str taxi rank, Somerset East (pick up & drop off) via Pearston (pick up & drop off) to taxi rank on corner of Narsing & Snowdrop Str, Graaff-Reinet (pick up & drop off) and return via Jansenville, Glenconnor, Uitenhage to Strand Str, Port Elizabeth.
- 1) AOECWDLB11092) R VERHOOG 7609010021088 56
- 3) 20 MULLEIN CRESCENT, BETHELDORP, PORT ELIZABETH, 6059 NORWICH LONG DISTANCE TAXI ASSOCIATION

4) not available New OL

- 5) 1 x 15 (Seating)
- 6) NORWICH LONG DISTANCE TAXI ASSOCIATION PO BOX Gazette Number: GGECWD237 (13 Nov 2015) 22078, MAIN STREET, PORT ELIZABETH, 6001
- 7.1.) Proposed List of Routes
- 7.1.1.) Minibus taxi-type service
- 7.1.1.1. Norwich (Nelson Mandela Rural) (Origin), UPE (Urban) (Nelson Mandela Rural) (Destination) ecbrcwd191(3209UM3209UN00045578)From Norwich rank along Strand Str into Humewood Dr into Admirelity Dr into University dr and turn into rank at UPE and return via the same route.
- 7.1.1.2. Norwich (Nelson Mandela Rural) (Origin), UPE (Urban) (Nelson Mandela Rural) (Destination) ecbrcwd192(3209UM3209UN00045579)From Norwich rank along Strand Str into Humewood Dr right on 2nd Avenue, into College Campus into 3rd Avenue, into Erasmus Dr into Admirelity Dr into University Dr turn into rank at UPE and return via the same route.
- 7.1.1.3. Norwich (Nelson Mandela Rural) (Origin), Forest Hill (Nelson Mandela Rural) (Destination) ecbrcwd193(3209UM3200CR00045580)From Norwich rank along Strand Street into Walmer Boulevard into Mitchell Str, along Forest Hill Drive until end at bus shelters and return via the same route.
- 7.1.1.4. Norwich (Nelson Mandela Rural) (Origin), Uitenhage (Destination) ecbrcwd194(3209UM3100L900045581)From Norwich rank along Strand Street into Russell Rd, into Govan Mbeki Ave, Along Commercial Rd, into Uitenhage Rd, into Dyke Rd, into Old Uitenhage Rd, into Constitution rank, Uitenhage and return via the same route.
- 7.1.1.5. Norwich (Nelson Mandela Rural) (Origin), Seaview (Seaview) (Destination) ecbrcwd195(3209UM32001J00045583)From Norwich rank along Strand Str into M9 into Walmer Boulevard into Fifth Ave, into Villiers Rd into Sixth Ave into Main Rd (Walmer) into 17th Ave into Harold Str (Charlo) into Walter Rd into Buffelsfontein Rd (Mount Pleasant) into Seaview Rd into Old Seaview Road Bus shelters and return via the same route.
- 7.1.1.6. Norwich (Nelson Mandela Rural) (Origin), Missionvale (Nelson Mandela Rural) (Destination) ecbrcwd196(3209UM32007W00045584)From Norwich rank along Strand Str into Russell Rd into Govan Mbeki Ave into Uitenhage Rd into Commercial Rd into Uitenhage Rd into Dyke Rd into Rottingdean Rd into St. Leonards Rd into Dyke Road into Old Bethelsdorp Rd into Old Uitenhage Rd (Missionvale) to bus shelters at Vista University and return via the

same route.

- 7.1.1.7. Norwich (Nelson Mandela Rural) (Origin), Greenacres (Nelson Mandela Rural) (Destination) ecbrcwd197(3209UM3209PF00045585)From Norwich rank along Strand Str into Baakens str into Whites str into Rink str into Cape rd into Hospitaal str into Buckingham str into Mount rd into Cape rd into Greyville str into Rink str to Greenacres taxi rank and return via the same route.
- 7.1.1.8. Norwich (Nelson Mandela Rural) (Origin), Walmer (Nelson Mandela Rural) (Destination) ecbrcwd198(3209UM3200CH00045586)From Norwich rank along Strand Str into Baakens str into Whites str into Rink str into Cape rd into William Moffet rd into Walmer main rd into 6th ave into De Villiers str into 5th ave into Hugh rd into Walmer rd onto M9 into Strand str to Norwich taxi rank
- 7.1.1.9. Norwich (Nelson Mandela Rural) (Origin), Cape Town CBD (City of Cape Town) (Destination) ecbrcwd199(3209UM4209SS10045588)From Norwich Taxi Rank into Strand Str into Victoria Quay, into Manchester Str, into Govan Mbeki Ave into Mount Rd onto the N2, via Humansdorp Taxi Rank (drop off & pick up) via the New Horizons taxi rank, Plettenberg Bay (drop off & pick up) via Knysna Taxi Rank in Nelson Street (drop off & pick up) via Norwich Taxi Rank, St. Marks Square, George (pick up & drop off) via Mossel Bay Taxi rank in Bill Jeffrey Dr (pick up & drop off) to Belhar taxi rank on the corner of Alabama & Hanover Str, Cape Town (pick up & drop off) and return via the same route
- 7.1.1.1 Norwich (Nelson Mandela Rural) (Origin), Cape Town CBD (City of Cape Town) (Destination) ecbrcwd200(3209UM4209SS10045590)From Norwich taxi rank into Strand Str into Victoria Quay, into Manchester Str, into Govan Mbeki Ave into Mount Rd, onto the N2 via Kareedouw (pick up & drop off) via Canvada Str bus shelters, Joubertina (pick up & drop off) via Krakeel via Louterwater (pick up & drop off) via Misgund (pick up & drop off) via Haarlem (pick up & drop off) via Avontuur (pick up & drop off) via Uniondale (R62) (pick up & drop off) via De Rust (R339) (pick up & drop off) via Dysselsdorp (N12) via Springbok Avenue Circle, Oudtshoorn (pick up & drop off) via Calitzdorp (R62) via Ladismith via Barrydale via Montagu via Ashton (N15) via Robertson via Worcester (N1) via Paarl to Belhar taxi rank on the corner of Alabama & Hanover Str, Cape Town (pick up & drop off) and return via the same route.
- 7.1.1.1 Norwich (Nelson Mandela Rural) (Origin), Aberdeen (Destination) ecbrcwd201(3209UM31000110045591)From Norwich Taxi Rank into Strand Str into Victoria Quay, into Manchester Str, into Govan Mbeki Aven into Commercial Rd into Uitenhage Rd via Constitution taxi rank, Uitenhage (pick up & drop off) via Glenconnor (R75) via Springbok Str, Jansenville (pick up & drop off) via taxi rank on corner of Narsing & Snowdrop Str, Graaff-Reinet (pick up & drop off) via the N9 to Jones Str, Aberdeen (pick up & drop off) and return via the same route.
- 7.1.1.1 Norwich (Nelson Mandela Rural) (Origin), Middelburg EC (Destination) ecbrcwd202(3209UM3100DM10045592)From Norwich Taxi Rank into Strand Str into Victoria Quay into Manchester Str, into Govan Mbeki Ave via Uitenhage Rd to Despatch, Constitution taxi rank, Uitenhage (pick up & drop off), Glenconnor (R75), via Springbok Str, Jansenville (pick up & drop off) via taxi rank on corner of Narsing & Snowdrop Str, Graaff-Reinet (pick up & drop off) onto N9 to Middelburg Station (pick up & drop off) and return via the same route.
- 7.1.1.1 Norwich (Nelson Mandela Rural) (Origin), Cradock (Destination) ecbrcwd203(3209UM31003H10045594)From Norwich Taxi Rank into Strand Str into Victoria Quay into Manchester Str, into Govan Mbeki Ave onto N2 via Colchester, via Paterson rank (pick up & drop off), via Cookhouse Station (pick up & drop off) via Norwich Long Distance Taxi Rank, Francis Str, Somerset East (pick up & drop off) to Beeren Str taxi rank, Cradock (pick up & drop off) and return via the same route.
- 7.1.1.1 Norwich (Nelson Mandela Rural) (Origin), East London Taxi City Rank (Destination) ecbrcwd204(3209UM30013F10045595)From Norwich Taxi Rank into Strand Str into Victoria Quay into Manchester Str, into Govan Mbeki Ave, onto N2 north via Colchester, Grahamstown, Peddie, King William's Town to East London City Taxi Rank (drop off only) and return via the same route.
- 7.1.1.1 Norwich (Nelson Mandela Rural) (Origin), East London Taxi City Rank (Destination) ecbrcwd205(3209UM30013F10045596)From Norwich Taxi Rank into Strand Str into Victoria Quay into Manchester Str, into Govan Mbeki Ave, onto N2 north via Colchester, Alexandria, Port Alfred to East London City Taxi Rank (drop off only) and return via the same route.
- 7.1.1.1 Norwich (Nelson Mandela Rural) (Origin), Upington (Destination) ecbrcwd206(3209UM9100LS10045598)From Norwich Taxi Rank into Strand Str into Victoria Quay into Manchester Str, into Govan Mbeki Ave, to Uitenhage Rd into Despatch then via Constitution taxi rank, Uitenhage, via Springbok str, Jansenville (R75)(pick up & drop off), via taxi rank on corner of Narsing & Snowdrop Str, Graaff-Reinet (R63), via Middelburg station(N9) via De Aar station (N10), via Britstown (N10), via Prieska (N10), to Good Hope taxi rank, Upington (pick up & drop off) and return via the same route.
- 7.1.1.1 Norwich (Nelson Mandela Rural) (Origin), Graaff-Reinet (Destination) ecbrcwd208(3209UM31006B10045606)From Norwich Taxi Rank into Strand Str into Victoria Quay into Manchester Str, Into Govan Mbeki Ave onto N2 North via Colchester via Paterson rank (pick up & drop off)(N10) via Cookhouse station (pick up & drop off) via Francis Str taxi rank, Somerset East (pick up & drop off) via Pearston (pick up & drop off) to taxi rank on corner of Narsing & Snowdrop Str, Graaff-Reinet (pick up & drop off) and return via Jansenville, Glenconnor, Uitenhage to Strand Str, Port Elizabeth.

- 1) AOECWDLB11092) J JOOSTE 5305065115089 60
- 3) P.O. BOX 21427, CENTRAL, PORT ELIZABETH, 6000 NORWICH LONG DISTANCE TAXI ASSOCIATION 5) 1 x 15 (Seating)

- 4) not available New OL
- 6) NORWICH LONG DISTANCE TAXI ASSOCIATION PO BOX Gazette Number: GGECWD237 (13 Nov 2015) 22078, MAIN STREET, PORT ELIZABETH, 6001
- 7.1.) Proposed List of Routes
- 7.1.1.) Minibus taxi-type service
- 7.1.1.1. Norwich (Nelson Mandela Rural) (Origin), UPE (Urban) (Nelson Mandela Rural) (Destination) ecbrcwd191(3209UM3209UN00045578)From Norwich rank along Strand Str into Humewood Dr into Admirelity Dr into University dr and turn into rank at UPE and return via the same route.
- 7.1.1.2. Norwich (Nelson Mandela Rural) (Origin), UPE (Urban) (Nelson Mandela Rural) (Destination) ecbrcwd192(3209UM3209UN00045579)From Norwich rank along Strand Str into Humewood Dr right on 2nd Avenue, into College Campus into 3rd Avenue, into Erasmus Dr into Admirelity Dr into University Dr turn into rank at UPE and return via the same route.
- 7.1.1.3. Norwich (Nelson Mandela Rural) (Origin), Forest Hill (Nelson Mandela Rural) (Destination) ecbrcwd193(3209UM3200CR00045580)From Norwich rank along Strand Street into Walmer Boulevard into Mitchell Str, along Forest Hill Drive until end at bus shelters and return via the same route.
- 7.1.1.4. Norwich (Nelson Mandela Rural) (Origin), Uitenhage (Destination) ecbrcwd194(3209UM3100L900045581)From Norwich rank along Strand Street into Russell Rd, into Govan Mbeki Ave, Along Commercial Rd, into Uitenhage Rd, into Dyke Rd, into Old Uitenhage Rd, into Constitution rank, Uitenhage and return via the same route.
- 7.1.1.5. Norwich (Nelson Mandela Rural) (Origin), Seaview (Seaview) (Destination) ecbrcwd195(3209UM32001J00045583)From Norwich rank along Strand Str into M9 into Walmer Boulevard into Fifth Ave, into Villiers Rd into Sixth Ave into Main Rd (Walmer) into 17th Ave into Harold Str (Charlo) into Walter Rd into Buffelsfontein Rd (Mount Pleasant) into Seaview Rd into Old Seaview Road Bus shelters and return via the same route.
- 7.1.1.6. Norwich (Nelson Mandela Rural) (Origin), Missionvale (Nelson Mandela Rural) (Destination) ecbrcwd196(3209UM32007W00045584)From Norwich rank along Strand Str into Russell Rd into Govan Mbeki Ave into
 Uitenhage Rd into Commercial Rd into Uitenhage Rd into Dyke Rd into Rottingdean Rd into St. Leonards Rd into Dyke
 Road into Old Bethelsdorp Rd into Old Uitenhage Rd (Missionvale) to bus shelters at Vista University and return via the
 same route.
- 7.1.1.7. Norwich (Nelson Mandela Rural) (Origin), Greenacres (Nelson Mandela Rural) (Destination) ecbrcwd197(3209UM3209PF00045585)From Norwich rank along Strand Str into Baakens str into Whites str into Rink str
 into Cape rd into Hospitaal str into Buckingham str into Mount rd into Cape rd into Greyville str into Rink str to Greenacres
 taxi rank and return via the same route.
- 7.1.1.8. Norwich (Nelson Mandela Rural) (Origin), Walmer (Nelson Mandela Rural) (Destination) ecbrcwd198(3209UM3200CH00045586)From Norwich rank along Strand Str into Baakens str into Whites str into Rink str into Cape rd into William Moffet rd into Walmer main rd into 6th ave into De Villiers str into 5th ave into Hugh rd into Walmer rd onto M9 into Strand str to Norwich taxi rank.
- 7.1.1.9. Norwich (Nelson Mandela Rural) (Origin), Cape Town CBD (City of Cape Town) (Destination) ecbrcwd199(3209UM4209SS10045588)From Norwich Taxi Rank into Strand Str into Victoria Quay, into Manchester Str, into Govan Mbeki Ave into Mount Rd onto the N2, via Humansdorp Taxi Rank (drop off & pick up) via the New Horizons taxi rank, Plettenberg Bay (drop off & pick up) via Knysna Taxi Rank in Nelson Street (drop off & pick up) via Norwich Taxi Rank, St. Marks Square, George (pick up & drop off) via Mossel Bay Taxi rank in Bill Jeffrey Dr (pick up & drop off) to Belhar taxi rank on the corner of Alabama & Hanover Str, Cape Town (pick up & drop off) and return via the same route.
- 7.1.1.1 Norwich (Nelson Mandela Rural) (Origin), Cape Town CBD (City of Cape Town) (Destination) ecbrcwd200(3209UM4209SS10045590)From Norwich taxi rank into Strand Str into Victoria Quay, into Manchester Str, into Govan Mbeki Ave into Mount Rd, onto the N2 via Kareedouw (pick up & drop off) via Canvada Str bus shelters, Joubertina (pick up & drop off) via Krakeel via Louterwater (pick up & drop off) via Misgund (pick up & drop off) via Haarlem (pick up & drop off) via Avontuur (pick up & drop off) via Uniondale (R62) (pick up & drop off) via De Rust (R339) (pick up & drop off) via Dysselsdorp (N12) via Springbok Avenue Circle, Oudtshoorn (pick up & drop off) via Calitzdorp (R62) via Ladismith via Barrydale via Montagu via Ashton (N15) via Robertson via Worcester (N1) via Paarl to Belhar taxi rank on the corner of Alabama & Hanover Str, Cape Town (pick up & drop off) and return via the same route.
- 7.1.1.1 Norwich (Nelson Mandela Rural) (Origin), Aberdeen (Destination) ecbrcwd201(3209UM31000110045591)From Norwich Taxi Rank into Strand Str into Victoria Quay, into Manchester Str, into Govan Mbeki Aven into Commercial Rd into Uitenhage Rd via Constitution taxi rank, Uitenhage (pick up & drop off) via Glenconnor (R75) via Springbok Str, Jansenville (pick up & drop off) via taxi rank on corner of Narsing & Snowdrop Str, Graaff-Reinet (pick up & drop off) via the N9 to Jones Str, Aberdeen (pick up & drop off) and return via the same route.

7

- 7.1.1.1 Norwich (Nelson Mandela Rural) (Origin), Middelburg EC (Destination) ecbrcwd202(3209UM3100DM10045592)From Norwich Taxi Rank into Strand Str into Victoria Quay into Manchester Str, into Govan Mbeki Ave via Uitenhage Rd to Despatch, Constitution taxi rank, Uitenhage (pick up & drop off), Glenconnor (R75), via Springbok Str, Jansenville (pick up & drop off) via taxi rank on corner of Narsing & Snowdrop Str, Graaff-Reinet (pick up & drop off) onto N9 to Middelburg Station (pick up & drop off) and return via the same route.
- 7.1.1.1 Norwich (Nelson Mandela Rural) (Origin), Cradock (Destination) ecbrcwd203(3209UM31003H10045594)From Norwich Taxi Rank into Strand Str into Victoria Quay into Manchester Str, into Govan Mbeki Ave onto N2 via Colchester, via Paterson rank (pick up & drop off), via Cookhouse Station (pick up & drop off) via Norwich Long Distance Taxi Rank, Francis Str, Somerset East (pick up & drop off) to Beeren Str taxi rank, Cradock (pick up & drop off) and return via the same route.
- 7.1.1.1 Norwich (Nelson Mandela Rural) (Origin), East London Taxi City Rank (Destination) ecbrcwd204(3209UM30013F10045595)From Norwich Taxi Rank into Strand Str into Victoria Quay into Manchester Str, into Govan Mbeki Ave, onto N2 north via Colchester, Grahamstown, Peddie, King William's Town to East London City Taxi Rank (drop off only) and return via the same route.
- 7.1.1.1 Norwich (Nelson Mandela Rural) (Origin), East London Taxi City Rank (Destination) ecbrcwd205(3209UM30013F10045596)From Norwich Taxi Rank into Strand Str into Victoria Quay into Manchester Str, into Govan Mbeki Ave, onto N2 north via Colchester, Alexandria, Port Alfred to East London City Taxi Rank (drop off only) and return via the same route.
- 7.1.1.1 Norwich (Nelson Mandela Rural) (Origin), Upington (Destination) ecbrcwd206(3209UM9100LS10045598)From Norwich Taxi Rank into Strand Str into Victoria Quay into Manchester Str, into Govan Mbeki Ave, to Uitenhage Rd into Despatch then via Constitution taxi rank, Uitenhage, via Springbok str, Jansenville (R75)(pick up & drop off), via taxi rank on corner of Narsing & Snowdrop Str, Graaff-Reinet (R63), via Middelburg station(N9) via De Aar station (N10), via Britstown (N10), via Prieska (N10), to Good Hope taxi rank, Upington (pick up & drop off) and return via the same route.
- 7.1.1.1 Norwich (Nelson Mandela Rural) (Origin), Graaff-Reinet (Destination) ecbrcwd208(3209UM31006B10045606)From Norwich Taxi Rank into Strand Str into Victoria Quay into Manchester Str, Into Govan Mbeki Ave onto N2 North via Colchester via Paterson rank (pick up & drop off)(N10) via Cookhouse station (pick up & drop off) via Francis Str taxi rank, Somerset East (pick up & drop off) via Pearston (pick up & drop off) to taxi rank on corner of Narsing & Snowdrop Str, Graaff-Reinet (pick up & drop off) and return via Jansenville, Glenconnor, Uitenhage to Strand Str, Port Elizabeth.
- 1) AOECWDLB11092) ANDRIES BRUINTJIES 53110852050823) Main Street 2, Louterwater, Louterwater, 6435 76 NORWICH LONG DISTANCE TAXI ASSOCIATION
- 4) not available New OL 5) 1 x 15 (Seating)
- 6) NORWICH LONG DISTANCE TAXI ASSOCIATION PO BOX Gazette Number: GGECWD237 (13 Nov 2015) 22078, MAIN STREET, PORT ELIZABETH, 6001
- 7.1.) Proposed List of Routes
- 7.1.1.) Minibus taxi-type service
- 7.1.1.1. Louterwater (Kou-Kamma Rural) (Origin), Norwich (Nelson Mandela Rural) (Destination) ecbrcwd257(3200C83209UM10045661)From Rooi Appel str taxi rank onto R62 via taxi rank on the corner of Canvada str and Main rd, Joubertina (drop off & pick up) back onto R62 via Uitkyk str taxi rank, Kareedouw (drop off & pick up) via Humansdorp taxi rank (drop off & pick up) via Jeffreys Bay taxi rank (drop off & pick up) proceed to Govan Mbeki Ave into Russell Rd into Strand str to Norwich taxi rank, Port Elizabeth (drop off & pick up) and return via the same route.
- 7.1.1.2. Louterwater (Kou-Kamma Rural) (Origin), Norwich (Nelson Mandela Rural) (Destination) ecbrcwd258(3200C83209UM10045662)From Rooi Appel str taxi rank via Haarlem Post Office busshelter (drop off & pick up) via Uniondale Post Office busshelter (drop off & pick up) onto N9 via Dam Str taxi rank, Willowmore (drop off & pick up) via Jones str taxi rank, Aberdeen (drop off & pick up) via taxi rank on the corner of Narsing str & Snowdrop str, Graaff-Reinet (drop off & pick up) via Grens str taxi rank, Pearston (drop off & pick up) via Francis str taxi rank, Somerset East (drop off & pick up) via Alicedale taxi rank (drop off & pick up) via Paterson taxi rank (drop off & pick up) back onto N2 onto Settlers freeway into Strand str to Norwich taxi rank (drop off & pick up), Port Elizabeth and return via the same route.
- 7.1.1.3. Louterwater (Kou-Kamma Rural) (Origin), Cookhouse (Destination) ecbrcwd259(3200C831003E10045664)From Rooi Appel str taxi rank via Haarlem Post Office busshelter (drop off & pick up) via Uniondale Post Office busshelter (drop off & pick up) onto N9 via Dam Str taxi rank, Willowmore (drop off & pick up) via Jones str taxi rank, Aberdeen (drop off & pick up) via taxi rank on the corner of Narsing str & Snowdrop str, Graaff-Reinet (drop off & pick up) via Van der Walt Str taxi rank, Middelburg (drop off & pick up) via Beeren str taxi rank, Cradock (drop off & pick up) proceed to Cookhouse busshelter (drop off & pick up) and return via the same route.
- 7.1.1.4. Louterwater (Kou-Kamma Rural) (Origin), Cape Town CBD (City of Cape Town) (Destination) -

ecbrcwd260(3200C84209SS10045665)From Rooi Appel str taxi rank via Haarlem Post Office busshelter (drop off & pick up) via Uniondale Post Office busshelter (drop off & pick up)) via De Rust busshelter (drop off & pick up) via Dysseldorp taxi rank (drop off & pick up) via Unieplein taxi rank, Oudtshoorn (drop off & pick up) via Ladismith busshelter (drop off & pick up) via Montagu via Robertson proceed to Belhar taxi rank on the corner of Alabama & Hanover Str, Cape Town (drop off & pick up) and return via the same route.

- 7.1.1.5. Louterwater (Kou-Kamma Rural) (Origin), Cape Town CBD (City of Cape Town) (Destination) ecbrcwd261(3200C84209SS10045666)From Rooi Appel str taxi rank via Haarlem Post Office busshelter (drop off & pick up) onto N9 via St. Marks Square taxi rank, George (drop off & pick up) via Mossel Bay taxi rank in Bill Jeffrey Dr (drop off & pick up) proceed to Belhar taxi rank on the corner of Alabama & Hanover Str, Cape Town (drop off & pick up) and return via the same route.
- 1) AOECWDLB11092) ML Fusa 6107275618087
- 3) 10994 Site and Service. Kwazakhele. Port Elizabeth. 6205 PORT ELIZABETH UNCEDO SERVICE TAXI **ASSOCIATION**

4) not available New OL

- 5) 1 x 15 (Seating)
- 6) PORT ELIZABETH UNCEDO SERVICE TAXI ASSOCIATIONGazette Number:

GGECWD237 (13 Nov 2015)

P.O. Box 145, Main street, Port Elizabeth, 6001

- 7.1.) Proposed List of Routes
- 7.1.1.) Minibus taxi-type service
- 7.1.1.1. Port Elizabeth (Origin), Port Elizabeth (Destination) ecbrcwd432(3100NP3100NP00045880)From Ngonyama taxi rank, Motherwell into Ngonyama Rd into Maku Rd into Addo Rd onto the N2 turn left to city off ramp M4 to Sidon Str into Darling Str into Govan Mbeki Ave into Holland Str into Victoria Quay to Cawood Str taxi rank, North End and return via
- 7.1.1.2. Port Elizabeth (Origin), Port Elizabeth (Destination) ecbrcwd434(3100NP3100NP00045883)From Ngonyama taxi rank, Motherwell into Ngonyama Rd into Maku Rd into Addo Rd onto the N2 turn left to city off ramp M4 turn left to Humewood then into University Rd proceed to UPE Entrance, Summerstrand (drop off only) and return via the same route.
- 7.1.1.3. Port Elizabeth (Origin), Port Elizabeth (Destination) ecbrcwd435(3100NP3100NP00045884)From Ngonyama taxi rank, Motherwell into Ngonyama Rd into Maku Rd into Addo Rd onto the N2 turn left to Kempston Rd off ramp up CJ Langenhoven Rd turn left to Greenacres Shopping Complex taxi rank and return via the same Route
- 7.1.1.4. Port Elizabeth (Origin), Port Elizabeth (Destination) ecbrcwd438(3100NP3100NP00045887)From Daku taxi rank, Kwazakhele into Daku Rd into Njoli Rd into Ntshekisa Rd into Mati Rd into Commercial Rd into Uitenhage Rd to Govan Mbeki Ave into Holland Str into Victoria Quay to Cawood Str taxi rank, North End and return via the same route.
- 7.1.1.5. Motherwell (Nelson Mandela Rural) (Origin), Korsten (Nelson Mandela Rural) (Destination) ecbrcwd440(3200JS3200CY00045895)From Ngonyama taxi rank, Motherwell into Ngonyama Rd into Maku Rd into Addo Rd onto the N2 join Uitenhage Rd turn left then turn right into Cadle Str into Sutton Rd into Lindsay Rd into Standford Rd into Cottrell Str to Berg Str taxi rank, Korsten and return via the same route.
- 7.1.1.6. Njoli Square (Nelson Mandela Rural) (Origin), Durban Metro (Destination) ecbrcwd441(3209UO21004R10045896)From Njoli taxi rank, Kwazakhele down Daku Rd then onto the M17 into Addo Rd onto the N2 via Grahamstown, Raglan Str taxi rank (drop off & pick up) via Peddie taxi rank (drop off & pick up) via King William's Town, Market Square taxi rank (drop off & pick up) via Komga via Butterworth, Grubb Str taxi rank (drop off & pick up) then via Idutywa, via Umtata, Eagle Str taxi rank (drop off & pick up) via Qumba, via Mount Frere, via Mount Ayliff, via Kokstad, via Hardin, via Port Shepstone, proceed to the Swintin Str taxi rank next to the Walmer Hostel, Durban (drop off & pick up) and return via the same route.
- 7.1.1.7. Njoli Square (Nelson Mandela Rural) (Origin), Queenstown (Destination) ecbrcwd442(3209UO3100HT10045898)From Njoli taxi rank, Kwazakhele down Daku Rd then onto the M17 into Addo Rd onto the N2 via Grahamstown, Raglan Str taxi rank (drop off & pick up) turn back onto the N2, and join the R67, onto the R63 via Fort Beaufort, Camble Štr taxi rank (drop off & pick up) via Seymore taxi rank (drop off & pick up) via Whittlesea taxi rank (drop off & pick up) proceed to the Victoria Rd city taxi rank, Queenstown (drop off & pick up) and return via the same route.
- 7.1.1.8. Njoli Square (Nelson Mandela Rural) (Origin), Khayelitsha (Khayelitsha) (Destination) ecbrcwd443(3209UO4200P910045899)From Njoli taxi rank, Kwazakhele alond Daku Rd, into Struandale Rd, into Ntshekisa Rd, into Uitenhage Rd onto the N2, via Humansdorp, via Plettenberg Bay, Skosana taxi rank, (drop off & pick up) via Knysna, Nelson Str taxi rank (drop off & pick up) via George, Cradock Str taxi rank (drop off & pick up) via Mosselbay, Bill Jeffrey Dr taxi rank (drop off & pick up) via Riversdale, via Riviersonderend, via Swellendam, via Caledon, via Grabouw via Somerset West proceed to the Khayelitsha taxi rank, Cape Town (drop off & pick up) and return via the same route

1) AOECWDLB11102) MP Cana 6302045451089

3) 32D JOZA LOCATION, GRAHAMSTOWN, GRAHAMSTOWN, 6139 GRAHAMSTOWN TAXI ASSOCIATION

4) not available New OL

6) GRAHAMSTOWN TAXI ASSOCIATION 7 LINK STREET, GRAHAMSTOWN, GRAHAMSTOWN, 6140

5) 1 x 15 (Seating) Gazette Number: GGECWD237 (13 Nov 2015)

- 7.1.) Proposed List of Routes
- 7.1.1.) Minibus taxi-type service
- 7.1.1.1. Grahamstown (Origin), Graaff-Reinet (Destination) ecbrcwd091(31006E31006B10045452)From taxi rank, Link str, Grahamstown via Beaufort str into Somerset str via Riebeeck East via Kommadagga, via Cradock via Somerset East taxi rank (pick up & drop off) proceed to Goedhals Square taxi rank, Graaff-Reinet (pick up & drop off) and return via the same route.
- 7.1.1.2. Grahamstown (Origin), Umtata (Destination) ecbrcwd094(31006E3100LI10045456)From taxi rank, Link str, Grahamstown via Beaufort str via Raglan rd onto N2 freeway via Peddie via King taxi rank, Tyler str, King William's Town (pick up & drop off) via Kei rd via Butterworth via Idutywa proceed to Golden Egg taxi rank, Umtata (pick up & drop off) and return via the same route.
- 7.1.1.3. Grahamstown (Origin), Grahamstown (Destination) ecbrcwd086(31006E31006E00045447)1. From Queen Str taxi rank into Chapel Str into Beaufort Str and Raglan Rd into Albert Rd into "A" Street into Kenya into "B" Street into "D" Street then into Newtown Extension into Raglan Rd and return via the same route.
 - From Queen Str taxi rank into Chapel Str into Beaufort Str and Raglan Rd into Albert Rd into Mandela Rd -Tantyi, turn into Ncame Str, Joza into Sani Str, Extension 5, 6, 7 and 8, then turn into Vellem Str into Nompondo and return via the same route.
 - From Queen Str taxi rank into Chapel Str into Beaufort Str and Raglan Rd into Albert Rd into "B" Street into "D" Street then into Newtown Extension into Raglan Rd and return via the same route.
- 7.1.1.4. Grahamstown (Origin), Motherwell (Nelson Mandela Rural) (Destination) ecbrcwd087(31006E3200JS10045448)From taxi rank, Link str, Grahamstown into Beaufort str onto N2 freeway via Colchester to Ngxungxu taxi rank, Ngonyama str, Motherwell, Port Elizabeth (pick up & drop off) and return via the same route.
- 7.1.1.5. Grahamstown (Origin), Khayelitsha (Khayelitsha) (Destination) ecbrcwd088(31006E4200P910045449)From taxi rank, Link str, Grahamstown into Beaufort str onto N2 freeway via Colchester via Port Elizabeth via Hankey via Humansdorp via N2 Freeway via Kwanothula taxi rank, Plettenberg Bay (pick up & drop off) via taxi rank into Nielson Str, Knysna (pick up & drop off) via Thembalethu taxi rank, George (pick up & drop off) via Kwanonqaba taxi rank, Mossel Bay (pick up & drop off) proceed to Khayelitsha taxi rank, Cape Town (pick up & drop off) and return via the same route.
- 7.1.1.6. Grahamstown (Origin), Cradock (Destination) ecbrcwd090(31006E31003H10045451)From taxi rank, Link str, Grahamstown via Beaufort str into Somerset str via Cradock rd via Bedford taxi rank (pick up & drop off) proceed to Lingelihle taxi rank, Cradock (pick up & drop off) and return via the same route.
- 7.1.1.7. Grahamstown (Origin), Johannesburg Taxi Rank (Destination) ecbrcwd096(31006E1000Z310045458)From taxi rank, Link str, Grahamstown via Beaufort str via Raglan rd onto N2 freeway via Fort Beaufort via Seymore via Whittlesea, Queenstown via Jamestown via Aliwal North via Rouxville, via Bloemfontein proceed to Park Station taxi rank, Johannesburg (pick up & drop off) and return via the same route.

1) AOECWDLB11102) L Sikani 8011285767082

3) PO BOX 6140, GRAHAMSTOWN, 6140 GRAHAMSTOWN UNCEDO SERVICE TAXI ASSOCIATION

4) not available New OL

5) 1 x 9 (Seating) 6) GRAHAMSTOWN UNCEDO SERVICE TAXI ASSOCIATION

Gazette Number: GGECWD237 (13 Nov 2015) P O BOX 140, GRAHAMSTOWN, GRAHAMSTOWN, 6140

- 7.1.) Proposed List of Routes
- 7.1.1.) Minibus taxi-type service
- 7.1.1.1. Grahamstown (Origin), Johannesburg Other (Johannesburg South) (Destination) ecbrcwd427(31006E12059J10045874)From Uncedo Taxi Rank upper Raglan Rd, then onto N2 onto R67, onto R63 via Fort Beaufort Camble Str taxi rank (drop off & pick up) turn Camble Str, onto R67 to Alice Taxi rank (drop off & pick up) and return through R67 then Camble Str, join R67 via Seymour Taxi Rank (drop off & pick up) and via Whittlesea Taxi rank (drop off & pick up) to Queenstown turn onto N6 via Aliwal North via Boxville via Smithfield via Reddersburg then via Bloemfontein via Kroonstad via Ventersburg to Johannesburg Park Station Taxi Rank (drop off & pick up) and return via the same route
- 7.1.1.2. Grahamstown (Origin), Grahamstown (Destination) ecbrcwd422(31006E31006E00045869)1. From Extension 6, 8

and 9 Joza Township taxi ranks via Sonny Str into Vellem Str, Nompondo Str down Mandela Str into Albert Str down Raglan and Beaufort Str into Hill Str or Bathurst Str into High Str into Somerset Str – up Cradock Rd to upside Army Base and back down Cradock Rd through Howick Str into Constitution and up Milner Str to Settlers Hospital and back into Bathurst Str into Baufort Str into Raglan Rd up N2 into Ncame Str into Sonny Str to Extension 6, 8 and 9 Joza Township taxi rank.

Or

From Extension 6, 8 and 9 Joza Township taxi rank via Sonny Str into Vellem,

Nompondo Str through Mandela and Albert Str into Raglan Road through Beaufort into Hill Str or Bathurst Str into High into Somerset Str via Constitution Str into Milner Str via Settlers Hospital and back up Ilchester down Taunton Rd and back down Templeton Drive into Park Rd into Caldicott into Albany Road into Fitchat Str via Mandela to Joza route and return via the same route.

- 2. From OK-Checkers taxi rank in High Str via Bathurst or Hill Str down Beaufort Str, Raglan Rd into Albert Str up Mandela Str down Ncame Str to Extension 7, 8 and 9 Joza Township taxi ranks and return via the same route.
- 3. From Shoprite Taxi rank into Market Str into York Str down Beaufort Str joining Raglan Rd through Mandela Str and Sonny via Extension 5 to Extension 7, 8 and 9 Joza Township taxi rank and return via the same route.

From Shoprite Taxi rank down Market Str into York Str down Beaufort Str – Raglan Road into Albert Str up Victoria Road to Hlalani Location pass Lombo Str into Mandela Str via Xolani Location and return into "O" Str through Mandela Str to Shoprite Taxi rank and return.

- 4. From Queen Str Sheltered Taxi rank into Link Str though Beaufort Str and up Raglan Rd through N2 National Road into Ncame Str into Sonny Str via Extension 5 to Extension 6 and return via the same route.
- 7.1.1.3. Grahamstown (Origin), Khayelitsha (Khayelitsha) (Destination) ecbrcwd423(31006E4200P910045870)From Uncedo Taxi rank, upper Raglan Rd down Raglan Rd then straight up Beaufort Str and then turn onto N2 then turn via Motherwell or down Daku Rd taxi rank, Port Elizabeth (drop off & pick up) again up Daku Rd then turn Struandale Rd then turn Ntshekisa Rd then turn Uitenhage Rd then turn right Cape Rd then onto the N2 via Humansdorp to Skosana Taxi rank, Plettenberg Bay (pick up & drop off) via Nelson Str, Knysna to Cradock Str Taxi Rank, George (drop off & pick up) to taxi rank in Bill Jeffrey Drive, Mosselbay (pick up & drop off) via Riversdale, River Sonderend, via Swellendam, Caledon, Grabouw, Somerset West then to Khayelitsha taxi rank, Cape Town (pick up & drop off) and return via the same route.
- 7.1.1.4. Grahamstown (Origin), Durban Metro (Destination) ecbrcwd424(31006E21004R10045871)From Uncedo Taxi Rank upper Raglan Rd up Raglan Rd then M2 via Peddie Taxi rank (drop off & pick up) via King William's Town Market Square taxi rank (drop off & pick up) via Komga via Butterworth, Grubb Street taxi rank (drop off & pick up) then via Idutywa then to Umtata, Eagle Str taxi rank (drop off & pick up) then to Qumba via Mount Frere, via Mount Ayliff via Kokstad, via Hardin Port Shepstone to Swintin Str taxi rank next to Walmer Hostel, Durban (drop off & pick up) and return via the same route.
- 7.1.1.5. Grahamstown (Origin), Kwazakhele (Nelson Mandela Rural) (Destination) ecbrcwd425(31006E3200DA10045872)From Uncedo taxi rank upper Raglan Rd, down Raglan Rd joining Beaufort Str via Shoprite Local Taxi rank (pick up) up George Str onto N2 via Bathurst Taxi Rank (George Str) (drop off & pick up) via Port Alfred Taxi rank (drop off & pick up) and onto R72 via Kenton on Sea taxi rank (drop off & pick up) then onto R72 then turn left via Ncanara onto N2, then down Daku Rd to Njoli Square taxi rank, Kwazakhele, Port Elizabeth (drop off & pick up) and return via the same route.
- 7.1.1.6. Grahamstown (Origin), Queenstown (Destination) ecbrcwd426(31006E3100HT10045873)From Uncedo taxi rank, upper Raglan Rd, onto N2, onto R67, onto R63 via Fort Beaufort, Camble Str taxi rank (drop off & pick up) and turn Camble Str and onto R67 Alice Taxi rank (drop off & pick up) and return through R67 then Camble Str then onto R67 via Seymour Taxi Rank (drop off & pick up) via Whittlesea Taxi Rank (drop off & pick up) to Victoria Rd Taxi Rank, Queenstown (drop off & pick up) and return via the same route.
- 1) AOECWDLB11102) L.W. Gxenya 7012105368086 64
- 3) 32 SOBHUZA STREET, KWANOBUHLE, UITENHAGE, 6242 UITENHAGE UNCEDO SERVICE TAXI ASSOCIATION

- 4) not available New OL
- 6) UITENHAGE UNCEDO SERVICE TAXI ASSOCIATION PO BOX 1384, UITENHAGE, UITENHAGE, 6230
- 5) 1 x 15 (Seating)
 Gazette Number: GGECWD237 (13 Nov 2015)

- 7.1.) Proposed List of Routes
- 7.1.1.) Minibus taxi-type service
- 7.1.1.1. Uitenhage (Origin), Uitenhage (Via Point 1), Uitenhage (Destination) ecbrcwd457(3100L93100L900045915)From Constitution Str taxi rank, into Drostdy Str into Durban Str into Magennis Str into Melbrookes Str into Matanzima Rd into Jabavu Str into Mabandla Rd into Hopa Str into Bucwa Str into Philmon Kona Str into Zolile Nogcazi into Douz Str into Triza Str back to Zolile Nogcazi Str into Philmon Kona Str into Fundam Str into Bucwa Str into Bantom Str into Mabandla Rd into Matanzima Rd, Melbrookes Ave, into Magennis Str, Durban Str, Drostdy Str back to Constitution Str taxi rank.

- 7.1.1.2. Uitenhage (Origin), Uitenhage (Destination) ecbrcwd458(3100L93100L900045916)From Constitution Str taxi rank, into Drostdy Str across Durban Str into Magennis Str into Melbrookes Str into Matanzima Rd, into Ponana Tini Rd, into Pityana Str into Dlala Str into Mtyingizane Str into Kinikini Str into Mondile Str into Philani Ntsika Str into Ngeyakhe Str into 1st Ave into 2nd Ave, into Ngeyakhe Str into Philani Ntsika Str, right into Lawrence Vinqi Str and return via the same route.
- 7.1.1.3. Uitenhage (Origin), Uitenhage (Destination) ecbrcwd459(3100L93100L900045917)From Constitution Str taxi rank, into Drostdy Str into Durban Rd, into Magennis Str into Melbrookes Str into Matanzima Rd, into Ponana Tini Rd, into Tize Str into Ponana Tini Rd, into Lawrence Vinqi Str into Cushe Str into Matomela Str into Tenth Ave stop at Ntili Str and return into Tenth Ave into Lawrence Vinqi Str into Ponana Tini Rd, and return to Constitution Str taxi rank via Matanzima Rd, Melbrookes Str, Magennis Str, Durban Str and Drostdy Str.
- 7.1.1.4. Uitenhage (Origin), Uitenhage (Destination) ecbrcwd460(3100L93100L900045918)From Constitution Str taxi rank, into Drostdy Str into Durban Str turn into Gibbon Str turn to Dover Ave into Van Rooyen Str into Carl Vianey Str into McCarthy Str into Bloekom Str into Chestnut Str onto Acacia Str into Pappegaai Str into Patrys Str into Muscovey Str into Lovebird Str left into Kamesh Rd, into Lapland into Tuna Str into Kamesh Rd and return via the same route.
 OR

Return from Tuna Str Circle, straight into Kamesh Str, into Lanner Str turn into Acacia Str, into Tired Rd, into Malad Str into Seagull Str into Plover Str into Rosedale Dr, into Acacia Str into Kamesh Str, straight into Caledon Str, turn into Bird Str into Johan Cronje Square through Rich Str and return to Constitution Str taxi rank.

- 7.1.1.5. Uitenhage (Origin), Uitenhage (Destination) ecbrcwd461(3100L93100L900045919)From Constitution Str taxi rank, turn left into Upper Drostdy Str into Constitution Str, into Chase Str, into Caledon Str, straight into Kamesh Str, into Bloekom Str, into Chestnut Str, into Acacia Str, into Pappegaai Str, into Patrys Str, into Muscovey Str, on to Lovebird Str, into Kamesh Str, over the bridge into Lapland, into Tuna Str and stop at Tuna Circle and return via the same route to Constitution Str taxi rank.
- 7.1.1.6. Uitenhage (Origin), Korsten (Nelson Mandela Rural) (Destination) ecbrcwd462(3100L93200CY00045921)ROUTE 1 From Constitution Str taxi rank, Uitenhage into upper Drostdy Str, into Caledon Str, proceed to Union Rd and join Old Uitenhage Rd, into Algoa Rd into Commercial Rd into upper Kempston Rd into Stanford Rd into Berg Str Square taxi rank, Korsten (pick up & drop off)and return past Livingstone Hospital, right into Chase Str into Algoa Rd and into old Uitenhage Rd to Constitution Str taxi rank, Uitenhage.

ROUTE 2

From Constitution Str taxi rank, Uitenhage into upper Drostdy Str into Caledon Str proceed to Union Rd and join old Uitenhage Rd into Algoa Rd into Chase Rd, into Keeton Str, into Lindsay Rd, into Stanford Rd, into Jackson Str, into Durban Rd, down Cottrell Str into Stanford Rd and turn into Berg Str Square taxi rank, Korsten (pick up & drop off) and return via Kempston Rd into Commercial Rd onto Uitenhage Rd, into Despatch Main Rd into Durban Rd into Drostdy and proceed to Constitution Str taxi rank, Uitenhage.

ROUTE 3

From Constitution Str taxi rank, Uitenhage into Ralo Str (Kwamagxaki) into Koyana Str turn left at Njoli Square and proceed with upper Daku Rd into Struandale Rd proceed into Spondo Str, into Algoa Rd down Chase Str into Stanford Rd proceed and turn into Newell Str into Durban Rd down Cottrell Str into Stanford Rd to Berg Str Square taxi rank, Korsten (pick up & drop off) and return via the same route.

7.1.1.7. Uitenhage (Origin), Motherwell (Nelson Mandela Rural) (Destination) - ecbrcwd463(3100L93200JS00045922)ROUTE 1
From Constitution Taxi Rank, Uitenhage into Constitution Rd, into Chase Str, into Caledon Str, into Van der Stel Str, into Daniel Pienaar, into Amanzi Estate, back to Coega Rd, into Addo Rd, into Maku Rd, into Ngonyama Rd, straight to Edolweni taxi rank, Motherwell (pick up & drop off) and return via the same route.

ROUTE 2

From Constitution Taxi Rank, Uitenhage into Constitution Rd, into Upper Drostdy, into Caledon Str, down Union to R333, into R20, into Coega Rd, into Addo Rd, into Maku Rd, into Ngonyama Rd, straight to Edolweni taxi rank, Motherwell (pick up & drop off) and return via the same route.

7.1.1.8. Uitenhage (Origin), Addo (Sunday's River Valley Rural) (Destination) - ecbrcwd464(3100L932006B10045923)ROUTE 1 From Constitution Str Taxi Rank, Uitenhage into Constitution Rd, into Chase Str into Caldedon Str, into Van Der Stel Str, into Daniel Pienaar, into Amanzi Estate, back to Coega Rd, into Addo Rd, into Maku Rd, into Ngonyama Rd, into Nomathamsanqa Rd to Addo Taxi Rank, Addo (pick up & drop off) and return via the same route.

ROUTE 2

From Constitution Str Taxi Rank, Uitenhage into Constitution Rd, into Upper Drostdy, into Caledon Str down Union to R333 into R20, into Coega Rd, into Addo Rd into Maku Rd, into Ngonyama Rd into Nomathamsanqa Rd, to Addo Taxi Rank, Addo (pick up & drop off) and return via the same route.

7.1.1.9. Uitenhage (Origin), Mdantsane (East London) (Destination) - ecbrcwd465(3100L93204IW10045925)From Kwamboya taxi rank, Kwanobuhle, into Mabandla Rd into Matanzima Rd, into Melbrookes Ave into Coega Rd onto N2 to Makanas Kop Taxi rank, Raglan Rd, Grahamstown (pick up & drop off), via Peddie to Cathcart Str taxi rank, King William's Town (drop off), via Berlin, Fort Jackson to Uncedo Highway Taxi Rank, Mdantsane, East London (pick up & drop off) and return via

the same route.

- 7.1.1.1 Uitenhage (Origin), Queenstown (Destination) ecbrcwd466(3100L93100HT10045927)From Kwamboya taxi rank, Kwanobuhle, into Mabandla Rd into Matanzima Rd, into Melbrookes Ave into Coega Rd onto N2 through Patterson, via Zuurberg, via Kommadagga, via Rippon, via Somerset-East, via Cookhouse (Shell Garage)(pick up & drop off) proceed to Uncedo Taxi Rank, Bedford (pick up & drop off), to Uncedo Taxi Rank, Queen Str, Adelaide (pick up & drop off) onto Uncedo Taxi Rank, Campbell Str, Fort Beaufort (pick up & drop off), via Balfour, via Seymour, to Whittle Sea Taxi Rank, (pick up & drop off) to Uncedo Taxi Rank, Somerset Str, Queenstown (drop off) and return via the same route.
- 7.1.1.1 Uitenhage (Origin), Johannesburg Other (Johannesburg South) (Destination) ecbrcwd467(3100L912059J10045928)ROUTE 1

From Constitution Rd taxi rank, Uitenhage via Paterson via Cookhouse via Bedford via Adelaide via Fort Beaufort proceed to Seymour to Whittlesea proceed to Queenstown and proceed to Aliwal North to Bloemfontein, proceed with N1 to Kokstad and to Park Station, Johannesburg (drop off) and return via the same route.

ROUTE 2

From Constitution Rd taxi rank, Uitenhage via Jansenville via Graaff-Reinet via Middelburg via Noupoort via Colesburg via Springfontein via Bloemfontein to Kroonstad and to Park Station, Johannesburg (drop off) and return via the same route.

- 7.1.1.1 Uitenhage (Origin), Durban Metro (Destination) ecbrcwd468(3100L921004R10045929)From Constitution Rd taxi rank, Uitenhage via Grahamstown via Peddie via King William's Town via Komga to Butterworth via Umtata go pass Qumbu pass Mount Ayliff via Kokstad via Port Shepstone and to Walmer Hostel, Durban (drop off) and return via the same route.
- 7.1.1.1 Uitenhage (Origin), Graaff-Reinet (Destination) ecbrcwd470(3100L931006B10045931)From Constitution Str taxi rank, Uitenhage into Drostdy Str, into Constitution Str into Market Str into Caledon Str, into Church Str onto Graaff-Reinet Rd, right onto R75 via Kleinpoort, Wolwefontein, Jansenville onto Graaff-Reinet Uncedo taxi rank at Goedals Square (drop off & pick up) and return via the same route.
- 7.1.1.1 Uitenhage (Origin), Steytlerville (Destination) ecbrcwd471(3100L93100K510045933)From Constitution Str taxi rank, Uitenhage into Drostdy Str into Constitution Str into Market Str, into Caledon Str, into Church Str onto Graaff-Reinet Rd, onto R75 via Kleinpoort via Wolwefontein onto R329 via Baroe into Mandela Rd Taxi Rank, Piet Retief Str Steytlerville (drop off & pick up) and return via the same route.
- 7.1.1.1 Uitenhage (Origin), Klipplaat (Destination) ecbrcwd472(3100L931009U10045934)From Constitution Str taxi rank, Uitenhage into Drostdy Str into Constitution Str into Market Str into Caledon Str into Church Str onto Graaff-Reinet Rd, onto R75 via Kleinpoort, Glenconnor, through Wolwefontein onto R329 to Baroe, turn onto gravel Rd to Klipplaat taxi rank (drop off & pick up) and return via the same route.
- 7.1.1.1 Uitenhage (Origin), Willowmore (Destination) ecbrcwd473(3100L93100MR10045935)From Constitution Str taxi rank, Uitenhage into Drostdy Str into Constitution Str into Market Str, into Caledon Str into Church Str onto Graaff-Reinet Rd, onto R75 via Kleinpoort, Glen Connor, Wolwefontein onto R329 to Baroe and onto Steytlerville into Mandela Rd Taxi Rank, Piet Retief Str, Steytlerville (drop off & pick up), into Dam Str tax rank, Willowmore (drop off & pick up) and return via the same route.
- 7.1.1.1 Uitenhage (Origin), Umtata (Destination) ecbrcwd474(3100L93100L110045937)From Kwamboya taxi rank, Kwanobuhle, down Mabandla Rd, into Matanzima Rd to Melbrookes Ave, into Coega Rd, onto N2 through Grahamstown, via Fort Brown, via Fort Beaufort, via Alice, via Middeldrift to Cathcart Str taxi rank, King William's Town, via Komga to Station Str taxi rank, Butterworth via Idutywa, Mqanduli Main Rd Taxi rank, via Engcobo, via Tsolo to York Rd taxi rank, Umtata (drop off & pick up) and return via the same route.
- 7.1.1.1 Uitenhage (Origin), Khayelitsha (Khayelitsha) (Destination) ecbrcwd469(3100L94200P910045930)From Kwamboya taxi rank, Kwanobuhle into Mabandla Rd into Matanzima Rd into Melbrookes Ave into Magennis Str into Durban Str into Cuyler Str onto Old Cape Rd via Rocklands via JeffreysBay via Hankey via Boskor past Humansdorp (N2) via Plettenberg Bay via Knysna (N2) via Thembalethu taxi rank, George (pick up & drop off) via Mossel Bay via Riversdale via Heidelberg (N2) via Swellendam via Riviersonderend via Caledon via Grabouw (N2) via Somerset West via Strand to Site "C" taxi rank, Khayelitsha, Cape Town (drop off & pick up) and return via the same route.

1) AOECWDLB11102) David Winston Mark Johnson 68 6306175078083

3) 5 Sanderling Avenue, Mountain View, Uitenhage, 6229 Uitenhage Taxi Association5) 1 x 15 (Seating)

4) not available New OL

Gazette Number: GGECWD237 (13 Nov 2015)

6) Uitenhage Taxi Association 24 Stormvoel Street, Mountain View, Mountain View, 6241

View, Mountain View, 6241

7.1.) Proposed List of Routes

7.1.1.) Minibus taxi-type service

 $7.1.1.1. \quad \text{Uitenhage (Origin), Uitenhage (Destination)} - \text{ecbrcwd391} \\ (3100 \text{L93100L900045830}) \\ \text{From Johan Cronje Taxi Rank, } \\ \text{Transport} + \text{Transport} +$

- Johan Cronje Str into Rich Str into Market Str into Caledon Str into 24th Ave into Seagull Dr into Aasvoel Str into Heron Dr into Falcon Str into Lovebird Str into Acasia Str into Kwevoel Str into Osprey Str into Lanner Str into Warbler Str into Hadedah Str into Grasvoel Str into Kamesh Rd into Caledon Str into Bird Str into Johan Cronje taxi rank.
- 7.1.1.2. Uitenhage (Origin), Uitenhage (Destination) ecbrcwd392(3100L93100L900045831)From Johan Cronje taxi rank, Johan Cronje Str into Rich Str into Market Str into Caledon Str into Kamesh Rd into Acasia Str into Chestnut Str into Bloekom Str into Carl Vianncy Str into Van Rooyen Str into Dower Str into Gibbon Str into Durban Rd into Bird Str into Johan Cronje taxi rank.
- 7.1.1.3. Uitenhage (Origin), Uitenhage (Destination) ecbrcwd393(3100L93100L900045833)From Johan Cronje taxi rank, Johan Cronje Str into Rich Str into Constitution Rd into Still Rd into Bubbs Ave to Uitenhage Station into Still Rd into Algoa Rd to Goodyear proceed to Volkswagen in Algoa Rd and back into Durban Rd into Market Str into Rich Str and return to Johan Cronje taxi rank.
- 7.1.1.4. Uitenhage (Origin), Uitenhage (Destination) ecbrcwd394(3100L93100L900045834)From Johan Cronje taxi rank into Bird Str into Durban Rd into Cuyler Str into Fitzpatrick Str to Hella Factory and return via the same route.
- 7.1.1.5. Uitenhage (Origin), Uitenhage (Destination) ecbrcwd395(3100L93100L900045835)From Johan Cronje taxi rank into Rich Str into Market Str into Caledon Str into Kamesh Rd into Mountain Dr into Rooibok Str into Tuna Str into Barracuda Str into Lovebird Str into Pappegaai Str into Muscony Str into Patrys Str into Starling Dr into Acasia Dr into Kamesh Rd into Caledon Str into Bird Str into Johan Cronje taxi rank.
- 7.1.1.6. Uitenhage (Origin), Uitenhage (Destination) ecbrcwd396(3100L93100L900045837)From Johan Cronje taxi rank into Johan Cronje Str into Rich Str into Market Str into Caledon Str into Graaff Reinet Rd into Van der Stel Str into Daniel Pienaar Str (Daniel Pienaar School) and return via the same route.
- 7.1.1.7. Uitenhage (Origin), Uitenhage (Destination) ecbrcwd397(3100L93100L900045840)From Johan Cronje taxi rank into Johan Cronje Str into Rich Str into Market Str into Caledon Str into Kamesh Str into Caledon Str into Kamesh Rd into Tarpon Cresc into Tuna Dr into Lapland and return via the same route.
- 7.1.1.8. Uitenhage (Origin), Norwich (Nelson Mandela Rural) (Destination) ecbrcwd398(3100L93209UM00045841)From Johan Cronje taxi rank into Johan Cronje Str into Rich Str into Market Str into Durban Rd into Algoa Rd into Old Uitenhage Rd via Sansuzi, via Kleinskool, via Missionvale into Old Bethelsdorp Rd into Dyke Rd into St. Leonard Str into Rottingdean Str into Dyke Rd into Uitenhage Rd into Commercial Rd into Uitenhage Rd into Govan Mbeki Ave into Victoria Quay into Strand Str to Norwich taxi rank, Port Elizabeth (drop off & pick up) and return via the same route.
- 7.1.1.9. Uitenhage (Origin), Norwich (Nelson Mandela Rural) (Destination) ecbrcwd399(3100L93209UM00045842)From Johan Cronje taxi rank into Baird str into Durban rd into Old Port Elizabeth/Uitenhage rd into Nooitgedacht into Standford rd to Saltlake taxi rank (drop off & pick up), back into Standford rd into Cotrell str into Durban rd to Westa taxi rank (drop off & pick up) into Kempston rd into Fettes rd into Harrower rd into Mount rd over freeway into Strand str to Norwich taxi rank, Port Elizabeth (drop off & pick up) and return via the same route.
- 7.1.1.1 Uitenhage (Origin), Pearston (Destination) ecbrcwd400(3100L93100GO10045843)From Johan Cronje taxi rank into Baird str into Caledon str into Church Lane onto R334 onto Graaff-Reinet rd into Daniel Pienaar str then onto R102 onto N2 via Clay str taxi rank, Paterson (drop off & pick up) onto N10 via Alicedale taxi rank (drop off & pick up) via Cookhouse (drop off & pick up) proceed to Grens str taxi rank, Pearston (drop off & pick up) and return via the same route.
- 7.1.1.1 Uitenhage (Origin), Middelburg EC (Destination) ecbrcwd401(3100L93100DM10045844)From Johan Cronje taxi rank into Baird str into Caledon str into Church Lane onto R334 onto Graaff-Reinet rd into Daniel Pienaar str then onto R102 onto N2 via Clay str taxi rank, Paterson (drop off & pick up) onto N10 via Alicedale taxi rank (drop off & pick up) via Cookhouse (drop off & pick up) proceed to Beeren str taxi rank, Cradock (drop off & pick up) and return via the same route.
- 7.1.1.1 Uitenhage (Origin), Aberdeen (Aberdeen) (Destination) ecbrcwd402(3100L932005H10045845)From Johan Cronje taxi rank into Baird str into Caledon str into Church Lane onto R334 onto Graaff-Reinet rd R75 via Glenconner via Springbok str, Jansenville (drop off & pick up) via taxi rank on the corner of Narsing & Snowdrop str, Graaff-Reinet (drop off & pick up) proceed via N9 to Jones str taxi rank, Aberdeen (drop off & pick up) and return via the same route.
- 7.1.1.1 Uitenhage (Origin), Cape Town CBD (City of Cape Town) (Destination) ecbrcwd403(3100L94209SS10045846)From Johan Cronje taxi rank into Baird str into Durban str into Cuyler str onto R334 proceed then turn onto N2 via Humansdorp taxi rank (drop off & pick up) via New Horizon taxi rank, Plettenberg Bay (drop off & pick up) via Nelson str taxi rank, Knysna (drop off & pick up) via St. Marks Square taxi rank, George (drop off & pick up) via taxi rank in Bill Jeffrey Dr, Mossel Bay (drop off & pick up) proceed to Belville, Belhar Delft taxi rank on the corner of Alabama & Hanover rd, Cape Town (drop off & pick up) and return via the same route.
- 7.1.1.1 Uitenhage (Origin), Willowmore (Destination) ecbrcwd404(3100L93100MR10045848)From Johan Cronje taxi rank into Baird str into Caledon str into Church Lane onto R334 onto Graaff-Reinet rd R75 via Glenconner via Kleinpoort via Steytlerville taxi rank to Dam str taxi rank, Willowmore (drop off & pick up) and return via the same route.

- 7.1.1.1 Uitenhage (Origin), Oudtshoorn (Destination) ecbrcwd405(3100L94100GA10045849)From Johan Cronje taxi rank into Baird str into Durban str into Cuyler str onto R334 proceed then turn onto N2 via Humansdorp taxi rank (drop off & pick up) via Uitkyk str taxi rank, Kareedouw (drop off & pick up) via taxi rank on the corner of Canvada str and Main str, Joubertina (drop off & pick up) onto R62 via Rooi Appel str taxi rank, Louterwater (drop off & pick up) via Haarlem Busshelter (drop off & pick up) via Uniondale busshelter (drop off & pick up) via De Rust taxi rak (drop off & pick up) via Dysseldorp taxi rank (drop off & pick up) proceed to Unieplein taxi rank, Oudtshoorn (drop off & pick up) and return via the same route.
- 1) AOECWDLB11102) DAWID BAARTMAN 6408285109087 70

3) 17 TROUT STREET, ROSEDALE, UITENHAGE, 6229 Uitenhage Taxi Association

5) 1 x 15 (Seating)

4) not available 6) Uitenhage Taxi Association 24 Stormvoel Street, Mountain

Gazette Number: GGECWD237 (13 Nov 2015)

View, Mountain View, 6241

- 7.1.) Proposed List of Routes
- 7.1.1.) Minibus taxi-type service
- 7.1.1.1. Uitenhage (Origin), Uitenhage (Destination) ecbrcwd391(3100L93100L900045830)From Johan Cronje Taxi Rank, Johan Cronje Str into Rich Str into Market Str into Caledon Str into 24th Ave into Seagull Dr into Aasvoel Str into Heron Dr into Falcon Str into Lovebird Str into Acasia Str into Kwevoel Str into Osprey Str into Lanner Str into Warbler Str into Hadedah Str into Grasvoel Str into Kamesh Rd into Caledon Str into Bird Str into Johan Cronje taxi rank.
- 7.1.1.2. Uitenhage (Origin), Uitenhage (Destination) ecbrcwd392(3100L93100L900045831)From Johan Cronje taxi rank, Johan Cronje Str into Rich Str into Market Str into Caledon Str into Kamesh Rd into Acasia Str into Chestnut Str into Bloekom Str into Carl Vianncy Str into Van Rooyen Str into Dower Str into Gibbon Str into Durban Rd into Bird Str into Johan
- 7.1.1.3. Uitenhage (Origin), Uitenhage (Destination) ecbrcwd393(3100L93100L900045833)From Johan Cronje taxi rank, Johan Cronje Str into Rich Str into Constitution Rd into Still Rd into Bubbs Ave to Uitenhage Station into Still Rd into Algoa Rd to Goodyear proceed to Volkswagen in Algoa Rd and back into Durban Rd into Market Str into Rich Str and return to Johan Cronje taxi rank.
- 7.1.1.4. Uitenhage (Origin), Uitenhage (Destination) ecbrcwd395(3100L93100L900045835)From Johan Cronje taxi rank into Rich Str into Market Str into Caledon Str into Kamesh Rd into Mountain Dr into Rooibok Str into Tuna Str into Barracuda Str into Lovebird Str into Pappegaai Str into Muscony Str into Patrys Str into Starling Dr into Acasia Dr into Kamesh Rd into Caledon Str into Bird Str into Johan Cronje taxi rank.
- 7.1.1.5. Uitenhage (Origin), Uitenhage (Destination) ecbrcwd396(3100L93100L900045837)From Johan Cronje taxi rank into Johan Cronje Str into Rich Str into Market Str into Caledon Str into Graaff Reinet Rd into Van der Stel Str into Daniel Pienaar Str (Daniel Pienaar School) and return via the same route.
- 7.1.1.6. Uitenhage (Origin), Uitenhage (Destination) ecbrcwd397(3100L93100L900045840)From Johan Cronje taxi rank into Johan Cronje Str into Rich Str into Market Str into Caledon Str into Kamesh Str into Caledon Str into Kamesh Rd into Tarpon Cresc into Tuna Dr into Lapland and return via the same route.
- 7.1.1.7. Uitenhage (Origin), Norwich (Nelson Mandela Rural) (Destination) ecbrcwd398(3100L93209UM00045841)From Johan Cronje taxi rank into Johan Cronje Str into Rich Str into Market Str into Durban Rd into Algoa Rd into Old Uitenhage Rd via Sansuzi, via Kleinskool, via Missionvale into Old Bethelsdorp Rd into Dyke Rd into St. Leonard Str into Rottingdean Str into Dyke Rd into Uitenhage Rd into Commercial Rd into Uitenhage Rd into Govan Mbeki Ave into Victoria Quay into Strand Str to Norwich taxi rank, Port Elizabeth (drop off & pick up) and return via the same route.
- 7.1.1.8. Uitenhage (Origin), Norwich (Nelson Mandela Rural) (Destination) ecbrcwd399(3100L93209UM00045842)From Johan Cronje taxi rank into Baird str into Durban rd into Old Port Elizabeth/Uitenhage rd into Nooitgedacht into Standford rd to Saltlake taxi rank (drop off & pick up), back into Standford rd into Cotrell str into Durban rd to Westa taxi rank (drop off & pick up) into Kempston rd into Fettes rd into Harrower rd into Mount rd over freeway into Strand str to Norwich taxi rank, Port Elizabeth (drop off & pick up) and return via the same route.
- 7.1.1.9. Uitenhage (Origin), Pearston (Destination) ecbrcwd400(3100L93100GO10045843)From Johan Cronje taxi rank into Baird str into Caledon str into Church Lane onto R334 onto Graaff-Reinet rd into Daniel Pienaar str then onto R102 onto N2 via Clay str taxi rank, Paterson (drop off & pick up) onto N10 via Alicedale taxi rank (drop off & pick up) via Cookhouse (drop off & pick up) proceed to Grens str taxi rank, Pearston (drop off & pick up) and return via the same route.
- 7.1.1.1 Uitenhage (Origin), Middelburg EC (Destination) ecbrcwd401(3100L93100DM10045844)From Johan Cronje taxi rank into Baird str into Caledon str into Church Lane onto R334 onto Graaff-Reinet rd into Daniel Pienaar str then onto R102 onto N2 via Clay str taxi rank, Paterson (drop off & pick up) onto N10 via Alicedale taxi rank (drop off & pick up) via Cookhouse (drop off & pick up) proceed to Beeren str taxi rank. Cradock (drop off & pick up) and return via the same route

- 7.1.1.1 Uitenhage (Origin), Aberdeen (Aberdeen) (Destination) ecbrcwd402(3100L932005H10045845)From Johan Cronje taxi rank into Baird str into Caledon str into Church Lane onto R334 onto Graaff-Reinet rd R75 via Glenconner via Springbok str, Jansenville (drop off & pick up) via taxi rank on the corner of Narsing & Snowdrop str, Graaff-Reinet (drop off & pick up) proceed via N9 to Jones str taxi rank, Aberdeen (drop off & pick up) and return via the same route.
- 7.1.1.1 Uitenhage (Origin), Cape Town CBD (City of Cape Town) (Destination) ecbrcwd403(3100L94209SS10045846)From Johan Cronje taxi rank into Baird str into Durban str into Cuyler str onto R334 proceed then turn onto N2 via Humansdorp taxi rank (drop off & pick up) via New Horizon taxi rank, Plettenberg Bay (drop off & pick up) via Nelson str taxi rank, Knysna (drop off & pick up) via St. Marks Square taxi rank, George (drop off & pick up) via taxi rank in Bill Jeffrey Dr, Mossel Bay (drop off & pick up) proceed to Belville, Belhar Delft taxi rank on the corner of Alabama & Hanover rd, Cape Town (drop off & pick up) and return via the same route.
- Uitenhage (Origin), Willowmore (Destination) ecbrcwd404(3100L93100MR10045848)From Johan Cronje taxi rank into Baird str into Caledon str into Church Lane onto R334 onto Graaff-Reinet rd R75 via Glenconner via Kleinpoort via Steytlerville taxi rank to Dam str taxi rank, Willowmore (drop off & pick up) and return via the same route.
- 7.1.1.1 Uitenhage (Origin), Oudtshoorn (Destination) ecbrcwd405(3100L94100GA10045849)From Johan Cronje taxi rank into Baird str into Durban str into Cuyler str onto R334 proceed then turn onto N2 via Humansdorp taxi rank (drop off & pick up) via Uitkyk str taxi rank, Kareedouw (drop off & pick up) via taxi rank on the corner of Canvada str and Main str, Joubertina (drop off & pick up) onto R62 via Rooi Appel str taxi rank, Louterwater (drop off & pick up) via Haarlem Busshelter (drop off & pick up) via Uniondale busshelter (drop off & pick up) via De Rust taxi rak (drop off & pick up) via Dysseldorp taxi rank (drop off & pick up) proceed to Unieplein taxi rank, Oudtshoorn (drop off & pick up) and return via the same route.

1) AOECWDLB11112) Mthethunzima Davide Qaku 08 7408195780083

3) 3258 VERGENOEG STREET, HUMANSDORP, 6300

5) 1 x 15 (Seating)

4) not available

Gazette Number: GGECWD237 (13 Nov 2015)

- 7.1.) Proposed List of Routes
- 7.1.1.) Charter service
- 7.1.1.1. Humansdorp (Origin), Humansdorp (Destination) ECBRCWDCHART015(31008831008800128188)FROM POINTS SITUATED WITHIN THE KOUGA MUNICIPAL AREA OF HUMANSDORP TO POINTS SITUATED WITHIN THE REPUBLIC OF SOUTH AFRICA AND RETURN.
- 1) AOECWDLB11112) Denzyl, Duan Van Rayner 80120851220803) 7 CATHCART STREET, Somerset East, 5850 NORWICH LONG DISTANCE TAXI ASSOCIATION 16 5) 1 x 15 (Seating)
- 4) not available

6) NORWICH LONG DISTANCE TAXI ASSOCIATION PO BOX Gazette Number: GGECWD237 (13 Nov 2015)

22078, MAIN STREET, PORT ELIZABETH, 6001

- 7.1.) Proposed List of Routes
- 7.1.1.) Minibus taxi-type service
- 7.1.1.1. Somerset East (Origin), Somerset East (Destination) ecbrcwd292(3100JI3100JI00045707)From taxi rank in Francis str into Worcester str into Charles str into old Suurberg rd into Coetzee dr into Perserverance str into Grace Cresc into Gemsbok str into Flamingo str into Porcupine str into Mossie str into Inyala str into Falcon str into Bossery str into Perserverance str into Coetzee str into Hope str into Bird dr into Carnation str into Petunia dr an return via the same route.
- 7.1.1.2. Somerset East (Origin), Somerset East (Destination) ecbrcwd293(3100JI3100JI00045708)From taxi rank in Francis str into Berg str into Jonas str into Kalelaway into Paulsmith into Berg str into Primrose into Protea cresc into Belgraviaway into Primrose str into Belgravia rd and return via the same route.
- 7.1.1.3. Somerset East (Origin), Somerset East (Destination) ecbrcwd294(3100JI3100JI00045709)From taxi rank in Francis str into Worcester str into Henry str into Nel str into Paulet str into Kalelaway into Paulsmith into Fontein str into Mackay str into Paulet str into Pastorie str into January str and return via the same route.
- 7.1.1.4. Somerset East (Origin), Somerset East (Destination) ecbrcwd295(3100JI3100JI00045710)From taxi rank in Francis str into Beaufort str into Paulet str into Bell str into Ngoli str into Havelock str into Hill str into Hospitaal str and return via the same route.
- 7.1.1.5. Somerset East (Origin), Somerset East (Destination) ecbrcwd296(3100JI3100JI00045711)From taxi rank in Francis str into First Ave, old location into Koffie str into Eight Ave, old location into Glen Avon into Siyanxoba str into Nompumelelo into Hlungulu str into Zebra str and return via the same route.

- 7.1.1.6. Somerset East (Origin), Somerset East (Destination) ecbrcwd297(3100JI3100JI00045712)From taxi rank in Francis str into Worcester str into Charles str into Glen Avon rd into First Ave , New Brighton into Mjadu str into Takayi str into Mkuli str into Grootboom str into Queen str into Indwe str into Gugulethu str and return via the same route.
- 7.1.1.7. Somerset East (Origin), Port Elizabeth (Destination) ecbrcwd298(3100JI3100NP10045713)From taxi rank in Francis str into Worcester str onto R63 via Cookhouse station (pick up & drop off) onto N10 via Golden Valley bus shelter (pick up & drop off) via Middleton (pick up & drop off) via Alicedale taxi rank on the corner of Main rd and Ontspanning str (drop off & pick up) via Paterson bus shelters (pick up & drop off) via N2 into Colchester str into Colchester garage (pick up & drop off) onto Settlers Freeway to Norwich taxi rank, Strand str, Port Elizabeth (pick up & drop off) and return via the same route
- 7.1.1.8. Somerset East (Origin), Cape Town CBD (City of Cape Town) (Destination) ecbrcwd299(3100JI4209SS10045714)From taxi rank in Francis str into Worcester str onto R63 via Cookhouse station (pick up & drop off) onto N10 via Golden Valley bus shelter (pick up & drop off) via Alicedale taxi rank on the corner of Main rd and Ontspanning str (drop off & pick up) via Paterson bus shelters (pick up & drop off) via N2 into Colchester str into Colchester garage (pick up & drop off) onto Settlers Freeway to Norwich taxi rank, Strand str, Port Elizabeth (pick up & drop off) proceed Elizabeth back onto the N2 via Humansdorp taxi rank (drop off & pick up) via New Horizons taxi rank, Plettenberg Bay (drop off & pick up) via Knysna taxi rank in Nelson str (drop off & pick up) via St. Marks Square taxi rank, George (drop off & pick up) via Mossel Bay taxi rank in Bill Jeffrey Dr (drop off & pick up) proceed to Belhar taxi rank on the corner of Alabama & Hanover Str, Cape Town (drop off & pick up) and return via the same route.
- 7.1.1.9. Somerset East (Origin), Oudtshoorn (Destination) ecbrcwd300(3100JI4100GA10045715)From taxi rank in Francis str into Worcester str onto R62 via Pearston taxi rank (drop off & pick up) onto R75 via taxi rank on corner of Narsing & Snowdrop Str, Graaff-Reinet (pick up & drop off) onto N9 via Jones str taxi rank, Aberdeen (pick up & drop off) via Dam str taxi rank, Willowmore (drop off & pick up) proceed to Oudtshoorn taxi rank (drop off & pick up) and return via the same route.
- 7.1.1.1 Somerset East (Origin), Cape Town CBD (City of Cape Town) (Destination) ecbrcwd301(3100JI4209SS10045716)From taxi rank in Francis str into Worcester str onto R62 via Pearston taxi rank (drop off & pick up) onto R75 via taxi rank on corner of Narsing & Snowdrop Str, Graaff-Reinet (pick up & drop off) onto N9 via Jones str taxi rank, Aberdeen (pick up & drop off) onto R61 via Beaufort West via Leeugamka via Laingsburg via Touwsrivier via De Doorns via Worcester via Paarl proceed to Belhar taxi rank on the corner of Alabama & Hanover Str, Cape Town (pick up & drop off) and return via the same route.
- 7.1.1.1 Somerset East (Origin), Middelburg EC (Destination) ecbrcwd302(3100JI3100DM10045717)From taxi rank in Francis str into Worcester str onto R63 via Cookhouse station (pick up & drop off) via Beeren str taxi rank, Cradock (drop off & pick up) to Middelburg taxi rank (drop off & pick up) and return via the same route.
- 7.1.1.1 Somerset East (Origin), East London (Destination) ecbrcwd303(3100JI31004U10045718)From taxi rank in Francis str into Worcester str onto R63 via Cookhouse station (pick up & drop off) onto N10 via Bedford taxi rank (pick up & drop off) via Fort Beaufort taxi rank (pick up & drop off) via Alice taxi rank (pick up & drop off) via Forum taxi rank, Lookey Str, King William's Town (pick up & drop off) to East London city taxi rank (drop off & pick up) and return via the same route.
- 7.1.1.1 Somerset East (Origin), Upington (Destination) ecbrcwd304(3100JI9100LS10045719)From taxi rank in Francis str into Worcester str onto R63 via Cookhouse station (pick up & drop off) via Beeren Str taxi rank, Cradock (pick up & drop off) via Middelburg station (pick up & drop off) onto the N10 via De Aar station (pick up & drop off) via Britstown via Prieska to Good Hope taxi rank, Upington (pick up & drop off) and return via the same route.
- 1) AOECWDLB11112) V.V. TYLER 7312115263081 18
- 3) 14 GRYSBOK STREET, GELVANDALE, PORT ELIZABETH, 6020 NORWICH LONG DISTANCE TAXI ASSOCIATION 5) 1 x 15 (Seating)

- 4) not available New OL
- 6) NORWICH LONG DISTANCE TAXI ASSOCIATION PO BOX Gazette Number: GGECWD237 (13 Nov 2015) 22078, MAIN STREET, PORT ELIZABETH, 6001
- 7.1.) Proposed List of Routes
- 7.1.1.) Minibus taxi-type service
- 7.1.1.1. Norwich (Nelson Mandela Rural) (Origin), UPE (Urban) (Nelson Mandela Rural) (Destination) ecbrcwd191(3209UM3209UN00045578)From Norwich rank along Strand Str into Humewood Dr into Admirelity Dr into University dr and turn into rank at UPE and return via the same route.
- 7.1.1.2. Norwich (Nelson Mandela Rural) (Origin), UPE (Urban) (Nelson Mandela Rural) (Destination) ecbrcwd192(3209UM3209UN00045579)From Norwich rank along Strand Str into Humewood Dr right on 2nd Avenue, into College Campus into 3rd Avenue, into Erasmus Dr into Admirelity Dr into University Dr turn into rank at UPE and return via the same route.

- 7.1.1.3. Norwich (Nelson Mandela Rural) (Origin), Forest Hill (Nelson Mandela Rural) (Destination) ecbrcwd193(3209UM3200CR00045580)From Norwich rank along Strand Street into Walmer Boulevard into Mitchell Str, along Forest Hill Drive until end at bus shelters and return via the same route.
- 7.1.1.4. Norwich (Nelson Mandela Rural) (Origin), Uitenhage (Destination) ecbrcwd194(3209UM3100L900045581)From Norwich rank along Strand Street into Russell Rd, into Govan Mbeki Ave, Along Commercial Rd, into Uitenhage Rd, into Dyke Rd, into Old Uitenhage Rd, into Constitution rank, Uitenhage and return via the same route.
- 7.1.1.5. Norwich (Nelson Mandela Rural) (Origin), Seaview (Seaview) (Destination) ecbrcwd195(3209UM32001J00045583)From Norwich rank along Strand Str into M9 into Walmer Boulevard into Fifth Ave, into Villiers Rd into Sixth Ave into Main Rd (Walmer) into 17th Ave into Harold Str (Charlo) into Walter Rd into Buffelsfontein Rd (Mount Pleasant) into Seaview Rd into Old Seaview Road Bus shelters and return via the same route.
- 7.1.1.6. Norwich (Nelson Mandela Rural) (Origin), Missionvale (Nelson Mandela Rural) (Destination) ecbrcwd196(3209UM32007W00045584)From Norwich rank along Strand Str into Russell Rd into Govan Mbeki Ave into Uitenhage Rd into Commercial Rd into Uitenhage Rd into Dyke Rd into Rottingdean Rd into St. Leonards Rd into Dyke Road into Old Bethelsdorp Rd into Old Uitenhage Rd (Missionvale) to bus shelters at Vista University and return via the same route.
- 7.1.1.7. Norwich (Nelson Mandela Rural) (Origin), Greenacres (Nelson Mandela Rural) (Destination) ecbrcwd197(3209UM3209PF00045585)From Norwich rank along Strand Str into Baakens str into Whites str into Rink str into Cape rd into Hospitaal str into Buckingham str into Mount rd into Cape rd into Greyville str into Rink str to Greenacres taxi rank and return via the same route.
- 7.1.1.8. Norwich (Nelson Mandela Rural) (Origin), Walmer (Nelson Mandela Rural) (Destination) ecbrcwd198(3209UM3200CH00045586)From Norwich rank along Strand Str into Baakens str into Whites str into Rink str into Cape rd into William Moffet rd into Walmer main rd into 6th ave into De Villiers str into 5th ave into Hugh rd into Walmer rd onto M9 into Strand str to Norwich taxi rank.
- 7.1.1.9. Norwich (Nelson Mandela Rural) (Origin), Cape Town CBD (City of Cape Town) (Destination) ecbrcwd199(3209UM4209SS10045588)From Norwich Taxi Rank into Strand Str into Victoria Quay, into Manchester Str, into Govan Mbeki Ave into Mount Rd onto the N2, via Humansdorp Taxi Rank (drop off & pick up) via the New Horizons taxi rank, Plettenberg Bay (drop off & pick up) via Knysna Taxi Rank in Nelson Street (drop off & pick up) via Norwich Taxi Rank, St. Marks Square, George (pick up & drop off) via Mossel Bay Taxi rank in Bill Jeffrey Dr (pick up & drop off) to Belhar taxi rank on the corner of Alabama & Hanover Str, Cape Town (pick up & drop off) and return via the same route.
- 7.1.1.1 Norwich (Nelson Mandela Rural) (Origin), Cape Town CBD (City of Cape Town) (Destination) ecbrcwd200(3209UM4209SS10045590)From Norwich taxi rank into Strand Str into Victoria Quay, into Manchester Str,
 into Govan Mbeki Ave into Mount Rd, onto the N2 via Kareedouw (pick up & drop off) via Canvada Str bus shelters,
 Joubertina (pick up & drop off) via Krakeel via Louterwater (pick up & drop off) via Misgund (pick up & drop off) via
 Haarlem (pick up & drop off) via Avontuur (pick up & drop off) via Uniondale (R62) (pick up & drop off) via De Rust (R339)
 (pick up & drop off) via Dysselsdorp (N12) via Springbok Avenue Circle, Oudtshoorn (pick up & drop off) via Calitzdorp
 (R62) via Ladismith via Barrydale via Montagu via Ashton (N15) via Robertson via Worcester (N1) via Paarl to Belhar taxi
 rank on the corner of Alabama & Hanover Str, Cape Town (pick up & drop off) and return via the same route.
- 7.1.1.1 Norwich (Nelson Mandela Rural) (Origin), Aberdeen (Destination) ecbrcwd201(3209UM31000110045591)From Norwich Taxi Rank into Strand Str into Victoria Quay, into Manchester Str, into Govan Mbeki Aven into Commercial Rd into Uitenhage Rd via Constitution taxi rank, Uitenhage (pick up & drop off) via Glenconnor (R75) via Springbok Str, Jansenville (pick up & drop off) via taxi rank on corner of Narsing & Snowdrop Str, Graaff-Reinet (pick up & drop off) via the N9 to Jones Str, Aberdeen (pick up & drop off) and return via the same route.
- 7.1.1.1 Norwich (Nelson Mandela Rural) (Origin), Middelburg EC (Destination) ecbrcwd202(3209UM3100DM10045592)From Norwich Taxi Rank into Strand Str into Victoria Quay into Manchester Str, into Govan Mbeki Ave via Uitenhage Rd to Despatch, Constitution taxi rank, Uitenhage (pick up & drop off), Glenconnor (R75), via Springbok Str, Jansenville (pick up & drop off) via taxi rank on corner of Narsing & Snowdrop Str, Graaff-Reinet (pick up & drop off) onto N9 to Middelburg Station (pick up & drop off) and return via the same route.
- 7.1.1.1 Norwich (Nelson Mandela Rural) (Origin), Cradock (Destination) ecbrcwd203(3209UM31003H10045594)From Norwich Taxi Rank into Strand Str into Victoria Quay into Manchester Str, into Govan Mbeki Ave onto N2 via Colchester, via Paterson rank (pick up & drop off), via Cookhouse Station (pick up & drop off) via Norwich Long Distance Taxi Rank, Francis Str, Somerset East (pick up & drop off) to Beeren Str taxi rank, Cradock (pick up & drop off) and return via the same route.
- 7.1.1.1 Norwich (Nelson Mandela Rural) (Origin), East London Taxi City Rank (Destination) ecbrcwd204(3209UM30013F10045595)From Norwich Taxi Rank into Strand Str into Victoria Quay into Manchester Str, into Govan Mbeki Ave, onto N2 north via Colchester, Grahamstown, Peddie, King William's Town to East London City Taxi Rank (drop off only) and return via the same route.

- 7.1.1.1 Norwich (Nelson Mandela Rural) (Origin), East London Taxi City Rank (Destination) ecbrcwd205(3209UM30013F10045596)From Norwich Taxi Rank into Strand Str into Victoria Quay into Manchester Str, into Govan Mbeki Ave, onto N2 north via Colchester, Alexandria, Port Alfred to East London City Taxi Rank (drop off only) and return via the same route.
- 7.1.1.1 Norwich (Nelson Mandela Rural) (Origin), Graaff-Reinet (Destination) ecbrcwd208(3209UM31006B10045606)From Norwich Taxi Rank into Strand Str into Victoria Quay into Manchester Str, Into Govan Mbeki Ave onto N2 North via Colchester via Paterson rank (pick up & drop off)(N10) via Cookhouse station (pick up & drop off) via Francis Str taxi rank, Somerset East (pick up & drop off) via Pearston (pick up & drop off) to taxi rank on corner of Narsing & Snowdrop Str, Graaff-Reinet (pick up & drop off) and return via Jansenville, Glenconnor, Uitenhage to Strand Str, Port Elizabeth.
- 1) AOECWDLB11112) V.V. TYLER 7312115263081
- 3) 14 GRYSBOK STREET, GELVANDALE, PORT ELIZABETH, 6020 NORWICH LONG DISTANCE TAXI ASSOCIATION

- 4) not available New OL
- 5) 1 x 15 (Seating) 6) NORWICH LONG DISTANCE TAXI ASSOCIATION PO BOX Gazette Number: GGECWD237 (13 Nov 2015) 22078, MAIN STREET, PORT ELIZABETH, 6001
- 7.1.) Proposed List of Routes
- 7.1.1.) Minibus taxi-type service
- 7.1.1.1. Norwich (Nelson Mandela Rural) (Origin), UPE (Urban) (Nelson Mandela Rural) (Destination) ecbrcwd191(3209UM3209UN00045578)From Norwich rank along Strand Str into Humewood Dr into Admirelity Dr into University dr and turn into rank at UPE and return via the same route.
- 7.1.1.2. Norwich (Nelson Mandela Rural) (Origin), UPE (Urban) (Nelson Mandela Rural) (Destination) ecbrcwd192(3209UM3209UN00045579)From Norwich rank along Strand Str into Humewood Dr right on 2nd Avenue, into College Campus into 3rd Avenue, into Erasmus Dr into Admirelity Dr into University Dr turn into rank at UPE and return via the same route.
- 7.1.1.3. Norwich (Nelson Mandela Rural) (Origin), Forest Hill (Nelson Mandela Rural) (Destination) ecbrcwd193(3209UM3200CR00045580)From Norwich rank along Strand Street into Walmer Boulevard into Mitchell Str, along Forest Hill Drive until end at bus shelters and return via the same route.
- 7.1.1.4. Norwich (Nelson Mandela Rural) (Origin), Uitenhage (Destination) ecbrcwd194(3209UM3100L900045581)From Norwich rank along Strand Street into Russell Rd, into Govan Mbeki Ave, Along Commercial Rd, into Uitenhage Rd, into Dyke Rd, into Old Uitenhage Rd, into Constitution rank, Uitenhage and return via the same route.
- 7.1.1.5. Norwich (Nelson Mandela Rural) (Origin), Seaview (Seaview) (Destination) ecbrcwd195(3209UM32001J00045583)From Norwich rank along Strand Str into M9 into Walmer Boulevard into Fifth Ave, into Villiers Rd into Sixth Ave into Main Rd (Walmer) into 17th Ave into Harold Str (Charlo) into Walter Rd into Buffelsfontein Rd (Mount Pleasant) into Seaview Rd into Old Seaview Road Bus shelters and return via the same route.
- 7.1.1.6. Norwich (Nelson Mandela Rural) (Origin), Missionvale (Nelson Mandela Rural) (Destination) ecbrcwd196(3209UM32007W00045584)From Norwich rank along Strand Str into Russell Rd into Govan Mbeki Ave into Uitenhage Rd into Commercial Rd into Uitenhage Rd into Dyke Rd into Rottingdean Rd into St. Leonards Rd into Dyke Road into Old Bethelsdorp Rd into Old Uitenhage Rd (Missionvale) to bus shelters at Vista University and return via the
- 7.1.1.7. Norwich (Nelson Mandela Rural) (Origin), Greenacres (Nelson Mandela Rural) (Destination) ecbrcwd197(3209UM3209PF00045585)From Norwich rank along Strand Str into Baakens str into Whites str into Rink str into Cape rd into Hospitaal str into Buckingham str into Mount rd into Cape rd into Greyville str into Rink str to Greenacres taxi rank and return via the same route.
- 7.1.1.8. Norwich (Nelson Mandela Rural) (Origin), Walmer (Nelson Mandela Rural) (Destination) ecbrcwd198(3209UM3200CH00045586)From Norwich rank along Strand Str into Baakens str into Whites str into Rink str into Cape rd into William Moffet rd into Walmer main rd into 6th ave into De Villiers str into 5th ave into Hugh rd into Walmer rd onto M9 into Strand str to Norwich taxi rank.
- 7.1.1.9. Norwich (Nelson Mandela Rural) (Origin), Cape Town CBD (City of Cape Town) (Destination) ecbrcwd199(3209UM4209SS10045588)From Norwich Taxi Rank into Strand Str into Victoria Quay, into Manchester Str, into Govan Mbeki Ave into Mount Rd onto the N2, via Humansdorp Taxi Rank (drop off & pick up) via the New Horizons taxi rank, Plettenberg Bay (drop off & pick up) via Knysna Taxi Rank in Nelson Street (drop off & pick up) via Norwich Taxi Rank, St. Marks Square, George (pick up & drop off) via Mossel Bay Taxi rank in Bill Jeffrey Dr (pick up & drop off) to Belhar taxi rank on the corner of Alabama & Hanover Str, Cape Town (pick up & drop off) and return via the same route.
- 7.1.1.1 Norwich (Nelson Mandela Rural) (Origin), Cape Town CBD (City of Cape Town) (Destination) -

ecbrcwd200(3209UM4209SS10045590)From Norwich taxi rank into Strand Str into Victoria Quay, into Manchester Str, into Govan Mbeki Ave into Mount Rd, onto the N2 via Kareedouw (pick up & drop off) via Canvada Str bus shelters, Joubertina (pick up & drop off) via Krakeel via Louterwater (pick up & drop off) via Misgund (pick up & drop off) via Haarlem (pick up & drop off) via Avontuur (pick up & drop off) via Uniondale (R62) (pick up & drop off) via De Rust (R339) (pick up & drop off) via Dysselsdorp (N12) via Springbok Avenue Circle, Oudtshoorn (pick up & drop off) via Calitzdorp (R62) via Ladismith via Barrydale via Montagu via Ashton (N15) via Robertson via Worcester (N1) via Paarl to Belhar taxi rank on the corner of Alabama & Hanover Str, Cape Town (pick up & drop off) and return via the same route.

- 7.1.1.1 Norwich (Nelson Mandela Rural) (Origin), Aberdeen (Destination) ecbrcwd201(3209UM31000110045591)From Norwich Taxi Rank into Strand Str into Victoria Quay, into Manchester Str, into Govan Mbeki Aven into Commercial Rd into Uitenhage Rd via Constitution taxi rank, Uitenhage (pick up & drop off) via Glenconnor (R75) via Springbok Str, Jansenville (pick up & drop off) via taxi rank on corner of Narsing & Snowdrop Str, Graaff-Reinet (pick up & drop off) via the N9 to Jones Str, Aberdeen (pick up & drop off) and return via the same route.
- 7.1.1.1 Norwich (Nelson Mandela Rural) (Origin), Middelburg EC (Destination) ecbrcwd202(3209UM3100DM10045592)From Norwich Taxi Rank into Strand Str into Victoria Quay into Manchester Str, into Govan Mbeki Ave via Uitenhage Rd to Despatch, Constitution taxi rank, Uitenhage (pick up & drop off), Glenconnor (R75), via Springbok Str, Jansenville (pick up & drop off) via taxi rank on corner of Narsing & Snowdrop Str, Graaff-Reinet (pick up & drop off) onto N9 to Middelburg Station (pick up & drop off) and return via the same route.
- 7.1.1.1 Norwich (Nelson Mandela Rural) (Origin), Cradock (Destination) ecbrcwd203(3209UM31003H10045594)From Norwich Taxi Rank into Strand Str into Victoria Quay into Manchester Str, into Govan Mbeki Ave onto N2 via Colchester, via Paterson rank (pick up & drop off), via Cookhouse Station (pick up & drop off) via Norwich Long Distance Taxi Rank, Francis Str, Somerset East (pick up & drop off) to Beeren Str taxi rank, Cradock (pick up & drop off) and return via the same route.
- 7.1.1.1 Norwich (Nelson Mandela Rural) (Origin), East London Taxi City Rank (Destination) ecbrcwd204(3209UM30013F10045595)From Norwich Taxi Rank into Strand Str into Victoria Quay into Manchester Str, into Govan Mbeki Ave, onto N2 north via Colchester, Grahamstown, Peddie, King William's Town to East London City Taxi Rank (drop off only) and return via the same route.
- 7.1.1.1 Norwich (Nelson Mandela Rural) (Origin), East London Taxi City Rank (Destination) ecbrcwd205(3209UM30013F10045596)From Norwich Taxi Rank into Strand Str into Victoria Quay into Manchester Str, into Govan Mbeki Ave, onto N2 north via Colchester, Alexandria, Port Alfred to East London City Taxi Rank (drop off only) and return via the same route.
- 7.1.1.1 Norwich (Nelson Mandela Rural) (Origin), Graaff-Reinet (Destination) ecbrcwd208(3209UM31006B10045606)From Norwich Taxi Rank into Strand Str into Victoria Quay into Manchester Str, Into Govan Mbeki Ave onto N2 North via Colchester via Paterson rank (pick up & drop off)(N10) via Cookhouse station (pick up & drop off) via Francis Str taxi rank, Somerset East (pick up & drop off) via Pearston (pick up & drop off) to taxi rank on corner of Narsing & Snowdrop Str, Graaff-Reinet (pick up & drop off) and return via Jansenville, Glenconnor, Uitenhage to Strand Str, Port Elizabeth.
- 1) AOECWDLB11112) Benjamin James Norman Fortuin 24 5605255114085
- 4) not available New OL
- 6) Algoa Taxi Association PO Box 82, Cleary Estate, Port Elizabeth, 6059
- 3) 5 Geldult Street, Palmridge, Port Elizabeth, 6059 Algoa Taxi Association
- 5) 1 x 15 (Seating)
- Gazette Number: GGECWD237 (13 Nov 2015)

- 7.1.) Proposed List of Routes
- 7.1.1.) Minibus taxi-type service
- 7.1.1.1. Cleary Park (Nelson Mandela Rural) (Origin), STRAND(S/B) (PE-Central) (Destination) ecbrcwd008(3209PK332F7Y00045282)a) From Cleary Park taxi rank into University rd into Standford rd into Gail
 rd into Kobus rd into Beetlestone rd into Standford rd into Ablett str into Highfield rd into Cottrell str into Standford rd
 across into Harrower rd into Fettes rd left at Traffic circle to Hennens and into Govan Mbeki ave proceed until Russell rd
 and then into Strand str until rank and return via the same route.
 - b) From Cleary Park taxi rank into University rd into Standford rd proceed until Bridge turn left on N2 and proceed to town into Strand str until taxi rank and return via Govan Mbeki into Harrower rd across into Standford rd proceed into University rd into Cleary Park taxi rank.
- 7.1.1.2. Cleary Park (Nelson Mandela Rural) (Origin), Booysens Park (Nelson Mandela Rural) (Destination) ecbrcwd011(3209PK32007600045286)(a) From Cleary Park taxi rank into Norman Middleton into Standford rd into
 Booysens Park dr until the 4th stop. Turn into William Slammert dr proceed to Ext 3 & 4 and return via the same route to
 Booysens Park dr then into Coriander str into Sapphire Cresc into Coral rd to the corner of Coral & Booysens Park dr and
 turn to new area Ext 3 & 4 and return along the same route.
 - (b) From Cleary Park taxi rank into Norman Middleton into Standford Rd into Booysens Park drive until Booysens

20

Park Shopping Centre taxi rank and return via the same route

- 7.1.1.3. Cleary Park (Nelson Mandela Rural) (Origin), Bloemendal (Nelson Mandela Rural) (Destination) ecbrcwd013(3209PK32007P00045288)a) From Cleary Park taxi rank into Norman Middleton over Standford into
 Rensburg str into Soudien rd through William Slammert over Lawrence Erasmus dr into Kroonenberg str into Kayser str
 into William Slammert dr then into Lingelelie into Mputho str to Jacksonville and return via the same route.
 - b) From Cleary Park taxi rank into Norman Middleton into Standford rd into Lawrence Erasmus dr into William Slammert and across until in Timothy Valley and return via the same route.
- 7.1.1.4. Kleinskool (Nelson Mandela Rural) (Origin), Cleary Park (Nelson Mandela Rural) (Destination) ecbrcwd017(32007T3209PK00045292)From Lee Samuels/Landon str, Ext 36, Kleinskool into Kleinskool Main rd into Bethelsdorp rd serving Ext 27, 28, 29 and then into Rensburg str via Arcadia to Cleary Park taxi rank and return via the same route.

1) AOECWDLB11112) Kubashe Trading 200909617823 3) 51 EILEEN DRIVE, BLUEWATER BAY, PORT ELIZABETH, 6212
4) not available New OL 5) 1 x 65 (Seating)
6) Gazette Number: GGECWD237 (13 Nov 2015)

- 7.1.) Proposed List of Routes
- 7.1.1.) Charter service
- 7.1.1.1. Nelson Mandela Metropolitan area (Origin), Nelson Mandela Metropolitan area (Destination) -ECBRCWDCHART001(3100P03100P000128167)FROM POINTS SITUATED WITHIN THE NELSON MANDELA METROPOLITAN AREA OF PORT ELIZABETH TO POINTS SITUATED WITHIN THE REPUBLIC OF SOUTH AFRICA AND RETURN.
- 1) AOECWDLB11112) M. Rennick 5010100144082 33
- 3) 17 MAROELA AVENUE, WAVECREST, PORT ELIZABETH, 6330 Algoa Taxi Association 5) 1 x 15 (Seating)

4) not available New OL

- Gazette Number: GGECWD237 (13 Nov 2015)
- 6) Algoa Taxi Association PO Box 82, Cleary Estate, Port Elizabeth, 6059
- 7.1.) Proposed List of Routes
- 7.1.1.) Minibus taxi-type service
- 7.1.1.1. Cleary Park (Nelson Mandela Rural) (Origin), STRAND(S/B) (PE-Central) (Destination) ecbrcwd008(3209PK332F7Y00045282)a) From Cleary Park taxi rank into University rd into Standford rd into Gail
 rd into Kobus rd into Beetlestone rd into Standford rd into Ablett str into Highfield rd into Cottrell str into Standford rd
 across into Harrower rd into Fettes rd left at Traffic circle to Hennens and into Govan Mbeki ave proceed until Russell rd
 and then into Strand str until rank and return via the same route.
 - b) From Cleary Park taxi rank into University rd into Standford rd proceed until Bridge turn left on N2 and proceed to town into Strand str until taxi rank and return via Govan Mbeki into Harrower rd across into Standford rd proceed into University rd into Cleary Park taxi rank.
- 7.1.1.2. Cleary Park (Nelson Mandela Rural) (Origin), Bloemendal (Nelson Mandela Rural) (Destination) ecbrcwd010(3209PK32007P00045284)a) From Cleary Park taxi rank into Norman Middleton into Standford rd proceed until Heathcote rd and into William Slammert and proceed to corner of William Slammert & Lawrence Erasmus dr and return via the same route.
 - b) From Cleary Park taxi rank into Norman Middleton across into Rensburg str into Soudien rd into William Slammert into Kroonenberg then into William Slammert and return via the same route.
- 7.1.1.3. Cleary Park (Nelson Mandela Rural) (Origin), EXT 31 (Port Elizabeth) (Destination) ecbrcwd012(3209PK320AG800045287)From Cleary Park taxi rank into Norman Middleton into Rensburg str into Soudien rd into Ackeer into Lawrence Erasmus dr into Rensbug str into Barberry around into Strelitzia into Barberry into Pinchusion into Rensburg str into Butterlilly then into Barberry into Rensburg str into Lawrence Erasmus into Ackeer into Soudien rd into Rensburg str into Norman Middleton back into Cleary Park taxi rank.
- 7.1.1.4. Cleary Park (Nelson Mandela Rural) (Origin), Bloemendal (Nelson Mandela Rural) (Destination) ecbrcwd013(3209PK32007P00045288)a) From Cleary Park taxi rank into Norman Middleton over Standford into Rensburg str into Soudien rd through William Slammert over Lawrence Erasmus dr into Kroonenberg str into Kayser str into William Slammert dr then into Lingelelie into Mputho str to Jacksonville and return via the same route.

- b) From Cleary Park taxi rank into Norman Middleton into Standford rd into Lawrence Erasmus dr into William Slammert and across until in Timothy Valley and return via the same route.
- 7.1.1.5. Kleinskool (Nelson Mandela Rural) (Origin), STRAND(S/B) (PE-Central) (Destination) ecbrcwd018(32007T332F7Y00045295)From Lee Samuels/Landon str, Ext 36, Kleinskool into Kleinskool Main rd through
 Missionvale Main rd turning into Algoa Park, Dyke rd into Young Park via Lindsay rd through Hope str or Commercial rd
 to Berry's Corner through Uitenhage rd into Govan Mbeki ave to Strand str until taxi rank and return via the same route.
- 1) AOECWDLB11112) Mayenzeke Mnukwa 8110245467088
- 3) 25 Garreth Nombiba Street, Walmer Township, PORT ELIZABETH, 6070 PORT ELIZABETH AND DISTRICTS TAXI ASSOCIATION

- 4) not available New OL
- 6) PORT ELIZABETH AND DISTRICTS TAXI ASSOCIATION 801 CORNER HOUSE, MAIN STREET, PORT ELIZABETH, 6001
- 5) 1 x 13 (Seating)
 Gazette Number: GGECWD237 (13 Nov 2015)

- 7.1.) Proposed List of Routes
- 7.1.1.) Minibus taxi-type service
- 7.1.1.1. Njoli Square (Nelson Mandela Rural) (Origin), Griffin Street Taxi Rank (Port Elizabeth) (Destination) ecbrcwd021(3209UO320AG900045298)From Njoli Square, Kwazakhele along Njoli Rd into Ntshekisa Str into Commercial Rd.

Govan Mbeki Ave to Griffen Str Taxi Rank and return via Holland Str into Govan Mbeki Ave onto Settlers Freeway into Burman Road into Old Grahamstown Rd into Ferguson via Mendi Rd into Ngesi str into Ntshekisa Rd into Njoli Road to Njoli Square,Kwazakhele.

- 7.1.1.2. Veeplaas (Nelson Mandela Rural) (Origin), Griffin Street Taxi Rank (Port Elizabeth) (Destination) ecbrcwd030(32007X320AG900045308)From Crown taxi rank, Koyana Str, Veeplaas along Koyana Str into Ntshekisa str into Commercial Rd into Govan Mbeki Ave into Griffen Str taxi rank And return via the same route or via Settlers freeway into Commercial Rd into Uitenhage Rd into Spondo Str into Soweto Square into Mbane str into Koyana Str to Crown taxi rank, Koyana Str.
- 7.1.1.3. GOVAN MBEKI (PE-Central) (Origin), UPE (Urban) (Nelson Mandela Rural) (Destination) ecbrcwd042(332AG83209UN00045342)From Griffen str taxi rank, Holland Str into Govan Mbeki Ave onto Settlers freeway into Humewood Dr into 2nd Ave into College Campus, into 3rd Ave into Erasmus dr into Admirelity Dr into University Drive and turn at UPE Entrance and return via the same route.
- 7.1.1.4. Griffin Street Taxi Rank (Port Elizabeth) (Origin), Mount Pleasant B(Urban) (Nelson Mandela Rural) (Destination) ecbrcwd044(320AG93209US00045347)From Griffen Str taxi rank, Holland Str into Govan Mbeki Ave onto Settlers freeway into Walmer Boulevard into 5th Ave into Villiers Rd into 6th Ave into Main Road (Walmer) into William Moffat Str into Harold Str (Charlo) into Walter Rd into Buffelsfontein Rd (Mount Pleasant) into Athlone Str into Cyrill Str taxi rank and return via High Str same route or Buffelsfontein, Walmer Boulevard, onto Settlers freeway, Strand Str to Griffen Str taxi rank
- 7.1.1.5. MKWENKWE (KwaDwesi) (Origin), Griffin Street Taxi Rank (Port Elizabeth) (Destination) ecbrcwd046(332EVB320AG900045349)From Mkwenkwe str taxi rank, Kwadwesi along Mkwenkwe str cross Uitenhage rd into Ralo str into Bethelsdorp rd into Uitenhage rd into Commercial rd into Govan Mbeki Ave into Griffen str taxi rank and return via the same route.
- 7.1.1.6. NJOLI (Kwazakhele) (Origin), Durban Metro (Destination) ecbrcwd056(332GEE21004R10045359)From Singlemen's Quarters taxi rank, Njoli Rd, Kwazakhele into Ntshekisa Str into Ferguson Rd into old Grahamstown rd onto N2 via Nanaga via Grahamstown via Peddie via King William's Town via Komga via Butterworth (drop off) via Idutywa (drop off), via Umtata Main rank, York rd (drop off & pick up) via Qumbu (drop off) via Mount Frere via Mount Ayliff via Kokstad via Hardin via Port Shepstone via Empangeni to Beria Str taxi rank, Durban (pick up & drop off) and return via the same route.
- 7.1.1.7. NJOLI (Kwazakhele) (Origin), Engcobo (Destination) ecbrcwd058(332GEE31005D10045362)From Singlemen's Quarters taxi rank, Njoli rd, Kwazakhele into Ntshekisa Str into Ferguson Rd into old Grahamstown Rdn into Baxter Rd into Burman Rd onto N2 via Nanaga via Grahamstown, via Fort Beaufort via Seymour via Whittlesea via Queenstown via Cofimvaba to Engcobo High str taxi rank (pick up & drop off) and return via the same route.
- 7.1.1.8. Griffin Street Taxi Rank (Port Elizabeth) (Origin), Humansdorp (Destination) ecbrcwd062(320AG931008810045366)From Griffin Str taxi rank Holland Str into Govan Mbeki Ave onto Settlers Freeway, onto N2 via R330 to Hankey Main Rd taxi rank (pick up & drop off) proceed R330 to Meerblock taxi rank, Jeffreys Bay (pick up & drop off) back onto R330 onto R102 to Humansdorp taxi rank (pick up & drop off) and return via R102 onto N2 to Griffen Str taxi rank, Port Elizabeth.

5) 1 x 15 (Seating)

3) 27 KRIEL STREET, HILLSIDE, PORT ELIZABETH,

6059 NORTHERN AREAS TAXI ASSOCIATION

Gazette Number: GGECWD237 (13 Nov 2015)

- 1) AOECWDLB11112) JAM Fortuin 7103275171085 48
- 4) not available New OL
- 6) NORTHERN AREAS TAXI ASSOCIATION 64 De Grass street, Bethelsdorp ext 21, Port Elizabeth, 6051
- 7.1.) Proposed List of Routes
- 7.1.1.) Minibus taxi-type service
- 7.1.1.1. Port Elizabeth (Origin), Port Elizabeth (Destination) ecbrcwd308(3100NP3100NP00045723)From Bloemendal Extensions 21, 23, 27, 28, 31, 32 into William Slammert Str into Soudien Rd into Rensburg Str proceed to Stanford Rd, Salt Lake taxi rank, via Windvogel terminus via Baatjies Str to Gelvan Terminus, Kobus Rd into Springbok Str into Beetlestone Rd into Stanford Rd into Ablett Str taxi rank, Korsten then into Highfield Rd into Cottrell Str into Stanford Rd into Harrower Rd into Govan Mbeki Ave into Strand Str taxi rank

from Harrower Rd into Fettes Rd into Theale Str then into Govan Mbeki ave into Strand Str taxi rank return via the same route

or return via Strand str into Govan Mbeki Ave into Uitenhage Rd in Kempston Rd into Standford Rd.

7.1.1.2. Port Elizabeth (Origin), Port Elizabeth (Destination) - ecbrcwd309(3100NP3100NP00045724)From Kleinskool Main Rd (Café) into Rensburg Str into Soudien Rd into Rensburg Str proceed to Stanford Rd, Salt Lake taxi rank, via Windvogel terminus via Baatjies Str to Gelvan Terminus, Kobus Rd into Springbok Str into Beetlestone Rd into Stanford Rd into Ablett Str taxi rank, Korsten then into Highfield Rd into Cottrell Str into Stanford Rd into Harrower Rd into Govan Mbeki Ave into Strand Str taxi rank

or

from Harrower Rd into Fettes Rd into Theale Str then into Govan Mbeki ave into Strand Str taxi rank return via the same route

or return via Strand str into Govan Mbeki Ave into Uitenhage Rd in Kempston Rd into Standford Rd.

7.1.1.3. Port Elizabeth (Origin), Port Elizabeth (Destination) - ecbrcwd310(3100NP3100NP00045725)From Booysens Park Shopping Centre, Booysens Park Dr into Stanford Rd, Salt Lake taxi rank, via Windvogel terminus via Baatjies Str to Gelvan Terminus, Kobus Rd into Springbok Str into Beetlestone Rd into Stanford Rd into Ablett Str taxi rank, Korsten then into Highfield Rd into Cottrell Str into Stanford Rd into Harrower Rd into Govan Mbeki Ave into Strand Str taxi rank or

from Harrower Rd into Fettes Rd into Theale Str then into Govan Mbeki ave into Strand Str taxi rank return via the same route

or return via Strand str into Govan Mbeki Ave into Uitenhage Rd in Kempston Rd into Standford Rd.

7.1.1.4. Port Elizabeth (Origin), Port Elizabeth (Destination) - ecbrcwd311(3100NP3100NP00045726)From Vista University, Old Uitenhage Rd into Bethelsdorp Rd, into Dyke Rd into St Leonards Dr into Rottingdean Str into Ditchling into Chase str into Ablett Str taxi rank, Korsten then into Highfield Rd into Cottrell Str into Stanford Rd into Harrower Rd into Govan Mbeki Ave into Strand Str taxi rank

or

from Harrower Rd into Fettes Rd into Theale Str then into Govan Mbeki ave into Strand Str taxi rank return via the same route

or return via Strand str into Govan Mbeki Ave into Uitenhage Rd in Kempston Rd into Standford Rd.

7.1.1.5. Port Elizabeth (Origin), Humansdorp (Destination) - ecbrcwd312(3100NP31008810045727)From Strand Str Taxi Terminus into Govan Mbeki Ave onto the N2 Freeway into Old Cape Rd via Thornhill Railway Station (pick up & drop off), via Block Terminus, Jeffreys Bay (pick up & drop off) and then proceed to Humansdorp Taxi Rank (drop off only) and return via the same route.

or

return via Thornhill cross the N2 Freeway to Loerie taxi rank (drop off & pick up) and then proceed to Hankey and Patensie taxi ranks (pick up & drop off) and return via the same route.

1) AOECWDLB11112) JAM Fortuin 7103275171085 49

4) not available New OL

6) NORTHERN AREAS TAXI ASSOCIATION 64 De Grass street, Bethelsdorp ext 21, Port Elizabeth, 6051 3) 27 KRIEL STREET, HILLSIDE, PORT ELIZABETH, 6059 NORTHERN AREAS TAXI ASSOCIATION 5) 1 x 15 (Seating)

Gazette Number: GGECWD237 (13 Nov 2015)

- 7.1.) Proposed List of Routes
- 7.1.1.) Minibus taxi-type service
- 7.1.1.1. Port Elizabeth (Origin), Port Elizabeth (Destination) ecbrcwd308(3100NP3100NP00045723)From Bloemendal Extensions 21, 23, 27, 28, 31, 32 into William Slammert Str into Soudien Rd into Rensburg Str proceed to Stanford Rd, Salt Lake taxi rank, via Windvogel terminus via Baatjies Str to Gelvan Terminus, Kobus Rd into Springbok Str into Beetlestone Rd into Stanford Rd into Ablett Str taxi rank, Korsten then into Highfield Rd into Cottrell Str into Stanford Rd

into Harrower Rd into Govan Mbeki Ave into Strand Str taxi rank

٥r

from Harrower Rd into Fettes Rd into Theale Str then into Govan Mbeki ave into Strand Str taxi rank return via the same route

or return via Strand str into Govan Mbeki Ave into Uitenhage Rd in Kempston Rd into Standford Rd.

7.1.1.2. Port Elizabeth (Origin), Port Elizabeth (Destination) - ecbrcwd309(3100NP3100NP00045724)From Kleinskool Main Rd (Café) into Rensburg Str into Soudien Rd into Rensburg Str proceed to Stanford Rd, Salt Lake taxi rank, via Windvogel terminus via Baatjies Str to Gelvan Terminus, Kobus Rd into Springbok Str into Beetlestone Rd into Stanford Rd into Ablett Str taxi rank, Korsten then into Highfield Rd into Cottrell Str into Stanford Rd into Harrower Rd into Govan Mbeki Ave into Strand Str taxi rank

or

from Harrower Rd into Fettes Rd into Theale Str then into Govan Mbeki ave into Strand Str taxi rank return via the same route

or return via Strand str into Govan Mbeki Ave into Uitenhage Rd in Kempston Rd into Standford Rd.

7.1.1.3. Port Elizabeth (Origin), Port Elizabeth (Destination) - ecbrcwd310(3100NP3100NP00045725)From Booysens Park Shopping Centre, Booysens Park Dr into Stanford Rd, Salt Lake taxi rank, via Windvogel terminus via Baatjies Str to Gelvan Terminus, Kobus Rd into Springbok Str into Beetlestone Rd into Stanford Rd into Ablett Str taxi rank, Korsten then into Highfield Rd into Cottrell Str into Stanford Rd into Harrower Rd into Govan Mbeki Ave into Strand Str taxi rank or

from Harrower Rd into Fettes Rd into Theale Str then into Govan Mbeki ave into Strand Str taxi rank return via the same route

or return via Strand str into Govan Mbeki Ave into Uitenhage Rd in Kempston Rd into Standford Rd.

7.1.1.4. Port Elizabeth (Origin), Port Elizabeth (Destination) - ecbrcwd311(3100NP3100NP00045726)From Vista University, Old Uitenhage Rd into Bethelsdorp Rd, into Dyke Rd into St Leonards Dr into Rottingdean Str into Ditchling into Chase str into Ablett Str taxi rank, Korsten then into Highfield Rd into Cottrell Str into Stanford Rd into Harrower Rd into Govan Mbeki Ave into Strand Str taxi rank

or

from Harrower Rd into Fettes Rd into Theale Str then into Govan Mbeki ave into Strand Str taxi rank return via the same route

or return via Strand str into Govan Mbeki Ave into Uitenhage Rd in Kempston Rd into Standford Rd.

7.1.1.5. Port Elizabeth (Origin), Humansdorp (Destination) - ecbrcwd312(3100NP31008810045727)From Strand Str Taxi Terminus into Govan Mbeki Ave onto the N2 Freeway into Old Cape Rd via Thornhill Railway Station (pick up & drop off), via Block Terminus, Jeffreys Bay (pick up & drop off) and then proceed to Humansdorp Taxi Rank (drop off only) and return via the same route.

or

return via Thornhill cross the N2 Freeway to Loerie taxi rank (drop off & pick up) and then proceed to Hankey and Patensie taxi ranks (pick up & drop off) and return via the same route.

1) AOECWDLB11112) E HENDRIKS 8712255155089 52

3) ANDRISKRAAL, PATENSIE, 6330 Humansdorp Taxi Association

4) not available New OL

5) 1 x 15 (Seating)

6) Humansdorp Taxi Association P.O Box 1359, Humansdorp, Humansdorp, 6300

on P.O Box 1359, Humansdorp, Gazette Number: GGECWD237 (13 Nov 2015)

- 7.1.) Proposed List of Routes
- 7.1.1.) Minibus taxi-type service
- 7.1.1.1. Hankey (Origin), Uitenhage (Destination) ecbrcwd120(3100743100L910045490)From Hankey taxi rank onto R331 via Loerie onto N2 onto R334 to Durban Rd taxi rank, Uitenhage (pick up & drop off) and return via the same route.
- 7.1.1.2. Hankey (Origin), Mosselbay (Destination) ecbrcwd121(3100744100EE10045491)From Hankey taxi rank onto R330 via Humansdorp taxi rank (pick up & drop off) onto R102 via Clarkson shelters (pick up & drop off) onto N2 via Stormsriver Post Office (drop off & pick up), via Kwanokuthula taxi rank, Plettenberg Bay (drop off) via Thembalethu taxi rank, George (drop off) to Kwanonqaba taxi rank, Mossel Bay (drop off) and return via the same route.
- 7.1.1.3. Hankey (Origin), Pietersburg (Destination) ecbrcwd123(3100745100H410045494)From Hankey taxi rank onto the R331 onto the N2 via Port Elizabeth via Grahamstown via Fort Beaufort onto N5 via Queenstown via, Aliwal North (pick up & drop off) via Bloemfontein onto N1 via Kroonstad via, Pretoria (pick up & drop off) proceed to Moria taxi rank, Pietersburg (pick up & drop off) and return via the same route.
- 7.1.1.4. Hankey (Origin), Middelburg EC (Destination) ecbrcwd125(3100743100DM10045497)From Hankey taxi rank onto the R331 via Humansdorp onto the R102 onto R62 via Kareedouw via Misgund via Uniondale onto N9 via Aberdeen via Graaff-Reinet to Thembalethu taxi rank, Middleburg (pick up & drop off) and return via the same route.

- 7.1.1.5. Hankey (Origin), Oudtshoorn (Destination) ecbrcwd127(3100744100GA10045499)From Hankey taxi rank onto the R331 via Humansdorp onto the R102 onto R62 via Kareedouw via Joubertina via Avontuur onto R29 to Unieplein taxi rank, Oudtshoorn (pick up & drop off) and return via the same route.
- 7.1.1.6. Patensie (Origin), Hankey (Destination) ecbrcwd145(3100GK31007400045520)From Patensie taxi rank onto the R331 to Hankey taxi rank (drop off & pick up) and return via the same route.
- 7.1.1.7. Patensie (Origin), Humansdorp (Destination) ecbrcwd146(3100GK31008800045521)From Patensie taxi rank onto the R331 via Hankey Taxi Rank (drop off & pick up)proceed onto the R330 to Humansdorp taxi rank (drop off & pick up) and return via the same route.
- 7.1.1.8. Patensie (Origin), Griffin Street Taxi Rank (Port Elizabeth) (Destination) ecbrcwd147(3100GK320AG910045522)From Patensie taxi rank onto the R331 via Hankey taxi rank (drop off & pick up) then onto the R330 via Humansdorp taxi rank (drop off & pick up) proceed onto the R102 via Friendly Grocer Taxi rank, Jeffreys Bay (drop off & pick up) then onto the N2 Freeway to Port Elizabeth onto Stanford Road with stops at Cleary Park taxi rank (pick up & drop off), Livingstone Hospital (pick up & drop off), Mercantile Hospital (pick up & drop off) to Griffen Str taxi rank (pick up & drop off) and return via the same route.
- 1) AOECWDLB11112) Mzukisi Theophilus Mafuya 72 6909185593080
- 4) not available New OL
- 6) PORT ELIZABETH AND DISTRICTS TAXI ASSOCIATION 801 CORNER HOUSE, MAIN STREET, PORT ELIZABETH, 6001
- 3) 15 Magaba Street, Zwide, Port Elizabeth, 6205 PORT ELIZABETH AND DISTRICTS TAXI ASSOCIATION
 1) 1 x 15 (Seating)
- Gazette Number: GGECWD237 (13 Nov 2015)

- 7.1.) Proposed List of Routes
- 7.1.1.) Minibus taxi-type service
- 7.1.1.1. Njoli Square (Nelson Mandela Rural) (Origin), Griffin Street Taxi Rank (Port Elizabeth) (Destination) ecbrcwd021(3209UO320AG900045298)From Njoli Square, Kwazakhele along Njoli Rd into Ntshekisa Str into Commercial Rd,

Govan Mbeki Ave to Griffen Str Taxi Rank and return via Holland Str into Govan Mbeki Ave onto Settlers Freeway into Burman Road into Old Grahamstown Rd into Ferguson via Mendi Rd into Ngesi str into Ntshekisa Rd into Njoli Road to Njoli Square,Kwazakhele.

- 7.1.1.2. Veeplaas (Nelson Mandela Rural) (Origin), Griffin Street Taxi Rank (Port Elizabeth) (Destination) ecbrcwd030(32007X320AG900045308)From Crown taxi rank, Koyana Str, Veeplaas along Koyana Str into Njoli Rd into Ntshekisa str into Commercial Rd into Govan Mbeki Ave into Griffen Str taxi rank And return via the same route or via Settlers freeway into Commercial Rd into Uitenhage Rd into Spondo Str into Soweto Square into Mbane str into Koyana Str to Crown taxi rank, Koyana Str.
- 7.1.1.3. NU6 Motherwell (Nelson Mandela Rural) (Origin), Griffin Street Taxi Rank (Port Elizabeth) (Destination) ecbrcwd038(3209UR320AG900045315)From NU6 taxi rank, Weza Str, Motherwell into Nzunga Str onto M17 into old Grahamstown Rd through Swartkops, onto N2 freeway through to Griffen Str taxi rank and return via M17 into Nzunga Str into Weza Str into Nyara str into Kaulela Str into Tyityaba Str into Nkcembe Str to Xhama str taxi rank, N12, Motherwell.
- 7.1.1.4. GOVAN MBEKI (PE-Central) (Origin), UPE (Urban) (Nelson Mandela Rural) (Destination) ecbrcwd042(332AG83209UN00045342)From Griffen str taxi rank, Holland Str into Govan Mbeki Ave onto Settlers freeway into Humewood Dr into 2nd Ave into College Campus, into 3rd Ave into Erasmus dr into Admirelity Dr into University Drive and turn at UPE Entrance and return via the same route.
- 7.1.1.5. MKWENKWE (KwaDwesi) (Origin), Griffin Street Taxi Rank (Port Elizabeth) (Destination) ecbrcwd046(332EVB320AG900045349)From Mkwenkwe str taxi rank, Kwadwesi along Mkwenkwe str cross Uitenhage rd into Ralo str into Bethelsdorp rd into Uitenhage rd into Commercial rd into Govan Mbeki Ave into Griffen str taxi rank and return via the same route.
- 7.1.1.6. Griffin Street Taxi Rank (Port Elizabeth) (Origin), East London (Destination) ecbrcwd055(320AG931004U10045358)From Griffen Str taxi rank Holland Str into Govan Mbeki Avenue onto Settlers Freeway, N2 north via Colchester, via Grahamstown, via Beaufort Street taxi rank (drop off) via Peddie taxi rank (drop off) to Cathcart Str taxi rank, King William's Town (pick up & drop off) proceed onto N2 to Mdantsane, Qumza High Way taxi rank, East London (pick up & drop off) and return via the same route.
- 7.1.1.7. NJOLI (Kwazakhele) (Origin), Siwalala Taxi Rank (Destination) ecbrcwd057(332GEE30014I10045360)From Singlemen's Quarters taxi rank, Njoli Rd, Kwazakhele into Ntshekisa Str into Ferguson Rd into old Grahamstown rd onto N2 via Nanaga via Grahamstown via Peddie via King William's Town via Komga via Butterworth (drop off) via Idutywa (drop off), via Umtata Main rank, York rd (pick up & drop off) and return via the same route.
- 7.1.1.8. Griffin Street Taxi Rank (Port Elizabeth) (Origin), Humansdorp (Destination) -

ecbrcwd062(320AG931008810045366)From Griffin Str taxi rank Holland Str into Govan Mbeki Ave onto Settlers Freeway, onto N2 via R330 to Hankey Main Rd taxi rank (pick up & drop off) proceed R330 to Meerblock taxi rank, Jeffreys Bay (pick up & drop off) back onto R330 onto R102 to Humansdorp taxi rank (pick up & drop off) and return via R102 onto N2 to Griffen Str taxi rank, Port Elizabeth.

1) AOECWDLB11112) N WILLIAMS 6405115237088 76

3) 16B JOZA LOCATION, GRAHAMSTOWN, 6140 GRAHAMSTOWN TAXI ASSOCIATION

4) not available New OL

5) 1 x 13 (Seating)

- 6) GRAHAMSTOWN TAXI ASSOCIATION 7 LINK STREET, GRAHAMSTOWN, GRAHAMSTOWN, 6140
- Gazette Number: GGECWD237 (13 Nov 2015)

- 7.1.) Proposed List of Routes
- 7.1.1.) Minibus taxi-type service
- 7.1.1.1. Grahamstown (Origin), Durban Taxi Rank (Destination) ecbrcwd0988(31006E20018410205273)From Grahamstown Taxi Rank, Link Street, join Beaufort Street via Raglan Road, join N2 via Peddie, King William's Town, Butterworth, Idutywa, Umtata, Kokstad, Port Sheptone to Durban Taxi Rank (drop off and pick up) and return via the same route.
- 7.1.1.2. Grahamstown (Origin), Grahamstown (Grahamstown) (Destination) ecbrcwd0986(31006E32008300201546)From Queens Street, join Beaufort Street, Raglan Road via Vukani Location, Kenya, "B" Street, "D" Street, Newtown Extension join Raglan Road and return on the same route.
- 7.1.1.3. Grahamstown (Origin), Grahamstown (Grahamstown) (Destination) ecbrcwd0985(31006E32008300201545)From Queen Street Taxi Rank, join High Street, Elliff Street, via Hoegenoeg, Extension 10 and return on the same route.
- 7.1.1.4. Grahamstown (Origin), Grahamstown (Destination) ecbrcwd086(31006E31006E00045447)1. From Queen Str taxi rank into Chapel Str into Beaufort Str and Raglan Rd into Albert Rd into "A" Street into Kenya into "B" Street into "D" Street then into Newtown Extension into Raglan Rd and return via the same route.
 - 2. From Queen Str taxi rank into Chapel Str into Beaufort Str and Raglan Rd into Albert Rd into Mandela Rd Tantyi, turn into Ncame Str, Joza into Sani Str, Extension 5, 6, 7 and 8, then turn into Vellem Str into Nompondo and return via the same route.
 - 3. From Queen Str taxi rank into Chapel Str into Beaufort Str and Raglan Rd into Albert Rd into "B" Street into "D" Street then into Newtown Extension into Raglan Rd and return via the same route.
- 7.1.1.5. Grahamstown (Origin), Motherwell (Nelson Mandela Rural) (Destination) ecbrcwd087(31006E3200JS10045448)From taxi rank, Link str, Grahamstown into Beaufort str onto N2 freeway via Colchester to Ngxungxu taxi rank, Ngonyama str, Motherwell, Port Elizabeth (pick up & drop off) and return via the same route.
- 7.1.1.6. Grahamstown (Origin), Khayelitsha (Khayelitsha) (Destination) ecbrcwd088(31006E4200P910045449)From taxi rank, Link str, Grahamstown into Beaufort str onto N2 freeway via Colchester via Port Elizabeth via Hankey via Humansdorp via N2 Freeway via Kwanothula taxi rank, Plettenberg Bay (pick up & drop off) via taxi rank into Nielson Str, Knysna (pick up & drop off) via Thembalethu taxi rank, George (pick up & drop off) via Kwanonqaba taxi rank, Mossel Bay (pick up & drop off) proceed to Khayelitsha taxi rank, Cape Town (pick up & drop off) and return via the same route.
- 7.1.1.7. Grahamstown (Origin), King Williams Town Taxi Rank (Destination) ecbrcwd089(31006E30012U10045450)From taxi rank, Link str, Grahamstown via Beaufort str via Raglan rd onto N2 freeway via Peddie to King taxi rank, Tyler str, King William's Town (pick up & drop off) and return via the same route.
- 7.1.1.8. Grahamstown (Origin), Cradock (Destination) ecbrcwd090(31006E31003H10045451)From taxi rank, Link str, Grahamstown via Beaufort str into Somerset str via Cradock rd via Bedford taxi rank (pick up & drop off) proceed to Lingelihle taxi rank, Cradock (pick up & drop off) and return via the same route.
- 7.1.1.9. Grahamstown (Origin), Graaff-Reinet (Destination) ecbrcwd091(31006E31006B10045452)From taxi rank, Link str, Grahamstown via Beaufort str into Somerset str via Riebeeck East via Kommadagga, via Cradock via Somerset East taxi rank (pick up & drop off) proceed to Goedhals Square taxi rank, Graaff-Reinet (pick up & drop off) and return via the same route.
- 7.1.1.1 Grahamstown (Origin), Humansdorp (Destination) ecbrcwd092(31006E31008810045454)From taxi rank, Link str, Grahamstown via Beaufort str via Raglan Rd onto N2 freeway via Colchester via Port Elizabeth proceed to Humansdorp taxi rank (pick up & drop off) and return via the same route.
- 7.1.1.1 Grahamstown (Origin), Umtata (Destination) ecbrcwd094(31006E3100L110045456)From taxi rank, Link str, Grahamstown via Beaufort str via Raglan rd onto N2 freeway via Peddie via King taxi rank, Tyler str, King William's Town (pick up & drop off) via Kei rd via Butterworth via Idutywa proceed to Golden Egg taxi rank, Umtata (pick up & drop off) and return via the same route.

- 7.1.1.1 Grahamstown (Origin), Uitenhage (Destination) ecbrcwd095(31006E3100L910045457)From taxi rank, Link str, Grahamstown via Beaufort str via Raglan rd onto N2 freeway via Colchester via Ngxungxu taxi rank, Ngonyama str, Motherwell, Port Elizabeth (pick up & drop off) proceed to Durban rd taxi rank, Uitenhage (pick up & drop off) and return via the same route
- 7.1.1.1 Grahamstown (Origin), Johannesburg Taxi Rank (Destination) ecbrcwd096(31006E1000Z310045458)From taxi rank, Link str, Grahamstown via Beaufort str via Raglan rd onto N2 freeway via Fort Beaufort via Seymore via Whittlesea, Queenstown via Jamestown via Aliwal North via Rouxville, via Bloemfontein proceed to Park Station taxi rank, Johannesburg (pick up & drop off) and return via the same route.
- 7.1.1.1 Grahamstown (Origin), Keiskammahoek (Destination) ecbrcwd097(31006E31009D10045459)From taxi rank, Link str, Grahamstown via Beaufort str via Raglan rd onto N2 freeway via Peddie via King William's Town onto the R63 then onto R62 to Keiskamma Hoek taxi rank (pick up & drop off) and return via the same route.
- 7.1.1.1 Grahamstown (Origin), Mdantsane (East London) (Destination) ecbrcwd098(31006E3204IW10045461)From taxi rank, Link str, Grahamstown via Beaufort str via Raglan rd onto N2 freeway via Peddie via King William's Town proceed to Highway taxi rank, Mdantsane, East London (pick up & drop off) and return via the same route.
- 7.1.1.1 Grahamstown (Origin), Alice (Destination) ecbrcwd093(31006E31000B10045455)From taxi rank, Link str, Grahamstown via Beaufort str via Raglan Rd onto N2 freeway via Fort Beaufort to Alice taxi rank (pick up & drop off) and return via the same route.
- 7.1.1.1 Grahamstown (Origin), Grahamstown (Destination) ecbrcwd09890(31006E31006E00205287)From Link Street Taxi Rank, Grahamstown, join Beaufort Street and turn to Cradock Road to Riebeeck East Taxi Rank (drop off and pick up) and return via the same route.
- 7.1.1.1 Grahamstown (Origin), Alicedale (Destination) ecbrcwd0989(31006E31000C00205274)From Link Street Taxi Rank, Grahamstown join Beaufort Street, join N2 to Nonzwakazi Taxi, Alicedale (drop off and pick up) and return via the same route.
- 1) AOECWDLB11112) Phakamile Nkothobe 7706155764082
- 3) 14 MDINGI STREET, ZWIDE, PORT ELIZABETH, 6201 NORWICH LONG DISTANCE TAXI ASSOCIATION 5) 1 x 15 (Seating)

- 4) not available New OL
- 6) NORWICH LONG DISTANCE TAXI ASSOCIATION PO BOX Gazette Number: GGECWD237 (13 Nov 2015) 22078, MAIN STREET, PORT ELIZABETH, 6001
- 7.1.) Proposed List of Routes
- 7.1.1.) Minibus taxi-type service
- 7.1.1.1. Norwich (Nelson Mandela Rural) (Origin), Uitenhage (Destination) ecbrcwd194(3209UM3100L900045581)From Norwich rank along Strand Street into Russell Rd, into Govan Mbeki Ave, Along Commercial Rd, into Uitenhage Rd, into Dyke Rd, into Old Uitenhage Rd, into Constitution rank, Uitenhage and return via the same route.
- 7.1.1.2. Norwich (Nelson Mandela Rural) (Origin), Seaview (Seaview) (Destination) ecbrcwd195(3209UM32001J00045583)From Norwich rank along Strand Str into M9 into Walmer Boulevard into Fifth Ave, into Villiers Rd into Sixth Ave into Main Rd (Walmer) into 17th Ave into Harold Str (Charlo) into Walter Rd into Buffelsfontein Rd (Mount Pleasant) into Seaview Rd into Old Seaview Road Bus shelters and return via the same route.
- 7.1.1.3. Norwich (Nelson Mandela Rural) (Origin), Missionvale (Nelson Mandela Rural) (Destination) ecbrcwd196(3209UM32007W00045584)From Norwich rank along Strand Str into Russell Rd into Govan Mbeki Ave into Uitenhage Rd into Commercial Rd into Uitenhage Rd into Dyke Rd into Rottingdean Rd into St. Leonards Rd into Dyke Road into Old Bethelsdorp Rd into Old Uitenhage Rd (Missionvale) to bus shelters at Vista University and return via the same route.
- 7.1.1.4. Norwich (Nelson Mandela Rural) (Origin), Cape Town CBD (City of Cape Town) (Destination) ecbrcwd199(3209UM4209SS10045588)From Norwich Taxi Rank into Strand Str into Victoria Quay, into Manchester Str, into Govan Mbeki Ave into Mount Rd onto the N2, via Humansdorp Taxi Rank (drop off & pick up) via the New Horizons taxi rank, Plettenberg Bay (drop off & pick up) via Knysna Taxi Rank in Nelson Street (drop off & pick up) via Norwich Taxi Rank, St. Marks Square, George (pick up & drop off) via Mossel Bay Taxi rank in Bill Jeffrey Dr (pick up & drop off) to Belhar taxi rank on the corner of Alabama & Hanover Str, Cape Town (pick up & drop off) and return via the same route.
- 7.1.1.5. Norwich (Nelson Mandela Rural) (Origin), Cradock (Destination) ecbrcwd203(3209UM31003H10045594)From Norwich Taxi Rank into Strand Str into Victoria Quay into Manchester Str, into Govan Mbeki Ave onto N2 via Colchester, via Paterson rank (pick up & drop off), via Cookhouse Station (pick up & drop off) via Norwich Long Distance Taxi Rank, Francis Str, Somerset East (pick up & drop off) to Beeren Str taxi rank, Cradock (pick up & drop off) and return via the same route.

- 7.1.1.6. Norwich (Nelson Mandela Rural) (Origin), East London Taxi City Rank (Destination) ecbrcwd204(3209UM30013F10045595)From Norwich Taxi Rank into Strand Str into Victoria Quay into Manchester Str, into Govan Mbeki Ave, onto N2 north via Colchester, Grahamstown, Peddie, King William's Town to East London City Taxi Rank (drop off only) and return via the same route.
- 1) AOECWDLB11112) G. TOTO 7604085699082 94

3) 181 MATHANZIMA STREET, MOTHERWELL, PORT ELIZABETH, 6001 PORT ELIZABETH AND DISTRICTS TAXI ASSOCIATION

5) 1 x 15 (Seating)

Gazette Number: GGECWD237 (13 Nov 2015)

- 4) not available New OI
- 6) PORT ELIZABETH AND DISTRICTS TAXI ASSOCIATION 801 CORNER HOUSE, MAIN STREET, PORT ELIZABETH,
- 7.1.) Proposed List of Routes
- 7.1.1.) Minibus taxi-type service
- 7.1.1.1. Njoli Square (Nelson Mandela Rural) (Origin), Griffin Street Taxi Rank (Port Elizabeth) (Destination) ecbrcwd021(3209UO320AG900045298)From Njoli Square, Kwazakhele along Njoli Rd into Ntshekisa Str into

Govan Mbeki Ave to Griffen Str Taxi Rank and return via Holland Str into Govan Mbeki Ave onto Settlers Freeway into Burman Road into Old Grahamstown Rd into Ferguson via Mendi Rd into Ngesi str into Ntshekisa Rd into Njoli Road to Njoli Square, Kwazakhele.

- 7.1.1.2. NU6 Motherwell (Nelson Mandela Rural) (Origin), Griffin Street Taxi Rank (Port Elizabeth) (Destination) ecbrcwd038(3209UR320AG900045315)From NU6 taxi rank, Weza Str, Motherwell into Nzunga Str onto M17 into old Grahamstown Rd through Swartkops, onto N2 freeway through to Griffen Str taxi rank and return via M17 into Nzunga Str into Weza Str into Nyara str into Kaulela Str into Tyityaba Str into Nkcembe Str to Xhama str taxi rank, N12, Motherwell.
- 7.1.1.3. GOVAN MBEKI (PE-Central) (Origin), UPE (Urban) (Nelson Mandela Rural) (Destination) ecbrcwd042(332AG83209UN00045342)From Griffen str taxi rank, Holland Str into Govan Mbeki Ave onto Settlers freeway into Humewood Dr into 2nd Ave into College Campus, into 3rd Ave into Erasmus dr into Admirelity Dr into University Drive and turn at UPE Entrance and return via the same route.
- 7.1.1.4. MKWENKWE (KwaDwesi) (Origin), Griffin Street Taxi Rank (Port Elizabeth) (Destination) ecbrcwd046(332EVB320AG900045349)From Mkwenkwe str taxi rank, Kwadwesi along Mkwenkwe str cross Uitenhage rd into Ralo str into Bethelsdorp rd into Uitenhage rd into Commercial rd into Govan Mbeki Ave into Griffen str taxi rank and return via the same route.
- 7.1.1.5. Griffin Street Taxi Rank (Port Elizabeth) (Origin), East London (Destination) ecbrcwd055(320AG931004U10045358)From Griffen Str taxi rank Holland Str into Govan Mbeki Avenue onto Settlers Freeway, N2 north via Colchester, via Grahamstown, via Beaufort Street taxi rank (drop off) via Peddie taxi rank (drop off) to Cathcart Str taxi rank, King William's Town (pick up & drop off) proceed onto N2 to Mdantsane, Qumza High Way taxi rank, East London (pick up & drop off) and return via the same route.
- 7.1.1.6. NJOLI (Kwazakhele) (Origin), Engcobo (Destination) ecbrcwd058(332GEE31005D10045362)From Singlemen's Quarters taxi rank, Njoli rd, Kwazakhele into Ntshekisa Str into Ferguson Rd into old Grahamstown Rdn into Baxter Rd into Burman Rd onto N2 via Nanaga via Grahamstown, via Fort Beaufort via Seymour via Whittlesea via Queenstown via Cofimvaba to Engcobo High str taxi rank (pick up & drop off) and return via the same route.
- 7.1.1.7. Griffin Street Taxi Rank (Port Elizabeth) (Origin), Humansdorp (Destination) ecbrcwd062(320AG931008810045366)From Griffin Str taxi rank Holland Str into Govan Mbeki Ave onto Settlers Freeway, onto N2 via R330 to Hankey Main Rd taxi rank (pick up & drop off) proceed R330 to Meerblock taxi rank, Jeffreys Bay (pick up & drop off) back onto R330 onto R102 to Humansdorp taxi rank (pick up & drop off) and return via R102 onto N2 to Griffen Str taxi rank, Port Elizabeth.
- 7.1.1.8. Seyisi Square (Nelson Mandela Rural) (Origin), Griffin Street Taxi Rank (Port Elizabeth) (Destination) ecbrcwd023(3209UP320AG900045300)From Seyisi Square taxi rank, Kwazakhele along Seyisi Str into Maqanda Str into Moduka Str into Ntshekisa Str into Commercial Rd into Govan Mbeki Ave to Griffin Str taxi rank and return via Holland Str into Govan Mbeki Ave onto Settlers Freeway into Burman Road into Old Grahamstown Rd into Ferguson Rd into Ave A into Tshangana Str into Maqanda Str into Seyisi Square taxi rank.

1) AOECWDLB11112) CALABASH LODGE & TOURS CC 97 CK966374423

3) P.O. BOX 71688, CENTRALHILL, PORT ELIZABETH, 6006

4) not available New OL

5) 1 x 8 (Seating)

Gazette Number: GGECWD237 (13 Nov 2015)

- 7.1.) Proposed List of Routes
- 7.1.1.) Charter service
- 7.1.1.1. Nelson Mandela Metropolitan area (Origin), Nelson Mandela Metropolitan area (Destination) -ECBRCWDCHART002(3100P03100P000128168)FROM POINTS SITUATED WITHIN THE NELSON MANDELA METROPOLITAN AREA OF PORT ELIZABETH TO POINTS SITUATED WITHIN THE PROVINCE OF THE EASTERN CAPE AND RETURN
- 1) AOECWDLB11122) GP MARWANQA 6211170655085
- PO BOX 17329, SALTVILLE, PORT ELIZABETH, 6059 Algoa Taxi Association

5) 1 x 13 (Seating)

4) not available New OL 5) 1 x 6) Algoa Taxi Association PO Box 82, Cleary Estate, Port Gazet

Gazette Number: GGECWD237 (13 Nov 2015)

 Algoa Taxi Association PO Box 82, Cleary Estate, Pol Elizabeth, 6059

- 7.1.) Proposed List of Routes
- 7.1.1.) Minibus taxi-type service
- 7.1.1.1. Cleary Park (Nelson Mandela Rural) (Origin), STRAND(S/B) (PE-Central) (Destination) ecbrcwd008(3209PK332F7Y00045282)a) From Cleary Park taxi rank into University rd into Standford rd into Gail
 rd into Kobus rd into Beetlestone rd into Standford rd into Ablett str into Highfield rd into Cottrell str into Standford rd
 across into Harrower rd into Fettes rd left at Traffic circle to Hennens and into Govan Mbeki ave proceed until Russell rd
 and then into Strand str until rank and return via the same route.
 - b) From Cleary Park taxi rank into University rd into Standford rd proceed until Bridge turn left on N2 and proceed to town into Strand str until taxi rank and return via Govan Mbeki into Harrower rd across into Standford rd proceed into University rd into Cleary Park taxi rank.
- 7.1.1.2. Cleary Park (Nelson Mandela Rural) (Origin), Booysens Park (Nelson Mandela Rural) (Destination) ecbrcwd011(3209PK32007600045286)(a) From Cleary Park taxi rank into Norman Middleton into Standford rd into
 Booysens Park dr until the 4th stop. Turn into William Slammert dr proceed to Ext 3 & 4 and return via the same route to
 Booysens Park dr then into Coriander str into Sapphire Cresc into Coral rd to the corner of Coral & Booysens Park dr and
 turn to new area Ext 3 & 4 and return along the same route.
 - (b) From Cleary Park taxi rank into Norman Middleton into Standford Rd into Booysens Park drive until Booysens Park Shopping Centre taxi rank and return via the same route
- 7.1.1.3. Cleary Park (Nelson Mandela Rural) (Origin), Bloemendal (Nelson Mandela Rural) (Destination) ecbrcwd013(3209PK32007P00045288)a) From Cleary Park taxi rank into Norman Middleton over Standford into
 Rensburg str into Soudien rd through William Slammert over Lawrence Erasmus dr into Kroonenberg str into Kayser str
 into William Slammert dr then into Lingelelie into Mputho str to Jacksonville and return via the same route.
 - b) From Cleary Park taxi rank into Norman Middleton into Standford rd into Lawrence Erasmus dr into William Slammert and across until in Timothy Valley and return via the same route.
- 7.1.1.4. Cleary Park (Nelson Mandela Rural) (Origin), Greenacres (Nelson Mandela Rural) (Destination) ecbrcwd014(3209PK3209PF00045289)From Cleary Park taxi rank into Standford rd into Kempston rd into Langenhoven dr into

Ring rd into taxi rank at Checkers at Greenacres and return via the same route.

- 7.1.1.5. Kleinskool (Nelson Mandela Rural) (Origin), Cleary Park (Nelson Mandela Rural) (Destination) ecbrcwd017(32007T3209PK00045292)From Lee Samuels/Landon str, Ext 36, Kleinskool into Kleinskool Main rd into Bethelsdorp rd serving Ext 27, 28, 29 and then into Rensburg str via Arcadia to Cleary Park taxi rank and return via the same route.
- 1) AOECWDLB11122) UNATHI MPHATHISWA 87050654100823) 145 MATHANZIMA STREET, NU 2 MOTHERWELL, 36 PORT ELIZABETH, 6211 PORT ELIZABETH AND DISTRICTS TAXI ASSOCIATION

4) not available New OL

5) 1 x 15 (Seating) Gazette Number: GGECWD237 (13 Nov 2015)

6) PORT ELIZABETH AND DISTRICTS TAXI ASSOCIATION 801 CORNER HOUSE, MAIN STREET, PORT ELIZABETH, 6001

7.1.) Proposed List of Routes

7.1.1.) Minibus taxi-type service

7.1.1.1. Veeplaas (Nelson Mandela Rural) (Origin), DURBAN (Korsten) (Destination) - ecbrcwd029(32007X332AQQ00045307)From Crown taxi rank, Koyana Str, Veeplaas along Koyana Str into Spondo Str

29

Uitenhage Rd into Chase Str into Keeton Str into Lindsay Rd into Standford Rd into Durban Rd taxi rank. Korsten and return via the same route.

- 7.1.1.2. Veeplaas (Nelson Mandela Rural) (Origin), Griffin Street Taxi Rank (Port Elizabeth) (Destination) ecbrcwd030(32007X320AG900045308)From Crown taxi rank, Koyana Str, Veeplaas along Koyana Str into Njoli Rd into Ntshekisa str into Commercial Rd into Govan Mbeki Ave into Griffen Str taxi rank And return via the same route or via Settlers freeway into Commercial Rd into Uitenhage Rd into Spondo Str into Soweto Square into Mbane str into Koyana Str to Crown taxi rank, Koyana Str.
- 7.1.1.3. NU6 Motherwell (Nelson Mandela Rural) (Origin), Griffin Street Taxi Rank (Port Elizabeth) (Destination) ecbrcwd038(3209UR320AG900045315)From NU6 taxi rank, Weza Str, Motherwell into Nzunga Str onto M17 into old Grahamstown Rd through Swartkops, onto N2 freeway through to Griffen Str taxi rank and return via M17 into Nzunga Str into Weza Str into Nyara str into Kaulela Str into Tyityaba Str into Nkcembe Str to Xhama str taxi rank, N12, Motherwell.
- 7.1.1.4. GOVAN MBEKI (PE-Central) (Origin), UPE (Urban) (Nelson Mandela Rural) (Destination) ecbrcwd042(332AG83209UN00045342)From Griffen str taxi rank, Holland Str into Govan Mbeki Ave onto Settlers freeway into Humewood Dr into 2nd Ave into College Campus, into 3rd Ave into Erasmus dr into Admirelity Dr into University Drive and turn at UPE Entrance and return via the same route.
- 7.1.1.5. Griffin Street Taxi Rank (Port Elizabeth) (Origin), Mount Pleasant B(Urban) (Nelson Mandela Rural) (Destination) ecbrcwd044(320AG93209US00045347)From Griffen Str taxi rank, Holland Str into Govan Mbeki Ave onto Settlers freeway into Walmer Boulevard into 5th Ave into Villiers Rd into 6th Ave into Main Road (Walmer) into William Moffat Str into Harold Str (Charlo) into Walter Rd into Buffelsfontein Rd (Mount Pleasant) into Athlone Str into Cyrill Str taxi rank and return via High Str same route or Buffelsfontein, Walmer Boulevard, onto Settlers freeway, Strand Str to Griffen Str taxi
- 7.1.1.6. NJOLI (Kwazakhele) (Origin), Durban Metro (Destination) ecbrcwd056(332GEE21004R10045359)From Singlemen's Quarters taxi rank, Njoli Rd, Kwazakhele into Ntshekisa Str into Ferguson Rd into old Grahamstown rd onto N2 via Nanaga via Grahamstown via Peddie via King William's Town via Komga via Butterworth (drop off) via Idutywa (drop off), via Umtata Main rank, York rd (drop off & pick up) via Qumbu (drop off) via Mount Frere via Mount Ayliff via Kokstad via Hardin via Port Shepstone via Empangeni to Beria Str taxi rank, Durban (pick up & drop off) and return via the same route.
- 7.1.1.7. NJOLI (Kwazakhele) (Origin), Engcobo (Destination) ecbrcwd058(332GEE31005D10045362)From Singlemen's Quarters taxi rank, Njoli rd, Kwazakhele into Ntshekisa Str into Ferguson Rd into old Grahamstown Rdn into Baxter Rd into Burman Rd onto N2 via Nanaga via Grahamstown, via Fort Beaufort via Seymour via Whittlesea via Queenstown via Cofimvaba to Engcobo High str taxi rank (pick up & drop off) and return via the same route.
- 7.1.1.8. Griffin Street Taxi Rank (Port Elizabeth) (Origin), Humansdorp (Destination) ecbrcwd062(320AG931008810045366)From Griffin Str taxi rank Holland Str into Govan Mbeki Ave onto Settlers Freeway, onto N2 via R330 to Hankey Main Rd taxi rank (pick up & drop off) proceed R330 to Meerblock taxi rank, Jeffreys Bay (pick up & drop off) back onto R330 onto R102 to Humansdorp taxi rank (pick up & drop off) and return via R102 onto N2 to Griffen Str taxi rank, Port Elizabeth.
- 1) AOECWDLB11122) UNATHI MPHATHISWA 87050654100823) 145 MATHANZIMA STREET, NU 2 MOTHERWELL, PORT ELIZABETH, 6211 PORT ELIZABETH AND
- 4) not available New OL
- 6) PORT ELIZABETH AND DISTRICTS TAXI ASSOCIATION 801 CORNER HOUSE, MAIN STREET, PORT ELIZABETH,
- DISTRICTS TAXI ASSOCIATION 5) 1 x 15 (Seating)
- - Gazette Number: GGECWD237 (13 Nov 2015)

- 7.1.) Proposed List of Routes
- 7.1.1.) Minibus taxi-type service
- 7.1.1.1. Veeplaas (Nelson Mandela Rural) (Origin), DURBAN (Korsten) (Destination) ecbrcwd029(32007X332AQQ00045307)From Crown taxi rank, Koyana Str, Veeplaas along Koyana Str into Spondo Str
 - Uitenhage Rd into Chase Str into Keeton Str into Lindsay Rd into Standford Rd into Durban Rd taxi rank, Korsten and return via the same route.
- 7.1.1.2. Veeplaas (Nelson Mandela Rural) (Origin), Griffin Street Taxi Rank (Port Elizabeth) (Destination) ecbrcwd030(32007X320AG900045308)From Crown taxi rank, Koyana Str, Veeplaas along Koyana Str into Njoli Rd into Ntshekisa str into Commercial Rd into Govan Mbeki Ave into Griffen Str taxi rank And return via the same route or via Settlers freeway into Commercial Rd into Uitenhage Rd into Spondo Str into Soweto Square into Mbane str into Koyana Str to Crown taxi rank, Koyana Str.

- 7.1.1.3. NU6 Motherwell (Nelson Mandela Rural) (Origin), Griffin Street Taxi Rank (Port Elizabeth) (Destination) ecbrcwd038(3209UR320AG900045315)From NU6 taxi rank, Weza Str, Motherwell into Nzunga Str onto M17 into old Grahamstown Rd through Swartkops, onto N2 freeway through to Griffen Str taxi rank and return via M17 into Nzunga Str into Weza Str into Nyara str into Kaulela Str into Tyityaba Str into Nkcembe Str to Xhama str taxi rank, N12, Motherwell.
- 7.1.1.4. GOVAN MBEKI (PE-Central) (Origin), UPE (Urban) (Nelson Mandela Rural) (Destination) ecbrcwd042(332AG83209UN00045342)From Griffen str taxi rank, Holland Str into Govan Mbeki Ave onto Settlers freeway into Humewood Dr into 2nd Ave into College Campus, into 3rd Ave into Erasmus dr into Admirelity Dr into University Drive and turn at UPE Entrance and return via the same route.
- 7.1.1.5. Griffin Street Taxi Rank (Port Elizabeth) (Origin), Mount Pleasant B(Urban) (Nelson Mandela Rural) (Destination) ecbrcwd044(320AG93209US00045347)From Griffen Str taxi rank, Holland Str into Govan Mbeki Ave onto Settlers freeway into Walmer Boulevard into 5th Ave into Villiers Rd into 6th Ave into Main Road (Walmer) into William Moffat Str into Harold Str (Charlo) into Walter Rd into Buffelsfontein Rd (Mount Pleasant) into Athlone Str into Cyrill Str taxi rank and return via High Str same route or Buffelsfontein, Walmer Boulevard, onto Settlers freeway, Strand Str to Griffen Str taxi rank.
- 7.1.1.6. NJOLI (Kwazakhele) (Origin), Durban Metro (Destination) ecbrcwd056(332GEE21004R10045359)From Singlemen's Quarters taxi rank, Njoli Rd, Kwazakhele into Ntshekisa Str into Ferguson Rd into old Grahamstown rd onto N2 via Nanaga via Grahamstown via Peddie via King William's Town via Komga via Butterworth (drop off) via Idutywa (drop off), via Umtata Main rank, York rd (drop off & pick up) via Qumbu (drop off) via Mount Frere via Mount Ayliff via Kokstad via Hardin via Port Shepstone via Empangeni to Beria Str taxi rank, Durban (pick up & drop off) and return via the same route.
- 7.1.1.7. NJOLI (Kwazakhele) (Origin), Engcobo (Destination) ecbrcwd058(332GEE31005D10045362)From Singlemen's Quarters taxi rank, Njoli rd, Kwazakhele into Ntshekisa Str into Ferguson Rd into old Grahamstown Rdn into Baxter Rd into Burman Rd onto N2 via Nanaga via Grahamstown, via Fort Beaufort via Seymour via Whittlesea via Queenstown via Cofimvaba to Engcobo High str taxi rank (pick up & drop off) and return via the same route.
- 7.1.1.8. Griffin Street Taxi Rank (Port Elizabeth) (Origin), Humansdorp (Destination) ecbrcwd062(320AG931008810045366)From Griffin Str taxi rank Holland Str into Govan Mbeki Ave onto Settlers Freeway, onto N2 via R330 to Hankey Main Rd taxi rank (pick up & drop off) proceed R330 to Meerblock taxi rank, Jeffreys Bay (pick up & drop off) back onto R330 onto R102 to Humansdorp taxi rank (pick up & drop off) and return via R102 onto N2 to Griffen Str taxi rank, Port Elizabeth.
- 1) AOECWDLB11122) N.S. XHOSENI 8708125855080 41
- 4) not available New OL
- 6) PORT ELIZABETH AND DISTRICTS TAXI ASSOCIATION 801 CORNER HOUSE, MAIN STREET, PORT ELIZABETH, 6001
- 3) 22 FRLORENCE STREET, KWAMAGXAKI, PORT ELIZABETH, 6000 PORT ELIZABETH AND DISTRICTS TAXI ASSOCIATION
- 5) 1 x 15 (Seating)

Gazette Number: GGECWD237 (13 Nov 2015)

- 7.1.) Proposed List of Routes
- 7.1.1.) Minibus taxi-type service
- 7.1.1.1. Njoli Square (Nelson Mandela Rural) (Origin), Griffin Street Taxi Rank (Port Elizabeth) (Destination) ecbrcwd021(3209UO320AG900045298)From Njoli Square, Kwazakhele along Njoli Rd into Ntshekisa Str into Commercial Rd.

Govan Mbeki Ave to Griffen Str Taxi Rank and return via Holland Str into Govan Mbeki Ave onto Settlers Freeway into Burman Road into Old Grahamstown Rd into Ferguson via Mendi Rd into Ngesi str into Ntshekisa Rd into Njoli Road to Njoli Square,Kwazakhele.

- 7.1.1.2. Seyisi Square (Nelson Mandela Rural) (Origin), Griffin Street Taxi Rank (Port Elizabeth) (Destination) ecbrcwd023(3209UP320AG900045300)From Seyisi Square taxi rank, Kwazakhele along Seyisi Str into Maqanda Str into Moduka Str into Ntshekisa Str into Commercial Rd into Govan Mbeki Ave to Griffin Str taxi rank and return via Holland Str into Govan Mbeki Ave onto Settlers Freeway into Burman Road into Old Grahamstown Rd into Ferguson Rd into Ave A into Tshangana Str into Maqanda Str into Seyisi Square taxi rank.
- 7.1.1.3. NU6 Motherwell (Nelson Mandela Rural) (Origin), Griffin Street Taxi Rank (Port Elizabeth) (Destination) ecbrcwd038(3209UR320AG900045315)From NU6 taxi rank, Weza Str, Motherwell into Nzunga Str onto M17 into old Grahamstown Rd through Swartkops, onto N2 freeway through to Griffen Str taxi rank and return via M17 into Nzunga Str into Weza Str into Nyara str into Kaulela Str into Tyityaba Str into Nkcembe Str to Xhama str taxi rank, N12, Motherwell.
- 7.1.1.4. GOVAN MBEKI (PE-Central) (Origin), UPE (Urban) (Nelson Mandela Rural) (Destination) ecbrcwd042(332AG83209UN00045342)From Griffen str taxi rank, Holland Str into Govan Mbeki Ave onto Settlers freeway into Humewood Dr into 2nd Ave into College Campus, into 3rd Ave into Erasmus dr into Admirelity Dr into University Drive and turn at UPE Entrance and return via the same route.

- 7.1.1.5. MKWENKWE (KwaDwesi) (Origin), Griffin Street Taxi Rank (Port Elizabeth) (Destination) ecbrcwd046(332EVB320AG900045349)From Mkwenkwe str taxi rank, Kwadwesi along Mkwenkwe str cross Uitenhage rd into Ralo str into Bethelsdorp rd into Uitenhage rd into Commercial rd into Govan Mbeki Ave into Griffen str taxi rank and return via the same route.
- 7.1.1.6. NJOLI (Kwazakhele) (Origin), Durban Metro (Destination) ecbrcwd056(332GEE21004R10045359)From Singlemen's Quarters taxi rank, Njoli Rd, Kwazakhele into Ntshekisa Str into Ferguson Rd into old Grahamstown rd onto N2 via Nanaga via Grahamstown via Peddie via King William's Town via Komga via Butterworth (drop off) via Idutywa (drop off), via Umtata Main rank, York rd (drop off & pick up) via Qumbu (drop off) via Mount Frere via Mount Ayliff via Kokstad via Hardin via Port Shepstone via Empangeni to Beria Str taxi rank, Durban (pick up & drop off) and return via the same route.
- 7.1.1.7. NJOLI (Kwazakhele) (Origin), Siwalala Taxi Rank (Destination) ecbrcwd057(332GEE30014I10045360)From Singlemen's Quarters taxi rank, Njoli Rd, Kwazakhele into Ntshekisa Str into Ferguson Rd into old Grahamstown rd onto N2 via Nanaga via Grahamstown via Peddie via King William's Town via Komga via Butterworth (drop off) via Idutywa (drop off), via Umtata Main rank, York rd (pick up & drop off) and return via the same route.
- 7.1.1.8. Griffin Street Taxi Rank (Port Elizabeth) (Origin), Humansdorp (Destination) ecbrcwd062(320AG931008810045366)From Griffin Str taxi rank Holland Str into Govan Mbeki Ave onto Settlers Freeway, onto N2 via R330 to Hankey Main Rd taxi rank (pick up & drop off) proceed R330 to Meerblock taxi rank, Jeffreys Bay (pick up & drop off) back onto R330 onto R102 to Humansdorp taxi rank (pick up & drop off) and return via R102 onto N2 to Griffen Str taxi rank, Port Elizabeth.
- 1) AOECWDLB11122) N.S. XHOSENI 8708125855080 42
- 3) 22 FRLORENCE STREET, KWAMAGXAKI, PORT ELIZABETH, 6000 PORT ELIZABETH AND DISTRICTS TAXI ASSOCIATION 5) 1 x 15 (Seating)

- not available New OL
- 6) PORT ELIZABETH AND DISTRICTS TAXI ASSOCIATION 801 CORNER HOUSE, MAIN STREET, PORT ELIZABETH, 6001
- Gazette Number: GGECWD237 (13 Nov 2015)

- 7.1.) Proposed List of Routes
- 7.1.1.) Minibus taxi-type service
- 7.1.1.1. NJOLI (Kwazakhele) (Origin), Siwalala Taxi Rank (Destination) ecbrcwd057(332GEE30014I10045360)From Singlemen's Quarters taxi rank, Njoli Rd, Kwazakhele into Ntshekisa Str into Ferguson Rd into old Grahamstown rd onto N2 via Nanaga via Grahamstown via Peddie via King William's Town via Komga via Butterworth (drop off) via Idutywa (drop off), via Umtata Main rank, York rd (pick up & drop off) and return via the same route.
- 7.1.1.2. MKWENKWE (KwaDwesi) (Origin), Griffin Street Taxi Rank (Port Elizabeth) (Destination) ecbrcwd046(332EVB320AG900045349)From Mkwenkwe str taxi rank, Kwadwesi along Mkwenkwe str cross Uitenhage rd into Ralo str into Bethelsdorp rd into Uitenhage rd into Commercial rd into Govan Mbeki Ave into Griffen str taxi rank and return via the same route.
- 7.1.1.3. NJOLI (Kwazakhele) (Origin), Durban Metro (Destination) ecbrcwd056(332GEE21004R10045359)From Singlemen's Quarters taxi rank, Njoli Rd, Kwazakhele into Ntshekisa Str into Ferguson Rd into old Grahamstown rd onto N2 via Nanaga via Grahamstown via Peddie via King William's Town via Komga via Butterworth (drop off) via Idutywa (drop off), via Umtata Main rank, York rd (drop off & pick up) via Qumbu (drop off) via Mount Frere via Mount Ayliff via Kokstad via Hardin via Port Shepstone via Empangeni to Beria Str taxi rank, Durban (pick up & drop off) and return via the same route.
- 7.1.1.4. GOVAN MBEKI (PE-Central) (Origin), UPE (Urban) (Nelson Mandela Rural) (Destination) ecbrcwd042(332AG83209UN00045342)From Griffen str taxi rank, Holland Str into Govan Mbeki Ave onto Settlers freeway into Humewood Dr into 2nd Ave into College Campus, into 3rd Ave into Erasmus dr into Admirelity Dr into University Drive and turn at UPE Entrance and return via the same route.
- 7.1.1.5. NU6 Motherwell (Nelson Mandela Rural) (Origin), Griffin Street Taxi Rank (Port Elizabeth) (Destination) ecbrcwd038(3209UR320AG900045315)From NU6 taxi rank, Weza Str, Motherwell into Nzunga Str onto M17 into old Grahamstown Rd through Swartkops, onto N2 freeway through to Griffen Str taxi rank and return via M17 into Nzunga Str into Weza Str into Nyara str into Kaulela Str into Tyityaba Str into Nkcembe Str to Xhama str taxi rank, N12, Motherwell.
- 7.1.1.6. Seyisi Square (Nelson Mandela Rural) (Origin), Griffin Street Taxi Rank (Port Elizabeth) (Destination) ecbrcwd023(3209UP320AG900045300)From Seyisi Square taxi rank, Kwazakhele along Seyisi Str into Maqanda Str into
 Moduka Str into Ntshekisa Str into Commercial Rd into Govan Mbeki Ave to Griffin Str taxi rank and return via Holland Str
 into Govan Mbeki Ave onto Settlers Freeway into Burman Road into Old Grahamstown Rd into Ferguson Rd into Ave A
 into Tshangana Str into Maganda Str into Seyisi Square taxi rank.
- 7.1.1.7. Njoli Square (Nelson Mandela Rural) (Origin), Griffin Street Taxi Rank (Port Elizabeth) (Destination) -

ecbrcwd021(3209UO320AG900045298)From Njoli Square, Kwazakhele along Njoli Rd into Ntshekisa Str into Commercial Rd,

Govan Mbeki Ave to Griffen Str Taxi Rank and return via Holland Str into Govan Mbeki Ave onto Settlers Freeway into Burman Road into Old Grahamstown Rd into Ferguson via Mendi Rd into Ngesi str into Ntshekisa Rd into Njoli Road to Njoli Square,Kwazakhele.

- 7.1.1.8. Griffin Street Taxi Rank (Port Elizabeth) (Origin), Humansdorp (Destination) ecbrcwd062(320AG931008810045366)From Griffin Str taxi rank Holland Str into Govan Mbeki Ave onto Settlers Freeway, onto N2 via R330 to Hankey Main Rd taxi rank (pick up & drop off) proceed R330 to Meerblock taxi rank, Jeffreys Bay (pick up & drop off) back onto R330 onto R102 to Humansdorp taxi rank (pick up & drop off) and return via R102 onto N2 to Griffen Str taxi rank, Port Elizabeth.
- 1) AOECWDLB11122) T.R.L. ERASMUS 8612270091089
- 3) 28 COULDRIDGE ROAD, SCHAUDERVILLE, PORT ELIZABETH, 6020 NORTHERN AREAS TAXI ASSOCIATION

Gazette Number: GGECWD237 (13 Nov 2015)

- 4) not available New OL
- 6) NORTHERN AREAS TAXI ASSOCIATION 64 De Grass street, Bethelsdorp ext 21, Port Elizabeth, 6051
- 7.1.) Proposed List of Routes
- 7.1.1.) Minibus taxi-type service
- 7.1.1.1. Port Elizabeth (Origin), Port Elizabeth (Destination) ecbrcwd308(3100NP3100NP00045723)From Bloemendal Extensions 21, 23, 27, 28, 31, 32 into William Slammert Str into Soudien Rd into Rensburg Str proceed to Stanford Rd, Salt Lake taxi rank, via Windvogel terminus via Baatjies Str to Gelvan Terminus, Kobus Rd into Springbok Str into Beetlestone Rd into Stanford Rd into Ablett Str taxi rank, Korsten then into Highfield Rd into Cottrell Str into Stanford Rd into Harrower Rd into Govan Mbeki Ave into Strand Str taxi rank

from Harrower Rd into Fettes Rd into Theale Str then into Govan Mbeki ave into Strand Str taxi rank return via the same route

5) 1 x 15 (Seating)

or return via Strand str into Govan Mbeki Ave into Uitenhage Rd in Kempston Rd into Standford Rd.

7.1.1.2. Port Elizabeth (Origin), Port Elizabeth (Destination) - ecbrcwd309(3100NP3100NP00045724)From Kleinskool Main Rd (Café) into Rensburg Str into Soudien Rd into Rensburg Str proceed to Stanford Rd, Salt Lake taxi rank, via Windvogel terminus via Baatjies Str to Gelvan Terminus, Kobus Rd into Springbok Str into Beetlestone Rd into Stanford Rd into Ablett Str taxi rank, Korsten then into Highfield Rd into Cottrell Str into Stanford Rd into Harrower Rd into Govan Mbeki Ave into Strand Str taxi rank

from Harrower Rd into Fettes Rd into Theale Str then into Govan Mbeki ave into Strand Str taxi rank return via the same route

or return via Strand str into Govan Mbeki Ave into Uitenhage Rd in Kempston Rd into Standford Rd.

7.1.1.3. Port Elizabeth (Origin), Port Elizabeth (Destination) - ecbrcwd310(3100NP3100NP00045725)From Booysens Park Shopping Centre, Booysens Park Dr into Stanford Rd, Salt Lake taxi rank, via Windvogel terminus via Baatjies Str to Gelvan Terminus, Kobus Rd into Springbok Str into Beetlestone Rd into Stanford Rd into Ablett Str taxi rank, Korsten then into Highfield Rd into Cottrell Str into Stanford Rd into Harrower Rd into Govan Mbeki Ave into Strand Str taxi rank or

from Harrower Rd into Fettes Rd into Theale Str then into Govan Mbeki ave into Strand Str taxi rank return via the same route

or return via Strand str into Govan Mbeki Ave into Uitenhage Rd in Kempston Rd into Standford Rd.

7.1.1.4. Port Elizabeth (Origin), Port Elizabeth (Destination) - ecbrcwd311(3100NP3100NP00045726)From Vista University, Old Uitenhage Rd into Bethelsdorp Rd, into Dyke Rd into St Leonards Dr into Rottingdean Str into Ditchling into Chase str into Ablett Str taxi rank, Korsten then into Highfield Rd into Cottrell Str into Stanford Rd into Harrower Rd into Govan Mbeki Ave into Strand Str taxi rank

or

from Harrower Rd into Fettes Rd into Theale Str then into Govan Mbeki ave into Strand Str taxi rank return via the same route

or return via Strand str into Govan Mbeki Ave into Uitenhage Rd in Kempston Rd into Standford Rd.

7.1.1.5. Port Elizabeth (Origin), Humansdorp (Destination) - ecbrcwd312(3100NP31008810045727)From Strand Str Taxi
Terminus into Govan Mbeki Ave onto the N2 Freeway into Old Cape Rd via Thornhill Railway Station (pick up & drop
off), via Block Terminus, Jeffreys Bay (pick up & drop off) and then proceed to Humansdorp Taxi Rank (drop off only)
and return via the same route.

or

return via Thornhill cross the N2 Freeway to Loerie taxi rank (drop off & pick up) and then proceed to Hankey and Patensie taxi ranks (pick up & drop off) and return via the same route.

5) 1 x 15 (Seating)

3) 103 VERWOED DRIVE, VANES ESTATES, Uitenhage,

6242 Uitenhage and District Taxi Association

Gazette Number: GGECWD237 (13 Nov 2015)

1) AOECWDLB11122) Mtutuzeli Joseph Madwara 7101016813080

4) not available New OI

6) Uitenhage and District Taxi Association PO Box 1330, Uitenhage, Uitenhage, 6230

7.1.) Proposed List of Routes

7.1.1.) Minibus taxi-type service

- 7.1.1.1. Uitenhage (Origin), Uitenhage (Destination) ecbrcwd375(3100L93100L900045813)a) From Durban Str Taxi Rank into Durban Str into Magennis Str into MelBrookes Ave cross the bridge into Matanzima Rd into Ponana Tini Rd into Zinto Str cross Pityana Str into Mondile Rd, join Ponana Tini Rd again and return via the same route.
 - From Durban Str Taxi Rank into Durban Str into Magennis Str into MelBrookes Ave cross the bridge into Matanzima Rd into Ponana Tini Rd into Mondile rd into Pilani Ntsiko Rd into Ngeyakhe Str into 1st Ave into Pilani Ntsiko Rd into Lawrence Vingi Rd into Ponana Tini Rd and return via the same route.
 - From Durban Str Taxi Rank into Durban Str into Magennis Str into MelBrookes Ave cross the bridge into Matanzima Rd into Ponana Tini Rd into Mbengo Rd into Pilani Ntsiko Rd into Lawrence Vinqi into Ponana Tini Rd and return via the same route.
 - From Durban Str Taxi Rank into Durban Str into Magennis Str into MelBrooks Ave cross the bridge into Matanzima Rd into Ponana Tini Rd into Mondile str into Makapa Str into Dlala Str into Ponana Tini Rd and return via the same route

From Makapa Str into Nyanda Str into Nxarane Str cross Pityana Str into Ponana Tini Rd and return to Durban Str Taxi

- 7.1.1.2. Uitenhage (Origin), Uitenhage (Destination) ecbrcwd376(3100L93100L900045814)a) From Durban Str Taxi Rank into Durban Str into Magennis Rd into MelBrooks Rd into Matanzima Rd into Kama Str into Ngangelizwe into Ndlambe into Potao Str into Tshiwo Str into Phalo Str into Khozi into Hlungulu into Hintsa into Phalo Str into Matanzima Rd into Nkulu Str into Siwasa Str into Siwani into Tyhulu Str into Rayi Str into Relu Str joining Bucwa Str into Kwinana Str into Lindani Cresc then into Mabandla Square and return via the same route.
 - From Durban Str Taxi Rank into Durban Str into Magennis Rd into Melbrooks Rd into Matanzima Rd into Mabandla Rd into Bantom Str cross Bucwa Str then cross Nkohli Str then cross Zolile Nogcazi Str down into Bantom to the end of Tyok's ville, then into Helen Joseph into Philemon Kona into Fundam into Bucwa into Kwinana into Lindani Cresc into Mabandla Square and return via the same route.
- 7.1.1.3. Uitenhage (Origin), Kirkwood (Destination) ecbrcwd377(3100L931009Q10045815)From Durban Str Taxi Rank, Uitenhage into lower Drostdy join Caledon into Church Str then Graaff-Reinet Rd, turn onto R75 to Moses Mabida taxi rank, Kirkwood (pick up & drop off) and return via the same route. Or alternatively via Addo taxi rank.
- 7.1.1.4. Uitenhage (Origin), Port Elizabeth (Destination) ecbrcwd378(3100L93100NP00045816)From Durban Str Taxi Rank, Uitenhage into Durban Str into Algoa Rd via Despatch join R75 then into Uitenhage Road via Kwamagxaki and Kwadwesi then into Govan Mbeki ave into Holland Str into Strand Str Taxi Rank, Port Elizabeth and return via the same route.
- 7.1.1.5. Uitenhage (Origin), Njoli Square (Nelson Mandela Rural) (Destination) ecbrcwd379(3100L93209UO00045817)From Durban Str Taxi Rank, Uitenhage into Durban Str into Algoa Rd via Despatch, join R75 into Ralo then into Koyana then into Njoli Square taxi rank and return via Daku Rd, Struandale Rd, Koyana Str and join R75 back to Durban Str Taxi Rank, Uitenhage.
- 7.1.1.6. Uitenhage (Origin), Uitenhage (Destination) ecbrcwd380(3100L93100L900045818)From Durban Str Taxi rank into Durban Str into Gibon Str into Kamesh Rd then turn into 24th Ave into Maduna Rd into 20th Ave, Tambo Village, then join 24th Ave and return via the same route.
- 7.1.1.7. Uitenhage (Origin), Despatch (Destination) ecbrcwd381(3100L931004700045819)From Durban Str taxi rank proceed into Algoa Rd pass Goodyear and Volkswagen factories pass the bridge and turn into Botha Rd into Main Rd, Despatch proceed across the robot into Azalia Park and turn back into Main Rd, Despatch proceed until turn into Handel Str into Berg Str into Bergsig Str proceed to Daleview pass Resevoir Hills proceed and turn into Lorrie Rd pass Kayamnandi Cemetary into Thobil Busakwe Str down to 4-way stop proceed into Fort Calata Str proceed pass Nomathamsanqa School into Nonthinga Str proceed to J Moroko Str join Busakwe Str into Chief Albert Luthuli Rd into Voortrekker Str into Botha Str proceed into Durban Str to Durban str taxi rank, Uitenhage.
- 7.1.1.8. Uitenhage (Origin), Uitenhage (Destination) ecbrcwd382(3100L93100L900045820)From Durban Str taxi rank into Caledon Str proceed into Market Str into Birds Str into John Str (pick up and drop off) proceed into Cuyler Str cross bridge to join Rocklands Rd (pick up and drop off) to Rocklands turn into Wide Horizon Rd and to all farms surroundings or proceed straight to Rocklands garage (pick up & drop off), proceed via Thornhill and all surroundings farms and via

Fairview (pick up and drop off) proceed to St. Albans (pick up & drop off) and return via the same route.

- 7.1.1.9. Uitenhage (Origin), Umtata (Destination) ecbrcwd383(3100L93100L110045821)From Durban Str Taxi Rank, Uitenhage into Durban Str into Drostdy Rd into Caledon Str to Riebeeck Hoogte into Daniel Pienaar Rd into Addo Rd into Coega Rd join the N2 via Beaufort str taxi rank, Grahamstown (pick up & drop off) via Peddie (pick up & drop off) via Walker str taxi rank, King William's Town (pick up & drop off) via Main str, Bisho (pick up & drop off) via Butterworth via Main str, Komga (pick up & drop off) via Main str, Idutywa (pick up & drop off) straight into Mandela Dr into the taxi rank at York Rd, Umtata (pick up & drop off)and return via the same route.
- 7.1.1.1 Uitenhage (Origin), Graaff-Reinet (Destination) ecbrcwd384(3100L931006B10045822)From Durban Str Taxi Rank, Uitenhage into Durban Str into Market Str into Caledon Str into Church Str join Graaff-Reinet Rd onto the R75 via Bricks Field str, Jansenville (pick up & drop off) to Goedhals Square, Graaff-Reinet (pick up & drop off) and return via the same route
- 1) AOECWDLB11122) LUVUYO EGAR NQIKELA 48 6803255864085

4) not available New OL

- 6) Uitenhage and District Taxi Association PO Box 1330, Uitenhage, Uitenhage, 6230
- 7.1.) Proposed List of Routes
- 7.1.1.) Minibus taxi-type service

- 16 NCERA STREET, KWANOBUHLE, UITENHAGE, 6242 Uitenhage and District Taxi Association
 1 x 15 (Seating)
- Gazette Number: GGECWD237 (13 Nov 2015)
- 7.1.1.1. Uitenhage (Origin), Uitenhage (Destination) ecbrcwd375(3100L93100L900045813)a) From Durban Str Taxi Rank into Durban Str into Magennis Str into MelBrookes Ave cross the bridge into Matanzima Rd into Ponana Tini Rd into Zinto Str cross Pityana Str into Mondile Rd, join Ponana Tini Rd again and return via the same route.
 - b) From Durban Str Taxi Rank into Durban Str into Magennis Str into MelBrookes Ave cross the bridge into Matanzima Rd into Ponana Tini Rd into Mondile rd into Pilani Ntsiko Rd into Ngeyakhe Str into 1st Ave into Pilani Ntsiko Rd into Lawrence Vinqi Rd into Ponana Tini Rd and return via the same route.
 - c) From Durban Str Taxi Rank into Durban Str into Magennis Str into MelBrookes Ave cross the bridge into Matanzima Rd into Ponana Tini Rd into Mbengo Rd into Pilani Ntsiko Rd into Lawrence Vinqi into Ponana Tini Rd and return via the same route.
 - d) From Durban Str Taxi Rank into Durban Str into Magennis Str into MelBrooks Ave cross the bridge into Matanzima Rd into Ponana Tini Rd into Mondile str into Makapa Str into Dlala Str into Ponana Tini Rd and return via the same route

or

From Makapa Str into Nyanda Str into Nxarane Str cross Pityana Str into Ponana Tini Rd and return to Durban Str Taxi

- 7.1.1.2. Uitenhage (Origin), Uitenhage (Destination) ecbrcwd376(3100L93100L900045814)a) From Durban Str Taxi Rank into Durban Str into Magennis Rd into MelBrooks Rd into Matanzima Rd into Kama Str into Ngangelizwe into Ndlambe into Potao Str into Tshiwo Str into Phalo Str into Hlungulu into Hintsa into Phalo Str into Matanzima Rd into Nkulu Str into Siwasa Str into Siwani into Tyhulu Str into Reju Str joining Bucwa Str into Kwinana Str into Lindani Cresc then into Mabandla Square and return via the same route.
 - b) From Durban Str Taxi Rank into Durban Str into Magennis Rd into Melbrooks Rd into Matanzima Rd into Mabandla Rd into Bantom Str cross Bucwa Str then cross Nkohli Str then cross Zolile Nogcazi Str down into Bantom to the end of Tyok's ville, then into Helen Joseph into Philemon Kona into Fundam into Bucwa into Kwinana into Lindani Cresc into Mabandla Square and return via the same route.
- 7.1.1.3. Uitenhage (Origin), Kirkwood (Destination) ecbrcwd377(3100L931009Q10045815)From Durban Str Taxi Rank, Uitenhage into lower Drostdy join Caledon into Church Str then Graaff-Reinet Rd, turn onto R75 to Moses Mabida taxi rank, Kirkwood (pick up & drop off) and return via the same route. Or alternatively via Addo taxi rank.
- 7.1.1.4. Uitenhage (Origin), Port Elizabeth (Destination) ecbrcwd378(3100L93100NP00045816)From Durban Str Taxi Rank, Uitenhage into Durban Str into Algoa Rd via Despatch join R75 then into Uitenhage Road via Kwamagxaki and Kwadwesi then into Govan Mbeki ave into Holland Str into Strand Str Taxi Rank, Port Elizabeth and return via the same route.
- 7.1.1.5. Uitenhage (Origin), Njoli Square (Nelson Mandela Rural) (Destination) ecbrcwd379(3100L93209UO00045817)From Durban Str Taxi Rank, Uitenhage into Durban Str into Algoa Rd via Despatch, join R75 into Ralo then into Koyana then into Njoli Square taxi rank and return via Daku Rd, Struandale Rd, Koyana Str and join R75 back to Durban Str Taxi Rank, Uitenhage.
- 7.1.1.6. Uitenhage (Origin), Uitenhage (Destination) ecbrcwd380(3100L93100L900045818)From Durban Str Taxi rank into

- Durban Str into Gibon Str into Kamesh Rd then turn into 24th Ave into Maduna Rd into 20th Ave, Tambo Village, then join 24th Ave and return via the same route.
- 7.1.1.7. Uitenhage (Origin), Despatch (Destination) ecbrcwd381(3100L931004700045819)From Durban Str taxi rank proceed into Algoa Rd pass Goodyear and Volkswagen factories pass the bridge and turn into Botha Rd into Main Rd, Despatch proceed across the robot into Azalia Park and turn back into Main Rd, Despatch proceed until turn into Handel Str into Berg Str into Bergsig Str proceed to Daleview pass Resevoir Hills proceed and turn into Lorrie Rd pass Kayamnandi Cemetary into Thobil Busakwe Str down to 4-way stop proceed into Fort Calata Str proceed pass Nomathamsanqa School into Nonthinga Str proceed to J Moroko Str join Busakwe Str into Chief Albert Luthuli Rd into Voortrekker Str into Botha Str proceed into Durban Str to Durban str taxi rank, Uitenhage.
- 7.1.1.8. Uitenhage (Origin), Uitenhage (Destination) ecbrcwd382(3100L93100L900045820)From Durban Str taxi rank into Caledon Str proceed into Market Str into Birds Str into John Str (pick up and drop off) proceed into Cuyler Str cross bridge to join Rocklands Rd (pick up and drop off) to Rocklands turn into Wide Horizon Rd and to all farms surroundings or proceed straight to Rocklands garage (pick up & drop off), proceed via Thornhill and all surroundings farms and via Fairview (pick up and drop off) proceed to St. Albans (pick up & drop off) and return via the same route.
- 7.1.1.9. Uitenhage (Origin), Umtata (Destination) ecbrcwd383(3100L93100LI10045821)From Durban Str Taxi Rank, Uitenhage into Durban Str into Drostdy Rd into Caledon Str to Riebeeck Hoogte into Daniel Pienaar Rd into Addo Rd into Coega Rd join the N2 via Beaufort str taxi rank, Grahamstown (pick up & drop off) via Peddie (pick up & drop off) via Walker str taxi rank, King William's Town (pick up & drop off) via Main str, Bisho (pick up & drop off) via Butterworth via Main str, Komga (pick up & drop off) via Main str, Idutywa (pick up & drop off) straight into Mandela Dr into the taxi rank at York Rd, Umtata (pick up & drop off)and return via the same route.
- 7.1.1.1 Uitenhage (Origin), Graaff-Reinet (Destination) ecbrcwd384(3100L931006B10045822)From Durban Str Taxi Rank, Uitenhage into Durban Str into Market Str into Caledon Str into Church Str join Graaff-Reinet Rd onto the R75 via Bricks Field str, Jansenville (pick up & drop off) to Goedhals Square, Graaff-Reinet (pick up & drop off) and return via the same route.

1) AOECWDLB11122) THEMBINKOSI GIDION BOOI 6308275801083 60

3) 25 MBONYANE STREET, KWADWESI, PORT ELIZABETH, 6201

4) not available

5) 1 x 15 (Seating) Gazette Number: GGECWD237 (13 Nov 2015)

7.1.) Proposed List of Routes

7.1.1.) Charter service

- 7.1.1.1. Nelson Mandela Metropolitan area (Origin), Nelson Mandela Metropolitan area (Destination) -ECBRCWDCHART001(3100P03100P000128167)FROM POINTS SITUATED WITHIN THE NELSON MANDELA METROPOLITAN AREA OF PORT ELIZABETH TO POINTS SITUATED WITHIN THE REPUBLIC OF SOUTH AFRICA AND RETURN.
- 1) AOECWDLB11122) ISMAIL HECTOR 8601175139085 66

3) 19 OLIENHOUT STREET, FRANCISVALE, SOMERSET EAST, 5850 PORT ELIZABETH UNCEDO SERVICE TAXI ASSOCIATION

- New OL
- 5) 1 x 15 (Seating) 6) PORT ELIZABETH UNCEDO SERVICE TAXI ASSOCIATIONGazette Number: GGECWD237 (13 Nov 2015)

P.O. Box 145, Main street, Port Elizabeth, 6001

- 7.1.) Proposed List of Routes
- 7.1.1.) Minibus taxi-type service
- 7.1.1.1. Somerset East (Origin), Somerset East (Destination) ecbrcwd452(3100JI3100JI00045909)From Uncedo taxi rank, Glen Avon rd into Glen Avon rd into Francis str proceed to T-junction turn into Belgravia rd into Primrose str into Protea str and return via the same route.
- 7.1.1.2. Somerset East (Origin), Njoli Square (Nelson Mandela Rural) (Destination) ecbrcwd453(3100JI3209UO10045910)From Uncedo taxi rank, Glen Avon rd into Glen Avon rd into Worchester str into Caries str onto R63 via Cookhouse taxi rank (pick up & drop off) onto N10 via Golden Valley bus shelters (pick up & drop off) via Middleton bus shelters (pick up & drop off) via Kommadagga bus shelters (pick up & drop off) via Paterson bus shelters (pick up & drop off) via Colchester bus shelters (pick up & drop off) onto N2 proceed to Uncedo taxi rank at Njoli Square, Port Elizabeth (pick up & drop off) and return via the same route.
- 7.1.1.3. Somerset East (Origin), Somerset East (Destination) ecbrcwd449(3100JI3100JI00045906)From Uncedo taxi rank, Glen Avon rd into Glen Avon rd into Nojoli str proceed until Suurberg rd. At Aeroville entrance turn into Coetzee dr, turn into 2nd rd into Perseverance way and into Grace Crescent into Hope str into Bird ave into Carnation str and return via the

same route.

- 7.1.1.4. Somerset East (Origin), Somerset East (Destination) ecbrcwd450(3100JI3100JI00045907)From Uncedo taxi rank, Glen Avon rd into Glen Avon rd into Francis str into 8th ave and return via the same route.
- 7.1.1.5. Somerset East (Origin), Somerset East (Destination) ecbrcwd451(3100JI3100JI00045908)From Uncedo taxi rank, Glen Avon rd into Glen Avon rd into 1st ave, New Brighton into Mjadu str and return via the same route.
- 7.1.1.6. Njoli Square (Nelson Mandela Rural) (Origin), East London (Destination) ecbrcwd445(3209UO31004U10045902)From Njoli taxi rank, Kwazakhele down Daku Rd then onto the M17 into Addo Rd onto the N2 via Ncanaha onto the R72 via Alexandria taxi rank (drop off & pick up) via Kenton-on-sea taxi rank (drop off & pick up) via Port Alfred taxi rank (drop off & pick up) proceed to North Str taxi rank, East London (drop off & pick up) and return via the same route.
- 1) AOECWDLB11122) GREGORY STEPHEN FRANK ROTHMAN3) 24 POPLAR STREET, FRANCISVALE, SOMERSET ÉAST, 5850 PORT ELIZABETH UNCEDO SERVICE 6608225015084 68 TAXI ASSOCIATION
- 4) not available New OL
- 5) 1 x 15 (Seating) 6) PORT ELIZABETH UNCEDO SERVICE TAXI ASSOCIATIONGazette Number: GGECWD237 (13 Nov 2015)
- 7.1.) Proposed List of Routes
- 7.1.1.) Minibus taxi-type service

P.O. Box 145, Main street, Port Elizabeth, 6001

- 7.1.1.1. Njoli Square (Nelson Mandela Rural) (Origin), East London (Destination) ecbrcwd445(3209UO31004U10045902)From Njoli taxi rank, Kwazakhele down Daku Rd then onto the M17 into Addo Rd onto the N2 via Ncanaha onto the R72 via Alexandria taxi rank (drop off & pick up) via Kenton-on-sea taxi rank (drop off & pick up) via Port Alfred taxi rank (drop off & pick up) proceed to North Str taxi rank, East London (drop off & pick up) and return via the same route.
- 7.1.1.2. Somerset East (Origin), Somerset East (Destination) ecbrcwd449(3100JI3100JI00045906)From Uncedo taxi rank, Glen Avon rd into Glen Avon rd into Nojoli str proceed until Suurberg rd. At Aeroville entrance turn into Coetzee dr, turn into 2nd rd into Perseverance way and into Grace Crescent into Hope str into Bird ave into Carnation str and return via the same route.
- 7.1.1.3. Somerset East (Origin), Somerset East (Destination) ecbrcwd450(3100JI3100JI00045907)From Uncedo taxi rank, Glen Avon rd into Glen Avon rd into Francis str into 8th ave and return via the same route.
- 7.1.1.4. Somerset East (Origin), Njoli Square (Nelson Mandela Rural) (Destination) ecbrcwd453(3100JI3209UO10045910)From Uncedo taxi rank, Glen Avon rd into Glen Avon rd into Worchester str into Caries str onto R63 via Cookhouse taxi rank (pick up & drop off) onto N10 via Golden Valley bus shelters (pick up & drop off) via Middleton bus shelters (pick up & drop off) via Kommadagga bus shelters (pick up & drop off) via Paterson bus shelters (pick up & drop off) via Colchester bus shelters (pick up & drop off) onto N2 proceed to Uncedo taxi rank at Njoli Square, Port Elizabeth (pick up & drop off) and return via the same route.
- 7.1.1.5. Somerset East (Origin), Somerset East (Destination) ecbrcwd451(3100JI3100JI00045908)From Uncedo taxi rank, Glen Avon rd into Glen Avon rd into 1st ave, New Brighton into Mjadu str and return via the same route.
- 7.1.1.6. Somerset East (Origin), Somerset East (Destination) ecbrcwd452(3100JI3100JI00045909)From Uncedo taxi rank, Glen Avon rd into Glen Avon rd into Francis str proceed to T-junction turn into Belgravia rd into Primrose str into Protea str and return via the same route.
- 1) AOECWDLB11122) VUYELWA NELANA 6509230368080 70

3) 329 PHUMLANI STREET, PATERSON, 6130 NORWICH LONG DISTANCE TAXI ASSOCIATION

- 4) not available New OL
- 5) 1 x 15 (Seating) 6) NORWICH LONG DISTANCE TAXI ASSOCIATION PO BOX Gazette Number: GGECWD237 (13 Nov 2015) 22078, MAIN STREET, PORT ELIZABETH, 6001
- 7.1.) Proposed List of Routes
- 7.1.1.) Minibus taxi-type service
- 7.1.1.1. Paterson (Origin), Cape Town CBD (City of Cape Town) (Destination) ecbrcwd219(3100GL4209SS10045621)From taxi rank in Clay str into Pullen str onto the N2 into Colchester str to Colchester Garage (drop off & pick up) back onto N2 onto Settlers freeway into Strand str to Norwich taxi rank (drop off & pick up), Port Elizabeth back into Strand str into Victoria Quay into Manchester onto the N2 via Humansdorp taxi rank (drop off & pick up) via Uitkyk str taxi rank, Kareedouw (drop off & pick up) via Joubertina taxi rank on the corner of Canvada str & Main str (drop off & pick up) onto R62 via Rooi Appel str taxi rank, Louterwater (drop off & pick up) via Haarlem Post Office busshelter (drop off & pick up) via Uniondale Post Office busshelter (drop off & pick up) via Unieplein taxi rank, Oudtshoorn (drop off & pick up) into Bond str onto R62 via Calitzdorp via Ladismith via Barrydale via Montagu via Ashton via Robertson via Worcester to

Belhar taxi rank on the corner of Alabama & Hanover Str, Cape Town (drop off & pick up) and return via the same route.

- 7.1.1.2. Paterson (Paterson) (Origin), Middelburg EC (Destination) ecbrcwd222(32006N3100DM10045624)From taxi rank in Clay str into Pullen str onto N10 via Cookhouse (drop off & pick up) via Beeren Str taxi rank, Cradock (drop off & pick up) proceed to Middelburg taxi rank (drop off & pick up) and return via the same route.
- 7.1.1.3. Paterson (Origin), Cape Town CBD (City of Cape Town) (Destination) ecbrcwd220(3100GL4209SS10045622)From taxi rank in Clay str into Pullen str onto the N2 into Colchester str to Colchester Garage (drop off & pick up) back onto N2 onto Settlers freeway into Strand str to Norwich taxi rank (drop off & pick up), Port Elizabeth back onto the N2 via Humansdorp taxi rank (drop off & pick up) via New Horizons taxi rank, Plettenberg Bay (drop off & pick up) via Knysna taxi rank in Nelson str (drop off & pick up) via St. Marks Square taxi rank, George (drop off & pick up) via Mossel Bay taxi rank in Bill Jeffrey Dr (drop off & pick up) proceed to Belhar taxi rank on the corner of Alabama & Hanover Str, Cape Town (drop off & pick up) and return via the same route.

1) AOECWDLB11122) W Mayinje 6107245815086

3) P.O. BOX 61021, BLUEWATER BAY, PORT

76 New OL

ELIZABETH, 6212 5) 1 x 65 (Seating)

4) not available

Gazette Number: GGECWD237 (13 Nov 2015)

7.1.) Proposed List of Routes

7.1.1.) Charter service

7.1.1.1. Nelson Mandela Metropolitan area (Origin), Nelson Mandela Metropolitan area (Destination) -ECBRCWDCHART001(3100P03100P000128167)FROM POINTS SITUATED WITHIN THE NELSON MANDELA METROPOLITAN AREA OF PORT ELIZABETH TO POINTS SITUATED WITHIN THE REPUBLIC OF SOUTH AFRICA AND RETURN.

1) AOECWDLB11122) SUN VALLEY TRANSPORT CC

3) P.O. BOX 431, KIRWOOD, 6120

200003479323

5) 1 x 64 (Seating)

4) not available New OL

Gazette Number: GGECWD237 (13 Nov 2015)

- 7.1.) Proposed List of Routes
- 7.1.1.) Unscheduled service
- 7.1.1.1. Kirkwood (Origin), Kirkwood (Destination) ECBRCWDUNSCHED052(31009Q31009Q00201514)EMPLOYEES IN THE EMPLOYMENT OF VARIOUS CITRUS PACKHOUSES AND FARMS FROM PLACES OF RESIDENCE IN KIRKWOOD, ADDO, SUNLAND TO VARIOUS CITRUS PACKHOUSES AND FARMS WITHIN THE SUNDAYS RIVER VALLEY.
- 7.1.2.) Charter service
- 7.1.2.1. Kirkwood (Origin), Kirkwood (Destination) ECBRCWDCHART057(31009Q31009Q00128404)FROM POINTS SITUATED WITHIN THE SUNDAYS RIVER VALLEY MUNICIPAL AREA OF KIRKWOOD TO POINTS SITUATED WITHIN THE REPUBLIC OF SOUTH AFRICA AND RETURN.

1) AOECWDLB11132) MNYAMEZELI ALFRED MTATI 06 6611025487081

3) 27 NENE CRES, KWANOBUHLE, UITENHAGE, 6242 Uitenhage and District Taxi Association

4) not available New OL 5) 1 x 13 (Seating) Gazette Number: GGECWD237 (13 Nov 2015)

6) Uitenhage and District Taxi Association PO Box 1330, Uitenhage, Uitenhage, 6230

- 7.1.) Proposed List of Routes
- 7.1.1.) Minibus taxi-type service
- 7.1.1.1. Uitenhage (Origin), Uitenhage (Destination) ecbrcwd375(3100L93100L900045813)a) From Durban Str Taxi Rank into Durban Str into Magennis Str into MelBrookes Ave cross the bridge into Matanzima Rd into Ponana Tini Rd into Zinto Str cross Pityana Str into Mondile Rd, join Ponana Tini Rd again and return via the same route.
 - From Durban Str Taxi Rank into Durban Str into Magennis Str into MelBrookes Ave cross the bridge into Matanzima Rd into Ponana Tini Rd into Mondile rd into Pilani Ntsiko Rd into Ngeyakhe Str into 1st Ave into Pilani Ntsiko Rd into Lawrence Vinqi Rd into Ponana Tini Rd and return via the same route.
 - From Durban Str Taxi Rank into Durban Str into Magennis Str into MelBrookes Ave cross the bridge into Matanzima Rd into Ponana Tini Rd into Mbengo Rd into Pilani Ntsiko Rd into Lawrence Vinqi into Ponana Tini Rd and

return via the same route.

d) From Durban Str Taxi Rank into Durban Str into Magennis Str into MelBrooks Ave cross the bridge into Matanzima Rd into Ponana Tini Rd into Mondile str into Makapa Str into Dlala Str into Ponana Tini Rd and return via the same route

or

From Makapa Str into Nyanda Str into Nxarane Str cross Pityana Str into Ponana Tini Rd and return to Durban Str Taxi Rank.

- 7.1.1.2. Uitenhage (Origin), Uitenhage (Destination) ecbrcwd376(3100L93100L900045814)a) From Durban Str Taxi Rank into Durban Str into Magennis Rd into MelBrooks Rd into Matanzima Rd into Kama Str into Ngangelizwe into Ndlambe into Potao Str into Tshiwo Str into Phalo Str into Hlungulu into Hintsa into Phalo Str into Matanzima Rd into Nkulu Str into Siwasa Str into Siwani into Tyhulu Str into Rayi Str into Relu Str joining Bucwa Str into Kwinana Str into Lindani Cresc then into Mabandla Square and return via the same route.
 - b) From Durban Str Taxi Rank into Durban Str into Magennis Rd into Melbrooks Rd into Matanzima Rd into Mabandla Rd into Bantom Str cross Bucwa Str then cross Nkohli Str then cross Zolile Nogcazi Str down into Bantom to the end of Tyok's ville, then into Helen Joseph into Philemon Kona into Fundam into Bucwa into Kwinana into Lindani Cresc into Mabandla Square and return via the same route.
- 7.1.1.3. Uitenhage (Origin), Kirkwood (Destination) ecbrcwd377(3100L931009Q10045815)From Durban Str Taxi Rank, Uitenhage into lower Drostdy join Caledon into Church Str then Graaff-Reinet Rd, turn onto R75 to Moses Mabida taxi rank, Kirkwood (pick up & drop off) and return via the same route. Or alternatively via Addo taxi rank.
- 7.1.1.4. Uitenhage (Origin), Port Elizabeth (Destination) ecbrcwd378(3100L93100NP00045816)From Durban Str Taxi Rank, Uitenhage into Durban Str into Algoa Rd via Despatch join R75 then into Uitenhage Road via Kwamagxaki and Kwadwesi then into Govan Mbeki ave into Holland Str into Strand Str Taxi Rank, Port Elizabeth and return via the same route.
- 7.1.1.5. Uitenhage (Origin), Njoli Square (Nelson Mandela Rural) (Destination) ecbrcwd379(3100L93209UO00045817)From Durban Str Taxi Rank, Uitenhage into Durban Str into Algoa Rd via Despatch, join R75 into Ralo then into Koyana then into Njoli Square taxi rank and return via Daku Rd, Struandale Rd, Koyana Str and join R75 back to Durban Str Taxi Rank, Uitenhage.
- 7.1.1.6. Uitenhage (Origin), Uitenhage (Destination) ecbrcwd380(3100L93100L900045818)From Durban Str Taxi rank into Durban Str into Gibon Str into Kamesh Rd then turn into 24th Ave into Maduna Rd into 20th Ave, Tambo Village, then join 24th Ave and return via the same route.
- 7.1.1.7. Uitenhage (Origin), Despatch (Destination) ecbrcwd381(3100L931004700045819)From Durban Str taxi rank proceed into Algoa Rd pass Goodyear and Volkswagen factories pass the bridge and turn into Botha Rd into Main Rd, Despatch proceed across the robot into Azalia Park and turn back into Main Rd, Despatch proceed until turn into Handel Str into Berg Str into Bergsig Str proceed to Daleview pass Resevoir Hills proceed and turn into Lorrie Rd pass Kayamnandi Cemetary into Thobil Busakwe Str down to 4-way stop proceed into Fort Calata Str proceed pass Nomathamsanqa School into Nonthinga Str proceed to J Moroko Str join Busakwe Str into Chief Albert Luthuli Rd into Voortrekker Str into Botha Str proceed into Durban Str to Durban str taxi rank, Uitenhage.
- 7.1.1.8. Uitenhage (Origin), Uitenhage (Destination) ecbrcwd382(3100L93100L900045820)From Durban Str taxi rank into Caledon Str proceed into Market Str into Birds Str into John Str (pick up and drop off) proceed into Cuyler Str cross bridge to join Rocklands Rd (pick up and drop off) to Rocklands turn into Wide Horizon Rd and to all farms surroundings or proceed straight to Rocklands garage (pick up & drop off), proceed via Thornhill and all surroundings farms and via Fairview (pick up and drop off) proceed to St. Albans (pick up & drop off) and return via the same route.
- 7.1.1.9. Uitenhage (Origin), Umtata (Destination) ecbrcwd383(3100L93100L110045821)From Durban Str Taxi Rank, Uitenhage into Durban Str into Drostdy Rd into Caledon Str to Riebeeck Hoogte into Daniel Pienaar Rd into Addo Rd into Coega Rd join the N2 via Beaufort str taxi rank, Grahamstown (pick up & drop off) via Peddie (pick up & drop off) via Walker str taxi rank, King William's Town (pick up & drop off) via Main str, Bisho (pick up & drop off) via Butterworth via Main str, Komga (pick up & drop off) via Main str, Idutywa (pick up & drop off) straight into Mandela Dr into the taxi rank at York Rd, Umtata (pick up & drop off)and return via the same route.
- 7.1.1.1 Uitenhage (Origin), Graaff-Reinet (Destination) ecbrcwd384(3100L931006B10045822)From Durban Str Taxi Rank, Uitenhage into Durban Str into Market Str into Caledon Str into Church Str join Graaff-Reinet Rd onto the R75 via Bricks Field str, Jansenville (pick up & drop off) to Goedhals Square, Graaff-Reinet (pick up & drop off) and return via the same route.

1) AOECWDLB11132)	ARMSTRONG NELSON 70020954210863)299 ROOIKLOOF STREET, RAMAPHOSA VILLAGE.
18	PATENSIE, 6335

4) not available New OL 5) 1 x 21 (Seating)

Gazette Number: GGECWD237 (13 Nov 2015)

39

- 7.1.) Proposed List of Routes
- 7.1.1.) Charter service
- 7.1.1.1. Patensie (Origin), Patensie (Destination) ECBRCWDCHART021(3100GK3100GK00128339)FROM POINTS SITUATED WITHIN THE KOUGA MUNICIPAL AREA OF PATENSIE SITUATED WITHIN THE REPUBLIC OF SOUTH AFRICA AND RETURN.
- 1) AOECWDLB11132) Mbuyisi Raymond Gxaweni 35 6306185375081
- 3) 3 MASOKA STREET, ZWIDE, PORT ELIZABETH, 6001 PORT ELIZABETH AND DISTRICTS TAXI ASSOCIATION
- 4) LECWDLB67706 Amendment of Route
- 6) PORT ELIZABETH AND DISTRICTS TAXI ASSOCIATION 801 CORNER HOUSE, MAIN STREET, PORT ELIZABETH, 6001
- 5) 1 x 15 (Seating)
 Gazette Number: GGECWD237 (13 Nov 2015)

- 7.1.) Proposed List of Routes
- 7.1.1.) Minibus taxi-type service
- 7.1.1.1. Njoli Square (Nelson Mandela Rural) (Origin), Griffin Street Taxi Rank (Port Elizabeth) (Destination) ecbrcwd021(3209UO320AG900045298)From Njoli Square, Kwazakhele along Njoli Rd into Ntshekisa Str into Commercial Rd,

Govan Mbeki Ave to Griffen Str Taxi Rank and return via Holland Str into Govan Mbeki Ave onto Settlers Freeway into Burman Road into Old Grahamstown Rd into Ferguson via Mendi Rd into Ngesi str into Ntshekisa Rd into Njoli Road to Njoli Square,Kwazakhele.

- 7.1.1.2. Soweto-on-Sea (Nelson Mandela Rural) (Origin), Griffin Street Taxi Rank (Port Elizabeth) (Destination) ecbrcwd025(3200D9320AG900045302)From Soweto taxi rank, Johnson Rd, Zwide along Johnson Rd into Koyana Str through Spondo Str into Uitenhage Rd into Commercial Rd into Govan Mbeki Ave into Griffen Str taxi rank and return via Settlers freeway, turn into Commercial Road into Uitenhage Ro into Spondo Str into Koyana Str into Johnson Road or return via the same route.
- 7.1.1.3. NU6 Motherwell (Nelson Mandela Rural) (Origin), Griffin Street Taxi Rank (Port Elizabeth) (Destination) ecbrcwd038(3209UR320AG900045315)From NU6 taxi rank, Weza Str, Motherwell into Nzunga Str onto M17 into old Grahamstown Rd through Swartkops, onto N2 freeway through to Griffen Str taxi rank and return via M17 into Nzunga Str into Weza Str into Nyara str into Kaulela Str into Tyityaba Str into Nkcembe Str to Xhama str taxi rank, N12, Motherwell.
- 7.1.1.4. GOVAN MBEKI (PE-Central) (Origin), UPE (Urban) (Nelson Mandela Rural) (Destination) ecbrcwd042(332AG83209UN00045342)From Griffen str taxi rank, Holland Str into Govan Mbeki Ave onto Settlers freeway into Humewood Dr into 2nd Ave into College Campus, into 3rd Ave into Erasmus dr into Admirelity Dr into University Drive and turn at UPE Entrance and return via the same route.
- 7.1.1.5. MKWENKWE (KwaDwesi) (Origin), Griffin Street Taxi Rank (Port Elizabeth) (Destination) ecbrcwd046(332EVB320AG900045349)From Mkwenkwe str taxi rank, Kwadwesi along Mkwenkwe str cross Uitenhage rd into Ralo str into Bethelsdorp rd into Uitenhage rd into Commercial rd into Govan Mbeki Ave into Griffen str taxi rank and return via the same route.
- 7.1.1.6. NJOLI (Kwazakhele) (Origin), Engcobo (Destination) ecbrcwd058(332GEE31005D10045362)From Singlemen's Quarters taxi rank, Njoli rd, Kwazakhele into Ntshekisa Str into Ferguson Rd into old Grahamstown Rdn into Baxter Rd into Burman Rd onto N2 via Nanaga via Grahamstown, via Fort Beaufort via Seymour via Whittlesea via Queenstown via Cofimvaba to Engcobo High str taxi rank (pick up & drop off) and return via the same route.
- 7.1.1.7. Griffin Street Taxi Rank (Port Elizabeth) (Origin), Humansdorp (Destination) ecbrcwd062(320AG931008810045366)From Griffin Str taxi rank Holland Str into Govan Mbeki Ave onto Settlers
 Freeway, onto N2 via R330 to Hankey Main Rd taxi rank (pick up & drop off) proceed R330 to Meerblock taxi rank,
 Jeffreys Bay (pick up & drop off) back onto R330 onto R102 to Humansdorp taxi rank (pick up & drop off) and return via
 R102 onto N2 to Griffen Str taxi rank, Port Elizabeth.
- 7.1.1.8. NJOLI (Kwazakhele) (Origin), Siwalala Taxi Rank (Destination) ecbrcwd057(332GEE30014I10045360)From Singlemen's Quarters taxi rank, Njoli Rd, Kwazakhele into Ntshekisa Str into Ferguson Rd into old Grahamstown rd onto N2 via Nanaga via Grahamstown via Peddie via King William's Town via Komga via Butterworth (drop off) via Idutywa (drop off), via Umtata Main rank, York rd (pick up & drop off) and return via the same route.
- 7.2.) Current List of Routes
- 7.2.1.) Minibus taxi-type service
- 7.2.1.1. NJOLI (Kwazakhele) (Origin), Engcobo (Destination) ecbrcwd058(332GEE31005D10045362)From Singlemen's

- Quarters taxi rank, Njoli rd, Kwazakhele into Ntshekisa Str into Ferguson Rd into old Grahamstown Rdn into Baxter Rd into Burman Rd onto N2 via Nanaga via Grahamstown, via Fort Beaufort via Seymour via Whittlesea via Queenstown via Cofimvaba to Engcobo High str taxi rank (pick up & drop off) and return via the same route.
- 7.2.1.2. Griffin Street Taxi Rank (Port Elizabeth) (Origin), Humansdorp (Destination) ecbrcwd062(320AG931008810045366)From Griffin Str taxi rank Holland Str into Govan Mbeki Ave onto Settlers Freeway, onto N2 via R330 to Hankey Main Rd taxi rank (pick up & drop off) proceed R330 to Meerblock taxi rank, Jeffreys Bay (pick up & drop off) back onto R330 onto R102 to Humansdorp taxi rank (pick up & drop off) and return via R102 onto N2 to Griffen Str taxi rank, Port Elizabeth.
- 7.2.1.3. MKWENKWE (KwaDwesi) (Origin), Griffin Street Taxi Rank (Port Elizabeth) (Destination) ecbrcwd046(332EVB320AG900045349)From Mkwenkwe str taxi rank, Kwadwesi along Mkwenkwe str cross Uitenhage
 rd into Ralo str into Bethelsdorp rd into Uitenhage rd into Commercial rd into Govan Mbeki Ave into Griffen str taxi rank
 and return via the same route.
- 7.2.1.4. GOVAN MBEKI (PE-Central) (Origin), UPE (Urban) (Nelson Mandela Rural) (Destination) ecbrcwd042(332AG83209UN00045342)From Griffen str taxi rank, Holland Str into Govan Mbeki Ave onto Settlers
 freeway into Humewood Dr into 2nd Ave into College Campus, into 3rd Ave into Erasmus dr into Admirelity Dr into
 University Drive and turn at UPE Entrance and return via the same route.
- 7.2.1.5. NU6 Motherwell (Nelson Mandela Rural) (Origin), Griffin Street Taxi Rank (Port Elizabeth) (Destination) ecbrcwd038(3209UR320AG900045315)From NU6 taxi rank, Weza Str, Motherwell into Nzunga Str onto M17 into old Grahamstown Rd through Swartkops, onto N2 freeway through to Griffen Str taxi rank and return via M17 into Nzunga Str into Weza Str into Nyara str into Kaulela Str into Tyityaba Str into Nkcembe Str to Xhama str taxi rank, N12, Motherwell.
- 7.2.1.6. Soweto-on-Sea (Nelson Mandela Rural) (Origin), Griffin Street Taxi Rank (Port Elizabeth) (Destination) ecbrcwd025(3200D9320AG900045302)From Soweto taxi rank, Johnson Rd, Zwide along Johnson Rd into Koyana Str through Spondo Str into Uitenhage Rd into Commercial Rd into Govan Mbeki Ave into Griffen Str taxi rank and return via Settlers freeway, turn into Commercial Road into Uitenhage Ro into Spondo Str into Koyana Str into Johnson Road or return via the same route.
- 7.2.1.7. Njoli Square (Nelson Mandela Rural) (Origin), Griffin Street Taxi Rank (Port Elizabeth) (Destination) ecbrcwd021(3209UO320AG900045298)From Njoli Square, Kwazakhele along Njoli Rd into Ntshekisa Str into Commercial Rd.

Govan Mbeki Ave to Griffen Str Taxi Rank and return via Holland Str into Govan Mbeki Ave onto Settlers Freeway into Burman Road into Old Grahamstown Rd into Ferguson via Mendi Rd into Ngesi str into Ntshekisa Rd into Njoli Road to Njoli Square,Kwazakhele.

- 1) AOECWDLB11132) J.J.Z. MARIAS 8304135011086 47
- 3) 22 STEENBOK STREET, GELVANDALE, PORT ELIZABETH, 6020 NORWICH LONG DISTANCE TAXI ASSOCIATION
- 4) not available New OL 5) 1 x 15 (Seating)
- 6) NORWICH LONG DISTANCE TAXI ASSOCIATION PO BOX Gazette Number: GGECWD237 (13 Nov 2015) 22078, MAIN STREET, PORT ELIZABETH, 6001
- 7.1.) Proposed List of Routes
- 7.1.1.) Minibus taxi-type service
- 7.1.1.1. Norwich (Nelson Mandela Rural) (Origin), Uitenhage (Destination) ecbrcwd194(3209UM3100L900045581)From Norwich rank along Strand Street into Russell Rd, into Govan Mbeki Ave, Along Commercial Rd, into Uitenhage Rd, into Dyke Rd, into Old Uitenhage Rd, into Constitution rank, Uitenhage and return via the same route.
- 7.1.1.2. Norwich (Nelson Mandela Rural) (Origin), Seaview (Seaview) (Destination) ecbrcwd195(3209UM32001J00045583)From Norwich rank along Strand Str into M9 into Walmer Boulevard into Fifth Ave, into Villiers Rd into Sixth Ave into Main Rd (Walmer) into 17th Ave into Harold Str (Charlo) into Walter Rd into Buffelsfontein Rd (Mount Pleasant) into Seaview Rd into Old Seaview Road Bus shelters and return via the same route.
- 7.1.1.3. Norwich (Nelson Mandela Rural) (Origin), Missionvale (Nelson Mandela Rural) (Destination) ecbrcwd196(3209UM32007W00045584)From Norwich rank along Strand Str into Russell Rd into Govan Mbeki Ave into Uitenhage Rd into Commercial Rd into Uitenhage Rd into Dyke Rd into Rottingdean Rd into St. Leonards Rd into Dyke Road into Old Bethelsdorp Rd into Old Uitenhage Rd (Missionvale) to bus shelters at Vista University and return via the same route.
- 7.1.1.4. Norwich (Nelson Mandela Rural) (Origin), Cape Town CBD (City of Cape Town) (Destination) ecbrcwd199(3209UM4209SS10045588)From Norwich Taxi Rank into Strand Str into Victoria Quay, into Manchester Str,
 into Govan Mbeki Ave into Mount Rd onto the N2, via Humansdorp Taxi Rank (drop off & pick up) via the New Horizons
 taxi rank, Plettenberg Bay (drop off & pick up) via Knysna Taxi Rank in Nelson Street (drop off & pick up) via Norwich
 Taxi Rank, St. Marks Square, George (pick up & drop off) via Mossel Bay Taxi rank in Bill Jeffrey Dr (pick up & drop off)

41

to Belhar taxi rank on the corner of Alabama & Hanover Str, Cape Town (pick up & drop off) and return via the same route.

- 7.1.1.5. Norwich (Nelson Mandela Rural) (Origin), Cape Town CBD (City of Cape Town) (Destination) ecbrcwd200(3209UM4209SS10045590)From Norwich taxi rank into Strand Str into Victoria Quay, into Manchester Str, into Govan Mbeki Ave into Mount Rd, onto the N2 via Kareedouw (pick up & drop off) via Canvada Str bus shelters, Joubertina (pick up & drop off) via Krakeel via Louterwater (pick up & drop off) via Misgund (pick up & drop off) via Haarlem (pick up & drop off) via Avontuur (pick up & drop off) via Uniondale (R62) (pick up & drop off) via De Rust (R339) (pick up & drop off) via Dysselsdorp (N12) via Springbok Avenue Circle, Oudtshoorn (pick up & drop off) via Calitzdorp (R62) via Ladismith via Barrydale via Montagu via Ashton (N15) via Robertson via Worcester (N1) via Paarl to Belhar taxi rank on the corner of Alabama & Hanover Str, Cape Town (pick up & drop off) and return via the same route.
- 7.1.1.6. Norwich (Nelson Mandela Rural) (Origin), Middelburg EC (Destination) ecbrcwd202(3209UM3100DM10045592)From Norwich Taxi Rank into Strand Str into Victoria Quay into Manchester Str, into Govan Mbeki Ave via Uitenhage Rd to Despatch, Constitution taxi rank, Uitenhage (pick up & drop off), Glenconnor (R75), via Springbok Str, Jansenville (pick up & drop off) via taxi rank on corner of Narsing & Snowdrop Str, Graaff-Reinet (pick up & drop off) onto N9 to Middelburg Station (pick up & drop off) and return via the same route.
- 7.1.1.7. Norwich (Nelson Mandela Rural) (Origin), Cradock (Destination) ecbrcwd203(3209UM31003H10045594)From Norwich Taxi Rank into Strand Str into Victoria Quay into Manchester Str, into Govan Mbeki Ave onto N2 via Colchester, via Paterson rank (pick up & drop off), via Cookhouse Station (pick up & drop off) via Norwich Long Distance Taxi Rank, Francis Str, Somerset East (pick up & drop off) to Beeren Str taxi rank, Cradock (pick up & drop off) and return via the same route.
- 7.1.1.8. Norwich (Nelson Mandela Rural) (Origin), East London Taxi City Rank (Destination) ecbrcwd204(3209UM30013F10045595)From Norwich Taxi Rank into Strand Str into Victoria Quay into Manchester Str, into Govan Mbeki Ave, onto N2 north via Colchester, Grahamstown, Peddie, King William's Town to East London City Taxi Rank (drop off only) and return via the same route.
- 7.1.1.9. Norwich (Nelson Mandela Rural) (Origin), East London Taxi City Rank (Destination) ecbrcwd205(3209UM30013F10045596)From Norwich Taxi Rank into Strand Str into Victoria Quay into Manchester Str, into Govan Mbeki Ave, onto N2 north via Colchester, Alexandria, Port Alfred to East London City Taxi Rank (drop off only) and return via the same route.
- 1) AOECWDLB11132) NH Mangwana 5805305381086 51

3) 95 Mbane Str, Zwide, Port Elizabeth, 6201 PORT ELIZABETH UNCEDO SERVICE TAXI ASSOCIATION 5) 1 x 15 (Seating)

- 4) LECWDLB59731 Amendment of Route
- 6) PORT ELIZABETH UNCEDO SERVICE TAXI ASSOCIATIONGazette Number: GGECWD237 (13 Nov 2015) P.O. Box 145, Main street, Port Elizabeth, 6001
- 7.1.) Proposed List of Routes
- 7.1.1.) Minibus taxi-type service
- 7.1.1.1. Njoli Square (Nelson Mandela Rural) (Origin), Johannesburg Other (Johannesburg South) (Destination) ecbrcwd444(3209UO12059J10045901)From Njoli taxi rank, Kwazakhele down Daku Rd then onto the M17 into Addo Rd onto the N2 Freeway, then onto the R67 via Whittlesea taxi rank (drop off & pick up) via Queenstown, turn onto the N6 via Aliwal North, via Rouxville, via Smithfield, via Reddersburg, via Bloemfontein, via Kroonstad, via Ventersburg then proceed to the Park Station taxi rank, Johannesburg (drop off & pick up) and return via Colesburg, onto the N9, via Noupoort, via Middelburg, via Cradock then onto the N10 via Cookhouse, via Paterson, onto the N2, into Addo Rd, onto M17 then into Daku Rd to Njoli taxi rank, Kwazakhele, Port Elizabeth.
- 7.1.1.2. Njoli Square (Nelson Mandela Rural) (Origin), Umtata (Destination) ecbrcwd448(3209UO3100LI10045905)From Njoli taxi rank, Kwazakhele down Daku Rd then onto the M17 into Addo Rd onto the N2 via Grahamstown, Raglan Str taxi rank (drop off & pick up) via Peddie taxi rank (drop off & pick up) via King William's Town, Market Square taxi rank (drop off & pick up) via Komga via Butterworth, Grubb Str taxi rank (drop off & pick up) then via Idutywa to Eagle Str taxi rank, Umtata (drop off & pick up) and return via the same route.
- 7.1.1.3. Port Elizabeth (Origin), Uitenhage (Destination) ecbrcwd429(3100NP3100L900045876)From Njoli Square taxi rank, Kwazakhele up Daku Rd, into Struandale Rd into Spondo Str into Uitenhage Rd via Despatch then join Algoa Rd turn into Drostdy Str into Constitution Rd taxi rank, Uitenhage and return via Kwamagxaki Ralo Str then Koyana Str into Njoli Rd to Njoli Square taxi rank.
- 7.1.1.4. Port Elizabeth (Origin), Port Elizabeth (Destination) ecbrcwd431(3100NP3100NP00045879)From Kwalamani taxi rank, Kwazakhele into Koyana Str through to Spondo Str into Uitenhage Rd into Govan Mbeki Ave into Holland Str into Victoria Quay to Cawood Str taxi rank, North End and return via the same route.
- 7.1.1.5. Port Elizabeth (Origin), Port Elizabeth (Destination) ecbrcwd432(3100NP3100NP00045880)From Ngonyama taxi rank, Motherwell into Ngonyama Rd into Maku Rd into Addo Rd onto the N2 turn left to city off ramp M4 to Sidon Str into

- Darling Str into Govan Mbeki Ave into Holland Str into Victoria Quay to Cawood Str taxi rank, North End and return via the same route.
- 7.1.1.6. Port Elizabeth (Origin), Port Elizabeth (Destination) ecbrcwd433(3100NP3100NP00045881)From Ngonyama taxi rank, Motherwell into Ngonyama Rd into Maku Rd into Addo Rd onto the N2 turn left to Kempston Rd off ramp up CJ Langenhoven Rd into Cape Rd into William Moffett Rd into Buffelsfontein Rd proceed till end of the Road at the Chinese Shop (Mount Pleasant) and return via the same route.
- 7.1.1.7. Port Elizabeth (Origin), Port Elizabeth (Destination) ecbrcwd434(3100NP3100NP00045883)From Ngonyama taxi rank, Motherwell into Ngonyama Rd into Maku Rd into Addo Rd onto the N2 turn left to city off ramp M4 turn left to Humewood then into University Rd proceed to UPE Entrance, Summerstrand (drop off only) and return via the same route.
- 7.1.1.8. Njoli Square (Nelson Mandela Rural) (Origin), Queenstown (Destination) ecbrcwd442(3209UO3100HT10045898)From Njoli taxi rank, Kwazakhele down Daku Rd then onto the M17 into Addo Rd onto the N2 via Grahamstown, Raglan Str taxi rank (drop off & pick up) turn back onto the N2, and join the R67, onto the R63 via Fort Beaufort, Camble Str taxi rank (drop off & pick up) via Seymore taxi rank (drop off & pick up) via Whittlesea taxi rank (drop off & pick up) proceed to the Victoria Rd city taxi rank, Queenstown (drop off & pick up) and return via the same route.
- 7.1.1.9. Njoli Square (Nelson Mandela Rural) (Origin), Khayelitsha (Khayelitsha) (Destination) ecbrcwd443(3209UO4200P910045899)From Njoli taxi rank, Kwazakhele alond Daku Rd, into Struandale Rd, into Ntshekisa Rd, into Uitenhage Rd onto the N2, via Humansdorp, via Plettenberg Bay, Skosana taxi rank, (drop off & pick up) via Knysna, Nelson Str taxi rank (drop off & pick up) via George, Cradock Str taxi rank (drop off & pick up) via Mosselbay, Bill Jeffrey Dr taxi rank (drop off & pick up) via Riversdale, via Riviersonderend, via Swellendam, via Caledon, via Grabouw via Somerset West proceed to the Khayelitsha taxi rank, Cape Town (drop off & pick up) and return via the same route.
- 7.2.) Current List of Routes
- 7.2.1.) Minibus taxi-type service
- 7.2.1.1. Port Elizabeth (Origin), Port Elizabeth (Destination) ecbrcwd431(3100NP3100NP00045879)From Kwalamani taxi rank, Kwazakhele into Koyana Str through to Spondo Str into Uitenhage Rd into Govan Mbeki Ave into Holland Str into Victoria Quay to Cawood Str taxi rank, North End and return via the same route.
- 7.2.1.2. Port Elizabeth (Origin), Uitenhage (Destination) ecbrcwd429(3100NP3100L900045876)From Njoli Square taxi rank, Kwazakhele up Daku Rd, into Struandale Rd into Spondo Str into Uitenhage Rd via Despatch then join Algoa Rd turn into Drostdy Str into Constitution Rd taxi rank, Uitenhage and return via Kwamagxaki Ralo Str then Koyana Str into Njoli Rd to Njoli Square taxi rank.
- 7.2.1.3. Port Elizabeth (Origin), Port Elizabeth (Destination) ecbrcwd434(3100NP3100NP00045883)From Ngonyama taxi rank, Motherwell into Ngonyama Rd into Maku Rd into Addo Rd onto the N2 turn left to city off ramp M4 turn left to Humewood then into University Rd proceed to UPE Entrance, Summerstrand (drop off only) and return via the same route.
- 7.2.1.4. Port Elizabeth (Origin), Port Elizabeth (Destination) ecbrcwd433(3100NP3100NP00045881)From Ngonyama taxi rank, Motherwell into Ngonyama Rd into Maku Rd into Addo Rd onto the N2 turn left to Kempston Rd off ramp up CJ Langenhoven Rd into Cape Rd into William Moffett Rd into Buffelsfontein Rd proceed till end of the Road at the Chinese Shop (Mount Pleasant) and return via the same route.
- 7.2.1.5. Port Elizabeth (Origin), Port Elizabeth (Destination) ecbrcwd432(3100NP3100NP00045880)From Ngonyama taxi rank, Motherwell into Ngonyama Rd into Maku Rd into Addo Rd onto the N2 turn left to city off ramp M4 to Sidon Str into Darling Str into Govan Mbeki Ave into Holland Str into Victoria Quay to Cawood Str taxi rank, North End and return via the same route.
- 7.2.1.6. Njoli Square (Nelson Mandela Rural) (Origin), Khayelitsha (Khayelitsha) (Destination) ecbrcwd443(3209UO4200P910045899)From Njoli taxi rank, Kwazakhele alond Daku Rd, into Struandale Rd, into Ntshekisa Rd, into Uitenhage Rd onto the N2, via Humansdorp, via Plettenberg Bay, Skosana taxi rank, (drop off & pick up) via Knysna, Nelson Str taxi rank (drop off & pick up) via George, Cradock Str taxi rank (drop off & pick up) via Mosselbay, Bill Jeffrey Dr taxi rank (drop off & pick up) via Riversdale, via Riviersonderend, via Swellendam, via Caledon, via Grabouw via Somerset West proceed to the Khayelitsha taxi rank, Cape Town (drop off & pick up) and return via the same route.
- 7.2.1.7. Njoli Square (Nelson Mandela Rural) (Origin), Queenstown (Destination) ecbrcwd442(3209UO3100HT10045898)From Njoli taxi rank, Kwazakhele down Daku Rd then onto the M17 into Addo Rd onto the N2 via Grahamstown, Raglan Str taxi rank (drop off & pick up) turn back onto the N2, and join the R67, onto the R63 via Fort Beaufort, Camble Str taxi rank (drop off & pick up) via Seymore taxi rank (drop off & pick up) via Whittlesea taxi rank (drop off & pick up) proceed to the Victoria Rd city taxi rank, Queenstown (drop off & pick up) and return via the same route.

- 1) AOECWDLB11132) NH Mangwana 5805305381086 53
- 3) 95 Mbane Str, Zwide, Port Elizabeth, 6201 PORT ELIZABETH UNCEDO SERVICE TAXI ASSOCIATION
- 4) LECWDLB59735 Amendment of Route
- 5) 1 x 14 (Seating)
- PORT ELIZABETH UNCEDO SERVICE TAXI ASSOCIATIONGazette Number: GGECWD237 (13 Nov 2015)
 P.O. Box 145, Main street, Port Elizabeth, 6001
- 7.1.) Proposed List of Routes
- 7.1.1.) Minibus taxi-type service
- 7.1.1.1. Port Elizabeth (Origin), Uitenhage (Destination) ecbrcwd429(3100NP3100L900045876)From Njoli Square taxi rank, Kwazakhele up Daku Rd, into Struandale Rd into Spondo Str into Uitenhage Rd via Despatch then join Algoa Rd turn into Drostdy Str into Constitution Rd taxi rank, Uitenhage and return via Kwamagxaki Ralo Str then Koyana Str into Njoli Rd to Njoli Square taxi rank.
- 7.1.1.2. Port Elizabeth (Origin), Port Elizabeth (Destination) ecbrcwd431(3100NP3100NP00045879)From Kwalamani taxi rank, Kwazakhele into Koyana Str through to Spondo Str into Uitenhage Rd into Govan Mbeki Ave into Holland Str into Victoria Quay to Cawood Str taxi rank, North End and return via the same route.
- 7.1.1.3. Port Elizabeth (Origin), Port Elizabeth (Destination) ecbrcwd432(3100NP3100NP00045880)From Ngonyama taxi rank, Motherwell into Ngonyama Rd into Maku Rd into Addo Rd onto the N2 turn left to city off ramp M4 to Sidon Str into Darling Str into Govan Mbeki Ave into Holland Str into Victoria Quay to Cawood Str taxi rank, North End and return via the same route.
- 7.1.1.4. Port Elizabeth (Origin), Port Elizabeth (Destination) ecbrcwd433(3100NP3100NP00045881)From Ngonyama taxi rank, Motherwell into Ngonyama Rd into Maku Rd into Addo Rd onto the N2 turn left to Kempston Rd off ramp up CJ Langenhoven Rd into Cape Rd into William Moffett Rd into Buffelsfontein Rd proceed till end of the Road at the Chinese Shop (Mount Pleasant) and return via the same route.
- 7.1.1.5. Port Elizabeth (Origin), Port Elizabeth (Destination) ecbrcwd434(3100NP3100NP00045883)From Ngonyama taxi rank, Motherwell into Ngonyama Rd into Maku Rd into Addo Rd onto the N2 turn left to city off ramp M4 turn left to Humewood then into University Rd proceed to UPE Entrance, Summerstrand (drop off only) and return via the same route.
- 7.1.1.6. Njoli Square (Nelson Mandela Rural) (Origin), Queenstown (Destination) ecbrcwd442(3209UO3100HT10045898)From Njoli taxi rank, Kwazakhele down Daku Rd then onto the M17 into Addo Rd onto the N2 via Grahamstown, Raglan Str taxi rank (drop off & pick up) turn back onto the N2, and join the R67, onto the R63 via Fort Beaufort, Camble Str taxi rank (drop off & pick up) via Seymore taxi rank (drop off & pick up) via Whittlesea taxi rank (drop off & pick up) proceed to the Victoria Rd city taxi rank, Queenstown (drop off & pick up) and return via the same route.
- 7.1.1.7. Njoli Square (Nelson Mandela Rural) (Origin), Khayelitsha (Khayelitsha) (Destination) ecbrcwd443(3209UO4200P910045899)From Njoli taxi rank, Kwazakhele alond Daku Rd, into Struandale Rd, into Ntshekisa Rd, into Uitenhage Rd onto the N2, via Humansdorp, via Plettenberg Bay, Skosana taxi rank, (drop off & pick up) via Knysna, Nelson Str taxi rank (drop off & pick up) via George, Cradock Str taxi rank (drop off & pick up) via Mosselbay, Bill Jeffrey Dr taxi rank (drop off & pick up) via Riversdale, via Riviersonderend, via Swellendam, via Caledon, via Grabouw via Somerset West proceed to the Khayelitsha taxi rank, Cape Town (drop off & pick up) and return via the same route.
- 7.1.1.8. Njoli Square (Nelson Mandela Rural) (Origin), Johannesburg Other (Johannesburg South) (Destination) ecbrcwd444(3209UO12059J10045901)From Njoli taxi rank, Kwazakhele down Daku Rd then onto the M17 into Addo Rd onto the N2 Freeway, then onto the R67 via Whittlesea taxi rank (drop off & pick up) via Queenstown, turn onto the N6 via Aliwal North, via Rouxville, via Smithfield, via Reddersburg, via Bloemfontein, via Kroonstad, via Ventersburg then proceed to the Park Station taxi rank, Johannesburg (drop off & pick up) and return via Colesburg, onto the N9, via Noupoort, via Middelburg, via Cradock then onto the N10 via Cookhouse, via Paterson, onto the N2, into Addo Rd, onto M17 then into Daku Rd to Njoli taxi rank, Kwazakhele, Port Elizabeth.
- 7.1.1.9. Njoli Square (Nelson Mandela Rural) (Origin), Umtata (Destination) ecbrcwd448(3209UO3100LI10045905)From Njoli taxi rank, Kwazakhele down Daku Rd then onto the M17 into Addo Rd onto the N2 via Grahamstown, Raglan Str taxi rank (drop off & pick up) via Peddie taxi rank (drop off & pick up) via King William's Town, Market Square taxi rank (drop off & pick up) via Komga via Butterworth, Grubb Str taxi rank (drop off & pick up) then via Idutywa to Eagle Str taxi rank, Umtata (drop off & pick up) and return via the same route.
- 7.2.) Current List of Routes
- 7.2.1.) Minibus taxi-type service
- 7.2.1.1. Njoli Square (Nelson Mandela Rural) (Origin), Khayelitsha (Khayelitsha) (Destination) ecbrcwd443(3209UO4200P910045899)From Njoli taxi rank, Kwazakhele alond Daku Rd, into Struandale Rd, into Ntshekisa Rd, into Uitenhage Rd onto the N2, via Humansdorp, via Plettenberg Bay, Skosana taxi rank, (drop off & pick up) via Knysna, Nelson Str taxi rank (drop off & pick up) via George, Cradock Str taxi rank (drop off & pick up) via Mosselbay, Bill Jeffrey Dr taxi rank (drop off & pick up) via Riversdale, via Riviersonderend, via Swellendam, via Caledon, via Grabouw via Somerset West proceed to the Khayelitsha taxi rank, Cape Town (drop off & pick up) and return via the

same route.

- 7.2.1.2. Njoli Square (Nelson Mandela Rural) (Origin), Queenstown (Destination) ecbrcwd442(3209UO3100HT10045898)From Njoli taxi rank, Kwazakhele down Daku Rd then onto the M17 into Addo Rd onto the N2 via Grahamstown, Raglan Str taxi rank (drop off & pick up) turn back onto the N2, and join the R67, onto the R63 via Fort Beaufort, Camble Str taxi rank (drop off & pick up) via Seymore taxi rank (drop off & pick up) via Whittlesea taxi rank (drop off & pick up) proceed to the Victoria Rd city taxi rank, Queenstown (drop off & pick up) and return via the same route.
- 7.2.1.3. Port Elizabeth (Origin), Port Elizabeth (Destination) ecbrcwd434(3100NP3100NP00045883)From Ngonyama taxi rank, Motherwell into Ngonyama Rd into Maku Rd into Addo Rd onto the N2 turn left to city off ramp M4 turn left to Humewood then into University Rd proceed to UPE Entrance, Summerstrand (drop off only) and return via the same route.
- 7.2.1.4. Port Elizabeth (Origin), Port Elizabeth (Destination) ecbrcwd433(3100NP3100NP00045881)From Ngonyama taxi rank, Motherwell into Ngonyama Rd into Maku Rd into Addo Rd onto the N2 turn left to Kempston Rd off ramp up CJ Langenhoven Rd into Cape Rd into William Moffett Rd into Buffelsfontein Rd proceed till end of the Road at the Chinese Shop (Mount Pleasant) and return via the same route.
- 7.2.1.5. Port Elizabeth (Origin), Port Elizabeth (Destination) ecbrcwd432(3100NP3100NP00045880)From Ngonyama taxi rank, Motherwell into Ngonyama Rd into Maku Rd into Addo Rd onto the N2 turn left to city off ramp M4 to Sidon Str into Darling Str into Govan Mbeki Ave into Holland Str into Victoria Quay to Cawood Str taxi rank, North End and return via the same route.
- 7.2.1.6. Port Elizabeth (Origin), Port Elizabeth (Destination) ecbrcwd431(3100NP3100NP00045879)From Kwalamani taxi rank, Kwazakhele into Koyana Str through to Spondo Str into Uitenhage Rd into Govan Mbeki Ave into Holland Str into Victoria Quay to Cawood Str taxi rank, North End and return via the same route.
- 7.2.1.7. Port Elizabeth (Origin), Uitenhage (Destination) ecbrcwd429(3100NP3100L900045876)From Njoli Square taxi rank, Kwazakhele up Daku Rd, into Struandale Rd into Spondo Str into Uitenhage Rd via Despatch then join Algoa Rd turn into Drostdy Str into Constitution Rd taxi rank, Uitenhage and return via Kwamagxaki Ralo Str then Koyana Str into Njoli Rd to Njoli Square taxi rank.
- 1) AOECWDLB11132) MICHEAL JONATHAN HART 6604165256085
- 3) 17 MALVA STREET, KROONVALE, GRAAFF-REINETT, 6280 NORWICH LONG DISTANCE TAXI **ASSOCIATION**

- 4) not available New OL
- 5) 1 x 15 (Seating) 6) NORWICH LONG DISTANCE TAXI ASSOCIATION PO BOX Gazette Number: GGECWD237 (13 Nov 2015) 22078, MAIN STREET, PORT ELIZABETH, 6001
- 7.1.) Proposed List of Routes
- 7.1.1.) Minibus taxi-type service
- 7.1.1.1. Graaff-Reinet (Origin), Graaff-Reinet (Destination) ecbrcwd248(31006B31006B00045652)From Geluksdal taxi rank in Gousblom str, into Cockscomb Str, into Arm str into Willie Deysel Str into Vygie Str into Narsing str into Asher str into Breë Str into Protea str into Vink Str into Springbok Str into Fabriek Oval Dr into Kerk Str into Somerset Str into Markplein Str taxi rank and return via the same route.
- 7.1.1.2. Graaff-Reinet (Origin), Norwich (Nelson Mandela Rural) (Destination) ecbrcwd250(31006B3209UM10045654)From taxi rank on the corner of Narsing & Snowdrop Str, Graaff-Reinet via R75 to Springbok str, Jansenville (pick up & drop off) proceed via Wolwefontein (pick up & Drop off) via Kleinpoort (pick up & drop off) via Glenconner (pick up & drop off) proceed via Constitution taxi rank, in Durban str, Uitenhage (pick up & drop off) via old Uitenhage Rd via Kleinskool via Missionvale, via Uitenhage rd via Commercial rd into Govan Mbeki Ave proceed to Norwich taxi rank, Strand str, Port Elizabeth (pick up & drop off) and return via the same route.
- 7.1.1.3. Graaff-Reinet (Origin), Graaff-Reinet (Destination) ecbrcwd249(31006B31006B00045653)From Markplein taxi rank, Murrays Str into Fabriek Oval Dr into Springbok Str, in Republic Str, in Du Plessis Str, into Mimosa Str into East Str, into Vink Str into Protea Str, into Bree Str, into Asher Str, into Narsing Str, into Vygies Str, into Willie Deysel Str, into Arm Str, into Cockscomb Str into Gouwsblom Str to Geluksdal Taxi Rank and return via the same route.
- 7.1.1.4. Graaff-Reinet (Origin), Queenstown (Destination) ecbrcwd253(31006B3100HT10045657)From taxi rank on the corner of Narsing & Snowdrop Str, Graaff-Reinet onto N9 onto R61 via Beeren Str taxi rank, Cradock(pick up & drop off), via Tarkastad (pick up & Drop off) to Queenstown taxi rank (drop off only) and return via the same route.
- 7.1.1.5. Graaff-Reinet (Origin), King Williams Town (Destination) ecbrcwd254(31006B31009P10045658)From taxi rank on the corner of Narsing & Snowdrop Str. Graaff-Reinet onto R75 Proceed via Adendorp onto R63 via Pearston (pick up & drop off) via Norwich taxi rank, Francis str, Somerset East (pick up & drop off) via Cookhouse (pick up & drop off) onto R32 via Bedford (pick up & drop off) via Adelaide (pick up & drop off) via Fort Beaufort (pick up & drop off) via Alice (pick up & drop off) proceed to Forum taxi rank in Lookey Str, King William's Town (pick up & drop off) and return via the same route.

- 7.1.1.6. Graaff-Reinet (Origin), Calvinia (Destination) ecbrcwd255(31006B91002J10045659)From taxi rank on the corner of Narsing & Snowdrop Str, Graaff-Reinet onto R63 via Murraysburg, via Victoria West to Calvinia (drop off only) and return via the same route.
- 7.1.1.7. Graaff-Reinet (Origin), Bloemfontein (Destination) ecbrcwd256(31006B71001G10045660)From taxi rank on the corner of Narsing & Snowdrop Str, Graaff-Reinet onto N9 via Bethesda (pick up & drop off) via Middelburg (pick up & drop off) via Rosmead (pick up & drop off) via Noupoort (pick up & drop off) onto N1 via Colesberg via Springfontein via Trompsburg via Edenburg to Mangaung taxi rank, Peet Str, Bloemfontein (pick up & drop off) and return via the same route
- 7.1.1.8. Graaff-Reinet (Origin), Cape Town CBD (City of Cape Town) (Destination) ecbrcwd251(31006B4209SS10045655)From taxi rank on the corner of Narsing & Snowdrop Str, Graaff-Reinet onto N9 via Jones str, Aberdeen (pick up & drop off) onto R61 via Beaufort West onto N1 via Leeugamka via Prins Albert via Lainsburg via Touwsriver via De Doorns via Worcester
 - Station via Paarl to Belhar taxi rank on the corner of Alabama & Hanover Str, Cape Town (pick up & drop off) and return via the same route.
- 7.1.1.9. Graaff-Reinet (Origin), George (Destination) ecbrcwd252(31006B41006410045656)From taxi rank on the corner of Narsing & Snowdrop Str, Graaff-Reinet via R75 and Then onto N9 via Jones Str, Aberdeen (pick up & drop off), via Dam Str, Willowmore (pick up & drop off) via Uniondale (pick up & drop off) to St. Marks Square, George (pick up & drop off) and return via the same route.
- 1) AOECWDLB11132) Gurchan Fabian Nortje 87091752300833) 4 SKOOL STRAAT, KRAKEELRIVIER, LANGKLOOF, 60 6430 NORWICH LONG DISTANCE TAXI ASSOCIATION
- 4) not available New OL 5) 1 x 15 (Seating)
- 6) NORWICH LONG DISTANCE TAXI ASSOCIATION PO BOX Gazette Number: GGECWD237 (13 Nov 2015) 22078, MAIN STREET, PORT ELIZABETH, 6001
- 7.1.) Proposed List of Routes
- 7.1.1.) Minibus taxi-type service
- 7.1.1.1. Joubertina (Origin), Joubertina (Destination) ecbrcwd241(31009031009000045645)From taxi rank on the corner of Canvada str & Main Rd onto R62 into Kritzingers str via old railway station via Heide str into Alberta str into L.F. Manuel str back to the taxi rank on the corner of Canvada str & Main Rd.
- 7.1.1.2. Joubertina (Origin), Norwich (Nelson Mandela Rural) (Destination) ecbrcwd242(3100903209UM10045646)From taxi rank on the corner of Canvada str & Main Rd onto R62 via Uitkyk str taxi rank, Kareedouw (drop off & pick up) via Humansdorp taxi rank (drop off & pick up) via Jeffreys Bay taxi rank (drop off & pick up) proceed to Govan Mbeki Ave into Russell Rd into Strand str to Norwich taxi rank, Port Elizabeth (drop off & pick up) and return via the same route.
- 7.1.1.3. Joubertina (Origin), Norwich (Nelson Mandela Rural) (Destination) ecbrcwd243(3100903209UM10045647)From taxi rank on the corner of Canvada str & Main Rd onto R62 via Rooi Appel str taxi rank, Louterwater (drop off & pick up) via Haarlem Post Office Busshelter (drop off & pick up) via Uniondale Post Office busshelter (drop off & pick up) onto N9 via Dam Str taxi rank, Willowmore (drop off & pick up) via Jones str taxi rank, Aberdeen (drop off & pick up) via taxi rank on the corner of Narsing str & Snowdrop str, Graaff-Reinet (drop off & pick up) via Grens str taxi rank, Pearston (drop off & pick up) via Francis str taxi rank, Somerset East (drop off & pick up) via Alicedale taxi rank (drop off & pick up) via Paterson taxi rank (drop off & pick up) back onto N2 onto Settlers freeway into Strand str to Norwich taxi rank (drop off & pick up), Port Elizabeth and return via the same route.
- 7.1.1.4. Joubertina (Origin), Cookhouse (Destination) ecbrcwd244(31009031003E10045648)From taxi rank on the corner of Canvada str & Main Rd onto R62 via Rooi Appel str taxi rank, Louterwater (drop off & pick up) via Haarlem Post Office Busshelter (drop off & pick up) via Uniondale Post Office busshelter (drop off & pick up) onto N9 via Dam str taxi rank, Willowmore (drop off & pick up) via Jones str taxi rank, Aberdeen (drop off & pick up) via taxi rank on the corner of Narsing str & Snowdrop str, Graaff-Reinet (drop off & pick up) via Van der Walt str taxi rank, Middelburg (drop off & pick up) via Beeren str taxi rank, Cradock (drop off & pick up) to Cookhouse busshelter (drop off & pick up) and return via the same route
- 7.1.1.5. Joubertina (Origin), Cape Town CBD (City of Cape Town) (Destination) ecbrcwd245(3100904209SS10045649)From taxi rank on the corner of Canvada str & Main Rd onto R62 via Rooi Appel str taxi rank, Louterwater (drop off & pick up) via Haarlem Post Office Busshelter (drop off & pick up) via Uniondale Post Office busshelter (drop off & pick up) via De Rust busshelter (drop off & pick up) via Dysseldorp taxi rank (drop off & pick up) via Unieplein taxi rank, Oudtshoorn (drop off & pick up) via Calitzdorp via Ladismith via Montagu via Robertson proceed to Belhar taxi rank on the corner of Alabama & Hanover Str, Cape Town (drop off & pick up) and return via the same route.
- 7.1.1.6. Joubertina (Origin), Cape Town CBD (City of Cape Town) (Destination) ecbrcwd246(3100904209SS10045650)From taxi rank on the corner of Canvada str & Main Rd onto R62 via Rooi Appel str taxi rank, Louterwater (drop off & pick up) via Haarlem Post Office Busshelter (drop off & pick up) onto N9 via St. Marks Square taxi rank, George (drop off & pick

- up) via Mossel Bay taxi rank in Bill Jeffrey Dr (drop off & pick up) proceed to Belhar taxi rank on the corner of Alabama & Hanover Str, Cape Town (drop off & pick up) and return via the same route.
- 7.1.1.7. Joubertina (Origin), King Williams Town (Destination) ecbrcwd247(31009031009P10045651)From taxi rank on the corner of Canvada str & Main Rd onto R62 via Uitkyk str taxi rank, Kareedouw (drop off & pick up) via Humansdorp taxi rank (drop off & pick up) via Jeffreys Bay taxi rank (drop off & pick up) proceed to Govan Mbeki Ave into Russell Rd into Strand str to Norwich taxi rank, Port Elizabeth (drop off & pick up) proceed via Grahamstown via Peddie to Lookey str taxi rank, King Williams Town (drop off & pick up) and return via the same route.
- 1) AOECWDLB11132) Z Mhlubulwana 6110145401080 63
- 3) 2015 MBILINI STREET, KWAZAKHELE, PORT ELIZABETH, 6205 PORT ELIZABETH UNCEDO SERVICE TAXI ASSOCIATION

4) not available New OL

- 5) 1 x 15 (Seating)
- 6) PORT ELIZABETH UNCEDO SERVICE TAXI ASSOCIATIONGazette Number: GGECWD237 (13 Nov 2015) P.O. Box 145, Main street, Port Elizabeth, 6001
- 7.1.) Proposed List of Routes
- 7.1.1.) Minibus taxi-type service
- 7.1.1.1. Port Elizabeth (Origin), Port Elizabeth (Destination) ecbrcwd433(3100NP3100NP00045881)From Ngonyama taxi rank, Motherwell into Ngonyama Rd into Maku Rd into Addo Rd onto the N2 turn left to Kempston Rd off ramp up CJ Langenhoven Rd into Cape Rd into William Moffett Rd into Buffelsfontein Rd proceed till end of the Road at the Chinese Shop (Mount Pleasant) and return via the same route.
- 7.1.1.2. Port Elizabeth (Origin), Uitenhage (Destination) ecbrcwd429(3100NP3100L900045876)From Njoli Square taxi rank, Kwazakhele up Daku Rd, into Struandale Rd into Spondo Str into Uitenhage Rd via Despatch then join Algoa Rd turn into Drostdy Str into Constitution Rd taxi rank, Uitenhage and return via Kwamagxaki Ralo Str then Koyana Str into Njoli Rd to Njoli Square taxi rank.
- 7.1.1.3. Port Elizabeth (Origin), Port Elizabeth (Destination) ecbrcwd428(3100NP3100NP00045875)From NU2 taxi rank, Motherwell turn into Ngonyama Rd, then into Maku Rd into Addo Rd into NU2, turn left to city off ramp M4 to Sidon Str into Darling Str into Govan Mbeki Ave, turn into Cawood Str, North End and return via the same route.
- 7.1.1.4. Njoli Square (Nelson Mandela Rural) (Origin), Umtata (Destination) ecbrcwd448(3209UO3100LI10045905)From Njoli taxi rank, Kwazakhele down Daku Rd then onto the M17 into Addo Rd onto the N2 via Grahamstown, Raglan Str taxi rank (drop off & pick up) via Peddie taxi rank (drop off & pick up) via King William's Town, Market Square taxi rank (drop off & pick up) via Komga via Butterworth, Grubb Str taxi rank (drop off & pick up) then via Idutywa to Eagle Str taxi rank, Umtata (drop off & pick up) and return via the same route.
- 7.1.1.5. Njoli Square (Nelson Mandela Rural) (Origin), East London (Destination) ecbrcwd445(3209UO31004U10045902)From Njoli taxi rank, Kwazakhele down Daku Rd then onto the M17 into Addo Rd onto the N2 via Ncanaha onto the R72 via Alexandria taxi rank (drop off & pick up) via Kenton-on-sea taxi rank (drop off & pick up) via Port Alfred taxi rank (drop off & pick up) proceed to North Str taxi rank, East London (drop off & pick up) and return via the same route.
- 7.1.1.6. Njoli Square (Nelson Mandela Rural) (Origin), Johannesburg Other (Johannesburg South) (Destination) ecbrcwd444(3209UO12059J10045901)From Njoli taxi rank, Kwazakhele down Daku Rd then onto the M17 into Addo Rd onto the N2 Freeway, then onto the R67 via Whittlesea taxi rank (drop off & pick up) via Queenstown, turn onto the N6 via Aliwal North, via Rouxville, via Smithfield, via Reddersburg, via Bloemfontein, via Kroonstad, via Ventersburg then proceed to the Park Station taxi rank, Johannesburg (drop off & pick up) and return via Colesburg, onto the N9, via Noupoort, via Middelburg, via Cradock then onto the N10 via Cookhouse, via Paterson, onto the N2, into Addo Rd, onto M17 then into Daku Rd to Njoli taxi rank, Kwazakhele, Port Elizabeth.
- 7.1.1.7. Njoli Square (Nelson Mandela Rural) (Origin), Khayelitsha (Khayelitsha) (Destination) ecbrcwd443(3209UO4200P910045899)From Njoli taxi rank, Kwazakhele alond Daku Rd, into Struandale Rd, into Ntshekisa Rd, into Uitenhage Rd onto the N2, via Humansdorp, via Plettenberg Bay, Skosana taxi rank, (drop off & pick up) via Knysna, Nelson Str taxi rank (drop off & pick up) via George, Cradock Str taxi rank (drop off & pick up) via Mosselbay, Bill Jeffrey Dr taxi rank (drop off & pick up) via Riversdale, via Riviersonderend, via Swellendam, via Caledon, via Grabouw via Somerset West proceed to the Khayelitsha taxi rank, Cape Town (drop off & pick up) and return via the same route.
- 7.1.1.8. Port Elizabeth (Origin), Port Elizabeth (Destination) ecbrcwd434(3100NP3100NP00045883)From Ngonyama taxi rank, Motherwell into Ngonyama Rd into Maku Rd into Addo Rd onto the N2 turn left to city off ramp M4 turn left to Humewood then into University Rd proceed to UPE Entrance, Summerstrand (drop off only) and return via the same route.
- 7.1.1.9. Port Elizabeth (Origin), Port Elizabeth (Destination) ecbrcwd435(3100NP3100NP00045884)From Ngonyama taxi rank, Motherwell into Ngonyama Rd into Maku Rd into Addo Rd onto the N2 turn left to Kempston Rd off ramp up CJ Langenhoven Rd turn left to Greenacres Shopping Complex taxi rank and return via the same Route

1) AOECWDLB11132) Z Mangwana 6211065545086 91 108 Mlimane Str, NU6 Motherwell, Port Elizabeth, 6211 PORT ELIZABETH UNCEDO SERVICE TAXI ASSOCIATION

4) LECWDLB7862 Amendment of Route

5) 1 x 13 (Seating)

- 6) PORT ELIZABETH UNCEDO SERVICE TAXI ASSOCIATIONGazette Number: GGECWD237 (13 Nov 2015) P.O. Box 145, Main street, Port Elizabeth, 6001
- 7.1.) Proposed List of Routes
- 7.1.1.) Minibus taxi-type service
- 7.1.1.1. Port Elizabeth (Origin), Port Elizabeth (Destination) ecbrcwd438(3100NP3100NP00045887)From Daku taxi rank, Kwazakhele into Daku Rd into Njoli Rd into Ntshekisa Rd into Mati Rd into Commercial Rd into Uitenhage Rd to Govan Mbeki Ave into Holland Str into Victoria Quay to Cawood Str taxi rank, North End and return via the same route.
- 7.1.1.2. Njoli Square (Nelson Mandela Rural) (Origin), Khayelitsha (Khayelitsha) (Destination) ecbrcwd443(3209UO4200P910045899)From Njoli taxi rank, Kwazakhele alond Daku Rd, into Struandale Rd, into Ntshekisa Rd, into Uitenhage Rd onto the N2, via Humansdorp, via Plettenberg Bay, Skosana taxi rank, (drop off & pick up) via Knysna, Nelson Str taxi rank (drop off & pick up) via George, Cradock Str taxi rank (drop off & pick up) via Mosselbay, Bill Jeffrey Dr taxi rank (drop off & pick up) via Riversdale, via Riviersonderend, via Swellendam, via Caledon, via Grabouw via Somerset West proceed to the Khayelitsha taxi rank, Cape Town (drop off & pick up) and return via the same route.
- 7.1.1.3. Njoli Square (Nelson Mandela Rural) (Origin), East London (Destination) ecbrcwd445(3209UO31004U10045902)From Njoli taxi rank, Kwazakhele down Daku Rd then onto the M17 into Addo Rd onto the N2 via Ncanaha onto the R72 via Alexandria taxi rank (drop off & pick up) via Kenton-on-sea taxi rank (drop off & pick up) via Port Alfred taxi rank (drop off & pick up) proceed to North Str taxi rank, East London (drop off & pick up) and return via the same route.
- 7.1.1.4. Njoli Square (Nelson Mandela Rural) (Origin), Johannesburg Other (Johannesburg South) (Destination) ecbrcwd444(3209UO12059J10045901)From Njoli taxi rank, Kwazakhele down Daku Rd then onto the M17 into Addo Rd onto the N2 Freeway, then onto the R67 via Whittlesea taxi rank (drop off & pick up) via Queenstown, turn onto the N6 via Aliwal North, via Rouxville, via Smithfield, via Reddersburg, via Bloemfontein, via Kroonstad, via Ventersburg then proceed to the Park Station taxi rank, Johannesburg (drop off & pick up) and return via Colesburg, onto the N9, via Noupoort, via Middelburg, via Cradock then onto the N10 via Cookhouse, via Paterson, onto the N2, into Addo Rd, onto M17 then into Daku Rd to Njoli taxi rank, Kwazakhele, Port Elizabeth.
- 7.1.1.5. Njoli Square (Nelson Mandela Rural) (Origin), Umtata (Destination) ecbrcwd448(3209UO3100L110045905)From Njoli taxi rank, Kwazakhele down Daku Rd then onto the M17 into Addo Rd onto the N2 via Grahamstown, Raglan Str taxi rank (drop off & pick up) via Peddie taxi rank (drop off & pick up) via King William's Town, Market Square taxi rank (drop off & pick up) via Komga via Butterworth, Grubb Str taxi rank (drop off & pick up) then via Idutywa to Eagle Str taxi rank, Umtata (drop off & pick up) and return via the same route.
- 7.1.1.6. Port Elizabeth (Origin), Uitenhage (Destination) ecbrcwd429(3100NP3100L900045876)From Njoli Square taxi rank, Kwazakhele up Daku Rd, into Struandale Rd into Spondo Str into Uitenhage Rd via Despatch then join Algoa Rd turn into Drostdy Str into Constitution Rd taxi rank, Uitenhage and return via Kwamagxaki Ralo Str then Koyana Str into Njoli Rd to Njoli Square taxi rank.
- 7.1.1.7. Port Elizabeth (Origin), Port Elizabeth (Destination) ecbrcwd433(3100NP3100NP00045881)From Ngonyama taxi rank, Motherwell into Ngonyama Rd into Maku Rd into Addo Rd onto the N2 turn left to Kempston Rd off ramp up CJ Langenhoven Rd into Cape Rd into William Moffett Rd into Buffelsfontein Rd proceed till end of the Road at the Chinese Shop (Mount Pleasant) and return via the same route.
- 7.1.1.8. Port Elizabeth (Origin), Port Elizabeth (Destination) ecbrcwd432(3100NP3100NP00045880)From Ngonyama taxi rank, Motherwell into Ngonyama Rd into Maku Rd into Addo Rd onto the N2 turn left to city off ramp M4 to Sidon Str into Darling Str into Govan Mbeki Ave into Holland Str into Victoria Quay to Cawood Str taxi rank, North End and return via the same route.
- 7.1.1.9. Port Elizabeth (Origin), Port Elizabeth (Destination) ecbrcwd434(3100NP3100NP00045883)From Ngonyama taxi rank, Motherwell into Ngonyama Rd into Maku Rd into Addo Rd onto the N2 turn left to city off ramp M4 turn left to Humewood then into University Rd proceed to UPE Entrance, Summerstrand (drop off only) and return via the same route.
- 7.2.) Current List of Routes
- 7.2.1.) Minibus taxi-type service
- 7.2.1.1. Njoli Square (Nelson Mandela Rural) (Origin), Johannesburg Other (Johannesburg South) (Destination) ecbrcwd444(3209UO12059J10045901)From Njoli taxi rank, Kwazakhele down Daku Rd then onto the M17 into Addo Rd onto the N2 Freeway, then onto the R67 via Whittlesea taxi rank (drop off & pick up) via Queenstown, turn onto the N6 via Aliwal North, via Rouxville, via Smithfield, via Reddersburg, via Bloemfontein, via Kroonstad, via Ventersburg then

- proceed to the Park Station taxi rank, Johannesburg (drop off & pick up) and return via Colesburg, onto the N9, via Noupoort, via Middelburg, via Cradock then onto the N10 via Cookhouse, via Paterson, onto the N2, into Addo Rd, onto M17 then into Daku Rd to Njoli taxi rank, Kwazakhele, Port Elizabeth.
- 7.2.1.2. Njoli Square (Nelson Mandela Rural) (Origin), Khayelitsha (Khayelitsha) (Destination) ecbrcwd443(3209UO4200P910045899)From Njoli taxi rank, Kwazakhele alond Daku Rd, into Struandale Rd, into Ntshekisa Rd, into Uitenhage Rd onto the N2, via Humansdorp, via Plettenberg Bay, Skosana taxi rank, (drop off & pick up) via Knysna, Nelson Str taxi rank (drop off & pick up) via George, Cradock Str taxi rank (drop off & pick up) via Mosselbay, Bill Jeffrey Dr taxi rank (drop off & pick up) via Riversdale, via Riviersonderend, via Swellendam, via Caledon, via Grabouw via Somerset West proceed to the Khayelitsha taxi rank, Cape Town (drop off & pick up) and return via the same route.
- 7.2.1.3. Port Elizabeth (Origin), Port Elizabeth (Destination) ecbrcwd438(3100NP3100NP00045887)From Daku taxi rank, Kwazakhele into Daku Rd into Njoli Rd into Ntshekisa Rd into Mati Rd into Commercial Rd into Uitenhage Rd to Govan Mbeki Ave into Holland Str into Victoria Quay to Cawood Str taxi rank, North End and return via the same route.
- 7.2.1.4. Port Elizabeth (Origin), Port Elizabeth (Destination) ecbrcwd434(3100NP3100NP00045883)From Ngonyama taxi rank, Motherwell into Ngonyama Rd into Maku Rd into Addo Rd onto the N2 turn left to city off ramp M4 turn left to Humewood then into University Rd proceed to UPE Entrance, Summerstrand (drop off only) and return via the same route.
- 7.2.1.5. Port Elizabeth (Origin), Port Elizabeth (Destination) ecbrcwd433(3100NP3100NP00045881)From Ngonyama taxi rank, Motherwell into Ngonyama Rd into Maku Rd into Addo Rd onto the N2 turn left to Kempston Rd off ramp up CJ Langenhoven Rd into Cape Rd into William Moffett Rd into Buffelsfontein Rd proceed till end of the Road at the Chinese Shop (Mount Pleasant) and return via the same route.
- 7.2.1.6. Port Elizabeth (Origin), Port Elizabeth (Destination) ecbrcwd432(3100NP3100NP00045880)From Ngonyama taxi rank, Motherwell into Ngonyama Rd into Maku Rd into Addo Rd onto the N2 turn left to city off ramp M4 to Sidon Str into Darling Str into Govan Mbeki Ave into Holland Str into Victoria Quay to Cawood Str taxi rank, North End and return via the same route.
- 7.2.1.7. Port Elizabeth (Origin), Uitenhage (Destination) ecbrcwd429(3100NP3100L900045876)From Njoli Square taxi rank, Kwazakhele up Daku Rd, into Struandale Rd into Spondo Str into Uitenhage Rd via Despatch then join Algoa Rd turn into Drostdy Str into Constitution Rd taxi rank, Uitenhage and return via Kwamagxaki Ralo Str then Koyana Str into Njoli Rd to Njoli Square taxi rank.
- 1) AOECWDLB11142) Sipho Eric Magajana 7111255366088 3) 146 Indwe Street, NU 3 Motherwell, Port Elizabeth, 6211 PORT ELIZABETH UNCEDO SERVICE TAXI ASSOCIATION
- 4) not available New OL 5) 1 x 15 (Seating)
- 6) PORT ELIZABETH UNCEDO SERVICE TAXI ASSOCIATIONGazette Number: GGECWD237 (13 Nov 2015) P.O. Box 145, Main street, Port Elizabeth, 6001
- 7.1.) Proposed List of Routes
- 7.1.1.) Minibus taxi-type service
- 7.1.1.1. Port Elizabeth (Origin), Port Elizabeth (Destination) ecbrcwd433(3100NP3100NP00045881)From Ngonyama taxi rank, Motherwell into Ngonyama Rd into Maku Rd into Addo Rd onto the N2 turn left to Kempston Rd off ramp up CJ Langenhoven Rd into Cape Rd into William Moffett Rd into Buffelsfontein Rd proceed till end of the Road at the Chinese Shop (Mount Pleasant) and return via the same route.
- 7.1.1.2. Port Elizabeth (Origin), Port Elizabeth (Destination) ecbrcwd434(3100NP3100NP00045883)From Ngonyama taxi rank, Motherwell into Ngonyama Rd into Maku Rd into Addo Rd onto the N2 turn left to city off ramp M4 turn left to Humewood then into University Rd proceed to UPE Entrance, Summerstrand (drop off only) and return via the same route.
- 7.1.1.3. Port Elizabeth (Origin), Uitenhage (Destination) ecbrcwd429(3100NP3100L900045876)From Njoli Square taxi rank, Kwazakhele up Daku Rd, into Struandale Rd into Spondo Str into Uitenhage Rd via Despatch then join Algoa Rd turn into Drostdy Str into Constitution Rd taxi rank, Uitenhage and return via Kwamagxaki Ralo Str then Koyana Str into Njoli Rd to Njoli Square taxi rank.
- 7.1.1.4. Port Elizabeth (Origin), Port Elizabeth (Destination) ecbrcwd428(3100NP3100NP00045875)From NU2 taxi rank, Motherwell turn into Ngonyama Rd, then into Maku Rd into Addo Rd into NU2, turn left to city off ramp M4 to Sidon Str into Darling Str into Govan Mbeki Ave, turn into Cawood Str, North End and return via the same route.
- 7.1.1.5. Njoli Square (Nelson Mandela Rural) (Origin), Johannesburg Other (Johannesburg South) (Destination) ecbrcwd444(3209UO12059J10045901)From Njoli taxi rank, Kwazakhele down Daku Rd then onto the M17 into Addo Rd
 onto the N2 Freeway, then onto the R67 via Whittlesea taxi rank (drop off & pick up) via Queenstown, turn onto the N6
 via Aliwal North, via Rouxville, via Smithfield, via Reddersburg, via Bloemfontein, via Kroonstad, via Ventersburg then
 proceed to the Park Station taxi rank, Johannesburg (drop off & pick up) and return via Colesburg, onto the N9, via

- Noupoort, via Middelburg, via Cradock then onto the N10 via Cookhouse, via Paterson, onto the N2, into Addo Rd, onto M17 then into Daku Rd to Njoli taxi rank, Kwazakhele, Port Elizabeth.
- 7.1.1.6. Njoli Square (Nelson Mandela Rural) (Origin), East London (Destination) ecbrcwd445(3209UO31004U10045902)From Njoli taxi rank, Kwazakhele down Daku Rd then onto the M17 into Addo Rd onto the N2 via Ncanaha onto the R72 via Alexandria taxi rank (drop off & pick up) via Kenton-on-sea taxi rank (drop off & pick up) via Port Alfred taxi rank (drop off & pick up) proceed to North Str taxi rank, East London (drop off & pick up) and return via the same route.
- 7.1.1.7. Port Elizabeth (Origin), Port Elizabeth (Destination) ecbrcwd435(3100NP3100NP00045884)From Ngonyama taxi rank, Motherwell into Ngonyama Rd into Maku Rd into Addo Rd onto the N2 turn left to Kempston Rd off ramp up CJ Langenhoven Rd turn left to Greenacres Shopping Complex taxi rank and return via the same Route
- 7.1.1.8. Njoli Square (Nelson Mandela Rural) (Origin), Khayelitsha (Khayelitsha) (Destination) ecbrcwd443(3209UO4200P910045899)From Njoli taxi rank, Kwazakhele alond Daku Rd, into Struandale Rd, into Ntshekisa Rd, into Uitenhage Rd onto the N2, via Humansdorp, via Plettenberg Bay, Skosana taxi rank, (drop off & pick up) via Knysna, Nelson Str taxi rank (drop off & pick up) via George, Cradock Str taxi rank (drop off & pick up) via Mosselbay, Bill Jeffrey Dr taxi rank (drop off & pick up) via Riversdale, via Riviersonderend, via Swellendam, via Caledon, via Grabouw via Somerset West proceed to the Khayelitsha taxi rank, Cape Town (drop off & pick up) and return via the
- 7.1.1.9. Njoli Square (Nelson Mandela Rural) (Origin), Umtata (Destination) ecbrcwd448(3209UO3100LI10045905)From Njoli taxi rank, Kwazakhele down Daku Rd then onto the M17 into Addo Rd onto the N2 via Grahamstown, Raglan Str taxi rank (drop off & pick up) via Peddie taxi rank (drop off & pick up) via King William's Town, Market Square taxi rank (drop off & pick up) via Komga via Butterworth, Grubb Str taxi rank (drop off & pick up) then via Idutywa to Eagle Str taxi rank, Umtata (drop off & pick up) and return via the same route.
- 1) AOECWDLB11142) Sipho Eric Magajana 7111255366088 3) 146 Indwe Street, NU 3 Motherwell, Port Elizabeth, 6211 PORT ELIZABETH UNCEDO SERVICE TAXI ASSOCIATION
- 4) not available New OL 5) 1 x 15 (Seating)
- 6) PORT ELIZABETH UNCEDO SERVICE TAXI ASSOCIATIONGazette Number: GGECWD237 (13 Nov 2015) P.O. Box 145, Main street, Port Elizabeth, 6001
- 7.1.) Proposed List of Routes
- 7.1.1.) Minibus taxi-type service
- 7.1.1.1. Njoli Square (Nelson Mandela Rural) (Origin), Khayelitsha (Khayelitsha) (Destination) ecbrcwd443(3209UO4200P910045899)From Njoli taxi rank, Kwazakhele alond Daku Rd, into Struandale Rd, into Ntshekisa Rd, into Uitenhage Rd onto the N2, via Humansdorp, via Plettenberg Bay, Skosana taxi rank, (drop off & pick up) via Knysna, Nelson Str taxi rank (drop off & pick up) via George, Cradock Str taxi rank (drop off & pick up) via Mosselbay, Bill Jeffrey Dr taxi rank (drop off & pick up) via Riversdale, via Riviersonderend, via Swellendam, via Caledon, via Grabouw via Somerset West proceed to the Khayelitsha taxi rank, Cape Town (drop off & pick up) and return via the same route.
- 7.1.1.2. Port Elizabeth (Origin), Port Elizabeth (Destination) ecbrcwd435(3100NP3100NP00045884)From Ngonyama taxi rank, Motherwell into Ngonyama Rd into Maku Rd into Addo Rd onto the N2 turn left to Kempston Rd off ramp up CJ Langenhoven Rd turn left to Greenacres Shopping Complex taxi rank and return via the same Route
- 7.1.1.3. Port Elizabeth (Origin), Port Elizabeth (Destination) ecbrcwd433(3100NP3100NP00045881)From Ngonyama taxi rank, Motherwell into Ngonyama Rd into Maku Rd into Addo Rd onto the N2 turn left to Kempston Rd off ramp up CJ Langenhoven Rd into Cape Rd into William Moffett Rd into Buffelsfontein Rd proceed till end of the Road at the Chinese Shop (Mount Pleasant) and return via the same route.
- 7.1.1.4. Njoli Square (Nelson Mandela Rural) (Origin), East London (Destination) ecbrcwd445(3209UO31004U10045902)From Njoli taxi rank, Kwazakhele down Daku Rd then onto the M17 into Addo Rd onto the N2 via Ncanaha onto the R72 via Alexandria taxi rank (drop off & pick up) via Kenton-on-sea taxi rank (drop off & pick up) via Port Alfred taxi rank (drop off & pick up) proceed to North Str taxi rank, East London (drop off & pick up) and return via the same route.
- 7.1.1.5. Njoli Square (Nelson Mandela Rural) (Origin), Johannesburg Other (Johannesburg South) (Destination) ecbrcwd444(3209UO12059J10045901)From Njoli taxi rank, Kwazakhele down Daku Rd then onto the M17 into Addo Rd onto the N2 Freeway, then onto the R67 via Whittlesea taxi rank (drop off & pick up) via Queenstown, turn onto the N6 via Aliwal North, via Rouxville, via Smithfield, via Reddersburg, via Bloemfontein, via Kroonstad, via Ventersburg then proceed to the Park Station taxi rank, Johannesburg (drop off & pick up) and return via Colesburg, onto the N9, via Noupoort, via Middelburg, via Cradock then onto the N10 via Cookhouse, via Paterson, onto the N2, into Addo Rd, onto M17 then into Daku Rd to Njoli taxi rank, Kwazakhele, Port Elizabeth.
- 7.1.1.6. Njoli Square (Nelson Mandela Rural) (Origin), Umtata (Destination) ecbrcwd448(3209UO3100Ll10045905)From Njoli taxi rank, Kwazakhele down Daku Rd then onto the M17 into Addo Rd onto the N2 via Grahamstown, Raglan Str taxi

- rank (drop off & pick up) via Peddie taxi rank (drop off & pick up) via King William's Town, Market Square taxi rank (drop off & pick up) via Komga via Butterworth, Grubb Str taxi rank (drop off & pick up) then via Idutywa to Eagle Str taxi rank, Umtata (drop off & pick up) and return via the same route.
- 7.1.1.7. Port Elizabeth (Origin), Port Elizabeth (Destination) ecbrcwd428(3100NP3100NP00045875)From NU2 taxi rank, Motherwell turn into Ngonyama Rd, then into Maku Rd into Addo Rd into NU2, turn left to city off ramp M4 to Sidon Str into Darling Str into Govan Mbeki Ave, turn into Cawood Str, North End and return via the same route.
- 7.1.1.8. Port Elizabeth (Origin), Uitenhage (Destination) ecbrcwd429(3100NP3100L900045876)From Njoli Square taxi rank, Kwazakhele up Daku Rd, into Struandale Rd into Spondo Str into Uitenhage Rd via Despatch then join Algoa Rd turn into Drostdy Str into Constitution Rd taxi rank, Uitenhage and return via Kwamagxaki Ralo Str then Koyana Str into Njoli Rd to Njoli Square taxi rank.
- 7.1.1.9. Port Elizabeth (Origin), Port Elizabeth (Destination) ecbrcwd434(3100NP3100NP00045883)From Ngonyama taxi rank, Motherwell into Ngonyama Rd into Maku Rd into Addo Rd onto the N2 turn left to city off ramp M4 turn left to Humewood then into University Rd proceed to UPE Entrance, Summerstrand (drop off only) and return via the same route.
- 1) AOECWDLB11142) MZIWOXOLO MAKAPELA 7907095545082
- 3) 29 MANASE STREET, ZWIDE, PORT ELIZABETH, 6001 NORWICH LONG DISTANCE TAXI ASSOCIATION

4) not available New OL

- 5) 1 x 21 (Seating)
- 6) NORWICH LONG DISTANCE TAXI ASSOCIATION PO BOX Gazette Number: GGECWD237 (13 Nov 2015) 22078, MAIN STREET, PORT ELIZABETH, 6001
- 7.1.) Proposed List of Routes
- 7.1.1.) Minibus taxi-type service
- 7.1.1.1. Norwich (Nelson Mandela Rural) (Origin), UPE (Urban) (Nelson Mandela Rural) (Destination) ecbrcwd192(3209UM3209UN00045579)From Norwich rank along Strand Str into Humewood Dr right on 2nd Avenue, into College Campus into 3rd Avenue, into Erasmus Dr into Admirelity Dr into University Dr turn into rank at UPE and return via the same route.
- 7.1.1.2. Norwich (Nelson Mandela Rural) (Origin), East London Taxi City Rank (Destination) ecbrcwd204(3209UM30013F10045595)From Norwich Taxi Rank into Strand Str into Victoria Quay into Manchester Str, into Govan Mbeki Ave, onto N2 north via Colchester, Grahamstown, Peddie, King William's Town to East London City Taxi Rank (drop off only) and return via the same route.
- 7.1.1.3. Norwich (Nelson Mandela Rural) (Origin), Cradock (Destination) ecbrcwd203(3209UM31003H10045594)From Norwich Taxi Rank into Strand Str into Victoria Quay into Manchester Str, into Govan Mbeki Ave onto N2 via Colchester, via Paterson rank (pick up & drop off), via Cookhouse Station (pick up & drop off) via Norwich Long Distance Taxi Rank, Francis Str, Somerset East (pick up & drop off) to Beeren Str taxi rank, Cradock (pick up & drop off) and return via the same route.
- 7.1.1.4. Norwich (Nelson Mandela Rural) (Origin), Aberdeen (Destination) ecbrcwd201(3209UM31000110045591)From Norwich Taxi Rank into Strand Str into Victoria Quay, into Manchester Str, into Govan Mbeki Aven into Commercial Rd into Uitenhage Rd via Constitution taxi rank, Uitenhage (pick up & drop off) via Glenconnor (R75) via Springbok Str, Jansenville (pick up & drop off) via taxi rank on corner of Narsing & Snowdrop Str, Graaff-Reinet (pick up & drop off) via the N9 to Jones Str, Aberdeen (pick up & drop off) and return via the same route.
- 7.1.1.5. Norwich (Nelson Mandela Rural) (Origin), Middelburg EC (Destination) ecbrcwd202(3209UM3100DM10045592)From Norwich Taxi Rank into Strand Str into Victoria Quay into Manchester Str, into Govan Mbeki Ave via Uitenhage Rd to Despatch, Constitution taxi rank, Uitenhage (pick up & drop off), Glenconnor (R75), via Springbok Str, Jansenville (pick up & drop off) via taxi rank on corner of Narsing & Snowdrop Str, Graaff-Reinet (pick up & drop off) onto N9 to Middelburg Station (pick up & drop off) and return via the same route.
- 7.1.1.6. Norwich (Nelson Mandela Rural) (Origin), Cape Town CBD (City of Cape Town) (Destination) ecbrcwd200(3209UM4209SS10045590)From Norwich taxi rank into Strand Str into Victoria Quay, into Manchester Str, into Govan Mbeki Ave into Mount Rd, onto the N2 via Kareedouw (pick up & drop off) via Canvada Str bus shelters, Joubertina (pick up & drop off) via Krakeel via Louterwater (pick up & drop off) via Misgund (pick up & drop off) via Haarlem (pick up & drop off) via Avontuur (pick up & drop off) via Uniondale (R62) (pick up & drop off) via De Rust (R339) (pick up & drop off) via Dysselsdorp (N12) via Springbok Avenue Circle, Oudtshoorn (pick up & drop off) via Calitzdorp (R62) via Ladismith via Barrydale via Montagu via Ashton (N15) via Robertson via Worcester (N1) via Paarl to Belhar taxi rank on the corner of Alabama & Hanover Str, Cape Town (pick up & drop off) and return via the same route.
- 7.1.1.7. Norwich (Nelson Mandela Rural) (Origin), Cape Town CBD (City of Cape Town) (Destination) ecbrcwd199(3209UM4209SS10045588)From Norwich Taxi Rank into Strand Str into Victoria Quay, into Manchester Str, into Govan Mbeki Ave into Mount Rd onto the N2, via Humansdorp Taxi Rank (drop off & pick up) via the New Horizons taxi rank, Plettenberg Bay (drop off & pick up) via Knysna Taxi Rank in Nelson Street (drop off & pick up) via Norwich

5) 1 x 13 (Seating)

Taxi Rank, St. Marks Square, George (pick up & drop off) via Mossel Bay Taxi rank in Bill Jeffrey Dr (pick up & drop off) to Belhar taxi rank on the corner of Alabama & Hanover Str, Cape Town (pick up & drop off) and return via the same route

- 7.1.1.8. Norwich (Nelson Mandela Rural) (Origin), Missionvale (Nelson Mandela Rural) (Destination) ecbrcwd196(3209UM32007W00045584)From Norwich rank along Strand Str into Russell Rd into Govan Mbeki Ave into Uitenhage Rd into Commercial Rd into Uitenhage Rd into Dyke Rd into Rottingdean Rd into St. Leonards Rd into Dyke Road into Old Bethelsdorp Rd into Old Uitenhage Rd (Missionvale) to bus shelters at Vista University and return via the same route.
- 1) AOECWDLB11142) Mhlekeni James Bathembu 11 5007255663080
- 3) 5137 BONGWENI STREET, CHRIS HANI LOCATION, SOMERSET EAST, 5850 PORT ELIZABETH UNCEDO SERVICE TAXI ASSOCIATION

- 4) not available New OL
- 6) PORT ELIZABETH UNCEDO SERVICE TAXI ASSOCIATIONGazette Number: GGECWD237 (13 Nov 2015) P.O. Box 145, Main street, Port Elizabeth, 6001
- 7.1.) Proposed List of Routes
- 7.1.1.) Minibus taxi-type service
- 7.1.1.1. Somerset East (Origin), Somerset East (Destination) ecbrcwd452(3100JI3100JI00045909)From Uncedo taxi rank, Glen Avon rd into Glen Avon rd into Francis str proceed to T-junction turn into Belgravia rd into Primrose str into Protea str and return via the same route.
- 7.1.1.2. Somerset East (Origin), Njoli Square (Nelson Mandela Rural) (Destination) ecbrcwd453(3100Jl3209UO10045910)From Uncedo taxi rank, Glen Avon rd into Glen Avon rd into Worchester str into Caries str onto R63 via Cookhouse taxi rank (pick up & drop off) onto N10 via Golden Valley bus shelters (pick up & drop off) via Middleton bus shelters (pick up & drop off) via Kommadagga bus shelters (pick up & drop off) via Paterson bus shelters (pick up & drop off) via Colchester bus shelters (pick up & drop off) onto N2 proceed to Uncedo taxi rank at Njoli Square, Port Elizabeth (pick up & drop off) and return via the same route.
- 7.1.1.3. Somerset East (Origin), Somerset East (Destination) ecbrcwd449(3100JI3100JI00045906)From Uncedo taxi rank, Glen Avon rd into Glen Avon rd into Nojoli str proceed until Suurberg rd. At Aeroville entrance turn into Coetzee dr, turn into 2nd rd into Perseverance way and into Grace Crescent into Hope str into Bird ave into Carnation str and return via the same route.
- 7.1.1.4. Somerset East (Origin), Somerset East (Destination) ecbrcwd450(3100JI3100JI00045907)From Uncedo taxi rank, Glen Avon rd into Glen Avon rd into Francis str into 8th ave and return via the same route.
- 7.1.1.5. Somerset East (Origin), Somerset East (Destination) ecbrcwd451(3100JI3100JI00045908)From Uncedo taxi rank, Glen Avon rd into Glen Avon rd into 1st ave, New Brighton into Mjadu str and return via the same route.
- 7.1.1.6. Njoli Square (Nelson Mandela Rural) (Origin), East London (Destination) ecbrcwd445(3209UO31004U10045902)From Njoli taxi rank, Kwazakhele down Daku Rd then onto the M17 into Addo Rd onto the N2 via Ncanaha onto the R72 via Alexandria taxi rank (drop off & pick up) via Kenton-on-sea taxi rank (drop off & pick up) via Port Alfred taxi rank (drop off & pick up) proceed to North Str taxi rank, East London (drop off & pick up) and return via the same route.

1) AOECWDLB11142) Martin Ralph Wilson 5904155057084 26

3) 4 BLUEBERRY STREET, EXT 31 BETHELSDORP, PORT ELIZABETH. 6059

4) not available New OL

5) 1 x 15 (Seating)

6) Gazette Number: GGECWD237 (13 Nov 2015)

- 7.1.) Proposed List of Routes
- 7.1.1.) Charter service
- 7.1.1.1. Nelson Mandela Metropolitan area (Origin), Nelson Mandela Metropolitan area (Destination) -ECBRCWDCHART001(3100P03100P000128167)FROM POINTS SITUATED WITHIN THE NELSON MANDELA METROPOLITAN AREA OF PORT ELIZABETH TO POINTS SITUATED WITHIN THE REPUBLIC OF SOUTH AFRICA AND RETURN.

1) AOECWDLB11142) MS Kota 6006066449084

3) 126 Kama Street, NU 2 Motherwell, Port Elizabeth, 6210 PORT ELIZABETH UNCEDO SERVICE TAXI ASSOCIATION

4) not available New OL

5) 1 x 15 (Seating)

52

- PORT ELIZABETH UNCEDO SERVICE TAXI ASSOCIATIONGazette Number: GGECWD237 (13 Nov 2015)
 P.O. Box 145, Main street, Port Elizabeth, 6001
- 7.1.) Proposed List of Routes
- 7.1.1.) Minibus taxi-type service
- 7.1.1.1. Njoli Square (Nelson Mandela Rural) (Origin), Johannesburg Other (Johannesburg South) (Destination) ecbrcwd444(3209UO12059J10045901)From Njoli taxi rank, Kwazakhele down Daku Rd then onto the M17 into Addo Rd onto the N2 Freeway, then onto the R67 via Whittlesea taxi rank (drop off & pick up) via Queenstown, turn onto the N6 via Aliwal North, via Rouxville, via Smithfield, via Reddersburg, via Bloemfontein, via Kroonstad, via Ventersburg then proceed to the Park Station taxi rank, Johannesburg (drop off & pick up) and return via Colesburg, onto the N9, via Noupoort, via Middelburg, via Cradock then onto the N10 via Cookhouse, via Paterson, onto the N2, into Addo Rd, onto M17 then into Daku Rd to Njoli taxi rank, Kwazakhele, Port Elizabeth.
- 7.1.1.2. Njoli Square (Nelson Mandela Rural) (Origin), East London (Destination) ecbrcwd445(3209UO31004U10045902)From Njoli taxi rank, Kwazakhele down Daku Rd then onto the M17 into Addo Rd onto the N2 via Ncanaha onto the R72 via Alexandria taxi rank (drop off & pick up) via Kenton-on-sea taxi rank (drop off & pick up) via Port Alfred taxi rank (drop off & pick up) proceed to North Str taxi rank, East London (drop off & pick up) and return via the same route.
- 7.1.1.3. Port Elizabeth (Origin), Port Elizabeth (Destination) ecbrcwd435(3100NP3100NP00045884)From Ngonyama taxi rank, Motherwell into Ngonyama Rd into Maku Rd into Addo Rd onto the N2 turn left to Kempston Rd off ramp up CJ Langenhoven Rd turn left to Greenacres Shopping Complex taxi rank and return via the same Route
- 7.1.1.4. Njoli Square (Nelson Mandela Rural) (Origin), Khayelitsha (Khayelitsha) (Destination) ecbrcwd443(3209UO4200P910045899)From Njoli taxi rank, Kwazakhele alond Daku Rd, into Struandale Rd, into Ntshekisa Rd, into Uitenhage Rd onto the N2, via Humansdorp, via Plettenberg Bay, Skosana taxi rank, (drop off & pick up) via Knysna, Nelson Str taxi rank (drop off & pick up) via George, Cradock Str taxi rank (drop off & pick up) via Mosselbay, Bill Jeffrey Dr taxi rank (drop off & pick up) via Riversdale, via Riviersonderend, via Swellendam, via Caledon, via Grabouw via Somerset West proceed to the Khayelitsha taxi rank, Cape Town (drop off & pick up) and return via the same route.
- 7.1.1.5. Port Elizabeth (Origin), Port Elizabeth (Destination) ecbrcwd434(3100NP3100NP00045883)From Ngonyama taxi rank, Motherwell into Ngonyama Rd into Maku Rd into Addo Rd onto the N2 turn left to city off ramp M4 turn left to Humewood then into University Rd proceed to UPE Entrance, Summerstrand (drop off only) and return via the same route.
- 7.1.1.6. Port Elizabeth (Origin), Port Elizabeth (Destination) ecbrcwd433(3100NP3100NP00045881)From Ngonyama taxi rank, Motherwell into Ngonyama Rd into Maku Rd into Addo Rd onto the N2 turn left to Kempston Rd off ramp up CJ Langenhoven Rd into Cape Rd into William Moffett Rd into Buffelsfontein Rd proceed till end of the Road at the Chinese Shop (Mount Pleasant) and return via the same route.
- 7.1.1.7. Port Elizabeth (Origin), Port Elizabeth (Destination) ecbrcwd428(3100NP3100NP00045875)From NU2 taxi rank, Motherwell turn into Ngonyama Rd, then into Maku Rd into Addo Rd into NU2, turn left to city off ramp M4 to Sidon Str into Darling Str into Govan Mbeki Ave, turn into Cawood Str, North End and return via the same route.
- 7.1.1.8. Port Elizabeth (Origin), Uitenhage (Destination) ecbrcwd429(3100NP3100L900045876)From Njoli Square taxi rank, Kwazakhele up Daku Rd, into Struandale Rd into Spondo Str into Uitenhage Rd via Despatch then join Algoa Rd turn into Drostdy Str into Constitution Rd taxi rank, Uitenhage and return via Kwamagxaki Ralo Str then Koyana Str into Njoli Rd to Njoli Square taxi rank.
- 7.1.1.9. Njoli Square (Nelson Mandela Rural) (Origin), Umtata (Destination) ecbrcwd448(3209UO3100LI10045905)From Njoli taxi rank, Kwazakhele down Daku Rd then onto the M17 into Addo Rd onto the N2 via Grahamstown, Raglan Str taxi rank (drop off & pick up) via Peddie taxi rank (drop off & pick up) via King William's Town, Market Square taxi rank (drop off & pick up) via Komga via Butterworth, Grubb Str taxi rank (drop off & pick up) then via Idutywa to Eagle Str taxi rank, Umtata (drop off & pick up) and return via the same route.
- 1) AOECWDLB11142) MICHEAL, RODRICK, GARFIELD 55 REDLINGHUIS 7805135118086
- 3) 1 BRASS STREET, BLOEMENDALE, PORT ELIZABETH, 6059 NORWICH LONG DISTANCE TAXI ASSOCIATION

- 4) not available New OL
- 6) NORWICH LONG DISTANCE TAXI ASSOCIATION PO BOX Gazette Number: GGECWD237 (13 Nov 2015) 22078, MAIN STREET, PORT ELIZABETH, 6001
- 7.1.) Proposed List of Routes
- 7.1.1.) Minibus taxi-type service
- 7.1.1.1. Norwich (Nelson Mandela Rural) (Origin), Forest Hill (Nelson Mandela Rural) (Destination) ecbrcwd193(3209UM3200CR00045580)From Norwich rank along Strand Street into Walmer Boulevard into Mitchell Str, along Forest Hill Drive until end at bus shelters and return via the same route.

5) 1 x 14 (Seating)

- 7.1.1.2. Norwich (Nelson Mandela Rural) (Origin), UPE (Urban) (Nelson Mandela Rural) (Destination) ecbrcwd192(3209UM3209UN00045579)From Norwich rank along Strand Str into Humewood Dr right on 2nd Avenue, into College Campus into 3rd Avenue, into Erasmus Dr into Admirelity Dr into University Dr turn into rank at UPE and return via the same route.
- 7.1.1.3. Norwich (Nelson Mandela Rural) (Origin), UPE (Urban) (Nelson Mandela Rural) (Destination) ecbrcwd191(3209UM3209UN00045578)From Norwich rank along Strand Str into Humewood Dr into Admirelity Dr into University dr and turn into rank at UPE and return via the same route.
- 7.1.1.4. Norwich (Nelson Mandela Rural) (Origin), Uitenhage (Destination) ecbrcwd194(3209UM3100L900045581)From Norwich rank along Strand Street into Russell Rd, into Govan Mbeki Ave, Along Commercial Rd, into Uitenhage Rd, into Dyke Rd, into Old Uitenhage Rd, into Constitution rank, Uitenhage and return via the same route.
- 7.1.1.5. Norwich (Nelson Mandela Rural) (Origin), Seaview (Seaview) (Destination) ecbrcwd195(3209UM32001J00045583)From Norwich rank along Strand Str into M9 into Walmer Boulevard into Fifth Ave, into Villiers Rd into Sixth Ave into Main Rd (Walmer) into 17th Ave into Harold Str (Charlo) into Walter Rd into Buffelsfontein Rd (Mount Pleasant) into Seaview Rd into Old Seaview Road Bus shelters and return via the same route.
- 7.1.1.6. Norwich (Nelson Mandela Rural) (Origin), Greenacres (Nelson Mandela Rural) (Destination) ecbrcwd197(3209UM3209PF00045585)From Norwich rank along Strand Str into Baakens str into Whites str into Rink str into Cape rd into Hospitaal str into Buckingham str into Mount rd into Cape rd into Greyville str into Rink str to Greenacres taxi rank and return via the same route.
- 7.1.1.7. Norwich (Nelson Mandela Rural) (Origin), Missionvale (Nelson Mandela Rural) (Destination) ecbrcwd196(3209UM32007W00045584)From Norwich rank along Strand Str into Russell Rd into Govan Mbeki Ave into Uitenhage Rd into Commercial Rd into Uitenhage Rd into Dyke Rd into Rottingdean Rd into St. Leonards Rd into Dyke Road into Old Bethelsdorp Rd into Old Uitenhage Rd (Missionvale) to bus shelters at Vista University and return via the same route.
- 7.1.1.8. Norwich (Nelson Mandela Rural) (Origin), Cape Town CBD (City of Cape Town) (Destination) ecbrcwd200(3209UM4209SS10045590)From Norwich taxi rank into Strand Str into Victoria Quay, into Manchester Str, into Govan Mbeki Ave into Mount Rd, onto the N2 via Kareedouw (pick up & drop off) via Canvada Str bus shelters, Joubertina (pick up & drop off) via Krakeel via Louterwater (pick up & drop off) via Misgund (pick up & drop off) via Haarlem (pick up & drop off) via Avontuur (pick up & drop off) via Uniondale (R62) (pick up & drop off) via De Rust (R339) (pick up & drop off) via Dysselsdorp (N12) via Springbok Avenue Circle, Oudtshoorn (pick up & drop off) via Calitzdorp (R62) via Ladismith via Barrydale via Montagu via Ashton (N15) via Robertson via Worcester (N1) via Paarl to Belhar taxi rank on the corner of Alabama & Hanover Str, Cape Town (pick up & drop off) and return via the same route.
- 7.1.1.9. Norwich (Nelson Mandela Rural) (Origin), Aberdeen (Destination) ecbrcwd201(3209UM31000110045591)From Norwich Taxi Rank into Strand Str into Victoria Quay, into Manchester Str, into Govan Mbeki Aven into Commercial Rd into Uitenhage Rd via Constitution taxi rank, Uitenhage (pick up & drop off) via Glenconnor (R75) via Springbok Str, Jansenville (pick up & drop off) via taxi rank on corner of Narsing & Snowdrop Str, Graaff-Reinet (pick up & drop off) via the N9 to Jones Str, Aberdeen (pick up & drop off) and return via the same route.
- 7.1.1.1 Norwich (Nelson Mandela Rural) (Origin), Cape Town CBD (City of Cape Town) (Destination) ecbrcwd199(3209UM4209SS10045588)From Norwich Taxi Rank into Strand Str into Victoria Quay, into Manchester Str,
 into Govan Mbeki Ave into Mount Rd onto the N2, via Humansdorp Taxi Rank (drop off & pick up) via the New Horizons
 taxi rank, Plettenberg Bay (drop off & pick up) via Knysna Taxi Rank in Nelson Street (drop off & pick up) via Norwich
 Taxi Rank, St. Marks Square, George (pick up & drop off) via Mossel Bay Taxi rank in Bill Jeffrey Dr (pick up & drop off)
 to Belhar taxi rank on the corner of Alabama & Hanover Str, Cape Town (pick up & drop off) and return via the same
 route.
- 7.1.1.1 Norwich (Nelson Mandela Rural) (Origin), Walmer (Nelson Mandela Rural) (Destination) ecbrcwd198(3209UM3200CH00045586)From Norwich rank along Strand Str into Baakens str into Whites str into Rink str into Cape rd into William Moffet rd into Walmer main rd into 6th ave into De Villiers str into 5th ave into Hugh rd into Walmer rd onto M9 into Strand str to Norwich taxi rank.
- 7.1.1.1 Norwich (Nelson Mandela Rural) (Origin), Middelburg EC (Destination) ecbrcwd202(3209UM3100DM10045592)From Norwich Taxi Rank into Strand Str into Victoria Quay into Manchester Str, into Govan Mbeki Ave via Uitenhage Rd to Despatch, Constitution taxi rank, Uitenhage (pick up & drop off), Glenconnor (R75), via Springbok Str, Jansenville (pick up & drop off) via taxi rank on corner of Narsing & Snowdrop Str, Graaff-Reinet (pick up & drop off) onto N9 to Middelburg Station (pick up & drop off) and return via the same route.
- 7.1.1.1 Norwich (Nelson Mandela Rural) (Origin), Cradock (Destination) ecbrcwd203(3209UM31003H10045594)From Norwich Taxi Rank into Strand Str into Victoria Quay into Manchester Str, into Govan Mbeki Ave onto N2 via Colchester, via Paterson rank (pick up & drop off), via Cookhouse Station (pick up & drop off) via Norwich Long Distance Taxi Rank, Francis Str, Somerset East (pick up & drop off) to Beeren Str taxi rank, Cradock (pick up & drop off) and return via the same route.

5) 1 x 21 (Seating)

- 7.1.1.1 Norwich (Nelson Mandela Rural) (Origin), East London Taxi City Rank (Destination) ecbrcwd204(3209UM30013F10045595)From Norwich Taxi Rank into Strand Str into Victoria Quay into Manchester Str, into Govan Mbeki Ave, onto N2 north via Colchester, Grahamstown, Peddie, King William's Town to East London City Taxi Rank (drop off only) and return via the same route.
- 7.1.1.1 Norwich (Nelson Mandela Rural) (Origin), East London Taxi City Rank (Destination) ecbrcwd205(3209UM30013F10045596)From Norwich Taxi Rank into Strand Str into Victoria Quay into Manchester Str, into Govan Mbeki Ave, onto N2 north via Colchester, Alexandria, Port Alfred to East London City Taxi Rank (drop off only) and return via the same route.
- 7.1.1.1 Norwich (Nelson Mandela Rural) (Origin), Graaff-Reinet (Destination) ecbrcwd208(3209UM31006B10045606)From Norwich Taxi Rank into Strand Str into Victoria Quay into Manchester Str, Into Govan Mbeki Ave onto N2 North via Colchester via Paterson rank (pick up & drop off)(N10) via Cookhouse station (pick up & drop off) via Francis Str taxi rank, Somerset East (pick up & drop off) via Pearston (pick up & drop off) to taxi rank on corner of Narsing & Snowdrop Str, Graaff-Reinet (pick up & drop off) and return via Jansenville, Glenconnor, Uitenhage to Strand Str, Port Elizabeth.
- 1) AOECWDLB11142) GERALD RALPH PRINSLOO 57 5512295132087
- 3) FLAT 22 CALEDON COURT, CALEDON STREET, GRAAFF REINET, 6280 NORWICH LONG DISTANCE TAXI ASSOCIATION

- 4) not available New OL
- 6) NORWICH LONG DISTANCE TAXI ASSOCIATION PO BOX Gazette Number: GGECWD237 (13 Nov 2015) 22078, MAIN STREET, PORT ELIZABETH, 6001
- 7.1.) Proposed List of Routes
- 7.1.1.) Minibus taxi-type service
- 7.1.1.1. Graaff-Reinet (Origin), Graaff-Reinet (Destination) ecbrcwd249(31006B31006B00045653)From Markplein taxi rank, Murrays Str into Fabriek Oval Dr into Springbok Str, in Republic Str, in Du Plessis Str, into Mimosa Str into East Str, into Vink Str into Protea Str, into Bree Str, into Asher Str, into Narsing Str, into Vygies Str, into Willie Deysel Str, into Arm Str, into Cockscomb Str into Gouwsblom Str to Geluksdal Taxi Rank and return via the same route.
- 7.1.1.2. Graaff-Reinet (Origin), Graaff-Reinet (Destination) ecbrcwd248(31006B31006B00045652)From Geluksdal taxi rank in Gousblom str, into Cockscomb Str, into Arm str into Willie Deysel Str into Vygie Str into Narsing str into Asher str into Breë Str into Protea str into Vink Str into Springbok Str into Fabriek Oval Dr into Kerk Str into Somerset Str into Markplein Str taxi rank and return via the same route.
- 7.1.1.3. Graaff-Reinet (Origin), Bloemfontein (Destination) ecbrcwd256(31006B71001G10045660)From taxi rank on the corner of Narsing & Snowdrop Str, Graaff-Reinet onto N9 via Bethesda (pick up & drop off) via Middelburg (pick up & drop off) via Rosmead (pick up & drop off) via Noupoort (pick up & drop off) onto N1 via Colesberg via Springfontein via Trompsburg via Edenburg to Mangaung taxi rank, Peet Str, Bloemfontein (pick up & drop off) and return via the same route.
- 7.1.1.4. Graaff-Reinet (Origin), Cape Town CBD (City of Cape Town) (Destination) ecbrcwd251(31006B4209SS10045655)From taxi rank on the corner of Narsing & Snowdrop Str, Graaff-Reinet onto N9 via Jones str, Aberdeen (pick up & drop off) onto R61 via Beaufort West onto N1 via Leeugamka via Prins Albert via Lainsburg via Touwsriver via De Doorns via Worcester
 - Station via Paarl to Belhar taxi rank on the corner of Alabama & Hanover Str, Cape Town (pick up & drop off) and return via the same route.
- 7.1.1.5. Graaff-Reinet (Origin), Norwich (Nelson Mandela Rural) (Destination) ecbrcwd250(31006B3209UM10045654)From taxi rank on the corner of Narsing & Snowdrop Str, Graaff-Reinet via R75 to Springbok str, Jansenville (pick up & drop off) proceed via Wolwefontein (pick up & Drop off) via Kleinpoort (pick up & drop off) via Glenconner (pick up & drop off) proceed via Constitution taxi rank, in Durban str, Uitenhage (pick up & drop off) via old Uitenhage Rd via Kleinskool via Missionvale, via Uitenhage rd via Commercial rd into Govan Mbeki Ave proceed to Norwich taxi rank, Strand str, Port Elizabeth (pick up & drop off) and return via the same route.
- 7.1.1.6. Graaff-Reinet (Origin), King Williams Town (Destination) ecbrcwd254(31006B31009P10045658)From taxi rank on the corner of Narsing & Snowdrop Str, Graaff-Reinet onto R75 Proceed via Adendorp onto R63 via Pearston (pick up & drop off) via Norwich taxi rank, Francis str, Somerset East (pick up & drop off) via Cookhouse (pick up & drop off) onto R32 via Bedford (pick up & drop off) via Adelaide (pick up & drop off) via Fort Beaufort (pick up & drop off) via Alice (pick up & drop off) proceed to Forum taxi rank in Lookey Str, King William's Town (pick up & drop off) and return via the same route.
- 7.1.1.7. Graaff-Reinet (Origin), Calvinia (Destination) ecbrcwd255(31006B91002J10045659)From taxi rank on the corner of Narsing & Snowdrop Str, Graaff-Reinet onto R63 via Murraysburg, via Victoria West to Calvinia (drop off only) and return via the same route.
- $7.1.1.8. \quad Graaff-Reinet \ (Origin), \ George \ (Destination) ecbrcwd 252 (31006B41006410045656) From \ taxir \ rank \ on \ the \ corner \ of \ rank \ on \ the \ corner \ of \ rank \ on \ the \ corner \ of \ rank \ rank \ on \ the \ corner \ of \ rank \ on \ the \ corner \ of \ rank \ on \ the \ corner \ of \ rank \ on \ the \ corner \ of \ rank \ on \ the \ corner \ of \ rank \ on \ the \ corner \ of \ rank \ on \ the \ corner \ of \ rank \ on \ the \ corner \ of \ rank \ on \ the \ corner \ of \ rank \ on \ the \ corner \ of \ rank \ on \ the \ corner \ of \ rank \ on \ the \ corner \ of \ rank \ on \ the \ corner \ of \ rank \ on \ the \ rank \$

- Narsing & Snowdrop Str, Graaff-Reinet via R75 and Then onto N9 via Jones Str, Aberdeen (pick up & drop off), via Dam Str, Willowmore (pick up & drop off) via Uniondale (pick up & drop off) to St. Marks Square, George (pick up & drop off) and return via the same route
- 7.1.1.9. Graaff-Reinet (Origin), Queenstown (Destination) ecbrcwd253(31006B3100HT10045657)From taxi rank on the corner of Narsing & Snowdrop Str, Graaff-Reinet onto N9 onto R61 via Beeren Str taxi rank, Cradock(pick up & drop off), via Tarkastad (pick up & Drop off) to Queenstown taxi rank (drop off only) and return via the same route.
- 1) AOECWDLB11142) R.P. BEUKES 6206045209084 58
- 3) 33 STIRLING ROAD, ROWALLAN PARK, PORT ELIZABETH, 6025 NORWICH LONG DISTANCE TAXI **ASSOCIATION**

- 4) not available New OL
- 5) 1 x 15 (Seating) 6) NORWICH LONG DISTANCE TAXI ASSOCIATION PO BOX Gazette Number: GGECWD237 (13 Nov 2015) 22078, MAIN STREET, PORT ELIZABETH, 6001
- 7.1.) Proposed List of Routes
- 7.1.1.) Minibus taxi-type service
- 7.1.1.1. Norwich (Nelson Mandela Rural) (Origin), UPE (Urban) (Nelson Mandela Rural) (Destination) ecbrcwd191(3209UM3209UN00045578)From Norwich rank along Strand Str into Humewood Dr into Admirelity Dr into University dr and turn into rank at UPE and return via the same route.
- 7.1.1.2. Norwich (Nelson Mandela Rural) (Origin), Uitenhage (Destination) ecbrcwd194(3209UM3100L900045581)From Norwich rank along Strand Street into Russell Rd, into Govan Mbeki Ave, Along Commercial Rd, into Uitenhage Rd, into Dyke Rd, into Old Uitenhage Rd, into Constitution rank, Uitenhage and return via the same route.
- 7.1.1.3. Norwich (Nelson Mandela Rural) (Origin), Forest Hill (Nelson Mandela Rural) (Destination) ecbrcwd193(3209UM3200CR00045580)From Norwich rank along Strand Street into Walmer Boulevard into Mitchell Str, along Forest Hill Drive until end at bus shelters and return via the same route.
- 7.1.1.4. Norwich (Nelson Mandela Rural) (Origin), UPE (Urban) (Nelson Mandela Rural) (Destination) ecbrcwd192(3209UM3209UN00045579)From Norwich rank along Strand Str into Humewood Dr right on 2nd Avenue. into College Campus into 3rd Avenue, into Erasmus Dr into Admirelity Dr into University Dr turn into rank at UPE and return via the same route.
- 7.1.1.5. Norwich (Nelson Mandela Rural) (Origin), Alicedale (Destination) ecbrcwd209(3209UM31000C10045608)From Norwich Taxi Rank into Strand Str into Victoria Quay into Manchester Str, Into Govan Mbeki Ave onto N2 via Colchester (drop off & pick up) onto N10 via Paterson rank (pick up & drop off) proceed to Alicedale taxi rank (drop off & pick up) and return via the same route
- 7.1.1.6. Norwich (Nelson Mandela Rural) (Origin), Graaff-Reinet (Destination) ecbrcwd208(3209UM31006B10045606)From Norwich Taxi Rank into Strand Str into Victoria Quay into Manchester Str, Into Govan Mbeki Ave onto N2 North via Colchester via Paterson rank (pick up & drop off)(N10) via Cookhouse station (pick up & drop off) via Francis Str taxi rank, Somerset East (pick up & drop off) via Pearston (pick up & drop off) to taxi rank on corner of Narsing & Snowdrop Str, Graaff-Reinet (pick up & drop off) and return via Jansenville, Glenconnor, Uitenhage to Strand Str, Port Elizabeth.
- 7.1.1.7. Norwich (Nelson Mandela Rural) (Origin), East London Taxi City Rank (Destination) ecbrcwd205(3209UM30013F10045596)From Norwich Taxi Rank into Strand Str into Victoria Quay into Manchester Str, into Govan Mbeki Ave, onto N2 north via Colchester, Alexandria, Port Alfred to East London City Taxi Rank (drop off only) and return via the same route.
- 7.1.1.8. Norwich (Nelson Mandela Rural) (Origin), Upington (Destination) ecbrcwd206(3209UM9100LS10045598)From Norwich Taxi Rank into Strand Str into Victoria Quay into Manchester Str. into Govan Mbeki Ave, to Uitenhage Rd into Despatch then via Constitution taxi rank, Uitenhage, via Springbok str, Jansenville (R75)(pick up & drop off), via taxi rank on corner of Narsing & Snowdrop Str, Graaff-Reinet (R63), via Middelburg station(N9) via De Aar station (N10), via Britstown (N10), via Prieska (N10), to Good Hope taxi rank, Upington (pick up & drop off) and return via the same route.
- 7.1.1.9. Norwich (Nelson Mandela Rural) (Origin), Willowmore (Destination) ecbrcwd207(3209UM3100MR10045604)From Norwich Taxi Rank into Strand Str into Victoria Quay into Manchester Str, into Govan Mbeki Ave to Uitenhage Rd via Constitution taxi rank, Uitenhage (pick up & drop off) via Glenconnor via Kleinpoort (R329) via Steytlerville (pick up & drop off) to Dam Str taxi rank, Willowmore (pick up & drop off) and return via the same route.
- 7.1.1.1 Norwich (Nelson Mandela Rural) (Origin), East London Taxi City Rank (Destination) ecbrcwd204(3209UM30013F10045595)From Norwich Taxi Rank into Strand Str into Victoria Quay into Manchester Str, into Govan Mbeki Ave, onto N2 north via Colchester, Grahamstown, Peddie, King William's Town to East London City Taxi Rank (drop off only) and return via the same route.
- 7.1.1.1 Norwich (Nelson Mandela Rural) (Origin), Cradock (Destination) ecbrcwd203(3209UM31003H10045594)From Norwich

Taxi Rank into Strand Str into Victoria Quay into Manchester Str, into Govan Mbeki Ave onto N2 via Colchester, via Paterson rank (pick up & drop off), via Cookhouse Station (pick up & drop off) via Norwich Long Distance Taxi Rank, Francis Str, Somerset East (pick up & drop off) to Beeren Str taxi rank, Cradock (pick up & drop off) and return via the same route.

- 7.1.1.1 Norwich (Nelson Mandela Rural) (Origin), Middelburg EC (Destination) ecbrcwd202(3209UM3100DM10045592)From Norwich Taxi Rank into Strand Str into Victoria Quay into Manchester Str, into Govan Mbeki Ave via Uitenhage Rd to Despatch, Constitution taxi rank, Uitenhage (pick up & drop off), Glenconnor (R75), via Springbok Str, Jansenville (pick up & drop off) via taxi rank on corner of Narsing & Snowdrop Str, Graaff-Reinet (pick up & drop off) onto N9 to Middelburg Station (pick up & drop off) and return via the same route.
- 7.1.1.1 Norwich (Nelson Mandela Rural) (Origin), Cape Town CBD (City of Cape Town) (Destination) ecbrcwd199(3209UM4209SS10045588)From Norwich Taxi Rank into Strand Str into Victoria Quay, into Manchester Str, into Govan Mbeki Ave into Mount Rd onto the N2, via Humansdorp Taxi Rank (drop off & pick up) via the New Horizons taxi rank, Plettenberg Bay (drop off & pick up) via Knysna Taxi Rank in Nelson Street (drop off & pick up) via Norwich Taxi Rank, St. Marks Square, George (pick up & drop off) via Mossel Bay Taxi rank in Bill Jeffrey Dr (pick up & drop off) to Belhar taxi rank on the corner of Alabama & Hanover Str, Cape Town (pick up & drop off) and return via the same route.
- 7.1.1.1 Norwich (Nelson Mandela Rural) (Origin), Aberdeen (Destination) ecbrcwd201(3209UM31000110045591)From Norwich Taxi Rank into Strand Str into Victoria Quay, into Manchester Str, into Govan Mbeki Aven into Commercial Rd into Uitenhage Rd via Constitution taxi rank, Uitenhage (pick up & drop off) via Glenconnor (R75) via Springbok Str, Jansenville (pick up & drop off) via taxi rank on corner of Narsing & Snowdrop Str, Graaff-Reinet (pick up & drop off) via the N9 to Jones Str, Aberdeen (pick up & drop off) and return via the same route.
- 7.1.1.1 Norwich (Nelson Mandela Rural) (Origin), Cape Town CBD (City of Cape Town) (Destination) ecbrcwd200(3209UM4209SS10045590)From Norwich taxi rank into Strand Str into Victoria Quay, into Manchester Str, into Govan Mbeki Ave into Mount Rd, onto the N2 via Kareedouw (pick up & drop off) via Canvada Str bus shelters, Joubertina (pick up & drop off) via Krakeel via Louterwater (pick up & drop off) via Misgund (pick up & drop off) via Haarlem (pick up & drop off) via Avontuur (pick up & drop off) via Uniondale (R62) (pick up & drop off) via De Rust (R339) (pick up & drop off) via Dysselsdorp (N12) via Springbok Avenue Circle, Oudtshoorn (pick up & drop off) via Calitzdorp (R62) via Ladismith via Barrydale via Montagu via Ashton (N15) via Robertson via Worcester (N1) via Paarl to Belhar taxi rank on the corner of Alabama & Hanover Str, Cape Town (pick up & drop off) and return via the same route.
- 7.1.1.1 Norwich (Nelson Mandela Rural) (Origin), Walmer (Nelson Mandela Rural) (Destination) ecbrcwd198(3209UM3200CH00045586)From Norwich rank along Strand Str into Baakens str into Whites str into Rink str into Cape rd into William Moffet rd into Walmer main rd into 6th ave into De Villiers str into 5th ave into Hugh rd into Walmer rd onto M9 into Strand str to Norwich taxi rank.
- 7.1.1.1 Norwich (Nelson Mandela Rural) (Origin), Greenacres (Nelson Mandela Rural) (Destination) ecbrcwd197(3209UM3209PF00045585)From Norwich rank along Strand Str into Baakens str into Whites str into Rink str
 into Cape rd into Hospitaal str into Buckingham str into Mount rd into Cape rd into Greyville str into Rink str to Greenacres
 taxi rank and return via the same route.
- 7.1.1.1 Norwich (Nelson Mandela Rural) (Origin), Seaview (Seaview) (Destination) ecbrcwd195(3209UM32001J00045583)From Norwich rank along Strand Str into M9 into Walmer Boulevard into Fifth Ave, into Villiers Rd into Sixth Ave into Main Rd (Walmer) into 17th Ave into Harold Str (Charlo) into Walter Rd into Buffelsfontein Rd (Mount Pleasant) into Seaview Rd into Old Seaview Road Bus shelters and return via the same route.
- 7.1.1.1 Norwich (Nelson Mandela Rural) (Origin), Missionvale (Nelson Mandela Rural) (Destination) ecbrcwd196(3209UM32007W00045584)From Norwich rank along Strand Str into Russell Rd into Govan Mbeki Ave into
 Uitenhage Rd into Commercial Rd into Uitenhage Rd into Dyke Rd into Rottingdean Rd into St. Leonards Rd into Dyke
 Road into Old Bethelsdorp Rd into Old Uitenhage Rd (Missionvale) to bus shelters at Vista University and return via the
 same route.
- 1) AOECWDLB11142) MUNEEB TIFLOEN 7709135211083 59
- 3) 1i BEETHOVEN AVEN, WALMER HEIGHTS, PORT ELIZABETH, 6070 NORWICH LONG DISTANCE TAXI ASSOCIATION

4) not available New OL

- 5) 1 x 15 (Seating)
- 6) NORWICH LONG DISTANCE TAXI ASSOCIATION PO BOX Gazette Number: GGECWD237 (13 Nov 2015) 22078, MAIN STREET, PORT ELIZABETH, 6001
- 7.1.) Proposed List of Routes
- 7.1.1.) Minibus taxi-type service
- 7.1.1.1. Norwich (Nelson Mandela Rural) (Origin), Missionvale (Nelson Mandela Rural) (Destination) ecbrcwd196(3209UM32007W00045584)From Norwich rank along Strand Str into Russell Rd into Govan Mbeki Ave into Uitenhage Rd into Commercial Rd into Uitenhage Rd into Dyke Rd into Rottingdean Rd into St. Leonards Rd into Dyke

- Road into Old Bethelsdorp Rd into Old Uitenhage Rd (Missionvale) to bus shelters at Vista University and return via the same route.
- 7.1.1.2. Norwich (Nelson Mandela Rural) (Origin), Greenacres (Nelson Mandela Rural) (Destination) ecbrcwd197(3209UM3209PF00045585)From Norwich rank along Strand Str into Baakens str into Whites str into Rink str
 into Cape rd into Hospitaal str into Buckingham str into Mount rd into Cape rd into Greyville str into Rink str to Greenacres
 taxi rank and return via the same route.
- 7.1.1.3. Norwich (Nelson Mandela Rural) (Origin), Cape Town CBD (City of Cape Town) (Destination) ecbrcwd200(3209UM4209SS10045590)From Norwich taxi rank into Strand Str into Victoria Quay, into Manchester Str, into Govan Mbeki Ave into Mount Rd, onto the N2 via Kareedouw (pick up & drop off) via Canvada Str bus shelters, Joubertina (pick up & drop off) via Krakeel via Louterwater (pick up & drop off) via Misgund (pick up & drop off) via Haarlem (pick up & drop off) via Avontuur (pick up & drop off) via Uniondale (R62) (pick up & drop off) via De Rust (R339) (pick up & drop off) via Dysselsdorp (N12) via Springbok Avenue Circle, Oudtshoorn (pick up & drop off) via Calitzdorp (R62) via Ladismith via Barrydale via Montagu via Ashton (N15) via Robertson via Worcester (N1) via Paarl to Belhar taxi rank on the corner of Alabama & Hanover Str, Cape Town (pick up & drop off) and return via the same route.
- 7.1.1.4. Norwich (Nelson Mandela Rural) (Origin), Walmer (Nelson Mandela Rural) (Destination) ecbrcwd198(3209UM3200CH00045586)From Norwich rank along Strand Str into Baakens str into Whites str into Rink str into Cape rd into William Moffet rd into Walmer main rd into 6th ave into De Villiers str into 5th ave into Hugh rd into Walmer rd onto M9 into Strand str to Norwich taxi rank.
- 7.1.1.5. Norwich (Nelson Mandela Rural) (Origin), Cape Town CBD (City of Cape Town) (Destination) ecbrcwd199(3209UM4209SS10045588)From Norwich Taxi Rank into Strand Str into Victoria Quay, into Manchester Str, into Govan Mbeki Ave into Mount Rd onto the N2, via Humansdorp Taxi Rank (drop off & pick up) via the New Horizons taxi rank, Plettenberg Bay (drop off & pick up) via Knysna Taxi Rank in Nelson Street (drop off & pick up) via Norwich Taxi Rank, St. Marks Square, George (pick up & drop off) via Mossel Bay Taxi rank in Bill Jeffrey Dr (pick up & drop off) to Belhar taxi rank on the corner of Alabama & Hanover Str, Cape Town (pick up & drop off) and return via the same route.
- 7.1.1.6. Norwich (Nelson Mandela Rural) (Origin), Middelburg EC (Destination) ecbrcwd202(3209UM3100DM10045592)From Norwich Taxi Rank into Strand Str into Victoria Quay into Manchester Str, into Govan Mbeki Ave via Uitenhage Rd to Despatch, Constitution taxi rank, Uitenhage (pick up & drop off), Glenconnor (R75), via Springbok Str, Jansenville (pick up & drop off) via taxi rank on corner of Narsing & Snowdrop Str, Graaff-Reinet (pick up & drop off) onto N9 to Middelburg Station (pick up & drop off) and return via the same route.
- 7.1.1.7. Norwich (Nelson Mandela Rural) (Origin), Aberdeen (Destination) ecbrcwd201(3209UM31000110045591)From Norwich Taxi Rank into Strand Str into Victoria Quay, into Manchester Str, into Govan Mbeki Aven into Commercial Rd into Uitenhage Rd via Constitution taxi rank, Uitenhage (pick up & drop off) via Glenconnor (R75) via Springbok Str, Jansenville (pick up & drop off) via taxi rank on corner of Narsing & Snowdrop Str, Graaff-Reinet (pick up & drop off) via the N9 to Jones Str, Aberdeen (pick up & drop off) and return via the same route.
- 7.1.1.8. Norwich (Nelson Mandela Rural) (Origin), Cradock (Destination) ecbrcwd203(3209UM31003H10045594)From Norwich Taxi Rank into Strand Str into Victoria Quay into Manchester Str, into Govan Mbeki Ave onto N2 via Colchester, via Paterson rank (pick up & drop off), via Cookhouse Station (pick up & drop off) via Norwich Long Distance Taxi Rank, Francis Str, Somerset East (pick up & drop off) to Beeren Str taxi rank, Cradock (pick up & drop off) and return via the same route.
- 7.1.1.9. Norwich (Nelson Mandela Rural) (Origin), East London Taxi City Rank (Destination) ecbrcwd204(3209UM30013F10045595)From Norwich Taxi Rank into Strand Str into Victoria Quay into Manchester Str, into Govan Mbeki Ave, onto N2 north via Colchester, Grahamstown, Peddie, King William's Town to East London City Taxi Rank (drop off only) and return via the same route.
- 7.1.1.1 Norwich (Nelson Mandela Rural) (Origin), Graaff-Reinet (Destination) ecbrcwd208(3209UM31006B10045606)From Norwich Taxi Rank into Strand Str into Victoria Quay into Manchester Str, Into Govan Mbeki Ave onto N2 North via Colchester via Paterson rank (pick up & drop off)(N10) via Cookhouse station (pick up & drop off) via Francis Str taxi rank, Somerset East (pick up & drop off) via Pearston (pick up & drop off) to taxi rank on corner of Narsing & Snowdrop Str, Graaff-Reinet (pick up & drop off) and return via Jansenville, Glenconnor, Uitenhage to Strand Str, Port Elizabeth.
- 7.1.1.1 Norwich (Nelson Mandela Rural) (Origin), East London Taxi City Rank (Destination) ecbrcwd205(3209UM30013F10045596)From Norwich Taxi Rank into Strand Str into Victoria Quay into Manchester Str, into Govan Mbeki Ave, onto N2 north via Colchester, Alexandria, Port Alfred to East London City Taxi Rank (drop off only) and return via the same route.
- 7.1.1.1 Norwich (Nelson Mandela Rural) (Origin), UPE (Urban) (Nelson Mandela Rural) (Destination) ecbrcwd192(3209UM3209UN00045579)From Norwich rank along Strand Str into Humewood Dr right on 2nd Avenue, into College Campus into 3rd Avenue, into Erasmus Dr into Admirelity Dr into University Dr turn into rank at UPE and return via the same route.

- 7.1.1.1 Norwich (Nelson Mandela Rural) (Origin), Forest Hill (Nelson Mandela Rural) (Destination) ecbrcwd193(3209UM3200CR00045580)From Norwich rank along Strand Street into Walmer Boulevard into Mitchell Str, along Forest Hill Drive until end at bus shelters and return via the same route.
- 7.1.1.1 Norwich (Nelson Mandela Rural) (Origin), Uitenhage (Destination) ecbrcwd194(3209UM3100L900045581)From Norwich rank along Strand Street into Russell Rd, into Govan Mbeki Ave, Along Commercial Rd, into Uitenhage Rd, into Dyke Rd, into Old Uitenhage Rd, into Constitution rank, Uitenhage and return via the same route.
- 7.1.1.1 Norwich (Nelson Mandela Rural) (Origin), Seaview (Seaview) (Destination) ecbrcwd195(3209UM32001J00045583)From Norwich rank along Strand Str into M9 into Walmer Boulevard into Fifth Ave, into Villiers Rd into Sixth Ave into Main Rd (Walmer) into 17th Ave into Harold Str (Charlo) into Walter Rd into Buffelsfontein Rd (Mount Pleasant) into Seaview Rd into Old Seaview Road Bus shelters and return via the same route.
- 7.1.1.1 Norwich (Nelson Mandela Rural) (Origin), UPE (Urban) (Nelson Mandela Rural) (Destination) ecbrcwd191(3209UM3209UN00045578)From Norwich rank along Strand Str into Humewood Dr into Admirelity Dr into University dr and turn into rank at UPE and return via the same route.
- 1) AOECWDLB11142) MUNEEB TIFLOEN 7709135211083 63
- 3) 1i BEETHOVEN AVEN, WALMER HEIGHTS, PORT ELIZABETH, 6070 NORWICH LONG DISTANCE TAXI **ASSOCIATION**

- 4) not available New OI
- 5) 1 x 15 (Seating) 6) NORWICH LONG DISTANCE TAXI ASSOCIATION PO BOX Gazette Number: GGECWD237 (13 Nov 2015) 22078, MAIN STREET, PORT ELIZABETH, 6001
- 7.1.) Proposed List of Routes
- 7.1.1.) Minibus taxi-type service
- 7.1.1.1. Norwich (Nelson Mandela Rural) (Origin), UPE (Urban) (Nelson Mandela Rural) (Destination) ecbrcwd191(3209UM3209UN00045578)From Norwich rank along Strand Str into Humewood Dr into Admirelity Dr into University dr and turn into rank at UPE and return via the same route.
- 7.1.1.2. Norwich (Nelson Mandela Rural) (Origin), Seaview (Seaview) (Destination) ecbrcwd195(3209UM32001J00045583)From Norwich rank along Strand Str into M9 into Walmer Boulevard into Fifth Ave, into Villiers Rd into Sixth Ave into Main Rd (Walmer) into 17th Ave into Harold Str (Charlo) into Walter Rd into Buffelsfontein Rd (Mount Pleasant) into Seaview Rd into Old Seaview Road Bus shelters and return via the same route.
- 7.1.1.3. Norwich (Nelson Mandela Rural) (Origin), Uitenhage (Destination) ecbrcwd194(3209UM3100L900045581)From Norwich rank along Strand Street into Russell Rd, into Govan Mbeki Ave, Along Commercial Rd, into Uitenhage Rd, into Dyke Rd, into Old Uitenhage Rd, into Constitution rank, Uitenhage and return via the same route.
- 7.1.1.4. Norwich (Nelson Mandela Rural) (Origin), Forest Hill (Nelson Mandela Rural) (Destination) ecbrcwd193(3209UM3200CR00045580)From Norwich rank along Strand Street into Walmer Boulevard into Mitchell Str, along Forest Hill Drive until end at bus shelters and return via the same route.
- 7.1.1.5. Norwich (Nelson Mandela Rural) (Origin), UPE (Urban) (Nelson Mandela Rural) (Destination) ecbrcwd192(3209UM3209UN00045579)From Norwich rank along Strand Str into Humewood Dr right on 2nd Avenue, into College Campus into 3rd Avenue, into Erasmus Dr into Admirelity Dr into University Dr turn into rank at UPE and return via the same route.
- 7.1.1.6. Norwich (Nelson Mandela Rural) (Origin), Graaff-Reinet (Destination) ecbrcwd208(3209UM31006B10045606)From Norwich Taxi Rank into Strand Str into Victoria Quay into Manchester Str, Into Govan Mbeki Ave onto N2 North via Colchester via Paterson rank (pick up & drop off)(N10) via Cookhouse station (pick up & drop off) via Francis Str taxi rank. Somerset East (pick up & drop off) via Pearston (pick up & drop off) to taxi rank on corner of Narsing & Snowdrop Str, Graaff-Reinet (pick up & drop off) and return via Jansenville, Glenconnor, Uitenhage to Strand Str, Port Elizabeth.
- 7.1.1.7. Norwich (Nelson Mandela Rural) (Origin), East London Taxi City Rank (Destination) ecbrcwd204(3209UM30013F10045595)From Norwich Taxi Rank into Strand Str into Victoria Quay into Manchester Str. into Govan Mbeki Ave, onto N2 north via Colchester, Grahamstown, Peddie, King William's Town to East London City Taxi Rank (drop off only) and return via the same route.
- 7.1.1.8. Norwich (Nelson Mandela Rural) (Origin), East London Taxi City Rank (Destination) ecbrcwd205(3209UM30013F10045596)From Norwich Taxi Rank into Strand Str into Victoria Quay into Manchester Str, into Govan Mbeki Ave, onto N2 north via Colchester, Alexandria, Port Alfred to East London City Taxi Rank (drop off only) and return via the same route.
- 7.1.1.9. Norwich (Nelson Mandela Rural) (Origin), Middelburg EC (Destination) ecbrcwd202(3209UM3100DM10045592)From Norwich Taxi Rank into Strand Str into Victoria Quay into Manchester Str, into Govan Mbeki Ave via Uitenhage Rd to Despatch, Constitution taxi rank, Uitenhage (pick up & drop off), Glenconnor (R75), via Springbok Str, Jansenville

- (pick up & drop off) via taxi rank on corner of Narsing & Snowdrop Str, Graaff-Reinet (pick up & drop off) onto N9 to Middelburg Station (pick up & drop off) and return via the same route.
- 7.1.1.1 Norwich (Nelson Mandela Rural) (Origin), Cradock (Destination) ecbrcwd203(3209UM31003H10045594)From Norwich Taxi Rank into Strand Str into Victoria Quay into Manchester Str, into Govan Mbeki Ave onto N2 via Colchester, via Paterson rank (pick up & drop off), via Cookhouse Station (pick up & drop off) via Norwich Long Distance Taxi Rank, Francis Str, Somerset East (pick up & drop off) to Beeren Str taxi rank, Cradock (pick up & drop off) and return via the same route.
- 7.1.1.1 Norwich (Nelson Mandela Rural) (Origin), Cape Town CBD (City of Cape Town) (Destination) ecbrcwd199(3209UM4209SS10045588)From Norwich Taxi Rank into Strand Str into Victoria Quay, into Manchester Str, into Govan Mbeki Ave into Mount Rd onto the N2, via Humansdorp Taxi Rank (drop off & pick up) via the New Horizons taxi rank, Plettenberg Bay (drop off & pick up) via Knysna Taxi Rank in Nelson Street (drop off & pick up) via Norwich Taxi Rank, St. Marks Square, George (pick up & drop off) via Mossel Bay Taxi rank in Bill Jeffrey Dr (pick up & drop off) to Belhar taxi rank on the corner of Alabama & Hanover Str, Cape Town (pick up & drop off) and return via the same route.
- 7.1.1.1 Norwich (Nelson Mandela Rural) (Origin), Walmer (Nelson Mandela Rural) (Destination) ecbrcwd198(3209UM3200CH00045586)From Norwich rank along Strand Str into Baakens str into Whites str into Rink str into Cape rd into William Moffet rd into Walmer main rd into 6th ave into De Villiers str into 5th ave into Hugh rd into Walmer rd onto M9 into Strand str to Norwich taxi rank.
- 7.1.1.1 Norwich (Nelson Mandela Rural) (Origin), Cape Town CBD (City of Cape Town) (Destination) ecbrcwd200(3209UM4209SS10045590)From Norwich taxi rank into Strand Str into Victoria Quay, into Manchester Str, into Govan Mbeki Ave into Mount Rd, onto the N2 via Kareedouw (pick up & drop off) via Canvada Str bus shelters, Joubertina (pick up & drop off) via Krakeel via Louterwater (pick up & drop off) via Misgund (pick up & drop off) via Haarlem (pick up & drop off) via Avontuur (pick up & drop off) via Uniondale (R62) (pick up & drop off) via De Rust (R339) (pick up & drop off) via Dysselsdorp (N12) via Springbok Avenue Circle, Oudtshoorn (pick up & drop off) via Calitzdorp (R62) via Ladismith via Barrydale via Montagu via Ashton (N15) via Robertson via Worcester (N1) via Paarl to Belhar taxi rank on the corner of Alabama & Hanover Str, Cape Town (pick up & drop off) and return via the same route.
- 7.1.1.1 Norwich (Nelson Mandela Rural) (Origin), Aberdeen (Destination) ecbrcwd201(3209UM31000110045591)From Norwich Taxi Rank into Strand Str into Victoria Quay, into Manchester Str, into Govan Mbeki Aven into Commercial Rd into Uitenhage Rd via Constitution taxi rank, Uitenhage (pick up & drop off) via Glenconnor (R75) via Springbok Str, Jansenville (pick up & drop off) via taxi rank on corner of Narsing & Snowdrop Str, Graaff-Reinet (pick up & drop off) via the N9 to Jones Str, Aberdeen (pick up & drop off) and return via the same route.
- 7.1.1.1 Norwich (Nelson Mandela Rural) (Origin), Greenacres (Nelson Mandela Rural) (Destination) ecbrcwd197(3209UM3209PF00045585)From Norwich rank along Strand Str into Baakens str into Whites str into Rink str
 into Cape rd into Hospitaal str into Buckingham str into Mount rd into Cape rd into Greyville str into Rink str to Greenacres
 taxi rank and return via the same route.
- 7.1.1.1 Norwich (Nelson Mandela Rural) (Origin), Missionvale (Nelson Mandela Rural) (Destination) ecbrcwd196(3209UM32007W00045584)From Norwich rank along Strand Str into Russell Rd into Govan Mbeki Ave into Uitenhage Rd into Commercial Rd into Uitenhage Rd into Dyke Rd into Rottingdean Rd into St. Leonards Rd into Dyke Road into Old Bethelsdorp Rd into Old Uitenhage Rd (Missionvale) to bus shelters at Vista University and return via the same route.
- 1) AOECWDLB11142) NP GROOTBOOM 4211260304083 70
- 3) 176 DYKE ROAD, ALGOA PARK, PORT ELIZABETH, 6001 PORT ELIZABETH AND DISTRICTS TAXI ASSOCIATION

- 4) not available New OL
- 6) PORT ELIZABETH AND DISTRICTS TAXI ASSOCIATION 801 CORNER HOUSE, MAIN STREET, PORT ELIZABETH, 6001
- 5) 1 x 15 (Seating) Gazette Number: GGECWD237 (13 Nov 2015)

- 7.1.) Proposed List of Routes
- 7.1.1.) Minibus taxi-type service
- 7.1.1.1. Njoli Square (Nelson Mandela Rural) (Origin), Griffin Street Taxi Rank (Port Elizabeth) (Destination) ecbrcwd021(3209UO320AG900045298)From Njoli Square, Kwazakhele along Njoli Rd into Ntshekisa Str into Commercial Rd,

Govan Mbeki Ave to Griffen Str Taxi Rank and return via Holland Str into Govan Mbeki Ave onto Settlers Freeway into Burman Road into Old Grahamstown Rd into Ferguson via Mendi Rd into Ngesi str into Ntshekisa Rd into Njoli Road to Njoli Square,Kwazakhele.

7.1.1.2. Veeplaas (Nelson Mandela Rural) (Origin), Griffin Street Taxi Rank (Port Elizabeth) (Destination) - ecbrcwd030(32007X320AG900045308)From Crown taxi rank, Koyana Str, Veeplaas along Koyana Str into Njoli Rd into

60

Ntshekisa str into Commercial Rd into Govan Mbeki Ave into Griffen Str taxi rank And return via the same route or via Settlers freeway into Commercial Rd into Uitenhage Rd into Spondo Str into Soweto Square into Mbane str into Koyana Str to Crown taxi rank. Kovana Str.

- 7.1.1.3. NU6 Motherwell (Nelson Mandela Rural) (Origin), Griffin Street Taxi Rank (Port Elizabeth) (Destination) ecbrcwd038(3209UR320AG900045315)From NU6 taxi rank, Weza Str, Motherwell into Nzunga Str onto M17 into old Grahamstown Rd through Swartkops, onto N2 freeway through to Griffen Str taxi rank and return via M17 into Nzunga Str into Weza Str into Nyara str into Kaulela Str into Tyityaba Str into Nkcembe Str to Xhama str taxi rank, N12, Motherwell.
- 7.1.1.4. GOVAN MBEKI (PE-Central) (Origin), UPE (Urban) (Nelson Mandela Rural) (Destination) ecbrcwd042(332AG83209UN00045342)From Griffen str taxi rank, Holland Str into Govan Mbeki Ave onto Settlers freeway into Humewood Dr into 2nd Ave into College Campus, into 3rd Ave into Erasmus dr into Admirelity Dr into University Drive and turn at UPE Entrance and return via the same route.
- 7.1.1.5. MKWENKWE (KwaDwesi) (Origin), Griffin Street Taxi Rank (Port Elizabeth) (Destination) ecbrcwd046(332EVB320AG900045349)From Mkwenkwe str taxi rank, Kwadwesi along Mkwenkwe str cross Uitenhage rd into Ralo str into Bethelsdorp rd into Uitenhage rd into Commercial rd into Govan Mbeki Ave into Griffen str taxi rank and return via the same route.
- 7.1.1.6. NJOLI (Kwazakhele) (Origin), Engcobo (Destination) ecbrcwd058(332GEE31005D10045362)From Singlemen's Quarters taxi rank, Njoli rd, Kwazakhele into Ntshekisa Str into Ferguson Rd into old Grahamstown Rdn into Baxter Rd into Burman Rd onto N2 via Nanaga via Grahamstown, via Fort Beaufort via Seymour via Whittlesea via Queenstown via Cofimvaba to Engcobo High str taxi rank (pick up & drop off) and return via the same route.
- 7.1.1.7. NJOLI (Kwazakhele) (Origin), Siwalala Taxi Rank (Destination) ecbrcwd057(332GEE30014I10045360)From Singlemen's Quarters taxi rank, Njoli Rd, Kwazakhele into Ntshekisa Str into Ferguson Rd into old Grahamstown rd onto N2 via Nanaga via Grahamstown via Peddie via King William's Town via Komga via Butterworth (drop off) via Idutywa (drop off), via Umtata Main rank, York rd (pick up & drop off) and return via the same route.
- 7.1.1.8. Griffin Street Taxi Rank (Port Elizabeth) (Origin), Humansdorp (Destination) ecbrcwd062(320AG931008810045366)From Griffin Str taxi rank Holland Str into Govan Mbeki Ave onto Settlers Freeway, onto N2 via R330 to Hankey Main Rd taxi rank (pick up & drop off) proceed R330 to Meerblock taxi rank, Jeffreys Bay (pick up & drop off) back onto R330 onto R102 to Humansdorp taxi rank (pick up & drop off) and return via R102 onto N2 to Griffen Str taxi rank, Port Elizabeth.

1) AOECWDLB11142) ISANGENATHI'S PROJECTS AND SERVICES (PTY)LTD 201412244707 3) 27 VAN DER LEUR CRESCENT, ALGOA PARK, PORT ELIZABETH, 6001

4) not available New OI 5) 1 x 14 (Seating)

Gazette Number: GGECWD237 (13 Nov 2015)

- 7.1.) Proposed List of Routes
- 7.1.1.) Charter service
- 7.1.1.1. Nelson Mandela Metropolitan area (Origin), Nelson Mandela Metropolitan area (Destination) -ECBRCWDCHART001(3100P03100P000128167)FROM POINTS SITUATED WITHIN THE NELSON MANDELA METROPOLITAN AREA OF PORT ELIZABETH TO POINTS SITUATED WITHIN THE REPUBLIC OF SOUTH AFRICA AND RETURN.
- 1) AOECWDLB11152) T.R.L. ERASMUS 8612270091089
- 3) 28 COULDRIDGE ROAD, SCHAUDERVILLE, PORT ELIZABETH, 6020 NORTHERN AREAS TAXI ASSOCIATION

4) not available New OI

- 5) 1 x 15 (Seating)
- 6) NORTHERN AREAS TAXI ASSOCIATION 64 De Grass street, Bethelsdorp ext 21, Port Elizabeth, 6051
- Gazette Number: GGECWD237 (13 Nov 2015)

- 7.1.) Proposed List of Routes
- 7.1.1.) Minibus taxi-type service
- 7.1.1.1. Port Elizabeth (Origin), Port Elizabeth (Destination) ecbrcwd308(3100NP3100NP00045723)From Bloemendal Extensions 21, 23, 27, 28, 31, 32 into William Slammert Str into Soudien Rd into Rensburg Str proceed to Stanford Rd, Salt Lake taxi rank, via Windvogel terminus via Baatjies Str to Gelvan Terminus, Kobus Rd into Springbok Str into Beetlestone Rd into Stanford Rd into Ablett Str taxi rank, Korsten then into Highfield Rd into Cottrell Str into Stanford Rd into Harrower Rd into Govan Mbeki Ave into Strand Str taxi rank

from Harrower Rd into Fettes Rd into Theale Str then into Govan Mbeki ave into Strand Str taxi rank return via the same route

or return via Strand str into Govan Mbeki Ave into Uitenhage Rd in Kempston Rd into Standford Rd.

7.1.1.2. Port Elizabeth (Origin), Port Elizabeth (Destination) - ecbrcwd309(3100NP3100NP00045724)From Kleinskool Main Rd (Café) into Rensburg Str into Soudien Rd into Rensburg Str proceed to Stanford Rd, Salt Lake taxi rank, via Windvogel terminus via Baatjies Str to Gelvan Terminus, Kobus Rd into Springbok Str into Beetlestone Rd into Stanford Rd into Ablett Str taxi rank, Korsten then into Highfield Rd into Cottrell Str into Stanford Rd into Harrower Rd into Govan Mbeki Ave into Strand Str taxi rank

from Harrower Rd into Fettes Rd into Theale Str then into Govan Mbeki ave into Strand Str taxi rank return via the same route

or return via Strand str into Govan Mbeki Ave into Uitenhage Rd in Kempston Rd into Standford Rd.

7.1.1.3. Port Elizabeth (Origin), Port Elizabeth (Destination) - ecbrcwd310(3100NP3100NP00045725)From Booysens Park Shopping Centre, Booysens Park Dr into Stanford Rd, Salt Lake taxi rank, via Windvogel terminus via Baatjies Str to Gelvan Terminus, Kobus Rd into Springbok Str into Beetlestone Rd into Stanford Rd into Ablett Str taxi rank, Korsten then into Highfield Rd into Cottrell Str into Stanford Rd into Harrower Rd into Govan Mbeki Ave into Strand Str taxi rank

from Harrower Rd into Fettes Rd into Theale Str then into Govan Mbeki ave into Strand Str taxi rank return via the same route

or return via Strand str into Govan Mbeki Ave into Uitenhage Rd in Kempston Rd into Standford Rd.

7.1.1.4. Port Elizabeth (Origin), Port Elizabeth (Destination) - ecbrcwd311(3100NP3100NP00045726)From Vista University, Old Uitenhage Rd into Bethelsdorp Rd, into Dyke Rd into St Leonards Dr into Rottingdean Str into Ditchling into Chase str into Ablett Str taxi rank, Korsten then into Highfield Rd into Cottrell Str into Stanford Rd into Harrower Rd into Govan Mbeki Ave into Strand Str taxi rank

or

from Harrower Rd into Fettes Rd into Theale Str then into Govan Mbeki ave into Strand Str taxi rank return via the same route

or return via Strand str into Govan Mbeki Ave into Uitenhage Rd in Kempston Rd into Standford Rd.

7.1.1.5. Port Elizabeth (Origin), Humansdorp (Destination) - ecbrcwd312(3100NP31008810045727)From Strand Str Taxi Terminus into Govan Mbeki Ave onto the N2 Freeway into Old Cape Rd via Thornhill Railway Station (pick up & drop off), via Block Terminus, Jeffreys Bay (pick up & drop off) and then proceed to Humansdorp Taxi Rank (drop off only) and return via the same route.

return via Thornhill cross the N2 Freeway to Loerie taxi rank (drop off & pick up) and then proceed to Hankey and Patensie taxi ranks (pick up & drop off) and return via the same route.

1) AOECWDLB11152) S LABITI 7007245423080

3) 11 GAWE STREET, NU2 MOTHERWELL, PORT ELIZABETH, 6211 PORT ELIZABETH UNCEDO SERVICE TAXI ASSOCIATION

- 4) LECWDLB18644 Amendment of Route
- 5) 1 x 14 (Seating) 6) PORT ELIZABETH UNCEDO SERVICE TAXI ASSOCIATIONGazette Number: GGECWD237 (13 Nov 2015) P.O. Box 145, Main street, Port Elizabeth, 6001
- 7.1.) Proposed List of Routes
- 7.1.1.) Minibus taxi-type service
- 7.1.1.1. Port Elizabeth (Origin), Port Elizabeth (Destination) ecbrcwd432(3100NP3100NP00045880)From Ngonyama taxi rank, Motherwell into Ngonyama Rd into Maku Rd into Addo Rd onto the N2 turn left to city off ramp M4 to Sidon Str into Darling Str into Govan Mbeki Ave into Holland Str into Victoria Quay to Cawood Str taxi rank, North End and return via the same route.
- 7.1.1.2. Port Elizabeth (Origin), Port Elizabeth (Destination) ecbrcwd434(3100NP3100NP00045883)From Ngonyama taxi rank, Motherwell into Ngonyama Rd into Maku Rd into Addo Rd onto the N2 turn left to city off ramp M4 turn left to Humewood then into University Rd proceed to UPE Entrance, Summerstrand (drop off only) and return via the same route.
- 7.1.1.3. Port Elizabeth (Origin), Port Elizabeth (Destination) ecbrcwd435(3100NP3100NP00045884)From Ngonyama taxi rank, Motherwell into Ngonyama Rd into Maku Rd into Addo Rd onto the N2 turn left to Kempston Rd off ramp up CJ Langenhoven Rd turn left to Greenacres Shopping Complex taxi rank and return via the same Route
- 7.1.1.4. Port Elizabeth (Origin), Port Elizabeth (Destination) ecbrcwd438(3100NP3100NP00045887)From Daku taxi rank, Kwazakhele into Daku Rd into Njoli Rd into Ntshekisa Rd into Mati Rd into Commercial Rd into Uitenhage Rd to Govan Mbeki Ave into Holland Str into Victoria Quay to Cawood Str taxi rank, North End and return via the same route.
- 7.1.1.5. Motherwell (Nelson Mandela Rural) (Origin), Korsten (Nelson Mandela Rural) (Destination) ecbrcwd440(3200JS3200CY00045895)From Ngonyama taxi rank, Motherwell into Ngonyama Rd into Maku Rd into Addo Rd onto the N2 join Uitenhage Rd turn left then turn right into Cadle Str into Sutton Rd into Lindsay Rd into Standford Rd

- into Cottrell Str to Berg Str taxi rank, Korsten and return via the same route.
- 7.1.1.6. Njoli Square (Nelson Mandela Rural) (Origin), Durban Metro (Destination) ecbrcwd441(3209UO21004R10045896)From Njoli taxi rank, Kwazakhele down Daku Rd then onto the M17 into Addo Rd onto the N2 via Grahamstown, Raglan Str taxi rank (drop off & pick up) via Peddie taxi rank (drop off & pick up) via King William's Town, Market Square taxi rank (drop off & pick up) via Komga via Butterworth, Grubb Str taxi rank (drop off & pick up) then via Idutywa, via Umtata, Eagle Str taxi rank (drop off & pick up) via Qumba, via Mount Frere, via Mount Ayliff, via Kokstad, via Hardin, via Port Shepstone, proceed to the Swintin Str taxi rank next to the Walmer Hostel, Durban (drop off & pick up) and return via the same route.
- 7.1.1.7. Njoli Square (Nelson Mandela Rural) (Origin), Queenstown (Destination) ecbrcwd442(3209UO3100HT10045898)From Njoli taxi rank, Kwazakhele down Daku Rd then onto the M17 into Addo Rd onto the N2 via Grahamstown, Raglan Str taxi rank (drop off & pick up) turn back onto the N2, and join the R67, onto the R63 via Fort Beaufort, Camble Str taxi rank (drop off & pick up) via Seymore taxi rank (drop off & pick up) via Whittlesea taxi rank (drop off & pick up) proceed to the Victoria Rd city taxi rank, Queenstown (drop off & pick up) and return via the same route.
- 7.1.1.8. Njoli Square (Nelson Mandela Rural) (Origin), Johannesburg Other (Johannesburg South) (Destination) ecbrcwd444(3209UO12059J10045901)From Njoli taxi rank, Kwazakhele down Daku Rd then onto the M17 into Addo Rd onto the N2 Freeway, then onto the R67 via Whittlesea taxi rank (drop off & pick up) via Queenstown, turn onto the N6 via Aliwal North, via Rouxville, via Smithfield, via Reddersburg, via Bloemfontein, via Kroonstad, via Ventersburg then proceed to the Park Station taxi rank, Johannesburg (drop off & pick up) and return via Colesburg, onto the N9, via Noupoort, via Middelburg, via Cradock then onto the N10 via Cookhouse, via Paterson, onto the N2, into Addo Rd, onto M17 then into Daku Rd to Njoli taxi rank, Kwazakhele, Port Elizabeth.
- 7.1.1.9. Njoli Square (Nelson Mandela Rural) (Origin), Khayelitsha (Khayelitsha) (Destination) ecbrcwd443(3209UO4200P910045899)From Njoli taxi rank, Kwazakhele alond Daku Rd, into Struandale Rd, into Ntshekisa Rd, into Uitenhage Rd onto the N2, via Humansdorp, via Plettenberg Bay, Skosana taxi rank, (drop off & pick up) via Knysna, Nelson Str taxi rank (drop off & pick up) via George, Cradock Str taxi rank (drop off & pick up) via Mosselbay, Bill Jeffrey Dr taxi rank (drop off & pick up) via Riversdale, via Riviersonderend, via Swellendam, via Caledon, via Grabouw via Somerset West proceed to the Khayelitsha taxi rank, Cape Town (drop off & pick up) and return via the same route.
- 7.2.) Current List of Routes
- 7.2.1.) Minibus taxi-type service
- 7.2.1.1. Njoli Square (Nelson Mandela Rural) (Origin), Queenstown (Destination) ecbrcwd442(3209UO3100HT10045898)From Njoli taxi rank, Kwazakhele down Daku Rd then onto the M17 into Addo Rd onto the N2 via Grahamstown, Raglan Str taxi rank (drop off & pick up) turn back onto the N2, and join the R67, onto the R63 via Fort Beaufort, Camble Str taxi rank (drop off & pick up) via Seymore taxi rank (drop off & pick up) via Whittlesea taxi rank (drop off & pick up) proceed to the Victoria Rd city taxi rank, Queenstown (drop off & pick up) and return via the same route.
- 7.2.1.2. Njoli Square (Nelson Mandela Rural) (Origin), Khayelitsha (Khayelitsha) (Destination) ecbrcwd443(3209UO4200P910045899)From Njoli taxi rank, Kwazakhele alond Daku Rd, into Struandale Rd, into Ntshekisa Rd, into Uitenhage Rd onto the N2, via Humansdorp, via Plettenberg Bay, Skosana taxi rank, (drop off & pick up) via Knysna, Nelson Str taxi rank (drop off & pick up) via George, Cradock Str taxi rank (drop off & pick up) via Mosselbay, Bill Jeffrey Dr taxi rank (drop off & pick up) via Riversdale, via Riviersonderend, via Swellendam, via Caledon, via Grabouw via Somerset West proceed to the Khayelitsha taxi rank, Cape Town (drop off & pick up) and return via the same route.
- 7.2.1.3. Port Elizabeth (Origin), Port Elizabeth (Destination) ecbrcwd432(3100NP3100NP00045880)From Ngonyama taxi rank, Motherwell into Ngonyama Rd into Maku Rd into Addo Rd onto the N2 turn left to city off ramp M4 to Sidon Str into Darling Str into Govan Mbeki Ave into Holland Str into Victoria Quay to Cawood Str taxi rank, North End and return via the same route.
- 7.2.1.4. Port Elizabeth (Origin), Port Elizabeth (Destination) ecbrcwd434(3100NP3100NP00045883)From Ngonyama taxi rank, Motherwell into Ngonyama Rd into Maku Rd into Addo Rd onto the N2 turn left to city off ramp M4 turn left to Humewood then into University Rd proceed to UPE Entrance, Summerstrand (drop off only) and return via the same route.
- 7.2.1.5. Port Elizabeth (Origin), Port Elizabeth (Destination) ecbrcwd435(3100NP3100NP00045884)From Ngonyama taxi rank, Motherwell into Ngonyama Rd into Maku Rd into Addo Rd onto the N2 turn left to Kempston Rd off ramp up CJ Langenhoven Rd turn left to Greenacres Shopping Complex taxi rank and return via the same Route
- 7.2.1.6. Port Elizabeth (Origin), Port Elizabeth (Destination) ecbrcwd438(3100NP3100NP00045887)From Daku taxi rank, Kwazakhele into Daku Rd into Njoli Rd into Ntshekisa Rd into Mati Rd into Commercial Rd into Uitenhage Rd to Govan Mbeki Ave into Holland Str into Victoria Quay to Cawood Str taxi rank, North End and return via the same route.
- 7.2.1.7. Motherwell (Nelson Mandela Rural) (Origin), Korsten (Nelson Mandela Rural) (Destination) ecbrcwd440(3200JS3200CY00045895)From Ngonyama taxi rank, Motherwell into Ngonyama Rd into Maku Rd into Addo

5) 1 x 15 (Seating)

Rd onto the N2 join Uitenhage Rd turn left then turn right into Cadle Str into Sutton Rd into Lindsay Rd into Standford Rd into Cottrell Str to Berg Str taxi rank, Korsten and return via the same route.

- 7.2.1.8. Njoli Square (Nelson Mandela Rural) (Origin), Durban Metro (Destination) ecbrcwd441(3209UO21004R10045896)From Njoli taxi rank, Kwazakhele down Daku Rd then onto the M17 into Addo Rd onto the N2 via Grahamstown, Raglan Str taxi rank (drop off & pick up) via Peddie taxi rank (drop off & pick up) via King William's Town, Market Square taxi rank (drop off & pick up) via Komga via Butterworth, Grubb Str taxi rank (drop off & pick up) then via Idutywa, via Umtata, Eagle Str taxi rank (drop off & pick up) via Qumba, via Mount Frere, via Mount Ayliff, via Kokstad, via Hardin, via Port Shepstone, proceed to the Swintin Str taxi rank next to the Walmer Hostel, Durban (drop off & pick up) and return via the same route.
- 1) AOECWDLB11152) E.D. RUITERS 6611035182086
- 3) 10 DRAKENSBERG STREET, BOOYSENS PARK, PORT ELIZABETH, 6001 NORTHERN AREAS TAXI ASSOCIATION

Gazette Number: GGECWD237 (13 Nov 2015)

- 4) not available New OL
- 6) NORTHERN AREAS TAXI ASSOCIATION 64 De Grass street, Bethelsdorp ext 21, Port Elizabeth, 6051
- 7.1.) Proposed List of Routes
- 7.1.1.) Minibus taxi-type service
- 7.1.1.1. Port Elizabeth (Origin), Port Elizabeth (Destination) ecbrcwd310(3100NP3100NP00045725)From Booysens Park Shopping Centre, Booysens Park Dr into Stanford Rd, Salt Lake taxi rank, via Windvogel terminus via Baatjies Str to Gelvan Terminus, Kobus Rd into Springbok Str into Beetlestone Rd into Stanford Rd into Ablett Str taxi rank, Korsten then into Highfield Rd into Cottrell Str into Stanford Rd into Harrower Rd into Govan Mbeki Ave into Strand Str taxi rank or

from Harrower Rd into Fettes Rd into Theale Str then into Govan Mbeki ave into Strand Str taxi rank return via the same route

or return via Strand str into Govan Mbeki Ave into Uitenhage Rd in Kempston Rd into Standford Rd.

7.1.1.2. Port Elizabeth (Origin), Port Elizabeth (Destination) - ecbrcwd308(3100NP3100NP00045723)From Bloemendal Extensions 21, 23, 27, 28, 31, 32 into William Slammert Str into Soudien Rd into Rensburg Str proceed to Stanford Rd, Salt Lake taxi rank, via Windvogel terminus via Baatjies Str to Gelvan Terminus, Kobus Rd into Springbok Str into Beetlestone Rd into Stanford Rd into Ablett Str taxi rank, Korsten then into Highfield Rd into Cottrell Str into Stanford Rd into Harrower Rd into Govan Mbeki Ave into Strand Str taxi rank

from Harrower Rd into Fettes Rd into Theale Str then into Govan Mbeki ave into Strand Str taxi rank return via the same route

or return via Strand str into Govan Mbeki Ave into Uitenhage Rd in Kempston Rd into Standford Rd.

7.1.1.3. Port Elizabeth (Origin), Port Elizabeth (Destination) - ecbrcwd309(3100NP3100NP00045724)From Kleinskool Main Rd (Café) into Rensburg Str into Soudien Rd into Rensburg Str proceed to Stanford Rd, Salt Lake taxi rank, via Windvogel terminus via Baatjies Str to Gelvan Terminus, Kobus Rd into Springbok Str into Beetlestone Rd into Stanford Rd into Ablett Str taxi rank, Korsten then into Highfield Rd into Cottrell Str into Stanford Rd into Harrower Rd into Govan Mbeki Ave into Strand Str taxi rank

or

from Harrower Rd into Fettes Rd into Theale Str then into Govan Mbeki ave into Strand Str taxi rank return via the same route

or return via Strand str into Govan Mbeki Ave into Uitenhage Rd in Kempston Rd into Standford Rd.

1) AOECWDLB11152) JOSEPH JOHN HENDRICKS 3) 9 BE. 46 4805255090084 6020

3) 9 BEATON STR, GELVANDALE, PORT ELIZABETH,

4) not available New OL 5) 1 x 4 (Seating)

Gazette Number: GGECWD237 (13 Nov 2015)

7.1.) Proposed List of Routes

7.1.1.) Metered taxi

7.1.1.1. Area of Operation - FROM POINTS SITUATED WITHIN THE NELSON MANDELA METROPOLITAN AREA OF PORT ELIZABETH TO POINTS SITUATED WITHIN THE PROVINCE OF THE EASTERN CAPE AND RETURN. - ECBRCWDMCAB002(ECECBRCWDMCAB0128722)FROM POINTS SITUATED WITHIN THE NELSON MANDELA METROPOLITAN AREA OF PORT ELIZABETH TO POINTS SITUATED WITHIN THE PROVINCE OF THE EASTERN CAPE AND RETURN.

- 1) AOECWDLB11152) KE NGQONDI 6211140285088
- 3) 6 ALBERTINA CRESCENT, BRIDGEMEAD, PORT ELIZABETH, 6000 PORT ELIZABETH AND DISTRICTS TAXI ASSOCIATION
- 5) 1 x 15 (Seating)

DISTRICTS TAXI ASSOCIATION Gazette Number: GGECWD237 (13 Nov 2015)

- 4) not available New OL
- 6) PORT ELIZABETH AND DISTRICTS TAXI ASSOCIATION 801 CORNER HOUSE, MAIN STREET, PORT ELIZABETH, 6001
- 7.1.) Proposed List of Routes
- 7.1.1.) Minibus taxi-type service
- 7.1.1.1. KwaNoxolo (Nelson Mandela Rural) (Origin), Korsten (Nelson Mandela Rural) (Destination) ecbrcwd031(3200793200CY00047119)From KwaNoxolo Township taxi rank into old Uitenhage Rd through Kleinskool, into Main Rd, Missionvale, into Main Rd, Algoa Park into Chase Str into Standford Rd into Durban Rd taxi rank, Korsten and return via the same route.
- 7.1.1.2. Njoli Square (Nelson Mandela Rural) (Origin), Griffin Street Taxi Rank (Port Elizabeth) (Destination) ecbrcwd021(3209UO320AG900045298)From Njoli Square, Kwazakhele along Njoli Rd into Ntshekisa Str into Commercial Rd,

Govan Mbeki Ave to Griffen Str Taxi Rank and return via Holland Str into Govan Mbeki Ave onto Settlers Freeway into Burman Road into Old Grahamstown Rd into Ferguson via Mendi Rd into Ngesi str into Ntshekisa Rd into Njoli Road to Njoli Square,Kwazakhele.

- 7.1.1.3. Njoli Square (Nelson Mandela Rural) (Origin), Korsten (Nelson Mandela Rural) (Destination) ecbrcwd022(3209UO3200CY00045299)From Njoli Square, Kwazakhele along Njoli Rd into Ntshekisa Str into Chase Str into Keeton Str into Lindsay Rd into Standford Rd into Durban Rd taxi rank, Korsten and return via the same route.
- 7.1.1.4. Seyisi Square (Nelson Mandela Rural) (Origin), Griffin Street Taxi Rank (Port Elizabeth) (Destination) ecbrcwd023(3209UP320AG900045300)From Seyisi Square taxi rank, Kwazakhele along Seyisi Str into Maqanda Str into Moduka Str into Ntshekisa Str into Commercial Rd into Govan Mbeki Ave to Griffin Str taxi rank and return via Holland Str into Govan Mbeki Ave onto Settlers Freeway into Burman Road into Old Grahamstown Rd into Ferguson Rd into Ave A into Tshangana Str into Maganda Str into Seyisi Square taxi rank.
- 7.1.1.5. Seyisi Square (Nelson Mandela Rural) (Origin), DURBAN (Korsten) (Destination) ecbrcwd024(3209UP332AQQ00045301)From Seyisi Square taxi rank, Kwazakhele along Seyisi Str into Maqanda Str into Moduka Str into Ntshekisa Str into Chase Str into Keeton Str into Rd into Standford Rd into Durban Road taxi rank, Korsten and return via the same route.
- 7.1.1.6. NJOLI (Kwazakhele) (Origin), Siwalala Taxi Rank (Destination) ecbrcwd057(332GEE30014I10045360)From Singlemen's Quarters taxi rank, Njoli Rd, Kwazakhele into Ntshekisa Str into Ferguson Rd into old Grahamstown rd onto N2 via Nanaga via Grahamstown via Peddie via King William's Town via Komga via Butterworth (drop off) via Idutywa (drop off), via Umtata Main rank, York rd (pick up & drop off) and return via the same route.
- 7.1.1.7. NJOLI (Kwazakhele) (Origin), Engcobo (Destination) ecbrcwd058(332GEE31005D10045362)From Singlemen's Quarters taxi rank, Njoli rd, Kwazakhele into Ntshekisa Str into Ferguson Rd into old Grahamstown Rdn into Baxter Rd into Burman Rd onto N2 via Nanaga via Grahamstown, via Fort Beaufort via Seymour via Whittlesea via Queenstown via Cofimvaba to Engcobo High str taxi rank (pick up & drop off) and return via the same route.
- 7.1.1.8. Griffin Street Taxi Rank (Port Elizabeth) (Origin), Humansdorp (Destination) ecbrcwd062(320AG931008810045366)From Griffin Str taxi rank Holland Str into Govan Mbeki Ave onto Settlers Freeway, onto N2 via R330 to Hankey Main Rd taxi rank (pick up & drop off) proceed R330 to Meerblock taxi rank, Jeffreys Bay (pick up & drop off) back onto R330 onto R102 to Humansdorp taxi rank (pick up & drop off) and return via R102 onto N2 to Griffen Str taxi rank, Port Elizabeth.
- 1) AOECWDLB11152) KE NGQONDI 6211140285088 70
- 3) 6 ALBERTINA CRESCENT, BRIDGEMEAD, PORT ELIZABETH, 6000 PORT ELIZABETH AND DISTRICTS TAXI ASSOCIATION 5) 1 x 15 (Seating)

- 4) not available New OL
- 6) PORT ELIZABETH AND DISTRICTS TAXI ASSOCIATION 801 CORNER HOUSE, MAIN STREET, PORT ELIZABETH, 6001
- Gazette Number: GGECWD237 (13 Nov 2015)

- 7.1.) Proposed List of Routes
- 7.1.1.) Minibus taxi-type service
- 7.1.1.1. NJOLI (Kwazakhele) (Origin), Siwalala Taxi Rank (Destination) ecbrcwd057(332GEE30014I10045360)From Singlemen's Quarters taxi rank, Njoli Rd, Kwazakhele into Ntshekisa Str into Ferguson Rd into old Grahamstown rd onto N2 via Nanaga via Grahamstown via Peddie via King William's Town via Komga via Butterworth (drop off) via Idutywa

(drop off), via Umtata Main rank, York rd (pick up & drop off) and return via the same route.

- 7.1.1.2. Seyisi Square (Nelson Mandela Rural) (Origin), DURBAN (Korsten) (Destination) ecbrcwd024(3209UP332AQQ00045301)From Seyisi Square taxi rank, Kwazakhele along Seyisi Str into Maqanda Str into Moduka Str into Ntshekisa Str into Chase Str into Keeton Str into Rd into Standford Rd into Durban Road taxi rank, Korsten and return via the same route.
- 7.1.1.3. Seyisi Square (Nelson Mandela Rural) (Origin), Griffin Street Taxi Rank (Port Elizabeth) (Destination) ecbrcwd023(3209UP320AG900045300)From Seyisi Square taxi rank, Kwazakhele along Seyisi Str into Maqanda Str into
 Moduka Str into Ntshekisa Str into Commercial Rd into Govan Mbeki Ave to Griffin Str taxi rank and return via Holland Str
 into Govan Mbeki Ave onto Settlers Freeway into Burman Road into Old Grahamstown Rd into Ferguson Rd into Ave A
 into Tshangana Str into Maqanda Str into Seyisi Square taxi rank.
- 7.1.1.4. Njoli Square (Nelson Mandela Rural) (Origin), Korsten (Nelson Mandela Rural) (Destination) ecbrcwd022(3209UO3200CY00045299)From Njoli Square, Kwazakhele along Njoli Rd into Ntshekisa Str into Chase Str into Keeton Str into Lindsay Rd into Standford Rd into Durban Rd taxi rank, Korsten and return via the same route.
- 7.1.1.5. Njoli Square (Nelson Mandela Rural) (Origin), Griffin Street Taxi Rank (Port Elizabeth) (Destination) ecbrcwd021(3209UO320AG900045298)From Njoli Square, Kwazakhele along Njoli Rd into Ntshekisa Str into Commercial Rd.

Govan Mbeki Ave to Griffen Str Taxi Rank and return via Holland Str into Govan Mbeki Ave onto Settlers Freeway into Burman Road into Old Grahamstown Rd into Ferguson via Mendi Rd into Ngesi str into Ntshekisa Rd into Njoli Road to Njoli Square,Kwazakhele.

1) AOECWDLB11152) JG WAGNER 5704295016085

3) PO BOX 204, PATENSIE, 6335 Humansdorp Taxi

Association

4) LECWDLB77551 Transfer of OL

5) 1 x 15 (Seating)

6) Humansdorp Taxi Association P.O Box 1359, Humansdorp, Humansdorp, 6300

Gazette Number: GGECWD237 (13 Nov 2015)

- 7.1.) Proposed List of Routes
- 7.1.1.) Minibus taxi-type service
- 7.1.1.1. Hankey (Origin), Uitenhage (Destination) ecbrcwd120(3100743100L910045490)From Hankey taxi rank onto R331 via Loerie onto N2 onto R334 to Durban Rd taxi rank, Uitenhage (pick up & drop off) and return via the same route.
- 7.1.1.2. Hankey (Origin), Mosselbay (Destination) ecbrcwd121(3100744100EE10045491)From Hankey taxi rank onto R330 via Humansdorp taxi rank (pick up & drop off) onto R102 via Clarkson shelters (pick up & drop off) onto N2 via Stormsriver Post Office (drop off & pick up), via Kwanokuthula taxi rank, Plettenberg Bay (drop off) via Thembalethu taxi rank, George (drop off) to Kwanonqaba taxi rank, Mossel Bay (drop off) and return via the same route.
- 7.1.1.3. Hankey (Origin), Aberdeen (Destination) ecbrcwd122(31007431000110045492)From Hankey taxi rank onto R331 via Loerie onto N2 onto R334 via Durban Rd taxi rank, Uitenhage (drop off & drop off) onto R75 via Glenconnor (pick up & drop off) via Steytlerville (pick up & drop off) via R338 to Aberdeen taxi rank (pick up & drop off) and return via the same route.
- 7.1.1.4. Hankey (Origin), Middelburg EC (Destination) ecbrcwd125(3100743100DM10045497)From Hankey taxi rank onto the R331 via Humansdorp onto the R102 onto R62 via Kareedouw via Misgund via Uniondale onto N9 via Aberdeen via Graaff-Reinet to Thembalethu taxi rank, Middleburg (pick up & drop off) and return via the same route.
- 7.1.1.5. Hankey (Origin), Oudtshoorn (Destination) ecbrcwd127(3100744100GA10045499)From Hankey taxi rank onto the R331 via Humansdorp onto the R102 onto R62 via Kareedouw via Joubertina via Avontuur onto R29 to Unieplein taxi rank, Oudtshoorn (pick up & drop off) and return via the same route.
- 7.1.1.6. Patensie (Origin), Hankey (Destination) ecbrcwd145(3100GK31007400045520)From Patensie taxi rank onto the R331 to Hankey taxi rank (drop off & pick up) and return via the same route.
- 7.1.1.7. Patensie (Origin), Humansdorp (Destination) ecbrcwd146(3100GK31008800045521)From Patensie taxi rank onto the R331 via Hankey Taxi Rank (drop off & pick up)proceed onto the R330 to Humansdorp taxi rank (drop off & pick up) and return via the same route.
- 7.1.1.8. Patensie (Origin), Griffin Street Taxi Rank (Port Elizabeth) (Destination) ecbrcwd147(3100GK320AG910045522)From Patensie taxi rank onto the R331 via Hankey taxi rank (drop off & pick up) then onto the R330 via Humansdorp taxi rank (drop off & pick up) proceed onto the R102 via Friendly Grocer Taxi rank, Jeffreys Bay (drop off & pick up) then onto the N2 Freeway to Port Elizabeth onto Stanford Road with stops at Cleary Park taxi rank (pick up & drop off), Livingstone Hospital (pick up & drop off), Mercantile Hospital (pick up & drop off) to Griffen Str taxi rank (pick up & drop off) and return via the same route.

1) AOECWDLB11152) XOLILE ANTHONY BOMBOTA 76 6605245613088

3) 7 LINK STREET, GRAHAMSTOWN, GRAHAMSTOWN, 6139 GRAHAMSTOWN TAXI ASSOCIATION

4) not available New OL

6) GRAHAMSTOWN TAXI ASSOCIATION 7 LINK STREET, GRAHAMSTOWN, GRAHAMSTOWN, 6140

5) 1 x 15 (Seating)
Gazette Number: GGECWD237 (13 Nov 2015)

7.1.) Proposed List of Routes

- 7.1.1.) Minibus taxi-type service
- 7.1.1.1. Grahamstown (Origin), Grahamstown (Grahamstown) (Destination) ecbrcwd0985(31006E32008300201545)From Queen Street Taxi Rank, join High Street, Elliff Street, via Hoegenoeg, Extension 10 and return on the same route.
- 7.1.1.2. Grahamstown (Origin), Grahamstown (Grahamstown) (Destination) ecbrcwd0986(31006E32008300201546)From Queens Street, join Beaufort Street, Raglan Road via Vukani Location, Kenya, "B" Street, "D" Street, Newtown Extension join Raglan Road and return on the same route.
- 7.1.1.3. Grahamstown (Origin), Durban Taxi Rank (Destination) ecbrcwd0988(31006E20018410205273)From Grahamstown Taxi Rank, Link Street, join Beaufort Street via Raglan Road, join N2 via Peddie, King William's Town, Butterworth, Idutywa, Umtata, Kokstad, Port Sheptone to Durban Taxi Rank (drop off and pick up) and return via the same route.
- 7.1.1.4. Grahamstown (Origin), Alicedale (Destination) ecbrcwd0989(31006E31000C00205274)From Link Street Taxi Rank, Grahamstown join Beaufort Street, join N2 to Nonzwakazi Taxi, Alicedale (drop off and pick up) and return via the same route
- 7.1.1.5. Grahamstown (Origin), Grahamstown (Destination) ecbrcwd09890(31006E31006E00205287)From Link Street Taxi Rank, Grahamstown, join Beaufort Street and turn to Cradock Road to Riebeeck East Taxi Rank (drop off and pick up) and return via the same route.
- 7.1.1.6. Grahamstown (Origin), Grahamstown (Destination) ecbrcwd086(31006E31006E00045447)1. From Queen Str taxi rank into Chapel Str into Beaufort Str and Raglan Rd into Albert Rd into "A" Street into Kenya into "B" Street into "D" Street then into Newtown Extension into Raglan Rd and return via the same route.
 - 2. From Queen Str taxi rank into Chapel Str into Beaufort Str and Raglan Rd into Albert Rd into Mandela Rd Tantyi, turn into Ncame Str, Joza into Sani Str, Extension 5, 6, 7 and 8, then turn into Vellem Str into Nompondo and return via the same route.
 - 3. From Queen Str taxi rank into Chapel Str into Beaufort Str and Raglan Rd into Albert Rd into "B" Street into "D" Street then into Newtown Extension into Raglan Rd and return via the same route.
- 7.1.1.7. Grahamstown (Origin), Motherwell (Nelson Mandela Rural) (Destination) ecbrcwd087(31006E3200JS10045448)From taxi rank, Link str, Grahamstown into Beaufort str onto N2 freeway via Colchester to Ngxungxu taxi rank, Ngonyama str, Motherwell, Port Elizabeth (pick up & drop off) and return via the same route.
- 7.1.1.8. Grahamstown (Origin), Khayelitsha (Khayelitsha) (Destination) ecbrcwd088(31006E4200P910045449)From taxi rank, Link str, Grahamstown into Beaufort str onto N2 freeway via Colchester via Port Elizabeth via Hankey via Humansdorp via N2 Freeway via Kwanothula taxi rank, Plettenberg Bay (pick up & drop off) via taxi rank into Nielson Str, Knysna (pick up & drop off) via Thembalethu taxi rank, George (pick up & drop off) via Kwanonqaba taxi rank, Mossel Bay (pick up & drop off) proceed to Khayelitsha taxi rank, Cape Town (pick up & drop off) and return via the same route.
- 7.1.1.9. Grahamstown (Origin), King Williams Town Taxi Rank (Destination) ecbrcwd089(31006E30012U10045450)From taxi rank, Link str, Grahamstown via Beaufort str via Raglan rd onto N2 freeway via Peddie to King taxi rank, Tyler str, King William's Town (pick up & drop off) and return via the same route.
- 7.1.1.1 Grahamstown (Origin), Cradock (Destination) ecbrcwd090(31006E31003H10045451)From taxi rank, Link str, Grahamstown via Beaufort str into Somerset str via Cradock rd via Bedford taxi rank (pick up & drop off) proceed to Lingelihle taxi rank, Cradock (pick up & drop off) and return via the same route.
- 7.1.1.1 Grahamstown (Origin), Graaff-Reinet (Destination) ecbrcwd091(31006E31006B10045452)From taxi rank, Link str, Grahamstown via Beaufort str into Somerset str via Riebeeck East via Kommadagga, via Cradock via Somerset East taxi rank (pick up & drop off) proceed to Goedhals Square taxi rank, Graaff-Reinet (pick up & drop off) and return via the same route.
- 7.1.1.1 Grahamstown (Origin), Humansdorp (Destination) ecbrcwd092(31006E31008810045454)From taxi rank, Link str, Grahamstown via Beaufort str via Raglan Rd onto N2 freeway via Colchester via Port Elizabeth proceed to Humansdorp taxi rank (pick up & drop off) and return via the same route.
- 7.1.1.1 Grahamstown (Origin), Alice (Destination) ecbrcwd093(31006E31000B10045455)From taxi rank, Link str, Grahamstown

- via Beaufort str via Raglan Rd onto N2 freeway via Fort Beaufort to Alice taxi rank (pick up & drop off) and return via the
- 7.1.1.1 Grahamstown (Origin), Umtata (Destination) ecbrcwd094(31006E3100LI10045456)From taxi rank, Link str, Grahamstown via Beaufort str via Raglan rd onto N2 freeway via Peddie via King taxi rank, Tyler str, King William's Town (pick up & drop off) via Kei rd via Butterworth via Idutywa proceed to Golden Egg taxi rank, Umtata (pick up & drop off) and return via the same route.
- 7.1.1.1 Grahamstown (Origin), Uitenhage (Destination) ecbrcwd095(31006E3100L910045457)From taxi rank, Link str, Grahamstown via Beaufort str via Raglan rd onto N2 freeway via Colchester via Ngxungxu taxi rank, Ngonyama str, Motherwell, Port Elizabeth (pick up & drop off) proceed to Durban rd taxi rank, Uitenhage (pick up & drop off) and return
- 7.1.1.1 Grahamstown (Origin), Johannesburg Taxi Rank (Destination) ecbrcwd096(31006E1000Z310045458)From taxi rank, Link str, Grahamstown via Beaufort str via Raglan rd onto N2 freeway via Fort Beaufort via Seymore via Whittlesea, Queenstown via Jamestown via Aliwal North via Rouxville, via Bloemfontein proceed to Park Station taxi rank, Johannesburg (pick up & drop off) and return via the same route.
- 7.1.1.1 Grahamstown (Origin), Keiskammahoek (Destination) ecbrcwd097(31006E31009D10045459)From taxi rank, Link str, Grahamstown via Beaufort str via Raglan rd onto N2 freeway via Peddie via King William's Town onto the R63 then onto R62 to Keiskamma Hoek taxi rank (pick up & drop off) and return via the same route.
- 7.1.1.1 Grahamstown (Origin), Mdantsane (East London) (Destination) ecbrcwd098(31006E3204IW10045461)From taxi rank, Link str, Grahamstown via Beaufort str via Raglan rd onto N2 freeway via Peddie via King William's Town proceed to Highway taxi rank, Mdantsane, East London (pick up & drop off) and return via the same route.

1) AOECWDLB11152) A NTANDO 7504115481081 84 New OL

3) 44 MANGCAKA STREET, KWAMAGXAKI, PORT ELIZABETH, 6025

5) 1 x 21 (Seating)

4) not available

Gazette Number: GGECWD237 (13 Nov 2015)

- 7.1.) Proposed List of Routes
- 7.1.1.) Charter service
- 7.1.1.1. Nelson Mandela Metropolitan area (Origin), Nelson Mandela Metropolitan area (Destination) -ECBRCWDCHART001(3100P03100P000128167)FROM POINTS SITUATED WITHIN THE NELSON MANDELA METROPOLITAN AREA OF PORT ELIZABETH TO POINTS SITUATED WITHIN THE REPUBLIC OF SOUTH AFRICA AND RETURN.

1) AOECWDLB11152) A NTANDO 7504115481081 90

ELIZABETH, 6025 5) 1 x 15 (Seating)

4) not available New OL

Gazette Number: GGECWD237 (13 Nov 2015)

3) 44 MANGCAKA STREET, KWAMAGXAKI, PORT

- 7.1.) Proposed List of Routes
- 7.1.1.) Charter service

6)

7.1.1.1. Nelson Mandela Metropolitan area (Origin), Nelson Mandela Metropolitan area (Destination) -ECBRCWDCHART001(3100P03100P000128167)FROM POINTS SITUATED WITHIN THE NELSON MANDELA METROPOLITAN AREA OF PORT ELIZABETH TO POINTS SITUATED WITHIN THE REPUBLIC OF SOUTH AFRICA AND RETURN.

1) AOECWDLB11162) DONVAN RONALD HARRISON

3) 78 BOOYSENS PARK DRIVE, BOOYSENS PARK,

34 6103185202088

PORT ELIZABETH, 6051 5) 1 x 14 (Seating)

4) not available New OL

Gazette Number: GGECWD237 (13 Nov 2015)

- 7.1.) Proposed List of Routes
- 7.1.1.) Charter service
- 7.1.1.1. Nelson Mandela Metropolitan area (Origin), Nelson Mandela Metropolitan area (Destination) -ECBRCWDCHART001(3100P03100P000128167)FROM POINTS SITUATED WITHIN THE NELSON MANDELA METROPOLITAN AREA OF PORT ELIZABETH TO POINTS SITUATED WITHIN THE REPUBLIC OF SOUTH AFRICA AND RETURN

1) AOECWDLB11162) ORIENDA YOLISA JEZILE 45 5405040834083 3) 6 MKAZA STREET, KWADESI, PORT ELIZABETH, 6201 PORT ELIZABETH AND DISTRICTS TAXI ASSOCIATION

4) not available New OL

6) PORT ELIZABETH AND DISTRICTS TAXI ASSOCIATION 801 CORNER HOUSE, MAIN STREET, PORT ELIZABETH, 6001 5) 1 x 15 (Seating)
Gazette Number: GGECWD237 (13 Nov 2015)

7.1.) Proposed List of Routes

- 7.1.1.) Minibus taxi-type service
- 7.1.1.1. Njoli Square (Nelson Mandela Rural) (Origin), Griffin Street Taxi Rank (Port Elizabeth) (Destination) ecbrcwd021(3209UO320AG900045298)From Njoli Square, Kwazakhele along Njoli Rd into Ntshekisa Str into Commercial Rd,
 Govern Mboki, Ave to Griffon Str Taxi Rank and return via Helland Str into Govern Mboki.

Govan Mbeki Ave to Griffen Str Taxi Rank and return via Holland Str into Govan Mbeki Ave onto Settlers Freeway into Burman Road into Old Grahamstown Rd into Ferguson via Mendi Rd into Ngesi str into Ntshekisa Rd into Njoli Road to Njoli Square,Kwazakhele.

- 7.1.1.2. KwaNoxolo (Nelson Mandela Rural) (Origin), Korsten (Nelson Mandela Rural) (Destination) ecbrcwd031(3200793200CY00047119)From KwaNoxolo Township taxi rank into old Uitenhage Rd through Kleinskool, into Main Rd, Missionvale, into Main Rd, Algoa Park into Chase Str into Standford Rd into Durban Rd taxi rank, Korsten and return via the same route.
- 7.1.1.3. NU6 Motherwell (Nelson Mandela Rural) (Origin), Griffin Street Taxi Rank (Port Elizabeth) (Destination) ecbrcwd038(3209UR320AG900045315)From NU6 taxi rank, Weza Str, Motherwell into Nzunga Str onto M17 into old Grahamstown Rd through Swartkops, onto N2 freeway through to Griffen Str taxi rank and return via M17 into Nzunga Str into Weza Str into Nyara str into Kaulela Str into Tyityaba Str into Nkcembe Str to Xhama str taxi rank, N12, Motherwell.
- 7.1.1.4. GOVAN MBEKI (PE-Central) (Origin), UPE (Urban) (Nelson Mandela Rural) (Destination) ecbrcwd042(332AG83209UN00045342)From Griffen str taxi rank, Holland Str into Govan Mbeki Ave onto Settlers freeway into Humewood Dr into 2nd Ave into College Campus, into 3rd Ave into Erasmus dr into Admirelity Dr into University Drive and turn at UPE Entrance and return via the same route.
- 7.1.1.5. MKWENKWE (KwaDwesi) (Origin), Griffin Street Taxi Rank (Port Elizabeth) (Destination) ecbrcwd046(332EVB320AG900045349)From Mkwenkwe str taxi rank, Kwadwesi along Mkwenkwe str cross Uitenhage rd into Ralo str into Bethelsdorp rd into Uitenhage rd into Commercial rd into Govan Mbeki Ave into Griffen str taxi rank and return via the same route.
- 7.1.1.6. NJOLI (Kwazakhele) (Origin), Siwalala Taxi Rank (Destination) ecbrcwd057(332GEE30014I10045360)From Singlemen's Quarters taxi rank, Njoli Rd, Kwazakhele into Ntshekisa Str into Ferguson Rd into old Grahamstown rd onto N2 via Nanaga via Grahamstown via Peddie via King William's Town via Komga via Butterworth (drop off) via Idutywa (drop off), via Umtata Main rank, York rd (pick up & drop off) and return via the same route.
- 7.1.1.7. Griffin Street Taxi Rank (Port Elizabeth) (Origin), East London (Destination) ecbrcwd055(320AG931004U10045358)From Griffen Str taxi rank Holland Str into Govan Mbeki Avenue onto Settlers Freeway, N2 north via Colchester, via Grahamstown, via Beaufort Street taxi rank (drop off) via Peddie taxi rank (drop off) to Cathcart Str taxi rank, King William's Town (pick up & drop off) proceed onto N2 to Mdantsane, Qumza High Way taxi rank, East London (pick up & drop off) and return via the same route.
- 7.1.1.8. Griffin Street Taxi Rank (Port Elizabeth) (Origin), Humansdorp (Destination) ecbrcwd062(320AG931008810045366)From Griffin Str taxi rank Holland Str into Govan Mbeki Ave onto Settlers
 Freeway, onto N2 via R330 to Hankey Main Rd taxi rank (pick up & drop off) proceed R330 to Meerblock taxi rank,
 Jeffreys Bay (pick up & drop off) back onto R330 onto R102 to Humansdorp taxi rank (pick up & drop off) and return via
 R102 onto N2 to Griffen Str taxi rank, Port Elizabeth.

1) AOECWDLB11162) Cynthia Lindiswa Ntsundwana
 84 6008070633083
 4) not available New OL

3) 30 MADALA STREET, NEW BRIGHTON, PORT ELIZABETH, 6200

5) 1 x 4 (Seating)

Gazette Number: GGECWD237 (13 Nov 2015)

7.1.) Proposed List of Routes

7.1.1.) Metered taxi

7.1.1.1. Area of Operation - FROM POINTS SITUATED WITHIN THE NELSON MANDELA METROPOLITAN AREA OF PORT ELIZABETH TO POINTS SITUATED WITHIN THE PROVINCE OF THE EASTERN CAPE AND RETURN. -

69

ECBRCWDMCAB002(ECECBRCWDMCAB0128722)FROM POINTS SITUATED WITHIN THE NELSON MANDELA METROPOLITAN AREA OF PORT ELIZABETH TO POINTS SITUATED WITHIN THE PROVINCE OF THE EASTERN CAPE AND RETURN

1) AOECWDLB11162) SALOMAN JAFTA 4808045144088 87 3) 923 Groep Str, GRASLAAGTE, HUMANSDORP, 6300 Humansdorp Taxi Association

4) LECWDLB12317 Amendment of Route

5) 1 x 13 (Seating)

6) Humansdorp Taxi Association P.O Box 1359, Humansdorp, Humansdorp, 6300

Gazette Number: GGECWD237 (13 Nov 2015)

- 7.1.) Proposed List of Routes
- 7.1.1.) Minibus taxi-type service
- 7.1.1.1. Humansdorp (Origin), Kruisfontein (Humansdorp) (Destination) ecbrcwd099(31008832001300045462)From Humansdorp taxi rank, Voortrekker rd, into Booysen str, into Jacob str, Arcadia, into Felix str shelters, Kruisfontein (pick up & drop off along the route) and return via the same route.
- 7.1.1.2. Humansdorp (Origin), St Francis Bay (Destination) ecbrcwd100(3100883100JP00045463)From Humansdorp taxi rank, Voortrekker rd, into main rd, via the Kwanomzamo township (pick up & drop off Main road) proceed to China Camp taxi rank, St Francis Bay (pick up & drop off) and return via the same route.
- 7.1.1.3. Humansdorp (Origin), Jeffrey's Bay (Destination) ecbrcwd101(31008831008Y00045464)From Humansdorp taxi rank, Voortrekker rd onto the R102 proceed to the Friendly Grocer taxi rank, Jeffreys Bay (pick up & drop off) and return via the same route.
- 7.1.1.4. Humansdorp (Origin), Patensie (Destination) ecbrcwd102(3100883100GK00045465)From Humansdorp taxi rank, Voortrekker rd onto the R331 via the Hankey taxi rank in Main road (pick up & drop off) and proceed on the R331 to Patensie taxi rank, Ramaposa Location (pick up & drop off) and return via the same route.
- 7.1.1.5. Humansdorp (Origin), Kareedouw (Destination) ecbrcwd103(31008831009810045466)From Humansdorp taxi rank, Voortrekker rd onto the R102, turn onto the R62 proceed to the Uitkyk taxi rank, Kareedouw (pick up and drop off) and return via the same route
- 7.1.1.6. Humansdorp (Origin), Griffin Street Taxi Rank (Port Elizabeth) (Destination) ecbrcwd104(310088320AG910045467)From Humansdorp taxi rank, Voortrekker rd onto the R102 via Jeffreys Bay, Friendly Grocer (pick up & drop off) then onto the N2 Freeway to Port Elizabeth onto Stanford rd, with stops at Cleary Park taxi rank (pick up & drop off), Livingstone Hospital (pick up & drop off), Mercantile Hospital (pick up & drop off) to Griffen Str taxi rank (pick up & drop off) and return via the same route.
- 7.1.1.7. Humansdorp (Origin), Middelburg EC (Destination) ecbrcwd108(3100883100DM10045471)From Humansdorp taxi rank, Voortrekker rd onto the N2 Freeway then onto the R334 via Rocklands, via Durban road taxi rank, Uitenhage (pick up & drop off) via Enon taxi rank, Kirkwood (pick up & drop off) via Wolwefontein, via Kwazamukucinga taxi rank, Jansenville (pick up & drop off) via Mark Plein taxi rank, Graaff-Reinet (drop off only) to Kwanonzame taxi rank, Middelburg (pick up & drop off) and return via the same route.
- 7.1.1.8. Humansdorp (Origin), Khayelitsha (Khayelitsha) (Destination) ecbrcwd109(3100884200P910045472)From Humansdorp taxi rank, Voortrekker rd onto the R102 via Clarkson taxi rank (pick up & drop off) via Witelsbos shelters (pick up & drop off) via Thornham & Sundrift shelters (pick up & drop off) via Stormriver Post Office (pick up & drop off) via Boskor Factory Entrance (pick up & drop off) via Witcher factory, Coldstream (pick up & drop off) and then left onto the N2 Freeway via the Toll Gate via Kwanokuthula taxi rank, Plettenberg Bay (drop off) via Knysna taxi rank in Nelson street (drop off) via Thembalethu taxi rank, George (drop off) via Kwanonqaba taxi rank, Mossel Bay (drop off) to Khayelitsha taxi rank, Cape Town (drop off) and return via the same route.
- 7.1.1.9. Humansdorp (Origin), Avontuur (Destination) ecbrcwd110(3100883100NV10045473)From Humansdorp taxi rank, onto the R62 via Kareedouw taxi rank (pick up & drop off) via Joubertina, Rivenia taxi rank (pick up & drop off) via Krakeel shelter (pick up & drop off) via Louterwater shelter (pick up & drop off) via Misgund, Kritzingers Garage (pick up & drop off) via Haarlem, to Avontuur, Railway Station (pick up & drop off) and return via the same route.
- 7.1.1.1 Humansdorp (Origin), Pietersburg (Destination) ecbrcwd112(3100885100H410045475)From Humansdorp taxi rank onto the N2 via Port Elizabeth via Grahamstown via Fort Beaufort onto N5 via Queenstown via Aliwal North (pick up & drop off) via Bloemfontein onto N1 via Kroonstad via. Pretoria (pick up & drop off) proceed to Moria taxi rank, Pietersburg (pick up & drop off) and return via the same route.
- 7.1.1.1 Humansdorp (Origin), Middelburg EC (Destination) ecbrcwd114(3100883100DM10045477)From Humansdorp taxi rank onto R102 onto R62 via Kareedouw via Misgund via Uniondale onto N9 via Aberdeen via Graaff-Reinet to Thembalethu taxi rank, Middleburg (pick up & drop off) and return via the same route.

- 7.2.) Current List of Routes
- 7.2.1.) Minibus taxi-type service
- 7.2.1.1. Humansdorp (Origin), Avontuur (Destination) ecbrcwd110(3100883100NV10045473)From Humansdorp taxi rank, onto the R62 via Kareedouw taxi rank (pick up & drop off) via Joubertina, Rivenia taxi rank (pick up & drop off) via Krakeel shelter (pick up & drop off) via Louterwater shelter (pick up & drop off) via Misgund, Kritzingers Garage (pick up & drop off) via Haarlem, to Avontuur, Railway Station (pick up & drop off) and return via the same route.
- 7.2.1.2. Humansdorp (Origin), Khayelitsha (Khayelitsha) (Destination) ecbrcwd109(3100884200P910045472)From Humansdorp taxi rank, Voortrekker rd onto the R102 via Clarkson taxi rank (pick up & drop off) via Witelsbos shelters (pick up & drop off) via Thornham & Sundrift shelters (pick up & drop off) via Stormriver Post Office (pick up & drop off) via Boskor Factory Entrance (pick up & drop off) via Witcher factory, Coldstream (pick up & drop off) and then left onto the N2 Freeway via the Toll Gate via Kwanokuthula taxi rank, Plettenberg Bay (drop off) via Knysna taxi rank in Nelson street (drop off) via Thembalethu taxi rank, George (drop off) via Kwanonqaba taxi rank, Mossel Bay (drop off) to Khayelitsha taxi rank, Cape Town (drop off) and return via the same route.
- 7.2.1.3. Humansdorp (Origin), Griffin Street Taxi Rank (Port Elizabeth) (Destination) ecbrcwd104(310088320AG910045467)From Humansdorp taxi rank, Voortrekker rd onto the R102 via Jeffreys Bay, Friendly Grocer (pick up & drop off) then onto the N2 Freeway to Port Elizabeth onto Stanford rd, with stops at Cleary Park taxi rank (pick up & drop off), Livingstone Hospital (pick up & drop off), Mercantile Hospital (pick up & drop off) to Griffen Str taxi rank (pick up & drop off) and return via the same route.
- 7.2.1.4. Humansdorp (Origin), Kareedouw (Destination) ecbrcwd103(31008831009810045466)From Humansdorp taxi rank, Voortrekker rd onto the R102, turn onto the R62 proceed to the Uitkyk taxi rank, Kareedouw (pick up and drop off) and return via the same route.
- 7.2.1.5. Humansdorp (Origin), Patensie (Destination) ecbrcwd102(3100883100GK00045465)From Humansdorp taxi rank, Voortrekker rd onto the R331 via the Hankey taxi rank in Main road (pick up & drop off) and proceed on the R331 to Patensie taxi rank, Ramaposa Location (pick up & drop off) and return via the same route.
- 7.2.1.6. Humansdorp (Origin), Jeffrey's Bay (Destination) ecbrcwd101(31008831008Y00045464)From Humansdorp taxi rank, Voortrekker rd onto the R102 proceed to the Friendly Grocer taxi rank, Jeffreys Bay (pick up & drop off) and return via the same route.
- 7.2.1.7. Humansdorp (Origin), St Francis Bay (Destination) ecbrcwd100(3100883100JP00045463)From Humansdorp taxi rank, Voortrekker rd, into main rd, via the Kwanomzamo township (pick up & drop off Main road) proceed to China Camp taxi rank, St Francis Bay (pick up & drop off) and return via the same route.
- 7.2.1.8. Humansdorp (Origin), Kruisfontein (Humansdorp) (Destination) ecbrcwd099(31008832001300045462)From Humansdorp taxi rank, Voortrekker rd, into Booysen str, into Jacob str, Arcadia, into Felix str shelters, Kruisfontein (pick up & drop off along the route) and return via the same route.
- 1) AOECWDLB11162) E Gomba 5307125213086 96

3) 29 Mbanga Street, Zwide, Port Elizabeth, 6201 PORT ELIZABETH UNCEDO SERVICE TAXI ASSOCIATION

- New OI 4) not available
 - 5) 1 x 13 (Seating)
- 6) PORT ELIZABETH UNCEDO SERVICE TAXI ASSOCIATIONGazette Number: GGECWD237 (13 Nov 2015) P.O. Box 145, Main street, Port Elizabeth, 6001
- 7.1.) Proposed List of Routes
- 7.1.1.) Minibus taxi-type service
- 7.1.1.1. Njoli Square (Nelson Mandela Rural) (Origin), East London (Destination) ecbrcwd445(3209UO31004U10045902)From Njoli taxi rank, Kwazakhele down Daku Rd then onto the M17 into Addo Rd onto the N2 via Ncanaha onto the R72 via Alexandria taxi rank (drop off & pick up) via Kenton-on-sea taxi rank (drop off & pick up) via Port Alfred taxi rank (drop off & pick up) proceed to North Str taxi rank, East London (drop off & pick up) and return via the same route.
- 7.1.1.2. Njoli Square (Nelson Mandela Rural) (Origin), Umtata (Destination) ecbrcwd448(3209UO3100Ll10045905)From Njoli taxi rank, Kwazakhele down Daku Rd then onto the M17 into Addo Rd onto the N2 via Grahamstown, Raglan Str taxi rank (drop off & pick up) via Peddie taxi rank (drop off & pick up) via King William's Town, Market Square taxi rank (drop off & pick up) via Komga via Butterworth, Grubb Str taxi rank (drop off & pick up) then via Idutywa to Eagle Str taxi rank, Umtata (drop off & pick up) and return via the same route.
- 7.1.1.3. Njoli Square (Nelson Mandela Rural) (Origin), Khayelitsha (Khayelitsha) (Destination) ecbrcwd443(3209UO4200P910045899)From Njoli taxi rank, Kwazakhele alond Daku Rd, into Struandale Rd, into Ntshekisa Rd, into Uitenhage Rd onto the N2, via Humansdorp, via Plettenberg Bay, Skosana taxi rank, (drop off & pick up) via Knysna, Nelson Str taxi rank (drop off & pick up) via George, Cradock Str taxi rank (drop off & pick up) via

Mosselbay, Bill Jeffrey Dr taxi rank (drop off & pick up) via Riversdale, via Riviersonderend, via Swellendam, via Caledon, via Grabouw via Somerset West proceed to the Khayelitsha taxi rank, Cape Town (drop off & pick up) and return via the same route

- 7.1.1.4. Njoli Square (Nelson Mandela Rural) (Origin), Johannesburg Other (Johannesburg South) (Destination) ecbrcwd444(3209UO12059J10045901)From Njoli taxi rank, Kwazakhele down Daku Rd then onto the M17 into Addo Rd onto the N2 Freeway, then onto the R67 via Whittlesea taxi rank (drop off & pick up) via Queenstown, turn onto the N6 via Aliwal North, via Rouxville, via Smithfield, via Reddersburg, via Bloemfontein, via Kroonstad, via Ventersburg then proceed to the Park Station taxi rank, Johannesburg (drop off & pick up) and return via Colesburg, onto the N9, via Noupoort, via Middelburg, via Cradock then onto the N10 via Cookhouse, via Paterson, onto the N2, into Addo Rd, onto M17 then into Daku Rd to Njoli taxi rank, Kwazakhele, Port Elizabeth.
- 7.1.1.5. Port Elizabeth (Origin), Port Elizabeth (Destination) ecbrcwd435(3100NP3100NP00045884)From Ngonyama taxi rank, Motherwell into Ngonyama Rd into Maku Rd into Addo Rd onto the N2 turn left to Kempston Rd off ramp up CJ Langenhoven Rd turn left to Greenacres Shopping Complex taxi rank and return via the same Route
- 7.1.1.6. Port Elizabeth (Origin), Port Elizabeth (Destination) ecbrcwd433(3100NP3100NP00045881)From Ngonyama taxi rank, Motherwell into Ngonyama Rd into Maku Rd into Addo Rd onto the N2 turn left to Kempston Rd off ramp up CJ Langenhoven Rd into Cape Rd into William Moffett Rd into Buffelsfontein Rd proceed till end of the Road at the Chinese Shop (Mount Pleasant) and return via the same route.
- 7.1.1.7. Port Elizabeth (Origin), Port Elizabeth (Destination) ecbrcwd434(3100NP3100NP00045883)From Ngonyama taxi rank, Motherwell into Ngonyama Rd into Maku Rd into Addo Rd onto the N2 turn left to city off ramp M4 turn left to Humewood then into University Rd proceed to UPE Entrance, Summerstrand (drop off only) and return via the same route.
- 7.1.1.8. Port Elizabeth (Origin), Uitenhage (Destination) ecbrcwd429(3100NP3100L900045876)From Njoli Square taxi rank, Kwazakhele up Daku Rd, into Struandale Rd into Spondo Str into Uitenhage Rd via Despatch then join Algoa Rd turn into Drostdy Str into Constitution Rd taxi rank, Uitenhage and return via Kwamagxaki Ralo Str then Koyana Str into Njoli Rd to Njoli Square taxi rank.
- 7.1.1.9. Port Elizabeth (Origin), Port Elizabeth (Destination) ecbrcwd428(3100NP3100NP00045875)From NU2 taxi rank, Motherwell turn into Ngonyama Rd, then into Maku Rd into Addo Rd into NU2, turn left to city off ramp M4 to Sidon Str into Darling Str into Govan Mbeki Ave, turn into Cawood Str, North End and return via the same route.
- 1) AOECWDLB11162) ZUKILE BETHWELL MNYILA 97 6702165543088
- 3) 3 MOLEKO STREET, KWAMAGXAKI, PORT ELIZABETH, 6201 PORT ELIZABETH AND DISTRICTS TAXI ASSOCIATION

- 4) not available New OL
- 6) PORT ELIZABETH AND DISTRICTS TAXI ASSOCIATION 801 CORNER HOUSE, MAIN STREET, PORT ELIZABETH, 6001
- 5) 1 x 15 (Seating)
 Gazette Number: GGECWD237 (13 Nov 2015)

- 7.1.) Proposed List of Routes
- 7.1.1.) Minibus taxi-type service
- 7.1.1.1. KwaNoxolo (Nelson Mandela Rural) (Origin), Korsten (Nelson Mandela Rural) (Destination) ecbrcwd031(3200793200CY00047119)From KwaNoxolo Township taxi rank into old Uitenhage Rd through Kleinskool, into Main Rd, Missionvale, into Main Rd, Algoa Park into Chase Str into Standford Rd into Durban Rd taxi rank, Korsten and return via the same route.
- 7.1.1.2. Njoli Square (Nelson Mandela Rural) (Origin), Griffin Street Taxi Rank (Port Elizabeth) (Destination) ecbrcwd021(3209UO320AG900045298)From Njoli Square, Kwazakhele along Njoli Rd into Ntshekisa Str into Commercial Rd

Govan Mbeki Ave to Griffen Str Taxi Rank and return via Holland Str into Govan Mbeki Ave onto Settlers Freeway into Burman Road into Old Grahamstown Rd into Ferguson via Mendi Rd into Ngesi str into Ntshekisa Rd into Njoli Road to Njoli Square,Kwazakhele.

- 7.1.1.3. Griffin Street Taxi Rank (Port Elizabeth) (Origin), East London (Destination) ecbrcwd055(320AG931004U10045358)From Griffen Str taxi rank Holland Str into Govan Mbeki Avenue onto Settlers Freeway, N2 north via Colchester, via Grahamstown, via Beaufort Street taxi rank (drop off) via Peddie taxi rank (drop off) to Cathcart Str taxi rank, King William's Town (pick up & drop off) proceed onto N2 to Mdantsane, Qumza High Way taxi rank, East London (pick up & drop off) and return via the same route.
- 7.1.1.4. MKWENKWE (KwaDwesi) (Origin), Griffin Street Taxi Rank (Port Elizabeth) (Destination) ecbrcwd046(332EVB320AG900045349)From Mkwenkwe str taxi rank, Kwadwesi along Mkwenkwe str cross Uitenhage rd into Ralo str into Bethelsdorp rd into Uitenhage rd into Commercial rd into Govan Mbeki Ave into Griffen str taxi rank and return via the same route.

- 7.1.1.5. MKWENKWE (KwaDwesi) (Origin), DURBAN (Korsten) (Destination) ecbrcwd047(332EVB332AQQ00045350)From Mkwenkwe str taxi rank, Kwadwesi along Mkwenkwe str cross Uitenhage rd into Ralo str into Bethelsdorp rd into Uitenhage rd into Chase str into Keeton str into Lindsay rd into Standford rd into Durban rd taxi rank, Korsten and return via the same route.
- 7.1.1.6. NGONYAMA (Motherwell) (Origin), Uitenhage (Destination) ecbrcwd059(332KSP3100L900045363)From Ngxungxu taxi rank, NU1, Ngonyama str, Motherwell along Ngoyama str into Maku rd into Addo rd onto M20 onto M6 Despatch rd into Durban rd taxi rank, Uitenhage (pick up & drop off) and return via the same route.
- 7.1.1.7. KwaNoxolo (Nelson Mandela Rural) (Origin), Griffin Street Taxi Rank (Port Elizabeth) (Destination) ecbrcwd032(320079320AG900045309)From KwaNoxolo Township taxi rank into old Uitenhage Rd through Kleinskool, Main Rd, Missionvale into Uitenhage Rd into Commercial Rd, into Govan Mbeki Ave into Griffen Str taxi rank and return via Holland str onto Settlers Freeway into Commercial Rd into Uitenhage Rd, Main Rd, Missionvale, Kleinskool to KwaNoxolo taxi rank.
- 7.1.1.8. Griffin Street Taxi Rank (Port Elizabeth) (Origin), Humansdorp (Destination) ecbrcwd062(320AG931008810045366)From Griffin Str taxi rank Holland Str into Govan Mbeki Ave onto Settlers Freeway, onto N2 via R330 to Hankey Main Rd taxi rank (pick up & drop off) proceed R330 to Meerblock taxi rank, Jeffreys Bay (pick up & drop off) back onto R330 onto R102 to Humansdorp taxi rank (pick up & drop off) and return via R102 onto N2 to Griffen Str taxi rank, Port Elizabeth.
- 1) AOECWDLB11162) ZUKILE BETHWELL MNYILA 98 6702165543088
- 3) 3 MOLEKO STREET, KWAMAGXAKI, PORT ELIZABETH, 6201 PORT ELIZABETH AND DISTRICTS TAXI ASSOCIATION 5) 1 x 13 (Seating)

Gazette Number: GGECWD237 (13 Nov 2015)

- 4) not available New OL
- 6) PORT ELIZABETH AND DISTRICTS TAXI ASSOCIATION 801 CORNER HOUSE, MAIN STREET, PORT ELIZABETH, 6001
- 7.1.) Proposed List of Routes
- 7.1.1.) Minibus taxi-type service
- 7.1.1.1. Griffin Street Taxi Rank (Port Elizabeth) (Origin), Humansdorp (Destination) ecbrcwd062(320AG931008810045366)From Griffin Str taxi rank Holland Str into Govan Mbeki Ave onto Settlers Freeway, onto N2 via R330 to Hankey Main Rd taxi rank (pick up & drop off) proceed R330 to Meerblock taxi rank, Jeffreys Bay (pick up & drop off) back onto R330 onto R102 to Humansdorp taxi rank (pick up & drop off) and return via R102 onto N2 to Griffen Str taxi rank, Port Elizabeth.
- 7.1.1.2. KwaNoxolo (Nelson Mandela Rural) (Origin), Griffin Street Taxi Rank (Port Elizabeth) (Destination) ecbrcwd032(320079320AG900045309)From KwaNoxolo Township taxi rank into old Uitenhage Rd through Kleinskool,
 Main Rd, Missionvale into Uitenhage Rd into Commercial Rd, into Govan Mbeki Ave into Griffen Str taxi rank and return
 via Holland str onto Settlers Freeway into Commercial
 Rd into Uitenhage Rd, Main Rd, Missionvale, Kleinskool to KwaNoxolo taxi rank.
- 7.1.1.3. MKWENKWE (KwaDwesi) (Origin), Griffin Street Taxi Rank (Port Elizabeth) (Destination) ecbrcwd046(332EVB320AG900045349)From Mkwenkwe str taxi rank, Kwadwesi along Mkwenkwe str cross Uitenhage rd into Ralo str into Bethelsdorp rd into Uitenhage rd into Commercial rd into Govan Mbeki Ave into Griffen str taxi rank and return via the same route.
- 7.1.1.4. NGONYAMA (Motherwell) (Origin), Uitenhage (Destination) ecbrcwd059(332KSP3100L900045363)From Ngxungxu taxi rank, NU1, Ngonyama str, Motherwell along Ngoyama str into Maku rd into Addo rd onto M20 onto M6 Despatch rd into Durban rd taxi rank, Uitenhage (pick up & drop off) and return via the same route.
- 7.1.1.5. MKWENKWE (KwaDwesi) (Origin), DURBAN (Korsten) (Destination) ecbrcwd047(332EVB332AQQ00045350)From Mkwenkwe str taxi rank, Kwadwesi along Mkwenkwe str cross Uitenhage rd into Ralo str into Bethelsdorp rd into Uitenhage rd into Chase str into Keeton str into Lindsay rd into Standford rd into Durban rd taxi rank, Korsten and return via the same route.
- 7.1.1.6. Griffin Street Taxi Rank (Port Elizabeth) (Origin), East London (Destination) ecbrcwd055(320AG931004U10045358)From Griffen Str taxi rank Holland Str into Govan Mbeki Avenue onto Settlers Freeway, N2 north via Colchester, via Grahamstown, via Beaufort Street taxi rank (drop off) via Peddie taxi rank (drop off) to Cathcart Str taxi rank, King William's Town (pick up & drop off) proceed onto N2 to Mdantsane, Qumza High Way taxi rank, East London (pick up & drop off) and return via the same route.
- 7.1.1.7. KwaNoxolo (Nelson Mandela Rural) (Origin), Korsten (Nelson Mandela Rural) (Destination) ecbrcwd031(3200793200CY00047119)From KwaNoxolo Township taxi rank into old Uitenhage Rd through Kleinskool, into Main Rd, Missionvale, into Main Rd, Algoa Park into Chase Str into Standford Rd into Durban Rd taxi rank, Korsten and return via the same route.

7.1.1.8. Njoli Square (Nelson Mandela Rural) (Origin), Griffin Street Taxi Rank (Port Elizabeth) (Destination) ecbrcwd021(3209UO320AG900045298)From Njoli Square, Kwazakhele along Njoli Rd into Ntshekisa Str into Commercial Rd.

Govan Mbeki Ave to Griffen Str Taxi Rank and return via Holland Str into Govan Mbeki Ave onto Settlers Freeway into Burman Road into Old Grahamstown Rd into Ferguson via Mendi Rd into Ngesi str into Ntshekisa Rd into Njoli Road to Njoli Square,Kwazakhele.

- 1) AOECWDLB11172) S Mavikela 5003295170087
- 3)73 KWAMANUBE STREET, NU6 MOTHERWELL, PORT ELIZABETH, 6211 PORT ELIZABETH AND DISTRICTS TAXI ASSOCIATION
- 4) not available New OL 5) 1 x 15 (Seating)
- 6) PORT ELIZABETH AND DISTRICTS TAXI ASSOCIATION 801 CORNER HOUSE, MAIN STREET, PORT ELIZABETH, 6001
- Gazette Number: GGECWD237 (13 Nov 2015)

- 7.1.) Proposed List of Routes
- 7.1.1.) Minibus taxi-type service
- 7.1.1.1. KwaNoxolo (Nelson Mandela Rural) (Origin), Korsten (Nelson Mandela Rural) (Destination) ecbrcwd031(3200793200CY00047119)From KwaNoxolo Township taxi rank into old Uitenhage Rd through Kleinskool, into Main Rd, Missionvale, into Main Rd, Algoa Park into Chase Str into Standford Rd into Durban Rd taxi rank, Korsten and return via the same route.
- 7.1.1.2. Njoli Square (Nelson Mandela Rural) (Origin), Griffin Street Taxi Rank (Port Elizabeth) (Destination) ecbrcwd021(3209UO320AG900045298)From Njoli Square, Kwazakhele along Njoli Rd into Ntshekisa Str into Commercial Rd,

Govan Mbeki Ave to Griffen Str Taxi Rank and return via Holland Str into Govan Mbeki Ave onto Settlers Freeway into Burman Road into Old Grahamstown Rd into Ferguson via Mendi Rd into Ngesi str into Ntshekisa Rd into Njoli Road to Njoli Square,Kwazakhele.

- 7.1.1.3. Griffin Street Taxi Rank (Port Elizabeth) (Origin), East London (Destination) ecbrcwd055(320AG931004U10045358)From Griffen Str taxi rank Holland Str into Govan Mbeki Avenue onto Settlers Freeway, N2 north via Colchester, via Grahamstown, via Beaufort Street taxi rank (drop off) via Peddie taxi rank (drop off) to Cathcart Str taxi rank, King William's Town (pick up & drop off) proceed onto N2 to Mdantsane, Qumza High Way taxi rank, East London (pick up & drop off) and return via the same route.
- 7.1.1.4. NGONYAMA (Motherwell) (Origin), Uitenhage (Destination) ecbrcwd059(332KSP3100L900045363)From Ngxungxu taxi rank, NU1, Ngonyama str, Motherwell along Ngoyama str into Maku rd into Addo rd onto M20 onto M6 Despatch rd into Durban rd taxi rank, Uitenhage (pick up & drop off) and return via the same route.
- 7.1.1.5. Veeplaas (Nelson Mandela Rural) (Origin), DURBAN (Korsten) (Destination) ecbrcwd029(32007X332AQQ00045307)From Crown taxi rank, Koyana Str, Veeplaas along Koyana Str into Spondo Str into Uitenhage Rd into Chase Str into Keeton Str into Lindsay Rd into Standford Rd into Durban Rd taxi rank, Korsten and return via the same route.
- 7.1.1.6. Veeplaas (Nelson Mandela Rural) (Origin), Griffin Street Taxi Rank (Port Elizabeth) (Destination) ecbrcwd030(32007X320AG900045308)From Crown taxi rank, Koyana Str, Veeplaas along Koyana Str into Ntshekisa str into Commercial Rd into Govan Mbeki Ave into Griffen Str taxi rank And return via the same route or via Settlers freeway into Commercial Rd into Uitenhage Rd into Spondo Str into Soweto Square into Mbane str into Koyana Str to Crown taxi rank, Koyana Str.
- 7.1.1.7. KwaNoxolo (Nelson Mandela Rural) (Origin), Griffin Street Taxi Rank (Port Elizabeth) (Destination) ecbrcwd032(320079320AG900045309)From KwaNoxolo Township taxi rank into old Uitenhage Rd through Kleinskool, Main Rd, Missionvale into Uitenhage Rd into Commercial Rd, into Govan Mbeki Ave into Griffen Str taxi rank and return via Holland str onto Settlers Freeway into Commercial Rd into Uitenhage Rd, Main Rd, Missionvale, Kleinskool to KwaNoxolo taxi rank.
- 7.1.1.8. Griffin Street Taxi Rank (Port Elizabeth) (Origin), Humansdorp (Destination) ecbrcwd062(320AG931008810045366)From Griffin Str taxi rank Holland Str into Govan Mbeki Ave onto Settlers Freeway, onto N2 via R330 to Hankey Main Rd taxi rank (pick up & drop off) proceed R330 to Meerblock taxi rank, Jeffreys Bay (pick up & drop off) back onto R330 onto R102 to Humansdorp taxi rank (pick up & drop off) and return via R102 onto N2 to Griffen Str taxi rank, Port Elizabeth.
- 1) AOECWDLB11172) SISANDA QOKOSE 8001255643082 27
- 3) 57 GONGO STREET, NU5 MOTHERWELL, PORT ELIZABETH, 6211 PORT ELIZABETH AND

DISTRICTS TAXI ASSOCIATION

4) not available New OL

5) 1 x 15 (Seating) Gazette Number: GGECWD237 (13 Nov 2015) 6) PORT ELIZABETH AND DISTRICTS TAXI ASSOCIATION 801 CORNER HOUSE, MAIN STREET, PORT ELIZABETH,

- 7.1.) Proposed List of Routes
- 7.1.1.) Minibus taxi-type service
- 7.1.1.1. Griffin Street Taxi Rank (Port Elizabeth) (Origin), Humansdorp (Destination) ecbrcwd062(320AG931008810045366)From Griffin Str taxi rank Holland Str into Govan Mbeki Ave onto Settlers Freeway, onto N2 via R330 to Hankey Main Rd taxi rank (pick up & drop off) proceed R330 to Meerblock taxi rank, Jeffreys Bay (pick up & drop off) back onto R330 onto R102 to Humansdorp taxi rank (pick up & drop off) and return via R102 onto N2 to Griffen Str taxi rank, Port Elizabeth.
- 7.1.1.2. NU6 Motherwell (Nelson Mandela Rural) (Origin), Griffin Street Taxi Rank (Port Elizabeth) (Destination) ecbrcwd038(3209UR320AG900045315)From NU6 taxi rank, Weza Str, Motherwell into Nzunga Str onto M17 into old Grahamstown Rd through Swartkops, onto N2 freeway through to Griffen Str taxi rank and return via M17 into Nzunga Str into Weza Str into Nyara str into Kaulela Str into Tyityaba Str into Nkcembe Str to Xhama str taxi rank, N12, Motherwell.
- 7.1.1.3. MKWENKWE (KwaDwesi) (Origin), Griffin Street Taxi Rank (Port Elizabeth) (Destination) ecbrcwd046(332EVB320AG900045349)From Mkwenkwe str taxi rank, Kwadwesi along Mkwenkwe str cross Uitenhage rd into Ralo str into Bethelsdorp rd into Uitenhage rd into Commercial rd into Govan Mbeki Ave into Griffen str taxi rank and return via the same route.
- 7.1.1.4. GOVAN MBEKI (PE-Central) (Origin), UPE (Urban) (Nelson Mandela Rural) (Destination) ecbrcwd042(332AG83209UN00045342)From Griffen str taxi rank, Holland Str into Govan Mbeki Ave onto Settlers freeway into Humewood Dr into 2nd Ave into College Campus, into 3rd Ave into Erasmus dr into Admirelity Dr into University Drive and turn at UPE Entrance and return via the same route.
- 7.1.1.5. NJOLI (Kwazakhele) (Origin), Durban Metro (Destination) ecbrcwd056(332GEE21004R10045359)From Singlemen's Quarters taxi rank, Njoli Rd, Kwazakhele into Ntshekisa Str into Ferguson Rd into old Grahamstown rd onto N2 via Nanaga via Grahamstown via Peddie via King William's Town via Komga via Butterworth (drop off) via Idutywa (drop off), via Umtata Main rank, York rd (drop off & pick up) via Qumbu (drop off) via Mount Frere via Mount Ayliff via Kokstad via Hardin via Port Shepstone via Empangeni to Beria Str taxi rank, Durban (pick up & drop off) and return via the same route.
- 7.1.1.6. NJOLI (Kwazakhele) (Origin), Engcobo (Destination) ecbrcwd058(332GEE31005D10045362)From Singlemen's Quarters taxi rank, Njoli rd, Kwazakhele into Ntshekisa Str into Ferguson Rd into old Grahamstown Rdn into Baxter Rd into Burman Rd onto N2 via Nanaga via Grahamstown, via Fort Beaufort via Seymour via Whittlesea via Queenstown via Cofimvaba to Engcobo High str taxi rank (pick up & drop off) and return via the same route.
- 7.1.1.7. Njoli Square (Nelson Mandela Rural) (Origin), Griffin Street Taxi Rank (Port Elizabeth) (Destination) ecbrcwd021(3209UO320AG900045298)From Njoli Square, Kwazakhele along Njoli Rd into Ntshekisa Str into

Govan Mbeki Ave to Griffen Str Taxi Rank and return via Holland Str into Govan Mbeki Ave onto Settlers Freeway into Burman Road into Old Grahamstown Rd into Ferguson via Mendi Rd into Ngesi str into Ntshekisa Rd into Njoli Road to Njoli Square, Kwazakhele.

- 7.1.1.8. KwaNoxolo (Nelson Mandela Rural) (Origin), Korsten (Nelson Mandela Rural) (Destination) ecbrcwd031(3200793200CY00047119)From KwaNoxolo Township taxi rank into old Uitenhage Rd through Kleinskool, into Main Rd, Missionvale, into Main Rd, Algoa Park into Chase Str into Standford Rd into Durban Rd taxi rank, Korsten and return via the same route
- 1) AOECWDLB11172) Daniel John Grootboom 65051751680893) 2 STENT ROAD, KENSINGTON, PORT ELIZABETH, 6059 NORWICH LONG DISTANCE TAXI 43 ASSOCIATION

New OL

5) 1 x 15 (Seating)

- 6) NORWICH LONG DISTANCE TAXI ASSOCIATION PO BOX Gazette Number: GGECWD237 (13 Nov 2015) 22078, MAIN STREET, PORT ELIZABETH, 6001
- 7.1.) Proposed List of Routes
- 7.1.1.) Minibus taxi-type service
- 7.1.1.1. Norwich (Nelson Mandela Rural) (Origin), Forest Hill (Nelson Mandela Rural) (Destination) ecbrcwd193(3209UM3200CR00045580)From Norwich rank along Strand Street into Walmer Boulevard into Mitchell Str, along Forest Hill Drive until end at bus shelters and return via the same route.

- 7.1.1.2. Norwich (Nelson Mandela Rural) (Origin), Uitenhage (Destination) ecbrcwd194(3209UM3100L900045581)From Norwich rank along Strand Street into Russell Rd, into Govan Mbeki Ave, Along Commercial Rd, into Uitenhage Rd, into Dyke Rd, into Old Uitenhage Rd, into Constitution rank, Uitenhage and return via the same route.
- 7.1.1.3. Norwich (Nelson Mandela Rural) (Origin), UPE (Urban) (Nelson Mandela Rural) (Destination) ecbrcwd191(3209UM3209UN00045578)From Norwich rank along Strand Str into Humewood Dr into Admirelity Dr into University dr and turn into rank at UPE and return via the same route.
- 7.1.1.4. Norwich (Nelson Mandela Rural) (Origin), UPE (Urban) (Nelson Mandela Rural) (Destination) ecbrcwd192(3209UM3209UN00045579)From Norwich rank along Strand Str into Humewood Dr right on 2nd Avenue, into College Campus into 3rd Avenue, into Erasmus Dr into Admirelity Dr into University Dr turn into rank at UPE and return via the same route.
- 7.1.1.5. Norwich (Nelson Mandela Rural) (Origin), Seaview (Seaview) (Destination) ecbrcwd195(3209UM32001J00045583)From Norwich rank along Strand Str into M9 into Walmer Boulevard into Fifth Ave, into Villiers Rd into Sixth Ave into Main Rd (Walmer) into 17th Ave into Harold Str (Charlo) into Walter Rd into Buffelsfontein Rd (Mount Pleasant) into Seaview Rd into Old Seaview Road Bus shelters and return via the same route.
- 7.1.1.6. Norwich (Nelson Mandela Rural) (Origin), Missionvale (Nelson Mandela Rural) (Destination) ecbrcwd196(3209UM32007W00045584)From Norwich rank along Strand Str into Russell Rd into Govan Mbeki Ave into
 Uitenhage Rd into Commercial Rd into Uitenhage Rd into Dyke Rd into Rottingdean Rd into St. Leonards Rd into Dyke
 Road into Old Bethelsdorp Rd into Old Uitenhage Rd (Missionvale) to bus shelters at Vista University and return via the
 same route.
- 7.1.1.7. Norwich (Nelson Mandela Rural) (Origin), Greenacres (Nelson Mandela Rural) (Destination) ecbrcwd197(3209UM3209PF00045585)From Norwich rank along Strand Str into Baakens str into Whites str into Rink str into Cape rd into Hospitaal str into Buckingham str into Mount rd into Cape rd into Greyville str into Rink str to Greenacres taxi rank and return via the same route.
- 7.1.1.8. Norwich (Nelson Mandela Rural) (Origin), Walmer (Nelson Mandela Rural) (Destination) ecbrcwd198(3209UM3200CH00045586)From Norwich rank along Strand Str into Baakens str into Whites str into Rink str into Cape rd into William Moffet rd into Walmer main rd into 6th ave into De Villiers str into 5th ave into Hugh rd into Walmer rd onto M9 into Strand str to Norwich taxi rank.
- 7.1.1.9. Norwich (Nelson Mandela Rural) (Origin), Cape Town CBD (City of Cape Town) (Destination) ecbrcwd199(3209UM4209SS10045588)From Norwich Taxi Rank into Strand Str into Victoria Quay, into Manchester Str,
 into Govan Mbeki Ave into Mount Rd onto the N2, via Humansdorp Taxi Rank (drop off & pick up) via the New Horizons
 taxi rank, Plettenberg Bay (drop off & pick up) via Knysna Taxi Rank in Nelson Street (drop off & pick up) via Norwich
 Taxi Rank, St. Marks Square, George (pick up & drop off) via Mossel Bay Taxi rank in Bill Jeffrey Dr (pick up & drop off)
 to Belhar taxi rank on the corner of Alabama & Hanover Str, Cape Town (pick up & drop off) and return via the same
- 7.1.1.1 Norwich (Nelson Mandela Rural) (Origin), Cape Town CBD (City of Cape Town) (Destination) ecbrcwd200(3209UM4209SS10045590)From Norwich taxi rank into Strand Str into Victoria Quay, into Manchester Str, into Govan Mbeki Ave into Mount Rd, onto the N2 via Kareedouw (pick up & drop off) via Canvada Str bus shelters, Joubertina (pick up & drop off) via Krakeel via Louterwater (pick up & drop off) via Misgund (pick up & drop off) via Haarlem (pick up & drop off) via Avontuur (pick up & drop off) via Uniondale (R62) (pick up & drop off) via De Rust (R339) (pick up & drop off) via Dysselsdorp (N12) via Springbok Avenue Circle, Oudtshoorn (pick up & drop off) via Calitzdorp (R62) via Ladismith via Barrydale via Montagu via Ashton (N15) via Robertson via Worcester (N1) via Paarl to Belhar taxi rank on the corner of Alabama & Hanover Str, Cape Town (pick up & drop off) and return via the same route.
- 7.1.1.1 Norwich (Nelson Mandela Rural) (Origin), Aberdeen (Destination) ecbrcwd201(3209UM31000110045591)From Norwich Taxi Rank into Strand Str into Victoria Quay, into Manchester Str, into Govan Mbeki Aven into Commercial Rd into Uitenhage Rd via Constitution taxi rank, Uitenhage (pick up & drop off) via Glenconnor (R75) via Springbok Str, Jansenville (pick up & drop off) via taxi rank on corner of Narsing & Snowdrop Str, Graaff-Reinet (pick up & drop off) via the N9 to Jones Str, Aberdeen (pick up & drop off) and return via the same route.
- 7.1.1.1 Norwich (Nelson Mandela Rural) (Origin), Middelburg EC (Destination) ecbrcwd202(3209UM3100DM10045592)From Norwich Taxi Rank into Strand Str into Victoria Quay into Manchester Str, into Govan Mbeki Ave via Uitenhage Rd to Despatch, Constitution taxi rank, Uitenhage (pick up & drop off), Glenconnor (R75), via Springbok Str, Jansenville (pick up & drop off) via taxi rank on corner of Narsing & Snowdrop Str, Graaff-Reinet (pick up & drop off) onto N9 to Middelburg Station (pick up & drop off) and return via the same route.
- 7.1.1.1 Norwich (Nelson Mandela Rural) (Origin), Cradock (Destination) ecbrcwd203(3209UM31003H10045594)From Norwich Taxi Rank into Strand Str into Victoria Quay into Manchester Str, into Govan Mbeki Ave onto N2 via Colchester, via Paterson rank (pick up & drop off), via Cookhouse Station (pick up & drop off) via Norwich Long Distance Taxi Rank, Francis Str, Somerset East (pick up & drop off) to Beeren Str taxi rank, Cradock (pick up & drop off) and return via the same route.

- 7.1.1.1 Norwich (Nelson Mandela Rural) (Origin), East London Taxi City Rank (Destination) ecbrcwd204(3209UM30013F10045595)From Norwich Taxi Rank into Strand Str into Victoria Quay into Manchester Str, into Govan Mbeki Ave, onto N2 north via Colchester, Grahamstown, Peddie, King William's Town to East London City Taxi Rank (drop off only) and return via the same route.
- 7.1.1.1 Norwich (Nelson Mandela Rural) (Origin), East London Taxi City Rank (Destination) ecbrcwd205(3209UM30013F10045596)From Norwich Taxi Rank into Strand Str into Victoria Quay into Manchester Str, into Govan Mbeki Ave, onto N2 north via Colchester, Alexandria, Port Alfred to East London City Taxi Rank (drop off only) and return via the same route.
- 1) AOECWDLB11172) ZALISILE MATYEKE 7506065720087
- 3) PO BOX 6140, GRAHAMSTOWN, GRAHAMSTOWN, 6139 GRAHAMSTOWN UNCEDO SERVICE TAXI ASSOCIATION

- 4) not available New OL
- 5) 1 x 8 (Seating)
- 6) GRAHAMSTOWN UNCEDO SERVICE TAXI ASSOCIATION Gazette Number: GGECWD237 (13 Nov 2015) P O BOX 140, GRAHAMSTOWN, GRAHAMSTOWN, 6140

- 7.1.) Proposed List of Routes
- 7.1.1.) Minibus taxi-type service
- 7.1.1.1. Grahamstown (Origin), Grahamstown (Destination) ecbrcwd422(31006E31006E00045869)1. From Extension 6, 8 and 9 Joza Township taxi ranks via Sonny Str into Vellem Str, Nompondo Str down Mandela Str into Albert Str down Raglan and Beaufort Str into Hill Str or Bathurst Str into High Str into Somerset Str - up Cradock Rd to upside Army Base and back down Cradock Rd through Howick Str into Constitution and up Milner Str to Settlers Hospital and back into Bathurst Str into Baufort Str into Raglan Rd up N2 into Ncame Str into Sonny Str to Extension 6, 8 and 9 Joza Township taxi rank.

From Extension 6, 8 and 9 Joza Township taxi rank via Sonny Str into Vellem,

Nompondo Str through Mandela and Albert Str into Raglan Road through Beaufort into Hill Str or Bathurst Str into High into Somerset Str via Constitution Str into Milner Str via Settlers Hospital and back up Ilchester down Taunton Rd and back down Templeton Drive into Park Rd into Caldicott into Albany Road into Fitchat Str via Mandela to Joza route and return via the same route.

- From OK-Checkers taxi rank in High Str via Bathurst or Hill Str down Beaufort Str, Raglan Rd into Albert Str up Mandela Str down Ncame Str to Extension 7, 8 and 9 Joza Township taxi ranks and return via the same route.
- From Shoprite Taxi rank into Market Str into York Str down Beaufort Str joining Raglan Rd through Mandela Str and Sonny via Extension 5 to Extension 7, 8 and 9 Joza Township taxi rank and return via the same route.

From Shoprite Taxi rank down Market Str into York Str down Beaufort Str - Raglan Road into Albert Str up Victoria Road to Hlalani Location pass Lombo Str into Mandela Str via Xolani Location and return into "O" Str through Mandela Str to Shoprite Taxi rank and return.

- From Queen Str Sheltered Taxi rank into Link Str though Beaufort Str and up Raglan Rd through N2 National Road into Ncame Str into Sonny Str via Extension 5 to Extension 6 and return via the same route.
- 7.1.1.2. Grahamstown (Origin), Khayelitsha (Khayelitsha) (Destination) ecbrcwd423(31006E4200P910045870)From Uncedo Taxi rank, upper Raglan Rd down Raglan Rd then straight up Beaufort Str and then turn onto N2 then turn via Motherwell or down Daku Rd taxi rank, Port Elizabeth (drop off & pick up) again up Daku Rd then turn Struandale Rd then turn Ntshekisa Rd then turn Uitenhage Rd then turn right Cape Rd then onto the N2 via Humansdorp to Skosana Taxi rank, Plettenberg Bay (pick up & drop off) via Nelson Str, Knysna to Cradock Str Taxi Rank, George (drop off & pick up) to taxi rank in Bill Jeffrey Drive, Mosselbay (pick up & drop off) via Riversdale, River Sonderend, via Swellendam, Caledon, Grabouw, Somerset West then to Khayelitsha taxi rank, Cape Town (pick up & drop off) and return via the same route.
- 7.1.1.3. Grahamstown (Origin), Durban Metro (Destination) ecbrcwd424(31006E21004R10045871)From Uncedo Taxi Rank upper Raglan Rd up Raglan Rd then M2 via Peddie Taxi rank (drop off & pick up) via King William's Town Market Square taxi rank (drop off & pick up) via Komga via Butterworth, Grubb Street taxi rank (drop off & pick up) then via Idutywa then to Umtata, Eagle Str taxi rank (drop off & pick up) then to Qumba via Mount Frere, via Mount Ayliff via Kokstad, via Hardin Port Shepstone to Swintin Str taxi rank next to Walmer Hostel, Durban (drop off & pick up) and return via the same route.
- 7.1.1.4. Grahamstown (Origin), Kwazakhele (Nelson Mandela Rural) (Destination) ecbrcwd425(31006E3200DA10045872)From Uncedo taxi rank upper Raglan Rd, down Raglan Rd joining Beaufort Str via Shoprite Local Taxi rank (pick up) up George Str onto N2 via Bathurst Taxi Rank (George Str) (drop off & pick up) via Port Alfred Taxi rank (drop off & pick up) and onto R72 via Kenton on Sea taxi rank (drop off & pick up) then onto R72 then turn left via Ncanara onto N2, then down Daku Rd to Njoli Square taxi rank, Kwazakhele, Port Elizabeth (drop off & pick up) and return via the same route.
- 7.1.1.5. Grahamstown (Origin), Queenstown (Destination) ecbrcwd426(31006E3100HT10045873)From Uncedo taxi rank, upper

Raglan Rd, onto N2, onto R67, onto R63 via Fort Beaufort, Camble Str taxi rank (drop off & pick up) and turn Camble Str and onto R67 Alice Taxi rank (drop off & pick up) and return through R67 then Camble Str then onto R67 via Seymour Taxi Rank (drop off & pick up) via Whittlesea Taxi Rank (drop off & pick up) to Victoria Rd Taxi Rank, Queenstown (drop off & pick up) and return via the same route.

- 7.1.1.6. Grahamstown (Origin), Johannesburg Other (Johannesburg South) (Destination) ecbrcwd427(31006E12059J10045874)From Uncedo Taxi Rank upper Raglan Rd, then onto N2 onto R67, onto R63 via Fort Beaufort Camble Str taxi rank (drop off & pick up) turn Camble Str, onto R67 to Alice Taxi rank (drop off & pick up) and return through R67 then Camble Str, join R67 via Seymour Taxi Rank (drop off & pick up) and via Whittlesea Taxi rank (drop off & pick up) to Queenstown turn onto N6 via Aliwal North via Boxville via Smithfield via Reddersburg then via Bloemfontein via Kroonstad via Ventersburg to Johannesburg Park Station Taxi Rank (drop off & pick up) and return via the same route
- 1) AOECWDLB11172) V.E. MNTANGA 7810045256083
- 3) 170 MGWANQA STREET, MOTHERWELL, PORT ELIZABETH, 6001 PORT ELIZABETH AND DISTRICTS TAXI ASSOCIATION 5) 1 x 15 (Seating)

- 4) not available New OL
- 6) PORT ELIZABETH AND DISTRICTS TAXI ASSOCIATION 801 CORNER HOUSE, MAIN STREET, PORT ELIZABETH, 6001
- Gazette Number: GGECWD237 (13 Nov 2015)

- 7.1.) Proposed List of Routes
- 7.1.1.) Minibus taxi-type service
- 7.1.1.1. Njoli Square (Nelson Mandela Rural) (Origin), Griffin Street Taxi Rank (Port Elizabeth) (Destination) ecbrcwd021(3209UO320AG900045298)From Njoli Square, Kwazakhele along Njoli Rd into Ntshekisa Str into Commercial Rd,
 Govan Mbeki Ave to Griffen Str Taxi Rank and return via Holland Str into Govan Mbeki
 Ave and Settlers Fronzes into Ruman Read into Old Crahamstown Rd into Forguson
 - Ave onto Settlers Freeway into Burman Road into Old Grahamstown Rd into Ferguson via Mendi Rd into Ngesi str into Ntshekisa Rd into Njoli Road to Njoli Square,Kwazakhele.
- 7.1.1.2. NGONYAMA (Motherwell) (Origin), Uitenhage (Destination) ecbrcwd059(332KSP3100L900045363)From Ngxungxu taxi rank, NU1, Ngonyama str, Motherwell along Ngoyama str into Maku rd into Addo rd onto M20 onto M6 Despatch rd into Durban rd taxi rank, Uitenhage (pick up & drop off) and return via the same route.
- 7.1.1.3. Griffin Street Taxi Rank (Port Elizabeth) (Origin), East London (Destination) ecbrcwd055(320AG931004U10045358)From Griffen Str taxi rank Holland Str into Govan Mbeki Avenue onto Settlers Freeway, N2 north via Colchester, via Grahamstown, via Beaufort Street taxi rank (drop off) via Peddie taxi rank (drop off) to Cathcart Str taxi rank, King William's Town (pick up & drop off) proceed onto N2 to Mdantsane, Qumza High Way taxi rank, East London (pick up & drop off) and return via the same route.
- 7.1.1.4. GOVAN MBEKI (PE-Central) (Origin), UPE (Urban) (Nelson Mandela Rural) (Destination) ecbrcwd042(332AG83209UN00045342)From Griffen str taxi rank, Holland Str into Govan Mbeki Ave onto Settlers freeway into Humewood Dr into 2nd Ave into College Campus, into 3rd Ave into Erasmus dr into Admirelity Dr into University Drive and turn at UPE Entrance and return via the same route.
- 7.1.1.5. XHAMA (Motherwell) (Origin), Griffin Street Taxi Rank (Port Elizabeth) (Destination) ecbrcwd040(3328W2320AG900045340)From Xhama Str taxi rank, NU12, Motherwell into Nkcembe str into Ngedle str into Addo rd onto N2 Freeway (Settlers) via Russell rd to Griffen str taxi rank and return via the same route.
- 7.1.1.6. Motherwell (Nelson Mandela Rural) (Origin), DURBAN (Korsten) (Destination) ecbrcwd039(3200JS332AQQ00045316)From NU1 taxi rank, Motherwell along Ngonyama str into Maku rd into Addo rd onto N2 Freeway into Kempston rd into Durban rd taxi rank, Korsten and return via Kempston rd, N2, Addo rd, onto M17 into Tyinirha str into Ngonyama str to NU6 taxi rank.
- 7.1.1.7. NU6 Motherwell (Nelson Mandela Rural) (Origin), Griffin Street Taxi Rank (Port Elizabeth) (Destination) ecbrcwd038(3209UR320AG900045315)From NU6 taxi rank, Weza Str, Motherwell into Nzunga Str onto M17 into old Grahamstown Rd through Swartkops, onto N2 freeway through to Griffen Str taxi rank and return via M17 into Nzunga Str into Weza Str into Nyara str into Kaulela Str into Tyityaba Str into Nkcembe Str to Xhama str taxi rank, N12, Motherwell.
- 7.1.1.8. Griffin Street Taxi Rank (Port Elizabeth) (Origin), Humansdorp (Destination) ecbrcwd062(320AG931008810045366)From Griffin Str taxi rank Holland Str into Govan Mbeki Ave onto Settlers Freeway, onto N2 via R330 to Hankey Main Rd taxi rank (pick up & drop off) proceed R330 to Meerblock taxi rank, Jeffreys Bay (pick up & drop off) back onto R330 onto R102 to Humansdorp taxi rank (pick up & drop off) and return via R102 onto N2 to Griffen Str taxi rank, Port Elizabeth.

- 1) AOECWDLB11172) Mabhelandile Mjekula 7512225335089 3) 11024 Mahambehlala Street, KwaZakhele, Port
 - Elizabeth, 6205 PORT ELIZABETH AND DISTRICTS TAXI ASSOCIATION

- 4) not available New OL
- 6) PORT ELIZABETH AND DISTRICTS TAXI ASSOCIATION 801 CORNER HOUSE, MAIN STREET, PORT ELIZABETH,
- 5) 1 x 15 (Seating) Gazette Number: GGECWD237 (13 Nov 2015)

- 7.1.) Proposed List of Routes
- 7.1.1.) Minibus taxi-type service
- 7.1.1.1. Griffin Street Taxi Rank (Port Elizabeth) (Origin), Humansdorp (Destination) ecbrcwd062(320AG931008810045366)From Griffin Str taxi rank Holland Str into Govan Mbeki Ave onto Settlers Freeway, onto N2 via R330 to Hankey Main Rd taxi rank (pick up & drop off) proceed R330 to Meerblock taxi rank, Jeffreys Bay (pick up & drop off) back onto R330 onto R102 to Humansdorp taxi rank (pick up & drop off) and return via R102 onto N2 to Griffen Str taxi rank, Port Elizabeth.
- 7.1.1.2. Zwide (Nelson Mandela Rural) (Origin), Griffin Street Taxi Rank (Port Elizabeth) (Destination) ecbrcwd033(3200D8320AG900045310)From Lamani taxi rank, Koyana str, Zwide along Koyana Str into Spondo Str into Uitenhage Rd into Commercial Rd into Govan Mbeki Ave into Griffen Str taxi rank and return via the same route.
- 7.1.1.3. Zwide (Nelson Mandela Rural) (Origin), DURBAN (Korsten) (Destination) ecbrcwd034(3200D8332AQQ00045311)From Lamani taxi rank, Koyana str, Zwide along Koyana Str into Spondo Str into Uitenhage Rd into Chase Str into Keeton Str into Lindsay Rd into Standford Rd into Durban Rd taxi rank, Korsten and return via the same route.
- 7.1.1.4. GUNGULUZA (New Brighton) (Origin), DURBAN (Korsten) (Destination) ecbrcwd036(332IXY332AQQ00045313)From Gunguluza Str taxi rank, New Brighton along Tshangane Str into Moduka Str into Ntshekisa Str into Chase Str into Keeton Str into Lindsay Rd into Standford Rd into Durban Rd taxi rank, Korsten and return via the same route.
- 7.1.1.5. GUNGULUZA (New Brighton) (Origin), Griffin Street Taxi Rank (Port Elizabeth) (Destination) ecbrcwd037(332IXY320AG900045314)From Gunguluza Str taxi rank, New Brighton along Tshangan Str into Moduka Str into Ntshekisa Str into Commercial Rd. into Govan Mbeki Ave into Griffen Str taxi rank and return via the Settlers freeway, via Burman Rd into old Grahamstown Rd into Ferguson Rd into Avenue A to Guguluza Street taxi rank.
- 7.1.1.6. NU6 Motherwell (Nelson Mandela Rural) (Origin), Griffin Street Taxi Rank (Port Elizabeth) (Destination) ecbrcwd038(3209UR320AG900045315)From NU6 taxi rank, Weza Str, Motherwell into Nzunga Str onto M17 into old Grahamstown Rd through Swartkops, onto N2 freeway through to Griffen Str taxi rank and return via M17 into Nzunga Str into Weza Str into Nyara str into Kaulela Str into Tyityaba Str into Nkcembe Str to Xhama str taxi rank, N12, Motherwell.
- 7.1.1.7. KwaNoxolo (Nelson Mandela Rural) (Origin), Griffin Street Taxi Rank (Port Elizabeth) (Destination) ecbrcwd032(320079320AG900045309)From KwaNoxolo Township taxi rank into old Uitenhage Rd through Kleinskool, Main Rd, Missionvale into Uitenhage Rd into Commercial Rd, into Govan Mbeki Ave into Griffen Str taxi rank and return via Holland str onto Settlers Freeway into Commercial Rd into Uitenhage Rd, Main Rd, Missionvale, Kleinskool to KwaNoxolo taxi rank.
- 7.1.1.8. Motherwell (Nelson Mandela Rural) (Origin), DURBAN (Korsten) (Destination) ecbrcwd039(3200JS332AQQ00045316)From NU1 taxi rank, Motherwell along Ngonyama str into Maku rd into Addo rd onto N2 Freeway into Kempston rd into Durban rd taxi rank, Korsten and return via Kempston rd, N2, Addo rd, onto M17 into Tyinirha str into Ngonyama str to NU6 taxi rank.
- 7.1.1.9. GOVAN MBEKI (PE-Central) (Origin), UPE (Urban) (Nelson Mandela Rural) (Destination) ecbrcwd041(332AG83209UN00045341)From Griffen str taxi rank, Holland Str into Govan Mbeki Ave onto Settlers Freeway into Humewood Dr into Admirelity Dr into University Dr and turn at UPE Entrance and return via the same route.
- 7.1.1.1 GOVAN MBEKI (PE-Central) (Origin), UPE (Urban) (Nelson Mandela Rural) (Destination) ecbrcwd042(332AG83209UN00045342)From Griffen str taxi rank, Holland Str into Govan Mbeki Ave onto Settlers freeway into Humewood Dr into 2nd Ave into College Campus, into 3rd Ave into Erasmus dr into Admirelity Dr into University Drive and turn at UPE Entrance and return via the same route.
- 7.1.1.1 Griffin Street Taxi Rank (Port Elizabeth) (Origin), Forest Hill (Nelson Mandela Rural) (Destination) ecbrcwd043(320AG93200CR00045346)From Griffen Str taxi rank, Holland Str into Govan Mbeki Ave onto Settlers freeway into Walmer Boulevard into Mitchell Str into Forest Hill Dr until end at shelters and return via the same route.
- Griffin Street Taxi Rank (Port Elizabeth) (Origin), Mount Pleasant B(Urban) (Nelson Mandela Rural) (Destination) ecbrcwd044(320AG93209US00045347)From Griffen Str taxi rank, Holland Str into Govan Mbeki Ave onto Settlers freeway into Walmer Boulevard into 5th Ave into Villiers Rd into 6th Ave into Main Road (Walmer) into William Moffat Str into Harold Str (Charlo) into Walter Rd into Buffelsfontein Rd (Mount Pleasant) into Athlone Str into Cyrill Str taxi rank and return via High Str same route or Buffelsfontein, Walmer Boulevard, onto Settlers freeway, Strand Str to Griffen Str taxi rank.

- 7.1.1.1 Griffin Street Taxi Rank (Port Elizabeth) (Origin), Walmer (Nelson Mandela Rural) (Destination) ecbrcwd045(320AG93200CH00045348)From Griffen Str taxi rank, Holland Str into Govan Mbeki Ave into Russell Rd via Cape Rd into Target Kloof Str into River Rd into 8th Ave into Main Road (Walmer) into 9th Ave cross Heugh Rd into Fountain Str to Fountain Str taxi rank and return via the same route, or via Heugh Rd into 6th Ave into Target Kloof, into Cape Rd, Russell Rd to Griffen Str taxi rank.
- 7.1.1.1 MKWENKWE (KwaDwesi) (Origin), Griffin Street Taxi Rank (Port Elizabeth) (Destination) ecbrcwd046(332EVB320AG900045349)From Mkwenkwe str taxi rank, Kwadwesi along Mkwenkwe str cross Uitenhage rd into Ralo str into Bethelsdorp rd into Uitenhage rd into Commercial rd into Govan Mbeki Ave into Griffen str taxi rank and return via the same route.
- 7.1.1.1 MKWENKWE (KwaDwesi) (Origin), DURBAN (Korsten) (Destination) ecbrcwd047(332EVB332AQQ00045350)From Mkwenkwe str taxi rank, Kwadwesi along Mkwenkwe str cross Uitenhage rd into Ralo str into Bethelsdorp rd into Uitenhage rd into Chase str into Keeton str into Lindsay rd into Standford rd into Durban rd taxi rank, Korsten and return via the same route.
- 7.1.1.1 DURBAN (Korsten) (Origin), St. Albans Prison (Nelson Mandela Rural) (Destination) ecbrcwd048(332AQQ32001000045351)From Durban rd taxi rank, Korsten into Kempston rd into Bird Dr into Cape Rd to St. Albans Prison taxi rank and return via the same route.
- 7.1.1.1 MBEKI (New Brighton) (Origin), Griffin Street Taxi Rank (Port Elizabeth) (Destination) ecbrcwd049(332GQT320AG900045352)From Zinyoka taxi rank, Mbeki rd along Mbeki rd into Gxilishe str into Uitenhage rd into Livingstone rd into Uitenhage rd into Commercial rd int Govan Mbeki ave into Griffen str taxi rank and return via the same route.
- 7.1.1.1 MBEKI (New Brighton) (Origin), DURBAN (Korsten) (Destination) ecbrcwd050(332GQT332AQQ00045353)From Zinyoka taxi rank, Mbeki rd along Mbeki rd into Gxilishe str into old Uitenhage rd through Missionvale into Main rd, Algoa Park into Chase str into Standford rd into Durban Rd taxi rank. Korsten and return via the same route.
- 7.1.1.1 Njoli Square (Nelson Mandela Rural) (Origin), KwaDwesi (Nelson Mandela Rural) (Destination) ecbrcwd051(3209UO32007U00045354)From Njoli Square taxi rank, Kwazakhele along Njoli Rd into Koyana Str into Ralo Str cross Uitenhage Rd into Mkwenkwe Str into Asrayi Str into Mhlolokotshane Str into Mkwenkwe Str taxi rank and return via the same route.
- 7.1.1.2 Soweto-on-Sea (Nelson Mandela Rural) (Origin), Motherwell (Nelson Mandela Rural) (Destination) ecbrcwd052(3200D93200JS00045355)From Soweto taxi rank, Johnson Rd, Zwide along Johnson Road into Konga Str into Qeqe Str into Salamntu Str into Daku Rd, onto M17, into Nzunga Str into Ngonyama Str taxi rank, Motherwell and return via the same route.
- 7.1.1.2 Motherwell (Nelson Mandela Rural) (Origin), Griffin Street Taxi Rank (Port Elizabeth) (Destination) ecbrcwd054(3200JS320AG900045357)From Ngonyama taxi rank, Motherwell into Ngonyama Rd into Maku Rd into Addo Rd onto N2 to Griffen Str taxi rank and return via the same route.
- 7.1.1.2 Griffin Street Taxi Rank (Port Elizabeth) (Origin), East London (Destination) ecbrcwd055(320AG931004U10045358)From Griffen Str taxi rank Holland Str into Govan Mbeki Avenue onto Settlers Freeway, N2 north via Colchester, via Grahamstown, via Beaufort Street taxi rank (drop off) via Peddie taxi rank (drop off) to Cathcart Str taxi rank, King William's Town (pick up & drop off) proceed onto N2 to Mdantsane, Qumza High Way taxi rank, East London (pick up & drop off) and return via the same route.
- 7.1.1.2 NGONYAMA (Motherwell) (Origin), Kirkwood (Destination) ecbrcwd060(332KSP31009Q10045364)From Ngxungxu taxi rank, NU1, Ngonyama str, Motherwell along Ngoyama str into Maku rd into Addo rd into Nomathamsanqa Township taxi rank, Addo (pick up & drop off) and proceed to Hoof Str taxi rank, Kirkwood (pick up & drop off) and return via the same route.
- 7.1.1.2 NGONYAMA (Motherwell) (Origin), Alicedale (Destination) ecbrcwd061(332KSP31000C10045365)From Ngxungxu taxi rank, NU1, Ngonyama str, Motherwell along Ngoyama str into Maku rd into Addo rd onto N2 via Paterson (pick up & drop off) proceed to taxi rank in Matthew Str, Alicedale (pick up & drop off) and return via the same route.
- 7.1.1.2 NJOLI (Kwazakhele) (Origin), Engcobo (Destination) ecbrcwd058(332GEE31005D10045362)From Singlemen's Quarters taxi rank, Njoli rd, Kwazakhele into Ntshekisa Str into Ferguson Rd into old Grahamstown Rdn into Baxter Rd into Burman Rd onto N2 via Nanaga via Grahamstown, via Fort Beaufort via Seymour via Whittlesea via Queenstown via Cofimvaba to Engcobo High str taxi rank (pick up & drop off) and return via the same route.
- 7.1.1.2 NGONYAMA (Motherwell) (Origin), Uitenhage (Destination) ecbrcwd059(332KSP3100L900045363)From Ngxungxu taxi rank, NU1, Ngonyama str, Motherwell along Ngoyama str into Maku rd into Addo rd onto M20 onto M6 Despatch rd into Durban rd taxi rank, Uitenhage (pick up & drop off) and return via the same route.
- 7.1.1.2 NJOLI (Kwazakhele) (Origin), Durban Metro (Destination) ecbrcwd056(332GEE21004R10045359)From Singlemen's Quarters taxi rank, Njoli Rd, Kwazakhele into Ntshekisa Str into Ferguson Rd into old Grahamstown rd onto N2 via

Nanaga via Grahamstown via Peddie via King William's Town via Komga via Butterworth (drop off) via Idutywa (drop off), via Umtata Main rank, York rd (drop off & pick up) via Qumbu (drop off) via Mount Frere via Mount Ayliff via Kokstad via Hardin via Port Shepstone via Empangeni to Beria Str taxi rank, Durban (pick up & drop off) and return via the same route.

7.1.1.2 Njoli Square (Nelson Mandela Rural) (Origin), Griffin Street Taxi Rank (Port Elizabeth) (Destination) - ecbrcwd021(3209UO320AG900045298)From Njoli Square, Kwazakhele along Njoli Rd into Ntshekisa Str into Commercial Rd,

Govan Mbeki Ave to Griffen Str Taxi Rank and return via Holland Str into Govan Mbeki Ave onto Settlers Freeway into Burman Road into Old Grahamstown Rd into Ferguson via Mendi Rd into Ngesi str into Ntshekisa Rd into Njoli Road to Njoli Square,Kwazakhele.

- 7.1.1.2 Seyisi Square (Nelson Mandela Rural) (Origin), Griffin Street Taxi Rank (Port Elizabeth) (Destination) ecbrcwd023(3209UP320AG900045300)From Seyisi Square taxi rank, Kwazakhele along Seyisi Str into Maqanda Str into
 Moduka Str into Ntshekisa Str into Commercial Rd into Govan Mbeki Ave to Griffin Str taxi rank and return via Holland Str
 into Govan Mbeki Ave onto Settlers Freeway into Burman Road into Old Grahamstown Rd into Ferguson Rd into Ave A
 into Tshangana Str into Maqanda Str into Seyisi Square taxi rank.
- 7.1.1.3 Seyisi Square (Nelson Mandela Rural) (Origin), DURBAN (Korsten) (Destination) ecbrcwd024(3209UP332AQQ00045301)From Seyisi Square taxi rank, Kwazakhele along Seyisi Str into Maqanda Str into Moduka Str into Ntshekisa Str into Chase Str into Keeton Str into Rd into Standford Rd into Durban Road taxi rank, Korsten and return via the same route.
- 7.1.1.3 Soweto-on-Sea (Nelson Mandela Rural) (Origin), Griffin Street Taxi Rank (Port Elizabeth) (Destination) ecbrcwd025(3200D9320AG900045302)From Soweto taxi rank, Johnson Rd, Zwide along Johnson Rd into Koyana Str through Spondo Str into Uitenhage Rd into Commercial Rd into Govan Mbeki Ave into Griffen Str taxi rank and return via Settlers freeway, turn into Commercial Road into Uitenhage Ro into Spondo Str into Koyana Str into Johnson Road or return via the same route.
- 7.1.1.3 Soweto-on-Sea (Nelson Mandela Rural) (Origin), DURBAN (Korsten) (Destination) ecbrcwd026(3200D9332AQQ00045304)From Soweto taxi rank, Johnson Rd, Zwide along Johnson Road into Koyana Str into Spondo Str into Uitenhage Rd into Chase Str into Keeton Str into Lindsay Rd into Standford Rd into Durban Rd taxi rank, Korsten and return via the same route.
- 7.1.1.3 Soweto-on-Sea (Nelson Mandela Rural) (Origin), Cleary Park (Nelson Mandela Rural) (Destination) ecbrcwd027(3200D93209PK00045305)From Soweto taxi rank, Johnson Rd, Zwide along Johnson Rd cross Uitenhage Rd into Main Road, Missionvale into Standford Road into Cleary Park taxi rank and return via the same route.
- 7.1.1.3 KwaNoxolo (Nelson Mandela Rural) (Origin), Korsten (Nelson Mandela Rural) (Destination) ecbrcwd031(3200793200CY00047119)From KwaNoxolo Township taxi rank into old Uitenhage Rd through Kleinskool, into Main Rd, Missionvale, into Main Rd, Algoa Park into Chase Str into Standford Rd into Durban Rd taxi rank, Korsten and return via the same route.
- 1) AOECWDLB11172) Lwandile Mac Bride Titi 74072253420883) P.O.Box 557, Port Elizabeth, PORT ELIZABETH, 6000 71

4) not available New OL 5) 1 x 4 (Seating)

6) Gazette Number: GGECWD237 (13 Nov 2015)

- 7.1.) Proposed List of Routes
- 7.1.1.) Tourist service
- 7.1.1.1. ECBRCWDTOUR002(ECECBRCWDTOUR0128655)FROM POINTS SITUATED WITHIN THE NELSON MANDELA METROPOLITAN AREA OF PORT ELIZABETH TO POINTS SITUATED WITHIN THE PROVINCE OF THE EASTERN CAPE AND RETURN.

1) AOECWDLB11172) C Korkee 6005105246089 3) P.O. BOX 650, ARCADIA, HUMANSDORP, 6300

88

4) not available New OL 5) 1 x 32 (Seating)

6) Gazette Number: GGECWD237 (13 Nov 2015)

- 7.1.) Proposed List of Routes
- 7.1.1.) Educational Transport
- 7.1.1.1. Jeffrey's Bay (Origin), Humansdorp (Destination) ECBRCWDEDU067(31008Y31008800147223)SCHOLARS FROM THE RESIDENTIAL AREAS SITUATED WITHIN JEFFREYS BAY TO HUMANSDORP SENIOR SECONDARY SCHOOL AND RETURN.

81

- 7.1.2.) Charter service
- 7.1.2.1. Humansdorp (Origin), Humansdorp (Destination) ECBRCWDCHART016(31008831008800128189)FROM POINTS SITUATED WITHIN THE KOUGA MUNICIPAL AREA OF HUMANSDORP TO POINTS SITUATED WITHIN THE PROVINCE OF THE EASTERN CAPE AND RETURN.
- 1) AOECWDLB11172) SM MITCHELL 7304135073087

New OL

- 3) 14 NEDERBURGH CRESCENT, KABEGA PARK, PORT ELIZABETH, 6025 NORTHERN AREAS TAXI ASSOCIATION
- 5) 1 x 15 (Seating)

6) NORTHERN AREAS TAXI ASSOCIATION 64 De Grass street, Bethelsdorp ext 21, Port Elizabeth, 6051 Gazette Number: GGECWD237 (13 Nov 2015)

- 7.1.) Proposed List of Routes
- 7.1.1.) Minibus taxi-type service
- 7.1.1.1. Port Elizabeth (Origin), Humansdorp (Destination) ecbrcwd312(3100NP31008810045727)From Strand Str Taxi Terminus into Govan Mbeki Ave onto the N2 Freeway into Old Cape Rd via Thornhill Railway Station (pick up & drop off), via Block Terminus, Jeffreys Bay (pick up & drop off) and then proceed to Humansdorp Taxi Rank (drop off only) and return via the same route.

or

4) not available

return via Thornhill cross the N2 Freeway to Loerie taxi rank (drop off & pick up) and then proceed to Hankey and Patensie taxi ranks (pick up & drop off) and return via the same route.

7.1.1.2. Port Elizabeth (Origin), Port Elizabeth (Destination) - ecbrcwd311(3100NP3100NP00045726)From Vista University, Old Uitenhage Rd into Bethelsdorp Rd, into Dyke Rd into St Leonards Dr into Rottingdean Str into Ditchling into Chase str into Ablett Str taxi rank, Korsten then into Highfield Rd into Cottrell Str into Stanford Rd into Harrower Rd into Govan Mbeki Ave into Strand Str taxi rank

or

from Harrower Rd into Fettes Rd into Theale Str then into Govan Mbeki ave into Strand Str taxi rank return via the same route

or return via Strand str into Govan Mbeki Ave into Uitenhage Rd in Kempston Rd into Standford Rd.

7.1.1.3. Port Elizabeth (Origin), Port Elizabeth (Destination) - ecbrcwd310(3100NP3100NP00045725)From Booysens Park Shopping Centre, Booysens Park Dr into Stanford Rd, Salt Lake taxi rank, via Windvogel terminus via Baatjies Str to Gelvan Terminus, Kobus Rd into Springbok Str into Beetlestone Rd into Stanford Rd into Ablett Str taxi rank, Korsten then into Highfield Rd into Cottrell Str into Stanford Rd into Harrower Rd into Govan Mbeki Ave into Strand Str taxi rank or

from Harrower Rd into Fettes Rd into Theale Str then into Govan Mbeki ave into Strand Str taxi rank return via the same route

or return via Strand str into Govan Mbeki Ave into Uitenhage Rd in Kempston Rd into Standford Rd.

7.1.1.4. Port Elizabeth (Origin), Port Elizabeth (Destination) - ecbrcwd309(3100NP3100NP00045724)From Kleinskool Main Rd (Café) into Rensburg Str into Soudien Rd into Rensburg Str proceed to Stanford Rd, Salt Lake taxi rank, via Windvogel terminus via Baatjies Str to Gelvan Terminus, Kobus Rd into Springbok Str into Beetlestone Rd into Stanford Rd into Ablett Str taxi rank, Korsten then into Highfield Rd into Cottrell Str into Stanford Rd into Harrower Rd into Govan Mbeki Ave into Strand Str taxi rank

or

from Harrower Rd into Fettes Rd into Theale Str then into Govan Mbeki ave into Strand Str taxi rank return via the same route

or return via Strand str into Govan Mbeki Ave into Uitenhage Rd in Kempston Rd into Standford Rd.

7.1.1.5. Port Elizabeth (Origin), Port Elizabeth (Destination) - ecbrcwd308(3100NP3100NP00045723)From Bloemendal Extensions 21, 23, 27, 28, 31, 32 into William Slammert Str into Soudien Rd into Rensburg Str proceed to Stanford Rd, Salt Lake taxi rank, via Windvogel terminus via Baatjies Str to Gelvan Terminus, Kobus Rd into Springbok Str into Beetlestone Rd into Stanford Rd into Ablett Str taxi rank, Korsten then into Highfield Rd into Cottrell Str into Stanford Rd into Harrower Rd into Govan Mbeki Ave into Strand Str taxi rank

from Harrower Rd into Fettes Rd into Theale Str then into Govan Mbeki ave into Strand Str taxi rank return via the same route

or return via Strand str into Govan Mbeki Ave into Uitenhage Rd in Kempston Rd into Standford Rd.

- 1) AOECWDLB11172) SM MITCHELL 7304135073087 91
- 3) 14 NEDERBURGH CRESCENT, KABEGA PARK, PORT ELIZABETH, 6025 NORTHERN AREAS TAXI ASSOCIATION

4) not available New OL 5) 1 x 15 (Seating)

6) NORTHERN AREAS TAXI ASSOCIATION 64 De Grass

Gazette Number: GGECWD237 (13 Nov 2015) street, Bethelsdorp ext 21, Port Elizabeth, 6051

7.1.) Proposed List of Routes

7.1.1.) Minibus taxi-type service

7.1.1.1. Port Elizabeth (Origin), Port Elizabeth (Destination) - ecbrcwd311(3100NP3100NP00045726)From Vista University, Old Uitenhage Rd into Bethelsdorp Rd, into Dyke Rd into St Leonards Dr into Rottingdean Str into Ditchling into Chase str into Ablett Str taxi rank, Korsten then into Highfield Rd into Cottrell Str into Stanford Rd into Harrower Rd into Govan Mbeki Ave into Strand Str taxi rank

from Harrower Rd into Fettes Rd into Theale Str then into Govan Mbeki ave into Strand Str taxi rank return via the same route

or return via Strand str into Govan Mbeki Ave into Uitenhage Rd in Kempston Rd into Standford Rd.

7.1.1.2. Port Elizabeth (Origin), Port Elizabeth (Destination) - ecbrcwd310(3100NP3100NP00045725)From Booysens Park Shopping Centre, Booysens Park Dr into Stanford Rd, Salt Lake taxi rank, via Windvogel terminus via Baatjies Str to Gelvan Terminus, Kobus Rd into Springbok Str into Beetlestone Rd into Stanford Rd into Ablett Str taxi rank, Korsten then into Highfield Rd into Cottrell Str into Stanford Rd into Harrower Rd into Govan Mbeki Ave into Strand Str taxi rank

from Harrower Rd into Fettes Rd into Theale Str then into Govan Mbeki ave into Strand Str taxi rank return via the same

or return via Strand str into Govan Mbeki Ave into Uitenhage Rd in Kempston Rd into Standford Rd.

7.1.1.3. Port Elizabeth (Origin), Port Elizabeth (Destination) - ecbrcwd309(3100NP3100NP00045724)From Kleinskool Main Rd (Café) into Rensburg Str into Soudien Rd into Rensburg Str proceed to Stanford Rd, Salt Lake taxi rank, via Windvogel terminus via Baatjies Str to Gelvan Terminus, Kobus Rd into Springbok Str into Beetlestone Rd into Stanford Rd into Ablett Str taxi rank, Korsten then into Highfield Rd into Cottrell Str into Stanford Rd into Harrower Rd into Govan Mbeki Ave into Strand Str taxi rank

or

from Harrower Rd into Fettes Rd into Theale Str then into Govan Mbeki ave into Strand Str taxi rank return via the same

or return via Strand str into Govan Mbeki Ave into Uitenhage Rd in Kempston Rd into Standford Rd.

7.1.1.4. Port Elizabeth (Origin), Port Elizabeth (Destination) - ecbrcwd308(3100NP3100NP00045723)From Bloemendal Extensions 21, 23, 27, 28, 31, 32 into William Slammert Str into Soudien Rd into Rensburg Str proceed to Stanford Rd, Salt Lake taxi rank, via Windvogel terminus via Baatjies Str to Gelvan Terminus, Kobus Rd into Springbok Str into Beetlestone Rd into Stanford Rd into Ablett Str taxi rank, Korsten then into Highfield Rd into Cottrell Str into Stanford Rd into Harrower Rd into Govan Mbeki Ave into Strand Str taxi rank

from Harrower Rd into Fettes Rd into Theale Str then into Govan Mbeki ave into Strand Str taxi rank return via the same route

or return via Strand str into Govan Mbeki Ave into Uitenhage Rd in Kempston Rd into Standford Rd.

7.1.1.5. Port Elizabeth (Origin), Humansdorp (Destination) - ecbrcwd312(3100NP31008810045727)From Strand Str Taxi Terminus into Govan Mbeki Ave onto the N2 Freeway into Old Cape Rd via Thornhill Railway Station (pick up & drop off), via Block Terminus, Jeffreys Bay (pick up & drop off) and then proceed to Humansdorp Taxi Rank (drop off only) and return via the same route.

return via Thornhill cross the N2 Freeway to Loerie taxi rank (drop off & pick up) and then proceed to Hankey and Patensie taxi ranks (pick up & drop off) and return via the same route.

1) AOECWDLB11172) SM MITCHELL 7304135073087 92

3) 14 NEDERBURGH CRESCENT, KABEGA PARK. PORT ELIZABETH, 6025 NORTHERN AREAS TAXI ASSOCIATION

4) not available New OL

6) NORTHERN AREAS TAXI ASSOCIATION 64 De Grass street, Bethelsdorp ext 21, Port Elizabeth, 6051

5) 1 x 15 (Seating)

Gazette Number: GGECWD237 (13 Nov 2015)

7.1.) Proposed List of Routes

7.1.1.) Minibus taxi-type service

7.1.1.1. Port Elizabeth (Origin), Port Elizabeth (Destination) - ecbrcwd309(3100NP3100NP00045724)From Kleinskool Main Rd (Café) into Rensburg Str into Soudien Rd into Rensburg Str proceed to Stanford Rd, Salt Lake taxi rank, via Windvogel terminus via Baatjies Str to Gelvan Terminus, Kobus Rd into Springbok Str into Beetlestone Rd into Stanford Rd into Ablett Str taxi rank, Korsten then into Highfield Rd into Cottrell Str into Stanford Rd into Harrower Rd into Govan Mbeki Ave into Strand Str taxi rank

83

from Harrower Rd into Fettes Rd into Theale Str then into Govan Mbeki ave into Strand Str taxi rank return via the same

or return via Strand str into Govan Mbeki Ave into Uitenhage Rd in Kempston Rd into Standford Rd.

7.1.1.2. Port Elizabeth (Origin), Port Elizabeth (Destination) - ecbrcwd308(3100NP3100NP00045723)From Bloemendal Extensions 21, 23, 27, 28, 31, 32 into William Slammert Str into Soudien Rd into Rensburg Str proceed to Stanford Rd, Salt Lake taxi rank, via Windvogel terminus via Baatjies Str to Gelvan Terminus, Kobus Rd into Springbok Str into Beetlestone Rd into Stanford Rd into Ablett Str taxi rank, Korsten then into Highfield Rd into Cottrell Str into Stanford Rd into Harrower Rd into Govan Mbeki Ave into Strand Str taxi rank

from Harrower Rd into Fettes Rd into Theale Str then into Govan Mbeki ave into Strand Str taxi rank return via the same route

or return via Strand str into Govan Mbeki Ave into Uitenhage Rd in Kempston Rd into Standford Rd.

7.1.1.3. Port Elizabeth (Origin), Port Elizabeth (Destination) - ecbrcwd311(3100NP3100NP00045726)From Vista University, Old Uitenhage Rd into Bethelsdorp Rd, into Dyke Rd into St Leonards Dr into Rottingdean Str into Ditchling into Chase str into Ablett Str taxi rank, Korsten then into Highfield Rd into Cottrell Str into Stanford Rd into Harrower Rd into Govan Mbeki Ave into Strand Str taxi rank

from Harrower Rd into Fettes Rd into Theale Str then into Govan Mbeki ave into Strand Str taxi rank return via the same route

or return via Strand str into Govan Mbeki Ave into Uitenhage Rd in Kempston Rd into Standford Rd.

7.1.1.4. Port Elizabeth (Origin), Port Elizabeth (Destination) - ecbrcwd310(3100NP3100NP00045725)From Booysens Park Shopping Centre, Booysens Park Dr into Stanford Rd, Salt Lake taxi rank, via Windvogel terminus via Baatjies Str to Gelvan Terminus, Kobus Rd into Springbok Str into Beetlestone Rd into Stanford Rd into Ablett Str taxi rank, Korsten then into Highfield Rd into Cottrell Str into Stanford Rd into Harrower Rd into Govan Mbeki Ave into Strand Str taxi rank

from Harrower Rd into Fettes Rd into Theale Str then into Govan Mbeki ave into Strand Str taxi rank return via the same route

or return via Strand str into Govan Mbeki Ave into Uitenhage Rd in Kempston Rd into Standford Rd.

7.1.1.5. Port Elizabeth (Origin), Humansdorp (Destination) - ecbrcwd312(3100NP31008810045727)From Strand Str Taxi Terminus into Govan Mbeki Ave onto the N2 Freeway into Old Cape Rd via Thornhill Railway Station (pick up & drop off), via Block Terminus, Jeffreys Bay (pick up & drop off) and then proceed to Humansdorp Taxi Rank (drop off only)

return via Thornhill cross the N2 Freeway to Loerie taxi rank (drop off & pick up) and then proceed to Hankey and Patensie taxi ranks (pick up & drop off) and return via the same route.

1) AOECWDLB11182) SR Mbanjwa 7512225681086

4) not available New OL

6) Uitenhage and District Taxi Association PO Box 1330, Uitenhage, Uitenhage, 6230

3) 41 MANKAYI STREET, KWANOBUHLE, UITENHAGE, 6242 Uitenhage and District Taxi Association 5) 1 x 13 (Seating)

Gazette Number: GGECWD237 (13 Nov 2015)

7.1.) Proposed List of Routes

7.1.1.) Minibus taxi-type service

- 7.1.1.1. Uitenhage (Origin), Umtata (Destination) ecbrcwd383(3100L93100LI10045821)From Durban Str Taxi Rank, Uitenhage into Durban Str into Drostdy Rd into Caledon Str to Riebeeck Hoogte into Daniel Pienaar Rd into Addo Rd into Coega Rd join the N2 via Beaufort str taxi rank, Grahamstown (pick up & drop off) via Peddie (pick up & drop off) via Walker str taxi rank, King William's Town (pick up & drop off) via Main str, Bisho (pick up & drop off) via Butterworth via Main str, Komga (pick up & drop off) via Main str, Idutywa (pick up & drop off) straight into Mandela Dr into the taxi rank at York Rd, Umtata (pick up & drop off)and return via the same route.
- 7.1.1.2. Uitenhage (Origin), Uitenhage (Destination) ecbrcwd382(3100L93100L900045820)From Durban Str taxi rank into Caledon Str proceed into Market Str into Birds Str into John Str (pick up and drop off) proceed into Cuyler Str cross bridge to join Rocklands Rd (pick up and drop off) to Rocklands turn into Wide Horizon Rd and to all farms surroundings or proceed straight to Rocklands garage (pick up & drop off), proceed via Thornhill and all surroundings farms and via Fairview (pick up and drop off) proceed to St. Albans (pick up & drop off) and return via the same route.
- 7.1.1.3. Uitenhage (Origin), Njoli Square (Nelson Mandela Rural) (Destination) ecbrcwd379(3100L93209UO00045817)From Durban Str Taxi Rank, Uitenhage into Durban Str into Algoa Rd via Despatch, join R75 into Ralo then into Koyana then into Njoli Square taxi rank and return via Daku Rd, Struandale Rd, Koyana Str and join R75 back to Durban Str Taxi Rank, Uitenhage.
- 7.1.1.4. Uitenhage (Origin), Port Elizabeth (Destination) ecbrcwd378(3100L93100NP00045816)From Durban Str Taxi Rank,

- Uitenhage into Durban Str into Algoa Rd via Despatch join R75 then into Uitenhage Road via Kwamagxaki and Kwadwesi then into Govan Mbeki ave into Holland Str into Strand Str Taxi Rank, Port Elizabeth and return via the same route.
- 7.1.1.5. Uitenhage (Origin), Uitenhage (Destination) ecbrcwd375(3100L93100L900045813)a) From Durban Str Taxi Rank into Durban Str into Magennis Str into MelBrookes Ave cross the bridge into Matanzima Rd into Ponana Tini Rd into Zinto Str cross Pityana Str into Mondile Rd, join Ponana Tini Rd again and return via the same route.
 - b) From Durban Str Taxi Rank into Durban Str into Magennis Str into MelBrookes Ave cross the bridge into Matanzima Rd into Ponana Tini Rd into Mondile rd into Pilani Ntsiko Rd into Ngeyakhe Str into 1st Ave into Pilani Ntsiko Rd into Lawrence Vinqi Rd into Ponana Tini Rd and return via the same route.
 - c) From Durban Str Taxi Rank into Durban Str into Magennis Str into MelBrookes Ave cross the bridge into Matanzima Rd into Ponana Tini Rd into Mbengo Rd into Pilani Ntsiko Rd into Lawrence Vinqi into Ponana Tini Rd and return via the same route.
 - d) From Durban Str Taxi Rank into Durban Str into Magennis Str into MelBrooks Ave cross the bridge into Matanzima Rd into Ponana Tini Rd into Mondile str into Makapa Str into Dlala Str into Ponana Tini Rd and return via the same route

or

From Makapa Str into Nyanda Str into Nxarane Str cross Pityana Str into Ponana Tini Rd and return to Durban Str Taxi

- 7.1.1.6. Uitenhage (Origin), Uitenhage (Destination) ecbrcwd376(3100L93100L900045814)a) From Durban Str Taxi Rank into Durban Str into Magennis Rd into MelBrooks Rd into Matanzima Rd into Kama Str into Ngangelizwe into Ndlambe into Potao Str into Tshiwo Str into Phalo Str into Khozi into Hlungulu into Hintsa into Phalo Str into Matanzima Rd into Nkulu Str into Siwasa Str into Siwani into Tyhulu Str into Rayi Str into Relu Str joining Bucwa Str into Kwinana Str into Lindani Cresc then into Mabandla Square and return via the same route.
 - b) From Durban Str Taxi Rank into Durban Str into Magennis Rd into Melbrooks Rd into Matanzima Rd into Mabandla Rd into Bantom Str cross Bucwa Str then cross Nkohli Str then cross Zolile Nogcazi Str down into Bantom to the end of Tyok's ville, then into Helen Joseph into Philemon Kona into Fundam into Bucwa into Kwinana into Lindani Cresc into Mabandla Square and return via the same route.
- 7.1.1.7. Uitenhage (Origin), Graaff-Reinet (Destination) ecbrcwd384(3100L931006B10045822)From Durban Str Taxi Rank, Uitenhage into Durban Str into Market Str into Caledon Str into Church Str join Graaff-Reinet Rd onto the R75 via Bricks Field str, Jansenville (pick up & drop off) to Goedhals Square, Graaff-Reinet (pick up & drop off) and return via the same route

1) AOECWDLB11182) SR Mbanjwa 7512225681086 01 3) 41 MANKAYI STREET, KWANOBUHLE, UITENHAGE, 6242 Uitenhage and District Taxi Association 5) 1 x 15 (Seating)

Gazette Number: GGECWD237 (13 Nov 2015)

4) not available New OL

6) Uitenhage and District Taxi Association PO Box 1330, Uitenhage , Uitenhage , 6230

7.1.) Proposed List of Routes

7.1.1.) Minibus taxi-type service

- 7.1.1.1. Uitenhage (Origin), Graaff-Reinet (Destination) ecbrcwd384(3100L931006B10045822)From Durban Str Taxi Rank, Uitenhage into Durban Str into Market Str into Caledon Str into Church Str join Graaff-Reinet Rd onto the R75 via Bricks Field str, Jansenville (pick up & drop off) to Goedhals Square, Graaff-Reinet (pick up & drop off) and return via the same route.
- 7.1.1.2. Uitenhage (Origin), Umtata (Destination) ecbrcwd383(3100L93100L110045821)From Durban Str Taxi Rank, Uitenhage into Durban Str into Drostdy Rd into Caledon Str to Riebeeck Hoogte into Daniel Pienaar Rd into Addo Rd into Coega Rd join the N2 via Beaufort str taxi rank, Grahamstown (pick up & drop off) via Peddie (pick up & drop off) via Walker str taxi rank, King William's Town (pick up & drop off) via Main str, Bisho (pick up & drop off) via Butterworth via Main str, Komga (pick up & drop off) via Main str, Idutywa (pick up & drop off) straight into Mandela Dr into the taxi rank at York Rd, Umtata (pick up & drop off)and return via the same route.
- 7.1.1.3. Uitenhage (Origin), Uitenhage (Destination) ecbrcwd382(3100L93100L900045820)From Durban Str taxi rank into Caledon Str proceed into Market Str into Birds Str into John Str (pick up and drop off) proceed into Cuyler Str cross bridge to join Rocklands Rd (pick up and drop off) to Rocklands turn into Wide Horizon Rd and to all farms surroundings or proceed straight to Rocklands garage (pick up & drop off), proceed via Thornhill and all surroundings farms and via Fairview (pick up and drop off) proceed to St. Albans (pick up & drop off) and return via the same route.
- 7.1.1.4. Uitenhage (Origin), Despatch (Destination) ecbrcwd381(3100L931004700045819)From Durban Str taxi rank proceed into Algoa Rd pass Goodyear and Volkswagen factories pass the bridge and turn into Botha Rd into Main Rd, Despatch proceed across the robot into Azalia Park and turn back into Main Rd, Despatch proceed until turn into Handel Str into

Berg Str into Bergsig Str proceed to Daleview pass Resevoir Hills proceed and turn into Lorrie Rd pass Kayamnandi Cemetary into Thobil Busakwe Str down to 4-way stop proceed into Fort Calata Str proceed pass Nomathamsanqa School into Nonthinga Str proceed to J Moroko Str join Busakwe Str into Chief Albert Luthuli Rd into Voortrekker Str into Botha Str proceed into Durban Str to Durban str taxi rank, Uitenhage.

- 7.1.1.5. Uitenhage (Origin), Uitenhage (Destination) ecbrcwd380(3100L93100L900045818)From Durban Str Taxi rank into Durban Str into Gibon Str into Kamesh Rd then turn into 24th Ave into Maduna Rd into 20th Ave, Tambo Village, then join 24th Ave and return via the same route.
- 7.1.1.6. Uitenhage (Origin), Njoli Square (Nelson Mandela Rural) (Destination) ecbrcwd379(3100L93209UO00045817)From Durban Str Taxi Rank, Uitenhage into Durban Str into Algoa Rd via Despatch, join R75 into Ralo then into Koyana then into Njoli Square taxi rank and return via Daku Rd, Struandale Rd, Koyana Str and join R75 back to Durban Str Taxi Rank, Uitenhage.
- 7.1.1.7. Uitenhage (Origin), Port Elizabeth (Destination) ecbrcwd378(3100L93100NP00045816)From Durban Str Taxi Rank, Uitenhage into Durban Str into Algoa Rd via Despatch join R75 then into Uitenhage Road via Kwamagxaki and Kwadwesi then into Govan Mbeki ave into Holland Str into Strand Str Taxi Rank, Port Elizabeth and return via the same route.
- 7.1.1.8. Uitenhage (Origin), Kirkwood (Destination) ecbrcwd377(3100L931009Q10045815)From Durban Str Taxi Rank, Uitenhage into lower Drostdy join Caledon into Church Str then Graaff-Reinet Rd, turn onto R75 to Moses Mabida taxi rank, Kirkwood (pick up & drop off) and return via the same route. Or alternatively via Addo taxi rank.
- 7.1.1.9. Uitenhage (Origin), Uitenhage (Destination) ecbrcwd376(3100L93100L900045814)a) From Durban Str Taxi Rank into Durban Str into Magennis Rd into MelBrooks Rd into Matanzima Rd into Kama Str into Ngangelizwe into Ndlambe into Potao Str into Tshiwo Str into Phalo Str into Khozi into Hlungulu into Hintsa into Phalo Str into Matanzima Rd into Nkulu Str into Siwasa Str into Siwani into Tyhulu Str into Rayi Str into Relu Str joining Bucwa Str into Kwinana Str into Lindani Cresc then into Mabandla Square and return via the same route.
 - b) From Durban Str Taxi Rank into Durban Str into Magennis Rd into Melbrooks Rd into Matanzima Rd into Mabandla Rd into Bantom Str cross Bucwa Str then cross Nkohli Str then cross Zolile Nogcazi Str down into Bantom to the end of Tyok's ville, then into Helen Joseph into Philemon Kona into Fundam into Bucwa into Kwinana into Lindani Cresc into Mabandla Square and return via the same route.
- 7.1.1.1 Uitenhage (Origin), Uitenhage (Destination) ecbrcwd375(3100L93100L900045813)a) From Durban Str Taxi Rank into Durban Str into Magennis Str into MelBrookes Ave cross the bridge into Matanzima Rd into Ponana Tini Rd into Zinto Str cross Pityana Str into Mondile Rd, join Ponana Tini Rd again and return via the same route.
 - b) From Durban Str Taxi Rank into Durban Str into Magennis Str into MelBrookes Ave cross the bridge into Matanzima Rd into Ponana Tini Rd into Mondile rd into Pilani Ntsiko Rd into Ngeyakhe Str into 1st Ave into Pilani Ntsiko Rd into Lawrence Vinqi Rd into Ponana Tini Rd and return via the same route.
 - c) From Durban Str Taxi Rank into Durban Str into Magennis Str into MelBrookes Ave cross the bridge into Matanzima Rd into Ponana Tini Rd into Mbengo Rd into Pilani Ntsiko Rd into Lawrence Vinqi into Ponana Tini Rd and return via the same route.
 - d) From Durban Str Taxi Rank into Durban Str into Magennis Str into MelBrooks Ave cross the bridge into Matanzima Rd into Ponana Tini Rd into Mondile str into Makapa Str into Dlala Str into Ponana Tini Rd and return via the same route

or

From Makapa Str into Nyanda Str into Nxarane Str cross Pityana Str into Ponana Tini Rd and return to Durban Str Taxi Rank.

- 1) AOECWDLB11182) M HLAZO 6210095744081 10
- 4) not available New OL
- 6) Uitenhage and District Taxi Association PO Box 1330, Uitenhage, Uitenhage, 6230
- 3) 97 Ngcungcu Str, KwaNobuhle, Uitenhage, 6242 Uitenhage and District Taxi Association

5) 1 x 15 (Seating)

Gazette Number: GGECWD237 (13 Nov 2015)

- 7.1.) Proposed List of Routes
- 7.1.1.) Minibus taxi-type service
- 7.1.1.1. Uitenhage (Origin), Graaff-Reinet (Destination) ecbrcwd384(3100L931006B10045822)From Durban Str Taxi Rank, Uitenhage into Durban Str into Market Str into Caledon Str into Church Str join Graaff-Reinet Rd onto the R75 via Bricks Field str, Jansenville (pick up & drop off) to Goedhals Square, Graaff-Reinet (pick up & drop off) and return via the same route.
- 7.1.1.2. Uitenhage (Origin), Umtata (Destination) ecbrcwd383(3100L93100L110045821)From Durban Str Taxi Rank, Uitenhage

- into Durban Str into Drostdy Rd into Caledon Str to Riebeeck Hoogte into Daniel Pienaar Rd into Addo Rd into Coega Rd join the N2 via Beaufort str taxi rank, Grahamstown (pick up & drop off) via Peddie (pick up & drop off) via Walker str taxi rank, King William's Town (pick up & drop off) via Main str, Bisho (pick up & drop off) via Butterworth via Main str, Komga (pick up & drop off) via Main str, Idutywa (pick up & drop off) straight into Mandela Dr into the taxi rank at York Rd, Umtata (pick up & drop off)and return via the same route.
- 7.1.1.3. Uitenhage (Origin), Uitenhage (Destination) ecbrcwd382(3100L93100L900045820)From Durban Str taxi rank into Caledon Str proceed into Market Str into Birds Str into John Str (pick up and drop off) proceed into Cuyler Str cross bridge to join Rocklands Rd (pick up and drop off) to Rocklands turn into Wide Horizon Rd and to all farms surroundings or proceed straight to Rocklands garage (pick up & drop off), proceed via Thornhill and all surroundings farms and via Fairview (pick up and drop off) proceed to St. Albans (pick up & drop off) and return via the same route.
- 7.1.1.4. Uitenhage (Origin), Despatch (Destination) ecbrcwd381(3100L931004700045819)From Durban Str taxi rank proceed into Algoa Rd pass Goodyear and Volkswagen factories pass the bridge and turn into Botha Rd into Main Rd, Despatch proceed across the robot into Azalia Park and turn back into Main Rd, Despatch proceed until turn into Handel Str into Berg Str into Bergsig Str proceed to Daleview pass Resevoir Hills proceed and turn into Lorrie Rd pass Kayamnandi Cemetary into Thobil Busakwe Str down to 4-way stop proceed into Fort Calata Str proceed pass Nomathamsanqa School into Nonthinga Str proceed to J Moroko Str join Busakwe Str into Chief Albert Luthuli Rd into Voortrekker Str into Botha Str proceed into Durban Str to Durban str taxi rank, Uitenhage.
- 7.1.1.5. Uitenhage (Origin), Uitenhage (Destination) ecbrcwd380(3100L93100L900045818)From Durban Str Taxi rank into Durban Str into Gibon Str into Kamesh Rd then turn into 24th Ave into Maduna Rd into 20th Ave, Tambo Village, then join 24th Ave and return via the same route.
- 7.1.1.6. Uitenhage (Origin), Njoli Square (Nelson Mandela Rural) (Destination) ecbrcwd379(3100L93209UO00045817)From Durban Str Taxi Rank, Uitenhage into Durban Str into Algoa Rd via Despatch, join R75 into Ralo then into Koyana then into Njoli Square taxi rank and return via Daku Rd, Struandale Rd, Koyana Str and join R75 back to Durban Str Taxi Rank, Uitenhage.
- 7.1.1.7. Uitenhage (Origin), Port Elizabeth (Destination) ecbrcwd378(3100L93100NP00045816)From Durban Str Taxi Rank, Uitenhage into Durban Str into Algoa Rd via Despatch join R75 then into Uitenhage Road via Kwamagxaki and Kwadwesi then into Govan Mbeki ave into Holland Str into Strand Str Taxi Rank, Port Elizabeth and return via the same route.
- 7.1.1.8. Uitenhage (Origin), Kirkwood (Destination) ecbrcwd377(3100L931009Q10045815)From Durban Str Taxi Rank, Uitenhage into lower Drostdy join Caledon into Church Str then Graaff-Reinet Rd, turn onto R75 to Moses Mabida taxi rank, Kirkwood (pick up & drop off) and return via the same route. Or alternatively via Addo taxi rank.
- 7.1.1.9. Uitenhage (Origin), Uitenhage (Destination) ecbrcwd376(3100L93100L900045814)a) From Durban Str Taxi Rank into Durban Str into Magennis Rd into MelBrooks Rd into Matanzima Rd into Kama Str into Ngangelizwe into Ndlambe into Potao Str into Tshiwo Str into Phalo Str into Hlungulu into Hintsa into Phalo Str into Matanzima Rd into Nkulu Str into Siwasa Str into Siwani into Tyhulu Str into Rayi Str into Relu Str joining Bucwa Str into Kwinana Str into Lindani Cresc then into Mabandla Square and return via the same route.
 - b) From Durban Str Taxi Rank into Durban Str into Magennis Rd into Melbrooks Rd into Matanzima Rd into Mabandla Rd into Bantom Str cross Bucwa Str then cross Nkohli Str then cross Zolile Nogcazi Str down into Bantom to the end of Tyok's ville, then into Helen Joseph into Philemon Kona into Fundam into Bucwa into Kwinana into Lindani Cresc into Mabandla Square and return via the same route.
- 7.1.1.1 Uitenhage (Origin), Uitenhage (Destination) ecbrcwd375(3100L93100L900045813)a) From Durban Str Taxi Rank into Durban Str into Magennis Str into MelBrookes Ave cross the bridge into Matanzima Rd into Ponana Tini Rd into Zinto Str cross Pityana Str into Mondile Rd, join Ponana Tini Rd again and return via the same route.
 - b) From Durban Str Taxi Rank into Durban Str into Magennis Str into MelBrookes Ave cross the bridge into Matanzima Rd into Ponana Tini Rd into Mondile rd into Pilani Ntsiko Rd into Ngeyakhe Str into 1st Ave into Pilani Ntsiko Rd into Lawrence Vinqi Rd into Ponana Tini Rd and return via the same route.
 - c) From Durban Str Taxi Rank into Durban Str into Magennis Str into MelBrookes Ave cross the bridge into Matanzima Rd into Ponana Tini Rd into Mbengo Rd into Pilani Ntsiko Rd into Lawrence Vinqi into Ponana Tini Rd and return via the same route.
 - d) From Durban Str Taxi Rank into Durban Str into Magennis Str into MelBrooks Ave cross the bridge into Matanzima Rd into Ponana Tini Rd into Mondile str into Makapa Str into Dlala Str into Ponana Tini Rd and return via the same route

or

From Makapa Str into Nyanda Str into Nxarane Str cross Pityana Str into Ponana Tini Rd and return to Durban Str Taxi Rank.

- 1) AOECWDLB11182) BARLOWORLD SOUTH AFRICA (PTY)3) P.O. BOX 5389, WALMER, PORT ELIZABETH, 6065 13 LTD 194602166107
- 4) not available New OL 5) 1 x 13 (Seating)
- 6) Gazette Number: GGECWD237 (13 Nov 2015)
- 7.1.) Proposed List of Routes
- 7.1.1.) Charter service
- 7.1.1.1. Nelson Mandela Metropolitan area (Origin), Nelson Mandela Metropolitan area (Destination) -ECBRCWDCHART001(3100P03100P000128167)FROM POINTS SITUATED WITHIN THE NELSON MANDELA METROPOLITAN AREA OF PORT ELIZABETH TO POINTS SITUATED WITHIN THE REPUBLIC OF SOUTH AFRICA AND RETURN.

PORT ELIZABETH

Address to which representations must be submitted: The Secretary, Local Road Transportation Board, Private Bag X6010, Port Elizabeth, 6056, and the respective applicant.

Adres waarheen vertoë gerig moet word: Die Sekretaris, Plaaslike Padvervoerraad, Privaat Sak X6010, Port Elizabeth, 6056, en die betrokke applikant.

Full particulars in respect of each application are open to inspection at the Local Road Transportation Board's office.

Volle besonderhede ten opsigte van elke aansoek lê ter insae by die Plaaslike Padvervoerraad se kantoor.

CONTINUES ON PAGE 258 - PART 3



Government Gazette Staatskoerant

REPUBLIC OF SOUTH AFRICA REPUBLIEK VAN SUID AFRIKA

Vol. 605

November November 2015

5 No. 39389

PART 3 OF 6

N.B. The Government Printing Works will not be held responsible for the quality of "Hard Copies" or "Electronic Files" submitted for publication purposes ISSN 1682-5843







AIDS HELPLINE: 0800-0123-22 Prevention is the cure

GGECWD238

- 1) AOECWDLB1118 2) L.C Vesele 7812025260085 64
- 7 GREY STREET, VAN RIEBEECK HOOGTE, UITENHAGE, 6230 Uitenhage and District Taxi Association
- 4) not available New OL 5) 1 x 1
 - 5) 1 x 15 (Seating)
- 6) Uitenhage and District Taxi Association PO Box 1330, Uitenhage , Uitenhage , 6230
- Gazette Number: GGECWD238 (14 Nov 2015)

- 7.1.) Proposed List of Routes
- 7.1.1.) Minibus taxi-type service
- 7.1.1.1. Uitenhage (Origin), Uitenhage (Destination) ecbrcwd375(3100L93100L900045813)a) From Durban Str Taxi Rank into Durban Str into Magennis Str into MelBrookes Ave cross the bridge into Matanzima Rd into Ponana Tini Rd into Zinto Str cross Pityana Str into Mondile Rd, join Ponana Tini Rd again and return via the same route.
 - b) From Durban Str Taxi Rank into Durban Str into Magennis Str into MelBrookes Ave cross the bridge into Matanzima Rd into Ponana Tini Rd into Mondile rd into Pilani Ntsiko Rd into Ngeyakhe Str into 1st Ave into Pilani Ntsiko Rd into Lawrence Vingi Rd into Ponana Tini Rd and return via the same route.
 - c) From Durban Str Taxi Rank into Durban Str into Magennis Str into MelBrookes Ave cross the bridge into Matanzima Rd into Ponana Tini Rd into Mbengo Rd into Pilani Ntsiko Rd into Lawrence Vinqi into Ponana Tini Rd and return via the same route.
 - d) From Durban Str Taxi Rank into Durban Str into Magennis Str into MelBrooks Ave cross the bridge into Matanzima Rd into Ponana Tini Rd into Mondile str into Makapa Str into Dlala Str into Ponana Tini Rd and return via the same route

From Makapa Str into Nyanda Str into Nxarane Str cross Pityana Str into Ponana Tini Rd and return to Durban Str Taxi

- 7.1.1.2. Uitenhage (Origin), Uitenhage (Destination) ecbrcwd376(3100L93100L900045814)a) From Durban Str Taxi Rank into Durban Str into Magennis Rd into MelBrooks Rd into Matanzima Rd into Kama Str into Ngangelizwe into Ndlambe into Potao Str into Tshiwo Str into Phalo Str into Hlungulu into Hintsa into Phalo Str into Matanzima Rd into Nkulu Str into Siwasa Str into Siwani into Tyhulu Str into Reju Str joining Bucwa Str into Kwinana Str into Lindani Cresc then into Mabandla Square and return via the same route.
 - b) From Durban Str Taxi Rank into Durban Str into Magennis Rd into Melbrooks Rd into Matanzima Rd into Mabandla Rd into Bantom Str cross Bucwa Str then cross Nkohli Str then cross Zolile Nogcazi Str down into Bantom to the end of Tyok's ville, then into Helen Joseph into Philemon Kona into Fundam into Bucwa into Kwinana into Lindani Cresc into Mabandla Square and return via the same route.
- 7.1.1.3. Uitenhage (Origin), Kirkwood (Destination) ecbrcwd377(3100L931009Q10045815)From Durban Str Taxi Rank, Uitenhage into lower Drostdy join Caledon into Church Str then Graaff-Reinet Rd, turn onto R75 to Moses Mabida taxi rank, Kirkwood (pick up & drop off) and return via the same route. Or alternatively via Addo taxi rank.
- 7.1.1.4. Uitenhage (Origin), Port Elizabeth (Destination) ecbrcwd378(3100L93100NP00045816)From Durban Str Taxi Rank, Uitenhage into Durban Str into Algoa Rd via Despatch join R75 then into Uitenhage Road via Kwamagxaki and Kwadwesi then into Govan Mbeki ave into Holland Str into Strand Str Taxi Rank, Port Elizabeth and return via the same route.
- 7.1.1.5. Uitenhage (Origin), Njoli Square (Nelson Mandela Rural) (Destination) ecbrcwd379(3100L93209UO00045817)From Durban Str Taxi Rank, Uitenhage into Durban Str into Algoa Rd via Despatch, join R75 into Ralo then into Koyana then into Njoli Square taxi rank and return via Daku Rd, Struandale Rd, Koyana Str and join R75 back to Durban Str Taxi Rank, Uitenhage.
- 7.1.1.6. Uitenhage (Origin), Uitenhage (Destination) ecbrcwd380(3100L93100L900045818)From Durban Str Taxi rank into Durban Str into Gibon Str into Kamesh Rd then turn into 24th Ave into Maduna Rd into 20th Ave, Tambo Village, then join 24th Ave and return via the same route.
- 7.1.1.7. Uitenhage (Origin), Despatch (Destination) ecbrcwd381(3100L931004700045819)From Durban Str taxi rank proceed into Algoa Rd pass Goodyear and Volkswagen factories pass the bridge and turn into Botha Rd into Main Rd, Despatch proceed across the robot into Azalia Park and turn back into Main Rd, Despatch proceed until turn into Handel Str into Berg Str into Bergsig Str proceed to Daleview pass Resevoir Hills proceed and turn into Lorrie Rd pass Kayamnandi Cemetary into Thobil Busakwe Str down to 4-way stop proceed into Fort Calata Str proceed pass Nomathamsanqa School into Nonthinga Str proceed to J Moroko Str join Busakwe Str into Chief Albert Luthuli Rd into Voortrekker Str into Botha Str proceed into Durban Str to Durban str taxi rank, Uitenhage.
- 7.1.1.8. Uitenhage (Origin), Uitenhage (Destination) ecbrcwd382(3100L93100L900045820)From Durban Str taxi rank into Caledon Str proceed into Market Str into Birds Str into John Str (pick up and drop off) proceed into Cuyler Str cross bridge to join Rocklands Rd (pick up and drop off) to Rocklands turn into Wide Horizon Rd and to all farms surroundings or proceed straight to Rocklands garage (pick up & drop off), proceed via Thornhill and all surroundings farms and via

Fairview (pick up and drop off) proceed to St. Albans (pick up & drop off) and return via the same route.

- 7.1.1.9. Uitenhage (Origin), Umtata (Destination) ecbrcwd383(3100L93100L110045821)From Durban Str Taxi Rank, Uitenhage into Durban Str into Drostdy Rd into Caledon Str to Riebeeck Hoogte into Daniel Pienaar Rd into Addo Rd into Coega Rd join the N2 via Beaufort str taxi rank, Grahamstown (pick up & drop off) via Peddie (pick up & drop off) via Walker str taxi rank, King William's Town (pick up & drop off) via Main str, Bisho (pick up & drop off) via Butterworth via Main str, Komga (pick up & drop off) via Main str, Idutywa (pick up & drop off) straight into Mandela Dr into the taxi rank at York Rd, Umtata (pick up & drop off)and return via the same route.
- 7.1.1.1 Uitenhage (Origin), Graaff-Reinet (Destination) ecbrcwd384(3100L931006B10045822)From Durban Str Taxi Rank, Uitenhage into Durban Str into Market Str into Caledon Str into Church Str join Graaff-Reinet Rd onto the R75 via Bricks Field str, Jansenville (pick up & drop off) to Goedhals Square, Graaff-Reinet (pick up & drop off) and return via the same route
- 1) AOECWDLB1118 2) L.C Vesele 7812025260085
- 7 GREY STREET, VAN RIEBEECK HOOGTE, UITENHAGE, 6230 Uitenhage and District Taxi Association

- 5) 1 x 15 (Seating)
- 6) Uitenhage and District Taxi Association PO Box 1330, Uitenhage , Uitenhage , 6230
- Gazette Number: GGECWD238 (14 Nov 2015)

- 7.1.) Proposed List of Routes
- 7.1.1.) Minibus taxi-type service
- 7.1.1.1. Uitenhage (Origin), Umtata (Destination) ecbrcwd383(3100L93100L110045821)From Durban Str Taxi Rank, Uitenhage into Durban Str into Drostdy Rd into Caledon Str to Riebeeck Hoogte into Daniel Pienaar Rd into Addo Rd into Coega Rd join the N2 via Beaufort str taxi rank, Grahamstown (pick up & drop off) via Peddie (pick up & drop off) via Walker str taxi rank, King William's Town (pick up & drop off) via Main str, Bisho (pick up & drop off) via Butterworth via Main str, Komga (pick up & drop off) via Main str, Idutywa (pick up & drop off) straight into Mandela Dr into the taxi rank at York Rd, Umtata (pick up & drop off)and return via the same route.
- 7.1.1.2. Uitenhage (Origin), Despatch (Destination) ecbrcwd381(3100L931004700045819)From Durban Str taxi rank proceed into Algoa Rd pass Goodyear and Volkswagen factories pass the bridge and turn into Botha Rd into Main Rd, Despatch proceed across the robot into Azalia Park and turn back into Main Rd, Despatch proceed until turn into Handel Str into Berg Str into Bergsig Str proceed to Daleview pass Resevoir Hills proceed and turn into Lorrie Rd pass Kayamnandi Cemetary into Thobil Busakwe Str down to 4-way stop proceed into Fort Calata Str proceed pass Nomathamsanqa School into Nonthinga Str proceed to J Moroko Str join Busakwe Str into Chief Albert Luthuli Rd into Voortrekker Str into Botha Str proceed into Durban Str to Durban str taxi rank, Uitenhage.
- 7.1.1.3. Uitenhage (Origin), Uitenhage (Destination) ecbrcwd382(3100L93100L900045820)From Durban Str taxi rank into Caledon Str proceed into Market Str into Birds Str into John Str (pick up and drop off) proceed into Cuyler Str cross bridge to join Rocklands Rd (pick up and drop off) to Rocklands turn into Wide Horizon Rd and to all farms surroundings or proceed straight to Rocklands garage (pick up & drop off), proceed via Thornhill and all surroundings farms and via Fairview (pick up and drop off) proceed to St. Albans (pick up & drop off) and return via the same route.
- 7.1.1.4. Uitenhage (Origin), Njoli Square (Nelson Mandela Rural) (Destination) ecbrcwd379(3100L93209UO00045817)From Durban Str Taxi Rank, Uitenhage into Durban Str into Algoa Rd via Despatch, join R75 into Ralo then into Koyana then into Njoli Square taxi rank and return via Daku Rd, Struandale Rd, Koyana Str and join R75 back to Durban Str Taxi Rank, Uitenhage.
- 7.1.1.5. Uitenhage (Origin), Uitenhage (Destination) ecbrcwd380(3100L93100L900045818)From Durban Str Taxi rank into Durban Str into Gibon Str into Kamesh Rd then turn into 24th Ave into Maduna Rd into 20th Ave, Tambo Village, then join 24th Ave and return via the same route.
- 7.1.1.6. Uitenhage (Origin), Graaff-Reinet (Destination) ecbrcwd384(3100L931006B10045822)From Durban Str Taxi Rank, Uitenhage into Durban Str into Market Str into Caledon Str into Church Str join Graaff-Reinet Rd onto the R75 via Bricks Field str, Jansenville (pick up & drop off) to Goedhals Square, Graaff-Reinet (pick up & drop off) and return via the same route.
- 7.1.1.7. Uitenhage (Origin), Kirkwood (Destination) ecbrcwd377(3100L931009Q10045815)From Durban Str Taxi Rank, Uitenhage into lower Drostdy join Caledon into Church Str then Graaff-Reinet Rd, turn onto R75 to Moses Mabida taxi rank, Kirkwood (pick up & drop off) and return via the same route. Or alternatively via Addo taxi rank.
- 7.1.1.8. Uitenhage (Origin), Uitenhage (Destination) ecbrcwd376(3100L93100L900045814)a) From Durban Str Taxi Rank into Durban Str into Magennis Rd into MelBrooks Rd into Matanzima Rd into Kama Str into Ngangelizwe into Ndlambe into Potao Str into Tshiwo Str into Phalo Str into Hlungulu into Hintsa into Phalo Str into Matanzima Rd into Nkulu Str into Siwasa Str into Siwani into Tyhulu Str into Reju Str into Reju Str joining Bucwa Str into Kwinana Str into Lindani

Cresc then into Mabandla Square and return via the same route.

- From Durban Str Taxi Rank into Durban Str into Magennis Rd into Melbrooks Rd into Matanzima Rd into Mabandla Rd into Bantom Str cross Bucwa Str then cross Nkohli Str then cross Zolile Nogcazi Str down into Bantom to the end of Tyok's ville, then into Helen Joseph into Philemon Kona into Fundam into Bucwa into Kwinana into Lindani Cresc into Mabandla Square and return via the same route.
- 7.1.1.9. Uitenhage (Origin), Port Elizabeth (Destination) ecbrcwd378(3100L93100NP00045816)From Durban Str Taxi Rank, Uitenhage into Durban Str into Algoa Rd via Despatch join R75 then into Uitenhage Road via Kwamagxaki and Kwadwesi then into Govan Mbeki ave into Holland Str into Strand Str Taxi Rank, Port Elizabeth and return via the same route.
- Uitenhage (Origin), Uitenhage (Destination) ecbrcwd375(3100L93100L900045813)a) From Durban Str Taxi Rank into Durban Str into Magennis Str into MelBrookes Ave cross the bridge into Matanzima Rd into Ponana Tini Rd into Zinto Str cross Pityana Str into Mondile Rd, join Ponana Tini Rd again and return via the same route.
 - From Durban Str Taxi Rank into Durban Str into Magennis Str into MelBrookes Ave cross the bridge into Matanzima Rd into Ponana Tini Rd into Mondile rd into Pilani Ntsiko Rd into Ngeyakhe Str into 1st Ave into Pilani Ntsiko Rd into Lawrence Vingi Rd into Ponana Tini Rd and return via the same route.
 - From Durban Str Taxi Rank into Durban Str into Magennis Str into MelBrookes Ave cross the bridge into Matanzima Rd into Ponana Tini Rd into Mbengo Rd into Pilani Ntsiko Rd into Lawrence Vingi into Ponana Tini Rd and return via the same route.
 - From Durban Str Taxi Rank into Durban Str into Magennis Str into MelBrooks Ave cross the bridge into Matanzima Rd into Ponana Tini Rd into Mondile str into Makapa Str into Dlala Str into Ponana Tini Rd and return via the same route

From Makapa Str into Nyanda Str into Nyarane Str cross Pityana Str into Ponana Tini Rd and return to Durban Str Taxi Rank

1) AOECWDLB1118 2) BLUE WOODS CABS AND TOURS (PTY)LTD 201405684907

3) 8 Sherwood Court, Flat No 6 Central, Port Elizabeth, 6001

4) not available New OI 5) 1 x 4 (Seating)

6)

Gazette Number: GGECWD238 (14 Nov 2015)

- 7.1.) Proposed List of Routes
- 7.1.1.) Unscheduled service
- 7.1.1.1. Port Elizabeth (Origin), Port Elizabeth (Destination) ECBRCWDUNSCHED017(3100NP3100NP00150346)SHUTTLE SERVICE FROM POINTS SITUATED WITHIN THE NELSON MANDELA METROPOLITAN AREA OF PORT ELIZABETH TO POINTS SITUATED WITHIN THE PROVINCES OF THE EASTERN CAPE AND WESTERN CAPE AND RETURN.
- 1) AOECWDLB1119 2) NOXOLO ITALIA MATIWANE 7405160708081
- 3) 138 NDLOVU STREET, NU1 MOTHERWELL, PORT ELIZABETH, 6211 PORT ELIZABETH UNCEDO SERVICE TAXI ASSOCIATION

- 4) not available New OL
- 5) 1 x 15 (Seating) 6) PORT ELIZABETH UNCEDO SERVICE TAXI ASSOCIATION Gazette Number: GGECWD238 (14 Nov 2015) P.O. Box 145, Main street, Port Elizabeth, 6001
- 7.1.) Proposed List of Routes
- 7.1.1.) Minibus taxi-type service
- 7.1.1.1. Port Elizabeth (Origin), Port Elizabeth (Destination) ecbrcwd428(3100NP3100NP00045875)From NU2 taxi rank, Motherwell turn into Ngonyama Rd, then into Maku Rd into Addo Rd into NU2, turn left to city off ramp M4 to Sidon Str into Darling Str into Govan Mbeki Ave, turn into Cawood Str, North End and return via the same route.
- 7.1.1.2. Port Elizabeth (Origin), Uitenhage (Destination) ecbrcwd429(3100NP3100L900045876)From Njoli Square taxi rank, Kwazakhele up Daku Rd, into Struandale Rd into Spondo Str into Uitenhage Rd via Despatch then join Algoa Rd turn into Drostdy Str into Constitution Rd taxi rank, Uitenhage and return via Kwamagxaki Ralo Str then Koyana Str into Njoli Rd to Njoli Square taxi rank.
- 7.1.1.3. Port Elizabeth (Origin), Port Elizabeth (Destination) ecbrcwd433(3100NP3100NP00045881)From Ngonyama taxi rank, Motherwell into Ngonyama Rd into Maku Rd into Addo Rd onto the N2 turn left to Kempston Rd off ramp up CJ Langenhoven Rd into Cape Rd into William Moffett Rd into Buffelsfontein Rd proceed till end of the Road at the Chinese Shop (Mount Pleasant) and return via the same route.

- 7.1.1.4. Port Elizabeth (Origin), Port Elizabeth (Destination) ecbrcwd434(3100NP3100NP00045883)From Ngonyama taxi rank, Motherwell into Ngonyama Rd into Maku Rd into Addo Rd onto the N2 turn left to city off ramp M4 turn left to Humewood then into University Rd proceed to UPE Entrance, Summerstrand (drop off only) and return via the same route.
- 7.1.1.5. Port Elizabeth (Origin), Port Elizabeth (Destination) ecbrcwd435(3100NP3100NP00045884)From Ngonyama taxi rank, Motherwell into Ngonyama Rd into Maku Rd into Addo Rd onto the N2 turn left to Kempston Rd off ramp up CJ Langenhoven Rd turn left to Greenacres Shopping Complex taxi rank and return via the same Route
- 7.1.1.6. Njoli Square (Nelson Mandela Rural) (Origin), Khayelitsha (Khayelitsha) (Destination) ecbrcwd443(3209UO4200P910045899)From Njoli taxi rank, Kwazakhele alond Daku Rd, into Struandale Rd, into Ntshekisa Rd, into Uitenhage Rd onto the N2, via Humansdorp, via Plettenberg Bay, Skosana taxi rank, (drop off & pick up) via Knysna, Nelson Str taxi rank (drop off & pick up) via George, Cradock Str taxi rank (drop off & pick up) via Mosselbay, Bill Jeffrey Dr taxi rank (drop off & pick up) via Riversdale, via Riviersonderend, via Swellendam, via Caledon, via Grabouw via Somerset West proceed to the Khayelitsha taxi rank, Cape Town (drop off & pick up) and return via the same route.
- 7.1.1.7. Njoli Square (Nelson Mandela Rural) (Origin), Johannesburg Other (Johannesburg South) (Destination) ecbrcwd444(3209UO12059J10045901)From Njoli taxi rank, Kwazakhele down Daku Rd then onto the M17 into Addo Rd onto the N2 Freeway, then onto the R67 via Whittlesea taxi rank (drop off & pick up) via Queenstown, turn onto the N6 via Aliwal North, via Rouxville, via Smithfield, via Reddersburg, via Bloemfontein, via Kroonstad, via Ventersburg then proceed to the Park Station taxi rank, Johannesburg (drop off & pick up) and return via Colesburg, onto the N9, via Noupoort, via Middelburg, via Cradock then onto the N10 via Cookhouse, via Paterson, onto the N2, into Addo Rd, onto M17 then into Daku Rd to Njoli taxi rank, Kwazakhele, Port Elizabeth.
- 7.1.1.8. Njoli Square (Nelson Mandela Rural) (Origin), East London (Destination) ecbrcwd445(3209UO31004U10045902)From Njoli taxi rank, Kwazakhele down Daku Rd then onto the M17 into Addo Rd onto the N2 via Ncanaha onto the R72 via Alexandria taxi rank (drop off & pick up) via Kenton-on-sea taxi rank (drop off & pick up) via Port Alfred taxi rank (drop off & pick up) proceed to North Str taxi rank, East London (drop off & pick up) and return via the same route.
- 7.1.1.9. Njoli Square (Nelson Mandela Rural) (Origin), Umtata (Destination) ecbrcwd448(3209UO3100LI10045905)From Njoli taxi rank, Kwazakhele down Daku Rd then onto the M17 into Addo Rd onto the N2 via Grahamstown, Raglan Str taxi rank (drop off & pick up) via Peddie taxi rank (drop off & pick up) via King William's Town, Market Square taxi rank (drop off & pick up) via Komga via Butterworth, Grubb Str taxi rank (drop off & pick up) then via Idutywa to Eagle Str taxi rank, Umtata (drop off & pick up) and return via the same route.
- 1) AOECWDLB1119 2) DOMINIQUE DAVID EDMUND 10 MACKELINA 8111055124082
- 3) 72 PRESIDENT STREET, KROONVALE, GRAAFF-REINET, 6281 NORWICH LONG DISTANCE TAXI ASSOCIATION

- 5) 1 x 15 (Seating)
- 6) NORWICH LONG DISTANCE TAXI ASSOCIATION PO BOX Gazette Number: GGECWD238 (14 Nov 2015) 22078, MAIN STREET, PORT ELIZABETH, 6001
- 7.1.) Proposed List of Routes
- 7.1.1.) Minibus taxi-type service
- 7.1.1.1. Graaff-Reinet (Origin), Cape Town CBD (City of Cape Town) (Destination) ecbrcwd251(31006B4209SS10045655)From taxi rank on the corner of Narsing & Snowdrop Str, Graaff-Reinet onto N9 via Jones str, Aberdeen (pick up & drop off) onto R61 via Beaufort West onto N1 via Leeugamka via Prins Albert via Lainsburg via Touwsriver via De Doorns via Worcester Station via Paarl to Belhar taxi rank on the corner of Alabama & Hanover Str, Cape Town (pick up & drop off) and return
 - Station via Paarl to Belhar taxi rank on the corner of Alabama & Hanover Str, Cape Town (pick up & drop off) and return via the same route.
- 7.1.1.2. Graaff-Reinet (Origin), George (Destination) ecbrcwd252(31006B41006410045656)From taxi rank on the corner of Narsing & Snowdrop Str, Graaff-Reinet via R75 and Then onto N9 via Jones Str, Aberdeen (pick up & drop off), via Dam Str, Willowmore (pick up & drop off) via Uniondale (pick up & drop off) to St. Marks Square, George (pick up & drop off) and return via the same route.
- 7.1.1.3. Graaff-Reinet (Origin), Queenstown (Destination) ecbrcwd253(31006B3100HT10045657)From taxi rank on the corner of Narsing & Snowdrop Str, Graaff-Reinet onto N9 onto R61 via Beeren Str taxi rank, Cradock(pick up & drop off), via Tarkastad (pick up & Drop off) to Queenstown taxi rank (drop off only) and return via the same route.
- 7.1.1.4. Graaff-Reinet (Origin), King Williams Town (Destination) ecbrcwd254(31006B31009P10045658)From taxi rank on the corner of Narsing & Snowdrop Str, Graaff-Reinet onto R75 Proceed via Adendorp onto R63 via Pearston (pick up & drop off) via Norwich taxi rank, Francis str, Somerset East (pick up & drop off) via Cookhouse (pick up & drop off) onto R32 via Bedford (pick up & drop off) via Adelaide (pick up & drop off) via Fort Beaufort (pick up & drop off) via Alice (pick up & drop off) proceed to Forum taxi rank in Lookey Str, King William's Town (pick up & drop off) and return via the same route.

- 7.1.1.5. Graaff-Reinet (Origin), Calvinia (Destination) ecbrcwd255(31006B91002J10045659)From taxi rank on the corner of Narsing & Snowdrop Str, Graaff-Reinet onto R63 via Murraysburg, via Victoria West to Calvinia (drop off only) and return via the same route.
- 7.1.1.6. Graaff-Reinet (Origin), Bloemfontein (Destination) ecbrcwd256(31006B71001G10045660)From taxi rank on the corner of Narsing & Snowdrop Str, Graaff-Reinet onto N9 via Bethesda (pick up & drop off) via Middelburg (pick up & drop off) via Rosmead (pick up & drop off) via Noupoort (pick up & drop off) onto N1 via Colesberg via Springfontein via Trompsburg via Edenburg to Mangaung taxi rank, Peet Str, Bloemfontein (pick up & drop off) and return via the same route.
- 7.1.1.7. Graaff-Reinet (Origin), Norwich (Nelson Mandela Rural) (Destination) ecbrcwd250(31006B3209UM10045654)From taxi rank on the corner of Narsing & Snowdrop Str, Graaff-Reinet via R75 to Springbok str, Jansenville (pick up & drop off) proceed via Wolwefontein (pick up & Drop off) via Kleinpoort (pick up & drop off) via Glenconner (pick up & drop off) proceed via Constitution taxi rank, in Durban str, Uitenhage (pick up & drop off) via old Uitenhage Rd via Kleinskool via Missionvale, via Uitenhage rd via Commercial rd into Govan Mbeki Ave proceed to Norwich taxi rank, Strand str, Port Elizabeth (pick up & drop off) and return via the same route.
- 7.1.1.8. Graaff-Reinet (Origin), Graaff-Reinet (Destination) ecbrcwd249(31006B31006B00045653)From Markplein taxi rank, Murrays Str into Fabriek Oval Dr into Springbok Str, in Republic Str, in Du Plessis Str, into Mimosa Str into East Str, into Vink Str into Protea Str, into Bree Str, into Asher Str, into Narsing Str, into Vygies Str, into Willie Deysel Str, into Arm Str, into Cockscomb Str into Gouwsblom Str to Geluksdal Taxi Rank and return via the same route.
- 7.1.1.9. Graaff-Reinet (Origin), Graaff-Reinet (Destination) ecbrcwd248(31006B31006B00045652)From Geluksdal taxi rank in Gousblom str, into Cockscomb Str, into Arm str into Willie Deysel Str into Vygie Str into Narsing str into Asher str into Breë Str into Protea str into Vink Str into Springbok Str into Fabriek Oval Dr into Kerk Str into Somerset Str into Markplein Str taxi rank and return via the same route.
- 1) AOECWDLB1119 2) N.H. ADAMS 7103070503086 18
- 3) 4 DAYIMANI STREET, KWAMAGXAKI, PORT ELIZABETH, 6001 PORT ELIZABETH AND DISTRICTS TAXI ASSOCIATION

4) not available New OL

- 5) 1 x 15 (Seating) Gazette Number: GGECWD238 (14 Nov 2015)
- 6) PORT ELIZABETH AND DISTRICTS TAXI ASSOCIATION 801 CORNER HOUSE, MAIN STREET, PORT ELIZABETH, 6001
- 7.1.) Proposed List of Routes
- 7.1.1.) Minibus taxi-type service
- 7.1.1.1. Veeplaas (Nelson Mandela Rural) (Origin), DURBAN (Korsten) (Destination) ecbrcwd029(32007X332AQQ00045307)From Crown taxi rank, Koyana Str, Veeplaas along Koyana Str into Spondo Str into

Uitenhage Rd into Chase Str into Keeton Str into Lindsay Rd into Standford Rd into Durban Rd taxi rank, Korsten and return via the same route.

- 7.1.1.2. Veeplaas (Nelson Mandela Rural) (Origin), Griffin Street Taxi Rank (Port Elizabeth) (Destination) ecbrcwd030(32007X320AG900045308)From Crown taxi rank, Koyana Str, Veeplaas along Koyana Str into Njoli Rd into
 Ntshekisa str into Commercial Rd into Govan Mbeki Ave into Griffen Str taxi rank And return via the same route or via
 Settlers freeway into Commercial Rd into Uitenhage Rd into Spondo Str into Soweto Square into Mbane str into Koyana
 Str to Crown taxi rank, Koyana Str.
- 7.1.1.3. KwaNoxolo (Nelson Mandela Rural) (Origin), Griffin Street Taxi Rank (Port Elizabeth) (Destination) ecbrcwd032(320079320AG900045309)From KwaNoxolo Township taxi rank into old Uitenhage Rd through Kleinskool, Main Rd, Missionvale into Uitenhage Rd into Commercial Rd, into Govan Mbeki Ave into Griffen Str taxi rank and return via Holland str onto Settlers Freeway into Commercial Rd into Uitenhage Rd, Main Rd, Missionvale, Kleinskool to KwaNoxolo taxi rank.
- 7.1.1.4. NU6 Motherwell (Nelson Mandela Rural) (Origin), Griffin Street Taxi Rank (Port Elizabeth) (Destination) ecbrcwd038(3209UR320AG900045315)From NU6 taxi rank, Weza Str, Motherwell into Nzunga Str onto M17 into old Grahamstown Rd through Swartkops, onto N2 freeway through to Griffen Str taxi rank and return via M17 into Nzunga Str into Weza Str into Nyara str into Kaulela Str into Tyityaba Str into Nkcembe Str to Xhama str taxi rank, N12, Motherwell.
- 7.1.1.5. GOVAN MBEKI (PE-Central) (Origin), UPE (Urban) (Nelson Mandela Rural) (Destination) ecbrcwd042(332AG83209UN00045342)From Griffen str taxi rank, Holland Str into Govan Mbeki Ave onto Settlers freeway into Humewood Dr into 2nd Ave into College Campus, into 3rd Ave into Erasmus dr into Admirelity Dr into University Drive and turn at UPE Entrance and return via the same route.
- 7.1.1.6. Griffin Street Taxi Rank (Port Elizabeth) (Origin), East London (Destination) ecbrcwd055(320AG931004U10045358)From Griffen Str taxi rank Holland Str into Govan Mbeki Avenue onto Settlers

Freeway, N2 north via Colchester, via Grahamstown, via Beaufort Street taxi rank (drop off) via Peddie taxi rank (drop off) to Cathcart Str taxi rank, King William's Town (pick up & drop off) proceed onto N2 to Mdantsane, Qumza High Way taxi rank, East London (pick up & drop off) and return via the same route.

- 7.1.1.7. NGONYAMA (Motherwell) (Origin), Uitenhage (Destination) ecbrcwd059(332KSP3100L900045363)From Ngxungxu taxi rank, NU1, Ngonyama str, Motherwell along Ngoyama str into Maku rd into Addo rd onto M20 onto M6 Despatch rd into Durban rd taxi rank, Uitenhage (pick up & drop off) and return via the same route.
- 7.1.1.8. Griffin Street Taxi Rank (Port Elizabeth) (Origin), Humansdorp (Destination) ecbrcwd062(320AG931008810045366)From Griffin Str taxi rank Holland Str into Govan Mbeki Ave onto Settlers Freeway, onto N2 via R330 to Hankey Main Rd taxi rank (pick up & drop off) proceed R330 to Meerblock taxi rank, Jeffreys Bay (pick up & drop off) back onto R330 onto R102 to Humansdorp taxi rank (pick up & drop off) and return via R102 onto N2 to Griffen Str taxi rank, Port Elizabeth.
- 1) AOECWDLB1119 2) T.D Gwecane 5303115636089 54
- 22 NXELE STREET, KWA-NOBHULE, UITENHAGE,
 6242 Uitenhage and District Taxi Association

- 4) not available New OL
- 5) 1 x 15 (Seating)
 1330 Gazette Number:
- 6) Uitenhage and District Taxi Association PO Box 1330, Uitenhage , Uitenhage , 6230
- Gazette Number: GGECWD238 (14 Nov 2015)

- 7.1.) Proposed List of Routes
- 7.1.1.) Minibus taxi-type service
- 7.1.1.1. Uitenhage (Origin), Uitenhage (Destination) ecbrcwd375(3100L93100L900045813)a) From Durban Str Taxi Rank into Durban Str into Magennis Str into MelBrookes Ave cross the bridge into Matanzima Rd into Ponana Tini Rd into Zinto Str cross Pityana Str into Mondile Rd, join Ponana Tini Rd again and return via the same route.
 - b) From Durban Str Taxi Rank into Durban Str into Magennis Str into MelBrookes Ave cross the bridge into Matanzima Rd into Ponana Tini Rd into Mondile rd into Pilani Ntsiko Rd into Ngeyakhe Str into 1st Ave into Pilani Ntsiko Rd into Lawrence Vinqi Rd into Ponana Tini Rd and return via the same route.
 - c) From Durban Str Taxi Rank into Durban Str into Magennis Str into MelBrookes Ave cross the bridge into Matanzima Rd into Ponana Tini Rd into Mbengo Rd into Pilani Ntsiko Rd into Lawrence Vinqi into Ponana Tini Rd and return via the same route.
 - d) From Durban Str Taxi Rank into Durban Str into Magennis Str into MelBrooks Ave cross the bridge into Matanzima Rd into Ponana Tini Rd into Mondile str into Makapa Str into Dlala Str into Ponana Tini Rd and return via the same route

or

From Makapa Str into Nyanda Str into Nxarane Str cross Pityana Str into Ponana Tini Rd and return to Durban Str Taxi Rank.

- 7.1.1.2. Uitenhage (Origin), Port Elizabeth (Destination) ecbrcwd378(3100L93100NP00045816)From Durban Str Taxi Rank, Uitenhage into Durban Str into Algoa Rd via Despatch join R75 then into Uitenhage Road via Kwamagxaki and Kwadwesi then into Govan Mbeki ave into Holland Str into Strand Str Taxi Rank, Port Elizabeth and return via the same route.
- 7.1.1.3. Uitenhage (Origin), Uitenhage (Destination) ecbrcwd376(3100L93100L900045814)a) From Durban Str Taxi Rank into Durban Str into Magennis Rd into MelBrooks Rd into Matanzima Rd into Kama Str into Ngangelizwe into Ndlambe into Potao Str into Tshiwo Str into Phalo Str into Hlungulu into Hintsa into Phalo Str into Matanzima Rd into Nkulu Str into Siwasa Str into Siwani into Tyhulu Str into Rayi Str into Relu Str joining Bucwa Str into Kwinana Str into Lindani Cresc then into Mabandla Square and return via the same route.
 - b) From Durban Str Taxi Rank into Durban Str into Magennis Rd into Melbrooks Rd into Matanzima Rd into Mabandla Rd into Bantom Str cross Bucwa Str then cross Nkohli Str then cross Zolile Nogcazi Str down into Bantom to the end of Tyok's ville, then into Helen Joseph into Philemon Kona into Fundam into Bucwa into Kwinana into Lindani Cresc into Mabandla Square and return via the same route.
- 7.1.1.4. Uitenhage (Origin), Kirkwood (Destination) ecbrcwd377(3100L931009Q10045815)From Durban Str Taxi Rank, Uitenhage into lower Drostdy join Caledon into Church Str then Graaff-Reinet Rd, turn onto R75 to Moses Mabida taxi rank, Kirkwood (pick up & drop off) and return via the same route. Or alternatively via Addo taxi rank.
- 7.1.1.5. Uitenhage (Origin), Uitenhage (Destination) ecbrcwd380(3100L93100L900045818)From Durban Str Taxi rank into Durban Str into Gibon Str into Kamesh Rd then turn into 24th Ave into Maduna Rd into 20th Ave, Tambo Village, then join 24th Ave and return via the same route.
- 7.1.1.6. Uitenhage (Origin), Njoli Square (Nelson Mandela Rural) (Destination) ecbrcwd379(3100L93209UO00045817)From Durban Str Taxi Rank, Uitenhage into Durban Str into Algoa Rd via Despatch, join R75 into Ralo then into Koyana then

- into Njoli Square taxi rank and return via Daku Rd, Struandale Rd, Koyana Str and join R75 back to Durban Str Taxi Rank, Uitenhage.
- 7.1.1.7. Uitenhage (Origin), Uitenhage (Destination) ecbrcwd382(3100L93100L900045820)From Durban Str taxi rank into Caledon Str proceed into Market Str into Birds Str into John Str (pick up and drop off) proceed into Cuyler Str cross bridge to join Rocklands Rd (pick up and drop off) to Rocklands turn into Wide Horizon Rd and to all farms surroundings or proceed straight to Rocklands garage (pick up & drop off), proceed via Thornhill and all surroundings farms and via Fairview (pick up and drop off) proceed to St. Albans (pick up & drop off) and return via the same route.
- 7.1.1.8. Uitenhage (Origin), Despatch (Destination) ecbrcwd381(3100L931004700045819)From Durban Str taxi rank proceed into Algoa Rd pass Goodyear and Volkswagen factories pass the bridge and turn into Botha Rd into Main Rd, Despatch proceed across the robot into Azalia Park and turn back into Main Rd, Despatch proceed until turn into Handel Str into Berg Str into Bergsig Str proceed to Daleview pass Resevoir Hills proceed and turn into Lorrie Rd pass Kayamnandi Cemetary into Thobil Busakwe Str down to 4-way stop proceed into Fort Calata Str proceed pass Nomathamsanqa School into Nonthinga Str proceed to J Moroko Str join Busakwe Str into Chief Albert Luthuli Rd into Voortrekker Str into Botha Str proceed into Durban Str to Durban str taxi rank, Uitenhage.
- 7.1.1.9. Uitenhage (Origin), Umtata (Destination) ecbrcwd383(3100L93100L110045821)From Durban Str Taxi Rank, Uitenhage into Durban Str into Drostdy Rd into Caledon Str to Riebeeck Hoogte into Daniel Pienaar Rd into Addo Rd into Coega Rd join the N2 via Beaufort str taxi rank, Grahamstown (pick up & drop off) via Peddie (pick up & drop off) via Walker str taxi rank, King William's Town (pick up & drop off) via Main str, Bisho (pick up & drop off) via Butterworth via Main str, Komga (pick up & drop off) via Main str, Idutywa (pick up & drop off) straight into Mandela Dr into the taxi rank at York Rd, Umtata (pick up & drop off)and return via the same route.
- 7.1.1.1 Uitenhage (Origin), Graaff-Reinet (Destination) ecbrcwd384(3100L931006B10045822)From Durban Str Taxi Rank, Uitenhage into Durban Str into Market Str into Caledon Str into Church Str join Graaff-Reinet Rd onto the R75 via Bricks Field str, Jansenville (pick up & drop off) to Goedhals Square, Graaff-Reinet (pick up & drop off) and return via the same route.
- 1) AOECWDLB1119 2) DUMA RONNY NTLESI 66092358410893) 13 JOE SLOVE STREET, JEFFREYS BAY, 6300 83 Humansdorp Taxi Association
- 4) not available New OL
- 6) Humansdorp Taxi Association P.O Box 1359, Humansdorp, Gazette Number: GGECWD238 (14 Nov 2015) Humansdorp, 6300
- 7.1.) Proposed List of Routes
- 7.1.1.) Minibus taxi-type service
- 7.1.1.1. Jeffrey's Bay (Origin), Humansdorp (Destination) ecbrcwd149(31008Y31008800045524)From the Friendly Grocer taxi rank, Jeffreys Bay onto R102 to Humansdorp taxi rank (pick up & drop off) and return via the same route.

5) 1 x 6 (Seating)

- 7.1.1.2. Jeffrey's Bay (Origin), Patensie (Destination) ecbrcwd150(31008Y3100GK00045525)From the Friendly Grocer taxi rank, Jeffreys Bay onto R102 to Humansdorp taxi rank (pick up & drop off) onto R330 via Hankey taxi rank (pick up & drop off) to Patensie taxi rank (pick up & drop off) and return via the same route.
- 7.1.1.3. Jeffrey's Bay (Origin), Mosselbay (Destination) ecbrcwd153(31008Y4100EE10045529)From the Friendly Grocer taxi rank, Jeffreys Bay onto R102 via Humansdorp taxi rank (pick up & drop off) via Clarkson shelters (pick up & drop off) onto N2 via Stormsriver Post Office (pick up & drop off), via Kwanokuthula taxk rank, Plettenberg Bay (drop off)via Thembalethu taxi rank, George (drop off) to Kwanongaba taxi rank, Mossel Bay (drop off) and return via the same route.
- 7.1.1.4. Jeffrey's Bay (Origin), King Williams Town (Destination) ecbrcwd154(31008Y31009P10045530)From the Friendly Grocer taxi rank, Jeffreys Bay onto the N2 via Port Elizabeth via Grahamstown via Peddie to the Forum taxi rank, King William,s Town (pick up & drop off) and return via the same route.
- 7.1.1.5. Jeffrey's Bay (Origin), Queenstown (Destination) ecbrcwd155(31008Y3100HT10045531)From the Friendly Grocer taxi rank, Jeffreys Bay onto the N2 via Port Elizabeth via Grahamstown onto R67 via Fort Beaufort to the Corner House, Queenstown (pick up & drop off) and return via the same route.
- 7.1.1.6. Jeffrey's Bay (Origin), Kirkwood (Destination) ecbrcwd156(31008Y31009Q10045532)From the Friendly Grocer taxi rank, Jeffreys Bay onto the N2 via Thornhill station (pick up & drop off) onto R334 via Durban rd taxi rank, Uitenhage (pick up & drop off) to Enon taxi rank, Kirkwood (pick up & drop off) and return via the same route.
- 7.1.1.7. Jeffrey's Bay (Origin), Pietersburg (Destination) ecbrcwd157(31008Y5100H410045533)From Jeffreys Bay taxi rank onto the N2 via Port Elizabeth via Grahamstown via Fort Beaufort onto N5 via Queenstown via Aliwal North (pick up & drop off) via Bloemfontein onto N1 via Kroonstad via, Pretoria (pick up & drop off) proceed to Moria taxi rank, Pietersburg (pick up & drop off) and return via the same route.
- 7.1.1.8. Jeffrey's Bay (Origin), Port Shepstone (Destination) ecbrcwd158(31008Y2100HE10045534)From Jeffreys Bay taxi rank

onto the R102 onto the N2 via Port Elizabeth via Grahamstown via Bisho via Butterworth via Umtata via Mount Frere via Bizana to Sgodini taxi rank, Port Shepstone (pick up & drop off) and return via the same route.

1) AOECWDLB1119 2) NKULULEKO FAKU 7312256730088 84

3) 7310 BLADE NZIMANDE STREET, JEFFREY'S BAY, JEFFREY'S BAY, 6330 Humansdorp Taxi Association

4) not available New OL

5) 1 x 6 (Seating)

6) Humansdorp Taxi Association P.O Box 1359, Humansdorp, Humansdorp, 6300

Gazette Number: GGECWD238 (14 Nov 2015)

- 7.1.) Proposed List of Routes
- 7.1.1.) Minibus taxi-type service
- 7.1.1.1. Jeffrey's Bay (Origin), Humansdorp (Destination) ecbrcwd149(31008Y31008800045524)From the Friendly Grocer taxi rank, Jeffreys Bay onto R102 to Humansdorp taxi rank (pick up & drop off) and return via the same route.
- 7.1.1.2. Jeffrey's Bay (Origin), Patensie (Destination) ecbrcwd150(31008Y3100GK00045525)From the Friendly Grocer taxi rank, Jeffreys Bay onto R102 to Humansdorp taxi rank (pick up & drop off) onto R330 via Hankey taxi rank (pick up & drop off) to Patensie taxi rank (pick up & drop off) and return via the same route.
- 7.1.1.3. Jeffrey's Bay (Origin), Mosselbay (Destination) ecbrcwd153(31008Y4100EE10045529)From the Friendly Grocer taxi rank, Jeffreys Bay onto R102 via Humansdorp taxi rank (pick up & drop off) via Clarkson shelters (pick up & drop off) onto N2 via Stormsriver Post Office (pick up & drop off), via Kwanokuthula taxk rank, Plettenberg Bay (drop off)via Thembalethu taxi rank, George (drop off) to Kwanonqaba taxi rank, Mossel Bay (drop off) and return via the same route.
- 7.1.1.4. Jeffrey's Bay (Origin), King Williams Town (Destination) ecbrcwd154(31008Y31009P10045530)From the Friendly Grocer taxi rank, Jeffreys Bay onto the N2 via Port Elizabeth via Grahamstown via Peddie to the Forum taxi rank, King William,s Town (pick up & drop off) and return via the same route.
- 7.1.1.5. Jeffrey's Bay (Origin), Queenstown (Destination) ecbrcwd155(31008Y3100HT10045531)From the Friendly Grocer taxi rank, Jeffreys Bay onto the N2 via Port Elizabeth via Grahamstown onto R67 via Fort Beaufort to the Corner House, Queenstown (pick up & drop off) and return via the same route.
- 7.1.1.6. Jeffrey's Bay (Origin), Kirkwood (Destination) ecbrcwd156(31008Y31009Q10045532)From the Friendly Grocer taxi rank, Jeffreys Bay onto the N2 via Thornhill station (pick up & drop off) onto R334 via Durban rd taxi rank, Uitenhage (pick up & drop off) to Enon taxi rank, Kirkwood (pick up & drop off) and return via the same route.
- 7.1.1.7. Jeffrey's Bay (Origin), Pietersburg (Destination) ecbrcwd157(31008Y5100H410045533)From Jeffreys Bay taxi rank onto the N2 via Port Elizabeth via Grahamstown via Fort Beaufort onto N5 via Queenstown via Aliwal North (pick up & drop off) via Bloemfontein onto N1 via Kroonstad via, Pretoria (pick up & drop off) proceed to Moria taxi rank, Pietersburg (pick up & drop off) and return via the same route.
- 7.1.1.8. Jeffrey's Bay (Origin), Port Shepstone (Destination) ecbrcwd158(31008Y2100HE10045534)From Jeffreys Bay taxi rank onto the R102 onto the N2 via Port Elizabeth via Grahamstown via Bisho via Butterworth via Umtata via Mount Frere via Bizana to Sgodini taxi rank, Port Shepstone (pick up & drop off) and return via the same route.

1) AOECWDLB1120 2) MJ Msuthu 7105245544085

3) 20972 GOVAN MBEKI, KLEINSKOOL, PORT ELIZABETH, 6005 PORT ELIZABETH AND DISTRICTS TAXI ASSOCIATION

4) not available New OL

5) 1 x 13 (Seating)

6) PORT ELIZABETH AND DISTRICTS TAXI ASSOCIATION 801 CORNER HOUSE, MAIN STREET, PORT ELIZABETH, 6001

Gazette Number: GGECWD238 (14 Nov 2015)

- 7.1.) Proposed List of Routes
- 7.1.1.) Minibus taxi-type service
- 7.1.1.1. Njoli Square (Nelson Mandela Rural) (Origin), Griffin Street Taxi Rank (Port Elizabeth) (Destination) ecbrcwd021(3209UO320AG900045298)From Njoli Square, Kwazakhele along Njoli Rd into Ntshekisa Str into Commercial Rd,

Govan Mbeki Ave to Griffen Str Taxi Rank and return via Holland Str into Govan Mbeki Ave onto Settlers Freeway into Burman Road into Old Grahamstown Rd into Ferguson via Mendi Rd into Ngesi str into Ntshekisa Rd into Njoli Road to Njoli Square, Kwazakhele.

7.1.1.2. Veeplaas (Nelson Mandela Rural) (Origin), Griffin Street Taxi Rank (Port Elizabeth) (Destination) - ecbrcwd030(32007X320AG900045308)From Crown taxi rank, Koyana Str, Veeplaas along Koyana Str into Njoli Rd into Ntshekisa str into Commercial Rd into Govan Mbeki Ave into Griffen Str taxi rank And return via the same route or via Settlers freeway into Commercial Rd into Uitenhage Rd into Spondo Str into Soweto Square into Mbane str into Koyana

Str to Crown taxi rank, Koyana Str.

- 7.1.1.3. KwaNoxolo (Nelson Mandela Rural) (Origin), Griffin Street Taxi Rank (Port Elizabeth) (Destination) ecbrcwd032(320079320AG900045309)From KwaNoxolo Township taxi rank into old Uitenhage Rd through Kleinskool, Main Rd, Missionvale into Uitenhage Rd into Commercial Rd, into Govan Mbeki Ave into Griffen Str taxi rank and return via Holland str onto Settlers Freeway into Commercial Rd into Uitenhage Rd, Main Rd, Missionvale, Kleinskool to KwaNoxolo taxi rank.
- 7.1.1.4. Motherwell (Nelson Mandela Rural) (Origin), DURBAN (Korsten) (Destination) ecbrcwd039(3200JS332AQQ00045316)From NU1 taxi rank, Motherwell along Ngonyama str into Maku rd into Addo rd onto N2 Freeway into Kempston rd into Durban rd taxi rank, Korsten and return via Kempston rd, N2, Addo rd, onto M17 into Tyinirha str into Ngonyama str to NU6 taxi rank.
- 7.1.1.5. MBEKI (New Brighton) (Origin), DURBAN (Korsten) (Destination) ecbrcwd050(332GQT332AQQ00045353)From Zinyoka taxi rank, Mbeki rd along Mbeki rd into Gxilishe str into old Uitenhage rd through Missionvale into Main rd, Algoa Park into Chase str into Standford rd into Durban Rd taxi rank, Korsten and return via the same route.
- 1) AOECWDLB1120 2) MJ Msuthu 7105245544085
- 3) 20972 GOVAN MBEKI, KLEINSKOOL, PORT ELIZABETH, 6005 PORT ELIZABETH AND DISTRICTS TAXI ASSOCIATION

- 5) 1 x 13 (Seating)
- 6) PORT ELIZABETH AND DISTRICTS TAXI ASSOCIATION 801 CORNER HOUSE, MAIN STREET, PORT ELIZABETH, 6001
- Gazette Number: GGECWD238 (14 Nov 2015)

- 7.1.) Proposed List of Routes
- 7.1.1.) Minibus taxi-type service
- 7.1.1.1. Veeplaas (Nelson Mandela Rural) (Origin), DURBAN (Korsten) (Destination) ecbrcwd029(32007X332AQQ00045307)From Crown taxi rank, Koyana Str, Veeplaas along Koyana Str into Spondo Str into Uitenhage Rd into Chase Str into Keeton Str into Lindsay Rd into Standford Rd into Durban Rd taxi rank, Korsten and return via the same route.
- 7.1.1.2. Veeplaas (Nelson Mandela Rural) (Origin), Griffin Street Taxi Rank (Port Elizabeth) (Destination) ecbrcwd030(32007X320AG900045308)From Crown taxi rank, Koyana Str, Veeplaas along Koyana Str into Nishekisa str into Commercial Rd into Govan Mbeki Ave into Griffen Str taxi rank And return via the same route or via Settlers freeway into Commercial Rd into Uitenhage Rd into Spondo Str into Soweto Square into Mbane str into Koyana Str to Crown taxi rank, Koyana Str.
- 7.1.1.3. KwaNoxolo (Nelson Mandela Rural) (Origin), Griffin Street Taxi Rank (Port Elizabeth) (Destination) ecbrcwd032(320079320AG900045309)From KwaNoxolo Township taxi rank into old Uitenhage Rd through Kleinskool, Main Rd, Missionvale into Uitenhage Rd into Commercial Rd, into Govan Mbeki Ave into Griffen Str taxi rank and return via Holland str onto Settlers Freeway into Commercial Rd into Uitenhage Rd, Main Rd, Missionvale, Kleinskool to KwaNoxolo taxi rank.
- 7.1.1.4. NU6 Motherwell (Nelson Mandela Rural) (Origin), Griffin Street Taxi Rank (Port Elizabeth) (Destination) ecbrcwd038(3209UR320AG900045315)From NU6 taxi rank, Weza Str, Motherwell into Nzunga Str onto M17 into old Grahamstown Rd through Swartkops, onto N2 freeway through to Griffen Str taxi rank and return via M17 into Nzunga Str into Weza Str into Nyara str into Kaulela Str into Tyityaba Str into Nkcembe Str to Xhama str taxi rank, N12, Motherwell.
- 7.1.1.5. NJOLI (Kwazakhele) (Origin), Siwalala Taxi Rank (Destination) ecbrcwd057(332GEE30014I10045360)From Singlemen's Quarters taxi rank, Njoli Rd, Kwazakhele into Ntshekisa Str into Ferguson Rd into old Grahamstown rd onto N2 via Nanaga via Grahamstown via Peddie via King William's Town via Komga via Butterworth (drop off) via Idutywa (drop off), via Umtata Main rank, York rd (pick up & drop off) and return via the same route.
- 7.1.1.6. NJOLI (Kwazakhele) (Origin), Engcobo (Destination) ecbrcwd058(332GEE31005D10045362)From Singlemen's Quarters taxi rank, Njoli rd, Kwazakhele into Ntshekisa Str into Ferguson Rd into old Grahamstown Rdn into Baxter Rd into Burman Rd onto N2 via Nanaga via Grahamstown, via Fort Beaufort via Seymour via Whittlesea via Queenstown via Cofimvaba to Engcobo High str taxi rank (pick up & drop off) and return via the same route.
- 7.1.1.7. Griffin Street Taxi Rank (Port Elizabeth) (Origin), Humansdorp (Destination) ecbrcwd062(320AG931008810045366)From Griffin Str taxi rank Holland Str into Govan Mbeki Ave onto Settlers Freeway, onto N2 via R330 to Hankey Main Rd taxi rank (pick up & drop off) proceed R330 to Meerblock taxi rank, Jeffreys Bay (pick up & drop off) back onto R330 onto R102 to Humansdorp taxi rank (pick up & drop off) and return via R102 onto N2 to Griffen Str taxi rank, Port Elizabeth.
- 7.1.1.8. KwaNoxolo (Nelson Mandela Rural) (Origin), Korsten (Nelson Mandela Rural) (Destination) -

ecbrcwd031(3200793200CY00047119)From KwaNoxolo Township taxi rank into old Uitenhage Rd through Kleinskool, into Main Rd, Missionvale, into Main Rd, Algoa Park into Chase Str into Standford Rd into Durban Rd taxi rank, Korsten and return via the same route.

- 1) AOECWDLB1120 2) LUNGA JAMES SINYANZA 71 7704155415086
- 162 Mgwanqa Street N6, Motherwell, Port Elizabeth, 6210 PORT ELIZABETH UNCEDO SERVICE TAXI ASSOCIATION

- 5) 1 x 15 (Seating)
- 6) PORT ELIZABETH UNCEDO SERVICE TAXI ASSOCIATION Gazette Number: GGECWD238 (14 Nov 2015) P.O. Box 145, Main street, Port Elizabeth, 6001
- 7.1.) Proposed List of Routes
- 7.1.1.) Minibus taxi-type service
- 7.1.1.1. Port Elizabeth (Origin), Port Elizabeth (Destination) ecbrcwd428(3100NP3100NP00045875)From NU2 taxi rank, Motherwell turn into Ngonyama Rd, then into Maku Rd into Addo Rd into NU2, turn left to city off ramp M4 to Sidon Str into Darling Str into Govan Mbeki Ave, turn into Cawood Str, North End and return via the same route.
- 7.1.1.2. Port Elizabeth (Origin), Uitenhage (Destination) ecbrcwd429(3100NP3100L900045876)From Njoli Square taxi rank, Kwazakhele up Daku Rd, into Struandale Rd into Spondo Str into Uitenhage Rd via Despatch then join Algoa Rd turn into Drostdy Str into Constitution Rd taxi rank, Uitenhage and return via Kwamagxaki Ralo Str then Koyana Str into Njoli Rd to Njoli Square taxi rank.
- 7.1.1.3. Port Elizabeth (Origin), Port Elizabeth (Destination) ecbrcwd433(3100NP3100NP00045881)From Ngonyama taxi rank, Motherwell into Ngonyama Rd into Maku Rd into Addo Rd onto the N2 turn left to Kempston Rd off ramp up CJ Langenhoven Rd into Cape Rd into William Moffett Rd into Buffelsfontein Rd proceed till end of the Road at the Chinese Shop (Mount Pleasant) and return via the same route.
- 7.1.1.4. Port Elizabeth (Origin), Port Elizabeth (Destination) ecbrcwd434(3100NP3100NP00045883)From Ngonyama taxi rank, Motherwell into Ngonyama Rd into Maku Rd into Addo Rd onto the N2 turn left to city off ramp M4 turn left to Humewood then into University Rd proceed to UPE Entrance, Summerstrand (drop off only) and return via the same route.
- 7.1.1.5. Port Elizabeth (Origin), Port Elizabeth (Destination) ecbrcwd435(3100NP3100NP00045884)From Ngonyama taxi rank, Motherwell into Ngonyama Rd into Maku Rd into Addo Rd onto the N2 turn left to Kempston Rd off ramp up CJ Langenhoven Rd turn left to Greenacres Shopping Complex taxi rank and return via the same Route
- 7.1.1.6. Njoli Square (Nelson Mandela Rural) (Origin), Khayelitsha (Khayelitsha) (Destination) ecbrcwd443(3209UO4200P910045899)From Njoli taxi rank, Kwazakhele alond Daku Rd, into Struandale Rd, into Ntshekisa Rd, into Uitenhage Rd onto the N2, via Humansdorp, via Plettenberg Bay, Skosana taxi rank, (drop off & pick up) via Knysna, Nelson Str taxi rank (drop off & pick up) via George, Cradock Str taxi rank (drop off & pick up) via Mosselbay, Bill Jeffrey Dr taxi rank (drop off & pick up) via Riversdale, via Riviersonderend, via Swellendam, via Caledon, via Grabouw via Somerset West proceed to the Khayelitsha taxi rank, Cape Town (drop off & pick up) and return via the same route.
- 7.1.1.7. Njoli Square (Nelson Mandela Rural) (Origin), Johannesburg Other (Johannesburg South) (Destination) ecbrcwd444(3209UO12059J10045901)From Njoli taxi rank, Kwazakhele down Daku Rd then onto the M17 into Addo Rd onto the N2 Freeway, then onto the R67 via Whittlesea taxi rank (drop off & pick up) via Queenstown, turn onto the N6 via Aliwal North, via Rouxville, via Smithfield, via Reddersburg, via Bloemfontein, via Kroonstad, via Ventersburg then proceed to the Park Station taxi rank, Johannesburg (drop off & pick up) and return via Colesburg, onto the N9, via Noupoort, via Middelburg, via Cradock then onto the N10 via Cookhouse, via Paterson, onto the N2, into Addo Rd, onto M17 then into Daku Rd to Njoli taxi rank, Kwazakhele, Port Elizabeth.
- 7.1.1.8. Njoli Square (Nelson Mandela Rural) (Origin), East London (Destination) ecbrcwd445(3209UO31004U10045902)From Njoli taxi rank, Kwazakhele down Daku Rd then onto the M17 into Addo Rd onto the N2 via Ncanaha onto the R72 via Alexandria taxi rank (drop off & pick up) via Kenton-on-sea taxi rank (drop off & pick up) via Port Alfred taxi rank (drop off & pick up) proceed to North Str taxi rank, East London (drop off & pick up) and return via the same route.
- 7.1.1.9. Njoli Square (Nelson Mandela Rural) (Origin), Umtata (Destination) ecbrcwd448(3209UO3100Ll10045905)From Njoli taxi rank, Kwazakhele down Daku Rd then onto the M17 into Addo Rd onto the N2 via Grahamstown, Raglan Str taxi rank (drop off & pick up) via Peddie taxi rank (drop off & pick up) via King William's Town, Market Square taxi rank (drop off & pick up) via Komga via Butterworth, Grubb Str taxi rank (drop off & pick up) then via Idutywa to Eagle Str taxi rank, Umtata (drop off & pick up) and return via the same route.
- 1) AOECWDLB1120 2) M.M. MAJEKE 7704096057088 73
- 3) 46 MAZWAZWA STREET, NU7 MOTHERWELL, PORT ELIZABETH, 6211 PORT ELIZABETH AND DISTRICTS TAXI ASSOCIATION

4) not available New OL

- 5) 1 x 15 (Seating) Gazette Number:
- 6) PORT ELIZABETH AND DISTRICTS TAXI ASSOCIATION 801 CORNER HOUSE, MAIN STREET, PORT ELIZABETH, 6001

GGECWD238 (14 Nov 2015)

- 7.1.) Proposed List of Routes
- 7.1.1.) Minibus taxi-type service
- 7.1.1.1. Njoli Square (Nelson Mandela Rural) (Origin), Griffin Street Taxi Rank (Port Elizabeth) (Destination) ecbrcwd021(3209UO320AG900045298)From Njoli Square, Kwazakhele along Njoli Rd into Ntshekisa Str into Commercial Rd, Govan Mbeki Ave to Griffen Str Taxi Rank and return via Holland Str into Govan Mbeki Ave onto Settlers Freeway into Burman Road into Old Grahamstown Rd into Ferguson

via Mendi Rd into Ngesi str into Ntshekisa Rd into Njoli Road to Njoli Square, Kwazakhele.

- 7.1.1.2. NU6 Motherwell (Nelson Mandela Rural) (Origin), Griffin Street Taxi Rank (Port Elizabeth) (Destination) ecbrcwd038(3209UR320AG900045315)From NU6 taxi rank, Weza Str, Motherwell into Nzunga Str onto M17 into old Grahamstown Rd through Swartkops, onto N2 freeway through to Griffen Str taxi rank and return via M17 into Nzunga Str into Weza Str into Nyara str into Kaulela Str into Tyityaba Str into Nkcembe Str to Xhama str taxi rank, N12, Motherwell.
- 7.1.1.3. GOVAN MBEKI (PE-Central) (Origin), UPE (Urban) (Nelson Mandela Rural) (Destination) ecbrcwd042(332AG83209UN00045342)From Griffen str taxi rank, Holland Str into Govan Mbeki Ave onto Settlers freeway into Humewood Dr into 2nd Ave into College Campus, into 3rd Ave into Erasmus dr into Admirelity Dr into University Drive and turn at UPE Entrance and return via the same route.
- 7.1.1.4. MKWENKWE (KwaDwesi) (Origin), Griffin Street Taxi Rank (Port Elizabeth) (Destination) ecbrcwd046(332EVB320AG900045349)From Mkwenkwe str taxi rank, Kwadwesi along Mkwenkwe str cross Uitenhage rd into Ralo str into Bethelsdorp rd into Uitenhage rd into Commercial rd into Govan Mbeki Ave into Griffen str taxi rank and return via the same route.
- 7.1.1.5. Griffin Street Taxi Rank (Port Elizabeth) (Origin), East London (Destination) ecbrcwd055(320AG931004U10045358)From Griffen Str taxi rank Holland Str into Govan Mbeki Avenue onto Settlers
 Freeway, N2 north via Colchester, via Grahamstown, via Beaufort Street taxi rank (drop off) via Peddie taxi rank (drop
 off) to Cathcart Str taxi rank, King William's Town (pick up & drop off) proceed onto N2 to Mdantsane, Qumza High Way
 taxi rank, East London (pick up & drop off) and return via the same route.
- 7.1.1.6. NJOLI (Kwazakhele) (Origin), Siwalala Taxi Rank (Destination) ecbrcwd057(332GEE30014I10045360)From Singlemen's Quarters taxi rank, Njoli Rd, Kwazakhele into Ntshekisa Str into Ferguson Rd into old Grahamstown rd onto N2 via Nanaga via Grahamstown via Peddie via King William's Town via Komga via Butterworth (drop off) via Idutywa (drop off), via Umtata Main rank, York rd (pick up & drop off) and return via the same route.
- 7.1.1.7. Griffin Street Taxi Rank (Port Elizabeth) (Origin), Humansdorp (Destination) ecbrcwd062(320AG931008810045366)From Griffin Str taxi rank Holland Str into Govan Mbeki Ave onto Settlers Freeway, onto N2 via R330 to Hankey Main Rd taxi rank (pick up & drop off) proceed R330 to Meerblock taxi rank, Jeffreys Bay (pick up & drop off) back onto R330 onto R102 to Humansdorp taxi rank (pick up & drop off) and return via R102 onto N2 to Griffen Str taxi rank, Port Elizabeth.
- 7.1.1.8. KwaNoxolo (Nelson Mandela Rural) (Origin), Korsten (Nelson Mandela Rural) (Destination) ecbrcwd031(3200793200CY00047119)From KwaNoxolo Township taxi rank into old Uitenhage Rd through Kleinskool, into Main Rd, Missionvale, into Main Rd, Algoa Park into Chase Str into Standford Rd into Durban Rd taxi rank, Korsten and return via the same route.
- 1) AOECWDLB1120 2) N B MABUSELA 5907140926081 76
- 3) 368 BELANI STREET, COOKHOUSE, 6205 PORT ELIZABETH UNCEDO SERVICE TAXI ASSOCIATION

- 5) 1 x 15 (Seating)
- 6) PORT ELIZABETH UNCEDO SERVICE TAXI ASSOCIATION Gazette Number: GGECWD238 (14 Nov 2015) P.O. Box 145, Main street, Port Elizabeth, 6001
- 7.1.) Proposed List of Routes
- 7.1.1.) Minibus taxi-type service
- 7.1.1.1. Somerset East (Origin), Somerset East (Destination) ecbrcwd449(3100JI3100JI00045906)From Uncedo taxi rank, Glen Avon rd into Glen Avon rd into Nojoli str proceed until Suurberg rd. At Aeroville entrance turn into Coetzee dr, turn into 2nd rd into Perseverance way and into Grace Crescent into Hope str into Bird ave into Carnation str and return via the same route.
- 7.1.1.2. Paterson (Origin), Norwich (Nelson Mandela Rural) (Destination) ecbrcwd492(3100GL3209UM10054956)From Paterson Taxi Rank up to Clay Street, into R63 South into N2 West via Truckers Inn into M17, into Daku Road into Njoli

Taxi Rank (drop off and pick up), proceed with Daku Road in Staunway, into Mati Road to Comercial Road, into Govan Mbeki into Strand Street into Norwich Rank and return via same route.

- 7.1.1.3. Somerset East (Origin), Somerset East (Destination) ecbrcwd451(3100JI3100JI00045908)From Uncedo taxi rank, Glen Avon rd into Glen Avon rd into 1st ave, New Brighton into Mjadu str and return via the same route.
- 7.1.1.4. Somerset East (Origin), Somerset East (Destination) ecbrcwd452(3100JI3100JI00045909)From Uncedo taxi rank, Glen Avon rd into Glen Avon rd into Francis str proceed to T-junction turn into Belgravia rd into Primrose str into Protea str and return via the same route.
- 7.1.1.5. Somerset East (Origin), Njoli Square (Nelson Mandela Rural) (Destination) ecbrcwd453(3100JI3209UO10045910)From Uncedo taxi rank, Glen Avon rd into Glen Avon rd into Worchester str into Caries str onto R63 via Cookhouse taxi rank (pick up & drop off) onto N10 via Golden Valley bus shelters (pick up & drop off) via Middleton bus shelters (pick up & drop off) via Kommadagga bus shelters (pick up & drop off) via Paterson bus shelters (pick up & drop off) via Colchester bus shelters (pick up & drop off) onto N2 proceed to Uncedo taxi rank at Njoli Square, Port Elizabeth (pick up & drop off) and return via the same route.
- 7.1.1.6. Somerset East (Origin), Cape Town CBD (City of Cape Town) (Destination) ecbrcwd454(3100JI4209SS10045912)From Uncedo taxi rank, Glen Avon rd into Glen Avon rd into Worchester str into Nojoli str onto R63 via Nelsig bus shelters, Pearston (pick up & drop off) onto R75 via Graaff-Reinet Uncedo taxi rank (pick up & drop off) proceed until N9 via Aberdeen taxi rank (pick up & drop off) proceed then onto R61 via Beaufort West taxi rank (pick up & drop off) proceed onto N1 via Leeu Gamka taxi rank (pick up & drop off) via Worcester railway station (pick up & drop off) proceed to Station Deck taxi rank, Cape Town (pick up & drop off) and return via the same route.
- 7.1.1.7. Somerset East (Origin), East London (Destination) ecbrcwd455(3100JI31004U10045913)From Uncedo taxi rank, Glen Avon rd into Glen Avon rd into Worchester str into Charles str onto R63 via Cookhouse taxi rank (pick up & drop off) onto N10 right again onto R63 via Bedford Uncedo taxi rank (pick up & drop off) via Adelaide Uncedo taxi rank (pick up & drop off) via Fort Beaufort Uncedo taxi rank (pick up & drop off) via Alice taxi rank (pick up & drop off) via King Williams Town Uncedo taxi rank (pick up & drop off) proceed to East London High Way taxi rank, East London (pick up & drop off) and return via the same route.
- 7.1.1.8. Somerset East (Origin), Bloemfontein (Destination) ecbrcwd456(3100JI71001G10045914)From Uncedo taxi rank, Glen Avon rd into Glen Avon rd into Worchester str into Charles str onto R63 via Cookhouse taxi rank (pick up & drop off) onto N10 via Cradock taxi rank (pick up & drop off) onto N9 proceed via Middelburg taxi rank (pick up & drop off) via Noupoort taxi rank (pick up & drop off) via Colesburg taxi rank (pick up & drop off) proceed onto N1 via Trompsburg taxi rank (pick up & drop off) via Edenburg taxi rank (pick up & drop off) proceed to Bloemfontein railway station (pick up & drop off) and return via the same route.
- 7.1.1.9. Somerset East (Origin), Somerset East (Destination) ecbrcwd450(3100JI3100JI00045907)From Uncedo taxi rank, Glen Avon rd into Glen Avon rd into Francis str into 8th ave and return via the same route.
- 1) AOECWDLB1121 2) M.R. JUJWANA 7311095527085 25
- 3) S1306 ASIJIKI STREET, SOWETO, PORT ELIZABETH, 6000 PORT ELIZABETH AND DISTRICTS TAXI ASSOCIATION

- 4) not available New OL
- 6) PORT ELIZABETH AND DISTRICTS TAXI ASSOCIATION G 801 CORNER HOUSE, MAIN STREET, PORT ELIZABETH,
- 5) 1 x 15 (Seating)
 - Gazette Number: GGECWD238 (14 Nov 2015)

- 7.1.) Proposed List of Routes
- 7.1.1.) Minibus taxi-type service
- 7.1.1.1. Njoli Square (Nelson Mandela Rural) (Origin), Griffin Street Taxi Rank (Port Elizabeth) (Destination) ecbrcwd021(3209UO320AG900045298)From Njoli Square, Kwazakhele along Njoli Rd into Ntshekisa Str into Commercial Rd.

Govan Mbeki Ave to Griffen Str Taxi Rank and return via Holland Str into Govan Mbeki Ave onto Settlers Freeway into Burman Road into Old Grahamstown Rd into Ferguson via Mendi Rd into Ngesi str into Ntshekisa Rd into Njoli Road to Njoli Square, Kwazakhele.

- 7.1.1.2. Motherwell (Nelson Mandela Rural) (Origin), DURBAN (Korsten) (Destination) ecbrcwd039(3200JS332AQQ00045316)From NU1 taxi rank, Motherwell along Ngonyama str into Maku rd into Addo rd onto N2 Freeway into Kempston rd into Durban rd taxi rank, Korsten and return via Kempston rd, N2, Addo rd, onto M17 into Tyinirha str into Ngonyama str to NU6 taxi rank.
- 7.1.1.3. XHAMA (Motherwell) (Origin), Griffin Street Taxi Rank (Port Elizabeth) (Destination) ecbrcwd040(3328W2320AG900045340)From Xhama Str taxi rank, NU12, Motherwell into Nkcembe str into Ngedle str into Addo rd onto N2 Freeway (Settlers) via Russell rd to Griffen str taxi rank and return via the same route.

- 7.1.1.4. GOVAN MBEKI (PE-Central) (Origin), UPE (Urban) (Nelson Mandela Rural) (Destination) ecbrcwd042(332AG83209UN00045342)From Griffen str taxi rank, Holland Str into Govan Mbeki Ave onto Settlers freeway into Humewood Dr into 2nd Ave into College Campus, into 3rd Ave into Erasmus dr into Admirelity Dr into University Drive and turn at UPE Entrance and return via the same route.
- 7.1.1.5. Griffin Street Taxi Rank (Port Elizabeth) (Origin), Mount Pleasant B(Urban) (Nelson Mandela Rural) (Destination) ecbrcwd044(320AG93209US00045347)From Griffen Str taxi rank, Holland Str into Govan Mbeki Ave onto Settlers freeway into Walmer Boulevard into 5th Ave into Villiers Rd into 6th Ave into Main Road (Walmer) into William Moffat Str into Harold Str (Charlo) into Walter Rd into Buffelsfontein Rd (Mount Pleasant) into Athlone Str into Cyrill Str taxi rank and return via High Str same route or Buffelsfontein, Walmer Boulevard, onto Settlers freeway, Strand Str to Griffen Str taxi rank
- 7.1.1.6. NJOLI (Kwazakhele) (Origin), Durban Metro (Destination) ecbrcwd056(332GEE21004R10045359)From Singlemen's Quarters taxi rank, Njoli Rd, Kwazakhele into Ntshekisa Str into Ferguson Rd into old Grahamstown rd onto N2 via Nanaga via Grahamstown via Peddie via King William's Town via Komga via Butterworth (drop off) via Idutywa (drop off), via Umtata Main rank, York rd (drop off & pick up) via Qumbu (drop off) via Mount Frere via Mount Ayliff via Kokstad via Hardin via Port Shepstone via Empangeni to Beria Str taxi rank, Durban (pick up & drop off) and return via the same route.
- 7.1.1.7. NJOLI (Kwazakhele) (Origin), Engcobo (Destination) ecbrcwd058(332GEE31005D10045362)From Singlemen's Quarters taxi rank, Njoli rd, Kwazakhele into Ntshekisa Str into Ferguson Rd into old Grahamstown Rdn into Baxter Rd into Burman Rd onto N2 via Nanaga via Grahamstown, via Fort Beaufort via Seymour via Whittlesea via Queenstown via Cofimvaba to Engcobo High str taxi rank (pick up & drop off) and return via the same route.
- 7.1.1.8. Griffin Street Taxi Rank (Port Elizabeth) (Origin), Humansdorp (Destination) ecbrcwd062(320AG931008810045366)From Griffin Str taxi rank Holland Str into Govan Mbeki Ave onto Settlers Freeway, onto N2 via R330 to Hankey Main Rd taxi rank (pick up & drop off) proceed R330 to Meerblock taxi rank, Jeffreys Bay (pick up & drop off) back onto R330 onto R102 to Humansdorp taxi rank (pick up & drop off) and return via R102 onto N2 to Griffen Str taxi rank, Port Elizabeth.
- 1) AOECWDLB1121 2) C.T THOMSON 5707145093089
- 3) 27 FELICIA CRESCENT, SANCTOR, PORT ELIZABETH, 6000 NORTHERN AREAS TAXI ASSOCIATION

4) LECWDLB75480 Transfer of OL

- 5) 1 x 11 (Seating)
- 6) NORTHERN AREAS TAXI ASSOCIATION 64 De Grass street, Bethelsdorp ext 21, Port Elizabeth, 6051
- Gazette Number: GGECWD238 (14 Nov 2015)

- 7.1.) Proposed List of Routes
- 7.1.1.) Minibus taxi-type service
- 7.1.1.1. Port Elizabeth (Origin), Port Elizabeth (Destination) ecbrcwd308(3100NP3100NP00045723)From Bloemendal Extensions 21, 23, 27, 28, 31, 32 into William Slammert Str into Soudien Rd into Rensburg Str proceed to Stanford Rd, Salt Lake taxi rank, via Windvogel terminus via Baatjies Str to Gelvan Terminus, Kobus Rd into Springbok Str into Beetlestone Rd into Stanford Rd into Ablett Str taxi rank, Korsten then into Highfield Rd into Cottrell Str into Stanford Rd into Harrower Rd into Govan Mbeki Ave into Strand Str taxi rank or

from Harrower Rd into Fettes Rd into Theale Str then into Govan Mbeki ave into Strand Str taxi rank return via the same route

or return via Strand str into Govan Mbeki Ave into Uitenhage Rd in Kempston Rd into Standford Rd.

7.1.1.2. Port Elizabeth (Origin), Port Elizabeth (Destination) - ecbrcwd309(3100NP3100NP00045724)From Kleinskool Main Rd (Café) into Rensburg Str into Soudien Rd into Rensburg Str proceed to Stanford Rd, Salt Lake taxi rank, via Windvogel terminus via Baatjies Str to Gelvan Terminus, Kobus Rd into Springbok Str into Beetlestone Rd into Stanford Rd into Ablett Str taxi rank, Korsten then into Highfield Rd into Cottrell Str into Stanford Rd into Harrower Rd into Govan Mbeki Ave into Strand Str taxi rank or

from Harrower Rd into Fettes Rd into Theale Str then into Govan Mbeki ave into Strand Str taxi rank return via the same route

or return via Strand str into Govan Mbeki Ave into Uitenhage Rd in Kempston Rd into Standford Rd.

7.1.1.3. Port Elizabeth (Origin), Port Elizabeth (Destination) - ecbrcwd310(3100NP3100NP00045725)From Booysens Park Shopping Centre, Booysens Park Dr into Stanford Rd, Salt Lake taxi rank, via Windvogel terminus via Baatjies Str to Gelvan Terminus, Kobus Rd into Springbok Str into Beetlestone Rd into Stanford Rd into Ablett Str taxi rank, Korsten then into Highfield Rd into Cottrell Str into Stanford Rd into Harrower Rd into Govan Mbeki Ave into Strand Str taxi rank or

from Harrower Rd into Fettes Rd into Theale Str then into Govan Mbeki ave into Strand Str taxi rank return via the same route

or return via Strand str into Govan Mbeki Ave into Uitenhage Rd in Kempston Rd into Standford Rd.

7.1.1.4. Port Elizabeth (Origin), Port Elizabeth (Destination) - ecbrcwd311(3100NP3100NP00045726)From Vista University, Old Uitenhage Rd into Bethelsdorp Rd, into Dyke Rd into St Leonards Dr into Rottingdean Str into Ditchling into Chase str into Ablett Str taxi rank, Korsten then into Highfield Rd into Cottrell Str into Stanford Rd into Harrower Rd into Govan Mbeki Ave into Strand Str taxi rank

or

from Harrower Rd into Fettes Rd into Theale Str then into Govan Mbeki ave into Strand Str taxi rank return via the same route

or return via Strand str into Govan Mbeki Ave into Uitenhage Rd in Kempston Rd into Standford Rd.

7.1.1.5. Port Elizabeth (Origin), Humansdorp (Destination) - ecbrcwd312(3100NP31008810045727)From Strand Str Taxi Terminus into Govan Mbeki Ave onto the N2 Freeway into Old Cape Rd via Thornhill Railway Station (pick up & drop off), via Block Terminus, Jeffreys Bay (pick up & drop off) and then proceed to Humansdorp Taxi Rank (drop off only) and return via the same route

or

return via Thornhill cross the N2 Freeway to Loerie taxi rank (drop off & pick up) and then proceed to Hankey and Patensie taxi ranks (pick up & drop off) and return via the same route.

1) AOECWDLB1121 2) YALEKILE, JOHN KONONO 42 5701125324085 3) 4 SOLUNDWANA STREET, KWANOBUHLE, UITENHAGE, 6242 UITENHAGE UNCEDO SERVICE TAXLASSOCIATION

- 4) not available New OL
- 6) UITENHAGE UNCEDO SERVICE TAXI ASSOCIATION PO BOX 1384, UITENHAGE, UITENHAGE, 6230

TAXI ASSOCIATION
5) 1 x 6 (Seating)

) IXO (Seating)

Gazette Number: GGECWD238 (14 Nov 2015)

- 7.1.) Proposed List of Routes
- 7.1.1.) Minibus taxi-type service
- 7.1.1.1. Uitenhage (Origin), Uitenhage (Via Point 1), Uitenhage (Destination) ecbrcwd457(3100L93100L900045915)From Constitution Str taxi rank, into Drostdy Str into Durban Str into Magennis Str into Melbrookes Str into Matanzima Rd into Jabavu Str into Mabandla Rd into Hopa Str into Bucwa Str into Philmon Kona Str into Zolile Nogcazi into Douz Str into Triza Str back to Zolile Nogcazi Str into Philmon Kona Str into Fundam Str into Bucwa Str into Bantom Str into Mabandla Rd into Matanzima Rd, Melbrookes Ave, into Magennis Str, Durban Str, Drostdy Str back to Constitution Str taxi rank.
- 7.1.1.2. Uitenhage (Origin), Uitenhage (Destination) ecbrcwd458(3100L93100L900045916)From Constitution Str taxi rank, into Drostdy Str across Durban Str into Magennis Str into Melbrookes Str into Matanzima Rd, into Ponana Tini Rd, into Pityana Str into Dlala Str into Mtyingizane Str into Kinikini Str into Mondile Str into Philani Ntsika Str into Ngeyakhe Str into 1st Ave into 2nd Ave, into Ngeyakhe Str into Philani Ntsika Str, right into Lawrence Vinqi Str and return via the same route.
- 7.1.1.3. Uitenhage (Origin), Uitenhage (Destination) ecbrcwd459(3100L93100L900045917)From Constitution Str taxi rank, into Drostdy Str into Durban Rd, into Magennis Str into Melbrookes Str into Matanzima Rd, into Ponana Tini Rd, into Tize Str into Ponana Tini Rd, into Lawrence Vinqi Str into Cushe Str into Matomela Str into Tenth Ave stop at Ntili Str and return into Tenth Ave into Lawrence Vinqi Str into Ponana Tini Rd, and return to Constitution Str taxi rank via Matanzima Rd, Melbrookes Str, Magennis Str, Durban Str and Drostdy Str.
- 7.1.1.4. Uitenhage (Origin), Uitenhage (Destination) ecbrcwd460(3100L93100L900045918)From Constitution Str taxi rank, into Drostdy Str into Durban Str turn into Gibbon Str turn to Dover Ave into Van Rooyen Str into Carl Vianey Str into McCarthy Str into Bloekom Str into Chestnut Str onto Acacia Str into Pappegaai Str into Patrys Str into Muscovey Str into Lovebird Str left into Kamesh Rd, into Lapland into Tuna Str into Kamesh Rd and return via the same route.
 OR

Return from Tuna Str Circle, straight into Kamesh Str, into Lanner Str turn into Acacia Str, into Tired Rd, into Malad Str into Seagull Str into Plover Str into Rosedale Dr, into Acacia Str into Kamesh Str, straight into Caledon Str, turn into Bird Str into Johan Cronje Square through Rich Str and return to Constitution Str taxi rank.

- 7.1.1.5. Uitenhage (Origin), Uitenhage (Destination) ecbrcwd461(3100L93100L900045919)From Constitution Str taxi rank, turn left into Upper Drostdy Str into Constitution Str, into Chase Str, into Caledon Str, straight into Kamesh Str, into Bloekom Str, into Chestnut Str, into Acacia Str, into Pappegaai Str, into Patrys Str, into Muscovey Str, on to Lovebird Str, into Kamesh Str, over the bridge into Lapland, into Tuna Str and stop at Tuna Circle and return via the same route to Constitution Str taxi rank.
- 7.1.1.6. Uitenhage (Origin), Korsten (Nelson Mandela Rural) (Destination) ecbrcwd462(3100L93200CY00045921)ROUTE 1 From Constitution Str taxi rank, Uitenhage into upper Drostdy Str, into Caledon Str, proceed to Union Rd and join Old Uitenhage Rd, into Algoa Rd into Commercial Rd into upper Kempston Rd into Stanford Rd into Berg Str Square taxi rank, Korsten (pick up & drop off)and return past Livingstone Hospital, right into Chase Str into Algoa Rd and into old Uitenhage Rd to Constitution Str taxi rank, Uitenhage.

ROUTE 2

From Constitution Str taxi rank, Uitenhage into upper Drostdy Str into Caledon Str proceed to Union Rd and

14

join old Uitenhage Rd into Algoa Rd into Chase Rd, into Keeton Str, into Lindsay Rd, into Stanford Rd, into Jackson Str, into Durban Rd, down Cottrell Str into Stanford Rd and turn into Berg Str Square taxi rank, Korsten (pick up & drop off) and return via Kempston Rd into Commercial Rd onto Uitenhage Rd, into Despatch Main Rd into Durban Rd into Drostdy and proceed to Constitution Str taxi rank, Uitenhage.

ROUTE 3

From Constitution Str taxi rank, Uitenhage into Ralo Str (Kwamagxaki) into Koyana Str turn left at Njoli Square and proceed with upper Daku Rd into Struandale Rd proceed into Spondo Str, into Algoa Rd down Chase Str into Stanford Rd proceed and turn into Newell Str into Durban Rd down Cottrell Str into Stanford Rd to Berg Str Square taxi rank, Korsten (pick up & drop off) and return via the same route.

7.1.1.7. Uitenhage (Origin), Motherwell (Nelson Mandela Rural) (Destination) - ecbrcwd463(3100L93200JS00045922)ROUTE 1 From Constitution Taxi Rank, Uitenhage into Constitution Rd, into Chase Str, into Caledon Str, into Van der Stel Str, into Daniel Pienaar, into Amanzi Estate, back to Coega Rd, into Addo Rd, into Maku Rd, into Ngonyama Rd, straight to Edolweni taxi rank, Motherwell (pick up & drop off) and return via the same route.

ROUTF 2

From Constitution Taxi Rank, Uitenhage into Constitution Rd, into Upper Drostdy, into Caledon Str, down Union to R333, into R20, into Coega Rd, into Addo Rd, into Maku Rd, into Ngonyama Rd, straight to Edolweni taxi rank, Motherwell (pick up & drop off) and return via the same route.

7.1.1.8. Uitenhage (Origin), Addo (Sunday's River Valley Rural) (Destination) - ecbrcwd464(3100L932006B10045923)ROUTE 1
From Constitution Str Taxi Rank, Uitenhage into Constitution Rd, into Chase Str into Caldedon Str, into Van Der Stel Str, into Daniel Pienaar, into Amanzi Estate, back to Coega Rd, into Addo Rd, into Maku Rd, into Ngonyama Rd, into Nomathamsanqa Rd to Addo Taxi Rank, Addo (pick up & drop off) and return via the same route.

ROUTE 2

From Constitution Str Taxi Rank, Uitenhage into Constitution Rd, into Upper Drostdy, into Caledon Str down Union to R333 into R20, into Coega Rd, into Addo Rd into Maku Rd, into Ngonyama Rd into Nomathamsanqa Rd, to Addo Taxi Rank, Addo (pick up & drop off) and return via the same route.

- 7.1.1.9. Uitenhage (Origin), Mdantsane (East London) (Destination) ecbrcwd465(3100L93204IW10045925)From Kwamboya taxi rank, Kwanobuhle, into Mabandla Rd into Matanzima Rd, into Melbrookes Ave into Coega Rd onto N2 to Makanas Kop Taxi rank, Raglan Rd, Grahamstown (pick up & drop off), via Peddie to Cathcart Str taxi rank, King William's Town (drop off), via Berlin, Fort Jackson to Uncedo Highway Taxi Rank, Mdantsane, East London (pick up & drop off) and return via the same route.
- 7.1.1.1 Uitenhage (Origin), Queenstown (Destination) ecbrcwd466(3100L93100HT10045927)From Kwamboya taxi rank, Kwanobuhle, into Mabandla Rd into Matanzima Rd, into Melbrookes Ave into Coega Rd onto N2 through Patterson, via Zuurberg, via Kommadagga, via Rippon, via Somerset-East, via Cookhouse (Shell Garage)(pick up & drop off) proceed to Uncedo Taxi Rank, Bedford (pick up & drop off), to Uncedo Taxi Rank, Queen Str, Adelaide (pick up & drop off) onto Uncedo Taxi Rank, Campbell Str, Fort Beaufort (pick up & drop off), via Balfour, via Seymour, to Whittle Sea Taxi Rank, (pick up & drop off) to Uncedo Taxi Rank, Somerset Str, Queenstown (drop off) and return via the same route.
- 7.1.1.1 Uitenhage (Origin), Johannesburg Other (Johannesburg South) (Destination) ecbrcwd467(3100L912059J10045928)ROUTE 1

From Constitution Rd taxi rank, Uitenhage via Paterson via Cookhouse via Bedford via Adelaide via Fort Beaufort proceed to Seymour to Whittlesea proceed to Queenstown and proceed to Aliwal North to Bloemfontein, proceed with N1 to Kokstad and to Park Station, Johannesburg (drop off) and return via the same route.

ROUTE 2

From Constitution Rd taxi rank, Uitenhage via Jansenville via Graaff-Reinet via Middelburg via Noupoort via Colesburg via Springfontein via Bloemfontein to Kroonstad and to Park Station, Johannesburg (drop off) and return via the same route

- 7.1.1.1 Uitenhage (Origin), Durban Metro (Destination) ecbrcwd468(3100L921004R10045929)From Constitution Rd taxi rank, Uitenhage via Grahamstown via Peddie via King William's Town via Komga to Butterworth via Umtata go pass Qumbu pass Mount Ayliff via Kokstad via Port Shepstone and to Walmer Hostel, Durban (drop off) and return via the same route.
- 7.1.1.1 Uitenhage (Origin), Khayelitsha (Khayelitsha) (Destination) ecbrcwd469(3100L94200P910045930)From Kwamboya taxi rank, Kwanobuhle into Mabandla Rd into Matanzima Rd into Melbrookes Ave into Magennis Str into Durban Str into Cuyler Str onto Old Cape Rd via Rocklands via JeffreysBay via Hankey via Boskor past Humansdorp (N2) via Plettenberg Bay via Knysna (N2) via Thembalethu taxi rank, George (pick up & drop off) via Mossel Bay via Riversdale via Heidelberg (N2) via Swellendam via Riviersonderend via Caledon via Grabouw (N2) via Somerset West via Strand to Site "C" taxi rank, Khayelitsha, Cape Town (drop off & pick up) and return via the same route.
- 7.1.1.1 Uitenhage (Origin), Graaff-Reinet (Destination) ecbrcwd470(3100L931006B10045931)From Constitution Str taxi rank, Uitenhage into Drostdy Str, into Constitution Str into Market Str into Caledon Str, into Church Str onto Graaff-Reinet Rd, right onto R75 via Kleinpoort, Wolwefontein, Jansenville onto Graaff-Reinet Uncedo taxi rank at Goedals Square (drop off & pick up) and return via the same route.

- 7.1.1.1 Uitenhage (Origin), Steytlerville (Destination) ecbrcwd471(3100L93100K510045933)From Constitution Str taxi rank, Uitenhage into Drostdy Str into Constitution Str into Market Str, into Caledon Str, into Church Str onto Graaff-Reinet Rd, onto R75 via Kleinpoort via Wolwefontein onto R329 via Baroe into Mandela Rd Taxi Rank, Piet Retief Str Steytlerville (drop off & pick up) and return via the same route.
- 7.1.1.1 Uitenhage (Origin), Klipplaat (Destination) ecbrcwd472(3100L931009U10045934)From Constitution Str taxi rank, Uitenhage into Drostdy Str into Constitution Str into Market Str into Caledon Str into Church Str onto Graaff-Reinet Rd, onto R75 via Kleinpoort, Glenconnor, through Wolwefontein onto R329 to Baroe, turn onto gravel Rd to Klipplaat taxi rank (drop off & pick up) and return via the same route.
- 7.1.1.1 Uitenhage (Origin), Willowmore (Destination) ecbrcwd473(3100L93100MR10045935)From Constitution Str taxi rank, Uitenhage into Drostdy Str into Constitution Str into Market Str, into Caledon Str into Church Str onto Graaff-Reinet Rd, onto R75 via Kleinpoort, Glen Connor, Wolwefontein onto R329 to Baroe and onto Steytlerville into Mandela Rd Taxi Rank, Piet Retief Str, Steytlerville (drop off & pick up), into Dam Str tax rank, Willowmore (drop off & pick up) and return via the same route.
- 7.1.1.1 Uitenhage (Origin), Umtata (Destination) ecbrcwd474(3100L93100Ll10045937)From Kwamboya taxi rank, Kwanobuhle, down Mabandla Rd, into Matanzima Rd to Melbrookes Ave, into Coega Rd, onto N2 through Grahamstown, via Fort Brown, via Fort Beaufort, via Alice, via Middeldrift to Cathcart Str taxi rank, King William's Town, via Komga to Station Str taxi rank, Butterworth via Idutywa, Mqanduli Main Rd Taxi rank, via Engcobo, via Tsolo to York Rd taxi rank, Umtata (drop off & pick up) and return via the same route.

5) 1 x 13 (Seating)

- 1) AOECWDLB1121 2) M WILLEMSE 5511095172087 46
- 3) 3RD AVENUE, WILLOWMORE, WILLOWMORE, 62445 UITENHAGE UNCEDO SERVICE TAXI ASSOCIATION

- 4) not available New OL
- 6) UITENHAGE UNCEDO SERVICE TAXI ASSOCIATION PO BOX 1384, UITENHAGE, UITENHAGE, 6230
- Gazette Number: GGECWD238 (14 Nov 2015)

- 7.1.) Proposed List of Routes
- 7.1.1.) Minibus taxi-type service
- 7.1.1.1. Willowmore (Origin), Willowmore (Destination) ecbrcwd479(3100MR3100MR00045945)From Uncedo taxi rank, Dam str, Willowmore left into Knysna str right into Ferreira str left into Johanna str, right into Fourth ave into Aalwyn str taxi shelter (drop off & pick up) and return via the same route.
- 7.1.1.2. Willowmore (Origin), Uitenhage (Destination) ecbrcwd480(3100MR3100L910045946)From Dam Str taxi rank, Willowmore into Knysna str into Victoria str join the N9, turn right onto the R329 via Steytlerville, via Baroe, via Wolwefontein, turn right onto the R75 via Glenconner, via Bluecliff proceed to the Uncedo taxi rank, Constitution rd, Uitenhage (drop off & pick up) and return via the same route.
- 7.1.1.3. Willowmore (Origin), George (Destination) ecbrcwd481(3100MR41006410045947)From Dam str taxi rank, Willowmore into Knysna str join the N9 via Uniondale, via Noll, via Herold, proceed to the Uncedo taxi rank, behind Shoprite, George (drop off & pick up) and return via the same route.
- 7.1.1.4. Willowmore (Origin), Uitenhage (Destination) ecbrcwd482(3100MR3100L910045949)From Dam str taxi rank, Willowmore into Knysna str join the N9 via Uniondale, via Noll, via Herold, via George Uncedo tax rank (behind Shoprite) (drop off & pick up) then onto the N2 via Wilderness, via Sedgefield, via Knysna, via Plettenberg Bay via Humansdorp taxi rank (drop off) via Port Elizabeth Norwich taxi rank (drop off) then onto the R368 proceed to the Uncedo taxi rank, Constitution rd, Uitenhage (drop off & pick up) and return via the same route.
- 1) AOECWDLB1121 2) D.A. ZIMDAHL 9404025131082 49
- 3) 5 CALISTE STREET, GELVANDALE, PORT ELIZABETH, 6001 NORTHERN AREAS TAXI ASSOCIATION
- 4) not available New OL
- 5) 1 x 15 (Seating)
- 6) NORTHERN AREAS TAXI ASSOCIATION 64 De Grass street, Bethelsdorp ext 21, Port Elizabeth, 6051

Gazette Number: GGECWD238 (14 Nov 2015)

- 7.1.) Proposed List of Routes
- 7.1.1.) Minibus taxi-type service
- 7.1.1.1. Port Elizabeth (Origin), Port Elizabeth (Destination) ecbrcwd308(3100NP3100NP00045723)From Bloemendal Extensions 21, 23, 27, 28, 31, 32 into William Slammert Str into Soudien Rd into Rensburg Str proceed to Stanford Rd, Salt Lake taxi rank, via Windvogel terminus via Baatjies Str to Gelvan Terminus, Kobus Rd into Springbok Str into Beetlestone Rd into Stanford Rd into Ablett Str taxi rank, Korsten then into Highfield Rd into Cottrell Str into Stanford Rd into Harrower Rd into Govan Mbeki Ave into Strand Str taxi rank

or

from Harrower Rd into Fettes Rd into Theale Str then into Govan Mbeki ave into Strand Str taxi rank return via the same route

or return via Strand str into Govan Mbeki Ave into Uitenhage Rd in Kempston Rd into Standford Rd.

7.1.1.2. Port Elizabeth (Origin), Port Elizabeth (Destination) - ecbrcwd309(3100NP3100NP00045724)From Kleinskool Main Rd (Café) into Rensburg Str into Soudien Rd into Rensburg Str proceed to Stanford Rd, Salt Lake taxi rank, via Windvogel terminus via Baatjies Str to Gelvan Terminus, Kobus Rd into Springbok Str into Beetlestone Rd into Stanford Rd into Ablett Str taxi rank, Korsten then into Highfield Rd into Cottrell Str into Stanford Rd into Harrower Rd into Govan Mbeki Ave into Strand Str taxi rank

or

from Harrower Rd into Fettes Rd into Theale Str then into Govan Mbeki ave into Strand Str taxi rank return via the same route

or return via Strand str into Govan Mbeki Ave into Uitenhage Rd in Kempston Rd into Standford Rd.

7.1.1.3. Port Elizabeth (Origin), Port Elizabeth (Destination) - ecbrcwd310(3100NP3100NP00045725)From Booysens Park Shopping Centre, Booysens Park Dr into Stanford Rd, Salt Lake taxi rank, via Windvogel terminus via Baatjies Str to Gelvan Terminus, Kobus Rd into Springbok Str into Beetlestone Rd into Stanford Rd into Ablett Str taxi rank, Korsten then into Highfield Rd into Cottrell Str into Stanford Rd into Harrower Rd into Govan Mbeki Ave into Strand Str taxi rank or

from Harrower Rd into Fettes Rd into Theale Str then into Govan Mbeki ave into Strand Str taxi rank return via the same route

or return via Strand str into Govan Mbeki Ave into Uitenhage Rd in Kempston Rd into Standford Rd.

7.1.1.4. Port Elizabeth (Origin), Port Elizabeth (Destination) - ecbrcwd311(3100NP3100NP00045726)From Vista University, Old Uitenhage Rd into Bethelsdorp Rd, into Dyke Rd into St Leonards Dr into Rottingdean Str into Ditchling into Chase str into Ablett Str taxi rank, Korsten then into Highfield Rd into Cottrell Str into Stanford Rd into Harrower Rd into Govan Mbeki Ave into Strand Str taxi rank

from Harrower Rd into Fettes Rd into Theale Str then into Govan Mbeki ave into Strand Str taxi rank return via the same route

or return via Strand str into Govan Mbeki Ave into Uitenhage Rd in Kempston Rd into Standford Rd.

7.1.1.5. Port Elizabeth (Origin), Humansdorp (Destination) - ecbrcwd312(3100NP31008810045727)From Strand Str Taxi Terminus into Govan Mbeki Ave onto the N2 Freeway into Old Cape Rd via Thornhill Railway Station (pick up & drop off), via Block Terminus, Jeffreys Bay (pick up & drop off) and then proceed to Humansdorp Taxi Rank (drop off only) and return via the same route.

or

return via Thornhill cross the N2 Freeway to Loerie taxi rank (drop off & pick up) and then proceed to Hankey and Patensie taxi ranks (pick up & drop off) and return via the same route.

5) 1 x 6 (Seating)

1) AOECWDLB1121 2) William Jacobs 6107125117082 54

3) 11 TARENTAAL STREET, DALEVEIW, DESPATCH, 6220 NORWICH LONG DISTANCE TAXI ASSOCIATION

- 4) not available New OL
- 6) NORWICH LONG DISTANCE TAXI ASSOCIATION PO BOX Gazette Number: GGECWD238 (14 Nov 2015) 22078, MAIN STREET, PORT ELIZABETH, 6001
- 7.1.) Proposed List of Routes
- 7.1.1.) Minibus taxi-type service
- 7.1.1.1. Norwich (Nelson Mandela Rural) (Origin), Missionvale (Nelson Mandela Rural) (Destination) ecbrcwd196(3209UM32007W00045584)From Norwich rank along Strand Str into Russell Rd into Govan Mbeki Ave into Uitenhage Rd into Commercial Rd into Uitenhage Rd into Dyke Rd into Rottingdean Rd into St. Leonards Rd into Dyke Road into Old Bethelsdorp Rd into Old Uitenhage Rd (Missionvale) to bus shelters at Vista University and return via the same route.
- 7.1.1.2. Norwich (Nelson Mandela Rural) (Origin), East London Taxi City Rank (Destination) ecbrcwd205(3209UM30013F10045596)From Norwich Taxi Rank into Strand Str into Victoria Quay into Manchester Str, into Govan Mbeki Ave, onto N2 north via Colchester, Alexandria, Port Alfred to East London City Taxi Rank (drop off only) and return via the same route.
- 7.1.1.3. Norwich (Nelson Mandela Rural) (Origin), Cradock (Destination) ecbrcwd203(3209UM31003H10045594)From Norwich Taxi Rank into Strand Str into Victoria Quay into Manchester Str, into Govan Mbeki Ave onto N2 via Colchester, via Paterson rank (pick up & drop off), via Cookhouse Station (pick up & drop off) via Norwich Long Distance Taxi Rank, Francis Str, Somerset East (pick up & drop off) to Beeren Str taxi rank, Cradock (pick up & drop off) and return via the same route.

- 7.1.1.4. Norwich (Nelson Mandela Rural) (Origin), East London Taxi City Rank (Destination) ecbrcwd204(3209UM30013F10045595)From Norwich Taxi Rank into Strand Str into Victoria Quay into Manchester Str, into Govan Mbeki Ave, onto N2 north via Colchester, Grahamstown, Peddie, King William's Town to East London City Taxi Rank (drop off only) and return via the same route.
- 7.1.1.5. Norwich (Nelson Mandela Rural) (Origin), Cape Town CBD (City of Cape Town) (Destination) ecbrcwd199(3209UM4209SS10045588)From Norwich Taxi Rank into Strand Str into Victoria Quay, into Manchester Str, into Govan Mbeki Ave into Mount Rd onto the N2, via Humansdorp Taxi Rank (drop off & pick up) via the New Horizons taxi rank, Plettenberg Bay (drop off & pick up) via Knysna Taxi Rank in Nelson Street (drop off & pick up) via Norwich Taxi Rank, St. Marks Square, George (pick up & drop off) via Mossel Bay Taxi rank in Bill Jeffrey Dr (pick up & drop off) to Belhar taxi rank on the corner of Alabama & Hanover Str, Cape Town (pick up & drop off) and return via the same route
- 7.1.1.6. Norwich (Nelson Mandela Rural) (Origin), Cape Town CBD (City of Cape Town) (Destination) ecbrcwd200(3209UM4209SS10045590)From Norwich taxi rank into Strand Str into Victoria Quay, into Manchester Str, into Govan Mbeki Ave into Mount Rd, onto the N2 via Kareedouw (pick up & drop off) via Canvada Str bus shelters, Joubertina (pick up & drop off) via Krakeel via Louterwater (pick up & drop off) via Misgund (pick up & drop off) via Haarlem (pick up & drop off) via Avontuur (pick up & drop off) via Uniondale (R62) (pick up & drop off) via De Rust (R339) (pick up & drop off) via Dysselsdorp (N12) via Springbok Avenue Circle, Oudtshoorn (pick up & drop off) via Calitzdorp (R62) via Ladismith via Barrydale via Montagu via Ashton (N15) via Robertson via Worcester (N1) via Paarl to Belhar taxi rank on the corner of Alabama & Hanover Str, Cape Town (pick up & drop off) and return via the same route.
- 7.1.1.7. Norwich (Nelson Mandela Rural) (Origin), Aberdeen (Destination) ecbrcwd201(3209UM31000110045591)From Norwich Taxi Rank into Strand Str into Victoria Quay, into Manchester Str, into Govan Mbeki Aven into Commercial Rd into Uitenhage Rd via Constitution taxi rank, Uitenhage (pick up & drop off) via Glenconnor (R75) via Springbok Str, Jansenville (pick up & drop off) via taxi rank on corner of Narsing & Snowdrop Str, Graaff-Reinet (pick up & drop off) via the N9 to Jones Str, Aberdeen (pick up & drop off) and return via the same route.
- 7.1.1.8. Norwich (Nelson Mandela Rural) (Origin), Middelburg EC (Destination) ecbrcwd202(3209UM3100DM10045592)From Norwich Taxi Rank into Strand Str into Victoria Quay into Manchester Str, into Govan Mbeki Ave via Uitenhage Rd to Despatch, Constitution taxi rank, Uitenhage (pick up & drop off), Glenconnor (R75), via Springbok Str, Jansenville (pick up & drop off) via taxi rank on corner of Narsing & Snowdrop Str, Graaff-Reinet (pick up & drop off) onto N9 to Middelburg Station (pick up & drop off) and return via the same route.
- 1) AOECWDLB1121 2) S.H. MALI 7106155752080 55
- 3) 10 CHRISTELLE STREET, BLUEWATER BAY, PORT ELIZABETH, 6000 PORT ELIZABETH AND DISTRICTS TAXI ASSOCIATION

- 4) not available New OL
- 6) PORT ELIZABETH AND DISTRICTS TAXI ASSOCIATION 801 CORNER HOUSE, MAIN STREET, PORT ELIZABETH,
- 5) 1 x 15 (Seating)

Gazette Number: GGECWD238 (14 Nov 2015)

- 7.1.) Proposed List of Routes
- 7.1.1.) Minibus taxi-type service
- 7.1.1.1. Njoli Square (Nelson Mandela Rural) (Origin), Griffin Street Taxi Rank (Port Elizabeth) (Destination) ecbrcwd021(3209UO320AG900045298)From Njoli Square, Kwazakhele along Njoli Rd into Ntshekisa Str into Commercial Rd,

Govan Mbeki Ave to Griffen Str Taxi Rank and return via Holland Str into Govan Mbeki Ave onto Settlers Freeway into Burman Road into Old Grahamstown Rd into Ferguson via Mendi Rd into Ngesi str into Ntshekisa Rd into Njoli Road to Njoli Square, Kwazakhele.

- 7.1.1.2. NU6 Motherwell (Nelson Mandela Rural) (Origin), Griffin Street Taxi Rank (Port Elizabeth) (Destination) ecbrcwd038(3209UR320AG900045315)From NU6 taxi rank, Weza Str, Motherwell into Nzunga Str onto M17 into old Grahamstown Rd through Swartkops, onto N2 freeway through to Griffen Str taxi rank and return via M17 into Nzunga Str into Weza Str into Nyara str into Kaulela Str into Tyityaba Str into Nkcembe Str to Xhama str taxi rank, N12, Motherwell.
- 7.1.1.3. GOVAN MBEKI (PE-Central) (Origin), UPE (Urban) (Nelson Mandela Rural) (Destination) ecbrcwd042(332AG83209UN00045342)From Griffen str taxi rank, Holland Str into Govan Mbeki Ave onto Settlers freeway into Humewood Dr into 2nd Ave into College Campus, into 3rd Ave into Erasmus dr into Admirelity Dr into University Drive and turn at UPE Entrance and return via the same route.
- 7.1.1.4. MKWENKWE (KwaDwesi) (Origin), Griffin Street Taxi Rank (Port Elizabeth) (Destination) ecbrcwd046(332EVB320AG900045349)From Mkwenkwe str taxi rank, Kwadwesi along Mkwenkwe str cross Uitenhage rd into Ralo str into Bethelsdorp rd into Uitenhage rd into Commercial rd into Govan Mbeki Ave into Griffen str taxi rank and return via the same route.
- 7.1.1.5. NJOLI (Kwazakhele) (Origin), Durban Metro (Destination) ecbrcwd056(332GEE21004R10045359)From Singlemen's

Quarters taxi rank, Njoli Rd, Kwazakhele into Ntshekisa Str into Ferguson Rd into old Grahamstown rd onto N2 via Nanaga via Grahamstown via Peddie via King William's Town via Komga via Butterworth (drop off) via Idutywa (drop off), via Umtata Main rank, York rd (drop off & pick up) via Qumbu (drop off) via Mount Frere via Mount Ayliff via Kokstad via Hardin via Port Shepstone via Empangeni to Beria Str taxi rank, Durban (pick up & drop off) and return via the same route.

- 7.1.1.6. NJOLI (Kwazakhele) (Origin), Siwalala Taxi Rank (Destination) ecbrcwd057(332GEE30014I10045360)From Singlemen's Quarters taxi rank, Njoli Rd, Kwazakhele into Ntshekisa Str into Ferguson Rd into old Grahamstown rd onto N2 via Nanaga via Grahamstown via Peddie via King William's Town via Komga via Butterworth (drop off) via Idutywa (drop off), via Umtata Main rank, York rd (pick up & drop off) and return via the same route.
- 7.1.1.7. Griffin Street Taxi Rank (Port Elizabeth) (Origin), Humansdorp (Destination) ecbrcwd062(320AG931008810045366)From Griffin Str taxi rank Holland Str into Govan Mbeki Ave onto Settlers Freeway, onto N2 via R330 to Hankey Main Rd taxi rank (pick up & drop off) proceed R330 to Meerblock taxi rank, Jeffreys Bay (pick up & drop off) back onto R330 onto R102 to Humansdorp taxi rank (pick up & drop off) and return via R102 onto N2 to Griffen Str taxi rank, Port Elizabeth.
- 7.1.1.8. KwaNoxolo (Nelson Mandela Rural) (Origin), Korsten (Nelson Mandela Rural) (Destination) ecbrcwd031(3200793200CY00047119)From KwaNoxolo Township taxi rank into old Uitenhage Rd through Kleinskool, into Main Rd, Missionvale, into Main Rd, Algoa Park into Chase Str into Standford Rd into Durban Rd taxi rank, Korsten and return via the same route.
- 1) AOECWDLB1121 2) MC Booi 6810255844082 56
- 5 Hani Street, NU30, Motherwell, PORT ELIZABETH, 6211 PORT ELIZABETH AND DISTRICTS TAXI ASSOCIATION
- 5) 1 x 15 (Seating)

4) not available New OL

6) PORT ELIZABETH AND DISTRICTS TAXI ASSOCIATION 801 CORNER HOUSE, MAIN STREET, PORT ELIZABETH, 6001 Gazette Number: GGECWD238 (14 Nov 2015)

- 7.1.) Proposed List of Routes
- 7.1.1.) Minibus taxi-type service
- 7.1.1.1. NJOLI (Kwazakhele) (Origin), Engcobo (Destination) ecbrcwd058(332GEE31005D10045362)From Singlemen's Quarters taxi rank, Njoli rd, Kwazakhele into Ntshekisa Str into Ferguson Rd into old Grahamstown Rdn into Baxter Rd into Burman Rd onto N2 via Nanaga via Grahamstown, via Fort Beaufort via Seymour via Whittlesea via Queenstown via Cofimvaba to Engcobo High str taxi rank (pick up & drop off) and return via the same route.
- 7.1.1.2. Njoli Square (Nelson Mandela Rural) (Origin), Griffin Street Taxi Rank (Port Elizabeth) (Destination) ecbrcwd021(3209UO320AG900045298)From Njoli Square, Kwazakhele along Njoli Rd into Ntshekisa Str into Commercial Rd,

Govan Mbeki Ave to Griffen Str Taxi Rank and return via Holland Str into Govan Mbeki Ave onto Settlers Freeway into Burman Road into Old Grahamstown Rd into Ferguson via Mendi Rd into Ngesi str into Ntshekisa Rd into Njoli Road to Njoli Square, Kwazakhele.

- 7.1.1.3. Soweto-on-Sea (Nelson Mandela Rural) (Origin), DURBAN (Korsten) (Destination) ecbrcwd026(3200D9332AQQ00045304)From Soweto taxi rank, Johnson Rd, Zwide along Johnson Road into Koyana Str into Spondo Str into Uitenhage Rd into Chase Str into Keeton Str into Lindsay Rd into Standford Rd into Durban Rd taxi rank, Korsten and return via the same route.
- 7.1.1.4. NU6 Motherwell (Nelson Mandela Rural) (Origin), Griffin Street Taxi Rank (Port Elizabeth) (Destination) ecbrcwd038(3209UR320AG900045315)From NU6 taxi rank, Weza Str, Motherwell into Nzunga Str onto M17 into old Grahamstown Rd through Swartkops, onto N2 freeway through to Griffen Str taxi rank and return via M17 into Nzunga Str into Weza Str into Nyara str into Kaulela Str into Tyityaba Str into Nkcembe Str to Xhama str taxi rank, N12, Motherwell.
- 7.1.1.5. GOVAN MBEKI (PE-Central) (Origin), UPE (Urban) (Nelson Mandela Rural) (Destination) ecbrcwd042(332AG83209UN00045342)From Griffen str taxi rank, Holland Str into Govan Mbeki Ave onto Settlers freeway into Humewood Dr into 2nd Ave into College Campus, into 3rd Ave into Erasmus dr into Admirelity Dr into University Drive and turn at UPE Entrance and return via the same route.
- 7.1.1.6. MKWENKWE (KwaDwesi) (Origin), Griffin Street Taxi Rank (Port Elizabeth) (Destination) ecbrcwd046(332EVB320AG900045349)From Mkwenkwe str taxi rank, Kwadwesi along Mkwenkwe str cross Uitenhage rd into Ralo str into Bethelsdorp rd into Uitenhage rd into Commercial rd into Govan Mbeki Ave into Griffen str taxi rank and return via the same route.
- 7.1.1.7. Griffin Street Taxi Rank (Port Elizabeth) (Origin), East London (Destination) ecbrcwd055(320AG931004U10045358)From Griffen Str taxi rank Holland Str into Govan Mbeki Avenue onto Settlers Freeway, N2 north via Colchester, via Grahamstown, via Beaufort Street taxi rank (drop off) via Peddie taxi rank (drop

off) to Cathcart Str taxi rank, King William's Town (pick up & drop off) proceed onto N2 to Mdantsane, Qumza High Way taxi rank, East London (pick up & drop off) and return via the same route.

7.1.1.8. Griffin Street Taxi Rank (Port Elizabeth) (Origin), Humansdorp (Destination) - ecbrcwd062(320AG931008810045366)From Griffin Str taxi rank Holland Str into Govan Mbeki Ave onto Settlers Freeway, onto N2 via R330 to Hankey Main Rd taxi rank (pick up & drop off) proceed R330 to Meerblock taxi rank, Jeffreys Bay (pick up & drop off) back onto R330 onto R102 to Humansdorp taxi rank (pick up & drop off) and return via R102 onto N2 to Griffen Str taxi rank, Port Elizabeth.

1) AOECWDLB1121 2) MANTSUNDU GLADYS NONGOGO 58 6612280857083

New OL

- 3) 62330 COWAN STREET, KWAZAKHELE, PORT ELIZABETH, 6205 PORT ELIZABETH AND DISTRICTS TAXI ASSOCIATION
- 5) 1 x 11 (Seating)

6) PORT ELIZABETH AND DISTRICTS TAXI ASSOCIATION Gazette Number: GGECWD238 (14 Nov 2015) 801 CORNER HOUSE, MAIN STREET, PORT ELIZABETH,

7.1.) Proposed List of Routes

4) not available

- 7.1.1.) Minibus taxi-type service
- 7.1.1.1. Njoli Square (Nelson Mandela Rural) (Origin), Griffin Street Taxi Rank (Port Elizabeth) (Destination) ecbrcwd021(3209UO320AG900045298)From Njoli Square, Kwazakhele along Njoli Rd into Ntshekisa Str into Commercial Rd,
 Govan Mbeki Ave to Griffen Str Taxi Rank and return via Holland Str into Govan Mbeki
 Ave noto Settlers Freeway into Burman Road into Old Grahamstown Rd into Ferguson

Ave onto Settlers Freeway into Burman Road into Old Grahamstown Rd into Ferguson via Mendi Rd into Ngesi str into Ntshekisa Rd into Njoli Road to Njoli Square, Kwazakhele.

- 7.1.1.2. NU6 Motherwell (Nelson Mandela Rural) (Origin), Griffin Street Taxi Rank (Port Elizabeth) (Destination) ecbrcwd038(3209UR320AG900045315)From NU6 taxi rank, Weza Str, Motherwell into Nzunga Str onto M17 into old Grahamstown Rd through Swartkops, onto N2 freeway through to Griffen Str taxi rank and return via M17 into Nzunga Str into Weza Str into Nyara str into Kaulela Str into Tyityaba Str into Nkcembe Str to Xhama str taxi rank, N12, Motherwell.
- 7.1.1.3. GOVAN MBEKI (PE-Central) (Origin), UPE (Urban) (Nelson Mandela Rural) (Destination) ecbrcwd042(332AG83209UN00045342)From Griffen str taxi rank, Holland Str into Govan Mbeki Ave onto Settlers freeway into Humewood Dr into 2nd Ave into College Campus, into 3rd Ave into Erasmus dr into Admirelity Dr into University Drive and turn at UPE Entrance and return via the same route.
- 7.1.1.4. MKWENKWE (KwaDwesi) (Origin), Griffin Street Taxi Rank (Port Elizabeth) (Destination) ecbrcwd046(332EVB320AG900045349)From Mkwenkwe str taxi rank, Kwadwesi along Mkwenkwe str cross Uitenhage rd into Ralo str into Bethelsdorp rd into Uitenhage rd into Commercial rd into Govan Mbeki Ave into Griffen str taxi rank and return via the same route.
- 7.1.1.5. Griffin Street Taxi Rank (Port Elizabeth) (Origin), East London (Destination) ecbrcwd055(320AG931004U10045358)From Griffen Str taxi rank Holland Str into Govan Mbeki Avenue onto Settlers Freeway, N2 north via Colchester, via Grahamstown, via Beaufort Street taxi rank (drop off) to Cathcart Str taxi rank, King William's Town (pick up & drop off) proceed onto N2 to Mdantsane, Qumza High Way taxi rank, East London (pick up & drop off) and return via the same route.
- 7.1.1.6. NJOLI (Kwazakhele) (Origin), Siwalala Taxi Rank (Destination) ecbrcwd057(332GEE30014I10045360)From Singlemen's Quarters taxi rank, Njoli Rd, Kwazakhele into Ntshekisa Str into Ferguson Rd into old Grahamstown rd onto N2 via Nanaga via Grahamstown via Peddie via King William's Town via Komga via Butterworth (drop off) via Idutywa (drop off), via Umtata Main rank, York rd (pick up & drop off) and return via the same route.
- 7.1.1.7. Griffin Street Taxi Rank (Port Elizabeth) (Origin), Humansdorp (Destination) ecbrcwd062(320AG931008810045366)From Griffin Str taxi rank Holland Str into Govan Mbeki Ave onto Settlers Freeway, onto N2 via R330 to Hankey Main Rd taxi rank (pick up & drop off) proceed R330 to Meerblock taxi rank, Jeffreys Bay (pick up & drop off) back onto R330 onto R102 to Humansdorp taxi rank (pick up & drop off) and return via R102 onto N2 to Griffen Str taxi rank, Port Elizabeth.
- 7.1.1.8. KwaNoxolo (Nelson Mandela Rural) (Origin), Korsten (Nelson Mandela Rural) (Destination) ecbrcwd031(3200793200CY00047119)From KwaNoxolo Township taxi rank into old Uitenhage Rd through Kleinskool, into Main Rd, Missionvale, into Main Rd, Algoa Park into Chase Str into Standford Rd into Durban Rd taxi rank, Korsten and return via the same route.
- 1) AOECWDLB1121 2) MS Wicks 5503215075084
- 3) 8 Bokmakierrie Straat, Rosedale, Uitenhage, 6229 Uitenhage Taxi Association

- 4) not available New OL 5) 1 x 13 (Seating)
- 6) Uitenhage Taxi Association 24 Stormvoel Street, Mountain Gazette Number: GGECWD238 (14 Nov 2015) View, Mountain View, 6241
- 7.1.) Proposed List of Routes
- 7.1.1.) Minibus taxi-type service
- 7.1.1.1. Uitenhage (Origin), Uitenhage (Destination) ecbrcwd391(3100L93100L900045830)From Johan Cronje Taxi Rank, Johan Cronje Str into Rich Str into Market Str into Caledon Str into 24th Ave into Seagull Dr into Aasvoel Str into Heron Dr into Falcon Str into Lovebird Str into Acasia Str into Kwevoel Str into Osprey Str into Lanner Str into Warbler Str into Hadedah Str into Grasvoel Str into Kamesh Rd into Caledon Str into Bird Str into Johan Cronje taxi rank.
- 7.1.1.2. Uitenhage (Origin), Uitenhage (Destination) ecbrcwd392(3100L93100L900045831)From Johan Cronje taxi rank, Johan Cronje Str into Rich Str into Market Str into Caledon Str into Kamesh Rd into Acasia Str into Chestnut Str into Bloekom Str into Carl Vianncy Str into Van Rooyen Str into Dower Str into Gibbon Str into Durban Rd into Bird Str into Johan Cronje taxi rank.
- 7.1.1.3. Uitenhage (Origin), Uitenhage (Destination) ecbrcwd393(3100L93100L900045833)From Johan Cronje taxi rank, Johan Cronje Str into Rich Str into Constitution Rd into Still Rd into Bubbs Ave to Uitenhage Station into Still Rd into Algoa Rd to Goodyear proceed to Volkswagen in Algoa Rd and back into Durban Rd into Market Str into Rich Str and return to Johan Cronje taxi rank.
- 7.1.1.4. Uitenhage (Origin), Uitenhage (Destination) ecbrcwd394(3100L93100L900045834)From Johan Cronje taxi rank into Bird Str into Durban Rd into Cuyler Str into Fitzpatrick Str to Hella Factory and return via the same route.
- 7.1.1.5. Uitenhage (Origin), Uitenhage (Destination) ecbrcwd395(3100L93100L900045835)From Johan Cronje taxi rank into Rich Str into Market Str into Caledon Str into Kamesh Rd into Mountain Dr into Rooibok Str into Tuna Str into Barracuda Str into Lovebird Str into Pappegaai Str into Muscony Str into Patrys Str into Starling Dr into Acasia Dr into Kamesh Rd into Caledon Str into Bird Str into Johan Cronje taxi rank.
- 7.1.1.6. Uitenhage (Origin), Uitenhage (Destination) ecbrcwd396(3100L93100L900045837)From Johan Cronje taxi rank into Johan Cronje Str into Rich Str into Market Str into Caledon Str into Graaff Reinet Rd into Van der Stel Str into Daniel Pienaar Str (Daniel Pienaar School) and return via the same route.
- 7.1.1.7. Uitenhage (Origin), Uitenhage (Destination) ecbrcwd397(3100L93100L900045840)From Johan Cronje taxi rank into Johan Cronje Str into Rich Str into Market Str into Caledon Str into Kamesh Str into Caledon Str into Kamesh Rd into Tarpon Cresc into Tuna Dr into Lapland and return via the same route.
- 7.1.1.8. Uitenhage (Origin), Norwich (Nelson Mandela Rural) (Destination) ecbrcwd398(3100L93209UM00045841)From Johan Cronje taxi rank into Johan Cronje Str into Rich Str into Market Str into Durban Rd into Algoa Rd into Old Uitenhage Rd via Sansuzi, via Kleinskool, via Missionvale into Old Bethelsdorp Rd into Dyke Rd into St. Leonard Str into Rottingdean Str into Dyke Rd into Uitenhage Rd into Commercial Rd into Uitenhage Rd into Govan Mbeki Ave into Victoria Quay into Strand Str to Norwich taxi rank, Port Elizabeth (drop off & pick up) and return via the same route.
- 7.1.1.9. Uitenhage (Origin), Norwich (Nelson Mandela Rural) (Destination) ecbrcwd399(3100L93209UM00045842)From Johan Cronje taxi rank into Baird str into Durban rd into Old Port Elizabeth/Uitenhage rd into Nooitgedacht into Standford rd to Saltlake taxi rank (drop off & pick up), back into Standford rd into Cotrell str into Durban rd to Westa taxi rank (drop off & pick up) into Kempston rd into Fettes rd into Harrower rd into Mount rd over freeway into Strand str to Norwich taxi rank, Port Elizabeth (drop off & pick up) and return via the same route.
- 7.1.1.1 Uitenhage (Origin), Pearston (Destination) ecbrcwd400(3100L93100GO10045843)From Johan Cronje taxi rank into Baird str into Caledon str into Church Lane onto R334 onto Graaff-Reinet rd into Daniel Pienaar str then onto R102 onto N2 via Clay str taxi rank, Paterson (drop off & pick up) onto N10 via Alicedale taxi rank (drop off & pick up) via Cookhouse (drop off & pick up) proceed to Grens str taxi rank, Pearston (drop off & pick up) and return via the same route.
- 7.1.1.1 Uitenhage (Origin), Middelburg EC (Destination) ecbrcwd401(3100L93100DM10045844)From Johan Cronje taxi rank into Baird str into Caledon str into Church Lane onto R334 onto Graaff-Reinet rd into Daniel Pienaar str then onto R102 onto N2 via Clay str taxi rank, Paterson (drop off & pick up) onto N10 via Alicedale taxi rank (drop off & pick up) via Cookhouse (drop off & pick up) proceed to Beeren str taxi rank, Cradock (drop off & pick up) and return via the same route.
- 7.1.1.1 Uitenhage (Origin), Aberdeen (Aberdeen) (Destination) ecbrcwd402(3100L932005H10045845)From Johan Cronje taxi rank into Baird str into Caledon str into Church Lane onto R334 onto Graaff-Reinet rd R75 via Glenconner via Springbok str, Jansenville (drop off & pick up) via taxi rank on the corner of Narsing & Snowdrop str, Graaff-Reinet (drop off & pick up) proceed via N9 to Jones str taxi rank, Aberdeen (drop off & pick up) and return via the same route.
- 7.1.1.1 Uitenhage (Origin), Cape Town CBD (City of Cape Town) (Destination) ecbrcwd403(3100L94209SS10045846)From Johan Cronje taxi rank into Baird str into Durban str into Cuyler str onto R334 proceed then turn onto N2 via Humansdorp taxi rank (drop off & pick up) via New Horizon taxi rank, Plettenberg Bay (drop off & pick up) via Nelson str taxi rank, Knysna (drop off & pick up) via St. Marks Square taxi rank, George (drop off & pick up) via taxi rank in Bill Jeffrey Dr,

Mossel Bay (drop off & pick up) proceed to Belville, Belhar Delft taxi rank on the corner of Alabama & Hanover rd, Cape Town (drop off & pick up) and return via the same route.

- 7.1.1.1 Uitenhage (Origin), Willowmore (Destination) ecbrcwd404(3100L93100MR10045848)From Johan Cronje taxi rank into Baird str into Caledon str into Church Lane onto R334 onto Graaff-Reinet rd R75 via Glenconner via Kleinpoort via Steytlerville taxi rank to Dam str taxi rank, Willowmore (drop off & pick up) and return via the same route.
- 7.1.1.1 Uitenhage (Origin), Oudtshoorn (Destination) ecbrcwd405(3100L94100GA10045849)From Johan Cronje taxi rank into Baird str into Durban str into Cuyler str onto R334 proceed then turn onto N2 via Humansdorp taxi rank (drop off & pick up) via Uitkyk str taxi rank, Kareedouw (drop off & pick up) via taxi rank on the corner of Canvada str and Main str, Joubertina (drop off & pick up) onto R62 via Rooi Appel str taxi rank, Louterwater (drop off & pick up) via Haarlem Busshelter (drop off & pick up) via Uniondale busshelter (drop off & pick up) via De Rust taxi rak (drop off & pick up) via Dysseldorp taxi rank (drop off & pick up) proceed to Unieplein taxi rank, Oudtshoorn (drop off & pick up) and return via the same route.
- 1) AOECWDLB1121 2) S MALIWA 8010215588089
- 3) 32 NJOLI ROAD, NEW BRIGHTON, PORT ELIZABETH, 6205 PORT ELIZABETH AND DISTRICTS TAXI ASSOCIATION

- 4) not available New OL
- 6) PORT ELIZABETH AND DISTRICTS TAXI ASSOCIATION Gazette Number: GGECWD238 (14 Nov 2015) 801 CORNER HOUSE, MAIN STREET, PORT ELIZABETH,
- 5) 1 x 15 (Seating)

- 7.1.) Proposed List of Routes
- 7.1.1.) Minibus taxi-type service
- 7.1.1.1. KwaNoxolo (Nelson Mandela Rural) (Origin), Korsten (Nelson Mandela Rural) (Destination) ecbrcwd031(3200793200CY00047119)From KwaNoxolo Township taxi rank into old Uitenhage Rd through Kleinskool, into Main Rd, Missionvale, into Main Rd, Algoa Park into Chase Str into Standford Rd into Durban Rd taxi rank, Korsten and return via the same route.
- 7.1.1.2. Njoli Square (Nelson Mandela Rural) (Origin), Griffin Street Taxi Rank (Port Elizabeth) (Destination) ecbrcwd021(3209UO320AG900045298)From Njoli Square, Kwazakhele along Njoli Rd into Ntshekisa Str into Commercial Rd,

Govan Mbeki Ave to Griffen Str Taxi Rank and return via Holland Str into Govan Mbeki Ave onto Settlers Freeway into Burman Road into Old Grahamstown Rd into Ferguson via Mendi Rd into Ngesi str into Ntshekisa Rd into Njoli Road to Njoli Square, Kwazakhele.

- 7.1.1.3. NU6 Motherwell (Nelson Mandela Rural) (Origin), Griffin Street Taxi Rank (Port Elizabeth) (Destination) ecbrcwd038(3209UR320AG900045315)From NU6 taxi rank, Weza Str, Motherwell into Nzunga Str onto M17 into old Grahamstown Rd through Swartkops, onto N2 freeway through to Griffen Str taxi rank and return via M17 into Nzunga Str into Weza Str into Nyara str into Kaulela Str into Tyityaba Str into Nkcembe Str to Xhama str taxi rank, N12, Motherwell.
- 7.1.1.4. GOVAN MBEKI (PE-Central) (Origin), UPE (Urban) (Nelson Mandela Rural) (Destination) ecbrcwd042(332AG83209UN00045342)From Griffen str taxi rank, Holland Str into Govan Mbeki Ave onto Settlers freeway into Humewood Dr into 2nd Ave into College Campus, into 3rd Ave into Erasmus dr into Admirelity Dr into University Drive and turn at UPE Entrance and return via the same route.
- 7.1.1.5. MKWENKWE (KwaDwesi) (Origin), Griffin Street Taxi Rank (Port Elizabeth) (Destination) ecbrcwd046(332EVB320AG900045349)From Mkwenkwe str taxi rank, Kwadwesi along Mkwenkwe str cross Uitenhage rd into Ralo str into Bethelsdorp rd into Uitenhage rd into Commercial rd into Govan Mbeki Ave into Griffen str taxi rank and return via the same route.
- 7.1.1.6. Griffin Street Taxi Rank (Port Elizabeth) (Origin), East London (Destination) ecbrcwd055(320AG931004U10045358)From Griffen Str taxi rank Holland Str into Govan Mbeki Avenue onto Settlers Freeway, N2 north via Colchester, via Grahamstown, via Beaufort Street taxi rank (drop off) via Peddie taxi rank (drop off) to Cathcart Str taxi rank, King William's Town (pick up & drop off) proceed onto N2 to Mdantsane, Qumza High Way taxi rank, East London (pick up & drop off) and return via the same route.
- 7.1.1.7. NJOLI (Kwazakhele) (Origin), Siwalala Taxi Rank (Destination) ecbrcwd057(332GEE30014I10045360)From Singlemen's Quarters taxi rank, Njoli Rd, Kwazakhele into Ntshekisa Str into Ferguson Rd into old Grahamstown rd onto N2 via Nanaga via Grahamstown via Peddie via King William's Town via Komga via Butterworth (drop off) via Idutywa (drop off), via Umtata Main rank, York rd (pick up & drop off) and return via the same route.
- 7.1.1.8. Griffin Street Taxi Rank (Port Elizabeth) (Origin), Humansdorp (Destination) ecbrcwd062(320AG931008810045366)From Griffin Str taxi rank Holland Str into Govan Mbeki Ave onto Settlers
 Freeway, onto N2 via R330 to Hankey Main Rd taxi rank (pick up & drop off) proceed R330 to Meerblock taxi rank,
 Jeffreys Bay (pick up & drop off) back onto R330 onto R102 to Humansdorp taxi rank (pick up & drop off) and return via

R102 onto N2 to Griffen Str taxi rank. Port Elizabeth.

1) AOECWDLB1121 2) DANIEL JACOBUS DIRK TALJARD 6505255138085

3) PO BOX 591, UITENHAGE, 6230

4) not available

New OL

5) 1 x 6 (Seating)

6)

Gazette Number: GGECWD238 (14 Nov 2015)

7.1.) Proposed List of Routes

7.1.1.) Unscheduled service

7.1.1.1. Coega (Nelson Mandela Rural) (Origin), Port Elizabeth (Blue Horizon Bay) (Destination) -ECBRCWDUNSCHED066(3209NL32001H00217473)INTERNATIONAL SEAFARERS: FROM COEGA HARBOUR TO POINTS WITHIN PORT ELIZABETH AND RETURN.

7.1.1.2. Port Elizabeth (Origin), Port Elizabeth (Destination) -

ECBRCWDUNSCHED067(3100NP3100NP00217484)INTERNATIONAL SEAFARERS: FROM PORT ELIZABETH HARBOUR TO POINTS WITHIN PORT ELIZABETH AND RETURN.

7.1.1.3. Port Elizabeth (Blue Horizon Bay) (Origin), Coega (Nelson Mandela Rural) (Destination) -ECBRCWDUNSCHED068(32001H3209NL00217485)INTERNATIONAL SEAFARERS: BETWEEN PORT ELIZABETH HARBOUR AND COEGA HARBOUR.

1) AOECWDLB1121 2) SV Ncalu 5709095785086

3) 32 Mbanga Street, Zwide Township, Port Elizabeth, 6205 Western Suburbs Taxi Association

4) LECWDLB13011 Transfer of OL

5) 1 x 15 (Seating)

6) Western Suburbs Taxi Association Highfield Road Kempstone Motors, Port Elizabeth, Port Elizabeth, 6001 Gazette Number: GGECWD238 (14 Nov 2015)

- 7.1.) Proposed List of Routes
- 7.1.1.) Minibus taxi-type service
- 7.1.1.1. COTTERELL (Korsten) (Origin), THORNHILL (Mount Croix) (Destination) ecbrcwd006(332I7O3329YE00045275)From taxi rank on the corner of Cottrell Str and Highfield Rd, Korsten into Cottrell Str into Durban Rd into Kempston Rd into Burt Dr into Disa Ave onto Freeway (N2) into Old Cape Rd, (or from taxi rank into Highfield Rd into Ablett Str into Standford Rd onto N2 Freeway into Old Cape Rd - no pick up) via Linton Grange, Kabega Park, Rowallan Park to Kuyga taxi rank, Greenbushes proceed to St. Albans, to Witteklip(Woodridge School) proceed to Thornhill station (pick up & drop off) and return via the same route.
- 7.1.1.2. COTTERELL (Korsten) (Origin), Lorraine (Nelson Mandela Rural) (Destination) -

ecbrcwd005(332I7O3200E100045274)From taxi rank on the corner of Cottrell Str and Highfield Rd into Cottrell Str into Durban Rd into Kempston Rd into Burt Dr into Disa Ave onto Freeway (N2), (or from taxi rank into Highfield Rd into Ablett Str into Standford Rd onto N2 Freeway – no pick up), left turn-off to Kragga Kamma turn at robot in Circular dr into Van Eck Str into Luneville Rd into Kragga Kamma Rd onto Freeway (N2), into Disa Ave into Burt Dr into Kempston Rd into Durban Rd to taxi rank at the corner of Cottrell Str and Highfield rd, Korsten

Return from Luneville Rd into Van Eck Str into Pine Ave into William Moffett Expressway to Old Cape Rd into Langenhoven Dr into Kempston Rd into Gately Rd into Cottrell Str into taxi rank at the corner of Cottrell Str and Highfield Rd, Korsten.

7.1.1.3. COTTERELL (Korsten) (Origin), Kabega Park (Nelson Mandela Rural) (Destination) -

ecbrcwd004(332I7O3200E000045273)From taxi rank on the corner of Cottrell Str and Highfield Rd, Korsten into Cottrell Str into Durban Rd into Kempston Rd into Burt Dr into Disa Ave onto Freeway (N2), (or from taxi rank into Highfield Rd into Ablett Str into Standford Rd onto N2 Freeway - no pick up) into second turn-off into Samantha Rd into Frikkie Kotze Dr into Walker Dr (Sherwood area) into Devon Rd into Caledon Str into Headingley Rd into Penridge Rd into Delt Str into Avondale Rd, Kabega Park into Northumberland Ave into Old Cape Rd onto Freeway (N2) into Disa Ave into Burt Drive into Kempston Rd into Durban Rd into Cottrell Str into taxi rank on the corner of Cottrell Str and Highfield Road, Korsten.

7.1.1.4. COTTERELL (Korsten) (Origin), Draaifontein (Nelson Mandela Rural) (Destination) -

ecbrcwd003(332I363209U800045272)From taxi rank on the corner of Cottrell Str and Highfield Rd, Korsten into Cottrell Str into Durban Rd into Kempston Rd into Burt Dr into Disa Ave onto Freeway (N2), (or from taxi rank into Highfield Rd into Ablett Str into Standford Rd onto N2 Freeway – no pick up) left at turn-off to Kragga Kamma Rd, via Sunridge Park, Lorraine, Theescombe, Richmond, Lakeside, Colleen Glen to Seaview and Draaifontein area and return via the same route

Return via Colleen Glen, Lakeside, Richmond, Theescombe, Lorraine, Sunridge Park into Kragga Kamma Rd onto Old Cape Road via Newton Park, Greenacres, down Langenhoven Dr into Kempston Rd into Durban Rd into Cottrell Str into taxi rank on the corner of Cottrell Str and Highfield Rd, Korsten.

- 7.1.1.5. Korsten (Nelson Mandela Rural) (Origin), Korsten (Nelson Mandela Rural) (Destination) ecbrcwd002(3200CY3200CY00045271)From taxi rank on the corner of Cottrell Str and Highfield Rd, Korsten into Cottrell
 Str into Durban Rd into Kempston Rd into Burt Dr into Disa Ave into Warbler Str (or from taxi rank into Highfield Rd into
 Ablett Str into Standford Rd onto N2 in Warbler Str no pick up) to Westering area and return via Boshoff Str onto the
 Freeway (N2) into Disa Ave into Burt Drive into Kempston Rd into Durban Rd into Cottrell Str into the taxi rank on the
 corner of Cottrell Str and Highfield Road, Korsten.
- 7.1.1.6. Greenbushes (Nelson Mandela Rural) (Origin), Korsten (Nelson Mandela Rural) (Destination) ecbrcwd001(3209U33200CY00045270)From Kuyga taxi rank, Greenbushes into Old Cape Rd onto Freeway (N2), into
 Disa Ave into Burt Dr into Kempston Rd into Durban Rd, into Cottrell Str into taxi rank on the corner of Cottrell Str and
 Highfield Rd, Korsten and return via the same route.
- 1) AOECWDLB1121 2) TRIGRANIT (PTY) LTD 201214044507 3) 250 WALMER BOULEVARD, HUMEWOOD, PORT

88 ELIZABETH, 6001 4) not available New OL 5) 1 x 15 (Seating)

6) Gazette Number: GGECWD238 (14 Nov 2015)

- 7.1.) Proposed List of Routes
- 7.1.1.) Charter service
- 7.1.1.1. Nelson Mandela Metropolitan area (Origin), Nelson Mandela Metropolitan area (Destination) -ECBRCWDCHART001(3100P03100P000128167)FROM POINTS SITUATED WITHIN THE NELSON MANDELA METROPOLITAN AREA OF PORT ELIZABETH TO POINTS SITUATED WITHIN THE REPUBLIC OF SOUTH AFRICA AND RETURN.
- 1) AOECWDLB1121 2) TRIGRANIT (PTY) LTD 201214044507 3) 250 WALMER BOULEVARD, HUMEWOOD, PORT 89 ELIZABETH, 6001

4) not available New OL 5) 1 x 14 (Seating)

6) Gazette Number: GGECWD238 (14 Nov 2015)

- 7.1.) Proposed List of Routes
- 7.1.1.) Charter service
- 7.1.1.1. Nelson Mandela Metropolitan area (Origin), Nelson Mandela Metropolitan area (Destination) -ECBRCWDCHART001(3100P03100P000128167)FROM POINTS SITUATED WITHIN THE NELSON MANDELA METROPOLITAN AREA OF PORT ELIZABETH TO POINTS SITUATED WITHIN THE REPUBLIC OF SOUTH AFRICA AND RETURN.
- 1) AOECWDLB1121 2) NR Magobiyane 5909290978086 95
- 70 Peters Vale Avenue, Morningside, Port Elizabeth, 6001 PORT ELIZABETH UNCEDO SERVICE TAXI ASSOCIATION
- 4) not available New OL 5) 1 x 15 (Seating)
- 6) PORT ELIZABETH UNCEDO SERVICE TAXI ASSOCIATION Gazette Number: GGECWD238 (14 Nov 2015) P.O. Box 145, Main street, Port Elizabeth, 6001
- 7.1.) Proposed List of Routes
- 7.1.1.) Minibus taxi-type service
- 7.1.1.1. Port Elizabeth (Origin), Uitenhage (Destination) ecbrcwd429(3100NP3100L900045876)From Njoli Square taxi rank, Kwazakhele up Daku Rd, into Struandale Rd into Spondo Str into Uitenhage Rd via Despatch then join Algoa Rd turn into Drostdy Str into Constitution Rd taxi rank, Uitenhage and return via Kwamagxaki Ralo Str then Koyana Str into Njoli Rd to Njoli Square taxi rank.
- 7.1.1.2. Port Elizabeth (Origin), Port Elizabeth (Destination) ecbrcwd431(3100NP3100NP00045879)From Kwalamani taxi rank, Kwazakhele into Koyana Str through to Spondo Str into Uitenhage Rd into Govan Mbeki Ave into Holland Str into Victoria Quay to Cawood Str taxi rank, North End and return via the same route.
- 7.1.1.3. Port Elizabeth (Origin), Port Elizabeth (Destination) ecbrcwd436(3100NP3100NP00045885)From Salamntu taxi rank, Kwazakhele into Daku Rd into Seyisi Str into Matomela through to Maqanda Str into Tshangana Str through to Ave A into Ferguson Rd into old Grahamstown Rd into Baxter Rd into Burman Rd through to M4 to Govan Mbeki Ave to Cawood Str taxi rank, North End and return via the same route.

- 7.1.1.4. Port Elizabeth (Origin), Port Elizabeth (Destination) ecbrcwd438(3100NP3100NP00045887)From Daku taxi rank, Kwazakhele into Daku Rd into Njoli Rd into Ntshekisa Rd into Mati Rd into Commercial Rd into Uitenhage Rd to Govan Mbeki Ave into Holland Str into Victoria Quay to Cawood Str taxi rank, North End and return via the same route.
- 7.1.1.5. Port Elizabeth (Origin), Port Elizabeth (Destination) ecbrcwd439(3100NP3100NP00045893)From Kwapama taxi rank, Kwazakhele up Njoli Rd into Ntshekisa Rd through to Mati Rd into Commercial Rd into Uitenhage Main Rd then through Govan Mbeki Ave into Holland Str into Victoria Quay to Cawood Str taxi rank, North End and return via the same route.
- 7.1.1.6. Njoli Square (Nelson Mandela Rural) (Origin), Durban Metro (Destination) ecbrcwd441(3209UO21004R10045896)From Njoli taxi rank, Kwazakhele down Dakù Rd then onto the M17 into Addo Rd onto the N2 via Grahamstown, Raglan Str taxi rank (drop off & pick up) via Peddie taxi rank (drop off & pick up) via King William's Town, Market Square taxi rank (drop off & pick up) via Komga via Butterworth, Grubb Str taxi rank (drop off & pick up) then via Idutywa, via Umtata, Eagle Str taxi rank (drop off & pick up) via Qumba, via Mount Frere, via Mount Ayliff, via Kokstad, via Hardin, via Port Shepstone, proceed to the Swintin Str taxi rank next to the Walmer Hostel, Durban (drop off & pick up) and return via the same route.
- 7.1.1.7. Njoli Square (Nelson Mandela Rural) (Origin), Queenstown (Destination) ecbrcwd442(3209UO3100HT10045898)From Njoli taxi rank, Kwazakhele down Daku Rd then onto the M17 into Addo Rd onto the N2 via Grahamstown, Raglan Str taxi rank (drop off & pick up) turn back onto the N2, and join the R67, onto the R63 via Fort Beaufort, Camble Str taxi rank (drop off & pick up) via Seymore taxi rank (drop off & pick up) via Whittlesea taxi rank (drop off & pick up) proceed to the Victoria Rd city taxi rank, Queenstown (drop off & pick up) and return via the same route.
- 7.1.1.8. Njoli Square (Nelson Mandela Rural) (Origin), Khayelitsha (Khayelitsha) (Destination) ecbrcwd443(3209UO4200P910045899)From Njoli taxi rank, Kwazakhele alond Daku Rd, into Struandale Rd, into Ntshekisa Rd, into Uitenhage Rd onto the N2, via Humansdorp, via Plettenberg Bay, Skosana taxi rank, (drop off & pick up) via Knysna, Nelson Str taxi rank (drop off & pick up) via George, Cradock Str taxi rank (drop off & pick up) via Mosselbay, Bill Jeffrey Dr taxi rank (drop off & pick up) via Riversdale, via Riviersonderend, via Swellendam, via Caledon, via Grabouw via Somerset West proceed to the Khayelitsha taxi rank, Cape Town (drop off & pick up) and return via the same route.

1) AOECWDLB1122 2) GOOD FELLAS ECECR(PTY)LTD 2004/024631/07

3) PO BOX 210990, WALMER, PORT ELIZABETH, 6033

4) not available New OI

5) 1 x 15 (Seating)

6)

Gazette Number: GGECWD238 (14 Nov 2015)

- 7.1.) Proposed List of Routes
- 7.1.1.) Charter service
- 7.1.1.1. Nelson Mandela Metropolitan area (Origin), Nelson Mandela Metropolitan area (Destination) -ECBRCWDCHART001(3100P03100P000128167)FROM POINTS SITUATED WITHIN THE NELSON MANDELA METROPOLITAN AREA OF PORT ELIZABETH TO POINTS SITUATED WITHIN THE REPUBLIC OF SOUTH AFRICA AND RETURN.

1) AOECWDLB1122 2) KK NYODI 6411125677081 64

3) 819 OLIVA THAMBO, KWA NOMZAMO LOCATION, HUMANSDORP, 6300 Humansdorp Taxi Association

- 4) not available New OL
- 5) 1 x 13 (Seating) 6) Humansdorp Taxi Association P.O Box 1359, Humansdorp, Gazette Number: GGECWD238 (14 Nov 2015) Humansdorp, 6300
- 7.1.) Proposed List of Routes
- 7.1.1.) Minibus taxi-type service
- 7.1.1.1. Humansdorp (Origin), Kruisfontein (Humansdorp) (Destination) ecbrcwd099(31008832001300045462)From Humansdorp taxi rank, Voortrekker rd, into Booysen str, into Jacob str, Arcadia, into Felix str shelters, Kruisfontein (pick up & drop off along the route) and return via the same route.
- 7.1.1.2. Humansdorp (Origin), St Francis Bay (Destination) ecbrcwd100(3100883100JP00045463)From Humansdorp taxi rank, Voortrekker rd, into main rd, via the Kwanomzamo township (pick up & drop off Main road) proceed to China Camp taxi rank, St Francis Bay (pick up & drop off) and return via the same route.
- 7.1.1.3. Humansdorp (Origin), Jeffrey's Bay (Destination) ecbrcwd101(31008831008Y00045464)From Humansdorp taxi rank, Voortrekker rd onto the R102 proceed to the Friendly Grocer taxi rank, Jeffreys Bay (pick up & drop off) and return via the same route.
- 7.1.1.4. Humansdorp (Origin), Griffin Street Taxi Rank (Port Elizabeth) (Destination) -

ecbrcwd104(310088320AG910045467)From Humansdorp taxi rank, Voortrekker rd onto the R102 via Jeffreys Bay, Friendly Grocer (pick up & drop off) then onto the N2 Freeway to Port Elizabeth onto Stanford rd, with stops at Cleary Park taxi rank (pick up & drop off), Livingstone Hospital (pick up & drop off), Mercantile Hospital (pick up & drop off) to Griffen Str taxi rank (pick up & drop off) and return via the same route.

- 7.1.1.5. Humansdorp (Origin), Mdantsane (East London) (Destination) ecbrcwd105(3100883204IW10045468)From Humansdorp taxi rank, Voortrekker rd onto the N2 Freeway via Port Elizabeth, via Colchester, via Grahamstown, via Peddie, via King Williams Town to Highway taxi rank, Mdantsane East London (drop off & pick up) and return via the same route.
- 7.1.1.6. Humansdorp (Origin), Khayelitsha (Khayelitsha) (Destination) ecbrcwd109(3100884200P910045472)From Humansdorp taxi rank, Voortrekker rd onto the R102 via Clarkson taxi rank (pick up & drop off) via Witelsbos shelters (pick up & drop off) via Thornham & Sundrift shelters (pick up & drop off) via Stormriver Post Office (pick up & drop off) via Boskor Factory Entrance (pick up & drop off) via Witcher factory, Coldstream (pick up & drop off) and then left onto the N2 Freeway via the Toll Gate via Kwanokuthula taxi rank, Plettenberg Bay (drop off) via Knysna taxi rank in Nelson street (drop off) via Thembalethu taxi rank, George (drop off) via Kwanonqaba taxi rank, Mossel Bay (drop off) to Khayelitsha taxi rank, Cape Town (drop off) and return via the same route.
- 7.1.1.7. Humansdorp (Origin), Pietersburg (Destination) ecbrcwd112(3100885100H410045475)From Humansdorp taxi rank onto the N2 via Port Elizabeth via Grahamstown via Fort Beaufort onto N5 via Queenstown via Aliwal North (pick up & drop off) via Bloemfontein onto N1 via Kroonstad via. Pretoria (pick up & drop off) proceed to Moria taxi rank, Pietersburg (pick up & drop off) and return via the same route.
- 7.1.1.8. Humansdorp (Origin), Port Shepstone (Destination) ecbrcwd113(3100882100HE10045476)From Humansdorp taxi rank onto the N2 via Port Elizabeth via Grahamstown via Bisho via Butterworth via Umtata via Mount Frere via Bizana to Sgodini taxi rank, Port Shepstone (pick up & drop off) and return via the same route.
- 1) AOECWDLB1122 2) S. Jordaan 5205155046089
- 4) not available New OL
- 6) Algoa Taxi Association PO Box 82, Cleary Estate, Port Elizabeth, 6059
- 3) 24 Kennedy Crescent, Chatty ext 21, Port Elizabeth, 6059 Algoa Taxi Association
- 5) 1 x 14 (Seating)

Gazette Number: GGECWD238 (14 Nov 2015)

- 7.1.) Proposed List of Routes
- 7.1.1.) Minibus taxi-type service
- 7.1.1.1. Cleary Park (Nelson Mandela Rural) (Origin), STRAND(S/B) (PE-Central) (Destination) ecbrcwd008(3209PK332F7Y00045282)a) From Cleary Park taxi rank into University rd into Standford rd into Gail rd into Kobus rd into Beetlestone rd into Standford rd into Ablett str into Highfield rd into Cottrell str into Standford rd across into Harrower rd into Fettes rd left at Traffic circle to Hennens and into Govan Mbeki ave proceed until Russell rd and then into Strand str until rank and return via the same route.
 - b) From Cleary Park taxi rank into University rd into Standford rd proceed until Bridge turn left on N2 and proceed to town into Strand str until taxi rank and return via Govan Mbeki into Harrower rd across into Standford rd proceed into University rd into Cleary Park taxi rank.
- 7.1.1.2. Cleary Park (Nelson Mandela Rural) (Origin), Booysens Park (Nelson Mandela Rural) (Destination) ecbrcwd011(3209PK32007600045286)(a) From Cleary Park taxi rank into Norman Middleton into Standford rd into Booysens Park dr until the 4th stop. Turn into William Slammert dr proceed to Ext 3 & 4 and return via the same route to Booysens Park dr then into Coriander str into Sapphire Cresc into Coral rd to the corner of Coral & Booysens Park dr and turn to new area Ext 3 & 4 and return along the same route.
 - (b) From Cleary Park taxi rank into Norman Middleton into Standford Rd into Booysens Park drive until Booysens Park Shopping Centre taxi rank and return via the same route
- 7.1.1.3. Cleary Park (Nelson Mandela Rural) (Origin), Bloemendal (Nelson Mandela Rural) (Destination) ecbrcwd013(3209PK32007P00045288)a) From Cleary Park taxi rank into Norman Middleton over Standford into Rensburg str into Soudien rd through William Slammert over Lawrence Erasmus dr into Kroonenberg str into Kayser str into William Slammert dr then into Lingelelie into Mputho str to Jacksonville and return via the same route.
 - b) From Cleary Park taxi rank into Norman Middleton into Standford rd into Lawrence Erasmus dr into William Slammert and across until in Timothy Valley and return via the same route.
- 7.1.1.4. Cleary Park (Nelson Mandela Rural) (Origin), Greenacres (Nelson Mandela Rural) (Destination) ecbrcwd014(3209PK3209PF00045289)From Cleary Park taxi rank into Standford rd into Kempston rd into Langenhoven dr into Ring rd into taxi rank at Checkers at Greenacres and return via the same route.

26

- 7.1.1.5. Cleary Park (Nelson Mandela Rural) (Origin), Uitenhage (Destination) ecbrcwd019(3209PK3100L900045296)a) From Cleary Park taxi rank into Norman Middleton into Standford rd into Nooitgedacht into Old Uitenhage rd into Algoa rd into Durban rd into Mark str OK taxi rank and return via the same route.
 - b) From Cleary Park taxi rank into Norman Middleton into Rensburg str into Soudien rd into Lawrence Erasmus into Rensburg str into Old Uitenhage rd into Algoa rd into Durban rd into Mark str OK taxi rank and return via the same route.
- 1) AOECWDLB1122 2) Peter Dingela 5811135912082 76
- 3) 62 ARTHUR STREET, SYDENHAM, PORT ELIZABETH, 6001 PORT ELIZABETH UNCEDO SERVICE TAXI ASSOCIATION

- 5) 1 x 13 (Seating)
 ON Gazette Number: GGECWD238 (14 Nov 201)
- 6) PORT ELIZABETH UNCEDO SERVICE TAXI ASSOCIATION Gazette Number: GGECWD238 (14 Nov 2015) P.O. Box 145, Main street, Port Elizabeth, 6001
- 7.1.) Proposed List of Routes
- 7.1.1.) Minibus taxi-type service
- 7.1.1.1. Port Elizabeth (Origin), Port Elizabeth (Destination) ecbrcwd428(3100NP3100NP00045875)From NU2 taxi rank, Motherwell turn into Ngonyama Rd, then into Maku Rd into Addo Rd into NU2, turn left to city off ramp M4 to Sidon Str into Darling Str into Govan Mbeki Ave, turn into Cawood Str, North End and return via the same route.
- 7.1.1.2. Port Elizabeth (Origin), Uitenhage (Destination) ecbrcwd429(3100NP3100L900045876)From Njoli Square taxi rank, Kwazakhele up Daku Rd, into Struandale Rd into Spondo Str into Uitenhage Rd via Despatch then join Algoa Rd turn into Drostdy Str into Constitution Rd taxi rank, Uitenhage and return via Kwamagxaki Ralo Str then Koyana Str into Njoli Rd to Njoli Square taxi rank.
- 7.1.1.3. Port Elizabeth (Origin), Port Elizabeth (Destination) ecbrcwd433(3100NP3100NP00045881)From Ngonyama taxi rank, Motherwell into Ngonyama Rd into Maku Rd into Addo Rd onto the N2 turn left to Kempston Rd off ramp up CJ Langenhoven Rd into Cape Rd into William Moffett Rd into Buffelsfontein Rd proceed till end of the Road at the Chinese Shop (Mount Pleasant) and return via the same route.
- 7.1.1.4. Port Elizabeth (Origin), Port Elizabeth (Destination) ecbrcwd434(3100NP3100NP00045883)From Ngonyama taxi rank, Motherwell into Ngonyama Rd into Maku Rd into Addo Rd onto the N2 turn left to city off ramp M4 turn left to Humewood then into University Rd proceed to UPE Entrance, Summerstrand (drop off only) and return via the same route.
- 7.1.1.5. Port Elizabeth (Origin), Port Elizabeth (Destination) ecbrcwd435(3100NP3100NP00045884)From Ngonyama taxi rank, Motherwell into Ngonyama Rd into Maku Rd into Addo Rd onto the N2 turn left to Kempston Rd off ramp up CJ Langenhoven Rd turn left to Greenacres Shopping Complex taxi rank and return via the same Route
- 7.1.1.6. Njoli Square (Nelson Mandela Rural) (Origin), Khayelitsha (Khayelitsha) (Destination) ecbrcwd443(3209UO4200P910045899)From Njoli taxi rank, Kwazakhele alond Daku Rd, into Struandale Rd, into Ntshekisa Rd, into Uitenhage Rd onto the N2, via Humansdorp, via Plettenberg Bay, Skosana taxi rank, (drop off & pick up) via Knysna, Nelson Str taxi rank (drop off & pick up) via George, Cradock Str taxi rank (drop off & pick up) via Mosselbay, Bill Jeffrey Dr taxi rank (drop off & pick up) via Riversdale, via Riviersonderend, via Swellendam, via Caledon, via Grabouw via Somerset West proceed to the Khayelitsha taxi rank, Cape Town (drop off & pick up) and return via the same route.
- 7.1.1.7. Njoli Square (Nelson Mandela Rural) (Origin), Johannesburg Other (Johannesburg South) (Destination) ecbrcwd444(3209UO12059J10045901)From Njoli taxi rank, Kwazakhele down Daku Rd then onto the M17 into Addo Rd onto the N2 Freeway, then onto the R67 via Whittlesea taxi rank (drop off & pick up) via Queenstown, turn onto the N6 via Aliwal North, via Rouxville, via Smithfield, via Reddersburg, via Bloemfontein, via Kroonstad, via Ventersburg then proceed to the Park Station taxi rank, Johannesburg (drop off & pick up) and return via Colesburg, onto the N9, via Noupoort, via Middelburg, via Cradock then onto the N10 via Cookhouse, via Paterson, onto the N2, into Addo Rd, onto M17 then into Daku Rd to Njoli taxi rank, Kwazakhele, Port Elizabeth.
- 7.1.1.8. Njoli Square (Nelson Mandela Rural) (Origin), East London (Destination) ecbrcwd445(3209UO31004U10045902)From Njoli taxi rank, Kwazakhele down Daku Rd then onto the M17 into Addo Rd onto the N2 via Ncanaha onto the R72 via Alexandria taxi rank (drop off & pick up) via Kenton-on-sea taxi rank (drop off & pick up) via Port Alfred taxi rank (drop off & pick up) proceed to North Str taxi rank, East London (drop off & pick up) and return via the same route.
- 7.1.1.9. Njoli Square (Nelson Mandela Rural) (Origin), Umtata (Destination) ecbrcwd448(3209UO3100Ll10045905)From Njoli taxi rank, Kwazakhele down Daku Rd then onto the M17 into Addo Rd onto the N2 via Grahamstown, Raglan Str taxi rank (drop off & pick up) via Peddie taxi rank (drop off & pick up) via King William's Town, Market Square taxi rank (drop off & pick up) via Komga via Butterworth, Grubb Str taxi rank (drop off & pick up) then via Idutywa to Eagle Str taxi rank, Umtata (drop off & pick up) and return via the same route.

- 1) AOECWDLB1122 2) SJ CLOETE 8109030078084 77
- 4) not available New OL
- 6) NORTHERN AREAS TAXI ASSOCIATION 64 De Grass street, Bethelsdorp ext 21, Port Elizabeth, 6051
- 3) 158 GAIL ROAD, GELVANDALE, PORT ELIZABETH, 6001 NORTHERN AREAS TAXI ASSOCIATION
- 5) 1 x 15 (Seating)

Gazette Number: GGECWD238 (14 Nov 2015)

- 7.1.) Proposed List of Routes
- 7.1.1.) Minibus taxi-type service
- 7.1.1.1. Port Elizabeth (Origin), Port Elizabeth (Destination) ecbrcwd308(3100NP3100NP00045723)From Bloemendal Extensions 21, 23, 27, 28, 31, 32 into William Slammert Str into Soudien Rd into Rensburg Str proceed to Stanford Rd, Salt Lake taxi rank, via Windvogel terminus via Baatjies Str to Gelvan Terminus, Kobus Rd into Springbok Str into Beetlestone Rd into Stanford Rd into Ablett Str taxi rank, Korsten then into Highfield Rd into Cottrell Str into Stanford Rd into Harrower Rd into Govan Mbeki Ave into Strand Str taxi rank

from Harrower Rd into Fettes Rd into Theale Str then into Govan Mbeki ave into Strand Str taxi rank return via the same route

or return via Strand str into Govan Mbeki Ave into Uitenhage Rd in Kempston Rd into Standford Rd.

7.1.1.2. Port Elizabeth (Origin), Port Elizabeth (Destination) - ecbrcwd309(3100NP3100NP00045724)From Kleinskool Main Rd (Café) into Rensburg Str into Soudien Rd into Rensburg Str proceed to Stanford Rd, Salt Lake taxi rank, via Windvogel terminus via Baatjies Str to Gelvan Terminus, Kobus Rd into Springbok Str into Beetlestone Rd into Stanford Rd into Ablett Str taxi rank, Korsten then into Highfield Rd into Cottrell Str into Stanford Rd into Harrower Rd into Govan Mbeki Ave into Strand Str taxi rank

from Harrower Rd into Fettes Rd into Theale Str then into Govan Mbeki ave into Strand Str taxi rank return via the same route

or return via Strand str into Govan Mbeki Ave into Uitenhage Rd in Kempston Rd into Standford Rd.

7.1.1.3. Port Elizabeth (Origin), Port Elizabeth (Destination) - ecbrcwd310(3100NP3100NP00045725)From Booysens Park Shopping Centre, Booysens Park Dr into Stanford Rd, Salt Lake taxi rank, via Windvogel terminus via Baatjies Str to Gelvan Terminus, Kobus Rd into Springbok Str into Beetlestone Rd into Stanford Rd into Ablett Str taxi rank, Korsten then into Highfield Rd into Cottrell Str into Stanford Rd into Harrower Rd into Govan Mbeki Ave into Strand Str taxi rank

from Harrower Rd into Fettes Rd into Theale Str then into Govan Mbeki ave into Strand Str taxi rank return via the same route

or return via Strand str into Govan Mbeki Ave into Uitenhage Rd in Kempston Rd into Standford Rd.

7.1.1.4. Port Elizabeth (Origin), Port Elizabeth (Destination) - ecbrcwd311(3100NP3100NP00045726)From Vista University, Old Uitenhage Rd into Bethelsdorp Rd, into Dyke Rd into St Leonards Dr into Rottingdean Str into Ditchling into Chase str into Ablett Str taxi rank, Korsten then into Highfield Rd into Cottrell Str into Stanford Rd into Harrower Rd into Govan Mbeki Ave into Strand Str taxi rank

or

from Harrower Rd into Fettes Rd into Theale Str then into Govan Mbeki ave into Strand Str taxi rank return via the same route

or return via Strand str into Govan Mbeki Ave into Uitenhage Rd in Kempston Rd into Standford Rd.

7.1.1.5. Port Elizabeth (Origin), Humansdorp (Destination) - ecbrcwd312(3100NP31008810045727)From Strand Str Taxi Terminus into Govan Mbeki Ave onto the N2 Freeway into Old Cape Rd via Thornhill Railway Station (pick up & drop off), via Block Terminus, Jeffreys Bay (pick up & drop off) and then proceed to Humansdorp Taxi Rank (drop off only) and return via the same route.

or

return via Thornhill cross the N2 Freeway to Loerie taxi rank (drop off & pick up) and then proceed to Hankey and Patensie taxi ranks (pick up & drop off) and return via the same route.

1) AOECWDLB1122 2) K LOMSO TRAVEL AND TOUR (PTY) 3) 37 NGONA STREET, KWAMAGXAKI, PORT 80 LTD 201531892007 ELIZABETH, 6000

4) not available New OL 5) 1 x 7 (Seating)

6) Gazette Number: GGECWD238 (14 Nov 2015)

- 7.1.) Proposed List of Routes
- 7.1.1.) Tourist service
- 7.1.1.1. ECBRCWDTOUR002(ECECBRCWDTOUR0128655)FROM POINTS SITUATED WITHIN THE NELSON MANDELA METROPOLITAN AREA OF PORT ELIZABETH TO POINTS SITUATED WITHIN THE PROVINCE OF THE EASTERN CAPE AND RETURN.
- 7.1.1.2. Area of Operation FROM POINTS SITUATED WITHIN THE NELSON MANDELA METROPOLITAN AREA OF PORT

28

ELIZABETH TO POINTS SITUATED WITHIN THE PROVINCE OF THE WESTERN CAPE AND RETURN - ECBRCWDTOUR003(ECECBRCWDTOUR0128657)FROM POINTS SITUATED WITHIN THE NELSON MANDELA METROPOLITAN AREA OF PORT ELIZABETH TO POINTS SITUATED WITHIN THE PROVINCE OF THE WESTERN CAPE AND RETURN

1) AOECWDLB1122 2) ND NGQASE 6005090733083 83 3) 28 CADLES STREET, SIDWELL, PORT ELIZABETH, 6001 PORT ELIZABETH AND DISTRICTS TAXI ASSOCIATION

4) not available New OL

5) 1 x 15 (Seating)

6) PORT ELIZABETH AND DISTRICTS TAXI ASSOCIATION 801 CORNER HOUSE, MAIN STREET, PORT ELIZABETH,

Gazette Number: GGECWD238 (14 Nov 2015)

- 7.1.) Proposed List of Routes
- 7.1.1.) Minibus taxi-type service
- 7.1.1.1. Njoli Square (Nelson Mandela Rural) (Origin), Griffin Street Taxi Rank (Port Elizabeth) (Destination) ecbrcwd021(3209UO320AG900045298)From Njoli Square, Kwazakhele along Njoli Rd into Ntshekisa Str into Commercial Rd,
 Govan Mbeki Ave to Griffen Str Taxi Rank and return via Holland Str into Govan Mbeki

Govan Mbeki Ave to Griffen Str Taxi Rank and return via Holland Str into Govan Mbeki Ave onto Settlers Freeway into Burman Road into Old Grahamstown Rd into Ferguson via Mendi Rd into Ngesi str into Ntshekisa Rd into Njoli Road to Njoli Square, Kwazakhele.

- 7.1.1.2. Njoli Square (Nelson Mandela Rural) (Origin), Korsten (Nelson Mandela Rural) (Destination) ecbrcwd022(3209UO3200CY00045299)From Njoli Square, Kwazakhele along Njoli Rd into Ntshekisa Str into Chase Str into Keeton Str into Lindsay Rd into Standford Rd into Durban Rd taxi rank, Korsten and return via the same route.
- 7.1.1.3. Soweto-on-Sea (Nelson Mandela Rural) (Origin), Griffin Street Taxi Rank (Port Elizabeth) (Destination) ecbrcwd025(3200D9320AG900045302)From Soweto taxi rank, Johnson Rd, Zwide along Johnson Rd into Koyana Str through Spondo Str into Uitenhage Rd into Commercial Rd into Govan Mbeki Ave into Griffen Str taxi rank and return via Settlers freeway, turn into Commercial Road into Uitenhage Ro into Spondo Str into Koyana Str into Johnson Road or return via the same route.
- 7.1.1.4. KwaNoxolo (Nelson Mandela Rural) (Origin), Griffin Street Taxi Rank (Port Elizabeth) (Destination) ecbrcwd032(320079320AG900045309)From KwaNoxolo Township taxi rank into old Uitenhage Rd through Kleinskool, Main Rd, Missionvale into Uitenhage Rd into Commercial Rd, into Govan Mbeki Ave into Griffen Str taxi rank and return via Holland str onto Settlers Freeway into Commercial Rd into Uitenhage Rd, Main Rd, Missionvale, Kleinskool to KwaNoxolo taxi rank.
- 7.1.1.5. Motherwell (Nelson Mandela Rural) (Origin), Griffin Street Taxi Rank (Port Elizabeth) (Destination) ecbrcwd054(3200JS320AG900045357)From Ngonyama taxi rank, Motherwell into Ngonyama Rd into Maku Rd into Addo Rd onto N2 to Griffen Str taxi rank and return via the same route.
- 7.1.1.6. Griffin Street Taxi Rank (Port Elizabeth) (Origin), East London (Destination) ecbrcwd055(320AG931004U10045358)From Griffen Str taxi rank Holland Str into Govan Mbeki Avenue onto Settlers
 Freeway, N2 north via Colchester, via Grahamstown, via Beaufort Street taxi rank (drop off) via Peddie taxi rank (drop
 off) to Cathcart Str taxi rank, King William's Town (pick up & drop off) proceed onto N2 to Mdantsane, Qumza High Way
 taxi rank, East London (pick up & drop off) and return via the same route.
- 7.1.1.7. NJOLI (Kwazakhele) (Origin), Durban Metro (Destination) ecbrcwd056(332GEE21004R10045359)From Singlemen's Quarters taxi rank, Njoli Rd, Kwazakhele into Ntshekisa Str into Ferguson Rd into old Grahamstown rd onto N2 via Nanaga via Grahamstown via Peddie via King William's Town via Komga via Butterworth (drop off) via Idutywa (drop off), via Umtata Main rank, York rd (drop off & pick up) via Qumbu (drop off) via Mount Frere via Mount Ayliff via Kokstad via Hardin via Port Shepstone via Empangeni to Beria Str taxi rank, Durban (pick up & drop off) and return via the same route.
- 7.1.1.8. Griffin Street Taxi Rank (Port Elizabeth) (Origin), Humansdorp (Destination) ecbrcwd062(320AG931008810045366)From Griffin Str taxi rank Holland Str into Govan Mbeki Ave onto Settlers Freeway, onto N2 via R330 to Hankey Main Rd taxi rank (pick up & drop off) proceed R330 to Meerblock taxi rank, Jeffreys Bay (pick up & drop off) back onto R330 onto R102 to Humansdorp taxi rank (pick up & drop off) and return via R102 onto N2 to Griffen Str taxi rank, Port Elizabeth.

1) AOECWDLB1122 2) ND NGQASE 6005090733083 84

3) 28 CADLES STREET, SIDWELL, PORT ELIZABETH, 6001

4) not available New OL

5) 1 x 21 (Seating)

Gazette Number: GGECWD238 (14 Nov 2015)

7.1.) Proposed List of Routes

7.1.1.) Charter service

7.1.1.1. Nelson Mandela Metropolitan area (Origin), Nelson Mandela Metropolitan area (Destination) -ECBRCWDCHART001(3100P03100P000128167)FROM POINTS SITUATED WITHIN THE NELSON MANDELA METROPOLITAN AREA OF PORT ELIZABETH TO POINTS SITUATED WITHIN THE REPUBLIC OF SOUTH AFRICA AND RETURN.

1) AOECWDLB1122 2) SM MPANDA 6305155940080 85

3) 28 CADLE STREET, SIDWELL, PORT ELIZABETH, 6000 PORT ELIZABETH AND DISTRICTS TAXI ASSOCIATION

4) not available New OL

5) 1 x 21 (Seating)

6) PORT ELIZABETH AND DISTRICTS TAXI ASSOCIATION 801 CORNER HOUSE, MAIN STREET, PORT ELIZABETH, Gazette Number: GGECWD238 (14 Nov 2015)

7.1.) Proposed List of Routes

7.1.1.) Minibus taxi-type service

7.1.1.1. Njoli Square (Nelson Mandela Rural) (Origin), Griffin Street Taxi Rank (Port Elizabeth) (Destination) - ecbrcwd021(3209UO320AG900045298)From Njoli Square, Kwazakhele along Njoli Rd into Ntshekisa Str into Commercial Rd.

Govan Mbeki Ave to Griffen Str Taxi Rank and return via Holland Str into Govan Mbeki Ave onto Settlers Freeway into Burman Road into Old Grahamstown Rd into Ferguson via Mendi Rd into Ngesi str into Ntshekisa Rd into Njoli Road to Njoli Square,Kwazakhele.

- 7.1.1.2. Njoli Square (Nelson Mandela Rural) (Origin), Korsten (Nelson Mandela Rural) (Destination) ecbrcwd022(3209UO3200CY00045299)From Njoli Square, Kwazakhele along Njoli Rd into Ntshekisa Str into Chase Str into Keeton Str into Lindsay Rd into Standford Rd into Durban Rd taxi rank, Korsten and return via the same route.
- 7.1.1.3. Soweto-on-Sea (Nelson Mandela Rural) (Origin), Griffin Street Taxi Rank (Port Elizabeth) (Destination) ecbrcwd025(3200D9320AG900045302)From Soweto taxi rank, Johnson Rd, Zwide along Johnson Rd into Koyana Str through Spondo Str into Uitenhage Rd into Commercial Rd into Govan Mbeki Ave into Griffen Str taxi rank and return via Settlers freeway, turn into Commercial Road into Uitenhage Ro into Spondo Str into Koyana Str into Johnson Road or return via the same route.
- 7.1.1.4. KwaNoxolo (Nelson Mandela Rural) (Origin), Griffin Street Taxi Rank (Port Elizabeth) (Destination) ecbrcwd032(320079320AG900045309)From KwaNoxolo Township taxi rank into old Uitenhage Rd through Kleinskool, Main Rd, Missionvale into Uitenhage Rd into Commercial Rd, into Govan Mbeki Ave into Griffen Str taxi rank and return via Holland str onto Settlers Freeway into Commercial Rd into Uitenhage Rd, Main Rd, Missionvale, Kleinskool to KwaNoxolo taxi rank.
- 7.1.1.5. Motherwell (Nelson Mandela Rural) (Origin), Griffin Street Taxi Rank (Port Elizabeth) (Destination) ecbrcwd054(3200JS320AG900045357)From Ngonyama taxi rank, Motherwell into Ngonyama Rd into Maku Rd into Addo Rd onto N2 to Griffen Str taxi rank and return via the same route.
- 7.1.1.6. Griffin Street Taxi Rank (Port Elizabeth) (Origin), East London (Destination) ecbrcwd055(320AG931004U10045358)From Griffen Str taxi rank Holland Str into Govan Mbeki Avenue onto Settlers Freeway, N2 north via Colchester, via Grahamstown, via Beaufort Street taxi rank (drop off) via Peddie taxi rank (drop off) to Cathcart Str taxi rank, King William's Town (pick up & drop off) proceed onto N2 to Mdantsane, Qumza High Way taxi rank, East London (pick up & drop off) and return via the same route.
- 7.1.1.7. NJOLI (Kwazakhele) (Origin), Durban Metro (Destination) ecbrcwd056(332GEE21004R10045359)From Singlemen's Quarters taxi rank, Njoli Rd, Kwazakhele into Ntshekisa Str into Ferguson Rd into old Grahamstown rd onto N2 via Nanaga via Grahamstown via Peddie via King William's Town via Komga via Butterworth (drop off) via Idutywa (drop off), via Umtata Main rank, York rd (drop off & pick up) via Qumbu (drop off) via Mount Frere via Mount Ayliff via Kokstad via Hardin via Port Shepstone via Empangeni to Beria Str taxi rank, Durban (pick up & drop off) and return via the same route.
- 7.1.1.8. Griffin Street Taxi Rank (Port Elizabeth) (Origin), Humansdorp (Destination) ecbrcwd062(320AG931008810045366)From Griffin Str taxi rank Holland Str into Govan Mbeki Ave onto Settlers Freeway, onto N2 via R330 to Hankey Main Rd taxi rank (pick up & drop off) proceed R330 to Meerblock taxi rank, Jeffreys Bay (pick up & drop off) back onto R330 onto R102 to Humansdorp taxi rank (pick up & drop off) and return via R102 onto N2 to Griffen Str taxi rank, Port Elizabeth.

- 1) AOECWDLB1123 2) Catherine Magdalene Schoeman 08 6812010050088
- 4) not available New OL
- 6) Algoa Taxi Association PO Box 82, Cleary Estate, Port Elizabeth, 6059
- 3) 24 Phoenix Street, Missionvale, Port Eizabeth, 6059 Algoa Taxi Association
- 5) 1 x 15 (Seating)

Gazette Number: GGECWD238 (14 Nov 2015)

7.1.) Proposed List of Routes

- 7.1.1.) Minibus taxi-type service
- 7.1.1.1. Cleary Park (Nelson Mandela Rural) (Origin), STRAND(S/B) (PE-Central) (Destination) ecbrcwd008(3209PK332F7Y00045282)a) From Cleary Park taxi rank into University rd into Standford rd into Gail
 rd into Kobus rd into Beetlestone rd into Standford rd into Ablett str into Highfield rd into Cottrell str into Standford rd
 across into Harrower rd into Fettes rd left at Traffic circle to Hennens and into Govan Mbeki ave proceed until Russell rd
 and then into Strand str until rank and return via the same route.
 - b) From Cleary Park taxi rank into University rd into Standford rd proceed until Bridge turn left on N2 and proceed to town into Strand str until taxi rank and return via Govan Mbeki into Harrower rd across into Standford rd proceed into University rd into Cleary Park taxi rank.
- 7.1.1.2. Cleary Park (Nelson Mandela Rural) (Origin), COMMERCIAL (Korsten) (Destination) ecbrcwd009(3209PK332GZ600045283)From Cleary Park taxi rank into University rd into Standford rd into Bethelsdorp rd into

Uitenhage rd until taxi rank in Commercial rd and return via the same route or alternatively from Cleary Park taxi rank into Uitenhage rd into Standford rd into Berry's Corner into Whiteleaf dr through Algoa Park then right at Uitenhage rd into taxi rank at Commercial rd and return along the same route.

- 7.1.1.3. Cleary Park (Nelson Mandela Rural) (Origin), Booysens Park (Nelson Mandela Rural) (Destination) ecbrcwd011(3209PK32007600045286)(a) From Cleary Park taxi rank into Norman Middleton into Standford rd into
 Booysens Park dr until the 4th stop. Turn into William Slammert dr proceed to Ext 3 & 4 and return via the same route to
 Booysens Park dr then into Coriander str into Sapphire Cresc into Coral rd to the corner of Coral & Booysens Park dr and
 turn to new area Ext 3 & 4 and return along the same route.
 - (b) From Cleary Park taxi rank into Norman Middleton into Standford Rd into Booysens Park drive until Booysens Park Shopping Centre taxi rank and return via the same route
- 7.1.1.4. Cleary Park (Nelson Mandela Rural) (Origin), Bloemendal (Nelson Mandela Rural) (Destination) ecbrcwd013(3209PK32007P00045288)a) From Cleary Park taxi rank into Norman Middleton over Standford into Rensburg str into Soudien rd through William Slammert over Lawrence Erasmus dr into Kroonenberg str into Kayser str into William Slammert dr then into Lingelelie into Mputho str to Jacksonville and return via the same route.
 - b) From Cleary Park taxi rank into Norman Middleton into Standford rd into Lawrence Erasmus dr into William Slammert and across until in Timothy Valley and return via the same route.
- 7.1.1.5. Cleary Park (Nelson Mandela Rural) (Origin), Greenacres (Nelson Mandela Rural) (Destination) ecbrcwd014(3209PK3209PF00045289)From Cleary Park taxi rank into Standford rd into Kempston rd into Langenhoven dr into

Ring rd into taxi rank at Checkers at Greenacres and return via the same route.

- 1) AOECWDLB1123 2) Catherine Magdalene Schoeman 10 6812010050088
- 4) not available New OL
- 6) Algoa Taxi Association PO Box 82, Cleary Estate, Port Elizabeth, 6059
- 3) 24 Phoenix Street, Missionvale, Port Eizabeth, 6059 Algoa Taxi Association
- 5) 1 x 15 (Seating)

Gazette Number: GGECWD238 (14 Nov 2015)

- 7.1.) Proposed List of Routes
- 7.1.1.) Minibus taxi-type service
- 7.1.1.1. Cleary Park (Nelson Mandela Rural) (Origin), STRAND(S/B) (PE-Central) (Destination) ecbrcwd008(3209PK332F7Y00045282)a) From Cleary Park taxi rank into University rd into Standford rd into Gail
 rd into Kobus rd into Beetlestone rd into Standford rd into Ablett str into Highfield rd into Cottrell str into Standford rd
 across into Harrower rd into Fettes rd left at Traffic circle to Hennens and into Govan Mbeki ave proceed until Russell rd
 and then into Strand str until rank and return via the same route.
 - b) From Cleary Park taxi rank into University rd into Standford rd proceed until Bridge turn left on N2 and proceed to town into Strand str until taxi rank and return via Govan Mbeki into Harrower rd across into Standford rd proceed into University rd into Cleary Park taxi rank.
- 7.1.1.2. Cleary Park (Nelson Mandela Rural) (Origin), COMMERCIAL (Korsten) (Destination) -

ecbrcwd009(3209PK332GZ600045283)From Cleary Park taxi rank into University rd into Standford rd into Bethelsdorp rd into

Uitenhage rd until taxi rank in Commercial rd and return via the same route or alternatively from Cleary Park taxi rank into Uitenhage rd into Standford rd into Berry's Corner into Whiteleaf dr through Algoa Park then right at Uitenhage rd into taxi rank at Commercial rd and return along the same route.

- 7.1.1.3. Cleary Park (Nelson Mandela Rural) (Origin), Booysens Park (Nelson Mandela Rural) (Destination) ecbrcwd011(3209PK32007600045286)(a) From Cleary Park taxi rank into Norman Middleton into Standford rd into Booysens Park dr until the 4th stop. Turn into William Slammert dr proceed to Ext 3 & 4 and return via the same route to Booysens Park dr then into Coriander str into Sapphire Cresc into Coral rd to the corner of Coral & Booysens Park dr and turn to new area Ext 3 & 4 and return along the same route.
 - (b) From Cleary Park taxi rank into Norman Middleton into Standford Rd into Booysens Park drive until Booysens Park Shopping Centre taxi rank and return via the same route
- 7.1.1.4. Cleary Park (Nelson Mandela Rural) (Origin), Bloemendal (Nelson Mandela Rural) (Destination) ecbrcwd013(3209PK32007P00045288)a) From Cleary Park taxi rank into Norman Middleton over Standford into Rensburg str into Soudien rd through William Slammert over Lawrence Erasmus dr into Kroonenberg str into Kayser str into William Slammert dr then into Lingelelie into Mputho str to Jacksonville and return via the same route.
 - b) From Cleary Park taxi rank into Norman Middleton into Standford rd into Lawrence Erasmus dr into William Slammert and across until in Timothy Valley and return via the same route.
- 7.1.1.5. Cleary Park (Nelson Mandela Rural) (Origin), Greenacres (Nelson Mandela Rural) (Destination) ecbrcwd014(3209PK3209PF00045289)From Cleary Park taxi rank into Standford rd into Kempston rd into Langenhoven dr into Ring rd into taxi rank at Checkers at Greenacres and return via the same route.
- 1) AOECWDLB1123 2) MP Matshaya 6007215302083 22
- 15 Nashu Street, NU 7 Motherwell, Port Elizabeth, 6211 PORT ELIZABETH UNCEDO SERVICE TAXI ASSOCIATION

4) not available New OL

- 5) 1 x 15 (Seating)
- 6) PORT ELIZABETH UNCEDO SERVICE TAXI ASSOCIATION Gazette Number: GGECWD238 (14 Nov 2015) P.O. Box 145, Main street, Port Elizabeth, 6001
- 7.1.) Proposed List of Routes
- 7.1.1.) Minibus taxi-type service
- 7.1.1.1. Port Elizabeth (Origin), Port Elizabeth (Destination) ecbrcwd428(3100NP3100NP00045875)From NU2 taxi rank, Motherwell turn into Ngonyama Rd, then into Maku Rd into Addo Rd into NU2, turn left to city off ramp M4 to Sidon Str into Darling Str into Govan Mbeki Ave, turn into Cawood Str, North End and return via the same route.
- 7.1.1.2. Port Elizabeth (Origin), Port Elizabeth (Destination) ecbrcwd432(3100NP3100NP00045880)From Ngonyama taxi rank, Motherwell into Ngonyama Rd into Maku Rd into Addo Rd onto the N2 turn left to city off ramp M4 to Sidon Str into Darling Str into Govan Mbeki Ave into Holland Str into Victoria Quay to Cawood Str taxi rank, North End and return via the same route.
- 7.1.1.3. Port Elizabeth (Origin), Port Elizabeth (Destination) ecbrcwd433(3100NP3100NP00045881)From Ngonyama taxi rank, Motherwell into Ngonyama Rd into Maku Rd into Addo Rd onto the N2 turn left to Kempston Rd off ramp up CJ Langenhoven Rd into Cape Rd into William Moffett Rd into Buffelsfontein Rd proceed till end of the Road at the Chinese Shop (Mount Pleasant) and return via the same route.
- 7.1.1.4. Port Elizabeth (Origin), Port Elizabeth (Destination) ecbrcwd434(3100NP3100NP00045883)From Ngonyama taxi rank, Motherwell into Ngonyama Rd into Maku Rd into Addo Rd onto the N2 turn left to city off ramp M4 turn left to Humewood then into University Rd proceed to UPE Entrance, Summerstrand (drop off only) and return via the same route.
- 7.1.1.5. Port Elizabeth (Origin), Port Elizabeth (Destination) ecbrcwd435(3100NP3100NP00045884)From Ngonyama taxi rank, Motherwell into Ngonyama Rd into Maku Rd into Addo Rd onto the N2 turn left to Kempston Rd off ramp up CJ Langenhoven Rd turn left to Greenacres Shopping Complex taxi rank and return via the same Route
- 7.1.1.6. Njoli Square (Nelson Mandela Rural) (Origin), Khayelitsha (Khayelitsha) (Destination) ecbrcwd443(3209UO4200P910045899)From Njoli taxi rank, Kwazakhele alond Daku Rd, into Struandale Rd, into Ntshekisa Rd, into Uitenhage Rd onto the N2, via Humansdorp, via Plettenberg Bay, Skosana taxi rank, (drop off & pick up) via Knysna, Nelson Str taxi rank (drop off & pick up) via George, Cradock Str taxi rank (drop off & pick up) via Mosselbay, Bill Jeffrey Dr taxi rank (drop off & pick up) via Riversdale, via Riviersonderend, via Swellendam, via Caledon, via Grabouw via Somerset West proceed to the Khayelitsha taxi rank, Cape Town (drop off & pick up) and return via the same route.

- 7.1.1.7. Njoli Square (Nelson Mandela Rural) (Origin), Johannesburg Other (Johannesburg South) (Destination) ecbrcwd444(3209UO12059J10045901)From Njoli taxi rank, Kwazakhele down Daku Rd then onto the M17 into Addo Rd onto the N2 Freeway, then onto the R67 via Whittlesea taxi rank (drop off & pick up) via Queenstown, turn onto the N6 via Aliwal North, via Rouxville, via Smithfield, via Reddersburg, via Bloemfontein, via Kroonstad, via Ventersburg then proceed to the Park Station taxi rank, Johannesburg (drop off & pick up) and return via Colesburg, onto the N9, via Noupoort, via Middelburg, via Cradock then onto the N10 via Cookhouse, via Paterson, onto the N2, into Addo Rd, onto M17 then into Daku Rd to Njoli taxi rank, Kwazakhele, Port Elizabeth.
- 7.1.1.8. Njoli Square (Nelson Mandela Rural) (Origin), East London (Destination) ecbrcwd445(3209UO31004U10045902)From Njoli taxi rank, Kwazakhele down Daku Rd then onto the M17 into Addo Rd onto the N2 via Ncanaha onto the R72 via Alexandria taxi rank (drop off & pick up) via Kenton-on-sea taxi rank (drop off & pick up) via Port Alfred taxi rank (drop off & pick up) proceed to North Str taxi rank, East London (drop off & pick up) and return via the same route.
- 7.1.1.9. Njoli Square (Nelson Mandela Rural) (Origin), Umtata (Destination) ecbrcwd448(3209UO3100LI10045905)From Njoli taxi rank, Kwazakhele down Daku Rd then onto the M17 into Addo Rd onto the N2 via Grahamstown, Raglan Str taxi rank (drop off & pick up) via Peddie taxi rank (drop off & pick up) via King William's Town, Market Square taxi rank (drop off & pick up) via Komga via Butterworth, Grubb Str taxi rank (drop off & pick up) then via Idutywa to Eagle Str taxi rank, Umtata (drop off & pick up) and return via the same route.
- 1) AOECWDLB1123 2) Henly Gilroy Booysen 7103125164082 3) PO BOX 196, HANKEY, 6350 Humansdorp Taxi Association
- 4) not available New OL 5) 1 x 14 (Seating)
- 6) Humansdorp Taxi Association P.O Box 1359, Humansdorp, Gazette Number: GGECWD238 (14 Nov 2015) Humansdorp, 6300
- 7.1.) Proposed List of Routes
- 7.1.1.) Minibus taxi-type service
- 7.1.1.1. Humansdorp (Origin), Griffin Street Taxi Rank (Port Elizabeth) (Destination) ecbrcwd119(310088320AG910045489)From Hankey taxi rank onto R331 via Loerie onto R102 via Thornhill station (pick up & drop off) onto N2 to Port Elizabeth via Stanford Rd, stop at Cleary Park taxi rank (pick up & drop off), Livingstone Hospital (pick up & drop off), Mercantile Hospital (pick up & drop off) to Griffen Str taxi rank (pick up & drop off) and return via the same route.
- 7.1.1.2. Hankey (Origin), Uitenhage (Destination) ecbrcwd120(3100743100L910045490)From Hankey taxi rank onto R331 via Loerie onto N2 onto R334 to Durban Rd taxi rank, Uitenhage (pick up & drop off) and return via the same route.
- 7.1.1.3. Hankey (Origin), Mosselbay (Destination) ecbrcwd121(3100744100EE10045491)From Hankey taxi rank onto R330 via Humansdorp taxi rank (pick up & drop off) onto R102 via Clarkson shelters (pick up & drop off) onto N2 via Stormsriver Post Office (drop off & pick up), via Kwanokuthula taxi rank, Plettenberg Bay (drop off) via Thembalethu taxi rank, George (drop off) to Kwanonqaba taxi rank, Mossel Bay (drop off) and return via the same route.
- 7.1.1.4. Hankey (Origin), Aberdeen (Destination) ecbrcwd122(31007431000110045492)From Hankey taxi rank onto R331 via Loerie onto N2 onto R334 via Durban Rd taxi rank, Uitenhage (drop off & drop off) onto R75 via Glenconnor (pick up & drop off) via Steytlerville (pick up & drop off) via R338 to Aberdeen taxi rank (pick up & drop off) and return via the same route.
- 7.1.1.5. Hankey (Origin), Pietersburg (Destination) ecbrcwd123(3100745100H410045494)From Hankey taxi rank onto the R331 onto the N2 via Port Elizabeth via Grahamstown via Fort Beaufort onto N5 via Queenstown via, Aliwal North (pick up & drop off) via Bloemfontein onto N1 via Kroonstad via, Pretoria (pick up & drop off) proceed to Moria taxi rank, Pietersburg (pick up & drop off) and return via the same route.
- 7.1.1.6. Hankey (Origin), Port Shepstone (Destination) ecbrcwd124(3100742100HE10045496)From Hankey taxi rank onto the R331 onto the N2 via Port Elizabeth via Grahamstown via Bisho via Butterworth via Umtata via Mount Frere via Bizana to Sgodini taxi rank, Port Shepstone (pick up & drop off) and return via the same route.
- 7.1.1.7. Hankey (Origin), Middelburg EC (Destination) ecbrcwd125(3100743100DM10045497)From Hankey taxi rank onto the R331 via Humansdorp onto the R102 onto R62 via Kareedouw via Misgund via Uniondale onto N9 via Aberdeen via Graaff-Reinet to Thembalethu taxi rank, Middleburg (pick up & drop off) and return via the same route.
- 7.1.1.8. Hankey (Origin), Oudtshoorn (Destination) ecbrcwd127(3100744100GA10045499)From Hankey taxi rank onto the R331 via Humansdorp onto the R102 onto R62 via Kareedouw via Joubertina via Avontuur onto R29 to Unieplein taxi rank, Oudtshoorn (pick up & drop off) and return via the same route.
- 1) AOECWDLB1123 2) ME Tamana 5707065565082 65
- 3) 21 Nojoko Street, Kwa-Nobuhle, Uitenhage, 6230 Uitenhage and District Taxi Association

4) not available New OL 5) 1 x 13 (Seating)

6) Uitenhage and District Taxi Association PO Box 1330, Gazette Number: GGECWD238 (14 Nov 2015) Uitenhage , Uitenhage , 6230

- 7.1.) Proposed List of Routes
- 7.1.1.) Minibus taxi-type service
- 7.1.1.1. Uitenhage (Origin), Uitenhage (Destination) ecbrcwd375(3100L93100L900045813)a) From Durban Str Taxi Rank into Durban Str into Magennis Str into MelBrookes Ave cross the bridge into Matanzima Rd into Ponana Tini Rd into Zinto Str cross Pityana Str into Mondile Rd, join Ponana Tini Rd again and return via the same route.
 - b) From Durban Str Taxi Rank into Durban Str into Magennis Str into MelBrookes Ave cross the bridge into Matanzima Rd into Ponana Tini Rd into Mondile rd into Pilani Ntsiko Rd into Ngeyakhe Str into 1st Ave into Pilani Ntsiko Rd into Lawrence Vinqi Rd into Ponana Tini Rd and return via the same route.
 - c) From Durban Str Taxi Rank into Durban Str into Magennis Str into MelBrookes Ave cross the bridge into Matanzima Rd into Ponana Tini Rd into Mbengo Rd into Pilani Ntsiko Rd into Lawrence Vinqi into Ponana Tini Rd and return via the same route.
 - d) From Durban Str Taxi Rank into Durban Str into Magennis Str into MelBrooks Ave cross the bridge into Matanzima Rd into Ponana Tini Rd into Mondile str into Makapa Str into Dlala Str into Ponana Tini Rd and return via the same route

From Makapa Str into Nyanda Str into Nxarane Str cross Pityana Str into Ponana Tini Rd and return to Durban Str Taxi Rank.

- 7.1.1.2. Uitenhage (Origin), Uitenhage (Destination) ecbrcwd376(3100L93100L900045814)a) From Durban Str Taxi Rank into Durban Str into Magennis Rd into MelBrooks Rd into Matanzima Rd into Kama Str into Ngangelizwe into Ndlambe into Potao Str into Tshiwo Str into Phalo Str into Hlungulu into Hintsa into Phalo Str into Matanzima Rd into Nkulu Str into Siwasa Str into Siwani into Tyhulu Str into Reju Str joining Bucwa Str into Kwinana Str into Lindani Cresc then into Mabandla Square and return via the same route.
 - b) From Durban Str Taxi Rank into Durban Str into Magennis Rd into Melbrooks Rd into Matanzima Rd into Mabandla Rd into Bantom Str cross Bucwa Str then cross Nkohli Str then cross Zolile Nogcazi Str down into Bantom to the end of Tyok's ville, then into Helen Joseph into Philemon Kona into Fundam into Bucwa into Kwinana into Lindani Cresc into Mabandla Square and return via the same route.
- 7.1.1.3. Uitenhage (Origin), Kirkwood (Destination) ecbrcwd377(3100L931009Q10045815)From Durban Str Taxi Rank, Uitenhage into lower Drostdy join Caledon into Church Str then Graaff-Reinet Rd, turn onto R75 to Moses Mabida taxi rank, Kirkwood (pick up & drop off) and return via the same route. Or alternatively via Addo taxi rank.
- 7.1.1.4. Uitenhage (Origin), Port Elizabeth (Destination) ecbrcwd378(3100L93100NP00045816)From Durban Str Taxi Rank, Uitenhage into Durban Str into Algoa Rd via Despatch join R75 then into Uitenhage Road via Kwamagxaki and Kwadwesi then into Govan Mbeki ave into Holland Str into Strand Str Taxi Rank, Port Elizabeth and return via the same route.
- 7.1.1.5. Uitenhage (Origin), Umtata (Destination) ecbrcwd383(3100L93100L110045821)From Durban Str Taxi Rank, Uitenhage into Durban Str into Drostdy Rd into Caledon Str to Riebeeck Hoogte into Daniel Pienaar Rd into Addo Rd into Coega Rd join the N2 via Beaufort str taxi rank, Grahamstown (pick up & drop off) via Peddie (pick up & drop off) via Walker str taxi rank, King William's Town (pick up & drop off) via Main str, Bisho (pick up & drop off) via Butterworth via Main str, Komga (pick up & drop off) via Main str, Idutywa (pick up & drop off) straight into Mandela Dr into the taxi rank at York Rd, Umtata (pick up & drop off)and return via the same route.
- 7.1.1.6. Uitenhage (Origin), Graaff-Reinet (Destination) ecbrcwd384(3100L931006B10045822)From Durban Str Taxi Rank, Uitenhage into Durban Str into Market Str into Caledon Str into Church Str join Graaff-Reinet Rd onto the R75 via Bricks Field str, Jansenville (pick up & drop off) to Goedhals Square, Graaff-Reinet (pick up & drop off) and return via the same route.
- 7.1.1.7. Uitenhage (Origin), Despatch (Destination) ecbrcwd381(3100L931004700045819)From Durban Str taxi rank proceed into Algoa Rd pass Goodyear and Volkswagen factories pass the bridge and turn into Botha Rd into Main Rd, Despatch proceed across the robot into Azalia Park and turn back into Main Rd, Despatch proceed until turn into Handel Str into Berg Str into Bergsig Str proceed to Daleview pass Resevoir Hills proceed and turn into Lorrie Rd pass Kayamnandi Cemetary into Thobil Busakwe Str down to 4-way stop proceed into Fort Calata Str proceed pass Nomathamsanqa School into Nonthinga Str proceed to J Moroko Str join Busakwe Str into Chief Albert Luthuli Rd into Voortrekker Str into Botha Str proceed into Durban Str to Durban str taxi rank, Uitenhage.
- 7.1.1.8. Uitenhage (Origin), Uitenhage (Destination) ecbrcwd382(3100L93100L900045820)From Durban Str taxi rank into Caledon Str proceed into Market Str into Birds Str into John Str (pick up and drop off) proceed into Cuyler Str cross bridge to join Rocklands Rd (pick up and drop off) to Rocklands turn into Wide Horizon Rd and to all farms surroundings or proceed straight to Rocklands garage (pick up & drop off), proceed via Thornhill and all surroundings farms and via

Fairview (pick up and drop off) proceed to St. Albans (pick up & drop off) and return via the same route.

- 7.1.1.9. Uitenhage (Origin), Njoli Square (Nelson Mandela Rural) (Destination) ecbrcwd379(3100L93209UO00045817)From Durban Str Taxi Rank, Uitenhage into Durban Str into Algoa Rd via Despatch, join R75 into Ralo then into Koyana then into Njoli Square taxi rank and return via Daku Rd, Struandale Rd, Koyana Str and join R75 back to Durban Str Taxi Rank. Uitenhage.
- 7.1.1.1 Uitenhage (Origin), Uitenhage (Destination) ecbrcwd380(3100L93100L900045818)From Durban Str Taxi rank into Durban Str into Gibon Str into Kamesh Rd then turn into 24th Ave into Maduna Rd into 20th Ave, Tambo Village, then join 24th Ave and return via the same route.
- 1) AOECWDLB1123 2) ZUKILE WITNESS MAPHITSHA 70 5701165170083
- 3) 31292 MANGQASHI STREET, KAMVELIHLE, PORT ELIZABETH, 6120 PORT ELIZABETH UNCEDO SERVICE TAXI ASSOCIATION

4) not available New OL

- 5) 1 x 6 (Seating)

 Gazette Number: GGECWD238 (14 Nov 2015)
- 6) PORT ELIZABETH UNCEDO SERVICE TAXI ASSOCIATION Gazette Number: GGECWD238 (14 Nov 2015) P.O. Box 145, Main street, Port Elizabeth, 6001
- 7.1.) Proposed List of Routes
- 7.1.1.) Minibus taxi-type service
- 7.1.1.1. Njoli Square (Nelson Mandela Rural) (Origin), Khayelitsha (Khayelitsha) (Destination) ecbrcwd443(3209UO4200P910045899)From Njoli taxi rank, Kwazakhele alond Daku Rd, into Struandale Rd, into Ntshekisa Rd, into Uitenhage Rd onto the N2, via Humansdorp, via Plettenberg Bay, Skosana taxi rank, (drop off & pick up) via Knysna, Nelson Str taxi rank (drop off & pick up) via George, Cradock Str taxi rank (drop off & pick up) via Mosselbay, Bill Jeffrey Dr taxi rank (drop off & pick up) via Riversdale, via Riviersonderend, via Swellendam, via Caledon, via Grabouw via Somerset West proceed to the Khayelitsha taxi rank, Cape Town (drop off & pick up) and return via the
- 7.1.1.2. Njoli Square (Nelson Mandela Rural) (Origin), Johannesburg Other (Johannesburg South) (Destination) ecbrcwd444(3209UO12059J10045901)From Njoli taxi rank, Kwazakhele down Daku Rd then onto the M17 into Addo Rd onto the N2 Freeway, then onto the R67 via Whittlesea taxi rank (drop off & pick up) via Queenstown, turn onto the N6 via Aliwal North, via Rouxville, via Smithfield, via Reddersburg, via Bloemfontein, via Kroonstad, via Ventersburg then proceed to the Park Station taxi rank, Johannesburg (drop off & pick up) and return via Colesburg, onto the N9, via Noupoort, via Middelburg, via Cradock then onto the N10 via Cookhouse, via Paterson, onto the N2, into Addo Rd, onto M17 then into Daku Rd to Njoli taxi rank, Kwazakhele, Port Elizabeth.
- 7.1.1.3. Njoli Square (Nelson Mandela Rural) (Origin), Umtata (Destination) ecbrcwd448(3209UO3100Ll10045905)From Njoli taxi rank, Kwazakhele down Daku Rd then onto the M17 into Addo Rd onto the N2 via Grahamstown, Raglan Str taxi rank (drop off & pick up) via Peddie taxi rank (drop off & pick up) via King William's Town, Market Square taxi rank (drop off & pick up) via Komga via Butterworth, Grubb Str taxi rank (drop off & pick up) then via Idutywa to Eagle Str taxi rank, Umtata (drop off & pick up) and return via the same route.
- 1) AOECWDLB1124 2) PZ VICE 6406305655089 54
- 49 Chalumna Street, NU 5 SWARTKOPS VALLEY, PORT ELIZABETH, 6210 PORT ELIZABETH AND DISTRICTS TAXI ASSOCIATION

4) not available New OL

- 5) 1 x 15 (Seating)
- 6) PORT ELIZABETH AND DISTRICTS TAXI ASSOCIATION 801 CORNER HOUSE, MAIN STREET, PORT ELIZABETH, 6001
- Gazette Number: GGECWD238 (14 Nov 2015)

- 7.1.) Proposed List of Routes
- 7.1.1.) Minibus taxi-type service
- 7.1.1.1. Njoli Square (Nelson Mandela Rural) (Origin), Griffin Street Taxi Rank (Port Elizabeth) (Destination) ecbrcwd021(3209UO320AG900045298)From Njoli Square, Kwazakhele along Njoli Rd into Ntshekisa Str into Commercial Rd.

Govan Mbeki Ave to Griffen Str Taxi Rank and return via Holland Str into Govan Mbeki Ave onto Settlers Freeway into Burman Road into Old Grahamstown Rd into Ferguson via Mendi Rd into Ngesi str into Ntshekisa Rd into Njoli Road to Njoli Square, Kwazakhele.

- 7.1.1.2. Njoli Square (Nelson Mandela Rural) (Origin), Korsten (Nelson Mandela Rural) (Destination) ecbrcwd022(3209UO3200CY00045299)From Njoli Square, Kwazakhele along Njoli Rd into Ntshekisa Str into Chase Str into Keeton Str into Lindsay Rd into Standford Rd into Durban Rd taxi rank, Korsten and return via the same route.
- 7.1.1.3. NU6 Motherwell (Nelson Mandela Rural) (Origin), Griffin Street Taxi Rank (Port Elizabeth) (Destination) ecbrcwd038(3209UR320AG900045315)From NU6 taxi rank, Weza Str, Motherwell into Nzunga Str onto M17 into old

- Grahamstown Rd through Swartkops, onto N2 freeway through to Griffen Str taxi rank and return via M17 into Nzunga Str into Weza Str into Nyara str into Kaulela Str into Tyityaba Str into Nkcembe Str to Xhama str taxi rank, N12, Motherwell.
- 7.1.1.4. GOVAN MBEKI (PE-Central) (Origin), UPE (Urban) (Nelson Mandela Rural) (Destination) ecbrcwd041(332AG83209UN00045341)From Griffen str taxi rank, Holland Str into Govan Mbeki Ave onto Settlers Freeway into Humewood Dr into Admirelity Dr into University Dr and turn at UPE Entrance and return via the same route.
- 7.1.1.5. MKWENKWE (KwaDwesi) (Origin), Griffin Street Taxi Rank (Port Elizabeth) (Destination) ecbrcwd046(332EVB320AG900045349)From Mkwenkwe str taxi rank, Kwadwesi along Mkwenkwe str cross Uitenhage rd into Ralo str into Bethelsdorp rd into Uitenhage rd into Commercial rd into Govan Mbeki Ave into Griffen str taxi rank and return via the same route.
- 7.1.1.6. NJOLI (Kwazakhele) (Origin), Siwalala Taxi Rank (Destination) ecbrcwd057(332GEE30014I10045360)From Singlemen's Quarters taxi rank, Njoli Rd, Kwazakhele into Ntshekisa Str into Ferguson Rd into old Grahamstown rd onto N2 via Nanaga via Grahamstown via Peddie via King William's Town via Komga via Butterworth (drop off) via Idutywa (drop off), via Umtata Main rank, York rd (pick up & drop off) and return via the same route.
- 7.1.1.7. NJOLI (Kwazakhele) (Origin), Engcobo (Destination) ecbrcwd058(332GEE31005D10045362)From Singlemen's Quarters taxi rank, Njoli rd, Kwazakhele into Ntshekisa Str into Ferguson Rd into old Grahamstown Rdn into Baxter Rd into Burman Rd onto N2 via Nanaga via Grahamstown, via Fort Beaufort via Seymour via Whittlesea via Queenstown via Cofimvaba to Engcobo High str taxi rank (pick up & drop off) and return via the same route.
- 7.1.1.8. Griffin Street Taxi Rank (Port Elizabeth) (Origin), Humansdorp (Destination) ecbrcwd062(320AG931008810045366)From Griffin Str taxi rank Holland Str into Govan Mbeki Ave onto Settlers Freeway, onto N2 via R330 to Hankey Main Rd taxi rank (pick up & drop off) proceed R330 to Meerblock taxi rank, Jeffreys Bay (pick up & drop off) back onto R330 onto R102 to Humansdorp taxi rank (pick up & drop off) and return via R102 onto N2 to Griffen Str taxi rank, Port Elizabeth.
- 1) AOECWDLB1124 2) NH Mashalaba 6302215354089 56
- 3) P O Box 21374, Port Elizabeth, 6000 PORT ELIZABETH UNCEDO SERVICE TAXI ASSOCIATION
- 4) LECWDLB6791 Amendment of Route
- 5) 1 x 15 (Seating)
- 6) PORT ELIZABETH UNCEDO SERVICE TAXI ASSOCIATION Gazette Number: GGECWD238 (14 Nov 2015) P.O. Box 145, Main street, Port Elizabeth, 6001
- 7.1.) Proposed List of Routes
- 7.1.1.) Minibus taxi-type service
- 7.1.1.1. Port Elizabeth (Origin), Uitenhage (Destination) ecbrcwd429(3100NP3100L900045876)From Njoli Square taxi rank, Kwazakhele up Daku Rd, into Struandale Rd into Spondo Str into Uitenhage Rd via Despatch then join Algoa Rd turn into Drostdy Str into Constitution Rd taxi rank, Uitenhage and return via Kwamagxaki Ralo Str then Koyana Str into Njoli Rd to Njoli Square taxi rank.
- 7.1.1.2. Port Elizabeth (Origin), Port Elizabeth (Destination) ecbrcwd430(3100NP3100NP00045877)From Kwalamani taxi rank, Kwazakhele into Koyana Str through to Spondo Str into Uitenhage Rd into Chase Str into Keeton Str into Lindsay Rd into Standford Rd into Harrower Rd to New Law Courts, North End and return via the same route.
- 7.1.1.3. Port Elizabeth (Origin), Port Elizabeth (Destination) ecbrcwd432(3100NP3100NP00045880)From Ngonyama taxi rank, Motherwell into Ngonyama Rd into Maku Rd into Addo Rd onto the N2 turn left to city off ramp M4 to Sidon Str into Darling Str into Govan Mbeki Ave into Holland Str into Victoria Quay to Cawood Str taxi rank, North End and return via the same route.
- 7.1.1.4. Port Elizabeth (Origin), Port Elizabeth (Destination) ecbrcwd434(3100NP3100NP00045883)From Ngonyama taxi rank, Motherwell into Ngonyama Rd into Maku Rd into Addo Rd onto the N2 turn left to city off ramp M4 turn left to Humewood then into University Rd proceed to UPE Entrance, Summerstrand (drop off only) and return via the same route.
- 7.1.1.5. Port Elizabeth (Origin), Port Elizabeth (Destination) ecbrcwd435(3100NP3100NP00045884)From Ngonyama taxi rank, Motherwell into Ngonyama Rd into Maku Rd into Addo Rd onto the N2 turn left to Kempston Rd off ramp up CJ Langenhoven Rd turn left to Greenacres Shopping Complex taxi rank and return via the same Route
- 7.1.1.6. Njoli Square (Nelson Mandela Rural) (Origin), Durban Metro (Destination) ecbrcwd441(3209UO21004R10045896)From Njoli taxi rank, Kwazakhele down Daku Rd then onto the M17 into Addo Rd onto the N2 via Grahamstown, Raglan Str taxi rank (drop off & pick up) via Peddie taxi rank (drop off & pick up) via King William's Town, Market Square taxi rank (drop off & pick up) via Komga via Butterworth, Grubb Str taxi rank (drop off & pick up) then via Idutywa, via Umtata, Eagle Str taxi rank (drop off & pick up) via Qumba, via Mount Frere, via Mount Ayliff, via Kokstad, via Hardin, via Port Shepstone, proceed to the Swintin Str taxi rank next to the Walmer Hostel, Durban (drop off & pick up) and return via the same route.
- 7.1.1.7. Njoli Square (Nelson Mandela Rural) (Origin), Queenstown (Destination) ecbrcwd442(3209UO3100HT10045898)From

Njoli taxi rank, Kwazakhele down Daku Rd then onto the M17 into Addo Rd onto the N2 via Grahamstown, Raglan Str taxi rank (drop off & pick up) turn back onto the N2, and join the R67, onto the R63 via Fort Beaufort, Camble Str taxi rank (drop off & pick up) via Seymore taxi rank (drop off & pick up) via Whittlesea taxi rank (drop off & pick up) proceed to the Victoria Rd city taxi rank, Queenstown (drop off & pick up) and return via the same route.

- 7.1.1.8. Njoli Square (Nelson Mandela Rural) (Origin), Khayelitsha (Khayelitsha) (Destination) ecbrcwd443(3209UO4200P910045899)From Njoli taxi rank, Kwazakhele alond Daku Rd, into Struandale Rd, into Ntshekisa Rd, into Uitenhage Rd onto the N2, via Humansdorp, via Plettenberg Bay, Skosana taxi rank, (drop off & pick up) via Knysna, Nelson Str taxi rank (drop off & pick up) via George, Cradock Str taxi rank (drop off & pick up) via Mosselbay, Bill Jeffrey Dr taxi rank (drop off & pick up) via Riversdale, via Riviersonderend, via Swellendam, via Caledon, via Grabouw via Somerset West proceed to the Khayelitsha taxi rank, Cape Town (drop off & pick up) and return via the same route.
- 7.1.1.9. Njoli Square (Nelson Mandela Rural) (Origin), Johannesburg Other (Johannesburg South) (Destination) ecbrcwd444(3209UO12059J10045901)From Njoli taxi rank, Kwazakhele down Daku Rd then onto the M17 into Addo Rd onto the N2 Freeway, then onto the R67 via Whittlesea taxi rank (drop off & pick up) via Queenstown, turn onto the N6 via Aliwal North, via Rouxville, via Smithfield, via Reddersburg, via Bloemfontein, via Kroonstad, via Ventersburg then proceed to the Park Station taxi rank, Johannesburg (drop off & pick up) and return via Colesburg, onto the N9, via Noupoort, via Middelburg, via Cradock then onto the N10 via Cookhouse, via Paterson, onto the N2, into Addo Rd, onto M17 then into Daku Rd to Njoli taxi rank, Kwazakhele, Port Elizabeth.
- 7.2.) Current List of Routes
- 7.2.1.) Minibus taxi-type service
- 7.2.1.1. Port Elizabeth (Origin), Uitenhage (Destination) ecbrcwd429(3100NP3100L900045876)From Njoli Square taxi rank, Kwazakhele up Daku Rd, into Struandale Rd into Spondo Str into Uitenhage Rd via Despatch then join Algoa Rd turn into Drostdy Str into Constitution Rd taxi rank, Uitenhage and return via Kwamagxaki Ralo Str then Koyana Str into Njoli Rd to Njoli Square taxi rank.
- 7.2.1.2. Port Elizabeth (Origin), Port Elizabeth (Destination) ecbrcwd430(3100NP3100NP00045877)From Kwalamani taxi rank, Kwazakhele into Koyana Str through to Spondo Str into Uitenhage Rd into Chase Str into Keeton Str into Lindsay Rd into Standford Rd into Harrower Rd to New Law Courts, North End and return via the same route.
- 7.2.1.3. Port Elizabeth (Origin), Port Elizabeth (Destination) ecbrcwd432(3100NP3100NP00045880)From Ngonyama taxi rank, Motherwell into Ngonyama Rd into Maku Rd into Addo Rd onto the N2 turn left to city off ramp M4 to Sidon Str into Darling Str into Govan Mbeki Ave into Holland Str into Victoria Quay to Cawood Str taxi rank, North End and return via the same route.
- 7.2.1.4. Port Elizabeth (Origin), Port Elizabeth (Destination) ecbrcwd434(3100NP3100NP00045883)From Ngonyama taxi rank, Motherwell into Ngonyama Rd into Maku Rd into Addo Rd onto the N2 turn left to city off ramp M4 turn left to Humewood then into University Rd proceed to UPE Entrance, Summerstrand (drop off only) and return via the same route.
- 7.2.1.5. Port Elizabeth (Origin), Port Elizabeth (Destination) ecbrcwd435(3100NP3100NP00045884)From Ngonyama taxi rank, Motherwell into Ngonyama Rd into Maku Rd into Addo Rd onto the N2 turn left to Kempston Rd off ramp up CJ Langenhoven Rd turn left to Greenacres Shopping Complex taxi rank and return via the same Route
- 7.2.1.6. Njoli Square (Nelson Mandela Rural) (Origin), Durban Metro (Destination) ecbrcwd441(3209UO21004R10045896)From Njoli taxi rank, Kwazakhele down Daku Rd then onto the M17 into Addo Rd onto the N2 via Grahamstown, Raglan Str taxi rank (drop off & pick up) via Peddie taxi rank (drop off & pick up) via King William's Town, Market Square taxi rank (drop off & pick up) via Komga via Butterworth, Grubb Str taxi rank (drop off & pick up) then via Idutywa, via Umtata, Eagle Str taxi rank (drop off & pick up) via Qumba, via Mount Frere, via Mount Ayliff, via Kokstad, via Hardin, via Port Shepstone, proceed to the Swintin Str taxi rank next to the Walmer Hostel, Durban (drop off & pick up) and return via the same route.
- 7.2.1.7. Njoli Square (Nelson Mandela Rural) (Origin), Queenstown (Destination) ecbrcwd442(3209UO3100HT10045898)From Njoli taxi rank, Kwazakhele down Daku Rd then onto the M17 into Addo Rd onto the N2 via Grahamstown, Raglan Str taxi rank (drop off & pick up) turn back onto the N2, and join the R67, onto the R63 via Fort Beaufort, Camble Str taxi rank (drop off & pick up) via Seymore taxi rank (drop off & pick up) via Whittlesea taxi rank (drop off & pick up) proceed to the Victoria Rd city taxi rank, Queenstown (drop off & pick up) and return via the same route.
- 7.2.1.8. Njoli Square (Nelson Mandela Rural) (Origin), Khayelitsha (Khayelitsha) (Destination) ecbrcwd443(3209UO4200P910045899)From Njoli taxi rank, Kwazakhele alond Daku Rd, into Struandale Rd, into Ntshekisa Rd, into Uitenhage Rd onto the N2, via Humansdorp, via Plettenberg Bay, Skosana taxi rank, (drop off & pick up) via Knysna, Nelson Str taxi rank (drop off & pick up) via George, Cradock Str taxi rank (drop off & pick up) via Mosselbay, Bill Jeffrey Dr taxi rank (drop off & pick up) via Riversdale, via Riviersonderend, via Swellendam, via Caledon, via Grabouw via Somerset West proceed to the Khayelitsha taxi rank, Cape Town (drop off & pick up) and return via the same route.

- 1) AOECWDLB1124 2) MZIKAYISE JASON NDIKA 69 7410285796086
- 4) not available New OL
- 6) PORT ELIZABETH AND DISTRICTS TAXI ASSOCIATION 801 CORNER HOUSE, MAIN STREET, PORT ELIZABETH, 6001
- 3) MK144, Kwazakhele, Port Elizabeth, 6205 PORT ELIZABETH AND DISTRICTS TAXI ASSOCIATION
- 5) 1 x 13 (Seating)

Gazette Number: GGECWD238 (14 Nov 2015)

- 7.1.) Proposed List of Routes
- 7.1.1.) Minibus taxi-type service
- 7.1.1.1. Seyisi Square (Nelson Mandela Rural) (Origin), DURBAN (Korsten) (Destination) ecbrcwd024(3209UP332AQQ00045301)From Seyisi Square taxi rank, Kwazakhele along Seyisi Str into Maqanda Str into Moduka Str into Ntshekisa Str into Chase Str into Keeton Str into Rd into Standford Rd into Durban Road taxi rank, Korsten and return via the same route.
- 7.1.1.2. MBEKI (New Brighton) (Origin), Griffin Street Taxi Rank (Port Elizabeth) (Destination) ecbrcwd049(332GQT320AG900045352)From Zinyoka taxi rank, Mbeki rd along Mbeki rd into Gxilishe str into Uitenhage
 rd into Livingstone rd into Uitenhage rd into Commercial rd int Govan Mbeki ave into Griffen str taxi rank and return via
 the same route.
- 7.1.1.3. Motherwell (Nelson Mandela Rural) (Origin), Griffin Street Taxi Rank (Port Elizabeth) (Destination) ecbrcwd054(3200JS320AG900045357)From Ngonyama taxi rank, Motherwell into Ngonyama Rd into Maku Rd into Addo Rd onto N2 to Griffen Str taxi rank and return via the same route.
- 7.1.1.4. Griffin Street Taxi Rank (Port Elizabeth) (Origin), East London (Destination) ecbrcwd055(320AG931004U10045358)From Griffen Str taxi rank Holland Str into Govan Mbeki Avenue onto Settlers
 Freeway, N2 north via Colchester, via Grahamstown, via Beaufort Street taxi rank (drop off) via Peddie taxi rank (drop
 off) to Cathcart Str taxi rank, King William's Town (pick up & drop off) proceed onto N2 to Mdantsane, Qumza High Way
 taxi rank, East London (pick up & drop off) and return via the same route.
- 7.1.1.5. NJOLI (Kwazakhele) (Origin), Engcobo (Destination) ecbrcwd058(332GEE31005D10045362)From Singlemen's Quarters taxi rank, Njoli rd, Kwazakhele into Ntshekisa Str into Ferguson Rd into old Grahamstown Rdn into Baxter Rd into Burman Rd onto N2 via Nanaga via Grahamstown, via Fort Beaufort via Seymour via Whittlesea via Queenstown via Cofimvaba to Engcobo High str taxi rank (pick up & drop off) and return via the same route.
- 7.1.1.6. Griffin Street Taxi Rank (Port Elizabeth) (Origin), Humansdorp (Destination) ecbrcwd062(320AG931008810045366)From Griffin Str taxi rank Holland Str into Govan Mbeki Ave onto Settlers Freeway, onto N2 via R330 to Hankey Main Rd taxi rank (pick up & drop off) proceed R330 to Meerblock taxi rank, Jeffreys Bay (pick up & drop off) back onto R330 onto R102 to Humansdorp taxi rank (pick up & drop off) and return via R102 onto N2 to Griffen Str taxi rank, Port Elizabeth.
- 7.1.1.7. Njoli Square (Nelson Mandela Rural) (Origin), Griffin Street Taxi Rank (Port Elizabeth) (Destination) ecbrcwd021(3209UO320AG900045298)From Njoli Square, Kwazakhele along Njoli Rd into Ntshekisa Str into Commercial Rd,
 Govan Mbeki Ave to Griffen Str Taxi Rank and return via Holland Str into Govan Mbeki

Ave onto Settlers Freeway into Burman Road into Old Grahamstown Rd into Ferguson via Mendi Rd into Ngesi str into Ntshekisa Rd into Njoli Road to Njoli Square,Kwazakhele.

- 7.1.1.8. Seyisi Square (Nelson Mandela Rural) (Origin), Griffin Street Taxi Rank (Port Elizabeth) (Destination) ecbrcwd023(3209UP320AG900045300)From Seyisi Square taxi rank, Kwazakhele along Seyisi Str into Maqanda Str into
 Moduka Str into Ntshekisa Str into Commercial Rd into Govan Mbeki Ave to Griffin Str taxi rank and return via Holland Str
 into Govan Mbeki Ave onto Settlers Freeway into Burman Road into Old Grahamstown Rd into Ferguson Rd into Ave A
 into Tshangana Str into Maqanda Str into Seyisi Square taxi rank.
- 1) AOECWDLB1124 2) MZIKAYISE JASON NDIKA 70 7410285796086
- not available New OL
- 6) PORT ELIZABETH AND DISTRICTS TAXI ASSOCIATION 801 CORNER HOUSE, MAIN STREET, PORT ELIZABETH, 6001
- 3) MK144, Kwazakhele, Port Elizabeth, 6205 PORT ELIZABETH AND DISTRICTS TAXI ASSOCIATION
- 5) 1 x 15 (Seating)

Gazette Number: GGECWD238 (14 Nov 2015)

- 7.1.) Proposed List of Routes
- 7.1.1.) Minibus taxi-type service
- 7.1.1.1. Njoli Square (Nelson Mandela Rural) (Origin), Griffin Street Taxi Rank (Port Elizabeth) (Destination) ecbrcwd021(3209UO320AG900045298)From Njoli Square, Kwazakhele along Njoli Rd into Ntshekisa Str into Commercial Rd,

Govan Mbeki Ave to Griffen Str Taxi Rank and return via Holland Str into Govan Mbeki Ave onto Settlers Freeway into Burman Road into Old Grahamstown Rd into Ferguson via Mendi Rd into Ngesi str into Ntshekisa Rd into Njoli Road to Njoli Square, Kwazakhele.

- 7.1.1.2. Seyisi Square (Nelson Mandela Rural) (Origin), Griffin Street Taxi Rank (Port Elizabeth) (Destination) ecbrcwd023(3209UP320AG900045300)From Seyisi Square taxi rank, Kwazakhele along Seyisi Str into Maqanda Str into
 Moduka Str into Ntshekisa Str into Commercial Rd into Govan Mbeki Ave to Griffin Str taxi rank and return via Holland Str
 into Govan Mbeki Ave onto Settlers Freeway into Burman Road into Old Grahamstown Rd into Ferguson Rd into Ave A
 into Tshangana Str into Maqanda Str into Seyisi Square taxi rank.
- 7.1.1.3. Seyisi Square (Nelson Mandela Rural) (Origin), DURBAN (Korsten) (Destination) ecbrcwd024(3209UP332AQQ00045301)From Seyisi Square taxi rank, Kwazakhele along Seyisi Str into Maqanda Str into Moduka Str into Ntshekisa Str into Chase Str into Keeton Str into Rd into Standford Rd into Durban Road taxi rank, Korsten, and return via the same route.
- 7.1.1.4. MBEKI (New Brighton) (Origin), Griffin Street Taxi Rank (Port Elizabeth) (Destination) ecbrcwd049(332GQT320AG900045352)From Zinyoka taxi rank, Mbeki rd along Mbeki rd into Gxilishe str into Uitenhage rd into Livingstone rd into Uitenhage rd into Gvan Mbeki ave into Griffen str taxi rank and return via the same route.
- 7.1.1.5. Motherwell (Nelson Mandela Rural) (Origin), Griffin Street Taxi Rank (Port Elizabeth) (Destination) ecbrcwd054(3200JS320AG900045357)From Ngonyama taxi rank, Motherwell into Ngonyama Rd into Maku Rd into Addo Rd onto N2 to Griffen Str taxi rank and return via the same route.
- 7.1.1.6. Griffin Street Taxi Rank (Port Elizabeth) (Origin), East London (Destination) ecbrcwd055(320AG931004U10045358)From Griffen Str taxi rank Holland Str into Govan Mbeki Avenue onto Settlers
 Freeway, N2 north via Colchester, via Grahamstown, via Beaufort Street taxi rank (drop off) via Peddie taxi rank (drop
 off) to Cathcart Str taxi rank, King William's Town (pick up & drop off) proceed onto N2 to Mdantsane, Qumza High Way
 taxi rank, East London (pick up & drop off) and return via the same route.
- 7.1.1.7. NJOLI (Kwazakhele) (Origin), Engcobo (Destination) ecbrcwd058(332GEE31005D10045362)From Singlemen's Quarters taxi rank, Njoli rd, Kwazakhele into Ntshekisa Str into Ferguson Rd into old Grahamstown Rdn into Baxter Rd into Burman Rd onto N2 via Nanaga via Grahamstown, via Fort Beaufort via Seymour via Whittlesea via Queenstown via Cofimvaba to Engcobo High str taxi rank (pick up & drop off) and return via the same route.
- 7.1.1.8. Griffin Street Taxi Rank (Port Elizabeth) (Origin), Humansdorp (Destination) ecbrcwd062(320AG931008810045366)From Griffin Str taxi rank Holland Str into Govan Mbeki Ave onto Settlers Freeway, onto N2 via R330 to Hankey Main Rd taxi rank (pick up & drop off) proceed R330 to Meerblock taxi rank, Jeffreys Bay (pick up & drop off) back onto R330 onto R102 to Humansdorp taxi rank (pick up & drop off) and return via R102 onto N2 to Griffen Str taxi rank, Port Elizabeth.
- 1) AOECWDLB1124 2) LUDWE KANI 7812095646080 71
- 3) 1386 NOBATANA STREET, KWAZAKHELE, PORT ELIZABETH, 6205 PORT ELIZABETH UNCEDO SERVICE TAXI ASSOCIATION

- not available New OL
- 6) PORT ELIZABETH UNCEDO SERVICE TAXI ASSOCIATION Gazette Number: GGECWD238 (14 Nov 2015) P.O. Box 145, Main street, Port Elizabeth, 6001
- 7.1.) Proposed List of Routes
- 7.1.1.) Minibus taxi-type service
- 7.1.1.1. Port Elizabeth (Origin), Port Elizabeth (Destination) ecbrcwd428(3100NP3100NP00045875)From NU2 taxi rank, Motherwell turn into Ngonyama Rd, then into Maku Rd into Addo Rd into NU2, turn left to city off ramp M4 to Sidon Str into Darling Str into Govan Mbeki Ave, turn into Cawood Str, North End and return via the same route.

5) 1 x 15 (Seating)

- 7.1.1.2. Port Elizabeth (Origin), Uitenhage (Destination) ecbrcwd429(3100NP3100L900045876)From Njoli Square taxi rank, Kwazakhele up Daku Rd, into Struandale Rd into Spondo Str into Uitenhage Rd via Despatch then join Algoa Rd turn into Drostdy Str into Constitution Rd taxi rank, Uitenhage and return via Kwamagxaki Ralo Str then Koyana Str into Njoli Rd to Njoli Square taxi rank.
- 7.1.1.3. Port Elizabeth (Origin), Port Elizabeth (Destination) ecbrcwd433(3100NP3100NP00045881)From Ngonyama taxi rank, Motherwell into Ngonyama Rd into Maku Rd into Addo Rd onto the N2 turn left to Kempston Rd off ramp up CJ Langenhoven Rd into Cape Rd into William Moffett Rd into Buffelsfontein Rd proceed till end of the Road at the Chinese Shop (Mount Pleasant) and return via the same route.
- 7.1.1.4. Port Elizabeth (Origin), Port Elizabeth (Destination) ecbrcwd434(3100NP3100NP00045883)From Ngonyama taxi rank, Motherwell into Ngonyama Rd into Maku Rd into Addo Rd onto the N2 turn left to city off ramp M4 turn left to Humewood then into University Rd proceed to UPE Entrance, Summerstrand (drop off only) and return via the same route.

- 7.1.1.5. Port Elizabeth (Origin), Port Elizabeth (Destination) ecbrcwd435(3100NP3100NP00045884)From Ngonyama taxi rank, Motherwell into Ngonyama Rd into Maku Rd into Addo Rd onto the N2 turn left to Kempston Rd off ramp up CJ Langenhoven Rd turn left to Greenacres Shopping Complex taxi rank and return via the same Route
- 7.1.1.6. Njoli Square (Nelson Mandela Rural) (Origin), Khayelitsha (Khayelitsha) (Destination) ecbrcwd443(3209UO4200P910045899)From Njoli taxi rank, Kwazakhele alond Daku Rd, into Struandale Rd, into Ntshekisa Rd, into Uitenhage Rd onto the N2, via Humansdorp, via Plettenberg Bay, Skosana taxi rank, (drop off & pick up) via Knysna, Nelson Str taxi rank (drop off & pick up) via George, Cradock Str taxi rank (drop off & pick up) via Mosselbay, Bill Jeffrey Dr taxi rank (drop off & pick up) via Riversdale, via Riviersonderend, via Swellendam, via Caledon, via Grabouw via Somerset West proceed to the Khayelitsha taxi rank, Cape Town (drop off & pick up) and return via the same route.
- 7.1.1.7. Njoli Square (Nelson Mandela Rural) (Origin), Johannesburg Other (Johannesburg South) (Destination) ecbrcwd444(3209UO12059J10045901)From Njoli taxi rank, Kwazakhele down Daku Rd then onto the M17 into Addo Rd onto the N2 Freeway, then onto the R67 via Whittlesea taxi rank (drop off & pick up) via Queenstown, turn onto the N6 via Aliwal North, via Rouxville, via Smithfield, via Reddersburg, via Bloemfontein, via Kroonstad, via Ventersburg then proceed to the Park Station taxi rank, Johannesburg (drop off & pick up) and return via Colesburg, onto the N9, via Noupoort, via Middelburg, via Cradock then onto the N10 via Cookhouse, via Paterson, onto the N2, into Addo Rd, onto M17 then into Daku Rd to Njoli taxi rank, Kwazakhele, Port Elizabeth.
- 7.1.1.8. Njoli Square (Nelson Mandela Rural) (Origin), East London (Destination) ecbrcwd445(3209UO31004U10045902)From Njoli taxi rank, Kwazakhele down Daku Rd then onto the M17 into Addo Rd onto the N2 via Ncanaha onto the R72 via Alexandria taxi rank (drop off & pick up) via Kenton-on-sea taxi rank (drop off & pick up) via Port Alfred taxi rank (drop off & pick up) proceed to North Str taxi rank, East London (drop off & pick up) and return via the same route.
- 7.1.1.9. Njoli Square (Nelson Mandela Rural) (Origin), Umtata (Destination) ecbrcwd448(3209UO3100Ll10045905)From Njoli taxi rank, Kwazakhele down Daku Rd then onto the M17 into Addo Rd onto the N2 via Grahamstown, Raglan Str taxi rank (drop off & pick up) via Peddie taxi rank (drop off & pick up) via King William's Town, Market Square taxi rank (drop off & pick up) via Komga via Butterworth, Grubb Str taxi rank (drop off & pick up) then via Idutywa to Eagle Str taxi rank, Umtata (drop off & pick up) and return via the same route.
- 1) AOECWDLB1124 2) Mongezi Roxo 6210055680085 73
- 3) 17532 GCINA STREET', GOVAN MBEKI, MISSIONVALE, Port Elizabeth, 6001 PORT ELIZABETH UNCEDO SERVICE TAXI ASSOCIATION

- 4) not available New OL
- 6) PORT ELIZABETH UNCEDO SERVICE TAXI ASSOCIATION Gazette Number: GGECWD238 (14 Nov 2015) P.O. Box 145, Main street, Port Elizabeth, 6001
- 7.1.) Proposed List of Routes
- 7.1.1.) Minibus taxi-type service
- 7.1.1.1. Port Elizabeth (Origin), Port Elizabeth (Destination) ecbrcwd428(3100NP3100NP00045875)From NU2 taxi rank, Motherwell turn into Ngonyama Rd, then into Maku Rd into Addo Rd into NU2, turn left to city off ramp M4 to Sidon Str into Darling Str into Govan Mbeki Ave, turn into Cawood Str, North End and return via the same route.

5) 1 x 15 (Seating)

- 7.1.1.2. Port Elizabeth (Origin), Uitenhage (Destination) ecbrcwd429(3100NP3100L900045876)From Njoli Square taxi rank, Kwazakhele up Daku Rd, into Struandale Rd into Spondo Str into Uitenhage Rd via Despatch then join Algoa Rd turn into Drostdy Str into Constitution Rd taxi rank, Uitenhage and return via Kwamagxaki Ralo Str then Koyana Str into Njoli Rd to Njoli Square taxi rank.
- 7.1.1.3. Port Elizabeth (Origin), Port Elizabeth (Destination) ecbrcwd433(3100NP3100NP00045881)From Ngonyama taxi rank, Motherwell into Ngonyama Rd into Maku Rd into Addo Rd onto the N2 turn left to Kempston Rd off ramp up CJ Langenhoven Rd into Cape Rd into William Moffett Rd into Buffelsfontein Rd proceed till end of the Road at the Chinese Shop (Mount Pleasant) and return via the same route.
- 7.1.1.4. Port Elizabeth (Origin), Port Elizabeth (Destination) ecbrcwd434(3100NP3100NP00045883)From Ngonyama taxi rank, Motherwell into Ngonyama Rd into Maku Rd into Addo Rd onto the N2 turn left to city off ramp M4 turn left to Humewood then into University Rd proceed to UPE Entrance, Summerstrand (drop off only) and return via the same route.
- 7.1.1.5. Port Elizabeth (Origin), Port Elizabeth (Destination) ecbrcwd435(3100NP3100NP00045884)From Ngonyama taxi rank, Motherwell into Ngonyama Rd into Maku Rd into Addo Rd onto the N2 turn left to Kempston Rd off ramp up CJ Langenhoven Rd turn left to Greenacres Shopping Complex taxi rank and return via the same Route
- 7.1.1.6. Njoli Square (Nelson Mandela Rural) (Origin), Khayelitsha (Khayelitsha) (Destination) ecbrcwd443(3209UO4200P910045899)From Njoli taxi rank, Kwazakhele alond Daku Rd, into Struandale Rd, into Ntshekisa Rd, into Uitenhage Rd onto the N2, via Humansdorp, via Plettenberg Bay, Skosana taxi rank, (drop off & pick up) via Knysna, Nelson Str taxi rank (drop off & pick up) via George, Cradock Str taxi rank (drop off & pick up) via Mosselbay, Bill Jeffrey Dr taxi rank (drop off & pick up) via Riversdale, via Riviersonderend, via Swellendam, via Caledon,

via Grabouw via Somerset West proceed to the Khayelitsha taxi rank, Cape Town (drop off & pick up) and return via the same route.

- 7.1.1.7. Njoli Square (Nelson Mandela Rural) (Origin), Johannesburg Other (Johannesburg South) (Destination) ecbrcwd444(3209UO12059J10045901)From Njoli taxi rank, Kwazakhele down Daku Rd then onto the M17 into Addo Rd onto the N2 Freeway, then onto the R67 via Whittlesea taxi rank (drop off & pick up) via Queenstown, turn onto the N6 via Aliwal North, via Rouxville, via Smithfield, via Reddersburg, via Bloemfontein, via Kroonstad, via Ventersburg then proceed to the Park Station taxi rank, Johannesburg (drop off & pick up) and return via Colesburg, onto the N9, via Noupoort, via Middelburg, via Cradock then onto the N10 via Cookhouse, via Paterson, onto the N2, into Addo Rd, onto M17 then into Daku Rd to Njoli taxi rank, Kwazakhele, Port Elizabeth.
- 7.1.1.8. Njoli Square (Nelson Mandela Rural) (Origin), East London (Destination) ecbrcwd445(3209UO31004U10045902)From Njoli taxi rank, Kwazakhele down Daku Rd then onto the M17 into Addo Rd onto the N2 via Ncanaha onto the R72 via Alexandria taxi rank (drop off & pick up) via Kenton-on-sea taxi rank (drop off & pick up) via Port Alfred taxi rank (drop off & pick up) proceed to North Str taxi rank, East London (drop off & pick up) and return via the same route.
- 7.1.1.9. Njoli Square (Nelson Mandela Rural) (Origin), Umtata (Destination) ecbrcwd448(3209UO3100LI10045905)From Njoli taxi rank, Kwazakhele down Daku Rd then onto the M17 into Addo Rd onto the N2 via Grahamstown, Raglan Str taxi rank (drop off & pick up) via Peddie taxi rank (drop off & pick up) via King William's Town, Market Square taxi rank (drop off & pick up) via Komga via Butterworth, Grubb Str taxi rank (drop off & pick up) then via Idutywa to Eagle Str taxi rank, Umtata (drop off & pick up) and return via the same route.
- 1) AOECWDLB1124 2) KIRAVISTA (PTY)LTD 201409659907 3) PO BOX 313, HUMANSDORP, 6300 83

4) not available New OL 5) 1 x 38 (Seating)

6) Gazette Number: GGECWD238 (14 Nov 2015)

- 7.1.) Proposed List of Routes
- 7.1.1.) Charter service
- 7.1.1.1. Humansdorp (Origin), Humansdorp (Destination) ECBRCWDCHART015(31008831008800128188)FROM POINTS SITUATED WITHIN THE KOUGA MUNICIPAL AREA OF HUMANSDORP TO POINTS SITUATED WITHIN THE REPUBLIC OF SOUTH AFRICA AND RETURN.
- 1) AOECWDLB1124 2) KIRAVISTA (PTY)LTD 201409659907 3) PO BOX 313, HUMANSDORP, 6300

4) not available New OL 5) 1 x 21 (Seating)

Gazette Number: GGECWD238 (14 Nov 2015)

- 7.1.) Proposed List of Routes
- 7.1.1.) Charter service
- 7.1.1.1. Humansdorp (Origin), Humansdorp (Destination) ECBRCWDCHART015(31008831008800128188)FROM POINTS SITUATED WITHIN THE KOUGA MUNICIPAL AREA OF HUMANSDORP TO POINTS SITUATED WITHIN THE REPUBLIC OF SOUTH AFRICA AND RETURN.
- AOECWDLB1124 2) N.P. Briekwa 5507140202085
 92
- 22 Mqokolo Street, Kwa Dwesi, Port Elizabeth, 6205 NORWICH LONG DISTANCE TAXI ASSOCIATION
- 4) not available New OL 5) 1 x 15 (Seating)
- 6) NORWICH LONG DISTANCE TAXI ASSOCIATION PO BOX Gazette Number: GGECWD238 (14 Nov 2015) 22078, MAIN STREET, PORT ELIZABETH, 6001
- 7.1.) Proposed List of Routes
- 7.1.1.) Minibus taxi-type service
- 7.1.1.1. Norwich (Nelson Mandela Rural) (Origin), Middelburg EC (Destination) ecbrcwd202(3209UM3100DM10045592)From Norwich Taxi Rank into Strand Str into Victoria Quay into Manchester Str, into Govan Mbeki Ave via Uitenhage Rd to Despatch, Constitution taxi rank, Uitenhage (pick up & drop off), Glenconnor (R75), via Springbok Str, Jansenville (pick up & drop off) via taxi rank on corner of Narsing & Snowdrop Str, Graaff-Reinet (pick up & drop off) onto N9 to Middelburg Station (pick up & drop off) and return via the same route.
- 7.1.1.2. Norwich (Nelson Mandela Rural) (Origin), Cradock (Destination) ecbrcwd203(3209UM31003H10045594)From Norwich Taxi Rank into Strand Str into Victoria Quay into Manchester Str, into Govan Mbeki Ave onto N2 via Colchester, via Paterson rank (pick up & drop off), via Cookhouse Station (pick up & drop off) via Norwich Long Distance Taxi Rank,

Francis Str, Somerset East (pick up & drop off) to Beeren Str taxi rank, Cradock (pick up & drop off) and return via the same route.

- 7.1.1.3. Norwich (Nelson Mandela Rural) (Origin), Cape Town CBD (City of Cape Town) (Destination) ecbrcwd200(3209UM4209SS10045590)From Norwich taxi rank into Strand Str into Victoria Quay, into Manchester Str, into Govan Mbeki Ave into Mount Rd, onto the N2 via Kareedouw (pick up & drop off) via Canvada Str bus shelters, Joubertina (pick up & drop off) via Krakeel via Louterwater (pick up & drop off) via Misgund (pick up & drop off) via Haarlem (pick up & drop off) via Avontuur (pick up & drop off) via Uniondale (R62) (pick up & drop off) via De Rust (R339) (pick up & drop off) via Dysselsdorp (N12) via Springbok Avenue Circle, Oudtshoorn (pick up & drop off) via Calitzdorp (R62) via Ladismith via Barrydale via Montagu via Ashton (N15) via Robertson via Worcester (N1) via Paarl to Belhar taxi rank on the corner of Alabama & Hanover Str, Cape Town (pick up & drop off) and return via the same route.
- 7.1.1.4. Norwich (Nelson Mandela Rural) (Origin), Aberdeen (Destination) ecbrcwd201(3209UM31000110045591)From Norwich Taxi Rank into Strand Str into Victoria Quay, into Manchester Str, into Govan Mbeki Aven into Commercial Rd into Uitenhage Rd via Constitution taxi rank, Uitenhage (pick up & drop off) via Glenconnor (R75) via Springbok Str, Jansenville (pick up & drop off) via taxi rank on corner of Narsing & Snowdrop Str, Graaff-Reinet (pick up & drop off) via the N9 to Jones Str, Aberdeen (pick up & drop off) and return via the same route.
- 7.1.1.5. Norwich (Nelson Mandela Rural) (Origin), East London Taxi City Rank (Destination) ecbrcwd204(3209UM30013F10045595)From Norwich Taxi Rank into Strand Str into Victoria Quay into Manchester Str, into Govan Mbeki Ave, onto N2 north via Colchester, Grahamstown, Peddie, King William's Town to East London City Taxi Rank (drop off only) and return via the same route.
- 7.1.1.6. Norwich (Nelson Mandela Rural) (Origin), East London Taxi City Rank (Destination) ecbrcwd205(3209UM30013F10045596)From Norwich Taxi Rank into Strand Str into Victoria Quay into Manchester Str, into Govan Mbeki Ave, onto N2 north via Colchester, Alexandria, Port Alfred to East London City Taxi Rank (drop off only) and return via the same route.
- 7.1.1.7. Norwich (Nelson Mandela Rural) (Origin), Greenacres (Nelson Mandela Rural) (Destination) ecbrcwd197(3209UM3209PF00045585)From Norwich rank along Strand Str into Baakens str into Whites str into Rink str into Cape rd into Hospitaal str into Buckingham str into Mount rd into Cape rd into Greyville str into Rink str to Greenacres taxi rank and return via the same route.
- 7.1.1.8. Norwich (Nelson Mandela Rural) (Origin), Walmer (Nelson Mandela Rural) (Destination) ecbrcwd198(3209UM3200CH00045586)From Norwich rank along Strand Str into Baakens str into Whites str into Rink str into Cape rd into William Moffet rd into Walmer main rd into 6th ave into De Villiers str into 5th ave into Hugh rd into Walmer rd onto M9 into Strand str to Norwich taxi rank.
- 7.1.1.9. Norwich (Nelson Mandela Rural) (Origin), Cape Town CBD (City of Cape Town) (Destination) ecbrcwd199(3209UM4209SS10045588)From Norwich Taxi Rank into Strand Str into Victoria Quay, into Manchester Str, into Govan Mbeki Ave into Mount Rd onto the N2, via Humansdorp Taxi Rank (drop off & pick up) via the New Horizons taxi rank, Plettenberg Bay (drop off & pick up) via Knysna Taxi Rank in Nelson Street (drop off & pick up) via Norwich Taxi Rank, St. Marks Square, George (pick up & drop off) via Mossel Bay Taxi rank in Bill Jeffrey Dr (pick up & drop off) to Belhar taxi rank on the corner of Alabama & Hanover Str, Cape Town (pick up & drop off) and return via the same route.
- 7.1.1.1 Norwich (Nelson Mandela Rural) (Origin), UPE (Urban) (Nelson Mandela Rural) (Destination) ecbrcwd191(3209UM3209UN00045578)From Norwich rank along Strand Str into Humewood Dr into Admirelity Dr into University dr and turn into rank at UPE and return via the same route.
- 7.1.1.1 Norwich (Nelson Mandela Rural) (Origin), UPE (Urban) (Nelson Mandela Rural) (Destination) ecbrcwd192(3209UM3209UN00045579)From Norwich rank along Strand Str into Humewood Dr right on 2nd Avenue, into College Campus into 3rd Avenue, into Erasmus Dr into Admirelity Dr into University Dr turn into rank at UPE and return via the same route.
- 7.1.1.1 Norwich (Nelson Mandela Rural) (Origin), Forest Hill (Nelson Mandela Rural) (Destination) ecbrcwd193(3209UM3200CR00045580)From Norwich rank along Strand Street into Walmer Boulevard into Mitchell Str, along Forest Hill Drive until end at bus shelters and return via the same route.
- 7.1.1.1 Norwich (Nelson Mandela Rural) (Origin), Uitenhage (Destination) ecbrcwd194(3209UM3100L900045581)From Norwich rank along Strand Street into Russell Rd, into Govan Mbeki Ave, Along Commercial Rd, into Uitenhage Rd, into Dyke Rd, into Old Uitenhage Rd, into Constitution rank, Uitenhage and return via the same route.
- 7.1.1.1 Norwich (Nelson Mandela Rural) (Origin), Seaview (Seaview) (Destination) ecbrcwd195(3209UM32001J00045583)From Norwich rank along Strand Str into M9 into Walmer Boulevard into Fifth
 Ave, into Villiers Rd into Sixth Ave into Main Rd (Walmer) into 17th Ave into Harold Str (Charlo) into Walter Rd into
 Buffelsfontein Rd (Mount Pleasant) into Seaview Rd into Old Seaview Road Bus shelters and return via the same route.
- 7.1.1.1 Norwich (Nelson Mandela Rural) (Origin), Missionvale (Nelson Mandela Rural) (Destination) -

ecbrcwd196(3209UM32007W00045584)From Norwich rank along Strand Str into Russell Rd into Govan Mbeki Ave into Uitenhage Rd into Commercial Rd into Uitenhage Rd into Dyke Rd into Rottingdean Rd into St. Leonards Rd into Dyke Road into Old Bethelsdorp Rd into Old Uitenhage Rd (Missionvale) to bus shelters at Vista University and return via the same route.

- 1) AOECWDLB1125 2) CHESLYN, ERNIE BEZUIDENHOUT 3) 126 DU PLESSIS STREET, KROONVALE, GRAAFF 8009095054089 06
 - REINETT, 6281 NORWICH LONG DISTANCE TAXI **ASSOCIATION**
- 5) 1 x 15 (Seating) 4) not available New OI
- 6) NORWICH LONG DISTANCE TAXI ASSOCIATION PO BOX Gazette Number: GGECWD238 (14 Nov 2015) 22078, MAIN STREET, PORT ELIZABETH, 6001
- 7.1.) Proposed List of Routes
- 7.1.1.) Minibus taxi-type service
- 7.1.1.1. Graaff-Reinet (Origin), Graaff-Reinet (Destination) ecbrcwd249(31006B31006B00045653)From Markplein taxi rank, Murrays Str into Fabriek Oval Dr into Springbok Str, in Republic Str, in Du Plessis Str, into Mimosa Str into East Str, into Vink Str into Protea Str, into Bree Str, into Asher Str, into Narsing Str, into Vygies Str, into Willie Deysel Str, into Arm Str, into Cockscomb Str into Gouwsblom Str to Geluksdal Taxi Rank and return via the same route.
- 7.1.1.2. Graaff-Reinet (Origin), Graaff-Reinet (Destination) ecbrcwd248(31006B31006B00045652)From Geluksdal taxi rank in Gousblom str, into Cockscomb Str, into Arm str into Willie Deysel Str into Vygie Str into Narsing str into Asher str into Breë Str into Protea str into Vink Str into Springbok Str into Fabriek Oval Dr into Kerk Str into Somerset Str into Markplein Str taxi rank and return via the same route.
- 7.1.1.3. Graaff-Reinet (Origin), Bloemfontein (Destination) ecbrcwd256(31006B71001G10045660)From taxi rank on the corner of Narsing & Snowdrop Str, Graaff-Reinet onto N9 via Bethesda (pick up & drop off) via Middelburg (pick up & drop off) via Rosmead (pick up & drop off) via Noupoort (pick up & drop off) onto N1 via Colesberg via Springfontein via Trompsburg via Edenburg to Mangaung taxi rank, Peet Str, Bloemfontein (pick up & drop off) and return via the same
- 7.1.1.4. Graaff-Reinet (Origin), Cape Town CBD (City of Cape Town) (Destination) ecbrcwd251(31006B4209SS10045655)From taxi rank on the corner of Narsing & Snowdrop Str, Graaff-Reinet onto N9 via Jones str, Aberdeen (pick up & drop off) onto R61 via Beaufort West onto N1 via Leeugamka via Prins Albert via Lainsburg via Touwsriver via De Doorns via Worcester
 - Station via Paarl to Belhar taxi rank on the corner of Alabama & Hanover Str, Cape Town (pick up & drop off) and return via the same route.
- 7.1.1.5. Graaff-Reinet (Origin), Norwich (Nelson Mandela Rural) (Destination) ecbrcwd250(31006B3209UM10045654)From taxi rank on the corner of Narsing & Snowdrop Str, Graaff-Reinet via R75 to Springbok str, Jansenville (pick up & drop off) proceed via Wolwefontein (pick up & Drop off) via Kleinpoort (pick up & drop off) via Glenconner (pick up & drop off) proceed via Constitution taxi rank, in Durban str, Uitenhage (pick up & drop off) via old Uitenhage Rd via Kleinskool via Missionvale, via Uitenhage rd via Commercial rd into Govan Mbeki Ave proceed to Norwich taxi rank, Strand str, Port Elizabeth (pick up & drop off) and return via the same route.
- 7.1.1.6. Graaff-Reinet (Origin), King Williams Town (Destination) ecbrcwd254(31006B31009P10045658)From taxi rank on the corner of Narsing & Snowdrop Str, Graaff-Reinet onto R75 Proceed via Adendorp onto R63 via Pearston (pick up & drop off) via Norwich taxi rank, Francis str, Somerset East (pick up & drop off) via Cookhouse (pick up & drop off) onto R32 via Bedford (pick up & drop off) via Adelaide (pick up & drop off) via Fort Beaufort (pick up & drop off) via Alice (pick up & drop off) proceed to Forum taxi rank in Lookey Str, King William's Town (pick up & drop off) and return via the same route.
- 7.1.1.7. Graaff-Reinet (Origin), Calvinia (Destination) ecbrcwd255(31006B91002J10045659)From taxi rank on the corner of Narsing & Snowdrop Str, Graaff-Reinet onto R63 via Murraysburg, via Victoria West to Calvinia (drop off only) and return via the same route.
- 7.1.1.8. Graaff-Reinet (Origin), George (Destination) ecbrcwd252(31006B41006410045656)From taxi rank on the corner of Narsing & Snowdrop Str, Graaff-Reinet via R75 and Then onto N9 via Jones Str, Aberdeen (pick up & drop off), via Dam Str, Willowmore (pick up & drop off) via Uniondale (pick up & drop off) to St. Marks Square, George (pick up & drop off) and return via the same route.
- 7.1.1.9. Graaff-Reinet (Origin), Queenstown (Destination) ecbrcwd253(31006B3100HT10045657)From taxi rank on the corner of Narsing & Snowdrop Str, Graaff-Reinet onto N9 onto R61 via Beeren Str taxi rank, Cradock(pick up & drop off), via Tarkastad (pick up & Drop off) to Queenstown taxi rank (drop off only) and return via the same route.
- 1) AOECWDLB1125 2) CJ HENDRICKS 6807275181081
- 3) 4 BOKMAKIERIE STREET, ROSEDALE, UITENHAGE,

47

4) not available

6229 Uitenhage and District Taxi Association

5) 1 x 15 (Seating)

6) Uitenhage and District Taxi Association PO Box 1330, Uitenhage , Uitenhage , 6230

New OL

Gazette Number: GGECWD238 (14 Nov 2015)

- 7.1.) Proposed List of Routes
- 7.1.1.) Minibus taxi-type service
- 7.1.1.1. Uitenhage (Origin), Uitenhage (Destination) ecbrcwd375(3100L93100L900045813)a) From Durban Str Taxi Rank into Durban Str into Magennis Str into MelBrookes Ave cross the bridge into Matanzima Rd into Ponana Tini Rd into Zinto Str cross Pityana Str into Mondile Rd, join Ponana Tini Rd again and return via the same route.
 - b) From Durban Str Taxi Rank into Durban Str into Magennis Str into MelBrookes Ave cross the bridge into Matanzima Rd into Ponana Tini Rd into Mondile rd into Pilani Ntsiko Rd into Ngeyakhe Str into 1st Ave into Pilani Ntsiko Rd into Lawrence Vinqi Rd into Ponana Tini Rd and return via the same route.
 - c) From Durban Str Taxi Rank into Durban Str into Magennis Str into MelBrookes Ave cross the bridge into Matanzima Rd into Ponana Tini Rd into Mbengo Rd into Pilani Ntsiko Rd into Lawrence Vinqi into Ponana Tini Rd and return via the same route.
 - d) From Durban Str Taxi Rank into Durban Str into Magennis Str into MelBrooks Ave cross the bridge into Matanzima Rd into Ponana Tini Rd into Mondile str into Makapa Str into Dlala Str into Ponana Tini Rd and return via the same route

From Makapa Str into Nyanda Str into Nxarane Str cross Pityana Str into Ponana Tini Rd and return to Durban Str Taxi Rank.

- 7.1.1.2. Uitenhage (Origin), Uitenhage (Destination) ecbrcwd376(3100L93100L900045814)a) From Durban Str Taxi Rank into Durban Str into Magennis Rd into MelBrooks Rd into Matanzima Rd into Kama Str into Ngangelizwe into Ndlambe into Potao Str into Tshiwo Str into Phalo Str into Hlungulu into Hintsa into Phalo Str into Matanzima Rd into Nkulu Str into Siwasa Str into Siwani into Tyhulu Str into Reju Str joining Bucwa Str into Kwinana Str into Lindani Cresc then into Mabandla Square and return via the same route.
 - b) From Durban Str Taxi Rank into Durban Str into Magennis Rd into Melbrooks Rd into Matanzima Rd into Mabandla Rd into Bantom Str cross Bucwa Str then cross Nkohli Str then cross Zolile Nogcazi Str down into Bantom to the end of Tyok's ville, then into Helen Joseph into Philemon Kona into Fundam into Bucwa into Kwinana into Lindani Cresc into Mabandla Square and return via the same route.
- 7.1.1.3. Uitenhage (Origin), Port Elizabeth (Destination) ecbrcwd378(3100L93100NP00045816)From Durban Str Taxi Rank, Uitenhage into Durban Str into Algoa Rd via Despatch join R75 then into Uitenhage Road via Kwamagxaki and Kwadwesi then into Govan Mbeki ave into Holland Str into Strand Str Taxi Rank, Port Elizabeth and return via the same route.
- 7.1.1.4. Uitenhage (Origin), Kirkwood (Destination) ecbrcwd377(3100L931009Q10045815)From Durban Str Taxi Rank, Uitenhage into lower Drostdy join Caledon into Church Str then Graaff-Reinet Rd, turn onto R75 to Moses Mabida taxi rank, Kirkwood (pick up & drop off) and return via the same route. Or alternatively via Addo taxi rank.
- 7.1.1.5. Uitenhage (Origin), Uitenhage (Destination) ecbrcwd380(3100L93100L900045818)From Durban Str Taxi rank into Durban Str into Gibon Str into Kamesh Rd then turn into 24th Ave into Maduna Rd into 20th Ave, Tambo Village, then join 24th Ave and return via the same route.
- 7.1.1.6. Uitenhage (Origin), Njoli Square (Nelson Mandela Rural) (Destination) ecbrcwd379(3100L93209UO00045817)From Durban Str Taxi Rank, Uitenhage into Durban Str into Algoa Rd via Despatch, join R75 into Ralo then into Koyana then into Njoli Square taxi rank and return via Daku Rd, Struandale Rd, Koyana Str and join R75 back to Durban Str Taxi Rank, Uitenhage.
- 7.1.1.7. Uitenhage (Origin), Uitenhage (Destination) ecbrcwd382(3100L93100L900045820)From Durban Str taxi rank into Caledon Str proceed into Market Str into Birds Str into John Str (pick up and drop off) proceed into Cuyler Str cross bridge to join Rocklands Rd (pick up and drop off) to Rocklands turn into Wide Horizon Rd and to all farms surroundings or proceed straight to Rocklands garage (pick up & drop off), proceed via Thornhill and all surroundings farms and via Fairview (pick up and drop off) proceed to St. Albans (pick up & drop off) and return via the same route.
- 7.1.1.8. Uitenhage (Origin), Despatch (Destination) ecbrcwd381(3100L931004700045819)From Durban Str taxi rank proceed into Algoa Rd pass Goodyear and Volkswagen factories pass the bridge and turn into Botha Rd into Main Rd, Despatch proceed across the robot into Azalia Park and turn back into Main Rd, Despatch proceed until turn into Handel Str into Berg Str into Bergsig Str proceed to Daleview pass Resevoir Hills proceed and turn into Lorrie Rd pass Kayamnandi Cemetary into Thobil Busakwe Str down to 4-way stop proceed into Fort Calata Str proceed pass Nomathamsanqa School into Nonthinga Str proceed to J Moroko Str join Busakwe Str into Chief Albert Luthuli Rd into Voortrekker Str into Botha Str proceed into Durban Str to Durban str taxi rank, Uitenhage.

- 7.1.1.9. Uitenhage (Origin), Graaff-Reinet (Destination) ecbrcwd384(3100L931006B10045822)From Durban Str Taxi Rank, Uitenhage into Durban Str into Market Str into Caledon Str into Church Str join Graaff-Reinet Rd onto the R75 via Bricks Field str, Jansenville (pick up & drop off) to Goedhals Square, Graaff-Reinet (pick up & drop off) and return via the same route.
- 7.1.1.1 Uitenhage (Origin), Umtata (Destination) ecbrcwd383(3100L93100L110045821)From Durban Str Taxi Rank, Uitenhage into Durban Str into Drostdy Rd into Caledon Str to Riebeeck Hoogte into Daniel Pienaar Rd into Addo Rd into Coega Rd join the N2 via Beaufort str taxi rank, Grahamstown (pick up & drop off) via Peddie (pick up & drop off) via Walker str taxi rank, King William's Town (pick up & drop off) via Main str, Bisho (pick up & drop off) via Butterworth via Main str, Komga (pick up & drop off) via Main str, Idutywa (pick up & drop off) straight into Mandela Dr into the taxi rank at York Rd, Umtata (pick up & drop off)and return via the same route.
- 1) AOECWDLB1125 2) S.L. HILPERT 8207045109082 63
- 3) 20 SCHAUDER AVENUE, HOLLAND PARK, PORT ELIZABETH, 6001 NORTHERN AREAS TAXI ASSOCIATION

- 4) not available New OL
- 6) NORTHERN AREAS TAXI ASSOCIATION 64 De Grass street, Bethelsdorp ext 21, Port Elizabeth, 6051
- 5) 1 x 15 (Seating)

Gazette Number: GGECWD238 (14 Nov 2015)

- 7.1.) Proposed List of Routes
- 7.1.1.) Minibus taxi-type service
- 7.1.1.1. Port Elizabeth (Origin), Port Elizabeth (Destination) ecbrcwd308(3100NP3100NP00045723)From Bloemendal Extensions 21, 23, 27, 28, 31, 32 into William Slammert Str into Soudien Rd into Rensburg Str proceed to Stanford Rd, Salt Lake taxi rank, via Windvogel terminus via Baatjies Str to Gelvan Terminus, Kobus Rd into Springbok Str into Beetlestone Rd into Stanford Rd into Ablett Str taxi rank, Korsten then into Highfield Rd into Cottrell Str into Stanford Rd into Harrower Rd into Govan Mbeki Ave into Strand Str taxi rank

OI.

- from Harrower Rd into Fettes Rd into Theale Str then into Govan Mbeki ave into Strand Str taxi rank return via the same route
- or return via Strand str into Govan Mbeki Ave into Uitenhage Rd in Kempston Rd into Standford Rd.
- 7.1.1.2. Port Elizabeth (Origin), Port Elizabeth (Destination) ecbrcwd309(3100NP3100NP00045724)From Kleinskool Main Rd (Café) into Rensburg Str into Soudien Rd into Rensburg Str proceed to Stanford Rd, Salt Lake taxi rank, via Windvogel terminus via Baatjies Str to Gelvan Terminus, Kobus Rd into Springbok Str into Beetlestone Rd into Stanford Rd into Ablett Str taxi rank, Korsten then into Highfield Rd into Cottrell Str into Stanford Rd into Harrower Rd into Govan Mbeki Ave into Strand Str taxi rank

or

from Harrower Rd into Fettes Rd into Theale Str then into Govan Mbeki ave into Strand Str taxi rank return via the same route

or return via Strand str into Govan Mbeki Ave into Uitenhage Rd in Kempston Rd into Standford Rd.

7.1.1.3. Port Elizabeth (Origin), Port Elizabeth (Destination) - ecbrcwd310(3100NP3100NP00045725)From Booysens Park Shopping Centre, Booysens Park Dr into Stanford Rd, Salt Lake taxi rank, via Windvogel terminus via Baatjies Str to Gelvan Terminus, Kobus Rd into Springbok Str into Beetlestone Rd into Stanford Rd into Ablett Str taxi rank, Korsten then into Highfield Rd into Cottrell Str into Stanford Rd into Harrower Rd into Govan Mbeki Ave into Strand Str taxi rank

from Harrower Rd into Fettes Rd into Theale Str then into Govan Mbeki ave into Strand Str taxi rank return via the same route

or return via Strand str into Govan Mbeki Ave into Uitenhage Rd in Kempston Rd into Standford Rd.

7.1.1.4. Port Elizabeth (Origin), Port Elizabeth (Destination) - ecbrcwd311(3100NP3100NP00045726)From Vista University, Old Uitenhage Rd into Bethelsdorp Rd, into Dyke Rd into St Leonards Dr into Rottingdean Str into Ditchling into Chase str into Ablett Str taxi rank, Korsten then into Highfield Rd into Cottrell Str into Stanford Rd into Harrower Rd into Govan Mbeki Ave into Strand Str taxi rank

or

from Harrower Rd into Fettes Rd into Theale Str then into Govan Mbeki ave into Strand Str taxi rank return via the same route

or return via Strand str into Govan Mbeki Ave into Uitenhage Rd in Kempston Rd into Standford Rd.

7.1.1.5. Port Elizabeth (Origin), Humansdorp (Destination) - ecbrcwd312(3100NP31008810045727)From Strand Str Taxi Terminus into Govan Mbeki Ave onto the N2 Freeway into Old Cape Rd via Thornhill Railway Station (pick up & drop off), via Block Terminus, Jeffreys Bay (pick up & drop off) and then proceed to Humansdorp Taxi Rank (drop off only) and return via the same route.

OI

return via Thornhill cross the N2 Freeway to Loerie taxi rank (drop off & pick up) and then proceed to Hankey and Patensie taxi ranks (pick up & drop off) and return via the same route.

1) AOECWDLB1125 2) NE MAKENYANA 5712125498084

3) PO BOX 70131, THE BRIDGE, GREENACRES, 6032

72

4) not available New OL 5) 1 x 15 (Seating)

6)

Gazette Number: GGECWD238 (14 Nov 2015)

- 7.1.) Proposed List of Routes
- 7.1.1.) Charter service
- 7.1.1.1. Nelson Mandela Metropolitan area (Origin), Nelson Mandela Metropolitan area (Destination) -ECBRCWDCHART001(3100P03100P000128167)FROM POINTS SITUATED WITHIN THE NELSON MANDELA METROPOLITAN AREA OF PORT ELIZABETH TO POINTS SITUATED WITHIN THE REPUBLIC OF SOUTH AFRICA AND RETURN.

1) AOECWDLB1125 2) NE MAKENYANA 5712125498084

3) PO BOX 70131, THE BRIDGE, GREENACRES, 6032

4) not available New OL 5) 1 x 15 (Seating)

6)

Gazette Number: GGECWD238 (14 Nov 2015)

- 7.1.) Proposed List of Routes
- 7.1.1.) Charter service
- 7.1.1.1. Nelson Mandela Metropolitan area (Origin), Nelson Mandela Metropolitan area (Destination) -ECBRCWDCHART001(3100P03100P000128167)FROM POINTS SITUATED WITHIN THE NELSON MANDELA METROPOLITAN AREA OF PORT ELIZABETH TO POINTS SITUATED WITHIN THE REPUBLIC OF SOUTH AFRICA AND RETURN

1) AOECWDLB1125 2) NE MAKENYANA 5712125498084 76

3) PO BOX 70131, THE BRIDGE, GREENACRES, 6032

6)

4) not available New OI 5) 1 x 15 (Seating)

Gazette Number: GGECWD238 (14 Nov 2015)

- 7.1.) Proposed List of Routes
- 7.1.1.) Charter service
- 7.1.1.1. Nelson Mandela Metropolitan area (Origin), Nelson Mandela Metropolitan area (Destination) -ECBRCWDCHART001(3100P03100P000128167)FROM POINTS SITUATED WITHIN THE NELSON MANDELA METROPOLITAN AREA OF PORT ELIZABETH TO POINTS SITUATED WITHIN THE REPUBLIC OF SOUTH AFRICA AND RETURN.
- 1) AOECWDLB1125 2) PREMIER PRECISION PROPERTIES 3) PO BOX 499, UITENHAGE, 6230 (PTY) LTD 1971/012837/07 79

4) LECWDLB67581 Additional Authority

5) 1 x 40 (Seating)

6)

Gazette Number: GGECWD238 (14 Nov 2015)

- 7.1.) Proposed List of Routes
- 7.1.1.) Educational Transport
- 7.1.1.1. Walmer (Nelson Mandela Rural) (Origin), Walmer (Nelson Mandela Rural) (Destination) -ECBRCWDEDU153(3200CH3200CH00208790)FROM 22 HEUGH ROAD, WALMER, TO 2 PARLIAMENT STREET, 7, 10, 12 & 25 HAVELOCK STREET, CENTRAL, AND 3 ON MILL STREET, TO 2ND AVENUE CAMPUS AND THEN TO NELSON MANDELA METROPOLITAN UNIVERSITY AND RETURN VIA THE SAME ROUTE.
- 7.1.1.2. Port Elizabeth (Origin), Uitenhage (Destination) ECBRCWDEDU182(3100NP3100L900217511)STUDENTS FROM 549 GOVAN MBEKI AVENUE, PORT ELIZABETH TO THE EAST CAPE MIDLANDS COLLEGE, BRICKFIELDS ROAD CAMPUS IN UITENHAGE AND RETURN.
- 7.2.) Current List of Routes
- 7.2.1.) Educational Transport
- 7.2.1.1. Walmer (Nelson Mandela Rural) (Origin), Walmer (Nelson Mandela Rural) (Destination) -ECBRCWDEDU153(3200CH3200CH00208790)FROM 22 HEUGH ROAD, WALMER, TO 2 PARLIAMENT STREET, 7,

10. 12 & 25 HAVELOCK STREET, CENTRAL, AND 3 ON MILL STREET, TO 2ND AVENUE CAMPUS AND THEN TO NELSON MANDELA METROPOLITAN UNIVERSITY AND RETURN VIA THE SAME ROUTE.

- 1) AOECWDLB1125 2) NR Magobiyane 5909290978086
- 3) 70 Peters Vale Avenue, Morningside, Port Elizabeth, 6001 PORT ELIZABETH UNCEDO SERVICE TAXI

- **ASSOCIATION**
- 4) LECWDLB13330 Additional Authority 5) 1 x 15 (Seating)
- 6) PORT ELIZABETH UNCEDO SERVICE TAXI ASSOCIATION Gazette Number: GGECWD238 (14 Nov 2015) P.O. Box 145, Main street, Port Elizabeth, 6001
- 7.1.) Proposed List of Routes
- 7.1.1.) Minibus taxi-type service
- 7.1.1.1. Port Elizabeth (Origin), Port Elizabeth (Destination) ecbrcwd438(3100NP3100NP00045887)From Daku taxi rank, Kwazakhele into Daku Rd into Njoli Rd into Ntshekisa Rd into Mati Rd into Commercial Rd into Uitenhage Rd to Govan Mbeki Ave into Holland Str into Victoria Quay to Cawood Str taxi rank, North End and return via the same route.
- 7.1.1.2. Njoli Square (Nelson Mandela Rural) (Origin), Queenstown (Destination) ecbrcwd442(3209UO3100HT10045898)From Njoli taxi rank, Kwazakhele down Daku Rd then onto the M17 into Addo Rd onto the N2 via Grahamstown, Raglan Str taxi rank (drop off & pick up) turn back onto the N2, and join the R67, onto the R63 via Fort Beaufort, Camble Str taxi rank (drop off & pick up) via Seymore taxi rank (drop off & pick up) via Whittlesea taxi rank (drop off & pick up) proceed to the Victoria Rd city taxi rank, Queenstown (drop off & pick up) and return via the same route.
- 7.1.1.3. Njoli Square (Nelson Mandela Rural) (Origin), East London (Destination) ecbrcwd445(3209UO31004U10045902)From Njoli taxi rank, Kwazakhele down Daku Rd then onto the M17 into Addo Rd onto the N2 via Ncanaha onto the R72 via Alexandria taxi rank (drop off & pick up) via Kenton-on-sea taxi rank (drop off & pick up) via Port Alfred taxi rank (drop off & pick up) proceed to North Str taxi rank, East London (drop off & pick up) and return via the same route.
- 7.1.1.4. Njoli Square (Nelson Mandela Rural) (Origin), Umtata (Destination) ecbrcwd448(3209UO3100LI10045905)From Njoli taxi rank, Kwazakhele down Daku Rd then onto the M17 into Addo Rd onto the N2 via Grahamstown, Raglan Str taxi rank (drop off & pick up) via Peddie taxi rank (drop off & pick up) via King William's Town, Market Square taxi rank (drop off & pick up) via Komga via Butterworth, Grubb Str taxi rank (drop off & pick up) then via Idutywa to Eagle Str taxi rank, Umtata (drop off & pick up) and return via the same route.
- 7.1.1.5. Port Elizabeth (Origin), Port Elizabeth (Destination) ecbrcwd428(3100NP3100NP00045875)From NU2 taxi rank, Motherwell turn into Ngonyama Rd, then into Maku Rd into Addo Rd into NU2, turn left to city off ramp M4 to Sidon Str into Darling Str into Govan Mbeki Ave, turn into Cawood Str, North End and return via the same route.
- 7.1.1.6. Port Elizabeth (Origin), Port Elizabeth (Destination) ecbrcwd431(3100NP3100NP00045879)From Kwalamani taxi rank, Kwazakhele into Koyana Str through to Spondo Str into Uitenhage Rd into Govan Mbeki Ave into Holland Str into Victoria Quay to Cawood Str taxi rank, North End and return via the same route.
- 7.1.1.7. Port Elizabeth (Origin), Port Elizabeth (Destination) ecbrcwd434(3100NP3100NP00045883)From Ngonyama taxi rank, Motherwell into Ngonyama Rd into Maku Rd into Addo Rd onto the N2 turn left to city off ramp M4 turn left to Humewood then into University Rd proceed to UPE Entrance, Summerstrand (drop off only) and return via the same route.
- 7.1.1.8. Port Elizabeth (Origin), Port Elizabeth (Destination) ecbrcwd437(3100NP3100NP00045886)From Salamntu taxi rank, Kwazakhele into Njoli Rd into Ntshekisa Rd through to Mati Rd into Chase Str into Keeton Str into Lindsay Rd into Standford Rd then through to Harrower Rd to New Law Courts, North End and return via the same route.
- 7.1.1.9. Njoli Square (Nelson Mandela Rural) (Origin), Khayelitsha (Khayelitsha) (Destination) ecbrcwd443(3209UO4200P910045899)From Njoli taxi rank, Kwazakhele alond Daku Rd, into Struandale Rd, into Ntshekisa Rd, into Uitenhage Rd onto the N2, via Humansdorp, via Plettenberg Bay, Skosana taxi rank, (drop off & pick up) via Knysna, Nelson Str taxi rank (drop off & pick up) via George, Cradock Str taxi rank (drop off & pick up) via Mosselbay, Bill Jeffrey Dr taxi rank (drop off & pick up) via Riversdale, via Riviersonderend, via Swellendam, via Caledon, via Grabouw via Somerset West proceed to the Khayelitsha taxi rank, Cape Town (drop off & pick up) and return via the same route.
- 7.1.1.1 Njoli Square (Nelson Mandela Rural) (Origin), Johannesburg Other (Johannesburg South) (Destination) ecbrcwd444(3209UO12059J10045901)From Njoli taxi rank, Kwazakhele down Daku Rd then onto the M17 into Addo Rd onto the N2 Freeway, then onto the R67 via Whittlesea taxi rank (drop off & pick up) via Queenstown, turn onto the N6 via Aliwal North, via Rouxville, via Smithfield, via Reddersburg, via Bloemfontein, via Kroonstad, via Ventersburg then proceed to the Park Station taxi rank, Johannesburg (drop off & pick up) and return via Colesburg, onto the N9, via Noupoort, via Middelburg, via Cradock then onto the N10 via Cookhouse, via Paterson, onto the N2, into Addo Rd, onto M17 then into Daku Rd to Njoli taxi rank, Kwazakhele, Port Elizabeth.
- 7.2.) Current List of Routes

- 7.2.1.) Minibus taxi-type service
- 7.2.1.1. Port Elizabeth (Origin), Port Elizabeth (Destination) ecbrcwd438(3100NP3100NP00045887)From Daku taxi rank, Kwazakhele into Daku Rd into Njoli Rd into Ntshekisa Rd into Mati Rd into Commercial Rd into Uitenhage Rd to Govan Mbeki Ave into Holland Str into Victoria Quay to Cawood Str taxi rank, North End and return via the same route.
- 7.2.1.2. Njoli Square (Nelson Mandela Rural) (Origin), Queenstown (Destination) ecbrcwd442(3209UO3100HT10045898)From Njoli taxi rank, Kwazakhele down Daku Rd then onto the M17 into Addo Rd onto the N2 via Grahamstown, Raglan Str taxi rank (drop off & pick up) turn back onto the N2, and join the R67, onto the R63 via Fort Beaufort, Camble Str taxi rank (drop off & pick up) via Seymore taxi rank (drop off & pick up) via Whittlesea taxi rank (drop off & pick up) proceed to the Victoria Rd city taxi rank, Queenstown (drop off & pick up) and return via the same route.
- 7.2.1.3. Njoli Square (Nelson Mandela Rural) (Origin), East London (Destination) ecbrcwd445(3209UO31004U10045902)From Njoli taxi rank, Kwazakhele down Daku Rd then onto the M17 into Addo Rd onto the N2 via Ncanaha onto the R72 via Alexandria taxi rank (drop off & pick up) via Kenton-on-sea taxi rank (drop off & pick up) via Port Alfred taxi rank (drop off & pick up) proceed to North Str taxi rank, East London (drop off & pick up) and return via the same route.
- 7.2.1.4. Njoli Square (Nelson Mandela Rural) (Origin), Umtata (Destination) ecbrcwd448(3209UO3100Ll10045905)From Njoli taxi rank, Kwazakhele down Daku Rd then onto the M17 into Addo Rd onto the N2 via Grahamstown, Raglan Str taxi rank (drop off & pick up) via Peddie taxi rank (drop off & pick up) via King William's Town, Market Square taxi rank (drop off & pick up) via Komga via Butterworth, Grubb Str taxi rank (drop off & pick up) then via Idutywa to Eagle Str taxi rank, Umtata (drop off & pick up) and return via the same route.
- 7.2.1.5. Port Elizabeth (Origin), Port Elizabeth (Destination) ecbrcwd428(3100NP3100NP00045875)From NU2 taxi rank, Motherwell turn into Ngonyama Rd, then into Maku Rd into Addo Rd into NU2, turn left to city off ramp M4 to Sidon Str into Darling Str into Govan Mbeki Ave, turn into Cawood Str, North End and return via the same route.
- 7.2.1.6. Port Elizabeth (Origin), Port Elizabeth (Destination) ecbrcwd431(3100NP3100NP00045879)From Kwalamani taxi rank, Kwazakhele into Koyana Str through to Spondo Str into Uitenhage Rd into Govan Mbeki Ave into Holland Str into Victoria Quay to Cawood Str taxi rank, North End and return via the same route.
- 7.2.1.7. Port Elizabeth (Origin), Port Elizabeth (Destination) ecbrcwd434(3100NP3100NP00045883)From Ngonyama taxi rank, Motherwell into Ngonyama Rd into Maku Rd into Addo Rd onto the N2 turn left to city off ramp M4 turn left to Humewood then into University Rd proceed to UPE Entrance, Summerstrand (drop off only) and return via the same route.
- 7.2.1.8. Port Elizabeth (Origin), Port Elizabeth (Destination) ecbrcwd437(3100NP3100NP00045886)From Salamntu taxi rank, Kwazakhele into Njoli Rd into Ntshekisa Rd through to Mati Rd into Chase Str into Keeton Str into Lindsay Rd into Standford Rd then through to Harrower Rd to New Law Courts, North End and return via the same route.
- 1) AOECWDLB1126 2) BF JOJO 8403105860082 01
- 3) 32601 Didiza Street, Kamvelihle, Motherwell, PORT ELIZABETH, 6205 PORT ELIZABETH AND DISTRICTS TAXI ASSOCIATION

- 4) not available New OL
- 6) PORT ELIZABETH AND DISTRICTS TAXI ASSOCIATION 801 CORNER HOUSE, MAIN STREET, PORT ELIZABETH, 6001
- 5) 1 x 14 (Seating)

Gazette Number: GGECWD238 (14 Nov 2015)

- 7.1.) Proposed List of Routes
- 7.1.1.) Minibus taxi-type service
- 7.1.1.1. Njoli Square (Nelson Mandela Rural) (Origin), Griffin Street Taxi Rank (Port Elizabeth) (Destination) ecbrcwd021(3209UO320AG900045298)From Njoli Square, Kwazakhele along Njoli Rd into Ntshekisa Str into Commercial Rd.

Govan Mbeki Ave to Griffen Str Taxi Rank and return via Holland Str into Govan Mbeki Ave onto Settlers Freeway into Burman Road into Old Grahamstown Rd into Ferguson via Mendi Rd into Ngesi str into Ntshekisa Rd into Njoli Road to Njoli Square,Kwazakhele.

- 7.1.1.2. Njoli Square (Nelson Mandela Rural) (Origin), Korsten (Nelson Mandela Rural) (Destination) ecbrcwd022(3209UO3200CY00045299)From Njoli Square, Kwazakhele along Njoli Rd into Ntshekisa Str into Chase Str into Keeton Str into Lindsay Rd into Standford Rd into Durban Rd taxi rank, Korsten and return via the same route.
- 7.1.1.3. Seyisi Square (Nelson Mandela Rural) (Origin), DURBAN (Korsten) (Destination) ecbrcwd024(3209UP332AQQ00045301)From Seyisi Square taxi rank, Kwazakhele along Seyisi Str into Maqanda Str into Moduka Str into Ntshekisa Str into Chase Str into Keeton Str into Rd into Standford Rd into Durban Road taxi rank, Korsten and return via the same route.
- 7.1.1.4. MBEKI (New Brighton) (Origin), Griffin Street Taxi Rank (Port Elizabeth) (Destination) ecbrcwd049(332GQT320AG900045352)From Zinyoka taxi rank, Mbeki rd along Mbeki rd into Gxilishe str into Uitenhage

rd into Livingstone rd into Uitenhage rd into Commercial rd int Govan Mbeki ave into Griffen str taxi rank and return via the same route.

- 7.1.1.5. Motherwell (Nelson Mandela Rural) (Origin), Griffin Street Taxi Rank (Port Elizabeth) (Destination) ecbrcwd054(3200JS320AG900045357)From Ngonyama taxi rank, Motherwell into Ngonyama Rd into Maku Rd into Addo Rd onto N2 to Griffen Str taxi rank and return via the same route.
- 7.1.1.6. Griffin Street Taxi Rank (Port Elizabeth) (Origin), East London (Destination) ecbrcwd055(320AG931004U10045358)From Griffen Str taxi rank Holland Str into Govan Mbeki Avenue onto Settlers
 Freeway, N2 north via Colchester, via Grahamstown, via Beaufort Street taxi rank (drop off) via Peddie taxi rank (drop
 off) to Cathcart Str taxi rank, King William's Town (pick up & drop off) proceed onto N2 to Mdantsane, Qumza High Way
 taxi rank, East London (pick up & drop off) and return via the same route.
- 7.1.1.7. NJOLI (Kwazakhele) (Origin), Durban Metro (Destination) ecbrcwd056(332GEE21004R10045359)From Singlemen's Quarters taxi rank, Njoli Rd, Kwazakhele into Ntshekisa Str into Ferguson Rd into old Grahamstown rd onto N2 via Nanaga via Grahamstown via Peddie via King William's Town via Komga via Butterworth (drop off) via Idutywa (drop off), via Umtata Main rank, York rd (drop off & pick up) via Qumbu (drop off) via Mount Frere via Mount Ayliff via Kokstad via Hardin via Port Shepstone via Empangeni to Beria Str taxi rank, Durban (pick up & drop off) and return via the same route.
- 7.1.1.8. Griffin Street Taxi Rank (Port Elizabeth) (Origin), Humansdorp (Destination) ecbrcwd062(320AG931008810045366)From Griffin Str taxi rank Holland Str into Govan Mbeki Ave onto Settlers
 Freeway, onto N2 via R330 to Hankey Main Rd taxi rank (pick up & drop off) proceed R330 to Meerblock taxi rank,
 Jeffreys Bay (pick up & drop off) back onto R330 onto R102 to Humansdorp taxi rank (pick up & drop off) and return via
 R102 onto N2 to Griffen Str taxi rank, Port Elizabeth.

1) AOECWDLB1126 2) Shabbir Bangladesh Ali Ahmed 08 7011156243180

6001 5) 1 x 6 (Seating)

4) not available New OL

Gazette Number: GGECWD238 (14 Nov 2015)

3) 23 BYRON ROAD, KENSINGTON, PORT ELIZABEHT,

6)

- 7.1.) Proposed List of Routes
- 7.1.1.) Metered taxi
- 7.1.1.1. Area of Operation FROM POINTS SITUATED WITHIN THE NELSON MANDELA METROPOLITAN AREA OF PORT ELIZABETH TO POINTS SITUATED WITHIN THE PROVINCE OF THE EASTERN CAPE AND RETURN. ECBRCWDMCAB002(ECECBRCWDMCAB0128722)FROM POINTS SITUATED WITHIN THE NELSON MANDELA METROPOLITAN AREA OF PORT ELIZABETH TO POINTS SITUATED WITHIN THE PROVINCE OF THE EASTERN CAPE AND RETURN.
- 1) AOECWDLB1126 2) P L LE ROUX 8005305029085 51
- 3) 86 HIGHFIELD ROAD, SCHAUDERVILLE, PORT ELIZABETH, 6020 East Cape Long Distance Taxi Association

4) LECWDLB10752 Transfer of OL

- 5) 1 x 14 (Seating)
- 6) East Cape Long Distance Taxi Association 14 Yew Street, Sanctor, Port Elizabeth, 6020
- Gazette Number: GGECWD238 (14 Nov 2015)

- 7.1.) Proposed List of Routes
- 7.1.1.) Minibus taxi-type service
- 7.1.1.1. Korsten (Nelson Mandela Rural) (Origin), Walmer (Nelson Mandela Rural) (Destination) ecbrcwd076(3200CY3200CH00045434)From taxi rank in Claire Str, Korsten into Cottrell Str into Durban Rd into
 Langenhoven Dr into Norvic Lane into Haven Rd into Ring Rd proceed into Pickering Str into Second Ave into Frank Str
 into Sixth Ave into Cape Rd into William Moffet Express Way into Allan Dr into Wheeler Dr into Mildon Rd into Channon
 Str into William Moffet Express Way into Main Road Walmer to Walmer Park Shopping Complex.

Return: From Walmer Park Shopping Complex into William Moffet Express Way into Circular Dr into A.G. Visser Lane into Overbaakens Rd into William Moffet Express Way towards shopping complex right at San Africa out at San Africa into William Moffet Express Way into Cape Rd into Langenhoven Dr into Durban Rd into Cottrell Str into taxi rank, Claire Str. Korsten

Alternative Return Route: From William Moffet Express Way into Cape Rd into Sixth Ave into Burt Dr into Langenhoven Dr into Durban Rd into Cottrell Str into taxi rank, Claire Str, Korsten.

7.1.1.2. Korsten (Nelson Mandela Rural) (Origin), Greenacres (Nelson Mandela Rural) (Destination) - ecbrcwd080(3200CY3209PF00045438)From taxi rank in Claire Str, Korsten into Cottrell Str into Durban Rd into C.J. Langenhoven Dr into Ring Rd into Greenacres taxi rank and return via the same route.

- 7.1.1.3. Greenacres (Nelson Mandela Rural) (Origin), Timothy Valley (Port Elizabeth) (Destination) ecbrcwd081(3209PF320AGE00045439)From Greenacres taxi rank into Ring Rd into C.J. Langenhoven Dr into Durban
 Rd into Cottrell Str into Highfield Rd into Ablett Str into Standford Rd into Aubrey Str into Beetlestone Rd into Kobus Rd
 into Gail Rd into Helenvale terminus into Standford Rd to Cleary Park taxi rank through Salsoneville into Rensburg Str,
 Arcadia into Soudien Rd into William Slabbert Dr, Bloemendal to Timothy Valley (Ext 21) and return via the same route.
- 7.1.1.4. Greenacres (Nelson Mandela Rural) (Origin), North End (Nelson Mandela Rural) (Destination) ecbrcwd082(3209PF3200D400045440)From Greenacres taxi rank into Cape Rd into Albany Rd into Govan Mbeki Ave to Pier 14 proceed into Theale Str back into Govan Mbeki Ave and return via the same route.
- 7.1.1.5. Norwich (Nelson Mandela Rural) (Origin), Greenacres (Nelson Mandela Rural) (Destination) ecbrcwd083(3209UM3209PF00045441)From Norwich taxi rank into Strand Str into Grace Str into Govan Mbeki Ave into Whites Rd into Western Rd into Rink Str or around Park Dr and into Rink Str into Cape Rd or straight into Westbourne Rd into Buckingham Rd or from Cape Rd into Albany Rd and into Buckingham Rd into Mount Rd into Cape Rd into Conningham Rd into Norvic Lane and into Rochelle Rd into Pimlicko Str into Ring Rd into Greenacres Taxi Rank and return via the same route.
- 1) AOECWDLB1126 2) L J GABA 7306095288084
- 44 MKOLANJANE STREET, KWANOBUHLE, UITENHAGE, 6242 Uitenhage and District Taxi Association

4) not available New OL

- 5) 1 x 15 (Seating)
- 6) Uitenhage and District Taxi Association PO Box 1330, Uitenhage , Uitenhage , 6230

Gazette Number: GGECWD238 (14 Nov 2015)

- 7.1.) Proposed List of Routes
- 7.1.1.) Minibus taxi-type service
- 7.1.1.1. Uitenhage (Origin), Umtata (Destination) ecbrcwd383(3100L93100L110045821)From Durban Str Taxi Rank, Uitenhage into Durban Str into Drostdy Rd into Caledon Str to Riebeeck Hoogte into Daniel Pienaar Rd into Addo Rd into Coega Rd join the N2 via Beaufort str taxi rank, Grahamstown (pick up & drop off) via Peddie (pick up & drop off) via Walker str taxi rank, King William's Town (pick up & drop off) via Main str, Bisho (pick up & drop off) via Butterworth via Main str, Komga (pick up & drop off) via Main str, Idutywa (pick up & drop off) straight into Mandela Dr into the taxi rank at York Rd, Umtata (pick up & drop off)and return via the same route.
- 7.1.1.2. Uitenhage (Origin), Graaff-Reinet (Destination) ecbrcwd384(3100L931006B10045822)From Durban Str Taxi Rank, Uitenhage into Durban Str into Market Str into Caledon Str into Church Str join Graaff-Reinet Rd onto the R75 via Bricks Field str, Jansenville (pick up & drop off) to Goedhals Square, Graaff-Reinet (pick up & drop off) and return via the same route.
- 7.1.1.3. Uitenhage (Origin), Despatch (Destination) ecbrcwd381(3100L931004700045819)From Durban Str taxi rank proceed into Algoa Rd pass Goodyear and Volkswagen factories pass the bridge and turn into Botha Rd into Main Rd, Despatch proceed across the robot into Azalia Park and turn back into Main Rd, Despatch proceed until turn into Handel Str into Berg Str into Bergsig Str proceed to Daleview pass Resevoir Hills proceed and turn into Lorrie Rd pass Kayamnandi Cemetary into Thobil Busakwe Str down to 4-way stop proceed into Fort Calata Str proceed pass Nomathamsanqa School into Nonthinga Str proceed to J Moroko Str join Busakwe Str into Chief Albert Luthuli Rd into Voortrekker Str into Botha Str proceed into Durban Str to Durban str taxi rank, Uitenhage.
- 7.1.1.4. Uitenhage (Origin), Njoli Square (Nelson Mandela Rural) (Destination) ecbrcwd379(3100L93209UO00045817)From Durban Str Taxi Rank, Uitenhage into Durban Str into Algoa Rd via Despatch, join R75 into Ralo then into Koyana then into Njoli Square taxi rank and return via Daku Rd, Struandale Rd, Koyana Str and join R75 back to Durban Str Taxi Rank, Uitenhage.
- 7.1.1.5. Uitenhage (Origin), Kirkwood (Destination) ecbrcwd377(3100L931009Q10045815)From Durban Str Taxi Rank, Uitenhage into lower Drostdy join Caledon into Church Str then Graaff-Reinet Rd, turn onto R75 to Moses Mabida taxi rank, Kirkwood (pick up & drop off) and return via the same route.

 Or alternatively via Addo taxi rank.
- 7.1.1.6. Uitenhage (Origin), Uitenhage (Destination) ecbrcwd376(3100L93100L900045814)a) From Durban Str Taxi Rank into Durban Str into Magennis Rd into MelBrooks Rd into Matanzima Rd into Kama Str into Ngangelizwe into Ndlambe into Potao Str into Tshiwo Str into Phalo Str into Hlungulu into Hintsa into Phalo Str into Matanzima Rd into Nkulu Str into Siwasa Str into Siwani into Tyhulu Str into Rayi Str into Relu Str joining Bucwa Str into Kwinana Str into Lindani Cresc then into Mabandla Square and return via the same route.
 - b) From Durban Str Taxi Rank into Durban Str into Magennis Rd into Melbrooks Rd into Matanzima Rd into Mabandla Rd into Bantom Str cross Bucwa Str then cross Nkohli Str then cross Zolile Nogcazi Str down into Bantom to the end of Tyok's ville, then into Helen Joseph into Philemon Kona into Fundam into Bucwa into Kwinana into Lindani Cresc into Mabandla Square and return via the same route.

- 7.1.1.7. Uitenhage (Origin), Port Elizabeth (Destination) ecbrcwd378(3100L93100NP00045816)From Durban Str Taxi Rank, Uitenhage into Durban Str into Algoa Rd via Despatch join R75 then into Uitenhage Road via Kwamagxaki and Kwadwesi then into Govan Mbeki ave into Holland Str into Strand Str Taxi Rank, Port Elizabeth and return via the same route.
- 7.1.1.8. Uitenhage (Origin), Uitenhage (Destination) ecbrcwd375(3100L93100L900045813)a) From Durban Str Taxi Rank into Durban Str into Magennis Str into MelBrookes Ave cross the bridge into Matanzima Rd into Ponana Tini Rd into Zinto Str cross Pityana Str into Mondile Rd, join Ponana Tini Rd again and return via the same route.
 - b) From Durban Str Taxi Rank into Durban Str into Magennis Str into MelBrookes Ave cross the bridge into Matanzima Rd into Ponana Tini Rd into Mondile rd into Pilani Ntsiko Rd into Ngeyakhe Str into 1st Ave into Pilani Ntsiko Rd into Lawrence Vinqi Rd into Ponana Tini Rd and return via the same route.
 - c) From Durban Str Taxi Rank into Durban Str into Magennis Str into MelBrookes Ave cross the bridge into Matanzima Rd into Ponana Tini Rd into Mbengo Rd into Pilani Ntsiko Rd into Lawrence Vinqi into Ponana Tini Rd and return via the same route.
 - d) From Durban Str Taxi Rank into Durban Str into Magennis Str into MelBrooks Ave cross the bridge into Matanzima Rd into Ponana Tini Rd into Mondile str into Makapa Str into Dlala Str into Ponana Tini Rd and return via the same route

or

From Makapa Str into Nyanda Str into Nxarane Str cross Pityana Str into Ponana Tini Rd and return to Durban Str Taxi Rank.

1) AOECWDLB1126 2) S.H.E. JONES 7110305269086 61

3) P.O. BOX 9, COOKHOUSE, 5820 PORT ELIZABETH UNCEDO SERVICE TAXI ASSOCIATION

4) not available New OL

5) 1 x 15 (Seating)

- 6) PORT ELIZABETH UNCEDO SERVICE TAXI ASSOCIATION Gazette Number: GGECWD238 (14 Nov 2015) P.O. Box 145, Main street, Port Elizabeth, 6001
- 7.1.) Proposed List of Routes
- 7.1.1.) Minibus taxi-type service
- 7.1.1.1. Njoli Square (Nelson Mandela Rural) (Origin), East London (Destination) ecbrcwd445(3209UO31004U10045902)From Njoli taxi rank, Kwazakhele down Daku Rd then onto the M17 into Addo Rd onto the N2 via Ncanaha onto the R72 via Alexandria taxi rank (drop off & pick up) via Kenton-on-sea taxi rank (drop off & pick up) via Port Alfred taxi rank (drop off & pick up) proceed to North Str taxi rank, East London (drop off & pick up) and return via the same route.
- 7.1.1.2. Somerset East (Origin), Somerset East (Destination) ecbrcwd450(3100JI3100JI00045907)From Uncedo taxi rank, Glen Avon rd into Glen Avon rd into Francis str into 8th ave and return via the same route.
- 7.1.1.3. Somerset East (Origin), Somerset East (Destination) ecbrcwd451(3100JI3100JI00045908)From Uncedo taxi rank, Glen Avon rd into Glen Avon rd into 1st ave, New Brighton into Mjadu str and return via the same route.
- 7.1.1.4. Somerset East (Origin), Somerset East (Destination) ecbrcwd452(3100JI3100JI00045909)From Uncedo taxi rank, Glen Avon rd into Glen Avon rd into Francis str proceed to T-junction turn into Belgravia rd into Primrose str into Protea str and return via the same route.
- 7.1.1.5. Somerset East (Origin), Njoli Square (Nelson Mandela Rural) (Destination) ecbrcwd453(3100JI3209UO10045910)From Uncedo taxi rank, Glen Avon rd into Glen Avon rd into Worchester str into Caries str onto R63 via Cookhouse taxi rank (pick up & drop off) onto N10 via Golden Valley bus shelters (pick up & drop off) via Middleton bus shelters (pick up & drop off) via Kommadagga bus shelters (pick up & drop off) via Paterson bus shelters (pick up & drop off) via Colchester bus shelters (pick up & drop off) onto N2 proceed to Uncedo taxi rank at Njoli Square, Port Elizabeth (pick up & drop off) and return via the same route.
- 7.1.1.6. Somerset East (Origin), Somerset East (Destination) ecbrcwd449(3100JI3100JI00045906)From Uncedo taxi rank, Glen Avon rd into Glen Avon rd into Nojoli str proceed until Suurberg rd. At Aeroville entrance turn into Coetzee dr, turn into 2nd rd into Perseverance way and into Grace Crescent into Hope str into Bird ave into Carnation str and return via the same route.
- 1) AOECWDLB1126 2) NOSIPHIWO PORTIA MNYANDA 68 8411130345086
- 3) 8692 MANDLENI STREET, KWAZAKHELE, PORT ELIZABETH, 6205 PORT ELIZABETH UNCEDO SERVICE TAXI ASSOCIATION

- 4) LECWDLB6956 Transfer of OL
- 6) PORT ELIZABETH UNCEDO SERVICE TAXI ASSOCIATION Gazette Number: GGECWD238 (14 Nov 2015) P.O. Box 145, Main street, Port Elizabeth, 6001
- 7.1.) Proposed List of Routes

51

5) 1 x 13 (Seating)

- 7.1.1.) Minibus taxi-type service
- 7.1.1.1. Port Elizabeth (Origin), Port Elizabeth (Destination) ecbrcwd431(3100NP3100NP00045879)From Kwalamani taxi rank, Kwazakhele into Koyana Str through to Spondo Str into Uitenhage Rd into Govan Mbeki Ave into Holland Str into Victoria Quay to Cawood Str taxi rank, North End and return via the same route.
- 7.1.1.2. Port Elizabeth (Origin), Port Elizabeth (Destination) ecbrcwd436(3100NP3100NP00045885)From Salamntu taxi rank, Kwazakhele into Daku Rd into Seyisi Str into Matomela through to Maqanda Str into Tshangana Str through to Ave A into Ferguson Rd into old Grahamstown Rd into Baxter Rd into Burman Rd through to M4 to Govan Mbeki Ave to Cawood Str taxi rank, North End and return via the same route.
- 7.1.1.3. Port Elizabeth (Origin), Port Elizabeth (Destination) ecbrcwd437(3100NP3100NP00045886)From Salamntu taxi rank, Kwazakhele into Njoli Rd into Ntshekisa Rd through to Mati Rd into Chase Str into Keeton Str into Lindsay Rd into Standford Rd then through to Harrower Rd to New Law Courts, North End and return via the same route.
- 7.1.1.4. Port Elizabeth (Origin), Port Elizabeth (Destination) ecbrcwd438(3100NP3100NP00045887)From Daku taxi rank, Kwazakhele into Daku Rd into Njoli Rd into Ntshekisa Rd into Mati Rd into Commercial Rd into Uitenhage Rd to Govan Mbeki Ave into Holland Str into Victoria Quay to Cawood Str taxi rank, North End and return via the same route.
- 7.1.1.5. Port Elizabeth (Origin), Port Elizabeth (Destination) ecbrcwd439(3100NP3100NP00045893)From Kwapama taxi rank, Kwazakhele up Njoli Rd into Ntshekisa Rd through to Mati Rd into Commercial Rd into Uitenhage Main Rd then through Govan Mbeki Ave into Holland Str into Victoria Quay to Cawood Str taxi rank, North End and return via the same route.
- 7.1.1.6. Njoli Square (Nelson Mandela Rural) (Origin), Durban Metro (Destination) ecbrcwd441(3209UO21004R10045896)From Njoli taxi rank, Kwazakhele down Daku Rd then onto the M17 into Addo Rd onto the N2 via Grahamstown, Raglan Str taxi rank (drop off & pick up) via Peddie taxi rank (drop off & pick up) via King William's Town, Market Square taxi rank (drop off & pick up) via Komga via Butterworth, Grubb Str taxi rank (drop off & pick up) then via Idutywa, via Umtata, Eagle Str taxi rank (drop off & pick up) via Qumba, via Mount Frere, via Mount Ayliff, via Kokstad, via Hardin, via Port Shepstone, proceed to the Swintin Str taxi rank next to the Walmer Hostel, Durban (drop off & pick up) and return via the same route.
- 7.1.1.7. Njoli Square (Nelson Mandela Rural) (Origin), Queenstown (Destination) ecbrcwd442(3209UO3100HT10045898)From Njoli taxi rank, Kwazakhele down Daku Rd then onto the M17 into Addo Rd onto the N2 via Grahamstown, Raglan Str taxi rank (drop off & pick up) turn back onto the N2, and join the R67, onto the R63 via Fort Beaufort, Camble Str taxi rank (drop off & pick up) via Seymore taxi rank (drop off & pick up) via Whittlesea taxi rank (drop off & pick up) proceed to the Victoria Rd city taxi rank, Queenstown (drop off & pick up) and return via the same route.
- 7.1.1.8. Njoli Square (Nelson Mandela Rural) (Origin), Khayelitsha (Khayelitsha) (Destination) ecbrcwd443(3209UO4200P910045899)From Njoli taxi rank, Kwazakhele alond Daku Rd, into Struandale Rd, into Ntshekisa Rd, into Uitenhage Rd onto the N2, via Humansdorp, via Plettenberg Bay, Skosana taxi rank, (drop off & pick up) via Knysna, Nelson Str taxi rank (drop off & pick up) via George, Cradock Str taxi rank (drop off & pick up) via Mosselbay, Bill Jeffrey Dr taxi rank (drop off & pick up) via Riversdale, via Riviersonderend, via Swellendam, via Caledon, via Grabouw via Somerset West proceed to the Khayelitsha taxi rank, Cape Town (drop off & pick up) and return via the same route.
- 1) AOECWDLB1126 2) MM DONDASHE 7602085687081 69
- 3) 1075 BOQO STREET, KWAZAKHELE, PORT ELIZABETH, 6208 PORT ELIZABETH AND DISTRICTS TAXI ASSOCIATION

4) not available New OL

- 5) 1 x 21 (Seating)
- 6) PORT ELIZABETH AND DISTRICTS TAXI ASSOCIATION 801 CORNER HOUSE, MAIN STREET, PORT ELIZABETH,
- Gazette Number: GGECWD238 (14 Nov 2015)

- 7.1.) Proposed List of Routes
- 7.1.1.) Minibus taxi-type service
- 7.1.1.1. Njoli Square (Nelson Mandela Rural) (Origin), Griffin Street Taxi Rank (Port Elizabeth) (Destination) ecbrcwd021(3209UO320AG900045298)From Njoli Square, Kwazakhele along Njoli Rd into Ntshekisa Str into Commercial Rd,

Govan Mbeki Ave to Griffen Str Taxi Rank and return via Holland Str into Govan Mbeki Ave onto Settlers Freeway into Burman Road into Old Grahamstown Rd into Ferguson via Mendi Rd into Ngesi str into Ntshekisa Rd into Njoli Road to Njoli Square, Kwazakhele.

- 7.1.1.2. Njoli Square (Nelson Mandela Rural) (Origin), Korsten (Nelson Mandela Rural) (Destination) ecbrcwd022(3209UO3200CY00045299)From Njoli Square, Kwazakhele along Njoli Rd into Ntshekisa Str into Chase Str into Keeton Str into Lindsay Rd into Standford Rd into Durban Rd taxi rank, Korsten and return via the same route.
- 7.1.1.3. Seyisi Square (Nelson Mandela Rural) (Origin), DURBAN (Korsten) (Destination) -

ecbrcwd024(3209UP332AQQ00045301)From Seyisi Square taxi rank, Kwazakhele along Seyisi Str into Maqanda Str into Moduka Str into Ntshekisa Str into Chase Str into Keeton Str into Rd into Standford Rd into Durban Road taxi rank, Korsten and return via the same route.

- 7.1.1.4. MBEKI (New Brighton) (Origin), Griffin Street Taxi Rank (Port Elizabeth) (Destination) ecbrcwd049(332GQT320AG900045352)From Zinyoka taxi rank, Mbeki rd along Mbeki rd into Gxilishe str into Uitenhage rd into Livingstone rd into Uitenhage rd into Commercial rd int Govan Mbeki ave into Griffen str taxi rank and return via the same route.
- 7.1.1.5. Motherwell (Nelson Mandela Rural) (Origin), Griffin Street Taxi Rank (Port Elizabeth) (Destination) ecbrcwd054(3200JS320AG900045357)From Ngonyama taxi rank, Motherwell into Ngonyama Rd into Maku Rd into Addo Rd onto N2 to Griffen Str taxi rank and return via the same route.
- 7.1.1.6. Griffin Street Taxi Rank (Port Elizabeth) (Origin), East London (Destination) ecbrcwd055(320AG931004U10045358)From Griffen Str taxi rank Holland Str into Govan Mbeki Avenue onto Settlers
 Freeway, N2 north via Colchester, via Grahamstown, via Beaufort Street taxi rank (drop off) via Peddie taxi rank (drop
 off) to Cathcart Str taxi rank, King William's Town (pick up & drop off) proceed onto N2 to Mdantsane, Qumza High Way
 taxi rank, East London (pick up & drop off) and return via the same route.
- 7.1.1.7. NJOLI (Kwazakhele) (Origin), Durban Metro (Destination) ecbrcwd056(332GEE21004R10045359)From Singlemen's Quarters taxi rank, Njoli Rd, Kwazakhele into Ntshekisa Str into Ferguson Rd into old Grahamstown rd onto N2 via Nanaga via Grahamstown via Peddie via King William's Town via Komga via Butterworth (drop off) via Idutywa (drop off), via Umtata Main rank, York rd (drop off & pick up) via Qumbu (drop off) via Mount Frere via Mount Ayliff via Kokstad via Hardin via Port Shepstone via Empangeni to Beria Str taxi rank, Durban (pick up & drop off) and return via the same route.
- 7.1.1.8. NJOLI (Kwazakhele) (Origin), Siwalala Taxi Rank (Destination) ecbrcwd057(332GEE30014I10045360)From Singlemen's Quarters taxi rank, Njoli Rd, Kwazakhele into Ntshekisa Str into Ferguson Rd into old Grahamstown rd onto N2 via Nanaga via Grahamstown via Peddie via King William's Town via Komga via Butterworth (drop off) via Idutywa (drop off), via Umtata Main rank, York rd (pick up & drop off) and return via the same route.
- 7.1.1.9. NJOLI (Kwazakhele) (Origin), Engcobo (Destination) ecbrcwd058(332GEE31005D10045362)From Singlemen's Quarters taxi rank, Njoli rd, Kwazakhele into Ntshekisa Str into Ferguson Rd into old Grahamstown Rdn into Baxter Rd into Burman Rd onto N2 via Nanaga via Grahamstown, via Fort Beaufort via Seymour via Whittlesea via Queenstown via Cofimvaba to Engcobo High str taxi rank (pick up & drop off) and return via the same route.
- 7.1.1.1 NGONYAMA (Motherwell) (Origin), Uitenhage (Destination) ecbrcwd059(332KSP3100L900045363)From Ngxungxu taxi rank, NU1, Ngonyama str, Motherwell along Ngoyama str into Maku rd into Addo rd onto M20 onto M6 Despatch rd into Durban rd taxi rank, Uitenhage (pick up & drop off) and return via the same route.
- 7.1.1.1 NGONYAMA (Motherwell) (Origin), Kirkwood (Destination) ecbrcwd060(332KSP31009Q10045364)From Ngxungxu taxi rank, NU1, Ngonyama str, Motherwell along Ngoyama str into Maku rd into Addo rd into Nomathamsanqa Township taxi rank, Addo (pick up & drop off) and proceed to Hoof Str taxi rank, Kirkwood (pick up & drop off) and return via the same route
- 7.1.1.1 NGONYAMA (Motherwell) (Origin), Alicedale (Destination) ecbrcwd061(332KSP31000C10045365)From Ngxungxu taxi rank, NU1, Ngonyama str, Motherwell along Ngoyama str into Maku rd into Addo rd onto N2 via Paterson (pick up & drop off) proceed to taxi rank in Matthew Str, Alicedale (pick up & drop off) and return via the same route.
- 7.1.1.1 Griffin Street Taxi Rank (Port Elizabeth) (Origin), Humansdorp (Destination) ecbrcwd062(320AG931008810045366)From Griffin Str taxi rank Holland Str into Govan Mbeki Ave onto Settlers
 Freeway, onto N2 via R330 to Hankey Main Rd taxi rank (pick up & drop off) proceed R330 to Meerblock taxi rank,
 Jeffreys Bay (pick up & drop off) back onto R330 onto R102 to Humansdorp taxi rank (pick up & drop off) and return via
 R102 onto N2 to Griffen Str taxi rank, Port Elizabeth.
- 1) AOECWDLB1126 2) Z Gusha 6404160857080 71
- 3) 14 STRYDOM STREET, ROWALLAN PARK, PORT ELIZABETH, 6000 PORT ELIZABETH AND DISTRICTS TAXI ASSOCIATION

- 4) not available New OL
- 6) PORT ELIZABETH AND DISTRICTS TAXI ASSOCIATION 801 CORNER HOUSE, MAIN STREET, PORT ELIZABETH,
- Gazette Number: GGECWD238 (14 Nov 2015)

5) 1 x 15 (Seating)

- 7.1.) Proposed List of Routes
- 7.1.1.) Minibus taxi-type service
- 7.1.1.1. Njoli Square (Nelson Mandela Rural) (Origin), Griffin Street Taxi Rank (Port Elizabeth) (Destination) ecbrcwd021(3209UO320AG900045298)From Njoli Square, Kwazakhele along Njoli Rd into Ntshekisa Str into

Commercial Rd.

Govan Mbeki Ave to Griffen Str Taxi Rank and return via Holland Str into Govan Mbeki Ave onto Settlers Freeway into Burman Road into Old Grahamstown Rd into Ferguson via Mendi Rd into Ngesi str into Ntshekisa Rd into Njoli Road to Njoli Square, Kwazakhele.

- 7.1.1.2. Njoli Square (Nelson Mandela Rural) (Origin), Korsten (Nelson Mandela Rural) (Destination) ecbrcwd022(3209UO3200CY00045299)From Njoli Square, Kwazakhele along Njoli Rd into Ntshekisa Str into Chase Str into Keeton Str into Lindsay Rd into Standford Rd into Durban Rd taxi rank, Korsten and return via the same route.
- 7.1.1.3. Seyisi Square (Nelson Mandela Rural) (Origin), Griffin Street Taxi Rank (Port Elizabeth) (Destination) ecbrcwd023(3209UP320AG900045300)From Seyisi Square taxi rank, Kwazakhele along Seyisi Str into Maqanda Str into Moduka Str into Ntshekisa Str into Commercial Rd into Govan Mbeki Ave to Griffin Str taxi rank and return via Holland Str into Govan Mbeki Ave onto Settlers Freeway into Burman Road into Old Grahamstown Rd into Ferguson Rd into Ave A into Tshangana Str into Maqanda Str into Seyisi Square taxi rank.
- 7.1.1.4. NU6 Motherwell (Nelson Mandela Rural) (Origin), Griffin Street Taxi Rank (Port Elizabeth) (Destination) ecbrcwd038(3209UR320AG900045315)From NU6 taxi rank, Weza Str, Motherwell into Nzunga Str onto M17 into old Grahamstown Rd through Swartkops, onto N2 freeway through to Griffen Str taxi rank and return via M17 into Nzunga Str into Weza Str into Nyara str into Kaulela Str into Tyityaba Str into Nkcembe Str to Xhama str taxi rank, N12, Motherwell.
- 7.1.1.5. XHAMA (Motherwell) (Origin), Griffin Street Taxi Rank (Port Elizabeth) (Destination) ecbrcwd040(3328W2320AG900045340)From Xhama Str taxi rank, NU12, Motherwell into Nkcembe str into Ngedle str into Addo rd onto N2 Freeway (Settlers) via Russell rd to Griffen str taxi rank and return via the same route.
- 7.1.1.6. Griffin Street Taxi Rank (Port Elizabeth) (Origin), East London (Destination) ecbrcwd055(320AG931004U10045358)From Griffen Str taxi rank Holland Str into Govan Mbeki Avenue onto Settlers Freeway, N2 north via Colchester, via Grahamstown, via Beaufort Street taxi rank (drop off) to Cathcart Str taxi rank, King William's Town (pick up & drop off) proceed onto N2 to Mdantsane, Qumza High Way taxi rank, East London (pick up & drop off) and return via the same route.
- 7.1.1.7. NJOLI (Kwazakhele) (Origin), Siwalala Taxi Rank (Destination) ecbrcwd057(332GEE30014I10045360)From Singlemen's Quarters taxi rank, Njoli Rd, Kwazakhele into Ntshekisa Str into Ferguson Rd into old Grahamstown rd onto N2 via Nanaga via Grahamstown via Peddie via King William's Town via Komga via Butterworth (drop off) via Idutywa (drop off), via Umtata Main rank, York rd (pick up & drop off) and return via the same route.
- 7.1.1.8. Griffin Street Taxi Rank (Port Elizabeth) (Origin), Humansdorp (Destination) ecbrcwd062(320AG931008810045366)From Griffin Str taxi rank Holland Str into Govan Mbeki Ave onto Settlers Freeway, onto N2 via R330 to Hankey Main Rd taxi rank (pick up & drop off) proceed R330 to Meerblock taxi rank, Jeffreys Bay (pick up & drop off) back onto R330 onto R102 to Humansdorp taxi rank (pick up & drop off) and return via R102 onto N2 to Griffen Str taxi rank, Port Elizabeth.

1) AOECWDLB1126 2) ZM JEZI 5807235852087 88 3) 2651 STEENBRAS STREET, ST FRANCIS BAY, ST FRANCIS ABY, 6312 Humansdorp Taxi Association

4) not available New OL

5) 1 x 13 (Seating)

6) Humansdorp Taxi Association P.O Box 1359, Humansdorp, Humansdorp, 6300

Gazette Number: GGECWD238 (14 Nov 2015)

- 7.1.) Proposed List of Routes
- 7.1.1.) Minibus taxi-type service
- 7.1.1.1. Humansdorp (Origin), Mdantsane (East London) (Destination) ecbrcwd105(3100883204IW10045468)From Humansdorp taxi rank, Voortrekker rd onto the N2 Freeway via Port Elizabeth, via Colchester, via Grahamstown, via Peddie, via King Williams Town to Highway taxi rank, Mdantsane East London (drop off & pick up) and return via the same route.
- 7.1.1.2. Humansdorp (Origin), Middelburg EC (Destination) ecbrcwd108(3100883100DM10045471)From Humansdorp taxi rank, Voortrekker rd onto the N2 Freeway then onto the R334 via Rocklands, via Durban road taxi rank, Uitenhage (pick up & drop off) via Enon taxi rank, Kirkwood (pick up & drop off) via Wolwefontein, via Kwazamukucinga taxi rank, Jansenville (pick up & drop off) via Mark Plein taxi rank, Graaff-Reinet (drop off only) to Kwanonzame taxi rank, Middelburg (pick up & drop off) and return via the same route.
- 7.1.1.3. Humansdorp (Origin), Pietersburg (Destination) ecbrcwd112(3100885100H410045475)From Humansdorp taxi rank onto the N2 via Port Elizabeth via Grahamstown via Fort Beaufort onto N5 via Queenstown via Aliwal North (pick up & drop off) via Bloemfontein onto N1 via Kroonstad via. Pretoria (pick up & drop off) proceed to Moria taxi rank, Pietersburg (pick up & drop off) and return via the same route.
- 7.1.1.4. Humansdorp (Origin), Port Shepstone (Destination) ecbrcwd113(3100882100HE10045476)From Humansdorp taxi rank onto the N2 via Port Elizabeth via Grahamstown via Bisho via Butterworth via Umtata via Mount Frere via Bizana to

Sgodini taxi rank, Port Shepstone (pick up & drop off) and return via the same route.

- 7.1.1.5. Humansdorp (Origin), Noupoort (Destination) ecbrcwd115(3100889100FO10045484)From Humansdorp taxi rank onto N2 via Port Elizabeth onto R32 via Cookhouse onto N10 via Cradock via Middleburg proceed to Silvertown taxi rank, Noupoort (pick up & drop off) and return via the same route.
- 7.1.1.6. St Francis Bay (Origin), Humansdorp (Destination) ecbrcwd169(3100JP31008800045546)From St. Francis Bay taxi rank onto the R330 to Humansdorp taxi rank (pick up & drop off) and return via the same route.
- 7.1.1.7. St Francis Bay (Origin), Griffin Street Taxi Rank (Port Elizabeth) (Destination) ecbrcwd170(3100JP320AG910045548)From St. Francis Bay taxi rank onto the R330 via Humansdorp taxi rank (pick up
 & drop off) onto R102 via Jeffreys Bay taxi rank (pick up & drop off) onto the N2 proceed to Griffen str taxi rank, Port
 Elizabeth (pick up & drop off) and return via the same route.
- 7.1.1.8. St Francis Bay (Origin), Mitchells Plain (Mitchells Plain) (Destination) ecbrcwd171(3100JP4200QQ10045549)From St. Francis Bay taxi rank onto the R330 via Humansdorp taxi rank (pick up & drop off) onto the R102 via Clarkson taxi rank (pick up & drop off) onto the N2 via Kwanokuthula taxi rank, Plettenberg Bay (pick up & drop off) via Knysna taxi rank in Nelson street (drop off) via Thembalethu taxi rank, George (drop off) via Kwanonqaba taxi rank, Mossel Bay (pick up & drop off) to Mitchells Plain taxi rank, Cape Town (pick up & drop off) and return via the same route.
- 1) AOECWDLB1127 2) A NTANDO 7504115481081 03
- 3) 44 MANGCAKA STREET, KWAMAGXAKI, PORT ELIZABETH, 6025 PORT ELIZABETH AND DISTRICTS TAXI ASSOCIATION

- 4) not available New OL
- 6) PORT ELIZABETH AND DISTRICTS TAXI ASSOCIATION 801 CORNER HOUSE, MAIN STREET, PORT ELIZABETH, 6001
- 5) 1 x 15 (Seating)
- Gazette Number: GGECWD238 (14 Nov 2015)

- 7.1.) Proposed List of Routes
- 7.1.1.) Minibus taxi-type service
- 7.1.1.1. Njoli Square (Nelson Mandela Rural) (Origin), Griffin Street Taxi Rank (Port Elizabeth) (Destination) ecbrcwd021(3209UO320AG900045298)From Njoli Square, Kwazakhele along Njoli Rd into Ntshekisa Str into Commercial Rd.

Govan Mbeki Ave to Griffen Str Taxi Rank and return via Holland Str into Govan Mbeki Ave onto Settlers Freeway into Burman Road into Old Grahamstown Rd into Ferguson via Mendi Rd into Ngesi str into Ntshekisa Rd into Njoli Road to Njoli Square,Kwazakhele.

- 7.1.1.2. Soweto-on-Sea (Nelson Mandela Rural) (Origin), Griffin Street Taxi Rank (Port Elizabeth) (Destination) ecbrcwd025(3200D9320AG900045302)From Soweto taxi rank, Johnson Rd, Zwide along Johnson Rd into Koyana Str through Spondo Str into Uitenhage Rd into Commercial Rd into Govan Mbeki Ave into Griffen Str taxi rank and return via Settlers freeway, turn into Commercial Road into Uitenhage Ro into Spondo Str into Koyana Str into Johnson Road or return via the same route.
- 7.1.1.3. NU6 Motherwell (Nelson Mandela Rural) (Origin), Griffin Street Taxi Rank (Port Elizabeth) (Destination) ecbrcwd038(3209UR320AG900045315)From NU6 taxi rank, Weza Str, Motherwell into Nzunga Str onto M17 into old Grahamstown Rd through Swartkops, onto N2 freeway through to Griffen Str taxi rank and return via M17 into Nzunga Str into Weza Str into Nyara str into Kaulela Str into Tyityaba Str into Nkcembe Str to Xhama str taxi rank, N12, Motherwell.
- 7.1.1.4. GOVAN MBEKI (PE-Central) (Origin), UPE (Urban) (Nelson Mandela Rural) (Destination) ecbrcwd042(332AG83209UN00045342)From Griffen str taxi rank, Holland Str into Govan Mbeki Ave onto Settlers freeway into Humewood Dr into 2nd Ave into College Campus, into 3rd Ave into Erasmus dr into Admirelity Dr into University Drive and turn at UPE Entrance and return via the same route.
- 7.1.1.5. MKWENKWE (KwaDwesi) (Origin), Griffin Street Taxi Rank (Port Elizabeth) (Destination) ecbrcwd046(332EVB320AG900045349)From Mkwenkwe str taxi rank, Kwadwesi along Mkwenkwe str cross Uitenhage rd into Ralo str into Bethelsdorp rd into Uitenhage rd into Commercial rd into Govan Mbeki Ave into Griffen str taxi rank and return via the same route.
- 7.1.1.6. NJOLI (Kwazakhele) (Origin), Durban Metro (Destination) ecbrcwd056(332GEE21004R10045359)From Singlemen's Quarters taxi rank, Njoli Rd, Kwazakhele into Ntshekisa Str into Ferguson Rd into old Grahamstown rd onto N2 via Nanaga via Grahamstown via Peddie via King William's Town via Komga via Butterworth (drop off) via Idutywa (drop off), via Umtata Main rank, York rd (drop off & pick up) via Qumbu (drop off) via Mount Frere via Mount Ayliff via Kokstad via Hardin via Port Shepstone via Empangeni to Beria Str taxi rank, Durban (pick up & drop off) and return via the same route.
- 7.1.1.7. Griffin Street Taxi Rank (Port Elizabeth) (Origin), Humansdorp (Destination) ecbrcwd062(320AG931008810045366)From Griffin Str taxi rank Holland Str into Govan Mbeki Ave onto Settlers

Freeway, onto N2 via R330 to Hankey Main Rd taxi rank (pick up & drop off) proceed R330 to Meerblock taxi rank, Jeffreys Bay (pick up & drop off) back onto R330 onto R102 to Humansdorp taxi rank (pick up & drop off) and return via R102 onto N2 to Griffen Str taxi rank, Port Elizabeth.

- 7.1.1.8. Griffin Street Taxi Rank (Port Elizabeth) (Origin), East London (Destination) ecbrcwd055(320AG931004U10045358)From Griffen Str taxi rank Holland Str into Govan Mbeki Avenue onto Settlers
 Freeway, N2 north via Colchester, via Grahamstown, via Beaufort Street taxi rank (drop off) via Peddie taxi rank (drop
 off) to Cathcart Str taxi rank, King William's Town (pick up & drop off) proceed onto N2 to Mdantsane, Qumza High Way
 taxi rank, East London (pick up & drop off) and return via the same route.
- 1) AOECWDLB1127 2) A NTANDO 7504115481081 11
- 3) 44 MANGCAKA STREET, KWAMAGXAKI, PORT ELIZABETH, 6025 PORT ELIZABETH AND DISTRICTS TAXI ASSOCIATION
- 4) not available New OL
- 6) PORT ELIZABETH AND DISTRICTS TAXI ASSOCIATION 801 CORNER HOUSE, MAIN STREET, PORT ELIZABETH, 6001
- 5) 1 x 15 (Seating)
 Gazette Number: GGECWD238 (14 Nov 2015)

- 7.1.) Proposed List of Routes
- 7.1.1.) Minibus taxi-type service
- 7.1.1.1. GOVAN MBEKI (PE-Central) (Origin), UPE (Urban) (Nelson Mandela Rural) (Destination) ecbrcwd042(332AG83209UN00045342)From Griffen str taxi rank, Holland Str into Govan Mbeki Ave onto Settlers freeway into Humewood Dr into 2nd Ave into College Campus, into 3rd Ave into Erasmus dr into Admirelity Dr into University Drive and turn at UPE Entrance and return via the same route.
- 7.1.1.2. Njoli Square (Nelson Mandela Rural) (Origin), Griffin Street Taxi Rank (Port Elizabeth) (Destination) ecbrcwd021(3209UO320AG900045298)From Njoli Square, Kwazakhele along Njoli Rd into Ntshekisa Str into Commercial Rd, Govan Mbeki Ave to Griffen Str Taxi Rank and return via Holland Str into Govan Mbeki

Ave onto Settlers Freeway into Burman Road into Old Grahamstown Rd into Ferguson via Mendi Rd into Ngesi str into Ntshekisa Rd into Njoli Road to Njoli Square, Kwazakhele.

- 7.1.1.3. Soweto-on-Sea (Nelson Mandela Rural) (Origin), Griffin Street Taxi Rank (Port Elizabeth) (Destination) ecbrcwd025(3200D9320AG900045302)From Soweto taxi rank, Johnson Rd, Zwide along Johnson Rd into Koyana Str through Spondo Str into Uitenhage Rd into Commercial Rd into Govan Mbeki Ave into Griffen Str taxi rank and return via Settlers freeway, turn into Commercial Road into Uitenhage Ro into Spondo Str into Koyana Str into Johnson Road or return via the same route.
- 7.1.1.4. NU6 Motherwell (Nelson Mandela Rural) (Origin), Griffin Street Taxi Rank (Port Elizabeth) (Destination) ecbrcwd038(3209UR320AG900045315)From NU6 taxi rank, Weza Str, Motherwell into Nzunga Str onto M17 into old Grahamstown Rd through Swartkops, onto N2 freeway through to Griffen Str taxi rank and return via M17 into Nzunga Str into Weza Str into Nyara str into Kaulela Str into Tyityaba Str into Nkcembe Str to Xhama str taxi rank, N12, Motherwell.
- 7.1.1.5. MKWENKWE (KwaDwesi) (Origin), Griffin Street Taxi Rank (Port Elizabeth) (Destination) ecbrcwd046(332EVB320AG900045349)From Mkwenkwe str taxi rank, Kwadwesi along Mkwenkwe str cross Uitenhage rd into Ralo str into Bethelsdorp rd into Uitenhage rd into Commercial rd into Govan Mbeki Ave into Griffen str taxi rank and return via the same route.
- 7.1.1.6. Griffin Street Taxi Rank (Port Elizabeth) (Origin), East London (Destination) ecbrcwd055(320AG931004U10045358)From Griffen Str taxi rank Holland Str into Govan Mbeki Avenue onto Settlers
 Freeway, N2 north via Colchester, via Grahamstown, via Beaufort Street taxi rank (drop off) via Peddie taxi rank (drop
 off) to Cathcart Str taxi rank, King William's Town (pick up & drop off) proceed onto N2 to Mdantsane, Qumza High Way
 taxi rank, East London (pick up & drop off) and return via the same route.
- 7.1.1.7. NJOLI (Kwazakhele) (Origin), Durban Metro (Destination) ecbrcwd056(332GEE21004R10045359)From Singlemen's Quarters taxi rank, Njoli Rd, Kwazakhele into Ntshekisa Str into Ferguson Rd into old Grahamstown rd onto N2 via Nanaga via Grahamstown via Peddie via King William's Town via Komga via Butterworth (drop off) via Idutywa (drop off), via Umtata Main rank, York rd (drop off & pick up) via Qumbu (drop off) via Mount Frere via Mount Ayliff via Kokstad via Hardin via Port Shepstone via Empangeni to Beria Str taxi rank, Durban (pick up & drop off) and return via the same route
- 7.1.1.8. Griffin Street Taxi Rank (Port Elizabeth) (Origin), Humansdorp (Destination) ecbrcwd062(320AG931008810045366)From Griffin Str taxi rank Holland Str into Govan Mbeki Ave onto Settlers Freeway, onto N2 via R330 to Hankey Main Rd taxi rank (pick up & drop off) proceed R330 to Meerblock taxi rank, Jeffreys Bay (pick up & drop off) back onto R330 onto R102 to Humansdorp taxi rank (pick up & drop off) and return via R102 onto N2 to Griffen Str taxi rank, Port Elizabeth.

- 1) AOECWDLB1127 2) A NTANDO 7504115481081 12
- 3) 44 MANGCAKA STREET, KWAMAGXAKI, PORT ELIZABETH, 6025 PORT ELIZABETH AND DISTRICTS TAXI ASSOCIATION

4) not available New OL

- 5) 1 x 15 (Seating)
- 6) PORT ELIZABETH AND DISTRICTS TAXI ASSOCIATION 801 CORNER HOUSE, MAIN STREET, PORT ELIZABETH, 6001
- Gazette Number: GGECWD238 (14 Nov 2015)

- 7.1.) Proposed List of Routes
- 7.1.1.) Minibus taxi-type service
- 7.1.1.1. Njoli Square (Nelson Mandela Rural) (Origin), Griffin Street Taxi Rank (Port Elizabeth) (Destination) ecbrcwd021(3209UO320AG900045298)From Njoli Square, Kwazakhele along Njoli Rd into Ntshekisa Str into Commercial Rd,

Govan Mbeki Ave to Griffen Str Taxi Rank and return via Holland Str into Govan Mbeki Ave onto Settlers Freeway into Burman Road into Old Grahamstown Rd into Ferguson via Mendi Rd into Ngesi str into Ntshekisa Rd into Njoli Road to Njoli Square,Kwazakhele.

- 7.1.1.2. Soweto-on-Sea (Nelson Mandela Rural) (Origin), Griffin Street Taxi Rank (Port Elizabeth) (Destination) ecbrcwd025(3200D9320AG900045302)From Soweto taxi rank, Johnson Rd, Zwide along Johnson Rd into Koyana Str through Spondo Str into Uitenhage Rd into Commercial Rd into Govan Mbeki Ave into Griffen Str taxi rank and return via Settlers freeway, turn into Commercial Road into Uitenhage Ro into Spondo Str into Koyana Str into Johnson Road or return via the same route.
- 7.1.1.3. NU6 Motherwell (Nelson Mandela Rural) (Origin), Griffin Street Taxi Rank (Port Elizabeth) (Destination) ecbrcwd038(3209UR320AG900045315)From NU6 taxi rank, Weza Str, Motherwell into Nzunga Str onto M17 into old Grahamstown Rd through Swartkops, onto N2 freeway through to Griffen Str taxi rank and return via M17 into Nzunga Str into Weza Str into Nyara str into Kaulela Str into Tyityaba Str into Nkcembe Str to Xhama str taxi rank, N12, Motherwell.
- 7.1.1.4. GOVAN MBEKI (PE-Central) (Origin), UPE (Urban) (Nelson Mandela Rural) (Destination) ecbrcwd042(332AG83209UN00045342)From Griffen str taxi rank, Holland Str into Govan Mbeki Ave onto Settlers freeway into Humewood Dr into 2nd Ave into College Campus, into 3rd Ave into Erasmus dr into Admirelity Dr into University Drive and turn at UPE Entrance and return via the same route.
- 7.1.1.5. MKWENKWE (KwaDwesi) (Origin), Griffin Street Taxi Rank (Port Elizabeth) (Destination) ecbrcwd046(332EVB320AG900045349)From Mkwenkwe str taxi rank, Kwadwesi along Mkwenkwe str cross Uitenhage
 rd into Ralo str into Bethelsdorp rd into Uitenhage rd into Commercial rd into Govan Mbeki Ave into Griffen str taxi rank
 and return via the same route.
- 7.1.1.6. Griffin Street Taxi Rank (Port Elizabeth) (Origin), East London (Destination) ecbrcwd055(320AG931004U10045358)From Griffen Str taxi rank Holland Str into Govan Mbeki Avenue onto Settlers Freeway, N2 north via Colchester, via Grahamstown, via Beaufort Street taxi rank (drop off) via Peddie taxi rank (drop off) to Cathcart Str taxi rank, King William's Town (pick up & drop off) proceed onto N2 to Mdantsane, Qumza High Way taxi rank, East London (pick up & drop off) and return via the same route.
- 7.1.1.7. NJOLI (Kwazakhele) (Origin), Durban Metro (Destination) ecbrcwd056(332GEE21004R10045359)From Singlemen's Quarters taxi rank, Njoli Rd, Kwazakhele into Ntshekisa Str into Ferguson Rd into old Grahamstown rd onto N2 via Nanaga via Grahamstown via Peddie via King William's Town via Komga via Butterworth (drop off) via Idutywa (drop off), via Umtata Main rank, York rd (drop off & pick up) via Qumbu (drop off) via Mount Frere via Mount Ayliff via Kokstad via Hardin via Port Shepstone via Empangeni to Beria Str taxi rank, Durban (pick up & drop off) and return via the same route.
- 7.1.1.8. Griffin Street Taxi Rank (Port Elizabeth) (Origin), Humansdorp (Destination) ecbrcwd062(320AG931008810045366)From Griffin Str taxi rank Holland Str into Govan Mbeki Ave onto Settlers
 Freeway, onto N2 via R330 to Hankey Main Rd taxi rank (pick up & drop off) proceed R330 to Meerblock taxi rank,
 Jeffreys Bay (pick up & drop off) back onto R330 onto R102 to Humansdorp taxi rank (pick up & drop off) and return via
 R102 onto N2 to Griffen Str taxi rank, Port Elizabeth.
- 1) AOECWDLB1127 2) MG Solwandle 6910195350081 40
- 3) 8605 MAVAVANA STREET, KWAZAKHELE, PORT ELIZABETH, 6205 PORT ELIZABETH UNCEDO SERVICE TAXI ASSOCIATION

4) not available New OL

- 5) 1 x 15 (Seating)
- 6) PORT ELIZABETH UNCEDO SERVICE TAXI ASSOCIATION Gazette Number: GGECWD238 (14 Nov 2015) P.O. Box 145, Main street, Port Elizabeth, 6001
- 7.1.) Proposed List of Routes
- 7.1.1.) Minibus taxi-type service

- 7.1.1.1. Port Elizabeth (Origin), Port Elizabeth (Destination) ecbrcwd428(3100NP3100NP00045875)From NU2 taxi rank, Motherwell turn into Ngonyama Rd, then into Maku Rd into Addo Rd into NU2, turn left to city off ramp M4 to Sidon Str into Darling Str into Govan Mbeki Ave, turn into Cawood Str, North End and return via the same route.
- 7.1.1.2. Port Elizabeth (Origin), Uitenhage (Destination) ecbrcwd429(3100NP3100L900045876)From Njoli Square taxi rank, Kwazakhele up Daku Rd, into Struandale Rd into Spondo Str into Uitenhage Rd via Despatch then join Algoa Rd turn into Drostdy Str into Constitution Rd taxi rank, Uitenhage and return via Kwamagxaki Ralo Str then Koyana Str into Njoli Rd to Njoli Square taxi rank.
- 7.1.1.3. Port Elizabeth (Origin), Port Elizabeth (Destination) ecbrcwd433(3100NP3100NP00045881)From Ngonyama taxi rank, Motherwell into Ngonyama Rd into Maku Rd into Addo Rd onto the N2 turn left to Kempston Rd off ramp up CJ Langenhoven Rd into Cape Rd into William Moffett Rd into Buffelsfontein Rd proceed till end of the Road at the Chinese Shop (Mount Pleasant) and return via the same route.
- 7.1.1.4. Port Elizabeth (Origin), Port Elizabeth (Destination) ecbrcwd434(3100NP3100NP00045883)From Ngonyama taxi rank, Motherwell into Ngonyama Rd into Maku Rd into Addo Rd onto the N2 turn left to city off ramp M4 turn left to Humewood then into University Rd proceed to UPE Entrance, Summerstrand (drop off only) and return via the same route.
- 7.1.1.5. Port Elizabeth (Origin), Port Elizabeth (Destination) ecbrcwd435(3100NP3100NP00045884)From Ngonyama taxi rank, Motherwell into Ngonyama Rd into Maku Rd into Addo Rd onto the N2 turn left to Kempston Rd off ramp up CJ Langenhoven Rd turn left to Greenacres Shopping Complex taxi rank and return via the same Route
- 7.1.1.6. Njoli Square (Nelson Mandela Rural) (Origin), Khayelitsha (Khayelitsha) (Destination) ecbrcwd443(3209UO4200P910045899)From Njoli taxi rank, Kwazakhele alond Daku Rd, into Struandale Rd, into Ntshekisa Rd, into Uitenhage Rd onto the N2, via Humansdorp, via Plettenberg Bay, Skosana taxi rank, (drop off & pick up) via Knysna, Nelson Str taxi rank (drop off & pick up) via George, Cradock Str taxi rank (drop off & pick up) via Mosselbay, Bill Jeffrey Dr taxi rank (drop off & pick up) via Riversdale, via Riviersonderend, via Swellendam, via Caledon, via Grabouw via Somerset West proceed to the Khayelitsha taxi rank, Cape Town (drop off & pick up) and return via the same route.
- 7.1.1.7. Njoli Square (Nelson Mandela Rural) (Origin), Johannesburg Other (Johannesburg South) (Destination) ecbrcwd444(3209UO12059J10045901)From Njoli taxi rank, Kwazakhele down Daku Rd then onto the M17 into Addo Rd onto the N2 Freeway, then onto the R67 via Whittlesea taxi rank (drop off & pick up) via Queenstown, turn onto the N6 via Aliwal North, via Rouxville, via Smithfield, via Reddersburg, via Bloemfontein, via Kroonstad, via Ventersburg then proceed to the Park Station taxi rank, Johannesburg (drop off & pick up) and return via Colesburg, onto the N9, via Noupoort, via Middelburg, via Cradock then onto the N10 via Cookhouse, via Paterson, onto the N2, into Addo Rd, onto M17 then into Daku Rd to Njoli taxi rank, Kwazakhele, Port Elizabeth.
- 7.1.1.8. Njoli Square (Nelson Mandela Rural) (Origin), East London (Destination) ecbrcwd445(3209UO31004U10045902)From Njoli taxi rank, Kwazakhele down Daku Rd then onto the M17 into Addo Rd onto the N2 via Ncanaha onto the R72 via Alexandria taxi rank (drop off & pick up) via Kenton-on-sea taxi rank (drop off & pick up) via Port Alfred taxi rank (drop off & pick up) proceed to North Str taxi rank, East London (drop off & pick up) and return via the same route.
- 7.1.1.9. Njoli Square (Nelson Mandela Rural) (Origin), Umtata (Destination) ecbrcwd448(3209UO3100Ll10045905)From Njoli taxi rank, Kwazakhele down Daku Rd then onto the M17 into Addo Rd onto the N2 via Grahamstown, Raglan Str taxi rank (drop off & pick up) via Peddie taxi rank (drop off & pick up) via King William's Town, Market Square taxi rank (drop off & pick up) via Komga via Butterworth, Grubb Str taxi rank (drop off & pick up) then via Idutywa to Eagle Str taxi rank, Umtata (drop off & pick up) and return via the same route.
- 1) AOECWDLB1127 2) AM Mdutyulwa 6903085491081 49
- 3) 64 Ndumba Street, NU7 Motherwell, PORT ELIZABETH, 6211 PORT ELIZABETH AND DISTRICTS TAXI ASSOCIATION

- 4) not available New OL
- 6) PORT ELIZABETH AND DISTRICTS TAXI ASSOCIATION 801 CORNER HOUSE, MAIN STREET, PORT ELIZABETH, 6001
- 5) 1 x 15 (Seating)

Gazette Number: GGECWD238 (14 Nov 2015)

- 7.1.) Proposed List of Routes
- 7.1.1.) Minibus taxi-type service
- 7.1.1.1. Griffin Street Taxi Rank (Port Elizabeth) (Origin), Humansdorp (Destination) ecbrcwd062(320AG931008810045366)From Griffin Str taxi rank Holland Str into Govan Mbeki Ave onto Settlers Freeway, onto N2 via R330 to Hankey Main Rd taxi rank (pick up & drop off) proceed R330 to Meerblock taxi rank, Jeffreys Bay (pick up & drop off) back onto R330 onto R102 to Humansdorp taxi rank (pick up & drop off) and return via R102 onto N2 to Griffen Str taxi rank, Port Elizabeth.
- 7.1.1.2. NJOLI (Kwazakhele) (Origin), Engcobo (Destination) ecbrcwd058(332GEE31005D10045362)From Singlemen's Quarters taxi rank, Njoli rd, Kwazakhele into Ntshekisa Str into Ferguson Rd into old Grahamstown Rdn into Baxter Rd

into Burman Rd onto N2 via Nanaga via Grahamstown, via Fort Beaufort via Seymour via Whittlesea via Queenstown via Cofimvaba to Engcobo High str taxi rank (pick up & drop off) and return via the same route.

- 7.1.1.3. NJOLI (Kwazakhele) (Origin), Durban Metro (Destination) ecbrcwd056(332GEE21004R10045359)From Singlemen's Quarters taxi rank, Njoli Rd, Kwazakhele into Ntshekisa Str into Ferguson Rd into old Grahamstown rd onto N2 via Nanaga via Grahamstown via Peddie via King William's Town via Komga via Butterworth (drop off) via Idutywa (drop off), via Umtata Main rank, York rd (drop off & pick up) via Qumbu (drop off) via Mount Frere via Mount Ayliff via Kokstad via Hardin via Port Shepstone via Empangeni to Beria Str taxi rank, Durban (pick up & drop off) and return via the same route
- 7.1.1.4. Motherwell (Nelson Mandela Rural) (Origin), Griffin Street Taxi Rank (Port Elizabeth) (Destination) ecbrcwd054(3200JS320AG900045357)From Ngonyama taxi rank, Motherwell into Ngonyama Rd into Maku Rd into Addo Rd onto N2 to Griffen Str taxi rank and return via the same route.
- 7.1.1.5. MKWENKWE (KwaDwesi) (Origin), Griffin Street Taxi Rank (Port Elizabeth) (Destination) ecbrcwd046(332EVB320AG900045349)From Mkwenkwe str taxi rank, Kwadwesi along Mkwenkwe str cross Uitenhage rd into Ralo str into Bethelsdorp rd into Uitenhage rd into Commercial rd into Govan Mbeki Ave into Griffen str taxi rank and return via the same route.
- 7.1.1.6. Griffin Street Taxi Rank (Port Elizabeth) (Origin), Mount Pleasant B(Urban) (Nelson Mandela Rural) (Destination) ecbrcwd044(320AG93209US00045347)From Griffen Str taxi rank, Holland Str into Govan Mbeki Ave onto Settlers freeway into Walmer Boulevard into 5th Ave into Villiers Rd into 6th Ave into Main Road (Walmer) into William Moffat Str into Harold Str (Charlo) into Walter Rd into Buffelsfontein Rd (Mount Pleasant) into Athlone Str into Cyrill Str taxi rank and return via High Str same route or Buffelsfontein, Walmer Boulevard, onto Settlers freeway, Strand Str to Griffen Str taxi rank.
- 7.1.1.7. GOVAN MBEKI (PE-Central) (Origin), UPE (Urban) (Nelson Mandela Rural) (Destination) ecbrcwd041(332AG83209UN00045341)From Griffen str taxi rank, Holland Str into Govan Mbeki Ave onto Settlers Freeway into Humewood Dr into Admirelity Dr into University Dr and turn at UPE Entrance and return via the same route.
- 7.1.1.8. NU6 Motherwell (Nelson Mandela Rural) (Origin), Griffin Street Taxi Rank (Port Elizabeth) (Destination) ecbrcwd038(3209UR320AG900045315)From NU6 taxi rank, Weza Str, Motherwell into Nzunga Str onto M17 into old Grahamstown Rd through Swartkops, onto N2 freeway through to Griffen Str taxi rank and return via M17 into Nzunga Str into Weza Str into Nyara str into Kaulela Str into Tyityaba Str into Nkcembe Str to Xhama str taxi rank, N12, Motherwell.
- 1) AOECWDLB1127 2) V A Beja 5411195330083 51
- 3) 12 NDEBE STR, MOTHERWELL, PORT ELIZABETH, 6000 PORT ELIZABETH AND DISTRICTS TAXI ASSOCIATION

4) not available New OL

- 5) 1 x 15 (Seating)
 ATION Gazette Number: GGECWD238 (14 Nov 2015)
- 6) PORT ELIZABETH AND DISTRICTS TAXI ASSOCIATION 801 CORNER HOUSE, MAIN STREET, PORT ELIZABETH, 6001
- 7.1.) Proposed List of Routes
- 7.1.1.) Minibus taxi-type service
- 7.1.1.1. Njoli Square (Nelson Mandela Rural) (Origin), Griffin Street Taxi Rank (Port Elizabeth) (Destination) ecbrcwd021(3209UO320AG900045298)From Njoli Square, Kwazakhele along Njoli Rd into Ntshekisa Str into Commercial Rd,

Govan Mbeki Ave to Griffen Str Taxi Rank and return via Holland Str into Govan Mbeki Ave onto Settlers Freeway into Burman Road into Old Grahamstown Rd into Ferguson via Mendi Rd into Ngesi str into Ntshekisa Rd into Njoli Road to Njoli Square, Kwazakhele.

- 7.1.1.2. XHAMA (Motherwell) (Origin), Griffin Street Taxi Rank (Port Elizabeth) (Destination) ecbrcwd040(3328W2320AG900045340)From Xhama Str taxi rank, NU12, Motherwell into Nkcembe str into Ngedle str into Addo rd onto N2 Freeway (Settlers) via Russell rd to Griffen str taxi rank and return via the same route.
- 7.1.1.3. NJOLI (Kwazakhele) (Origin), Siwalala Taxi Rank (Destination) ecbrcwd057(332GEE30014I10045360)From Singlemen's Quarters taxi rank, Njoli Rd, Kwazakhele into Ntshekisa Str into Ferguson Rd into old Grahamstown rd onto N2 via Nanaga via Grahamstown via Peddie via King William's Town via Komga via Butterworth (drop off) via Idutywa (drop off), via Umtata Main rank, York rd (pick up & drop off) and return via the same route.
- 7.1.1.4. Veeplaas (Nelson Mandela Rural) (Origin), Griffin Street Taxi Rank (Port Elizabeth) (Destination) ecbrcwd030(32007X320AG900045308)From Crown taxi rank, Koyana Str, Veeplaas along Koyana Str into Ntshekisa str into Commercial Rd into Govan Mbeki Ave into Griffen Str taxi rank And return via the same route or via Settlers freeway into Commercial Rd into Uitenhage Rd into Spondo Str into Soweto Square into Mbane str into Koyana Str to Crown taxi rank, Koyana Str.

- 7.1.1.5. NU6 Motherwell (Nelson Mandela Rural) (Origin), Griffin Street Taxi Rank (Port Elizabeth) (Destination) ecbrcwd038(3209UR320AG900045315)From NU6 taxi rank, Weza Str, Motherwell into Nzunga Str onto M17 into old Grahamstown Rd through Swartkops, onto N2 freeway through to Griffen Str taxi rank and return via M17 into Nzunga Str into Weza Str into Nyara str into Kaulela Str into Tyityaba Str into Nkcembe Str to Xhama str taxi rank, N12, Motherwell.
- 7.1.1.6. Motherwell (Nelson Mandela Rural) (Origin), DURBAN (Korsten) (Destination) ecbrcwd039(3200JS332AQQ00045316)From NU1 taxi rank, Motherwell along Ngonyama str into Maku rd into Addo rd onto N2 Freeway into Kempston rd into Durban rd taxi rank, Korsten and return via Kempston rd, N2, Addo rd, onto M17 into Tyinirha str into Ngonyama str to NU6 taxi rank.
- 7.1.1.7. NJOLI (Kwazakhele) (Origin), Engcobo (Destination) ecbrcwd058(332GEE31005D10045362)From Singlemen's Quarters taxi rank, Njoli rd, Kwazakhele into Ntshekisa Str into Ferguson Rd into old Grahamstown Rdn into Baxter Rd into Burman Rd onto N2 via Nanaga via Grahamstown, via Fort Beaufort via Seymour via Whittlesea via Queenstown via Cofimvaba to Engcobo High str taxi rank (pick up & drop off) and return via the same route.
- 7.1.1.8. Griffin Street Taxi Rank (Port Elizabeth) (Origin), Humansdorp (Destination) ecbrcwd062(320AG931008810045366)From Griffin Str taxi rank Holland Str into Govan Mbeki Ave onto Settlers Freeway, onto N2 via R330 to Hankey Main Rd taxi rank (pick up & drop off) proceed R330 to Meerblock taxi rank, Jeffreys Bay (pick up & drop off) back onto R330 onto R102 to Humansdorp taxi rank (pick up & drop off) and return via R102 onto N2 to Griffen Str taxi rank, Port Elizabeth.
- 1) AOECWDLB1127 2) MASIXOLE MPUNGA 8506145367080 3) 33 KATO STREET, ZWIDE, PORT ELIZABETH, 6205
 - PORT ELIZABETH AND DISTRICTS TAXI **ASSOCIATION**

4) not available New OL

- 5) 1 x 15 (Seating)
- 6) PORT ELIZABETH AND DISTRICTS TAXI ASSOCIATION 801 CORNER HOUSE, MAIN STREET, PORT ELIZABETH,
- Gazette Number: GGECWD238 (14 Nov 2015)

- 7.1.) Proposed List of Routes
- 7.1.1.) Minibus taxi-type service
- 7.1.1.1. Veeplaas (Nelson Mandela Rural) (Origin), Griffin Street Taxi Rank (Port Elizabeth) (Destination) ecbrcwd030(32007X320AG900045308)From Crown taxi rank, Koyana Str, Veeplaas along Koyana Str into Njoli Rd into Ntshekisa str into Commercial Rd into Govan Mbeki Ave into Griffen Str taxi rank And return via the same route or via Settlers freeway into Commercial Rd into Uitenhage Rd into Spondo Str into Soweto Square into Mbane str into Koyana Str to Crown taxi rank, Koyana Str.
- 7.1.1.2. Griffin Street Taxi Rank (Port Elizabeth) (Origin), Mount Pleasant B(Urban) (Nelson Mandela Rural) (Destination) ecbrcwd044(320AG93209US00045347)From Griffen Str taxi rank, Holland Str into Govan Mbeki Ave onto Settlers freeway into Walmer Boulevard into 5th Ave into Villiers Rd into 6th Ave into Main Road (Walmer) into William Moffat Str into Harold Str (Charlo) into Walter Rd into Buffelsfontein Rd (Mount Pleasant) into Athlone Str into Cyrill Str taxi rank and return via High Str same route or Buffelsfontein, Walmer Boulevard, onto Settlers freeway, Strand Str to Griffen Str taxi rank.
- 7.1.1.3. Griffin Street Taxi Rank (Port Elizabeth) (Origin), Walmer (Nelson Mandela Rural) (Destination) ecbrcwd045(320AG93200CH00045348)From Griffen Str taxi rank, Holland Str into Govan Mbeki Ave into Russell Rd via Cape Rd into Target Kloof Str into River Rd into 8th Ave into Main Road (Walmer) into 9th Ave cross Heugh Rd into Fountain Str to Fountain Str taxi rank and return via the same route, or via Heugh Rd into 6th Ave into Target Kloof, into Cape Rd, Russell Rd to Griffen Str taxi rank.
- 7.1.1.4. MKWENKWE (KwaDwesi) (Origin), Griffin Street Taxi Rank (Port Elizabeth) (Destination) ecbrcwd046(332EVB320AG900045349)From Mkwenkwe str taxi rank, Kwadwesi along Mkwenkwe str cross Uitenhage rd into Ralo str into Bethelsdorp rd into Uitenhage rd into Commercial rd into Govan Mbeki Ave into Griffen str taxi rank and return via the same route.
- 7.1.1.5. MKWENKWE (KwaDwesi) (Origin), DURBAN (Korsten) (Destination) ecbrcwd047(332EVB332AQQ00045350)From Mkwenkwe str taxi rank, Kwadwesi along Mkwenkwe str cross Uitenhage rd into Ralo str into Bethelsdorp rd into Uitenhage rd into Chase str into Keeton str into Lindsay rd into Standford rd into Durban rd taxi rank, Korsten and return via the same route.
- 7.1.1.6. NJOLI (Kwazakhele) (Origin), Durban Metro (Destination) ecbrcwd056(332GEE21004R10045359)From Singlemen's Quarters taxi rank, Njoli Rd, Kwazakhele into Ntshekisa Str into Ferguson Rd into old Grahamstown rd onto N2 via Nanaga via Grahamstown via Peddie via King William's Town via Komga via Butterworth (drop off) via Idutywa (drop off), via Umtata Main rank, York rd (drop off & pick up) via Qumbu (drop off) via Mount Frere via Mount Ayliff via Kokstad via Hardin via Port Shepstone via Empangeni to Beria Str taxi rank, Durban (pick up & drop off) and return via the same route.

- 7.1.1.7. NJOLI (Kwazakhele) (Origin), Engcobo (Destination) ecbrcwd058(332GEE31005D10045362)From Singlemen's Quarters taxi rank, Njoli rd, Kwazakhele into Ntshekisa Str into Ferguson Rd into old Grahamstown Rdn into Baxter Rd into Burman Rd onto N2 via Nanaga via Grahamstown, via Fort Beaufort via Seymour via Whittlesea via Queenstown via Cofimvaba to Engcobo High str taxi rank (pick up & drop off) and return via the same route.
- 7.1.1.8. Griffin Street Taxi Rank (Port Elizabeth) (Origin), Humansdorp (Destination) ecbrcwd062(320AG931008810045366)From Griffin Str taxi rank Holland Str into Govan Mbeki Ave onto Settlers Freeway, onto N2 via R330 to Hankey Main Rd taxi rank (pick up & drop off) proceed R330 to Meerblock taxi rank, Jeffreys Bay (pick up & drop off) back onto R330 onto R102 to Humansdorp taxi rank (pick up & drop off) and return via R102 onto N2 to Griffen Str taxi rank, Port Elizabeth.
- 1) AOECWDLB1127 2) Gary Kevin Bruce 6708015138086 60
- 3) 92 GLENDENNING STREET, SCHAUDERVILLE, PORT ELIZABETH, 6001 NORTHERN AREAS TAXI ASSOCIATION
- 4) not available New OL 5) 1 x 15 (Seating)
- 6) NORTHERN AREAS TAXI ASSOCIATION 64 De Grass street, Bethelsdorp ext 21, Port Elizabeth, 6051
- Gazette Number: GGECWD238 (14 Nov 2015)

- 7.1.) Proposed List of Routes
- 7.1.1.) Minibus taxi-type service
- 7.1.1.1. Port Elizabeth (Origin), Port Elizabeth (Destination) ecbrcwd308(3100NP3100NP00045723)From Bloemendal Extensions 21, 23, 27, 28, 31, 32 into William Slammert Str into Soudien Rd into Rensburg Str proceed to Stanford Rd, Salt Lake taxi rank, via Windvogel terminus via Baatjies Str to Gelvan Terminus, Kobus Rd into Springbok Str into Beetlestone Rd into Stanford Rd into Ablett Str taxi rank, Korsten then into Highfield Rd into Cottrell Str into Stanford Rd into Harrower Rd into Govan Mbeki Ave into Strand Str taxi rank

from Harrower Rd into Fettes Rd into Theale Str then into Govan Mbeki ave into Strand Str taxi rank return via the same route

or return via Strand str into Govan Mbeki Ave into Uitenhage Rd in Kempston Rd into Standford Rd.

7.1.1.2. Port Elizabeth (Origin), Port Elizabeth (Destination) - ecbrcwd309(3100NP3100NP00045724)From Kleinskool Main Rd (Café) into Rensburg Str into Soudien Rd into Rensburg Str proceed to Stanford Rd, Salt Lake taxi rank, via Windvogel terminus via Baatjies Str to Gelvan Terminus, Kobus Rd into Springbok Str into Beetlestone Rd into Stanford Rd into Ablett Str taxi rank, Korsten then into Highfield Rd into Cottrell Str into Stanford Rd into Harrower Rd into Govan Mbeki Ave into Strand Str taxi rank

or

from Harrower Rd into Fettes Rd into Theale Str then into Govan Mbeki ave into Strand Str taxi rank return via the same route

or return via Strand str into Govan Mbeki Ave into Uitenhage Rd in Kempston Rd into Standford Rd.

7.1.1.3. Port Elizabeth (Origin), Port Elizabeth (Destination) - ecbrcwd310(3100NP3100NP00045725)From Booysens Park Shopping Centre, Booysens Park Dr into Stanford Rd, Salt Lake taxi rank, via Windvogel terminus via Baatjies Str to Gelvan Terminus, Kobus Rd into Springbok Str into Beetlestone Rd into Stanford Rd into Ablett Str taxi rank, Korsten then into Highfield Rd into Cottrell Str into Stanford Rd into Harrower Rd into Govan Mbeki Ave into Strand Str taxi rank or

from Harrower Rd into Fettes Rd into Theale Str then into Govan Mbeki ave into Strand Str taxi rank return via the same route

or return via Strand str into Govan Mbeki Ave into Uitenhage Rd in Kempston Rd into Standford Rd.

7.1.1.4. Port Elizabeth (Origin), Port Elizabeth (Destination) - ecbrcwd311(3100NP3100NP00045726)From Vista University, Old Uitenhage Rd into Bethelsdorp Rd, into Dyke Rd into St Leonards Dr into Rottingdean Str into Ditchling into Chase str into Ablett Str taxi rank, Korsten then into Highfield Rd into Cottrell Str into Stanford Rd into Harrower Rd into Govan Mbeki Ave into Strand Str taxi rank

or

from Harrower Rd into Fettes Rd into Theale Str then into Govan Mbeki ave into Strand Str taxi rank return via the same route

or return via Strand str into Govan Mbeki Ave into Uitenhage Rd in Kempston Rd into Standford Rd.

7.1.1.5. Port Elizabeth (Origin), Humansdorp (Destination) - ecbrcwd312(3100NP31008810045727)From Strand Str Taxi Terminus into Govan Mbeki Ave onto the N2 Freeway into Old Cape Rd via Thornhill Railway Station (pick up & drop off), via Block Terminus, Jeffreys Bay (pick up & drop off) and then proceed to Humansdorp Taxi Rank (drop off only) and return via the same route.

OI

return via Thornhill cross the N2 Freeway to Loerie taxi rank (drop off & pick up) and then proceed to Hankey and Patensie taxi ranks (pick up & drop off) and return via the same route.

1) AOECWDLB1127 2) Gary Kevin Bruce 6708015138086 61

New OI

- 92 GLENDENNING STREET, SCHAUDERVILLE, PORT ELIZABETH, 6001 NORTHERN AREAS TAXI ASSOCIATION
- 5) 1 x 15 (Seating)

 NORTHERN AREAS TAXI ASSOCIATION 64 De Grass Gazette Number: GGECWD238 (14 Nov 2015) street, Bethelsdorp ext 21, Port Elizabeth, 6051

7.1.) Proposed List of Routes

4) not available

- 7.1.1.) Minibus taxi-type service
- 7.1.1.1. Port Elizabeth (Origin), Port Elizabeth (Destination) ecbrcwd308(3100NP3100NP00045723)From Bloemendal Extensions 21, 23, 27, 28, 31, 32 into William Slammert Str into Soudien Rd into Rensburg Str proceed to Stanford Rd, Salt Lake taxi rank, via Windvogel terminus via Baatjies Str to Gelvan Terminus, Kobus Rd into Springbok Str into Beetlestone Rd into Stanford Rd into Ablett Str taxi rank, Korsten then into Highfield Rd into Cottrell Str into Stanford Rd into Harrower Rd into Govan Mbeki Ave into Strand Str taxi rank

from Harrower Rd into Fettes Rd into Theale Str then into Govan Mbeki ave into Strand Str taxi rank return via the same route

or return via Strand str into Govan Mbeki Ave into Uitenhage Rd in Kempston Rd into Standford Rd.

7.1.1.2. Port Elizabeth (Origin), Port Elizabeth (Destination) - ecbrcwd309(3100NP3100NP00045724)From Kleinskool Main Rd (Café) into Rensburg Str into Soudien Rd into Rensburg Str proceed to Stanford Rd, Salt Lake taxi rank, via Windvogel terminus via Baatjies Str to Gelvan Terminus, Kobus Rd into Springbok Str into Beetlestone Rd into Stanford Rd into Ablett Str taxi rank, Korsten then into Highfield Rd into Cottrell Str into Stanford Rd into Harrower Rd into Govan Mbeki Ave into Strand Str taxi rank

or

from Harrower Rd into Fettes Rd into Theale Str then into Govan Mbeki ave into Strand Str taxi rank return via the same route

or return via Strand str into Govan Mbeki Ave into Uitenhage Rd in Kempston Rd into Standford Rd.

7.1.1.3. Port Elizabeth (Origin), Port Elizabeth (Destination) - ecbrcwd310(3100NP3100NP00045725)From Booysens Park Shopping Centre, Booysens Park Dr into Stanford Rd, Salt Lake taxi rank, via Windvogel terminus via Baatjies Str to Gelvan Terminus, Kobus Rd into Springbok Str into Beetlestone Rd into Stanford Rd into Ablett Str taxi rank, Korsten then into Highfield Rd into Cottrell Str into Stanford Rd into Harrower Rd into Govan Mbeki Ave into Strand Str taxi rank or

from Harrower Rd into Fettes Rd into Theale Str then into Govan Mbeki ave into Strand Str taxi rank return via the same route

or return via Strand str into Govan Mbeki Ave into Uitenhage Rd in Kempston Rd into Standford Rd.

7.1.1.4. Port Elizabeth (Origin), Port Elizabeth (Destination) - ecbrcwd311(3100NP3100NP00045726)From Vista University, Old Uitenhage Rd into Bethelsdorp Rd, into Dyke Rd into St Leonards Dr into Rottingdean Str into Ditchling into Chase str into Ablett Str taxi rank, Korsten then into Highfield Rd into Cottrell Str into Stanford Rd into Harrower Rd into Govan Mbeki Ave into Strand Str taxi rank

or

from Harrower Rd into Fettes Rd into Theale Str then into Govan Mbeki ave into Strand Str taxi rank return via the same route

or return via Strand str into Govan Mbeki Ave into Uitenhage Rd in Kempston Rd into Standford Rd.

7.1.1.5. Port Elizabeth (Origin), Humansdorp (Destination) - ecbrcwd312(3100NP31008810045727)From Strand Str Taxi Terminus into Govan Mbeki Ave onto the N2 Freeway into Old Cape Rd via Thornhill Railway Station (pick up & drop off), via Block Terminus, Jeffreys Bay (pick up & drop off) and then proceed to Humansdorp Taxi Rank (drop off only) and return via the same route.

or

return via Thornhill cross the N2 Freeway to Loerie taxi rank (drop off & pick up) and then proceed to Hankey and Patensie taxi ranks (pick up & drop off) and return via the same route.

1) AOECWDLB1128 2) M.M Dabula 6902155823082 02

 87 MGWENYANA STREET, NU 6 MOTHERWELL, PORT ELIZABETH, 6211 Western Suburbs Taxi Association

4) not available New OL 5) 1 x 13 (Seating)

6) Western Suburbs Taxi Association Highfield Road Kempstone Motors, Port Elizabeth , Port Elizabeth , 6001 Gazette Number: GGECWD238 (14 Nov 2015)

- 7.1.) Proposed List of Routes
- 7.1.1.) Minibus taxi-type service
- 7.1.1.1. Greenbushes (Nelson Mandela Rural) (Origin), Korsten (Nelson Mandela Rural) (Destination) ecbrcwd001(3209U33200CY00045270)From Kuyga taxi rank, Greenbushes into Old Cape Rd onto Freeway (N2), into

Disa Ave into Burt Dr into Kempston Rd into Durban Rd, into Cottrell Str into taxi rank on the corner of Cottrell Str and Highfield Rd, Korsten and return via the same route.

- 7.1.1.2. Korsten (Nelson Mandela Rural) (Origin), Korsten (Nelson Mandela Rural) (Destination) ecbrcwd002(3200CY3200CY00045271)From taxi rank on the corner of Cottrell Str and Highfield Rd, Korsten into Cottrell
 Str into Durban Rd into Kempston Rd into Burt Dr into Disa Ave into Warbler Str (or from taxi rank into Highfield Rd into
 Ablett Str into Standford Rd onto N2 in Warbler Str no pick up) to Westering area and return via Boshoff Str onto the
 Freeway (N2) into Disa Ave into Burt Drive into Kempston Rd into Durban Rd into Cottrell Str into the taxi rank on the
 corner of Cottrell Str and Highfield Road, Korsten.
- 7.1.1.3. COTTERELL (Korsten) (Origin), THORNHILL (Mount Croix) (Destination) ecbrcwd006(332I7O3329YE00045275)From taxi rank on the corner of Cottrell Str and Highfield Rd, Korsten into Cottrell Str into Durban Rd into Kempston Rd into Burt Dr into Disa Ave onto Freeway (N2) into Old Cape Rd, (or from taxi rank into Highfield Rd into Ablett Str into Standford Rd onto N2 Freeway into Old Cape Rd no pick up) via Linton Grange, Kabega Park, Rowallan Park to Kuyga taxi rank, Greenbushes proceed to St. Albans, to Witteklip(Woodridge School) proceed to Thornhill station (pick up & drop off) and return via the same route.
- 7.1.1.4. COTTERELL (Korsten) (Origin), Lorraine (Nelson Mandela Rural) (Destination) ecbrcwd005(332I7O3200E100045274)From taxi rank on the corner of Cottrell Str and Highfield Rd into Cottrell Str into Durban Rd into Kempston Rd into Burt Dr into Disa Ave onto Freeway (N2), (or from taxi rank into Highfield Rd into Ablett Str into Standford Rd onto N2 Freeway no pick up), left turn-off to Kragga Kamma turn at robot in Circular dr into Van Eck Str into Luneville Rd into Kragga Kamma Rd onto Freeway (N2), into Disa Ave into Burt Dr into Kempston Rd into Durban Rd to taxi rank at the corner of Cottrell Str and Highfield rd, Korsten

Return from Luneville Rd into Van Eck Str into Pine Ave into William Moffett Expressway to Old Cape Rd into Langenhoven Dr into Kempston Rd into Gately Rd into Cottrell Str into taxi rank at the corner of Cottrell Str and Highfield Rd, Korsten.

- 7.1.1.5. COTTERELL (Korsten) (Origin), Kabega Park (Nelson Mandela Rural) (Destination) ecbrcwd004(332I7O3200E000045273)From taxi rank on the corner of Cottrell Str and Highfield Rd, Korsten into Cottrell Str into Durban Rd into Kempston Rd into Burt Dr into Disa Ave onto Freeway (N2), (or from taxi rank into Highfield Rd into Ablett Str into Standford Rd onto N2 Freeway no pick up) into second turn-off into Samantha Rd into Frikkie Kotze Dr into Walker Dr (Sherwood area) into Devon Rd into Caledon Str into Headingley Rd into Penridge Rd into Delt Str into Avondale Rd, Kabega Park into Northumberland Ave into Old Cape Rd onto Freeway (N2) into Disa Ave into Burt Drive into Kempston Rd into Durban Rd into Cottrell Str into taxi rank on the corner of Cottrell Str and Highfield Road, Korsten.
- 7.1.1.6. COTTERELL (Korsten) (Origin), Draaifontein (Nelson Mandela Rural) (Destination) ecbrcwd003(332I363209U800045272)From taxi rank on the corner of Cottrell Str and Highfield Rd, Korsten into Cottrell
 Str into Durban Rd into Kempston Rd into Burt Dr into Disa Ave onto Freeway (N2), (or from taxi rank into Highfield Rd
 into Ablett Str into Standford Rd onto N2 Freeway no pick up) left at turn-off to Kragga Kamma Rd, via Sunridge Park,
 Lorraine, Theescombe, Richmond, Lakeside, Colleen Glen to Seaview and Draaifontein area and return via the same
 route
 or

Return via Colleen Glen, Lakeside, Richmond, Theescombe, Lorraine, Sunridge Park into Kragga Kamma Rd onto Old Cape Road via Newton Park, Greenacres, down Langenhoven Dr into Kempston Rd into Durban Rd into Cottrell Str into taxi rank on the corner of Cottrell Str and Highfield Rd, Korsten.

- 1) AOECWDLB1128 2) B.A. RENSBURG 7311235192089 04
- 3) 35 PRINSLOO STREET, ARCADIA, PORT ELIZABETH, 6059 NORTHERN AREAS TAXI ASSOCIATION

4) not available New OL

- 5) 1 x 15 (Seating)
- 6) NORTHERN AREAS TAXI ASSOCIATION 64 De Grass street, Bethelsdorp ext 21, Port Elizabeth, 6051
- Gazette Number: GGECWD238 (14 Nov 2015)

- 7.1.) Proposed List of Routes
- 7.1.1.) Minibus taxi-type service
- 7.1.1.1. Port Elizabeth (Origin), Port Elizabeth (Destination) ecbrcwd308(3100NP3100NP00045723)From Bloemendal Extensions 21, 23, 27, 28, 31, 32 into William Slammert Str into Soudien Rd into Rensburg Str proceed to Stanford Rd, Salt Lake taxi rank, via Windvogel terminus via Baatjies Str to Gelvan Terminus, Kobus Rd into Springbok Str into Beetlestone Rd into Stanford Rd into Ablett Str taxi rank, Korsten then into Highfield Rd into Cottrell Str into Stanford Rd into Harrower Rd into Govan Mbeki Ave into Strand Str taxi rank

from Harrower Rd into Fettes Rd into Theale Str then into Govan Mbeki ave into Strand Str taxi rank return via the same route

or return via Strand str into Govan Mbeki Ave into Uitenhage Rd in Kempston Rd into Standford Rd.

7.1.1.2. Port Elizabeth (Origin), Port Elizabeth (Destination) - ecbrcwd309(3100NP3100NP00045724)From Kleinskool Main Rd

(Café) into Rensburg Str into Soudien Rd into Rensburg Str proceed to Stanford Rd, Salt Lake taxi rank, via Windvogel terminus via Baatjies Str to Gelvan Terminus, Kobus Rd into Springbok Str into Beetlestone Rd into Stanford Rd into Ablett Str taxi rank, Korsten then into Highfield Rd into Cottrell Str into Stanford Rd into Harrower Rd into Govan Mbeki Ave into Strand Str taxi rank

from Harrower Rd into Fettes Rd into Theale Str then into Govan Mbeki ave into Strand Str taxi rank return via the same route

or return via Strand str into Govan Mbeki Ave into Uitenhage Rd in Kempston Rd into Standford Rd.

7.1.1.3. Port Elizabeth (Origin), Port Elizabeth (Destination) - ecbrcwd310(3100NP3100NP00045725)From Booysens Park Shopping Centre, Booysens Park Dr into Stanford Rd, Salt Lake taxi rank, via Windvogel terminus via Baatjies Str to Gelvan Terminus, Kobus Rd into Springbok Str into Beetlestone Rd into Stanford Rd into Ablett Str taxi rank, Korsten then into Highfield Rd into Cottrell Str into Stanford Rd into Harrower Rd into Govan Mbeki Ave into Strand Str taxi rank

from Harrower Rd into Fettes Rd into Theale Str then into Govan Mbeki ave into Strand Str taxi rank return via the same route

or return via Strand str into Govan Mbeki Ave into Uitenhage Rd in Kempston Rd into Standford Rd.

7.1.1.4. Port Elizabeth (Origin), Port Elizabeth (Destination) - ecbrcwd311(3100NP3100NP00045726)From Vista University, Old Uitenhage Rd into Bethelsdorp Rd, into Dyke Rd into St Leonards Dr into Rottingdean Str into Ditchling into Chase str into Ablett Str taxi rank, Korsten then into Highfield Rd into Cottrell Str into Stanford Rd into Harrower Rd into Govan Mbeki Ave into Strand Str taxi rank

from Harrower Rd into Fettes Rd into Theale Str then into Govan Mbeki ave into Strand Str taxi rank return via the same

or return via Strand str into Govan Mbeki Ave into Uitenhage Rd in Kempston Rd into Standford Rd.

7.1.1.5. Port Elizabeth (Origin), Humansdorp (Destination) - ecbrcwd312(3100NP31008810045727)From Strand Str Taxi Terminus into Govan Mbeki Ave onto the N2 Freeway into Old Cape Rd via Thornhill Railway Station (pick up & drop off), via Block Terminus, Jeffreys Bay (pick up & drop off) and then proceed to Humansdorp Taxi Rank (drop off only) and return via the same route.

return via Thornhill cross the N2 Freeway to Loerie taxi rank (drop off & pick up) and then proceed to Hankey and Patensie taxi ranks (pick up & drop off) and return via the same route.

1) AOECWDLB1128 2) Joseph KEPE 7411155582085 48

3) PO BOX 4393, GRAHAMSTOWN, 6140 GRAHAMSTOWN UNCEDO SERVICE TAXI **ASSOCIATION**

4) not available New OI 5) 1 x 13 (Seating)

6) GRAHAMSTOWN UNCEDO SERVICE TAXI ASSOCIATION Gazette Number: GGECWD238 (14 Nov 2015) P O BOX 140, GRAHAMSTOWN, GRAHAMSTOWN, 6140

- 7.1.) Proposed List of Routes
- 7.1.1.) Minibus taxi-type service
- 7.1.1.1. Grahamstown (Origin), Khayelitsha (Khayelitsha) (Destination) ecbrcwd423(31006E4200P910045870)From Uncedo Taxi rank, upper Raglan Rd down Raglan Rd then straight up Beaufort Str and then turn onto N2 then turn via Motherwell or down Daku Rd taxi rank, Port Elizabeth (drop off & pick up) again up Daku Rd then turn Struandale Rd then turn Ntshekisa Rd then turn Uitenhage Rd then turn right Cape Rd then onto the N2 via Humansdorp to Skosana Taxi rank, Plettenberg Bay (pick up & drop off) via Nelson Str, Knysna to Cradock Str Taxi Rank, George (drop off & pick up) to taxi rank in Bill Jeffrey Drive, Mosselbay (pick up & drop off) via Riversdale, River Sonderend, via Swellendam, Caledon, Grabouw, Somerset West then to Khayelitsha taxi rank, Cape Town (pick up & drop off) and return via the same route.
- 7.1.1.2. Grahamstown (Origin), Durban Metro (Destination) ecbrcwd424(31006E21004R10045871)From Uncedo Taxi Rank upper Raglan Rd up Raglan Rd then M2 via Peddie Taxi rank (drop off & pick up) via King William's Town Market Square taxi rank (drop off & pick up) via Komga via Butterworth, Grubb Street taxi rank (drop off & pick up) then via Idutywa then to Umtata, Eagle Str taxi rank (drop off & pick up) then to Qumba via Mount Frere, via Mount Ayliff via Kokstad, via Hardin Port Shepstone to Swintin Str taxi rank next to Walmer Hostel, Durban (drop off & pick up) and return via the same route.
- 7.1.1.3. Grahamstown (Origin), Kwazakhele (Nelson Mandela Rural) (Destination) ecbrcwd425(31006E3200DA10045872)From Uncedo taxi rank upper Raglan Rd, down Raglan Rd joining Beaufort Str via Shoprite Local Taxi rank (pick up) up George Str onto N2 via Bathurst Taxi Rank (George Str) (drop off & pick up) via Port Alfred Taxi rank (drop off & pick up) and onto R72 via Kenton on Sea taxi rank (drop off & pick up) then onto R72 then turn left via Ncanara onto N2, then down Daku Rd to Njoli Square taxi rank, Kwazakhele, Port Elizabeth (drop off & pick up) and return via the same route.
- 7.1.1.4. Grahamstown (Origin), Queenstown (Destination) ecbrcwd426(31006E3100HT10045873)From Uncedo taxi rank, upper Raglan Rd, onto N2, onto R67, onto R63 via Fort Beaufort, Camble Str taxi rank (drop off & pick up) and turn Camble

Str and onto R67 Alice Taxi rank (drop off & pick up) and return through R67 then Camble Str then onto R67 via Seymour Taxi Rank (drop off & pick up) via Whittlesea Taxi Rank (drop off & pick up) to Victoria Rd Taxi Rank, Queenstown (drop off & pick up) and return via the same route.

- 7.1.1.5. Grahamstown (Origin), Johannesburg Other (Johannesburg South) (Destination) ecbrcwd427(31006E12059J10045874)From Uncedo Taxi Rank upper Raglan Rd, then onto N2 onto R67, onto R63 via Fort Beaufort Camble Str taxi rank (drop off & pick up) turn Camble Str, onto R67 to Alice Taxi rank (drop off & pick up) and return through R67 then Camble Str, join R67 via Seymour Taxi Rank (drop off & pick up) and via Whittlesea Taxi rank (drop off & pick up) to Queenstown turn onto N6 via Aliwal North via Boxville via Smithfield via Reddersburg then via Bloemfontein via Kroonstad via Ventersburg to Johannesburg Park Station Taxi Rank (drop off & pick up) and return via the same route.
- 7.1.1.6. Grahamstown (Origin), Grahamstown (Destination) ecbrcwd422(31006E31006E00045869)1. From Extension 6, 8 and 9 Joza Township taxi ranks via Sonny Str into Vellem Str, Nompondo Str down Mandela Str into Albert Str down Raglan and Beaufort Str into Hill Str or Bathurst Str into High Str into Somerset Str up Cradock Rd to upside Army Base and back down Cradock Rd through Howick Str into Constitution and up Milner Str to Settlers Hospital and back into Bathurst Str into Baufort Str into Raglan Rd up N2 into Ncame Str into Sonny Str to Extension 6, 8 and 9 Joza Township taxi rank.

Or

From Extension 6, 8 and 9 Joza Township taxi rank via Sonny Str into Vellem,

Nompondo Str through Mandela and Albert Str into Raglan Road through Beaufort into Hill Str or Bathurst Str into High into Somerset Str via Constitution Str into Milner Str via Settlers Hospital and back up Ilchester down Taunton Rd and back down Templeton Drive into Park Rd into Caldicott into Albany Road into Fitchat Str via Mandela to Joza route and return via the same route.

- 2. From OK-Checkers taxi rank in High Str via Bathurst or Hill Str down Beaufort Str, Raglan Rd into Albert Str up Mandela Str down Ncame Str to Extension 7, 8 and 9 Joza Township taxi ranks and return via the same route.
- From Shoprite Taxi rank into Market Str into York Str down Beaufort Str joining Raglan Rd through Mandela Str and Sonny via Extension 5 to Extension 7, 8 and 9 Joza Township taxi rank and return via the same route.
 Or

From Shoprite Taxi rank down Market Str into York Str down Beaufort Str – Raglan Road into Albert Str up Victoria Road to Hlalani Location pass Lombo Str into Mandela Str via Xolani Location and return into "O" Str through Mandela Str to Shoprite Taxi rank and return.

4. From Queen Str Sheltered Taxi rank into Link Str though Beaufort Str and up Raglan Rd through N2 National Road into Ncame Str into Sonny Str via Extension 5 to Extension 6 and return via the same route.

1) AOECWDLB1128 2) NJ YALO 7501026911081

3) 37 MANDELA STREET, TOKYO SEXWALE, JEFFREYSBAY, 6330 Humansdorp Taxi Association

4) not available New OL

5) 1 x 6 (Seating)

6) Humansdorp Taxi Association P.O Box 1359, Humansdorp, Humansdorp, 6300

Gazette Number: GGECWD238 (14 Nov 2015)

- 7.1.) Proposed List of Routes
- 7.1.1.) Minibus taxi-type service
- 7.1.1.1. Jeffrey's Bay (Origin), Humansdorp (Destination) ecbrcwd149(31008Y31008800045524)From the Friendly Grocer taxi rank, Jeffreys Bay onto R102 to Humansdorp taxi rank (pick up & drop off) and return via the same route.
- 7.1.1.2. Jeffrey's Bay (Origin), Patensie (Destination) ecbrcwd150(31008Y3100GK00045525)From the Friendly Grocer taxi rank, Jeffreys Bay onto R102 to Humansdorp taxi rank (pick up & drop off) onto R330 via Hankey taxi rank (pick up & drop off) to Patensie taxi rank (pick up & drop off) and return via the same route.
- 7.1.1.3. Jeffrey's Bay (Origin), Griffin Street Taxi Rank (Port Elizabeth) (Destination) ecbrcwd151(31008Y320AG910045526)From the Friendly Grocer taxi rank, Jeffreys Bay via Thornhill station (pick up & drop off) onto the N2 to Port Elizabeth onto Stanford Road with stops at Cleary Park taxi rank (pick up & drop off), Livingstone Hospital (pick up & drop off), Mercantile Hospital (pick up & drop off) to Griffen Str taxi rank (pick up & drop off) and return via the same route.
- 7.1.1.4. Jeffrey's Bay (Origin), King Williams Town (Destination) ecbrcwd154(31008Y31009P10045530)From the Friendly Grocer taxi rank, Jeffreys Bay onto the N2 via Port Elizabeth via Grahamstown via Peddie to the Forum taxi rank, King William,s Town (pick up & drop off) and return via the same route.
- 7.1.1.5. Jeffrey's Bay (Origin), Queenstown (Destination) ecbrcwd155(31008Y3100HT10045531)From the Friendly Grocer taxi rank, Jeffreys Bay onto the N2 via Port Elizabeth via Grahamstown onto R67 via Fort Beaufort to the Corner House, Queenstown (pick up & drop off) and return via the same route.

- 7.1.1.6. Jeffrey's Bay (Origin), Pietersburg (Destination) ecbrcwd157(31008Y5100H410045533)From Jeffreys Bay taxi rank onto the N2 via Port Elizabeth via Grahamstown via Fort Beaufort onto N5 via Queenstown via Aliwal North (pick up & drop off) via Bloemfontein onto N1 via Kroonstad via, Pretoria (pick up & drop off) proceed to Moria taxi rank, Pietersburg (pick up & drop off) and return via the same route.
- 7.1.1.7. Jeffrey's Bay (Origin), Port Shepstone (Destination) ecbrcwd158(31008Y2100HE10045534)From Jeffreys Bay taxi rank onto the R102 onto the N2 via Port Elizabeth via Grahamstown via Bisho via Butterworth via Umtata via Mount Frere via Bizana to Sgodini taxi rank, Port Shepstone (pick up & drop off) and return via the same route.
- 7.1.1.8. Jeffrey's Bay (Origin), Noupoort (Destination) ecbrcwd160(31008Y9100FO10045536)From Jeffreys Bay taxi rank onto the R102 onto N2 via Port Elizabeth onto R32 via Cookhouse onto N10 via Cradock via Middleburg proceed to Silvertown taxi rank, Noupoort (pick up & drop off) and return via the same route.

QUEENSTOWN

Address to which representations must be submitted: Department of Roads & Transport, Province of the Eastern Cape, Private Bag X7185, Queenstown, 5320, South Africa.

CHRIS HANI DISTRICT

1) AOECCHLB11346 2) Z Tabata 8108095787084 9

4) not available New OL

6)

 P.O. Box 98, Lady Frere, Lady Frere, 5410 Lady Frere Taxi Association

5) 1 x 15 (Seating)

- 7.1.) Proposed List of Routes
- 7.1.1.) Minibus taxi-type service
- 7.1.1.1. Lady Frere AA (Lady Frere) (Origin), Lady Frere Taxi Rank (Destination) ecbrcchd0652(3201IO30014K00199035)From Percy, Trust, Hala No. 1 Hala No. 2 or join Secondary Road towards Indwe or unmarked gravel road via Maqashu, Ezingqolweni, Lower Ndonga, Seplan, Lubisi, Askeaton, or from Ngcuka, Ngqoko, Bengu, Lanti, Mbinzana, Luqolo, Rwantsana, Tshatshu, Nkolonga, Sikhwanqeni, Nqiningana, Bolotwa, Mpotulo, Xonxa, Kundulu, Gqebenya, Matyantya, Macibini, Mckaysnek, Dubeni, Mtsheko, or from Cacadu, Mount Arthur, Makapusi, Jojweni, Vaalbank, Zingquthu, Swartwater, Qoqodala, Tsembeyi, Buffeldorrens, Mgqukhwebe, Bankies, Mhlanga, Macubeni, Guba, Maqubela, Greyspan, Cumakala, Ngqanda to Lady Frere and return either way.
- 7.1.1.2. Lady Frere Taxi Rank (Origin), Cape Town Taxi Rank(Cape Town) (Destination) ecbrcchd0651(30014K4000WB10199034)From Lady Frere Taxi Rank join R396 via Queenstown, join R61 via Tarkastad, Cradock, join N9 via GraafF-Reinet, Aberdeen, or join N6 via Cartcath, Stuttereim, King William's Town, Bisho, East London, join R72 via Port Alfred, Alexandria, or join R61 via Beafort West, join N1 via Lainsburg, Worcester, Wellington, Paarl, Durbanville, Bellville, Milnerton, Kraaifontein, Kuilsriver, Stellenbosch, or join R67 via Whittlesea, Fort Beaufort, Grahamstown, join N2 via Port Elizabeth, Humansdorp, Plettenberg Bay, Knysna, Wilderness, George, Mosselbay, Riversdale, Heidelberg, Swellendam, join R60 via Montagu, or join R318 via Ashton, Villiersdorp, join N2 via Caledon, Cansbaai, Hermanus, Grabouw, Somerset West, Strand, or join R397 via Molteno, Burgersdorp, Bethulie, join R56 via Stynsburg, Middelburg, Hanover, De Aar, Britstown, Upington, Springbok, Malmersbury, Houtbay, Simonstown, or join N9 via Arbedeen, Willowmore, Uniondale, join N12 via Oudshoorn, join R62 via Ladysmith or via Ceres, Wellington, Boland Areas, Khayelitsha, Nyanga, Phillipi, Langa to Cape Town and return either way.
- 7.1.1.3. Lady Frere (Origin), Musina Rural (Destination) ecbrcchd0650(3100BC5100EP10199027)From Lady Frere Taxi Rank join R396 via Queenstown, join N6 via Jamestown, Aliwal North, Rouxville, Smithfield, Reddersburg, Bloemfontein, or join N8 via Kimberley, join N1 via Ventersburg, Kroonstad, or join R26 via Zastron, Wepener, join R702 vis Dewetsdorp, or join R26 via Hobhouse, Tweespruit, join R707 via Senekal, Petrustein, Helbron, Vereeniging, Meyerton, Alberton, Germiston, Boksburg, Benoni, Brakpan, Springs, Kempton Park, Tembisa, Sandton, Randburg, Krugersdorp, Randfontein, Johannesburg, Soweto, Westonaria, Carletonville, Rustenburg, or join R30 via Virginia, Welkom, Odendaalrus, Bothaville, Orkney, Stilfontein, Kleksdorp, Potchestroom, Sasolburg, Sebokeng, Vandebilpark, Lichtenburg, Swartruggens, Pretoria, or join R26 via Hobhouse, Lady Brand, Ficksburg, Fourisburg, Bethlehem, Harrismith, Vrede, Standerton, Ermelo, join N17 via Bethal, Secunda, Middelburg, join N4 via Komatipoort, or join R392 via Dordrecht, Indwe, Cala, join R56 via Elliot, Ugie, Maclear, Mount Fletcher, Matatiele, Kokstad, or join R61 via Cofimvaba, Engcobo, or join R409 via Tsomo, join N2 via Butterworth, Idutywa, Umtata, Tsolo, Qumbu, Kokstad, join R56 via Umzimkulu, Harding, Port Shepstone, Richmond, Durban, Richards Bay, Howick, Escourt, Ladysmith, or via Marikana, Britz, Garankuwa, Mabopane, Themba, Warmbath, Madimolle, Polokwane, Mokopane to Musina and return either way
- 7.1.1.4. Lady Frere (Origin), Durban Metro (Destination) ecbrcchd065(3100BC21004R10046043)From authorized Lady Frere Rank, along unmarked gravel road, along R61 via Cofimvaba to Umtata, along N2 via Port Shepstone to authorized Durban Rank and return.
- 7.1.1.5. Lady Frere (Origin), Johannesburg Other (Johannesburg South) (Destination) ecbrcchd064(3100BC12059J10046042)From authorized Lady Frere Rank, along R396 to Elliot, along R58 via Barkley East to Aliwal North, along N6 to Bloemfontein, along R30 via Theunissen and Orkney to Klerksdorp, along N12 via Potchefstroom to authorized Johannesburg Rank and return.
- 7.1.1.6. Lady Frere (Origin), Johannesburg Other (Johannesburg South) (Destination) ecbrcchd063(3100BC12059J10046041)From authorized Lady Frere Rank, along R396 to Elliot, along R58 via Barkley East to Aliwal North, along N6, join N1 bypassing Bloemfontein via Kroonstad and Vanderbijlpark to authorized Johannesburg Rank and return.
- 7.1.1.7. Lady Frere (Origin), Welkom (Destination) ecbrcchd062(3100BC7100MF10046040)From authorized Lady Frere Rank, along R396 to Elliot, along R58 via Barkley East to Aliwal North, along N6 to Bloemfontein, along R30 via Theunissen to authorized Welkom Rank and return.
- 7.1.1.8. Lady Frere (Origin), Cape Town CBD (City of Cape Town) (Destination) ecbrcchd061(3100BC4209SS10046039)From authorized Lady Frere Rank, along R396 to Queenstown, along R61 via Cradock, join N9 to Aberdeen, along R61 to Beaufort West, along N1 via Laingsburg and Paarl to authorized Cape Town Rank and return.
- 7.1.1.9. Lady Frere (Origin), Cape Town CBD (City of Cape Town) (Destination) ecbrcchd060(3100BC4209SS10046038)From authorized Lady Frere Rank, along R396 to Queenstown, along N6 via Stutterheim, join R346 to King Williams Town, along N2 via Port Elizabeth, Mosselbay and Somerset West to authorized Cape Town Rank and return.
- 7.1.1.1 Lady Frere (Origin), Paarl (Destination) ecbrcchd059(3100BC4100GH10046037)From authorized Lady Frere Rank,

- along R396 to Queenstown, along N6, along R61 via Cradock, join N9 to Aberdeen, along R61 to Beaufort West, along N1 via Laingsburg to authorized Paarl Rank and return.
- 7.1.1.1 Lady Frere (Origin), Mosselbay (Destination) ecbrcchd058(3100BC4100EE10046036)From authorized Lady Frere Rank, along R396 to Queenstown, along N6 via Stutterheim, join R346 to King Williams Town, along N2 via Port Elizabeth and George to authorized Mosselbay Rank and return.
- 7.1.1.1 Lady Frere (Origin), George (Destination) ecbrcchd057(3100BC41006410046035)From authorized Lady Frere Rank, along R396 to Queenstown, along N6 via Stutterheim, join R346 to King Williams Town, along N2 via Grahamstown, Port Elizabeth and Knysna to authorized George Rank and return.
- Lady Frere (Origin), Port Elizabeth (Destination) ecbrcchd056(3100BC3100NP10046034)From authorized Lady Frere Rank, along R396 to Queenstown, along N6 via Stutterheim, join R346 to King Williams Town, along N2 via Grahamstown to authorized Port Elizabeth Rank and return.
- 7.1.1.1 Lady Frere (Origin), Sterkspruit (Destination) ecbrcchd055(3100BC3100K110046033)From authorized Lady Frere Rank, along R396 to Elliot, along R58 via Barkly East, join R392 to authorized Sterkspruit Rank and return.
- 7.1.1.1 Lady Frere (Origin), Umtata (Destination) ecbrcchd054(3100BC3100LI10046032)From authorized Lady Frere Rank, along R396, join unmarked gravel road to R61 via Cofimvaba to authorized Umtata Rank and return.
- 7.1.1.1 Lady Frere (Origin), Cala (Destination) ecbrcchd053(3100BC31002G10046031)From authorized Lady Frere Rank, along R396 to Cala Rank and return.
- 7.1.1.1 Lady Frere (Origin), East London (Destination) ecbrcchd052(3100BC31004U10046030)From authorized Lady Frere Rank, along R396 to Queenstown, along N6, join Northeast Expressway to authorized East London Rank and return.
- 7.1.1.1 Lady Frere (Origin), King Williams Town (Destination) ecbrcchd051(3100BC31009P10046029)From authorized Lady Frere Rank, along R396 to Queenstown, along N6 to Stutterheim, along R346 to authorized King Williams Town Rank and return.
- 7.1.1.1 Lady Frere (Origin), Queenstown (Destination) ecbrcchd050(3100BC3100HT10046028)From authorized Lady Frere Rank, along R396 to authorized Queenstown Rank and return.
- 7.1.1.2 Lady Frere (Origin), Cofimvaba (Destination) ecbrcchd049(3100BC31003910046027)From authorized Lady Frere Rank, along R396, join unmarked gravel road, join R61 to Cofimvaba Rank and return.
- 7.1.1.2 Lady Frere (Origin), Indwe (Destination) ecbrcchd048(3100BC31008I00046026)From authorized Lady Frere Rank, along R396, join secondary road to Indwe Rank and return.
- 7.1.1.2 Lady Frere (Origin), Bolotwa (Destination) ecbrcchd047(3100BC3100NY10046025)From authorized Lady Frere Rank, along R396, join unmarked gravel road to Bolotwa and return.
- 7.1.1.2 Lady Frere (Origin), Askeaton (Emalahleni Rural) (Destination) ecbrcchd046(3100BC320AGP00046024)From authorized Lady Frere Rank, along R396 to Mkapusi, Driver's Drift and Askeaton and return.
- 1) AOECCHLB11359 2) ZIXOLISILE ZWELINJANI 720901566908\$ 1664 ZONE 2, EZIBELENI, QUEENSTOWN, 5326 QUEENSTOWN UNCEDO TAXI ASSOCIATION

4) not available New OL

6)

5) 1 x 15 (Seating) Gazette Number: CHRIS HANI (20 Oct 2015)

- 7.1.) Proposed List of Routes
- 7.1.1.) Minibus taxi-type service
- 7.1.1.1. Queenstown (Origin), Sterkspruit (Destination) ecbrcchd132(3100HT3100K110046144)From authorized Queenstown Rank, along N6 via Jamestown to Aliwal North, along R58, along R392 via Herschel to authorized Sterkspruit Rank and return.
- 7.1.1.2. Queenstown (Origin), Welkom (Destination) ecbrcchd133(3100HT7100MF10046145)From authorized Queenstown Rank, along N6 via Aliwal North to Bloemfontein, along R30 via Theunissen to authorized Welkom Rank and return.
- 7.1.1.3. Queenstown (Origin), Johannesburg Other (Johannesburg South) (Destination) ecbrcchd134(3100HT12059J10046147)From authorized Queenstown Rank, along N6 via Aliwal North and Smithfield. join the N1 and bypass Bloemfontein, along N1 via Kroonstad and the Kroonval Toll Gate to authorized Johannesburg Rank and return.
- 7.1.1.4. Queenstown (Origin), Johannesburg Other (Johannesburg South) (Destination) -

- ecbrcchd135(3100HT12059J10046148)From authorized Queenstown Rank, along N6 via Aliwal North to Bloemfontein, along R30 via Theunissen and Orkney to Klerksdorp, along N12 via Potchefstroom to authorized Johannesburg Rank and return
- 7.1.1.5. Queenstown (Origin), Umtata (Destination) ecbrcchd136(3100HT3100LI10046149)From authorized Queenstown Rank, along N6, along R61, join Tsomo Raod via Nqamakwe to Ndabakazi junction, join N2, join Tsomo Raod via Nqamakwe to Ndabakazi junction, join N2 via Butterworth to authorized Umtata Rank and return.
- 7.1.1.6. Queenstown (Origin), Umtata (Destination) ecbrcchd137(3100HT3100LI10046150)From authorized Queenstown Rank, along N6, along R61 via Cofimvaba and Engcobo to authorized Umtata Rank and return.
- 7.1.1.7. Queenstown (Origin), Durban CBD (Durban Metro) (Destination) ecbrcchd138(3100HT2206LS10046151)From authorized Queenstown Rank, along N6, along R61 via Cofimvaba to Umtata, along N2 via Qumbu and Mount Frere, bypassing Kokstad, along R56 via Umzimkulu and Pietermaritzburg, along N3 to authorized Durban Rank and return.
- 7.1.1.8. Queenstown (Origin), Queenstown (Destination) ecbrcchd108(3100HT3100HT00046119)From authorized Queenstown Rank, along Victoria Road to Mlungisi and return.
- 7.1.1.9. Queenstown (Origin), Ilinge (Queenstown) (Destination) ecbrcchd109(3100HT320AGM00046120)From authorized Queenstown rank, along N6 to Lessyton, Ezibeleni and Ilinge and return.
- 7.1.1.1 Queenstown (Origin), Thornhill (Tsolwana Rural) (Destination) ecbrcchd110(3100HT3200IJ10046121)From authorized Queenstown Rank, along R61 to Thornhill Rank and return.
- 7.1.1.1 Queenstown (Origin), Whittlesea/Sada (Destination) ecbrcchd111(3100HT3100MO00046122)From authorized Queenstown Rank, along N6, join R67 to authorized Whittlesea Rank and return.
- 7.1.1.1 Queenstown (Origin), Cofimvaba (Destination) ecbrcchd112(3100HT31003910046123)From authorized Queenstown Rank, along N6, join R61 to Cofimvaba Rank and return.
- 7.1.1.1 Queenstown (Origin), Butterworth (Destination) ecbrcchd113(3100HT31002F10046124)From authorized Queenstown Rank, along N6, along R61, join Tsomo Raod via Nqamakwe to Ndabakazi junction, join N2 to authorized Butterworth Rank and return.
- 7.1.1.1 Queenstown (Origin), Tarkastad (Destination) ecbrcchd114(3100HT3100KJ10046125)From authorized Queenstown Rank, along R61 to Tarkastad and return.
- 7.1.1.1 Queenstown (Origin), Cradock (Destination) ecbrcchd115(3100HT31003H10046126)From authorized Queenstown Rank, along R61 via Tarkastad to Cradock and return.
- 7.1.1.1 Queenstown (Origin), King Williams Town (Destination) ecbrcchd116(3100HT31009P10046127)From authorized Queenstown Rank, along N6 to Stutterheim, join R346 to authorized King Williams Town Rank and return.
- 7.1.1.1 Queenstown (Origin), Mdantsane (East London) (Destination) ecbrcchd117(3100HT3204IW10046128)From authorized Queenstown Rank, along N6 to Stutterheim, join R346 to King Williams Town, along N2 to authorized Mdantsane Rank and return.
- 7.1.1.1 Queenstown (Origin), East London (Destination) ecbrcchd118(3100HT31004U10046129)From authorized Queenstown Rank, along N6 via Stutterheim, join Northeast Expressway, along Fitzpatrick Road to authorized East London Rank and return
- 7.1.1.1 Queenstown (Origin), Lady Frere (Destination) ecbrcchd119(3100HT3100BC10046130)From authorized Queenstown Rank, along N6, join R396 to authorized Lady Frere Rank and return.
- 7.1.1.2 Queenstown (Origin), Dordrecht (Destination) ecbrcchd120(3100HT31004H10046131)From authorized Queenstown Rank, along R392 to authorized Dordrecht Rank and return.
- 7.1.1.2 Queenstown (Origin), Sterkstroom (Destination) ecbrcchd121(3100HT3100K210046132)From authorized Queenstown Rank, along N6, join R56 to authorized Sterkstroom Rank and return.
- 7.1.1.2 Queenstown (Origin), Steynsburg (Destination) ecbrcchd122(3100HT3100K310046133)From authorized Queenstown Rank, along N6, join R56 via Molteno to authorized Steynsburg Rank and return.
- 7.1.1.2 Queenstown (Origin), Burgersdorp (Destination) ecbrcchd123(3100HT31002C10046134)From authorized Queenstown Rank, along N6, join R56 to Molteno, along R397 to authorized Burgersdorp Rank and return.
- 7.1.1.2 Queenstown (Origin), Port Elizabeth (Destination) ecbrcchd124(3100HT3100NP10046135)From authorized Queenstown Rank, along N6 to R61, along R61 to R67, along R67 via Whittlesea, join N2 via Grahamstown to authorized Port Elizabeth Rank and return.

- 7.1.1.2 Queenstown (Origin), George (Destination) ecbrcchd125(3100HT41006410046136)From authorized Queenstown Rank, along N6 to R61, along R61 to R67, along R67 via Whittlesea, join N2 via Grahamstown, Port Elizabeth and Knysna to authorized George Rank and return.
- 7.1.1.2 Queenstown (Origin), George (Destination) ecbrcchd126(3100HT41006410046137)From authorized Queenstown Rank, along N6, along R61 via Cradock, join N9, along N9 via Graaff Reinet and Uniondale, join N12, along N12 to authorized George Rank and return.
- 7.1.1.2 Queenstown (Origin), Mosselbay (Destination) ecbrcchd127(3100HT4100EE10046139)From authorized Queenstown Rank, along N6 to R61, along R61 to R67, along R67 via Whittlesea, join N2 via Grahamstown, Port Elizabeth and George to authorized Mosselbay Rank and return.
- 7.1.1.2 Queenstown (Origin), Mosselbay (Destination) ecbrcchd128(3100HT4100EE10046140)From authorized Queenstown Rank, along N6, along R61 via Cradock, join N9, along N9 via Graaff Reinet and Uniondale, join N12, along N12 to George, along N2 to authorized Mosselbay Rank and return.
- 7.1.1.2 Queenstown (Origin), Cape Town CBD (City of Cape Town) (Destination) ecbrcchd129(3100HT4209SS10046141)From authorized Queenstown Rank, along N6, join R61, join R67 via Whittlesea, join N2 via Grahamstown and Somerset West to authorized Cape Town Rank and return.
- 7.1.1.3 Queenstown (Origin), Cape Town CBD (City of Cape Town) (Destination) ecbrcchd130(3100HT4209SS10046142)From authorized Queenstown Rank, along N6, join R61 via Cradock, join N9 via Graaff-Reinet and Uniondale, join N12 to Geoge, along N2 via Mossel Bay and Somerset West to authorized Cape Town Rank and return.
- 7.1.1.3 Queenstown (Origin), Cape Town CBD (City of Cape Town) (Destination) ecbrcchd131(3100HT4209SS10046143)From authorized Queenstown Rank, along N6, join R61 via Cradock, join N9 to Aberdeen, along R61 to Beaufort West, along N1 via Laingsburg and Paarl to authorized Cape Town Rank and return.

1) AOECCHLB11360 2) M Ganya 5102245608087

3) P.O.Box 1396, Queenstown, Queenstown, 5365 Ntabethemba Taxi Association

4) not available New OL

5) 1 x 13 (Seating)

6)

- 7.1.) Proposed List of Routes
- 7.1.1.) Minibus taxi-type service
- 7.1.1.1. Thornhill (Tsolwana Rural) (Origin), Thornhill (Tsolwana Rural) (Destination) ecbrcchd098(3200IJ3200IJ00046087)From the 11-interlinked villages within Ntabathemba, along unmarked gravel roads to Thornhill Rank and return.
- 7.1.1.2. Thornhill (Tsolwana Rural) (Origin), Johannesburg Other (Johannesburg South) (Destination) ecbrcchd106(3200IJ12059J10046117)From authorized Thornhill Rank, along R61 to Queenstown, along N6 via Aliwal North, join N1 bypassing Bloemfontein via Kroonstad and Vanderbijlpark to authorized Johannesburg Rank and return.
- 7.1.1.3. Thornhill (Tsolwana Rural) (Origin), Johannesburg Other (Johannesburg South) (Destination) ecbrcchd107(3200IJ12059J10046118)From authorized Thornhill Rank, along R61 to Queenstown, along N6 via Aliwal North to Rouxville, along R26 via Wepener, Bethlehem, Frankfort, Vanderbijlpark and Vereeniging to authorized Johannesburg Rank and return.
- 7.1.1.4. Thornhill (Tsolwana Rural) (Origin), Queenstown (Destination) ecbrcchd099(3200IJ3100HT10046108)From the 11-interlinked villages within Ntabathemba to Thornhill Rank, along R61 to authorized Queenstown Rank and return.
- 7.1.1.5. Thornhill (Tsolwana Rural) (Origin), Queenstown (Destination) ecbrcchd100(3200IJ3100HT10046109)From Thornhill Rank, along R61 to authorized Queenstown Rank and return.
- 7.1.1.6. Thornhill (Tsolwana Rural) (Origin), Port Elizabeth (Destination) ecbrcchd101(3200IJ3100NP10046110)From authorized Thornhill Rank, along R61 to R67, along R67 via Whittlesea and Fort Beaufort, join N2 via Grahamstown to authorized Port Elizabeth Rank and return.
- 7.1.1.7. Thornhill (Tsolwana Rural) (Origin), Ceres (Destination) ecbrcchd102(3200IJ41003010046112)From authorized Thornhill Rank, along R61 via Cradock, join N9 to Aberdeen, along R61 to Beaufort West, along N1 via Laingsburg and Touwsriver, join R46 to authorized Ceres Rank and return.
- 7.1.1.8. Thornhill (Tsolwana Rural) (Origin), Cape Town CBD (City of Cape Town) (Destination) ecbrcchd103(3200IJ4209SS10046113)From authorized Thornhill Rank, along R61 via Cradock, join N9 to Aberdeen, along R61 to Beaufort West, along N1 via Laingsburg and Paarl, join R300, join N2 to authorized Cape Town Rank and return.

- 7.1.1.9. Thornhill (Tsolwana Rural) (Origin), Sterkspruit AA (Senqu Rural) (Destination) ecbrcchd104(3200IJ3202M910046114)From authorized Thornhill Rank, along R61 to Queenstown, along N6 via Jamestown to Aliwal North, along R58, along R392 via Herschel to authorized Sterkspruit Rank and return.
- 7.1.1.1 Thornhill (Tsolwana Rural) (Origin), Germiston (Destination) ecbrcchd105(3200IJ11006610046116)From authorized Thornhill Rank, along R61 to Queenstown, along N6 via Aliwal North to Rouxville, along R26 via Wepener, Bethlehem, Frankfort, Vanderbijlpark, Vereeniging and Alberton to authorized Germiston Rank and return.
- 7.1.1.1 Ntabethemba (Origin), Durban Taxi Rank (Destination) ecbrcchd1013(3001DV20018410207971)From Thornhill taxi rank along R61 to Queenstown,Engcobo,Umtata, join N2 to Qumbu, Kokstad,Portshepstone, to Durban or Queenstown join R396 or join R3923 via Ladyfrere to Maclear, join R56 to Matatiele, Kokstad join N2 to Durban and return on the same route
- 7.1.1.1 Ntabethemba (Origin), East London Taxi Rank (Destination) ecbrcchcd1011(3001DV30012M10207967)From Thornhill taxi rank along R61 to Queenstown join N6 to Cathcart, Stutterheim to East London or Join R346 to Kingwilliamstown, to EastLondon and return on the same route
- 7.1.1.1 Ntabethemba (Origin), Thabazimbi (Destination) ecbrcchd1010(3001DV5100KO10207962)From Thornhill taxi rank along R61 to Queenstown along N6 to Aliwal North, join N1 to Bloemfontein join R30 to Welkom, Klerksdorp, Rustenberg, join R570 to Thabazimbi and return on the same route.
- 7.1.1.1 Ntabethemba (Origin), Kimberley Taxi Rank (Destination) ecbrcchd1012(3001DV90011V10207970)From Thornhill taxi rank along R61 to Queenstown join R6 to Aliwal North, Bloemfontein join r64 to Boshof, Kimberly and return on the same route.
- 7.1.1.1 Ntabethemba (Origin), MESSINA TAXI RANK (Destination) ecbrcchd1016(3001DV5001CQ10207975)From Thornhill taxi rank along R61 to Queenstown along N6 to Aliwal North, join N1 bypass Bloemfontein join R30 to Klerksdorp. Join N12 to Carltonville, join N1 to Johannesburg to Pretoria, Pietersburg to Messina or join R103 to Warden, join R546 to Standerton, join R547 to Witbank, join N4 to Pretoria join N1 to Messina and return on the same route.
- 7.1.1.1 Ntabethemba (Origin), Bloemfontein (Destination) ecbrcchd1015(3001DV71001G10207974)From Thornhill taxi rank join R61 to Queenstown along N6 to Jamestown ,Aliwal North, Smithfield,Redderburg to Bloemfontein and return on the same route
- 7.1.1.1 Ntabethemba (Origin), Port Alfred (Destination) ecbrcchd1014(3001DV3100HC10207973)From Thornhill taxi rank along R61 tp Queenstown join N6 to Stutterhem, East London join R75 to Port Alfred, and return on the same route.
- 1) AOECCHLB11363 2) MP NGCOBONDWANA 6403245284088) HOUSE 305, OLD LOCATION, DORDRECHT, 5435 2 Dordrecht Taxi Association

4) not available New OL 5) 1 x 15 (Seating)

- 7.1.) Proposed List of Routes
- 7.1.1.) Minibus taxi-type service
- 7.1.1.1. Dordrecht (Origin), Langa (Ndabeni) (Destination) ecbrcchd265(31004H1000Z310056060)From Dordrecht Taxi Rank,right into Grey Street, along R392, along R396 to Queenstown, then along R61 to Cradock, along N10 to Addo Road, along N2 through Port Elizabeth, Mossel Bay, Somerset West to Cape Town, Langa Taxi Rank and return.
- 7.1.1.2. Dordrecht (Origin), Johannesburg Taxi Rank (Destination) ecbrcchd264(31004H1000Z310056059)From Dordrecht Taxi Rank, left into Grey Street to 3-way stop, left into R56 to Gimbar Bridge, join N6 through Jamestown and Reddersburg to Bloemfontein, join the N1, then the R30 through Virginia, Welkom, Bothaville, Orkney and Klerksdorp, then along the N12 hrough Potchefstroom to Johannesburg Taxi Rank as per agreement. Option to return to Dordrecht or to continue via the N1 to Pretoria Taxi Rank as per agreement and return to Dordrecht.
- 7.1.1.3. Dordrecht (Origin), Langa (Ndabeni) (Destination) ecbrcchd263(31004H1000Z310056051)From Dordrecht Taxi Rank, left into Grey Street to 3-way stop, left into R56 through Molteno to Middleburg, along R398 to N1 turn-off, along N1 through Richmond, Three Sisters, Worcester and Paarl to Cape Town, Langa Taxi Rank and Return
- 7.1.1.4. Dordrecht (Origin), Dordrecht (Destination) ecbrcchd262(31004H31004H00056048)From Dordrecht Taxi Rank along Grey Street, right into Church Street to Sinako Location and return
- 7.1.1.5. Dordrecht (Origin), Dordrecht (Destination) ecbrcchd261(31004H31004H00056047)From Dordrecht Taxi Rank, along Grey Street, which bacomes R392, left into R64 to the farms and return
- 7.1.1.6. Dordrecht (Origin), Dordrecht (Destination) ecbrcchd260(31004H31004H00056045)Return from Mhlanga to R392, right along R392, right into the R64 to Rossouw demarcated stops and return to Dordrecht

7.1.1.7. Dordrecht (Origin), Dordrecht (Destination) - ecbrcchd259(31004H31004H00056044)From Dordrecht Taxi Rank, left into Grey Street, which becomes R392 to Mhlanga turn-off, right along unmarked gravel road for about 5KM to Mhlanga demarcated stops. Option to pick up passengers and return to Dordrecht or to only set down passengers and then continue to Rossouw as per Rossouw route

1) AOECCHLB11364 2) MK DIKANA 7601015555087

 Hlekanistraat 21, Lingelihle, Cradock, 5880 Cradock Uncedo Service Taxi Association

4) not available

New OI

5) 1 x 14 (Seating)

6)

- 7.1.) Proposed List of Routes
- 7.1.1.) Minibus taxi-type service
- 7.1.1.1. Cradock (Origin), Cradock (Destination) ecbrcwd064(31003H31003H00045368)From Beeren Str taxi rank into Church Str into Stockenstroom Str into Hospital Str (N1, Port Elizabeth Rd) onto R61 (Qeenstown Rd) into Main Str, Michausdal into Kudu Str into Steenbok Str into Sharon Str into Bantom Str over to Eluxolweni Str into Ernest Tali Rd and U-turn straight up Ernest Tali Str into Ntenetyana Str into Sikulu Str, U-turn at the junction of Sikulu Str straight back to Sikulu Str into Ntenetyana Str into Kwezi Str into Siyabulela Str into Sikula Str into Stockenstroom Str into Market Str into Adderley Str into Victoria Str up to Beeren Str taxi rank.
- 7.1.1.2. Cradock (Origin), Cradock (Destination) ecbrcwd063(31003H31003H00045367)From Sikulu and Eluxolweni junction into Sikulu Str, into Ntenetyana Str into Ernest Tali Str into Eluxolweni Str into Bantom Str, Michausdal; turn into Main Str onto R61 road; turn into Hospital Str into Voortrekker rd into Adderley Str into Victoria Str into Beeren Str taxi rank and return via the same route.
- 7.1.1.3. Cradock (Origin), Khayelitsha (Khayelitsha) (Destination) ecbrcwd073(31003H4200P910045430)From Eluxolweni Str taxi rank into Eluxolweni Str onto N10 join R61 to Goedhals Square taxi rank, Graaff-Reinet (pick up & drop off), join N9 pass Aberdeen, proceed via Beaufort West, join the N1 via Laingsburg, Worcester, to Trek taxi rank, Khayelitsha, Cape Town (pick up & drop off) and return via the same route.
- 7.1.1.4. Cradock (Origin), Queenstown (Destination) ecbrcwd065(31003H3100HT10045369)From Eluxolweni Str taxi rank into Eluxolweni str onto N1 turn onto R61 via Main Str,Tarka Garage, Tarkastad (pick up & drop off) proceed to Komani Str taxi rank, Queenstown (pick up & drop off) and return via the same route.
- 7.1.1.5. Cradock (Origin), East London Taxi Rank (Destination) ecbrcwd066(31003H30012M10045423)From Eluxolweni Str taxi rank into Eluxolweni str onto N10 then onto R63 via Bedford, Adelaide, Fort Beaufort, Alice, Middledrift proceed to Dimbaza Shopping Centre (pick Up & drop off) proceed to Uncedo taxi rank in Buffalo Str, King William's Town (pick up & drop off) and proceed to Uncedo taxi rank in Buffalo Str, East London (pick up & drop off) and return via the same route.
- 7.1.1.6. Cradock (Origin), Siwalala Taxi Rank (Destination) ecbrcwd067(31003H30014I10045424)From Eluxolweni Str taxi rank, into Eluxolweni Str onto N10 then onto R61 via Tarkastad, Queenstown, Cofimvaba, Tsomo, Ngqamakwe onto N2 via Idutywa to Madeira taxi rank, Umtata (pick up & drop off) and return via the same route.
- 7.1.1.7. Cradock (Origin), Port Elizabeth (Destination) ecbrcwd068(31003H3100NP10045425)From Eluxolweni Str taxi rank, into Eluxolweni Str onto N10, pass Cookhouse, Middleton, Paterson then join N2 pass Motherwell to Njoli Square taxi rank, Kwazakhele, Port Elizabeth (pick up & drop off) and return via the same route.
 - Or From Eluxolweni Str taxi rank, into Eluxolweni Str onto N10, pass Cookhouse, Middleton, Paterson then join N2 onto M4 into Strand Str to Norwich taxi rank, Port Elizabeth (pick up & drop off) and return via the same route.
- 7.1.1.8. Cradock (Origin), Graaff-Reinet (Destination) ecbrcwd069(31003H31006B10045426)From Eluxolweni Str taxi rank, into Eluxolweni Str onto N10 and join R32 pass Baroda and Fish River to Middelburg, opposite Post Office (pick up & drop off) U-turn and onto the R32 to Goedhals Square taxi rank, Graaff-Reinet (pick up & drop off) and return via the same route.
- 7.1.1.9. Cradock (Origin), Steynsburg (Destination) ecbrcwd070(31003H3100K310045427)From Eluxolweni Str taxi rank join the R390 to Hofmeyr, opposite the Post Office, Main Str (pick up & drop off) proceed to Niel Str taxi rank, Steynsburg (pick up & drop off) and ruturn via the same route.
- 7.1.1.1 Cradock (Origin), Somerset East (Destination) ecbrcwd071(31003H3100JI10045428)From Eluxolweni Str taxi rank onto N10 to Cookhouse taxi rank (pick up & drop off) onto R63 to Charles Str taxi rank, Somerset East (pick up & drop off) and return via the same route.
- 7.1.1.1 Cradock (Origin), George (Destination) ecbrcwd072(31003H41006410045429)From Eluxolweni Str taxi rank into Eluxolweni Str onto N10 join R61 to Goedhals Square taxi rank, Graaff-Reinet (pick up & drop off), join N9 pass

Aberdeen, Willowmore, Uniondale to Uncedo taxi rank at Cradock Str, George (pick up & drop off) and return via the same route.

1) AOECCHLB11365 2) SHEPHERD SHIBA 7307236038081

3) P.O. BOX 4, ENGCOBO, ENGCOBO, 5050 United Engcobo Taxi Association

4) not available

New OL

5) 1 x 13 (Seating)

6)

Gazette Number: CHRIS HANI (20 Oct 2015)

- 7.1.) Proposed List of Routes
- 7.1.1.) Minibus taxi-type service
- 7.1.1.1. Engcobo (Origin), Bizana (Destination) ecbrcchd241(31005D31001F10047013)From Ngcobo taxi rank join R61 to Umthatha Lebode, Ngqeleni, Port St Johns, Flagstaff, Bizana and return
- 7.1.1.2. Engcobo (Origin), Cape Town CBD (City of Cape Town) (Destination) ecbrcchd240(31005D4209SS10047012)From Ngcobo taxi rank join R61 to Umthatha via Mqanduli, join N2 to Idutywa, Butterworth, East London, King Williams'town, Grahamstown, Port Elizabeth, Cape Town and return.
- 7.1.1.3. Engcobo (Origin), Paarl (Destination) ecbrcchd239(31005D4100GH10047011)From Ngcobo taxi rank join R61 to Tsomo, Cofimyaba, Queenstown, Tarkatad, Cradock, Graafreinet, Arbedeen, Beaufort West, Lynsburg, Toiseriver, Wocester, Paarl and return
- 7.1.1.4. Engcobo (Origin), Kokstad (Destination) ecbrcchd238(31005D21009Z10047010)Passengers and their personal effects from Ngcobo join R61 to Umthatha join N2 to Tsolo, Qumbu, Mt'Frere, Mt' Ayliff, Kokstad, Mgababa and return
- 7.1.1.5. Engcobo (Origin), JOHANNESBURG PARK CITY MAIN TAXI RANK (Destination) ecbrcchd2442(31005D1001S010200559)From Engcobo via Elliot, Barkly East, Lady Grey, Sterkspruit, Zastron, Wepener, Hobhouse, Tweespruit, Verkeerdevlei, join N1 via Lady Brand, Clocolan, Wellington, Senekal, Heilbron, Sasolburg, Vereeniging, Natalspruit, Germiston, Voslorus, Daveyton, Witbank or via Indwe, Dordrecht, Jamestown, Aliwal North, Rouxville, Smithfield, Redersburg, Bloemfontein, join N1 via Wynburg, Ventersburg, Kroonstad, Pretoria, Polokwane, or via Brandfort, Theunissen, Welkom, Virginia, Orkney, Klerksdorp, Ventersdorp, Rustenburg, Northern, Thabazimbi, Liphalele, or via Parys, Fochville Carletonville to Johannesburg and return either way
- 7.1.1.6. Engcobo (Origin), Cape Town Taxi Rank(Cape Town) (Destination) ecbrcchd2441(31005D4000WB10200558)From Engcobo Taxi Rank via Tsomo, Cofimvaba, Queenstown, take R61 via Tarkastad, Cradock join Graaff-Reinet, Aberdeen, Bloemfontein, Leeu-Gamka, Laingsburg, Toiseriver, Worcester, Paarl take N6 via Cathcart, Stutterheim, King William's Town, East London, Port Alfred, Alexandria, or join R67 via Whittlesea, Fort Beaufort, Grahamstown, join N2 via Port Elizabeth, Humansdorp, Plettenberg bay, Knysna, Wilderness, George, Mosselbay, Riversdale, Heideberg, Swellendam via Montagu or join R72 via Durbanville, Bellville, Milnerton, Kraaifontein, Kuilsriver, Stellenbosch join N2 via Caledon, Campsbay, Grabouw, Somerset west, Strand or join R397 via Molteno, Burgersdorp, Bethuli, Steynsberg, Middleburg or join N9 via Willowmore, Uniondale join N12 via Oudtshoorn, join R62 via Ladysmith, via Ceres, Wellington, Boland area, Khayelitsha, Nyanga, Phillipi, Langa to Cape Town and return either way.
- 7.1.1.7. Engcobo (Origin), Durban Taxi Rank (Destination) ecbrcchd2440(31005D20018410200557)From Engcobo Taxi Rang towards Mqanduli via Idutywa, Port St Johns, Lusikisiki, Flagstaff, Bizana, Port Edward or via Bulwa, Underberg, Bethlehem, Villiers, Standerton or towards Umtata via Tsolo Qumbu, Mount Frere, Mount Ayliff, Kokstad, Umzimkulu, Ixopo, Pietermaritzburg or via Portshepston to Durban and return either way.
- 7.1.1.8. Engcobo (Origin), Welkom (Via Point 1), Rustenburg (Via Point 2), Klerksdorp (Destination) ecbrcchd244(31005D61009S10047016)From Ngcobo taxi rank join R30 to Welkom, Rusternburg, Klerksdorp and return on the same route
- 7.1.1.9. Engcobo (Origin), Pietermaritzburg (PMB/Msunduzi) (Destination) ecbrcchd243(31005D22068T10047015)From Ngcobo taxi rank join R61 to Umthatha join N2 to Umzimkhulu join R56 to Matatiele, Mt'Fletcher, Ixhopo, Richmond, Pietermaritzburg and return
- Engcobo (Origin), Pretoria (Destination) ecbrcchd242(31005D1100HM10047014)From Ngcobo taxi rank join N1 to 7.1.1.1 Bloemfontein, Germiston, Johannesburg, Pretoria and return.

1) AOECCHLB113652) XOLO DARYN LALO 8209215335083 3) 30 ROSS STREET, WHITTLESESA, WHITTLESEA,

5360 WHITTLESEA UNCEDO SERVICE TAXI ASSOCIATION

4) not available New OL 5) 1 x 15 (Seating)

6)

- 7.1.) Proposed List of Routes
- 7.1.1.) Minibus taxi-type service
- 7.1.1.1. Whittlesea (Uncedo) (Origin), King Williams Town (Destination) ecbrccd512(3001DU31009P10138505)From authorized Whittlesea rank, along R67 join R345 towards Carthcart turn right and join N6 towards Stutterheim turn right and join R346 to authorized King William's Town rank ONLY off-loading passengers on demarcated taxi stops WITHOUT loading enroute to the destination and return the same route backwards
- 7.1.1.2. Whittlesea (Uncedo) (Origin), Queenstown Taxi Rank (Destination) ecbrccd511(30012K3100M000138503)From authorized Whittlesea rank joining R61 to authorized Queenstown rank off-loading and loading passengers on designated taxi stops enroute to the destination and return the same route backwards WITHOUT Loading enroute.
- 7.1.1.3. Whittlesea/Sada (Origin), PARK CITY MAIN TAXI RANK (Johannesburg) (Destination) ecbrcch510(3100MO1000Z710138491)From authorized whittlesea rank along R67 join R61 towards Queenstown and join N6 towards James town, Alwal North, Rouxville,Smithfield, Reddersburg, bypass Bloemfontein join N1 towards Kroonstad to authorized rank in Johannesburg ONL off-loading WITHOUT loadind enroute and return the same rooute backwards
- 7.1.1.4. Whittlesea/Sada (Origin), Whittlesea/Sada (Destination) ecbrcchd215(3100MO3100MO00046238)From authorized Whittlesea Rank, along R67 to Sada and Ekuphumleni and return.
- 7.1.1.5. Whittlesea/Sada (Origin), Cape Town CBD (City of Cape Town) (Destination) ecbrcchd223(3100MO4209SS10046246)From authorized Whittlesea Rank, along R67, join R61 via Cradock, join N9, along N9 via Graaff Reinet and Uniondale, join N12 towards George, join N2 towards Mosselbay, Somerset West to authorized Cape Town Rank ONLY off-loading on demarcated taxi stops WITHOUT loading and return the same route backwards.
- 7.1.1.6. Whittlesea/Sada (Origin), Umtata (Destination) ecbrcchd224(3100MO3100LI10046247)From authorized Whittlesea Rank, along R67, join R345 to Cathcart, join R351, along R61, join Tsomo Raod via Nqamakwe to Ndabakazi junction, join N2, join Tsomo Raod via Nqamakwe to Ndabakazi junction, join N2 via Butterworth to authorized Umtata Rank and return.
- 7.1.1.7. Whittlesea/Sada (Origin), Umtata (Destination) ecbrcchd225(3100MO3100LI10046248)From authorized Whittlesea Rank, along R67, join R345 to Cathcart, along R351, join R61 via Engcobo to authorized Umtata Rank and return.
- 7.1.1.8. Whittlesea/Sada (Origin), Lady Frere (Destination) ecbrcchd216(3100MO3100BC10046239)From authorized Whittlesea Rank, along R67, join R61 to Queenstown, along R396 to authorized Lady Frere Rank and return.
- 7.1.1.9. Whittlesea (Hewu) (Origin), Durban Taxi Rank (Destination) ecbrccd501(3001DS20018410201386)From Whittlesea Taxi Rank join R66 via Queenstown, join R392 via Dordrecht, Maclear, Tsolo, join N2, join R61 via Cofimvaba, Engcobo, Umtata, Tsomo, Ngqamakwe, Ndabakazi, join N2 via Butterworth, Idutywa, Tsolo, Qumbu, Mount Frere, Mount Ayliff, Kokstad, join R56 via UMzimkhulu, Harding, Port Shepstone, Umzinto, Ixopo, Amanzimtoti, Isipingo, Umlazi, via Richmond, Pietermaritzburg to Durban and return either way on the same routes.
- 7.1.1.1 Whittlesea (Hewu) (Origin), MESSINA TAXI RANK (Destination) ecbrccd502(3001DS5001CQ10201387)From Whittlesea Taxi Rank join R67 via Queenstown, join N6 via Jamestown, Aliwal North, Rouxville, Smithfield, Reddersburg, Bloemfontein, join N1 via Ventersburg, Kroonstad or join R26 via Zastron, Wepener, join R702 via Dewetsdorp, or via Branford, Theunissen, join R30 via Virginia, Welkom, Odendaalsrus, Bothaville, Orkney, Stilfontein, Klerksdorp, Ventersdorp, Rustenburg or via Potchefstroom, Sasolburg, Sebokeng, Vandebylpark, Lichtenburg, Swartruggens, or take R26 via Hobhouse, Ladybrand, Ficksburg, Fouriesburg, Bethlehem, Harrismith, Vrede, Standerton, Ermelo, take N17 via Batplas, Barberton, Bethal, Secunda, join R35 via Middelburg, Nelspruit, or join R26 via Hobhouse, Tweespruit, join R707 via Senekal, Petrustein, Helbron, Vereeniging, Meyerton, Alberton, Germiston, Boksburg, Benoni, Brakpan, Springs, Kempton Park, Tembisa, Sandton, Randburg, Krugersdorp, Roodepoort, Randfontein, Johannesburg, Soweto, Westonaria, Carletonville, Rustenburg, Marikana, Britz, Garankuwa, Mabopane, Themba, Wambath, Modimolle, Polokwane to Musina and return either way on the same route.
- 7.1.1.1 Whittlesea (Hewu) (Origin), Cape Town Taxi Rank(Cape Town) (Destination) ecbrccd503(3001DS4000WB10201388)From Whittlesea Taxi Rank via Queenstown join R61 via Tarkastad, Cradock,
 join N9 via Graaff-Reinet, Aberdeen, turn right and join R61 via Beaufort West, join N1 via Laingsburg, Worcester,
 Wellington, Paarl, Durbanville, Milnerton, Kraaifontein, Kuilsriver, Stellenbosch, or via Fort Beaufort, Grahamstown join
 N2 via Port Elizabeth, Humansdorp, Plettenbergbay, Knysna, Wilderness, George, Mosselbay, Riversdale, Heidelberg,
 Swellendam, join R318 via Montagu, Robertson, Ashton, Villersdorp, Caledon, join N2 via Cansbaai, Hermanus,
 Grabouw, Somerset West, Strand, Ceres, Wellington, Boland Areas, Khayelitsha, Nyanga, Phillipi, Langa or join R397 via
 Molteno, Burgersdorp, Bethuli, join N1 via Richmond, Middleburg join N10 via Hannover, join N1 via Richmond, De Aar,
 Beaufort West to Cape Town and return either way on the same route.
- 7.1.1.1 Whittlesea/Sada (Origin), Butterworth (Destination) ecbrcchd217(3100MO31002F10046240)From authorized Whittlesea Rank, along R67, join R345 to Cathcart, along R351, join R61 via Tsomo and Nqamakwe, join N2 to authorized Butterworth Rank and return.

- 7.1.1.1 Whittlesea/Sada (Origin), East London (Destination) ecbrcchd218(3100MO31004U10046241)From authorized Whittlesea Rank, along R67, join R345 to Cathcart, along N6, join Northeast Expressway to authorized East London Rank and return.
- 7.1.1.1 Whittlesea/Sada (Origin), Fort Beaufort (Destination) ecbrcchd219(3100MO31005Q10046242)From authorized Whittlesea Rank, along R67 to authorized Fort Beaufort Rank and return.
- 7.1.1.1 Whittlesea/Sada (Origin), Grahamstown (Destination) ecbrcchd220(3100MO31006E10046243)From authorized Whittlesea Rank, along R67 via Fort Beaufort, join N2 to authorized Grahamstown Rank and return.
- 7.1.1.1 Whittlesea/Sada (Origin), George (Destination) ecbrcchd222(3100MO41006410046244)From authorized Whittlesea Rank, along R67, join R61 via Cradock, join N9, along N9 via Graaff Reinet and Uniondale, join N12, along N12 to authorized George Rank and return.
- 7.1.1.1 Whittlesea/Sada (Origin), George (Destination) ecbrcchd221(3100MO41006410046245)From authorized Whittlesea Rank, along R67 via Fort Beaufort, join N2 via Grahamstown, Port Elizabeth and Knysna to authorized George Rank and return

1) AOECCHLB11365 2) Z. SONDLO 7604046552081

 P.O. BOX 4, ENGCOBO, ENGCOBO, 5050 United Engcobo Taxi Association

4) not available New OL

5) 1 x 15 (Seating)

6)

- 7.1.) Proposed List of Routes
- 7.1.1.) Minibus taxi-type service
- 7.1.1.1. Engcobo (Origin), Welkom (Via Point 1), Rustenburg (Via Point 2), Klerksdorp (Destination) ecbrcchd244(31005D61009S10047016)From Ngcobo taxi rank join R30 to Welkom, Rusternburg, Klerksdorp and return on the same route
- 7.1.1.2. Engcobo (Origin), Pietermaritzburg (PMB/Msunduzi) (Destination) ecbrcchd243(31005D22068T10047015)From Ngcobo taxi rank join R61 to Umthatha join N2 to Umzimkhulu join R56 to Matatiele, Mt'Fletcher, Ixhopo, Richmond, Pietermaritzburg and return
- 7.1.1.3. Engcobo (Origin), Pretoria (Destination) ecbrcchd242(31005D1100HM10047014)From Ngcobo taxi rank join N1 to Bloemfontein, Germiston, Johannesburg, Pretoria and return.
- 7.1.1.4. Engcobo (Origin), Bizana (Destination) ecbrcchd241(31005D31001F10047013)From Ngcobo taxi rank join R61 to Umthatha Lebode, Ngqeleni, Port St Johns, Flagstaff, Bizana and return
- 7.1.1.5. Engcobo (Origin), Cape Town CBD (City of Cape Town) (Destination) ecbrcchd240(31005D4209SS10047012)From Ngcobo taxi rank join R61 to Umthatha via Mqanduli, join N2 to Idutywa, Butterworth, East London, King Williams'town, Grahamstown, Port Elizabeth, Cape Town and return.
- 7.1.1.6. Engcobo (Origin), Paarl (Destination) ecbrcchd239(31005D4100GH10047011)From Ngcobo taxi rank join R61 to Tsomo, Cofimvaba, Queenstown, Tarkatad, Cradock, Graafreinet, Arbedeen, Beaufort West, Lynsburg, Toiseriver, Wocester, Paarl and return
- 7.1.1.7. Engcobo (Origin), Kokstad (Destination) ecbrcchd238(31005D21009Z10047010)Passengers and their personal effects from Ngcobo join R61 to Umthatha join N2 to Tsolo, Qumbu, Mt'Frere, Mt' Ayliff, Kokstad, Mgababa and return
- 7.1.1.8. Engcobo (Origin), Durban Taxi Rank (Destination) ecbrcchd2440(31005D20018410200557)From Engcobo Taxi Rang towards Mqanduli via Idutywa, Port St Johns, Lusikisiki, Flagstaff, Bizana, Port Edward or via Bulwa, Underberg, Bethlehem, Villiers, Standerton or towards Umtata via Tsolo Qumbu, Mount Frere, Mount Ayliff, Kokstad, Umzimkulu, Ixopo, Pietermaritzburg or via Portshepston to Durban and return either way.
- 7.1.1.9. Engcobo (Origin), Cape Town Taxi Rank(Cape Town) (Destination) ecbrcchd2441(31005D4000WB10200558)From Engcobo Taxi Rank via Tsomo, Cofimvaba, Queenstown, take R61 via Tarkastad, Cradock join Graaff-Reinet, Aberdeen, Bloemfontein, Leeu-Gamka, Laingsburg, Toiseriver, Worcester, Paarl take N6 via Cathcart, Stutterheim, King William's Town, East London, Port Alfred, Alexandria, or join R67 via Whittlesea, Fort Beaufort, Grahamstown, join N2 via Port Elizabeth, Humansdorp, Plettenberg bay, Knysna, Wilderness, George, Mosselbay, Riversdale, Heideberg, Swellendam via Montagu or join R72 via Durbanville, Bellville, Milnerton, Kraaifontein, Kuilsriver, Stellenbosch join N2 via Caledon, Campsbay, Grabouw, Somerset west, Strand or join R397 via Molteno, Burgersdorp, Bethuli, Steynsberg, Middleburg or join N9 via Willowmore, Uniondale join N12 via Oudtshoorn, join R62 via Ladysmith, via Ceres, Wellington, Boland area, Khayelitsha, Nyanga, Phillipi, Langa to Cape Town and return either way.
- 7.1.1.1 Engcobo (Origin), JOHANNESBURG PARK CITY MAIN TAXI RANK (Destination) -

ecbrcchd2442(31005D1001S010200559)From Engcobo via Elliot, Barkly East, Lady Grey, Sterkspruit, Zastron, Wepener, Hobhouse, Tweespruit, Verkeerdevlei, join N1 via Lady Brand, Clocolan, Wellington, Senekal, Heilbron, Sasolburg, Vereeniging, Natalspruit, Germiston, Voslorus, Daveyton, Witbank or via Indwe, Dordrecht, Jamestown, Aliwal North, Rouxville, Smithfield, Redersburg, Bloemfontein, join N1 via Wynburg, Ventersburg, Kroonstad, Pretoria, Polokwane, or via Brandfort, Theunissen, Welkom, Virginia, Orkney, Klerksdorp, Ventersdorp, Rustenburg, Northern, Thabazimbi, Liphalele, or via Parys, Fochville Carletonville to Johannesburg and return either way

1) AOECCHLB11365 2) ZAMIKAYA JOSEPH MALILWANA 9 6206155800185 3) P.O.BOX 9405, QUEENSTOWN, EASTERN CAPE, 5320 Vaalbank Taxi Association

4) not available New OL

5) 1 x 21 (Seating)
Gazette Number: CHRIS HANI (20 Oct 2015)

7.1.) Proposed List of Routes

- 7.1.1.) Minibus taxi-type service
- 7.1.1.1. Queenstown (Origin), Cofimvaba (Destination) ecbrcchd112(3100HT31003910046123)From authorized Queenstown Rank, along N6, join R61 to Cofimvaba Rank and return.
- 7.1.1.2. Queenstown (Origin), Butterworth (Destination) ecbrcchd113(3100HT31002F10046124)From authorized Queenstown Rank, along N6, along R61, join Tsomo Raod via Nqamakwe to Ndabakazi junction, join N2 to authorized Butterworth Rank and return.
- 7.1.1.3. Queenstown (Origin), Tarkastad (Destination) ecbrcchd114(3100HT3100KJ10046125)From authorized Queenstown Rank, along R61 to Tarkastad and return.
- 7.1.1.4. Queenstown (Origin), King Williams Town (Destination) ecbrcchd116(3100HT31009P10046127)From authorized Queenstown Rank, along N6 to Stutterheim, join R346 to authorized King Williams Town Rank and return.
- 7.1.1.5. Queenstown (Origin), East London (Destination) ecbrcchd118(3100HT31004U10046129)From authorized Queenstown Rank, along N6 via Stutterheim, join Northeast Expressway, along Fitzpatrick Road to authorized East London Rank and return.
- 7.1.1.6. Queenstown (Origin), Lady Frere (Destination) ecbrcchd119(3100HT3100BC10046130)From authorized Queenstown Rank, along N6, join R396 to authorized Lady Frere Rank and return.
- 7.1.1.7. Queenstown (Origin), Sterkstroom (Destination) ecbrcchd121(3100HT3100K210046132)From authorized Queenstown Rank, along N6, join R56 to authorized Sterkstroom Rank and return.
- 7.1.1.8. Queenstown (Origin), Steynsburg (Destination) ecbrcchd122(3100HT3100K310046133)From authorized Queenstown Rank, along N6, join R56 via Molteno to authorized Steynsburg Rank and return.
- 7.1.1.9. Queenstown (Origin), Burgersdorp (Destination) ecbrcchd123(3100HT31002C10046134)From authorized Queenstown Rank, along N6, join R56 to Molteno, along R397 to authorized Burgersdorp Rank and return.
- 7.1.1.1 Queenstown (Origin), Port Elizabeth (Destination) ecbrcchd124(3100HT3100NP10046135)From authorized Queenstown Rank, along N6 to R61, along R61 to R67, along R67 via Whittlesea, join N2 via Grahamstown to authorized Port Elizabeth Rank and return.
- 7.1.1.1 Queenstown (Origin), George (Destination) ecbrcchd125(3100HT41006410046136)From authorized Queenstown Rank, along N6 to R61, along R61 to R67, along R67 via Whittlesea, join N2 via Grahamstown, Port Elizabeth and Knysna to authorized George Rank and return.
- 7.1.1.1 Queenstown (Origin), George (Destination) ecbrcchd126(3100HT41006410046137)From authorized Queenstown Rank, along N6, along R61 via Cradock, join N9, along N9 via Graaff Reinet and Uniondale, join N12, along N12 to authorized George Rank and return.
- 7.1.1.1 Queenstown (Origin), Vaalbank (Queenstown) (Destination) ecbrcchd212(3100HT320AGR00047758)From authorized Queenstown Rank, along N6 to Vaalbank and return (May operate in reverse direction).
- 7.1.1.1 Queenstown (Origin), Johannesburg Other (Johannesburg South) (Destination) ecbrcchd134(3100HT12059J10046147)From authorized Queenstown Rank, along N6 via Aliwal North and Smithfield, join the N1 and bypass Bloemfontein, along N1 via Kroonstad and the Kroonval Toll Gate to authorized Johannesburg Rank and return.
- 7.1.1.1 Queenstown (Origin), Johannesburg Other (Johannesburg South) (Destination) ecbrcchd135(3100HT12059J10046148)From authorized Queenstown Rank, along N6 via Aliwal North to Bloemfontein, along R30 via Theunissen and Orkney to Klerksdorp, along N12 via Potchefstroom to authorized Johannesburg Rank

and return.

- 7.1.1.1 Queenstown (Origin), Umtata (Destination) ecbrcchd136(3100HT3100LI10046149)From authorized Queenstown Rank, along N6, along R61, join Tsomo Raod via Nqamakwe to Ndabakazi junction, join N2, join Tsomo Raod via Nqamakwe to Ndabakazi junction, join N2 via Butterworth to authorized Umtata Rank and return.
- 7.1.1.1 Queenstown (Origin), Umtata (Destination) ecbrcchd137(3100HT3100LI10046150)From authorized Queenstown Rank, along N6, along R61 via Cofimvaba and Engcobo to authorized Umtata Rank and return.
- 7.1.1.1 Queenstown (Origin), Durban CBD (Durban Metro) (Destination) ecbrcchd138(3100HT2206LS10046151)From authorized Queenstown Rank, along N6, along R61 via Cofimvaba to Umtata, along N2 via Qumbu and Mount Frere, bypassing Kokstad, along R56 via Umzimkulu and Pietermaritzburg, along N3 to authorized Durban Rank and return.
- 7.1.1.1 Queenstown (Origin), Ezibeleni AA (Queenstown) (Destination) ecbrcchd211(3100HT32041500046233)From authorized Queenstown rank, along N6 to Lessyton and Ezibeleni and return.
- 7.1.1.2 Queenstown (Origin), Molteno (Destination) ecbrcchd213(3100HT3100E510046235)From authorized Queenstown Rank, along N6, join R56 to Molteno and return.
- 7.1.1.2 Queenstown (Origin), Johannesburg Other (Johannesburg South) (Destination) ecbrcchd214(3100HT12059J10046236)From authorized Queenstown Rank, along N6 via Aliwal North to Rouxville, along R26 via Wepener, Bethlehem, Frankfort, Vanderbijlpark and Vereeniging to authorized Johannesburg Rank and return.
- 7.1.1.2 Queenstown (Origin), Mosselbay (Destination) ecbrcchd127(3100HT4100EE10046139)From authorized Queenstown Rank, along N6 to R61, along R61 to R67, along R67 via Whittlesea, join N2 via Grahamstown, Port Elizabeth and George to authorized Mosselbay Rank and return.
- 7.1.1.2 Queenstown (Origin), Mosselbay (Destination) ecbrcchd128(3100HT4100EE10046140)From authorized Queenstown Rank, along N6, along R61 via Cradock, join N9, along N9 via Graaff Reinet and Uniondale, join N12, along N12 to George, along N2 to authorized Mosselbay Rank and return.
- 7.1.1.2 Queenstown (Origin), Cape Town CBD (City of Cape Town) (Destination) ecbrcchd129(3100HT4209SS10046141)From authorized Queenstown Rank, along N6, join R61, join R67 via Whittlesea, join N2 via Grahamstown and Somerset West to authorized Cape Town Rank and return.
- 7.1.1.2 Queenstown (Origin), Cape Town CBD (City of Cape Town) (Destination) ecbrcchd130(3100HT4209SS10046142)From authorized Queenstown Rank, along N6, join R61 via Cradock, join N9 via Graaff-Reinet and Uniondale, join N12 to Geoge, along N2 via Mossel Bay and Somerset West to authorized Cape Town Rank and return.
- 7.1.1.2 Queenstown (Origin), Cape Town CBD (City of Cape Town) (Destination) ecbrcchd131(3100HT4209SS10046143)From authorized Queenstown Rank, along N6, join R61 via Cradock, join N9 to Aberdeen, along R61 to Beaufort West, along N1 via Laingsburg and Paarl to authorized Cape Town Rank and return.
- 7.1.1.2 Queenstown (Origin), Sterkspruit (Destination) ecbrcchd132(3100HT3100K110046144)From authorized Queenstown Rank, along N6 via Jamestown to Aliwal North, along R58, along R392 via Herschel to authorized Sterkspruit Rank and return
- 7.1.1.2 Queenstown (Origin), Welkom (Destination) ecbrcchd133(3100HT7100MF10046145)From authorized Queenstown Rank, along N6 via Aliwal North to Bloemfontein, along R30 via Theunissen to authorized Welkom Rank and return.
- 7.1.1.2 Lady Frere Taxi Rank (Origin), MESSINA TAXI RANK (Destination) ecbrcchd2121(30014K5001CQ10200436)From Vaalbank Taxi Rank via Lady Frere join R396 via Queenstown via Jamestown, Aliwal North, Rouxville, Smithfield, Redderburg, Bloemfontein, or join N8 via Kimberley, join N1 via Ventersburg, Kroonstad, or join R26 via Zastron, Wepener, join R702 via Dewetsdorp or join R26 via Hobhouse, Tweespruit, join R707 via Senekal, Petrustein, Helbrow, Vereeniging, Meyerton, Alberton, Germiston, Boksburg, Benoni, Brakpan, Springs, Kemptonpark, Tembisa, Sandton, Randburg, Krugersdorp, Randfontein, Johannesburg, Soweto, Westonaria, Carletonville, Rustenburg, or join R30 via Virginia, Welkom, Odendaalsrus, Bothaville, Orkney, Stilfontein, Klerksdorp, Potchefstroom, Sasolburg, Sebokeng, Vanderbeilpark, Lichtenburg, Swartruggens, Pretoria, or join R26 via Hobhouse, Lady Brand, Ficksburg, Fouriesburg, Bethlehem, Harrismith, Vrede, Standerton, Ermelo, join N17 via Bethal, Secunda, Middleburg, join N4 via Komatipoort, or join R392 via Dordrecht, Indwe, Cala, join R56 via Elliot, Ugie, Maclear, Mount Fletcher, Matatiele, Kokstad, or join R61 via Cofimvaba, Engcobo, or join R409 via Tsomo, join N2 via Butterworth, Idutywa, Umtata, Tsolo, Qumbu, or join R56 towards Umzimkulu, Harding, Portshepston, Richmond, Durban, Richardsbay, Howick, Escourt, Ladysmith, or via Marikana, Britz, Garankuwa, Mabopane, Themba, Wambath, Modimolle, Polokwane to Musina and return either way.
- 7.1.1.3 Lady Frere AA (Lady Frere) (Origin), Lady Frere Taxi Rank (Destination) ecbrcchd2122(3201IO30014K00200439)From Jojweni, Zigquthu, Zwartwater, Qoqodala, Tsembeyi, Buffeldorrens, Mgqukhwebe, Bankies, Mhlanga, Macubeni, Guba, Maqubela, Greyspan, Cumakala, Ngqanda, Zingcaceni, Manyosi, Bhoqo, Ngonyama, Dubeni, Matyhantya, Makhapusi, Percy, Trust, Hala No. 1, Hala No. 2, or join second road towards Indwe, or unmarked gravel road via Maqashu, Ezingqolweni, Lower Ndonga, Soplan, Lubisi, Askenton, or via Ngcuka, Ngqoko, Bengu, Lanti, Mbinzana, Luqololo,

Rwantsana, Tshatshu, Nkolonga, Sikhwanqeni, Nqiningana, Bolotwa, Mpotulo, Xonxa, Kundulu, Gqebenya, Cacadu, Mount Authur to Vaalbank Taxi Rank and return either way.

7.1.1.3 Lady Frere Taxi Rank (Origin), Cape Town Taxi Rank(Cape Town) (Destination) - ecbrcchd2120(30014K4000WB10200424)From Vaalbank Taxi Rank via Lady Frere join R396 via Queenstown, take R61 via Tarkastad, Cradock, join N9 via Graaff-Reinet, Aberdeen, or join N6 via Cathcart, Stutterheim, King William's Town, East London, Port Alfred, Alexandria, or join R67 via Whittlesea, Fort Beaufort, Grahamstown, join N2 via Port Elizabeth, Humansdorp, Plettenberg Bay, Knysna, Wilderness, George, Mosselbay, Riversdale, Heideberg, Swellendam, via Montagu, or join R72 via Durbanville, Bellville, Milnerton, Kraaifontein, Kuilsriver, Stellenbosch, or join R318 via Ashton, Villersdorp, join N2 via Caledon, Cansbaai, Grabouw, Somerset West, Strand or join R397 via Molteno, Burgersdorp, Bethuli, join R56 via Steynsburg, Middleburg, De Aar, Britstown, Upington, Springbok, Malmasberry, Houtbay, Simonstown or join N9 via Arbedeen, Willmore, Uniondale, join N12 via Oudtshoorn, join R62 via Ladysmith, or via Ceres, Wellington, Boland Areas, Khayelitsha, Nyanga, Phillipi, Langa to Cape Town and return either way.

1) AOECCHLB11366 2) THEMBELANI MZOLA 8309215923084 3) P.O. BOX 4, ENGCOBO, ENGCOBO, 5050 United Engcobo Taxi Association

4) not available New OL 5) 1 x 15 (Seating)

6) Gazette Number: CHRIS HANI (20 Oct 2015)

- 7.1.) Proposed List of Routes
- 7.1.1.) Minibus taxi-type service
- 7.1.1.1. Engcobo (Origin), Durban Taxi Rank (Destination) ecbrcchd2440(31005D20018410200557)From Engcobo Taxi Rang towards Mqanduli via Idutywa, Port St Johns, Lusikisiki, Flagstaff, Bizana, Port Edward or via Bulwa, Underberg, Bethlehem, Villiers, Standerton or towards Umtata via Tsolo Qumbu, Mount Frere, Mount Ayliff, Kokstad, Umzimkulu, Ixopo, Pietermaritzburg or via Portshepston to Durban and return either way.
- 7.1.1.2. Engcobo (Origin), Cape Town Taxi Rank(Cape Town) (Destination) ecbrcchd2441(31005D4000WB10200558)From Engcobo Taxi Rank via Tsomo, Cofimvaba, Queenstown, take R61 via Tarkastad, Cradock join Graaff-Reinet, Aberdeen, Bloemfontein, Leeu-Gamka, Laingsburg, Toiseriver, Worcester, Paarl take N6 via Cathcart, Stutterheim, King William's Town, East London, Port Alfred, Alexandria, or join R67 via Whittlesea, Fort Beaufort, Grahamstown, join N2 via Port Elizabeth, Humansdorp, Plettenberg bay, Knysna, Wilderness, George, Mosselbay, Riversdale, Heideberg, Swellendam via Montagu or join R72 via Durbanville, Bellville, Milnerton, Kraaifontein, Kuilsriver, Stellenbosch join N2 via Caledon, Campsbay, Grabouw, Somerset west, Strand or join R397 via Molteno, Burgersdorp, Bethuli, Steynsberg, Middleburg or join N9 via Willowmore, Uniondale join N12 via Oudtshoorn, join R62 via Ladysmith, via Ceres, Wellington, Boland area, Khayelitsha, Nyanga, Phillipi, Langa to Cape Town and return either way.
- 7.1.1.3. Engcobo (Origin), JOHANNESBURG PARK CITY MAIN TAXI RANK (Destination) ecbrcchd2442(31005D1001S010200559)From Engcobo via Elliot, Barkly East, Lady Grey, Sterkspruit, Zastron, Wepener, Hobhouse, Tweespruit, Verkeerdevlei, join N1 via Lady Brand, Clocolan, Wellington, Senekal, Heilbron, Sasolburg, Vereeniging, Natalspruit, Germiston, Voslorus, Daveyton, Witbank or via Indwe, Dordrecht, Jamestown, Aliwal North, Rouxville, Smithfield, Redersburg, Bloemfontein, join N1 via Wynburg, Ventersburg, Kroonstad, Pretoria, Polokwane, or via Brandfort, Theunissen, Welkom, Virginia, Orkney, Klerksdorp, Ventersdorp, Rustenburg, Northern, Thabazimbi, Liphalele, or via Parys, Fochville Carletonville to Johannesburg and return either way
- 7.1.1.4. Engcobo (Origin), Kokstad (Destination) ecbrcchd238(31005D21009Z10047010)Passengers and their personal effects from Ngcobo join R61 to Umthatha join N2 to Tsolo, Qumbu, Mt'Frere, Mt' Ayliff, Kokstad, Mgababa and return
- 7.1.1.5. Engcobo (Origin), Paarl (Destination) ecbrcchd239(31005D4100GH10047011)From Ngcobo taxi rank join R61 to Tsomo, Cofimvaba, Queenstown, Tarkatad, Cradock, Graafreinet, Arbedeen, Beaufort West, Lynsburg, Toiseriver, Wocester, Paarl and return
- 7.1.1.6. Engcobo (Origin), Cape Town CBD (City of Cape Town) (Destination) ecbrcchd240(31005D4209SS10047012)From Ngcobo taxi rank join R61 to Umthatha via Mqanduli, join N2 to Idutywa, Butterworth, East London, King Williams'town, Grahamstown, Port Elizabeth, Cape Town and return.
- 7.1.1.7. Engcobo (Origin), Bizana (Destination) ecbrcchd241(31005D31001F10047013)From Ngcobo taxi rank join R61 to Umthatha Lebode, Ngqeleni, Port St Johns, Flagstaff, Bizana and return
- 7.1.1.8. Engcobo (Origin), Pretoria (Destination) ecbrcchd242(31005D1100HM10047014)From Ngcobo taxi rank join N1 to Bloemfontein, Germiston, Johannesburg, Pretoria and return.
- 7.1.1.9. Engcobo (Origin), Pietermaritzburg (PMB/Msunduzi) (Destination) ecbrcchd243(31005D22068T10047015)From Ngcobo taxi rank join R61 to Umthatha join N2 to Umzimkhulu join R56 to Matatiele, Mt'Fletcher, Ixhopo, Richmond, Pietermaritzburg and return
- 7.1.1.1 Engcobo (Origin), Welkom (Via Point 1), Rustenburg (Via Point 2), Klerksdorp (Destination) ecbrcchd244(31005D61009S10047016)From Ngcobo taxi rank join R30 to Welkom, Rusternburg, Klerksdorp and return

12

on the same route

1) AOECCHLB11366 2) S. NKONJANE 6705235603089

4) not available

6)

New OL

3) P.O. BOX 4, ENGCOBO, ENGCOBO, 5050 United Engcobo Taxi Association

5) 1 x 15 (Seating)

- 7.1.) Proposed List of Routes
- 7.1.1.) Minibus taxi-type service
- 7.1.1.1. Engcobo (Origin), Durban Taxi Rank (Destination) ecbrcchd2440(31005D20018410200557)From Engcobo Taxi Rang towards Mganduli via Idutywa. Port St Johns. Lusikisiki, Flagstaff, Bizana, Port Edward or via Bulwa, Underberg, Bethlehem, Villiers, Standerton or towards Umtata via Tsolo Qumbu, Mount Frere, Mount Ayliff, Kokstad, Umzimkulu, Ixopo, Pietermaritzburg or via Portshepston to Durban and return either way.
- 7.1.1.2. Engcobo (Origin), Welkom (Via Point 1), Rustenburg (Via Point 2), Klerksdorp (Destination) ecbrcchd244(31005D61009S10047016)From Ngcobo taxi rank join R30 to Welkom, Rusternburg, Klerksdorp and return on the same route
- 7.1.1.3. Engcobo (Origin), Pietermaritzburg (PMB/Msunduzi) (Destination) ecbrcchd243(31005D22068T10047015)From Ngcobo taxi rank jòin R61 to Umthatha join N2 to Umzimkhulu join R56 to Matatiele, Mt'Fletcher, Ixhopo, Richmond, Pietermaritzburg and return
- 7.1.1.4. Engcobo (Origin), Pretoria (Destination) ecbrcchd242(31005D1100HM10047014)From Ngcobo taxi rank join N1 to Bloemfontein, Germiston, Johannesburg, Pretoria and return.
- 7.1.1.5. Engcobo (Origin), Bizana (Destination) ecbrcchd241(31005D31001F10047013)From Ngcobo taxi rank join R61 to Umthatha Lebode, Ngqeleni, Port St Johns, Flagstaff, Bizana and return
- 7.1.1.6. Engcobo (Origin), Cape Town CBD (City of Cape Town) (Destination) ecbrcchd240(31005D4209SS10047012)From Ngcobo taxi rank join R61 to Umthatha via Mganduli, join N2 to Idutywa, Butterworth, East London, King Williams'town, Grahamstown, Port Elizabeth, Cape Town and return.
- 7.1.1.7. Engcobo (Origin), Paarl (Destination) ecbrcchd239(31005D4100GH10047011)From Ngcobo taxi rank join R61 to Tsomo, Cofimvaba, Queenstown, Tarkatad, Cradock, Graafreinet, Arbedeen, Beaufort West, Lynsburg, Toiseriver, Wocester. Paarl and return
- 7.1.1.8. Engcobo (Origin), Kokstad (Destination) ecbrcchd238(31005D21009Z10047010)Passengers and their personal effects from Ngcobo join R61 to Umthatha join N2 to Tsolo, Qumbu, Mt'Frere, Mt' Ayliff, Kokstad, Mgababa and return
- 7.1.1.9. Engcobo (Origin), JOHANNESBURG PARK CITY MAIN TAXI RANK (Destination) ecbrcchd2442(31005D1001S010200559)From Engcobo via Elliot, Barkly East, Lady Grey, Sterkspruit, Zastron, Wepener, Hobhouse, Tweespruit, Verkeerdevlei, join N1 via Lady Brand, Clocolan, Wellington, Senekal, Heilbron, Sasolburg, Vereeniging, Natalspruit, Germiston, Voslorus, Daveyton, Witbank or via Indwe, Dordrecht, Jamestown, Aliwal North, Rouxville, Smithfield, Redersburg, Bloemfontein, join N1 via Wynburg, Ventersburg, Kroonstad, Pretoria, Polokwane, or via Brandfort, Theunissen, Welkom, Virginia, Orkney, Klerksdorp, Ventersdorp, Rustenburg, Northern, Thabazimbi, Liphalele, or via Parys, Fochville Carletonville to Johannesburg and return either way
- 7.1.1.1 Engcobo (Origin), Cape Town Taxi Rank(Cape Town) (Destination) ecbrcchd2441(31005D4000WB10200558)From Engcobo Taxi Rank via Tsomo, Cofimvaba, Queenstown, take R61 via Tarkastad, Cradock join Graaff-Reinet, Aberdeen, Bloemfontein, Leeu-Gamka, Laingsburg, Toiseriver, Worcester, Paarl take N6 via Cathcart, Stutterheim, King William's Town, East London, Port Alfred, Alexandria, or join R67 via Whittlesea, Fort Beaufort, Grahamstown, join N2 via Port Elizabeth, Humansdorp, Plettenberg bay, Knysna, Wilderness, George, Mosselbay, Riversdale, Heideberg, Swellendam via Montagu or join R72 via Durbanville, Bellville, Milnerton, Kraaifontein, Kuilsriver, Stellenbosch join N2 via Caledon, Campsbay, Grabouw, Somerset west, Strand or join R397 via Molteno, Burgersdorp, Bethuli, Steynsberg, Middleburg or join N9 via Willowmore, Uniondale join N12 via Oudtshoorn, join R62 via Ladysmith, via Ceres, Wellington, Boland area, Khayelitsha, Nyanga, Phillipi, Langa to Cape Town and return either way.

1) AOECCHLB11367 2) NOSINALA ANGELINA DAYELI 4912251094084 2

New OL 4) not available

6)

3) 1114 COOK HOUSE, ILINGE, ILINGE, 0000 MACHIBINI-ILINGE TAXI ORGANISATION

5) 1 x 15 (Seating)

Gazette Number: CHRIS HANI (20 Oct 2015)

- 7.1.) Proposed List of Routes
- 7.1.1.) Minibus taxi-type service
- 7.1.1.1. Machibini (Origin), Durban Taxi Rank (Destination) ecbrochd0724(3001DR20018410209174)From Machibini taking DR08571 join R61 via Cofimvaba, Ngcobo or via Tsomo, Ngqamakhwe, via Butterworth, Idutywa, Mthatha, Tsolo, Qumbu, Mount Frere, Mount Ayliff, Kokstad, Harding, Portshepstone, Scotburough, Umgababa, Manzimtoti, Cleremont, Umlazi or join R61 Mthatha, via Port St Johns, Lusikisiki, Flagstaff, Bizana, Margate, Port Shepstone or join R54 from Kokstad via Mzimkhulu, Ixopo, Richmond, Pietermaritzburg, join N3 via Pinetown or join R41 via Lady Frere, Cala join R56 via Elliot, Ugie, Maclear, Mount Fletcher, Matatiele, Kokstad, Harding, Port Shepstone, Scotburough, Umgababa, Manzimtoti, Cleremont, Umlazi to Durban Taxi Rank, drop off and pick up and return either way on the same route.
- 7.1.1.2. Machibini (Origin), Cape Town Taxi Rank(Cape Town) (Destination) ecbrochd0723(3001DR4000WB10209173)From Machibini taking DR08571 join N6/R61 via Queenstown, via King William's Town, Peddie, Grahamstown, Port Elizabeth, Jeffrey's Bay, Humansdorp, Storms River, Plettenberg Bay, Knysna, Wilderness, George, Mossel Bay, Riversdale, Herdelberg, Swellendam, via Montagu, Robertson, Ashton, Villiersdorp, Gransbaai, Macassar, via Khayelitsha, Phillipi, (Joe Ggabi Rank), via Nyanga Rank, drop off, Gugulethu, Langa Rank drop off or from R61 join R67 towards Whittlesea via Fort Beaufort, Adelaide, Bedford, Cookhouse, Somerset East, join N9 via Abardeen, Graaff-Reinet, Beaufort West, Laingsburg, Worcester, Paarl, Belville, Kuilsrivier, Mfuleni, Delft, Khayelitsha, Phillipi, Nyanga, Gufulethu, Langa or join R61 via Queenstown, Tarkastad, Cradock, join N1 via Graaff-Reinet or join N6 towards Jamestown, turn left and join R397 via Sterkstroom, Molteno, Burgersdorp, Bethulie, join R56 via Steynsburg, Middleburg, join N10 via Hanover, De Aar, Britstown, Priska, Upington, join N14 via Springbok, join N7 via Malmesbury, Danoon, Tygerburg, Milnerton, Houtbay, Simonstown to Cape Town Taxi Rank, drop off and pick up and return either way on the same route.
- 7.1.1.3. Machibini (Origin), Messina (Destination) ecbrochd0722(3001DR5100DI10209172)From Machibini taking DR08571 and join N6/R61 via Queenstown, Jamestown, Aliwal North, Rouxville, Smithfield, Reddersberg, via Mangaung, Bloemfontein, join N1 via Kroonstad, Viljoenskroon, Vanderbijlpark, Vereeniging, Sharpville, Sebokeng, Evaton, Helderberg, Nigel, Devos, Alberton, Carletonville, Germiston, Springs, Benoni, Delmas, Johannesburg, join M1 via Soweto, Roodeport, Randfontein, Randburg, Krufersdorp, Britz, Mahikeng, Marikana, Rustenburg, Notham, or join R41 via Lady Frere, Cala join R56 via Elliot, turn left near Spar and join R58 via Barkley East, Lady Grey, Aliwal North, or join R41 and turn right and join R56 towards Dordrecht, Indwe, Elliot, or from R58 turn rigth towards Herschel, via Sterkspruit, Zastron, or join R30 cia Ventersdorp, Coligny, Koster, Lichtenburg, Bakerville, Mafikeng, Notham, Gambly, Marikana, via Rustenburg, Makgolwaneng, Thabazimbi, Modintle, or join R21 via Kempton Park, Tembisa, Pretoria, Ga-Rankuwa, Mabopane, Soshanguve, Marokolng, Temba, Bela-Bela, Morgophong, Mokopane, Seshego, Tzaneen, Duivelskloof, Soekmekaar, or via Brandfort, Theunissen, Virginia, Welkom, Oendalsrus, Alanridge, Vredfort, Parys, Vierfontein, Orkney, Klerksdorp, Stilfontein, Potchefstroom, Delmas, Ogies, Westonoria, Orange Farm, Johannesburg, join N1 via Polokwana, Makhado, Thohoyandou or join Road towards Thaba Nchu, via Botshabelo, or join join R26 via Zastron, Wepenaar, join R701 via Hobhouse, Ladybrandt, Chlokolan, Ficksburg, Fourisburg, Clarens, Kestel, Bethelehem, Waden, Reitz, Cornelia, Villiers, Standerton, Morgenza, Emerlo, Bethal, Hendriena, Stoffberg, Globlersdal, Malherble's Halt, Roedlan, Zebediela, Tzaneen, Duivelskloof, Soekmekaar, Makhado, Thohoyandou to Messina, drop off and pick up and return either way on the same route.
- 7.1.1.4. Machibini (Origin), Queenstown (Destination) ecbrcochd0725(3001DR3100HT00209175)From Machibini, Mamfeneni, Mampondweni, Kopisi, Strongyard, Fransbury, Mtebele, Tyutyutyu taking DR08571, via Ilinge, join R61 to Queenstown drop off and pick up and return on the same route.
- 7.1.1.5. Machibini (Origin), Lady Frere (Destination) ecbrochd0726(3001DR3100BC10209176)From Machibini, Mamfeneni, Mampondweni, Kopisi, Strongyard, Fransbury, Mtebele, Tyutyutyu, taking DR08571 join R41 to Lady Frere, drop off and pick up and return on the same route.

1) AOECCHLB11368 2) ZAMIKAYA JOSEPH MALILWANA 6206155800185

4) not available New OL

6)

3) P.O.BOX 9405, QUEENSTOWN, EASTERN CAPE, 5320 Vaalbank Taxi Association

5) 1 x 13 (Seating)

- 7.1.) Proposed List of Routes
- 7.1.1.) Minibus taxi-type service
- 7.1.1.1. Lady Frere AA (Lady Frere) (Origin), Lady Frere Taxi Rank (Destination) ecbrcchd2122(3201IO30014K00200439)From Jojweni, Zigquthu, Zwartwater, Qoqodala, Tsembeyi, Buffeldorrens, Mgqukhwebe, Bankies, Mhlanga, Macubeni, Guba, Maqubela, Greyspan, Cumakala, Ngqanda, Zingcaceni, Manyosi, Bhoqo, Ngonyama, Dubeni, Matyhantya, Makhapusi, Percy, Trust, Hala No. 1, Hala No. 2, or join second road towards Indwe, or unmarked gravel road via Maqashu, Ezingqolweni, Lower Ndonga, Soplan, Lubisi, Askenton, or via Ngcuka, Ngqoko, Bengu, Lanti, Mbinzana, Luqololo, Rwantsana, Tshatshu, Nkolonga, Sikhwanqeni, Nqiningana, Bolotwa, Mpotulo, Xonxa, Kundulu, Gqebenya, Cacadu,

Mount Authur to Vaalbank Taxi Rank and return either way.

- 7.1.1.2. Lady Frere Taxi Rank (Origin), MESSINA TAXI RANK (Destination) ecbrcchd2121(30014K5001CQ10200436)From Vaalbank Taxi Rank via Lady Frere join R396 via Queenstown via Jamestown, Aliwal North, Rouxville, Smithfield, Redderburg, Bloemfontein, or join N8 via Kimberley, join N1 via Ventersburg, Kroonstad, or join R26 via Zastron, Wepener, join R702 via Dewetsdorp or join R26 via Hobhouse, Tweespruit, join R707 via Senekal, Petrustein, Helbrow, Vereeniging, Meyerton, Alberton, Germiston, Boksburg, Benoni, Brakpan, Springs, Kemptonpark, Tembisa, Sandton, Randburg, Krugersdorp, Randfontein, Johannesburg, Soweto, Westonaria, Carletonville, Rustenburg, or join R30 via Virginia, Welkom, Odendaalsrus, Bothaville, Orkney, Stilfontein, Klerksdorp, Potchefstroom, Sasolburg, Sebokeng, Vanderbeilpark, Lichtenburg, Swartruggens, Pretoria, or join R26 via Hobhouse, Lady Brand, Ficksburg, Fouriesburg, Bethlehem, Harrismith, Vrede, Standerton, Ermelo, join N17 via Bethal, Secunda, Middleburg, join N4 via Komatipoort, or join R392 via Dordrecht, Indwe, Cala, join R56 via Elliot, Ugie, Maclear, Mount Fletcher, Matatiele, Kokstad, or join R61 via Cofimvaba, Engcobo, or join R409 via Tsomo, join N2 via Butterworth, Idutywa, Umtata, Tsolo, Qumbu, or join R56 towards Umzimkulu, Harding, Portshepston, Richmond, Durban, Richardsbay, Howick, Escourt, Ladysmith, or via Marikana, Britz, Garankuwa, Mabopane, Themba, Wambath, Modimolle, Polokwane to Musina and return either way.
- 7.1.1.3. Lady Frere Taxi Rank (Origin), Cape Town Taxi Rank(Cape Town) (Destination) ecbrcchd2120(30014K4000WB10200424)From Vaalbank Taxi Rank via Lady Frere join R396 via Queenstown, take R61 via Tarkastad, Cradock, join N9 via Graaff-Reinet, Aberdeen, or join N6 via Cathcart, Stutterheim, King William's Town, East London, Port Alfred, Alexandria, or join R67 via Whittlesea, Fort Beaufort, Grahamstown, join N2 via Port Elizabeth, Humansdorp, Plettenberg Bay, Knysna, Wilderness, George, Mosselbay, Riversdale, Heideberg, Swellendam, via Montagu, or join R72 via Durbanville, Bellville, Milnerton, Kraaifontein, Kuilsriver, Stellenbosch, or join R318 via Ashton, Villersdorp, join N2 via Caledon, Cansbaai, Grabouw, Somerset West, Strand or join R397 via Molteno, Burgersdorp, Bethuli, join R56 via Steynsburg, Middleburg, De Aar, Britstown, Upington, Springbok, Malmasberry, Houtbay, Simonstown or join N9 via Arbedeen, Willmore, Uniondale, join N12 via Oudtshoorn, join R62 via Ladysmith, or via Ceres, Wellington, Boland Areas, Khayelitsha, Nyanga, Phillipi, Langa to Cape Town and return either way.
- 7.1.1.4. Queenstown (Origin), Molteno (Destination) ecbrcchd213(3100HT3100E510046235)From authorized Queenstown Rank, along N6, join R56 to Molteno and return.
- 7.1.1.5. Queenstown (Origin), Ezibeleni AA (Queenstown) (Destination) ecbrcchd211(3100HT32041500046233)From authorized Queenstown rank, along N6 to Lessyton and Ezibeleni and return.
- 7.1.1.6. Queenstown (Origin), Durban CBD (Durban Metro) (Destination) ecbrcchd138(3100HT2206LS10046151)From authorized Queenstown Rank, along N6, along R61 via Cofimvaba to Umtata, along N2 via Qumbu and Mount Frere, bypassing Kokstad, along R56 via Umzimkulu and Pietermaritzburg, along N3 to authorized Durban Rank and return.
- 7.1.1.7. Queenstown (Origin), Umtata (Destination) ecbrcchd136(3100HT3100LI10046149)From authorized Queenstown Rank, along N6, along R61, join Tsomo Raod via Nqamakwe to Ndabakazi junction, join N2, join Tsomo Raod via Nqamakwe to Ndabakazi junction, join N2 via Butterworth to authorized Umtata Rank and return.
- 7.1.1.8. Queenstown (Origin), Lady Frere (Destination) ecbrcchd119(3100HT3100BC10046130)From authorized Queenstown Rank, along N6, join R396 to authorized Lady Frere Rank and return.
- 7.1.1.9. Queenstown (Origin), East London (Destination) ecbrcchd118(3100HT31004U10046129)From authorized Queenstown Rank, along N6 via Stutterheim, join Northeast Expressway, along Fitzpatrick Road to authorized East London Rank and return.
- 7.1.1.1 Queenstown (Origin), Cape Town CBD (City of Cape Town) (Destination) ecbrcchd130(3100HT4209SS10046142)From authorized Queenstown Rank, along N6, join R61 via Cradock, join N9 via Graaff-Reinet and Uniondale, join N12 to Geoge, along N2 via Mossel Bay and Somerset West to authorized Cape Town Rank and return.
- 7.1.1.1 Queenstown (Origin), King Williams Town (Destination) ecbrcchd116(3100HT31009P10046127)From authorized Queenstown Rank, along N6 to Stutterheim, join R346 to authorized King Williams Town Rank and return.
- 7.1.1.1 Queenstown (Origin), Tarkastad (Destination) ecbrcchd114(3100HT3100KJ10046125)From authorized Queenstown Rank, along R61 to Tarkastad and return.
- 7.1.1.1 Queenstown (Origin), Butterworth (Destination) ecbrcchd113(3100HT31002F10046124)From authorized Queenstown Rank, along N6, along R61, join Tsomo Raod via Nqamakwe to Ndabakazi junction, join N2 to authorized Butterworth Rank and return.
- 7.1.1.1 Queenstown (Origin), Sterkstroom (Destination) ecbrcchd121(3100HT3100K210046132)From authorized Queenstown Rank, along N6, join R56 to authorized Sterkstroom Rank and return.
- 7.1.1.1 Queenstown (Origin), Vaalbank (Queenstown) (Destination) ecbrcchd212(3100HT320AGR00047758)From authorized Queenstown Rank, along N6 to Vaalbank and return (May operate in reverse direction).
- 7.1.1.1 Queenstown (Origin), Johannesburg Other (Johannesburg South) (Destination) -

- ecbrcchd214(3100HT12059J10046236)From authorized Queenstown Rank, along N6 via Aliwal North to Rouxville, along R26 via Wepener, Bethlehem, Frankfort, Vanderbijlpark and Vereeniging to authorized Johannesburg Rank and return.
- 7.1.1.1 Queenstown (Origin), Cape Town CBD (City of Cape Town) (Destination) ecbrcchd129(3100HT4209SS10046141)From authorized Queenstown Rank, along N6, join R61, join R67 via Whittlesea, join N2 via Grahamstown and Somerset West to authorized Cape Town Rank and return.
- 7.1.1.1 Queenstown (Origin), Mosselbay (Destination) ecbrcchd128(3100HT4100EE10046140)From authorized Queenstown Rank, along N6, along R61 via Cradock, join N9, along N9 via Graaff Reinet and Uniondale, join N12, along N12 to George, along N2 to authorized Mosselbay Rank and return.
- 7.1.1.1 Queenstown (Origin), Mosselbay (Destination) ecbrcchd127(3100HT4100EE10046139)From authorized Queenstown Rank, along N6 to R61, along R61 to R67, along R67 via Whittlesea, join N2 via Grahamstown, Port Elizabeth and George to authorized Mosselbay Rank and return.
- 7.1.1.2 Queenstown (Origin), George (Destination) ecbrcchd126(3100HT41006410046137)From authorized Queenstown Rank, along N6, along R61 via Cradock, join N9, along N9 via Graaff Reinet and Uniondale, join N12, along N12 to authorized George Rank and return.
- 7.1.1.2 Queenstown (Origin), George (Destination) ecbrcchd125(3100HT41006410046136)From authorized Queenstown Rank, along N6 to R61, along R61 to R67, along R67 via Whittlesea, join N2 via Grahamstown, Port Elizabeth and Knysna to authorized George Rank and return.
- 7.1.1.2 Queenstown (Origin), Port Elizabeth (Destination) ecbrcchd124(3100HT3100NP10046135)From authorized Queenstown Rank, along N6 to R61, along R61 to R67, along R67 via Whittlesea, join N2 via Grahamstown to authorized Port Elizabeth Rank and return.
- 7.1.1.2 Queenstown (Origin), Burgersdorp (Destination) ecbrcchd123(3100HT31002C10046134)From authorized Queenstown Rank, along N6, join R56 to Molteno, along R397 to authorized Burgersdorp Rank and return.
- 7.1.1.2 Queenstown (Origin), Steynsburg (Destination) ecbrcchd122(3100HT3100K310046133)From authorized Queenstown Rank, along N6, join R56 via Molteno to authorized Steynsburg Rank and return.
- 7.1.1.2 Queenstown (Origin), Johannesburg Other (Johannesburg South) (Destination) ecbrcchd135(3100HT12059J10046148)From authorized Queenstown Rank, along N6 via Aliwal North to Bloemfontein, along R30 via Theunissen and Orkney to Klerksdorp, along N12 via Potchefstroom to authorized Johannesburg Rank and return.
- 7.1.1.2 Queenstown (Origin), Johannesburg Other (Johannesburg South) (Destination) ecbrcchd134(3100HT12059J10046147)From authorized Queenstown Rank, along N6 via Aliwal North and Smithfield, join the N1 and bypass Bloemfontein, along N1 via Kroonstad and the Kroonval Toll Gate to authorized Johannesburg Rank and return.
- 7.1.1.2 Queenstown (Origin), Welkom (Destination) ecbrcchd133(3100HT7100MF10046145)From authorized Queenstown Rank, along N6 via Aliwal North to Bloemfontein, along R30 via Theunissen to authorized Welkom Rank and return.
- 7.1.1.2 Queenstown (Origin), Sterkspruit (Destination) ecbrcchd132(3100HT3100K110046144)From authorized Queenstown Rank, along N6 via Jamestown to Aliwal North, along R58, along R392 via Herschel to authorized Sterkspruit Rank and return.
- 7.1.1.2 Queenstown (Origin), Cape Town CBD (City of Cape Town) (Destination) ecbrcchd131(3100HT4209SS10046143)From authorized Queenstown Rank, along N6, join R61 via Cradock, join N9 to Aberdeen, along R61 to Beaufort West, along N1 via Laingsburg and Paarl to authorized Cape Town Rank and return.
- 7.1.1.3 Queenstown (Origin), Umtata (Destination) ecbrcchd137(3100HT3100LI10046150)From authorized Queenstown Rank, along N6, along R61 via Cofimvaba and Engcobo to authorized Umtata Rank and return.
- 7.1.1.3 Queenstown (Origin), Cofimvaba (Destination) ecbrcchd112(3100HT31003910046123)From authorized Queenstown Rank, along N6, join R61 to Cofimvaba Rank and return.

1) AOECCHLB11368 2) NOSINALA ANGELINA DAYELI

4912251094084

4) not available New OL

6)

3) 1114 COOK HOUSE, ILINGE, ILINGE, 0000 MACHIBINI-ILINGE TAXI ORGANISATION

5) 1 x 13 (Seating)

Gazette Number: CHRIS HANI (20 Oct 2015)

7.1.) Proposed List of Routes

7.1.1.) Minibus taxi-type service

- 7.1.1.1. Machibini (Origin), Lady Frere (Destination) ecbrochd0726(3001DR3100BC10209176)From Machibini, Mamfeneni, Mampondweni, Kopisi, Strongyard, Fransbury, Mtebele, Tyutyutyu, taking DR08571 join R41 to Lady Frere, drop off and pick up and return on the same route.
- 7.1.1.2. Machibini (Origin), Queenstown (Destination) ecbrcochd0725(3001DR3100HT00209175)From Machibini, Mamfeneni, Mampondweni, Kopisi, Strongyard, Fransbury, Mtebele, Tyutyutyu taking DR08571, via Ilinge, join R61 to Queenstown drop off and pick up and return on the same route.
- 7.1.1.3. Machibini (Origin), Durban Taxi Rank (Destination) ecbrochd0724(3001DR20018410209174)From Machibini taking DR08571 join R61 via Cofimvaba, Ngcobo or via Tsomo, Ngqamakhwe, via Butterworth, Idutywa, Mthatha, Tsolo, Qumbu, Mount Frere, Mount Ayliff, Kokstad, Harding, Portshepstone, Scotburough, Umgababa, Manzimtoti, Cleremont, Umlazi or join R61 Mthatha, via Port St Johns, Lusikisiki, Flagstaff, Bizana, Margate, Port Shepstone or join R54 from Kokstad via Mzimkhulu, Ixopo, Richmond, Pietermaritzburg, join N3 via Pinetown or join R41 via Lady Frere, Cala join R56 via Elliot, Ugie, Maclear, Mount Fletcher, Matatiele, Kokstad, Harding, Port Shepstone, Scotburough, Umgababa, Manzimtoti, Cleremont, Umlazi to Durban Taxi Rank, drop off and pick up and return either way on the same route.
- 7.1.1.4. Machibini (Origin), Cape Town Taxi Rank(Cape Town) (Destination) ecbrochd0723(3001DR4000WB10209173)From Machibini taking DR08571 join N6/R61 via Queenstown, via King William's Town, Peddie, Grahamstown, Port Elizabeth, Jeffrey's Bay, Humansdorp, Storms River, Plettenberg Bay, Knysna, Wilderness, George, Mossel Bay, Riversdale, Herdelberg, Swellendam, via Montagu, Robertson, Ashton, Villiersdorp, Gransbaai, Macassar, via Khayelitsha, Phillipi, (Joe Gqabi Rank), via Nyanga Rank, drop off, Gugulethu, Langa Rank drop off or from R61 join R67 towards Whittlesea via Fort Beaufort, Adelaide, Bedford, Cookhouse, Somerset East, join N9 via Abardeen, Graaff-Reinet, Beaufort West, Laingsburg, Worcester, Paarl, Belville, Kuilsrivier, Mfuleni, Delft, Khayelitsha, Phillipi, Nyanga, Gufulethu, Langa or join R61 via Queenstown, Tarkastad, Cradock, join N1 via Graaff-Reinet or join N6 towards Jamestown, turn left and join R397 via Sterkstroom, Molteno, Burgersdorp, Bethulie, join R56 via Steynsburg, Middleburg, join N10 via Hanover, De Aar, Britstown, Priska, Upington, join N14 via Springbok, join N7 via Malmesbury, Danoon, Tygerburg, Milnerton, Houtbay, Simonstown to Cape Town Taxi Rank, drop off and pick up and return either way on the same route.
- 7.1.1.5. Machibini (Origin), Messina (Destination) ecbrochd0722(3001DR5100DI10209172)From Machibini taking DR08571 and join N6/R61 via Queenstown, Jamestown, Aliwal North, Rouxville, Smithfield, Reddersberg, via Mangaung, Bloemfontein, join N1 via Kroonstad, Viljoenskroon, Vanderbijlpark, Vereeniging, Sharpville, Sebokeng, Evaton, Helderberg, Nigel, Devos, Alberton, Carletonville, Germiston, Springs, Benoni, Delmas, Johannesburg, join M1 via Soweto, Roodeport, Randfontein, Randburg, Krufersdorp, Britz, Mahikeng, Marikana, Rustenburg, Notham, or join R41 via Lady Frere, Cala join R56 via Elliot, turn left near Spar and join R58 via Barkley East, Lady Grey, Aliwal North, or join R41 and turn right and join R56 towards Dordrecht, Indwe, Elliot, or from R58 turn rigth towards Herschel, via Sterkspruit, Zastron, or join R30 cia Ventersdorp, Coligny, Koster, Lichtenburg, Bakerville, Mafikeng, Notham, Gambly, Marikana, via Rustenburg, Makgolwaneng, Thabazimbi, Modintle, or join R21 via Kempton Park, Tembisa, Pretoria, Ga-Rankuwa, Mabopane, Soshanguve, Marokolng, Temba, Bela-Bela, Morgophong, Mokopane, Seshego, Tzaneen, Duivelskloof, Soekmekaar, or via Brandfort, Theunissen, Virginia, Welkom, Oendalsrus, Alanridge, Vredfort, Parys, Vierfontein, Orkney, Klerksdorp, Stilfontein, Potchefstroom, Delmas, Ogies, Westonoria, Orange Farm, Johannesburg, join N1 via Polokwana, Makhado, Thohoyandou or join Road towards Thaba Nchu, via Botshabelo, or join join R26 via Zastron, Wepenaar, join R701 via Hobhouse, Ladybrandt, Chlokolan, Ficksburg, Fourisburg, Clarens, Kestel, Bethelehem, Waden, Reitz, Cornelia, Villiers, Standerton, Morgenza, Emerlo, Bethal, Hendriena, Stoffberg, Globlersdal, Malherble's Halt, Roedlan, Zebediela, Tzaneen, Duivelskloof, Soekmekaar, Makhado, Thohoyandou to Messina, drop off and pick up and return either way on the same route.

1) AOECCHLB11368 2) AOS ENTARPRISE AND PROJECTS 3) P.O BOX384, QUEENSTOWN, 5320

3 2015/335103/07

4) not available New OL 5) 1 x 21 (Seating)

Gazette Number: CHRIS HANI (20 Oct 2015) 6)

- 7.1.) Proposed List of Routes
- 7.1.1.) Scheduled service
- 7.1.1.1. Lady Frere (Origin), Philippi (City of Cape Town) (Destination) ecbrcchdbus041(3100BC4209J210218475)Persons and their personal effects on a particular bus route from Lady Frere, along R393 to Queenstown , joining R61 via Cradock, join N9 via Graff-Reinett to Aberdeen, join R61 to Beafort West, join N1 via Laingsburg towards Paarl, join R300 to Storck Road to Joe Gqabi Bus rank and return along the same route in the opposite.

1) AOECCHLB11369 2) M P KOTI 7303205987085

4) not available New OL

6)

7.1.) Proposed List of Routes

3) P.O. BOX 670, QUEENSTOWN, QUEENSTOWN, 5320 MACHIBINI-ILINGE TAXI ORGANISATION

5) 1 x 15 (Seating)

Gazette Number: CHRIS HANI (20 Oct 2015)

4

7.1.1.) Minibus taxi-type service

- 7.1.1.1. Machibini (Origin), Messina (Destination) ecbrochd0722(3001DR5100DI10209172)From Machibini taking DR08571 and join N6/R61 via Queenstown, Jamestown, Aliwal North, Rouxville, Smithfield, Reddersberg, via Mangaung, Bloemfontein, join N1 via Kroonstad, Viljoenskroon, Vanderbijlpark, Vereeniging, Sharpville, Sebokeng, Evaton, Helderberg, Nigel, Devos, Alberton, Carletonville, Germiston, Springs, Benoni, Delmas, Johannesburg, join M1 via Soweto, Roodeport, Randfontein, Randburg, Krufersdorp, Britz, Mahikeng, Marikana, Rustenburg, Notham, or join R41 via Lady Frere, Cala join R56 via Elliot, turn left near Spar and join R58 via Barkley East, Lady Grey, Aliwal North, or join R41 and turn right and join R56 towards Dordrecht, Indwe, Elliot, or from R58 turn rigth towards Herschel, via Sterkspruit, Zastron, or join R30 cia Ventersdorp, Coligny, Koster, Lichtenburg, Bakerville, Mafikeng, Notham, Gambly, Marikana, via Rustenburg, Makgolwaneng, Thabazimbi, Modintle, or join R21 via Kempton Park, Tembisa, Pretoria, Ga-Rankuwa, Mabopane, Soshanguve, Marokolng, Temba, Bela-Bela, Morgophong, Mokopane, Seshego, Tzaneen, Duivelskloof, Soekmekaar, or via Brandfort, Theunissen, Virginia, Welkom, Oendalsrus, Alanridge, Vredfort, Parys, Vierfontein, Orkney, Klerksdorp, Stilfontein, Potchefstroom, Delmas, Ogies, Westonoria, Orange Farm, Johannesburg, join N1 via Polokwana, Makhado, Thohoyandou or join Road towards Thaba Nchu, via Botshabelo, or join join R26 via Zastron, Wepenaar, join R701 via Hobhouse, Ladybrandt, Chlokolan, Ficksburg, Fourisburg, Clarens, Kestel, Bethelehem, Waden, Reitz, Cornelia, Villiers, Standerton, Morgenza, Emerlo, Bethal, Hendriena, Stoffberg, Globlersdal, Malherble's Halt, Roedlan, Zebediela, Tzaneen, Duivelskloof, Soekmekaar, Makhado, Thohoyandou to Messina, drop off and pick up and return either way on the same route.
- 7.1.1.2. Machibini (Origin), Cape Town Taxi Rank(Cape Town) (Destination) ecbrochd0723(3001DR4000WB10209173)From Machibini taking DR08571 join N6/R61 via Queenstown, via King William's Town, Peddie, Grahamstown, Port Elizabeth, Jeffrey's Bay, Humansdorp, Storms River, Plettenberg Bay, Knysna, Wilderness, George, Mossel Bay, Riversdale, Herdelberg, Swellendam, via Montagu, Robertson, Ashton, Villiersdorp, Gransbaai, Macassar, via Khayelitsha, Phillipi, (Joe Gqabi Rank), via Nyanga Rank, drop off, Gugulethu, Langa Rank drop off or from R61 join R67 towards Whittlesea via Fort Beaufort, Adelaide, Bedford, Cookhouse, Somerset East, join N9 via Abardeen, Graaff-Reinet, Beaufort West, Laingsburg, Worcester, Paarl, Belville, Kuilsrivier, Mfuleni, Delft, Khayelitsha, Phillipi, Nyanga, Gufulethu, Langa or join R61 via Queenstown, Tarkastad, Cradock, join N1 via Graaff-Reinet or join N6 towards Jamestown, turn left and join R397 via Sterkstroom, Molteno, Burgersdorp, Bethulie, join R56 via Steynsburg, Middleburg, join N10 via Hanover, De Aar, Britstown, Priska, Upington, join N14 via Springbok, join N7 via Malmesbury, Danoon, Tygerburg, Milnerton, Houtbay, Simonstown to Cape Town Taxi Rank, drop off and pick up and return either way on the same route.
- 7.1.1.3. Machibini (Origin), Durban Taxi Rank (Destination) ecbrochd0724(3001DR20018410209174)From Machibini taking DR08571 join R61 via Cofimvaba, Ngcobo or via Tsomo, Ngqamakhwe, via Butterworth, Idutywa, Mthatha, Tsolo, Qumbu, Mount Frere, Mount Ayliff, Kokstad, Harding, Portshepstone, Scotburough, Umgababa, Manzimtoti, Cleremont, Umlazi or join R61 Mthatha, via Port St Johns, Lusikisiki, Flagstaff, Bizana, Margate, Port Shepstone or join R54 from Kokstad via Mzimkhulu, Ixopo, Richmond, Pietermaritzburg, join N3 via Pinetown or join R41 via Lady Frere, Cala join R56 via Elliot, Ugie, Maclear, Mount Fletcher, Matatiele, Kokstad, Harding, Port Shepstone, Scotburough, Umgababa, Manzimtoti, Cleremont, Umlazi to Durban Taxi Rank, drop off and pick up and return either way on the same route.
- 7.1.1.4. Machibini (Origin), Queenstown (Destination) ecbrcochd0725(3001DR3100HT00209175)From Machibini, Mamfeneni, Mampondweni, Kopisi, Strongyard, Fransbury, Mtebele, Tyutyutyu taking DR08571, via Ilinge, join R61 to Queenstown drop off and pick up and return on the same route.
- 7.1.1.5. Machibini (Origin), Lady Frere (Destination) ecbrochd0726(3001DR3100BC10209176)From Machibini, Mamfeneni, Mampondweni, Kopisi, Strongyard, Fransbury, Mtebele, Tyutyutyu, taking DR08571 join R41 to Lady Frere, drop off and pick up and return on the same route.

1) AOECCHLB11369 2) M L Madikizela 6003155978081

3) P O BOX 4, ENGCOBO, ENGCOBO, 5050 United Engcobo Taxi Association

4) not available New OL

5) 1 x 15 (Seating)

6)

- 7.1.) Proposed List of Routes
- 7.1.1.) Minibus taxi-type service
- 7.1.1.1. Engcobo (Origin), JOHANNESBURG PARK CITY MAIN TAXI RANK (Destination) ecbrcchd2442(31005D1001S010200559)From Engcobo via Elliot, Barkly East, Lady Grey, Sterkspruit, Zastron, Wepener, Hobhouse, Tweespruit, Verkeerdevlei, join N1 via Lady Brand, Clocolan, Wellington, Senekal, Heilbron, Sasolburg, Vereeniging, Natalspruit, Germiston, Voslorus, Daveyton, Witbank or via Indwe, Dordrecht, Jamestown, Aliwal North, Rouxville, Smithfield, Redersburg, Bloemfontein, join N1 via Wynburg, Ventersburg, Kroonstad, Pretoria, Polokwane, or via Brandfort, Theunissen, Welkom, Virginia, Orkney, Klerksdorp, Ventersdorp, Rustenburg, Northern, Thabazimbi, Liphalele, or via Parys, Fochville Carletonville to Johannesburg and return either way
- 7.1.1.2. Engcobo (Origin), Cape Town Taxi Rank(Cape Town) (Destination) ecbrcchd2441(31005D4000WB10200558)From Engcobo Taxi Rank via Tsomo, Cofimvaba, Queenstown, take R61 via Tarkastad, Cradock join Graaff-Reinet, Aberdeen, Bloemfontein, Leeu-Gamka, Laingsburg, Toiseriver, Worcester, Paarl take N6 via Cathcart, Stutterheim, King William's Town, East London, Port Alfred, Alexandria, or join R67 via Whittlesea, Fort Beaufort, Grahamstown, join N2 via Port

Elizabeth, Humansdorp, Plettenberg bay, Knysna, Wilderness, George, Mosselbay, Riversdale, Heideberg, Swellendam via Montagu or join R72 via Durbanville, Bellville, Milnerton, Kraaifontein, Kuilsriver, Stellenbosch join N2 via Caledon, Campsbay, Grabouw, Somerset west, Strand or join R397 via Molteno, Burgersdorp, Bethuli, Steynsberg, Middleburg or join N9 via Willowmore, Uniondale join N12 via Oudtshoorn, join R62 via Ladysmith, via Ceres, Wellington, Boland area, Khayelitsha, Nyanga, Phillipi, Langa to Cape Town and return either way.

- 7.1.1.3. Engcobo (Origin), Durban Taxi Rank (Destination) ecbrcchd2440(31005D20018410200557)From Engcobo Taxi Rang towards Mqanduli via Idutywa, Port St Johns, Lusikisiki, Flagstaff, Bizana, Port Edward or via Bulwa, Underberg, Bethlehem, Villiers, Standerton or towards Umtata via Tsolo Qumbu, Mount Frere, Mount Ayliff, Kokstad, Umzimkulu, Ixopo, Pietermaritzburg or via Portshepston to Durban and return either way.
- 7.1.1.4. Engcobo (Origin), Bizana (Destination) ecbrcchd241(31005D31001F10047013)From Ngcobo taxi rank join R61 to Umthatha Lebode, Ngqeleni, Port St Johns, Flagstaff, Bizana and return
- 7.1.1.5. Engcobo (Origin), Pretoria (Destination) ecbrcchd242(31005D1100HM10047014)From Ngcobo taxi rank join N1 to Bloemfontein, Germiston, Johannesburg, Pretoria and return.
- 7.1.1.6. Engcobo (Origin), Paarl (Destination) ecbrcchd239(31005D4100GH10047011)From Ngcobo taxi rank join R61 to Tsomo, Cofimvaba, Queenstown, Tarkatad, Cradock, Graafreinet, Arbedeen, Beaufort West, Lynsburg, Toiseriver, Wocester, Paarl and return
- 7.1.1.7. Engcobo (Origin), Kokstad (Destination) ecbrcchd238(31005D21009Z10047010)Passengers and their personal effects from Ngcobo join R61 to Umthatha join N2 to Tsolo, Qumbu, Mt'Frere, Mt' Ayliff, Kokstad, Mgababa and return
- 7.1.1.8. Engcobo (Origin), Welkom (Via Point 1), Rustenburg (Via Point 2), Klerksdorp (Destination) ecbrcchd244(31005D61009S10047016)From Ngcobo taxi rank join R30 to Welkom, Rusternburg, Klerksdorp and return on the same route
- 7.1.1.9. Engcobo (Origin), Pietermaritzburg (PMB/Msunduzi) (Destination) ecbrcchd243(31005D22068T10047015)From Ngcobo taxi rank join R61 to Umthatha join N2 to Umzimkhulu join R56 to Matatiele, Mt'Fletcher, Ixhopo, Richmond, Pietermaritzburg and return
- 7.1.1.1 Engcobo (Origin), Cape Town CBD (City of Cape Town) (Destination) ecbrcchd240(31005D4209SS10047012)From Ngcobo taxi rank join R61 to Umthatha via Mqanduli, join N2 to Idutywa, Butterworth, East London, King Williams'town, Grahamstown, Port Elizabeth, Cape Town and return.

1) AOECCHLB11370 2) SIDIMA GRAYTON SOPHANGISA 0 6204165744089 3) P.O. BOX 506, COFIMVABA, COFIMVABA, 5380 COFIMVABA TAXI ASSOCIATION

4) not available New OL

5) 1 x 13 (Seating)

4) not available New OI 6)

- 7.1.) Proposed List of Routes
- 7.1.1.) Minibus taxi-type service
- 7.1.1.1. Cofimvaba (Origin), Port Elizabeth (Destination) ecbrcud122(3100393100NP10047009)From Cofimvaba taxi rank join T61 and N6 to Cathcart, Seymour, Fort Beafort, Grahamstown join N2 to Port Elizabeth and return on the same route with passengers.
- 7.1.1.2. Cofimvaba (Origin), King Williams Town (Destination) ecbrcud121(31003931009P10047008)From Cofimvaba taxi rank join R61 and N6 to Cathcart, Stutterheim to King William's town and return
- 7.1.1.3. Cofimvaba (Origin), Butterworth (Destination) ecbrcud120(31003931002F10047007)From Cofimvaba taxi rank join R61 and T36 to Tsomo, NNdabakazi to Butterworth and return.
- 7.1.1.4. Cofimvaba (Origin), East London (Destination) ecbrcud119(31003931004U10047006)From Cofimvaba taxi rank join R61 and T36 to Tsomo, Ngqamakwe, Ndabakazi, join N2 to Kei River to East London and return.
- 7.1.1.5. Cofimvaba (Origin), Pretoria (Destination) ecbrcud118(3100391100HM10047005)From Cofimvaba taxi rank join R61 and N6 to Queenstown, Jamestown Aliwal North, Rouxville, Smithfield, Reedersburg, Bloemfontein, Welkom, Orkney, Klerksdorp, Rustenburg, join N1 to Johannesburg, Kroonstad, Parys, Vereeniging, Sasol, Pretoria and retun.
- 7.1.1.6. Cofimvaba (Origin), Durban Metro (Destination) ecbrcud117(31003921004R10047002)From Cofimvaba taxi rank join R61 to Ngcobo, Umthatha, join N2 via Tsolo to Qumbu, Mt Frere, Mt'Ayliff, Kokstad, Umzimkhulu join R56 to Durban.
- 7.1.1.7. Cofimvaba (Origin), Cape Town CBD (City of Cape Town) (Destination) ecbrcud116(3100394209SS10047001)Taxi passengers and their personal effects from Cofimvaba taxi rank join R61 and N6 to Queenstown, Tarkastad, Cradock, Graafreinet join N9 to Arbdeen, Beaufort West, Langeen, Lainsburg, Tourism, Deperence, Worcester, Paarl, Khayelitsha,

Langa, Gugulethu, Nyanga, Capetown and return the same route

1) AOECCHLB11370 2) L Tyutu 8303075999086

2

4) not available New OL

6)

3) V 8 NQUBELENI STREET, MFULENI, EERSTE

RIVER, 7100 5) 1 x 14 (Seating)

Gazette Number: CHRIS HANI (20 Oct 2015)

7.1.) Proposed List of Routes

7.1.1.) Charter service

7.1.1.1. Queenstown (Origin), Queenstown (Destination) - ecbrcchdchar003(3100HT3100HT00132880)The conveyence of persons and their personal effects on pre-arranged trips from Lukhanji municipality to points within RSA and return back

- 1) AOECCHLB11371 2) TAMSANQA EDWARD MEMA 1 5512126037083
- 4) not available New OL
- 6)

- 3) P.O.BOX 7, WHITTLESEA, EASTERN CAPE, 5360 WHITTLESEA UNCEDO SERVICE TAXI ASSOCIATION
- 5) 1 x 15 (Seating)

Gazette Number: CHRIS HANI (20 Oct 2015)

- 7.1.) Proposed List of Routes
- 7.1.1.) Minibus taxi-type service
- 7.1.1.1. Whittlesea/Sada (Origin), Umtata (Destination) ecbrcchd224(3100MO3100LI10046247)From authorized Whittlesea Rank, along R67, join R345 to Cathcart, join R351, along R61, join Tsomo Raod via Nqamakwe to Ndabakazi junction, join N2, join Tsomo Raod via Nqamakwe to Ndabakazi junction, join N2 via Butterworth to authorized Umtata Rank and return
- 7.1.1.2. Whittlesea/Sada (Origin), Cape Town CBD (City of Cape Town) (Destination) ecbrcchd223(3100MO4209SS10046246)From authorized Whittlesea Rank, along R67, join R61 via Cradock, join N9, along N9 via Graaff Reinet and Uniondale, join N12 towards George, join N2 towards Mosselbay, Somerset West to authorized Cape Town Rank ONLY off-loading on demarcated taxi stops WITHOUT loading and return the same route backwards.
- 7.1.1.3. Whittlesea/Sada (Origin), George (Destination) ecbrcchd221(3100MO41006410046245)From authorized Whittlesea Rank, along R67 via Fort Beaufort, join N2 via Grahamstown, Port Elizabeth and Knysna to authorized George Rank and return.
- 7.1.1.4. Whittlesea/Sada (Origin), George (Destination) ecbrcchd222(3100MO41006410046244)From authorized Whittlesea Rank, along R67, join R61 via Cradock, join N9, along N9 via Graaff Reinet and Uniondale, join N12, along N12 to authorized George Rank and return.
- 7.1.1.5. Whittlesea/Sada (Origin), Grahamstown (Destination) ecbrcchd220(3100MO31006E10046243)From authorized Whittlesea Rank, along R67 via Fort Beaufort, join N2 to authorized Grahamstown Rank and return.
- 7.1.1.6. Whittlesea/Sada (Origin), Fort Beaufort (Destination) ecbrcchd219(3100MO31005Q10046242)From authorized Whittlesea Rank, along R67 to authorized Fort Beaufort Rank and return.
- 7.1.1.7. Whittlesea/Sada (Origin), East London (Destination) ecbrcchd218(3100MO31004U10046241)From authorized Whittlesea Rank, along R67, join R345 to Cathcart, along N6, join Northeast Expressway to authorized East London Rank and return.
- 7.1.1.8. Whittlesea/Sada (Origin), Umtata (Destination) ecbrcchd225(3100MO3100LI10046248)From authorized Whittlesea Rank, along R67, join R345 to Cathcart, along R351, join R61 via Engcobo to authorized Umtata Rank and return.
- 7.1.1.9. Whittlesea (Hewu) (Origin), Cape Town Taxi Rank(Cape Town) (Destination) ecbrccd503(3001DS4000WB10201388)From Whittlesea Taxi Rank via Queenstown join R61 via Tarkastad, Cradock, join N9 via Graaff-Reinet, Aberdeen, turn right and join R61 via Beaufort West, join N1 via Laingsburg, Worcester, Wellington, Paarl, Durbanville, Milnerton, Kraaifontein, Kuilsriver, Stellenbosch, or via Fort Beaufort, Grahamstown join N2 via Port Elizabeth, Humansdorp, Plettenbergbay, Knysna, Wilderness, George, Mosselbay, Riversdale, Heidelberg, Swellendam, join R318 via Montagu, Robertson, Ashton, Villersdorp, Caledon, join N2 via Cansbaai, Hermanus, Grabouw, Somerset West, Strand, Ceres, Wellington, Boland Areas, Khayelitsha, Nyanga, Phillipi, Langa or join R397 via Molteno, Burgersdorp, Bethuli, join N1 via Richmond, Middleburg join N10 via Hannover, join N1 via Richmond, De Aar, Beaufort West to Cape Town and return either way on the same route.
- 7.1.1.1 Whittlesea/Sada (Origin), Whittlesea/Sada (Destination) ecbrcchd215(3100MO3100MO00046238)From authorized Whittlesea Rank, along R67 to Sada and Ekuphumleni and return.
- 7.1.1.1 Whittlesea (Hewu) (Origin), MESSINA TAXI RANK (Destination) ecbrccd502(3001DS5001CQ10201387)From Whittlesea Taxi Rank join R67 via Queenstown, join N6 via Jamestown, Aliwal North, Rouxville, Smithfield, Reddersburg, Bloemfontein, join N1 via Ventersburg, Kroonstad or join R26 via Zastron, Wepener, join R702 via Dewetsdorp, or via Branford, Theunissen, join R30 via Virginia, Welkom, Odendaalsrus, Bothaville, Orkney, Stilfontein, Klerksdorp, Ventersdorp, Rustenburg or via Potchefstroom, Sasolburg, Sebokeng, Vandebylpark, Lichtenburg, Swartruggens, or take R26 via Hobhouse, Ladybrand, Ficksburg, Fouriesburg, Bethlehem, Harrismith, Vrede, Standerton, Ermelo, take N17 via Batplas, Barberton, Bethal, Secunda, join R35 via Middelburg, Nelspruit, or join R26 via Hobhouse, Tweespruit, join R707 via Senekal, Petrustein, Helbron, Vereeniging, Meyerton, Alberton, Germiston, Boksburg, Benoni, Brakpan, Springs, Kempton Park, Tembisa, Sandton, Randburg, Krugersdorp, Roodepoort, Randfontein, Johannesburg, Soweto, Westonaria, Carletonville, Rustenburg, Marikana, Britz, Garankuwa, Mabopane, Themba, Wambath, Modimolle, Polokwane to Musina and return either way on the same route.
- 7.1.1.1 Whittlesea (Hewu) (Origin), Durban Taxi Rank (Destination) ecbrccd501(3001DS20018410201386)From Whittlesea Taxi Rank join R66 via Queenstown, join R392 via Dordrecht, Maclear, Tsolo, join N2, join R61 via Cofimvaba, Engcobo, Umtata, Tsomo, Ngqamakwe, Ndabakazi, join N2 via Butterworth, Idutywa, Tsolo, Qumbu, Mount Frere, Mount Ayliff,

1

- Kokstad, join R56 via UMzimkhulu, Harding, Port Shepstone, Umzinto, Ixopo, Amanzimtoti, Isipingo, Umlazi, via Richmond, Pietermaritzburg to Durban and return either way on the same routes.
- 7.1.1.1 Whittlesea (Uncedo) (Origin), King Williams Town (Destination) ecbrccd512(3001DU31009P10138505)From authorized Whittlesea rank, along R67 join R345 towards Carthcart turn right and join N6 towards Stutterheim turn right and join R346 to authorized King William's Town rank ONLY off-loading passengers on demarcated taxi stops WITHOUT loading enroute to the destination and return the same route backwards
- 7.1.1.1 Whittlesea (Uncedo) (Origin), Queenstown Taxi Rank (Destination) ecbrccd511(30012K3100M000138503)From authorized Whittlesea rank joining R61 to authorized Queenstown rank off-loading and loading passengers on designated taxi stops enroute to the destination and return the same route backwards WITHOUT Loading enroute.
- 7.1.1.1 Whittlesea/Sada (Origin), PARK CITY MAIN TAXI RANK (Johannesburg) (Destination) ecbrcch510(3100MO1000Z710138491)From authorized whittlesea rank along R67 join R61 towards Queenstown and
 join N6 towards James town, Alwal North, Rouxville,Smithfield, Reddersburg, bypass Bloemfontein join N1 towards
 Kroonstad to authorized rank in Johannesburg ONL off-loading WITHOUT loadind enroute and return the same rooute
 backwards
- 7.1.1.1 Whittlesea/Sada (Origin), Butterworth (Destination) ecbrcchd217(3100MO31002F10046240)From authorized Whittlesea Rank, along R67, join R345 to Cathcart, along R351, join R61 via Tsomo and Nqamakwe, join N2 to authorized Butterworth Rank and return.
- 7.1.1.1 Whittlesea/Sada (Origin), Lady Frere (Destination) ecbrcchd216(3100MO3100BC10046239)From authorized Whittlesea Rank, along R67, join R61 to Queenstown, along R396 to authorized Lady Frere Rank and return.

- 1) AOECCHLB11371 2) M Makhasi 6801056581080 2
- 4) not available New OL
- 6)

3) P.O. Box 286, Cala, Cala, 5455 Xalanga Taxi Association

5) 1 x 13 (Seating)

Gazette Number: CHRIS HANI (20 Oct 2015)

- 7.1.) Proposed List of Routes
- 7.1.1.) Minibus taxi-type service
- 7.1.1.1. Cala (Origin), Engcobo (Destination) ecbrcchd230(31002G31005D10046259)From Cala Rank, along R396, join unmarked road via Cala Pass to Engcobo and return.
- 7.1.1.2. Cala (Origin), Tsomo (Destination) ecbrcchd229(31002G3100L210046252)From Cala Rank, along unmarked road, join R61 to Tsomo and return.
- 7.1.1.3. Cala (Origin), Cofimvaba (Destination) ecbrcchd228(31002G31003910046251)From Cala Rank, along R396, join unmarked gravel road, along R61 to Cofimvaba Rank and return.
- 7.1.1.4. Cala (Origin), Cala (Destination) ecbrcchd227(31002G31002G00046250)From Cala Rank to Askeaton, Indwana, Seplana, Zuphaphasi, Manzimahle, Langanci, Mthingwevu, Taleni, Nbenge, Nyalasa, Sifondile, Mceula, Zikhonwane, Lafuta, Tsengiwe, Ncora, Mbewula, Manzimdaka, Mnxe, Mgwalana, Rabers and Endwana.
- 7.1.1.5. Cala (Origin), Elliot (Destination) ecbrcchd226(31002G31005400046249)From Cala Rank, along R396 to Elliot Rank and return.
- 7.1.1.6. Cala (Origin), Lady Frere (Destination) ecbrcchd231(31002G3100BC10046260)From Cala Rank, along R396 to Lady Frere Rank and return.
- 7.1.1.7. Cala (Origin), Indwe (Destination) ecbrcchd232(31002G31008I10046261)From Cala Rank, along R396, join secondary road to Indwe Rank and return.
- 7.1.1.8. Cala (Origin), Johannesburg Other (Johannesburg South) (Destination) ecbrcchd237(31002G12059J10046266)From Cala Rank, along R396 to Elliot, along R58 via Barkley East to Aliwal North, along N6 to Bloemfontein, along R30 via Theunissen and Orkney to Klerksdorp, along N12 via Potchefstroom to authorized Johannesburg Rank and return.
- 7.1.1.9. Cala (Origin), Johannesburg Other (Johannesburg South) (Destination) ecbrcchd236(31002G12059J10046265)From Cala Rank, along R396 to Elliot, along R58 via Barkley East to Aliwal North, along N6, join N1 bypassing Bloemfontein via Kroonstad and Vanderbijlpark to authorized Johannesburg Rank and return.
- 7.1.1.1 Cala (Origin), Cape Town CBD (City of Cape Town) (Destination) ecbrcchd235(31002G4209SS10046264)From Cala Rank, along R396 to Queenstown, along R61 via Cradock, join N9 to Aberdeen, along R61 to Beaufort West, along N1 via Laingsburg and Paarl to authorized Cape Town Rank and return.
- 7.1.1.1 Cala (Origin), Cape Town CBD (City of Cape Town) (Destination) ecbrcchd234(31002G4209SS10046263)From Cala Rank, along R396 to Queenstown, along N6 via Stutterheim, join R346 to King Williams Town, along N2 via Port Elizabeth, Mosselbay and Somerset West to authorized Cape Town Rank and return.
- 7.1.1.1 Cala (Origin), Dordrecht (Destination) ecbrcchd233(31002G31004H10046262)From Cala Rank, along R396, join secondary road to Indwe, along R56 to Dordrecht Rank and return.
- 7.1.1.1 Cala Taxi Rank (Origin), MESSINA TAXI RANK (Destination) ecbrcchd0238(3001DW5001CQ10201441)From Cala Taxi Rank along R396 via Elliot, via Barkley East, Aliwal North, or via Indwe, Dordrecht, Jamestown, Rouxville, Smithfield, Redersburg, Bloemfontein, or join N8 via Kimberley, join N1 via Ventersburg, Kroonstad, or join R392 via Herschel, Sterkspruit, or join R26 via Zastron, Wepener, join R07 via Senekal, Petrustein, Helbrow, Vereeniging, Meyerton, Alberton, Germiston, Boksburg, Benoni, Brakpan, Springs, Kemptonpark, Tembisa, Sandton, Randburg, Krugersdorp, Randfontein, Johannesburg, Soweto, Westonaria, Carletonville, Rustenburg or join R30 via Virginia, Welkom, Odendaalsrus, Bothaville, Orkney, Stilfontein, Klerksdorp, Potchefstroom, Sasolburg, Sebokeng, Vanderbeilpark, Lichtenburg, Swartruggens, Pretoria or join R26 via Lady Brand, Ficksburg, Fouriesburg, Bethlehem, Harrismith, Vrede, Standerton, Ermelo, join N17 via Bethal, Secunda, Middleburg, join N4 via Komartipoort, or join R392 via Ugie, Maclear, Mount Fletcher, Matatiele, Kokstad, or join R61 via Cofimvaba, Engcobo, Umtata or join R409 via Tsomo, join N2 via Butterworth, Idutywa, Tsolo, Qumbu or join R56 towards Umzimkulu, Harding, Portshepston, Richmond, Durban, Richardsbay, Howick, Escourt, Ladysmith, or via Marikana, Brits, Garankuwa, Mabopane, Themba, Wambath, Modimolle, Polokwane to Musina and return either way.
- 7.1.1.1 Cala Taxi Rank (Origin), Cape Town Taxi Rank(Cape Town) (Destination) ecbkrcchd0239(3001DW4000WB10201444)From Cala Taxi Rank via Lady Frere join R396 via Queenstown, take R61
 via Tarkastad, Cradock, join N9 via Graaff-Reinet, Aberdeen or join N6 via Cathcart, Stutterheim, King William's Town,
 East London, Port Alfred, Alexandria or take R67 via Whittlesea, Fortbeaufort, Grahamstown, join N2 via Port Elizabeth,
 Humansdorp, Plettenberg bay, Knysna, Wilderness, George, Mosselbay, Riversdale, Heideberg, Swellendam, Montagu
 or join R72 via Durbanville, Bellville, Milnerton, Kraaifontein, Kuilsriver, Stellenbosch or join R318 via Molteno,

1

Burgersdorp, Bethuli, join R56 via Steynsburg, Middleburg, De Aar, Britstown, Upington, Springbok, Malmasberry, Houtbay, Simonstown, or join N9 via Aberdeen, Willmore, Uniondale, join N12 via Oudtshoorn, join R62 via Ladysmith or via Ceres, Wellington, Boland Areas, Khayelitsha, Nyanga, Phillipi, Langa to Cape Town and return either way.

1) AOECCHLB11370 2) LIZO Mtwetwe 7906066027088

4) not available New OL

6)

3) P.O. BOX 235, ENGCOBO, ENGCOBO, 5050 Engcobo Bus Association

5) 1 x 21 (Seating)

Gazette Number: CHRIS HANI (20 Oct 2015)

- 7.1.) Proposed List of Routes
- 7.1.1.) Bus-type-service
- 7.1.1.1. Engcobo (Origin), Vredenburg (West Coast Peninsula) (Destination) ecbrcchdbus016(31005D4200IR10140142)Persons and their personal effects on a particular bus route from Engcobo along R61 to Cofimvaba, join N6 to Queentown joining R61 via Cradock, join N9 via Graff-Reinett to Aberdeen, join R61 to Beaufort West, join N1 via Laingsburg, Toise River, De Doorns, Worcester, Paarl, Cape Town, Velddrift to Vredenburg bus rank and return along the same route in the opposite direction.
- 7.1.1.2. Engcobo (Origin), Johannesburg Other (Johannesburg South) (Destination) ecbrcchdbus014(31005D12059J10136377)The conveyence of bus passengers and their personal effects from Engcobo join Join R61 to Indwe, Dordrecht, Jamestown, Aliwal North along N6 to Smithfield, Bloemfontein, Kroonstad, to Johannesburg park station to Pola park bus rank.
- 7.1.1.3. Engcobo (Origin), Philippi (City of Cape Town) (Destination) ecbrcchdbus003(31005D4209J210133745)Persons and their personal effects on a particular bus route from Engcobo along R61 to Cofimvaba, join N6 to Queentown joining R61 via Cradock, join N9 via Graff-Reinett to Aberdeen, join R61 to Beaufort West, join N1 via Laingsburg towards Paarl, join R300 to Stock Road to Joe Gqabi Bus rank and return along the same route in the opposite direction.
- 7.1.1.4. Engcobo (Origin), Johannesburg Other (Johannesburg South) (Destination) ecbrcchdbus005(31005D12059J10136005)The conveyence of bus passengers and their personal effects Engcobo join
 Join R61 to Indwe, Dordrecht, Jamestown, Aliwal North along N1 to Smithfield, Rouxville, Reddersburg, Dewetsdorp
 straight to Bloemfontein, Kroonstad, Vereeninging, Baragwanath, Johannesburg to Natalspruit

1) AOECCHLB11370 2) LIZO Mtwetwe 7906066027088

3) P.O. BOX 235, ENGCOBO, ENGCOBO, 5050 Engcobo Bus Association

5) 1 x 21 (Seating)

4) not available New OL

6)

- 7.1.) Proposed List of Routes
- 7.1.1.) Bus-type-service
- 7.1.1.1. Engcobo (Origin), Johannesburg Other (Johannesburg South) (Destination) ecbrcchdbus005(31005D12059J10136005)The conveyence of bus passengers and their personal effects Engcobo join Join R61 to Indwe, Dordrecht, Jamestown, Aliwal North along N1 to Smithfield, Rouxville, Reddersburg, Dewetsdorp straight to Bloemfontein, Kroonstad, Vereeninging, Baragwanath, Johannesburg to Natalspruit
- 7.1.1.2. Engcobo (Origin), Philippi (City of Cape Town) (Destination) ecbrcchdbus003(31005D4209J210133745)Persons and their personal effects on a particular bus route from Engcobo along R61 to Cofimvaba, join N6 to Queentown joining R61 via Cradock, join N9 via Graff-Reinett to Aberdeen, join R61 to Beaufort West, join N1 via Laingsburg towards Paarl, join R300 to Stock Road to Joe Gqabi Bus rank and return along the same route in the opposite direction.
- 7.1.1.3. Engcobo (Origin), Vredenburg (West Coast Peninsula) (Destination) ecbrcchdbus016(31005D4200IR10140142)Persons and their personal effects on a particular bus route from Engcobo along R61 to Cofimvaba, join N6 to Queentown joining R61 via Cradock, join N9 via Graff-Reinett to Aberdeen, join R61 to Beaufort West, join N1 via Laingsburg, Toise River, De Doorns, Worcester, Paarl, Cape Town, Velddrift to Vredenburg bus rank and return along the same route in the opposite direction.
- 7.1.1.4. Engcobo (Origin), Johannesburg Other (Johannesburg South) (Destination) ecbrcchdbus014(31005D12059J10136377)The conveyence of bus passengers and their personal effects from Engcobo join Join R61 to Indwe, Dordrecht, Jamestown, Aliwal North along N6 to Smithfield, Bloemfontein, Kroonstad, to Johannesburg park station to Pola park bus rank.

1) AOECCHLB11062 2) VUYO DERICK NTAMBO 7407185522083 QAMATA A/A, SECRETS HILL LOCATION, COFIMVABA, 5380 COFIMVABA TAXI ASSOCIATION 3

5) 1 x 15 (Seating) 4) not available New OL

6) Gazette Number: CHRIS HANI (20 Oct 2015)

- 7.1.) Proposed List of Routes
- 7.1.1.) Minibus taxi-type service
- 7.1.1.1. Cofimvaba (Origin), Port Elizabeth (Destination) ecbrcud122(3100393100NP10047009)From Cofimvaba taxi rank join T61 and N6 to Cathcart, Seymour, Fort Beafort, Grahamstown join N2 to Port Elizabeth and return on the same route with passengers.
- 7.1.1.2. Cofimvaba (Origin), King Williams Town (Destination) ecbrcud121(31003931009P10047008)From Cofimvaba taxi rank join R61 and N6 to Cathcart, Stutterheim to King William's town and return
- 7.1.1.3. Cofimvaba (Origin), Butterworth (Destination) ecbrcud120(31003931002F10047007)From Cofimvaba taxi rank join R61 and T36 to Tsomo, NNdabakazi to Butterworth and return.
- 7.1.1.4. Cofimvaba (Origin), East London (Destination) ecbrcud119(31003931004U10047006)From Cofimvaba taxi rank join R61 and T36 to Tsomo, Ngqamakwe, Ndabakazi, join N2 to Kei River to East London and return.
- 7.1.1.5. Cofimvaba (Origin), Pretoria (Destination) ecbrcud118(3100391100HM10047005)From Cofimvaba taxi rank join R61 and N6 to Queenstown, Jamestown Aliwal North, Rouxville, Smithfield, Reedersburg, Bloemfontein, Welkom, Orkney, Klerksdorp, Rustenburg, join N1 to Johannesburg, Kroonstad, Parys, Vereeniging, Sasol, Pretoria and retun.
- 7.1.1.6. Cofimvaba (Origin), Durban Metro (Destination) ecbrcud117(31003921004R10047002)From Cofimvaba taxi rank join R61 to Ngcobo, Umthatha, join N2 via Tsolo to Qumbu, Mt Frere, Mt'Ayliff, Kokstad, Umzimkhulu join R56 to Durban.
- 7.1.1.7. Cofimvaba (Origin), Cape Town CBD (City of Cape Town) (Destination) ecbrcud116(3100394209SS10047001)Taxi passengers and their personal effects from Cofimvaba taxi rank join R61 and N6 to Queenstown, Tarkastad, Cradock, Graafreinet join N9 to Arbdeen, Beaufort West, Langeen, Lainsburg, Tourism, Deperence, Worcester, Paarl, Khayelitsha, Langa, Gugulethu, Nyanga, Capetown and return the same route

1) AOECCHLB11150 2) X WILI 5503105720088

4) not available

6)

New OL

3) PO BOX 246, ILINGE TOWNSHIP, ILINGE, 5330 MACHIBINI-ILINGE TAXI ORGANISATION

5) 1 x 13 (Seating)

- 7.1.) Proposed List of Routes
- 7.1.1.) Minibus taxi-type service
- 7.1.1.1. Machibini (Origin), Durban Taxi Rank (Destination) ecbrochd0724(3001DR20018410209174)From Machibini taking DR08571 join R61 via Cofimvaba, Ngcobo or via Tsomo, Ngqamakhwe, via Butterworth, Idutywa, Mthatha, Tsolo, Qumbu, Mount Frere, Mount Ayliff, Kokstad, Harding, Portshepstone, Scotburough, Umgababa, Manzimtoti, Cleremont, Umlazi or join R61 Mthatha, via Port St Johns, Lusikisiki, Flagstaff, Bizana, Margate, Port Shepstone or join R54 from Kokstad via Mzimkhulu, Ixopo, Richmond, Pietermaritzburg, join N3 via Pinetown or join R41 via Lady Frere, Cala join R56 via Elliot, Ugie, Maclear, Mount Fletcher, Matatiele, Kokstad, Harding, Port Shepstone, Scotburough, Umgababa, Manzimtoti, Cleremont, Umlazi to Durban Taxi Rank, drop off and pick up and return either way on the same route.
- 7.1.1.2. Machibini (Origin), Cape Town Taxi Rank(Cape Town) (Destination) ecbrochd0723(3001DR4000WB10209173)From Machibini taking DR08571 join N6/R61 via Queenstown, via King William's Town, Peddie, Grahamstown, Port Elizabeth, Jeffrey's Bay, Humansdorp, Storms River, Plettenberg Bay, Knysna, Wilderness, George, Mossel Bay, Riversdale, Herdelberg, Swellendam, via Montagu, Robertson, Ashton, Villiersdorp, Gransbaai, Macassar, via Khayelitsha, Phillipi, (Joe Gqabi Rank), via Nyanga Rank, drop off, Gugulethu, Langa Rank drop off or from R61 join R67 towards Whittlesea via Fort Beaufort, Adelaide, Bedford, Cookhouse, Somerset East, join N9 via Abardeen, Graaff-Reinet, Beaufort West, Laingsburg, Worcester, Paarl, Belville, Kuilsrivier, Mfuleni, Delft, Khayelitsha, Phillipi, Nyanga, Gufulethu, Langa or join R61 via Queenstown, Tarkastad, Cradock, join N1 via Graaff-Reinet or join N6 towards Jamestown, turn left and join R397 via Sterkstroom, Molteno, Burgersdorp, Bethulie, join R56 via Steynsburg, Middleburg, join N10 via Hanover, De Aar, Britstown, Priska, Upington, join N14 via Springbok, join N7 via Malmesbury, Danoon, Tygerburg, Milnerton, Houtbay, Simonstown to Cape Town Taxi Rank, drop off and pick up and return either way on the same route.
- 7.1.1.3. Machibini (Origin), Messina (Destination) ecbrochd0722(3001DR5100DI10209172)From Machibini taking DR08571 and join N6/R61 via Queenstown, Jamestown, Aliwal North, Rouxville, Smithfield, Reddersberg, via Mangaung, Bloemfontein, join N1 via Kroonstad, Viljoenskroon, Vanderbijlpark, Vereeniging, Sharpville, Sebokeng, Evaton, Helderberg, Nigel, Devos, Alberton, Carletonville, Germiston, Springs, Benoni, Delmas, Johannesburg, join M1 via Soweto, Roodeport, Randfontein, Randburg, Krufersdorp, Britz, Mahikeng, Marikana, Rustenburg, Notham, or join R41 via Lady Frere, Cala join R56 via Elliot, turn left near Spar and join R58 via Barkley East, Lady Grey, Aliwal North, or join R41 and turn right and join R56 towards Dordrecht, Indwe, Elliot, or from R58 turn rigth towards Herschel, via Sterkspruit, Zastron, or join

R30 cia Ventersdorp, Coligny, Koster, Lichtenburg, Bakerville, Mafikeng, Notham, Gambly, Marikana, via Rustenburg, Makgolwaneng, Thabazimbi, Modintle, or join R21 via Kempton Park, Tembisa, Pretoria, Ga-Rankuwa, Mabopane, Soshanguve, Marokolng, Temba, Bela-Bela, Morgophong, Mokopane, Seshego, Tzaneen, Duivelskloof, Soekmekaar, or via Brandfort, Theunissen, Virginia, Welkom, Oendalsrus, Alanridge, Vredfort, Parys, Vierfontein, Orkney, Klerksdorp, Stilfontein, Potchefstroom, Delmas, Ogies, Westonoria, Orange Farm, Johannesburg, join N1 via Polokwana, Makhado, Thohoyandou or join Road towards Thaba Nchu, via Botshabelo, or join join R26 via Zastron, Wepenaar, join R701 via Hobhouse, Ladybrandt, Chlokolan, Ficksburg, Fourisburg, Clarens, Kestel, Bethelehem, Waden, Reitz, Cornelia, Villiers, Standerton, Morgenza, Emerlo, Bethal, Hendriena, Stoffberg, Globlersdal, Malherble's Halt, Roedlan, Zebediela, Tzaneen, Duivelskloof, Soekmekaar, Makhado, Thohoyandou to Messina, drop off and pick up and return either way on the same route.

- 7.1.1.4. Machibini (Origin), Lady Frere (Destination) ecbrochd0726(3001DR3100BC10209176)From Machibini, Mamfeneni, Mampondweni, Kopisi, Strongyard, Fransbury, Mtebele, Tyutyutyu, taking DR08571 join R41 to Lady Frere, drop off and pick up and return on the same route.
- 7.1.1.5. Machibini (Origin), Queenstown (Destination) ecbrcochd0725(3001DR3100HT00209175)From Machibini, Mamfeneni, Mampondweni, Kopisi, Strongyard, Fransbury, Mtebele, Tyutyutyu taking DR08571, via Ilinge, join R61 to Queenstown drop off and pick up and return on the same route.
- 1) AOECCHLB11256 2) TA NDOYIYA 5810215581080
- 4) not available New OL

6)

3) 1369 ZONE 3, EZIBELENI, EZIBELENI, 5320 QUEENSTOWN UNCEDO TAXI ASSOCIATION

5) 1 x 15 (Seating)

- 7.1.) Proposed List of Routes
- 7.1.1.) Minibus taxi-type service
- 7.1.1.1. Queenstown (Origin), Johannesburg Other (Johannesburg South) (Destination) ecbrcchd134(3100HT12059J10046147)From authorized Queenstown Rank, along N6 via Aliwal North and Smithfield, join the N1 and bypass Bloemfontein, along N1 via Kroonstad and the Kroonval Toll Gate to authorized Johannesburg Rank and return.
- 7.1.1.2. Queenstown (Origin), Dordrecht (Destination) ecbrcchd120(3100HT31004H10046131)From authorized Queenstown Rank, along R392 to authorized Dordrecht Rank and return.
- 7.1.1.3. Queenstown (Origin), Lady Frere (Destination) ecbrcchd119(3100HT3100BC10046130)From authorized Queenstown Rank, along N6, join R396 to authorized Lady Frere Rank and return.
- 7.1.1.4. Queenstown (Origin), East London (Destination) ecbrcchd118(3100HT31004U10046129)From authorized Queenstown Rank, along N6 via Stutterheim, join Northeast Expressway, along Fitzpatrick Road to authorized East London Rank and return
- 7.1.1.5. Queenstown (Origin), Mdantsane (East London) (Destination) ecbrcchd117(3100HT3204IW10046128)From authorized Queenstown Rank, along N6 to Stutterheim, join R346 to King Williams Town, along N2 to authorized Mdantsane Rank and return.
- 7.1.1.6. Queenstown (Origin), King Williams Town (Destination) ecbrcchd116(3100HT31009P10046127)From authorized Queenstown Rank, along N6 to Stutterheim, join R346 to authorized King Williams Town Rank and return.
- 7.1.1.7. Queenstown (Origin), Cradock (Destination) ecbrcchd115(3100HT31003H10046126)From authorized Queenstown Rank, along R61 via Tarkastad to Cradock and return.
- 7.1.1.8. Queenstown (Origin), Tarkastad (Destination) ecbrcchd114(3100HT3100KJ10046125)From authorized Queenstown Rank, along R61 to Tarkastad and return.
- 7.1.1.9. Queenstown (Origin), Butterworth (Destination) ecbrcchd113(3100HT31002F10046124)From authorized Queenstown Rank, along N6, along R61, join Tsomo Raod via Nqamakwe to Ndabakazi junction, join N2 to authorized Butterworth Rank and return.
- 7.1.1.1 Queenstown (Origin), Cofimvaba (Destination) ecbrcchd112(3100HT31003910046123)From authorized Queenstown Rank, along N6, join R61 to Cofimvaba Rank and return.
- 7.1.1.1 Queenstown (Origin), Whittlesea/Sada (Destination) ecbrcchd111(3100HT3100MO00046122)From authorized Queenstown Rank, along N6, join R67 to authorized Whittlesea Rank and return.
- 7.1.1.1 Queenstown (Origin), Thornhill (Tsolwana Rural) (Destination) ecbrcchd110(3100HT3200IJ10046121)From authorized Queenstown Rank, along R61 to Thornhill Rank and return.

- 7.1.1.1 Queenstown (Origin), Ilinge (Queenstown) (Destination) ecbrcchd109(3100HT320AGM00046120)From authorized Queenstown rank, along N6 to Lessyton, Ezibeleni and Ilinge and return.
- 7.1.1.1 Queenstown (Origin), Queenstown (Destination) ecbrcchd108(3100HT3100HT00046119)From authorized Queenstown Rank, along Victoria Road to Mlungisi and return.
- 7.1.1.1 Queenstown (Origin), Umtata (Destination) ecbrcchd137(3100HT3100LI10046150)From authorized Queenstown Rank, along N6, along R61 via Cofimvaba and Engcobo to authorized Umtata Rank and return.
- 7.1.1.1 Queenstown (Origin), Umtata (Destination) ecbrcchd136(3100HT3100LI10046149)From authorized Queenstown Rank, along N6, along R61, join Tsomo Raod via Nqamakwe to Ndabakazi junction, join N2, join Tsomo Raod via Nqamakwe to Ndabakazi junction, join N2 via Butterworth to authorized Umtata Rank and return.
- 7.1.1.1 Queenstown (Origin), Cape Town CBD (City of Cape Town) (Destination) ecbrcchd130(3100HT4209SS10046142)From authorized Queenstown Rank, along N6, join R61 via Cradock, join N9 via Graaff-Reinet and Uniondale, join N12 to Geoge, along N2 via Mossel Bay and Somerset West to authorized Cape Town Rank and return.
- 7.1.1.1 Queenstown (Origin), Cape Town CBD (City of Cape Town) (Destination) ecbrcchd129(3100HT4209SS10046141)From authorized Queenstown Rank, along N6, join R61, join R67 via Whittlesea, join N2 via Grahamstown and Somerset West to authorized Cape Town Rank and return.
- 7.1.1.1 Queenstown (Origin), Mosselbay (Destination) ecbrcchd128(3100HT4100EE10046140)From authorized Queenstown Rank, along N6, along R61 via Cradock, join N9, along N9 via Graaff Reinet and Uniondale, join N12, along N12 to George, along N2 to authorized Mosselbay Rank and return.
- 7.1.1.2 Queenstown (Origin), Mosselbay (Destination) ecbrcchd127(3100HT4100EE10046139)From authorized Queenstown Rank, along N6 to R61, along R61 to R67, along R67 via Whittlesea, join N2 via Grahamstown, Port Elizabeth and George to authorized Mosselbay Rank and return.
- 7.1.1.2 Queenstown (Origin), Welkom (Destination) ecbrcchd133(3100HT7100MF10046145)From authorized Queenstown Rank, along N6 via Aliwal North to Bloemfontein, along R30 via Theunissen to authorized Welkom Rank and return.
- 7.1.1.2 Queenstown (Origin), Sterkspruit (Destination) ecbrcchd132(3100HT3100K110046144)From authorized Queenstown Rank, along N6 via Jamestown to Aliwal North, along R58, along R392 via Herschel to authorized Sterkspruit Rank and return.
- 7.1.1.2 Queenstown (Origin), Cape Town CBD (City of Cape Town) (Destination) ecbrcchd131(3100HT4209SS10046143)From authorized Queenstown Rank, along N6, join R61 via Cradock, join N9 to Aberdeen, along R61 to Beaufort West, along N1 via Laingsburg and Paarl to authorized Cape Town Rank and return.
- 7.1.1.2 Queenstown (Origin), Durban CBD (Durban Metro) (Destination) ecbrcchd138(3100HT2206LS10046151)From authorized Queenstown Rank, along N6, along R61 via Cofimvaba to Umtata, along N2 via Qumbu and Mount Frere, bypassing Kokstad, along R56 via Umzimkulu and Pietermaritzburg, along N3 to authorized Durban Rank and return.
- 7.1.1.2 Queenstown (Origin), George (Destination) ecbrcchd125(3100HT41006410046136)From authorized Queenstown Rank, along N6 to R61, along R61 to R67, along R67 via Whittlesea, join N2 via Grahamstown, Port Elizabeth and Knysna to authorized George Rank and return.
- 7.1.1.2 Queenstown (Origin), Port Elizabeth (Destination) ecbrcchd124(3100HT3100NP10046135)From authorized Queenstown Rank, along N6 to R61, along R61 to R67, along R67 via Whittlesea, join N2 via Grahamstown to authorized Port Elizabeth Rank and return.
- 7.1.1.2 Queenstown (Origin), Burgersdorp (Destination) ecbrcchd123(3100HT31002C10046134)From authorized Queenstown Rank, along N6, join R56 to Molteno, along R397 to authorized Burgersdorp Rank and return.
- 7.1.1.2 Queenstown (Origin), Steynsburg (Destination) ecbrcchd122(3100HT3100K310046133)From authorized Queenstown Rank, along N6, join R56 via Molteno to authorized Steynsburg Rank and return.
- 7.1.1.2 Queenstown (Origin), George (Destination) ecbrcchd126(3100HT41006410046137)From authorized Queenstown Rank, along N6, along R61 via Cradock, join N9, along N9 via Graaff Reinet and Uniondale, join N12, along N12 to authorized George Rank and return.
- 7.1.1.3 Queenstown (Origin), Sterkstroom (Destination) ecbrcchd121(3100HT3100K210046132)From authorized Queenstown Rank, along N6, join R56 to authorized Sterkstroom Rank and return.
- 7.1.1.3 Queenstown (Origin), Johannesburg Other (Johannesburg South) (Destination) ecbrcchd135(3100HT12059J10046148)From authorized Queenstown Rank, along N6 via Aliwal North to Bloemfontein, along R30 via Theunissen and Orkney to Klerksdorp, along N12 via Potchefstroom to authorized Johannesburg Rank and return.

1) AOECCHLB11321 2) MADODA WITNESS MDUDU

4 6506145706081

4) not available New OL

6)

3) P.O. BOX 85, WHITTLESEA, WHITTLESEA, 5360 HEWU TAXI ASSOCIATION

5) 1 x 15 (Seating)

Gazette Number: CHRIS HANI (20 Oct 2015)

- 7.1.) Proposed List of Routes
- 7.1.1.) Minibus taxi-type service
- 7.1.1.1. Whittlesea/Sada (Origin), King Williams Town (Destination) ecbrcchd014(3100MO31009P10045992)From authorized Whittlesea Rank, along R67 to Fort Beaufort, along R63 via Alice to authorized King Williams Town Rank and return.
- 7.1.1.2. Whittlesea (Hewu) (Origin), Durban Taxi Rank (Destination) ecbrcchd0021(3001DS20018410201389)From Whittlesea Taxi Rank join R66 via Queenstown, join R392 via Dordrecht, Maclear, Tsolo, join R61 via Cofimvaba, Engcobo, Umtata, Tsomo, Ngqamakwe, Ndabakazi, join N2 via Butterworth, Idutywa, Tsolo, Qumbu, Mount Frere, Mount Ayliff, Kokstad, join R56 via Umzimkhulu, Harding, Port Shepstone, Umzinto, Ixopo, Amanzimtoti, Isipingo, Umlazi, via Richmnond, Pietermaritzburg to Durban and return either way on the same route.
- 7.1.1.3. Whittlesea (Hewu) (Origin), Cape Town Taxi Rank(Cape Town) (Destination) ecbrcchd0023(3001DS4000WB10201392)From Whittlesea Taxi Rank via Queenstown join R61 via Tarkastad, Cradock, join N9 via Graaff-Reinet, Aberdeen, turn right and join R61 via Beaufort West, join N1 via Laingsburg, Worcester, Wellington, Paarl, Durbanville, Milnerton, Kraaifontein, Kuilsriver, Stellenbosch, or via Fort Beaufort, Grahamstown, join N2 via Port Elizabeth, Humansdorp, Plettenbergbay, Knysna, Wilderness, George, Mosselbay, Riversdale, Heidelberg, Swellendam, join R318 via Montagu, Robertson, Ashton, Villersdorp, Caledon, join N2 via Cansbaai, Hermanus, Grabouw, Somerset West, Strand, Ceres, Wellington, Boland Areas, Khayelitsha, Nyanga, Phillipi, Langa, or join R397 via Molteno, Burgersdorp, Bethuli, join N1 via Richmond, Middleburg, join N10 via Hannover, join N1 via Richmond, De Aar, Beaufort West to Cape Town and return either way on the same route.
- 7.1.1.4. Whittlesea (Hewu) (Origin), MESSINA TAXI RANK (Destination) ecbrcchd0022(3001DS5001CQ10201391)From Whittlesea Taxi Rank join R67 via Queenstown, join N6 via Jamestown, Aliwal North, Rouxville, Smithfield, Reddersburg, Bloemfontein, join N1 via Ventersburg, Kroonstad, or join R26 via Zastron, Wepener, join R702 via Dewetsdorp, or via Bramfort, Theunissen, join R30 via Virginia, Welkom, Odendaalsrus, Bothaville, Orkney, Stifontein, Klerksdorp, Ventersdorp, Rustenburg, or via Potchefstroom, Sasolburg, Sebokeng, Vanderbylpark, Lichtenburg, Swartruggens, or take R26 via Hobhouse, Ladybrand, Fickburg, Foriesburg, Bethlehem, Harrismith, Vrede, Standerton, Ermelo, take N17 via Batplas, Barberton, Bethal, Secunda, join R35 via Middelburg, Nelspruit, or join R26 via Hobhouse, Tweespruit, join R707 via Senekal, Petrustein, Helbron, Vereeniging, Meyerton, Alberton, Germiston, Boksburg, Benoni, Brakpan, Springs, Kempton Park, Tembisa, Sandton, Randburg, Krugersdorp, Roodepoort, Randfontein, Johannesburg, Soweto, Westonaria, Carletonville, Rustenburg, Marikana, Britz, Garankuwa, Mabopane, Themba, Wambath, Modimolle, Polokwane, to Musina and return either way on the same route.
- 7.1.1.5. Whittlesea/Sada (Origin), Johannesburg Other (Johannesburg South) (Destination) ecbrcchd015(3100MO12059J10045993)From authorized Whittlesea Rank, along R67, join R61 to Queenstown, along N6 via Aliwal North and Smithfield, join the N1 and bypass Bloemfontein, along N1 via Kroonstad and the Kroonval Toll Gate to authorized Johannesburg Rank and return.
- 7.1.1.6. Whittlesea/Sada (Origin), Whittlesea/Sada (Destination) ecbrcchd011(3100MO3100MO00045989)From authorized Whittlesea Rank, along R67 to Lambo, McBride, Mkula, Kamastone, Didimana, Gonshini, Sada, Dyamala, Engojimi, Enbekweni, Qxton, Yonda, Zweledinga, Hakney, Muswa, Echibini and Eardley and return.
- 7.1.1.7. Whittlesea/Sada (Origin), Port Elizabeth (Destination) ecbrcchd016(3100MO3100NP10045994)From authorized Whittlesea Rank, along R67 via Fort Beaufort, join N2 via Grahamstown to authorized Port Elizabeth Rank and return.
- 7.1.1.8. Whittlesea/Sada (Origin), Mosselbay (Destination) ecbrcchd017(3100MO4100EE10045995)From authorized Whittlesea Rank, along R67 via Fort Beaufort, join N2 via Grahamstown, Port Elizabeth and George to authorized Mosselbay Rank and return.
- 7.1.1.9. Whittlesea/Sada (Origin), Cape Town CBD (City of Cape Town) (Destination) ecbrcchd018(3100MO4209SS10045996)From authorized Whittlesea Rank, along R67 via Fort Beaufort, join N2 via Grahamstown, Port Elizabeth, Mosselbay and Somerset West to authorized Cape Town Rank and return.
- 7.1.1.1 Whittlesea/Sada (Origin), Cape Town CBD (City of Cape Town) (Destination) ecbrcchd019(3100MO4209SS10045997)From authorized Whittlesea Rank, along R67, join R61, along R61 via Cradock, join N9 to Aberdeen, along R61 to Beaufort West, along N1 via Laingsburg and Paarl to authorized Cape Town Rank and return.
- 7.1.1.1 Whittlesea/Sada (Origin), Queenstown (Destination) ecbrcchd012(3100MO3100HT00045990)From authorized Whittlesea Rank, along R67, join R61 to authorized Queenstown Rank and return.

4

- Whittlesea/Sada (Origin), King Williams Town (Destination) ecbrcchd013(3100MO31009P10045991)From authorized 7 1 1 1 Whittlesea Rank, along R67, join R345 to Cathcart, along N6 to Stutterheim, along R346 to authorized King Williams Town Rank and return.
- 7.1.1.1 Whittlesea (Hewu) (Origin), Rustenburg Taxi Rank(Rustenburg) (Destination) ecbrcchd0011(3001DS6000YJ10190050)From Whittlesea taxi rank to Rustenburg taking R67 towards Queenstown, via Queenstion along N6 towards Jamestown, via Jamestown, Alwal North, Rouxville, along R28 towards Wepenaar, via Wepenaar, Houbhouse, Ladybrandt, Ficksburg, Clocolan, Bethelehem, Waden, Frede, Standerton, Bethalie, Emerlo, Caroline, Nelspruit, Middleberg, Secunda, Witbank, Polokwana or along N6 via Smithfield, Reddersburg, Bloemfontein, join N1 towards Kroonstad via Brandford, Theunesson, Virginia, Welkom, Bothaville, Oddendaalsrust, Klerksdorp, Johannesburg, Pretoria, Orkney, Ventersdorp, Debby to Rustenburg and return either way on the same routes
- 7.1.1.1 Whittlesea (Hewu) (Origin), Cape Town Taxi Rank(Cape Town) (Destination) ecbrcchd0012(3001DS4000WB10190052)From Whittlesea to Cape Town along R67 via Queenstown, Sterkstroom, Molteno, Burgesdorp, Venterstad, Colesburg, Middleburg Cape, or along R61 via Tarkastad, Cradock, Graaf-Reinet, Aberdeen, Willowmore, George, Oudtshoorn, Uniondale, Mosselbay, Riversdale, Stellenbosch, Strand or Beaufort West, Wocerster, Robertson, Paarl, Belville, Khayelitsha, Phillipi, Nyanga, Langa to Cape Town and return either way on the same routes
- 1) AOECCHLB11340 2) SIVUYILE MENDELA 8202275637084 3) 4 MORGENSTER PLACE, VICTORIA PARK,

4) not available New OL

QUEENSTOWN, 5320 5) 1 x 13 (Seating)

6)

Gazette Number: CHRIS HANI (20 Oct 2015)

7.1.) Proposed List of Routes

7.1.1.) Charter service

7.1.1.1. Queenstown (Origin), Queenstown (Destination) - ecbrcchdchar003(3100HT3100HT00132880)The conveyence of persons and their personal effects on pre-arranged trips from Lukhanji municipality to points within RSA and return back

1) AOECCHLB11340 2) GOODMAN MLULAMI KENTE 8

3) P.O. BOX 04, ENGCOBO, ENGCOBO, 5050 United Engcobo Taxi Association

6003036478087

5) 1 x 15 (Seating)

4) not available New OL

6)

- 7.1.) Proposed List of Routes
- 7.1.1.) Minibus taxi-type service
- 7.1.1.1. Engcobo (Origin), Durban Taxi Rank (Destination) ecbrcchd2440(31005D20018410200557)From Engcobo Taxi Rang towards Mqanduli via Idutywa, Port St Johns, Lusikisiki, Flagstaff, Bizana, Port Edward or via Bulwa, Underberg, Bethlehem, Villiers, Standerton or towards Umtata via Tsolo Qumbu, Mount Frere, Mount Ayliff, Kokstad, Umzimkulu, Ixopo, Pietermaritzburg or via Portshepston to Durban and return either way.
- 7.1.1.2. Engcobo (Origin), JOHANNESBURG PARK CITY MAIN TAXI RANK (Destination) ecbrcchd2442(31005D1001S010200559)From Engcobo via Elliot, Barkly East, Lady Grey, Sterkspruit, Zastron, Wepener, Hobhouse, Tweespruit, Verkeerdevlei, join N1 via Lady Brand, Clocolan, Wellington, Senekal, Heilbron, Sasolburg, Vereeniging, Natalspruit, Germiston, Voslorus, Daveyton, Witbank or via Indwe, Dordrecht, Jamestown, Aliwal North, Rouxville, Smithfield, Redersburg, Bloemfontein, join N1 via Wynburg, Ventersburg, Kroonstad, Pretoria, Polokwane, or via Brandfort, Theunissen, Welkom, Virginia, Orkney, Klerksdorp, Ventersdorp, Rustenburg, Northern, Thabazimbi, Liphalele, or via Parys, Fochville Carletonville to Johannesburg and return either way
- 7.1.1.3. Engcobo (Origin), Welkom (Via Point 1), Rustenburg (Via Point 2), Klerksdorp (Destination) ecbrcchd244(31005D61009S10047016)From Ngcobo taxi rank join R30 to Welkom, Rusternburg, Klerksdorp and return on the same route
- 7.1.1.4. Engcobo (Origin), Kokstad (Destination) ecbrcchd238(31005D21009Z10047010)Passengers and their personal effects from Ngcobo join R61 to Umthatha join N2 to Tsolo, Qumbu, Mt'Frere, Mt' Ayliff, Kokstad, Mgababa and return
- 7.1.1.5. Engcobo (Origin), Cape Town Taxi Rank(Cape Town) (Destination) ecbrcchd2441(31005D4000WB10200558)From Engcobo Taxi Rank via Tsomo, Cofimvaba, Queenstown, take R61 via Tarkastad, Cradock join Graaff-Reinet, Aberdeen, Bloemfontein, Leeu-Gamka, Laingsburg, Toiseriver, Worcester, Paarl take N6 via Cathcart, Stutterheim, King William's Town, East London, Port Alfred, Alexandria, or join R67 via Whittlesea, Fort Beaufort, Grahamstown, join N2 via Port Elizabeth, Humansdorp, Plettenberg bay, Knysna, Wilderness, George, Mosselbay, Riversdale, Heideberg, Swellendam via Montagu or join R72 via Durbanville, Bellville, Milnerton, Kraaifontein, Kuilsriver, Stellenbosch join N2 via Caledon, Campsbay, Grabouw, Somerset west, Strand or join R397 via Molteno, Burgersdorp, Bethuli, Steynsberg, Middleburg or join N9 via Willowmore, Uniondale join N12 via Oudtshoorn, join R62 via Ladysmith, via Ceres, Wellington, Boland area,

Khayelitsha, Nyanga, Phillipi, Langa to Cape Town and return either way.

- 7.1.1.6. Engcobo (Origin), Pietermaritzburg (PMB/Msunduzi) (Destination) ecbrcchd243(31005D22068T10047015)From Ngcobo taxi rank join R61 to Umthatha join N2 to Umzimkhulu join R56 to Matatiele, Mt'Fletcher, Ixhopo, Richmond, Pietermaritzburg and return
- 7.1.1.7. Engcobo (Origin), Pretoria (Destination) ecbrcchd242(31005D1100HM10047014)From Ngcobo taxi rank join N1 to Bloemfontein, Germiston, Johannesburg, Pretoria and return.
- 7.1.1.8. Engcobo (Origin), Bizana (Destination) ecbrcchd241(31005D31001F10047013)From Ngcobo taxi rank join R61 to Umthatha Lebode, Ngqeleni, Port St Johns, Flagstaff, Bizana and return
- 7.1.1.9. Engcobo (Origin), Cape Town CBD (City of Cape Town) (Destination) ecbrcchd240(31005D4209SS10047012)From Ngcobo taxi rank join R61 to Umthatha via Mqanduli, join N2 to Idutywa, Butterworth, East London, King Williams'town, Grahamstown, Port Elizabeth, Cape Town and return.
- 7.1.1.1 Engcobo (Origin), Paarl (Destination) ecbrcchd239(31005D4100GH10047011)From Ngcobo taxi rank join R61 to Tsomo, Cofimvaba, Queenstown, Tarkatad, Cradock, Graafreinet, Arbedeen, Beaufort West, Lynsburg, Toiseriver, Wocester, Paarl and return

1) AOECCHLB11340 2) Fumbathile Dlamini 5510285191089

 P.O Box 82, Cofimvaba, Cofimvaba, 5380 COFIMVABA TAXI ASSOCIATION

not available
 N

New OL

5) 1 x 9 (Seating)

6)

Gazette Number: CHRIS HANI (20 Oct 2015)

- 7.1.) Proposed List of Routes
- 7.1.1.) Minibus taxi-type service
- 7.1.1.1. Cofimvaba (Origin), Port Elizabeth (Destination) ecbrcud122(3100393100NP10047009)From Cofimvaba taxi rank join T61 and N6 to Cathcart, Seymour, Fort Beafort, Grahamstown join N2 to Port Elizabeth and return on the same route with passengers.
- 7.1.1.2. Cofimvaba (Origin), King Williams Town (Destination) ecbrcud121(31003931009P10047008)From Cofimvaba taxi rank join R61 and N6 to Cathcart, Stutterheim to King William's town and return
- 7.1.1.3. Cofimvaba (Origin), Butterworth (Destination) ecbrcud120(31003931002F10047007)From Cofimvaba taxi rank join R61 and T36 to Tsomo, NNdabakazi to Butterworth and return.
- 7.1.1.4. Cofimvaba (Origin), East London (Destination) ecbrcud119(31003931004U10047006)From Cofimvaba taxi rank join R61 and T36 to Tsomo, Ngqamakwe, Ndabakazi, join N2 to Kei River to East London and return.
- 7.1.1.5. Cofimvaba (Origin), Pretoria (Destination) ecbrcud118(3100391100HM10047005)From Cofimvaba taxi rank join R61 and N6 to Queenstown, Jamestown Aliwal North, Rouxville, Smithfield, Reedersburg, Bloemfontein, Welkom, Orkney, Klerksdorp, Rustenburg, join N1 to Johannesburg, Kroonstad, Parys, Vereeniging, Sasol, Pretoria and retun.
- 7.1.1.6. Cofimvaba (Origin), Durban Metro (Destination) ecbrcud117(31003921004R10047002)From Cofimvaba taxi rank join R61 to Ngcobo, Umthatha, join N2 via Tsolo to Qumbu, Mt Frere, Mt'Ayliff, Kokstad, Umzimkhulu join R56 to Durban.
- 7.1.1.7. Cofimvaba (Origin), Cape Town CBD (City of Cape Town) (Destination) ecbrcud116(3100394209SS10047001)Taxi passengers and their personal effects from Cofimvaba taxi rank join R61 and N6 to Queenstown, Tarkastad, Cradock, Graafreinet join N9 to Arbdeen, Beaufort West, Langeen, Lainsburg, Tourism, Deperence, Worcester, Paarl, Khayelitsha, Langa, Gugulethu, Nyanga, Capetown and return the same route

1) AOECCHLB113412) LUYOLO WAXA 9302045394088

3) P.O BOX 1179, QUEENSTOWN, QUEENSTOWN, 5320

4) not available New OL

5) 1 x 15 (Seating)

3)

Gazette Number: CHRIS HANI (20 Oct 2015)

- 7.1.) Proposed List of Routes
- 7.1.1.) Charter service
- 7.1.1.1. Queenstown (Origin), Queenstown (Destination) ecbrcchdchar007(3100HT3100HT00133837)The conveyence of persons and their personal effects on pre-arranged trips from Queenstown to points within RSA and return with the same

6

1) AOECCHLB10990 2) ZENZILE WITNESS NTONI 2 5508165673085 3) 412 Ramwcwana Street, Kwazamuxolo, Noupoort, 5950

4) not available New OL

5) 1 x 21 (Seating)

6)

Gazette Number: CHRIS HANI (20 Oct 2015)

- 7.1.) Proposed List of Routes
- 7.1.1.) Charter service
- 7.1.1.1. Middelburg EC (Origin), Middelburg EC (Destination) ecbrcchdchar020(3100DM3100DM00136626)The conveyence of persons and their personal effects on pre-arranged trips from from Middleburg to points within RSA and return back.
- 1) AOECCHLB10990 2) Lennox V Xabendleni 6312075634082 3) P.O. Box 504, Elliot, Elliot, 5460 Elliot Taxi Association

4) not available

New OL

5) 1 x 15 (Seating)

6)

Gazette Number: CHRIS HANI (20 Oct 2015)

- 7.1.) Proposed List of Routes
- 7.1.1.) Minibus taxi-type service
- 7.1.1.1. Elliot (Origin), Johannesburg Other (Johannesburg South) (Destination) ecbrcchd010(31005412059J10045988)From authorized Elliot Rank, along R58 via Aliwal North then along N6 through Smithfield, join the N1 and bypass Bloemfontein, along N1 to Kroonstad, along R76 via Orkney to Klerksdorp, along N12 via Potchefstroom to authorized Johannesburg Rank and return.
- 7.1.1.2. Elliot (Origin), Cape Town CBD (City of Cape Town) (Destination) ecbrcchd009(3100544209SS10045987)From authorized Elliot Rank, along R56 via Molteno to Middelburg, along N9 to N10 turn-off to Hanover, then along N1 via Beaufort West and Laingsburg to authorized Cape Town Rank and return.
- 7.1.1.3. Elliot (Origin), Barkly East (Destination) ecbrcchd008(31005431000U10045986)From authorized Elliot Rank, along R58 to Barkly East Rank and return. (May be operated in reverse direction)
- 7.1.1.4. Elliot (Origin), Indwe (Destination) ecbrcchd007(31005431008I10045985)From authorized Elliot Rank, along R56 to Indwe Rank and return.
- 7.1.1.5. Elliot (Origin), Engcobo (Destination) ecbrcchd006(31005431005D10045984)From authorized Elliot Rank, unmarked road via Cala Pass to Engcobo and return.
- 7.1.1.6. Elliot (Origin), Ugie (Destination) ecbrcchd005(3100543100L810045983)From authorized Elliot Rank, along R56 to Ugie Rank and return.
- 7.1.1.7. Elliot (Origin), Cala (Destination) ecbrcchd004(31005431002G00045982)From authorized Elliot Rank, along R396 to Cala Rank and return.
- 7.1.1.8. Elliot (Origin), Cape Town CBD (City of Cape Town) (Destination) ecbrcchd247(3100544209SS10048013)From Elliot to Queenstown, Tarkastad, Cradock, Graaff Reinet, Aberdeen, Beaufort West, Cape Town and return.
- 7.1.1.9. Elliot (Origin), Pietermaritzburg (PMB/Msunduzi) (Destination) ecbrcchd245(31005422068T10048012)From Elliot taxi rank to Ugie, Maclear, Tsolo, Ioin N2 to Durban, Pietermaritzburg and return.
- 7.1.1.1 Elliot (Origin), Port Elizabeth (Destination) ecbrcchd248(3100543100NP10048011)From Elliot taxi rank to Queenstown, Fort Beaufort, Grahamstown, Port Elizabeth and return.
- 7.1.1.1 Elliot (Origin), Cape Town CBD (City of Cape Town) (Destination) ecbrcchd246(3100544209SS10048010)From Elliot Taxi rank to Engcobo, join R61 to Tsomo, Ngqamakwe, join N2 to East London, King William's Town, Grahamstown, Port Elizabeth, Cape Town and return.
- 7.1.1.1 Elliot (Origin), Rustenburg (Destination) ecbrcchd249(3100546100IN10048009)From Elliot Taxi rank to Barkley East, Aliwal North, Bloemfontein, Welkom, Klerksdorp, Ventersdorp, Rustenburg and return.

1) AOECCHLB10998 2) M Yamile 5006285753085

6

4) not available New OL

6)

- 3) P.O Box 506, Cofimvaba, Cofimvaba, 5380 COFIMVABA TAXI ASSOCIATION
- 5) 1 x 26 (Seating)

Gazette Number: CHRIS HANI (20 Oct 2015)

7.1.) Proposed List of Routes

- 7.1.1.) Minibus taxi-type service
- 7.1.1.1. Cofimvaba (Origin), Port Elizabeth (Destination) ecbrcud122(3100393100NP10047009)From Cofimvaba taxi rank join T61 and N6 to Cathcart, Seymour, Fort Beafort, Grahamstown join N2 to Port Elizabeth and return on the same route with passengers.
- 7.1.1.2. Cofimvaba (Origin), King Williams Town (Destination) ecbrcud121(31003931009P10047008)From Cofimvaba taxi rank join R61 and N6 to Cathcart, Stutterheim to King William's town and return
- 7.1.1.3. Cofimvaba (Origin), Butterworth (Destination) ecbrcud120(31003931002F10047007)From Cofimvaba taxi rank join R61 and T36 to Tsomo, NNdabakazi to Butterworth and return.
- 7.1.1.4. Cofimvaba (Origin), East London (Destination) ecbrcud119(31003931004U10047006)From Cofimvaba taxi rank join R61 and T36 to Tsomo, Ngqamakwe, Ndabakazi, join N2 to Kei River to East London and return.
- 7.1.1.5. Cofimvaba (Origin), Pretoria (Destination) ecbrcud118(3100391100HM10047005)From Cofimvaba taxi rank join R61 and N6 to Queenstown, Jamestown Aliwal North, Rouxville, Smithfield, Reedersburg, Bloemfontein, Welkom, Orkney, Klerksdorp, Rustenburg, join N1 to Johannesburg, Kroonstad, Parys, Vereeniging, Sasol, Pretoria and retun.
- 7.1.1.6. Cofimvaba (Origin), Durban Metro (Destination) ecbrcud117(31003921004R10047002)From Cofimvaba taxi rank ioin R61 to Ngcobo, Umthatha, join N2 via Tsolo to Qumbu, Mt Frere, Mt'Ayliff, Kokstad, Umzimkhulu join R56 to Durban.
- 7.1.1.7. Cofimvaba (Origin), Cape Town CBD (City of Cape Town) (Destination) ecbrcud116(3100394209SS10047001)Taxi passengers and their personal effects from Cofimvaba taxi rank join R61 and N6 to Queenstown, Tarkastad, Cradock, Graafreinet join N9 to Arbdeen, Beaufort West, Langeen, Lainsburg, Tourism, Deperence, Worcester, Paarl, Khayelitsha, Langa, Gugulethu, Nyanga, Capetown and return the same route
- 1) AOECCHLB110102) NOSIPHIWO NCOKAZI 67090307170863) BLOCKFF, PRETORIA, PRETORIA, 0012 United Engcobo Taxi Association
- 4) not available New OL

5) 1 x 21 (Seating) Gazette Number: CHRIS HANI (20 Oct 2015) 6)

- 7.1.) Proposed List of Routes
- 7.1.1.) Minibus taxi-type service
- 7.1.1.1. Engcobo (Origin), JOHANNESBURG PARK CITY MAIN TAXI RANK (Destination) ecbrcchd2442(31005D1001S010200559)From Engcobo via Elliot, Barkly East, Lady Grey, Sterkspruit, Zastron, Wepener, Hobhouse, Tweespruit, Verkeerdevlei, join N1 via Lady Brand, Clocolan, Wellington, Senekal, Heilbron, Sasolburg, Vereeniging, Natalspruit, Germiston, Voslorus, Daveyton, Witbank or via Indwe, Dordrecht, Jamestown, Aliwal North. Rouxville, Smithfield, Redersburg, Bloemfontein, join N1 via Wynburg, Ventersburg, Kroonstad, Pretoria, Polokwane, or via Brandfort, Theunissen, Welkom, Virginia, Orkney, Klerksdorp, Ventersdorp, Rustenburg, Northern, Thabazimbi, Liphalele, or via Parys, Fochville Carletonville to Johannesburg and return either way
- 7.1.1.2. Engcobo (Origin), Welkom (Via Point 1), Rustenburg (Via Point 2), Klerksdorp (Destination) ecbrcchd244(31005D61009S10047016)From Ngcobo taxi rank join R30 to Welkom, Rusternburg, Klerksdorp and return on the same route
- 7.1.1.3. Engcobo (Origin), Pietermaritzburg (PMB/Msunduzi) (Destination) ecbrcchd243(31005D22068T10047015)From Ngcobo taxi rank join R61 to Umthatha join N2 to Umzimkhulu join R56 to Matatiele, Mt'Fletcher, Ixhopo, Richmond, Pietermaritzburg and return
- 7.1.1.4. Engcobo (Origin), Paarl (Destination) ecbrcchd239(31005D4100GH10047011)From Ngcobo taxi rank join R61 to Tsomo, Cofimvaba, Queenstown, Tarkatad, Cradock, Graafreinet, Arbedeen, Beaufort West, Lynsburg, Toiseriver, Wocester, Paarl and return
- 7.1.1.5. Engcobo (Origin), Cape Town CBD (City of Cape Town) (Destination) ecbrcchd240(31005D4209SS10047012)From Ngcobo taxi rank join R61 to Umthatha via Mqanduli, join N2 to Idutywa, Butterworth, East London, King Williams'town, Grahamstown, Port Elizabeth, Cape Town and return.
- 7.1.1.6. Engcobo (Origin), Bizana (Destination) ecbrcchd241(31005D31001F10047013)From Ngcobo taxi rank join R61 to Umthatha Lebode, Ngqeleni, Port St Johns, Flagstaff, Bizana and return
- 7.1.1.7. Engcobo (Origin), Pretoria (Destination) ecbrcchd242(31005D1100HM10047014)From Ngcobo taxi rank join N1 to Bloemfontein, Germiston, Johannesburg, Pretoria and return.
- 7.1.1.8. Engcobo (Origin), Kokstad (Destination) ecbrcchd238(31005D21009Z10047010)Passengers and their personal effects from Ngcobo join R61 to Umthatha join N2 to Tsolo, Qumbu, Mt'Frere, Mt' Ayliff, Kokstad, Mgababa and return

- 7.1.1.9. Engcobo (Origin), Cape Town Taxi Rank(Cape Town) (Destination) ecbrcchd2441(31005D4000WB10200558)From Engcobo Taxi Rank via Tsomo, Cofimvaba, Queenstown, take R61 via Tarkastad, Cradock join Graaff-Reinet, Aberdeen, Bloemfontein, Leeu-Gamka, Laingsburg, Toiseriver, Worcester, Paarl take N6 via Cathcart, Stutterheim, King William's Town, East London, Port Alfred, Alexandria, or join R67 via Whittlesea, Fort Beaufort, Grahamstown, join N2 via Port Elizabeth, Humansdorp, Plettenberg bay, Knysna, Wilderness, George, Mosselbay, Riversdale, Heideberg, Swellendam via Montagu or join R72 via Durbanville, Bellville, Milnerton, Kraaifontein, Kuilsriver, Stellenbosch join N2 via Caledon, Campsbay, Grabouw, Somerset west, Strand or join R397 via Molteno, Burgersdorp, Bethuli, Steynsberg, Middleburg or join N9 via Willowmore, Uniondale join N12 via Oudtshoorn, join R62 via Ladysmith, via Ceres, Wellington, Boland area, Khayelitsha, Nyanga, Phillipi, Langa to Cape Town and return either way.
- 7.1.1.1 Engcobo (Origin), Durban Taxi Rank (Destination) ecbrcchd2440(31005D20018410200557)From Engcobo Taxi Rang towards Mqanduli via Idutywa, Port St Johns, Lusikisiki, Flagstaff, Bizana, Port Edward or via Bulwa, Underberg, Bethlehem, Villiers, Standerton or towards Umtata via Tsolo Qumbu, Mount Frere, Mount Ayliff, Kokstad, Umzimkulu, Ixopo, Pietermaritzburg or via Portshepston to Durban and return either way.

1) AOECCHLB11061 2) MZIWAMANDLA BOFULA

9 5806125312087

4) not available New OL

6)

- 3) P.O BOX 506, COFIMVABA, OFIMVABA, 5380 COFIMVABA TAXI ASSOCIATION
- 5) 1 x 15 (Seating)

Gazette Number: CHRIS HANI (20 Oct 2015)

- 7.1.) Proposed List of Routes
- 7.1.1.) Minibus taxi-type service
- 7.1.1.1. Cofimvaba (Origin), Port Elizabeth (Destination) ecbrcud122(3100393100NP10047009)From Cofimvaba taxi rank join T61 and N6 to Cathcart, Seymour, Fort Beafort, Grahamstown join N2 to Port Elizabeth and return on the same route with passengers.
- 7.1.1.2. Cofimvaba (Origin), King Williams Town (Destination) ecbrcud121(31003931009P10047008)From Cofimvaba taxi rank join R61 and N6 to Cathcart, Stutterheim to King William's town and return
- 7.1.1.3. Cofimvaba (Origin), Butterworth (Destination) ecbrcud120(31003931002F10047007)From Cofimvaba taxi rank join R61 and T36 to Tsomo, NNdabakazi to Butterworth and return.
- 7.1.1.4. Cofimvaba (Origin), East London (Destination) ecbrcud119(31003931004U10047006)From Cofimvaba taxi rank join R61 and T36 to Tsomo, Ngqamakwe, Ndabakazi, join N2 to Kei River to East London and return.
- 7.1.1.5. Cofimvaba (Origin), Pretoria (Destination) ecbrcud118(3100391100HM10047005)From Cofimvaba taxi rank join R61 and N6 to Queenstown, Jamestown Aliwal North, Rouxville, Smithfield, Reedersburg, Bloemfontein, Welkom, Orkney, Klerksdorp, Rustenburg, join N1 to Johannesburg, Kroonstad, Parys, Vereeniging, Sasol, Pretoria and retun.
- 7.1.1.6. Cofimvaba (Origin), Durban Metro (Destination) ecbrcud117(31003921004R10047002)From Cofimvaba taxi rank join R61 to Ngcobo, Umthatha, join N2 via Tsolo to Qumbu, Mt Frere, Mt'Ayliff, Kokstad, Umzimkhulu join R56 to Durban.
- 7.1.1.7. Cofimvaba (Origin), Cape Town CBD (City of Cape Town) (Destination) ecbrcud116(3100394209SS10047001)Taxi passengers and their personal effects from Cofimvaba taxi rank join R61 and N6 to Queenstown, Tarkastad, Cradock, Graafreinet join N9 to Arbdeen, Beaufort West, Langeen, Lainsburg, Tourism, Deperence, Worcester, Paarl, Khayelitsha, Langa, Gugulethu, Nyanga, Capetown and return the same route
- 1) AOECCHLB11075 2) Kauta Mxoli Pambuka 7104285732080 3) P.O.BOX 42, COFIMVABA, COFIMVABA, 5380 COFIMVABA TAXI ASSOCIATION

4) not available New OL 5) 1 x 21 (Seating)

- 7.1.) Proposed List of Routes
- 7.1.1.) Minibus taxi-type service
- 7.1.1.1. Cofimvaba (Origin), Port Elizabeth (Destination) ecbrcud122(3100393100NP10047009)From Cofimvaba taxi rank join T61 and N6 to Cathcart, Seymour, Fort Beafort, Grahamstown join N2 to Port Elizabeth and return on the same route with passengers.
- 7.1.1.2. Cofimvaba (Origin), King Williams Town (Destination) ecbrcud121(31003931009P10047008)From Cofimvaba taxi rank join R61 and N6 to Cathcart, Stutterheim to King William's town and return
- 7.1.1.3. Cofimvaba (Origin), Butterworth (Destination) ecbrcud120(31003931002F10047007)From Cofimvaba taxi rank join R61 and T36 to Tsomo, NNdabakazi to Butterworth and return.

- 7.1.1.4. Cofimvaba (Origin), East London (Destination) ecbrcud119(31003931004U10047006)From Cofimvaba taxi rank join R61 and T36 to Tsomo, Ngqamakwe, Ndabakazi, join N2 to Kei River to East London and return.
- 7.1.1.5. Cofimvaba (Origin), Pretoria (Destination) ecbrcud118(3100391100HM10047005)From Cofimvaba taxi rank join R61 and N6 to Queenstown, Jamestown Aliwal North, Rouxville, Smithfield, Reedersburg, Bloemfontein, Welkom, Orkney, Klerksdorp, Rustenburg, join N1 to Johannesburg, Kroonstad, Parys, Vereeniging, Sasol, Pretoria and retun.
- 7.1.1.6. Cofimvaba (Origin), Durban Metro (Destination) ecbrcud117(31003921004R10047002)From Cofimvaba taxi rank join R61 to Ngcobo, Umthatha, join N2 via Tsolo to Qumbu, Mt Frere, Mt'Ayliff, Kokstad, Umzimkhulu join R56 to Durban.
- 7.1.1.7. Cofimvaba (Origin), Cape Town CBD (City of Cape Town) (Destination) ecbrcud116(3100394209SS10047001)Taxi passengers and their personal effects from Cofimvaba taxi rank join R61 and N6 to Queenstown, Tarkastad, Cradock, Graafreinet join N9 to Arbdeen, Beaufort West, Langeen, Lainsburg, Tourism, Deperence, Worcester, Paarl, Khayelitsha, Langa, Gugulethu, Nyanga, Capetown and return the same route

1) AOECCHLB11076 2) L A Lisa 5202105821083

3) P O BOX 94, ENGCOBO, ENGCOBO, 5050 United Engcobo Taxi Association

4) not available New OL 5) 1 x 15 (Seating)

6)

Gazette Number: CHRIS HANI (20 Oct 2015)

7.1.) Proposed List of Routes

- 7.1.1.) Minibus taxi-type service
- 7.1.1.1. Engcobo (Origin), Kokstad (Destination) ecbrcchd238(31005D21009Z10047010)Passengers and their personal effects from Ngcobo join R61 to Umthatha join N2 to Tsolo, Qumbu, Mt'Frere, Mt' Ayliff, Kokstad, Mgababa and return
- 7.1.1.2. Engcobo (Origin), Paarl (Destination) ecbrcchd239(31005D4100GH10047011)From Ngcobo taxi rank join R61 to Tsomo, Cofimvaba, Queenstown, Tarkatad, Cradock, Graafreinet, Arbedeen, Beaufort West, Lynsburg, Toiseriver, Wocester, Paarl and return
- 7.1.1.3. Engcobo (Origin), Cape Town CBD (City of Cape Town) (Destination) ecbrcchd240(31005D4209SS10047012)From Ngcobo taxi rank join R61 to Umthatha via Mqanduli, join N2 to Idutywa, Butterworth, East London, King Williams'town, Grahamstown, Port Elizabeth, Cape Town and return.
- 7.1.1.4. Engcobo (Origin), Bizana (Destination) ecbrcchd241(31005D31001F10047013)From Ngcobo taxi rank join R61 to Umthatha Lebode, Ngqeleni, Port St Johns, Flagstaff, Bizana and return
- 7.1.1.5. Engcobo (Origin), Pretoria (Destination) ecbrcchd242(31005D1100HM10047014)From Ngcobo taxi rank join N1 to Bloemfontein, Germiston, Johannesburg, Pretoria and return.
- 7.1.1.6. Engcobo (Origin), Pietermaritzburg (PMB/Msunduzi) (Destination) ecbrcchd243(31005D22068T10047015)From Ngcobo taxi rank join R61 to Umthatha join N2 to Umzimkhulu join R56 to Matatiele, Mt'Fletcher, Ixhopo, Richmond, Pietermaritzburg and return
- 7.1.1.7. Engcobo (Origin), Welkom (Via Point 1), Rustenburg (Via Point 2), Klerksdorp (Destination) ecbrcchd244(31005D61009S10047016)From Ngcobo taxi rank join R30 to Welkom, Rusternburg, Klerksdorp and return on the same route
- 7.1.1.8. Engcobo (Origin), JOHANNESBURG PARK CITY MAIN TAXI RANK (Destination) ecbrcchd2442(31005D1001S010200559)From Engcobo via Elliot, Barkly East, Lady Grey, Sterkspruit, Zastron, Wepener, Hobhouse, Tweespruit, Verkeerdevlei, join N1 via Lady Brand, Clocolan, Wellington, Senekal, Heilbron, Sasolburg, Vereeniging, Natalspruit, Germiston, Voslorus, Daveyton, Witbank or via Indwe, Dordrecht, Jamestown, Aliwal North, Rouxville, Smithfield, Redersburg, Bloemfontein, join N1 via Wynburg, Ventersburg, Kroonstad, Pretoria, Polokwane, or via Brandfort, Theunissen, Welkom, Virginia, Orkney, Klerksdorp, Ventersdorp, Rustenburg, Northern, Thabazimbi, Liphalele, or via Parys, Fochville Carletonville to Johannesburg and return either way
- 7.1.1.9. Engcobo (Origin), Cape Town Taxi Rank(Cape Town) (Destination) ecbrcchd2441(31005D4000WB10200558)From Engcobo Taxi Rank via Tsomo, Cofimvaba, Queenstown, take R61 via Tarkastad, Cradock join Graaff-Reinet, Aberdeen, Bloemfontein, Leeu-Gamka, Laingsburg, Toiseriver, Worcester, Paarl take N6 via Cathcart, Stutterheim, King William's Town, East London, Port Alfred, Alexandria, or join R67 via Whittlesea, Fort Beaufort, Grahamstown, join N2 via Port Elizabeth, Humansdorp, Plettenberg bay, Knysna, Wilderness, George, Mosselbay, Riversdale, Heideberg, Swellendam via Montagu or join R72 via Durbanville, Bellville, Milnerton, Kraaifontein, Kuilsriver, Stellenbosch join N2 via Caledon, Campsbay, Grabouw, Somerset west, Strand or join R397 via Molteno, Burgersdorp, Bethuli, Steynsberg, Middleburg or join N9 via Willowmore, Uniondale join N12 via Oudtshoorn, join R62 via Ladysmith, via Ceres, Wellington, Boland area, Khayelitsha, Nyanga, Phillipi, Langa to Cape Town and return either way.
- 7.1.1.1 Engcobo (Origin), Durban Taxi Rank (Destination) ecbrcchd2440(31005D20018410200557)From Engcobo Taxi Rang

towards Mqanduli via Idutywa, Port St Johns, Lusikisiki, Flagstaff, Bizana, Port Edward or via Bulwa, Underberg, Bethlehem, Villiers, Standerton or towards Umtata via Tsolo Qumbu, Mount Frere, Mount Ayliff, Kokstad, Umzimkulu, Ixopo, Pietermaritzburg or via Portshepston to Durban and return either way.

1) AOECCHLB11079 2) B. SAKATI 7701255630085

. ...

4) not available New OL

6)

- 3) P.O. BOX 4, ENGCOBO, ENGCOBO, 5050 United Engcobo Taxi Association
- 5) 1 x 15 (Seating)

Gazette Number: CHRIS HANI (20 Oct 2015)

- 7.1.) Proposed List of Routes
- 7.1.1.) Minibus taxi-type service
- 7.1.1.1. Engcobo (Origin), Durban Taxi Rank (Destination) ecbrcchd2440(31005D20018410200557)From Engcobo Taxi Rang towards Mqanduli via Idutywa, Port St Johns, Lusikisiki, Flagstaff, Bizana, Port Edward or via Bulwa, Underberg, Bethlehem, Villiers, Standerton or towards Umtata via Tsolo Qumbu, Mount Frere, Mount Ayliff, Kokstad, Umzimkulu, Ixopo, Pietermaritzburg or via Portshepston to Durban and return either way.
- 7.1.1.2. Engcobo (Origin), Cape Town Taxi Rank(Cape Town) (Destination) ecbrcchd2441(31005D4000WB10200558)From Engcobo Taxi Rank via Tsomo, Cofimvaba, Queenstown, take R61 via Tarkastad, Cradock join Graaff-Reinet, Aberdeen, Bloemfontein, Leeu-Gamka, Laingsburg, Toiseriver, Worcester, Paarl take N6 via Cathcart, Stutterheim, King William's Town, East London, Port Alfred, Alexandria, or join R67 via Whittlesea, Fort Beaufort, Grahamstown, join N2 via Port Elizabeth, Humansdorp, Plettenberg bay, Knysna, Wilderness, George, Mosselbay, Riversdale, Heideberg, Swellendam via Montagu or join R72 via Durbanville, Bellville, Milnerton, Kraaifontein, Kuilsriver, Stellenbosch join N2 via Caledon, Campsbay, Grabouw, Somerset west, Strand or join R397 via Molteno, Burgersdorp, Bethuli, Steynsberg, Middleburg or join N9 via Willowmore, Uniondale join N12 via Oudtshoorn, join R62 via Ladysmith, via Ceres, Wellington, Boland area, Khayelitsha, Nyanga, Phillipi, Langa to Cape Town and return either way.
- 7.1.1.3. Engcobo (Origin), JOHANNESBURG PARK CITY MAIN TAXI RANK (Destination) ecbrcchd2442(31005D1001S010200559)From Engcobo via Elliot, Barkly East, Lady Grey, Sterkspruit, Zastron, Wepener, Hobhouse, Tweespruit, Verkeerdevlei, join N1 via Lady Brand, Clocolan, Wellington, Senekal, Heilbron, Sasolburg, Vereeniging, Natalspruit, Germiston, Voslorus, Daveyton, Witbank or via Indwe, Dordrecht, Jamestown, Aliwal North, Rouxville, Smithfield, Redersburg, Bloemfontein, join N1 via Wynburg, Ventersburg, Kroonstad, Pretoria, Polokwane, or via Brandfort, Theunissen, Welkom, Virginia, Orkney, Klerksdorp, Ventersdorp, Rustenburg, Northern, Thabazimbi, Liphalele, or via Parys, Fochville Carletonville to Johannesburg and return either way
- 7.1.1.4. Engcobo (Origin), Kokstad (Destination) ecbrcchd238(31005D21009Z10047010)Passengers and their personal effects from Ngcobo join R61 to Umthatha join N2 to Tsolo, Qumbu, Mt'Frere, Mt' Ayliff, Kokstad, Mgababa and return
- 7.1.1.5. Engcobo (Origin), Paarl (Destination) ecbrcchd239(31005D4100GH10047011)From Ngcobo taxi rank join R61 to Tsomo, Cofimvaba, Queenstown, Tarkatad, Cradock, Graafreinet, Arbedeen, Beaufort West, Lynsburg, Toiseriver, Wocester, Paarl and return
- 7.1.1.6. Engcobo (Origin), Cape Town CBD (City of Cape Town) (Destination) ecbrcchd240(31005D4209SS10047012)From Ngcobo taxi rank join R61 to Umthatha via Mqanduli, join N2 to Idutywa, Butterworth, East London, King Williams'town, Grahamstown, Port Elizabeth, Cape Town and return.
- 7.1.1.7. Engcobo (Origin), Bizana (Destination) ecbrcchd241(31005D31001F10047013)From Ngcobo taxi rank join R61 to Umthatha Lebode, Nggeleni, Port St Johns, Flagstaff, Bizana and return
- 7.1.1.8. Engcobo (Origin), Pretoria (Destination) ecbrcchd242(31005D1100HM10047014)From Ngcobo taxi rank join N1 to Bloemfontein, Germiston, Johannesburg, Pretoria and return.
- 7.1.1.9. Engcobo (Origin), Pietermaritzburg (PMB/Msunduzi) (Destination) ecbrcchd243(31005D22068T10047015)From Ngcobo taxi rank join R61 to Umthatha join N2 to Umzimkhulu join R56 to Matatiele, Mt'Fletcher, Ixhopo, Richmond, Pietermaritzburg and return
- 7.1.1.1 Engcobo (Origin), Welkom (Via Point 1), Rustenburg (Via Point 2), Klerksdorp (Destination) ecbrcchd244(31005D61009S10047016)From Ngcobo taxi rank join R30 to Welkom, Rusternburg, Klerksdorp and return on the same route

1) AOECCHLB11117 2) FIKILE GLADSTONE TWALO 9 5609065589080

3) P.O.BOX107, WHITTLESEA, EASTERN CAPE, 5320

4) not available New OL

5) 1 x 32 (Seating)

6)

- 7.1.) Proposed List of Routes
- 7.1.1.) Charter service
- 7.1.1.1. Queenstown (Origin), Queenstown (Destination) ecbrcchdchar003(3100HT3100HT00132880)The conveyence of persons and their personal effects on pre-arranged trips from Lukhanji municipality to points within RSA and return back

1) AOECCHLB111722) VN Qononda 5605150790088

3) P O BOX 06, NTABETHEMBA, QUEENSTOWN, 5320

4) not available New OL

5) 1 x 36 (Seating)

6)

- 7.1.) Proposed List of Routes
- 7.1.1.) Charter service
- 7.1.1.1. Lukanji Rural (Origin), Lukanji Rural (Destination) ecbrcchdchar026(3100C83100C800146524)The conveyence of persons and their personal effects on pre-arranged trips from Ntabethemba (Lukhanji Municipality) to places within RSA to and return with the same

- 1) AOECCHLB10961 2) DGWILISI HALAM 4001017557087 3
- 4) not available New OL
- 6)

- 3) POBOX 9405, QUEENSTOWN, QUEENSTOUN, 5320 Vaalbank Taxi Association
- 5) 1 x 15 (Seating)

Gazette Number: CHRIS HANI (20 Oct 2015)

- 7.1.) Proposed List of Routes
- 7.1.1.) Minibus taxi-type service
- 7.1.1.1. Lady Frere Taxi Rank (Origin), Cape Town Taxi Rank(Cape Town) (Destination) ecbrcchd2120(30014K4000WB10200424)From Vaalbank Taxi Rank via Lady Frere join R396 via Queenstown, take R61 via Tarkastad, Cradock, join N9 via Graaff-Reinet, Aberdeen, or join N6 via Cathcart, Stutterheim, King William's Town, East London, Port Alfred, Alexandria, or join R67 via Whittlesea, Fort Beaufort, Grahamstown, join N2 via Port Elizabeth, Humansdorp, Plettenberg Bay, Knysna, Wilderness, George, Mosselbay, Riversdale, Heideberg, Swellendam, via Montagu, or join R72 via Durbanville, Bellville, Milnerton, Kraaifontein, Kuilsriver, Stellenbosch, or join R318 via Ashton, Villersdorp, join N2 via Caledon, Cansbaai, Grabouw, Somerset West, Strand or join R397 via Molteno, Burgersdorp, Bethuli, join R56 via Steynsburg, Middleburg, De Aar, Britstown, Upington, Springbok, Malmasberry, Houtbay, Simonstown or join N9 via Arbedeen, Willmore, Uniondale, join N12 via Oudtshoorn, join R62 via Ladysmith, or via Ceres, Wellington, Boland Areas, Khayelitsha, Nyanga, Phillipi, Langa to Cape Town and return either way.
- 7.1.1.2. Lady Frere Taxi Rank (Origin), MESSINA TAXI RANK (Destination) ecbrcchd2121(30014K5001CQ10200436)From Vaalbank Taxi Rank via Lady Frere join R396 via Queenstown via Jamestown, Aliwal North, Rouxville, Smithfield, Redderburg, Bloemfontein, or join N8 via Kimberley, join N1 via Ventersburg, Kroonstad, or join R26 via Zastron, Wepener, join R702 via Dewetsdorp or join R26 via Hobhouse, Tweespruit, join R707 via Senekal, Petrustein, Helbrow, Vereeniging, Meyerton, Alberton, Germiston, Boksburg, Benoni, Brakpan, Springs, Kemptonpark, Tembisa, Sandton, Randburg, Krugersdorp, Randfontein, Johannesburg, Soweto, Westonaria, Carletonville, Rustenburg, or join R30 via Virginia, Welkom, Odendaalsrus, Bothaville, Orkney, Stilfontein, Klerksdorp, Potchefstroom, Sasolburg, Sebokeng, Vanderbeilpark, Lichtenburg, Swartruggens, Pretoria, or join R26 via Hobhouse, Lady Brand, Ficksburg, Fouriesburg, Bethlehem, Harrismith, Vrede, Standerton, Ermelo, join N17 via Bethal, Secunda, Middleburg, join N4 via Komatipoort, or join R392 via Dordrecht, Indwe, Cala, join R56 via Elliot, Ugie, Maclear, Mount Fletcher, Matatiele, Kokstad, or join R61 via Cofimvaba, Engcobo, or join R409 via Tsomo, join N2 via Butterworth, Idutywa, Umtata, Tsolo, Qumbu, or join R56 towards Umzimkulu, Harding, Portshepston, Richmond, Durban, Richardsbay, Howick, Escourt, Ladysmith, or via Marikana, Britz, Garankuwa, Mabopane, Themba, Wambath, Modimolle, Polokwane to Musina and return either way.
- 7.1.1.3. Lady Frere AA (Lady Frere) (Origin), Lady Frere Taxi Rank (Destination) ecbrcchd2122(3201IO30014K00200439)From Jojweni, Zigquthu, Zwartwater, Qoqodala, Tsembeyi, Buffeldorrens, Mgqukhwebe, Bankies, Mhlanga, Macubeni, Guba, Maqubela, Greyspan, Cumakala, Ngqanda, Zingcaceni, Manyosi, Bhoqo, Ngonyama, Dubeni, Matyhantya, Makhapusi, Percy, Trust, Hala No. 1, Hala No. 2, or join second road towards Indwe, or unmarked gravel road via Maqashu, Ezingqolweni, Lower Ndonga, Soplan, Lubisi, Askenton, or via Ngcuka, Ngqoko, Bengu, Lanti, Mbinzana, Luqololo, Rwantsana, Tshatshu, Nkolonga, Sikhwanqeni, Nqiningana, Bolotwa, Mpotulo, Xonxa, Kundulu, Gqebenya, Cacadu, Mount Authur to Vaalbank Taxi Rank and return either way.
- 7.1.1.4. Queenstown (Origin), Cofimvaba (Destination) ecbrcchd112(3100HT31003910046123)From authorized Queenstown Rank, along N6, join R61 to Cofimvaba Rank and return.
- 7.1.1.5. Queenstown (Origin), Butterworth (Destination) ecbrcchd113(3100HT31002F10046124)From authorized Queenstown Rank, along N6, along R61, join Tsomo Raod via Nqamakwe to Ndabakazi junction, join N2 to authorized Butterworth Rank and return.
- 7.1.1.6. Queenstown (Origin), Tarkastad (Destination) ecbrcchd114(3100HT3100KJ10046125)From authorized Queenstown Rank, along R61 to Tarkastad and return.
- 7.1.1.7. Queenstown (Origin), King Williams Town (Destination) ecbrcchd116(3100HT31009P10046127)From authorized Queenstown Rank, along N6 to Stutterheim, join R346 to authorized King Williams Town Rank and return.
- 7.1.1.8. Queenstown (Origin), East London (Destination) ecbrcchd118(3100HT31004U10046129)From authorized Queenstown Rank, along N6 via Stutterheim, join Northeast Expressway, along Fitzpatrick Road to authorized East London Rank and return
- 7.1.1.9. Queenstown (Origin), Lady Frere (Destination) ecbrcchd119(3100HT3100BC10046130)From authorized Queenstown Rank, along N6, join R396 to authorized Lady Frere Rank and return.
- 7.1.1.1 Queenstown (Origin), Sterkstroom (Destination) ecbrcchd121(3100HT3100K210046132)From authorized Queenstown Rank, along N6, join R56 to authorized Sterkstroom Rank and return.
- 7.1.1.1 Queenstown (Origin), Steynsburg (Destination) ecbrcchd122(3100HT3100K310046133)From authorized Queenstown Rank, along N6, join R56 via Molteno to authorized Steynsburg Rank and return.
- 7.1.1.1 Queenstown (Origin), Burgersdorp (Destination) ecbrcchd123(3100HT31002C10046134)From authorized Queenstown Rank, along N6, join R56 to Molteno, along R397 to authorized Burgersdorp Rank and return.

- 7.1.1.1 Queenstown (Origin), Port Elizabeth (Destination) ecbrcchd124(3100HT3100NP10046135)From authorized Queenstown Rank, along N6 to R61, along R61 to R67, along R67 via Whittlesea, join N2 via Grahamstown to authorized Port Elizabeth Rank and return.
- 7.1.1.1 Queenstown (Origin), George (Destination) ecbrcchd125(3100HT41006410046136)From authorized Queenstown Rank, along N6 to R61, along R61 to R67, along R67 via Whittlesea, join N2 via Grahamstown, Port Elizabeth and Knysna to authorized George Rank and return.
- 7.1.1.1 Queenstown (Origin), George (Destination) ecbrcchd126(3100HT41006410046137)From authorized Queenstown Rank, along N6, along R61 via Cradock, join N9, along N9 via Graaff Reinet and Uniondale, join N12, along N12 to authorized George Rank and return.
- 7.1.1.1 Queenstown (Origin), Mosselbay (Destination) ecbrcchd127(3100HT4100EE10046139)From authorized Queenstown Rank, along N6 to R61, along R61 to R67, along R67 via Whittlesea, join N2 via Grahamstown, Port Elizabeth and George to authorized Mosselbay Rank and return.
- 7.1.1.1 Queenstown (Origin), Mosselbay (Destination) ecbrcchd128(3100HT4100EE10046140)From authorized Queenstown Rank, along N6, along R61 via Cradock, join N9, along N9 via Graaff Reinet and Uniondale, join N12, along N12 to George, along N2 to authorized Mosselbay Rank and return.
- 7.1.1.1 Queenstown (Origin), Cape Town CBD (City of Cape Town) (Destination) ecbrcchd129(3100HT4209SS10046141)From authorized Queenstown Rank, along N6, join R61, join R67 via Whittlesea, join N2 via Grahamstown and Somerset West to authorized Cape Town Rank and return.
- 7.1.1.1 Queenstown (Origin), Cape Town CBD (City of Cape Town) (Destination) ecbrcchd130(3100HT4209SS10046142)From authorized Queenstown Rank, along N6, join R61 via Cradock, join N9 via Graaff-Reinet and Uniondale, join N12 to Geoge, along N2 via Mossel Bay and Somerset West to authorized Cape Town Rank and return.
- 7.1.1.2 Queenstown (Origin), Cape Town CBD (City of Cape Town) (Destination) ecbrcchd131(3100HT4209SS10046143)From authorized Queenstown Rank, along N6, join R61 via Cradock, join N9 to Aberdeen, along R61 to Beaufort West, along N1 via Laingsburg and Paarl to authorized Cape Town Rank and return.
- 7.1.1.2 Queenstown (Origin), Sterkspruit (Destination) ecbrcchd132(3100HT3100K110046144)From authorized Queenstown Rank, along N6 via Jamestown to Aliwal North, along R58, along R392 via Herschel to authorized Sterkspruit Rank and return.
- 7.1.1.2 Queenstown (Origin), Welkom (Destination) ecbrcchd133(3100HT7100MF10046145)From authorized Queenstown Rank, along N6 via Aliwal North to Bloemfontein, along R30 via Theunissen to authorized Welkom Rank and return.
- 7.1.1.2 Queenstown (Origin), Johannesburg Other (Johannesburg South) (Destination) ecbrcchd134(3100HT12059J10046147)From authorized Queenstown Rank, along N6 via Aliwal North and Smithfield, join the N1 and bypass Bloemfontein, along N1 via Kroonstad and the Kroonval Toll Gate to authorized Johannesburg Rank and return.
- 7.1.1.2 Queenstown (Origin), Johannesburg Other (Johannesburg South) (Destination) ecbrcchd135(3100HT12059J10046148)From authorized Queenstown Rank, along N6 via Aliwal North to Bloemfontein, along R30 via Theunissen and Orkney to Klerksdorp, along N12 via Potchefstroom to authorized Johannesburg Rank and return.
- 7.1.1.2 Queenstown (Origin), Umtata (Destination) ecbrcchd136(3100HT3100LI10046149)From authorized Queenstown Rank, along N6, along R61, join Tsomo Raod via Nqamakwe to Ndabakazi junction, join N2, join Tsomo Raod via Nqamakwe to Ndabakazi junction, join N2 via Butterworth to authorized Umtata Rank and return.
- 7.1.1.2 Queenstown (Origin), Umtata (Destination) ecbrcchd137(3100HT3100LI10046150)From authorized Queenstown Rank, along N6, along R61 via Cofimvaba and Engcobo to authorized Umtata Rank and return.
- 7.1.1.2 Queenstown (Origin), Durban CBD (Durban Metro) (Destination) ecbrcchd138(3100HT2206LS10046151)From authorized Queenstown Rank, along N6, along R61 via Cofimvaba to Umtata, along N2 via Qumbu and Mount Frere, bypassing Kokstad, along R56 via Umzimkulu and Pietermaritzburg, along N3 to authorized Durban Rank and return.
- 7.1.1.2 Queenstown (Origin), Ezibeleni AA (Queenstown) (Destination) ecbrcchd211(3100HT32041500046233)From authorized Queenstown rank, along N6 to Lessyton and Ezibeleni and return.
- 7.1.1.2 Queenstown (Origin), Molteno (Destination) ecbrcchd213(3100HT3100E510046235)From authorized Queenstown Rank, along N6, join R56 to Molteno and return.
- 7.1.1.3 Queenstown (Origin), Johannesburg Other (Johannesburg South) (Destination) ecbrcchd214(3100HT12059J10046236)From authorized Queenstown Rank, along N6 via Aliwal North to Rouxville, along R26 via Wepener, Bethlehem, Frankfort, Vanderbijlpark and Vereeniging to authorized Johannesburg Rank and return.

7.1.1.3 Queenstown (Origin), Vaalbank (Queenstown) (Destination) - ecbrcchd212(3100HT320AGR00047758)From authorized Queenstown Rank, along N6 to Vaalbank and return (May operate in reverse direction).

1) AOECCHLB10962 2) V N Beta 5702245759085

3) P O BOX 4, ENGCOBO, ENGCOBO, 5050 United Engcobo Taxi Association

4) not available

New OL

5) 1 x 15 (Seating)

6)

Gazette Number: CHRIS HANI (20 Oct 2015)

- 7.1.) Proposed List of Routes
- 7.1.1.) Minibus taxi-type service
- 7.1.1.1. Engcobo (Origin), Kokstad (Destination) ecbrcchd238(31005D21009Z10047010)Passengers and their personal effects from Ngcobo join R61 to Umthatha join N2 to Tsolo, Qumbu, Mt'Frere, Mt' Ayliff, Kokstad, Mgababa and return
- 7.1.1.2. Engcobo (Origin), Paarl (Destination) ecbrcchd239(31005D4100GH10047011)From Ngcobo taxi rank join R61 to Tsomo, Cofimvaba, Queenstown, Tarkatad, Cradock, Graafreinet, Arbedeen, Beaufort West, Lynsburg, Toiseriver, Wocester, Paarl and return
- 7.1.1.3. Engcobo (Origin), Cape Town CBD (City of Cape Town) (Destination) ecbrcchd240(31005D4209SS10047012)From Ngcobo taxi rank join R61 to Umthatha via Mqanduli, join N2 to Idutywa, Butterworth, East London, King Williams'town, Grahamstown, Port Elizabeth, Cape Town and return.
- 7.1.1.4. Engcobo (Origin), Bizana (Destination) ecbrcchd241(31005D31001F10047013)From Ngcobo taxi rank join R61 to Umthatha Lebode, Ngqeleni, Port St Johns, Flagstaff, Bizana and return
- 7.1.1.5. Engcobo (Origin), Pretoria (Destination) ecbrcchd242(31005D1100HM10047014)From Ngcobo taxi rank join N1 to Bloemfontein, Germiston, Johannesburg, Pretoria and return.
- 7.1.1.6. Engcobo (Origin), Pietermaritzburg (PMB/Msunduzi) (Destination) ecbrcchd243(31005D22068T10047015)From Ngcobo taxi rank join R61 to Umthatha join N2 to Umzimkhulu join R56 to Matatiele, Mt'Fletcher, Ixhopo, Richmond, Pietermaritzburg and return
- 7.1.1.7. Engcobo (Origin), Welkom (Via Point 1), Rustenburg (Via Point 2), Klerksdorp (Destination) ecbrcchd244(31005D61009S10047016)From Ngcobo taxi rank join R30 to Welkom, Rusternburg, Klerksdorp and return on the same route
- 7.1.1.8. Engcobo (Origin), Durban Taxi Rank (Destination) ecbrcchd2440(31005D20018410200557)From Engcobo Taxi Rang towards Mqanduli via Idutywa, Port St Johns, Lusikisiki, Flagstaff, Bizana, Port Edward or via Bulwa, Underberg, Bethlehem, Villiers, Standerton or towards Umtata via Tsolo Qumbu, Mount Frere, Mount Ayliff, Kokstad, Umzimkulu, Ixopo, Pietermaritzburg or via Portshepston to Durban and return either way.
- 7.1.1.9. Engcobo (Origin), Cape Town Taxi Rank(Cape Town) (Destination) ecbrcchd2441(31005D4000WB10200558)From Engcobo Taxi Rank via Tsomo, Cofimvaba, Queenstown, take R61 via Tarkastad, Cradock join Graaff-Reinet, Aberdeen, Bloemfontein, Leeu-Gamka, Laingsburg, Toiseriver, Worcester, Paarl take N6 via Cathcart, Stutterheim, King William's Town, East London, Port Alfred, Alexandria, or join R67 via Whittlesea, Fort Beaufort, Grahamstown, join N2 via Port Elizabeth, Humansdorp, Plettenberg bay, Knysna, Wilderness, George, Mosselbay, Riversdale, Heideberg, Swellendam via Montagu or join R72 via Durbanville, Bellville, Milnerton, Kraaifontein, Kuilsriver, Stellenbosch join N2 via Caledon, Campsbay, Grabouw, Somerset west, Strand or join R397 via Molteno, Burgersdorp, Bethuli, Steynsberg, Middleburg or join N9 via Willowmore, Uniondale join N12 via Oudtshoorn, join R62 via Ladysmith, via Ceres, Wellington, Boland area, Khayelitsha, Nyanga, Phillipi, Langa to Cape Town and return either way.
- 7.1.1.1 Engcobo (Origin), JOHANNESBURG PARK CITY MAIN TAXI RANK (Destination) ecbrcchd2442(31005D1001S010200559)From Engcobo via Elliot, Barkly East, Lady Grey, Sterkspruit, Zastron, Wepener, Hobhouse, Tweespruit, Verkeerdevlei, join N1 via Lady Brand, Clocolan, Wellington, Senekal, Heilbron, Sasolburg, Vereeniging, Natalspruit, Germiston, Voslorus, Daveyton, Witbank or via Indwe, Dordrecht, Jamestown, Aliwal North, Rouxville, Smithfield, Redersburg, Bloemfontein, join N1 via Wynburg, Ventersburg, Kroonstad, Pretoria, Polokwane, or via Brandfort, Theunissen, Welkom, Virginia, Orkney, Klerksdorp, Ventersdorp, Rustenburg, Northern, Thabazimbi, Liphalele, or via Parys, Fochville Carletonville to Johannesburg and return either way

1) AOECCHLB10962 2) T. SITHELA 9003016003084

3

4) not available New OL

6)

3) P.O. BOX 12, TSOMO, TSOMO, 5400 TSOMO TAXI ASSOCIATION

5) 1 x 15 (Seating)

Gazette Number: CHRIS HANI (20 Oct 2015)

7.1.) Proposed List of Routes

- 7.1.1.) Minibus taxi-type service
- 7.1.1.1. Tsomo (Origin), Cofimvaba (Destination) ecbrcchd201(3100L231003900046221)From Tsomo Rank, along T1, along R61 to Cofimvaba Rank and return.
- 7.1.1.2. Tsomo (Origin), Engcobo (Destination) ecbrcchd202(3100L231005D10046222)From Tsomo Rank, along T1, along R61 to Engcobo Rank and return.
- 7.1.1.3. Tsomo (Origin), Butterworth (Destination) ecbrcchd203(3100L231002F10046223)From Tsomo Rank, along T1, join N2 to Butterworth and return.
- 7.1.1.4. Tsomo (Origin), Kentani (Destination) ecbrcchd204(3100L231009G10046224)From Tsomo Rank, along T1, join N2 to Butterworth, along gravel road to Kentani and return.
- 7.1.1.5. Tsomo (Origin), Nqamakwe AA (Mnquma Rural) (Destination) ecbrcchd205(3100L23202OK10046226)From Tsomo Rank, along T1 to Nqamakwe and return.
- 7.1.1.6. Tsomo (Origin), East London (Destination) ecbrcchd206(3100L231004U10046227)From Tsomo Rank, along T1, along N2, join Northeast Expressway to authorized East London Rank and return.
- 7.1.1.7. Tsomo (Origin), Port Elizabeth (Destination) ecbrcchd207(3100L23100NP10046228)From Tsomo Rank, along T1, join N2 to Komga, along R63 to King Williams Town, join N2 to authorized Port Elizabeth Rank and return.
- 7.1.1.8. Tsomo (Origin), Cape Town CBD (City of Cape Town) (Destination) ecbrcchd208(3100L24209SS10046230)From Tsomo Rank, along T1, along R61, along N6 to Queenstown, along R61 via Cradock to N9, along N9 via Graaff-Reinet to Aberdeen, along R61 to Beaufort West, along N1 through Laingsburg and Paarl to authorized Cape Town Rank and return.
- 7.1.1.9. Tsomo (Origin), Johannesburg Other (Johannesburg South) (Destination) ecbrcchd209(3100L212059J10046231)From Tsomo Rank, along T1, along R61, join N6 via Queenstown, join N1 bypassing Bloemfontein via Kroonstad to authorized Johannesburg Rank and return.
- 7.1.1.1 Tsomo (Origin), Durban Metro (Destination) ecbrcchd210(3100L221004R10046232)From Tsomo Rank, along T1, along R61 via Engcobo to Umtata, along N2 via Mount Frere and Port Shepstone to authorized Durban Rank and return.
- 7.1.1.1 Tsomo (Origin), Tsomo (Destination) ecbrcchd200(3100L23100L200046220)From Tsomo Rank to Gqogqora or Ncora and return.

1) AOECCHLB109642) TEMBALAKHE ELLIOT NGESI

2 6209165961088

4) not available New OL

6)

3) P.O.Box 513, Queenstown, Queenstown, 5320 Vaalbank Taxi Association

5) 1 x 9 (Seating)

Gazette Number: CHRIS HANI (20 Oct 2015)

- 7.1.) Proposed List of Routes
- 7.1.1.) Minibus taxi-type service
- 7.1.1.1. Queenstown (Origin), Cofimvaba (Destination) ecbrcchd112(3100HT31003910046123)From authorized Queenstown Rank, along N6, join R61 to Cofimvaba Rank and return.
- 7.1.1.2. Queenstown (Origin), Butterworth (Destination) ecbrcchd113(3100HT31002F10046124)From authorized Queenstown Rank, along N6, along R61, join Tsomo Raod via Nqamakwe to Ndabakazi junction, join N2 to authorized Butterworth Rank and return.
- 7.1.1.3. Queenstown (Origin), Tarkastad (Destination) ecbrcchd114(3100HT3100KJ10046125)From authorized Queenstown Rank, along R61 to Tarkastad and return.
- 7.1.1.4. Queenstown (Origin), King Williams Town (Destination) ecbrcchd116(3100HT31009P10046127)From authorized Queenstown Rank, along N6 to Stutterheim, join R346 to authorized King Williams Town Rank and return.
- 7.1.1.5. Queenstown (Origin), East London (Destination) ecbrcchd118(3100HT31004U10046129)From authorized Queenstown Rank, along N6 via Stutterheim, join Northeast Expressway, along Fitzpatrick Road to authorized East London Rank and return
- 7.1.1.6. Queenstown (Origin), Lady Frere (Destination) ecbrcchd119(3100HT3100BC10046130)From authorized Queenstown Rank, along N6, join R396 to authorized Lady Frere Rank and return.
- 7.1.1.7. Queenstown (Origin), Sterkstroom (Destination) ecbrcchd121(3100HT3100K210046132)From authorized Queenstown Rank, along N6, join R56 to authorized Sterkstroom Rank and return.

- 7.1.1.8. Queenstown (Origin), Steynsburg (Destination) ecbrcchd122(3100HT3100K310046133)From authorized Queenstown Rank, along N6, join R56 via Molteno to authorized Steynsburg Rank and return.
- 7.1.1.9. Queenstown (Origin), Burgersdorp (Destination) ecbrcchd123(3100HT31002C10046134)From authorized Queenstown Rank, along N6, join R56 to Molteno, along R397 to authorized Burgersdorp Rank and return.
- 7.1.1.1 Queenstown (Origin), Port Elizabeth (Destination) ecbrcchd124(3100HT3100NP10046135)From authorized Queenstown Rank, along N6 to R61, along R61 to R67, along R67 via Whittlesea, join N2 via Grahamstown to authorized Port Elizabeth Rank and return.
- 7.1.1.1 Queenstown (Origin), George (Destination) ecbrcchd125(3100HT41006410046136)From authorized Queenstown Rank, along N6 to R61, along R61 to R67, along R67 via Whittlesea, join N2 via Grahamstown, Port Elizabeth and Knysna to authorized George Rank and return.
- 7.1.1.1 Queenstown (Origin), George (Destination) ecbrcchd126(3100HT41006410046137)From authorized Queenstown Rank, along N6, along R61 via Cradock, join N9, along N9 via Graaff Reinet and Uniondale, join N12, along N12 to authorized George Rank and return.
- 7.1.1.1 Queenstown (Origin), Mosselbay (Destination) ecbrcchd127(3100HT4100EE10046139)From authorized Queenstown Rank, along N6 to R61, along R61 to R67, along R67 via Whittlesea, join N2 via Grahamstown, Port Elizabeth and George to authorized Mosselbay Rank and return.
- 7.1.1.1 Queenstown (Origin), Mosselbay (Destination) ecbrcchd128(3100HT4100EE10046140)From authorized Queenstown Rank, along N6, along R61 via Cradock, join N9, along N9 via Graaff Reinet and Uniondale, join N12, along N12 to George, along N2 to authorized Mosselbay Rank and return.
- 7.1.1.1 Queenstown (Origin), Cape Town CBD (City of Cape Town) (Destination) ecbrcchd129(3100HT4209SS10046141)From authorized Queenstown Rank, along N6, join R61, join R67 via Whittlesea, join N2 via Grahamstown and Somerset West to authorized Cape Town Rank and return.
- 7.1.1.1 Queenstown (Origin), Cape Town CBD (City of Cape Town) (Destination) ecbrcchd130(3100HT4209SS10046142)From authorized Queenstown Rank, along N6, join R61 via Cradock, join N9 via Graaff-Reinet and Uniondale, join N12 to Geoge, along N2 via Mossel Bay and Somerset West to authorized Cape Town Rank and return.
- 7.1.1.1 Queenstown (Origin), Cape Town CBD (City of Cape Town) (Destination) ecbrcchd131(3100HT4209SS10046143)From authorized Queenstown Rank, along N6, join R61 via Cradock, join N9 to Aberdeen, along R61 to Beaufort West, along N1 via Laingsburg and Paarl to authorized Cape Town Rank and return.
- 7.1.1.1 Queenstown (Origin), Sterkspruit (Destination) ecbrcchd132(3100HT3100K110046144)From authorized Queenstown Rank, along N6 via Jamestown to Aliwal North, along R58, along R392 via Herschel to authorized Sterkspruit Rank and return
- 7.1.1.1 Queenstown (Origin), Welkom (Destination) ecbrcchd133(3100HT7100MF10046145)From authorized Queenstown Rank, along N6 via Aliwal North to Bloemfontein, along R30 via Theunissen to authorized Welkom Rank and return.
- 7.1.1.2 Queenstown (Origin), Johannesburg Other (Johannesburg South) (Destination) ecbrcchd134(3100HT12059J10046147)From authorized Queenstown Rank, along N6 via Aliwal North and Smithfield, join the N1 and bypass Bloemfontein, along N1 via Kroonstad and the Kroonval Toll Gate to authorized Johannesburg Rank and return.
- 7.1.1.2 Queenstown (Origin), Johannesburg Other (Johannesburg South) (Destination) ecbrcchd135(3100HT12059J10046148)From authorized Queenstown Rank, along N6 via Aliwal North to Bloemfontein, along R30 via Theunissen and Orkney to Klerksdorp, along N12 via Potchefstroom to authorized Johannesburg Rank and return.
- 7.1.1.2 Queenstown (Origin), Umtata (Destination) ecbrcchd136(3100HT3100LI10046149)From authorized Queenstown Rank, along N6, along R61, join Tsomo Raod via Nqamakwe to Ndabakazi junction, join N2, join Tsomo Raod via Nqamakwe to Ndabakazi junction, join N2 via Butterworth to authorized Umtata Rank and return.
- 7.1.1.2 Queenstown (Origin), Umtata (Destination) ecbrcchd137(3100HT3100LI10046150)From authorized Queenstown Rank, along N6, along R61 via Cofimvaba and Engcobo to authorized Umtata Rank and return.
- 7.1.1.2 Queenstown (Origin), Durban CBD (Durban Metro) (Destination) ecbrcchd138(3100HT2206LS10046151)From authorized Queenstown Rank, along N6, along R61 via Cofimvaba to Umtata, along N2 via Qumbu and Mount Frere, bypassing Kokstad, along R56 via Umzimkulu and Pietermaritzburg, along N3 to authorized Durban Rank and return.
- 7.1.1.2 Queenstown (Origin), Ezibeleni AA (Queenstown) (Destination) ecbrcchd211(3100HT32041500046233)From authorized Queenstown rank, along N6 to Lessyton and Ezibeleni and return.

- 7.1.1.2 Queenstown (Origin), Molteno (Destination) ecbrcchd213(3100HT3100E510046235)From authorized Queenstown Rank, along N6, join R56 to Molteno and return.
- 7.1.1.2 Queenstown (Origin), Johannesburg Other (Johannesburg South) (Destination) ecbrcchd214(3100HT12059J10046236)From authorized Queenstown Rank, along N6 via Aliwal North to Rouxville, along R26 via Wepener, Bethlehem, Frankfort, Vanderbijlpark and Vereeniging to authorized Johannesburg Rank and return.
- 7.1.1.2 Queenstown (Origin), Vaalbank (Queenstown) (Destination) ecbrcchd212(3100HT320AGR00047758)From authorized Queenstown Rank, along N6 to Vaalbank and return (May operate in reverse direction).
- 7.1.1.2 Lady Frere Taxi Rank (Origin), Cape Town Taxi Rank(Cape Town) (Destination) ecbrcchd2120(30014K4000WB10200424)From Vaalbank Taxi Rank via Lady Frere join R396 via Queenstown, take R61 via Tarkastad, Cradock, join N9 via Graaff-Reinet, Aberdeen, or join N6 via Cathcart, Stutterheim, King William's Town, East London, Port Alfred, Alexandria, or join R67 via Whittlesea, Fort Beaufort, Grahamstown, join N2 via Port Elizabeth, Humansdorp, Plettenberg Bay, Knysna, Wilderness, George, Mosselbay, Riversdale, Heideberg, Swellendam, via Montagu, or join R72 via Durbanville, Bellville, Milnerton, Kraaifontein, Kuilsriver, Stellenbosch, or join R318 via Ashton, Villersdorp, join N2 via Caledon, Cansbaai, Grabouw, Somerset West, Strand or join R397 via Molteno, Burgersdorp, Bethuli, join R56 via Steynsburg, Middleburg, De Aar, Britstown, Upington, Springbok, Malmasberry, Houtbay, Simonstown or join N9 via Arbedeen, Willmore, Uniondale, join N12 via Oudtshoorn, join R62 via Ladysmith, or via Ceres, Wellington, Boland Areas, Khayelitsha, Nyanga, Phillipi, Langa to Cape Town and return either way.
- 7.1.1.3 Lady Frere Taxi Rank (Origin), MESSINA TAXI RANK (Destination) ecbrcchd2121(30014K5001CQ10200436)From Vaalbank Taxi Rank via Lady Frere join R396 via Queenstown via Jamestown, Aliwal North, Rouxville, Smithfield, Redderburg, Bloemfontein, or join N8 via Kimberley, join N1 via Ventersburg, Kroonstad, or join R26 via Zastron, Wepener, join R702 via Dewetsdorp or join R26 via Hobhouse, Tweespruit, join R707 via Senekal, Petrustein, Helbrow, Vereeniging, Meyerton, Alberton, Germiston, Boksburg, Benoni, Brakpan, Springs, Kemptonpark, Tembisa, Sandton, Randburg, Krugersdorp, Randfontein, Johannesburg, Soweto, Westonaria, Carletonville, Rustenburg, or join R30 via Virginia, Welkom, Odendaalsrus, Bothaville, Orkney, Stilfontein, Klerksdorp, Potchefstroom, Sasolburg, Sebokeng, Vanderbeilpark, Lichtenburg, Swartruggens, Pretoria, or join R26 via Hobhouse, Lady Brand, Ficksburg, Fouriesburg, Bethlehem, Harrismith, Vrede, Standerton, Ermelo, join N17 via Bethal, Secunda, Middleburg, join N4 via Komatipoort, or join R392 via Dordrecht, Indwe, Cala, join R56 via Elliot, Ugie, Maclear, Mount Fletcher, Matatiele, Kokstad, or join R61 via Cofimvaba, Engcobo, or join R409 via Tsomo, join N2 via Butterworth, Idutywa, Umtata, Tsolo, Qumbu, or join R56 towards Umzimkulu, Harding, Portshepston, Richmond, Durban, Richardsbay, Howick, Escourt, Ladysmith, or via Marikana, Britz, Garankuwa, Mabopane, Themba, Wambath, Modimolle, Polokwane to Musina and return either way.
- 7.1.1.3 Lady Frere AA (Lady Frere) (Origin), Lady Frere Taxi Rank (Destination) ecbrcchd2122(3201IO30014K00200439)From Jojweni, Zigquthu, Zwartwater, Qoqodala, Tsembeyi, Buffeldorrens, Mgqukhwebe, Bankies, Mhlanga, Macubeni, Guba, Maqubela, Greyspan, Cumakala, Ngqanda, Zingcaceni, Manyosi, Bhoqo, Ngonyama, Dubeni, Matyhantya, Makhapusi, Percy, Trust, Hala No. 1, Hala No. 2, or join second road towards Indwe, or unmarked gravel road via Maqashu, Ezingqolweni, Lower Ndonga, Soplan, Lubisi, Askenton, or via Ngcuka, Ngqoko, Bengu, Lanti, Mbinzana, Luqololo, Rwantsana, Tshatshu, Nkolonga, Sikhwanqeni, Nqiningana, Bolotwa, Mpotulo, Xonxa, Kundulu, Gqebenya, Cacadu, Mount Authur to Vaalbank Taxi Rank and return either way.

1) AOECCHLB10975 2) ZINYUSILE LISANA 5511055699087

3) P.O. BOX 4, ENGCOBO, ENGCOBO, 5050 United Engcobo Taxi Association

4) not available New OL

5) 1 x 15 (Seating)

6)

- 7.1.) Proposed List of Routes
- 7.1.1.) Minibus taxi-type service
- 7.1.1.1. Engcobo (Origin), Kokstad (Destination) ecbrcchd238(31005D21009Z10047010)Passengers and their personal effects from Ngcobo join R61 to Umthatha join N2 to Tsolo, Qumbu, Mt'Frere, Mt' Ayliff, Kokstad, Mgababa and return
- 7.1.1.2. Engcobo (Origin), Paarl (Destination) ecbrcchd239(31005D4100GH10047011)From Ngcobo taxi rank join R61 to Tsomo, Cofimvaba, Queenstown, Tarkatad, Cradock, Graafreinet, Arbedeen, Beaufort West, Lynsburg, Toiseriver, Wocester, Paarl and return
- 7.1.1.3. Engcobo (Origin), Cape Town CBD (City of Cape Town) (Destination) ecbrcchd240(31005D4209SS10047012)From Ngcobo taxi rank join R61 to Umthatha via Mqanduli, join N2 to Idutywa, Butterworth, East London, King Williams'town, Grahamstown, Port Elizabeth, Cape Town and return.
- 7.1.1.4. Engcobo (Origin), Bizana (Destination) ecbrcchd241(31005D31001F10047013)From Ngcobo taxi rank join R61 to Umthatha Lebode, Ngqeleni, Port St Johns, Flagstaff, Bizana and return
- 7.1.1.5. Engcobo (Origin), Pretoria (Destination) ecbrcchd242(31005D1100HM10047014)From Ngcobo taxi rank join N1 to Bloemfontein, Germiston, Johannesburg, Pretoria and return.

- 7.1.1.6. Engcobo (Origin), Pietermaritzburg (PMB/Msunduzi) (Destination) ecbrcchd243(31005D22068T10047015)From Ngcobo taxi rank join R61 to Umthatha join N2 to Umzimkhulu join R56 to Matatiele, Mt'Fletcher, Ixhopo, Richmond, Pietermaritzburg and return
- 7.1.1.7. Engcobo (Origin), Welkom (Via Point 1), Rustenburg (Via Point 2), Klerksdorp (Destination) ecbrcchd244(31005D61009S10047016)From Ngcobo taxi rank join R30 to Welkom, Rusternburg, Klerksdorp and return on the same route
- 7.1.1.8. Engcobo (Origin), Durban Taxi Rank (Destination) ecbrcchd2440(31005D20018410200557)From Engcobo Taxi Rang towards Mqanduli via Idutywa, Port St Johns, Lusikisiki, Flagstaff, Bizana, Port Edward or via Bulwa, Underberg, Bethlehem, Villiers, Standerton or towards Umtata via Tsolo Qumbu, Mount Frere, Mount Ayliff, Kokstad, Umzimkulu, Ixopo, Pietermaritzburg or via Portshepston to Durban and return either way.
- 7.1.1.9. Engcobo (Origin), Cape Town Taxi Rank(Cape Town) (Destination) ecbrcchd2441(31005D4000WB10200558)From Engcobo Taxi Rank via Tsomo, Cofimvaba, Queenstown, take R61 via Tarkastad, Cradock join Graaff-Reinet, Aberdeen, Bloemfontein, Leeu-Gamka, Laingsburg, Toiseriver, Worcester, Paarl take N6 via Cathcart, Stutterheim, King William's Town, East London, Port Alfred, Alexandria, or join R67 via Whittlesea, Fort Beaufort, Grahamstown, join N2 via Port Elizabeth, Humansdorp, Plettenberg bay, Knysna, Wilderness, George, Mosselbay, Riversdale, Heideberg, Swellendam via Montagu or join R72 via Durbanville, Bellville, Milnerton, Kraaifontein, Kuilsriver, Stellenbosch join N2 via Caledon, Campsbay, Grabouw, Somerset west, Strand or join R397 via Molteno, Burgersdorp, Bethuli, Steynsberg, Middleburg or join N9 via Willowmore, Uniondale join N12 via Oudtshoorn, join R62 via Ladysmith, via Ceres, Wellington, Boland area, Khayelitsha, Nyanga, Phillipi, Langa to Cape Town and return either way.
- 7.1.1.1 Engcobo (Origin), JOHANNESBURG PARK CITY MAIN TAXI RANK (Destination) ecbrcchd2442(31005D1001S010200559)From Engcobo via Elliot, Barkly East, Lady Grey, Sterkspruit, Zastron, Wepener, Hobhouse, Tweespruit, Verkeerdevlei, join N1 via Lady Brand, Clocolan, Wellington, Senekal, Heilbron, Sasolburg, Vereeniging, Natalspruit, Germiston, Voslorus, Daveyton, Witbank or via Indwe, Dordrecht, Jamestown, Aliwal North, Rouxville, Smithfield, Redersburg, Bloemfontein, join N1 via Wynburg, Ventersburg, Kroonstad, Pretoria, Polokwane, or via Brandfort, Theunissen, Welkom, Virginia, Orkney, Klerksdorp, Ventersdorp, Rustenburg, Northern, Thabazimbi, Liphalele, or via Parys, Fochville Carletonville to Johannesburg and return either way

1) AOECCHLB10997 2) BULELWA PINKY MBUTUMA 6 6803010090083

not available New OL

4) not available New O6)

3) P. BOX 63, ENGCOBO, ENGCOBO, 5050 United Engcobo Taxi Association

5) 1 x 21 (Seating)

Gazette Number: CHRIS HANI (20 Oct 2015)

- 7.1.) Proposed List of Routes
- 7.1.1.) Minibus taxi-type service
- 7.1.1.1. Engcobo (Origin), Kokstad (Destination) ecbrcchd238(31005D21009Z10047010)Passengers and their personal effects from Ngcobo join R61 to Umthatha join N2 to Tsolo, Qumbu, Mt'Frere, Mt' Ayliff, Kokstad, Mgababa and return
- 7.1.1.2. Engcobo (Origin), Paarl (Destination) ecbrcchd239(31005D4100GH10047011)From Ngcobo taxi rank join R61 to Tsomo, Cofimvaba, Queenstown, Tarkatad, Cradock, Graafreinet, Arbedeen, Beaufort West, Lynsburg, Toiseriver, Wocester, Paarl and return
- 7.1.1.3. Engcobo (Origin), Cape Town CBD (City of Cape Town) (Destination) ecbrcchd240(31005D4209SS10047012)From Ngcobo taxi rank join R61 to Umthatha via Mqanduli, join N2 to Idutywa, Butterworth, East London, King Williams'town, Grahamstown, Port Elizabeth, Cape Town and return.
- 7.1.1.4. Engcobo (Origin), Bizana (Destination) ecbrcchd241(31005D31001F10047013)From Ngcobo taxi rank join R61 to Umthatha Lebode, Ngqeleni, Port St Johns, Flagstaff, Bizana and return
- 7.1.1.5. Engcobo (Origin), Pretoria (Destination) ecbrcchd242(31005D1100HM10047014)From Ngcobo taxi rank join N1 to Bloemfontein, Germiston, Johannesburg, Pretoria and return.
- 7.1.1.6. Engcobo (Origin), Pietermaritzburg (PMB/Msunduzi) (Destination) ecbrcchd243(31005D22068T10047015)From Ngcobo taxi rank join R61 to Umthatha join N2 to Umzimkhulu join R56 to Matatiele, Mt'Fletcher, Ixhopo, Richmond, Pietermaritzburg and return
- 7.1.1.7. Engcobo (Origin), Welkom (Via Point 1), Rustenburg (Via Point 2), Klerksdorp (Destination) ecbrcchd244(31005D61009S10047016)From Ngcobo taxi rank join R30 to Welkom, Rusternburg, Klerksdorp and return on the same route
- 7.1.1.8. Engcobo (Origin), Durban Taxi Rank (Destination) ecbrcchd2440(31005D20018410200557)From Engcobo Taxi Rang towards Mqanduli via Idutywa, Port St Johns, Lusikisiki, Flagstaff, Bizana, Port Edward or via Bulwa, Underberg, Bethlehem, Villiers, Standerton or towards Umtata via Tsolo Qumbu, Mount Frere, Mount Ayliff, Kokstad, Umzimkulu, Ixopo, Pietermaritzburg or via Portshepston to Durban and return either way.

- 7.1.1.9. Engcobo (Origin), Cape Town Taxi Rank(Cape Town) (Destination) ecbrcchd2441(31005D4000WB10200558)From Engcobo Taxi Rank via Tsomo, Cofimvaba, Queenstown, take R61 via Tarkastad, Cradock join Graaff-Reinet, Aberdeen, Bloemfontein, Leeu-Gamka, Laingsburg, Toiseriver, Worcester, Paarl take N6 via Cathcart, Stutterheim, King William's Town, East London, Port Alfred, Alexandria, or join R67 via Whittlesea, Fort Beaufort, Grahamstown, join N2 via Port Elizabeth, Humansdorp, Plettenberg bay, Knysna, Wilderness, George, Mosselbay, Riversdale, Heideberg, Swellendam via Montagu or join R72 via Durbanville, Bellville, Milnerton, Kraaifontein, Kuilsriver, Stellenbosch join N2 via Caledon, Campsbay, Grabouw, Somerset west, Strand or join R397 via Molteno, Burgersdorp, Bethuli, Steynsberg, Middleburg or join N9 via Willowmore, Uniondale join N12 via Oudtshoorn, join R62 via Ladysmith, via Ceres, Wellington, Boland area, Khayelitsha, Nyanga, Phillipi, Langa to Cape Town and return either way.
- 7.1.1.1 Engcobo (Origin), JOHANNESBURG PARK CITY MAIN TAXI RANK (Destination) ecbrcchd2442(31005D1001S010200559)From Engcobo via Elliot, Barkly East, Lady Grey, Sterkspruit, Zastron, Wepener, Hobhouse, Tweespruit, Verkeerdevlei, join N1 via Lady Brand, Clocolan, Wellington, Senekal, Heilbron, Sasolburg, Vereeniging, Natalspruit, Germiston, Voslorus, Daveyton, Witbank or via Indwe, Dordrecht, Jamestown, Aliwal North, Rouxville, Smithfield, Redersburg, Bloemfontein, join N1 via Wynburg, Ventersburg, Kroonstad, Pretoria, Polokwane, or via Brandfort, Theunissen, Welkom, Virginia, Orkney, Klerksdorp, Ventersdorp, Rustenburg, Northern, Thabazimbi, Liphalele, or via Parys, Fochville Carletonville to Johannesburg and return either way

1) AOECCHLB11045 2) SHEPHERD SHIBA 7307236038081

3) P.O. BOX 4, ENGCOBO, ENGCOBO, 5050 United Engcobo Taxi Association

4) not available New OL

5) 1 x 9 (Seating)

6)

- 7.1.) Proposed List of Routes
- 7.1.1.) Minibus taxi-type service
- 7.1.1.1. Engcobo (Origin), Kokstad (Destination) ecbrcchd238(31005D21009Z10047010)Passengers and their personal effects from Ngcobo join R61 to Umthatha join N2 to Tsolo, Qumbu, Mt'Frere, Mt' Ayliff, Kokstad, Mgababa and return
- 7.1.1.2. Engcobo (Origin), Paarl (Destination) ecbrcchd239(31005D4100GH10047011)From Ngcobo taxi rank join R61 to Tsomo, Cofimvaba, Queenstown, Tarkatad, Cradock, Graafreinet, Arbedeen, Beaufort West, Lynsburg, Toiseriver, Wocester, Paarl and return
- 7.1.1.3. Engcobo (Origin), Cape Town CBD (City of Cape Town) (Destination) ecbrcchd240(31005D4209SS10047012)From Ngcobo taxi rank join R61 to Umthatha via Mqanduli, join N2 to Idutywa, Butterworth, East London, King Williams'town, Grahamstown, Port Elizabeth, Cape Town and return.
- 7.1.1.4. Engcobo (Origin), Bizana (Destination) ecbrcchd241(31005D31001F10047013)From Ngcobo taxi rank join R61 to Umthatha Lebode, Ngqeleni, Port St Johns, Flagstaff, Bizana and return
- 7.1.1.5. Engcobo (Origin), Pretoria (Destination) ecbrcchd242(31005D1100HM10047014)From Ngcobo taxi rank join N1 to Bloemfontein, Germiston, Johannesburg, Pretoria and return.
- 7.1.1.6. Engcobo (Origin), Pietermaritzburg (PMB/Msunduzi) (Destination) ecbrcchd243(31005D22068T10047015)From Ngcobo taxi rank join R61 to Umthatha join N2 to Umzimkhulu join R56 to Matatiele, Mt'Fletcher, Ixhopo, Richmond, Pietermaritzburg and return
- 7.1.1.7. Engcobo (Origin), Welkom (Via Point 1), Rustenburg (Via Point 2), Klerksdorp (Destination) ecbrcchd244(31005D61009S10047016)From Ngcobo taxi rank join R30 to Welkom, Rusternburg, Klerksdorp and return on the same route
- 7.1.1.8. Engcobo (Origin), Durban Taxi Rank (Destination) ecbrcchd2440(31005D20018410200557)From Engcobo Taxi Rang towards Mqanduli via Idutywa, Port St Johns, Lusikisiki, Flagstaff, Bizana, Port Edward or via Bulwa, Underberg, Bethlehem, Villiers, Standerton or towards Umtata via Tsolo Qumbu, Mount Frere, Mount Ayliff, Kokstad, Umzimkulu, Ixopo, Pietermaritzburg or via Portshepston to Durban and return either way.
- 7.1.1.9. Engcobo (Origin), Cape Town Taxi Rank(Cape Town) (Destination) ecbrcchd2441(31005D4000WB10200558)From Engcobo Taxi Rank via Tsomo, Cofimvaba, Queenstown, take R61 via Tarkastad, Cradock join Graaff-Reinet, Aberdeen, Bloemfontein, Leeu-Gamka, Laingsburg, Toiseriver, Worcester, Paarl take N6 via Cathcart, Stutterheim, King William's Town, East London, Port Alfred, Alexandria, or join R67 via Whittlesea, Fort Beaufort, Grahamstown, join N2 via Port Elizabeth, Humansdorp, Plettenberg bay, Knysna, Wilderness, George, Mosselbay, Riversdale, Heideberg, Swellendam via Montagu or join R72 via Durbanville, Bellville, Milnerton, Kraaifontein, Kuilsriver, Stellenbosch join N2 via Caledon, Campsbay, Grabouw, Somerset west, Strand or join R397 via Molteno, Burgersdorp, Bethuli, Steynsberg, Middleburg or join N9 via Willowmore, Uniondale join N12 via Oudtshoorn, join R62 via Ladysmith, via Ceres, Wellington, Boland area, Khayelitsha, Nyanga, Phillipi, Langa to Cape Town and return either way.
- 7.1.1.1 Engcobo (Origin), JOHANNESBURG PARK CITY MAIN TAXI RANK (Destination) -

ecbrcchd2442(31005D1001S010200559)From Engcobo via Elliot, Barkly East, Lady Grey, Sterkspruit, Zastron, Wepener, Hobhouse, Tweespruit, Verkeerdevlei, join N1 via Lady Brand, Clocolan, Wellington, Senekal, Heilbron, Sasolburg, Vereeniging, Natalspruit, Germiston, Voslorus, Daveyton, Witbank or via Indwe, Dordrecht, Jamestown, Aliwal North, Rouxville, Smithfield, Redersburg, Bloemfontein, join N1 via Wynburg, Ventersburg, Kroonstad, Pretoria, Polokwane, or via Brandfort, Theunissen, Welkom, Virginia, Orkney, Klerksdorp, Ventersdorp, Rustenburg, Northern, Thabazimbi, Liphalele, or via Parys, Fochville Carletonville to Johannesburg and return either way

1) AOECCHLB11045 2) Z THIMLA 8609066169087

4) not available New OL

3) P.O.BOX 506, COFIMVABA, COFIMVABA, 5380 COFIMVABA TAXI ASSOCIATION

5) 1 x 13 (Seating)

Gazette Number: CHRIS HANI (20 Oct 2015)

- 7.1.) Proposed List of Routes
- 7.1.1.) Minibus taxi-type service
- 7.1.1.1. Cofimvaba (Origin), Cape Town CBD (City of Cape Town) (Destination) ecbrcud116(3100394209SS10047001)Taxi passengers and their personal effects from Cofimvaba taxi rank join R61 and N6 to Queenstown, Tarkastad, Cradock Graafreinet join N9 to Arbdeen, Beaufort West, Langeen, Lainsburg, Tourism, Deperence, Worcester, Paarl, Khayelitsha, Langa, Gugulethu, Nyanga, Capetown and return the same route
- 7.1.1.2. Cofimvaba (Origin), Durban Metro (Destination) ecbrcud117(31003921004R10047002)From Cofimvaba taxi rank join R61 to Ngcobo, Umthatha, join N2 via Tsolo to Qumbu, Mt Frere, Mt'Ayliff, Kokstad, Umzimkhulu join R56 to Durban.
- 7.1.1.3. Cofimvaba (Origin), Pretoria (Destination) ecbrcud118(3100391100HM10047005)From Cofimvaba taxi rank join R61 and N6 to Queenstown, Jamestown Aliwal North, Rouxville, Smithfield, Reedersburg, Bloemfontein, Welkom, Orkney, Klerksdorp, Rustenburg, join N1 to Johannesburg, Kroonstad, Parys, Vereeniging, Sasol, Pretoria and retun.
- 7.1.1.4. Cofimvaba (Origin), East London (Destination) ecbrcud119(31003931004U10047006)From Cofimvaba taxi rank join R61 and T36 to Tsomo, Ngqamakwe, Ndabakazi, join N2 to Kei River to East London and return.
- 7.1.1.5. Cofimvaba (Origin), Butterworth (Destination) ecbrcud120(31003931002F10047007)From Cofimvaba taxi rank join R61 and T36 to Tsomo, NNdabakazi to Butterworth and return.
- 7.1.1.6. Cofimvaba (Origin), King Williams Town (Destination) ecbrcud121(31003931009P10047008)From Cofimvaba taxi rank join R61 and N6 to Cathcart, Stutterheim to King William's town and return
- 7.1.1.7. Cofimvaba (Origin), Port Elizabeth (Destination) ecbrcud122(3100393100NP10047009)From Cofimvaba taxi rank join T61 and N6 to Cathcart, Seymour, Fort Beafort, Grahamstown join N2 to Port Elizabeth and return on the same route with passengers.

1) AOECCHLB11063 2) MBUSI ARCHIBALD JACA

7611015234088

4) not available

6)

New OL

3) Box 196, Tsomo, Tsomo, 5400 TSOMO TAXI **ASSOCIATION**

5) 1 x 15 (Seating)

- 7.1.) Proposed List of Routes
- 7.1.1.) Minibus taxi-type service
- 7.1.1.1. Tsomo (Origin), Tsomo (Destination) ecbrcchd200(3100L23100L200046220)From Tsomo Rank to Gqogqora or Ncora and return.
- 7.1.1.2. Tsomo (Origin), Cofimvaba (Destination) ecbrcchd201(3100L231003900046221)From Tsomo Rank, along T1, along R61 to Cofimvaba Rank and return.
- 7.1.1.3. Tsomo (Origin), Durban Metro (Destination) ecbrcchd210(3100L221004R10046232)From Tsomo Rank, along T1, along R61 via Engcobo to Umtata, along N2 via Mount Frere and Port Shepstone to authorized Durban Rank and return.
- 7.1.1.4. Tsomo (Origin), Cape Town CBD (City of Cape Town) (Destination) ecbrcchd208(3100L24209SS10046230)From Tsomo Rank, along T1, along R61, along N6 to Queenstown, along R61 via Cradock to N9, along N9 via Graaff-Reinet to Aberdeen, along R61 to Beaufort West, along N1 through Laingsburg and Paarl to authorized Cape Town Rank and
- 7.1.1.5. Tsomo (Origin), Johannesburg Other (Johannesburg South) (Destination) ecbrcchd209(3100L212059J10046231)From Tsomo Rank, along T1, along R61, join N6 via Queenstown, join N1 bypassing Bloemfontein via Kroonstad to authorized Johannesburg Rank and return.

- 7.1.1.6. Tsomo (Origin), East London (Destination) ecbrcchd206(3100L231004U10046227)From Tsomo Rank, along T1, along N2, join Northeast Expressway to authorized East London Rank and return.
- 7.1.1.7. Tsomo (Origin), Port Elizabeth (Destination) ecbrcchd207(3100L23100NP10046228)From Tsomo Rank, along T1, join N2 to Komga, along R63 to King Williams Town, join N2 to authorized Port Elizabeth Rank and return.
- 7.1.1.8. Tsomo (Origin), Kentani (Destination) ecbrcchd204(3100L231009G10046224)From Tsomo Rank, along T1, join N2 to Butterworth, along gravel road to Kentani and return.
- 7.1.1.9. Tsomo (Origin), Nqamakwe AA (Mnquma Rural) (Destination) ecbrcchd205(3100L23202OK10046226)From Tsomo Rank, along T1 to Nqamakwe and return.
- 7.1.1.1 Tsomo (Origin), Engcobo (Destination) ecbrcchd202(3100L231005D10046222)From Tsomo Rank, along T1, along R61 to Engcobo Rank and return.
- 7.1.1.1 Tsomo (Origin), Butterworth (Destination) ecbrcchd203(3100L231002F10046223)From Tsomo Rank, along T1, join N2 to Butterworth and return.

1) AOECCHLB11069 2) T.N Blom 4511120444080

3) P.O.Box 57, Englobo, Englobo, 5050 United Engcobo

Taxi Association
5) 1 x 15 (Seating)

4) not available N

New OL

- 7.1.) Proposed List of Routes
- 7.1.1.) Minibus taxi-type service
- 7.1.1.1. Engcobo (Origin), Kokstad (Destination) ecbrcchd238(31005D21009Z10047010)Passengers and their personal effects from Ngcobo join R61 to Umthatha join N2 to Tsolo, Qumbu, Mt'Frere, Mt' Ayliff, Kokstad, Mgababa and return
- 7.1.1.2. Engcobo (Origin), Paarl (Destination) ecbrcchd239(31005D4100GH10047011)From Ngcobo taxi rank join R61 to Tsomo, Cofimvaba, Queenstown, Tarkatad, Cradock, Graafreinet, Arbedeen, Beaufort West, Lynsburg, Toiseriver, Wocester, Paarl and return
- 7.1.1.3. Engcobo (Origin), Cape Town CBD (City of Cape Town) (Destination) ecbrcchd240(31005D4209SS10047012)From Ngcobo taxi rank join R61 to Umthatha via Mqanduli, join N2 to Idutywa, Butterworth, East London, King Williams'town, Grahamstown, Port Elizabeth, Cape Town and return.
- 7.1.1.4. Engcobo (Origin), Bizana (Destination) ecbrcchd241(31005D31001F10047013)From Ngcobo taxi rank join R61 to Umthatha Lebode, Ngqeleni, Port St Johns, Flagstaff, Bizana and return
- 7.1.1.5. Engcobo (Origin), Pretoria (Destination) ecbrcchd242(31005D1100HM10047014)From Ngcobo taxi rank join N1 to Bloemfontein, Germiston, Johannesburg, Pretoria and return.
- 7.1.1.6. Engcobo (Origin), Pietermaritzburg (PMB/Msunduzi) (Destination) ecbrcchd243(31005D22068T10047015)From Ngcobo taxi rank join R61 to Umthatha join N2 to Umzimkhulu join R56 to Matatiele, Mt'Fletcher, Ixhopo, Richmond, Pietermaritzburg and return
- 7.1.1.7. Engcobo (Origin), Welkom (Via Point 1), Rustenburg (Via Point 2), Klerksdorp (Destination) ecbrcchd244(31005D61009S10047016)From Ngcobo taxi rank join R30 to Welkom, Rusternburg, Klerksdorp and return on the same route
- 7.1.1.8. Engcobo (Origin), Durban Taxi Rank (Destination) ecbrcchd2440(31005D20018410200557)From Engcobo Taxi Rang towards Mqanduli via Idutywa, Port St Johns, Lusikisiki, Flagstaff, Bizana, Port Edward or via Bulwa, Underberg, Bethlehem, Villiers, Standerton or towards Umtata via Tsolo Qumbu, Mount Frere, Mount Ayliff, Kokstad, Umzimkulu, Ixopo, Pietermaritzburg or via Portshepston to Durban and return either way.
- 7.1.1.9. Engcobo (Origin), Cape Town Taxi Rank(Cape Town) (Destination) ecbrcchd2441(31005D4000WB10200558)From Engcobo Taxi Rank via Tsomo, Cofimvaba, Queenstown, take R61 via Tarkastad, Cradock join Graaff-Reinet, Aberdeen, Bloemfontein, Leeu-Gamka, Laingsburg, Toiseriver, Worcester, Paarl take N6 via Cathcart, Stutterheim, King William's Town, East London, Port Alfred, Alexandria, or join R67 via Whittlesea, Fort Beaufort, Grahamstown, join N2 via Port Elizabeth, Humansdorp, Plettenberg bay, Knysna, Wilderness, George, Mosselbay, Riversdale, Heideberg, Swellendam via Montagu or join R72 via Durbanville, Bellville, Milnerton, Kraaifontein, Kuilsriver, Stellenbosch join N2 via Caledon, Campsbay, Grabouw, Somerset west, Strand or join R397 via Molteno, Burgersdorp, Bethuli, Steynsberg, Middleburg or join N9 via Willowmore, Uniondale join N12 via Oudtshoorn, join R62 via Ladysmith, via Ceres, Wellington, Boland area, Khayelitsha, Nyanga, Phillipi, Langa to Cape Town and return either way.
- 7.1.1.1 Engcobo (Origin), JOHANNESBURG PARK CITY MAIN TAXI RANK (Destination) -

ecbrcchd2442(31005D1001S010200559)From Engcobo via Elliot, Barkly East, Lady Grey, Sterkspruit, Zastron, Wepener, Hobhouse, Tweespruit, Verkeerdevlei, join N1 via Lady Brand, Clocolan, Wellington, Senekal, Heilbron, Sasolburg, Vereeniging, Natalspruit, Germiston, Voslorus, Daveyton, Witbank or via Indwe, Dordrecht, Jamestown, Aliwal North, Rouxville, Smithfield, Redersburg, Bloemfontein, join N1 via Wynburg, Ventersburg, Kroonstad, Pretoria, Polokwane, or via Brandfort, Theunissen, Welkom, Virginia, Orkney, Klerksdorp, Ventersdorp, Rustenburg, Northern, Thabazimbi, Liphalele, or via Parys, Fochville Carletonville to Johannesburg and return either way

1) AOECCHLB11069 2) NOMASOKA KWEZI 5612070819088

3) P.O. BOX 4, ENGCOBO, ENGCOBO, 5050 United Engcobo Taxi Association

4) not available

New OL

5) 1 x 15 (Seating)

Gazette Number: CHRIS HANI (20 Oct 2015)

- 7.1.) Proposed List of Routes
- 7.1.1.) Minibus taxi-type service
- 7.1.1.1. Engcobo (Origin), Kokstad (Destination) ecbrcchd238(31005D21009Z10047010)Passengers and their personal effects from Ngcobo join R61 to Umthatha join N2 to Tsolo, Qumbu, Mt'Frere, Mt' Ayliff, Kokstad, Mgababa and return
- 7.1.1.2. Engcobo (Origin), Paarl (Destination) ecbrcchd239(31005D4100GH10047011)From Ngcobo taxi rank join R61 to Tsomo, Cofimvaba, Queenstown, Tarkatad, Cradock, Graafreinet, Arbedeen, Beaufort West, Lynsburg, Toiseriver, Wocester, Paarl and return
- 7.1.1.3. Engcobo (Origin), Cape Town CBD (City of Cape Town) (Destination) ecbrcchd240(31005D4209SS10047012)From Ngcobo taxi rank join R61 to Umthatha via Mqanduli, join N2 to Idutywa, Butterworth, East London, King Williams'town, Grahamstown, Port Elizabeth, Cape Town and return.
- 7.1.1.4. Engcobo (Origin), Bizana (Destination) ecbrcchd241(31005D31001F10047013)From Ngcobo taxi rank join R61 to Umthatha Lebode, Ngqeleni, Port St Johns, Flagstaff, Bizana and return
- 7.1.1.5. Engcobo (Origin), Pretoria (Destination) ecbrcchd242(31005D1100HM10047014)From Ngcobo taxi rank join N1 to Bloemfontein, Germiston, Johannesburg, Pretoria and return.
- 7.1.1.6. Engcobo (Origin), Pietermaritzburg (PMB/Msunduzi) (Destination) ecbrcchd243(31005D22068T10047015)From Ngcobo taxi rank join R61 to Umthatha join N2 to Umzimkhulu join R56 to Matatiele, Mt'Fletcher, Ixhopo, Richmond, Pietermaritzburg and return
- 7.1.1.7. Engcobo (Origin), Welkom (Via Point 1), Rustenburg (Via Point 2), Klerksdorp (Destination) ecbrcchd244(31005D61009S10047016)From Ngcobo taxi rank join R30 to Welkom, Rusternburg, Klerksdorp and return on the same route
- 7.1.1.8. Engcobo (Origin), Durban Taxi Rank (Destination) ecbrcchd2440(31005D20018410200557)From Engcobo Taxi Rang towards Mqanduli via Idutywa, Port St Johns, Lusikisiki, Flagstaff, Bizana, Port Edward or via Bulwa, Underberg, Bethlehem, Villiers, Standerton or towards Umtata via Tsolo Qumbu, Mount Frere, Mount Ayliff, Kokstad, Umzimkulu, Ixopo, Pietermaritzburg or via Portshepston to Durban and return either way.
- 7.1.1.9. Engcobo (Origin), Cape Town Taxi Rank(Cape Town) (Destination) ecbrcchd2441(31005D4000WB10200558)From Engcobo Taxi Rank via Tsomo, Cofimvaba, Queenstown, take R61 via Tarkastad, Cradock join Graaff-Reinet, Aberdeen, Bloemfontein, Leeu-Gamka, Laingsburg, Toiseriver, Worcester, Paarl take N6 via Cathcart, Stutterheim, King William's Town, East London, Port Alfred, Alexandria, or join R67 via Whittlesea, Fort Beaufort, Grahamstown, join N2 via Port Elizabeth, Humansdorp, Plettenberg bay, Knysna, Wilderness, George, Mosselbay, Riversdale, Heideberg, Swellendam via Montagu or join R72 via Durbanville, Bellville, Milnerton, Kraaifontein, Kuilsriver, Stellenbosch join N2 via Caledon, Campsbay, Grabouw, Somerset west, Strand or join R397 via Molteno, Burgersdorp, Bethuli, Steynsberg, Middleburg or join N9 via Willowmore, Uniondale join N12 via Oudtshoorn, join R62 via Ladysmith, via Ceres, Wellington, Boland area, Khayelitsha, Nyanga, Phillipi, Langa to Cape Town and return either way.
- Engcobo (Origin), JOHANNESBURG PARK CITY MAIN TAXI RANK (Destination) ecbrcchd2442(31005D1001S010200559)From Engcobo via Elliot, Barkly East, Lady Grey, Sterkspruit, Zastron, Wepener, Hobhouse, Tweespruit, Verkeerdevlei, join N1 via Lady Brand, Clocolan, Wellington, Senekal, Heilbron, Sasolburg, Vereeniging, Natalspruit, Germiston, Voslorus, Daveyton, Witbank or via Indwe, Dordrecht, Jamestown, Aliwal North, Rouxville, Smithfield, Redersburg, Bloemfontein, join N1 via Wynburg, Ventersburg, Kroonstad, Pretoria, Polokwane, or via Brandfort, Theunissen, Welkom, Virginia, Orkney, Klerksdorp, Ventersdorp, Rustenburg, Northern, Thabazimbi, Liphalele, or via Parys, Fochville Carletonville to Johannesburg and return either way

1) AOECCHLB11069 2) Ndodenkolo Jackson Yolelo 4507185364080

5) 1 x 13 (Seating)

4) not available New OL 3) PO Box 200, Cala, Cala, 5455 Xalanga Taxi Association

- 7.1.) Proposed List of Routes
- 7.1.1.) Minibus taxi-type service
- 7.1.1.1. Cala (Origin), Elliot (Destination) ecbrcchd226(31002G31005400046249)From Cala Rank, along R396 to Elliot Rank and return.
- 7.1.1.2. Cala (Origin), Cala (Destination) ecbrcchd227(31002G31002G00046250)From Cala Rank to Askeaton, Indwana, Seplana, Zuphaphasi, Manzimahle, Langanci, Mthingwevu, Taleni, Nbenge, Nyalasa, Sifondile, Mceula, Zikhonwane, Lafuta, Tsengiwe, Ncora, Mbewula, Manzimdaka, Mnxe, Mgwalana, Rabers and Endwana.
- 7.1.1.3. Cala (Origin), Cofimvaba (Destination) ecbrcchd228(31002G31003910046251)From Cala Rank, along R396, join unmarked gravel road, along R61 to Cofimvaba Rank and return.
- 7.1.1.4. Cala (Origin), Tsomo (Destination) ecbrcchd229(31002G3100L210046252)From Cala Rank, along unmarked road, join R61 to Tsomo and return.
- 7.1.1.5. Cala (Origin), Engcobo (Destination) ecbrcchd230(31002G31005D10046259)From Cala Rank, along R396, join unmarked road via Cala Pass to Engcobo and return.
- 7.1.1.6. Cala (Origin), Lady Frere (Destination) ecbrcchd231(31002G3100BC10046260)From Cala Rank, along R396 to Lady Frere Rank and return.
- 7.1.1.7. Cala (Origin), Indwe (Destination) ecbrcchd232(31002G31008I10046261)From Cala Rank, along R396, join secondary road to Indwe Rank and return.
- 7.1.1.8. Cala (Origin), Dordrecht (Destination) ecbrcchd233(31002G31004H10046262)From Cala Rank, along R396, join secondary road to Indwe, along R56 to Dordrecht Rank and return.
- 7.1.1.9. Cala (Origin), Cape Town CBD (City of Cape Town) (Destination) ecbrcchd234(31002G4209SS10046263)From Cala Rank, along R396 to Queenstown, along N6 via Stutterheim, join R346 to King Williams Town, along N2 via Port Elizabeth, Mosselbay and Somerset West to authorized Cape Town Rank and return.
- 7.1.1.1 Cala (Origin), Cape Town CBD (City of Cape Town) (Destination) ecbrcchd235(31002G4209SS10046264)From Cala Rank, along R396 to Queenstown, along R61 via Cradock, join N9 to Aberdeen, along R61 to Beaufort West, along N1 via Laingsburg and Paarl to authorized Cape Town Rank and return.
- 7.1.1.1 Cala (Origin), Johannesburg Other (Johannesburg South) (Destination) ecbrcchd236(31002G12059J10046265)From Cala Rank, along R396 to Elliot, along R58 via Barkley East to Aliwal North, along N6, join N1 bypassing Bloemfontein via Kroonstad and Vanderbijlpark to authorized Johannesburg Rank and return.
- 7.1.1.1 Cala (Origin), Johannesburg Other (Johannesburg South) (Destination) ecbrcchd237(31002G12059J10046266)From Cala Rank, along R396 to Elliot, along R58 via Barkley East to Aliwal North, along N6 to Bloemfontein, along R30 via Theunissen and Orkney to Klerksdorp, along N12 via Potchefstroom to authorized Johannesburg Rank and return.
- 7.1.1.1 Cala Taxi Rank (Origin), MESSINA TAXI RANK (Destination) ecbrcchd0238(3001DW5001CQ10201441)From Cala Taxi Rank along R396 via Elliot, via Barkley East, Aliwal North, or via Indwe, Dordrecht, Jamestown, Rouxville, Smithfield, Redersburg, Bloemfontein, or join N8 via Kimberley, join N1 via Ventersburg, Kroonstad, or join R392 via Herschel, Sterkspruit, or join R26 via Zastron, Wepener, join R07 via Senekal, Petrustein, Helbrow, Vereeniging, Meyerton, Alberton, Germiston, Boksburg, Benoni, Brakpan, Springs, Kemptonpark, Tembisa, Sandton, Randburg, Krugersdorp, Randfontein, Johannesburg, Soweto, Westonaria, Carletonville, Rustenburg or join R30 via Virginia, Welkom, Odendaalsrus, Bothaville, Orkney, Stilfontein, Klerksdorp, Potchefstroom, Sasolburg, Sebokeng, Vanderbeilpark, Lichtenburg, Swartruggens, Pretoria or join R26 via Lady Brand, Ficksburg, Fouriesburg, Bethlehem, Harrismith, Vrede, Standerton, Ermelo, join N17 via Bethal, Secunda, Middleburg, join N4 via Komartipoort, or join R392 via Ugie, Maclear, Mount Fletcher, Matatiele, Kokstad, or join R61 via Cofimvaba, Engcobo, Umtata or join R409 via Tsomo, join N2 via Butterworth, Idutywa, Tsolo, Qumbu or join R56 towards Umzimkulu, Harding, Portshepston, Richmond, Durban, Richardsbay, Howick, Escourt, Ladysmith, or via Marikana, Brits, Garankuwa, Mabopane, Themba, Wambath, Modimolle, Polokwane to Musina and return either way.
- 7.1.1.1 Cala Taxi Rank (Origin), Cape Town Taxi Rank(Cape Town) (Destination) ecbkrcchd0239(3001DW4000WB10201444)From Cala Taxi Rank via Lady Frere join R396 via Queenstown, take R61
 via Tarkastad, Cradock, join N9 via Graaff-Reinet, Aberdeen or join N6 via Cathcart, Stutterheim, King William's Town,
 East London, Port Alfred, Alexandria or take R67 via Whittlesea, Fortbeaufort, Grahamstown, join N2 via Port Elizabeth,
 Humansdorp, Plettenberg bay, Knysna, Wilderness, George, Mosselbay, Riversdale, Heideberg, Swellendam, Montagu
 or join R72 via Durbanville, Bellville, Milnerton, Kraaifontein, Kuilsriver, Stellenbosch or join R318 via Molteno,
 Burgersdorp, Bethuli, join R56 via Steynsburg, Middleburg, De Aar, Britstown, Upington, Springbok, Malmasberry,
 Houtbay, Simonstown, or join N9 via Aberdeen, Willmore, Uniondale, join N12 via Oudtshoorn, join R62 via Ladysmith or
 via Ceres, Wellington, Boland Areas, Khayelitsha, Nyanga, Phillipi, Langa to Cape Town and return either way.

1) AOECCHLB11069 2) Mzwandile Jemento 6607125439089

8

4) not available New OL

6)

3) P.O.BOX 1771, QUEENSTOWN, QUEENSTOWN, 5320 Vaalbank Taxi Association

5) 1 x 21 (Seating)

- 7.1.) Proposed List of Routes
- 7.1.1.) Minibus taxi-type service
- 7.1.1.1. Lady Frere Taxi Rank (Origin), Cape Town Taxi Rank(Cape Town) (Destination) ecbrcchd2120(30014K4000WB10200424)From Vaalbank Taxi Rank via Lady Frere join R396 via Queenstown, take R61 via Tarkastad, Cradock, join N9 via Graaff-Reinet, Aberdeen, or join N6 via Cathcart, Stutterheim, King William's Town, East London, Port Alfred, Alexandria, or join R67 via Whittlesea, Fort Beaufort, Grahamstown, join N2 via Port Elizabeth, Humansdorp, Plettenberg Bay, Knysna, Wilderness, George, Mosselbay, Riversdale, Heideberg, Swellendam, via Montagu, or join R72 via Durbanville, Bellville, Milnerton, Kraaifontein, Kuilsriver, Stellenbosch, or join R318 via Ashton, Villersdorp, join N2 via Caledon, Cansbaai, Grabouw, Somerset West, Strand or join R397 via Molteno, Burgersdorp, Bethuli, join R56 via Steynsburg, Middleburg, De Aar, Britstown, Upington, Springbok, Malmasberry, Houtbay, Simonstown or join N9 via Arbedeen, Willmore, Uniondale, join N12 via Oudtshoorn, join R62 via Ladysmith, or via Ceres, Wellington, Boland Areas, Khayelitsha, Nyanga, Phillipi, Langa to Cape Town and return either way.
- 7.1.1.2. Lady Frere Taxi Rank (Origin), MESSINA TAXI RANK (Destination) ecbrcchd2121(30014K5001CQ10200436)From Vaalbank Taxi Rank via Lady Frere join R396 via Queenstown via Jamestown, Aliwal North, Rouxville, Smithfield, Redderburg, Bloemfontein, or join N8 via Kimberley, join N1 via Ventersburg, Kroonstad, or join R26 via Zastron, Wepener, join R702 via Dewetsdorp or join R26 via Hobhouse, Tweespruit, join R707 via Senekal, Petrustein, Helbrow, Vereeniging, Meyerton, Alberton, Germiston, Boksburg, Benoni, Brakpan, Springs, Kemptonpark, Tembisa, Sandton, Randburg, Krugersdorp, Randfontein, Johannesburg, Soweto, Westonaria, Carletonville, Rustenburg, or join R30 via Virginia, Welkom, Odendaalsrus, Bothaville, Orkney, Stilfontein, Klerksdorp, Potchefstroom, Sasolburg, Sebokeng, Vanderbeilpark, Lichtenburg, Swartruggens, Pretoria, or join R26 via Hobhouse, Lady Brand, Ficksburg, Fouriesburg, Bethlehem, Harrismith, Vrede, Standerton, Ermelo, join N17 via Bethal, Secunda, Middleburg, join N4 via Komatipoort, or join R392 via Dordrecht, Indwe, Cala, join R56 via Elliot, Ugie, Maclear, Mount Fletcher, Matatiele, Kokstad, or join R61 via Cofimvaba, Engcobo, or join R409 via Tsomo, join N2 via Butterworth, Idutywa, Umtata, Tsolo, Qumbu, or join R56 towards Umzimkulu, Harding, Portshepston, Richmond, Durban, Richardsbay, Howick, Escourt, Ladysmith, or via Marikana, Britz, Garankuwa, Mabopane, Themba, Wambath, Modimolle, Polokwane to Musina and return either way.
- 7.1.1.3. Lady Frere AA (Lady Frere) (Origin), Lady Frere Taxi Rank (Destination) ecbrcchd2122(3201IO30014K00200439)From Jojweni, Zigquthu, Zwartwater, Qoqodala, Tsembeyi, Buffeldorrens, Mgqukhwebe, Bankies, Mhlanga, Macubeni, Guba, Maqubela, Greyspan, Cumakala, Ngqanda, Zingcaceni, Manyosi, Bhoqo, Ngonyama, Dubeni, Matyhantya, Makhapusi, Percy, Trust, Hala No. 1, Hala No. 2, or join second road towards Indwe, or unmarked gravel road via Maqashu, Ezingqolweni, Lower Ndonga, Soplan, Lubisi, Askenton, or via Ngcuka, Ngqoko, Bengu, Lanti, Mbinzana, Luqololo, Rwantsana, Tshatshu, Nkolonga, Sikhwanqeni, Nqiningana, Bolotwa, Mpotulo, Xonxa, Kundulu, Gqebenya, Cacadu, Mount Authur to Vaalbank Taxi Rank and return either way.
- 7.1.1.4. Queenstown (Origin), Cofimvaba (Destination) ecbrcchd112(3100HT31003910046123)From authorized Queenstown Rank, along N6, join R61 to Cofimvaba Rank and return.
- 7.1.1.5. Queenstown (Origin), Butterworth (Destination) ecbrcchd113(3100HT31002F10046124)From authorized Queenstown Rank, along N6, along R61, join Tsomo Raod via Nqamakwe to Ndabakazi junction, join N2 to authorized Butterworth Rank and return
- 7.1.1.6. Queenstown (Origin), Tarkastad (Destination) ecbrcchd114(3100HT3100KJ10046125)From authorized Queenstown Rank, along R61 to Tarkastad and return.
- 7.1.1.7. Queenstown (Origin), King Williams Town (Destination) ecbrcchd116(3100HT31009P10046127)From authorized Queenstown Rank, along N6 to Stutterheim, join R346 to authorized King Williams Town Rank and return.
- 7.1.1.8. Queenstown (Origin), East London (Destination) ecbrcchd118(3100HT31004U10046129)From authorized Queenstown Rank, along N6 via Stutterheim, join Northeast Expressway, along Fitzpatrick Road to authorized East London Rank and return.
- 7.1.1.9. Queenstown (Origin), Lady Frere (Destination) ecbrcchd119(3100HT3100BC10046130)From authorized Queenstown Rank, along N6, join R396 to authorized Lady Frere Rank and return.
- 7.1.1.1 Queenstown (Origin), Sterkstroom (Destination) ecbrcchd121(3100HT3100K210046132)From authorized Queenstown Rank, along N6, join R56 to authorized Sterkstroom Rank and return.
- 7.1.1.1 Queenstown (Origin), Steynsburg (Destination) ecbrcchd122(3100HT3100K310046133)From authorized Queenstown Rank, along N6, join R56 via Molteno to authorized Steynsburg Rank and return.

- 7.1.1.1 Queenstown (Origin), Burgersdorp (Destination) ecbrcchd123(3100HT31002C10046134)From authorized Queenstown Rank, along N6, join R56 to Molteno, along R397 to authorized Burgersdorp Rank and return.
- 7.1.1.1 Queenstown (Origin), Port Elizabeth (Destination) ecbrcchd124(3100HT3100NP10046135)From authorized Queenstown Rank, along N6 to R61, along R61 to R67, along R67 via Whittlesea, join N2 via Grahamstown to authorized Port Elizabeth Rank and return.
- 7.1.1.1 Queenstown (Origin), George (Destination) ecbrcchd125(3100HT41006410046136)From authorized Queenstown Rank, along N6 to R61, along R61 to R67, along R67 via Whittlesea, join N2 via Grahamstown, Port Elizabeth and Knysna to authorized George Rank and return.
- 7.1.1.1 Queenstown (Origin), George (Destination) ecbrcchd126(3100HT41006410046137)From authorized Queenstown Rank, along N6, along R61 via Cradock, join N9, along N9 via Graaff Reinet and Uniondale, join N12, along N12 to authorized George Rank and return.
- 7.1.1.1 Queenstown (Origin), Mosselbay (Destination) ecbrcchd127(3100HT4100EE10046139)From authorized Queenstown Rank, along N6 to R61, along R61 to R67, along R67 via Whittlesea, join N2 via Grahamstown, Port Elizabeth and George to authorized Mosselbay Rank and return.
- 7.1.1.1 Queenstown (Origin), Mosselbay (Destination) ecbrcchd128(3100HT4100EE10046140)From authorized Queenstown Rank, along N6, along R61 via Cradock, join N9, along N9 via Graaff Reinet and Uniondale, join N12, along N12 to George, along N2 to authorized Mosselbay Rank and return.
- 7.1.1.1 Queenstown (Origin), Cape Town CBD (City of Cape Town) (Destination) ecbrcchd129(3100HT4209SS10046141)From authorized Queenstown Rank, along N6, join R61, join R67 via Whittlesea, join N2 via Grahamstown and Somerset West to authorized Cape Town Rank and return.
- 7.1.1.1 Queenstown (Origin), Cape Town CBD (City of Cape Town) (Destination) ecbrcchd130(3100HT4209SS10046142)From authorized Queenstown Rank, along N6, join R61 via Cradock, join N9 via Graaff-Reinet and Uniondale, join N12 to Geoge, along N2 via Mossel Bay and Somerset West to authorized Cape Town Rank and return.
- 7.1.1.2 Queenstown (Origin), Cape Town CBD (City of Cape Town) (Destination) ecbrcchd131(3100HT4209SS10046143)From authorized Queenstown Rank, along N6, join R61 via Cradock, join N9 to Aberdeen, along R61 to Beaufort West, along N1 via Laingsburg and Paarl to authorized Cape Town Rank and return.
- 7.1.1.2 Queenstown (Origin), Sterkspruit (Destination) ecbrcchd132(3100HT3100K110046144)From authorized Queenstown Rank, along N6 via Jamestown to Aliwal North, along R58, along R392 via Herschel to authorized Sterkspruit Rank and return.
- 7.1.1.2 Queenstown (Origin), Welkom (Destination) ecbrcchd133(3100HT7100MF10046145)From authorized Queenstown Rank, along N6 via Aliwal North to Bloemfontein, along R30 via Theunissen to authorized Welkom Rank and return.
- 7.1.1.2 Queenstown (Origin), Johannesburg Other (Johannesburg South) (Destination) ecbrcchd134(3100HT12059J10046147)From authorized Queenstown Rank, along N6 via Aliwal North and Smithfield, join the N1 and bypass Bloemfontein, along N1 via Kroonstad and the Kroonval Toll Gate to authorized Johannesburg Rank and return.
- 7.1.1.2 Queenstown (Origin), Johannesburg Other (Johannesburg South) (Destination) ecbrcchd135(3100HT12059J10046148)From authorized Queenstown Rank, along N6 via Aliwal North to Bloemfontein, along R30 via Theunissen and Orkney to Klerksdorp, along N12 via Potchefstroom to authorized Johannesburg Rank and return.
- 7.1.1.2 Queenstown (Origin), Umtata (Destination) ecbrcchd136(3100HT3100LI10046149)From authorized Queenstown Rank, along N6, along R61, join Tsomo Raod via Nqamakwe to Ndabakazi junction, join N2, join Tsomo Raod via Nqamakwe to Ndabakazi junction, join N2 via Butterworth to authorized Umtata Rank and return.
- 7.1.1.2 Queenstown (Origin), Umtata (Destination) ecbrcchd137(3100HT3100LI10046150)From authorized Queenstown Rank, along N6, along R61 via Cofimvaba and Engcobo to authorized Umtata Rank and return.
- 7.1.1.2 Queenstown (Origin), Durban CBD (Durban Metro) (Destination) ecbrcchd138(3100HT2206LS10046151)From authorized Queenstown Rank, along N6, along R61 via Cofimvaba to Umtata, along N2 via Qumbu and Mount Frere, bypassing Kokstad, along R56 via Umzimkulu and Pietermaritzburg, along N3 to authorized Durban Rank and return.
- 7.1.1.2 Queenstown (Origin), Ezibeleni AA (Queenstown) (Destination) ecbrcchd211(3100HT32041500046233)From authorized Queenstown rank, along N6 to Lessyton and Ezibeleni and return.
- 7.1.1.2 Queenstown (Origin), Molteno (Destination) ecbrcchd213(3100HT3100E510046235)From authorized Queenstown Rank, along N6, join R56 to Molteno and return.

- 7.1.1.3 Queenstown (Origin), Johannesburg Other (Johannesburg South) (Destination) ecbrcchd214(3100HT12059J10046236)From authorized Queenstown Rank, along N6 via Aliwal North to Rouxville, along R26 via Wepener, Bethlehem, Frankfort, Vanderbijlpark and Vereeniging to authorized Johannesburg Rank and return.
- 7.1.1.3 Queenstown (Origin), Vaalbank (Queenstown) (Destination) ecbrcchd212(3100HT320AGR00047758)From authorized Queenstown Rank, along N6 to Vaalbank and return (May operate in reverse direction).
- 1) AOECCHLB11071 2) T Qakana 7309235537089
- 6861 Mahlangu Street, Nozamo, Queenstown, 5320 QUEENSTOWN UNCEDO TAXI ASSOCIATION

4) not available New OL

5) 1 x 15 (Seating)

Tiot available New C

- 7.1.) Proposed List of Routes
- 7.1.1.) Minibus taxi-type service
- 7.1.1.1. Queenstown (Origin), Queenstown (Destination) ecbrcchd108(3100HT3100HT00046119)From authorized Queenstown Rank, along Victoria Road to Mlungisi and return.
- 7.1.1.2. Queenstown (Origin), Ilinge (Queenstown) (Destination) ecbrcchd109(3100HT320AGM00046120)From authorized Queenstown rank, along N6 to Lessyton, Ezibeleni and Ilinge and return.
- 7.1.1.3. Queenstown (Origin), Thornhill (Tsolwana Rural) (Destination) ecbrcchd110(3100HT3200IJ10046121)From authorized Queenstown Rank, along R61 to Thornhill Rank and return.
- 7.1.1.4. Queenstown (Origin), Whittlesea/Sada (Destination) ecbrcchd111(3100HT3100MO00046122)From authorized Queenstown Rank, along N6, join R67 to authorized Whittlesea Rank and return.
- 7.1.1.5. Queenstown (Origin), Cofimvaba (Destination) ecbrcchd112(3100HT31003910046123)From authorized Queenstown Rank, along N6, join R61 to Cofimvaba Rank and return.
- 7.1.1.6. Queenstown (Origin), Butterworth (Destination) ecbrcchd113(3100HT31002F10046124)From authorized Queenstown Rank, along N6, along R61, join Tsomo Raod via Nqamakwe to Ndabakazi junction, join N2 to authorized Butterworth Rank and return.
- 7.1.1.7. Queenstown (Origin), Tarkastad (Destination) ecbrcchd114(3100HT3100KJ10046125)From authorized Queenstown Rank, along R61 to Tarkastad and return.
- 7.1.1.8. Queenstown (Origin), Cradock (Destination) ecbrcchd115(3100HT31003H10046126)From authorized Queenstown Rank, along R61 via Tarkastad to Cradock and return.
- 7.1.1.9. Queenstown (Origin), King Williams Town (Destination) ecbrcchd116(3100HT31009P10046127)From authorized Queenstown Rank, along N6 to Stutterheim, join R346 to authorized King Williams Town Rank and return.
- 7.1.1.1 Queenstown (Origin), Mdantsane (East London) (Destination) ecbrcchd117(3100HT3204IW10046128)From authorized Queenstown Rank, along N6 to Stutterheim, join R346 to King Williams Town, along N2 to authorized Mdantsane Rank and return.
- 7.1.1.1 Queenstown (Origin), East London (Destination) ecbrcchd118(3100HT31004U10046129)From authorized Queenstown Rank, along N6 via Stutterheim, join Northeast Expressway, along Fitzpatrick Road to authorized East London Rank and return.
- 7.1.1.1 Queenstown (Origin), Lady Frere (Destination) ecbrcchd119(3100HT3100BC10046130)From authorized Queenstown Rank, along N6, join R396 to authorized Lady Frere Rank and return.
- 7.1.1.1 Queenstown (Origin), Dordrecht (Destination) ecbrcchd120(3100HT31004H10046131)From authorized Queenstown Rank, along R392 to authorized Dordrecht Rank and return.
- 7.1.1.1 Queenstown (Origin), Sterkstroom (Destination) ecbrcchd121(3100HT3100K210046132)From authorized Queenstown Rank, along N6, join R56 to authorized Sterkstroom Rank and return.
- 7.1.1.1 Queenstown (Origin), Steynsburg (Destination) ecbrcchd122(3100HT3100K310046133)From authorized Queenstown Rank, along N6, join R56 via Molteno to authorized Steynsburg Rank and return.
- 7.1.1.1 Queenstown (Origin), Burgersdorp (Destination) ecbrcchd123(3100HT31002C10046134)From authorized Queenstown Rank, along N6, join R56 to Molteno, along R397 to authorized Burgersdorp Rank and return.
- 7.1.1.1 Queenstown (Origin), Port Elizabeth (Destination) ecbrcchd124(3100HT3100NP10046135)From authorized

- Queenstown Rank, along N6 to R61, along R61 to R67, along R67 via Whittlesea, join N2 via Grahamstown to authorized Port Elizabeth Rank and return.
- 7.1.1.1 Queenstown (Origin), George (Destination) ecbrcchd125(3100HT41006410046136)From authorized Queenstown Rank, along N6 to R61, along R61 to R67, along R67 via Whittlesea, join N2 via Grahamstown, Port Elizabeth and Knysna to authorized George Rank and return.
- 7.1.1.1 Queenstown (Origin), George (Destination) ecbrcchd126(3100HT41006410046137)From authorized Queenstown Rank, along N6, along R61 via Cradock, join N9, along N9 via Graaff Reinet and Uniondale, join N12, along N12 to authorized George Rank and return.
- 7.1.1.2 Queenstown (Origin), Mosselbay (Destination) ecbrcchd127(3100HT4100EE10046139)From authorized Queenstown Rank, along N6 to R61, along R61 to R67, along R67 via Whittlesea, join N2 via Grahamstown, Port Elizabeth and George to authorized Mosselbay Rank and return.
- 7.1.1.2 Queenstown (Origin), Mosselbay (Destination) ecbrcchd128(3100HT4100EE10046140)From authorized Queenstown Rank, along N6, along R61 via Cradock, join N9, along N9 via Graaff Reinet and Uniondale, join N12, along N12 to George, along N2 to authorized Mosselbay Rank and return.
- 7.1.1.2 Queenstown (Origin), Cape Town CBD (City of Cape Town) (Destination) ecbrcchd129(3100HT4209SS10046141)From authorized Queenstown Rank, along N6, join R61, join R67 via Whittlesea, join N2 via Grahamstown and Somerset West to authorized Cape Town Rank and return.
- 7.1.1.2 Queenstown (Origin), Cape Town CBD (City of Cape Town) (Destination) ecbrcchd130(3100HT4209SS10046142)From authorized Queenstown Rank, along N6, join R61 via Cradock, join N9 via Graaff-Reinet and Uniondale, join N12 to Geoge, along N2 via Mossel Bay and Somerset West to authorized Cape Town Rank and return.
- 7.1.1.2 Queenstown (Origin), Cape Town CBD (City of Cape Town) (Destination) ecbrcchd131(3100HT4209SS10046143)From authorized Queenstown Rank, along N6, join R61 via Cradock, join N9 to Aberdeen, along R61 to Beaufort West, along N1 via Laingsburg and Paarl to authorized Cape Town Rank and return.
- 7.1.1.2 Queenstown (Origin), Sterkspruit (Destination) ecbrcchd132(3100HT3100K110046144)From authorized Queenstown Rank, along N6 via Jamestown to Aliwal North, along R58, along R392 via Herschel to authorized Sterkspruit Rank and return.
- 7.1.1.2 Queenstown (Origin), Welkom (Destination) ecbrcchd133(3100HT7100MF10046145)From authorized Queenstown Rank, along N6 via Aliwal North to Bloemfontein, along R30 via Theunissen to authorized Welkom Rank and return.
- 7.1.1.2 Queenstown (Origin), Johannesburg Other (Johannesburg South) (Destination) ecbrcchd134(3100HT12059J10046147)From authorized Queenstown Rank, along N6 via Aliwal North and Smithfield, join the N1 and bypass Bloemfontein, along N1 via Kroonstad and the Kroonval Toll Gate to authorized Johannesburg Rank and return.
- 7.1.1.2 Queenstown (Origin), Johannesburg Other (Johannesburg South) (Destination) ecbrcchd135(3100HT12059J10046148)From authorized Queenstown Rank, along N6 via Aliwal North to Bloemfontein, along R30 via Theunissen and Orkney to Klerksdorp, along N12 via Potchefstroom to authorized Johannesburg Rank and return.
- 7.1.1.2 Queenstown (Origin), Umtata (Destination) ecbrcchd136(3100HT3100LI10046149)From authorized Queenstown Rank, along N6, along R61, join Tsomo Raod via Nqamakwe to Ndabakazi junction, join N2, join Tsomo Raod via Nqamakwe to Ndabakazi junction, join N2 via Butterworth to authorized Umtata Rank and return.
- 7.1.1.3 Queenstown (Origin), Umtata (Destination) ecbrcchd137(3100HT3100LI10046150)From authorized Queenstown Rank, along N6, along R61 via Cofimvaba and Engcobo to authorized Umtata Rank and return.
- 7.1.1.3 Queenstown (Origin), Durban CBD (Durban Metro) (Destination) ecbrcchd138(3100HT2206LS10046151)From authorized Queenstown Rank, along N6, along R61 via Cofimvaba to Umtata, along N2 via Qumbu and Mount Frere, bypassing Kokstad, along R56 via Umzimkulu and Pietermaritzburg, along N3 to authorized Durban Rank and return.
- 1) AOECCHLB110722) VUYO DERICK NTAMBO 7407185522083 QAMATA A/A, SECRETS HILL LOCATION,

COFIMVABA, 5380 COFIMVABA TAXI ASSOCIATION

4) not available New OL 5) 1 x 15 (Seating)

6) Gazette Number: CHRIS HANI (20 Oct 2015)

- 7.1.) Proposed List of Routes
- 7.1.1.) Minibus taxi-type service

- 7.1.1.1. Cofimvaba (Origin), Cape Town CBD (City of Cape Town) (Destination) ecbrcud116(3100394209SS10047001)Taxi passengers and their personal effects from Cofimvaba taxi rank join R61 and N6 to Queenstown, Tarkastad, Cradock, Graafreinet join N9 to Arbdeen, Beaufort West, Langeen, Lainsburg, Tourism, Deperence, Worcester, Paarl, Khayelitsha, Langa, Gugulethu, Nyanga, Capetown and return the same route
- 7.1.1.2. Cofimvaba (Origin), Durban Metro (Destination) ecbrcud117(31003921004R10047002)From Cofimvaba taxi rank join R61 to Ngcobo, Umthatha, join N2 via Tsolo to Qumbu, Mt Frere, Mt'Ayliff, Kokstad, Umzimkhulu join R56 to Durban.
- 7.1.1.3. Cofimvaba (Origin), Pretoria (Destination) ecbrcud118(3100391100HM10047005)From Cofimvaba taxi rank join R61 and N6 to Queenstown, Jamestown Aliwal North, Rouxville, Smithfield, Reedersburg, Bloemfontein, Welkom, Orkney, Klerksdorp, Rustenburg, join N1 to Johannesburg, Kroonstad, Parys, Vereeniging, Sasol, Pretoria and retun.
- 7.1.1.4. Cofimvaba (Origin), East London (Destination) ecbrcud119(31003931004U10047006)From Cofimvaba taxi rank join R61 and T36 to Tsomo, Ngqamakwe, Ndabakazi, join N2 to Kei River to East London and return.
- 7.1.1.5. Cofimvaba (Origin), Butterworth (Destination) ecbrcud120(31003931002F10047007)From Cofimvaba taxi rank join R61 and T36 to Tsomo, NNdabakazi to Butterworth and return.
- 7.1.1.6. Cofimvaba (Origin), King Williams Town (Destination) ecbrcud121(31003931009P10047008)From Cofimvaba taxi rank join R61 and N6 to Cathcart, Stutterheim to King William's town and return
- 7.1.1.7. Cofimvaba (Origin), Port Elizabeth (Destination) ecbrcud122(3100393100NP10047009)From Cofimvaba taxi rank join T61 and N6 to Cathcart, Seymour, Fort Beafort, Grahamstown join N2 to Port Elizabeth and return on the same route with passengers.
- 1) AOECCHLB11075 2) Thanduxolo Khonkotha 76091063950813) PO Box 100, Ladyfrere, Ladyfrere, 5410 Lady Frere
 Taxi Association
- 4) not available New OL 5) 1 x 14 (Seating)
- 6) Gazette Number: CHRIS HANI (20 Oct 2015)
- 7.1.) Proposed List of Routes
- 7.1.1.) Minibus taxi-type service
- 7.1.1.1. Lady Frere (Origin), Cala (Destination) ecbrcchd053(3100BC31002G10046031)From authorized Lady Frere Rank, along R396 to Cala Rank and return.
- 7.1.1.2. Lady Frere (Origin), Umtata (Destination) ecbrcchd054(3100BC3100LI10046032)From authorized Lady Frere Rank, along R396, join unmarked gravel road to R61 via Cofimvaba to authorized Umtata Rank and return.
- 7.1.1.3. Lady Frere (Origin), Sterkspruit (Destination) ecbrcchd055(3100BC3100K110046033)From authorized Lady Frere Rank, along R396 to Elliot, along R58 via Barkly East, join R392 to authorized Sterkspruit Rank and return.
- 7.1.1.4. Lady Frere (Origin), Port Elizabeth (Destination) ecbrcchd056(3100BC3100NP10046034)From authorized Lady Frere Rank, along R396 to Queenstown, along N6 via Stutterheim, join R346 to King Williams Town, along N2 via Grahamstown to authorized Port Elizabeth Rank and return.
- 7.1.1.5. Lady Frere (Origin), East London (Destination) ecbrcchd052(3100BC31004U10046030)From authorized Lady Frere Rank, along R396 to Queenstown, along N6, join Northeast Expressway to authorized East London Rank and return.
- 7.1.1.6. Lady Frere (Origin), King Williams Town (Destination) ecbrcchd051(3100BC31009P10046029)From authorized Lady Frere Rank, along R396 to Queenstown, along N6 to Stutterheim, along R346 to authorized King Williams Town Rank and return.
- 7.1.1.7. Lady Frere (Origin), Queenstown (Destination) ecbrcchd050(3100BC3100HT10046028)From authorized Lady Frere Rank, along R396 to authorized Queenstown Rank and return.
- 7.1.1.8. Lady Frere (Origin), Cofimvaba (Destination) ecbrcchd049(3100BC31003910046027)From authorized Lady Frere Rank, along R396, join unmarked gravel road, join R61 to Cofimvaba Rank and return.
- 7.1.1.9. Lady Frere (Origin), Indwe (Destination) ecbrcchd048(3100BC31008I00046026)From authorized Lady Frere Rank, along R396, join secondary road to Indwe Rank and return.
- 7.1.1.1 Lady Frere (Origin), Bolotwa (Destination) ecbrcchd047(3100BC3100NY10046025)From authorized Lady Frere Rank, along R396, join unmarked gravel road to Bolotwa and return.
- 7.1.1.1 Lady Frere (Origin), Askeaton (Emalahleni Rural) (Destination) ecbrcchd046(3100BC320AGP00046024)From authorized Lady Frere Rank, along R396 to Mkapusi, Driver's Drift and Askeaton and return.

- 7.1.1.1 Lady Frere (Origin), George (Destination) ecbrcchd057(3100BC41006410046035)From authorized Lady Frere Rank, along R396 to Queenstown, along N6 via Stutterheim, join R346 to King Williams Town, along N2 via Grahamstown, Port Elizabeth and Knysna to authorized George Rank and return.
- 7.1.1.1 Lady Frere (Origin), Durban Metro (Destination) ecbrcchd065(3100BC21004R10046043)From authorized Lady Frere Rank, along unmarked gravel road, along R61 via Cofimvaba to Umtata, along N2 via Port Shepstone to authorized Durban Rank and return.
- 7.1.1.1 Lady Frere (Origin), Mosselbay (Destination) ecbrcchd058(3100BC4100EE10046036)From authorized Lady Frere Rank, along R396 to Queenstown, along N6 via Stutterheim, join R346 to King Williams Town, along N2 via Port Elizabeth and George to authorized Mosselbay Rank and return.
- 7.1.1.1 Lady Frere (Origin), Paarl (Destination) ecbrcchd059(3100BC4100GH10046037)From authorized Lady Frere Rank, along R396 to Queenstown, along R61 via Cradock, join N9 to Aberdeen, along R61 to Beaufort West, along N1 via Laingsburg to authorized Paarl Rank and return.
- 7.1.1.1 Lady Frere (Origin), Cape Town CBD (City of Cape Town) (Destination) ecbrcchd060(3100BC4209SS10046038)From authorized Lady Frere Rank, along R396 to Queenstown, along N6 via Stutterheim, join R346 to King Williams Town, along N2 via Port Elizabeth, Mosselbay and Somerset West to authorized Cape Town Rank and return.
- 7.1.1.1 Lady Frere (Origin), Cape Town CBD (City of Cape Town) (Destination) ecbrcchd061(3100BC4209SS10046039)From authorized Lady Frere Rank, along R396 to Queenstown, along R61 via Cradock, join N9 to Aberdeen, along R61 to Beaufort West, along N1 via Laingsburg and Paarl to authorized Cape Town Rank and return.
- 7.1.1.1 Lady Frere (Origin), Welkom (Destination) ecbrcchd062(3100BC7100MF10046040)From authorized Lady Frere Rank, along R396 to Elliot, along R58 via Barkley East to Aliwal North, along N6 to Bloemfontein, along R30 via Theunissen to authorized Welkom Rank and return.
- 7.1.1.1 Lady Frere (Origin), Johannesburg Other (Johannesburg South) (Destination) ecbrcchd063(3100BC12059J10046041)From authorized Lady Frere Rank, along R396 to Elliot, along R58 via Barkley East to Aliwal North, along N6, join N1 bypassing Bloemfontein via Kroonstad and Vanderbijlpark to authorized Johannesburg Rank and return.
- 7.1.1.2 Lady Frere (Origin), Johannesburg Other (Johannesburg South) (Destination) ecbrcchd064(3100BC12059J10046042)From authorized Lady Frere Rank, along R396 to Elliot, along R58 via Barkley
 East to Aliwal North, along N6 to Bloemfontein, along R30 via Theunissen and Orkney to Klerksdorp, along N12 via
 Potchefstroom to authorized Johannesburg Rank and return.
- 7.1.1.2 Lady Frere (Origin), Musina Rural (Destination) ecbrcchd0650(3100BC5100EP10199027)From Lady Frere Taxi Rank join R396 via Queenstown, join N6 via Jamestown, Aliwal North, Rouxville, Smithfield, Reddersburg, Bloemfontein, or join N8 via Kimberley, join N1 via Ventersburg, Kroonstad, or join R26 via Zastron, Wepener, join R702 vis Dewetsdorp, or join R26 via Hobhouse, Tweespruit, join R707 via Senekal, Petrustein, Helbron, Vereeniging, Meyerton, Alberton, Germiston, Boksburg, Benoni, Brakpan, Springs, Kempton Park, Tembisa, Sandton, Randburg, Krugersdorp, Randfontein, Johannesburg, Soweto, Westonaria, Carletonville, Rustenburg, or join R30 via Virginia, Welkom, Odendaalrus, Bothaville, Orkney, Stilfontein, Kleksdorp, Potchestroom, Sasolburg, Sebokeng, Vandebilpark, Lichtenburg, Swartruggens, Pretoria, or join R26 via Hobhouse, Lady Brand, Ficksburg, Fourisburg, Bethlehem, Harrismith, Vrede, Standerton, Ermelo, join N17 via Bethal, Secunda, Middelburg, join N4 via Komatipoort, or join R392 via Dordrecht, Indwe, Cala, join R56 via Elliot, Ugie, Maclear, Mount Fletcher, Matatiele, Kokstad, or join R61 via Cofimvaba, Engcobo, or join R409 via Tsomo, join N2 via Butterworth, Idutywa, Umtata, Tsolo, Qumbu, Kokstad, join R56 via Umzimkulu, Harding, Port Shepstone, Richmond, Durban, Richards Bay, Howick, Escourt, Ladysmith, or via Marikana, Britz, Garankuwa, Mabopane, Themba, Warmbath, Madimolle, Polokwane, Mokopane to Musina and return either way
- 7.1.1.2 Lady Frere Taxi Rank (Origin), Cape Town Taxi Rank(Cape Town) (Destination) ecbrcchd0651(30014K4000WB10199034)From Lady Frere Taxi Rank join R396 via Queenstown, join R61 via Tarkastad, Cradock, join N9 via GraafF-Reinet, Aberdeen, or join N6 via Cartcath, Stuttereim, King William's Town, Bisho, East London, join R72 via Port Alfred, Alexandria, or join R61 via Beafort West, join N1 via Lainsburg, Worcester, Wellington, Paarl, Durbanville, Bellville, Milnerton, Kraaifontein, Kuilsriver, Stellenbosch, or join R67 via Whittlesea, Fort Beaufort, Grahamstown, join N2 via Port Elizabeth, Humansdorp, Plettenberg Bay, Knysna, Wilderness, George, Mosselbay, Riversdale, Heidelberg, Swellendam, join R60 via Montagu, or join R318 via Ashton, Villiersdorp, join N2 via Caledon, Cansbaai, Hermanus, Grabouw, Somerset West, Strand, or join R397 via Molteno, Burgersdorp, Bethulie, join R56 via Stynsburg, Middelburg, Hanover, De Aar, Britstown, Upington, Springbok, Malmersbury, Houtbay, Simonstown, or join N9 via Arbedeen, Willowmore, Uniondale, join N12 via Oudshoorn, join R62 via Ladysmith or via Ceres, Wellington, Boland Areas, Khayelitsha, Nyanga, Phillipi, Langa to Cape Town and return either way.
- 7.1.1.2 Lady Frere AA (Lady Frere) (Origin), Lady Frere Taxi Rank (Destination) ecbrcchd0652(3201IO30014K00199035)From Percy, Trust, Hala No. 1 Hala No. 2 or join Secondary Road towards Indwe or unmarked gravel road via Maqashu, Ezingqolweni, Lower Ndonga, Seplan, Lubisi, Askeaton, or from Ngcuka, Ngqoko, Bengu, Lanti, Mbinzana, Luqolo, Rwantsana, Tshatshu, Nkolonga, Sikhwanqeni, Nqiningana, Bolotwa, Mpotulo, Xonxa, Kundulu, Gqebenya, Matyantya, Macibini, Mckaysnek, Dubeni, Mtsheko, or from Cacadu, Mount Arthur, Makapusi, Jojweni, Vaalbank, Zingquthu,

Swartwater, Qoqodala, Tsembeyi, Buffeldorrens, Mgqukhwebe, Bankies, Mhlanga, Macubeni, Guba, Maqubela, Greyspan, Cumakala, Ngqanda to Lady Frere and return either way.

1) AOECCHLB11075 2) Khaya C Vetshe 6709115288086

3) BM 20 Thulandivile, Mlungisi T/Ship, QUEENSTOWN, 5321 QUEENSTOWN UNCEDO TAXI ASSOCIATION

4) not available New OL

5) 1 x 9 (Seating)

6)

- 7.1.) Proposed List of Routes
- 7.1.1.) Minibus taxi-type service
- 7.1.1.1. Queenstown (Origin), Queenstown (Destination) ecbrcchd108(3100HT3100HT00046119)From authorized Queenstown Rank, along Victoria Road to Mlungisi and return.
- 7.1.1.2. Queenstown (Origin), Ilinge (Queenstown) (Destination) ecbrcchd109(3100HT320AGM00046120)From authorized Queenstown rank, along N6 to Lessyton, Ezibeleni and Ilinge and return.
- 7.1.1.3. Queenstown (Origin), Thornhill (Tsolwana Rural) (Destination) ecbrcchd110(3100HT3200IJ10046121)From authorized Queenstown Rank, along R61 to Thornhill Rank and return.
- 7.1.1.4. Queenstown (Origin), Whittlesea/Sada (Destination) ecbrcchd111(3100HT3100MO00046122)From authorized Queenstown Rank, along N6, join R67 to authorized Whittlesea Rank and return.
- 7.1.1.5. Queenstown (Origin), Cofimvaba (Destination) ecbrcchd112(3100HT31003910046123)From authorized Queenstown Rank, along N6, join R61 to Cofimvaba Rank and return.
- 7.1.1.6. Queenstown (Origin), Butterworth (Destination) ecbrcchd113(3100HT31002F10046124)From authorized Queenstown Rank, along N6, along R61, join Tsomo Raod via Nqamakwe to Ndabakazi junction, join N2 to authorized Butterworth Rank and return.
- 7.1.1.7. Queenstown (Origin), Tarkastad (Destination) ecbrcchd114(3100HT3100KJ10046125)From authorized Queenstown Rank, along R61 to Tarkastad and return.
- 7.1.1.8. Queenstown (Origin), Cradock (Destination) ecbrcchd115(3100HT31003H10046126)From authorized Queenstown Rank, along R61 via Tarkastad to Cradock and return.
- 7.1.1.9. Queenstown (Origin), King Williams Town (Destination) ecbrcchd116(3100HT31009P10046127)From authorized Queenstown Rank, along N6 to Stutterheim, join R346 to authorized King Williams Town Rank and return.
- 7.1.1.1 Queenstown (Origin), Mdantsane (East London) (Destination) ecbrcchd117(3100HT3204IW10046128)From authorized Queenstown Rank, along N6 to Stutterheim, join R346 to King Williams Town, along N2 to authorized Mdantsane Rank and return.
- 7.1.1.1 Queenstown (Origin), East London (Destination) ecbrcchd118(3100HT31004U10046129)From authorized Queenstown Rank, along N6 via Stutterheim, join Northeast Expressway, along Fitzpatrick Road to authorized East London Rank and return.
- 7.1.1.1 Queenstown (Origin), Lady Frere (Destination) ecbrcchd119(3100HT3100BC10046130)From authorized Queenstown Rank, along N6, join R396 to authorized Lady Frere Rank and return.
- 7.1.1.1 Queenstown (Origin), Dordrecht (Destination) ecbrcchd120(3100HT31004H10046131)From authorized Queenstown Rank, along R392 to authorized Dordrecht Rank and return.
- 7.1.1.1 Queenstown (Origin), Sterkstroom (Destination) ecbrcchd121(3100HT3100K210046132)From authorized Queenstown Rank, along N6, join R56 to authorized Sterkstroom Rank and return.
- 7.1.1.1 Queenstown (Origin), Steynsburg (Destination) ecbrcchd122(3100HT3100K310046133)From authorized Queenstown Rank, along N6, join R56 via Molteno to authorized Steynsburg Rank and return.
- 7.1.1.1 Queenstown (Origin), Burgersdorp (Destination) ecbrcchd123(3100HT31002C10046134)From authorized Queenstown Rank, along N6, join R56 to Molteno, along R397 to authorized Burgersdorp Rank and return.
- 7.1.1.1 Queenstown (Origin), Port Elizabeth (Destination) ecbrcchd124(3100HT3100NP10046135)From authorized Queenstown Rank, along N6 to R61, along R61 to R67, along R67 via Whittlesea, join N2 via Grahamstown to authorized Port Elizabeth Rank and return.
- 7.1.1.1 Queenstown (Origin), George (Destination) ecbrcchd125(3100HT41006410046136)From authorized Queenstown Rank,

- along N6 to R61, along R61 to R67, along R67 via Whittlesea, join N2 via Grahamstown, Port Elizabeth and Knysna to authorized George Rank and return.
- Queenstown (Origin), George (Destination) ecbrcchd126(3100HT41006410046137) From authorized Queenstown Rank, 7.1.1.1 along N6, along R61 via Cradock, join N9, along N9 via Graaff Reinet and Uniondale, join N12, along N12 to authorized George Rank and return.
- 7.1.1.2 Queenstown (Origin), Mosselbay (Destination) ecbrcchd127(3100HT4100EE10046139)From authorized Queenstown Rank, along N6 to R61, along R61 to R67, along R67 via Whittlesea, join N2 via Grahamstown, Port Elizabeth and George to authorized Mosselbay Rank and return.
- Queenstown (Origin), Mosselbay (Destination) ecbrcchd128(3100HT4100EE10046140)From authorized Queenstown Rank, along N6, along R61 via Cradock, join N9, along N9 via Graaff Reinet and Uniondale, join N12, along N12 to George, along N2 to authorized Mosselbay Rank and return.
- 7.1.1.2 Queenstown (Origin), Cape Town CBD (City of Cape Town) (Destination) ecbrcchd129(3100HT4209SS10046141)From authorized Queenstown Rank, along N6, join R61, join R67 via Whittlesea, join N2 via Grahamstown and Somerset West to authorized Cape Town Rank and return.
- 7.1.1.2 Queenstown (Origin), Cape Town CBD (City of Cape Town) (Destination) ecbrcchd130(3100HT4209SS10046142)From authorized Queenstown Rank, along N6, join R61 via Cradock, join N9 via Graaff-Reinet and Uniondale, join N12 to Geoge, along N2 via Mossel Bay and Somerset West to authorized Cape Town Rank and return.
- 7.1.1.2 Queenstown (Origin), Cape Town CBD (City of Cape Town) (Destination) ecbrcchd131(3100HT4209SS10046143)From authorized Queenstown Rank, along N6, join R61 via Cradock, join N9 to Aberdeen, along R61 to Beaufort West, along N1 via Laingsburg and Paarl to authorized Cape Town Rank and return.
- 7.1.1.2 Queenstown (Origin), Sterkspruit (Destination) ecbrcchd132(3100HT3100K110046144)From authorized Queenstown Rank, along N6 via Jamestown to Aliwal North, along R58, along R392 via Herschel to authorized Sterkspruit Rank and return.
- Queenstown (Origin), Welkom (Destination) ecbrcchd133(3100HT7100MF10046145)From authorized Queenstown 7.1.1.2 Rank, along N6 via Aliwal North to Bloemfontein, along R30 via Theunissen to authorized Welkom Rank and return.
- Queenstown (Origin), Johannesburg Other (Johannesburg South) (Destination) ecbrcchd134(3100HT12059J10046147)From authorized Queenstown Rank, along N6 via Aliwal North and Smithfield, join the N1 and bypass Bloemfontein, along N1 via Kroonstad and the Kroonval Toll Gate to authorized Johannesburg Rank and return.
- 7.1.1.2 Queenstown (Origin), Umtata (Destination) ecbrcchd137(3100HT3100LI10046150)From authorized Queenstown Rank, along N6, along R61 via Cofimvaba and Engcobo to authorized Umtata Rank and return.
- 7.1.1.2 Queenstown (Origin), Durban CBD (Durban Metro) (Destination) ecbrcchd138(3100HT2206LS10046151)From authorized Queenstown Rank, along N6, along R61 via Cofimvaba to Umtata, along N2 via Qumbu and Mount Frere, bypassing Kokstad, along R56 via Umzimkulu and Pietermaritzburg, along N3 to authorized Durban Rank and return.
- 7.1.1.3 Queenstown (Origin), Johannesburg Other (Johannesburg South) (Destination) ecbrcchd135(3100HT12059J10046148)From authorized Queenstown Rank, along N6 via Aliwal North to Bloemfontein, along R30 via Theunissen and Orkney to Klerksdorp, along N12 via Potchefstroom to authorized Johannesburg Rank and return.
- 7.1.1.3 Queenstown (Origin), Umtata (Destination) ecbrcchd136(3100HT3100LI10046149)From authorized Queenstown Rank, along N6, along R61, join Tsomo Raod via Nqamakwe to Ndabakazi junction, join N2, join Tsomo Raod via Nqamakwe to Ndabakazi junction, join N2 via Butterworth to authorized Umtata Rank and return.

1) AOECCHLB111182) B.P. Seteni 5709210680089

4) not available New OL 6)

3) 220 New Location, Hofmeyer, Cradock, 5930 Cradock Uncedo Service Taxi Association

5) 1 x 14 (Seating)

- 7.1.) Proposed List of Routes
- 7.1.1.) Minibus taxi-type service
- 7.1.1.1. Cradock (Origin), Khayelitsha (Khayelitsha) (Destination) ecbrcwd073(31003H4200P910045430)From Eluxolweni Str taxi rank into Eluxolweni Str onto N10 join R61 to Goedhals Square taxi rank, Graaff-Reinet (pick up & drop off), join N9 pass Aberdeen, proceed via Beaufort West, join the N1 via Laingsburg, Worcester, to Trek taxi rank, Khayelitsha, Cape Town (pick up & drop off) and return via the same route.

- 7.1.1.2. Cradock (Origin), George (Destination) ecbrcwd072(31003H41006410045429)From Eluxolweni Str taxi rank into Eluxolweni Str onto N10 join R61 to Goedhals Square taxi rank, Graaff-Reinet (pick up & drop off), join N9 pass Aberdeen, Willowmore, Uniondale to Uncedo taxi rank at Cradock Str, George (pick up & drop off) and return via the same route.
- 7.1.1.3. Cradock (Origin), Somerset East (Destination) ecbrcwd071(31003H3100JI10045428)From Eluxolweni Str taxi rank onto N10 to Cookhouse taxi rank (pick up & drop off) onto R63 to Charles Str taxi rank, Somerset East (pick up & drop off) and return via the same route.
- 7.1.1.4. Cradock (Origin), Cradock (Destination) ecbrcwd063(31003H31003H00045367)From Sikulu and Eluxolweni junction into Sikulu Str, into Ntenetyana Str into Ernest Tali Str into Eluxolweni Str into Bantom Str, Michausdal; turn into Main Str onto R61 road; turn into Hospital Str into Voortrekker rd into Adderley Str into Victoria Str into Beeren Str taxi rank and return via the same route.
- 7.1.1.5. Cradock (Origin), Cradock (Destination) ecbrcwd064(31003H31003H00045368)From Beeren Str taxi rank into Church Str into Stockenstroom Str into Hospital Str (N1, Port Elizabeth Rd) onto R61 (Qeenstown Rd) into Main Str, Michausdal into Kudu Str into Steenbok Str into Sharon Str into Bantom Str over to Eluxolweni Str into Ernest Tali Rd and U-turn straight up Ernest Tali Str into Ntenetyana Str into Sikulu Str, U-turn at the junction of Sikulu Str straight back to Sikulu Str into Ntenetyana Str into Kwezi Str into Siyabulela Str into Sikula Str into Stockenstroom Str into Market Str into Adderley Str into Victoria Str up to Beeren Str taxi rank.
- 7.1.1.6. Cradock (Origin), Queenstown (Destination) ecbrcwd065(31003H3100HT10045369)From Eluxolweni Str taxi rank into Eluxolweni str onto N1 turn onto R61 via Main Str,Tarka Garage, Tarkastad (pick up & drop off) proceed to Komani Str taxi rank, Queenstown (pick up & drop off) and return via the same route.
- 7.1.1.7. Cradock (Origin), East London Taxi Rank (Destination) ecbrcwd066(31003H30012M10045423)From Eluxolweni Str taxi rank into Eluxolweni str onto N10 then onto R63 via Bedford, Adelaide, Fort Beaufort, Alice, Middledrift proceed to Dimbaza Shopping Centre (pick Up & drop off) proceed to Uncedo taxi rank in Buffalo Str, King William's Town (pick up & drop off) and proceed to Uncedo taxi rank in Buffalo Str, East London (pick up & drop off) and return via the same route.
- 7.1.1.8. Cradock (Origin), Siwalala Taxi Rank (Destination) ecbrcwd067(31003H30014I10045424)From Eluxolweni Str taxi rank, into Eluxolweni Str onto N10 then onto R61 via Tarkastad, Queenstown, Cofimvaba, Tsomo, Ngqamakwe onto N2 via Idutywa to Madeira taxi rank, Umtata (pick up & drop off) and return via the same route.
- 7.1.1.9. Cradock (Origin), Port Elizabeth (Destination) ecbrcwd068(31003H3100NP10045425)From Eluxolweni Str taxi rank, into Eluxolweni Str onto N10, pass Cookhouse, Middleton, Paterson then join N2 pass Motherwell to Njoli Square taxi rank, Kwazakhele, Port Elizabeth (pick up & drop off) and return via the same route.
 - Or From Eluxolweni Str taxi rank, into Eluxolweni Str onto N10, pass Cookhouse, Middleton, Paterson then join N2 onto M4 into Strand Str to Norwich taxi rank, Port Elizabeth (pick up & drop off) and return via the same route.
- 7.1.1.1 Cradock (Origin), Graaff-Reinet (Destination) ecbrcwd069(31003H31006B10045426)From Eluxolweni Str taxi rank, into Eluxolweni Str onto N10 and join R32 pass Baroda and Fish River to Middelburg, opposite Post Office (pick up & drop off) U-turn and onto the R32 to Goedhals Square taxi rank, Graaff-Reinet (pick up & drop off) and return via the same route.
- 7.1.1.1 Cradock (Origin), Steynsburg (Destination) ecbrcwd070(31003H3100K310045427)From Eluxolweni Str taxi rank join the R390 to Hofmeyr, opposite the Post Office, Main Str (pick up & drop off) proceed to Niel Str taxi rank, Steynsburg (pick up & drop off) and ruturn via the same route.
- 1) AOECCHLB11119 2) Gamijikile Johnson Yawa 6508045868086) 20 Box 237, Engcobo, Eastern Cape, 5050 United 5 Engcobo Taxi Association

4) not available New OL 5) 1 x 13 (Seating)

- 7.1.) Proposed List of Routes
- 7.1.1.) Minibus taxi-type service
- 7.1.1.1. Engcobo (Origin), Kokstad (Destination) ecbrcchd238(31005D21009Z10047010)Passengers and their personal effects from Ngcobo join R61 to Umthatha join N2 to Tsolo, Qumbu, Mt'Frere, Mt' Ayliff, Kokstad, Mgababa and return
- 7.1.1.2. Engcobo (Origin), Paarl (Destination) ecbrcchd239(31005D4100GH10047011)From Ngcobo taxi rank join R61 to Tsomo, Cofimvaba, Queenstown, Tarkatad, Cradock, Graafreinet, Arbedeen, Beaufort West, Lynsburg, Toiseriver, Wocester, Paarl and return

- 7.1.1.3. Engcobo (Origin), Cape Town CBD (City of Cape Town) (Destination) ecbrcchd240(31005D4209SS10047012)From Ngcobo taxi rank join R61 to Umthatha via Mganduli, join N2 to Idutywa, Butterworth, East London, King Williams'town, Grahamstown, Port Elizabeth, Cape Town and return.
- 7.1.1.4. Engcobo (Origin), Bizana (Destination) ecbrcchd241(31005D31001F10047013)From Ngcobo taxi rank join R61 to Umthatha Lebode, Ngqeleni, Port St Johns, Flagstaff, Bizana and return
- 7.1.1.5. Engcobo (Origin), Pretoria (Destination) ecbrcchd242(31005D1100HM10047014)From Ngcobo taxi rank join N1 to Bloemfontein, Germiston, Johannesburg, Pretoria and return.
- 7.1.1.6. Engcobo (Origin), Pietermaritzburg (PMB/Msunduzi) (Destination) ecbrcchd243(31005D22068T10047015)From Ngcobo taxi rank join R61 to Umthatha join N2 to Umzimkhulu join R56 to Matatiele, Mt'Fletcher, Ixhopo, Richmond, Pietermaritzburg and return
- 7.1.1.7. Engcobo (Origin), Welkom (Via Point 1), Rustenburg (Via Point 2), Klerksdorp (Destination) ecbrcchd244(31005D61009S10047016)From Ngcobo taxi rank join R30 to Welkom, Rusternburg, Klerksdorp and return on the same route
- 7.1.1.8. Engcobo (Origin), Durban Taxi Rank (Destination) ecbrcchd2440(31005D20018410200557)From Engcobo Taxi Rang towards Mganduli via Idutywa, Port St Johns, Lusikisiki, Flagstaff, Bizana, Port Edward or via Bulwa, Underberg, Bethlehem. Villiers, Standerton or towards Umtata via Tsolo Qumbu, Mount Frere, Mount Ayliff, Kokstad, Umzimkulu, Ixopo, Pietermaritzburg or via Portshepston to Durban and return either way.
- 7.1.1.9. Engcobo (Origin), Cape Town Taxi Rank(Cape Town) (Destination) ecbrcchd2441(31005D4000WB10200558)From Engcobo Taxi Rank via Tsomo, Cofimvaba, Queenstown, take R61 via Tarkastad, Cradock join Graaff-Reinet, Aberdeen, Bloemfontein, Leeu-Gamka, Laingsburg, Toiseriver, Worcester, Paarl take N6 via Cathcart, Stutterheim, King William's Town, East London, Port Alfred, Alexandria, or join R67 via Whittlesea, Fort Beaufort, Grahamstown, join N2 via Port Elizabeth, Humansdorp, Plettenberg bay, Knysna, Wilderness, George, Mosselbay, Riversdale, Heideberg, Swellendam via Montagu or join R72 via Durbanville, Bellville, Milnerton, Kraaifontein, Kuilsriver, Stellenbosch join N2 via Caledon, Campsbay, Grabouw, Somerset west, Strand or join R397 via Molteno, Burgersdorp, Bethuli, Steynsberg, Middleburg or join N9 via Willowmore, Uniondale join N12 via Oudtshoorn, join R62 via Ladysmith, via Ceres, Wellington, Boland area, Khayelitsha, Nyanga, Phillipi, Langa to Cape Town and return either way.
- 7.1.1.1 Engcobo (Origin), JOHANNESBURG PARK CITY MAIN TAXI RANK (Destination) ecbrcchd2442(31005D1001S010200559)From Engcobo via Elliot, Barkly East, Lady Grey, Sterkspruit, Zastron, Wepener, Hobhouse, Tweespruit, Verkeerdevlei, join N1 via Lady Brand, Clocolan, Wellington, Senekal, Heilbron, Sasolburg, Vereeniging, Natalspruit, Germiston, Voslorus, Daveyton, Witbank or via Indwe, Dordrecht, Jamestown, Aliwal North, Rouxville, Smithfield, Redersburg, Bloemfontein, join N1 via Wynburg, Ventersburg, Kroonstad, Pretoria, Polokwane, or via Brandfort, Theunissen, Welkom, Virginia, Orkney, Klerksdorp, Ventersdorp, Rustenburg, Northern, Thabazimbi, Liphalele, or via Parys, Fochville Carletonville to Johannesburg and return either way

1) AOECCHLB11163 2) N BOBOZAYO 8411111588084

New OI

4) not available

6)

3) P.O.BOX 506, COFIMVABA, COFIMVABA, 5380 COFIMVABA TAXI ASSOCIATION

5) 1 x 15 (Seating)

- 7.1.) Proposed List of Routes
- 7.1.1.) Minibus taxi-type service
- 7.1.1.1. Cofimvaba (Origin), Cape Town CBD (City of Cape Town) (Destination) ecbrcud116(3100394209SS10047001)Taxi passengers and their personal effects from Cofimvaba taxi rank join R61 and N6 to Queenstown, Tarkastad, Cradock, Graafreinet join N9 to Arbdeen, Beaufort West, Langeen, Lainsburg, Tourism, Deperence, Worcester, Paarl, Khayelitsha, Langa, Gugulethu, Nyanga, Capetown and return the same route
- 7.1.1.2. Cofimvaba (Origin), Durban Metro (Destination) ecbrcud117(31003921004R10047002)From Cofimvaba taxi rank join R61 to Ngcobo, Umthatha, join N2 via Tsolo to Qumbu, Mt Frère, Mt'Ayliff, Kokstad, Umzimkhulu join R56 to Durban.
- 7.1.1.3. Cofimvaba (Origin), Pretoria (Destination) ecbrcud118(3100391100HM10047005)From Cofimvaba taxi rank join R61 and N6 to Queenstown, Jamestown Aliwal North, Rouxville, Smithfield, Reedersburg, Bloemfontein, Welkom, Orkney, Klerksdorp, Rustenburg, join N1 to Johannesburg, Kroonstad, Parys, Vereeniging, Sasol, Pretoria and retun.
- 7.1.1.4. Cofimvaba (Origin), East London (Destination) ecbrcud119(31003931004U10047006)From Cofimvaba taxi rank join R61 and T36 to Tsomo, Ngqamakwe, Ndabakazi, join N2 to Kei River to East London and return.
- 7.1.1.5. Cofimvaba (Origin), Butterworth (Destination) ecbrcud120(31003931002F10047007)From Cofimvaba taxi rank join R61 and T36 to Tsomo, NNdabakazi to Butterworth and return.

CONTINUES ON PAGE 386 - PART 4



Government Gazette Staatskoerant

REPUBLIC OF SOUTH AFRICA REPUBLIEK VAN SUID AFRIKA

Vol. 605

November November 2015

5 No. 39389

Part 4 of 6

N.B. The Government Printing Works will not be held responsible for the quality of "Hard Copies" or "Electronic Files" submitted for publication purposes ISSN 1682-5843





AIDS HELPLINE: 0800-0123-22 Prevention is the cure

- 7.1.1.6. Cofimvaba (Origin), King Williams Town (Destination) ecbrcud121(31003931009P10047008)From Cofimvaba taxi rank join R61 and N6 to Cathcart, Stutterheim to King William's town and return
- 7.1.1.7. Cofimvaba (Origin), Port Elizabeth (Destination) ecbrcud122(3100393100NP10047009)From Cofimvaba taxi rank join T61 and N6 to Cathcart, Seymour, Fort Beafort, Grahamstown join N2 to Port Elizabeth and return on the same route with passengers.
- 1) AOECCHLB11172 2) MADODANA PETER SIMAYILE

3 6808245684089

4) not available New OL

3)

3) P.O BOX 506, COFIMVABA, COFIMVABA, 5380 COFIMVABA TAXI ASSOCIATION

5) 1 x 15 (Seating)

Gazette Number: CHRIS HANI (20 Oct 2015)

- 7.1.) Proposed List of Routes
- 7.1.1.) Minibus taxi-type service
- 7.1.1.1. Cofimvaba (Origin), Cape Town CBD (City of Cape Town) (Destination) ecbrcud116(3100394209SS10047001)Taxi passengers and their personal effects from Cofimvaba taxi rank join R61 and N6 to Queenstown, Tarkastad, Cradock, Graafreinet join N9 to Arbdeen, Beaufort West, Langeen, Lainsburg, Tourism, Deperence, Worcester, Paarl, Khayelitsha, Langa, Gugulethu, Nyanga, Capetown and return the same route
- 7.1.1.2. Cofimvaba (Origin), Durban Metro (Destination) ecbrcud117(31003921004R10047002)From Cofimvaba taxi rank join R61 to Ngcobo, Umthatha, join N2 via Tsolo to Qumbu, Mt Frere, Mt'Ayliff, Kokstad, Umzimkhulu join R56 to Durban.
- 7.1.1.3. Cofimvaba (Origin), Pretoria (Destination) ecbrcud118(3100391100HM10047005)From Cofimvaba taxi rank join R61 and N6 to Queenstown, Jamestown Aliwal North, Rouxville, Smithfield, Reedersburg, Bloemfontein, Welkom, Orkney, Klerksdorp, Rustenburg, join N1 to Johannesburg, Kroonstad, Parys, Vereeniging, Sasol, Pretoria and retun.
- 7.1.1.4. Cofimvaba (Origin), East London (Destination) ecbrcud119(31003931004U10047006)From Cofimvaba taxi rank join R61 and T36 to Tsomo, Ngqamakwe, Ndabakazi, join N2 to Kei River to East London and return.
- 7.1.1.5. Cofimvaba (Origin), Butterworth (Destination) ecbrcud120(31003931002F10047007)From Cofimvaba taxi rank join R61 and T36 to Tsomo, NNdabakazi to Butterworth and return.
- 7.1.1.6. Cofimvaba (Origin), King Williams Town (Destination) ecbrcud121(31003931009P10047008)From Cofimvaba taxi rank join R61 and N6 to Cathcart, Stutterheim to King William's town and return
- 7.1.1.7. Cofimvaba (Origin), Port Elizabeth (Destination) ecbrcud122(3100393100NP10047009)From Cofimvaba taxi rank join T61 and N6 to Cathcart, Seymour, Fort Beafort, Grahamstown join N2 to Port Elizabeth and return on the same route with passengers.

1) AOECCHLB11172 2) Mziwandile Joseph Makapela

4

7001016203086

4) not available New OL

6)

- 3) 1328 Zone 3, Ezibeleni, Queenstown, 5326 QUEENSTOWN UNCEDO TAXI ASSOCIATION
- 5) 1 x 15 (Seating)

Gazette Number: CHRIS HANI (20 Oct 2015)

- 7.1.) Proposed List of Routes
- 7.1.1.) Minibus taxi-type service
- 7.1.1.1. Queenstown (Origin), Queenstown (Destination) ecbrcchd108(3100HT3100HT00046119)From authorized Queenstown Rank, along Victoria Road to Mlungisi and return.
- 7.1.1.2. Queenstown (Origin), Ilinge (Queenstown) (Destination) ecbrcchd109(3100HT320AGM00046120)From authorized Queenstown rank, along N6 to Lessyton, Ezibeleni and Ilinge and return.
- 7.1.1.3. Queenstown (Origin), Thornhill (Tsolwana Rural) (Destination) ecbrcchd110(3100HT3200IJ10046121)From authorized Queenstown Rank, along R61 to Thornhill Rank and return.
- 7.1.1.4. Queenstown (Origin), Whittlesea/Sada (Destination) ecbrcchd111(3100HT3100MO00046122)From authorized Queenstown Rank, along N6, join R67 to authorized Whittlesea Rank and return.
- 7.1.1.5. Queenstown (Origin), Cofimvaba (Destination) ecbrcchd112(3100HT31003910046123)From authorized Queenstown Rank, along N6, join R61 to Cofimvaba Rank and return.
- 7.1.1.6. Queenstown (Origin), Butterworth (Destination) ecbrcchd113(3100HT31002F10046124)From authorized Queenstown Rank, along N6, along R61, join Tsomo Raod via Nqamakwe to Ndabakazi junction, join N2 to authorized Butterworth Rank and return.

- 7.1.1.7. Queenstown (Origin), Durban CBD (Durban Metro) (Destination) ecbrcchd138(3100HT2206LS10046151)From authorized Queenstown Rank, along N6, along R61 via Cofimvaba to Umtata, along N2 via Qumbu and Mount Frere, bypassing Kokstad, along R56 via Umzimkulu and Pietermaritzburg, along N3 to authorized Durban Rank and return.
- 7.1.1.8. Queenstown (Origin), Johannesburg Other (Johannesburg South) (Destination) ecbrcchd134(3100HT12059J10046147)From authorized Queenstown Rank, along N6 via Aliwal North and Smithfield, join the N1 and bypass Bloemfontein, along N1 via Kroonstad and the Kroonval Toll Gate to authorized Johannesburg Rank and return.
- 7.1.1.9. Queenstown (Origin), Johannesburg Other (Johannesburg South) (Destination) ecbrcchd135(3100HT12059J10046148)From authorized Queenstown Rank, along N6 via Aliwal North to Bloemfontein, along R30 via Theunissen and Orkney to Klerksdorp, along N12 via Potchefstroom to authorized Johannesburg Rank and return.
- 7.1.1.1 Queenstown (Origin), Cape Town CBD (City of Cape Town) (Destination) ecbrcchd130(3100HT4209SS10046142)From authorized Queenstown Rank, along N6, join R61 via Cradock, join N9 via Graaff-Reinet and Uniondale, join N12 to Geoge, along N2 via Mossel Bay and Somerset West to authorized Cape Town Rank and return.
- 7.1.1.1 Queenstown (Origin), Cape Town CBD (City of Cape Town) (Destination) ecbrcchd131(3100HT4209SS10046143)From authorized Queenstown Rank, along N6, join R61 via Cradock, join N9 to Aberdeen, along R61 to Beaufort West, along N1 via Laingsburg and Paarl to authorized Cape Town Rank and return.
- 7.1.1.1 Queenstown (Origin), Sterkspruit (Destination) ecbrcchd132(3100HT3100K110046144)From authorized Queenstown Rank, along N6 via Jamestown to Aliwal North, along R58, along R392 via Herschel to authorized Sterkspruit Rank and return.
- 7.1.1.1 Queenstown (Origin), Welkom (Destination) ecbrcchd133(3100HT7100MF10046145)From authorized Queenstown Rank, along N6 via Aliwal North to Bloemfontein, along R30 via Theunissen to authorized Welkom Rank and return.
- 7.1.1.1 Queenstown (Origin), Umtata (Destination) ecbrcchd136(3100HT3100LI10046149)From authorized Queenstown Rank, along N6, along R61, join Tsomo Raod via Nqamakwe to Ndabakazi junction, join N2, join Tsomo Raod via Nqamakwe to Ndabakazi junction, join N2 via Butterworth to authorized Umtata Rank and return.
- 7.1.1.1 Queenstown (Origin), Umtata (Destination) ecbrcchd137(3100HT3100LI10046150)From authorized Queenstown Rank, along N6, along R61 via Cofimvaba and Engcobo to authorized Umtata Rank and return.
- 7.1.1.1 Queenstown (Origin), Tarkastad (Destination) ecbrcchd114(3100HT3100KJ10046125)From authorized Queenstown Rank, along R61 to Tarkastad and return.
- 7.1.1.1 Queenstown (Origin), Cradock (Destination) ecbrcchd115(3100HT31003H10046126)From authorized Queenstown Rank, along R61 via Tarkastad to Cradock and return.
- 7.1.1.1 Queenstown (Origin), King Williams Town (Destination) ecbrcchd116(3100HT31009P10046127)From authorized Queenstown Rank, along N6 to Stutterheim, join R346 to authorized King Williams Town Rank and return.
- 7.1.1.1 Queenstown (Origin), Mdantsane (East London) (Destination) ecbrcchd117(3100HT3204IW10046128)From authorized Queenstown Rank, along N6 to Stutterheim, join R346 to King Williams Town, along N2 to authorized Mdantsane Rank and return.
- 7.1.1.2 Queenstown (Origin), East London (Destination) ecbrcchd118(3100HT31004U10046129)From authorized Queenstown Rank, along N6 via Stutterheim, join Northeast Expressway, along Fitzpatrick Road to authorized East London Rank and return
- 7.1.1.2 Queenstown (Origin), Lady Frere (Destination) ecbrcchd119(3100HT3100BC10046130)From authorized Queenstown Rank, along N6, join R396 to authorized Lady Frere Rank and return.
- 7.1.1.2 Queenstown (Origin), Dordrecht (Destination) ecbrcchd120(3100HT31004H10046131)From authorized Queenstown Rank, along R392 to authorized Dordrecht Rank and return.
- 7.1.1.2 Queenstown (Origin), Sterkstroom (Destination) ecbrcchd121(3100HT3100K210046132)From authorized Queenstown Rank, along N6, join R56 to authorized Sterkstroom Rank and return.
- 7.1.1.2 Queenstown (Origin), Steynsburg (Destination) ecbrcchd122(3100HT3100K310046133)From authorized Queenstown Rank, along N6, join R56 via Molteno to authorized Steynsburg Rank and return.
- 7.1.1.2 Queenstown (Origin), Burgersdorp (Destination) ecbrcchd123(3100HT31002C10046134)From authorized Queenstown Rank, along N6, join R56 to Molteno, along R397 to authorized Burgersdorp Rank and return.

- 7.1.1.2 Queenstown (Origin), Port Elizabeth (Destination) ecbrcchd124(3100HT3100NP10046135)From authorized Queenstown Rank, along N6 to R61, along R61 to R67, along R67 via Whittlesea, join N2 via Grahamstown to authorized Port Elizabeth Rank and return.
- 7.1.1.2 Queenstown (Origin), George (Destination) ecbrcchd125(3100HT41006410046136)From authorized Queenstown Rank, along N6 to R61, along R61 to R67, along R67 via Whittlesea, join N2 via Grahamstown, Port Elizabeth and Knysna to authorized George Rank and return.
- 7.1.1.2 Queenstown (Origin), George (Destination) ecbrcchd126(3100HT41006410046137)From authorized Queenstown Rank, along N6, along R61 via Cradock, join N9, along N9 via Graaff Reinet and Uniondale, join N12, along N12 to authorized George Rank and return.
- 7.1.1.2 Queenstown (Origin), Mosselbay (Destination) ecbrcchd127(3100HT4100EE10046139)From authorized Queenstown Rank, along N6 to R61, along R61 to R67, along R67 via Whittlesea, join N2 via Grahamstown, Port Elizabeth and George to authorized Mosselbay Rank and return.
- 7.1.1.3 Queenstown (Origin), Mosselbay (Destination) ecbrcchd128(3100HT4100EE10046140)From authorized Queenstown Rank, along N6, along R61 via Cradock, join N9, along N9 via Graaff Reinet and Uniondale, join N12, along N12 to George, along N2 to authorized Mosselbay Rank and return.
- 7.1.1.3 Queenstown (Origin), Cape Town CBD (City of Cape Town) (Destination) ecbrcchd129(3100HT4209SS10046141)From authorized Queenstown Rank, along N6, join R61, join R67 via Whittlesea, join N2 via Grahamstown and Somerset West to authorized Cape Town Rank and return.

1) AOECCHLB11177 2) Z. Ngxangane 7105105978084

3) P.O Box 19, Engcobo, Engcobo, 5050 United Engcobo Taxi Association

4) not available New OL

5) 1 x 15 (Seating)

6) Gaze

- 7.1.) Proposed List of Routes
- 7.1.1.) Minibus taxi-type service
- 7.1.1.1. Engcobo (Origin), Kokstad (Destination) ecbrcchd238(31005D21009Z10047010)Passengers and their personal effects from Ngcobo join R61 to Umthatha join N2 to Tsolo, Qumbu, Mt'Frere, Mt' Ayliff, Kokstad, Mgababa and return
- 7.1.1.2. Engcobo (Origin), Paarl (Destination) ecbrcchd239(31005D4100GH10047011)From Ngcobo taxi rank join R61 to Tsomo, Cofimvaba, Queenstown, Tarkatad, Cradock, Graafreinet, Arbedeen, Beaufort West, Lynsburg, Toiseriver, Wocester, Paarl and return
- 7.1.1.3. Engcobo (Origin), Cape Town CBD (City of Cape Town) (Destination) ecbrcchd240(31005D4209SS10047012)From Ngcobo taxi rank join R61 to Umthatha via Mqanduli, join N2 to Idutywa, Butterworth, East London, King Williams'town, Grahamstown, Port Elizabeth, Cape Town and return.
- 7.1.1.4. Engcobo (Origin), Bizana (Destination) ecbrcchd241(31005D31001F10047013)From Ngcobo taxi rank join R61 to Umthatha Lebode, Ngqeleni, Port St Johns, Flagstaff, Bizana and return
- 7.1.1.5. Engcobo (Origin), Pretoria (Destination) ecbrcchd242(31005D1100HM10047014)From Ngcobo taxi rank join N1 to Bloemfontein, Germiston, Johannesburg, Pretoria and return.
- 7.1.1.6. Engcobo (Origin), Pietermaritzburg (PMB/Msunduzi) (Destination) ecbrcchd243(31005D22068T10047015)From Ngcobo taxi rank join R61 to Umthatha join N2 to Umzimkhulu join R56 to Matatiele, Mt'Fletcher, Ixhopo, Richmond, Pietermaritzburg and return
- 7.1.1.7. Engcobo (Origin), Welkom (Via Point 1), Rustenburg (Via Point 2), Klerksdorp (Destination) ecbrcchd244(31005D61009S10047016)From Ngcobo taxi rank join R30 to Welkom, Rusternburg, Klerksdorp and return on the same route
- 7.1.1.8. Engcobo (Origin), Durban Taxi Rank (Destination) ecbrcchd2440(31005D20018410200557)From Engcobo Taxi Rang towards Mqanduli via Idutywa, Port St Johns, Lusikisiki, Flagstaff, Bizana, Port Edward or via Bulwa, Underberg, Bethlehem, Villiers, Standerton or towards Umtata via Tsolo Qumbu, Mount Frere, Mount Ayliff, Kokstad, Umzimkulu, Ixopo, Pietermaritzburg or via Portshepston to Durban and return either way.
- 7.1.1.9. Engcobo (Origin), Cape Town Taxi Rank(Cape Town) (Destination) ecbrcchd2441(31005D4000WB10200558)From Engcobo Taxi Rank via Tsomo, Cofimvaba, Queenstown, take R61 via Tarkastad, Cradock join Graaff-Reinet, Aberdeen, Bloemfontein, Leeu-Gamka, Laingsburg, Toiseriver, Worcester, Paarl take N6 via Cathcart, Stutterheim, King William's Town, East London, Port Alfred, Alexandria, or join R67 via Whittlesea, Fort Beaufort, Grahamstown, join N2 via Port Elizabeth, Humansdorp, Plettenberg bay, Knysna, Wilderness, George, Mosselbay, Riversdale, Heideberg, Swellendam

via Montagu or join R72 via Durbanville, Bellville, Milnerton, Kraaifontein, Kuilsriver, Stellenbosch join N2 via Caledon, Campsbay, Grabouw, Somerset west, Strand or join R397 via Molteno, Burgersdorp, Bethuli, Steynsberg, Middleburg or join N9 via Willowmore, Uniondale join N12 via Oudtshoorn, join R62 via Ladysmith, via Ceres, Wellington, Boland area, Khayelitsha, Nyanga, Phillipi, Langa to Cape Town and return either way.

7.1.1.1 Engcobo (Origin), JOHANNESBURG PARK CITY MAIN TAXI RANK (Destination) - ecbrcchd2442(31005D1001S010200559)From Engcobo via Elliot, Barkly East, Lady Grey, Sterkspruit, Zastron, Wepener, Hobhouse, Tweespruit, Verkeerdevlei, join N1 via Lady Brand, Clocolan, Wellington, Senekal, Heilbron, Sasolburg, Vereeniging, Natalspruit, Germiston, Voslorus, Daveyton, Witbank or via Indwe, Dordrecht, Jamestown, Aliwal North, Rouxville, Smithfield, Redersburg, Bloemfontein, join N1 via Wynburg, Ventersburg, Kroonstad, Pretoria, Polokwane, or via Brandfort, Theunissen, Welkom, Virginia, Orkney, Klerksdorp, Ventersdorp, Rustenburg, Northern, Thabazimbi, Liphalele, or via Parys, Fochville Carletonville to Johannesburg and return either way

1) AOECCHLB111922) B RANEKI 7903015446089

3) P.O.BOX 307, ENGCOBO, ENGCOBO, 5050 United Engcobo Taxi Association

4) not available New OL

5) 1 x 15 (Seating)

6)

Gazette Number: CHRIS HANI (20 Oct 2015)

- 7.1.) Proposed List of Routes
- 7.1.1.) Minibus taxi-type service
- 7.1.1.1. Engcobo (Origin), Kokstad (Destination) ecbrcchd238(31005D21009Z10047010)Passengers and their personal effects from Ngcobo join R61 to Umthatha join N2 to Tsolo, Qumbu, Mt'Frere, Mt' Ayliff, Kokstad, Mgababa and return
- 7.1.1.2. Engcobo (Origin), Paarl (Destination) ecbrcchd239(31005D4100GH10047011)From Ngcobo taxi rank join R61 to Tsomo, Cofimvaba, Queenstown, Tarkatad, Cradock, Graafreinet, Arbedeen, Beaufort West, Lynsburg, Toiseriver, Wocester, Paarl and return
- 7.1.1.3. Engcobo (Origin), Cape Town CBD (City of Cape Town) (Destination) ecbrcchd240(31005D4209SS10047012)From Ngcobo taxi rank join R61 to Umthatha via Mqanduli, join N2 to Idutywa, Butterworth, East London, King Williams'town, Grahamstown, Port Elizabeth, Cape Town and return.
- 7.1.1.4. Engcobo (Origin), Bizana (Destination) ecbrcchd241(31005D31001F10047013)From Ngcobo taxi rank join R61 to Umthatha Lebode, Nggeleni, Port St Johns, Flagstaff, Bizana and return
- 7.1.1.5. Engcobo (Origin), Pretoria (Destination) ecbrcchd242(31005D1100HM10047014)From Ngcobo taxi rank join N1 to Bloemfontein, Germiston, Johannesburg, Pretoria and return.
- 7.1.1.6. Engcobo (Origin), Pietermaritzburg (PMB/Msunduzi) (Destination) ecbrcchd243(31005D22068T10047015)From Ngcobo taxi rank join R61 to Umthatha join N2 to Umzimkhulu join R56 to Matatiele, Mt'Fletcher, Ixhopo, Richmond, Pietermaritzburg and return
- 7.1.1.7. Engcobo (Origin), Welkom (Via Point 1), Rustenburg (Via Point 2), Klerksdorp (Destination) ecbrcchd244(31005D61009S10047016)From Ngcobo taxi rank join R30 to Welkom, Rusternburg, Klerksdorp and return on the same route
- 7.1.1.8. Engcobo (Origin), Durban Taxi Rank (Destination) ecbrcchd2440(31005D20018410200557)From Engcobo Taxi Rang towards Mqanduli via Idutywa, Port St Johns, Lusikisiki, Flagstaff, Bizana, Port Edward or via Bulwa, Underberg, Bethlehem, Villiers, Standerton or towards Umtata via Tsolo Qumbu, Mount Frere, Mount Ayliff, Kokstad, Umzimkulu, Ixopo, Pietermaritzburg or via Portshepston to Durban and return either way.
- 7.1.1.9. Engcobo (Origin), Cape Town Taxi Rank(Cape Town) (Destination) ecbrcchd2441(31005D4000WB10200558)From Engcobo Taxi Rank via Tsomo, Cofimvaba, Queenstown, take R61 via Tarkastad, Cradock join Graaff-Reinet, Aberdeen, Bloemfontein, Leeu-Gamka, Laingsburg, Toiseriver, Worcester, Paarl take N6 via Cathcart, Stutterheim, King William's Town, East London, Port Alfred, Alexandria, or join R67 via Whittlesea, Fort Beaufort, Grahamstown, join N2 via Port Elizabeth, Humansdorp, Plettenberg bay, Knysna, Wilderness, George, Mosselbay, Riversdale, Heideberg, Swellendam via Montagu or join R72 via Durbanville, Bellville, Milnerton, Kraaifontein, Kuilsriver, Stellenbosch join N2 via Caledon, Campsbay, Grabouw, Somerset west, Strand or join R397 via Molteno, Burgersdorp, Bethuli, Steynsberg, Middleburg or join N9 via Willowmore, Uniondale join N12 via Oudtshoorn, join R62 via Ladysmith, via Ceres, Wellington, Boland area, Khayelitsha, Nyanga, Phillipi, Langa to Cape Town and return either way.
- 7.1.1.1 Engcobo (Origin), JOHANNESBURG PARK CITY MAIN TAXI RANK (Destination) ecbrcchd2442(31005D1001S010200559)From Engcobo via Elliot, Barkly East, Lady Grey, Sterkspruit, Zastron, Wepener, Hobhouse, Tweespruit, Verkeerdevlei, join N1 via Lady Brand, Clocolan, Wellington, Senekal, Heilbron, Sasolburg, Vereeniging, Natalspruit, Germiston, Voslorus, Daveyton, Witbank or via Indwe, Dordrecht, Jamestown, Aliwal North, Rouxville, Smithfield, Redersburg, Bloemfontein, join N1 via Wynburg, Ventersburg, Kroonstad, Pretoria, Polokwane, or via Brandfort, Theunissen, Welkom, Virginia, Orkney, Klerksdorp, Ventersdorp, Rustenburg, Northern, Thabazimbi, Liphalele, or via Parys, Fochville Carletonville to Johannesburg and return either way

1) AOECCHLB11192 2) T. Wilson 7801240552087

5

4) not available New OL

6)

 MNYOLO ADMIN. AREA, ENGCOBO, CHRIS HANI, 5050 United Engcobo Taxi Association

5) 1 x 15 (Seating)

Gazette Number: CHRIS HANI (20 Oct 2015)

- 7.1.) Proposed List of Routes
- 7.1.1.) Minibus taxi-type service
- 7.1.1.1 Engcobo (Origin), Kokstad (Destination) ecbrcchd238(31005D21009Z10047010)Passengers and their personal effects from Ngcobo join R61 to Umthatha join N2 to Tsolo, Qumbu, Mt'Frere, Mt' Ayliff, Kokstad, Mgababa and return
- 7.1.1.2. Engcobo (Origin), Paarl (Destination) ecbrcchd239(31005D4100GH10047011)From Ngcobo taxi rank join R61 to Tsomo, Cofimvaba, Queenstown, Tarkatad, Cradock, Graafreinet, Arbedeen, Beaufort West, Lynsburg, Toiseriver, Wocester, Paarl and return
- 7.1.1.3. Engcobo (Origin), Cape Town CBD (City of Cape Town) (Destination) ecbrcchd240(31005D4209SS10047012)From Ngcobo taxi rank join R61 to Umthatha via Mqanduli, join N2 to Idutywa, Butterworth, East London, King Williams'town, Grahamstown, Port Elizabeth, Cape Town and return.
- 7.1.1.4. Engcobo (Origin), Bizana (Destination) ecbrcchd241(31005D31001F10047013)From Ngcobo taxi rank join R61 to Umthatha Lebode, Ngqeleni, Port St Johns, Flagstaff, Bizana and return
- 7.1.1.5. Engcobo (Origin), Pretoria (Destination) ecbrcchd242(31005D1100HM10047014)From Ngcobo taxi rank join N1 to Bloemfontein, Germiston, Johannesburg, Pretoria and return.
- 7.1.1.6. Engcobo (Origin), Pietermaritzburg (PMB/Msunduzi) (Destination) ecbrcchd243(31005D22068T10047015)From Ngcobo taxi rank join R61 to Umthatha join N2 to Umzimkhulu join R56 to Matatiele, Mt'Fletcher, Ixhopo, Richmond, Pietermaritzburg and return
- 7.1.1.7. Engcobo (Origin), Welkom (Via Point 1), Rustenburg (Via Point 2), Klerksdorp (Destination) ecbrcchd244(31005D61009S10047016)From Ngcobo taxi rank join R30 to Welkom, Rusternburg, Klerksdorp and return on the same route
- 7.1.1.8. Engcobo (Origin), Durban Taxi Rank (Destination) ecbrcchd2440(31005D20018410200557)From Engcobo Taxi Rang towards Mqanduli via Idutywa, Port St Johns, Lusikisiki, Flagstaff, Bizana, Port Edward or via Bulwa, Underberg, Bethlehem, Villiers, Standerton or towards Umtata via Tsolo Qumbu, Mount Frere, Mount Ayliff, Kokstad, Umzimkulu, Ixopo, Pietermaritzburg or via Portshepston to Durban and return either way.
- 7.1.1.9. Engcobo (Origin), Cape Town Taxi Rank(Cape Town) (Destination) ecbrcchd2441(31005D4000WB10200558)From Engcobo Taxi Rank via Tsomo, Cofimvaba, Queenstown, take R61 via Tarkastad, Cradock join Graaff-Reinet, Aberdeen, Bloemfontein, Leeu-Gamka, Laingsburg, Toiseriver, Worcester, Paarl take N6 via Cathcart, Stutterheim, King William's Town, East London, Port Alfred, Alexandria, or join R67 via Whittlesea, Fort Beaufort, Grahamstown, join N2 via Port Elizabeth, Humansdorp, Plettenberg bay, Knysna, Wilderness, George, Mosselbay, Riversdale, Heideberg, Swellendam via Montagu or join R72 via Durbanville, Bellville, Milnerton, Kraaifontein, Kuilsriver, Stellenbosch join N2 via Caledon, Campsbay, Grabouw, Somerset west, Strand or join R397 via Molteno, Burgersdorp, Bethuli, Steynsberg, Middleburg or join N9 via Willowmore, Uniondale join N12 via Oudtshoorn, join R62 via Ladysmith, via Ceres, Wellington, Boland area, Khayelitsha, Nyanga, Phillipi, Langa to Cape Town and return either way.
- 7.1.1.1 Engcobo (Origin), JOHANNESBURG PARK CITY MAIN TAXI RANK (Destination) ecbrcchd2442(31005D1001S010200559)From Engcobo via Elliot, Barkly East, Lady Grey, Sterkspruit, Zastron,
 Wepener, Hobhouse, Tweespruit, Verkeerdevlei, join N1 via Lady Brand, Clocolan, Wellington, Senekal, Heilbron,
 Sasolburg, Vereeniging, Natalspruit, Germiston, Voslorus, Daveyton, Witbank or via Indwe, Dordrecht, Jamestown, Aliwal
 North, Rouxville, Smithfield, Redersburg, Bloemfontein, join N1 via Wynburg, Ventersburg, Kroonstad, Pretoria,
 Polokwane, or via Brandfort, Theunissen, Welkom, Virginia, Orkney, Klerksdorp, Ventersdorp, Rustenburg, Northern,
 Thabazimbi, Liphalele, or via Parys, Fochville Carletonville to Johannesburg and return either way

1) AOECCHLB11197 2) HUDSON NZUNZIMA KALENI

8 6108275667082

5) 1 x 21 (Seating)

4) not available New OL

Gazette Number: CHRIS HANI (20 Oct 2015)

COFIMVABA TAXI ASSOCIATION

3) P.O.BOX506, COFIMVABA, QUEENSTOWN, 5380

7.1.) Proposed List of Routes

- 7.1.1.) Minibus taxi-type service
- 7.1.1.1. Cofimvaba (Origin), Cape Town CBD (City of Cape Town) (Destination) ecbrcud116(3100394209SS10047001)Taxi

- passengers and their personal effects from Cofimvaba taxi rank join R61 and N6 to Queenstown, Tarkastad, Cradock, Graafreinet join N9 to Arbdeen, Beaufort West, Langeen, Lainsburg, Tourism, Deperence, Worcester, Paarl, Khayelitsha, Langa, Gugulethu, Nyanga, Capetown and return the same route
- 7.1.1.2. Cofimvaba (Origin), Durban Metro (Destination) ecbrcud117(31003921004R10047002)From Cofimvaba taxi rank join R61 to Ngcobo, Umthatha, join N2 via Tsolo to Qumbu, Mt Frere, Mt'Ayliff, Kokstad, Umzimkhulu join R56 to Durban.
- 7.1.1.3. Cofimvaba (Origin), Pretoria (Destination) ecbrcud118(3100391100HM10047005)From Cofimvaba taxi rank join R61 and N6 to Queenstown, Jamestown Aliwal North, Rouxville, Smithfield, Reedersburg, Bloemfontein, Welkom, Orkney, Klerksdorp, Rustenburg, join N1 to Johannesburg, Kroonstad, Parys, Vereeniging, Šasol, Pretoria and retun.
- 7.1.1.4. Cofimvaba (Origin), East London (Destination) ecbrcud119(31003931004U10047006)From Cofimvaba taxi rank join R61 and T36 to Tsomo, Ngqamakwe, Ndabakazi, join N2 to Kei River to East London and return.
- 7.1.1.5. Cofimvaba (Origin), Butterworth (Destination) ecbrcud120(31003931002F10047007)From Cofimvaba taxi rank join R61 and T36 to Tsomo, NNdabakazi to Butterworth and return.
- 7.1.1.6. Cofimvaba (Origin), King Williams Town (Destination) ecbrcud121(31003931009P10047008)From Cofimvaba taxi rank join R61 and N6 to Cathcart, Stutterheim to King William's town and return
- 7.1.1.7. Cofimvaba (Origin), Port Elizabeth (Destination) ecbrcud122(3100393100NP10047009)From Cofimvaba taxi rank join T61 and N6 to Cathcart, Seymour, Fort Beafort, Grahamstown join N2 to Port Elizabeth and return on the same route with passengers.

1) AOECCHLB111982) LULAMILE JAMES MSILA 5703105860088

4) not available

3) P.O BOX 803, QUEENSTOWN, QUEENSTOWN, 5320 QUEENSTOWN UNCEDO TAXI ASSOCIATION

5) 1 x 15 (Seating)

- 7.1.) Proposed List of Routes
- 7.1.1.) Minibus taxi-type service
- 7.1.1.1. Queenstown (Origin), Whittlesea/Sada (Destination) ecbrcchd111(3100HT3100MO00046122)From authorized Queenstown Rank, along N6, join R67 to authorized Whittlesea Rank and return.
- 7.1.1.2. Queenstown (Origin), Cofimvaba (Destination) ecbrcchd112(3100HT31003910046123)From authorized Queenstown Rank, along N6, join R61 to Cofimvaba Rank and return.
- 7.1.1.3. Queenstown (Origin), Ilinge (Queenstown) (Destination) ecbrcchd109(3100HT320AGM00046120)From authorized Queenstown rank, along N6 to Lessyton, Ezibeleni and Ilinge and return.
- 7.1.1.4. Queenstown (Origin), Thornhill (Tsolwana Rural) (Destination) ecbrcchd110(3100HT3200IJ10046121)From authorized Queenstown Rank, along R61 to Thornhill Rank and return.
- Queenstown (Origin), Queenstown (Destination) ecbrcchd108(3100HT3100HT00046119)From authorized Queenstown Rank, along Victoria Road to Mlungisi and return.
- 7.1.1.6. Queenstown (Origin), Mosselbay (Destination) ecbrcchd127(3100HT4100EE10046139)From authorized Queenstown Rank, along N6 to R61, along R61 to R67, along R67 via Whittlesea, join N2 via Grahamstown, Port Elizabeth and George to authorized Mosselbay Rank and return.
- 7.1.1.7. Queenstown (Origin), Mosselbay (Destination) ecbrcchd128(3100HT4100EE10046140)From authorized Queenstown Rank, along N6, along R61 via Cradock, join N9, along N9 via Graaff Reinet and Uniondale, join N12, along N12 to George, along N2 to authorized Mosselbay Rank and return.
- 7.1.1.8. Queenstown (Origin), George (Destination) ecbrcchd125(3100HT41006410046136)From authorized Queenstown Rank, along N6 to R61, along R61 to R67, along R67 via Whittlesea, join N2 via Grahamstown, Port Elizabeth and Knysna to authorized George Rank and return.
- 7.1.1.9. Queenstown (Origin), George (Destination) ecbrcchd126(3100HT41006410046137) From authorized Queenstown Rank, along N6, along R61 via Cradock, join N9, along N9 via Graaff Reinet and Uniondale, join N12, along N12 to authorized George Rank and return.
- 7.1.1.1 Queenstown (Origin), Burgersdorp (Destination) ecbrcchd123(3100HT31002C10046134)From authorized Queenstown Rank, along N6, join R56 to Molteno, along R397 to authorized Burgersdorp Rank and return.
- 7.1.1.1 Queenstown (Origin), Port Elizabeth (Destination) ecbrcchd124(3100HT3100NP10046135)From authorized

- Queenstown Rank, along N6 to R61, along R61 to R67, along R67 via Whittlesea, join N2 via Grahamstown to authorized Port Elizabeth Rank and return.
- 7.1.1.1 Queenstown (Origin), Sterkstroom (Destination) ecbrcchd121(3100HT3100K210046132)From authorized Queenstown Rank, along N6, join R56 to authorized Sterkstroom Rank and return.
- 7.1.1.1 Queenstown (Origin), Steynsburg (Destination) ecbrcchd122(3100HT3100K310046133)From authorized Queenstown Rank, along N6, join R56 via Molteno to authorized Steynsburg Rank and return.
- 7.1.1.1 Queenstown (Origin), Lady Frere (Destination) ecbrcchd119(3100HT3100BC10046130)From authorized Queenstown Rank, along N6, join R396 to authorized Lady Frere Rank and return.
- 7.1.1.1 Queenstown (Origin), Dordrecht (Destination) ecbrcchd120(3100HT31004H10046131)From authorized Queenstown Rank, along R392 to authorized Dordrecht Rank and return.
- 7.1.1.1 Queenstown (Origin), Mdantsane (East London) (Destination) ecbrcchd117(3100HT3204IW10046128)From authorized Queenstown Rank, along N6 to Stutterheim, join R346 to King Williams Town, along N2 to authorized Mdantsane Rank and return.
- 7.1.1.1 Queenstown (Origin), East London (Destination) ecbrcchd118(3100HT31004U10046129)From authorized Queenstown Rank, along N6 via Stutterheim, join Northeast Expressway, along Fitzpatrick Road to authorized East London Rank and return.
- 7.1.1.1 Queenstown (Origin), Cradock (Destination) ecbrcchd115(3100HT31003H10046126)From authorized Queenstown Rank, along R61 via Tarkastad to Cradock and return.
- 7.1.1.1 Queenstown (Origin), King Williams Town (Destination) ecbrcchd116(3100HT31009P10046127)From authorized Queenstown Rank, along N6 to Stutterheim, join R346 to authorized King Williams Town Rank and return.
- 7.1.1.2 Queenstown (Origin), Butterworth (Destination) ecbrcchd113(3100HT31002F10046124)From authorized Queenstown Rank, along N6, along R61, join Tsomo Raod via Nqamakwe to Ndabakazi junction, join N2 to authorized Butterworth Rank and return.
- 7.1.1.2 Queenstown (Origin), Tarkastad (Destination) ecbrcchd114(3100HT3100KJ10046125)From authorized Queenstown Rank, along R61 to Tarkastad and return.
- 7.1.1.2 Queenstown (Origin), Johannesburg Other (Johannesburg South) (Destination) ecbrcchd135(3100HT12059J10046148)From authorized Queenstown Rank, along N6 via Aliwal North to Bloemfontein, along R30 via Theunissen and Orkney to Klerksdorp, along N12 via Potchefstroom to authorized Johannesburg Rank and return.
- 7.1.1.2 Queenstown (Origin), Umtata (Destination) ecbrcchd137(3100HT3100LI10046150)From authorized Queenstown Rank, along N6, along R61 via Cofimvaba and Engcobo to authorized Umtata Rank and return.
- 7.1.1.2 Queenstown (Origin), Durban CBD (Durban Metro) (Destination) ecbrcchd138(3100HT2206LS10046151)From authorized Queenstown Rank, along N6, along R61 via Cofimvaba to Umtata, along N2 via Qumbu and Mount Frere, bypassing Kokstad, along R56 via Umzimkulu and Pietermaritzburg, along N3 to authorized Durban Rank and return.
- 7.1.1.2 Queenstown (Origin), Cape Town CBD (City of Cape Town) (Destination) ecbrcchd131(3100HT4209SS10046143)From authorized Queenstown Rank, along N6, join R61 via Cradock, join N9 to Aberdeen, along R61 to Beaufort West, along N1 via Laingsburg and Paarl to authorized Cape Town Rank and return.
- 7.1.1.2 Queenstown (Origin), Sterkspruit (Destination) ecbrcchd132(3100HT3100K110046144)From authorized Queenstown Rank, along N6 via Jamestown to Aliwal North, along R58, along R392 via Herschel to authorized Sterkspruit Rank and return
- 7.1.1.2 Queenstown (Origin), Cape Town CBD (City of Cape Town) (Destination) ecbrcchd129(3100HT4209SS10046141)From authorized Queenstown Rank, along N6, join R61, join R67 via Whittlesea, join N2 via Grahamstown and Somerset West to authorized Cape Town Rank and return.
- 7.1.1.2 Queenstown (Origin), Cape Town CBD (City of Cape Town) (Destination) ecbrcchd130(3100HT4209SS10046142)From authorized Queenstown Rank, along N6, join R61 via Cradock, join N9 via Graaff-Reinet and Uniondale, join N12 to Geoge, along N2 via Mossel Bay and Somerset West to authorized Cape Town Rank and return.
- 7.1.1.2 Queenstown (Origin), Welkom (Destination) ecbrcchd133(3100HT7100MF10046145)From authorized Queenstown Rank, along N6 via Aliwal North to Bloemfontein, along R30 via Theunissen to authorized Welkom Rank and return.
- 7.1.1.3 Queenstown (Origin), Johannesburg Other (Johannesburg South) (Destination) ecbrcchd134(3100HT12059J10046147)From authorized Queenstown Rank, along N6 via Aliwal North and Smithfield,

join the N1 and bypass Bloemfontein, along N1 via Kroonstad and the Kroonval Toll Gate to authorized Johannesburg Rank and return.

7.1.1.3 Queenstown (Origin), Umtata (Destination) - ecbrcchd136(3100HT3100LI10046149)From authorized Queenstown Rank, along N6, along R61, join Tsomo Raod via Nqamakwe to Ndabakazi junction, join N2 via Butterworth to authorized Umtata Rank and return.

1) AOECCHLB11203 2) N. Raneki 8509161630084

3) Box 307, Engcobo, Engcobo, 5050 United Engcobo Taxi Association

4) not available

New OL

5) 1 x 15 (Seating)

6)

Gazette Number: CHRIS HANI (20 Oct 2015)

- 7.1.) Proposed List of Routes
- 7.1.1.) Minibus taxi-type service
- 7.1.1.1. Engcobo (Origin), Kokstad (Destination) ecbrcchd238(31005D21009Z10047010)Passengers and their personal effects from Ngcobo join R61 to Umthatha join N2 to Tsolo, Qumbu, Mt'Frere, Mt' Ayliff, Kokstad, Mgababa and return
- 7.1.1.2. Engcobo (Origin), Paarl (Destination) ecbrcchd239(31005D4100GH10047011)From Ngcobo taxi rank join R61 to Tsomo, Cofimvaba, Queenstown, Tarkatad, Cradock, Graafreinet, Arbedeen, Beaufort West, Lynsburg, Toiseriver, Wocester, Paarl and return
- 7.1.1.3. Engcobo (Origin), Cape Town CBD (City of Cape Town) (Destination) ecbrcchd240(31005D4209SS10047012)From Ngcobo taxi rank join R61 to Umthatha via Mqanduli, join N2 to Idutywa, Butterworth, East London, King Williams'town, Grahamstown, Port Elizabeth, Cape Town and return.
- 7.1.1.4. Engcobo (Origin), Bizana (Destination) ecbrcchd241(31005D31001F10047013)From Ngcobo taxi rank join R61 to Umthatha Lebode, Ngqeleni, Port St Johns, Flagstaff, Bizana and return
- 7.1.1.5. Engcobo (Origin), Pretoria (Destination) ecbrcchd242(31005D1100HM10047014)From Ngcobo taxi rank join N1 to Bloemfontein, Germiston, Johannesburg, Pretoria and return.
- 7.1.1.6. Engcobo (Origin), Pietermaritzburg (PMB/Msunduzi) (Destination) ecbrcchd243(31005D22068T10047015)From Ngcobo taxi rank join R61 to Umthatha join N2 to Umzimkhulu join R56 to Matatiele, Mt'Fletcher, Ixhopo, Richmond, Pietermaritzburg and return
- 7.1.1.7. Engcobo (Origin), Welkom (Via Point 1), Rustenburg (Via Point 2), Klerksdorp (Destination) ecbrcchd244(31005D61009S10047016)From Ngcobo taxi rank join R30 to Welkom, Rusternburg, Klerksdorp and return on the same route
- 7.1.1.8. Engcobo (Origin), Durban Taxi Rank (Destination) ecbrcchd2440(31005D20018410200557)From Engcobo Taxi Rang towards Mqanduli via Idutywa, Port St Johns, Lusikisiki, Flagstaff, Bizana, Port Edward or via Bulwa, Underberg, Bethlehem, Villiers, Standerton or towards Umtata via Tsolo Qumbu, Mount Frere, Mount Ayliff, Kokstad, Umzimkulu, Ixopo, Pietermaritzburg or via Portshepston to Durban and return either way.
- 7.1.1.9. Engcobo (Origin), Cape Town Taxi Rank(Cape Town) (Destination) ecbrcchd2441(31005D4000WB10200558)From Engcobo Taxi Rank via Tsomo, Cofimvaba, Queenstown, take R61 via Tarkastad, Cradock join Graaff-Reinet, Aberdeen, Bloemfontein, Leeu-Gamka, Laingsburg, Toiseriver, Worcester, Paarl take N6 via Cathcart, Stutterheim, King William's Town, East London, Port Alfred, Alexandria, or join R67 via Whittlesea, Fort Beaufort, Grahamstown, join N2 via Port Elizabeth, Humansdorp, Plettenberg bay, Knysna, Wilderness, George, Mosselbay, Riversdale, Heideberg, Swellendam via Montagu or join R72 via Durbanville, Bellville, Milnerton, Kraaifontein, Kuilsriver, Stellenbosch join N2 via Caledon, Campsbay, Grabouw, Somerset west, Strand or join R397 via Molteno, Burgersdorp, Bethuli, Steynsberg, Middleburg or join N9 via Willowmore, Uniondale join N12 via Oudtshoorn, join R62 via Ladysmith, via Ceres, Wellington, Boland area, Khayelitsha, Nyanga, Phillipi, Langa to Cape Town and return either way.
- 7.1.1.1 Engcobo (Origin), JOHANNESBURG PARK CITY MAIN TAXI RANK (Destination) ecbrcchd2442(31005D1001S010200559)From Engcobo via Elliot, Barkly East, Lady Grey, Sterkspruit, Zastron, Wepener, Hobhouse, Tweespruit, Verkeerdevlei, join N1 via Lady Brand, Clocolan, Wellington, Senekal, Heilbron, Sasolburg, Vereeniging, Natalspruit, Germiston, Voslorus, Daveyton, Witbank or via Indwe, Dordrecht, Jamestown, Aliwal North, Rouxville, Smithfield, Redersburg, Bloemfontein, join N1 via Wynburg, Ventersburg, Kroonstad, Pretoria, Polokwane, or via Brandfort, Theunissen, Welkom, Virginia, Orkney, Klerksdorp, Ventersdorp, Rustenburg, Northern, Thabazimbi, Liphalele, or via Parys, Fochville Carletonville to Johannesburg and return either way

1) AOECCHLB112062) M STATA 7610165537084

3) P.O BOX 506, COFIMVABA, COFIMVABA, 5380 COFIMVABA TAXI ASSOCIATION

4) not available New OL

5) 1 x 15 (Seating)

6) Gazette Number: CHRIS HANI (20 Oct 2015)

- 7.1.) Proposed List of Routes
- 7.1.1.) Minibus taxi-type service
- 7.1.1.1. Cofimvaba (Origin), Cape Town CBD (City of Cape Town) (Destination) ecbrcud116(3100394209SS10047001)Taxi passengers and their personal effects from Cofimvaba taxi rank join R61 and N6 to Queenstown, Tarkastad, Cradock, Graafreinet join N9 to Arbdeen, Beaufort West, Langeen, Lainsburg, Tourism, Deperence, Worcester, Paarl, Khayelitsha, Langa, Gugulethu, Nyanga, Capetown and return the same route
- 7.1.1.2. Cofimvaba (Origin), Durban Metro (Destination) ecbrcud117(31003921004R10047002)From Cofimvaba taxi rank join R61 to Ngcobo, Umthatha, join N2 via Tsolo to Qumbu, Mt Frere, Mt'Ayliff, Kokstad, Umzimkhulu join R56 to Durban.
- 7.1.1.3. Cofimvaba (Origin), Pretoria (Destination) ecbrcud118(3100391100HM10047005)From Cofimvaba taxi rank join R61 and N6 to Queenstown, Jamestown Aliwal North, Rouxville, Smithfield, Reedersburg, Bloemfontein, Welkom, Orkney, Klerksdorp, Rustenburg, join N1 to Johannesburg, Kroonstad, Parys, Vereeniging, Sasol, Pretoria and retun.
- 7.1.1.4. Cofimvaba (Origin), East London (Destination) ecbrcud119(31003931004U10047006)From Cofimvaba taxi rank join R61 and T36 to Tsomo, Ngqamakwe, Ndabakazi, join N2 to Kei River to East London and return.
- 7.1.1.5. Cofimvaba (Origin), Butterworth (Destination) ecbrcud120(31003931002F10047007)From Cofimvaba taxi rank join R61 and T36 to Tsomo, NNdabakazi to Butterworth and return.
- 7.1.1.6. Cofimvaba (Origin), King Williams Town (Destination) ecbrcud121(31003931009P10047008)From Cofimvaba taxi rank join R61 and N6 to Cathcart, Stutterheim to King William's town and return
- 7.1.1.7. Cofimvaba (Origin), Port Elizabeth (Destination) ecbrcud122(3100393100NP10047009)From Cofimvaba taxi rank join T61 and N6 to Cathcart, Seymour, Fort Beafort, Grahamstown join N2 to Port Elizabeth and return on the same route with passengers.

1) AOECCHLB11207 2) SIVIWE ERIC KIVA 8404235690084

3) BOX 307, ENGCOBO, ENGCOBO, 5050 United Engcobo Taxi Association

4) not available New OL

5) 1 x 15 (Seating)

6)

- 7.1.) Proposed List of Routes
- 7.1.1.) Minibus taxi-type service
- 7.1.1.1. Engcobo (Origin), Durban Taxi Rank (Destination) ecbrcchd2440(31005D20018410200557)From Engcobo Taxi Rang towards Mqanduli via Idutywa, Port St Johns, Lusikisiki, Flagstaff, Bizana, Port Edward or via Bulwa, Underberg, Bethlehem, Villiers, Standerton or towards Umtata via Tsolo Qumbu, Mount Frere, Mount Ayliff, Kokstad, Umzimkulu, Ixopo, Pietermaritzburg or via Portshepston to Durban and return either way.
- 7.1.1.2. Engcobo (Origin), Cape Town Taxi Rank(Cape Town) (Destination) ecbrcchd2441(31005D4000WB10200558)From Engcobo Taxi Rank via Tsomo, Cofimvaba, Queenstown, take R61 via Tarkastad, Cradock join Graaff-Reinet, Aberdeen, Bloemfontein, Leeu-Gamka, Laingsburg, Toiseriver, Worcester, Paarl take N6 via Cathcart, Stutterheim, King William's Town, East London, Port Alfred, Alexandria, or join R67 via Whittlesea, Fort Beaufort, Grahamstown, join N2 via Port Elizabeth, Humansdorp, Plettenberg bay, Knysna, Wilderness, George, Mosselbay, Riversdale, Heideberg, Swellendam via Montagu or join R72 via Durbanville, Bellville, Milnerton, Kraaifontein, Kuilsriver, Stellenbosch join N2 via Caledon, Campsbay, Grabouw, Somerset west, Strand or join R397 via Molteno, Burgersdorp, Bethuli, Steynsberg, Middleburg or join N9 via Willowmore, Uniondale join N12 via Oudtshoorn, join R62 via Ladysmith, via Ceres, Wellington, Boland area, Khayelitsha, Nyanga, Phillipi, Langa to Cape Town and return either way.
- 7.1.1.3. Engcobo (Origin), JOHANNESBURG PARK CITY MAIN TAXI RANK (Destination) ecbrcchd2442(31005D1001S010200559)From Engcobo via Elliot, Barkly East, Lady Grey, Sterkspruit, Zastron, Wepener, Hobhouse, Tweespruit, Verkeerdevlei, join N1 via Lady Brand, Clocolan, Wellington, Senekal, Heilbron, Sasolburg, Vereeniging, Natalspruit, Germiston, Voslorus, Daveyton, Witbank or via Indwe, Dordrecht, Jamestown, Aliwal North, Rouxville, Smithfield, Redersburg, Bloemfontein, join N1 via Wynburg, Ventersburg, Kroonstad, Pretoria, Polokwane, or via Brandfort, Theunissen, Welkom, Virginia, Orkney, Klerksdorp, Ventersdorp, Rustenburg, Northern, Thabazimbi, Liphalele, or via Parys, Fochville Carletonville to Johannesburg and return either way
- 7.1.1.4. Engcobo (Origin), Kokstad (Destination) ecbrcchd238(31005D21009Z10047010)Passengers and their personal effects from Ngcobo join R61 to Umthatha join N2 to Tsolo, Qumbu, Mt'Frere, Mt' Ayliff, Kokstad, Mgababa and return
- 7.1.1.5. Engcobo (Origin), Paarl (Destination) ecbrcchd239(31005D4100GH10047011)From Ngcobo taxi rank join R61 to Tsomo, Cofimvaba, Queenstown, Tarkatad, Cradock, Graafreinet, Arbedeen, Beaufort West, Lynsburg, Toiseriver, Wocester, Paarl and return

- 7.1.1.6. Engcobo (Origin), Cape Town CBD (City of Cape Town) (Destination) ecbrcchd240(31005D4209SS10047012)From Ngcobo taxi rank join R61 to Umthatha via Mqanduli, join N2 to Idutywa, Butterworth, East London, King Williams'town, Grahamstown, Port Elizabeth, Cape Town and return.
- 7.1.1.7. Engcobo (Origin), Bizana (Destination) ecbrcchd241(31005D31001F10047013)From Ngcobo taxi rank join R61 to Umthatha Lebode, Ngqeleni, Port St Johns, Flagstaff, Bizana and return
- 7.1.1.8. Engcobo (Origin), Pretoria (Destination) ecbrcchd242(31005D1100HM10047014)From Ngcobo taxi rank join N1 to Bloemfontein, Germiston, Johannesburg, Pretoria and return.
- 7.1.1.9. Engcobo (Origin), Pietermaritzburg (PMB/Msunduzi) (Destination) ecbrcchd243(31005D22068T10047015)From Ngcobo taxi rank join R61 to Umthatha join N2 to Umzimkhulu join R56 to Matatiele, Mt'Fletcher, Ixhopo, Richmond, Pietermaritzburg and return
- 7.1.1.1 Engcobo (Origin), Welkom (Via Point 1), Rustenburg (Via Point 2), Klerksdorp (Destination) ecbrcchd244(31005D61009S10047016)From Ngcobo taxi rank join R30 to Welkom, Rusternburg, Klerksdorp and return on the same route
- 1) AOECCHLB11207 2) SIVIWE ERIC KIVA 8404235690084
- 3) BOX 307, ENGCOBO, ENGCOBO, 5050 United Engcobo Taxi Association

4) not available New OL

5) 1 x 15 (Seating)

6)

- 7.1.) Proposed List of Routes
- 7.1.1.) Minibus taxi-type service
- 7.1.1.1. Engcobo (Origin), Kokstad (Destination) ecbrcchd238(31005D21009Z10047010)Passengers and their personal effects from Ngcobo join R61 to Umthatha join N2 to Tsolo, Qumbu, Mt'Frere, Mt' Ayliff, Kokstad, Mgababa and return
- 7.1.1.2. Engcobo (Origin), Paarl (Destination) ecbrcchd239(31005D4100GH10047011)From Ngcobo taxi rank join R61 to Tsomo, Cofimvaba, Queenstown, Tarkatad, Cradock, Graafreinet, Arbedeen, Beaufort West, Lynsburg, Toiseriver, Wocester, Paarl and return
- 7.1.1.3. Engcobo (Origin), Cape Town CBD (City of Cape Town) (Destination) ecbrcchd240(31005D4209SS10047012)From Ngcobo taxi rank join R61 to Umthatha via Mqanduli, join N2 to Idutywa, Butterworth, East London, King Williams'town, Grahamstown, Port Elizabeth, Cape Town and return.
- 7.1.1.4. Engcobo (Origin), Bizana (Destination) ecbrcchd241(31005D31001F10047013)From Ngcobo taxi rank join R61 to Umthatha Lebode, Ngqeleni, Port St Johns, Flagstaff, Bizana and return
- 7.1.1.5. Engcobo (Origin), Pretoria (Destination) ecbrcchd242(31005D1100HM10047014)From Ngcobo taxi rank join N1 to Bloemfontein, Germiston, Johannesburg, Pretoria and return.
- 7.1.1.6. Engcobo (Origin), Pietermaritzburg (PMB/Msunduzi) (Destination) ecbrcchd243(31005D22068T10047015)From Ngcobo taxi rank join R61 to Umthatha join N2 to Umzimkhulu join R56 to Matatiele, Mt'Fletcher, Ixhopo, Richmond, Pietermaritzburg and return
- 7.1.1.7. Engcobo (Origin), Welkom (Via Point 1), Rustenburg (Via Point 2), Klerksdorp (Destination) ecbrcchd244(31005D61009S10047016)From Ngcobo taxi rank join R30 to Welkom, Rusternburg, Klerksdorp and return on the same route
- 7.1.1.8. Engcobo (Origin), Durban Taxi Rank (Destination) ecbrcchd2440(31005D20018410200557)From Engcobo Taxi Rang towards Mqanduli via Idutywa, Port St Johns, Lusikisiki, Flagstaff, Bizana, Port Edward or via Bulwa, Underberg, Bethlehem, Villiers, Standerton or towards Umtata via Tsolo Qumbu, Mount Frere, Mount Ayliff, Kokstad, Umzimkulu, Ixopo, Pietermaritzburg or via Portshepston to Durban and return either way.
- 7.1.1.9. Engcobo (Origin), Cape Town Taxi Rank(Cape Town) (Destination) ecbrcchd2441(31005D4000WB10200558)From Engcobo Taxi Rank via Tsomo, Cofimvaba, Queenstown, take R61 via Tarkastad, Cradock join Graaff-Reinet, Aberdeen, Bloemfontein, Leeu-Gamka, Laingsburg, Toiseriver, Worcester, Paarl take N6 via Cathcart, Stutterheim, King William's Town, East London, Port Alfred, Alexandria, or join R67 via Whittlesea, Fort Beaufort, Grahamstown, join N2 via Port Elizabeth, Humansdorp, Plettenberg bay, Knysna, Wilderness, George, Mosselbay, Riversdale, Heideberg, Swellendam via Montagu or join R72 via Durbanville, Bellville, Milnerton, Kraaifontein, Kuilsriver, Stellenbosch join N2 via Caledon, Campsbay, Grabouw, Somerset west, Strand or join R397 via Molteno, Burgersdorp, Bethuli, Steynsberg, Middleburg or join N9 via Willowmore, Uniondale join N12 via Oudtshoorn, join R62 via Ladysmith, via Ceres, Wellington, Boland area, Khayelitsha, Nyanga, Phillipi, Langa to Cape Town and return either way.
- 7.1.1.1 Engcobo (Origin), JOHANNESBURG PARK CITY MAIN TAXI RANK (Destination) -

ecbrcchd2442(31005D1001S010200559)From Engcobo via Elliot, Barkly East, Lady Grey, Sterkspruit, Zastron, Wepener, Hobhouse, Tweespruit, Verkeerdevlei, join N1 via Lady Brand, Clocolan, Wellington, Senekal, Heilbron, Sasolburg, Vereeniging, Natalspruit, Germiston, Voslorus, Daveyton, Witbank or via Indwe, Dordrecht, Jamestown, Aliwal North, Rouxville, Smithfield, Redersburg, Bloemfontein, join N1 via Wynburg, Ventersburg, Kroonstad, Pretoria, Polokwane, or via Brandfort, Theunissen, Welkom, Virginia, Orkney, Klerksdorp, Ventersdorp, Rustenburg, Northern, Thabazimbi, Liphalele, or via Parys, Fochville Carletonville to Johannesburg and return either way

1) AOECCHLB11208 2) VA Yamile 5812166129083

2

4) not available New OL

6)

- 3) P.O Box 506, Cofimvaba, Cofimvaba, 5380 COFIMVABA TAXI ASSOCIATION
- 5) 1 x 15 (Seating)

Gazette Number: CHRIS HANI (20 Oct 2015)

- 7.1.) Proposed List of Routes
- 7.1.1.) Minibus taxi-type service
- 7.1.1.1. Cofimvaba (Origin), Cape Town CBD (City of Cape Town) (Destination) ecbrcud116(3100394209SS10047001)Taxi passengers and their personal effects from Cofimvaba taxi rank join R61 and N6 to Queenstown, Tarkastad, Cradock, Graafreinet join N9 to Arbdeen, Beaufort West, Langeen, Lainsburg, Tourism, Deperence, Worcester, Paarl, Khayelitsha, Langa, Gugulethu, Nyanga, Capetown and return the same route
- 7.1.1.2. Cofimvaba (Origin), Durban Metro (Destination) ecbrcud117(31003921004R10047002)From Cofimvaba taxi rank join R61 to Ngcobo, Umthatha, join N2 via Tsolo to Qumbu, Mt Frere, Mt'Ayliff, Kokstad, Umzimkhulu join R56 to Durban.
- 7.1.1.3. Cofimvaba (Origin), Pretoria (Destination) ecbrcud118(3100391100HM10047005)From Cofimvaba taxi rank join R61 and N6 to Queenstown, Jamestown Aliwal North, Rouxville, Smithfield, Reedersburg, Bloemfontein, Welkom, Orkney, Klerksdorp, Rustenburg, join N1 to Johannesburg, Kroonstad, Parys, Vereeniging, Sasol, Pretoria and retun.
- 7.1.1.4. Cofimvaba (Origin), East London (Destination) ecbrcud119(31003931004U10047006)From Cofimvaba taxi rank join R61 and T36 to Tsomo, Ngqamakwe, Ndabakazi, join N2 to Kei River to East London and return.
- 7.1.1.5. Cofimvaba (Origin), Butterworth (Destination) ecbrcud120(31003931002F10047007)From Cofimvaba taxi rank join R61 and T36 to Tsomo, NNdabakazi to Butterworth and return.
- 7.1.1.6. Cofimvaba (Origin), King Williams Town (Destination) ecbrcud121(31003931009P10047008)From Cofimvaba taxi rank join R61 and N6 to Cathcart, Stutterheim to King William's town and return
- 7.1.1.7. Cofimvaba (Origin), Port Elizabeth (Destination) ecbrcud122(3100393100NP10047009)From Cofimvaba taxi rank join T61 and N6 to Cathcart, Seymour, Fort Beafort, Grahamstown join N2 to Port Elizabeth and return on the same route with passengers.

1) AOECCHLB11209 2) XOLANI JACK 8404195610080

0

4) not available New OL

6)

- MATYANTYA VILLAGE, LADY FRERE, LADY FRERE, 5410 Lady Frere Taxi Association
- 5) 1 x 15 (Seating)

Gazette Number: CHRIS HANI (20 Oct 2015)

- 7.1.) Proposed List of Routes
- 7.1.1.) Minibus taxi-type service
- 7.1.1.1. Lady Frere (Origin), Askeaton (Emalahleni Rural) (Destination) ecbrcchd046(3100BC320AGP00046024)From authorized Lady Frere Rank, along R396 to Mkapusi, Driver's Drift and Askeaton and return.
- 7.1.1.2. Lady Frere (Origin), Bolotwa (Destination) ecbrcchd047(3100BC3100NY10046025)From authorized Lady Frere Rank, along R396, join unmarked gravel road to Bolotwa and return.
- 7.1.1.3. Lady Frere (Origin), Indwe (Destination) ecbrcchd048(3100BC31008l00046026)From authorized Lady Frere Rank, along R396, join secondary road to Indwe Rank and return.
- 7.1.1.4. Lady Frere (Origin), Cofimvaba (Destination) ecbrcchd049(3100BC31003910046027)From authorized Lady Frere Rank, along R396, join unmarked gravel road, join R61 to Cofimvaba Rank and return.
- 7.1.1.5. Lady Frere (Origin), Queenstown (Destination) ecbrcchd050(3100BC3100HT10046028)From authorized Lady Frere Rank, along R396 to authorized Queenstown Rank and return.
- 7.1.1.6. Lady Frere (Origin), King Williams Town (Destination) ecbrcchd051(3100BC31009P10046029)From authorized Lady Frere Rank, along R396 to Queenstown, along N6 to Stutterheim, along R346 to authorized King Williams Town Rank and return.

- 7.1.1.7. Lady Frere (Origin), East London (Destination) ecbrcchd052(3100BC31004U10046030)From authorized Lady Frere Rank, along R396 to Queenstown, along N6, join Northeast Expressway to authorized East London Rank and return.
- 7.1.1.8. Lady Frere (Origin), Cala (Destination) ecbrcchd053(3100BC31002G10046031)From authorized Lady Frere Rank, along R396 to Cala Rank and return.
- 7.1.1.9. Lady Frere (Origin), Umtata (Destination) ecbrcchd054(3100BC3100LI10046032)From authorized Lady Frere Rank, along R396, join unmarked gravel road to R61 via Cofimvaba to authorized Umtata Rank and return.
- 7.1.1.1 Lady Frere (Origin), Sterkspruit (Destination) ecbrcchd055(3100BC3100K110046033)From authorized Lady Frere Rank, along R396 to Elliot, along R58 via Barkly East, join R392 to authorized Sterkspruit Rank and return.
- 7.1.1.1 Lady Frere (Origin), Port Elizabeth (Destination) ecbrcchd056(3100BC3100NP10046034)From authorized Lady Frere Rank, along R396 to Queenstown, along N6 via Stutterheim, join R346 to King Williams Town, along N2 via Grahamstown to authorized Port Elizabeth Rank and return.
- 7.1.1.1 Lady Frere (Origin), George (Destination) ecbrcchd057(3100BC41006410046035)From authorized Lady Frere Rank, along R396 to Queenstown, along N6 via Stutterheim, join R346 to King Williams Town, along N2 via Grahamstown, Port Elizabeth and Knysna to authorized George Rank and return.
- 7.1.1.1 Lady Frere (Origin), Mosselbay (Destination) ecbrcchd058(3100BC4100EE10046036)From authorized Lady Frere Rank, along R396 to Queenstown, along N6 via Stutterheim, join R346 to King Williams Town, along N2 via Port Elizabeth and George to authorized Mosselbay Rank and return.
- 7.1.1.1 Lady Frere (Origin), Paarl (Destination) ecbrcchd059(3100BC4100GH10046037)From authorized Lady Frere Rank, along R396 to Queenstown, along R61 via Cradock, join N9 to Aberdeen, along R61 to Beaufort West, along N1 via Laingsburg to authorized Paarl Rank and return.
- 7.1.1.1 Lady Frere (Origin), Cape Town CBD (City of Cape Town) (Destination) ecbrcchd060(3100BC4209SS10046038)From authorized Lady Frere Rank, along R396 to Queenstown, along N6 via Stutterheim, join R346 to King Williams Town, along N2 via Port Elizabeth, Mosselbay and Somerset West to authorized Cape Town Rank and return.
- 7.1.1.1 Lady Frere (Origin), Cape Town CBD (City of Cape Town) (Destination) ecbrcchd061(3100BC4209SS10046039)From authorized Lady Frere Rank, along R396 to Queenstown, along R61 via Cradock, join N9 to Aberdeen, along R61 to Beaufort West, along N1 via Laingsburg and Paarl to authorized Cape Town Rank and return.
- 7.1.1.1 Lady Frere (Origin), Welkom (Destination) ecbrcchd062(3100BC7100MF10046040)From authorized Lady Frere Rank, along R396 to Elliot, along R58 via Barkley East to Aliwal North, along N6 to Bloemfontein, along R30 via Theunissen to authorized Welkom Rank and return.
- 7.1.1.1 Lady Frere (Origin), Johannesburg Other (Johannesburg South) (Destination) ecbrcchd063(3100BC12059J10046041)From authorized Lady Frere Rank, along R396 to Elliot, along R58 via Barkley East to Aliwal North, along N6, join N1 bypassing Bloemfontein via Kroonstad and Vanderbijlpark to authorized Johannesburg Rank and return.
- 7.1.1.1 Lady Frere (Origin), Johannesburg Other (Johannesburg South) (Destination) ecbrcchd064(3100BC12059J10046042)From authorized Lady Frere Rank, along R396 to Elliot, along R58 via Barkley
 East to Aliwal North, along N6 to Bloemfontein, along R30 via Theunissen and Orkney to Klerksdorp, along N12 via
 Potchefstroom to authorized Johannesburg Rank and return.
- 7.1.1.2 Lady Frere (Origin), Durban Metro (Destination) ecbrcchd065(3100BC21004R10046043)From authorized Lady Frere Rank, along unmarked gravel road, along R61 via Cofimvaba to Umtata, along N2 via Port Shepstone to authorized Durban Rank and return.
- 7.1.1.2 Lady Frere (Origin), Musina Rural (Destination) ecbrcchd0650(3100BC5100EP10199027)From Lady Frere Taxi Rank join R396 via Queenstown, join N6 via Jamestown, Aliwal North, Rouxville, Smithfield, Reddersburg, Bloemfontein, or join N8 via Kimberley, join N1 via Ventersburg, Kroonstad, or join R26 via Zastron, Wepener, join R702 vis Dewetsdorp, or join R26 via Hobhouse, Tweespruit, join R707 via Senekal, Petrustein, Helbron, Vereeniging, Meyerton, Alberton, Germiston, Boksburg, Benoni, Brakpan, Springs, Kempton Park, Tembisa, Sandton, Randburg, Krugersdorp, Randfontein, Johannesburg, Soweto, Westonaria, Carletonville, Rustenburg, or join R30 via Virginia, Welkom, Odendaalrus, Bothaville, Orkney, Stilfontein, Kleksdorp, Potchestroom, Sasolburg, Sebokeng, Vandebilpark, Lichtenburg, Swartruggens, Pretoria, or join R26 via Hobhouse, Lady Brand, Ficksburg, Fourisburg, Bethlehem, Harrismith, Vrede, Standerton, Ermelo, join N17 via Bethal, Secunda, Middelburg, join N4 via Komatipoort, or join R392 via Dordrecht, Indwe, Cala, join R56 via Elliot, Ugie, Maclear, Mount Fletcher, Matatiele, Kokstad, or join R61 via Cofimvaba, Engcobo, or join R409 via Tsomo, join N2 via Butterworth, Idutywa, Umtata, Tsolo, Qumbu, Kokstad, join R56 via Umzimkulu, Harding, Port Shepstone, Richmond, Durban, Richards Bay, Howick, Escourt, Ladysmith, or via Marikana, Britz, Garankuwa, Mabopane, Themba, Warmbath, Madimolle, Polokwane, Mokopane to Musina and return either way

- 7.1.1.2 Lady Frere Taxi Rank (Origin), Cape Town Taxi Rank(Cape Town) (Destination) ecbrcchd0651(30014K4000WB10199034)From Lady Frere Taxi Rank join R396 via Queenstown, join R61 via Tarkastad, Cradock, join N9 via GraafF-Reinet, Aberdeen, or join N6 via Cartcath, Stuttereim, King William's Town, Bisho, East London, join R72 via Port Alfred, Alexandria, or join R61 via Beafort West, join N1 via Lainsburg, Worcester, Wellington, Paarl, Durbanville, Bellville, Milnerton, Kraaifontein, Kuilsriver, Stellenbosch, or join R67 via Whittlesea, Fort Beaufort, Grahamstown, join N2 via Port Elizabeth, Humansdorp, Plettenberg Bay, Knysna, Wilderness, George, Mosselbay, Riversdale, Heidelberg, Swellendam, join R60 via Montagu, or join R318 via Ashton, Villiersdorp, join N2 via Caledon, Cansbaai, Hermanus, Grabouw, Somerset West, Strand, or join R397 via Molteno, Burgersdorp, Bethulie, join R56 via Stynsburg, Middelburg, Hanover, De Aar, Britstown, Upington, Springbok, Malmersbury, Houtbay, Simonstown, or join N9 via Arbedeen, Willowmore, Uniondale, join N12 via Oudshoorn, join R62 via Ladysmith or via Ceres, Wellington, Boland Areas, Khayelitsha, Nyanga, Phillipi, Langa to Cape Town and return either way.
- 7.1.1.2 Lady Frere AA (Lady Frere) (Origin), Lady Frere Taxi Rank (Destination) ecbrcchd0652(3201IO30014K00199035)From Percy, Trust, Hala No. 1 Hala No. 2 or join Secondary Road towards Indwe or unmarked gravel road via Maqashu, Ezingqolweni, Lower Ndonga, Seplan, Lubisi, Askeaton, or from Ngcuka, Ngqoko, Bengu, Lanti, Mbinzana, Luqolo, Rwantsana, Tshatshu, Nkolonga, Sikhwanqeni, Nqiningana, Bolotwa, Mpotulo, Xonxa, Kundulu, Gqebenya, Matyantya, Macibini, Mckaysnek, Dubeni, Mtsheko, or from Cacadu, Mount Arthur, Makapusi, Jojweni, Vaalbank, Zingquthu, Swartwater, Qoqodala, Tsembeyi, Buffeldorrens, Mgqukhwebe, Bankies, Mhlanga, Macubeni, Guba, Maqubela, Greyspan, Cumakala, Ngqanda to Lady Frere and return either way.
- 1) AOECCHLB11209 2) L NQEVU 6502115059080

2

4) not available New OL

6)

- 3) P.O. BOX 391, NGCOBO, NGCOBO, 5050 United Engcobo Taxi Association
- 5) 1 x 15 (Seating)

- 7.1.) Proposed List of Routes
- 7.1.1.) Minibus taxi-type service
- 7.1.1.1. Engcobo (Origin), Kokstad (Destination) ecbrcchd238(31005D21009Z10047010)Passengers and their personal effects from Ngcobo join R61 to Umthatha join N2 to Tsolo, Qumbu, Mt'Frere, Mt' Ayliff, Kokstad, Mgababa and return
- 7.1.1.2. Engcobo (Origin), Paarl (Destination) ecbrcchd239(31005D4100GH10047011)From Ngcobo taxi rank join R61 to Tsomo, Cofimvaba, Queenstown, Tarkatad, Cradock, Graafreinet, Arbedeen, Beaufort West, Lynsburg, Toiseriver, Wocester, Paarl and return
- 7.1.1.3. Engcobo (Origin), Cape Town CBD (City of Cape Town) (Destination) ecbrcchd240(31005D4209SS10047012)From Ngcobo taxi rank join R61 to Umthatha via Mqanduli, join N2 to Idutywa, Butterworth, East London, King Williams'town, Grahamstown, Port Elizabeth, Cape Town and return.
- 7.1.1.4. Engcobo (Origin), Bizana (Destination) ecbrcchd241(31005D31001F10047013)From Ngcobo taxi rank join R61 to Umthatha Lebode, Nggeleni, Port St Johns, Flagstaff, Bizana and return
- 7.1.1.5. Engcobo (Origin), Pretoria (Destination) ecbrcchd242(31005D1100HM10047014)From Ngcobo taxi rank join N1 to Bloemfontein, Germiston, Johannesburg, Pretoria and return.
- 7.1.1.6. Engcobo (Origin), Pietermaritzburg (PMB/Msunduzi) (Destination) ecbrcchd243(31005D22068T10047015)From Ngcobo taxi rank join R61 to Umthatha join N2 to Umzimkhulu join R56 to Matatiele, Mt'Fletcher, Ixhopo, Richmond, Pietermaritzburg and return
- 7.1.1.7. Engcobo (Origin), Welkom (Via Point 1), Rustenburg (Via Point 2), Klerksdorp (Destination) ecbrcchd244(31005D61009S10047016)From Ngcobo taxi rank join R30 to Welkom, Rusternburg, Klerksdorp and return on the same route
- 7.1.1.8. Engcobo (Origin), Durban Taxi Rank (Destination) ecbrcchd2440(31005D20018410200557)From Engcobo Taxi Rang towards Mqanduli via Idutywa, Port St Johns, Lusikisiki, Flagstaff, Bizana, Port Edward or via Bulwa, Underberg, Bethlehem, Villiers, Standerton or towards Umtata via Tsolo Qumbu, Mount Frere, Mount Ayliff, Kokstad, Umzimkulu, Ixopo, Pietermaritzburg or via Portshepston to Durban and return either way.
- 7.1.1.9. Engcobo (Origin), Cape Town Taxi Rank(Cape Town) (Destination) ecbrcchd2441(31005D4000WB10200558)From Engcobo Taxi Rank via Tsomo, Cofimvaba, Queenstown, take R61 via Tarkastad, Cradock join Graaff-Reinet, Aberdeen, Bloemfontein, Leeu-Gamka, Laingsburg, Toiseriver, Worcester, Paarl take N6 via Cathcart, Stutterheim, King William's Town, East London, Port Alfred, Alexandria, or join R67 via Whittlesea, Fort Beaufort, Grahamstown, join N2 via Port Elizabeth, Humansdorp, Plettenberg bay, Knysna, Wilderness, George, Mosselbay, Riversdale, Heideberg, Swellendam via Montagu or join R72 via Durbanville, Bellville, Milnerton, Kraaifontein, Kuilsriver, Stellenbosch join N2 via Caledon, Campsbay, Grabouw, Somerset west, Strand or join R397 via Molteno, Burgersdorp, Bethuli, Steynsberg, Middleburg or join N9 via Willowmore, Uniondale join N12 via Oudtshoorn, join R62 via Ladysmith, via Ceres, Wellington, Boland area, Khayelitsha, Nyanga, Phillipi, Langa to Cape Town and return either way.

- 7.1.1.1 Engcobo (Origin), JOHANNESBURG PARK CITY MAIN TAXI RANK (Destination) ecbrcchd2442(31005D1001S010200559)From Engcobo via Elliot, Barkly East, Lady Grey, Sterkspruit, Zastron, Wepener, Hobhouse, Tweespruit, Verkeerdevlei, join N1 via Lady Brand, Clocolan, Wellington, Senekal, Heilbron, Sasolburg, Vereeniging, Natalspruit, Germiston, Voslorus, Daveyton, Witbank or via Indwe, Dordrecht, Jamestown, Aliwal North, Rouxville, Smithfield, Redersburg, Bloemfontein, join N1 via Wynburg, Ventersburg, Kroonstad, Pretoria, Polokwane, or via Brandfort, Theunissen, Welkom, Virginia, Orkney, Klerksdorp, Ventersdorp, Rustenburg, Northern, Thabazimbi, Liphalele, or via Parys, Fochville Carletonville to Johannesburg and return either way
- 1) AOECCHLB11211 2) I.M Kelepu 5012225699081

3) PO BOX 1524, QUEENSTOWN, QUEENSTOWN, 5320 QUEENSTOWN UNCEDO TAXI ASSOCIATION

4) not available New OL

5) 1 x 12 (Seating)

6)

- 7.1.) Proposed List of Routes
- 7.1.1.) Minibus taxi-type service
- 7.1.1.1. Queenstown (Origin), Thornhill (Tsolwana Rural) (Destination) ecbrcchd110(3100HT3200IJ10046121)From authorized Queenstown Rank, along R61 to Thornhill Rank and return.
- 7.1.1.2. Queenstown (Origin), Whittlesea/Sada (Destination) ecbrcchd111(3100HT3100MO00046122)From authorized Queenstown Rank, along N6, join R67 to authorized Whittlesea Rank and return.
- 7.1.1.3. Queenstown (Origin), Cofimvaba (Destination) ecbrcchd112(3100HT31003910046123)From authorized Queenstown Rank, along N6, join R61 to Cofimvaba Rank and return.
- 7.1.1.4. Queenstown (Origin), Butterworth (Destination) ecbrcchd113(3100HT31002F10046124)From authorized Queenstown Rank, along N6, along R61, join Tsomo Raod via Nqamakwe to Ndabakazi junction, join N2 to authorized Butterworth Rank and return.
- 7.1.1.5. Queenstown (Origin), Ilinge (Queenstown) (Destination) ecbrcchd109(3100HT320AGM00046120)From authorized Queenstown rank, along N6 to Lessyton, Ezibeleni and Ilinge and return.
- 7.1.1.6. Queenstown (Origin), Queenstown (Destination) ecbrcchd108(3100HT3100HT00046119)From authorized Queenstown Rank, along Victoria Road to Mlungisi and return.
- 7.1.1.7. Queenstown (Origin), Umtata (Destination) ecbrcchd136(3100HT3100LI10046149)From authorized Queenstown Rank, along N6, along R61, join Tsomo Raod via Nqamakwe to Ndabakazi junction, join N2, join Tsomo Raod via Nqamakwe to Ndabakazi junction, join N2 via Butterworth to authorized Umtata Rank and return.
- 7.1.1.8. Queenstown (Origin), Johannesburg Other (Johannesburg South) (Destination) ecbrcchd134(3100HT12059J10046147)From authorized Queenstown Rank, along N6 via Aliwal North and Smithfield, join the N1 and bypass Bloemfontein, along N1 via Kroonstad and the Kroonval Toll Gate to authorized Johannesburg Rank and return.
- 7.1.1.9. Queenstown (Origin), Johannesburg Other (Johannesburg South) (Destination) ecbrcchd135(3100HT12059J10046148)From authorized Queenstown Rank, along N6 via Aliwal North to Bloemfontein, along R30 via Theunissen and Orkney to Klerksdorp, along N12 via Potchefstroom to authorized Johannesburg Rank and return.
- 7.1.1.1 Queenstown (Origin), Cape Town CBD (City of Cape Town) (Destination) ecbrcchd130(3100HT4209SS10046142)From authorized Queenstown Rank, along N6, join R61 via Cradock, join N9 via Graaff-Reinet and Uniondale, join N12 to Geoge, along N2 via Mossel Bay and Somerset West to authorized Cape Town Rank and return.
- 7.1.1.1 Queenstown (Origin), Cape Town CBD (City of Cape Town) (Destination) ecbrcchd131(3100HT4209SS10046143)From authorized Queenstown Rank, along N6, join R61 via Cradock, join N9 to Aberdeen, along R61 to Beaufort West, along N1 via Laingsburg and Paarl to authorized Cape Town Rank and return.
- 7.1.1.1 Queenstown (Origin), Sterkspruit (Destination) ecbrcchd132(3100HT3100K110046144)From authorized Queenstown Rank, along N6 via Jamestown to Aliwal North, along R58, along R392 via Herschel to authorized Sterkspruit Rank and return.
- 7.1.1.1 Queenstown (Origin), Welkom (Destination) ecbrcchd133(3100HT7100MF10046145)From authorized Queenstown Rank, along N6 via Aliwal North to Bloemfontein, along R30 via Theunissen to authorized Welkom Rank and return.
- 7.1.1.1 Queenstown (Origin), Durban CBD (Durban Metro) (Destination) ecbrcchd138(3100HT2206LS10046151)From authorized Queenstown Rank, along N6, along R61 via Cofimvaba to Umtata, along N2 via Qumbu and Mount Frere, bypassing Kokstad, along R56 via Umzimkulu and Pietermaritzburg, along N3 to authorized Durban Rank and return.

- 7.1.1.1 Queenstown (Origin), Umtata (Destination) ecbrcchd137(3100HT3100LI10046150)From authorized Queenstown Rank, along N6, along R61 via Cofimvaba and Engcobo to authorized Umtata Rank and return.
- 7.1.1.1 Queenstown (Origin), Tarkastad (Destination) ecbrcchd114(3100HT3100KJ10046125)From authorized Queenstown Rank, along R61 to Tarkastad and return.
- Queenstown (Origin), Cradock (Destination) ecbrcchd115(3100HT31003H10046126)From authorized Queenstown Rank, along R61 via Tarkastad to Cradock and return.
- 7.1.1.1 Queenstown (Origin), King Williams Town (Destination) ecbrcchd116(3100HT31009P10046127)From authorized Queenstown Rank, along N6 to Stutterheim, join R346 to authorized King Williams Town Rank and return.
- 7.1.1.1 Queenstown (Origin), Mdantsane (East London) (Destination) ecbrcchd117(3100HT3204IW10046128)From authorized Queenstown Rank, along N6 to Stutterheim, join R346 to King Williams Town, along N2 to authorized Mdantsane Rank and return
- 7.1.1.2 Queenstown (Origin), East London (Destination) ecbrcchd118(3100HT31004U10046129)From authorized Queenstown Rank, along N6 via Stutterheim, join Northeast Expressway, along Fitzpatrick Road to authorized East London Rank and
- 7.1.1.2 Queenstown (Origin), Lady Frere (Destination) ecbrcchd119(3100HT3100BC10046130)From authorized Queenstown Rank, along N6, join R396 to authorized Lady Frere Rank and return.
- 7.1.1.2 Queenstown (Origin), Dordrecht (Destination) ecbrcchd120(3100HT31004H10046131)From authorized Queenstown Rank, along R392 to authorized Dordrecht Rank and return.
- 7.1.1.2 Queenstown (Origin), Sterkstroom (Destination) ecbrcchd121(3100HT3100K210046132)From authorized Queenstown Rank, along N6, join R56 to authorized Sterkstroom Rank and return.
- Queenstown (Origin), Steynsburg (Destination) ecbrcchd122(3100HT3100K310046133)From authorized Queenstown Rank, along N6, join R56 via Molteno to authorized Steynsburg Rank and return.
- 7.1.1.2 Queenstown (Origin), Burgersdorp (Destination) ecbrcchd123(3100HT31002C10046134)From authorized Queenstown Rank, along N6, join R56 to Molteno, along R397 to authorized Burgersdorp Rank and return.
- Queenstown (Origin), Port Elizabeth (Destination) ecbrcchd124(3100HT3100NP10046135)From authorized Queenstown Rank, along N6 to R61, along R61 to R67, along R67 via Whittlesea, join N2 via Grahamstown to authorized Port Elizabeth Rank and return.
- 7.1.1.2 Queenstown (Origin), George (Destination) ecbrcchd125(3100HT41006410046136)From authorized Queenstown Rank. along N6 to R61, along R61 to R67, along R67 via Whittlesea, join N2 via Grahamstown, Port Elizabeth and Knysna to authorized George Rank and return.
- 7.1.1.2 Queenstown (Origin), George (Destination) ecbrcchd126(3100HT41006410046137)From authorized Queenstown Rank, along N6, along R61 via Cradock, join N9, along N9 via Graaff Reinet and Uniondale, join N12, along N12 to authorized George Rank and return.
- 7.1.1.2 Queenstown (Origin), Mosselbay (Destination) ecbrcchd127(3100HT4100EE10046139)From authorized Queenstown Rank, along N6 to R61, along R61 to R67, along R67 via Whittlesea, join N2 via Grahamstown, Port Elizabeth and George to authorized Mosselbay Rank and return.
- 7.1.1.3 Queenstown (Origin), Mosselbay (Destination) ecbrcchd128(3100HT4100EE10046140)From authorized Queenstown Rank, along N6, along R61 via Cradock, join N9, along N9 via Graaff Reinet and Uniondale, join N12, along N12 to George, along N2 to authorized Mosselbay Rank and return.
- Queenstown (Origin), Cape Town CBD (City of Cape Town) (Destination) ecbrcchd129(3100HT4209SS10046141)From authorized Queenstown Rank, along N6, join R61, join R67 via Whittlesea, join N2 via Grahamstown and Somerset West to authorized Cape Town Rank and return.
- 1) AOECCHLB11211 2) MJT TRADING AND PROJECT (PTY) 3) 186 EKUPHUMLENI, NEW ZONE, WHITTLESEA, 5360 LTD F131122990015 **HEWU TAXI ASSOCIATION**
- New OL 4) not available

5) 1 x 15 (Seating) Gazette Number: CHRIS HANI (20 Oct 2015)

- 7.1.) Proposed List of Routes
- 7.1.1.) Minibus taxi-type service

- 7.1.1.1. Whittlesea/Sada (Origin), King Williams Town (Destination) ecbrcchd013(3100MO31009P10045991)From authorized Whittlesea Rank, along R67, join R345 to Cathcart, along N6 to Stutterheim, along R346 to authorized King Williams Town Rank and return.
- 7.1.1.2. Whittlesea/Sada (Origin), King Williams Town (Destination) ecbrcchd014(3100MO31009P10045992)From authorized Whittlesea Rank, along R67 to Fort Beaufort, along R63 via Alice to authorized King Williams Town Rank and return.
- 7.1.1.3. Whittlesea/Sada (Origin), Johannesburg Other (Johannesburg South) (Destination) ecbrcchd015(3100MO12059J10045993)From authorized Whittlesea Rank, along R67, join R61 to Queenstown, along N6 via Aliwal North and Smithfield, join the N1 and bypass Bloemfontein, along N1 via Kroonstad and the Kroonval Toll Gate to authorized Johannesburg Rank and return.
- 7.1.1.4. Whittlesea/Sada (Origin), Port Elizabeth (Destination) ecbrcchd016(3100MO3100NP10045994)From authorized Whittlesea Rank, along R67 via Fort Beaufort, join N2 via Grahamstown to authorized Port Elizabeth Rank and return.
- 7.1.1.5. Whittlesea/Sada (Origin), Mosselbay (Destination) ecbrcchd017(3100MO4100EE10045995)From authorized Whittlesea Rank, along R67 via Fort Beaufort, join N2 via Grahamstown, Port Elizabeth and George to authorized Mosselbay Rank and return.
- 7.1.1.6. Whittlesea/Sada (Origin), Cape Town CBD (City of Cape Town) (Destination) ecbrcchd018(3100MO4209SS10045996)From authorized Whittlesea Rank, along R67 via Fort Beaufort, join N2 via Grahamstown, Port Elizabeth, Mosselbay and Somerset West to authorized Cape Town Rank and return.
- 7.1.1.7. Whittlesea/Sada (Origin), Cape Town CBD (City of Cape Town) (Destination) ecbrcchd019(3100MO4209SS10045997)From authorized Whittlesea Rank, along R67, join R61, along R61 via Cradock, join N9 to Aberdeen, along R61 to Beaufort West, along N1 via Laingsburg and Paarl to authorized Cape Town Rank and return
- 7.1.1.8. Whittlesea/Sada (Origin), Queenstown (Destination) ecbrcchd012(3100MO3100HT00045990)From authorized Whittlesea Rank, along R67, join R61 to authorized Queenstown Rank and return.
- 7.1.1.9. Whittlesea/Sada (Origin), Whittlesea/Sada (Destination) ecbrcchd011(3100MO3100MO00045989)From authorized Whittlesea Rank, along R67 to Lambo, McBride, Mkula, Kamastone, Didimana, Gonshini, Sada, Dyamala, Engojimi, Enbekweni, Qxton, Yonda, Zweledinga, Hakney, Muswa, Echibini and Eardley and return.
- 7.1.1.1 Whittlesea (Hewu) (Origin), Rustenburg Taxi Rank(Rustenburg) (Destination) ecbrcchd0011(3001DS6000YJ10190050)From Whittlesea taxi rank to Rustenburg taking R67 towards Queenstown, via
 Queenstion along N6 towards Jamestown, via Jamestown, Alwal North, Rouxville, along R28 towards Wepenaar, via
 Wepenaar, Houbhouse, Ladybrandt, Ficksburg, Clocolan, Bethelehem, Waden, Frede, Standerton, Bethalie, Emerlo,
 Caroline, Nelspruit, Middleberg, Secunda, Witbank, Polokwana or along N6 via Smithfield, Reddersburg, Bloemfontein,
 join N1 towards Kroonstad via Brandford, Theunesson, Virginia, Welkom, Bothaville, Oddendaalsrust, Klerksdorp,
 Johannesburg, Pretoria, Orkney, Ventersdorp, Debby to Rustenburg and return either way on the same routes
- 7.1.1.1 Whittlesea (Hewu) (Origin), Cape Town Taxi Rank(Cape Town) (Destination) ecbrcchd0012(3001DS4000WB10190052)From Whittlesea to Cape Town along R67 via Queenstown, Sterkstroom,
 Molteno, Burgesdorp, Venterstad, Colesburg, Middleburg Cape, or along R61 via Tarkastad, Cradock, Graaf-Reinet,
 Aberdeen, Willowmore, George, Oudtshoorn, Uniondale, Mosselbay, Riversdale, Stellenbosch, Strand or Beaufort West,
 Wocerster, Robertson, Paarl, Belville, Khayelitsha, Phillipi, Nyanga, Langa to Cape Town and return either way on the
 same routes
- 7.1.1.1 Whittlesea (Hewu) (Origin), Durban Taxi Rank (Destination) ecbrcchd0021(3001DS20018410201389)From Whittlesea Taxi Rank join R66 via Queenstown, join R392 via Dordrecht, Maclear, Tsolo, join R61 via Cofimvaba, Engcobo, Umtata, Tsomo, Ngqamakwe, Ndabakazi, join N2 via Butterworth, Idutywa, Tsolo, Qumbu, Mount Frere, Mount Ayliff, Kokstad, join R56 via Umzimkhulu, Harding, Port Shepstone, Umzinto, Ixopo, Amanzimtoti, Isipingo, Umlazi, via Richmnond, Pietermaritzburg to Durban and return either way on the same route.
- 7.1.1.1 Whittlesea (Hewu) (Origin), MESSINA TAXI RANK (Destination) ecbrcchd0022(3001DS5001CQ10201391)From Whittlesea Taxi Rank join R67 via Queenstown, join N6 via Jamestown, Aliwal North, Rouxville, Smithfield, Reddersburg, Bloemfontein, join N1 via Ventersburg, Kroonstad, or join R26 via Zastron, Wepener, join R702 via Dewetsdorp, or via Bramfort, Theunissen, join R30 via Virginia, Welkom, Odendaalsrus, Bothaville, Orkney, Stifontein, Klerksdorp, Ventersdorp, Rustenburg, or via Potchefstroom, Sasolburg, Sebokeng, Vanderbylpark, Lichtenburg, Swartruggens, or take R26 via Hobhouse, Ladybrand, Fickburg, Foriesburg, Bethlehem, Harrismith, Vrede, Standerton, Ermelo, take N17 via Batplas, Barberton, Bethal, Secunda, join R35 via Middelburg, Nelspruit, or join R26 via Hobhouse, Tweespruit, join R707 via Senekal, Petrustein, Helbron, Vereeniging, Meyerton, Alberton, Germiston, Boksburg, Benoni, Brakpan, Springs, Kempton Park, Tembisa, Sandton, Randburg, Krugersdorp, Roodepoort, Randfontein, Johannesburg, Soweto, Westonaria, Carletonville, Rustenburg, Marikana, Britz, Garankuwa, Mabopane, Themba, Wambath, Modimolle, Polokwane, to Musina and return either way on the same route.
- 7.1.1.1 Whittlesea (Hewu) (Origin), Cape Town Taxi Rank(Cape Town) (Destination) -

ecbrcchd0023(3001DS4000WB10201392)From Whittlesea Taxi Rank via Queenstown join R61 via Tarkastad, Cradock, join N9 via Graaff-Reinet, Aberdeen, turn right and join R61 via Beaufort West, join N1 via Laingsburg, Worcester, Wellington, Paarl, Durbanville, Milnerton, Kraaifontein, Kuilsriver, Stellenbosch, or via Fort Beaufort, Grahamstown, join N2 via Port Elizabeth, Humansdorp, Plettenbergbay, Knysna, Wilderness, George, Mosselbay, Riversdale, Heidelberg, Swellendam, join R318 via Montagu, Robertson, Ashton, Villersdorp, Caledon, join N2 via Cansbaai, Hermanus, Grabouw, Somerset West, Strand, Ceres, Wellington, Boland Areas, Khayelitsha, Nyanga, Phillipi, Langa, or join R397 via Molteno, Burgersdorp, Bethuli, join N1 via Richmond, Middleburg, join N10 via Hannover, join N1 via Richmond, De Aar, Beaufort West to Cape Town and return either way on the same route.

1) AOECCHLB11212 2) SONWABILE, DANIEL MATHISO 0 8401165617087

4) not available New OL

6)

 BOX 155, CACABA EXTENTION, LADY FRERE, LADY FRERE, 5410 Lady Frere Taxi Association

5) 1 x 13 (Seating)

- 7.1.) Proposed List of Routes
- 7.1.1.) Minibus taxi-type service
- 7.1.1.1. Lady Frere (Origin), Askeaton (Emalahleni Rural) (Destination) ecbrcchd046(3100BC320AGP00046024)From authorized Lady Frere Rank, along R396 to Mkapusi, Driver's Drift and Askeaton and return.
- 7.1.1.2. Lady Frere (Origin), Bolotwa (Destination) ecbrcchd047(3100BC3100NY10046025)From authorized Lady Frere Rank, along R396, join unmarked gravel road to Bolotwa and return.
- 7.1.1.3. Lady Frere (Origin), Indwe (Destination) ecbrcchd048(3100BC31008I00046026)From authorized Lady Frere Rank, along R396, join secondary road to Indwe Rank and return.
- 7.1.1.4. Lady Frere (Origin), Cofimvaba (Destination) ecbrcchd049(3100BC31003910046027)From authorized Lady Frere Rank, along R396, join unmarked gravel road, join R61 to Cofimvaba Rank and return.
- 7.1.1.5. Lady Frere (Origin), Queenstown (Destination) ecbrcchd050(3100BC3100HT10046028)From authorized Lady Frere Rank, along R396 to authorized Queenstown Rank and return.
- 7.1.1.6. Lady Frere (Origin), King Williams Town (Destination) ecbrcchd051(3100BC31009P10046029)From authorized Lady Frere Rank, along R396 to Queenstown, along N6 to Stutterheim, along R346 to authorized King Williams Town Rank and return.
- 7.1.1.7. Lady Frere (Origin), East London (Destination) ecbrcchd052(3100BC31004U10046030)From authorized Lady Frere Rank, along R396 to Queenstown, along N6, join Northeast Expressway to authorized East London Rank and return.
- 7.1.1.8. Lady Frere (Origin), Cala (Destination) ecbrcchd053(3100BC31002G10046031)From authorized Lady Frere Rank, along R396 to Cala Rank and return.
- 7.1.1.9. Lady Frere (Origin), Umtata (Destination) ecbrcchd054(3100BC3100LI10046032)From authorized Lady Frere Rank, along R396, join unmarked gravel road to R61 via Cofimvaba to authorized Umtata Rank and return.
- 7.1.1.1 Lady Frere (Origin), Sterkspruit (Destination) ecbrcchd055(3100BC3100K110046033)From authorized Lady Frere Rank, along R396 to Elliot, along R58 via Barkly East, join R392 to authorized Sterkspruit Rank and return.
- 7.1.1.1 Lady Frere (Origin), Port Elizabeth (Destination) ecbrcchd056(3100BC3100NP10046034)From authorized Lady Frere Rank, along R396 to Queenstown, along N6 via Stutterheim, join R346 to King Williams Town, along N2 via Grahamstown to authorized Port Elizabeth Rank and return.
- 7.1.1.1 Lady Frere (Origin), George (Destination) ecbrcchd057(3100BC41006410046035)From authorized Lady Frere Rank, along R396 to Queenstown, along N6 via Stutterheim, join R346 to King Williams Town, along N2 via Grahamstown, Port Elizabeth and Knysna to authorized George Rank and return.
- 7.1.1.1 Lady Frere (Origin), Mosselbay (Destination) ecbrcchd058(3100BC4100EE10046036)From authorized Lady Frere Rank, along R396 to Queenstown, along N6 via Stutterheim, join R346 to King Williams Town, along N2 via Port Elizabeth and George to authorized Mosselbay Rank and return.
- 7.1.1.1 Lady Frere (Origin), Paarl (Destination) ecbrcchd059(3100BC4100GH10046037)From authorized Lady Frere Rank, along R396 to Queenstown, along R61 via Cradock, join N9 to Aberdeen, along R61 to Beaufort West, along N1 via Laingsburg to authorized Paarl Rank and return.
- 7.1.1.1 Lady Frere (Origin), Cape Town CBD (City of Cape Town) (Destination) ecbrcchd060(3100BC4209SS10046038)From authorized Lady Frere Rank, along R396 to Queenstown, along N6 via Stutterheim, join R346 to King Williams Town, along N2 via Port Elizabeth, Mosselbay and Somerset West to authorized Cape Town Rank and return.

- 7.1.1.1 Lady Frere (Origin), Cape Town CBD (City of Cape Town) (Destination) ecbrcchd061(3100BC4209SS10046039)From authorized Lady Frere Rank, along R396 to Queenstown, along R61 via Cradock, join N9 to Aberdeen, along R61 to Beaufort West, along N1 via Laingsburg and Paarl to authorized Cape Town Rank and return.
- 7.1.1.1 Lady Frere (Origin), Welkom (Destination) ecbrcchd062(3100BC7100MF10046040)From authorized Lady Frere Rank, along R396 to Elliot, along R58 via Barkley East to Aliwal North, along N6 to Bloemfontein, along R30 via Theunissen to authorized Welkom Rank and return.
- 7.1.1.1 Lady Frere (Origin), Johannesburg Other (Johannesburg South) (Destination) ecbrcchd063(3100BC12059J10046041)From authorized Lady Frere Rank, along R396 to Elliot, along R58 via Barkley East to Aliwal North, along N6, join N1 bypassing Bloemfontein via Kroonstad and Vanderbijlpark to authorized Johannesburg Rank and return.
- 7.1.1.1 Lady Frere (Origin), Johannesburg Other (Johannesburg South) (Destination) ecbrcchd064(3100BC12059J10046042)From authorized Lady Frere Rank, along R396 to Elliot, along R58 via Barkley
 East to Aliwal North, along N6 to Bloemfontein, along R30 via Theunissen and Orkney to Klerksdorp, along N12 via
 Potchefstroom to authorized Johannesburg Rank and return.
- 7.1.1.2 Lady Frere (Origin), Durban Metro (Destination) ecbrcchd065(3100BC21004R10046043)From authorized Lady Frere Rank, along unmarked gravel road, along R61 via Cofimvaba to Umtata, along N2 via Port Shepstone to authorized Durban Rank and return
- 7.1.1.2 Lady Frere (Origin), Musina Rural (Destination) ecbrcchd0650(3100BC5100EP10199027)From Lady Frere Taxi Rank join R396 via Queenstown, join N6 via Jamestown, Aliwal North, Rouxville, Smithfield, Reddersburg, Bloemfontein, or join N8 via Kimberley, join N1 via Ventersburg, Kroonstad, or join R26 via Zastron, Wepener, join R702 vis Dewetsdorp, or join R26 via Hobhouse, Tweespruit, join R707 via Senekal, Petrustein, Helbron, Vereeniging, Meyerton, Alberton, Germiston, Boksburg, Benoni, Brakpan, Springs, Kempton Park, Tembisa, Sandton, Randburg, Krugersdorp, Randfontein, Johannesburg, Soweto, Westonaria, Carletonville, Rustenburg, or join R30 via Virginia, Welkom, Odendaalrus, Bothaville, Orkney, Stilfontein, Kleksdorp, Potchestroom, Sasolburg, Sebokeng, Vandebilpark, Lichtenburg, Swartruggens, Pretoria, or join R26 via Hobhouse, Lady Brand, Ficksburg, Fourisburg, Bethlehem, Harrismith, Vrede, Standerton, Ermelo, join N17 via Bethal, Secunda, Middelburg, join N4 via Komatipoort, or join R392 via Dordrecht, Indwe, Cala, join R56 via Elliot, Ugie, Maclear, Mount Fletcher, Matatiele, Kokstad, or join R61 via Cofimvaba, Engcobo, or join R409 via Tsomo, join N2 via Butterworth, Idutywa, Umtata, Tsolo, Qumbu, Kokstad, join R56 via Umzimkulu, Harding, Port Shepstone, Richmond, Durban, Richards Bay, Howick, Escourt, Ladysmith, or via Marikana, Britz, Garankuwa, Mabopane, Themba, Warmbath, Madimolle, Polokwane, Mokopane to Musina and return either way
- 7.1.1.2 Lady Frere Taxi Rank (Origin), Cape Town Taxi Rank(Cape Town) (Destination) ecbrcchd0651(30014K4000WB10199034)From Lady Frere Taxi Rank join R396 via Queenstown, join R61 via Tarkastad, Cradock, join N9 via GraafF-Reinet, Aberdeen, or join N6 via Cartcath, Stuttereim, King William's Town, Bisho, East London, join R72 via Port Alfred, Alexandria, or join R61 via Beafort West, join N1 via Lainsburg, Worcester, Wellington, Paarl, Durbanville, Bellville, Milnerton, Kraaifontein, Kuilsriver, Stellenbosch, or join R67 via Whittlesea, Fort Beaufort, Grahamstown, join N2 via Port Elizabeth, Humansdorp, Plettenberg Bay, Knysna, Wilderness, George, Mosselbay, Riversdale, Heidelberg, Swellendam, join R60 via Montagu, or join R318 via Ashton, Villiersdorp, Join N2 via Caledon, Cansbaai, Hermanus, Grabouw, Somerset West, Strand, or join R397 via Molteno, Burgersdorp, Bethulie, join R56 via Stynsburg, Middelburg, Hanover, De Aar, Britstown, Upington, Springbok, Malmersbury, Houtbay, Simonstown, or join N9 via Arbedeen, Willowmore, Uniondale, Join N12 via Oudshoorn, Join R62 via Ladysmith or via Ceres, Wellington, Boland Areas, Khayelitsha, Nyanga, Phillipi, Langa to Cape Town and return either way.
- 7.1.1.2 Lady Frere AA (Lady Frere) (Origin), Lady Frere Taxi Rank (Destination) ecbrcchd0652(3201IO30014K00199035)From Percy, Trust, Hala No. 1 Hala No. 2 or join Secondary Road towards Indwe or unmarked gravel road via Maqashu, Ezingqolweni, Lower Ndonga, Seplan, Lubisi, Askeaton, or from Ngcuka, Ngqoko, Bengu, Lanti, Mbinzana, Luqolo, Rwantsana, Tshatshu, Nkolonga, Sikhwanqeni, Nqiningana, Bolotwa, Mpotulo, Xonxa, Kundulu, Gqebenya, Matyantya, Macibini, Mckaysnek, Dubeni, Mtsheko, or from Cacadu, Mount Arthur, Makapusi, Jojweni, Vaalbank, Zingquthu, Swartwater, Qoqodala, Tsembeyi, Buffeldorrens, Mgqukhwebe, Bankies, Mhlanga, Macubeni, Guba, Maqubela, Greyspan, Cumakala, Ngqanda to Lady Frere and return either way.

1) AOECCHLB10975 2) I.T MZAIFANI 6710165338086

4) not available New OL

6)

3) 1087 PHELANDABA, MOLTENO, MOLTENO, 5500 Molteno

5) 1 x 13 (Seating)

- 7.1.) Proposed List of Routes
- 7.1.1.) Minibus taxi-type service
- 7.1.1.1. Molteno (Origin), East London (Destination) ecbrcchd097(3100E531004U10046084)From Molteno Rank, along R56, join R397 via Sterkstroom, along N6 via Queenstown and Stutterheim, join Northeast Expressway to authorized East London Rank and return.
- 7.1.1.2. Molteno (Origin), East London (Destination) ecbrcchd096(3100E531004U10046083)From Molteno Rank, along R56, join R397 via Sterkstroom, along N6 to Queenstown, along R61, join R67 to Fort Beaufort, along R63 to King Williams Town Rank, along N2 authorized East London Rank and return.
- 7.1.1.3. Molteno (Origin), Mdantsane (East London) (Destination) ecbrcchd095(3100E53204IW10046082)From Molteno Rank, along R56, join R397 via Sterkstroom, along N6 to Stutterheim, along R346 to King Williams Town Rank, along N2 to Fort Jackson turn-off, along Mdantsane Access Road to authorized Mdantsane Rank and return.
- 7.1.1.4. Molteno (Origin), King Williams Town (Destination) ecbrcchd094(3100E531009P10046081)From Molteno Rank, along R56, join R397 via Sterkstroom, along N6 to Stutterheim, along R346 to authorized King Williams Town Rank and return.
- 7.1.1.5. Molteno (Origin), Durban Metro (Destination) ecbrcchd093(3100E521004R10046080)From Molteno Rank, along R56 via Dordrecht, along R396 via Maclear and Tsolo, join N2 via Mount Frere, join R56 via Umzimkulu to Pietermaritzburg, along N3 to authorized Durban Rank and return.
- 7.1.1.6. Molteno (Origin), Matatiele (Destination) ecbrcchd092(3100E52100D510046079)From Molteno Rank, along R56 via Dordrecht, along R396 via Maclear and Tsolo, join N2, along R56 via Kokstad to Matatiele Rank and return.
- 7.1.1.7. Molteno (Origin), Matatiele (Destination) ecbrcchd091(3100E52100D510046078)From Molteno Rank, along R56 via Dordrecht and Elliot to Matatiele Rank and return.
- 7.1.1.8. Molteno (Origin), Umtata (Destination) ecbrcchd090(3100E53100LI10046077)From Molteno Rank, along R56, along R397 via Sterkstroom, join N6 via Queenstown, join R61 via Engcobo to authorized Umtata Rank and return.
- 7.1.1.9. Molteno (Origin), Johannesburg Other (Johannesburg South) (Destination) ecbrcchd089(3100E512059J10046076)From Molteno Rank, along R397 to Burgersdorp, along R58 to Aliwal North, along N6 via Rouxville, join N1 bypassing Bloemfontein via Kroonstad and the Kroonvaal Toll Gate to authorized Johannesburg Rank and return.
- Molteno (Origin), Rustenburg (Destination) ecbrcchd088(3100E56100IN10046075)From Molteno Rank, along R397 to Burgersdorp, along R58 to Aliwal North, along N6 via Rouxville to Bloemfontein, along R30 via Welkom and Klerksdorp and Ventersdorp to authorized Rustenburg Rank and return.
- 7.1.1.1 Molteno (Origin), Welkom (Destination) ecbrcchd087(3100E57100MF10046074)From Molteno Rank, along R397 to Burgersdorp, along R58 to Aliwal North, along N6 via Rouxville to Bloemfontein, along R30 via Virginia to authorized Welkom Rank and return.
- Molteno (Origin), Kimberley (Destination) ecbrcchd086(3100E591009M10046073)From Molteno Rank, along R397 to Burgersdorp, along R58 to Aliwal North, along N6 via Rouxville to Bloemfontein, join R48 to authorized Kimberley Rank and return.
- 7.1.1.1 Molteno (Origin), Bloemfontein (Destination) ecbrcchd085(3100E571001G10046072)From Molteno Rank, along R397 to Burgersdorp, along R58 to Aliwal North, along N6 via Rouxville to authorized Bloemfontein Rank and return.
- 7.1.1.1 Molteno (Origin), Saldanha Bay Rural (Destination) ecbrcchd084(3100E54100IT10046071)From Molteno Rank, along R56, R397 via Sterkstroom, along N6 to Queenstown, along R61 via Cradock, along N9, join R398 via Middelburg, join N1 via Beaufort West to Paarl, join R44 via Wellington, along R46 and R45 via Malmesbury, join R27 to Saldanah Bay Rank and return.
- Molteno (Origin), Cape Town CBD (City of Cape Town) (Destination) ecbrcchd083(3100E54209SS10046070)From Molteno Rank, along R56, join N9 via Graaff Reinet to Aberdeen, along R61 to Beaufort West, join N1 via Laingsburg and Paarl to authorized Cape Town Rank and return.
- 7.1.1.1 Molteno (Origin), Mosselbay (Destination) ecbrcchd082(3100E54100EE10046069)From Molteno Rank, along R56 via Stevnsburg, along N9 via Graaff Reinet, join N12 to George, along N2 to authorized Mossel Bay Rank and return.
- Molteno (Origin), George (Destination) ecbrcchd081(3100E541006410046068)From Molteno Rank, along R56 via Steynsburg, along N9 via Graaff Reinet, join N12 to authorized George Rank and return.

- 7.1.1.1 Molteno (Origin), Plettenberg Bay Rural (Destination) ecbrcchd080(3100E54100H710046066)From Molteno Rank, along R56, join R397 via Sterkstroom, along N6 to Queenstown, along R61, join R67 via Fort Beaufort, join N2 via Port Elizabeth, join R340 to authorized Plettenberg Bay Rank and return.
- 7.1.1.1 Molteno (Origin), Port Elizabeth (Destination) ecbrcchd079(3100E53100NP10046062)From Molteno Rank, along R56 via Steynsburg, join R390 via Hofmeyr to Cradock, along N10 via Paterson, along N2 to authorized Port Elizabeth Rank and return.
- 7.1.1.2 Molteno (Origin), Grahamstown (Destination) ecbrcchd078(3100E531006E10046061)From Molteno Rank, along R56, join R397 via Sterkstroom, along N6 to Queenstown, along R61, join R67 via Fort Beaufort, join N2 to authorized Grahamstown Rank and return.
- 7.1.1.2 Molteno (Origin), Sterkspruit (Destination) ecbrcchd077(3100E53100K110046060)From Molteno Rank, along R56, join N6 to Aliwal North, along R58, join R392 to authorized Sterkspruit Rank and return.
- 7.1.1.2 Molteno (Origin), Whittlesea/Sada (Destination) ecbrcchd076(3100E53100MO10046059)From Molteno Rank, along R56, join R397 via Sterkstroom, along R61, join R67 to Whittlesea Rank and return.
- 7.1.1.2 Molteno (Origin), Queenstown (Destination) ecbrcchd075(3100E53100HT10046058)From Molteno Rank, along R56, join R397 via Sterkstroom, along N6 to authorized Queenstown Rank and return.
- 7.1.1.2 Molteno (Origin), Molteno (Destination) ecbrcchd074(3100E53100E500046056)From Molteno Rank to Nomonde (Mdantsane Section), Nkululeko, Old Township, Chris Hani, Phumlani, Khayamnandi, Phelandaba, "J" Section, "E" Section, "B" Section, Dennekruin and Graham Street and return.
- 7.1.1.2 Molteno (Origin), Molteno (Destination) ecbrcchd073(3100E53100E500046055)From Molteno Rank/Railway Station to any point within the magisterial district of Molteno and return.

1) AOECCHLB10990 2) M Magcanya 7011285577086

0

4) not available New OL

6)

- 3) P O Box 73, Engcobo, Eastern Cape, 5460 United Engcobo Taxi Association
- 5) 1 x 21 (Seating)

- 7.1.) Proposed List of Routes
- 7.1.1.) Minibus taxi-type service
- 7.1.1.1. Engcobo (Origin), JOHANNESBURG PARK CITY MAIN TAXI RANK (Destination) ecbrcchd2442(31005D1001S010200559)From Engcobo via Elliot, Barkly East, Lady Grey, Sterkspruit, Zastron, Wepener, Hobhouse, Tweespruit, Verkeerdevlei, join N1 via Lady Brand, Clocolan, Wellington, Senekal, Heilbron, Sasolburg, Vereeniging, Natalspruit, Germiston, Voslorus, Daveyton, Witbank or via Indwe, Dordrecht, Jamestown, Aliwal North, Rouxville, Smithfield, Redersburg, Bloemfontein, join N1 via Wynburg, Ventersburg, Kroonstad, Pretoria, Polokwane, or via Brandfort, Theunissen, Welkom, Virginia, Orkney, Klerksdorp, Ventersdorp, Rustenburg, Northern, Thabazimbi, Liphalele, or via Parys, Fochville Carletonville to Johannesburg and return either way
- 7.1.1.2. Engcobo (Origin), Cape Town Taxi Rank(Cape Town) (Destination) ecbrcchd2441(31005D4000WB10200558)From Engcobo Taxi Rank via Tsomo, Cofimvaba, Queenstown, take R61 via Tarkastad, Cradock join Graaff-Reinet, Aberdeen, Bloemfontein, Leeu-Gamka, Laingsburg, Toiseriver, Worcester, Paarl take N6 via Cathcart, Stutterheim, King William's Town, East London, Port Alfred, Alexandria, or join R67 via Whittlesea, Fort Beaufort, Grahamstown, join N2 via Port Elizabeth, Humansdorp, Plettenberg bay, Knysna, Wilderness, George, Mosselbay, Riversdale, Heideberg, Swellendam via Montagu or join R72 via Durbanville, Bellville, Milnerton, Kraaifontein, Kuilsriver, Stellenbosch join N2 via Caledon, Campsbay, Grabouw, Somerset west, Strand or join R397 via Molteno, Burgersdorp, Bethuli, Steynsberg, Middleburg or join N9 via Willowmore, Uniondale join N12 via Oudtshoorn, join R62 via Ladysmith, via Ceres, Wellington, Boland area, Khayelitsha, Nyanga, Phillipi, Langa to Cape Town and return either way.
- 7.1.1.3. Engcobo (Origin), Durban Taxi Rank (Destination) ecbrcchd2440(31005D20018410200557)From Engcobo Taxi Rang towards Mqanduli via Idutywa, Port St Johns, Lusikisiki, Flagstaff, Bizana, Port Edward or via Bulwa, Underberg, Bethlehem, Villiers, Standerton or towards Umtata via Tsolo Qumbu, Mount Frere, Mount Ayliff, Kokstad, Umzimkulu, Ixopo, Pietermaritzburg or via Portshepston to Durban and return either way.
- 7.1.1.4. Engcobo (Origin), Kokstad (Destination) ecbrcchd238(31005D21009Z10047010)Passengers and their personal effects from Ngcobo join R61 to Umthatha join N2 to Tsolo, Qumbu, Mt'Frere, Mt' Ayliff, Kokstad, Mgababa and return
- 7.1.1.5. Engcobo (Origin), Paarl (Destination) ecbrcchd239(31005D4100GH10047011)From Ngcobo taxi rank join R61 to Tsomo, Cofimvaba, Queenstown, Tarkatad, Cradock, Graafreinet, Arbedeen, Beaufort West, Lynsburg, Toiseriver, Wocester, Paarl and return
- 7.1.1.6. Engcobo (Origin), Cape Town CBD (City of Cape Town) (Destination) ecbrcchd240(31005D4209SS10047012)From

- Ngcobo taxi rank join R61 to Umthatha via Mqanduli, join N2 to Idutywa, Butterworth, East London, King Williams'town, Grahamstown, Port Elizabeth, Cape Town and return.
- 7.1.1.7. Engcobo (Origin), Bizana (Destination) ecbrcchd241(31005D31001F10047013)From Ngcobo taxi rank join R61 to Umthatha Lebode, Ngqeleni, Port St Johns, Flagstaff, Bizana and return
- 7.1.1.8. Engcobo (Origin), Pretoria (Destination) ecbrcchd242(31005D1100HM10047014)From Ngcobo taxi rank join N1 to Bloemfontein, Germiston, Johannesburg, Pretoria and return.
- 7.1.1.9. Engcobo (Origin), Pietermaritzburg (PMB/Msunduzi) (Destination) ecbrcchd243(31005D22068T10047015)From Ngcobo taxi rank join R61 to Umthatha join N2 to Umzimkhulu join R56 to Matatiele, Mt'Fletcher, Ixhopo, Richmond, Pietermaritzburg and return
- 7.1.1.1 Engcobo (Origin), Welkom (Via Point 1), Rustenburg (Via Point 2), Klerksdorp (Destination) ecbrcchd244(31005D61009S10047016)From Ngcobo taxi rank join R30 to Welkom, Rusternburg, Klerksdorp and return on the same route

1) AOECCHLB11075 2) XOLILE MICHAEL MAKHONZA 4 8503165851085

ASSOCIATION

4) not available New OL

5) 1 x 18 (Seating)

6)

Gazette Number: CHRIS HANI (20 Oct 2015)

3) P.O. BOX 347, TSOMO, TSOMO, 5400 TSOMO TAXI

- 7.1.) Proposed List of Routes
- 7.1.1.) Minibus taxi-type service
- 7.1.1.1 Tsomo (Origin), Tsomo (Destination) ecbrcchd200(3100L23100L200046220)From Tsomo Rank to Gqogqora or Ncora and return.
- 7.1.1.2. Tsomo (Origin), Cofimvaba (Destination) ecbrcchd201(3100L231003900046221)From Tsomo Rank, along T1, along R61 to Cofimvaba Rank and return.
- 7.1.1.3. Tsomo (Origin), Engcobo (Destination) ecbrcchd202(3100L231005D10046222)From Tsomo Rank, along T1, along R61 to Engcobo Rank and return.
- 7.1.1.4. Tsomo (Origin), Butterworth (Destination) ecbrcchd203(3100L231002F10046223)From Tsomo Rank, along T1, join N2 to Butterworth and return.
- 7.1.1.5. Tsomo (Origin), Kentani (Destination) ecbrcchd204(3100L231009G10046224)From Tsomo Rank, along T1, join N2 to Butterworth, along gravel road to Kentani and return.
- 7.1.1.6. Tsomo (Origin), Nqamakwe AA (Mnquma Rural) (Destination) ecbrcchd205(3100L23202OK10046226)From Tsomo Rank, along T1 to Nqamakwe and return.
- 7.1.1.7. Tsomo (Origin), East London (Destination) ecbrcchd206(3100L231004U10046227)From Tsomo Rank, along T1, along N2, join Northeast Expressway to authorized East London Rank and return.
- 7.1.1.8. Tsomo (Origin), Port Elizabeth (Destination) ecbrcchd207(3100L23100NP10046228)From Tsomo Rank, along T1, join N2 to Komga, along R63 to King Williams Town, join N2 to authorized Port Elizabeth Rank and return.
- 7.1.1.9. Tsomo (Origin), Cape Town CBD (City of Cape Town) (Destination) ecbrcchd208(3100L24209SS10046230)From Tsomo Rank, along T1, along R61, along N6 to Queenstown, along R61 via Cradock to N9, along N9 via Graaff-Reinet to Aberdeen, along R61 to Beaufort West, along N1 through Laingsburg and Paarl to authorized Cape Town Rank and return
- 7.1.1.1 Tsomo (Origin), Johannesburg Other (Johannesburg South) (Destination) ecbrcchd209(3100L212059J10046231)From Tsomo Rank, along T1, along R61, join N6 via Queenstown, join N1 bypassing Bloemfontein via Kroonstad to authorized Johannesburg Rank and return.
- 7.1.1.1 Tsomo (Origin), Durban Metro (Destination) ecbrcchd210(3100L221004R10046232)From Tsomo Rank, along T1, along R61 via Engcobo to Umtata, along N2 via Mount Frere and Port Shepstone to authorized Durban Rank and return.

1) AOECCHLB11075 2) Neliwe Fayindlala 6708280376080 8

3) Box 85, Whittlesea, Whittlesea, 5360 HEWU TAXI ASSOCIATION

4) not available New OL

5) 1 x 13 (Seating)

6)

- 7.1.) Proposed List of Routes
- 7.1.1.) Minibus taxi-type service
- 7.1.1.1. Whittlesea/Sada (Origin), Whittlesea/Sada (Destination) ecbrcchd011(3100MO3100MO00045989)From authorized Whittlesea Rank, along R67 to Lambo, McBride, Mkula, Kamastone, Didimana, Gonshini, Sada, Dyamala, Engojimi, Enbekweni, Qxton, Yonda, Zweledinga, Hakney, Muswa, Echibini and Eardley and return.
- 7.1.1.2. Whittlesea/Sada (Origin), Queenstown (Destination) ecbrcchd012(3100MO3100HT00045990)From authorized Whittlesea Rank, along R67, join R61 to authorized Queenstown Rank and return.
- 7.1.1.3. Whittlesea/Sada (Origin), King Williams Town (Destination) ecbrcchd013(3100MO31009P10045991)From authorized Whittlesea Rank, along R67, join R345 to Cathcart, along N6 to Stutterheim, along R346 to authorized King Williams Town Rank and return.
- 7.1.1.4. Whittlesea/Sada (Origin), King Williams Town (Destination) ecbrcchd014(3100MO31009P10045992)From authorized Whittlesea Rank, along R67 to Fort Beaufort, along R63 via Alice to authorized King Williams Town Rank and return.
- 7.1.1.5. Whittlesea/Sada (Origin), Johannesburg Other (Johannesburg South) (Destination) ecbrcchd015(3100MO12059J10045993)From authorized Whittlesea Rank, along R67, join R61 to Queenstown, along N6 via Aliwal North and Smithfield, join the N1 and bypass Bloemfontein, along N1 via Kroonstad and the Kroonval Toll Gate to authorized Johannesburg Rank and return.
- 7.1.1.6. Whittlesea/Sada (Origin), Port Elizabeth (Destination) ecbrcchd016(3100MO3100NP10045994)From authorized Whittlesea Rank, along R67 via Fort Beaufort, join N2 via Grahamstown to authorized Port Elizabeth Rank and return.
- 7.1.1.7. Whittlesea/Sada (Origin), Mosselbay (Destination) ecbrcchd017(3100MO4100EE10045995)From authorized Whittlesea Rank, along R67 via Fort Beaufort, join N2 via Grahamstown, Port Elizabeth and George to authorized Mosselbay Rank and return.
- 7.1.1.8. Whittlesea/Sada (Origin), Cape Town CBD (City of Cape Town) (Destination) ecbrcchd018(3100MO4209SS10045996)From authorized Whittlesea Rank, along R67 via Fort Beaufort, join N2 via Grahamstown, Port Elizabeth, Mosselbay and Somerset West to authorized Cape Town Rank and return.
- 7.1.1.9. Whittlesea/Sada (Origin), Cape Town CBD (City of Cape Town) (Destination) ecbrcchd019(3100MO4209SS10045997)From authorized Whittlesea Rank, along R67, join R61, along R61 via Cradock, join N9 to Aberdeen, along R61 to Beaufort West, along N1 via Laingsburg and Paarl to authorized Cape Town Rank and return.
- 7.1.1.1 Whittlesea (Hewu) (Origin), Rustenburg Taxi Rank(Rustenburg) (Destination) ecbrcchd0011(3001DS6000YJ10190050)From Whittlesea taxi rank to Rustenburg taking R67 towards Queenstown, via
 Queenstion along N6 towards Jamestown, via Jamestown, Alwal North, Rouxville, along R28 towards Wepenaar, via
 Wepenaar, Houbhouse, Ladybrandt, Ficksburg, Clocolan, Bethelehem, Waden, Frede, Standerton, Bethalie, Emerlo,
 Caroline, Nelspruit, Middleberg, Secunda, Witbank, Polokwana or along N6 via Smithfield, Reddersburg, Bloemfontein,
 join N1 towards Kroonstad via Brandford, Theunesson, Virginia, Welkom, Bothaville, Oddendaalsrust, Klerksdorp,
 Johannesburg, Pretoria, Orkney, Ventersdorp, Debby to Rustenburg and return either way on the same routes
- 7.1.1.1 Whittlesea (Hewu) (Origin), Cape Town Taxi Rank(Cape Town) (Destination) ecbrcchd0012(3001DS4000WB10190052)From Whittlesea to Cape Town along R67 via Queenstown, Sterkstroom, Molteno, Burgesdorp, Venterstad, Colesburg, Middleburg Cape, or along R61 via Tarkastad, Cradock, Graaf-Reinet, Aberdeen, Willowmore, George, Oudtshoorn, Uniondale, Mosselbay, Riversdale, Stellenbosch, Strand or Beaufort West, Wocerster, Robertson, Paarl, Belville, Khayelitsha, Phillipi, Nyanga, Langa to Cape Town and return either way on the same routes
- 7.1.1.1 Whittlesea (Hewu) (Origin), Durban Taxi Rank (Destination) ecbrcchd0021(3001DS20018410201389)From Whittlesea Taxi Rank join R66 via Queenstown, join R392 via Dordrecht, Maclear, Tsolo, join R61 via Cofimvaba, Engcobo, Umtata, Tsomo, Ngqamakwe, Ndabakazi, join N2 via Butterworth, Idutywa, Tsolo, Qumbu, Mount Frere, Mount Ayliff, Kokstad, join R56 via Umzimkhulu, Harding, Port Shepstone, Umzinto, Ixopo, Amanzimtoti, Isipingo, Umlazi, via Richmnond, Pietermaritzburg to Durban and return either way on the same route.
- 7.1.1.1 Whittlesea (Hewu) (Origin), MESSINA TAXI RANK (Destination) ecbrcchd0022(3001DS5001CQ10201391)From Whittlesea Taxi Rank join R67 via Queenstown, join N6 via Jamestown, Aliwal North, Rouxville, Smithfield, Reddersburg, Bloemfontein, join N1 via Ventersburg, Kroonstad, or join R26 via Zastron, Wepener, join R702 via Dewetsdorp, or via Bramfort, Theunissen, join R30 via Virginia, Welkom, Odendaalsrus, Bothaville, Orkney, Stifontein, Klerksdorp, Ventersdorp, Rustenburg, or via Potchefstroom, Sasolburg, Sebokeng, Vanderbylpark, Lichtenburg, Swartruggens, or take R26 via Hobhouse, Ladybrand, Fickburg, Foriesburg, Bethlehem, Harrismith, Vrede, Standerton, Ermelo, take N17 via Batplas, Barberton, Bethlal, Secunda, join R35 via Middelburg, Nelspruit, or join R26 via Hobhouse, Tweespruit, join R707 via Senekal, Petrustein, Helbron, Vereeniging, Meyerton, Alberton, Germiston, Boksburg, Benoni, Brakpan, Springs, Kempton Park, Tembisa, Sandton, Randburg, Krugersdorp, Roodepoort, Randfontein, Johannesburg, Soweto, Westonaria, Carletonville, Rustenburg, Marikana, Britz, Garankuwa, Mabopane, Themba, Wambath, Modimolle,

Polokwane, to Musina and return either way on the same route.

7.1.1.1 Whittlesea (Hewu) (Origin), Cape Town Taxi Rank(Cape Town) (Destination) - ecbrcchd0023(3001DS4000WB10201392)From Whittlesea Taxi Rank via Queenstown join R61 via Tarkastad, Cradock, join N9 via Graaff-Reinet, Aberdeen, turn right and join R61 via Beaufort West, join N1 via Laingsburg, Worcester, Wellington, Paarl, Durbanville, Milnerton, Kraaifontein, Kuilsriver, Stellenbosch, or via Fort Beaufort, Grahamstown, join N2 via Port Elizabeth, Humansdorp, Plettenbergbay, Knysna, Wilderness, George, Mosselbay, Riversdale, Heidelberg, Swellendam, join R318 via Montagu, Robertson, Ashton, Villersdorp, Caledon, join N2 via Cansbaai, Hermanus, Grabouw, Somerset West, Strand, Ceres, Wellington, Boland Areas, Khayelitsha, Nyanga, Phillipi, Langa, or join R397 via Molteno, Burgersdorp, Bethuli, join N1 via Richmond, Middleburg, join N10 via Hannover, join N1 via Richmond, De Aar, Beaufort West to Cape Town and return either way on the same route.

1) AOECCHLB11123 2) LN SONXI 6012105593080

3) P.O.BOX 507, WHITTLESEA, WHITTLESEA, 5360 WHITTLESEA UNCEDO SERVICE TAXI ASSOCIATION

4) not available New OL

5) 1 x 21 (Seating)

6)

- 7.1.) Proposed List of Routes
- 7.1.1.) Minibus taxi-type service
- 7.1.1.1. Whittlesea/Sada (Origin), Whittlesea/Sada (Destination) ecbrcchd215(3100MO3100MO00046238)From authorized Whittlesea Rank, along R67 to Sada and Ekuphumleni and return.
- 7.1.1.2. Whittlesea/Sada (Origin), Lady Frere (Destination) ecbrcchd216(3100MO3100BC10046239)From authorized Whittlesea Rank, along R67, join R61 to Queenstown, along R396 to authorized Lady Frere Rank and return.
- 7.1.1.3. Whittlesea/Sada (Origin), Butterworth (Destination) ecbrcchd217(3100MO31002F10046240)From authorized Whittlesea Rank, along R67, join R345 to Cathcart, along R351, join R61 via Tsomo and Nqamakwe, join N2 to authorized Butterworth Rank and return.
- 7.1.1.4. Whittlesea/Sada (Origin), East London (Destination) ecbrcchd218(3100MO31004U10046241)From authorized Whittlesea Rank, along R67, join R345 to Cathcart, along N6, join Northeast Expressway to authorized East London Rank and return.
- 7.1.1.5. Whittlesea/Sada (Origin), Fort Beaufort (Destination) ecbrcchd219(3100MO31005Q10046242)From authorized Whittlesea Rank, along R67 to authorized Fort Beaufort Rank and return.
- 7.1.1.6. Whittlesea/Sada (Origin), Grahamstown (Destination) ecbrcchd220(3100MO31006E10046243)From authorized Whittlesea Rank, along R67 via Fort Beaufort, join N2 to authorized Grahamstown Rank and return.
- 7.1.1.7. Whittlesea/Sada (Origin), George (Destination) ecbrcchd222(3100MO41006410046244)From authorized Whittlesea Rank, along R67, join R61 via Cradock, join N9, along N9 via Graaff Reinet and Uniondale, join N12, along N12 to authorized George Rank and return.
- 7.1.1.8. Whittlesea/Sada (Origin), George (Destination) ecbrcchd221(3100MO41006410046245)From authorized Whittlesea Rank, along R67 via Fort Beaufort, join N2 via Grahamstown, Port Elizabeth and Knysna to authorized George Rank and return.
- 7.1.1.9. Whittlesea/Sada (Origin), Cape Town CBD (City of Cape Town) (Destination) ecbrcchd223(3100MO4209SS10046246)From authorized Whittlesea Rank, along R67, join R61 via Cradock, join N9, along N9 via Graaff Reinet and Uniondale, join N12 towards George, join N2 towards Mosselbay, Somerset West to authorized Cape Town Rank ONLY off-loading on demarcated taxi stops WITHOUT loading and return the same route backwards.
- 7.1.1.1 Whittlesea/Sada (Origin), Umtata (Destination) ecbrcchd224(3100MO3100LI10046247)From authorized Whittlesea Rank, along R67, join R345 to Cathcart, join R351, along R61, join Tsomo Raod via Nqamakwe to Ndabakazi junction, join N2, join Tsomo Raod via Nqamakwe to Ndabakazi junction, join N2 via Butterworth to authorized Umtata Rank and return.
- 7.1.1.1 Whittlesea/Sada (Origin), Umtata (Destination) ecbrcchd225(3100MO3100LI10046248)From authorized Whittlesea Rank, along R67, join R345 to Cathcart, along R351, join R61 via Engcobo to authorized Umtata Rank and return.
- 7.1.1.1 Whittlesea/Sada (Origin), PARK CITY MAIN TAXI RANK (Johannesburg) (Destination) ecbrcch510(3100MO1000Z710138491)From authorized whittlesea rank along R67 join R61 towards Queenstown and join N6 towards James town, Alwal North, Rouxville,Smithfield, Reddersburg, bypass Bloemfontein join N1 towards Kroonstad to authorized rank in Johannesburg ONL off-loading WITHOUT loadind enroute and return the same rooute backwards

- 7.1.1.1 Whittlesea (Uncedo) (Origin), Queenstown Taxi Rank (Destination) ecbrccd511(30012K3100M000138503)From authorized Whittlesea rank joining R61 to authorized Queenstown rank off-loading and loading passengers on designated taxi stops enroute to the destination and return the same route backwards WITHOUT Loading enroute.
- 7.1.1.1 Whittlesea (Uncedo) (Origin), King Williams Town (Destination) ecbrccd512(3001DU31009P10138505)From authorized Whittlesea rank, along R67 join R345 towards Carthcart turn right and join N6 towards Stutterheim turn right and join R346 to authorized King William's Town rank ONLY off-loading passengers on demarcated taxi stops WITHOUT loading enroute to the destination and return the same route backwards
- 7.1.1.1 Whittlesea (Hewu) (Origin), Durban Taxi Rank (Destination) ecbrccd501(3001DS20018410201386)From Whittlesea Taxi Rank join R66 via Queenstown, join R392 via Dordrecht, Maclear, Tsolo, join N2, join R61 via Cofimvaba, Engcobo, Umtata, Tsomo, Ngqamakwe, Ndabakazi, join N2 via Butterworth, Idutywa, Tsolo, Qumbu, Mount Frere, Mount Ayliff, Kokstad, join R56 via UMzimkhulu, Harding, Port Shepstone, Umzinto, Ixopo, Amanzimtoti, Isipingo, Umlazi, via Richmond, Pietermaritzburg to Durban and return either way on the same routes.
- 7.1.1.1 Whittlesea (Hewu) (Origin), MESSINA TAXI RANK (Destination) ecbrccd502(3001DS5001CQ10201387)From Whittlesea Taxi Rank join R67 via Queenstown, join N6 via Jamestown, Aliwal North, Rouxville, Smithfield, Reddersburg, Bloemfontein, join N1 via Ventersburg, Kroonstad or join R26 via Zastron, Wepener, join R702 via Dewetsdorp, or via Branford, Theunissen, join R30 via Virginia, Welkom, Odendaalsrus, Bothaville, Orkney, Stilfontein, Klerksdorp, Ventersdorp, Rustenburg or via Potchefstroom, Sasolburg, Sebokeng, Vandebylpark, Lichtenburg, Swartruggens, or take R26 via Hobhouse, Ladybrand, Ficksburg, Fouriesburg, Bethlehem, Harrismith, Vrede, Standerton, Ermelo, take N17 via Batplas, Barberton, Bethal, Secunda, join R35 via Middelburg, Nelspruit, or join R26 via Hobhouse, Tweespruit, join R707 via Senekal, Petrustein, Helbron, Vereeniging, Meyerton, Alberton, Germiston, Boksburg, Benoni, Brakpan, Springs, Kempton Park, Tembisa, Sandton, Randburg, Krugersdorp, Roodepoort, Randfontein, Johannesburg, Soweto, Westonaria, Carletonville, Rustenburg, Marikana, Britz, Garankuwa, Mabopane, Themba, Wambath, Modimolle, Polokwane to Musina and return either way on the same route.
- 7.1.1.1 Whittlesea (Hewu) (Origin), Cape Town Taxi Rank(Cape Town) (Destination) ecbrccd503(3001DS4000WB10201388)From Whittlesea Taxi Rank via Queenstown join R61 via Tarkastad, Cradock, join N9 via Graaff-Reinet, Aberdeen, turn right and join R61 via Beaufort West, join N1 via Laingsburg, Worcester, Wellington, Paarl, Durbanville, Milnerton, Kraaifontein, Kuilsriver, Stellenbosch, or via Fort Beaufort, Grahamstown join N2 via Port Elizabeth, Humansdorp, Plettenbergbay, Knysna, Wilderness, George, Mosselbay, Riversdale, Heidelberg, Swellendam, join R318 via Montagu, Robertson, Ashton, Villersdorp, Caledon, join N2 via Cansbaai, Hermanus, Grabouw, Somerset West, Strand, Ceres, Wellington, Boland Areas, Khayelitsha, Nyanga, Phillipi, Langa or join R397 via Molteno, Burgersdorp, Bethuli, join N1 via Richmond, Middleburg join N10 via Hannover, join N1 via Richmond, De Aar, Beaufort West to Cape Town and return either way on the same route.
- 1) AOECCHLB11123 2) MICHAEL MVONTSHI 6010155939088 3) P.O. BOX 4, ENGCOBO, ENGCOBO, 5050 United Engcobo Taxi Association

4) not available New OL 5) 1 x 15 (Seating)

- 7.1.) Proposed List of Routes
- 7.1.1.) Minibus taxi-type service
- 7.1.1.1. Engcobo (Origin), Cape Town Taxi Rank(Cape Town) (Destination) ecbrcchd2441(31005D4000WB10200558)From Engcobo Taxi Rank via Tsomo, Cofimvaba, Queenstown, take R61 via Tarkastad, Cradock join Graaff-Reinet, Aberdeen, Bloemfontein, Leeu-Gamka, Laingsburg, Toiseriver, Worcester, Paarl take N6 via Cathcart, Stutterheim, King William's Town, East London, Port Alfred, Alexandria, or join R67 via Whittlesea, Fort Beaufort, Grahamstown, join N2 via Port Elizabeth, Humansdorp, Plettenberg bay, Knysna, Wilderness, George, Mosselbay, Riversdale, Heideberg, Swellendam via Montagu or join R72 via Durbanville, Bellville, Milnerton, Kraaifontein, Kuilsriver, Stellenbosch join N2 via Caledon, Campsbay, Grabouw, Somerset west, Strand or join R397 via Molteno, Burgersdorp, Bethuli, Steynsberg, Middleburg or join N9 via Willowmore, Uniondale join N12 via Oudtshoorn, join R62 via Ladysmith, via Ceres, Wellington, Boland area, Khayelitsha, Nyanga, Phillipi, Langa to Cape Town and return either way.
- 7.1.1.2. Engcobo (Origin), JOHANNESBURG PARK CITY MAIN TAXI RANK (Destination) ecbrcchd2442(31005D1001S010200559)From Engcobo via Elliot, Barkly East, Lady Grey, Sterkspruit, Zastron, Wepener, Hobhouse, Tweespruit, Verkeerdevlei, join N1 via Lady Brand, Clocolan, Wellington, Senekal, Heilbron, Sasolburg, Vereeniging, Natalspruit, Germiston, Voslorus, Daveyton, Witbank or via Indwe, Dordrecht, Jamestown, Aliwal North, Rouxville, Smithfield, Redersburg, Bloemfontein, join N1 via Wynburg, Ventersburg, Kroonstad, Pretoria, Polokwane, or via Brandfort, Theunissen, Welkom, Virginia, Orkney, Klerksdorp, Ventersdorp, Rustenburg, Northern, Thabazimbi, Liphalele, or via Parys, Fochville Carletonville to Johannesburg and return either way
- 7.1.1.3. Engcobo (Origin), Durban Taxi Rank (Destination) ecbrcchd2440(31005D20018410200557)From Engcobo Taxi Rang towards Mqanduli via Idutywa, Port St Johns, Lusikisiki, Flagstaff, Bizana, Port Edward or via Bulwa, Underberg, Bethlehem, Villiers, Standerton or towards Umtata via Tsolo Qumbu, Mount Frere, Mount Ayliff, Kokstad, Umzimkulu, Ixopo, Pietermaritzburg or via Portshepston to Durban and return either way.

- 7.1.1.4. Engcobo (Origin), Kokstad (Destination) ecbrcchd238(31005D21009Z10047010)Passengers and their personal effects from Ngcobo join R61 to Umthatha join N2 to Tsolo, Qumbu, Mt'Frere, Mt' Ayliff, Kokstad, Mgababa and return
- 7.1.1.5. Engcobo (Origin), Paarl (Destination) ecbrcchd239(31005D4100GH10047011)From Ngcobo taxi rank join R61 to Tsomo, Cofimvaba, Queenstown, Tarkatad, Cradock, Graafreinet, Arbedeen, Beaufort West, Lynsburg, Toiseriver, Wocester, Paarl and return
- 7.1.1.6. Engcobo (Origin), Cape Town CBD (City of Cape Town) (Destination) ecbrcchd240(31005D4209SS10047012)From Ngcobo taxi rank join R61 to Umthatha via Mqanduli, join N2 to Idutywa, Butterworth, East London, King Williams'town, Grahamstown, Port Elizabeth, Cape Town and return.
- 7.1.1.7. Engcobo (Origin), Bizana (Destination) ecbrcchd241(31005D31001F10047013)From Ngcobo taxi rank join R61 to Umthatha Lebode, Ngqeleni, Port St Johns, Flagstaff, Bizana and return
- 7.1.1.8. Engcobo (Origin), Pretoria (Destination) ecbrcchd242(31005D1100HM10047014)From Ngcobo taxi rank join N1 to Bloemfontein, Germiston, Johannesburg, Pretoria and return.
- 7.1.1.9. Engcobo (Origin), Pietermaritzburg (PMB/Msunduzi) (Destination) ecbrcchd243(31005D22068T10047015)From Ngcobo taxi rank join R61 to Umthatha join N2 to Umzimkhulu join R56 to Matatiele, Mt'Fletcher, Ixhopo, Richmond, Pietermaritzburg and return
- 7.1.1.1 Engcobo (Origin), Welkom (Via Point 1), Rustenburg (Via Point 2), Klerksdorp (Destination) ecbrcchd244(31005D61009S10047016)From Ngcobo taxi rank join R30 to Welkom, Rusternburg, Klerksdorp and return on the same route
- 1) AOECCHLB11124 2) MM MAGADLA 5604065979084

3) 30 ROSS STREET, WHITTLESEA, WHITTLESEA, 5360 WHITTLESEA UNCEDO SERVICE TAXI ASSOCIATION

4) not available New OL

5) 1 x 15 (Seating)

6)

- 7.1.) Proposed List of Routes
- 7.1.1.) Minibus taxi-type service
- 7.1.1.1. Whittlesea/Sada (Origin), Whittlesea/Sada (Destination) ecbrcchd215(3100MO3100MO00046238)From authorized Whittlesea Rank, along R67 to Sada and Ekuphumleni and return.
- 7.1.1.2. Whittlesea/Sada (Origin), Lady Frere (Destination) ecbrcchd216(3100MO3100BC10046239)From authorized Whittlesea Rank, along R67, join R61 to Queenstown, along R396 to authorized Lady Frere Rank and return.
- 7.1.1.3. Whittlesea/Sada (Origin), Butterworth (Destination) ecbrcchd217(3100MO31002F10046240)From authorized Whittlesea Rank, along R67, join R345 to Cathcart, along R351, join R61 via Tsomo and Nqamakwe, join N2 to authorized Butterworth Rank and return.
- 7.1.1.4. Whittlesea/Sada (Origin), East London (Destination) ecbrcchd218(3100MO31004U10046241)From authorized Whittlesea Rank, along R67, join R345 to Cathcart, along N6, join Northeast Expressway to authorized East London Rank and return.
- 7.1.1.5. Whittlesea/Sada (Origin), Fort Beaufort (Destination) ecbrcchd219(3100MO31005Q10046242)From authorized Whittlesea Rank, along R67 to authorized Fort Beaufort Rank and return.
- 7.1.1.6. Whittlesea/Sada (Origin), Grahamstown (Destination) ecbrcchd220(3100MO31006E10046243)From authorized Whittlesea Rank, along R67 via Fort Beaufort, join N2 to authorized Grahamstown Rank and return.
- 7.1.1.7. Whittlesea/Sada (Origin), George (Destination) ecbrcchd222(3100MO41006410046244)From authorized Whittlesea Rank, along R67, join R61 via Cradock, join N9, along N9 via Graaff Reinet and Uniondale, join N12, along N12 to authorized George Rank and return.
- 7.1.1.8. Whittlesea/Sada (Origin), George (Destination) ecbrcchd221(3100MO41006410046245)From authorized Whittlesea Rank, along R67 via Fort Beaufort, join N2 via Grahamstown, Port Elizabeth and Knysna to authorized George Rank and return.
- 7.1.1.9. Whittlesea/Sada (Origin), Cape Town CBD (City of Cape Town) (Destination) ecbrcchd223(3100MO4209SS10046246)From authorized Whittlesea Rank, along R67, join R61 via Cradock, join N9, along N9 via Graaff Reinet and Uniondale, join N12 towards George, join N2 towards Mosselbay, Somerset West to authorized Cape Town Rank ONLY off-loading on demarcated taxi stops WITHOUT loading and return the same route backwards.

- 7.1.1.1 Whittlesea/Sada (Origin), Umtata (Destination) ecbrcchd224(3100MO3100LI10046247)From authorized Whittlesea Rank, along R67, join R345 to Cathcart, join R351, along R61, join Tsomo Raod via Nqamakwe to Ndabakazi junction, join N2, join Tsomo Raod via Nqamakwe to Ndabakazi junction, join N2 via Butterworth to authorized Umtata Rank and return.
- 7.1.1.1 Whittlesea/Sada (Origin), Umtata (Destination) ecbrcchd225(3100MO3100LI10046248)From authorized Whittlesea Rank, along R67, join R345 to Cathcart, along R351, join R61 via Engcobo to authorized Umtata Rank and return.
- 7.1.1.1 Whittlesea/Sada (Origin), PARK CITY MAIN TAXI RANK (Johannesburg) (Destination) ecbrcch510(3100MO1000Z710138491)From authorized whittlesea rank along R67 join R61 towards Queenstown and join N6 towards James town, Alwal North, Rouxville,Smithfield, Reddersburg, bypass Bloemfontein join N1 towards Kroonstad to authorized rank in Johannesburg ONL off-loading WITHOUT loadind enroute and return the same rooute backwards
- 7.1.1.1 Whittlesea (Uncedo) (Origin), Queenstown Taxi Rank (Destination) ecbrccd511(30012K3100MO00138503)From authorized Whittlesea rank joining R61 to authorized Queenstown rank off-loading and loading passengers on designated taxi stops enroute to the destination and return the same route backwards WITHOUT Loading enroute.
- 7.1.1.1 Whittlesea (Uncedo) (Origin), King Williams Town (Destination) ecbrccd512(3001DU31009P10138505)From authorized Whittlesea rank, along R67 join R345 towards Carthcart turn right and join N6 towards Stutterheim turn right and join R346 to authorized King William's Town rank ONLY off-loading passengers on demarcated taxi stops WITHOUT loading enroute to the destination and return the same route backwards
- 7.1.1.1 Whittlesea (Hewu) (Origin), Durban Taxi Rank (Destination) ecbrccd501(3001DS20018410201386)From Whittlesea Taxi Rank join R66 via Queenstown, join R392 via Dordrecht, Maclear, Tsolo, join N2, join R61 via Cofimvaba, Engcobo, Umtata, Tsomo, Ngqamakwe, Ndabakazi, join N2 via Butterworth, Idutywa, Tsolo, Qumbu, Mount Frere, Mount Ayliff, Kokstad, join R56 via UMzimkhulu, Harding, Port Shepstone, Umzinto, Ixopo, Amanzimtoti, Isipingo, Umlazi, via Richmond, Pietermaritzburg to Durban and return either way on the same routes.
- 7.1.1.1 Whittlesea (Hewu) (Origin), MESSINA TAXI RANK (Destination) ecbrccd502(3001DS5001CQ10201387)From Whittlesea Taxi Rank join R67 via Queenstown, join N6 via Jamestown, Aliwal North, Rouxville, Smithfield, Reddersburg, Bloemfontein, join N1 via Ventersburg, Kroonstad or join R26 via Zastron, Wepener, join R702 via Dewetsdorp, or via Branford, Theunissen, join R30 via Virginia, Welkom, Odendaalsrus, Bothaville, Orkney, Stilfontein, Klerksdorp, Ventersdorp, Rustenburg or via Potchefstroom, Sasolburg, Sebokeng, Vandebylpark, Lichtenburg, Swartruggens, or take R26 via Hobhouse, Ladybrand, Ficksburg, Fouriesburg, Bethlehem, Harrismith, Vrede, Standerton, Ermelo, take N17 via Batplas, Barberton, Bethal, Secunda, join R35 via Middelburg, Nelspruit, or join R26 via Hobhouse, Tweespruit, join R707 via Senekal, Petrustein, Helbron, Vereeniging, Meyerton, Alberton, Germiston, Boksburg, Benoni, Brakpan, Springs, Kempton Park, Tembisa, Sandton, Randburg, Krugersdorp, Roodepoort, Randfontein, Johannesburg, Soweto, Westonaria, Carletonville, Rustenburg, Marikana, Britz, Garankuwa, Mabopane, Themba, Wambath, Modimolle, Polokwane to Musina and return either way on the same route.
- 7.1.1.1 Whittlesea (Hewu) (Origin), Cape Town Taxi Rank(Cape Town) (Destination) ecbrccd503(3001DS4000WB10201388)From Whittlesea Taxi Rank via Queenstown join R61 via Tarkastad, Cradock, join N9 via Graaff-Reinet, Aberdeen, turn right and join R61 via Beaufort West, join N1 via Laingsburg, Worcester, Wellington, Paarl, Durbanville, Milnerton, Kraaifontein, Kuilsriver, Stellenbosch, or via Fort Beaufort, Grahamstown join N2 via Port Elizabeth, Humansdorp, Plettenbergbay, Knysna, Wilderness, George, Mosselbay, Riversdale, Heidelberg, Swellendam, join R318 via Montagu, Robertson, Ashton, Villersdorp, Caledon, join N2 via Cansbaai, Hermanus, Grabouw, Somerset West, Strand, Ceres, Wellington, Boland Areas, Khayelitsha, Nyanga, Phillipi, Langa or join R397 via Molteno, Burgersdorp, Bethuli, join N1 via Richmond, Middleburg join N10 via Hannover, join N1 via Richmond, De Aar, Beaufort West to Cape Town and return either way on the same route.

1) AOECCHLB11126 2) D Z NTULO 5411255196085

4) not available New OL

3) P.O BOX 670, QUEENSTOWN, QUEENSTOWN, 5320 MACHIBINI-ILINGE TAXI ORGANISATION

5) 1 x 15 (Seating)

Gazette Number: CHRIS HANI (20 Oct 2015)

7.1.) Proposed List of Routes

6)

7.1.1.) Minibus taxi-type service

7.1.1.1. Machibini (Origin), Messina (Destination) - ecbrochd0722(3001DR5100DI10209172)From Machibini taking DR08571 and join N6/R61 via Queenstown, Jamestown, Aliwal North, Rouxville, Smithfield, Reddersberg, via Mangaung, Bloemfontein, join N1 via Kroonstad, Viljoenskroon, Vanderbijlpark, Vereeniging, Sharpville, Sebokeng, Evaton, Helderberg, Nigel, Devos, Alberton, Carletonville, Germiston, Springs, Benoni, Delmas, Johannesburg, join M1 via Soweto, Roodeport, Randfontein, Randburg, Krufersdorp, Britz, Mahikeng, Marikana, Rustenburg, Notham, or join R41 via Lady Frere, Cala join R56 via Elliot, turn left near Spar and join R58 via Barkley East, Lady Grey, Aliwal North, or join R41 and turn right and join R56 towards Dordrecht, Indwe, Elliot, or from R58 turn right towards Herschel, via Sterkspruit, Zastron, or join R30 cia Ventersdorp, Coligny, Koster, Lichtenburg, Bakerville, Mafikeng, Notham, Gambly, Marikana, via Rustenburg,

Makgolwaneng, Thabazimbi, Modintle, or join R21 via Kempton Park, Tembisa, Pretoria, Ga-Rankuwa, Mabopane, Soshanguve, Marokolng, Temba, Bela-Bela, Morgophong, Mokopane, Seshego, Tzaneen, Duivelskloof, Soekmekaar, or via Brandfort, Theunissen, Virginia, Welkom, Oendalsrus, Alanridge, Vredfort, Parys, Vierfontein, Orkney, Klerksdorp, Stilfontein, Potchefstroom, Delmas, Ogies, Westonoria, Orange Farm, Johannesburg, join N1 via Polokwana, Makhado, Thohoyandou or join Road towards Thaba Nchu, via Botshabelo, or join join R26 via Zastron, Wepenaar, join R701 via Hobhouse, Ladybrandt, Chlokolan, Ficksburg, Fourisburg, Clarens, Kestel, Bethelehem, Waden, Reitz, Cornelia, Villiers, Standerton, Morgenza, Emerlo, Bethal, Hendriena, Stoffberg, Globlersdal, Malherble's Halt, Roedlan, Zebediela, Tzaneen, Duivelskloof, Soekmekaar, Makhado, Thohoyandou to Messina, drop off and pick up and return either way on the same route.

- 7.1.1.2. Machibini (Origin), Cape Town Taxi Rank(Cape Town) (Destination) ecbrochd0723(3001DR4000WB10209173)From Machibini taking DR08571 join N6/R61 via Queenstown, via King William's Town, Peddie, Grahamstown, Port Elizabeth, Jeffrey's Bay, Humansdorp, Storms River, Plettenberg Bay, Knysna, Wilderness, George, Mossel Bay, Riversdale, Herdelberg, Swellendam, via Montagu, Robertson, Ashton, Villiersdorp, Gransbaai, Macassar, via Khayelitsha, Phillipi, (Joe Gqabi Rank), via Nyanga Rank, drop off, Gugulethu, Langa Rank drop off or from R61 join R67 towards Whittlesea via Fort Beaufort, Adelaide, Bedford, Cookhouse, Somerset East, join N9 via Abardeen, Graaff-Reinet, Beaufort West, Laingsburg, Worcester, Paarl, Belville, Kuilsrivier, Mfuleni, Delft, Khayelitsha, Phillipi, Nyanga, Gufulethu, Langa or join R61 via Queenstown, Tarkastad, Cradock, join N1 via Graaff-Reinet or join N6 towards Jamestown, turn left and join R397 via Sterkstroom, Molteno, Burgersdorp, Bethulie, join R56 via Steynsburg, Middleburg, join N10 via Hanover, De Aar, Britstown, Priska, Upington, join N14 via Springbok, join N7 via Malmesbury, Danoon, Tygerburg, Milnerton, Houtbay, Simonstown to Cape Town Taxi Rank, drop off and pick up and return either way on the same route.
- 7.1.1.3. Machibini (Origin), Durban Taxi Rank (Destination) ecbrochd0724(3001DR20018410209174)From Machibini taking DR08571 join R61 via Cofimvaba, Ngcobo or via Tsomo, Ngqamakhwe, via Butterworth, Idutywa, Mthatha, Tsolo, Qumbu, Mount Frere, Mount Ayliff, Kokstad, Harding, Portshepstone, Scotburough, Umgababa, Manzimtoti, Cleremont, Umlazi or join R61 Mthatha, via Port St Johns, Lusikisiki, Flagstaff, Bizana, Margate, Port Shepstone or join R54 from Kokstad via Mzimkhulu, Ixopo, Richmond, Pietermaritzburg, join N3 via Pinetown or join R41 via Lady Frere, Cala join R56 via Elliot, Ugie, Maclear, Mount Fletcher, Matatiele, Kokstad, Harding, Port Shepstone, Scotburough, Umgababa, Manzimtoti, Cleremont, Umlazi to Durban Taxi Rank, drop off and pick up and return either way on the same route.
- 7.1.1.4. Machibini (Origin), Queenstown (Destination) ecbrcochd0725(3001DR3100HT00209175)From Machibini, Mamfeneni, Mampondweni, Kopisi, Strongyard, Fransbury, Mtebele, Tyutyutyu taking DR08571, via Ilinge, join R61 to Queenstown drop off and pick up and return on the same route.
- 7.1.1.5. Machibini (Origin), Lady Frere (Destination) ecbrochd0726(3001DR3100BC10209176)From Machibini, Mamfeneni, Mampondweni, Kopisi, Strongyard, Fransbury, Mtebele, Tyutyutyu, taking DR08571 join R41 to Lady Frere, drop off and pick up and return on the same route.

1) AOECCHLB11127 2) ANDA HABANA 8011155649089

3) P. BOX 124, Molteno, Molteno, 5500

4) not available

New OL

5) 1 x 13 (Seating)

4) Hot available

Gazette Number: CHRIS HANI (20 Oct 2015)

- 7.1.) Proposed List of Routes
- 7.1.1.) Charter service
- 7.1.1.1. Molteno (Origin), Molteno (Destination) ecbrcchdchar031(3100E53100E500195607)The conveyence of persons and their personal effects on pre-arranged trips from Molteno to points within RSA to points within RSA and return, subject to specified conditions.

1) AOECCHLB11127 2) R. VUMAZONKE 7112060695083

3) 40 KAAP WEG, ALOEVALE, QUEENSTOWN, 5320 QUEENSTOWN UNCEDO TAXI ASSOCIATION

4) not available New OL

5) 1 x 15 (Seating)

6)

- 7.1.) Proposed List of Routes
- 7.1.1.) Minibus taxi-type service
- 7.1.1.1. Queenstown (Origin), Queenstown (Destination) ecbrcchd108(3100HT3100HT00046119)From authorized Queenstown Rank, along Victoria Road to Mlungisi and return.
- 7.1.1.2. Queenstown (Origin), Ilinge (Queenstown) (Destination) ecbrcchd109(3100HT320AGM00046120)From authorized Queenstown rank, along N6 to Lessyton, Ezibeleni and Ilinge and return.
- 7.1.1.3. Queenstown (Origin), Thornhill (Tsolwana Rural) (Destination) ecbrcchd110(3100HT3200IJ10046121)From authorized Queenstown Rank, along R61 to Thornhill Rank and return.

- 7.1.1.4. Queenstown (Origin), Whittlesea/Sada (Destination) ecbrcchd111(3100HT3100MO00046122)From authorized Queenstown Rank, along N6, join R67 to authorized Whittlesea Rank and return.
- 7.1.1.5. Queenstown (Origin), Cofimvaba (Destination) ecbrcchd112(3100HT31003910046123)From authorized Queenstown Rank, along N6, join R61 to Cofimvaba Rank and return.
- 7.1.1.6. Queenstown (Origin), Butterworth (Destination) ecbrcchd113(3100HT31002F10046124)From authorized Queenstown Rank, along N6, along R61, join Tsomo Raod via Nqamakwe to Ndabakazi junction, join N2 to authorized Butterworth Rank and return.
- 7.1.1.7. Queenstown (Origin), Tarkastad (Destination) ecbrcchd114(3100HT3100KJ10046125)From authorized Queenstown Rank, along R61 to Tarkastad and return.
- 7.1.1.8. Queenstown (Origin), Cradock (Destination) ecbrcchd115(3100HT31003H10046126)From authorized Queenstown Rank, along R61 via Tarkastad to Cradock and return.
- 7.1.1.9. Queenstown (Origin), King Williams Town (Destination) ecbrcchd116(3100HT31009P10046127)From authorized Queenstown Rank, along N6 to Stutterheim, join R346 to authorized King Williams Town Rank and return.
- 7.1.1.1 Queenstown (Origin), Mdantsane (East London) (Destination) ecbrcchd117(3100HT3204IW10046128)From authorized Queenstown Rank, along N6 to Stutterheim, join R346 to King Williams Town, along N2 to authorized Mdantsane Rank and return.
- 7.1.1.1 Queenstown (Origin), East London (Destination) ecbrcchd118(3100HT31004U10046129)From authorized Queenstown Rank, along N6 via Stutterheim, join Northeast Expressway, along Fitzpatrick Road to authorized East London Rank and return.
- 7.1.1.1 Queenstown (Origin), Lady Frere (Destination) ecbrcchd119(3100HT3100BC10046130)From authorized Queenstown Rank, along N6, join R396 to authorized Lady Frere Rank and return.
- 7.1.1.1 Queenstown (Origin), Dordrecht (Destination) ecbrcchd120(3100HT31004H10046131)From authorized Queenstown Rank, along R392 to authorized Dordrecht Rank and return.
- 7.1.1.1 Queenstown (Origin), Sterkstroom (Destination) ecbrcchd121(3100HT3100K210046132)From authorized Queenstown Rank, along N6, join R56 to authorized Sterkstroom Rank and return.
- 7.1.1.1 Queenstown (Origin), Steynsburg (Destination) ecbrcchd122(3100HT3100K310046133)From authorized Queenstown Rank, along N6, join R56 via Molteno to authorized Steynsburg Rank and return.
- 7.1.1.1 Queenstown (Origin), Burgersdorp (Destination) ecbrcchd123(3100HT31002C10046134)From authorized Queenstown Rank, along N6, join R56 to Molteno, along R397 to authorized Burgersdorp Rank and return.
- 7.1.1.1 Queenstown (Origin), Port Elizabeth (Destination) ecbrcchd124(3100HT3100NP10046135)From authorized Queenstown Rank, along N6 to R61, along R61 to R67, along R67 via Whittlesea, join N2 via Grahamstown to authorized Port Elizabeth Rank and return.
- 7.1.1.1 Queenstown (Origin), George (Destination) ecbrcchd125(3100HT41006410046136)From authorized Queenstown Rank, along N6 to R61, along R61 to R67, along R67 via Whittlesea, join N2 via Grahamstown, Port Elizabeth and Knysna to authorized George Rank and return.
- 7.1.1.1 Queenstown (Origin), George (Destination) ecbrcchd126(3100HT41006410046137)From authorized Queenstown Rank, along N6, along R61 via Cradock, join N9, along N9 via Graaff Reinet and Uniondale, join N12, along N12 to authorized George Rank and return.
- 7.1.1.2 Queenstown (Origin), Mosselbay (Destination) ecbrcchd127(3100HT4100EE10046139)From authorized Queenstown Rank, along N6 to R61, along R61 to R67, along R67 via Whittlesea, join N2 via Grahamstown, Port Elizabeth and George to authorized Mosselbay Rank and return.
- 7.1.1.2 Queenstown (Origin), Mosselbay (Destination) ecbrcchd128(3100HT4100EE10046140)From authorized Queenstown Rank, along N6, along R61 via Cradock, join N9, along N9 via Graaff Reinet and Uniondale, join N12, along N12 to George, along N2 to authorized Mosselbay Rank and return.
- 7.1.1.2 Queenstown (Origin), Cape Town CBD (City of Cape Town) (Destination) ecbrcchd129(3100HT4209SS10046141)From authorized Queenstown Rank, along N6, join R61, join R67 via Whittlesea, join N2 via Grahamstown and Somerset West to authorized Cape Town Rank and return.
- 7.1.1.2 Queenstown (Origin), Cape Town CBD (City of Cape Town) (Destination) ecbrcchd130(3100HT4209SS10046142)From authorized Queenstown Rank, along N6, join R61 via Cradock, join N9 via Graaff-Reinet and Uniondale, join N12 to

Geoge, along N2 via Mossel Bay and Somerset West to authorized Cape Town Rank and return.

- 7.1.1.2 Queenstown (Origin), Cape Town CBD (City of Cape Town) (Destination) ecbrcchd131(3100HT4209SS10046143)From authorized Queenstown Rank, along N6, join R61 via Cradock, join N9 to Aberdeen, along R61 to Beaufort West, along N1 via Laingsburg and Paarl to authorized Cape Town Rank and return.
- $Queens town \ (Origin), \ Sterk spruit \ (Destination) ecbr cchd 132 (3100 HT 3100 K110046144) From \ authorized \ Queens town$ Rank, along N6 via Jamestown to Aliwal North, along R58, along R392 via Herschel to authorized Sterkspruit Rank and return.
- 7.1.1.2 Queenstown (Origin), Welkom (Destination) ecbrcchd133(3100HT7100MF10046145)From authorized Queenstown Rank, along N6 via Aliwal North to Bloemfontein, along R30 via Theunissen to authorized Welkom Rank and return.
- 7.1.1.2 Queenstown (Origin), Johannesburg Other (Johannesburg South) (Destination) ecbrcchd134(3100HT12059J10046147)From authorized Queenstown Rank, along N6 via Aliwal North and Smithfield. join the N1 and bypass Bloemfontein, along N1 via Kroonstad and the Kroonval Toll Gate to authorized Johannesburg Rank and return.
- 7.1.1.2 Queenstown (Origin), Johannesburg Other (Johannesburg South) (Destination) ecbrcchd135(3100HT12059J10046148)From authorized Queenstown Rank, along N6 via Aliwal North to Bloemfontein, along R30 via Theunissen and Orkney to Klerksdorp, along N12 via Potchefstroom to authorized Johannesburg Rank and return.
- 7.1.1.2 Queenstown (Origin), Umtata (Destination) ecbrcchd136(3100HT3100LI10046149)From authorized Queenstown Rank, along N6, along R61, join Tsomo Raod via Nqamakwe to Ndabakazi junction, join N2, join Tsomo Raod via Nqamakwe to Ndabakazi junction, join N2 via Butterworth to authorized Umtata Rank and return.
- 7.1.1.3 Queenstown (Origin), Umtata (Destination) ecbrcchd137(3100HT3100LI10046150)From authorized Queenstown Rank, along N6, along R61 via Cofimvaba and Engcobo to authorized Umtata Rank and return.
- 7.1.1.3 Queenstown (Origin), Durban CBD (Durban Metro) (Destination) ecbrcchd138(3100HT2206LS10046151)From authorized Queenstown Rank, along N6, along R61 via Cofimvaba to Umtata, along N2 via Qumbu and Mount Frere, bypassing Kokstad, along R56 via Umzimkulu and Pietermaritzburg, along N3 to authorized Durban Rank and return.

1) AOECCHLB11127 2) L.H DONDOLO 8405265376080

New OL

4) not available 6)

3) NO 7 VICTORIA PARK, VICTORIA PARK, QUEENSTOWN, 5320 HEWU TAXI ASSOCIATION

5) 1 x 15 (Seating)

- 7.1.) Proposed List of Routes
- 7.1.1.) Minibus taxi-type service
- 7.1.1.1. Whittlesea/Sada (Origin), Whittlesea/Sada (Destination) ecbrcchd011(3100MO3100MO00045989)From authorized Whittlesea Rank, along R67 to Lambo, McBride, Mkula, Kamastone, Didimana, Gonshini, Sada, Dyamala, Engojimi, Enbekweni, Qxton, Yonda, Zweledinga, Hakney, Muswa, Echibini and Eardley and return.
- 7.1.1.2. Whittlesea/Sada (Origin), Queenstown (Destination) ecbrcchd012(3100MO3100HT00045990)From authorized Whittlesea Rank, along R67, join R61 to authorized Queenstown Rank and return.
- 7.1.1.3. Whittlesea/Sada (Origin), King Williams Town (Destination) ecbrcchd013(3100MO31009P10045991)From authorized Whittlesea Rank, along R67, join R345 to Cathcart, along N6 to Stutterheim, along R346 to authorized King Williams Town Rank and return.
- 7.1.1.4. Whittlesea/Sada (Origin), King Williams Town (Destination) ecbrcchd014(3100MO31009P10045992)From authorized Whittlesea Rank, along R67 to Fort Beaufort, along R63 via Alice to authorized King Williams Town Rank and return.
- 7.1.1.5. Whittlesea/Sada (Origin), Johannesburg Other (Johannesburg South) (Destination) ecbrcchd015(3100MO12059J10045993)From authorized Whittlesea Rank, along R67, join R61 to Queenstown, along N6 via Aliwal North and Smithfield, join the N1 and bypass Bloemfontein, along N1 via Kroonstad and the Kroonval Toll Gate to authorized Johannesburg Rank and return.
- 7.1.1.6. Whittlesea/Sada (Origin), Port Elizabeth (Destination) ecbrcchd016(3100MO3100NP10045994)From authorized Whittlesea Rank, along R67 via Fort Beaufort, join N2 via Grahamstown to authorized Port Elizabeth Rank and return.
- 7.1.1.7. Whittlesea/Sada (Origin), Mosselbay (Destination) ecbrcchd017(3100MO4100EE10045995)From authorized Whittlesea Rank, along R67 via Fort Beaufort, join N2 via Grahamstown, Port Elizabeth and George to authorized Mosselbay Rank and return.

- 7.1.1.8. Whittlesea/Sada (Origin), Cape Town CBD (City of Cape Town) (Destination) ecbrcchd018(3100MO4209SS10045996)From authorized Whittlesea Rank, along R67 via Fort Beaufort, join N2 via Grahamstown, Port Elizabeth, Mosselbay and Somerset West to authorized Cape Town Rank and return.
- 7.1.1.9. Whittlesea/Sada (Origin), Cape Town CBD (City of Cape Town) (Destination) ecbrcchd019(3100MO4209SS10045997)From authorized Whittlesea Rank, along R67, join R61, along R61 via Cradock, join N9 to Aberdeen, along R61 to Beaufort West, along N1 via Laingsburg and Paarl to authorized Cape Town Rank and
- 7.1.1.1 Whittlesea (Hewu) (Origin), Rustenburg Taxi Rank(Rustenburg) (Destination) ecbrcchd0011(3001DS6000YJ10190050)From Whittlesea taxi rank to Rustenburg taking R67 towards Queenstown, via Queenstion along N6 towards Jamestown, via Jamestown, Alwal North, Rouxville, along R28 towards Wepenaar, via Wepenaar, Houbhouse, Ladybrandt, Ficksburg, Clocolan, Bethelehem, Waden, Frede, Standerton, Bethalie, Emerlo, Caroline, Nelspruit, Middleberg, Secunda, Witbank, Polokwana or along N6 via Smithfield, Reddersburg, Bloemfontein, join N1 towards Kroonstad via Brandford, Theunesson, Virginia, Welkom, Bothaville, Oddendaalsrust, Klerksdorp, Johannesburg, Pretoria, Orkney, Ventersdorp, Debby to Rustenburg and return either way on the same routes
- 7.1.1.1 Whittlesea (Hewu) (Origin), Cape Town Taxi Rank(Cape Town) (Destination) ecbrcchd0012(3001DS4000WB10190052)From Whittlesea to Cape Town along R67 via Queenstown, Sterkstroom, Molteno, Burgesdorp, Venterstad, Colesburg, Middleburg Cape, or along R61 via Tarkastad, Cradock, Graaf-Reinet, Aberdeen, Willowmore, George, Oudtshoorn, Uniondale, Mosselbay, Riversdale, Stellenbosch, Strand or Beaufort West, Wocerster, Robertson, Paarl, Belville, Khayelitsha, Phillipi, Nyanga, Langa to Cape Town and return either way on the same routes
- 7.1.1.1 Whittlesea (Hewu) (Origin), Durban Taxi Rank (Destination) ecbrcchd0021(3001DS20018410201389)From Whittlesea Taxi Rank join R66 via Queenstown, join R392 via Dordrecht, Maclear, Tsolo, join R61 via Cofimvaba, Engcobo, Umtata, Tsomo, Ngqamakwe, Ndabakazi, join N2 via Butterworth, Idutywa, Tsolo, Qumbu, Mount Frere, Mount Ayliff, Kokstad, join R56 via Umzimkhulu, Harding, Port Shepstone, Umzinto, Ixopo, Amanzimtoti, Isipingo, Umlazi, via Richmnond, Pietermaritzburg to Durban and return either way on the same route.
- 7.1.1.1 Whittlesea (Hewu) (Origin), MESSINA TAXI RANK (Destination) ecbrcchd0022(3001DS5001CQ10201391)From Whittlesea Taxi Rank join R67 via Queenstown, join N6 via Jamestown, Aliwal North, Rouxville, Smithfield, Reddersburg, Bloemfontein, join N1 via Ventersburg, Kroonstad, or join R26 via Zastron, Wepener, join R702 via Dewetsdorp, or via Bramfort, Theunissen, join R30 via Virginia, Welkom, Odendaalsrus, Bothaville, Orkney, Stifontein, Klerksdorp, Ventersdorp, Rustenburg, or via Potchefstroom, Sasolburg, Sebokeng, Vanderbylpark, Lichtenburg, Swartruggens, or take R26 via Hobhouse, Ladybrand, Fickburg, Foriesburg, Bethlehem, Harrismith, Vrede, Standerton, Ermelo, take N17 via Batplas, Barberton, Bethal, Secunda, join R35 via Middelburg, Nelspruit, or join R26 via Hobhouse, Tweespruit, join R707 via Senekal, Petrustein, Helbron, Vereeniging, Meyerton, Alberton, Germiston, Boksburg, Benoni, Brakpan, Springs, Kempton Park, Tembisa, Sandton, Randburg, Krugersdorp, Roodepoort, Randfontein, Johannesburg, Soweto, Westonaria, Carletonville, Rustenburg, Marikana, Britz, Garankuwa, Mabopane, Themba, Wambath, Modimolle, Polokwane, to Musina and return either way on the same route.
- 7.1.1.1 Whittlesea (Hewu) (Origin), Cape Town Taxi Rank(Cape Town) (Destination) ecbrcchd0023(3001DS4000WB10201392)From Whittlesea Taxi Rank via Queenstown join R61 via Tarkastad. Cradock, join N9 via Graaff-Reinet, Aberdeen, turn right and join R61 via Beaufort West, join N1 via Laingsburg, Worcester, Wellington, Paarl, Durbanville, Milnerton, Kraaifontein, Kuilsriver, Stellenbosch, or via Fort Beaufort, Grahamstown, join N2 via Port Elizabeth, Humansdorp, Plettenbergbay, Knysna, Wilderness, George, Mosselbay, Riversdale, Heidelberg, Swellendam, join R318 via Montagu, Robertson, Ashton, Villersdorp, Caledon, join N2 via Cansbaai, Hermanus, Grabouw, Somerset West, Strand, Ceres, Wellington, Boland Areas, Khayelitsha, Nyanga, Phillipi, Langa, or join R397 via Molteno, Burgersdorp, Bethuli, join N1 via Richmond, Middleburg, join N10 via Hannover, join N1 via Richmond, De Aar, Beaufort West to Cape Town and return either way on the same route.

1) AOECCHLB11166 2) HL Arosi 6005265890080

3) P.O. Box 220, Cala, Cala, 5455 Xalanga Taxi Association

4) not available New OI

6)

5) 1 x 21 (Seating)

- 7.1.) Proposed List of Routes
- 7.1.1.) Minibus taxi-type service
- 7.1.1.1. Cala (Origin), Tsomo (Destination) ecbrcchd229(31002G3100L210046252)From Cala Rank, along unmarked road, join R61 to Tsomo and return.
- 7.1.1.2. Cala (Origin), Engcobo (Destination) ecbrcchd230(31002G31005D10046259)From Cala Rank, along R396, join unmarked road via Cala Pass to Engcobo and return.
- 7.1.1.3. Cala Taxi Rank (Origin), MESSINA TAXI RANK (Destination) ecbrcchd0238(3001DW5001CQ10201441)From Cala Taxi

Rank along R396 via Elliot, via Barkley East, Aliwal North, or via Indwe, Dordrecht, Jamestown, Rouxville, Smithfield, Redersburg, Bloemfontein, or join N8 via Kimberley, join N1 via Ventersburg, Kroonstad, or join R392 via Herschel, Sterkspruit, or join R26 via Zastron, Wepener, join R07 via Senekal, Petrustein, Helbrow, Vereeniging, Meyerton, Alberton, Germiston, Boksburg, Benoni, Brakpan, Springs, Kemptonpark, Tembisa, Sandton, Randburg, Krugersdorp, Randfontein, Johannesburg, Soweto, Westonaria, Carletonville, Rustenburg or join R30 via Virginia, Welkom, Odendaalsrus, Bothaville, Orkney, Stilfontein, Klerksdorp, Potchefstroom, Sasolburg, Sebokeng, Vanderbeilpark, Lichtenburg, Swartruggens, Pretoria or join R26 via Lady Brand, Ficksburg, Fouriesburg, Bethlehem, Harrismith, Vrede, Standerton, Ermelo, join N17 via Bethal, Secunda, Middleburg, join N4 via Komartipoort, or join R392 via Ugie, Maclear, Mount Fletcher, Matatiele, Kokstad, or join R61 via Cofimvaba, Engcobo, Umtata or join R409 via Tsomo, join N2 via Butterworth, Idutywa, Tsolo, Qumbu or join R56 towards Umzimkulu, Harding, Portshepston, Richmond, Durban, Richardsbay, Howick, Escourt, Ladysmith, or via Marikana, Brits, Garankuwa, Mabopane, Themba, Wambath, Modimolle, Polokwane to Musina and return either way.

- 7.1.1.4. Cala Taxi Rank (Origin), Cape Town Taxi Rank(Cape Town) (Destination) ecbkrcchd0239(3001DW4000WB10201444)From Cala Taxi Rank via Lady Frere join R396 via Queenstown, take R61 via Tarkastad, Cradock, join N9 via Graaff-Reinet, Aberdeen or join N6 via Cathcart, Stutterheim, King William's Town, East London, Port Alfred, Alexandria or take R67 via Whittlesea, Fortbeaufort, Grahamstown, join N2 via Port Elizabeth, Humansdorp, Plettenberg bay, Knysna, Wilderness, George, Mosselbay, Riversdale, Heideberg, Swellendam, Montagu or join R72 via Durbanville, Bellville, Milnerton, Kraaifontein, Kuilsriver, Stellenbosch or join R318 via Molteno, Burgersdorp, Bethuli, join R56 via Steynsburg, Middleburg, De Aar, Britstown, Upington, Springbok, Malmasberry, Houtbay, Simonstown, or join N9 via Aberdeen, Willmore, Uniondale, join N12 via Oudtshoorn, join R62 via Ladysmith or via Ceres, Wellington, Boland Areas, Khayelitsha, Nyanga, Phillipi, Langa to Cape Town and return either way.
- 7.1.1.5. Cala (Origin), Elliot (Destination) ecbrcchd226(31002G31005400046249)From Cala Rank, along R396 to Elliot Rank and return.
- 7.1.1.6. Cala (Origin), Johannesburg Other (Johannesburg South) (Destination) ecbrcchd236(31002G12059J10046265)From Cala Rank, along R396 to Elliot, along R58 via Barkley East to Aliwal North, along N6, join N1 bypassing Bloemfontein via Kroonstad and Vanderbijlpark to authorized Johannesburg Rank and return.
- 7.1.1.7. Cala (Origin), Johannesburg Other (Johannesburg South) (Destination) ecbrcchd237(31002G12059J10046266)From Cala Rank, along R396 to Elliot, along R58 via Barkley East to Aliwal North, along N6 to Bloemfontein, along R30 via Theunissen and Orkney to Klerksdorp, along N12 via Potchefstroom to authorized Johannesburg Rank and return.
- 7.1.1.8. Cala (Origin), Cala (Destination) ecbrcchd227(31002G31002G00046250)From Cala Rank to Askeaton, Indwana, Seplana, Zuphaphasi, Manzimahle, Langanci, Mthingwevu, Taleni, Nbenge, Nyalasa, Sifondile, Mceula, Zikhonwane, Lafuta, Tsengiwe, Ncora, Mbewula, Manzimdaka, Mnxe, Mgwalana, Rabers and Endwana.
- 7.1.1.9. Cala (Origin), Dordrecht (Destination) ecbrcchd233(31002G31004H10046262)From Cala Rank, along R396, join secondary road to Indwe, along R56 to Dordrecht Rank and return.
- 7.1.1.1 Cala (Origin), Cape Town CBD (City of Cape Town) (Destination) ecbrcchd234(31002G4209SS10046263)From Cala Rank, along R396 to Queenstown, along N6 via Stutterheim, join R346 to King Williams Town, along N2 via Port Elizabeth, Mosselbay and Somerset West to authorized Cape Town Rank and return.
- 7.1.1.1 Cala (Origin), Cape Town CBD (City of Cape Town) (Destination) ecbrcchd235(31002G4209SS10046264)From Cala Rank, along R396 to Queenstown, along R61 via Cradock, join N9 to Aberdeen, along R61 to Beaufort West, along N1 via Laingsburg and Paarl to authorized Cape Town Rank and return.
- 7.1.1.1 Cala (Origin), Cofimvaba (Destination) ecbrcchd228(31002G31003910046251)From Cala Rank, along R396, join unmarked gravel road, along R61 to Cofimvaba Rank and return.
- 7.1.1.1 Cala (Origin), Lady Frere (Destination) ecbrcchd231(31002G3100BC10046260)From Cala Rank, along R396 to Lady Frere Rank and return.
- 7.1.1.1 Cala (Origin), Indwe (Destination) ecbrcchd232(31002G31008I10046261)From Cala Rank, along R396, join secondary road to Indwe Rank and return.

1) AOECCHLB11166 2) MB SINEKO 6308085914084 8

3) 30 ROSS STREET, WHITTLESEA, WHITTLESE, 5360 WHITTLESEA UNCEDO SERVICE TAXI ASSOCIATION

4) not available New OL

6)

5) 1 x 14 (Seating)

7.1.) Proposed List of Routes

- 7.1.) I Toposed List of Routes
- 7.1.1.) Minibus taxi-type service
- 7.1.1.1. Whittlesea/Sada (Origin), Whittlesea/Sada (Destination) ecbrcchd215(3100MO3100MO00046238)From authorized

- Whittlesea Rank, along R67 to Sada and Ekuphumleni and return.
- 7.1.1.2. Whittlesea/Sada (Origin), Lady Frere (Destination) ecbrcchd216(3100MO3100BC10046239)From authorized Whittlesea Rank, along R67, join R61 to Queenstown, along R396 to authorized Lady Frere Rank and return.
- 7.1.1.3. Whittlesea/Sada (Origin), Butterworth (Destination) ecbrcchd217(3100MO31002F10046240)From authorized Whittlesea Rank, along R67, join R345 to Cathcart, along R351, join R61 via Tsomo and Nqamakwe, join N2 to authorized Butterworth Rank and return.
- 7.1.1.4. Whittlesea/Sada (Origin), East London (Destination) ecbrcchd218(3100MO31004U10046241)From authorized Whittlesea Rank, along R67, join R345 to Cathcart, along N6, join Northeast Expressway to authorized East London Rank and return
- 7.1.1.5. Whittlesea/Sada (Origin), Fort Beaufort (Destination) ecbrcchd219(3100MO31005Q10046242)From authorized Whittlesea Rank, along R67 to authorized Fort Beaufort Rank and return.
- 7.1.1.6. Whittlesea/Sada (Origin), Grahamstown (Destination) ecbrcchd220(3100MO31006E10046243)From authorized Whittlesea Rank, along R67 via Fort Beaufort, join N2 to authorized Grahamstown Rank and return.
- 7.1.1.7. Whittlesea/Sada (Origin), George (Destination) ecbrcchd222(3100MO41006410046244)From authorized Whittlesea Rank, along R67, join R61 via Cradock, join N9, along N9 via Graaff Reinet and Uniondale, join N12, along N12 to authorized George Rank and return.
- 7.1.1.8. Whittlesea/Sada (Origin), George (Destination) ecbrcchd221(3100MO41006410046245)From authorized Whittlesea Rank, along R67 via Fort Beaufort, join N2 via Grahamstown, Port Elizabeth and Knysna to authorized George Rank and return.
- 7.1.1.9. Whittlesea/Sada (Origin), Cape Town CBD (City of Cape Town) (Destination) ecbrcchd223(3100MO4209SS10046246)From authorized Whittlesea Rank, along R67, join R61 via Cradock, join N9, along N9 via Graaff Reinet and Uniondale, join N12 towards George, join N2 towards Mosselbay, Somerset West to authorized Cape Town Rank ONLY off-loading on demarcated taxi stops WITHOUT loading and return the same route backwards.
- 7.1.1.1 Whittlesea/Sada (Origin), Umtata (Destination) ecbrcchd224(3100MO3100LI10046247)From authorized Whittlesea Rank, along R67, join R345 to Cathcart, join R351, along R61, join Tsomo Raod via Nqamakwe to Ndabakazi junction, join N2, join Tsomo Raod via Nqamakwe to Ndabakazi junction, join N2 via Butterworth to authorized Umtata Rank and return
- 7.1.1.1 Whittlesea/Sada (Origin), Umtata (Destination) ecbrcchd225(3100MO3100LI10046248)From authorized Whittlesea Rank, along R67, join R345 to Cathcart, along R351, join R61 via Engcobo to authorized Umtata Rank and return.
- 7.1.1.1 Whittlesea/Sada (Origin), PARK CITY MAIN TAXI RANK (Johannesburg) (Destination) ecbrcch510(3100MO1000Z710138491)From authorized whittlesea rank along R67 join R61 towards Queenstown and join N6 towards James town, Alwal North, Rouxville, Smithfield, Reddersburg, bypass Bloemfontein join N1 towards Kroonstad to authorized rank in Johannesburg ONL off-loading WITHOUT loadind enroute and return the same rooute backwards
- 7.1.1.1 Whittlesea (Uncedo) (Origin), Queenstown Taxi Rank (Destination) ecbrccd511(30012K3100MO00138503)From authorized Whittlesea rank joining R61 to authorized Queenstown rank off-loading and loading passengers on designated taxi stops enroute to the destination and return the same route backwards WITHOUT Loading enroute.
- 7.1.1.1 Whittlesea (Uncedo) (Origin), King Williams Town (Destination) ecbrccd512(3001DU31009P10138505)From authorized Whittlesea rank, along R67 join R345 towards Carthcart turn right and join N6 towards Stutterheim turn right and join R346 to authorized King William's Town rank ONLY off-loading passengers on demarcated taxi stops WITHOUT loading enroute to the destination and return the same route backwards
- 7.1.1.1 Whittlesea (Hewu) (Origin), Durban Taxi Rank (Destination) ecbrccd501(3001DS20018410201386)From Whittlesea Taxi Rank join R66 via Queenstown, join R392 via Dordrecht, Maclear, Tsolo, join N2, join R61 via Cofimvaba, Engcobo, Umtata, Tsomo, Ngqamakwe, Ndabakazi, join N2 via Butterworth, Idutywa, Tsolo, Qumbu, Mount Frere, Mount Ayliff, Kokstad, join R56 via UMzimkhulu, Harding, Port Shepstone, Umzinto, Ixopo, Amanzimtoti, Isipingo, Umlazi, via Richmond, Pietermaritzburg to Durban and return either way on the same routes.
- 7.1.1.1 Whittlesea (Hewu) (Origin), MESSINA TAXI RANK (Destination) ecbrccd502(3001DS5001CQ10201387)From Whittlesea Taxi Rank join R67 via Queenstown, join N6 via Jamestown, Aliwal North, Rouxville, Smithfield, Reddersburg, Bloemfontein, join N1 via Ventersburg, Kroonstad or join R26 via Zastron, Wepener, join R702 via Dewetsdorp, or via Branford, Theunissen, join R30 via Virginia, Welkom, Odendaalsrus, Bothaville, Orkney, Stilfontein, Klerksdorp, Ventersdorp, Rustenburg or via Potchefstroom, Sasolburg, Sebokeng, Vandebylpark, Lichtenburg, Swartruggens, or take R26 via Hobhouse, Ladybrand, Ficksburg, Fouriesburg, Bethlehem, Harrismith, Vrede, Standerton, Ermelo, take N17 via Batplas, Barberton, Bethal, Secunda, join R35 via Middelburg, Nelspruit, or join R26 via Hobhouse, Tweespruit, join R707

via Senekal, Petrustein, Helbron, Vereeniging, Meyerton, Alberton, Germiston, Boksburg, Benoni, Brakpan, Springs, Kempton Park, Tembisa, Sandton, Randburg, Krugersdorp, Roodepoort, Randfontein, Johannesburg, Soweto, Westonaria, Carletonville, Rustenburg, Marikana, Britz, Garankuwa, Mabopane, Themba, Wambath, Modimolle, Polokwane to Musina and return either way on the same route.

7.1.1.1 Whittlesea (Hewu) (Origin), Cape Town Taxi Rank(Cape Town) (Destination) - ecbrccd503(3001DS4000WB10201388)From Whittlesea Taxi Rank via Queenstown join R61 via Tarkastad, Cradock, join N9 via Graaff-Reinet, Aberdeen, turn right and join R61 via Beaufort West, join N1 via Laingsburg, Worcester, Wellington, Paarl, Durbanville, Milnerton, Kraaifontein, Kuilsriver, Stellenbosch, or via Fort Beaufort, Grahamstown join N2 via Port Elizabeth, Humansdorp, Plettenbergbay, Knysna, Wilderness, George, Mosselbay, Riversdale, Heidelberg, Swellendam, join R318 via Montagu, Robertson, Ashton, Villersdorp, Caledon, join N2 via Cansbaai, Hermanus, Grabouw, Somerset West, Strand, Ceres, Wellington, Boland Areas, Khayelitsha, Nyanga, Phillipi, Langa or join R397 via Molteno, Burgersdorp, Bethuli, join N1 via Richmond, Middleburg join N10 via Hannover, join N1 via Richmond, De Aar, Beaufort West to Cape Town and return either way on the same route.

1) AOECCHLB11167 2) M DALA 7807255626088

3) P.O BOX 506, COFIMVABA, COFIMVABA, 5380 COFIMVABA TAXI ASSOCIATION

not available New OL

5) 1 x 15 (Seating)

6)

Gazette Number: CHRIS HANI (20 Oct 2015)

- 7.1.) Proposed List of Routes
- 7.1.1.) Minibus taxi-type service
- 7.1.1.1. Cofimvaba (Origin), Port Elizabeth (Destination) ecbrcud122(3100393100NP10047009)From Cofimvaba taxi rank join T61 and N6 to Cathcart, Seymour, Fort Beafort, Grahamstown join N2 to Port Elizabeth and return on the same route with passengers.
- 7.1.1.2. Cofimvaba (Origin), King Williams Town (Destination) ecbrcud121(31003931009P10047008)From Cofimvaba taxi rank join R61 and N6 to Cathcart, Stutterheim to King William's town and return
- 7.1.1.3. Cofimvaba (Origin), Butterworth (Destination) ecbrcud120(31003931002F10047007)From Cofimvaba taxi rank join R61 and T36 to Tsomo, NNdabakazi to Butterworth and return.
- 7.1.1.4. Cofimvaba (Origin), East London (Destination) ecbrcud119(31003931004U10047006)From Cofimvaba taxi rank join R61 and T36 to Tsomo, Ngqamakwe, Ndabakazi, join N2 to Kei River to East London and return.
- 7.1.1.5. Cofimvaba (Origin), Pretoria (Destination) ecbrcud118(3100391100HM10047005)From Cofimvaba taxi rank join R61 and N6 to Queenstown, Jamestown Aliwal North, Rouxville, Smithfield, Reedersburg, Bloemfontein, Welkom, Orkney, Klerksdorp, Rustenburg, join N1 to Johannesburg, Kroonstad, Parys, Vereeniging, Sasol, Pretoria and retun.
- 7.1.1.6. Cofimvaba (Origin), Durban Metro (Destination) ecbrcud117(31003921004R10047002)From Cofimvaba taxi rank join R61 to Ngcobo, Umthatha, join N2 via Tsolo to Qumbu, Mt Frere, Mt'Ayliff, Kokstad, Umzimkhulu join R56 to Durban.
- 7.1.1.7. Cofimvaba (Origin), Cape Town CBD (City of Cape Town) (Destination) ecbrcud116(3100394209SS10047001)Taxi passengers and their personal effects from Cofimvaba taxi rank join R61 and N6 to Queenstown, Tarkastad, Cradock, Graafreinet join N9 to Arbdeen, Beaufort West, Langeen, Lainsburg, Tourism, Deperence, Worcester, Paarl, Khayelitsha, Langa, Gugulethu, Nyanga, Capetown and return the same route

1) AOECCHLB11170 2) MR Rasha 6310015827089

3) P.O. Box 85, WHITTLESEA, QUEENSTOWN, 5320 HEWU TAXI ASSOCIATION

4) not available New OL

5) 1 x 15 (Seating)

6)

- 7.1.) Proposed List of Routes
- 7.1.1.) Minibus taxi-type service
- 7.1.1.1. Whittlesea/Sada (Origin), Whittlesea/Sada (Destination) ecbrcchd011(3100MO3100MO00045989)From authorized Whittlesea Rank, along R67 to Lambo, McBride, Mkula, Kamastone, Didimana, Gonshini, Sada, Dyamala, Engojimi, Enbekweni, Qxton, Yonda, Zweledinga, Hakney, Muswa, Echibini and Eardley and return.
- 7.1.1.2. Whittlesea/Sada (Origin), Queenstown (Destination) ecbrcchd012(3100MO3100HT00045990)From authorized Whittlesea Rank, along R67, join R61 to authorized Queenstown Rank and return.
- 7.1.1.3. Whittlesea/Sada (Origin), King Williams Town (Destination) ecbrcchd013(3100MO31009P10045991)From authorized Whittlesea Rank, along R67, join R345 to Cathcart, along N6 to Stutterheim, along R346 to authorized King Williams Town Rank and return.

- 7.1.1.4. Whittlesea/Sada (Origin), King Williams Town (Destination) ecbrcchd014(3100MO31009P10045992)From authorized Whittlesea Rank, along R67 to Fort Beaufort, along R63 via Alice to authorized King Williams Town Rank and return.
- 7.1.1.5. Whittlesea/Sada (Origin), Johannesburg Other (Johannesburg South) (Destination) ecbrcchd015(3100MO12059J10045993)From authorized Whittlesea Rank, along R67, join R61 to Queenstown, along N6 via Aliwal North and Smithfield, join the N1 and bypass Bloemfontein, along N1 via Kroonstad and the Kroonval Toll Gate to authorized Johannesburg Rank and return.
- 7.1.1.6. Whittlesea/Sada (Origin), Port Elizabeth (Destination) ecbrcchd016(3100MO3100NP10045994)From authorized Whittlesea Rank, along R67 via Fort Beaufort, join N2 via Grahamstown to authorized Port Elizabeth Rank and return.
- 7.1.1.7. Whittlesea/Sada (Origin), Mosselbay (Destination) ecbrcchd017(3100MO4100EE10045995)From authorized Whittlesea Rank, along R67 via Fort Beaufort, join N2 via Grahamstown, Port Elizabeth and George to authorized Mosselbay Rank and return.
- 7.1.1.8. Whittlesea/Sada (Origin), Cape Town CBD (City of Cape Town) (Destination) ecbrcchd018(3100MO4209SS10045996)From authorized Whittlesea Rank, along R67 via Fort Beaufort, join N2 via Grahamstown, Port Elizabeth, Mosselbay and Somerset West to authorized Cape Town Rank and return.
- 7.1.1.9. Whittlesea/Sada (Origin), Cape Town CBD (City of Cape Town) (Destination) ecbrcchd019(3100MO4209SS10045997)From authorized Whittlesea Rank, along R67, join R61, along R61 via Cradock, join N9 to Aberdeen, along R61 to Beaufort West, along N1 via Laingsburg and Paarl to authorized Cape Town Rank and return.
- 7.1.1.1 Whittlesea (Hewu) (Origin), Rustenburg Taxi Rank(Rustenburg) (Destination) ecbrcchd0011(3001DS6000YJ10190050)From Whittlesea taxi rank to Rustenburg taking R67 towards Queenstown, via
 Queenstion along N6 towards Jamestown, via Jamestown, Alwal North, Rouxville, along R28 towards Wepenaar, via
 Wepenaar, Houbhouse, Ladybrandt, Ficksburg, Clocolan, Bethelehem, Waden, Frede, Standerton, Bethalie, Emerlo,
 Caroline, Nelspruit, Middleberg, Secunda, Witbank, Polokwana or along N6 via Smithfield, Reddersburg, Bloemfontein,
 join N1 towards Kroonstad via Brandford, Theunesson, Virginia, Welkom, Bothaville, Oddendaalsrust, Klerksdorp,
 Johannesburg, Pretoria, Orkney, Ventersdorp, Debby to Rustenburg and return either way on the same routes
- 7.1.1.1 Whittlesea (Hewu) (Origin), Cape Town Taxi Rank(Cape Town) (Destination) ecbrcchd0012(3001DS4000WB10190052)From Whittlesea to Cape Town along R67 via Queenstown, Sterkstroom, Molteno, Burgesdorp, Venterstad, Colesburg, Middleburg Cape, or along R61 via Tarkastad, Cradock, Graaf-Reinet, Aberdeen, Willowmore, George, Oudtshoorn, Uniondale, Mosselbay, Riversdale, Stellenbosch, Strand or Beaufort West, Wocerster, Robertson, Paarl, Belville, Khayelitsha, Phillipi, Nyanga, Langa to Cape Town and return either way on the same routes
- 7.1.1.1 Whittlesea (Hewu) (Origin), Durban Taxi Rank (Destination) ecbrcchd0021(3001DS20018410201389)From Whittlesea Taxi Rank join R66 via Queenstown, join R392 via Dordrecht, Maclear, Tsolo, join R61 via Cofimvaba, Engcobo, Umtata, Tsomo, Ngqamakwe, Ndabakazi, join N2 via Butterworth, Idutywa, Tsolo, Qumbu, Mount Frere, Mount Ayliff, Kokstad, join R56 via Umzimkhulu, Harding, Port Shepstone, Umzinto, Ixopo, Amanzimtoti, Isipingo, Umlazi, via Richmnond, Pietermaritzburg to Durban and return either way on the same route.
- 7.1.1.1 Whittlesea (Hewu) (Origin), MESSINA TAXI RANK (Destination) ecbrcchd0022(3001DS5001CQ10201391)From Whittlesea Taxi Rank join R67 via Queenstown, join N6 via Jamestown, Aliwal North, Rouxville, Smithfield, Reddersburg, Bloemfontein, join N1 via Ventersburg, Kroonstad, or join R26 via Zastron, Wepener, join R702 via Dewetsdorp, or via Bramfort, Theunissen, join R30 via Virginia, Welkom, Odendaalsrus, Bothaville, Orkney, Stifontein, Klerksdorp, Ventersdorp, Rustenburg, or via Potchefstroom, Sasolburg, Sebokeng, Vanderbylpark, Lichtenburg, Swartruggens, or take R26 via Hobhouse, Ladybrand, Fickburg, Foriesburg, Bethlehem, Harrismith, Vrede, Standerton, Ermelo, take N17 via Batplas, Barberton, Bethal, Secunda, join R35 via Middelburg, Nelspruit, or join R26 via Hobhouse, Tweespruit, join R707 via Senekal, Petrustein, Helbron, Vereeniging, Meyerton, Alberton, Germiston, Boksburg, Benoni, Brakpan, Springs, Kempton Park, Tembisa, Sandton, Randburg, Krugersdorp, Roodepoort, Randfontein, Johannesburg, Soweto, Westonaria, Carletonville, Rustenburg, Marikana, Britz, Garankuwa, Mabopane, Themba, Wambath, Modimolle, Polokwane, to Musina and return either way on the same route.
- 7.1.1.1 Whittlesea (Hewu) (Origin), Cape Town Taxi Rank(Cape Town) (Destination) ecbrcchd0023(3001DS4000WB10201392)From Whittlesea Taxi Rank via Queenstown join R61 via Tarkastad, Cradock, join N9 via Graaff-Reinet, Aberdeen, turn right and join R61 via Beaufort West, join N1 via Laingsburg, Worcester, Wellington, Paarl, Durbanville, Milnerton, Kraaifontein, Kuilsriver, Stellenbosch, or via Fort Beaufort, Grahamstown, join N2 via Port Elizabeth, Humansdorp, Plettenbergbay, Knysna, Wilderness, George, Mosselbay, Riversdale, Heidelberg, Swellendam, join R318 via Montagu, Robertson, Ashton, Villersdorp, Caledon, join N2 via Cansbaai, Hermanus, Grabouw, Somerset West, Strand, Ceres, Wellington, Boland Areas, Khayelitsha, Nyanga, Phillipi, Langa, or join R397 via Molteno, Burgersdorp, Bethuli, join N1 via Richmond, Middleburg, join N10 via Hannover, join N1 via Richmond, De Aar, Beaufort West to Cape Town and return either way on the same route.

- 1) AOECCHLB11171 2) Macebo Mfobo 6004145740086 3
- 4) not available New OL
- 6)

- 3) P.O. Box 687, Cala, Cala, 5455 Xalanga Taxi Association
- 5) 1 x 15 (Seating)

- 7.1.) Proposed List of Routes
- 7.1.1.) Minibus taxi-type service
- 7.1.1.1. Cala (Origin), Cape Town CBD (City of Cape Town) (Destination) ecbrcchd235(31002G4209SS10046264)From Cala Rank, along R396 to Queenstown, along R61 via Cradock, join N9 to Aberdeen, along R61 to Beaufort West, along N1 via Laingsburg and Paarl to authorized Cape Town Rank and return.
- 7.1.1.2. Cala (Origin), Cape Town CBD (City of Cape Town) (Destination) ecbrcchd234(31002G4209SS10046263)From Cala Rank, along R396 to Queenstown, along N6 via Stutterheim, join R346 to King Williams Town, along N2 via Port Elizabeth, Mosselbay and Somerset West to authorized Cape Town Rank and return.
- 7.1.1.3. Cala (Origin), Dordrecht (Destination) ecbrcchd233(31002G31004H10046262)From Cala Rank, along R396, join secondary road to Indwe, along R56 to Dordrecht Rank and return.
- 7.1.1.4. Cala (Origin), Indwe (Destination) ecbrcchd232(31002G31008I10046261)From Cala Rank, along R396, join secondary road to Indwe Rank and return.
- 7.1.1.5. Cala (Origin), Lady Frere (Destination) ecbrcchd231(31002G3100BC10046260)From Cala Rank, along R396 to Lady Frere Rank and return.
- 7.1.1.6. Cala (Origin), Engcobo (Destination) ecbrcchd230(31002G31005D10046259)From Cala Rank, along R396, join unmarked road via Cala Pass to Engcobo and return.
- 7.1.1.7. Cala Taxi Rank (Origin), Cape Town Taxi Rank(Cape Town) (Destination) ecbkrcchd0239(3001DW4000WB10201444)From Cala Taxi Rank via Lady Frere join R396 via Queenstown, take R61 via Tarkastad, Cradock, join N9 via Graaff-Reinet, Aberdeen or join N6 via Cathcart, Stutterheim, King William's Town, East London, Port Alfred, Alexandria or take R67 via Whittlesea, Fortbeaufort, Grahamstown, join N2 via Port Elizabeth, Humansdorp, Plettenberg bay, Knysna, Wilderness, George, Mosselbay, Riversdale, Heideberg, Swellendam, Montagu or join R72 via Durbanville, Bellville, Milnerton, Kraaifontein, Kuilsriver, Stellenbosch or join R318 via Molteno, Burgersdorp, Bethuli, join R56 via Steynsburg, Middleburg, De Aar, Britstown, Upington, Springbok, Malmasberry, Houtbay, Simonstown, or join N9 via Aberdeen, Willmore, Uniondale, join N12 via Oudtshoorn, join R62 via Ladysmith or via Ceres, Wellington, Boland Areas, Khayelitsha, Nyanga, Phillipi, Langa to Cape Town and return either way.
- 7.1.1.8. Cala (Origin), Johannesburg Other (Johannesburg South) (Destination) ecbrcchd237(31002G12059J10046266)From Cala Rank, along R396 to Elliot, along R58 via Barkley East to Aliwal North, along N6 to Bloemfontein, along R30 via Theunissen and Orkney to Klerksdorp, along N12 via Potchefstroom to authorized Johannesburg Rank and return.
- 7.1.1.9. Cala (Origin), Johannesburg Other (Johannesburg South) (Destination) ecbrcchd236(31002G12059J10046265)From Cala Rank, along R396 to Elliot, along R58 via Barkley East to Aliwal North, along N6, join N1 bypassing Bloemfontein via Kroonstad and Vanderbijlpark to authorized Johannesburg Rank and return.
- 7.1.1.1 Cala (Origin), Tsomo (Destination) ecbrcchd229(31002G3100L210046252)From Cala Rank, along unmarked road, join R61 to Tsomo and return.
- 7.1.1.1 Cala (Origin), Cofimvaba (Destination) ecbrcchd228(31002G31003910046251)From Cala Rank, along R396, join unmarked gravel road, along R61 to Cofimvaba Rank and return.
- 7.1.1.1 Cala (Origin), Cala (Destination) ecbrcchd227(31002G31002G00046250)From Cala Rank to Askeaton, Indwana, Seplana, Zuphaphasi, Manzimahle, Langanci, Mthingwevu, Taleni, Nbenge, Nyalasa, Sifondile, Mceula, Zikhonwane, Lafuta, Tsengiwe, Ncora, Mbewula, Manzimdaka, Mnxe, Mgwalana, Rabers and Endwana.
- 7.1.1.1 Cala (Origin), Elliot (Destination) ecbrcchd226(31002G31005400046249)From Cala Rank, along R396 to Elliot Rank and return.
- 7.1.1.1 Cala Taxi Rank (Origin), MESSINA TAXI RANK (Destination) ecbrcchd0238(3001DW5001CQ10201441)From Cala Taxi Rank along R396 via Elliot, via Barkley East, Aliwal North, or via Indwe, Dordrecht, Jamestown, Rouxville, Smithfield, Redersburg, Bloemfontein, or join N8 via Kimberley, join N1 via Ventersburg, Kroonstad, or join R392 via Herschel, Sterkspruit, or join R26 via Zastron, Wepener, join R07 via Senekal, Petrustein, Helbrow, Vereeniging, Meyerton, Alberton, Germiston, Boksburg, Benoni, Brakpan, Springs, Kemptonpark, Tembisa, Sandton, Randburg, Krugersdorp, Randfontein, Johannesburg, Soweto, Westonaria, Carletonville, Rustenburg or join R30 via Virginia, Welkom, Odendaalsrus, Bothaville, Orkney, Stilfontein, Klerksdorp, Potchefstroom, Sasolburg, Sebokeng, Vanderbeilpark, Lichtenburg, Swartruggens, Pretoria or join R26 via Lady Brand, Ficksburg, Fouriesburg, Bethlehem, Harrismith, Vrede, Standerton, Ermelo, join N17 via Bethal, Secunda, Middleburg, join N4 via Komartipoort, or join R392 via Ugie, Maclear, Mount Fletcher, Matatiele, Kokstad, or join R61 via Cofimvaba, Engcobo, Umtata or join R409 via Tsomo, join N2 via

Butterworth, Idutywa, Tsolo, Qumbu or join R56 towards Umzimkulu, Harding, Portshepston, Richmond, Durban, Richardsbay, Howick, Escourt, Ladysmith, or via Marikana, Brits, Garankuwa, Mabopane, Themba, Wambath, Modimolle, Polokwane to Musina and return either way.

1) AOECCHLB11196 2) SIKHUMBUZO JOHN NKUBU

6206215727089

4) not available New OL

6)

3) P.O.BOX 9578, QUEENSTOWN, EASTERN CAPE, 5320 Vaalbank Taxi Association

5) 1 x 15 (Seating)

- 7.1.) Proposed List of Routes
- 7.1.1.) Minibus taxi-type service
- 7.1.1.1. Lady Frere Taxi Rank (Origin), Cape Town Taxi Rank (Cape Town) (Destination) ecbrcchd2120(30014K4000WB10200424)From Vaalbank Taxi Rank via Lady Frere join R396 via Queenstown, take R61 via Tarkastad, Cradock, join N9 via Graaff-Reinet, Aberdeen, or join N6 via Cathcart, Stutterheim, King William's Town, East London, Port Alfred, Alexandria, or join R67 via Whittlesea, Fort Beaufort, Grahamstown, join N2 via Port Elizabeth, Humansdorp, Plettenberg Bay, Knysna, Wilderness, George, Mosselbay, Riversdale, Heideberg, Swellendam, via Montagu, or join R72 via Durbanville, Bellville, Milnerton, Kraaifontein, Kuilsriver, Stellenbosch, or join R318 via Ashton, Villersdorp, join N2 via Caledon, Cansbaai, Grabouw, Somerset West, Strand or join R397 via Molteno, Burgersdorp, Bethuli, join R56 via Steynsburg, Middleburg, De Aar, Britstown, Upington, Springbok, Malmasberry, Houtbay, Simonstown or join N9 via Arbedeen, Willmore, Uniondale, join N12 via Oudtshoorn, join R62 via Ladysmith, or via Ceres, Wellington, Boland Areas, Khayelitsha, Nyanga, Phillipi, Langa to Cape Town and return either way.
- 7.1.1.2. Lady Frere Taxi Rank (Origin), MESSINA TAXI RANK (Destination) ecbrcchd2121(30014K5001CQ10200436)From Vaalbank Taxi Rank via Lady Frere join R396 via Queenstown via Jamestown, Aliwal North, Rouxville, Smithfield, Redderburg, Bloemfontein, or join N8 via Kimberley, join N1 via Ventersburg, Kroonstad, or join R26 via Zastron, Wepener, join R702 via Dewetsdorp or join R26 via Hobhouse, Tweespruit, join R707 via Senekal, Petrustein, Helbrow, Vereeniging, Meyerton, Alberton, Germiston, Boksburg, Benoni, Brakpan, Springs, Kemptonpark, Tembisa, Sandton, Randburg, Krugersdorp, Randfontein, Johannesburg, Soweto, Westonaria, Carletonville, Rustenburg, or join R30 via Virginia, Welkom, Odendaalsrus, Bothaville, Orkney, Stilfontein, Klerksdorp, Potchefstroom, Sasolburg, Sebokeng, Vanderbeilpark, Lichtenburg, Swartruggens, Pretoria, or join R26 via Hobhouse, Lady Brand, Ficksburg, Fouriesburg, Bethlehem, Harrismith, Vrede, Standerton, Ermelo, join N17 via Bethal, Secunda, Middleburg, join N4 via Komatipoort, or join R392 via Dordrecht, Indwe, Cala, join R56 via Elliot, Ugie, Maclear, Mount Fletcher, Matatiele, Kokstad, or join R61 via Cofimvaba, Engcobo, or join R409 via Tsomo, join N2 via Butterworth, Idutywa, Umtata, Tsolo, Qumbu, or join R56 towards Umzimkulu, Harding, Portshepston, Richmond, Durban, Richardsbay, Howick, Escourt, Ladysmith, or via Marikana, Britz, Garankuwa, Mabopane, Themba, Wambath, Modimolle, Polokwane to Musina and return either way.
- 7.1.1.3. Lady Frere AA (Lady Frere) (Origin), Lady Frere Taxi Rank (Destination) ecbrcchd2122(3201IO30014K00200439)From Jojweni, Zigquthu, Zwartwater, Qoqodala, Tsembeyi, Buffeldorrens, Mgqukhwebe, Bankies, Mhlanga, Macubeni, Guba, Maqubela, Greyspan, Cumakala, Ngqanda, Zingcaceni, Manyosi, Bhoqo, Ngonyama, Dubeni, Matyhantya, Makhapusi, Percy, Trust, Hala No. 1, Hala No. 2, or join second road towards Indwe, or unmarked gravel road via Maqashu, Ezingqolweni, Lower Ndonga, Soplan, Lubisi, Askenton, or via Ngcuka, Ngqoko, Bengu, Lanti, Mbinzana, Luqololo, Rwantsana, Tshatshu, Nkolonga, Sikhwanqeni, Nqiningana, Bolotwa, Mpotulo, Xonxa, Kundulu, Gqebenya, Cacadu, Mount Authur to Vaalbank Taxi Rank and return either way.
- 7.1.1.4. Queenstown (Origin), Cape Town CBD (City of Cape Town) (Destination) ecbrcchd129(3100HT4209SS10046141)From authorized Queenstown Rank, along N6, join R61, join R67 via Whittlesea, join N2 via Grahamstown and Somerset West to authorized Cape Town Rank and return.
- 7.1.1.5. Queenstown (Origin), Cape Town CBD (City of Cape Town) (Destination) ecbrcchd130(3100HT4209SS10046142)From authorized Queenstown Rank, along N6, join R61 via Cradock, join N9 via Graaff-Reinet and Uniondale, join N12 to Geoge, along N2 via Mossel Bay and Somerset West to authorized Cape Town Rank and return.
- 7.1.1.6. Queenstown (Origin), Mosselbay (Destination) ecbrcchd127(3100HT4100EE10046139)From authorized Queenstown Rank, along N6 to R61, along R61 to R67, along R67 via Whittlesea, join N2 via Grahamstown, Port Elizabeth and George to authorized Mosselbay Rank and return.
- 7.1.1.7. Queenstown (Origin), Durban CBD (Durban Metro) (Destination) ecbrcchd138(3100HT2206LS10046151)From authorized Queenstown Rank, along N6, along R61 via Cofimvaba to Umtata, along N2 via Qumbu and Mount Frere, bypassing Kokstad, along R56 via Umzimkulu and Pietermaritzburg, along N3 to authorized Durban Rank and return.
- 7.1.1.8. Queenstown (Origin), Ezibeleni AA (Queenstown) (Destination) ecbrcchd211(3100HT32041500046233)From authorized Queenstown rank, along N6 to Lessyton and Ezibeleni and return.
- 7.1.1.9. Queenstown (Origin), Molteno (Destination) ecbrcchd213(3100HT3100E510046235)From authorized Queenstown Rank, along N6, join R56 to Molteno and return.
- 7.1.1.1 Queenstown (Origin), Johannesburg Other (Johannesburg South) (Destination) -

- ecbrcchd214(3100HT12059J10046236)From authorized Queenstown Rank, along N6 via Aliwal North to Rouxville, along R26 via Wepener, Bethlehem, Frankfort, Vanderbijlpark and Vereeniging to authorized Johannesburg Rank and return.
- 7.1.1.1 Queenstown (Origin), Steynsburg (Destination) ecbrcchd122(3100HT3100K310046133)From authorized Queenstown Rank, along N6, join R56 via Molteno to authorized Steynsburg Rank and return.
- 7.1.1.1 Queenstown (Origin), Sterkstroom (Destination) ecbrcchd121(3100HT3100K210046132)From authorized Queenstown Rank, along N6, join R56 to authorized Sterkstroom Rank and return.
- 7.1.1.1 Queenstown (Origin), Lady Frere (Destination) ecbrcchd119(3100HT3100BC10046130)From authorized Queenstown Rank, along N6, join R396 to authorized Lady Frere Rank and return.
- 7.1.1.1 Queenstown (Origin), East London (Destination) ecbrcchd118(3100HT31004U10046129)From authorized Queenstown Rank, along N6 via Stutterheim, join Northeast Expressway, along Fitzpatrick Road to authorized East London Rank and return
- 7.1.1.1 Queenstown (Origin), King Williams Town (Destination) ecbrcchd116(3100HT31009P10046127)From authorized Queenstown Rank, along N6 to Stutterheim, join R346 to authorized King Williams Town Rank and return.
- 7.1.1.1 Queenstown (Origin), Tarkastad (Destination) ecbrcchd114(3100HT3100KJ10046125)From authorized Queenstown Rank, along R61 to Tarkastad and return.
- 7.1.1.1 Queenstown (Origin), Butterworth (Destination) ecbrcchd113(3100HT31002F10046124)From authorized Queenstown Rank, along N6, along R61, join Tsomo Raod via Nqamakwe to Ndabakazi junction, join N2 to authorized Butterworth Rank and return.
- 7.1.1.1 Queenstown (Origin), Cofimvaba (Destination) ecbrcchd112(3100HT31003910046123)From authorized Queenstown Rank, along N6, join R61 to Cofimvaba Rank and return.
- 7.1.1.1 Queenstown (Origin), Burgersdorp (Destination) ecbrcchd123(3100HT31002C10046134)From authorized Queenstown Rank, along N6, join R56 to Molteno, along R397 to authorized Burgersdorp Rank and return.
- 7.1.1.2 Queenstown (Origin), Port Elizabeth (Destination) ecbrcchd124(3100HT3100NP10046135)From authorized Queenstown Rank, along N6 to R61, along R61 to R67, along R67 via Whittlesea, join N2 via Grahamstown to authorized Port Elizabeth Rank and return.
- 7.1.1.2 Queenstown (Origin), George (Destination) ecbrcchd125(3100HT41006410046136)From authorized Queenstown Rank, along N6 to R61, along R61 to R67, along R67 via Whittlesea, join N2 via Grahamstown, Port Elizabeth and Knysna to authorized George Rank and return.
- 7.1.1.2 Queenstown (Origin), Sterkspruit (Destination) ecbrcchd132(3100HT3100K110046144)From authorized Queenstown Rank, along N6 via Jamestown to Aliwal North, along R58, along R392 via Herschel to authorized Sterkspruit Rank and return.
- 7.1.1.2 Queenstown (Origin), Welkom (Destination) ecbrcchd133(3100HT7100MF10046145)From authorized Queenstown Rank, along N6 via Aliwal North to Bloemfontein, along R30 via Theunissen to authorized Welkom Rank and return.
- 7.1.1.2 Queenstown (Origin), Johannesburg Other (Johannesburg South) (Destination) ecbrcchd134(3100HT12059J10046147)From authorized Queenstown Rank, along N6 via Aliwal North and Smithfield, join the N1 and bypass Bloemfontein, along N1 via Kroonstad and the Kroonval Toll Gate to authorized Johannesburg Rank and return.
- 7.1.1.2 Queenstown (Origin), Johannesburg Other (Johannesburg South) (Destination) ecbrcchd135(3100HT12059J10046148)From authorized Queenstown Rank, along N6 via Aliwal North to Bloemfontein, along R30 via Theunissen and Orkney to Klerksdorp, along N12 via Potchefstroom to authorized Johannesburg Rank and return.
- 7.1.1.2 Queenstown (Origin), Umtata (Destination) ecbrcchd136(3100HT3100LI10046149)From authorized Queenstown Rank, along N6, along R61, join Tsomo Raod via Nqamakwe to Ndabakazi junction, join N2, join Tsomo Raod via Nqamakwe to Ndabakazi junction, join N2 via Butterworth to authorized Umtata Rank and return.
- 7.1.1.2 Queenstown (Origin), Umtata (Destination) ecbrcchd137(3100HT3100LI10046150)From authorized Queenstown Rank, along N6, along R61 via Cofimvaba and Engcobo to authorized Umtata Rank and return.
- 7.1.1.2 Queenstown (Origin), Vaalbank (Queenstown) (Destination) ecbrcchd212(3100HT320AGR00047758)From authorized Queenstown Rank, along N6 to Vaalbank and return (May operate in reverse direction).
- 7.1.1.2 Queenstown (Origin), Cape Town CBD (City of Cape Town) (Destination) ecbrcchd131(3100HT4209SS10046143)From authorized Queenstown Rank, along N6, join R61 via Cradock, join N9 to Aberdeen, along R61 to Beaufort West, along

N1 via Laingsburg and Paarl to authorized Cape Town Rank and return.

- Queenstown (Origin), George (Destination) ecbrcchd126(3100HT41006410046137)From authorized Queenstown Rank, along N6, along R61 via Cradock, join N9, along N9 via Graaff Reinet and Uniondale, join N12, along N12 to authorized George Rank and return.
- Queenstown (Origin), Mosselbay (Destination) ecbrcchd128(3100HT4100EE10046140)From authorized Queenstown 7.1.1.3 Rank, along N6, along R61 via Cradock, join N9, along N9 via Graaff Reinet and Uniondale, join N12, along N12 to George, along N2 to authorized Mosselbay Rank and return.
- 1) AOECCHLB112092) M. BHANTI 7001046619087

3) P.O. BOX 506, COFIMVABA, COFIMVABA, 5380 COFIMVABA TAXI ASSOCIATION

4) not available New OI 5) 1 x 21 (Seating) Gazette Number: CHRIS HANI (20 Oct 2015)

6)

- 7.1.) Proposed List of Routes
- 7.1.1.) Minibus taxi-type service
- 7.1.1.1. Cofimvaba (Origin), Pretoria (Destination) ecbrcud118(3100391100HM10047005)From Cofimvaba taxi rank join R61 and N6 to Queenstown, Jamestown Aliwal North, Rouxville, Smithfield, Reedersburg, Bloemfontein, Welkom, Orkney, Klerksdorp, Rustenburg, join N1 to Johannesburg, Kroonstad, Parys, Vereeniging, Sasol, Pretoria and retun.
- 7.1.1.2. Cofimvaba (Origin), Durban Metro (Destination) ecbrcud117(31003921004R10047002)From Cofimvaba taxi rank join R61 to Ngcobo, Umthatha, join N2 via Tsolo to Qumbu, Mt Frere, Mt'Ayliff, Kokstad, Umzimkhulu join R56 to Durban.
- 7.1.1.3. Cofimvaba (Origin), Cape Town CBD (City of Cape Town) (Destination) ecbrcud116(3100394209SS10047001)Taxi passengers and their personal effects from Cofimvaba taxi rank join R61 and N6 to Queenstown, Tarkastad, Cradock, Graafreinet join N9 to Arbdeen, Beaufort West, Langeen, Lainsburg, Tourism, Deperence, Worcester, Paarl, Khayelitsha, Langa, Gugulethu, Nyanga, Capetown and return the same route
- 7.1.1.4. Cofimvaba (Origin), East London (Destination) ecbrcud119(31003931004U10047006)From Cofimvaba taxi rank join R61 and T36 to Tsomo, Ngqamakwe, Ndabakazi, join N2 to Kei River to East London and return.
- 7.1.1.5. Cofimvaba (Origin), Butterworth (Destination) ecbrcud120(31003931002F10047007)From Cofimvaba taxi rank join R61 and T36 to Tsomo, NNdabakazi to Butterworth and return.
- 7.1.1.6. Cofimvaba (Origin), King Williams Town (Destination) ecbrcud121(31003931009P10047008)From Cofimvaba taxi rank join R61 and N6 to Cathcart, Stutterheim to King William's town and return
- 7.1.1.7. Cofimvaba (Origin), Port Elizabeth (Destination) ecbrcud122(3100393100NP10047009)From Cofimvaba taxi rank join T61 and N6 to Cathcart, Seymour, Fort Beafort, Grahamstown join N2 to Port Elizabeth and return on the same route with passengers.
- 1) AOECCHLB112122) ZA TOSE 5610095735081

3) PO BOX 2119, KOMANI, QUEENSTOWN, 5320 QUEENSTOWN UNCEDO TAXI ASSOCIATION

4) LECCHLB26794 Replacement of Vehicle

5) 1 x 15 (Seating)

6)

Gazette Number: CHRIS HANI (20 Oct 2015)

- 7.1.) Proposed List of Routes
- 7.1.1.) Minibus taxi-type service
- 7.1.1.1. Queenstown (Origin), Cofimvaba (Destination) ecbrcchd112(3100HT31003910046123)From authorized Queenstown Rank, along N6, join R61 to Cofimvaba Rank and return.
- 7.1.1.2. Queenstown (Origin), Butterworth (Destination) ecbrcchd113(3100HT31002F10046124)From authorized Queenstown Rank, along N6, along R61, join Tsomo Raod via Ngamakwe to Ndabakazi junction, join N2 to authorized Butterworth Rank and return.
- 7.1.1.3. Queenstown (Origin), Tarkastad (Destination) ecbrcchd114(3100HT3100KJ10046125)From authorized Queenstown Rank, along R61 to Tarkastad and return.
- 7.1.1.4. Queenstown (Origin), Cradock (Destination) ecbrcchd115(3100HT31003H10046126)From authorized Queenstown Rank, along R61 via Tarkastad to Cradock and return.
- 7.1.1.5. Queenstown (Origin), King Williams Town (Destination) ecbrcchd116(3100HT31009P10046127)From authorized Queenstown Rank, along N6 to Stutterheim, join R346 to authorized King Williams Town Rank and return.

- 7.1.1.6. Queenstown (Origin), Mdantsane (East London) (Destination) ecbrcchd117(3100HT3204IW10046128)From authorized Queenstown Rank, along N6 to Stutterheim, join R346 to King Williams Town, along N2 to authorized Mdantsane Rank and return.
- 7.1.1.7. Queenstown (Origin), East London (Destination) ecbrcchd118(3100HT31004U10046129)From authorized Queenstown Rank, along N6 via Stutterheim, join Northeast Expressway, along Fitzpatrick Road to authorized East London Rank and return
- 7.1.1.8. Queenstown (Origin), Lady Frere (Destination) ecbrcchd119(3100HT3100BC10046130)From authorized Queenstown Rank, along N6, join R396 to authorized Lady Frere Rank and return.
- 7.1.1.9. Queenstown (Origin), Dordrecht (Destination) ecbrcchd120(3100HT31004H10046131)From authorized Queenstown Rank, along R392 to authorized Dordrecht Rank and return.
- 7.1.1.1 Queenstown (Origin), Sterkstroom (Destination) ecbrcchd121(3100HT3100K210046132)From authorized Queenstown Rank, along N6, join R56 to authorized Sterkstroom Rank and return.
- 7.1.1.1 Queenstown (Origin), Steynsburg (Destination) ecbrcchd122(3100HT3100K310046133)From authorized Queenstown Rank, along N6, join R56 via Molteno to authorized Steynsburg Rank and return.
- 7.1.1.1 Queenstown (Origin), Burgersdorp (Destination) ecbrcchd123(3100HT31002C10046134)From authorized Queenstown Rank, along N6, join R56 to Molteno, along R397 to authorized Burgersdorp Rank and return.
- 7.1.1.1 Queenstown (Origin), Port Elizabeth (Destination) ecbrcchd124(3100HT3100NP10046135)From authorized Queenstown Rank, along N6 to R61, along R61 to R67, along R67 via Whittlesea, join N2 via Grahamstown to authorized Port Elizabeth Rank and return.
- 7.1.1.1 Queenstown (Origin), George (Destination) ecbrcchd125(3100HT41006410046136)From authorized Queenstown Rank, along N6 to R61, along R61 to R67, along R67 via Whittlesea, join N2 via Grahamstown, Port Elizabeth and Knysna to authorized George Rank and return.
- 7.1.1.1 Queenstown (Origin), George (Destination) ecbrcchd126(3100HT41006410046137)From authorized Queenstown Rank, along N6, along R61 via Cradock, join N9, along N9 via Graaff Reinet and Uniondale, join N12, along N12 to authorized George Rank and return.
- 7.1.1.1 Queenstown (Origin), Mosselbay (Destination) ecbrcchd127(3100HT4100EE10046139)From authorized Queenstown Rank, along N6 to R61, along R61 to R67, along R67 via Whittlesea, join N2 via Grahamstown, Port Elizabeth and George to authorized Mosselbay Rank and return.
- 7.1.1.1 Queenstown (Origin), Mosselbay (Destination) ecbrcchd128(3100HT4100EE10046140)From authorized Queenstown Rank, along N6, along R61 via Cradock, join N9, along N9 via Graaff Reinet and Uniondale, join N12, along N12 to George, along N2 to authorized Mosselbay Rank and return.
- 7.1.1.1 Queenstown (Origin), Cape Town CBD (City of Cape Town) (Destination) ecbrcchd129(3100HT4209SS10046141)From authorized Queenstown Rank, along N6, join R61, join R67 via Whittlesea, join N2 via Grahamstown and Somerset West to authorized Cape Town Rank and return.
- 7.1.1.1 Queenstown (Origin), Cape Town CBD (City of Cape Town) (Destination) ecbrcchd130(3100HT4209SS10046142)From authorized Queenstown Rank, along N6, join R61 via Cradock, join N9 via Graaff-Reinet and Uniondale, join N12 to Geoge, along N2 via Mossel Bay and Somerset West to authorized Cape Town Rank and return.
- 7.1.1.2 Queenstown (Origin), Cape Town CBD (City of Cape Town) (Destination) ecbrcchd131(3100HT4209SS10046143)From authorized Queenstown Rank, along N6, join R61 via Cradock, join N9 to Aberdeen, along R61 to Beaufort West, along N1 via Laingsburg and Paarl to authorized Cape Town Rank and return.
- 7.1.1.2 Queenstown (Origin), Sterkspruit (Destination) ecbrcchd132(3100HT3100K110046144)From authorized Queenstown Rank, along N6 via Jamestown to Aliwal North, along R58, along R392 via Herschel to authorized Sterkspruit Rank and return.
- 7.1.1.2 Queenstown (Origin), Welkom (Destination) ecbrcchd133(3100HT7100MF10046145)From authorized Queenstown Rank, along N6 via Aliwal North to Bloemfontein, along R30 via Theunissen to authorized Welkom Rank and return.
- 7.1.1.2 Queenstown (Origin), Johannesburg Other (Johannesburg South) (Destination) ecbrcchd134(3100HT12059J10046147)From authorized Queenstown Rank, along N6 via Aliwal North and Smithfield, join the N1 and bypass Bloemfontein, along N1 via Kroonstad and the Kroonval Toll Gate to authorized Johannesburg Rank and return.
- 7.1.1.2 Queenstown (Origin), Johannesburg Other (Johannesburg South) (Destination) -

- ecbrcchd135(3100HT12059J10046148)From authorized Queenstown Rank, along N6 via Aliwal North to Bloemfontein, along R30 via Theunissen and Orkney to Klerksdorp, along N12 via Potchefstroom to authorized Johannesburg Rank and return.
- 7.1.1.2 Queenstown (Origin), Umtata (Destination) ecbrcchd136(3100HT3100LI10046149)From authorized Queenstown Rank, along N6, along R61, join Tsomo Raod via Nqamakwe to Ndabakazi junction, join N2, join Tsomo Raod via Nqamakwe to Ndabakazi junction, join N2 via Butterworth to authorized Umtata Rank and return.
- 7.1.1.2 Queenstown (Origin), Queenstown (Destination) ecbrcchd108(3100HT3100HT00046119)From authorized Queenstown Rank, along Victoria Road to Mlungisi and return.
- 7.1.1.2 Queenstown (Origin), Ilinge (Queenstown) (Destination) ecbrcchd109(3100HT320AGM00046120)From authorized Queenstown rank, along N6 to Lessyton, Ezibeleni and Ilinge and return.
- 7.1.1.2 Queenstown (Origin), Thornhill (Tsolwana Rural) (Destination) ecbrcchd110(3100HT3200IJ10046121)From authorized Queenstown Rank, along R61 to Thornhill Rank and return.
- 7.1.1.2 Queenstown (Origin), Whittlesea/Sada (Destination) ecbrcchd111(3100HT3100MO00046122)From authorized Queenstown Rank, along N6, join R67 to authorized Whittlesea Rank and return.
- 7.1.1.3 Queenstown (Origin), Umtata (Destination) ecbrcchd137(3100HT3100LI10046150)From authorized Queenstown Rank, along N6, along R61 via Cofimvaba and Engcobo to authorized Umtata Rank and return.
- 7.1.1.3 Queenstown (Origin), Durban CBD (Durban Metro) (Destination) ecbrcchd138(3100HT2206LS10046151)From authorized Queenstown Rank, along N6, along R61 via Cofimvaba to Umtata, along N2 via Qumbu and Mount Frere, bypassing Kokstad, along R56 via Umzimkulu and Pietermaritzburg, along N3 to authorized Durban Rank and return.

1) AOECCHLB11213 2) M SINGAPI 7003085603089

 POLA PARK 2, ELLIOT, ELLIOT, 5460 Elliot Taxi Association

4) not available New OL

Gazette Number: CHRIS HANI (20 Oct 2015)

- 7.1.) Proposed List of Routes
- 7.1.1.) Minibus taxi-type service
- 7.1.1.1. Elliot (Origin), Cape Town CBD (City of Cape Town) (Destination) ecbrcchd247(3100544209SS10048013)From Elliot to Queenstown, Tarkastad, Cradock, Graaff Reinet, Aberdeen, Beaufort West, Cape Town and return.

5) 1 x 15 (Seating)

- 7.1.1.2. Elliot (Origin), Pietermaritzburg (PMB/Msunduzi) (Destination) ecbrcchd245(31005422068T10048012)From Elliot taxi rank to Ugie, Maclear, Tsolo, Ioin N2 to Durban, Pietermaritzburg and return.
- 7.1.1.3. Elliot (Origin), Port Elizabeth (Destination) ecbrcchd248(3100543100NP10048011)From Elliot taxi rank to Queenstown, Fort Beaufort, Grahamstown, Port Elizabeth and return.
- 7.1.1.4. Elliot (Origin), Cape Town CBD (City of Cape Town) (Destination) ecbrcchd246(3100544209SS10048010)From Elliot Taxi rank to Engcobo, join R61 to Tsomo, Ngqamakwe, join N2 to East London, King William's Town, Grahamstown, Port Elizabeth, Cape Town and return.
- 7.1.1.5. Elliot (Origin), Rustenburg (Destination) ecbrcchd249(3100546100IN10048009)From Elliot Taxi rank to Barkley East, Aliwal North, Bloemfontein, Welkom, Klerksdorp, Ventersdorp, Rustenburg and return.
- 7.1.1.6. Elliot (Origin), Johannesburg Other (Johannesburg South) (Destination) ecbrcchd010(31005412059J10045988)From authorized Elliot Rank, along R58 via Aliwal North then along N6 through Smithfield, join the N1 and bypass Bloemfontein, along N1 to Kroonstad, along R76 via Orkney to Klerksdorp, along N12 via Potchefstroom to authorized Johannesburg Rank and return.
- 7.1.1.7. Elliot (Origin), Cape Town CBD (City of Cape Town) (Destination) ecbrcchd009(3100544209SS10045987)From authorized Elliot Rank, along R56 via Molteno to Middelburg, along N9 to N10 turn-off to Hanover, then along N1 via Beaufort West and Laingsburg to authorized Cape Town Rank and return.
- 7.1.1.8. Elliot (Origin), Barkly East (Destination) ecbrcchd008(31005431000U10045986)From authorized Elliot Rank, along R58 to Barkly East Rank and return. (May be operated in reverse direction)
- 7.1.1.9. Elliot (Origin), Indwe (Destination) ecbrcchd007(31005431008I10045985)From authorized Elliot Rank, along R56 to Indwe Rank and return.
- 7.1.1.1 Elliot (Origin), Engcobo (Destination) ecbrcchd006(31005431005D10045984)From authorized Elliot Rank, unmarked

road via Cala Pass to Engcobo and return.

- 7.1.1.1 Elliot (Origin), Ugie (Destination) ecbrcchd005(3100543100L810045983)From authorized Elliot Rank, along R56 to Ugie Rank and return.
- 7.1.1.1 Elliot (Origin), Cala (Destination) ecbrcchd004(31005431002G00045982)From authorized Elliot Rank, along R396 to Cala Rank and return.

1) AOECCHLB11321 2) M. NGWANE 6211045821086

3) P.O. BOX 214, TSOMO, TSOMO, 5400 TSOMO TAXI

New OI

ASSOCIATION 5) 1 x 15 (Seating)

4) not available 6)

Gazette Number: CHRIS HANI (20 Oct 2015)

- 7.1.) Proposed List of Routes
- 7.1.1.) Minibus taxi-type service
- 7.1.1.1. Tsomo (Origin), Tsomo (Destination) ecbrcchd200(3100L23100L200046220)From Tsomo Rank to Ggoggora or Ncora and return.
- 7.1.1.2. Tsomo (Origin), Cofimvaba (Destination) ecbrcchd201(3100L231003900046221)From Tsomo Rank, along T1, along R61 to Cofimvaba Rank and return.
- 7.1.1.3. Tsomo (Origin), Engcobo (Destination) ecbrcchd202(3100L231005D10046222)From Tsomo Rank, along T1, along R61 to Engcobo Rank and return.
- 7.1.1.4. Tsomo (Origin), Butterworth (Destination) ecbrcchd203(3100L231002F10046223)From Tsomo Rank, along T1, join N2 to Butterworth and return.
- 7.1.1.5. Tsomo (Origin), Kentani (Destination) ecbrcchd204(3100L231009G10046224)From Tsomo Rank, along T1, join N2 to Butterworth, along gravel road to Kentani and return.
- 7.1.1.6. Tsomo (Origin), Nqamakwe AA (Mnquma Rural) (Destination) ecbrcchd205(3100L23202OK10046226)From Tsomo Rank, along T1 to Nqamakwe and return.
- 7.1.1.7. Tsomo (Origin), East London (Destination) ecbrcchd206(3100L231004U10046227)From Tsomo Rank, along T1, along N2, join Northeast Expressway to authorized East London Rank and return.
- 7.1.1.8. Tsomo (Origin), Port Elizabeth (Destination) ecbrcchd207(3100L23100NP10046228)From Tsomo Rank, along T1, join N2 to Komga, along R63 to King Williams Town, join N2 to authorized Port Elizabeth Rank and return.
- 7.1.1.9. Tsomo (Origin), Cape Town CBD (City of Cape Town) (Destination) ecbrcchd208(3100L24209SS10046230)From Tsomo Rank, along T1, along R61, along N6 to Queenstown, along R61 via Cradock to N9, along N9 via Graaff-Reinet to Aberdeen, along R61 to Beaufort West, along N1 through Laingsburg and Paarl to authorized Cape Town Rank and
- Tsomo (Origin), Johannesburg Other (Johannesburg South) (Destination) ecbrcchd209(3100L212059J10046231)From 7.1.1.1 Tsomo Rank, along T1, along R61, join N6 via Queenstown, join N1 bypassing Bloemfontein via Kroonstad to authorized Johannesburg Rank and return.
- 7.1.1.1 Tsomo (Origin), Durban Metro (Destination) ecbrcchd210(3100L221004R10046232)From Tsomo Rank, along T1, along R61 via Engcobo to Umtata, along N2 via Mount Frere and Port Shepstone to authorized Durban Rank and return.

1) AOECCHLB11336 2) QHAMISA ACCOMODATION CC

QHAMISA ACCOMODATION CC

3) P.O BOX 368, CALA, CALA, 5455

1094002HD0007

4) not available New OL 5) 1 x 7 (Seating)

- 7.1.) Proposed List of Routes
- 7.1.1.) Charter service
- 7.1.1.1. Cala (Origin), Cala (Destination) ecbrcchdchar010(31002G31002G00135995)The conveyence of persons and their personal effects on pre-arranged trips from Cala to points within RSA and return back. No passengers to be picked up on the route

1) AOECCHLB11336 2) SINDILE GAXELA 7502026929081

8

3) P.O BOX 245, CALA, CALA, 5455

not available

New OL

5) 1 x 13 (Seating)

6)

Gazette Number: CHRIS HANI (20 Oct 2015)

7.1.) Proposed List of Routes

7.1.1.) Charter service

7.1.1.1. Cala (Origin), Cala (Destination) - ecbrcchdchar010(31002G31002G00135995)The conveyence of persons and their personal effects on pre-arranged trips from Cala to points within RSA and return back. No passengers to be picked up on the route

1) AOECCHLB11337 2) W P Busakwe 5706255735083

3) 6967 MGQANTO ROAD, LOWER CROSS ROADS, PHILIPPI, 7784 United Engcobo Taxi Association

4) not available

5) 1 x 21 (Seating)

6)

New OL

Gazette Number: CHRIS HANI (20 Oct 2015)

7.1.) Proposed List of Routes

7.1.1.) Minibus taxi-type service

- 7.1.1.1. Engcobo (Origin), Kokstad (Destination) ecbrcchd238(31005D21009Z10047010)Passengers and their personal effects from Ngcobo join R61 to Umthatha join N2 to Tsolo, Qumbu, Mt'Frere, Mt' Ayliff, Kokstad, Mgababa and return
- 7.1.1.2. Engcobo (Origin), JOHANNESBURG PARK CITY MAIN TAXI RANK (Destination) ecbrcchd2442(31005D1001S010200559)From Engcobo via Elliot, Barkly East, Lady Grey, Sterkspruit, Zastron, Wepener, Hobhouse, Tweespruit, Verkeerdevlei, join N1 via Lady Brand, Clocolan, Wellington, Senekal, Heilbron, Sasolburg, Vereeniging, Natalspruit, Germiston, Voslorus, Daveyton, Witbank or via Indwe, Dordrecht, Jamestown, Aliwal North, Rouxville, Smithfield, Redersburg, Bloemfontein, join N1 via Wynburg, Ventersburg, Kroonstad, Pretoria, Polokwane, or via Brandfort, Theunissen, Welkom, Virginia, Orkney, Klerksdorp, Ventersdorp, Rustenburg, Northern, Thabazimbi, Liphalele, or via Parys, Fochville Carletonville to Johannesburg and return either way
- 7.1.1.3. Engcobo (Origin), Cape Town Taxi Rank(Cape Town) (Destination) ecbrcchd2441(31005D4000WB10200558)From Engcobo Taxi Rank via Tsomo, Cofimvaba, Queenstown, take R61 via Tarkastad, Cradock join Graaff-Reinet, Aberdeen, Bloemfontein, Leeu-Gamka, Laingsburg, Toiseriver, Worcester, Paarl take N6 via Cathcart, Stutterheim, King William's Town, East London, Port Alfred, Alexandria, or join R67 via Whittlesea, Fort Beaufort, Grahamstown, join N2 via Port Elizabeth, Humansdorp, Plettenberg bay, Knysna, Wilderness, George, Mosselbay, Riversdale, Heideberg, Swellendam via Montagu or join R72 via Durbanville, Bellville, Milnerton, Kraaifontein, Kuilsriver, Stellenbosch join N2 via Caledon, Campsbay, Grabouw, Somerset west, Strand or join R397 via Molteno, Burgersdorp, Bethuli, Steynsberg, Middleburg or join N9 via Willowmore, Uniondale join N12 via Oudtshoorn, join R62 via Ladysmith, via Ceres, Wellington, Boland area, Khayelitsha, Nyanga, Phillipi, Langa to Cape Town and return either way.
- 7.1.1.4. Engcobo (Origin), Durban Taxi Rank (Destination) ecbrcchd2440(31005D20018410200557)From Engcobo Taxi Rang towards Mqanduli via Idutywa, Port St Johns, Lusikisiki, Flagstaff, Bizana, Port Edward or via Bulwa, Underberg, Bethlehem, Villiers, Standerton or towards Umtata via Tsolo Qumbu, Mount Frere, Mount Ayliff, Kokstad, Umzimkulu, Ixopo, Pietermaritzburg or via Portshepston to Durban and return either way.
- 7.1.1.5. Engcobo (Origin), Welkom (Via Point 1), Rustenburg (Via Point 2), Klerksdorp (Destination) ecbrcchd244(31005D61009S10047016)From Ngcobo taxi rank join R30 to Welkom, Rusternburg, Klerksdorp and return on the same route
- 7.1.1.6. Engcobo (Origin), Pietermaritzburg (PMB/Msunduzi) (Destination) ecbrcchd243(31005D22068T10047015)From Ngcobo taxi rank join R61 to Umthatha join N2 to Umzimkhulu join R56 to Matatiele, Mt'Fletcher, Ixhopo, Richmond, Pietermaritzburg and return
- 7.1.1.7. Engcobo (Origin), Paarl (Destination) ecbrcchd239(31005D4100GH10047011)From Ngcobo taxi rank join R61 to Tsomo, Cofimvaba, Queenstown, Tarkatad, Cradock, Graafreinet, Arbedeen, Beaufort West, Lynsburg, Toiseriver, Wocester, Paarl and return
- 7.1.1.8. Engcobo (Origin), Cape Town CBD (City of Cape Town) (Destination) ecbrcchd240(31005D4209SS10047012)From Ngcobo taxi rank join R61 to Umthatha via Mqanduli, join N2 to Idutywa, Butterworth, East London, King Williams'town, Grahamstown, Port Elizabeth, Cape Town and return.
- 7.1.1.9. Engcobo (Origin), Bizana (Destination) ecbrcchd241(31005D31001F10047013)From Ngcobo taxi rank join R61 to Umthatha Lebode, Ngqeleni, Port St Johns, Flagstaff, Bizana and return
- 7.1.1.1 Engcobo (Origin), Pretoria (Destination) ecbrcchd242(31005D1100HM10047014)From Ngcobo taxi rank join N1 to Bloemfontein, Germiston, Johannesburg, Pretoria and return.

1) AOECCHLB11337 2) W P Busakwe 5706255735083 3 New OL

3) 6967 MGQANTO ROAD, LOWER CROSS ROADS, PHILIPPI, 7784 United Engcobo Taxi Association

4) not available

5) 1 x 15 (Seating)

6)

Gazette Number: CHRIS HANI (20 Oct 2015)

- 7.1.) Proposed List of Routes
- 7.1.1.) Minibus taxi-type service
- 7.1.1.1. Engcobo (Origin), Kokstad (Destination) ecbrcchd238(31005D21009Z10047010)Passengers and their personal effects from Ngcobo join R61 to Umthatha join N2 to Tsolo, Qumbu, Mt'Frere, Mt' Ayliff, Kokstad, Mgababa and return
- 7.1.1.2. Engcobo (Origin), Paarl (Destination) ecbrcchd239(31005D4100GH10047011)From Ngcobo taxi rank join R61 to Tsomo, Cofimvaba, Queenstown, Tarkatad, Cradock, Graafreinet, Arbedeen, Beaufort West, Lynsburg, Toiseriver, Wocester, Paarl and return
- 7.1.1.3. Engcobo (Origin), Cape Town CBD (City of Cape Town) (Destination) ecbrcchd240(31005D4209SS10047012)From Ngcobo taxi rank join R61 to Umthatha via Mqanduli, join N2 to Idutywa, Butterworth, East London, King Williams'town, Grahamstown, Port Elizabeth, Cape Town and return.
- 7.1.1.4. Engcobo (Origin), Bizana (Destination) ecbrcchd241(31005D31001F10047013)From Ngcobo taxi rank join R61 to Umthatha Lebode, Ngqeleni, Port St Johns, Flagstaff, Bizana and return
- 7.1.1.5. Engcobo (Origin), Pretoria (Destination) ecbrcchd242(31005D1100HM10047014)From Ngcobo taxi rank join N1 to Bloemfontein, Germiston, Johannesburg, Pretoria and return.
- 7.1.1.6. Engcobo (Origin), Pietermaritzburg (PMB/Msunduzi) (Destination) ecbrcchd243(31005D22068T10047015)From Ngcobo taxi rank join R61 to Umthatha join N2 to Umzimkhulu join R56 to Matatiele, Mt'Fletcher, Ixhopo, Richmond, Pietermaritzburg and return
- 7.1.1.7. Engcobo (Origin), Welkom (Via Point 1), Rustenburg (Via Point 2), Klerksdorp (Destination) ecbrcchd244(31005D61009S10047016)From Ngcobo taxi rank join R30 to Welkom, Rusternburg, Klerksdorp and return on the same route
- 7.1.1.8. Engcobo (Origin), JOHANNESBURG PARK CITY MAIN TAXI RANK (Destination) ecbrcchd2442(31005D1001S010200559)From Engcobo via Elliot, Barkly East, Lady Grey, Sterkspruit, Zastron, Wepener, Hobhouse, Tweespruit, Verkeerdevlei, join N1 via Lady Brand, Clocolan, Wellington, Senekal, Heilbron, Sasolburg, Vereeniging, Natalspruit, Germiston, Voslorus, Daveyton, Witbank or via Indwe, Dordrecht, Jamestown, Aliwal North, Rouxville, Smithfield, Redersburg, Bloemfontein, join N1 via Wynburg, Ventersburg, Kroonstad, Pretoria, Polokwane, or via Brandfort, Theunissen, Welkom, Virginia, Orkney, Klerksdorp, Ventersdorp, Rustenburg, Northern, Thabazimbi, Liphalele, or via Parys, Fochville Carletonville to Johannesburg and return either way
- 7.1.1.9. Engcobo (Origin), Cape Town Taxi Rank(Cape Town) (Destination) ecbrcchd2441(31005D4000WB10200558)From Engcobo Taxi Rank via Tsomo, Cofimvaba, Queenstown, take R61 via Tarkastad, Cradock join Graaff-Reinet, Aberdeen, Bloemfontein, Leeu-Gamka, Laingsburg, Toiseriver, Worcester, Paarl take N6 via Cathcart, Stutterheim, King William's Town, East London, Port Alfred, Alexandria, or join R67 via Whittlesea, Fort Beaufort, Grahamstown, join N2 via Port Elizabeth, Humansdorp, Plettenberg bay, Knysna, Wilderness, George, Mosselbay, Riversdale, Heideberg, Swellendam via Montagu or join R72 via Durbanville, Bellville, Milnerton, Kraaifontein, Kuilsriver, Stellenbosch join N2 via Caledon, Campsbay, Grabouw, Somerset west, Strand or join R397 via Molteno, Burgersdorp, Bethuli, Steynsberg, Middleburg or join N9 via Willowmore, Uniondale join N12 via Oudtshoorn, join R62 via Ladysmith, via Ceres, Wellington, Boland area, Khayelitsha, Nyanga, Phillipi, Langa to Cape Town and return either way.
- 7.1.1.1 Engcobo (Origin), Durban Taxi Rank (Destination) ecbrcchd2440(31005D20018410200557)From Engcobo Taxi Rang towards Mganduli via Idutywa, Port St Johns, Lusikisiki, Flagstaff, Bizana, Port Edward or via Bulwa, Underberg, Bethlehem, Villiers, Standerton or towards Umtata via Tsolo Qumbu, Mount Frere, Mount Ayliff, Kokstad, Umzimkulu, Ixopo, Pietermaritzburg or via Portshepston to Durban and return either way.

1) AOECCHLB11338 2) N.C. MSILENE 5109250165085

3) P.O. BOX 4, ENGCOBO, ENGCOBO, 5050 United Engcobo Taxi Association

4) not available New OL 5) 1 x 14 (Seating)

Gazette Number: CHRIS HANI (20 Oct 2015)

- 7.1.) Proposed List of Routes
- 7.1.1.) Minibus taxi-type service
- 7.1.1.1. Engcobo (Origin), Kokstad (Destination) ecbrcchd238(31005D21009Z10047010)Passengers and their personal effects

- from Nacobo join R61 to Umthatha join N2 to Tsolo, Qumbu, Mt'Frere, Mt' Avliff, Kokstad, Maababa and return
- 7.1.1.2. Engcobo (Origin), Paarl (Destination) ecbrcchd239(31005D4100GH10047011)From Ngcobo taxi rank join R61 to Tsomo, Cofimvaba, Queenstown, Tarkatad, Cradock, Graafreinet, Arbedeen, Beaufort West, Lynsburg, Toiseriver, Wocester, Paarl and return
- 7.1.1.3. Engcobo (Origin), Cape Town CBD (City of Cape Town) (Destination) ecbrcchd240(31005D4209SS10047012)From Ngcobo taxi rank join R61 to Umthatha via Mqanduli, join N2 to Idutywa, Butterworth, East London, King Williams'town, Grahamstown, Port Elizabeth, Cape Town and return.
- 7.1.1.4. Engcobo (Origin), Bizana (Destination) ecbrcchd241(31005D31001F10047013)From Ngcobo taxi rank join R61 to Umthatha Lebode, Ngqeleni, Port St Johns, Flagstaff, Bizana and return
- 7.1.1.5. Engcobo (Origin), Pretoria (Destination) ecbrcchd242(31005D1100HM10047014)From Ngcobo taxi rank join N1 to Bloemfontein, Germiston, Johannesburg, Pretoria and return.
- 7.1.1.6. Engcobo (Origin), Pietermaritzburg (PMB/Msunduzi) (Destination) ecbrcchd243(31005D22068T10047015)From Ngcobo taxi rank join R61 to Umthatha join N2 to Umzimkhulu join R56 to Matatiele, Mt'Fletcher, Ixhopo, Richmond, Pietermaritzburg and return
- 7.1.1.7. Engcobo (Origin), Welkom (Via Point 1), Rustenburg (Via Point 2), Klerksdorp (Destination) ecbrcchd244(31005D61009S10047016)From Ngcobo taxi rank join R30 to Welkom, Rusternburg, Klerksdorp and return on the same route
- 7.1.1.8. Engcobo (Origin), Cape Town Taxi Rank(Cape Town) (Destination) ecbrcchd2441(31005D4000WB10200558)From Engcobo Taxi Rank via Tsomo, Cofimvaba, Queenstown, take R61 via Tarkastad, Cradock join Graaff-Reinet, Aberdeen, Bloemfontein, Leeu-Gamka, Laingsburg, Toiseriver, Worcester, Paarl take N6 via Cathcart, Stutterheim, King William's Town, East London, Port Alfred, Alexandria, or join R67 via Whittlesea, Fort Beaufort, Grahamstown, join N2 via Port Elizabeth, Humansdorp, Plettenberg bay, Knysna, Wilderness, George, Mosselbay, Riversdale, Heideberg, Swellendam via Montagu or join R72 via Durbanville, Bellville, Milnerton, Kraaifontein, Kuilsriver, Stellenbosch join N2 via Caledon, Campsbay, Grabouw, Somerset west, Strand or join R397 via Molteno, Burgersdorp, Bethuli, Steynsberg, Middleburg or join N9 via Willowmore, Uniondale join N12 via Oudtshoorn, join R62 via Ladysmith, via Ceres, Wellington, Boland area, Khayelitsha, Nyanga, Phillipi, Langa to Cape Town and return either way.
- 7.1.1.9. Engcobo (Origin), JOHANNESBURG PARK CITY MAIN TAXI RANK (Destination) ecbrcchd2442(31005D1001S010200559)From Engcobo via Elliot, Barkly East, Lady Grey, Sterkspruit, Zastron, Wepener, Hobhouse, Tweespruit, Verkeerdevlei, join N1 via Lady Brand, Clocolan, Wellington, Senekal, Heilbron, Sasolburg, Vereeniging, Natalspruit, Germiston, Voslorus, Daveyton, Witbank or via Indwe, Dordrecht, Jamestown, Aliwal North, Rouxville, Smithfield, Redersburg, Bloemfontein, join N1 via Wynburg, Ventersburg, Kroonstad, Pretoria, Polokwane, or via Brandfort, Theunissen, Welkom, Virginia, Orkney, Klerksdorp, Ventersdorp, Rustenburg, Northern, Thabazimbi, Liphalele, or via Parys, Fochville Carletonville to Johannesburg and return either way
- 7.1.1.1 Engcobo (Origin), Durban Taxi Rank (Destination) ecbrcchd2440(31005D20018410200557)From Engcobo Taxi Rang towards Mqanduli via Idutywa, Port St Johns, Lusikisiki, Flagstaff, Bizana, Port Edward or via Bulwa, Underberg, Bethlehem, Villiers, Standerton or towards Umtata via Tsolo Qumbu, Mount Frere, Mount Ayliff, Kokstad, Umzimkulu, Ixopo, Pietermaritzburg or via Portshepston to Durban and return either way.

- 1) AOECCHLB10975 2) N Nkalimeva 6001011203082
- 4) not available New OL

6)

- 3) PO Langdon, Ngcobo, Eastern Cape, 5050 United Engcobo Taxi Association
- 5) 1 x 15 (Seating)

Gazette Number: CHRIS HANI (20 Oct 2015)

- 7.1.) Proposed List of Routes
- 7.1.1.) Minibus taxi-type service
- 7.1.1.1. Engcobo (Origin), Kokstad (Destination) ecbrcchd238(31005D21009Z10047010)Passengers and their personal effects from Ngcobo join R61 to Umthatha join N2 to Tsolo, Qumbu, Mt'Frere, Mt' Ayliff, Kokstad, Mgababa and return
- 7.1.1.2. Engcobo (Origin), Paarl (Destination) ecbrcchd239(31005D4100GH10047011)From Ngcobo taxi rank join R61 to Tsomo, Cofimvaba, Queenstown, Tarkatad, Cradock, Graafreinet, Arbedeen, Beaufort West, Lynsburg, Toiseriver, Wocester, Paarl and return
- 7.1.1.3. Engcobo (Origin), Cape Town CBD (City of Cape Town) (Destination) ecbrcchd240(31005D4209SS10047012)From Ngcobo taxi rank join R61 to Umthatha via Mqanduli, join N2 to Idutywa, Butterworth, East London, King Williams'town, Grahamstown, Port Elizabeth, Cape Town and return.
- 7.1.1.4. Engcobo (Origin), Bizana (Destination) ecbrcchd241(31005D31001F10047013)From Ngcobo taxi rank join R61 to Umthatha Lebode, Ngqeleni, Port St Johns, Flagstaff, Bizana and return
- 7.1.1.5. Engcobo (Origin), Pretoria (Destination) ecbrcchd242(31005D1100HM10047014)From Ngcobo taxi rank join N1 to Bloemfontein, Germiston, Johannesburg, Pretoria and return.
- 7.1.1.6. Engcobo (Origin), Pietermaritzburg (PMB/Msunduzi) (Destination) ecbrcchd243(31005D22068T10047015)From Ngcobo taxi rank join R61 to Umthatha join N2 to Umzimkhulu join R56 to Matatiele, Mt'Fletcher, Ixhopo, Richmond, Pietermaritzburg and return
- 7.1.1.7. Engcobo (Origin), Welkom (Via Point 1), Rustenburg (Via Point 2), Klerksdorp (Destination) ecbrcchd244(31005D61009S10047016)From Ngcobo taxi rank join R30 to Welkom, Rusternburg, Klerksdorp and return on the same route
- 7.1.1.8. Engcobo (Origin), Durban Taxi Rank (Destination) ecbrcchd2440(31005D20018410200557)From Engcobo Taxi Rang towards Mqanduli via Idutywa, Port St Johns, Lusikisiki, Flagstaff, Bizana, Port Edward or via Bulwa, Underberg, Bethlehem, Villiers, Standerton or towards Umtata via Tsolo Qumbu, Mount Frere, Mount Ayliff, Kokstad, Umzimkulu, Ixopo, Pietermaritzburg or via Portshepston to Durban and return either way.
- 7.1.1.9. Engcobo (Origin), Cape Town Taxi Rank(Cape Town) (Destination) ecbrcchd2441(31005D4000WB10200558)From Engcobo Taxi Rank via Tsomo, Cofimvaba, Queenstown, take R61 via Tarkastad, Cradock join Graaff-Reinet, Aberdeen, Bloemfontein, Leeu-Gamka, Laingsburg, Toiseriver, Worcester, Paarl take N6 via Cathcart, Stutterheim, King William's Town, East London, Port Alfred, Alexandria, or join R67 via Whittlesea, Fort Beaufort, Grahamstown, join N2 via Port Elizabeth, Humansdorp, Plettenberg bay, Knysna, Wilderness, George, Mosselbay, Riversdale, Heideberg, Swellendam via Montagu or join R72 via Durbanville, Bellville, Milnerton, Kraaifontein, Kuilsriver, Stellenbosch join N2 via Caledon, Campsbay, Grabouw, Somerset west, Strand or join R397 via Molteno, Burgersdorp, Bethuli, Steynsberg, Middleburg or join N9 via Willowmore, Uniondale join N12 via Oudtshoorn, join R62 via Ladysmith, via Ceres, Wellington, Boland area, Khayelitsha, Nyanga, Phillipi, Langa to Cape Town and return either way.
- 7.1.1.1 Engcobo (Origin), JOHANNESBURG PARK CITY MAIN TAXI RANK (Destination) ecbrcchd2442(31005D1001S010200559)From Engcobo via Elliot, Barkly East, Lady Grey, Sterkspruit, Zastron, Wepener, Hobhouse, Tweespruit, Verkeerdevlei, join N1 via Lady Brand, Clocolan, Wellington, Senekal, Heilbron, Sasolburg, Vereeniging, Natalspruit, Germiston, Voslorus, Daveyton, Witbank or via Indwe, Dordrecht, Jamestown, Aliwal North, Rouxville, Smithfield, Redersburg, Bloemfontein, join N1 via Wynburg, Ventersburg, Kroonstad, Pretoria, Polokwane, or via Brandfort, Theunissen, Welkom, Virginia, Orkney, Klerksdorp, Ventersdorp, Rustenburg, Northern, Thabazimbi, Liphalele, or via Parys, Fochville Carletonville to Johannesburg and return either way

AOECCHLB10976 2) Hilda Nomgcobo Malgas 5411200893083) 1858 Newzone, Whittlesea, Whittlesea, 5360 HEWU TAXI ASSOCIATION

4) not available New OL

5) 1 x 13 (Seating)

Gazette Number: CHRIS HANI (20 Oct 2015)

7.1.) Proposed List of Routes

6)

- 7.1.1.) Minibus taxi-type service
- 7.1.1.1. Whittlesea/Sada (Origin), Whittlesea/Sada (Destination) ecbrcchd011(3100MO3100MO00045989)From authorized Whittlesea Rank, along R67 to Lambo, McBride, Mkula, Kamastone, Didimana, Gonshini, Sada, Dyamala, Engojimi, Enbekweni, Qxton, Yonda, Zweledinga, Hakney, Muswa, Echibini and Eardley and return.

- 7.1.1.2. Whittlesea/Sada (Origin), Queenstown (Destination) ecbrcchd012(3100MO3100HT00045990)From authorized Whittlesea Rank, along R67, join R61 to authorized Queenstown Rank and return.
- 7.1.1.3. Whittlesea/Sada (Origin), King Williams Town (Destination) ecbrcchd013(3100MO31009P10045991)From authorized Whittlesea Rank, along R67, join R345 to Cathcart, along N6 to Stutterheim, along R346 to authorized King Williams Town Rank and return.
- 7.1.1.4. Whittlesea/Sada (Origin), King Williams Town (Destination) ecbrcchd014(3100MO31009P10045992)From authorized Whittlesea Rank, along R67 to Fort Beaufort, along R63 via Alice to authorized King Williams Town Rank and return.
- 7.1.1.5. Whittlesea/Sada (Origin), Johannesburg Other (Johannesburg South) (Destination) ecbrcchd015(3100MO12059J10045993)From authorized Whittlesea Rank, along R67, join R61 to Queenstown, along N6 via Aliwal North and Smithfield, join the N1 and bypass Bloemfontein, along N1 via Kroonstad and the Kroonval Toll Gate to authorized Johannesburg Rank and return.
- 7.1.1.6. Whittlesea/Sada (Origin), Port Elizabeth (Destination) ecbrcchd016(3100MO3100NP10045994)From authorized Whittlesea Rank, along R67 via Fort Beaufort, join N2 via Grahamstown to authorized Port Elizabeth Rank and return.
- 7.1.1.7. Whittlesea/Sada (Origin), Mosselbay (Destination) ecbrcchd017(3100MO4100EE10045995)From authorized Whittlesea Rank, along R67 via Fort Beaufort, join N2 via Grahamstown, Port Elizabeth and George to authorized Mosselbay Rank and return
- 7.1.1.8. Whittlesea/Sada (Origin), Cape Town CBD (City of Cape Town) (Destination) ecbrcchd018(3100MO4209SS10045996)From authorized Whittlesea Rank, along R67 via Fort Beaufort, join N2 via Grahamstown, Port Elizabeth, Mosselbay and Somerset West to authorized Cape Town Rank and return.
- 7.1.1.9. Whittlesea/Sada (Origin), Cape Town CBD (City of Cape Town) (Destination) ecbrcchd019(3100MO4209SS10045997)From authorized Whittlesea Rank, along R67, join R61, along R61 via Cradock, join N9 to Aberdeen, along R61 to Beaufort West, along N1 via Laingsburg and Paarl to authorized Cape Town Rank and return.
- 7.1.1.1 Whittlesea (Hewu) (Origin), Rustenburg Taxi Rank(Rustenburg) (Destination) ecbrcchd0011(3001DS6000YJ10190050)From Whittlesea taxi rank to Rustenburg taking R67 towards Queenstown, via
 Queenstion along N6 towards Jamestown, via Jamestown, Alwal North, Rouxville, along R28 towards Wepenaar, via
 Wepenaar, Houbhouse, Ladybrandt, Ficksburg, Clocolan, Bethelehem, Waden, Frede, Standerton, Bethalie, Emerlo,
 Caroline, Nelspruit, Middleberg, Secunda, Witbank, Polokwana or along N6 via Smithfield, Reddersburg, Bloemfontein,
 join N1 towards Kroonstad via Brandford, Theunesson, Virginia, Welkom, Bothaville, Oddendaalsrust, Klerksdorp,
 Johannesburg, Pretoria, Orkney, Ventersdorp, Debby to Rustenburg and return either way on the same routes
- 7.1.1.1 Whittlesea (Hewu) (Origin), Cape Town Taxi Rank(Cape Town) (Destination) ecbrcchd0012(3001DS4000WB10190052)From Whittlesea to Cape Town along R67 via Queenstown, Sterkstroom, Molteno, Burgesdorp, Venterstad, Colesburg, Middleburg Cape, or along R61 via Tarkastad, Cradock, Graaf-Reinet, Aberdeen, Willowmore, George, Oudtshoorn, Uniondale, Mosselbay, Riversdale, Stellenbosch, Strand or Beaufort West, Wocerster, Robertson, Paarl, Belville, Khayelitsha, Phillipi, Nyanga, Langa to Cape Town and return either way on the same routes
- 7.1.1.1 Whittlesea (Hewu) (Origin), Durban Taxi Rank (Destination) ecbrcchd0021(3001DS20018410201389)From Whittlesea Taxi Rank join R66 via Queenstown, join R392 via Dordrecht, Maclear, Tsolo, join R61 via Cofimvaba, Engcobo, Umtata, Tsomo, Ngqamakwe, Ndabakazi, join N2 via Butterworth, Idutywa, Tsolo, Qumbu, Mount Frere, Mount Ayliff, Kokstad, join R56 via Umzimkhulu, Harding, Port Shepstone, Umzinto, Ixopo, Amanzimtoti, Isipingo, Umlazi, via Richmnond, Pietermaritzburg to Durban and return either way on the same route.
- 7.1.1.1 Whittlesea (Hewu) (Origin), MESSINA TAXI RANK (Destination) ecbrcchd0022(3001DS5001CQ10201391)From Whittlesea Taxi Rank join R67 via Queenstown, join N6 via Jamestown, Aliwal North, Rouxville, Smithfield, Reddersburg, Bloemfontein, join N1 via Ventersburg, Kroonstad, or join R26 via Zastron, Wepener, join R702 via Dewetsdorp, or via Bramfort, Theunissen, join R30 via Virginia, Welkom, Odendaalsrus, Bothaville, Orkney, Stifontein, Klerksdorp, Ventersdorp, Rustenburg, or via Potchefstroom, Sasolburg, Sebokeng, Vanderbylpark, Lichtenburg, Swartruggens, or take R26 via Hobhouse, Ladybrand, Fickburg, Foriesburg, Bethlehem, Harrismith, Vrede, Standerton, Ermelo, take N17 via Batplas, Barberton, Bethlal, Secunda, join R35 via Middelburg, Nelspruit, or join R26 via Hobhouse, Tweespruit, join R707 via Senekal, Petrustein, Helbron, Vereeniging, Meyerton, Alberton, Germiston, Boksburg, Benoni, Brakpan, Springs, Kempton Park, Tembisa, Sandton, Randburg, Krugersdorp, Roodepoort, Randfontein, Johannesburg, Soweto, Westonaria, Carletonville, Rustenburg, Marikana, Britz, Garankuwa, Mabopane, Themba, Wambath, Modimolle, Polokwane, to Musina and return either way on the same route.
- 7.1.1.1 Whittlesea (Hewu) (Origin), Cape Town Taxi Rank(Cape Town) (Destination) ecbrcchd0023(3001DS4000WB10201392)From Whittlesea Taxi Rank via Queenstown join R61 via Tarkastad, Cradock,
 join N9 via Graaff-Reinet, Aberdeen, turn right and join R61 via Beaufort West, join N1 via Laingsburg, Worcester,
 Wellington, Paarl, Durbanville, Milnerton, Kraaifontein, Kuilsriver, Stellenbosch, or via Fort Beaufort, Grahamstown, join
 N2 via Port Elizabeth, Humansdorp, Plettenbergbay, Knysna, Wilderness, George, Mosselbay, Riversdale, Heidelberg,

Swellendam, join R318 via Montagu, Robertson, Ashton, Villersdorp, Caledon, join N2 via Cansbaai, Hermanus, Grabouw, Somerset West, Strand, Ceres, Wellington, Boland Areas, Khayelitsha, Nyanga, Phillipi, Langa, or join R397 via Molteno, Burgersdorp, Bethuli, join N1 via Richmond, Middleburg, join N10 via Hannover, join N1 via Richmond, De Aar, Beaufort West to Cape Town and return either way on the same route.

1) AOECCHLB10996 2) Z Tabata 8108095787084

 P.O. Box 98, Lady Frere, Lady Frere, 5410 Lady Frere Taxi Association

4) not available New OL

5) 1 x 14 (Seating)

6)

- 7.1.) Proposed List of Routes
- 7.1.1.) Minibus taxi-type service
- 7.1.1.1. Lady Frere (Origin), Askeaton (Emalahleni Rural) (Destination) ecbrcchd046(3100BC320AGP00046024)From authorized Lady Frere Rank, along R396 to Mkapusi, Driver's Drift and Askeaton and return.
- 7.1.1.2. Lady Frere (Origin), Bolotwa (Destination) ecbrcchd047(3100BC3100NY10046025)From authorized Lady Frere Rank, along R396, join unmarked gravel road to Bolotwa and return.
- 7.1.1.3. Lady Frere (Origin), Indwe (Destination) ecbrcchd048(3100BC31008I00046026)From authorized Lady Frere Rank, along R396, join secondary road to Indwe Rank and return.
- 7.1.1.4. Lady Frere (Origin), Cofimvaba (Destination) ecbrcchd049(3100BC31003910046027)From authorized Lady Frere Rank, along R396, join unmarked gravel road, join R61 to Cofimvaba Rank and return.
- 7.1.1.5. Lady Frere (Origin), Queenstown (Destination) ecbrcchd050(3100BC3100HT10046028)From authorized Lady Frere Rank, along R396 to authorized Queenstown Rank and return.
- 7.1.1.6. Lady Frere (Origin), King Williams Town (Destination) ecbrcchd051(3100BC31009P10046029)From authorized Lady Frere Rank, along R396 to Queenstown, along N6 to Stutterheim, along R346 to authorized King Williams Town Rank and return.
- 7.1.1.7. Lady Frere (Origin), East London (Destination) ecbrcchd052(3100BC31004U10046030)From authorized Lady Frere Rank, along R396 to Queenstown, along N6, join Northeast Expressway to authorized East London Rank and return.
- 7.1.1.8. Lady Frere (Origin), Cala (Destination) ecbrcchd053(3100BC31002G10046031)From authorized Lady Frere Rank, along R396 to Cala Rank and return.
- 7.1.1.9. Lady Frere (Origin), Umtata (Destination) ecbrcchd054(3100BC3100LI10046032)From authorized Lady Frere Rank, along R396, join unmarked gravel road to R61 via Cofimvaba to authorized Umtata Rank and return.
- 7.1.1.1 Lady Frere (Origin), Sterkspruit (Destination) ecbrcchd055(3100BC3100K110046033)From authorized Lady Frere Rank, along R396 to Elliot, along R58 via Barkly East, join R392 to authorized Sterkspruit Rank and return.
- 7.1.1.1 Lady Frere (Origin), Port Elizabeth (Destination) ecbrcchd056(3100BC3100NP10046034)From authorized Lady Frere Rank, along R396 to Queenstown, along N6 via Stutterheim, join R346 to King Williams Town, along N2 via Grahamstown to authorized Port Elizabeth Rank and return.
- 7.1.1.1 Lady Frere (Origin), George (Destination) ecbrcchd057(3100BC41006410046035)From authorized Lady Frere Rank, along R396 to Queenstown, along N6 via Stutterheim, join R346 to King Williams Town, along N2 via Grahamstown, Port Elizabeth and Knysna to authorized George Rank and return.
- 7.1.1.1 Lady Frere (Origin), Mosselbay (Destination) ecbrcchd058(3100BC4100EE10046036)From authorized Lady Frere Rank, along R396 to Queenstown, along N6 via Stutterheim, join R346 to King Williams Town, along N2 via Port Elizabeth and George to authorized Mosselbay Rank and return.
- 7.1.1.1 Lady Frere (Origin), Paarl (Destination) ecbrcchd059(3100BC4100GH10046037)From authorized Lady Frere Rank, along R396 to Queenstown, along R61 via Cradock, join N9 to Aberdeen, along R61 to Beaufort West, along N1 via Laingsburg to authorized Paarl Rank and return.
- 7.1.1.1 Lady Frere (Origin), Cape Town CBD (City of Cape Town) (Destination) ecbrcchd060(3100BC4209SS10046038)From authorized Lady Frere Rank, along R396 to Queenstown, along N6 via Stutterheim, join R346 to King Williams Town, along N2 via Port Elizabeth, Mosselbay and Somerset West to authorized Cape Town Rank and return.
- 7.1.1.1 Lady Frere (Origin), Cape Town CBD (City of Cape Town) (Destination) ecbrcchd061(3100BC4209SS10046039)From authorized Lady Frere Rank, along R396 to Queenstown, along R61 via Cradock, join N9 to Aberdeen, along R61 to Beaufort West, along N1 via Laingsburg and Paarl to authorized Cape Town Rank and return.

- 7.1.1.1 Lady Frere (Origin), Welkom (Destination) ecbrcchd062(3100BC7100MF10046040)From authorized Lady Frere Rank, along R396 to Elliot, along R58 via Barkley East to Aliwal North, along N6 to Bloemfontein, along R30 via Theunissen to authorized Welkom Rank and return.
- 7.1.1.1 Lady Frere (Origin), Johannesburg Other (Johannesburg South) (Destination) ecbrcchd063(3100BC12059J10046041)From authorized Lady Frere Rank, along R396 to Elliot, along R58 via Barkley East to Aliwal North, along N6, join N1 bypassing Bloemfontein via Kroonstad and Vanderbijlpark to authorized Johannesburg Rank and return.
- 7.1.1.1 Lady Frere (Origin), Johannesburg Other (Johannesburg South) (Destination) ecbrcchd064(3100BC12059J10046042)From authorized Lady Frere Rank, along R396 to Elliot, along R58 via Barkley East to Aliwal North, along N6 to Bloemfontein, along R30 via Theunissen and Orkney to Klerksdorp, along N12 via Potchefstroom to authorized Johannesburg Rank and return.
- 7.1.1.2 Lady Frere (Origin), Durban Metro (Destination) ecbrcchd065(3100BC21004R10046043)From authorized Lady Frere Rank, along unmarked gravel road, along R61 via Cofimvaba to Umtata, along N2 via Port Shepstone to authorized Durban Rank and return.
- 7.1.1.2 Lady Frere (Origin), Musina Rural (Destination) ecbrcchd0650(3100BC5100EP10199027)From Lady Frere Taxi Rank join R396 via Queenstown, join N6 via Jamestown, Aliwal North, Rouxville, Smithfield, Reddersburg, Bloemfontein, or join N8 via Kimberley, join N1 via Ventersburg, Kroonstad, or join R26 via Zastron, Wepener, join R702 vis Dewetsdorp, or join R26 via Hobhouse, Tweespruit, join R707 via Senekal, Petrustein, Helbron, Vereeniging, Meyerton, Alberton, Germiston, Boksburg, Benoni, Brakpan, Springs, Kempton Park, Tembisa, Sandton, Randburg, Krugersdorp, Randfontein, Johannesburg, Soweto, Westonaria, Carletonville, Rustenburg, or join R30 via Virginia, Welkom, Odendaalrus, Bothaville, Orkney, Stilfontein, Kleksdorp, Potchestroom, Sasolburg, Sebokeng, Vandebilpark, Lichtenburg, Swartruggens, Pretoria, or join R26 via Hobhouse, Lady Brand, Ficksburg, Fourisburg, Bethlehem, Harrismith, Vrede, Standerton, Ermelo, join N17 via Bethal, Secunda, Middelburg, join N4 via Komatipoort, or join R392 via Dordrecht, Indwe, Cala, join R56 via Elliot, Ugie, Maclear, Mount Fletcher, Matatiele, Kokstad, or join R61 via Cofimvaba, Engcobo, or ioin R409 via Tsomo, join N2 via Butterworth, Idutywa, Umtata, Tsolo, Qumbu, Kokstad, join R56 via Umzimkulu, Harding, Port Shepstone, Richmond, Durban, Richards Bay, Howick, Escourt, Ladysmith, or via Marikana, Britz, Garankuwa, Mabopane, Themba, Warmbath, Madimolle, Polokwane, Mokopane to Musina and return either way
- 7.1.1.2 Lady Frere Taxi Rank (Origin), Cape Town Taxi Rank(Cape Town) (Destination) ecbrcchd0651(30014K4000WB10199034)From Lady Frere Taxi Rank join R396 via Queenstown, join R61 via Tarkastad, Cradock, join N9 via GraafF-Reinet, Aberdeen, or join N6 via Cartcath, Stuttereim, King William's Town, Bisho, East London, join R72 via Port Alfred, Alexandria, or join R61 via Beafort West, join N1 via Lainsburg, Worcester, Wellington, Paarl, Durbanville, Bellville, Milnerton, Kraaifontein, Kuilsriver, Stellenbosch, or join R67 via Whittlesea, Fort Beaufort, Grahamstown, join N2 via Port Elizabeth, Humansdorp, Plettenberg Bay, Knysna, Wilderness, George, Mosselbay, Riversdale, Heidelberg, Swellendam, join R60 via Montagu, or join R318 via Ashton, Villiersdorp, join N2 via Caledon, Cansbaai, Hermanus, Grabouw, Somerset West, Strand, or join R397 via Molteno, Burgersdorp, Bethulie, join R56 via Stynsburg, Middelburg, Hanover, De Aar, Britstown, Upington, Springbok, Malmersbury, Houtbay, Simonstown, or join N9 via Arbedeen, Willowmore, Uniondale, join N12 via Oudshoorn, join R62 via Ladysmith or via Ceres, Wellington, Boland Areas, Khayelitsha, Nyanga, Phillipi, Langa to Cape Town and return either way.
- 7.1.1.2 Lady Frere AA (Lady Frere) (Origin), Lady Frere Taxi Rank (Destination) ecbrcchd0652(3201IO30014K00199035)From Percy, Trust, Hala No. 1 Hala No. 2 or join Secondary Road towards Indwe or unmarked gravel road via Maqashu, Ezinggolweni, Lower Ndonga, Seplan, Lubisi, Askeaton, or from Ngcuka, Ngqoko, Bengu, Lanti, Mbinzana, Luqolo, Rwantsana, Tshatshu, Nkolonga, Sikhwanqeni, Nqiningana, Bolotwa, Mpotulo, Xonxa, Kundulu, Gqebenya, Matyantya, Macibini, Mckaysnek, Dubeni, Mtsheko, or from Cacadu, Mount Arthur, Makapusi, Jojweni, Vaalbank, Zingquthu, Swartwater, Qoqodala, Tsembeyi, Buffeldorrens, Mgqukhwebe, Bankies, Mhlanga, Macubeni, Guba, Maqubela, Greyspan, Cumakala, Ngganda to Lady Frere and return either way.

1) AOECCHLB10997 2) A. LISANI 7706225982086

4) not available New OL 6)

3) P.O. BOX 4, ENGCOBO, ENGCOBO, 5050 United Engcobo Taxi Association

5) 1 x 15 (Seating)

- 7.1.) Proposed List of Routes
- 7.1.1.) Minibus taxi-type service
- 7.1.1.1. Engcobo (Origin), Kokstad (Destination) ecbrcchd238(31005D21009Z10047010)Passengers and their personal effects from Ngcobo join R61 to Umthatha join N2 to Tsolo, Qumbu, Mt'Frere, Mt' Ayliff, Kokstad, Mgababa and return
- 7.1.1.2. Engcobo (Origin), Paarl (Destination) ecbrcchd239(31005D4100GH10047011)From Ngcobo taxi rank join R61 to Tsomo, Cofimvaba, Queenstown, Tarkatad, Cradock, Graafreinet, Arbedeen, Beaufort West, Lynsburg, Toiseriver, Wocester, Paarl and return

- 7.1.1.3. Engcobo (Origin), Cape Town CBD (City of Cape Town) (Destination) ecbrcchd240(31005D4209SS10047012)From Ngcobo taxi rank join R61 to Umthatha via Mqanduli, join N2 to Idutywa, Butterworth, East London, King Williams'town, Grahamstown, Port Elizabeth, Cape Town and return.
- 7.1.1.4. Engcobo (Origin), Bizana (Destination) ecbrcchd241(31005D31001F10047013)From Ngcobo taxi rank join R61 to Umthatha Lebode, Ngqeleni, Port St Johns, Flagstaff, Bizana and return
- 7.1.1.5. Engcobo (Origin), Pretoria (Destination) ecbrcchd242(31005D1100HM10047014)From Ngcobo taxi rank join N1 to Bloemfontein, Germiston, Johannesburg, Pretoria and return.
- 7.1.1.6. Engcobo (Origin), Pietermaritzburg (PMB/Msunduzi) (Destination) ecbrcchd243(31005D22068T10047015)From Ngcobo taxi rank join R61 to Umthatha join N2 to Umzimkhulu join R56 to Matatiele, Mt'Fletcher, Ixhopo, Richmond, Pietermaritzburg and return
- 7.1.1.7. Engcobo (Origin), Welkom (Via Point 1), Rustenburg (Via Point 2), Klerksdorp (Destination) ecbrcchd244(31005D61009S10047016)From Ngcobo taxi rank join R30 to Welkom, Rusternburg, Klerksdorp and return on the same route
- 7.1.1.8. Engcobo (Origin), Durban Taxi Rank (Destination) ecbrcchd2440(31005D20018410200557)From Engcobo Taxi Rang towards Mqanduli via Idutywa, Port St Johns, Lusikisiki, Flagstaff, Bizana, Port Edward or via Bulwa, Underberg, Bethlehem, Villiers, Standerton or towards Umtata via Tsolo Qumbu, Mount Frere, Mount Ayliff, Kokstad, Umzimkulu, Ixopo, Pietermaritzburg or via Portshepston to Durban and return either way.
- 7.1.1.9. Engcobo (Origin), Cape Town Taxi Rank(Cape Town) (Destination) ecbrcchd2441(31005D4000WB10200558)From Engcobo Taxi Rank via Tsomo, Cofimvaba, Queenstown, take R61 via Tarkastad, Cradock join Graaff-Reinet, Aberdeen, Bloemfontein, Leeu-Gamka, Laingsburg, Toiseriver, Worcester, Paarl take N6 via Cathcart, Stutterheim, King William's Town, East London, Port Alfred, Alexandria, or join R67 via Whittlesea, Fort Beaufort, Grahamstown, join N2 via Port Elizabeth, Humansdorp, Plettenberg bay, Knysna, Wilderness, George, Mosselbay, Riversdale, Heideberg, Swellendam via Montagu or join R72 via Durbanville, Bellville, Milnerton, Kraaifontein, Kuilsriver, Stellenbosch join N2 via Caledon, Campsbay, Grabouw, Somerset west, Strand or join R397 via Molteno, Burgersdorp, Bethuli, Steynsberg, Middleburg or join N9 via Willowmore, Uniondale join N12 via Oudtshoorn, join R62 via Ladysmith, via Ceres, Wellington, Boland area, Khayelitsha, Nyanga, Phillipi, Langa to Cape Town and return either way.
- 7.1.1.1 Engcobo (Origin), JOHANNESBURG PARK CITY MAIN TAXI RANK (Destination) ecbrcchd2442(31005D1001S010200559)From Engcobo via Elliot, Barkly East, Lady Grey, Sterkspruit, Zastron, Wepener, Hobhouse, Tweespruit, Verkeerdevlei, join N1 via Lady Brand, Clocolan, Wellington, Senekal, Heilbron, Sasolburg, Vereeniging, Natalspruit, Germiston, Voslorus, Daveyton, Witbank or via Indwe, Dordrecht, Jamestown, Aliwal North, Rouxville, Smithfield, Redersburg, Bloemfontein, join N1 via Wynburg, Ventersburg, Kroonstad, Pretoria, Polokwane, or via Brandfort, Theunissen, Welkom, Virginia, Orkney, Klerksdorp, Ventersdorp, Rustenburg, Northern, Thabazimbi, Liphalele, or via Parys, Fochville Carletonville to Johannesburg and return either way

1) AOECCHLB11045 2) L.Z. SIJEKU 6103065940088

3) NO.28 AMATOLA ROAD, BERSIG, QUEENSTOWN, 5320 Vaalbank Taxi Association

4) not available New OL

5) 1 x 13 (Seating)

6)

- 7.1.) Proposed List of Routes
- 7.1.1.) Minibus taxi-type service
- 7.1.1.1. Lady Frere Taxi Rank (Origin), Cape Town Taxi Rank(Cape Town) (Destination) ecbrcchd2120(30014K4000WB10200424)From Vaalbank Taxi Rank via Lady Frere join R396 via Queenstown, take R61 via Tarkastad, Cradock, join N9 via Graaff-Reinet, Aberdeen, or join N6 via Cathcart, Stutterheim, King William's Town, East London, Port Alfred, Alexandria, or join R67 via Whittlesea, Fort Beaufort, Grahamstown, join N2 via Port Elizabeth, Humansdorp, Plettenberg Bay, Knysna, Wilderness, George, Mosselbay, Riversdale, Heideberg, Swellendam, via Montagu, or join R72 via Durbanville, Bellville, Milnerton, Kraaifontein, Kuilsriver, Stellenbosch, or join R318 via Ashton, Villersdorp, join N2 via Caledon, Cansbaai, Grabouw, Somerset West, Strand or join R397 via Molteno, Burgersdorp, Bethuli, join R56 via Steynsburg, Middleburg, De Aar, Britstown, Upington, Springbok, Malmasberry, Houtbay, Simonstown or join N9 via Arbedeen, Willmore, Uniondale, join N12 via Oudtshoorn, join R62 via Ladysmith, or via Ceres, Wellington, Boland Areas, Khayelitsha, Nyanga, Phillipi, Langa to Cape Town and return either way.
- 7.1.1.2. Lady Frere Taxi Rank (Origin), MESSINA TAXI RANK (Destination) ecbrcchd2121(30014K5001CQ10200436)From Vaalbank Taxi Rank via Lady Frere join R396 via Queenstown via Jamestown, Aliwal North, Rouxville, Smithfield, Redderburg, Bloemfontein, or join N8 via Kimberley, join N1 via Ventersburg, Kroonstad, or join R26 via Zastron, Wepener, join R702 via Dewetsdorp or join R26 via Hobhouse, Tweespruit, join R707 via Senekal, Petrustein, Helbrow, Vereeniging, Meyerton, Alberton, Germiston, Boksburg, Benoni, Brakpan, Springs, Kemptonpark, Tembisa, Sandton, Randburg, Krugersdorp, Randfontein, Johannesburg, Soweto, Westonaria, Carletonville, Rustenburg, or join R30 via Virginia, Welkom, Odendaalsrus, Bothaville, Orkney, Stilfontein, Klerksdorp, Potchefstroom, Sasolburg, Sebokeng, Vanderbeilpark, Lichtenburg, Swartruggens, Pretoria, or join R26 via Hobhouse, Lady Brand, Ficksburg, Fouriesburg,

Bethlehem, Harrismith, Vrede, Standerton, Ermelo, join N17 via Bethal, Secunda, Middleburg, join N4 via Komatipoort, or join R392 via Dordrecht, Indwe, Cala, join R56 via Elliot, Ugie, Maclear, Mount Fletcher, Matatiele, Kokstad, or join R61 via Cofimvaba, Engcobo, or join R409 via Tsomo, join N2 via Butterworth, Idutywa, Umtata, Tsolo, Qumbu, or join R56 towards Umzimkulu, Harding, Portshepston, Richmond, Durban, Richardsbay, Howick, Escourt, Ladysmith, or via Marikana, Britz, Garankuwa, Mabopane, Themba, Wambath, Modimolle, Polokwane to Musina and return either way.

- 7.1.1.3. Lady Frere AA (Lady Frere) (Origin), Lady Frere Taxi Rank (Destination) ecbrcchd2122(3201IO30014K00200439)From Jojweni, Zigquthu, Zwartwater, Qoqodala, Tsembeyi, Buffeldorrens, Mgqukhwebe, Bankies, Mhlanga, Macubeni, Guba, Maqubela, Greyspan, Cumakala, Ngqanda, Zingcaceni, Manyosi, Bhoqo, Ngonyama, Dubeni, Matyhantya, Makhapusi, Percy, Trust, Hala No. 1, Hala No. 2, or join second road towards Indwe, or unmarked gravel road via Maqashu, Ezingqolweni, Lower Ndonga, Soplan, Lubisi, Askenton, or via Ngcuka, Ngqoko, Bengu, Lanti, Mbinzana, Luqololo, Rwantsana, Tshatshu, Nkolonga, Sikhwanqeni, Nqiningana, Bolotwa, Mpotulo, Xonxa, Kundulu, Gqebenya, Cacadu, Mount Authur to Vaalbank Taxi Rank and return either way.
- 7.1.1.4. Queenstown (Origin), Steynsburg (Destination) ecbrcchd122(3100HT3100K310046133)From authorized Queenstown Rank, along N6, join R56 via Molteno to authorized Steynsburg Rank and return.
- 7.1.1.5. Queenstown (Origin), Burgersdorp (Destination) ecbrcchd123(3100HT31002C10046134)From authorized Queenstown Rank, along N6, join R56 to Molteno, along R397 to authorized Burgersdorp Rank and return.
- 7.1.1.6. Queenstown (Origin), Port Elizabeth (Destination) ecbrcchd124(3100HT3100NP10046135)From authorized Queenstown Rank, along N6 to R61, along R61 to R67, along R67 via Whittlesea, join N2 via Grahamstown to authorized Port Elizabeth Rank and return.
- 7.1.1.7. Queenstown (Origin), George (Destination) ecbrcchd125(3100HT41006410046136)From authorized Queenstown Rank, along N6 to R61, along R61 to R67, along R67 via Whittlesea, join N2 via Grahamstown, Port Elizabeth and Knysna to authorized George Rank and return.
- 7.1.1.8. Queenstown (Origin), George (Destination) ecbrcchd126(3100HT41006410046137)From authorized Queenstown Rank, along N6, along R61 via Cradock, join N9, along N9 via Graaff Reinet and Uniondale, join N12, along N12 to authorized George Rank and return.
- 7.1.1.9. Queenstown (Origin), Mosselbay (Destination) ecbrcchd127(3100HT4100EE10046139)From authorized Queenstown Rank, along N6 to R61, along R61 to R67, along R67 via Whittlesea, join N2 via Grahamstown, Port Elizabeth and George to authorized Mosselbay Rank and return.
- 7.1.1.1 Queenstown (Origin), Mosselbay (Destination) ecbrcchd128(3100HT4100EE10046140)From authorized Queenstown Rank, along N6, along R61 via Cradock, join N9, along N9 via Graaff Reinet and Uniondale, join N12, along N12 to George, along N2 to authorized Mosselbay Rank and return.
- 7.1.1.1 Queenstown (Origin), Cape Town CBD (City of Cape Town) (Destination) ecbrcchd129(3100HT4209SS10046141)From authorized Queenstown Rank, along N6, join R61, join R67 via Whittlesea, join N2 via Grahamstown and Somerset West to authorized Cape Town Rank and return.
- 7.1.1.1 Queenstown (Origin), Cape Town CBD (City of Cape Town) (Destination) ecbrcchd130(3100HT4209SS10046142)From authorized Queenstown Rank, along N6, join R61 via Cradock, join N9 via Graaff-Reinet and Uniondale, join N12 to Geoge, along N2 via Mossel Bay and Somerset West to authorized Cape Town Rank and return.
- 7.1.1.1 Queenstown (Origin), Cape Town CBD (City of Cape Town) (Destination) ecbrcchd131(3100HT4209SS10046143)From authorized Queenstown Rank, along N6, join R61 via Cradock, join N9 to Aberdeen, along R61 to Beaufort West, along N1 via Laingsburg and Paarl to authorized Cape Town Rank and return.
- 7.1.1.1 Queenstown (Origin), Sterkspruit (Destination) ecbrcchd132(3100HT3100K110046144)From authorized Queenstown Rank, along N6 via Jamestown to Aliwal North, along R58, along R392 via Herschel to authorized Sterkspruit Rank and return.
- 7.1.1.1 Queenstown (Origin), Welkom (Destination) ecbrcchd133(3100HT7100MF10046145)From authorized Queenstown Rank, along N6 via Aliwal North to Bloemfontein, along R30 via Theunissen to authorized Welkom Rank and return.
- 7.1.1.1 Queenstown (Origin), Johannesburg Other (Johannesburg South) (Destination) ecbrcchd134(3100HT12059J10046147)From authorized Queenstown Rank, along N6 via Aliwal North and Smithfield, join the N1 and bypass Bloemfontein, along N1 via Kroonstad and the Kroonval Toll Gate to authorized Johannesburg Rank and return.
- 7.1.1.1 Queenstown (Origin), Johannesburg Other (Johannesburg South) (Destination) ecbrcchd135(3100HT12059J10046148)From authorized Queenstown Rank, along N6 via Aliwal North to Bloemfontein, along R30 via Theunissen and Orkney to Klerksdorp, along N12 via Potchefstroom to authorized Johannesburg Rank and return.

- 7.1.1.1 Queenstown (Origin), Umtata (Destination) ecbrcchd136(3100HT3100LI10046149)From authorized Queenstown Rank, along N6, along R61, join Tsomo Raod via Nqamakwe to Ndabakazi junction, join N2, join Tsomo Raod via Nqamakwe to Ndabakazi junction, join N2 via Butterworth to authorized Umtata Rank and return.
- 7.1.1.1 Queenstown (Origin), Umtata (Destination) ecbrcchd137(3100HT3100LI10046150)From authorized Queenstown Rank, along N6, along R61 via Cofimvaba and Engcobo to authorized Umtata Rank and return.
- 7.1.1.2 Queenstown (Origin), Durban CBD (Durban Metro) (Destination) ecbrcchd138(3100HT2206LS10046151)From authorized Queenstown Rank, along N6, along R61 via Cofimvaba to Umtata, along N2 via Qumbu and Mount Frere, bypassing Kokstad, along R56 via Umzimkulu and Pietermaritzburg, along N3 to authorized Durban Rank and return.
- 7.1.1.2 Queenstown (Origin), Ezibeleni AA (Queenstown) (Destination) ecbrcchd211(3100HT32041500046233)From authorized Queenstown rank, along N6 to Lessyton and Ezibeleni and return.
- 7.1.1.2 Queenstown (Origin), Molteno (Destination) ecbrcchd213(3100HT3100E510046235)From authorized Queenstown Rank, along N6, join R56 to Molteno and return.
- 7.1.1.2 Queenstown (Origin), Johannesburg Other (Johannesburg South) (Destination) ecbrcchd214(3100HT12059J10046236)From authorized Queenstown Rank, along N6 via Aliwal North to Rouxville, along R26 via Wepener, Bethlehem, Frankfort, Vanderbijlpark and Vereeniging to authorized Johannesburg Rank and return.
- 7.1.1.2 Queenstown (Origin), Vaalbank (Queenstown) (Destination) ecbrcchd212(3100HT320AGR00047758)From authorized Queenstown Rank, along N6 to Vaalbank and return (May operate in reverse direction).
- 7.1.1.2 Queenstown (Origin), King Williams Town (Destination) ecbrcchd116(3100HT31009P10046127)From authorized Queenstown Rank, along N6 to Stutterheim, join R346 to authorized King Williams Town Rank and return.
- 7.1.1.2 Queenstown (Origin), East London (Destination) ecbrcchd118(3100HT31004U10046129)From authorized Queenstown Rank, along N6 via Stutterheim, join Northeast Expressway, along Fitzpatrick Road to authorized East London Rank and return
- 7.1.1.2 Queenstown (Origin), Lady Frere (Destination) ecbrcchd119(3100HT3100BC10046130)From authorized Queenstown Rank, along N6, join R396 to authorized Lady Frere Rank and return.
- 7.1.1.2 Queenstown (Origin), Sterkstroom (Destination) ecbrcchd121(3100HT3100K210046132)From authorized Queenstown Rank, along N6, join R56 to authorized Sterkstroom Rank and return.
- 7.1.1.2 Queenstown (Origin), Cofimvaba (Destination) ecbrcchd112(3100HT31003910046123)From authorized Queenstown Rank, along N6, join R61 to Cofimvaba Rank and return.
- 7.1.1.3 Queenstown (Origin), Butterworth (Destination) ecbrcchd113(3100HT31002F10046124)From authorized Queenstown Rank, along N6, along R61, join Tsomo Raod via Nqamakwe to Ndabakazi junction, join N2 to authorized Butterworth Rank and return.
- 7.1.1.3 Queenstown (Origin), Tarkastad (Destination) ecbrcchd114(3100HT3100KJ10046125)From authorized Queenstown Rank, along R61 to Tarkastad and return.
- 1) AOECCHLB11062 2) MONWABISI MAPETE 8102065373082 3) P.O BOX 506, COFIMVABA, 5380

6

4) not available New OL

5) 1 x 15 (Seating)

6)

Gazette Number: CHRIS HANI (20 Oct 2015)

- 7.1.) Proposed List of Routes
- 7.1.1.) Charter service
- 7.1.1.1. Cofimvaba (Origin), Cofimvaba (Destination) ecbrcchdchar013(31003931003900135998)The conveyence of persons and their personal effects on pre-arranged trips from Cofimvaba to points within RSA and return back. No passengers to be picked up on the route

1) AOECCHLB11115 2) NC Pikiso 5207010428080

7

4) not available New OL

6)

- 3) PO Box 265, Ilinge Township, Queenstown, 5320 MACHIBINI-ILINGE TAXI ORGANISATION
- 5) 1 x 15 (Seating)

Gazette Number: CHRIS HANI (20 Oct 2015)

7.1.) Proposed List of Routes

7.1.1.) Minibus taxi-type service

- 7.1.1.1. Machibini (Origin), Messina (Destination) ecbrochd0722(3001DR5100DI10209172)From Machibini taking DR08571 and join N6/R61 via Queenstown, Jamestown, Aliwal North, Rouxville, Smithfield, Reddersberg, via Mangaung, Bloemfontein, join N1 via Kroonstad, Viljoenskroon, Vanderbijlpark, Vereeniging, Sharpville, Sebokeng, Evaton, Helderberg, Nigel, Devos, Alberton, Carletonville, Germiston, Springs, Benoni, Delmas, Johannesburg, join M1 via Soweto, Roodeport, Randfontein, Randburg, Krufersdorp, Britz, Mahikeng, Marikana, Rustenburg, Notham, or join R41 via Lady Frere, Cala join R56 via Elliot, turn left near Spar and join R58 via Barkley East, Lady Grey, Aliwal North, or join R41 and turn right and join R56 towards Dordrecht, Indwe, Elliot, or from R58 turn rigth towards Herschel, via Sterkspruit, Zastron, or join R30 cia Ventersdorp, Coligny, Koster, Lichtenburg, Bakerville, Mafikeng, Notham, Gambly, Marikana, via Rustenburg, Makgolwaneng, Thabazimbi, Modintle, or join R21 via Kempton Park, Tembisa, Pretoria, Ga-Rankuwa, Mabopane, Soshanguve, Marokolng, Temba, Bela-Bela, Morgophong, Mokopane, Seshego, Tzaneen, Duivelskloof, Soekmekaar, or via Brandfort, Theunissen, Virginia, Welkom, Oendalsrus, Alanridge, Vredfort, Parys, Vierfontein, Orkney, Klerksdorp, Stilfontein, Potchefstroom, Delmas, Ogies, Westonoria, Orange Farm, Johannesburg, join N1 via Polokwana, Makhado, Thohoyandou or join Road towards Thaba Nchu, via Botshabelo, or join join R26 via Zastron, Wepenaar, join R701 via Hobhouse, Ladybrandt, Chlokolan, Ficksburg, Fourisburg, Clarens, Kestel, Bethelehem, Waden, Reitz, Cornelia, Villiers, Standerton, Morgenza, Emerlo, Bethal, Hendriena, Stoffberg, Globlersdal, Malherble's Halt, Roedlan, Zebediela, Tzaneen, Duivelskloof, Soekmekaar, Makhado, Thohoyandou to Messina, drop off and pick up and return either way on the same route.
- 7.1.1.2. Machibini (Origin), Cape Town Taxi Rank(Cape Town) (Destination) ecbrochd0723(3001DR4000WB10209173)From Machibini taking DR08571 join N6/R61 via Queenstown, via King William's Town, Peddie, Grahamstown, Port Elizabeth, Jeffrey's Bay, Humansdorp, Storms River, Plettenberg Bay, Knysna, Wilderness, George, Mossel Bay, Riversdale, Herdelberg, Swellendam, via Montagu, Robertson, Ashton, Villiersdorp, Gransbaai, Macassar, via Khayelitsha, Phillipi, (Joe Gqabi Rank), via Nyanga Rank, drop off, Gugulethu, Langa Rank drop off or from R61 join R67 towards Whittlesea via Fort Beaufort, Adelaide, Bedford, Cookhouse, Somerset East, join N9 via Abardeen, Graaff-Reinet, Beaufort West, Laingsburg, Worcester, Paarl, Belville, Kuilsrivier, Mfuleni, Delft, Khayelitsha, Phillipi, Nyanga, Gufulethu, Langa or join R61 via Queenstown, Tarkastad, Cradock, join N1 via Graaff-Reinet or join N6 towards Jamestown, turn left and join R397 via Sterkstroom, Molteno, Burgersdorp, Bethulie, join R56 via Steynsburg, Middleburg, join N10 via Hanover, De Aar, Britstown, Priska, Upington, join N14 via Springbok, join N7 via Malmesbury, Danoon, Tygerburg, Milnerton, Houtbay, Simonstown to Cape Town Taxi Rank, drop off and pick up and return either way on the same route.
- 7.1.1.3. Machibini (Origin), Durban Taxi Rank (Destination) ecbrochd0724(3001DR20018410209174)From Machibini taking DR08571 join R61 via Cofimvaba, Ngcobo or via Tsomo, Ngqamakhwe, via Butterworth, Idutywa, Mthatha, Tsolo, Qumbu, Mount Frere, Mount Ayliff, Kokstad, Harding, Portshepstone, Scotburough, Umgababa, Manzimtoti, Cleremont, Umlazi or join R61 Mthatha, via Port St Johns, Lusikisiki, Flagstaff, Bizana, Margate, Port Shepstone or join R54 from Kokstad via Mzimkhulu, Ixopo, Richmond, Pietermaritzburg, join N3 via Pinetown or join R41 via Lady Frere, Cala join R56 via Elliot, Ugie, Maclear, Mount Fletcher, Matatiele, Kokstad, Harding, Port Shepstone, Scotburough, Umgababa, Manzimtoti, Cleremont, Umlazi to Durban Taxi Rank, drop off and pick up and return either way on the same route.
- 7.1.1.4. Machibini (Origin), Queenstown (Destination) ecbrcochd0725(3001DR3100HT00209175)From Machibini, Mamfeneni, Mampondweni, Kopisi, Strongyard, Fransbury, Mtebele, Tyutyutyu taking DR08571, via Ilinge, join R61 to Queenstown drop off and pick up and return on the same route.
- 7.1.1.5. Machibini (Origin), Lady Frere (Destination) ecbrochd0726(3001DR3100BC10209176)From Machibini, Mamfeneni, Mampondweni, Kopisi, Strongyard, Fransbury, Mtebele, Tyutyutyu, taking DR08571 join R41 to Lady Frere, drop off and pick up and return on the same route.

1) AOECCHLB11149 2) EB DEBELE 6006175788083

3) PO BOX 9405, QUEENSTOWN, QUEENSTOWN, 5435 QUEENSTOWN UNCEDO TAXI ASSOCIATION

4) not available New OL

5) 1 x 15 (Seating)

6)

- 7.1.) Proposed List of Routes
- 7.1.1.) Minibus taxi-type service
- 7.1.1.1. Queenstown (Origin), Queenstown (Destination) ecbrcchd108(3100HT3100HT00046119)From authorized Queenstown Rank, along Victoria Road to Mlungisi and return.
- 7.1.1.2. Queenstown (Origin), Ilinge (Queenstown) (Destination) ecbrcchd109(3100HT320AGM00046120)From authorized Queenstown rank, along N6 to Lessyton, Ezibeleni and Ilinge and return.
- 7.1.1.3. Queenstown (Origin), Thornhill (Tsolwana Rural) (Destination) ecbrcchd110(3100HT3200IJ10046121)From authorized Queenstown Rank, along R61 to Thornhill Rank and return.
- 7.1.1.4. Queenstown (Origin), Whittlesea/Sada (Destination) ecbrcchd111(3100HT3100MO00046122)From authorized Queenstown Rank, along N6, join R67 to authorized Whittlesea Rank and return.

- 7.1.1.5. Queenstown (Origin), Cofimvaba (Destination) ecbrcchd112(3100HT31003910046123)From authorized Queenstown Rank, along N6, join R61 to Cofimvaba Rank and return.
- 7.1.1.6. Queenstown (Origin), Butterworth (Destination) ecbrcchd113(3100HT31002F10046124)From authorized Queenstown Rank, along N6, along R61, join Tsomo Raod via Nqamakwe to Ndabakazi junction, join N2 to authorized Butterworth Rank and return.
- 7.1.1.7. Queenstown (Origin), Tarkastad (Destination) ecbrcchd114(3100HT3100KJ10046125)From authorized Queenstown Rank, along R61 to Tarkastad and return.
- 7.1.1.8. Queenstown (Origin), Cradock (Destination) ecbrcchd115(3100HT31003H10046126)From authorized Queenstown Rank, along R61 via Tarkastad to Cradock and return.
- 7.1.1.9. Queenstown (Origin), King Williams Town (Destination) ecbrcchd116(3100HT31009P10046127)From authorized Queenstown Rank, along N6 to Stutterheim, join R346 to authorized King Williams Town Rank and return.
- 7.1.1.1 Queenstown (Origin), Mdantsane (East London) (Destination) ecbrcchd117(3100HT3204IW10046128)From authorized Queenstown Rank, along N6 to Stutterheim, join R346 to King Williams Town, along N2 to authorized Mdantsane Rank and return.
- 7.1.1.1 Queenstown (Origin), East London (Destination) ecbrcchd118(3100HT31004U10046129)From authorized Queenstown Rank, along N6 via Stutterheim, join Northeast Expressway, along Fitzpatrick Road to authorized East London Rank and return.
- 7.1.1.1 Queenstown (Origin), Lady Frere (Destination) ecbrcchd119(3100HT3100BC10046130)From authorized Queenstown Rank, along N6, join R396 to authorized Lady Frere Rank and return.
- 7.1.1.1 Queenstown (Origin), Dordrecht (Destination) ecbrcchd120(3100HT31004H10046131)From authorized Queenstown Rank, along R392 to authorized Dordrecht Rank and return.
- 7.1.1.1 Queenstown (Origin), Sterkstroom (Destination) ecbrcchd121(3100HT3100K210046132)From authorized Queenstown Rank, along N6, join R56 to authorized Sterkstroom Rank and return.
- 7.1.1.1 Queenstown (Origin), Steynsburg (Destination) ecbrcchd122(3100HT3100K310046133)From authorized Queenstown Rank, along N6, join R56 via Molteno to authorized Steynsburg Rank and return.
- 7.1.1.1 Queenstown (Origin), Burgersdorp (Destination) ecbrcchd123(3100HT31002C10046134)From authorized Queenstown Rank, along N6, join R56 to Molteno, along R397 to authorized Burgersdorp Rank and return.
- 7.1.1.1 Queenstown (Origin), Port Elizabeth (Destination) ecbrcchd124(3100HT3100NP10046135)From authorized Queenstown Rank, along N6 to R61, along R61 to R67, along R67 via Whittlesea, join N2 via Grahamstown to authorized Port Elizabeth Rank and return.
- 7.1.1.1 Queenstown (Origin), George (Destination) ecbrcchd125(3100HT41006410046136)From authorized Queenstown Rank, along N6 to R61, along R61 to R67, along R67 via Whittlesea, join N2 via Grahamstown, Port Elizabeth and Knysna to authorized George Rank and return.
- 7.1.1.1 Queenstown (Origin), George (Destination) ecbrcchd126(3100HT41006410046137)From authorized Queenstown Rank, along N6, along R61 via Cradock, join N9, along N9 via Graaff Reinet and Uniondale, join N12, along N12 to authorized George Rank and return.
- 7.1.1.2 Queenstown (Origin), Mosselbay (Destination) ecbrcchd127(3100HT4100EE10046139)From authorized Queenstown Rank, along N6 to R61, along R61 to R67, along R67 via Whittlesea, join N2 via Grahamstown, Port Elizabeth and George to authorized Mosselbay Rank and return.
- 7.1.1.2 Queenstown (Origin), Mosselbay (Destination) ecbrcchd128(3100HT4100EE10046140)From authorized Queenstown Rank, along N6, along R61 via Cradock, join N9, along N9 via Graaff Reinet and Uniondale, join N12, along N12 to George, along N2 to authorized Mosselbay Rank and return.
- 7.1.1.2 Queenstown (Origin), Cape Town CBD (City of Cape Town) (Destination) ecbrcchd129(3100HT4209SS10046141)From authorized Queenstown Rank, along N6, join R61, join R67 via Whittlesea, join N2 via Grahamstown and Somerset West to authorized Cape Town Rank and return.
- 7.1.1.2 Queenstown (Origin), Cape Town CBD (City of Cape Town) (Destination) ecbrcchd130(3100HT4209SS10046142)From authorized Queenstown Rank, along N6, join R61 via Cradock, join N9 via Graaff-Reinet and Uniondale, join N12 to Geoge, along N2 via Mossel Bay and Somerset West to authorized Cape Town Rank and return.
- 7.1.1.2 Queenstown (Origin), Cape Town CBD (City of Cape Town) (Destination) ecbrcchd131(3100HT4209SS10046143)From authorized Queenstown Rank, along N6, join R61 via Cradock, join N9 to Aberdeen, along R61 to Beaufort West, along

N1 via Laingsburg and Paarl to authorized Cape Town Rank and return.

- 7.1.1.2 Queenstown (Origin), Sterkspruit (Destination) ecbrcchd132(3100HT3100K110046144)From authorized Queenstown Rank, along N6 via Jamestown to Aliwal North, along R58, along R392 via Herschel to authorized Sterkspruit Rank and return.
- 7.1.1.2 Queenstown (Origin), Welkom (Destination) ecbrcchd133(3100HT7100MF10046145)From authorized Queenstown Rank, along N6 via Aliwal North to Bloemfontein, along R30 via Theunissen to authorized Welkom Rank and return.
- 7.1.1.2 Queenstown (Origin), Johannesburg Other (Johannesburg South) (Destination) ecbrcchd134(3100HT12059J10046147)From authorized Queenstown Rank, along N6 via Aliwal North and Smithfield, join the N1 and bypass Bloemfontein, along N1 via Kroonstad and the Kroonval Toll Gate to authorized Johannesburg Rank and return.
- 7.1.1.2 Queenstown (Origin), Johannesburg Other (Johannesburg South) (Destination) ecbrcchd135(3100HT12059J10046148)From authorized Queenstown Rank, along N6 via Aliwal North to Bloemfontein, along R30 via Theunissen and Orkney to Klerksdorp, along N12 via Potchefstroom to authorized Johannesburg Rank and return.
- 7.1.1.2 Queenstown (Origin), Umtata (Destination) ecbrcchd136(3100HT3100LI10046149)From authorized Queenstown Rank, along N6, along R61, join Tsomo Raod via Nqamakwe to Ndabakazi junction, join N2, join Tsomo Raod via Nqamakwe to Ndabakazi junction, join N2 via Butterworth to authorized Umtata Rank and return.
- 7.1.1.3 Queenstown (Origin), Umtata (Destination) ecbrcchd137(3100HT3100LI10046150)From authorized Queenstown Rank, along N6, along R61 via Cofimvaba and Engcobo to authorized Umtata Rank and return.
- 7.1.1.3 Queenstown (Origin), Durban CBD (Durban Metro) (Destination) ecbrcchd138(3100HT2206LS10046151)From authorized Queenstown Rank, along N6, along R61 via Cofimvaba to Umtata, along N2 via Qumbu and Mount Frere, bypassing Kokstad, along R56 via Umzimkulu and Pietermaritzburg, along N3 to authorized Durban Rank and return.

1) AOECCHLB11149 2) M. CICI 6910025641089

3) P.O. BOX 87, TSOMO, TSOMO, 5400 TSOMO TAXI ASSOCIATION

4) not available New OL

5) 1 x 15 (Seating)

a) not available 14cW 0

- 7.1.) Proposed List of Routes
- 7.1.1.) Minibus taxi-type service
- 7.1.1.1. Tsomo (Origin), Tsomo (Destination) ecbrcchd200(3100L23100L200046220)From Tsomo Rank to Gqogqora or Ncora and return.
- 7.1.1.2. Tsomo (Origin), Cofimvaba (Destination) ecbrcchd201(3100L231003900046221)From Tsomo Rank, along T1, along R61 to Cofimvaba Rank and return.
- 7.1.1.3. Tsomo (Origin), Engcobo (Destination) ecbrcchd202(3100L231005D10046222)From Tsomo Rank, along T1, along R61 to Engcobo Rank and return.
- 7.1.1.4. Tsomo (Origin), Butterworth (Destination) ecbrcchd203(3100L231002F10046223)From Tsomo Rank, along T1, join N2 to Butterworth and return.
- 7.1.1.5. Tsomo (Origin), Kentani (Destination) ecbrcchd204(3100L231009G10046224)From Tsomo Rank, along T1, join N2 to Butterworth, along gravel road to Kentani and return.
- 7.1.1.6. Tsomo (Origin), Nqamakwe AA (Mnquma Rural) (Destination) ecbrcchd205(3100L23202OK10046226)From Tsomo Rank, along T1 to Nqamakwe and return.
- 7.1.1.7. Tsomo (Origin), East London (Destination) ecbrcchd206(3100L231004U10046227)From Tsomo Rank, along T1, along N2, join Northeast Expressway to authorized East London Rank and return.
- 7.1.1.8. Tsomo (Origin), Port Elizabeth (Destination) ecbrcchd207(3100L23100NP10046228)From Tsomo Rank, along T1, join N2 to Komga, along R63 to King Williams Town, join N2 to authorized Port Elizabeth Rank and return.
- 7.1.1.9. Tsomo (Origin), Cape Town CBD (City of Cape Town) (Destination) ecbrcchd208(3100L24209SS10046230)From Tsomo Rank, along T1, along R61, along N6 to Queenstown, along R61 via Cradock to N9, along N9 via Graaff-Reinet to Aberdeen, along R61 to Beaufort West, along N1 through Laingsburg and Paarl to authorized Cape Town Rank and return.

- Tsomo (Origin), Johannesburg Other (Johannesburg South) (Destination) ecbrcchd209(3100L212059J10046231)From 7 1 1 1 Tsomo Rank, along T1, along R61, join N6 via Queenstown, join N1 bypassing Bloemfontein via Kroonstad to authorized Johannesburg Rank and return.
- Tsomo (Origin), Durban Metro (Destination) ecbrcchd210(3100L221004R10046232)From Tsomo Rank, along T1, along R61 via Engcobo to Umtata, along N2 via Mount Frere and Port Shepstone to authorized Durban Rank and return.

1) AOECCHLB11150 2) N Noyo 7810155868081

3) P.O. 18, Ncora, Cofimvaba, 5380 COFIMVABA TAXI

Gazette Number: CHRIS HANI (20 Oct 2015)

ASSOCIATION

New OL 4) not available

5) 1 x 15 (Seating)

7.1.) Proposed List of Routes 7.1.1.) Minibus taxi-type service

- 7.1.1.1. Cofimvaba (Origin), Cape Town CBD (City of Cape Town) (Destination) ecbrcud116(3100394209SS10047001)Taxi passengers and their personal effects from Cofimvaba taxi rank join R61 and N6 to Queenstown, Tarkastad, Cradock, Graafreinet join N9 to Arbdeen, Beaufort West, Langeen, Lainsburg, Tourism, Deperence, Worcester, Paarl, Khayelitsha, Langa, Gugulethu, Nyanga, Capetown and return the same route
- 7.1.1.2. Cofimvaba (Origin), Durban Metro (Destination) ecbrcud117(31003921004R10047002)From Cofimvaba taxi rank join R61 to Ngcobo, Umthatha, join N2 via Tsolo to Qumbu, Mt Frere, Mt'Ayliff, Kokstad, Umzimkhulu join R56 to Durban.
- 7.1.1.3. Cofimvaba (Origin), Pretoria (Destination) ecbrcud118(3100391100HM10047005)From Cofimvaba taxi rank join R61 and N6 to Queenstown, Jamestown Aliwal North, Rouxville, Smithfield, Reedersburg, Bloemfontein, Welkom, Orkney, Klerksdorp, Rustenburg, join N1 to Johannesburg, Kroonstad, Parys, Vereeniging, Sasol, Pretoria and retun.
- 7.1.1.4. Cofimvaba (Origin), East London (Destination) ecbrcud119(31003931004U10047006)From Cofimvaba taxi rank join R61 and T36 to Tsomo, Ngqamakwe, Ndabakazi, join N2 to Kei River to East London and return.
- 7.1.1.5. Cofimvaba (Origin), Butterworth (Destination) ecbrcud120(31003931002F10047007)From Cofimvaba taxi rank join R61 and T36 to Tsomo, NNdabakazi to Butterworth and return.
- 7.1.1.6. Cofimvaba (Origin), King Williams Town (Destination) ecbrcud121(31003931009P10047008)From Cofimvaba taxi rank join R61 and N6 to Cathcart, Stutterheim to King William's town and return
- 7.1.1.7. Cofimvaba (Origin), Port Elizabeth (Destination) ecbrcud122(3100393100NP10047009)From Cofimvaba taxi rank join T61 and N6 to Cathcart, Seymour, Fort Beafort, Grahamstown join N2 to Port Elizabeth and return on the same route with passengers.

1) AOECCHLB11154 2) Z F MOYAKHE 6208245823086

4) not available

6)

New OL

3) P.O. BOX 670, QUEENSTOWN, QUEENSTOWN, 5320 MACHIBINI-ILINGE TAXI ORGANISATION

5) 1 x 13 (Seating)

CHRIS HANI (20 Oct 2015) Gazette Number:

- 7.1.) Proposed List of Routes
- 7.1.1.) Minibus taxi-type service
- 7.1.1.1. Machibini (Origin), Messina (Destination) ecbrochd0722(3001DR5100DI10209172)From Machibini taking DR08571 and join N6/R61 via Queenstown, Jamestown, Aliwal North, Rouxville, Smithfield, Reddersberg, via Mangaung, Bloemfontein, join N1 via Kroonstad, Viljoenskroon, Vanderbijlpark, Vereeniging, Sharpville, Sebokeng, Evaton, Helderberg, Nigel, Devos, Alberton, Carletonville, Germiston, Springs, Benoni, Delmas, Johannesburg, join M1 via Soweto, Roodeport, Randfontein, Randburg, Krufersdorp, Britz, Mahikeng, Marikana, Rustenburg, Notham, or join R41 via Lady Frere, Cala join R56 via Elliot, turn left near Spar and join R58 via Barkley East, Lady Grey, Aliwal North, or join R41 and turn right and join R56 towards Dordrecht, Indwe, Elliot, or from R58 turn rigth towards Herschel, via Sterkspruit, Zastron, or join R30 cia Ventersdorp, Coligny, Koster, Lichtenburg, Bakerville, Mafikeng, Notham, Gambly, Marikana, via Rustenburg, Makgolwaneng, Thabazimbi, Modintle, or join R21 via Kempton Park, Tembisa, Pretoria, Ga-Rankuwa, Mabopane, Soshanguve, Marokolng, Temba, Bela-Bela, Morgophong, Mokopane, Seshego, Tzaneen, Duivelskloof, Soekmekaar, or via Brandfort, Theunissen, Virginia, Welkom, Oendalsrus, Alanridge, Vredfort, Parys, Vierfontein, Orkney, Klerksdorp, Stilfontein, Potchefstroom, Delmas, Ogies, Westonoria, Orange Farm, Johannesburg, join N1 via Polokwana, Makhado, Thohoyandou or join Road towards Thaba Nchu, via Botshabelo, or join join R26 via Zastron, Wepenaar, join R701 via Hobhouse, Ladybrandt, Chlokolan, Ficksburg, Fourisburg, Clarens, Kestel, Bethelehem, Waden, Reitz, Cornelia, Villiers, Standerton, Morgenza, Emerlo, Bethal, Hendriena, Stoffberg, Globlersdal, Malherble's Halt, Roedlan, Zebediela, Tzaneen, Duivelskloof, Soekmekaar, Makhado, Thohoyandou to Messina, drop off and pick up and return either way on the same route.

- 7.1.1.2. Machibini (Origin), Cape Town Taxi Rank(Cape Town) (Destination) ecbrochd0723(3001DR4000WB10209173)From Machibini taking DR08571 join N6/R61 via Queenstown, via King William's Town, Peddie, Grahamstown, Port Elizabeth, Jeffrey's Bay, Humansdorp, Storms River, Plettenberg Bay, Knysna, Wilderness, George, Mossel Bay, Riversdale, Herdelberg, Swellendam, via Montagu, Robertson, Ashton, Villiersdorp, Gransbaai, Macassar, via Khayelitsha, Phillipi, (Joe Gqabi Rank), via Nyanga Rank, drop off, Gugulethu, Langa Rank drop off or from R61 join R67 towards Whittlesea via Fort Beaufort, Adelaide, Bedford, Cookhouse, Somerset East, join N9 via Abardeen, Graaff-Reinet, Beaufort West, Laingsburg, Worcester, Paarl, Belville, Kuilsrivier, Mfuleni, Delft, Khayelitsha, Phillipi, Nyanga, Gufulethu, Langa or join R61 via Queenstown, Tarkastad, Cradock, join N1 via Graaff-Reinet or join N6 towards Jamestown, turn left and join R397 via Sterkstroom, Molteno, Burgersdorp, Bethulie, join R56 via Steynsburg, Middleburg, join N10 via Hanover, De Aar, Britstown, Priska, Upington, join N14 via Springbok, join N7 via Malmesbury, Danoon, Tygerburg, Milnerton, Houtbay, Simonstown to Cape Town Taxi Rank, drop off and pick up and return either way on the same route.
- 7.1.1.3. Machibini (Origin), Durban Taxi Rank (Destination) ecbrochd0724(3001DR20018410209174)From Machibini taking DR08571 join R61 via Cofimvaba, Ngcobo or via Tsomo, Ngqamakhwe, via Butterworth, Idutywa, Mthatha, Tsolo, Qumbu, Mount Frere, Mount Ayliff, Kokstad, Harding, Portshepstone, Scotburough, Umgababa, Manzimtoti, Cleremont, Umlazi or join R61 Mthatha, via Port St Johns, Lusikisiki, Flagstaff, Bizana, Margate, Port Shepstone or join R54 from Kokstad via Mzimkhulu, Ixopo, Richmond, Pietermaritzburg, join N3 via Pinetown or join R41 via Lady Frere, Cala join R56 via Elliot, Ugie, Maclear, Mount Fletcher, Matatiele, Kokstad, Harding, Port Shepstone, Scotburough, Umgababa, Manzimtoti, Cleremont, Umlazi to Durban Taxi Rank, drop off and pick up and return either way on the same route.
- 7.1.1.4. Machibini (Origin), Queenstown (Destination) ecbrcochd0725(3001DR3100HT00209175)From Machibini, Mamfeneni, Mampondweni, Kopisi, Strongyard, Fransbury, Mtebele, Tyutyutyu taking DR08571, via Ilinge, join R61 to Queenstown drop off and pick up and return on the same route.
- 7.1.1.5. Machibini (Origin), Lady Frere (Destination) ecbrochd0726(3001DR3100BC10209176)From Machibini, Mamfeneni, Mampondweni, Kopisi, Strongyard, Fransbury, Mtebele, Tyutyutyu, taking DR08571 join R41 to Lady Frere, drop off and pick up and return on the same route.

1) AOECCHLB11155 2) B.Z. MBUTUMA 6912225788082

 P.O. BOX 4, ENGCOBO, ENGCOBO, 5050 United Engcobo Taxi Association

4) not available New OL

5) 1 x 15 (Seating)

e)

Gazette Number: CHRIS HANI (20 Oct 2015)

- 7.1.) Proposed List of Routes
- 7.1.1.) Minibus taxi-type service
- 7.1.1.1. Engcobo (Origin), Kokstad (Destination) ecbrcchd238(31005D21009Z10047010)Passengers and their personal effects from Ngcobo join R61 to Umthatha join N2 to Tsolo, Qumbu, Mt'Frere, Mt' Ayliff, Kokstad, Mgababa and return
- 7.1.1.2. Engcobo (Origin), Paarl (Destination) ecbrcchd239(31005D4100GH10047011)From Ngcobo taxi rank join R61 to Tsomo, Cofimvaba, Queenstown, Tarkatad, Cradock, Graafreinet, Arbedeen, Beaufort West, Lynsburg, Toiseriver, Wocester, Paarl and return
- 7.1.1.3. Engcobo (Origin), Cape Town CBD (City of Cape Town) (Destination) ecbrcchd240(31005D4209SS10047012)From Ngcobo taxi rank join R61 to Umthatha via Mqanduli, join N2 to Idutywa, Butterworth, East London, King Williams'town, Grahamstown, Port Elizabeth, Cape Town and return.
- 7.1.1.4. Engcobo (Origin), Bizana (Destination) ecbrcchd241(31005D31001F10047013)From Ngcobo taxi rank join R61 to Umthatha Lebode, Ngqeleni, Port St Johns, Flagstaff, Bizana and return
- 7.1.1.5. Engcobo (Origin), Pretoria (Destination) ecbrcchd242(31005D1100HM10047014)From Ngcobo taxi rank join N1 to Bloemfontein, Germiston, Johannesburg, Pretoria and return.
- 7.1.1.6. Engcobo (Origin), Pietermaritzburg (PMB/Msunduzi) (Destination) ecbrcchd243(31005D22068T10047015)From Ngcobo taxi rank join R61 to Umthatha join N2 to Umzimkhulu join R56 to Matatiele, Mt'Fletcher, Ixhopo, Richmond, Pietermaritzburg and return
- 7.1.1.7. Engcobo (Origin), Welkom (Via Point 1), Rustenburg (Via Point 2), Klerksdorp (Destination) ecbrcchd244(31005D61009S10047016)From Ngcobo taxi rank join R30 to Welkom, Rusternburg, Klerksdorp and return on the same route
- 7.1.1.8. Engcobo (Origin), Durban Taxi Rank (Destination) ecbrcchd2440(31005D20018410200557)From Engcobo Taxi Rang towards Mqanduli via Idutywa, Port St Johns, Lusikisiki, Flagstaff, Bizana, Port Edward or via Bulwa, Underberg, Bethlehem, Villiers, Standerton or towards Umtata via Tsolo Qumbu, Mount Frere, Mount Ayliff, Kokstad, Umzimkulu, Ixopo, Pietermaritzburg or via Portshepston to Durban and return either way.
- 7.1.1.9. Engcobo (Origin), Cape Town Taxi Rank(Cape Town) (Destination) ecbrcchd2441(31005D4000WB10200558)From Engcobo Taxi Rank via Tsomo, Cofimvaba, Queenstown, take R61 via Tarkastad, Cradock join Graaff-Reinet, Aberdeen,

Bloemfontein, Leeu-Gamka, Laingsburg, Toiseriver, Worcester, Paarl take N6 via Cathcart, Stutterheim, King William's Town, East London, Port Alfred, Alexandria, or join R67 via Whittlesea, Fort Beaufort, Grahamstown, join N2 via Port Elizabeth, Humansdorp, Plettenberg bay, Knysna, Wilderness, George, Mosselbay, Riversdale, Heideberg, Swellendam via Montagu or join R72 via Durbanville, Bellville, Milnerton, Kraaifontein, Kuilsriver, Stellenbosch join N2 via Caledon, Campsbay, Grabouw, Somerset west, Strand or join R397 via Molteno, Burgersdorp, Bethuli, Steynsberg, Middleburg or join N9 via Willowmore, Uniondale join N12 via Oudtshoorn, join R62 via Ladysmith, via Ceres, Wellington, Boland area, Khayelitsha, Nyanga, Phillipi, Langa to Cape Town and return either way.

7.1.1.1 Engcobo (Origin), JOHANNESBURG PARK CITY MAIN TAXI RANK (Destination) ecbrcchd2442(31005D1001S010200559)From Engcobo via Elliot, Barkly East, Lady Grey, Sterkspruit, Zastron, Wepener, Hobhouse, Tweespruit, Verkeerdevlei, join N1 via Lady Brand, Clocolan, Wellington, Senekal, Heilbron, Sasolburg, Vereeniging, Natalspruit, Germiston, Voslorus, Daveyton, Witbank or via Indwe, Dordrecht, Jamestown, Aliwal North, Rouxville, Smithfield, Redersburg, Bloemfontein, join N1 via Wynburg, Ventersburg, Kroonstad, Pretoria, Polokwane, or via Brandfort, Theunissen, Welkom, Virginia, Orkney, Klerksdorp, Ventersdorp, Rustenburg, Northern, Thabazimbi, Liphalele, or via Parys, Fochville Carletonville to Johannesburg and return either way

1) AOECCHLB11155 2) MKHAWULELI WELCOME PANI

7006067036087

4) not available New OL

6)

- 3) POBOX 506, COFIMVABA, COFIMVABA, 5380 COFIMVABA TAXI ASSOCIATION
- 5) 1 x 15 (Seating)

Gazette Number: CHRIS HANI (20 Oct 2015)

- 7.1.) Proposed List of Routes
- 7.1.1.) Minibus taxi-type service
- 7.1.1.1. Cofimvaba (Origin), Cape Town CBD (City of Cape Town) (Destination) ecbrcud116(3100394209SS10047001)Taxi passengers and their personal effects from Cofimvaba taxi rank join R61 and N6 to Queenstown, Tarkastad, Cradock, Graafreinet join N9 to Arbdeen, Beaufort West, Langeen, Lainsburg, Tourism, Deperence, Worcester, Paarl, Khayelitsha, Langa, Gugulethu, Nyanga, Capetown and return the same route
- 7.1.1.2. Cofimvaba (Origin), Durban Metro (Destination) ecbrcud117(31003921004R10047002)From Cofimvaba taxi rank join R61 to Ngcobo, Umthatha, join N2 via Tsolo to Qumbu, Mt Frere, Mt'Ayliff, Kokstad, Umzimkhulu join R56 to Durban.
- 7.1.1.3. Cofimvaba (Origin), Pretoria (Destination) ecbrcud118(3100391100HM10047005)From Cofimvaba taxi rank join R61 and N6 to Queenstown, Jamestown Aliwal North, Rouxville, Smithfield, Reedersburg, Bloemfontein, Welkom, Orkney, Klerksdorp, Rustenburg, join N1 to Johannesburg, Kroonstad, Parys, Vereeniging, Sasol, Pretoria and retun.
- 7.1.1.4. Cofimvaba (Origin), East London (Destination) ecbrcud119(31003931004U10047006)From Cofimvaba taxi rank join R61 and T36 to Tsomo, Nggamakwe, Ndabakazi, join N2 to Kei River to East London and return.
- 7.1.1.5. Cofimvaba (Origin), Butterworth (Destination) ecbrcud120(31003931002F10047007)From Cofimvaba taxi rank join R61 and T36 to Tsomo, NNdabakazi to Butterworth and return.
- 7.1.1.6. Cofimvaba (Origin), King Williams Town (Destination) ecbrcud121(31003931009P10047008)From Cofimvaba taxi rank join R61 and N6 to Cathcart, Stutterheim to King William's town and return
- 7.1.1.7. Cofimvaba (Origin), Port Elizabeth (Destination) ecbrcud122(3100393100NP10047009)From Cofimvaba taxi rank join T61 and N6 to Cathcart, Seymour, Fort Beafort, Grahamstown join N2 to Port Elizabeth and return on the same route with passengers.

1) AOECCHLB11162 2) Mombontsholo Gqola 4812105350080 3) P O Box 905, Ntabethemba, Queenstown, 5320

Ntabethemba Taxi Association

4) LECCHLB57434 Amendment of Route

5) 1 x 14 (Seating) Gazette Number: CHRIS HANI (20 Oct 2015)

7.1.) Proposed List of Routes

6)

- 7.1.1.) Minibus taxi-type service
- 7.1.1.1. Thornhill (Tsolwana Rural) (Origin), Thornhill (Tsolwana Rural) (Destination) ecbrcchd098(3200IJ3200IJ00046087)From the 11-interlinked villages within Ntabathemba, along unmarked gravel roads to Thornhill Rank and return.
- 7.1.1.2. Thornhill (Tsolwana Rural) (Origin), Queenstown (Destination) ecbrcchd099(3200IJ3100HT10046108)From the 11-interlinked villages within Ntabathemba to Thornhill Rank, along R61 to authorized Queenstown Rank and return.
- 7.1.1.3. Thornhill (Tsolwana Rural) (Origin), Queenstown (Destination) ecbrcchd100(3200IJ3100HT10046109)From Thornhill Rank, along R61 to authorized Queenstown Rank and return.

- 7.1.1.4. Thornhill (Tsolwana Rural) (Origin), Port Elizabeth (Destination) ecbrcchd101(3200IJ3100NP10046110)From authorized Thornhill Rank, along R61 to R67, along R67 via Whittlesea and Fort Beaufort, join N2 via Grahamstown to authorized Port Elizabeth Rank and return.
- 7.1.1.5. Thornhill (Tsolwana Rural) (Origin), Ceres (Destination) ecbrcchd102(3200IJ41003010046112)From authorized Thornhill Rank, along R61 via Cradock, join N9 to Aberdeen, along R61 to Beaufort West, along N1 via Laingsburg and Touwsriver, join R46 to authorized Ceres Rank and return.
- 7.1.1.6. Thornhill (Tsolwana Rural) (Origin), Cape Town CBD (City of Cape Town) (Destination) ecbrcchd103(3200IJ4209SS10046113)From authorized Thornhill Rank, along R61 via Cradock, join N9 to Aberdeen, along R61 to Beaufort West, along N1 via Laingsburg and Paarl, join R300, join N2 to authorized Cape Town Rank and return.
- 7.1.1.7. Thornhill (Tsolwana Rural) (Origin), Sterkspruit AA (Senqu Rural) (Destination) ecbrcchd104(3200IJ3202M910046114)From authorized Thornhill Rank, along R61 to Queenstown, along N6 via Jamestown to Aliwal North, along R58, along R392 via Herschel to authorized Sterkspruit Rank and return.
- 7.1.1.8. Thornhill (Tsolwana Rural) (Origin), Germiston (Destination) ecbrcchd105(3200IJ11006610046116)From authorized Thornhill Rank, along R61 to Queenstown, along N6 via Aliwal North to Rouxville, along R26 via Wepener, Bethlehem, Frankfort, Vanderbijlpark, Vereeniging and Alberton to authorized Germiston Rank and return.
- 7.1.1.9. Thornhill (Tsolwana Rural) (Origin), Johannesburg Other (Johannesburg South) (Destination) ecbrcchd106(3200IJ12059J10046117)From authorized Thornhill Rank, along R61 to Queenstown, along N6 via Aliwal North, join N1 bypassing Bloemfontein via Kroonstad and Vanderbijlpark to authorized Johannesburg Rank and return.
- 7.1.1.1 Thornhill (Tsolwana Rural) (Origin), Johannesburg Other (Johannesburg South) (Destination) ecbrcchd107(3200IJ12059J10046118)From authorized Thornhill Rank, along R61 to Queenstown, along N6 via Aliwal North to Rouxville, along R26 via Wepener, Bethlehem, Frankfort, Vanderbijlpark and Vereeniging to authorized Johannesburg Rank and return.
- 7.1.1.1 Ntabethemba (Origin), Thabazimbi (Destination) ecbrcchd1010(3001DV5100KO10207962)From Thornhill taxi rank along R61 to Queenstown along N6 to Aliwal North, join N1 to Bloemfontein join R30 to Welkom, Klerksdorp, Rustenberg, join R570 to Thabazimbi and return on the same route.
- 7.1.1.1 Ntabethemba (Origin), East London Taxi Rank (Destination) ecbrcchcd1011(3001DV30012M10207967)From Thornhill taxi rank along R61 to Queenstown join N6 to Cathcart,Stutterheim to East London or Join R346 to Kingwilliamstown, to EastLondon and return on the same route
- 7.1.1.1 Ntabethemba (Origin), Kimberley Taxi Rank (Destination) ecbrcchd1012(3001DV90011V10207970)From Thornhill taxi rank along R61 to Queenstown join R6 to Aliwal North, Bloemfontein join r64 to Boshof, Kimberly and return on the same route
- 7.1.1.1 Ntabethemba (Origin), Durban Taxi Rank (Destination) ecbrcchd1013(3001DV20018410207971)From Thornhill taxi rank along R61 to Queenstown, Engcobo, Umtata, join N2 to Qumbu, Kokstad, Portshepstone, to Durban or Queenstown join R396 or join R3923 via Ladyfrere to Maclear, join R56 to Matatiele, Kokstad join N2 to Durban and return on the same route.
- 7.1.1.1 Ntabethemba (Origin), Port Alfred (Destination) ecbrcchd1014(3001DV3100HC10207973)From Thornhill taxi rank along R61 tp Queenstown join N6 to Stutterhem, East London join R75 to Port Alfred, and return on the same route.
- 7.1.1.1 Ntabethemba (Origin), Bloemfontein (Destination) ecbrcchd1015(3001DV71001G10207974)From Thornhill taxi rank join R61 to Queenstown along N6 to Jamestown ,Aliwal North, Smithfield,Redderburg to Bloemfontein and return on the same route.
- 7.1.1.1 Ntabethemba (Origin), MESSINA TAXI RANK (Destination) ecbrcchd1016(3001DV5001CQ10207975)From Thornhill taxi rank along R61 to Queenstown along N6 to Aliwal North, join N1 bypass Bloemfontein join R30 to Klerksdorp. Join N12 to Carltonville, join N1 to Johannesburg to Pretoria, Pietersburg to Messina or join R103 to Warden, join R546 to Standerton, join R547 to Witbank, join N4 to Pretoria join N1 to Messina and return on the same route.
- 7.2.) Current List of Routes
- 7.2.1.) Minibus taxi-type service
- 7.2.1.1. Thornhill (Tsolwana Rural) (Origin), Johannesburg Other (Johannesburg South) (Destination) ecbrcchd106(3200IJ12059J10046117)From authorized Thornhill Rank, along R61 to Queenstown, along N6 via Aliwal North, join N1 bypassing Bloemfontein via Kroonstad and Vanderbijlpark to authorized Johannesburg Rank and return.
- 7.2.1.2. Thornhill (Tsolwana Rural) (Origin), Johannesburg Other (Johannesburg South) (Destination) ecbrcchd107(3200IJ12059J10046118)From authorized Thornhill Rank, along R61 to Queenstown, along N6 via Aliwal

- North to Rouxville, along R26 via Wepener, Bethlehem, Frankfort, Vanderbijlpark and Vereeniging to authorized Johannesburg Rank and return.
- 7.2.1.3. Thornhill (Tsolwana Rural) (Origin), Thornhill (Tsolwana Rural) (Destination) ecbrcchd098(3200IJ3200IJ00046087)From the 11-interlinked villages within Ntabathemba, along unmarked gravel roads to Thornhill Rank and return.
- 7.2.1.4. Thornhill (Tsolwana Rural) (Origin), Queenstown (Destination) ecbrcchd099(3200IJ3100HT10046108)From the 11-interlinked villages within Ntabathemba to Thornhill Rank, along R61 to authorized Queenstown Rank and return.
- 7.2.1.5. Thornhill (Tsolwana Rural) (Origin), Queenstown (Destination) ecbrcchd100(3200IJ3100HT10046109)From Thornhill Rank, along R61 to authorized Queenstown Rank and return.
- 7.2.1.6. Thornhill (Tsolwana Rural) (Origin), Port Elizabeth (Destination) ecbrcchd101(3200IJ3100NP10046110)From authorized Thornhill Rank, along R61 to R67, along R67 via Whittlesea and Fort Beaufort, join N2 via Grahamstown to authorized Port Elizabeth Rank and return.
- 7.2.1.7. Thornhill (Tsolwana Rural) (Origin), Ceres (Destination) ecbrcchd102(3200IJ41003010046112)From authorized Thornhill Rank, along R61 via Cradock, join N9 to Aberdeen, along R61 to Beaufort West, along N1 via Laingsburg and Touwsriver, join R46 to authorized Ceres Rank and return.
- 7.2.1.8. Thornhill (Tsolwana Rural) (Origin), Cape Town CBD (City of Cape Town) (Destination) ecbrcchd103(3200IJ4209SS10046113)From authorized Thornhill Rank, along R61 via Cradock, join N9 to Aberdeen, along R61 to Beaufort West, along N1 via Laingsburg and Paarl, join R300, join N2 to authorized Cape Town Rank and return.
- 7.2.1.9. Thornhill (Tsolwana Rural) (Origin), Sterkspruit AA (Senqu Rural) (Destination) ecbrcchd104(3200IJ3202M910046114)From authorized Thornhill Rank, along R61 to Queenstown, along N6 via Jamestown to Aliwal North, along R58, along R392 via Herschel to authorized Sterkspruit Rank and return.
- 7.2.1.1 Thornhill (Tsolwana Rural) (Origin), Germiston (Destination) ecbrcchd105(3200IJ11006610046116)From authorized Thornhill Rank, along R61 to Queenstown, along N6 via Aliwal North to Rouxville, along R26 via Wepener, Bethlehem, Frankfort, Vanderbijlpark, Vereeniging and Alberton to authorized Germiston Rank and return.

1) AOECCHLB11166 2) N BOBOZAYO 8411111588084

3) P.O.BOX 506, COFIMVABA, COFIMVABA, 5380 COFIMVABA TAXI ASSOCIATION

4) not available New OL

5) 1 x 15 (Seating)

-,

- 7.1.) Proposed List of Routes
- 7.1.1.) Minibus taxi-type service
- 7.1.1.1. Cofimvaba (Origin), Cape Town CBD (City of Cape Town) (Destination) ecbrcud116(3100394209SS10047001)Taxi passengers and their personal effects from Cofimvaba taxi rank join R61 and N6 to Queenstown, Tarkastad, Cradock, Graafreinet join N9 to Arbdeen, Beaufort West, Langeen, Lainsburg, Tourism, Deperence, Worcester, Paarl, Khayelitsha, Langa, Gugulethu, Nyanga, Capetown and return the same route
- 7.1.1.2. Cofimvaba (Origin), Durban Metro (Destination) ecbrcud117(31003921004R10047002)From Cofimvaba taxi rank join R61 to Ngcobo, Umthatha, join N2 via Tsolo to Qumbu, Mt Frere, Mt'Ayliff, Kokstad, Umzimkhulu join R56 to Durban.
- 7.1.1.3. Cofimvaba (Origin), Pretoria (Destination) ecbrcud118(3100391100HM10047005)From Cofimvaba taxi rank join R61 and N6 to Queenstown, Jamestown Aliwal North, Rouxville, Smithfield, Reedersburg, Bloemfontein, Welkom, Orkney, Klerksdorp, Rustenburg, join N1 to Johannesburg, Kroonstad, Parys, Vereeniging, Sasol, Pretoria and retun.
- 7.1.1.4. Cofimvaba (Origin), East London (Destination) ecbrcud119(31003931004U10047006)From Cofimvaba taxi rank join R61 and T36 to Tsomo, Ngqamakwe, Ndabakazi, join N2 to Kei River to East London and return.
- 7.1.1.5. Cofimvaba (Origin), Butterworth (Destination) ecbrcud120(31003931002F10047007)From Cofimvaba taxi rank join R61 and T36 to Tsomo, NNdabakazi to Butterworth and return.
- 7.1.1.6. Cofimvaba (Origin), King Williams Town (Destination) ecbrcud121(31003931009P10047008)From Cofimvaba taxi rank join R61 and N6 to Cathcart, Stutterheim to King William's town and return
- 7.1.1.7. Cofimvaba (Origin), Port Elizabeth (Destination) ecbrcud122(3100393100NP10047009)From Cofimvaba taxi rank join T61 and N6 to Cathcart, Seymour, Fort Beafort, Grahamstown join N2 to Port Elizabeth and return on the same route with passengers.

- 1) AOECCHLB11171 2) M.E. MGIJIMA 7003090653087
- 4) not available New OL

6)

- 3) P.O.BOX 507, WHITTLESEA, WHITTLESEA, 5360 WHITTLESEA UNCEDO SERVICE TAXI ASSOCIATION
- 5) 1 x 15 (Seating)

- 7.1.) Proposed List of Routes
- 7.1.1.) Minibus taxi-type service
- 7.1.1.1. Whittlesea/Sada (Origin), Whittlesea/Sada (Destination) ecbrcchd215(3100MO3100MO00046238)From authorized Whittlesea Rank, along R67 to Sada and Ekuphumleni and return.
- 7.1.1.2. Whittlesea/Sada (Origin), Lady Frere (Destination) ecbrcchd216(3100MO3100BC10046239)From authorized Whittlesea Rank, along R67, join R61 to Queenstown, along R396 to authorized Lady Frere Rank and return.
- 7.1.1.3. Whittlesea/Sada (Origin), Butterworth (Destination) ecbrcchd217(3100MO31002F10046240)From authorized Whittlesea Rank, along R67, join R345 to Cathcart, along R351, join R61 via Tsomo and Nqamakwe, join N2 to authorized Butterworth Rank and return.
- 7.1.1.4. Whittlesea/Sada (Origin), East London (Destination) ecbrcchd218(3100MO31004U10046241)From authorized Whittlesea Rank, along R67, join R345 to Cathcart, along N6, join Northeast Expressway to authorized East London Rank and return
- 7.1.1.5. Whittlesea/Sada (Origin), Fort Beaufort (Destination) ecbrcchd219(3100MO31005Q10046242)From authorized Whittlesea Rank, along R67 to authorized Fort Beaufort Rank and return.
- 7.1.1.6. Whittlesea/Sada (Origin), Grahamstown (Destination) ecbrcchd220(3100MO31006E10046243)From authorized Whittlesea Rank, along R67 via Fort Beaufort, join N2 to authorized Grahamstown Rank and return.
- 7.1.1.7. Whittlesea/Sada (Origin), George (Destination) ecbrcchd222(3100MO41006410046244)From authorized Whittlesea Rank, along R67, join R61 via Cradock, join N9, along N9 via Graaff Reinet and Uniondale, join N12, along N12 to authorized George Rank and return.
- 7.1.1.8. Whittlesea/Sada (Origin), George (Destination) ecbrcchd221(3100MO41006410046245)From authorized Whittlesea Rank, along R67 via Fort Beaufort, join N2 via Grahamstown, Port Elizabeth and Knysna to authorized George Rank and return
- 7.1.1.9. Whittlesea/Sada (Origin), Cape Town CBD (City of Cape Town) (Destination) ecbrcchd223(3100MO4209SS10046246)From authorized Whittlesea Rank, along R67, join R61 via Cradock, join N9, along N9 via Graaff Reinet and Uniondale, join N12 towards George, join N2 towards Mosselbay, Somerset West to authorized Cape Town Rank ONLY off-loading on demarcated taxi stops WITHOUT loading and return the same route backwards
- 7.1.1.1 Whittlesea/Sada (Origin), Umtata (Destination) ecbrcchd224(3100MO3100LI10046247)From authorized Whittlesea Rank, along R67, join R345 to Cathcart, join R351, along R61, join Tsomo Raod via Nqamakwe to Ndabakazi junction, join N2, join Tsomo Raod via Nqamakwe to Ndabakazi junction, join N2 via Butterworth to authorized Umtata Rank and return.
- 7.1.1.1 Whittlesea/Sada (Origin), Umtata (Destination) ecbrcchd225(3100MO3100LI10046248)From authorized Whittlesea Rank, along R67, join R345 to Cathcart, along R351, join R61 via Engcobo to authorized Umtata Rank and return.
- 7.1.1.1 Whittlesea/Sada (Origin), PARK CITY MAIN TAXI RANK (Johannesburg) (Destination) ecbrcch510(3100MO1000Z710138491)From authorized whittlesea rank along R67 join R61 towards Queenstown and join N6 towards James town, Alwal North, Rouxville,Smithfield, Reddersburg, bypass Bloemfontein join N1 towards Kroonstad to authorized rank in Johannesburg ONL off-loading WITHOUT loadind enroute and return the same rooute backwards
- 7.1.1.1 Whittlesea (Uncedo) (Origin), Queenstown Taxi Rank (Destination) ecbrccd511(30012K3100M000138503)From authorized Whittlesea rank joining R61 to authorized Queenstown rank off-loading and loading passengers on designated taxi stops enroute to the destination and return the same route backwards WITHOUT Loading enroute.
- 7.1.1.1 Whittlesea (Uncedo) (Origin), King Williams Town (Destination) ecbrccd512(3001DU31009P10138505)From authorized Whittlesea rank, along R67 join R345 towards Carthcart turn right and join N6 towards Stutterheim turn right and join R346 to authorized King William's Town rank ONLY off-loading passengers on demarcated taxi stops WITHOUT loading enroute to the destination and return the same route backwards
- 7.1.1.1 Whittlesea (Hewu) (Origin), Durban Taxi Rank (Destination) ecbrccd501(3001DS20018410201386)From Whittlesea Taxi Rank join R66 via Queenstown, join R392 via Dordrecht, Maclear, Tsolo, join N2, join R61 via Cofimvaba, Engcobo, Umtata, Tsomo, Ngqamakwe, Ndabakazi, join N2 via Butterworth, Idutywa, Tsolo, Qumbu, Mount Frere, Mount Ayliff,

Kokstad, join R56 via UMzimkhulu, Harding, Port Shepstone, Umzinto, Ixopo, Amanzimtoti, Isipingo, Umlazi, via Richmond, Pietermaritzburg to Durban and return either way on the same routes.

- 7.1.1.1 Whittlesea (Hewu) (Origin), MESSINA TAXI RANK (Destination) ecbrccd502(3001DS5001CQ10201387)From Whittlesea Taxi Rank join R67 via Queenstown, join N6 via Jamestown, Aliwal North, Rouxville, Smithfield, Reddersburg, Bloemfontein, join N1 via Ventersburg, Kroonstad or join R26 via Zastron, Wepener, join R702 via Dewetsdorp, or via Branford, Theunissen, join R30 via Virginia, Welkom, Odendaalsrus, Bothaville, Orkney, Stilfontein, Klerksdorp, Ventersdorp, Rustenburg or via Potchefstroom, Sasolburg, Sebokeng, Vandebylpark, Lichtenburg, Swartruggens, or take R26 via Hobhouse, Ladybrand, Ficksburg, Fouriesburg, Bethlehem, Harrismith, Vrede, Standerton, Ermelo, take N17 via Batplas, Barberton, Bethal, Secunda, join R35 via Middelburg, Nelspruit, or join R26 via Hobhouse, Tweespruit, join R707 via Senekal, Petrustein, Helbron, Vereeniging, Meyerton, Alberton, Germiston, Boksburg, Benoni, Brakpan, Springs, Kempton Park, Tembisa, Sandton, Randburg, Krugersdorp, Roodepoort, Randfontein, Johannesburg, Soweto, Westonaria, Carletonville, Rustenburg, Marikana, Britz, Garankuwa, Mabopane, Themba, Wambath, Modimolle, Polokwane to Musina and return either way on the same route.
- 7.1.1.1 Whittlesea (Hewu) (Origin), Cape Town Taxi Rank(Cape Town) (Destination) ecbrccd503(3001DS4000WB10201388)From Whittlesea Taxi Rank via Queenstown join R61 via Tarkastad, Cradock,
 join N9 via Graaff-Reinet, Aberdeen, turn right and join R61 via Beaufort West, join N1 via Laingsburg, Worcester,
 Wellington, Paarl, Durbanville, Milnerton, Kraaifontein, Kuilsriver, Stellenbosch, or via Fort Beaufort, Grahamstown join
 N2 via Port Elizabeth, Humansdorp, Plettenbergbay, Knysna, Wilderness, George, Mosselbay, Riversdale, Heidelberg,
 Swellendam, join R318 via Montagu, Robertson, Ashton, Villersdorp, Caledon, join N2 via Cansbaai, Hermanus,
 Grabouw, Somerset West, Strand, Ceres, Wellington, Boland Areas, Khayelitsha, Nyanga, Phillipi, Langa or join R397 via
 Molteno, Burgersdorp, Bethuli, join N1 via Richmond, Middleburg join N10 via Hannover, join N1 via Richmond, De Aar,
 Beaufort West to Cape Town and return either way on the same route.

1) AOECCHLB11172 2) LOYISO MBUTUMA 7508075862081

3) P.O.BOX 4, ENGCOBO, ENGCOBO, 5050 United Engcobo Taxi Association

4) not available New OL

5) 1 x 15 (Seating)

6)

Gazette Number: CHRIS HANI (20 Oct 2015)

- 7.1.) Proposed List of Routes
- 7.1.1.) Minibus taxi-type service
- 7.1.1.1. Engcobo (Origin), Kokstad (Destination) ecbrcchd238(31005D21009Z10047010)Passengers and their personal effects from Ngcobo join R61 to Umthatha join N2 to Tsolo, Qumbu, Mt'Frere, Mt' Ayliff, Kokstad, Mgababa and return
- 7.1.1.2. Engcobo (Origin), Paarl (Destination) ecbrcchd239(31005D4100GH10047011)From Ngcobo taxi rank join R61 to Tsomo, Cofimvaba, Queenstown, Tarkatad, Cradock, Graafreinet, Arbedeen, Beaufort West, Lynsburg, Toiseriver, Wocester, Paarl and return
- 7.1.1.3. Engcobo (Origin), Cape Town CBD (City of Cape Town) (Destination) ecbrcchd240(31005D4209SS10047012)From Ngcobo taxi rank join R61 to Umthatha via Mqanduli, join N2 to Idutywa, Butterworth, East London, King Williams'town, Grahamstown, Port Elizabeth, Cape Town and return.
- 7.1.1.4. Engcobo (Origin), Bizana (Destination) ecbrcchd241(31005D31001F10047013)From Ngcobo taxi rank join R61 to Umthatha Lebode, Ngqeleni, Port St Johns, Flagstaff, Bizana and return
- 7.1.1.5. Engcobo (Origin), Pretoria (Destination) ecbrcchd242(31005D1100HM10047014)From Ngcobo taxi rank join N1 to Bloemfontein, Germiston, Johannesburg, Pretoria and return.
- 7.1.1.6. Engcobo (Origin), Pietermaritzburg (PMB/Msunduzi) (Destination) ecbrcchd243(31005D22068T10047015)From Ngcobo taxi rank join R61 to Umthatha join N2 to Umzimkhulu join R56 to Matatiele, Mt'Fletcher, Ixhopo, Richmond, Pietermaritzburg and return
- 7.1.1.7. Engcobo (Origin), Welkom (Via Point 1), Rustenburg (Via Point 2), Klerksdorp (Destination) ecbrcchd244(31005D61009S10047016)From Ngcobo taxi rank join R30 to Welkom, Rusternburg, Klerksdorp and return on the same route
- 7.1.1.8. Engcobo (Origin), Durban Taxi Rank (Destination) ecbrcchd2440(31005D20018410200557)From Engcobo Taxi Rang towards Mqanduli via Idutywa, Port St Johns, Lusikisiki, Flagstaff, Bizana, Port Edward or via Bulwa, Underberg, Bethlehem, Villiers, Standerton or towards Umtata via Tsolo Qumbu, Mount Frere, Mount Ayliff, Kokstad, Umzimkulu, Ixopo, Pietermaritzburg or via Portshepston to Durban and return either way.
- 7.1.1.9. Engcobo (Origin), Cape Town Taxi Rank(Cape Town) (Destination) ecbrcchd2441(31005D4000WB10200558)From Engcobo Taxi Rank via Tsomo, Cofimvaba, Queenstown, take R61 via Tarkastad, Cradock join Graaff-Reinet, Aberdeen, Bloemfontein, Leeu-Gamka, Laingsburg, Toiseriver, Worcester, Paarl take N6 via Cathcart, Stutterheim, King William's Town, East London, Port Alfred, Alexandria, or join R67 via Whittlesea, Fort Beaufort, Grahamstown, join N2 via Port Elizabeth, Humansdorp, Plettenberg bay, Knysna, Wilderness, George, Mosselbay, Riversdale, Heideberg, Swellendam

via Montagu or join R72 via Durbanville, Bellville, Milnerton, Kraaifontein, Kuilsriver, Stellenbosch join N2 via Caledon, Campsbay, Grabouw, Somerset west, Strand or join R397 via Molteno, Burgersdorp, Bethuli, Steynsberg, Middleburg or join N9 via Willowmore, Uniondale join N12 via Oudtshoorn, join R62 via Ladysmith, via Ceres, Wellington, Boland area, Khayelitsha, Nyanga, Phillipi, Langa to Cape Town and return either way.

7.1.1.1 Engcobo (Origin), JOHANNESBURG PARK CITY MAIN TAXI RANK (Destination) - ecbrcchd2442(31005D1001S010200559)From Engcobo via Elliot, Barkly East, Lady Grey, Sterkspruit, Zastron, Wepener, Hobhouse, Tweespruit, Verkeerdevlei, join N1 via Lady Brand, Clocolan, Wellington, Senekal, Heilbron, Sasolburg, Vereeniging, Natalspruit, Germiston, Voslorus, Daveyton, Witbank or via Indwe, Dordrecht, Jamestown, Aliwal North, Rouxville, Smithfield, Redersburg, Bloemfontein, join N1 via Wynburg, Ventersburg, Kroonstad, Pretoria, Polokwane, or via Brandfort, Theunissen, Welkom, Virginia, Orkney, Klerksdorp, Ventersdorp, Rustenburg, Northern, Thabazimbi, Liphalele, or via Parys, Fochville Carletonville to Johannesburg and return either way

1) AOECCHLB111722) MLAMLELI LENNOX NKOMO

3) P.O. BOX 4, ENGCOBO, ENGCOBO, 5050 United Engcobo Taxi Association

1 6003035704087

5) 1 x 15 (Seating)

4) not available New OL

6)

- 7.1.) Proposed List of Routes
- 7.1.1.) Minibus taxi-type service
- 7.1.1.1. Engcobo (Origin), Kokstad (Destination) ecbrcchd238(31005D21009Z10047010)Passengers and their personal effects from Ngcobo join R61 to Umthatha join N2 to Tsolo, Qumbu, Mt'Frere, Mt' Ayliff, Kokstad, Mgababa and return
- 7.1.1.2. Engcobo (Origin), Paarl (Destination) ecbrcchd239(31005D4100GH10047011)From Ngcobo taxi rank join R61 to Tsomo, Cofimvaba, Queenstown, Tarkatad, Cradock, Graafreinet, Arbedeen, Beaufort West, Lynsburg, Toiseriver, Wocester, Paarl and return
- 7.1.1.3. Engcobo (Origin), Cape Town CBD (City of Cape Town) (Destination) ecbrcchd240(31005D4209SS10047012)From Ngcobo taxi rank join R61 to Umthatha via Mqanduli, join N2 to Idutywa, Butterworth, East London, King Williams'town, Grahamstown, Port Elizabeth, Cape Town and return.
- 7.1.1.4. Engcobo (Origin), Bizana (Destination) ecbrcchd241(31005D31001F10047013)From Ngcobo taxi rank join R61 to Umthatha Lebode, Nggeleni, Port St Johns, Flagstaff, Bizana and return
- 7.1.1.5. Engcobo (Origin), Pretoria (Destination) ecbrcchd242(31005D1100HM10047014)From Ngcobo taxi rank join N1 to Bloemfontein, Germiston, Johannesburg, Pretoria and return.
- 7.1.1.6. Engcobo (Origin), Pietermaritzburg (PMB/Msunduzi) (Destination) ecbrcchd243(31005D22068T10047015)From Ngcobo taxi rank join R61 to Umthatha join N2 to Umzimkhulu join R56 to Matatiele, Mt'Fletcher, Ixhopo, Richmond, Pietermaritzburg and return
- 7.1.1.7. Engcobo (Origin), Welkom (Via Point 1), Rustenburg (Via Point 2), Klerksdorp (Destination) ecbrcchd244(31005D61009S10047016)From Ngcobo taxi rank join R30 to Welkom, Rusternburg, Klerksdorp and return on the same route
- 7.1.1.8. Engcobo (Origin), Durban Taxi Rank (Destination) ecbrcchd2440(31005D20018410200557)From Engcobo Taxi Rang towards Mqanduli via Idutywa, Port St Johns, Lusikisiki, Flagstaff, Bizana, Port Edward or via Bulwa, Underberg, Bethlehem, Villiers, Standerton or towards Umtata via Tsolo Qumbu, Mount Frere, Mount Ayliff, Kokstad, Umzimkulu, Ixopo, Pietermaritzburg or via Portshepston to Durban and return either way.
- 7.1.1.9. Engcobo (Origin), Cape Town Taxi Rank(Cape Town) (Destination) ecbrcchd2441(31005D4000WB10200558)From Engcobo Taxi Rank via Tsomo, Cofimvaba, Queenstown, take R61 via Tarkastad, Cradock join Graaff-Reinet, Aberdeen, Bloemfontein, Leeu-Gamka, Laingsburg, Toiseriver, Worcester, Paarl take N6 via Cathcart, Stutterheim, King William's Town, East London, Port Alfred, Alexandria, or join R67 via Whittlesea, Fort Beaufort, Grahamstown, join N2 via Port Elizabeth, Humansdorp, Plettenberg bay, Knysna, Wilderness, George, Mosselbay, Riversdale, Heideberg, Swellendam via Montagu or join R72 via Durbanville, Bellville, Milnerton, Kraaifontein, Kuilsriver, Stellenbosch join N2 via Caledon, Campsbay, Grabouw, Somerset west, Strand or join R397 via Molteno, Burgersdorp, Bethuli, Steynsberg, Middleburg or join N9 via Willowmore, Uniondale join N12 via Oudtshoorn, join R62 via Ladysmith, via Ceres, Wellington, Boland area, Khayelitsha, Nyanga, Phillipi, Langa to Cape Town and return either way.
- 7.1.1.1 Engcobo (Origin), JOHANNESBURG PARK CITY MAIN TAXI RANK (Destination) ecbrcchd2442(31005D1001S010200559)From Engcobo via Elliot, Barkly East, Lady Grey, Sterkspruit, Zastron, Wepener, Hobhouse, Tweespruit, Verkeerdevlei, join N1 via Lady Brand, Clocolan, Wellington, Senekal, Heilbron, Sasolburg, Vereeniging, Natalspruit, Germiston, Voslorus, Daveyton, Witbank or via Indwe, Dordrecht, Jamestown, Aliwal North, Rouxville, Smithfield, Redersburg, Bloemfontein, join N1 via Wynburg, Ventersburg, Kroonstad, Pretoria, Polokwane, or via Brandfort, Theunissen, Welkom, Virginia, Orkney, Klerksdorp, Ventersdorp, Rustenburg, Northern, Thabazimbi, Liphalele, or via Parys, Fochville Carletonville to Johannesburg and return either way

1) AOECCHLB11187 2) M Ganya 5102245608087

4) LECCHLB8720 Amendment of Route

6)

P.O.Box 1396, Queenstown, Queenstown, 5365
 Ntabethemba Taxi Association

5) 1 x 15 (Seating)

- 7.1.) Proposed List of Routes
- 7.1.1.) Minibus taxi-type service
- 7.1.1.1. Thornhill (Tsolwana Rural) (Origin), Germiston (Destination) ecbrcchd105(3200IJ11006610046116)From authorized Thornhill Rank, along R61 to Queenstown, along N6 via Aliwal North to Rouxville, along R26 via Wepener, Bethlehem, Frankfort, Vanderbijlpark, Vereeniging and Alberton to authorized Germiston Rank and return.
- 7.1.1.2. Thornhill (Tsolwana Rural) (Origin), Sterkspruit AA (Senqu Rural) (Destination) ecbrcchd104(3200IJ3202M910046114)From authorized Thornhill Rank, along R61 to Queenstown, along N6 via Jamestown to Aliwal North, along R58, along R392 via Herschel to authorized Sterkspruit Rank and return.
- 7.1.1.3. Thornhill (Tsolwana Rural) (Origin), Cape Town CBD (City of Cape Town) (Destination) ecbrcchd103(3200IJ4209SS10046113)From authorized Thornhill Rank, along R61 via Cradock, join N9 to Aberdeen, along R61 to Beaufort West, along N1 via Laingsburg and Paarl, join R300, join N2 to authorized Cape Town Rank and return.
- 7.1.1.4. Thornhill (Tsolwana Rural) (Origin), Ceres (Destination) ecbrcchd102(3200IJ41003010046112)From authorized Thornhill Rank, along R61 via Cradock, join N9 to Aberdeen, along R61 to Beaufort West, along N1 via Laingsburg and Touwsriver, join R46 to authorized Ceres Rank and return.
- 7.1.1.5. Thornhill (Tsolwana Rural) (Origin), Port Elizabeth (Destination) ecbrcchd101(3200IJ3100NP10046110)From authorized Thornhill Rank, along R61 to R67, along R67 via Whittlesea and Fort Beaufort, join N2 via Grahamstown to authorized Port Elizabeth Rank and return.
- 7.1.1.6. Thornhill (Tsolwana Rural) (Origin), Queenstown (Destination) ecbrcchd100(3200IJ3100HT10046109)From Thornhill Rank, along R61 to authorized Queenstown Rank and return.
- 7.1.1.7. Thornhill (Tsolwana Rural) (Origin), Queenstown (Destination) ecbrcchd099(3200IJ3100HT10046108)From the 11-interlinked villages within Ntabathemba to Thornhill Rank, along R61 to authorized Queenstown Rank and return.
- 7.1.1.8. Thornhill (Tsolwana Rural) (Origin), Thornhill (Tsolwana Rural) (Destination) ecbrcchd098(3200IJ3200IJ00046087)From the 11-interlinked villages within Ntabathemba, along unmarked gravel roads to Thornhill Rank and return.
- 7.1.1.9. Ntabethemba (Origin), MESSINA TAXI RANK (Destination) ecbrcchd1016(3001DV5001CQ10207975)From Thornhill taxi rank along R61 to Queenstown along N6 to Aliwal North, join N1 bypass Bloemfontein join R30 to Klerksdorp. Join N12 to Carltonville, join N1 to Johannesburg to Pretoria, Pietersburg to Messina or join R103 to Warden, join R546 to Standerton, join R547 to Witbank, join N4 to Pretoria join N1 to Messina and return on the same route.
- 7.1.1.1 Ntabethemba (Origin), Bloemfontein (Destination) ecbrcchd1015(3001DV71001G10207974)From Thornhill taxi rank join R61 to Queenstown along N6 to Jamestown ,Aliwal North, Smithfield,Redderburg to Bloemfontein and return on the same route.
- 7.1.1.1 Ntabethemba (Origin), Port Alfred (Destination) ecbrcchd1014(3001DV3100HC10207973)From Thornhill taxi rank along R61 tp Queenstown join N6 to Stutterhem,East London join R75 to Port Alfred, and return on the same route.
- 7.1.1.1 Ntabethemba (Origin), Durban Taxi Rank (Destination) ecbrcchd1013(3001DV20018410207971)From Thornhill taxi rank along R61 to Queenstown, Engcobo, Umtata, join N2 to Qumbu, Kokstad, Portshepstone, to Durban or Queenstown join R396 or join R3923 via Ladyfrere to Maclear, join R56 to Matatiele, Kokstad join N2 to Durban and return on the same route
- 7.1.1.1 Ntabethemba (Origin), Kimberley Taxi Rank (Destination) ecbrcchd1012(3001DV90011V10207970)From Thornhill taxi rank along R61 to Queenstown join R6 to Aliwal North, Bloemfontein join r64 to Boshof, Kimberly and return on the same route.
- 7.1.1.1 Ntabethemba (Origin), East London Taxi Rank (Destination) ecbrcchcd1011(3001DV30012M10207967)From Thornhill taxi rank along R61 to Queenstown join N6 to Cathcart,Stutterheim to East London or Join R346 to Kingwilliamstown, to EastLondon and return on the same route
- 7.1.1.1 Ntabethemba (Origin), Thabazimbi (Destination) ecbrcchd1010(3001DV5100KO10207962)From Thornhill taxi rank along R61 to Queenstown along N6 to Aliwal North, join N1 to Bloemfontein join R30 to Welkom, Klerksdorp, Rustenberg, join R570 to Thabazimbi and return on the same route.

- 7.1.1.1 Thornhill (Tsolwana Rural) (Origin), Johannesburg Other (Johannesburg South) (Destination) ecbrcchd106(3200IJ12059J10046117)From authorized Thornhill Rank, along R61 to Queenstown, along N6 via Aliwal North, join N1 bypassing Bloemfontein via Kroonstad and Vanderbijlpark to authorized Johannesburg Rank and return.
- 7.1.1.1 Thornhill (Tsolwana Rural) (Origin), Johannesburg Other (Johannesburg South) (Destination) ecbrcchd107(3200IJ12059J10046118)From authorized Thornhill Rank, along R61 to Queenstown, along N6 via Aliwal North to Rouxville, along R26 via Wepener, Bethlehem, Frankfort, Vanderbijlpark and Vereeniging to authorized Johannesburg Rank and return.
- 7.2.) Current List of Routes
- 7.2.1.) Minibus taxi-type service
- 7.2.1.1. Thornhill (Tsolwana Rural) (Origin), Thornhill (Tsolwana Rural) (Destination) ecbrcchd098(3200IJ3200IJ00046087)From the 11-interlinked villages within Ntabathemba, along unmarked gravel roads to Thornhill Rank and return.
- 7.2.1.2. Thornhill (Tsolwana Rural) (Origin), Queenstown (Destination) ecbrcchd099(3200IJ3100HT10046108)From the 11-interlinked villages within Ntabathemba to Thornhill Rank, along R61 to authorized Queenstown Rank and return.
- 7.2.1.3. Thornhill (Tsolwana Rural) (Origin), Queenstown (Destination) ecbrcchd100(3200IJ3100HT10046109)From Thornhill Rank, along R61 to authorized Queenstown Rank and return.
- 7.2.1.4. Thornhill (Tsolwana Rural) (Origin), Port Elizabeth (Destination) ecbrcchd101(3200IJ3100NP10046110)From authorized Thornhill Rank, along R61 to R67, along R67 via Whittlesea and Fort Beaufort, join N2 via Grahamstown to authorized Port Elizabeth Rank and return.
- 7.2.1.5. Thornhill (Tsolwana Rural) (Origin), Ceres (Destination) ecbrcchd102(3200IJ41003010046112)From authorized Thornhill Rank, along R61 via Cradock, join N9 to Aberdeen, along R61 to Beaufort West, along N1 via Laingsburg and Touwsriver, join R46 to authorized Ceres Rank and return.
- 7.2.1.6. Thornhill (Tsolwana Rural) (Origin), Cape Town CBD (City of Cape Town) (Destination) ecbrcchd103(3200IJ4209SS10046113)From authorized Thornhill Rank, along R61 via Cradock, join N9 to Aberdeen, along R61 to Beaufort West, along N1 via Laingsburg and Paarl, join R300, join N2 to authorized Cape Town Rank and return.
- 7.2.1.7. Thornhill (Tsolwana Rural) (Origin), Sterkspruit AA (Senqu Rural) (Destination) ecbrcchd104(3200IJ3202M910046114)From authorized Thornhill Rank, along R61 to Queenstown, along N6 via Jamestown to Aliwal North, along R58, along R392 via Herschel to authorized Sterkspruit Rank and return.
- 7.2.1.8. Thornhill (Tsolwana Rural) (Origin), Germiston (Destination) ecbrcchd105(3200IJ11006610046116)From authorized Thornhill Rank, along R61 to Queenstown, along N6 via Aliwal North to Rouxville, along R26 via Wepener, Bethlehem, Frankfort, Vanderbijlpark, Vereeniging and Alberton to authorized Germiston Rank and return.
- 7.2.1.9. Thornhill (Tsolwana Rural) (Origin), Johannesburg Other (Johannesburg South) (Destination) ecbrcchd106(3200IJ12059J10046117)From authorized Thornhill Rank, along R61 to Queenstown, along N6 via Aliwal North, join N1 bypassing Bloemfontein via Kroonstad and Vanderbijlpark to authorized Johannesburg Rank and return.
- 7.2.1.1 Thornhill (Tsolwana Rural) (Origin), Johannesburg Other (Johannesburg South) (Destination) ecbrcchd107(3200IJ12059J10046118)From authorized Thornhill Rank, along R61 to Queenstown, along N6 via Aliwal North to Rouxville, along R26 via Wepener, Bethlehem, Frankfort, Vanderbijlpark and Vereeniging to authorized Johannesburg Rank and return.

1) AOECCHLB11213 2) M MANTASHE 8709236142087

 3) 32 NDUNA STREET, ELLIOT, ELLIOT, 5460 Elliot Taxi Association

not available New OL

5) 1 x 13 (Seating)

6) Gazette Number: CHRIS HANI (20 Oct 2015)

- 7.1.) Proposed List of Routes
- 7.1.1.) Minibus taxi-type service
- 7.1.1.1. Elliot (Origin), Johannesburg Other (Johannesburg South) (Destination) ecbrcchd010(31005412059J10045988)From authorized Elliot Rank, along R58 via Aliwal North then along N6 through Smithfield, join the N1 and bypass Bloemfontein, along N1 to Kroonstad, along R76 via Orkney to Klerksdorp, along N12 via Potchefstroom to authorized Johannesburg Rank and return.
- 7.1.1.2. Elliot (Origin), Cape Town CBD (City of Cape Town) (Destination) ecbrcchd009(3100544209SS10045987)From authorized Elliot Rank, along R56 via Molteno to Middelburg, along N9 to N10 turn-off to Hanover, then along N1 via

Beaufort West and Laingsburg to authorized Cape Town Rank and return.

- 7.1.1.3. Elliot (Origin), Barkly East (Destination) ecbrcchd008(31005431000U10045986)From authorized Elliot Rank, along R58 to Barkly East Rank and return. (May be operated in reverse direction)
- 7.1.1.4. Elliot (Origin), Indwe (Destination) ecbrcchd007(31005431008I10045985)From authorized Elliot Rank, along R56 to Indwe Rank and return.
- 7.1.1.5. Elliot (Origin), Engcobo (Destination) ecbrcchd006(31005431005D10045984)From authorized Elliot Rank, unmarked road via Cala Pass to Engcobo and return.
- 7.1.1.6. Elliot (Origin), Ugie (Destination) ecbrcchd005(3100543100L810045983)From authorized Elliot Rank, along R56 to Ugie Rank and return.
- 7.1.1.7. Elliot (Origin), Cala (Destination) ecbrcchd004(31005431002G00045982)From authorized Elliot Rank, along R396 to Cala Rank and return.
- 7.1.1.8. Elliot (Origin), Rustenburg (Destination) ecbrcchd249(3100546100IN10048009)From Elliot Taxi rank to Barkley East, Aliwal North, Bloemfontein, Welkom, Klerksdorp, Ventersdorp, Rustenburg and return.
- 7.1.1.9. Elliot (Origin), Cape Town CBD (City of Cape Town) (Destination) ecbrcchd246(3100544209SS10048010)From Elliot Taxi rank to Engcobo, join R61 to Tsomo, Ngqamakwe, join N2 to East London, King William's Town, Grahamstown, Port Elizabeth, Cape Town and return.
- 7.1.1.1 Elliot (Origin), Port Elizabeth (Destination) ecbrcchd248(3100543100NP10048011)From Elliot taxi rank to Queenstown, Fort Beaufort, Grahamstown, Port Elizabeth and return.
- 7.1.1.1 Elliot (Origin), Pietermaritzburg (PMB/Msunduzi) (Destination) ecbrcchd245(31005422068T10048012)From Elliot taxi rank to Ugie, Maclear, Tsolo, Ioin N2 to Durban, Pietermaritzburg and return.
- 7.1.1.1 Elliot (Origin), Cape Town CBD (City of Cape Town) (Destination) ecbrcchd247(3100544209SS10048013)From Elliot to Queenstown, Tarkastad, Cradock, Graaff Reinet, Aberdeen, Beaufort West, Cape Town and return.
- 1) AOECCHLB11213 2) M MANTASHE 8709236142087

 3) 32 NDUNA STREET, ELLIOT, ELLIOT, 5460 Elliot Taxi Association

4) not available New OL

6)

5) 1 x 15 (Seating)

- 7.1.) Proposed List of Routes
- 7.1.1.) Minibus taxi-type service
- 7.1.1.1. Elliot (Origin), Cala (Destination) ecbrcchd004(31005431002G00045982)From authorized Elliot Rank, along R396 to Cala Rank and return.
- 7.1.1.2. Elliot (Origin), Ugie (Destination) ecbrcchd005(3100543100L810045983)From authorized Elliot Rank, along R56 to Ugie Rank and return.
- 7.1.1.3. Elliot (Origin), Engcobo (Destination) ecbrcchd006(31005431005D10045984)From authorized Elliot Rank, unmarked road via Cala Pass to Engcobo and return.
- 7.1.1.4. Elliot (Origin), Indwe (Destination) ecbrcchd007(31005431008I10045985)From authorized Elliot Rank, along R56 to Indwe Rank and return.
- 7.1.1.5. Elliot (Origin), Barkly East (Destination) ecbrcchd008(31005431000U10045986)From authorized Elliot Rank, along R58 to Barkly East Rank and return. (May be operated in reverse direction)
- 7.1.1.6. Elliot (Origin), Cape Town CBD (City of Cape Town) (Destination) ecbrcchd009(3100544209SS10045987)From authorized Elliot Rank, along R56 via Molteno to Middelburg, along N9 to N10 turn-off to Hanover, then along N1 via Beaufort West and Laingsburg to authorized Cape Town Rank and return.
- 7.1.1.7. Elliot (Origin), Johannesburg Other (Johannesburg South) (Destination) ecbrcchd010(31005412059J10045988)From authorized Elliot Rank, along R58 via Aliwal North then along N6 through Smithfield, join the N1 and bypass Bloemfontein, along N1 to Kroonstad, along R76 via Orkney to Klerksdorp, along N12 via Potchefstroom to authorized Johannesburg Rank and return.
- 7.1.1.8. Elliot (Origin), Rustenburg (Destination) ecbrcchd249(3100546100IN10048009)From Elliot Taxi rank to Barkley East, Aliwal North, Bloemfontein, Welkom, Klerksdorp, Ventersdorp, Rustenburg and return.

- 7.1.1.9. Elliot (Origin), Cape Town CBD (City of Cape Town) (Destination) ecbrcchd246(3100544209SS10048010)From Elliot Taxi rank to Engcobo, join R61 to Tsomo, Ngqamakwe, join N2 to East London, King William's Town, Grahamstown, Port Elizabeth, Cape Town and return.
- 7.1.1.1 Elliot (Origin), Port Elizabeth (Destination) ecbrcchd248(3100543100NP10048011)From Elliot taxi rank to Queenstown, Fort Beaufort, Grahamstown, Port Elizabeth and return.
- 7.1.1.1 Elliot (Origin), Pietermaritzburg (PMB/Msunduzi) (Destination) ecbrcchd245(31005422068T10048012)From Elliot taxi rank to Ugie, Maclear, Tsolo, Ioin N2 to Durban, Pietermaritzburg and return.
- 7.1.1.1 Elliot (Origin), Cape Town CBD (City of Cape Town) (Destination) ecbrcchd247(3100544209SS10048013)From Elliot to Queenstown, Tarkastad, Cradock, Graaff Reinet, Aberdeen, Beaufort West, Cape Town and return.

1) AOECCHLB11172 2) L.J. Faku 6109055380086 8

4) not available New OL

6)

3) P.O. Box 11298, Lingelihle, Cradock, 5880 Cradock Uncedo Service Taxi Association

5) 1 x 15 (Seating)

Gazette Number: CHRIS HANI (20 Oct 2015)

- 7.1.) Proposed List of Routes
- 7.1.1.) Minibus taxi-type service
- 7.1.1.1. Cradock (Origin), Cradock (Destination) ecbrcwd063(31003H31003H00045367)From Sikulu and Eluxolweni junction into Sikulu Str, into Ntenetyana Str into Ernest Tali Str into Eluxolweni Str into Bantom Str, Michausdal; turn into Main Str onto R61 road; turn into Hospital Str into Voortrekker rd into Adderley Str into Victoria Str into Beeren Str taxi rank and return via the same route.
- 7.1.1.2. Cradock (Origin), Cradock (Destination) ecbrcwd064(31003H31003H00045368)From Beeren Str taxi rank into Church Str into Stockenstroom Str into Hospital Str (N1, Port Elizabeth Rd) onto R61 (Qeenstown Rd) into Main Str, Michausdal into Kudu Str into Steenbok Str into Sharon Str into Bantom Str over to Eluxolweni Str into Ernest Tali Rd and U-turn straight up Ernest Tali Str into Ntenetyana Str into Sikulu Str, U-turn at the junction of Sikulu Str straight back to Sikulu Str into Ntenetyana Str into Kwezi Str into Siyabulela Str into Sikula Str into Stockenstroom Str into Market Str into Adderley Str into Victoria Str up to Beeren Str taxi rank.
- 7.1.1.3. Cradock (Origin), Queenstown (Destination) ecbrcwd065(31003H3100HT10045369)From Eluxolweni Str taxi rank into Eluxolweni str onto N1 turn onto R61 via Main Str,Tarka Garage, Tarkastad (pick up & drop off) proceed to Komani Str taxi rank, Queenstown (pick up & drop off) and return via the same route.
- 7.1.1.4. Cradock (Origin), East London Taxi Rank (Destination) ecbrcwd066(31003H30012M10045423)From Eluxolweni Str taxi rank into Eluxolweni str onto N10 then onto R63 via Bedford, Adelaide, Fort Beaufort, Alice, Middledrift proceed to Dimbaza Shopping Centre (pick Up & drop off) proceed to Uncedo taxi rank in Buffalo Str, King William's Town (pick up & drop off) and proceed to Uncedo taxi rank in Buffalo Str, East London (pick up & drop off) and return via the same route.
- 7.1.1.5. Cradock (Origin), Siwalala Taxi Rank (Destination) ecbrcwd067(31003H30014I10045424)From Eluxolweni Str taxi rank, into Eluxolweni Str onto N10 then onto R61 via Tarkastad, Queenstown, Cofimvaba, Tsomo, Ngqamakwe onto N2 via Idutywa to Madeira taxi rank, Umtata (pick up & drop off) and return via the same route.
- 7.1.1.6. Cradock (Origin), Port Elizabeth (Destination) ecbrcwd068(31003H3100NP10045425)From Eluxolweni Str taxi rank, into Eluxolweni Str onto N10, pass Cookhouse, Middleton, Paterson then join N2 pass Motherwell to Njoli Square taxi rank, Kwazakhele, Port Elizabeth (pick up & drop off) and return via the same route.
 - Or From Eluxolweni Str taxi rank, into Eluxolweni Str onto N10, pass Cookhouse, Middleton, Paterson then join N2 onto M4 into Strand Str to Norwich taxi rank, Port Elizabeth (pick up & drop off) and return via the same route.
- 7.1.1.7. Cradock (Origin), Graaff-Reinet (Destination) ecbrcwd069(31003H31006B10045426)From Eluxolweni Str taxi rank, into Eluxolweni Str onto N10 and join R32 pass Baroda and Fish River to Middelburg, opposite Post Office (pick up & drop off) U-turn and onto the R32 to Goedhals Square taxi rank, Graaff-Reinet (pick up & drop off) and return via the same route.
- 7.1.1.8. Cradock (Origin), Steynsburg (Destination) ecbrcwd070(31003H3100K310045427)From Eluxolweni Str taxi rank join the R390 to Hofmeyr, opposite the Post Office, Main Str (pick up & drop off) proceed to Niel Str taxi rank, Steynsburg (pick up & drop off) and ruturn via the same route.
- 7.1.1.9. Cradock (Origin), Somerset East (Destination) ecbrcwd071(31003H3100JI10045428)From Eluxolweni Str taxi rank onto N10 to Cookhouse taxi rank (pick up & drop off) onto R63 to Charles Str taxi rank, Somerset East (pick up & drop off) and return via the same route.
- 7.1.1.1 Cradock (Origin), George (Destination) ecbrcwd072(31003H41006410045429)From Eluxolweni Str taxi rank into Eluxolweni Str onto N10 join R61 to Goedhals Square taxi rank, Graaff-Reinet (pick up & drop off), join N9 pass Aberdeen, Willowmore, Uniondale to Uncedo taxi rank at Cradock Str, George (pick up & drop off) and return via the same route.
- 7.1.1.1 Cradock (Origin), Khayelitsha (Khayelitsha) (Destination) ecbrcwd073(31003H4200P910045430)From Eluxolweni Str taxi rank into Eluxolweni Str onto N10 join R61 to Goedhals Square taxi rank, Graaff-Reinet (pick up & drop off), join N9 pass Aberdeen, proceed via Beaufort West, join the N1 via Laingsburg, Worcester, to Trek taxi rank, Khayelitsha, Cape Town (pick up & drop off) and return via the same route.

1) AOECCHLB11190 2) T Faleni 6412126540088

4) not available

New OL

 P O BOX 4, ENGCOBO, ENGCOBO, 5050 United Engcobo Taxi Association

5) 1 x 15 (Seating)

6) Gazette Number: CHRIS HANI (20 Oct 2015)

- 7.1.) Proposed List of Routes
- 7.1.1.) Minibus taxi-type service
- 7.1.1.1. Engcobo (Origin), Welkom (Via Point 1), Rustenburg (Via Point 2), Klerksdorp (Destination) ecbrcchd244(31005D61009S10047016)From Ngcobo taxi rank join R30 to Welkom, Rusternburg, Klerksdorp and return on the same route
- 7.1.1.2. Engcobo (Origin), Pietermaritzburg (PMB/Msunduzi) (Destination) ecbrcchd243(31005D22068T10047015)From Ngcobo taxi rank join R61 to Umthatha join N2 to Umzimkhulu join R56 to Matatiele, Mt'Fletcher, Ixhopo, Richmond, Pietermaritzburg and return
- 7.1.1.3. Engcobo (Origin), Pretoria (Destination) ecbrcchd242(31005D1100HM10047014)From Ngcobo taxi rank join N1 to Bloemfontein, Germiston, Johannesburg, Pretoria and return.
- 7.1.1.4. Engcobo (Origin), Bizana (Destination) ecbrcchd241(31005D31001F10047013)From Ngcobo taxi rank join R61 to Umthatha Lebode, Ngqeleni, Port St Johns, Flagstaff, Bizana and return
- 7.1.1.5. Engcobo (Origin), Cape Town CBD (City of Cape Town) (Destination) ecbrcchd240(31005D4209SS10047012)From Ngcobo taxi rank join R61 to Umthatha via Mqanduli, join N2 to Idutywa, Butterworth, East London, King Williams'town, Grahamstown, Port Elizabeth, Cape Town and return.
- 7.1.1.6. Engcobo (Origin), Paarl (Destination) ecbrcchd239(31005D4100GH10047011)From Ngcobo taxi rank join R61 to Tsomo, Cofimvaba, Queenstown, Tarkatad, Cradock, Graafreinet, Arbedeen, Beaufort West, Lynsburg, Toiseriver, Wocester, Paarl and return
- 7.1.1.7. Engcobo (Origin), Kokstad (Destination) ecbrcchd238(31005D21009Z10047010)Passengers and their personal effects from Ngcobo join R61 to Umthatha join N2 to Tsolo, Qumbu, Mt'Frere, Mt' Ayliff, Kokstad, Mgababa and return
- 7.1.1.8. Engcobo (Origin), JOHANNESBURG PARK CITY MAIN TAXI RANK (Destination) ecbrcchd2442(31005D1001S010200559)From Engcobo via Elliot, Barkly East, Lady Grey, Sterkspruit, Zastron, Wepener, Hobhouse, Tweespruit, Verkeerdevlei, join N1 via Lady Brand, Clocolan, Wellington, Senekal, Heilbron, Sasolburg, Vereeniging, Natalspruit, Germiston, Voslorus, Daveyton, Witbank or via Indwe, Dordrecht, Jamestown, Aliwal North, Rouxville, Smithfield, Redersburg, Bloemfontein, join N1 via Wynburg, Ventersburg, Kroonstad, Pretoria, Polokwane, or via Brandfort, Theunissen, Welkom, Virginia, Orkney, Klerksdorp, Ventersdorp, Rustenburg, Northern, Thabazimbi, Liphalele, or via Parys, Fochville Carletonville to Johannesburg and return either way
- 7.1.1.9. Engcobo (Origin), Cape Town Taxi Rank(Cape Town) (Destination) ecbrcchd2441(31005D4000WB10200558)From Engcobo Taxi Rank via Tsomo, Cofimvaba, Queenstown, take R61 via Tarkastad, Cradock join Graaff-Reinet, Aberdeen, Bloemfontein, Leeu-Gamka, Laingsburg, Toiseriver, Worcester, Paarl take N6 via Cathcart, Stutterheim, King William's Town, East London, Port Alfred, Alexandria, or join R67 via Whittlesea, Fort Beaufort, Grahamstown, join N2 via Port Elizabeth, Humansdorp, Plettenberg bay, Knysna, Wilderness, George, Mosselbay, Riversdale, Heideberg, Swellendam via Montagu or join R72 via Durbanville, Bellville, Milnerton, Kraaifontein, Kuilsriver, Stellenbosch join N2 via Caledon, Campsbay, Grabouw, Somerset west, Strand or join R397 via Molteno, Burgersdorp, Bethuli, Steynsberg, Middleburg or join N9 via Willowmore, Uniondale join N12 via Oudtshoorn, join R62 via Ladysmith, via Ceres, Wellington, Boland area, Khayelitsha, Nyanga, Phillipi, Langa to Cape Town and return either way.
- 7.1.1.1 Engcobo (Origin), Durban Taxi Rank (Destination) ecbrcchd2440(31005D20018410200557)From Engcobo Taxi Rang towards Mqanduli via Idutywa, Port St Johns, Lusikisiki, Flagstaff, Bizana, Port Edward or via Bulwa, Underberg, Bethlehem, Villiers, Standerton or towards Umtata via Tsolo Qumbu, Mount Frere, Mount Ayliff, Kokstad, Umzimkulu, Ixopo, Pietermaritzburg or via Portshepston to Durban and return either way.
- 1) AOECCHLB11191 2) WONGA GINYI GINYI 83010555680873) P.O. BOX 1680, QUEENSTOWN, QUEENSTOWN, 1 5320 QUEENSTOWN UNCEDO TAXI ASSOCIATION

4) not available New OL 5) 1 x 15 (Seating)

6) Gazette Number: CHRIS HANI (20 Oct 2015)

- 7.1.) Proposed List of Routes
- 7.1.1.) Minibus taxi-type service
- 7.1.1.1. Queenstown (Origin), Cape Town CBD (City of Cape Town) (Destination) ecbrcchd130(3100HT4209SS10046142)From authorized Queenstown Rank, along N6, join R61 via Cradock, join N9 via Graaff-Reinet and Uniondale, join N12 to Geoge, along N2 via Mossel Bay and Somerset West to authorized Cape Town Rank and return.
- 7.1.1.2. Queenstown (Origin), Cape Town CBD (City of Cape Town) (Destination) ecbrcchd129(3100HT4209SS10046141)From authorized Queenstown Rank, along N6, join R61, join R67 via Whittlesea, join N2 via Grahamstown and Somerset West

to authorized Cape Town Rank and return.

- 7.1.1.3. Queenstown (Origin), Mosselbay (Destination) ecbrcchd128(3100HT4100EE10046140)From authorized Queenstown Rank, along N6, along R61 via Cradock, join N9, along N9 via Graaff Reinet and Uniondale, join N12, along N12 to George, along N2 to authorized Mosselbay Rank and return.
- 7.1.1.4. Queenstown (Origin), Mosselbay (Destination) ecbrcchd127(3100HT4100EE10046139)From authorized Queenstown Rank, along N6 to R61, along R61 to R67, along R67 via Whittlesea, join N2 via Grahamstown, Port Elizabeth and George to authorized Mosselbay Rank and return.
- 7.1.1.5. Queenstown (Origin), George (Destination) ecbrcchd126(3100HT41006410046137)From authorized Queenstown Rank, along N6, along R61 via Cradock, join N9, along N9 via Graaff Reinet and Uniondale, join N12, along N12 to authorized George Rank and return.
- 7.1.1.6. Queenstown (Origin), George (Destination) ecbrcchd125(3100HT41006410046136)From authorized Queenstown Rank, along N6 to R61, along R61 to R67, along R67 via Whittlesea, join N2 via Grahamstown, Port Elizabeth and Knysna to authorized George Rank and return.
- 7.1.1.7. Queenstown (Origin), Port Elizabeth (Destination) ecbrcchd124(3100HT3100NP10046135)From authorized Queenstown Rank, along N6 to R61, along R61 to R67, along R67 via Whittlesea, join N2 via Grahamstown to authorized Port Elizabeth Rank and return.
- 7.1.1.8. Queenstown (Origin), Burgersdorp (Destination) ecbrcchd123(3100HT31002C10046134)From authorized Queenstown Rank, along N6, join R56 to Molteno, along R397 to authorized Burgersdorp Rank and return.
- 7.1.1.9. Queenstown (Origin), Steynsburg (Destination) ecbrcchd122(3100HT3100K310046133)From authorized Queenstown Rank, along N6, join R56 via Molteno to authorized Steynsburg Rank and return.
- 7.1.1.1 Queenstown (Origin), Sterkstroom (Destination) ecbrcchd121(3100HT3100K210046132)From authorized Queenstown Rank, along N6, join R56 to authorized Sterkstroom Rank and return.
- 7.1.1.1 Queenstown (Origin), Dordrecht (Destination) ecbrcchd120(3100HT31004H10046131)From authorized Queenstown Rank, along R392 to authorized Dordrecht Rank and return.
- 7.1.1.1 Queenstown (Origin), Lady Frere (Destination) ecbrcchd119(3100HT3100BC10046130)From authorized Queenstown Rank, along N6, join R396 to authorized Lady Frere Rank and return.
- 7.1.1.1 Queenstown (Origin), East London (Destination) ecbrcchd118(3100HT31004U10046129)From authorized Queenstown Rank, along N6 via Stutterheim, join Northeast Expressway, along Fitzpatrick Road to authorized East London Rank and return.
- 7.1.1.1 Queenstown (Origin), Mdantsane (East London) (Destination) ecbrcchd117(3100HT3204IW10046128)From authorized Queenstown Rank, along N6 to Stutterheim, join R346 to King Williams Town, along N2 to authorized Mdantsane Rank and return.
- 7.1.1.1 Queenstown (Origin), King Williams Town (Destination) ecbrcchd116(3100HT31009P10046127)From authorized Queenstown Rank, along N6 to Stutterheim, join R346 to authorized King Williams Town Rank and return.
- 7.1.1.1 Queenstown (Origin), Cradock (Destination) ecbrcchd115(3100HT31003H10046126)From authorized Queenstown Rank, along R61 via Tarkastad to Cradock and return.
- 7.1.1.1 Queenstown (Origin), Tarkastad (Destination) ecbrcchd114(3100HT3100KJ10046125)From authorized Queenstown Rank, along R61 to Tarkastad and return.
- 7.1.1.1 Queenstown (Origin), Butterworth (Destination) ecbrcchd113(3100HT31002F10046124)From authorized Queenstown Rank, along N6, along R61, join Tsomo Raod via Nqamakwe to Ndabakazi junction, join N2 to authorized Butterworth Rank and return.
- 7.1.1.1 Queenstown (Origin), Cofimvaba (Destination) ecbrcchd112(3100HT31003910046123)From authorized Queenstown Rank, along N6, join R61 to Cofimvaba Rank and return.
- 7.1.1.2 Queenstown (Origin), Whittlesea/Sada (Destination) ecbrcchd111(3100HT3100MO00046122)From authorized Queenstown Rank, along N6, join R67 to authorized Whittlesea Rank and return.
- 7.1.1.2 Queenstown (Origin), Thornhill (Tsolwana Rural) (Destination) ecbrcchd110(3100HT3200IJ10046121)From authorized Queenstown Rank, along R61 to Thornhill Rank and return.
- 7.1.1.2 Queenstown (Origin), Ilinge (Queenstown) (Destination) ecbrcchd109(3100HT320AGM00046120)From authorized Queenstown rank, along N6 to Lessyton, Ezibeleni and Ilinge and return.

- 7.1.1.2 Queenstown (Origin), Queenstown (Destination) ecbrcchd108(3100HT3100HT00046119)From authorized Queenstown Rank, along Victoria Road to Mlungisi and return.
- 7.1.1.2 Queenstown (Origin), Durban CBD (Durban Metro) (Destination) ecbrcchd138(3100HT2206LS10046151)From authorized Queenstown Rank, along N6, along R61 via Cofimvaba to Umtata, along N2 via Qumbu and Mount Frere, bypassing Kokstad, along R56 via Umzimkulu and Pietermaritzburg, along N3 to authorized Durban Rank and return.
- 7.1.1.2 Queenstown (Origin), Umtata (Destination) ecbrcchd137(3100HT3100LI10046150)From authorized Queenstown Rank, along N6, along R61 via Cofimvaba and Engcobo to authorized Umtata Rank and return.
- 7.1.1.2 Queenstown (Origin), Umtata (Destination) ecbrcchd136(3100HT3100LI10046149)From authorized Queenstown Rank, along N6, along R61, join Tsomo Raod via Nqamakwe to Ndabakazi junction, join N2, join Tsomo Raod via Nqamakwe to Ndabakazi junction, join N2 via Butterworth to authorized Umtata Rank and return.
- 7.1.1.2 Queenstown (Origin), Johannesburg Other (Johannesburg South) (Destination) ecbrcchd135(3100HT12059J10046148)From authorized Queenstown Rank, along N6 via Aliwal North to Bloemfontein, along R30 via Theunissen and Orkney to Klerksdorp, along N12 via Potchefstroom to authorized Johannesburg Rank and return.
- 7.1.1.2 Queenstown (Origin), Johannesburg Other (Johannesburg South) (Destination) ecbrcchd134(3100HT12059J10046147)From authorized Queenstown Rank, along N6 via Aliwal North and Smithfield, join the N1 and bypass Bloemfontein, along N1 via Kroonstad and the Kroonval Toll Gate to authorized Johannesburg Rank and return.
- Queenstown (Origin), Welkom (Destination) ecbrcchd133(3100HT7100MF10046145)From authorized Queenstown Rank, along N6 via Aliwal North to Bloemfontein, along R30 via Theunissen to authorized Welkom Rank and return.
- Queenstown (Origin), Sterkspruit (Destination) ecbrcchd132(3100HT3100K110046144)From authorized Queenstown Rank, along N6 via Jamestown to Aliwal North, along R58, along R392 via Herschel to authorized Sterkspruit Rank and return.
- Queenstown (Origin), Cape Town CBD (City of Cape Town) (Destination) ecbrcchd131(3100HT4209SS10046143)From 7.1.1.3 authorized Queenstown Rank, along N6, join R61 via Cradock, join N9 to Aberdeen, along R61 to Beaufort West, along N1 via Laingsburg and Paarl to authorized Cape Town Rank and return.

1) AOECCHLB111942) SHEPERD MANELISI QAMPI 6211116372084

4) not available

New OL

3) 800 ZONE 1, EZIBELENI, QUEENSTOWN, 5320 Vaalbank Taxi Association

5) 1 x 15 (Seating)

- 7.1.) Proposed List of Routes
- 7.1.1.) Minibus taxi-type service
- 7.1.1.1. Lady Frere Taxi Rank (Origin), Cape Town Taxi Rank (Cape Town) (Destination) ecbrcchd2120(30014K4000WB10200424)From Vaalbank Taxi Rank via Lady Frere join R396 via Queenstown, take R61 via Tarkastad, Cradock, join N9 via Graaff-Reinet, Aberdeen, or join N6 via Cathcart, Stutterheim, King William's Town, East London, Port Alfred, Alexandria, or join R67 via Whittlesea, Fort Beaufort, Grahamstown, join N2 via Port Elizabeth, Humansdorp, Plettenberg Bay, Knysna, Wilderness, George, Mosselbay, Riversdale, Heideberg, Swellendam, via Montagu, or join R72 via Durbanville, Bellville, Milnerton, Kraaifontein, Kuilsriver, Stellenbosch, or join R318 via Ashton, Villersdorp, join N2 via Caledon, Cansbaai, Grabouw, Somerset West, Strand or join R397 via Molteno, Burgersdorp, Bethuli, join R56 via Steynsburg, Middleburg, De Aar, Britstown, Upington, Springbok, Malmasberry, Houtbay, Simonstown or join N9 via Arbedeen, Willmore, Uniondale, join N12 via Oudtshoorn, join R62 via Ladysmith, or via Ceres, Wellington, Boland Areas, Khayelitsha, Nyanga, Phillipi, Langa to Cape Town and return either way.
- 7.1.1.2. Lady Frere AA (Lady Frere) (Origin), Lady Frere Taxi Rank (Destination) ecbrcchd2122(3201IO30014K00200439)From Jojweni, Zigquthu, Zwartwater, Qoqodala, Tsembeyi, Buffeldorrens, Mgqukhwebe, Bankies, Mhlanga, Macubeni, Guba, Maqubela, Greyspan, Cumakala, Ngqanda, Zingcaceni, Manyosi, Bhogo, Ngonyama, Dubeni, Matyhantya, Makhapusi, Percy, Trust, Hala No. 1, Hala No. 2, or join second road towards Indwe, or unmarked gravel road via Magashu, Ezingqolweni, Lower Ndonga, Soplan, Lubisi, Askenton, or via Ngcuka, Ngqoko, Bengu, Lanti, Mbinzana, Luqololo, Rwantsana, Tshatshu, Nkolonga, Sikhwanqeni, Nqiningana, Bolotwa, Mpotulo, Xonxa, Kundulu, Gqebenya, Cacadu, Mount Authur to Vaalbank Taxi Rank and return either way.
- 7.1.1.3. Lady Frere Taxi Rank (Origin), MESSINA TAXI RANK (Destination) ecbrcchd2121(30014K5001CQ10200436)From Vaalbank Taxi Rank via Lady Frere join R396 via Queenstown via Jamestown, Aliwal North, Rouxville, Smithfield, Redderburg, Bloemfontein, or join N8 via Kimberley, join N1 via Ventersburg, Kroonstad, or join R26 via Zastron, Wepener, join R702 via Dewetsdorp or join R26 via Hobhouse, Tweespruit, join R707 via Senekal, Petrustein, Helbrow, Vereeniging, Meyerton, Alberton, Germiston, Boksburg, Benoni, Brakpan, Springs, Kemptonpark, Tembisa, Sandton,

Randburg, Krugersdorp, Randfontein, Johannesburg, Soweto, Westonaria, Carletonville, Rustenburg, or join R30 via Virginia, Welkom, Odendaalsrus, Bothaville, Orkney, Stilfontein, Klerksdorp, Potchefstroom, Sasolburg, Sebokeng, Vanderbeilpark, Lichtenburg, Swartruggens, Pretoria, or join R26 via Hobhouse, Lady Brand, Ficksburg, Fouriesburg, Bethlehem, Harrismith, Vrede, Standerton, Ermelo, join N17 via Bethal, Secunda, Middleburg, join N4 via Komatipoort, or join R392 via Dordrecht, Indwe, Cala, join R56 via Elliot, Ugie, Maclear, Mount Fletcher, Matatiele, Kokstad, or join R61 via Cofimvaba, Engcobo, or join R409 via Tsomo, join N2 via Butterworth, Idutywa, Umtata, Tsolo, Qumbu, or join R56 towards Umzimkulu, Harding, Portshepston, Richmond, Durban, Richardsbay, Howick, Escourt, Ladysmith, or via Marikana, Britz, Garankuwa, Mabopane, Themba, Wambath, Modimolle, Polokwane to Musina and return either way.

- 7.1.1.4. Queenstown (Origin), Durban CBD (Durban Metro) (Destination) ecbrcchd138(3100HT2206LS10046151)From authorized Queenstown Rank, along N6, along R61 via Cofimvaba to Umtata, along N2 via Qumbu and Mount Frere, bypassing Kokstad, along R56 via Umzimkulu and Pietermaritzburg, along N3 to authorized Durban Rank and return.
- 7.1.1.5. Queenstown (Origin), Umtata (Destination) ecbrcchd137(3100HT3100LI10046150)From authorized Queenstown Rank, along N6, along R61 via Cofimvaba and Engcobo to authorized Umtata Rank and return.
- 7.1.1.6. Queenstown (Origin), Umtata (Destination) ecbrcchd136(3100HT3100LI10046149)From authorized Queenstown Rank, along N6, along R61, join Tsomo Raod via Nqamakwe to Ndabakazi junction, join N2, join Tsomo Raod via Nqamakwe to Ndabakazi junction, join N2 via Butterworth to authorized Umtata Rank and return.
- 7.1.1.7. Queenstown (Origin), Johannesburg Other (Johannesburg South) (Destination) ecbrcchd135(3100HT12059J10046148)From authorized Queenstown Rank, along N6 via Aliwal North to Bloemfontein, along R30 via Theunissen and Orkney to Klerksdorp, along N12 via Potchefstroom to authorized Johannesburg Rank and return.
- 7.1.1.8. Queenstown (Origin), Johannesburg Other (Johannesburg South) (Destination) ecbrcchd134(3100HT12059J10046147)From authorized Queenstown Rank, along N6 via Aliwal North and Smithfield, join the N1 and bypass Bloemfontein, along N1 via Kroonstad and the Kroonval Toll Gate to authorized Johannesburg Rank and return.
- 7.1.1.9. Queenstown (Origin), Welkom (Destination) ecbrcchd133(3100HT7100MF10046145)From authorized Queenstown Rank, along N6 via Aliwal North to Bloemfontein, along R30 via Theunissen to authorized Welkom Rank and return.
- 7.1.1.1 Queenstown (Origin), Sterkspruit (Destination) ecbrcchd132(3100HT3100K110046144)From authorized Queenstown Rank, along N6 via Jamestown to Aliwal North, along R58, along R392 via Herschel to authorized Sterkspruit Rank and return
- 7.1.1.1 Queenstown (Origin), Ezibeleni AA (Queenstown) (Destination) ecbrcchd211(3100HT32041500046233)From authorized Queenstown rank, along N6 to Lessyton and Ezibeleni and return.
- 7.1.1.1 Queenstown (Origin), Vaalbank (Queenstown) (Destination) ecbrcchd212(3100HT320AGR00047758)From authorized Queenstown Rank, along N6 to Vaalbank and return (May operate in reverse direction).
- 7.1.1.1 Queenstown (Origin), Johannesburg Other (Johannesburg South) (Destination) ecbrcchd214(3100HT12059J10046236)From authorized Queenstown Rank, along N6 via Aliwal North to Rouxville, along R26 via Wepener, Bethlehem, Frankfort, Vanderbijlpark and Vereeniging to authorized Johannesburg Rank and return.
- 7.1.1.1 Queenstown (Origin), Molteno (Destination) ecbrcchd213(3100HT3100E510046235)From authorized Queenstown Rank, along N6, join R56 to Molteno and return.
- 7.1.1.1 Queenstown (Origin), Cape Town CBD (City of Cape Town) (Destination) ecbrcchd131(3100HT4209SS10046143)From authorized Queenstown Rank, along N6, join R61 via Cradock, join N9 to Aberdeen, along R61 to Beaufort West, along N1 via Laingsburg and Paarl to authorized Cape Town Rank and return.
- 7.1.1.1 Queenstown (Origin), Cape Town CBD (City of Cape Town) (Destination) ecbrcchd130(3100HT4209SS10046142)From authorized Queenstown Rank, along N6, join R61 via Cradock, join N9 via Graaff-Reinet and Uniondale, join N12 to Geoge, along N2 via Mossel Bay and Somerset West to authorized Cape Town Rank and return.
- 7.1.1.1 Queenstown (Origin), Cape Town CBD (City of Cape Town) (Destination) ecbrcchd129(3100HT4209SS10046141)From authorized Queenstown Rank, along N6, join R61, join R67 via Whittlesea, join N2 via Grahamstown and Somerset West to authorized Cape Town Rank and return.
- 7.1.1.1 Queenstown (Origin), Mosselbay (Destination) ecbrcchd128(3100HT4100EE10046140)From authorized Queenstown Rank, along N6, along R61 via Cradock, join N9, along N9 via Graaff Reinet and Uniondale, join N12, along N12 to George, along N2 to authorized Mosselbay Rank and return.
- 7.1.1.1 Queenstown (Origin), Mosselbay (Destination) ecbrcchd127(3100HT4100EE10046139)From authorized Queenstown Rank, along N6 to R61, along R61 to R67, along R67 via Whittlesea, join N2 via Grahamstown, Port Elizabeth and George to authorized Mosselbay Rank and return.

- 7.1.1.2 Queenstown (Origin), George (Destination) ecbrcchd126(3100HT41006410046137)From authorized Queenstown Rank, along N6, along R61 via Cradock, join N9, along N9 via Graaff Reinet and Uniondale, join N12, along N12 to authorized George Rank and return.
- 7.1.1.2 Queenstown (Origin), George (Destination) ecbrcchd125(3100HT41006410046136)From authorized Queenstown Rank, along N6 to R61, along R61 to R67, along R67 via Whittlesea, join N2 via Grahamstown, Port Elizabeth and Knysna to authorized George Rank and return.
- 7.1.1.2 Queenstown (Origin), Port Elizabeth (Destination) ecbrcchd124(3100HT3100NP10046135)From authorized Queenstown Rank, along N6 to R61, along R61 to R67, along R67 via Whittlesea, join N2 via Grahamstown to authorized Port Elizabeth Rank and return.
- 7.1.1.2 Queenstown (Origin), Burgersdorp (Destination) ecbrcchd123(3100HT31002C10046134)From authorized Queenstown Rank, along N6, join R56 to Molteno, along R397 to authorized Burgersdorp Rank and return.
- 7.1.1.2 Queenstown (Origin), Steynsburg (Destination) ecbrcchd122(3100HT3100K310046133)From authorized Queenstown Rank, along N6, join R56 via Molteno to authorized Steynsburg Rank and return.
- 7.1.1.2 Queenstown (Origin), Sterkstroom (Destination) ecbrcchd121(3100HT3100K210046132)From authorized Queenstown Rank, along N6, join R56 to authorized Sterkstroom Rank and return.
- 7.1.1.2 Queenstown (Origin), Lady Frere (Destination) ecbrcchd119(3100HT3100BC10046130)From authorized Queenstown Rank, along N6, join R396 to authorized Lady Frere Rank and return.
- Queenstown (Origin), East London (Destination) ecbrcchd118(3100HT31004U10046129)From authorized Queenstown Rank, along N6 via Stutterheim, join Northeast Expressway, along Fitzpatrick Road to authorized East London Rank and return.
- 7.1.1.2 Queenstown (Origin), King Williams Town (Destination) ecbrcchd116(3100HT31009P10046127)From authorized Queenstown Rank, along N6 to Stutterheim, join R346 to authorized King Williams Town Rank and return.
- 7.1.1.2 Queenstown (Origin), Tarkastad (Destination) ecbrcchd114(3100HT3100KJ10046125)From authorized Queenstown Rank, along R61 to Tarkastad and return.
- Queenstown (Origin), Butterworth (Destination) ecbrcchd113(3100HT31002F10046124)From authorized Queenstown Rank, along N6, along R61, join Tsomo Raod via Nqamakwe to Ndabakazi junction, join N2 to authorized Butterworth Rank and return.
- 7.1.1.3 Queenstown (Origin), Cofimvaba (Destination) ecbrcchd112(3100HT31003910046123)From authorized Queenstown Rank, along N6, join R61 to Cofimvaba Rank and return.

1) AOECCHLB11196 2) T Mtsatsa 5801126115084

New OL

4) not available 6)

3) P O BOX 4, ENGCOBO, ENGCOBO, 5050 United Engcobo Taxi Association

5) 1 x 15 (Seating)

- 7.1.) Proposed List of Routes
- 7.1.1.) Minibus taxi-type service
- 7.1.1.1. Engcobo (Origin), Pietermaritzburg (PMB/Msunduzi) (Destination) ecbrcchd243(31005D22068T10047015)From Ngcobo taxi rank join R61 to Umthatha join N2 to Umzimkhulu join R56 to Matatiele, Mt'Fletcher, Ixhopo, Richmond, Pietermaritzburg and return
- 7.1.1.2. Engcobo (Origin), Pretoria (Destination) ecbrcchd242(31005D1100HM10047014)From Ngcobo taxi rank join N1 to Bloemfontein, Germiston, Johannesburg, Pretoria and return.
- 7.1.1.3. Engcobo (Origin), Bizana (Destination) ecbrcchd241(31005D31001F10047013)From Ngcobo taxi rank join R61 to Umthatha Lebode, Ngqeleni, Port St Johns, Flagstaff, Bizana and return
- 7.1.1.4. Engcobo (Origin), Cape Town CBD (City of Cape Town) (Destination) ecbrcchd240(31005D4209SS10047012)From Ngcobo taxi rank join R61 to Umthatha via Mqanduli, join N2 to Idutywa, Butterworth, East London, King Williams'town, Grahamstown, Port Elizabeth, Cape Town and return.
- 7.1.1.5. Engcobo (Origin), Paarl (Destination) ecbrcchd239(31005D4100GH10047011)From Ngcobo taxi rank join R61 to Tsomo, Cofimvaba, Queenstown, Tarkatad, Cradock, Graafreinet, Arbedeen, Beaufort West, Lynsburg, Toiseriver, Wocester, Paarl and return

- 7.1.1.6. Engcobo (Origin), Welkom (Via Point 1), Rustenburg (Via Point 2), Klerksdorp (Destination) ecbrcchd244(31005D61009S10047016)From Ngcobo taxi rank join R30 to Welkom, Rusternburg, Klerksdorp and return on the same route
- 7.1.1.7. Engcobo (Origin), JOHANNESBURG PARK CITY MAIN TAXI RANK (Destination) ecbrcchd2442(31005D1001S010200559)From Engcobo via Elliot, Barkly East, Lady Grey, Sterkspruit, Zastron, Wepener, Hobhouse, Tweespruit, Verkeerdevlei, join N1 via Lady Brand, Clocolan, Wellington, Senekal, Heilbron, Sasolburg, Vereeniging, Natalspruit, Germiston, Voslorus, Daveyton, Witbank or via Indwe, Dordrecht, Jamestown, Aliwal North, Rouxville, Smithfield, Redersburg, Bloemfontein, join N1 via Wynburg, Ventersburg, Kroonstad, Pretoria, Polokwane, or via Brandfort, Theunissen, Welkom, Virginia, Orkney, Klerksdorp, Ventersdorp, Rustenburg, Northern, Thabazimbi, Liphalele, or via Parys, Fochville Carletonville to Johannesburg and return either way
- 7.1.1.8. Engcobo (Origin), Cape Town Taxi Rank(Cape Town) (Destination) ecbrcchd2441(31005D4000WB10200558)From Engcobo Taxi Rank via Tsomo, Cofimvaba, Queenstown, take R61 via Tarkastad, Cradock join Graaff-Reinet, Aberdeen, Bloemfontein, Leeu-Gamka, Laingsburg, Toiseriver, Worcester, Paarl take N6 via Cathcart, Stutterheim, King William's Town, East London, Port Alfred, Alexandria, or join R67 via Whittlesea, Fort Beaufort, Grahamstown, join N2 via Port Elizabeth, Humansdorp, Plettenberg bay, Knysna, Wilderness, George, Mosselbay, Riversdale, Heideberg, Swellendam via Montagu or join R72 via Durbanville, Bellville, Milnerton, Kraaifontein, Kuilsriver, Stellenbosch join N2 via Caledon, Campsbay, Grabouw, Somerset west, Strand or join R397 via Molteno, Burgersdorp, Bethuli, Steynsberg, Middleburg or join N9 via Willowmore, Uniondale join N12 via Oudtshoorn, join R62 via Ladysmith, via Ceres, Wellington, Boland area, Khayelitsha, Nyanga, Phillipi, Langa to Cape Town and return either way.
- 7.1.1.9. Engcobo (Origin), Durban Taxi Rank (Destination) ecbrcchd2440(31005D20018410200557)From Engcobo Taxi Rang towards Mqanduli via Idutywa, Port St Johns, Lusikisiki, Flagstaff, Bizana, Port Edward or via Bulwa, Underberg, Bethlehem, Villiers, Standerton or towards Umtata via Tsolo Qumbu, Mount Frere, Mount Ayliff, Kokstad, Umzimkulu, Ixopo, Pietermaritzburg or via Portshepston to Durban and return either way.
- 7.1.1.1 Engcobo (Origin), Kokstad (Destination) ecbrcchd238(31005D21009Z10047010)Passengers and their personal effects from Ngcobo join R61 to Umthatha join N2 to Tsolo, Qumbu, Mt'Frere, Mt' Ayliff, Kokstad, Mgababa and return

1) AOECCHLB11213 2) L NKAMPINI 7106035373081

3) 4204 TAKALANI, ELLIOT, ELLIOT, 5460 Elliot Taxi Association

4) not available New OL

5) 1 x 15 (Seating)

6)

- 7.1.) Proposed List of Routes
- 7.1.1.) Minibus taxi-type service
- 7.1.1.1. Elliot (Origin), Ugie (Destination) ecbrcchd005(3100543100L810045983)From authorized Elliot Rank, along R56 to Ugie Rank and return.
- 7.1.1.2. Elliot (Origin), Cala (Destination) ecbrcchd004(31005431002G00045982)From authorized Elliot Rank, along R396 to Cala Rank and return.
- 7.1.1.3. Elliot (Origin), Rustenburg (Destination) ecbrcchd249(3100546100IN10048009)From Elliot Taxi rank to Barkley East, Aliwal North, Bloemfontein, Welkom, Klerksdorp, Ventersdorp, Rustenburg and return.
- 7.1.1.4. Elliot (Origin), Engcobo (Destination) ecbrcchd006(31005431005D10045984)From authorized Elliot Rank, unmarked road via Cala Pass to Engcobo and return.
- 7.1.1.5. Elliot (Origin), Cape Town CBD (City of Cape Town) (Destination) ecbrcchd246(3100544209SS10048010)From Elliot Taxi rank to Engcobo, join R61 to Tsomo, Ngqamakwe, join N2 to East London, King William's Town, Grahamstown, Port Elizabeth, Cape Town and return.
- 7.1.1.6. Elliot (Origin), Cape Town CBD (City of Cape Town) (Destination) ecbrcchd009(3100544209SS10045987)From authorized Elliot Rank, along R56 via Molteno to Middelburg, along N9 to N10 turn-off to Hanover, then along N1 via Beaufort West and Laingsburg to authorized Cape Town Rank and return.
- 7.1.1.7. Elliot (Origin), Barkly East (Destination) ecbrcchd008(31005431000U10045986)From authorized Elliot Rank, along R58 to Barkly East Rank and return. (May be operated in reverse direction)
- 7.1.1.8. Elliot (Origin), Indwe (Destination) ecbrcchd007(31005431008I10045985)From authorized Elliot Rank, along R56 to Indwe Rank and return.
- 7.1.1.9. Elliot (Origin), Johannesburg Other (Johannesburg South) (Destination) ecbrcchd010(31005412059J10045988)From authorized Elliot Rank, along R58 via Aliwal North then along N6 through Smithfield, join the N1 and bypass Bloemfontein, along N1 to Kroonstad, along R76 via Orkney to Klerksdorp, along N12 via Potchefstroom to authorized

Johannesburg Rank and return.

- 7.1.1.1 Elliot (Origin), Cape Town CBD (City of Cape Town) (Destination) ecbrcchd247(3100544209SS10048013)From Elliot to Queenstown, Tarkastad, Cradock, Graaff Reinet, Aberdeen, Beaufort West, Cape Town and return.
- 7.1.1.1 Elliot (Origin), Pietermaritzburg (PMB/Msunduzi) (Destination) ecbrcchd245(31005422068T10048012)From Elliot taxi rank to Ugie, Maclear, Tsolo, Ioin N2 to Durban, Pietermaritzburg and return.
- 7.1.1.1 Elliot (Origin). Port Elizabeth (Destination) ecbrcchd248(3100543100NP10048011)From Elliot taxi rank to Queenstown. Fort Beaufort, Grahamstown, Port Elizabeth and return.
- 1) AOECCHLB11225 2) B N Swartbooi 6709120992086
 - New OL

4) not available 6)

- 3) 40 Zone 3, Ezibeleni, QUEENSTOWN, 5320 QUEENSTOWN UNCEDO TAXI ASSOCIATION
- 5) 1 x 13 (Seating)

- 7.1.) Proposed List of Routes
- 7.1.1.) Minibus taxi-type service
- 7.1.1.1. Queenstown (Origin), Johannesburg Other (Johannesburg South) (Destination) ecbrcchd135(3100HT12059J10046148)From authorized Queenstown Rank, along N6 via Aliwal North to Bloemfontein, along R30 via Theunissen and Orkney to Klerksdorp, along N12 via Potchefstroom to authorized Johannesburg Rank and return.
- 7.1.1.2. Queenstown (Origin), Cape Town CBD (City of Cape Town) (Destination) ecbrcchd131(3100HT4209SS10046143)From authorized Queenstown Rank, along N6, join R61 via Cradock, join N9 to Aberdeen, along R61 to Beaufort West, along N1 via Laingsburg and Paarl to authorized Cape Town Rank and return.
- 7.1.1.3. Queenstown (Origin), Sterkspruit (Destination) ecbrcchd132(3100HT3100K110046144)From authorized Queenstown Rank, along N6 via Jamestown to Aliwal North, along R58, along R392 via Herschel to authorized Sterkspruit Rank and return.
- 7.1.1.4. Queenstown (Origin), King Williams Town (Destination) ecbrcchd116(3100HT31009P10046127)From authorized Queenstown Rank, along N6 to Stutterheim, join R346 to authorized King Williams Town Rank and return.
- 7.1.1.5. Queenstown (Origin), Mdantsane (East London) (Destination) ecbrcchd117(3100HT3204IW10046128)From authorized Queenstown Rank, along N6 to Stutterheim, join R346 to King Williams Town, along N2 to authorized Mdantsane Rank and return.
- 7.1.1.6. Queenstown (Origin), East London (Destination) ecbrcchd118(3100HT31004U10046129)From authorized Queenstown Rank, along N6 via Stutterheim, join Northeast Expressway, along Fitzpatrick Road to authorized East London Rank and
- 7.1.1.7. Queenstown (Origin), Lady Frere (Destination) ecbrcchd119(3100HT3100BC10046130)From authorized Queenstown Rank, along N6, join R396 to authorized Lady Frere Rank and return.
- 7.1.1.8. Queenstown (Origin), Dordrecht (Destination) ecbrcchd120(3100HT31004H10046131)From authorized Queenstown Rank, along R392 to authorized Dordrecht Rank and return.
- 7.1.1.9. Queenstown (Origin), Sterkstroom (Destination) ecbrcchd121(3100HT3100K210046132)From authorized Queenstown Rank, along N6, join R56 to authorized Sterkstroom Rank and return.
- Queenstown (Origin), Steynsburg (Destination) ecbrcchd122(3100HT3100K310046133)From authorized Queenstown Rank, along N6, join R56 via Molteno to authorized Steynsburg Rank and return.
- 7.1.1.1 Queenstown (Origin), Burgersdorp (Destination) ecbrcchd123(3100HT31002C10046134)From authorized Queenstown Rank, along N6, join R56 to Molteno, along R397 to authorized Burgersdorp Rank and return.
- Queenstown (Origin), Port Elizabeth (Destination) ecbrcchd124(3100HT3100NP10046135)From authorized Queenstown Rank, along N6 to R61, along R61 to R67, along R67 via Whittlesea, join N2 via Grahamstown to authorized Port Elizabeth Rank and return.
- Queenstown (Origin), George (Destination) ecbrcchd125(3100HT41006410046136)From authorized Queenstown Rank. along N6 to R61, along R61 to R67, along R67 via Whittlesea, join N2 via Grahamstown, Port Elizabeth and Knysna to authorized George Rank and return.
- 7.1.1.1 Queenstown (Origin), George (Destination) ecbrcchd126(3100HT41006410046137)From authorized Queenstown Rank,

- along N6, along R61 via Cradock, join N9, along N9 via Graaff Reinet and Uniondale, join N12, along N12 to authorized George Rank and return.
- 7.1.1.1 Queenstown (Origin), Mosselbay (Destination) ecbrcchd127(3100HT4100EE10046139)From authorized Queenstown Rank, along N6 to R61, along R61 to R67, along R67 via Whittlesea, join N2 via Grahamstown, Port Elizabeth and George to authorized Mosselbay Rank and return.
- 7.1.1.1 Queenstown (Origin), Mosselbay (Destination) ecbrcchd128(3100HT4100EE10046140)From authorized Queenstown Rank, along N6, along R61 via Cradock, join N9, along N9 via Graaff Reinet and Uniondale, join N12, along N12 to George, along N2 to authorized Mosselbay Rank and return.
- 7.1.1.1 Queenstown (Origin), Cape Town CBD (City of Cape Town) (Destination) ecbrcchd129(3100HT4209SS10046141)From authorized Queenstown Rank, along N6, join R61, join R67 via Whittlesea, join N2 via Grahamstown and Somerset West to authorized Cape Town Rank and return.
- 7.1.1.1 Queenstown (Origin), Cape Town CBD (City of Cape Town) (Destination) ecbrcchd130(3100HT4209SS10046142)From authorized Queenstown Rank, along N6, join R61 via Cradock, join N9 via Graaff-Reinet and Uniondale, join N12 to Geoge, along N2 via Mossel Bay and Somerset West to authorized Cape Town Rank and return.
- Queenstown (Origin), Welkom (Destination) ecbrcchd133(3100HT7100MF10046145)From authorized Queenstown Rank, along N6 via Aliwal North to Bloemfontein, along R30 via Theunissen to authorized Welkom Rank and return.
- Queenstown (Origin), Johannesburg Other (Johannesburg South) (Destination) ecbrcchd134(3100HT12059J10046147)From authorized Queenstown Rank, along N6 via Aliwal North and Smithfield, join the N1 and bypass Bloemfontein, along N1 via Kroonstad and the Kroonval Toll Gate to authorized Johannesburg Rank and return.
- 7.1.1.2 Queenstown (Origin), Umtata (Destination) ecbrcchd136(3100HT3100LI10046149)From authorized Queenstown Rank, along N6, along R61, join Tsomo Raod via Ngamakwe to Ndabakazi junction, join N2, join Tsomo Raod via Ngamakwe to Ndabakazi junction, join N2 via Butterworth to authorized Umtata Rank and return.
- 7.1.1.2 Queenstown (Origin), Umtata (Destination) ecbrcchd137(3100HT3100LI10046150)From authorized Queenstown Rank, along N6, along R61 via Cofimvaba and Engcobo to authorized Umtata Rank and return.
- Queenstown (Origin), Durban CBD (Durban Metro) (Destination) ecbrcchd138(3100HT2206LS10046151)From authorized Queenstown Rank, along N6, along R61 via Cofimvaba to Umtata, along N2 via Qumbu and Mount Frere, bypassing Kokstad, along R56 via Umzimkulu and Pietermaritzburg, along N3 to authorized Durban Rank and return.
- 7.1.1.2 Queenstown (Origin), Queenstown (Destination) ecbrcchd108(3100HT3100HT00046119)From authorized Queenstown Rank, along Victoria Road to Mlungisi and return.
- 7.1.1.2 Queenstown (Origin), Ilinge (Queenstown) (Destination) ecbrcchd109(3100HT320AGM00046120)From authorized Queenstown rank, along N6 to Lessyton, Ezibeleni and Ilinge and return.
- 7.1.1.2 Queenstown (Origin), Thornhill (Tsolwana Rural) (Destination) ecbrcchd110(3100HT3200IJ10046121)From authorized Queenstown Rank, along R61 to Thornhill Rank and return.
- Queenstown (Origin), Whittlesea/Sada (Destination) ecbrcchd111(3100HT3100MO00046122)From authorized Queenstown Rank, along N6, join R67 to authorized Whittlesea Rank and return.
- 7.1.1.2 Queenstown (Origin), Cofimvaba (Destination) ecbrcchd112(3100HT31003910046123)From authorized Queenstown Rank, along N6, join R61 to Cofimvaba Rank and return.
- Queenstown (Origin), Butterworth (Destination) ecbrcchd113(3100HT31002F10046124)From authorized Queenstown Rank, along N6, along R61, join Tsomo Raod via Nqamakwe to Ndabakazi junction, join N2 to authorized Butterworth Rank and return.
- 7.1.1.3 Queenstown (Origin), Tarkastad (Destination) ecbrcchd114(3100HT3100KJ10046125)From authorized Queenstown Rank, along R61 to Tarkastad and return.
- 7.1.1.3 Queenstown (Origin), Cradock (Destination) ecbrcchd115(3100HT31003H10046126)From authorized Queenstown Rank, along R61 via Tarkastad to Cradock and return.

1) AOECCHLB11227 2) N BOBOZAYO 8411111588084

4) not available New OL

6)

3) P.O.BOX 506, COFIMVABA, COFIMVABA, 5380 COFIMVABA TAXI ASSOCIATION

5) 1 x 15 (Seating)

Gazette Number: CHRIS HANI (20 Oct 2015)

461

- 7.1.) Proposed List of Routes
- 7.1.1.) Minibus taxi-type service
- 7.1.1.1. Cofimvaba (Origin), Butterworth (Destination) ecbrcud120(31003931002F10047007)From Cofimvaba taxi rank join R61 and T36 to Tsomo, NNdabakazi to Butterworth and return.
- 7.1.1.2. Cofimvaba (Origin), King Williams Town (Destination) ecbrcud121(31003931009P10047008)From Cofimvaba taxi rank join R61 and N6 to Cathcart, Stutterheim to King William's town and return
- 7.1.1.3. Cofimvaba (Origin), Cape Town CBD (City of Cape Town) (Destination) ecbrcud116(3100394209SS10047001)Taxi passengers and their personal effects from Cofimvaba taxi rank join R61 and N6 to Queenstown, Tarkastad, Cradock, Graafreinet join N9 to Arbdeen, Beaufort West, Langeen, Lainsburg, Tourism, Deperence, Worcester, Paarl, Khayelitsha, Langa, Gugulethu, Nyanga, Capetown and return the same route
- 7.1.1.4. Cofimvaba (Origin), Durban Metro (Destination) ecbrcud117(31003921004R10047002)From Cofimvaba taxi rank join R61 to Ngcobo, Umthatha, join N2 via Tsolo to Qumbu, Mt Frere, Mt'Ayliff, Kokstad, Umzimkhulu join R56 to Durban.
- 7.1.1.5. Cofimvaba (Origin), Pretoria (Destination) ecbrcud118(3100391100HM10047005)From Cofimvaba taxi rank join R61 and N6 to Queenstown, Jamestown Aliwal North, Rouxville, Smithfield, Reedersburg, Bloemfontein, Welkom, Orkney, Klerksdorp, Rustenburg, join N1 to Johannesburg, Kroonstad, Parys, Vereeniging, Sasol, Pretoria and retun.
- 7.1.1.6. Cofimvaba (Origin), East London (Destination) ecbrcud119(31003931004U10047006)From Cofimvaba taxi rank join R61 and T36 to Tsomo, Ngqamakwe, Ndabakazi, join N2 to Kei River to East London and return.
- 7.1.1.7. Cofimvaba (Origin), Port Elizabeth (Destination) ecbrcud122(3100393100NP10047009)From Cofimvaba taxi rank join T61 and N6 to Cathcart, Seymour, Fort Beafort, Grahamstown join N2 to Port Elizabeth and return on the same route with passengers.
- 1) AOECCHLB11228 2) ZAMA OBED MPAKA 5906106108080 3) P.O. Box 4, Engcobo, Engcobo, 5050 United Engcobo Taxi Association
- 4) not available New OL 5) 1 x 15 (Seating)
- 6) Gazette Number: CHRIS HANI (20 Oct 2015)
- 7.1.) Proposed List of Routes
- 7.1.1.) Minibus taxi-type service
- 7.1.1.1. Engcobo (Origin), Kokstad (Destination) ecbrcchd238(31005D21009Z10047010)Passengers and their personal effects from Ngcobo join R61 to Umthatha join N2 to Tsolo, Qumbu, Mt'Frere, Mt' Ayliff, Kokstad, Mgababa and return
- 7.1.1.2. Engcobo (Origin), Paarl (Destination) ecbrcchd239(31005D4100GH10047011)From Ngcobo taxi rank join R61 to Tsomo, Cofimvaba, Queenstown, Tarkatad, Cradock, Graafreinet, Arbedeen, Beaufort West, Lynsburg, Toiseriver, Wocester, Paarl and return
- 7.1.1.3. Engcobo (Origin), Cape Town CBD (City of Cape Town) (Destination) ecbrcchd240(31005D4209SS10047012)From Ngcobo taxi rank join R61 to Umthatha via Mqanduli, join N2 to Idutywa, Butterworth, East London, King Williams'town, Grahamstown, Port Elizabeth, Cape Town and return.
- 7.1.1.4. Engcobo (Origin), Bizana (Destination) ecbrcchd241(31005D31001F10047013)From Ngcobo taxi rank join R61 to Umthatha Lebode, Ngqeleni, Port St Johns, Flagstaff, Bizana and return
- 7.1.1.5. Engcobo (Origin), Pretoria (Destination) ecbrcchd242(31005D1100HM10047014)From Ngcobo taxi rank join N1 to Bloemfontein, Germiston, Johannesburg, Pretoria and return.
- 7.1.1.6. Engcobo (Origin), Pietermaritzburg (PMB/Msunduzi) (Destination) ecbrcchd243(31005D22068T10047015)From Ngcobo taxi rank join R61 to Umthatha join N2 to Umzimkhulu join R56 to Matatiele, Mt'Fletcher, Ixhopo, Richmond, Pietermaritzburg and return
- 7.1.1.7. Engcobo (Origin), Welkom (Via Point 1), Rustenburg (Via Point 2), Klerksdorp (Destination) ecbrcchd244(31005D61009S10047016)From Ngcobo taxi rank join R30 to Welkom, Rusternburg, Klerksdorp and return on the same route
- 7.1.1.8. Engcobo (Origin), Durban Taxi Rank (Destination) ecbrcchd2440(31005D20018410200557)From Engcobo Taxi Rang towards Mqanduli via Idutywa, Port St Johns, Lusikisiki, Flagstaff, Bizana, Port Edward or via Bulwa, Underberg, Bethlehem, Villiers, Standerton or towards Umtata via Tsolo Qumbu, Mount Frere, Mount Ayliff, Kokstad, Umzimkulu, Ixopo, Pietermaritzburg or via Portshepston to Durban and return either way.

- 7.1.1.9. Engcobo (Origin), Cape Town Taxi Rank(Cape Town) (Destination) ecbrcchd2441(31005D4000WB10200558)From Engcobo Taxi Rank via Tsomo, Cofimvaba, Queenstown, take R61 via Tarkastad, Cradock join Graaff-Reinet, Aberdeen, Bloemfontein, Leeu-Gamka, Laingsburg, Toiseriver, Worcester, Paarl take N6 via Cathcart, Stutterheim, King William's Town, East London, Port Alfred, Alexandria, or join R67 via Whittlesea, Fort Beaufort, Grahamstown, join N2 via Port Elizabeth, Humansdorp, Plettenberg bay, Knysna, Wilderness, George, Mosselbay, Riversdale, Heideberg, Swellendam via Montagu or join R72 via Durbanville, Bellville, Milnerton, Kraaifontein, Kuilsriver, Stellenbosch join N2 via Caledon, Campsbay, Grabouw, Somerset west, Strand or join R397 via Molteno, Burgersdorp, Bethuli, Steynsberg, Middleburg or join N9 via Willowmore, Uniondale join N12 via Oudtshoorn, join R62 via Ladysmith, via Ceres, Wellington, Boland area, Khayelitsha, Nyanga, Phillipi, Langa to Cape Town and return either way.
- 7.1.1.1 Engcobo (Origin), JOHANNESBURG PARK CITY MAIN TAXI RANK (Destination) ecbrcchd2442(31005D1001S010200559)From Engcobo via Elliot, Barkly East, Lady Grey, Sterkspruit, Zastron, Wepener, Hobhouse, Tweespruit, Verkeerdevlei, join N1 via Lady Brand, Clocolan, Wellington, Senekal, Heilbron, Sasolburg, Vereeniging, Natalspruit, Germiston, Voslorus, Daveyton, Witbank or via Indwe, Dordrecht, Jamestown, Aliwal North, Rouxville, Smithfield, Redersburg, Bloemfontein, join N1 via Wynburg, Ventersburg, Kroonstad, Pretoria, Polokwane, or via Brandfort, Theunissen, Welkom, Virginia, Orkney, Klerksdorp, Ventersdorp, Rustenburg, Northern, Thabazimbi, Liphalele, or via Parys, Fochville Carletonville to Johannesburg and return either way

1) AOECCHLB11233 2) SONGEZO STANLEY MESLANE

5808155735088

4) not available

6)

5320 New OL 5) 1 x 15 (Seating) Gazette Number: CHRIS HANI (20 Oct 2015)

- 7.1.) Proposed List of Routes
- 7.1.1.) Charter service
- 7.1.1.1. Queenstown (Origin), Queenstown (Destination) ecbrcchdchar007(3100HT3100HT00133837)The conveyence of persons and their personal effects on pre-arranged trips from Queenstown to points within RSA and return with the same

1) AOECCHLB11234 2) Siphiwo Ken Nondala 6901245400083 3) Box 506, Cofimvaba, Cofimvaba, 5380 COFIMVABA

3) P.O. BOX 1680, QUEENSTOWN, QUEENSTOWN,

TAXI ASSOCIATION

4) not available New OL 6)

5) 1 x 21 (Seating) Gazette Number: CHRIS HANI (20 Oct 2015)

- 7.1.) Proposed List of Routes
- 7.1.1.) Minibus taxi-type service
- 7.1.1.1. Cofimvaba (Origin), Cape Town CBD (City of Cape Town) (Destination) ecbrcud116(3100394209SS10047001)Taxi passengers and their personal effects from Cofimvaba taxi rank join R61 and N6 to Queenstown, Tarkastad, Cradock, Graafreinet join N9 to Arbdeen, Beaufort West, Langeen, Lainsburg, Tourism, Deperence, Worcester, Paarl, Khayelitsha, Langa, Gugulethu, Nyanga, Capetown and return the same route
- 7.1.1.2. Cofimvaba (Origin), Durban Metro (Destination) ecbrcud117(31003921004R10047002)From Cofimvaba taxi rank join R61 to Ngcobo, Umthatha, join N2 via Tsolo to Qumbu, Mt Frere, Mt'Ayliff, Kokstad, Umzimkhulu join R56 to Durban.
- 7.1.1.3. Cofimvaba (Origin), Pretoria (Destination) ecbrcud118(3100391100HM10047005)From Cofimvaba taxi rank join R61 and N6 to Queenstown, Jamestown Aliwal North, Rouxville, Smithfield, Reedersburg, Bloemfontein, Welkom, Orkney, Klerksdorp, Rustenburg, join N1 to Johannesburg, Kroonstad, Parys, Vereeniging, Sasol, Pretoria and retun.
- 7.1.1.4. Cofimvaba (Origin), East London (Destination) ecbrcud119(31003931004U10047006)From Cofimvaba taxi rank join R61 and T36 to Tsomo, Nggamakwe, Ndabakazi, join N2 to Kei River to East London and return.
- 7.1.1.5. Cofimvaba (Origin), Butterworth (Destination) ecbrcud120(31003931002F10047007)From Cofimvaba taxi rank join R61 and T36 to Tsomo, NNdabakazi to Butterworth and return.
- 7.1.1.6. Cofimvaba (Origin), King Williams Town (Destination) ecbrcud121(31003931009P10047008)From Cofimvaba taxi rank join R61 and N6 to Cathcart, Stutterheim to King William's town and return
- 7.1.1.7. Cofimvaba (Origin), Port Elizabeth (Destination) ecbrcud122(3100393100NP10047009)From Cofimvaba taxi rank join T61 and N6 to Čathcart, Seymour, Fort Beafort, Grahamstown join N2 to Port Elizabeth and return on the same route with passengers.
- 1) AOECCHLB11234 2) SL JILINGISI 4506025548084 3) PO BOX 161, QUEENSTOWN, QUEENSTOWN, 5320
 - QUEENSTOWN UNCEDO TAXI ASSOCIATION

4) not available New OL 5) 1 x 13 (Seating)

- 7.1.) Proposed List of Routes
- 7.1.1.) Minibus taxi-type service
- 7.1.1.1. Queenstown (Origin), Queenstown (Destination) ecbrcchd108(3100HT3100HT00046119)From authorized Queenstown Rank, along Victoria Road to Mlungisi and return.
- 7.1.1.2. Queenstown (Origin), Ilinge (Queenstown) (Destination) ecbrcchd109(3100HT320AGM00046120)From authorized Queenstown rank, along N6 to Lessyton, Ezibeleni and Ilinge and return.
- 7.1.1.3. Queenstown (Origin), Thornhill (Tsolwana Rural) (Destination) ecbrcchd110(3100HT3200IJ10046121)From authorized Queenstown Rank, along R61 to Thornhill Rank and return.
- 7.1.1.4. Queenstown (Origin), Whittlesea/Sada (Destination) ecbrcchd111(3100HT3100MO00046122)From authorized Queenstown Rank, along N6, join R67 to authorized Whittlesea Rank and return.
- 7.1.1.5. Queenstown (Origin), Cofimvaba (Destination) ecbrcchd112(3100HT31003910046123)From authorized Queenstown Rank, along N6, join R61 to Cofimvaba Rank and return.
- 7.1.1.6. Queenstown (Origin), Butterworth (Destination) ecbrcchd113(3100HT31002F10046124)From authorized Queenstown Rank, along N6, along R61, join Tsomo Raod via Nqamakwe to Ndabakazi junction, join N2 to authorized Butterworth Rank and return.
- 7.1.1.7. Queenstown (Origin), Tarkastad (Destination) ecbrcchd114(3100HT3100KJ10046125)From authorized Queenstown Rank, along R61 to Tarkastad and return.
- 7.1.1.8. Queenstown (Origin), Cradock (Destination) ecbrcchd115(3100HT31003H10046126)From authorized Queenstown Rank, along R61 via Tarkastad to Cradock and return.
- 7.1.1.9. Queenstown (Origin), King Williams Town (Destination) ecbrcchd116(3100HT31009P10046127)From authorized Queenstown Rank, along N6 to Stutterheim, join R346 to authorized King Williams Town Rank and return.
- 7.1.1.1 Queenstown (Origin), Mdantsane (East London) (Destination) ecbrcchd117(3100HT3204IW10046128)From authorized Queenstown Rank, along N6 to Stutterheim, join R346 to King Williams Town, along N2 to authorized Mdantsane Rank and return.
- 7.1.1.1 Queenstown (Origin), East London (Destination) ecbrcchd118(3100HT31004U10046129)From authorized Queenstown Rank, along N6 via Stutterheim, join Northeast Expressway, along Fitzpatrick Road to authorized East London Rank and return
- 7.1.1.1 Queenstown (Origin), Lady Frere (Destination) ecbrcchd119(3100HT3100BC10046130)From authorized Queenstown Rank, along N6, join R396 to authorized Lady Frere Rank and return.
- 7.1.1.1 Queenstown (Origin), Dordrecht (Destination) ecbrcchd120(3100HT31004H10046131)From authorized Queenstown Rank, along R392 to authorized Dordrecht Rank and return.
- 7.1.1.1 Queenstown (Origin), Sterkstroom (Destination) ecbrcchd121(3100HT3100K210046132)From authorized Queenstown Rank, along N6, join R56 to authorized Sterkstroom Rank and return.
- 7.1.1.1 Queenstown (Origin), Steynsburg (Destination) ecbrcchd122(3100HT3100K310046133)From authorized Queenstown Rank, along N6, join R56 via Molteno to authorized Steynsburg Rank and return.
- 7.1.1.1 Queenstown (Origin), Burgersdorp (Destination) ecbrcchd123(3100HT31002C10046134)From authorized Queenstown Rank, along N6, join R56 to Molteno, along R397 to authorized Burgersdorp Rank and return.
- 7.1.1.1 Queenstown (Origin), Port Elizabeth (Destination) ecbrcchd124(3100HT3100NP10046135)From authorized Queenstown Rank, along N6 to R61, along R61 to R67, along R67 via Whittlesea, join N2 via Grahamstown to authorized Port Elizabeth Rank and return.
- 7.1.1.1 Queenstown (Origin), George (Destination) ecbrcchd125(3100HT41006410046136)From authorized Queenstown Rank, along N6 to R61, along R61 to R67, along R67 via Whittlesea, join N2 via Grahamstown, Port Elizabeth and Knysna to authorized George Rank and return.
- 7.1.1.1 Queenstown (Origin), George (Destination) ecbrcchd126(3100HT41006410046137)From authorized Queenstown Rank, along N6, along R61 via Cradock, join N9, along N9 via Graaff Reinet and Uniondale, join N12, along N12 to authorized George Rank and return.

- 7.1.1.2 Queenstown (Origin), Mosselbay (Destination) ecbrcchd127(3100HT4100EE10046139)From authorized Queenstown Rank, along N6 to R61, along R61 to R67, along R67 via Whittlesea, join N2 via Grahamstown, Port Elizabeth and George to authorized Mosselbay Rank and return.
- 7.1.1.2 Queenstown (Origin), Mosselbay (Destination) ecbrcchd128(3100HT4100EE10046140)From authorized Queenstown Rank, along N6, along R61 via Cradock, join N9, along N9 via Graaff Reinet and Uniondale, join N12, along N12 to George, along N2 to authorized Mosselbay Rank and return.
- 7.1.1.2 Queenstown (Origin), Cape Town CBD (City of Cape Town) (Destination) ecbrcchd129(3100HT4209SS10046141)From authorized Queenstown Rank, along N6, join R61, join R67 via Whittlesea, join N2 via Grahamstown and Somerset West to authorized Cape Town Rank and return.
- 7.1.1.2 Queenstown (Origin), Cape Town CBD (City of Cape Town) (Destination) ecbrcchd130(3100HT4209SS10046142)From authorized Queenstown Rank, along N6, join R61 via Cradock, join N9 via Graaff-Reinet and Uniondale, join N12 to Geoge, along N2 via Mossel Bay and Somerset West to authorized Cape Town Rank and return.
- 7.1.1.2 Queenstown (Origin), Cape Town CBD (City of Cape Town) (Destination) ecbrcchd131(3100HT4209SS10046143)From authorized Queenstown Rank, along N6, join R61 via Cradock, join N9 to Aberdeen, along R61 to Beaufort West, along N1 via Laingsburg and Paarl to authorized Cape Town Rank and return.
- 7.1.1.2 Queenstown (Origin), Sterkspruit (Destination) ecbrcchd132(3100HT3100K110046144)From authorized Queenstown Rank, along N6 via Jamestown to Aliwal North, along R58, along R392 via Herschel to authorized Sterkspruit Rank and
- 7.1.1.2 Queenstown (Origin), Welkom (Destination) ecbrcchd133(3100HT7100MF10046145)From authorized Queenstown Rank, along N6 via Aliwal North to Bloemfontein, along R30 via Theunissen to authorized Welkom Rank and return.
- 7.1.1.2 Queenstown (Origin), Johannesburg Other (Johannesburg South) (Destination) ecbrcchd134(3100HT12059J10046147)From authorized Queenstown Rank, along N6 via Aliwal North and Smithfield, join the N1 and bypass Bloemfontein, along N1 via Kroonstad and the Kroonval Toll Gate to authorized Johannesburg Rank and return.
- 7.1.1.2 Queenstown (Origin), Johannesburg Other (Johannesburg South) (Destination) ecbrcchd135(3100HT12059J10046148)From authorized Queenstown Rank, along N6 via Aliwal North to Bloemfontein, along R30 via Theunissen and Orkney to Klerksdorp, along N12 via Potchefstroom to authorized Johannesburg Rank and return
- 7.1.1.2 Queenstown (Origin), Umtata (Destination) ecbrcchd136(3100HT3100LI10046149)From authorized Queenstown Rank, along N6, along R61, join Tsomo Raod via Nqamakwe to Ndabakazi junction, join N2, join Tsomo Raod via Nqamakwe to Ndabakazi junction, join N2 via Butterworth to authorized Umtata Rank and return.
- 7.1.1.3 Queenstown (Origin), Umtata (Destination) ecbrcchd137(3100HT3100LI10046150)From authorized Queenstown Rank, along N6, along R61 via Cofimvaba and Engcobo to authorized Umtata Rank and return.
- 7.1.1.3 Queenstown (Origin), Durban CBD (Durban Metro) (Destination) ecbrcchd138(3100HT2206LS10046151)From authorized Queenstown Rank, along N6, along R61 via Cofimvaba to Umtata, along N2 via Qumbu and Mount Frere, bypassing Kokstad, along R56 via Umzimkulu and Pietermaritzburg, along N3 to authorized Durban Rank and return.

1) AOECCHLB11234 2) F MLONYENI 6003015992082

4) not available

6)

New OL

3) P.O. BOX 4, ENGCOBO, ENGCOBO, 5050 United Engcobo Taxi Association

5) 1 x 13 (Seating)

- 7.1.) Proposed List of Routes
- 7.1.1.) Minibus taxi-type service
- 7.1.1.1. Engcobo (Origin), Kokstad (Destination) ecbrcchd238(31005D21009Z10047010)Passengers and their personal effects from Ngcobo join R61 to Umthatha join N2 to Tsolo, Qumbu, Mt'Frere, Mt' Ayliff, Kokstad, Mgababa and return
- 7.1.1.2. Engcobo (Origin), Paarl (Destination) ecbrcchd239(31005D4100GH10047011)From Ngcobo taxi rank join R61 to Tsomo, Cofimvaba, Queenstown, Tarkatad, Cradock, Graafreinet, Arbedeen, Beaufort West, Lynsburg, Toiseriver, Wocester, Paarl and return
- 7.1.1.3. Engcobo (Origin), Cape Town CBD (City of Cape Town) (Destination) ecbrcchd240(31005D4209SS10047012)From Ngcobo taxi rank join R61 to Umthatha via Mqanduli, join N2 to Idutywa, Butterworth, East London, King Williams'town, Grahamstown, Port Elizabeth, Cape Town and return.

- 7.1.1.4. Engcobo (Origin), Bizana (Destination) ecbrcchd241(31005D31001F10047013)From Ngcobo taxi rank join R61 to Umthatha Lebode, Ngqeleni, Port St Johns, Flagstaff, Bizana and return
- 7.1.1.5. Engcobo (Origin), Pretoria (Destination) ecbrcchd242(31005D1100HM10047014)From Ngcobo taxi rank join N1 to Bloemfontein, Germiston, Johannesburg, Pretoria and return.
- 7.1.1.6. Engcobo (Origin), Pietermaritzburg (PMB/Msunduzi) (Destination) ecbrcchd243(31005D22068T10047015)From Ngcobo taxi rank join R61 to Umthatha join N2 to Umzimkhulu join R56 to Matatiele, Mt'Fletcher, Ixhopo, Richmond, Pietermaritzburg and return
- 7.1.1.7. Engcobo (Origin), Welkom (Via Point 1), Rustenburg (Via Point 2), Klerksdorp (Destination) ecbrcchd244(31005D61009S10047016)From Ngcobo taxi rank join R30 to Welkom, Rusternburg, Klerksdorp and return on the same route
- 7.1.1.8. Engcobo (Origin), Durban Taxi Rank (Destination) ecbrcchd2440(31005D20018410200557)From Engcobo Taxi Rang towards Mqanduli via Idutywa, Port St Johns, Lusikisiki, Flagstaff, Bizana, Port Edward or via Bulwa, Underberg, Bethlehem, Villiers, Standerton or towards Umtata via Tsolo Qumbu, Mount Frere, Mount Ayliff, Kokstad, Umzimkulu, Ixopo, Pietermaritzburg or via Portshepston to Durban and return either way.
- 7.1.1.9. Engcobo (Origin), Cape Town Taxi Rank(Cape Town) (Destination) ecbrcchd2441(31005D4000WB10200558)From Engcobo Taxi Rank via Tsomo, Cofimvaba, Queenstown, take R61 via Tarkastad, Cradock join Graaff-Reinet, Aberdeen, Bloemfontein, Leeu-Gamka, Laingsburg, Toiseriver, Worcester, Paarl take N6 via Cathcart, Stutterheim, King William's Town, East London, Port Alfred, Alexandria, or join R67 via Whittlesea, Fort Beaufort, Grahamstown, join N2 via Port Elizabeth, Humansdorp, Plettenberg bay, Knysna, Wilderness, George, Mosselbay, Riversdale, Heideberg, Swellendam via Montagu or join R72 via Durbanville, Bellville, Milnerton, Kraaifontein, Kuilsriver, Stellenbosch join N2 via Caledon, Campsbay, Grabouw, Somerset west, Strand or join R397 via Molteno, Burgersdorp, Bethuli, Steynsberg, Middleburg or join N9 via Willowmore, Uniondale join N12 via Oudtshoorn, join R62 via Ladysmith, via Ceres, Wellington, Boland area, Khayelitsha, Nyanga, Phillipi, Langa to Cape Town and return either way.
- 7.1.1.1 Engcobo (Origin), JOHANNESBURG PARK CITY MAIN TAXI RANK (Destination) ecbrcchd2442(31005D1001S010200559)From Engcobo via Elliot, Barkly East, Lady Grey, Sterkspruit, Zastron, Wepener, Hobhouse, Tweespruit, Verkeerdevlei, join N1 via Lady Brand, Clocolan, Wellington, Senekal, Heilbron, Sasolburg, Vereeniging, Natalspruit, Germiston, Voslorus, Daveyton, Witbank or via Indwe, Dordrecht, Jamestown, Aliwal North, Rouxville, Smithfield, Redersburg, Bloemfontein, join N1 via Wynburg, Ventersburg, Kroonstad, Pretoria, Polokwane, or via Brandfort, Theunissen, Welkom, Virginia, Orkney, Klerksdorp, Ventersdorp, Rustenburg, Northern, Thabazimbi, Liphalele, or via Parys, Fochville Carletonville to Johannesburg and return either way

1) AOECCHLB11235 2) L Yekiwe 5103195642084

4) not available New OL

6)

3) PO BOX 506, COFIMVABA, COFIMVABA, 5380 COFIMVABA TAXI ASSOCIATION

5) 1 x 15 (Seating)

- 7.1.) Proposed List of Routes
- 7.1.1.) Minibus taxi-type service
- 7.1.1.1. Cofimvaba (Origin), Cape Town CBD (City of Cape Town) (Destination) ecbrcud116(3100394209SS10047001)Taxi passengers and their personal effects from Cofimvaba taxi rank join R61 and N6 to Queenstown, Tarkastad, Cradock, Graafreinet join N9 to Arbdeen, Beaufort West, Langeen, Lainsburg, Tourism, Deperence, Worcester, Paarl, Khayelitsha, Langa, Gugulethu, Nyanga, Capetown and return the same route
- 7.1.1.2. Cofimvaba (Origin), Durban Metro (Destination) ecbrcud117(31003921004R10047002)From Cofimvaba taxi rank join R61 to Ngcobo, Umthatha, join N2 via Tsolo to Qumbu, Mt Frere, Mt'Ayliff, Kokstad, Umzimkhulu join R56 to Durban.
- 7.1.1.3. Cofimvaba (Origin), Pretoria (Destination) ecbrcud118(3100391100HM10047005)From Cofimvaba taxi rank join R61 and N6 to Queenstown, Jamestown Aliwal North, Rouxville, Smithfield, Reedersburg, Bloemfontein, Welkom, Orkney, Klerksdorp, Rustenburg, join N1 to Johannesburg, Kroonstad, Parys, Vereeniging, Sasol, Pretoria and retun.
- 7.1.1.4. Cofimvaba (Origin), East London (Destination) ecbrcud119(31003931004U10047006)From Cofimvaba taxi rank join R61 and T36 to Tsomo, Ngqamakwe, Ndabakazi, join N2 to Kei River to East London and return.
- 7.1.1.5. Cofimvaba (Origin), Butterworth (Destination) ecbrcud120(31003931002F10047007)From Cofimvaba taxi rank join R61 and T36 to Tsomo, NNdabakazi to Butterworth and return.
- 7.1.1.6. Cofimvaba (Origin), King Williams Town (Destination) ecbrcud121(31003931009P10047008)From Cofimvaba taxi rank join R61 and N6 to Cathcart, Stutterheim to King William's town and return
- $7.1.1.7. \quad Co fim vaba \ (Origin), \ Port \ Elizabeth \ (Destination) ecbr cud 122 (3100393100 NP 10047009) From \ Co fim vaba \ taxi \ rank \ join \ Co fim vaba \ (Origin), \ Port \ Elizabeth \ (Destination) ecbr cud 122 (3100393100 NP 10047009) From \ Co fim vaba \ taxi \ rank \ join \ Port \ Elizabeth \ (Destination) ecbr cud 122 (3100393100 NP 10047009) From \ Co fim vaba \ taxi \ rank \ join \ Port \ Elizabeth \ (Destination) ecbr cud 122 (3100393100 NP 10047009) From \ Co fim vaba \ taxi \ rank \ join \ Port \ Elizabeth \ (Destination) ecbr cud 122 (3100393100 NP 10047009) From \ Co fim vaba \ taxi \ rank \ join \ Port \ Elizabeth \ (Destination) ecbr cud 122 (3100393100 NP 10047009) From \ Co fim vaba \ taxi \ rank \ join \ Port \ Elizabeth \ (Destination) ecbr cud 122 (3100393100 NP 10047009) From \ Co fim vaba \ taxi \ rank \ join \ Port \$

T61 and N6 to Cathcart, Seymour, Fort Beafort, Grahamstown join N2 to Port Elizabeth and return on the same route with passengers.

1) AOECCHLB11235 2) H G Cekiso 6501011872083

3) P O BOX 100, BENGU, LADY FRERE, 4610 Lady Frere Taxi Association

4) not available New OL

5) 1 x 15 (Seating)

6)

- 7.1.) Proposed List of Routes
- 7.1.1.) Minibus taxi-type service
- 7.1.1.1. Lady Frere (Origin), Askeaton (Emalahleni Rural) (Destination) ecbrcchd046(3100BC320AGP00046024)From authorized Lady Frere Rank, along R396 to Mkapusi, Driver's Drift and Askeaton and return.
- 7.1.1.2. Lady Frere (Origin), Bolotwa (Destination) ecbrcchd047(3100BC3100NY10046025)From authorized Lady Frere Rank, along R396, join unmarked gravel road to Bolotwa and return.
- 7.1.1.3. Lady Frere (Origin), Indwe (Destination) ecbrcchd048(3100BC31008I00046026)From authorized Lady Frere Rank, along R396, join secondary road to Indwe Rank and return.
- 7.1.1.4. Lady Frere (Origin), Cofimvaba (Destination) ecbrcchd049(3100BC31003910046027)From authorized Lady Frere Rank, along R396, join unmarked gravel road, join R61 to Cofimvaba Rank and return.
- 7.1.1.5. Lady Frere (Origin), Queenstown (Destination) ecbrcchd050(3100BC3100HT10046028)From authorized Lady Frere Rank, along R396 to authorized Queenstown Rank and return.
- 7.1.1.6. Lady Frere (Origin), King Williams Town (Destination) ecbrcchd051(3100BC31009P10046029)From authorized Lady Frere Rank, along R396 to Queenstown, along N6 to Stutterheim, along R346 to authorized King Williams Town Rank and return.
- 7.1.1.7. Lady Frere (Origin), East London (Destination) ecbrcchd052(3100BC31004U10046030)From authorized Lady Frere Rank, along R396 to Queenstown, along N6, join Northeast Expressway to authorized East London Rank and return.
- 7.1.1.8. Lady Frere (Origin), Cala (Destination) ecbrcchd053(3100BC31002G10046031)From authorized Lady Frere Rank, along R396 to Cala Rank and return.
- 7.1.1.9. Lady Frere (Origin), Umtata (Destination) ecbrcchd054(3100BC3100LI10046032)From authorized Lady Frere Rank, along R396, join unmarked gravel road to R61 via Cofimvaba to authorized Umtata Rank and return.
- 7.1.1.1 Lady Frere (Origin), Sterkspruit (Destination) ecbrcchd055(3100BC3100K110046033)From authorized Lady Frere Rank, along R396 to Elliot, along R58 via Barkly East, join R392 to authorized Sterkspruit Rank and return.
- 7.1.1.1 Lady Frere (Origin), Port Elizabeth (Destination) ecbrcchd056(3100BC3100NP10046034)From authorized Lady Frere Rank, along R396 to Queenstown, along N6 via Stutterheim, join R346 to King Williams Town, along N2 via Grahamstown to authorized Port Elizabeth Rank and return.
- 7.1.1.1 Lady Frere (Origin), George (Destination) ecbrcchd057(3100BC41006410046035)From authorized Lady Frere Rank, along R396 to Queenstown, along N6 via Stutterheim, join R346 to King Williams Town, along N2 via Grahamstown, Port Elizabeth and Knysna to authorized George Rank and return.
- 7.1.1.1 Lady Frere (Origin), Mosselbay (Destination) ecbrcchd058(3100BC4100EE10046036)From authorized Lady Frere Rank, along R396 to Queenstown, along N6 via Stutterheim, join R346 to King Williams Town, along N2 via Port Elizabeth and George to authorized Mosselbay Rank and return.
- 7.1.1.1 Lady Frere (Origin), Paarl (Destination) ecbrcchd059(3100BC4100GH10046037)From authorized Lady Frere Rank, along R396 to Queenstown, along R61 via Cradock, join N9 to Aberdeen, along R61 to Beaufort West, along N1 via Laingsburg to authorized Paarl Rank and return.
- 7.1.1.1 Lady Frere (Origin), Cape Town CBD (City of Cape Town) (Destination) ecbrcchd060(3100BC4209SS10046038)From authorized Lady Frere Rank, along R396 to Queenstown, along N6 via Stutterheim, join R346 to King Williams Town, along N2 via Port Elizabeth, Mosselbay and Somerset West to authorized Cape Town Rank and return.
- 7.1.1.1 Lady Frere (Origin), Cape Town CBD (City of Cape Town) (Destination) ecbrcchd061(3100BC4209SS10046039)From authorized Lady Frere Rank, along R396 to Queenstown, along R61 via Cradock, join N9 to Aberdeen, along R61 to Beaufort West, along N1 via Laingsburg and Paarl to authorized Cape Town Rank and return.
- 7.1.1.1 Lady Frere (Origin), Welkom (Destination) ecbrcchd062(3100BC7100MF10046040)From authorized Lady Frere Rank,

along R396 to Elliot, along R58 via Barkley East to Aliwal North, along N6 to Bloemfontein, along R30 via Theunissen to authorized Welkom Rank and return.

- 7.1.1.1 Lady Frere (Origin), Johannesburg Other (Johannesburg South) (Destination) ecbrcchd063(3100BC12059J10046041)From authorized Lady Frere Rank, along R396 to Elliot, along R58 via Barkley East to Aliwal North, along N6, join N1 bypassing Bloemfontein via Kroonstad and Vanderbijlpark to authorized Johannesburg Rank and return.
- 7.1.1.1 Lady Frere (Origin), Johannesburg Other (Johannesburg South) (Destination) ecbrcchd064(3100BC12059J10046042)From authorized Lady Frere Rank, along R396 to Elliot, along R58 via Barkley East to Aliwal North, along N6 to Bloemfontein, along R30 via Theunissen and Orkney to Klerksdorp, along N12 via Potchefstroom to authorized Johannesburg Rank and return.
- 7.1.1.2 Lady Frere (Origin), Durban Metro (Destination) ecbrcchd065(3100BC21004R10046043)From authorized Lady Frere Rank, along unmarked gravel road, along R61 via Cofimvaba to Umtata, along N2 via Port Shepstone to authorized Durban Rank and return.
- 7.1.1.2 Lady Frere (Origin), Musina Rural (Destination) ecbrcchd0650(3100BC5100EP10199027)From Lady Frere Taxi Rank join R396 via Queenstown, join N6 via Jamestown, Aliwal North, Rouxville, Smithfield, Reddersburg, Bloemfontein, or join N8 via Kimberley, join N1 via Ventersburg, Kroonstad, or join R26 via Zastron, Wepener, join R702 vis Dewetsdorp, or join R26 via Hobhouse, Tweespruit, join R707 via Senekal, Petrustein, Helbron, Vereeniging, Meyerton, Alberton, Germiston, Boksburg, Benoni, Brakpan, Springs, Kempton Park, Tembisa, Sandton, Randburg, Krugersdorp, Randfontein, Johannesburg, Soweto, Westonaria, Carletonville, Rustenburg, or join R30 via Virginia, Welkom, Odendaalrus, Bothaville, Orkney, Stilfontein, Kleksdorp, Potchestroom, Sasolburg, Sebokeng, Vandebilpark, Lichtenburg, Swartruggens, Pretoria, or join R26 via Hobhouse, Lady Brand, Ficksburg, Fourisburg, Bethlehem, Harrismith, Vrede, Standerton, Ermelo, join N17 via Bethal, Secunda, Middelburg, join N4 via Komatipoort, or join R392 via Dordrecht, Indwe, Cala, join R56 via Elliot, Ugie, Maclear, Mount Fletcher, Matatiele, Kokstad, or join R61 via Cofimvaba, Engcobo, or join R409 via Tsomo, join N2 via Butterworth, Idutywa, Umtata, Tsolo, Qumbu, Kokstad, join R56 via Umzimkulu, Harding, Port Shepstone, Richmond, Durban, Richards Bay, Howick, Escourt, Ladysmith, or via Marikana, Britz, Garankuwa, Mabopane, Themba, Warmbath, Madimolle, Polokwane, Mokopane to Musina and return either way
- 7.1.1.2 Lady Frere Taxi Rank (Origin), Cape Town Taxi Rank(Cape Town) (Destination) ecbrcchd0651(30014K4000WB10199034)From Lady Frere Taxi Rank join R396 via Queenstown, join R61 via Tarkastad, Cradock, join N9 via GraafF-Reinet, Aberdeen, or join N6 via Cartcath, Stuttereim, King William's Town, Bisho, East London, join R72 via Port Alfred, Alexandria, or join R61 via Beafort West, join N1 via Lainsburg, Worcester, Wellington, Paarl, Durbanville, Bellville, Milnerton, Kraaifontein, Kuilsriver, Stellenbosch, or join R67 via Whittlesea, Fort Beaufort, Grahamstown, join N2 via Port Elizabeth, Humansdorp, Plettenberg Bay, Knysna, Wilderness, George, Mosselbay, Riversdale, Heidelberg, Swellendam, join R60 via Montagu, or join R318 via Ashton, Villiersdorp, join N2 via Caledon, Cansbaai, Hermanus, Grabouw, Somerset West, Strand, or join R397 via Molteno, Burgersdorp, Bethulie, join R56 via Stynsburg, Middelburg, Hanover, De Aar, Britstown, Upington, Springbok, Malmersbury, Houtbay, Simonstown, or join N9 via Arbedeen, Willowmore, Uniondale, join N12 via Oudshoorn, join R62 via Ladysmith or via Ceres, Wellington, Boland Areas, Khayelitsha, Nyanga, Phillipi, Langa to Cape Town and return either way.
- 7.1.1.2 Lady Frere AA (Lady Frere) (Origin), Lady Frere Taxi Rank (Destination) ecbrcchd0652(3201IO30014K00199035)From Percy, Trust, Hala No. 1 Hala No. 2 or join Secondary Road towards Indwe or unmarked gravel road via Maqashu, Ezingqolweni, Lower Ndonga, Seplan, Lubisi, Askeaton, or from Ngcuka, Ngqoko, Bengu, Lanti, Mbinzana, Luqolo, Rwantsana, Tshatshu, Nkolonga, Sikhwanqeni, Nqiningana, Bolotwa, Mpotulo, Xonxa, Kundulu, Gqebenya, Matyantya, Macibini, Mckaysnek, Dubeni, Mtsheko, or from Cacadu, Mount Arthur, Makapusi, Jojweni, Vaalbank, Zingquthu, Swartwater, Qoqodala, Tsembeyi, Buffeldorrens, Mgqukhwebe, Bankies, Mhlanga, Macubeni, Guba, Maqubela, Greyspan, Cumakala, Ngqanda to Lady Frere and return either way.

1) AOECCHLB11235 2) BULELWA PINKY MBUTUMA 6 6803010090083

4) LECCHLB55850 Amendment of Route

6)

3) P. BOX 63, ENGCOBO, ENGCOBO, 5050 United Engcobo Taxi Association

5) 1 x 15 (Seating)

Gazette Number: CHRIS HANI (20 Oct 2015)

- 7.1.) Proposed List of Routes
- 7.1.1.) Minibus taxi-type service
- 7.1.1.1. Engcobo (Origin), Kokstad (Destination) ecbrcchd238(31005D21009Z10047010)Passengers and their personal effects from Ngcobo join R61 to Umthatha join N2 to Tsolo, Qumbu, Mt'Frere, Mt' Ayliff, Kokstad, Mgababa and return
- 7.1.1.2. Engcobo (Origin), Paarl (Destination) ecbrcchd239(31005D4100GH10047011)From Ngcobo taxi rank join R61 to Tsomo, Cofimvaba, Queenstown, Tarkatad, Cradock, Graafreinet, Arbedeen, Beaufort West, Lynsburg, Toiseriver, Wocester, Paarl and return
- 7.1.1.3. Engcobo (Origin), Cape Town CBD (City of Cape Town) (Destination) ecbrcchd240(31005D4209SS10047012)From Ngcobo taxi rank join R61 to Umthatha via Mqanduli, join N2 to Idutywa, Butterworth, East London, King Williams'town,

Grahamstown, Port Elizabeth, Cape Town and return.

- 7.1.1.4. Engcobo (Origin), Bizana (Destination) ecbrcchd241(31005D31001F10047013)From Ngcobo taxi rank join R61 to Umthatha Lebode, Ngqeleni, Port St Johns, Flagstaff, Bizana and return
- 7.1.1.5. Engcobo (Origin), Pretoria (Destination) ecbrcchd242(31005D1100HM10047014)From Ngcobo taxi rank join N1 to Bloemfontein, Germiston, Johannesburg, Pretoria and return.
- 7.1.1.6. Engcobo (Origin), Pietermaritzburg (PMB/Msunduzi) (Destination) ecbrcchd243(31005D22068T10047015)From Ngcobo taxi rank join R61 to Umthatha join N2 to Umzimkhulu join R56 to Matatiele, Mt'Fletcher, Ixhopo, Richmond, Pietermaritzburg and return
- 7.1.1.7. Engcobo (Origin), Welkom (Via Point 1), Rustenburg (Via Point 2), Klerksdorp (Destination) ecbrcchd244(31005D61009S10047016)From Ngcobo taxi rank join R30 to Welkom, Rusternburg, Klerksdorp and return on the same route
- 7.1.1.8. Engcobo (Origin), Durban Taxi Rank (Destination) ecbrcchd2440(31005D20018410200557)From Engcobo Taxi Rang towards Mqanduli via Idutywa, Port St Johns, Lusikisiki, Flagstaff, Bizana, Port Edward or via Bulwa, Underberg, Bethlehem, Villiers, Standerton or towards Umtata via Tsolo Qumbu, Mount Frere, Mount Ayliff, Kokstad, Umzimkulu, Ixopo, Pietermaritzburg or via Portshepston to Durban and return either way.
- 7.1.1.9. Engcobo (Origin), Cape Town Taxi Rank(Cape Town) (Destination) ecbrcchd2441(31005D4000WB10200558)From Engcobo Taxi Rank via Tsomo, Cofimvaba, Queenstown, take R61 via Tarkastad, Cradock join Graaff-Reinet, Aberdeen, Bloemfontein, Leeu-Gamka, Laingsburg, Toiseriver, Worcester, Paarl take N6 via Cathcart, Stutterheim, King William's Town, East London, Port Alfred, Alexandria, or join R67 via Whittlesea, Fort Beaufort, Grahamstown, join N2 via Port Elizabeth, Humansdorp, Plettenberg bay, Knysna, Wilderness, George, Mosselbay, Riversdale, Heideberg, Swellendam via Montagu or join R72 via Durbanville, Bellville, Milnerton, Kraaifontein, Kuilsriver, Stellenbosch join N2 via Caledon, Campsbay, Grabouw, Somerset west, Strand or join R397 via Molteno, Burgersdorp, Bethuli, Steynsberg, Middleburg or join N9 via Willowmore, Uniondale join N12 via Oudtshoorn, join R62 via Ladysmith, via Ceres, Wellington, Boland area, Khayelitsha, Nyanga, Phillipi, Langa to Cape Town and return either way.
- 7.1.1.1 Engcobo (Origin), JOHANNESBURG PARK CITY MAIN TAXI RANK (Destination) ecbrcchd2442(31005D1001S010200559)From Engcobo via Elliot, Barkly East, Lady Grey, Sterkspruit, Zastron,
 Wepener, Hobhouse, Tweespruit, Verkeerdevlei, join N1 via Lady Brand, Clocolan, Wellington, Senekal, Heilbron,
 Sasolburg, Vereeniging, Natalspruit, Germiston, Voslorus, Daveyton, Witbank or via Indwe, Dordrecht, Jamestown, Aliwal
 North, Rouxville, Smithfield, Redersburg, Bloemfontein, join N1 via Wynburg, Ventersburg, Kroonstad, Pretoria,
 Polokwane, or via Brandfort, Theunissen, Welkom, Virginia, Orkney, Klerksdorp, Ventersdorp, Rustenburg, Northern,
 Thabazimbi, Liphalele, or via Parys, Fochville Carletonville to Johannesburg and return either way
- 7.2.) Current List of Routes
- 7.2.1.) Minibus taxi-type service
- 7.2.1.1. Engcobo (Origin), Welkom (Via Point 1), Rustenburg (Via Point 2), Klerksdorp (Destination) ecbrcchd244(31005D61009S10047016)From Ngcobo taxi rank join R30 to Welkom, Rusternburg, Klerksdorp and return on the same route
- 7.2.1.2. Engcobo (Origin), Pretoria (Destination) ecbrcchd242(31005D1100HM10047014)From Ngcobo taxi rank join N1 to Bloemfontein, Germiston, Johannesburg, Pretoria and return.
- 7.2.1.3. Engcobo (Origin), Pietermaritzburg (PMB/Msunduzi) (Destination) ecbrcchd243(31005D22068T10047015)From Ngcobo taxi rank join R61 to Umthatha join N2 to Umzimkhulu join R56 to Matatiele, Mt'Fletcher, Ixhopo, Richmond, Pietermaritzburg and return
- 7.2.1.4. Engcobo (Origin), Cape Town CBD (City of Cape Town) (Destination) ecbrcchd240(31005D4209SS10047012)From Ngcobo taxi rank join R61 to Umthatha via Mqanduli, join N2 to Idutywa, Butterworth, East London, King Williams'town, Grahamstown, Port Elizabeth, Cape Town and return.
- 7.2.1.5. Engcobo (Origin), Bizana (Destination) ecbrcchd241(31005D31001F10047013)From Ngcobo taxi rank join R61 to Umthatha Lebode, Ngqeleni, Port St Johns, Flagstaff, Bizana and return
- 7.2.1.6. Engcobo (Origin), Kokstad (Destination) ecbrcchd238(31005D21009Z10047010)Passengers and their personal effects from Ngcobo join R61 to Umthatha join N2 to Tsolo, Qumbu, Mt'Frere, Mt' Ayliff, Kokstad, Mgababa and return
- 7.2.1.7. Engcobo (Origin), Paarl (Destination) ecbrcchd239(31005D4100GH10047011)From Ngcobo taxi rank join R61 to Tsomo, Cofimvaba, Queenstown, Tarkatad, Cradock, Graafreinet, Arbedeen, Beaufort West, Lynsburg, Toiseriver, Wocester, Paarl and return

- 1) AOECCHLB11235 2) B MAKHOSINI 8506265601086
- 3) T1328 POLAPARK, 2 ELLIOT, ELLIOT, 5460 Elliot Taxi Association

4) not available New OL 5) 1 x 15 (Seating)

6)

Gazette Number: CHRIS HANI (20 Oct 2015)

- 7.1.) Proposed List of Routes
- 7.1.1.) Minibus taxi-type service
- 7.1.1.1. Elliot (Origin), Cala (Destination) ecbrcchd004(31005431002G00045982)From authorized Elliot Rank, along R396 to Cala Rank and return.
- 7.1.1.2. Elliot (Origin), Ugie (Destination) ecbrcchd005(3100543100L810045983)From authorized Elliot Rank, along R56 to Ugie Rank and return.
- 7.1.1.3. Elliot (Origin), Engcobo (Destination) ecbrcchd006(31005431005D10045984) From authorized Elliot Rank, unmarked road via Cala Pass to Engcobo and return.
- 7.1.1.4. Elliot (Origin), Indwe (Destination) ecbrcchd007(31005431008I10045985)From authorized Elliot Rank, along R56 to Indwe Rank and return.
- 7.1.1.5. Elliot (Origin), Barkly East (Destination) ecbrcchd008(31005431000U10045986)From authorized Elliot Rank, along R58 to Barkly East Rank and return. (May be operated in reverse direction)
- 7.1.1.6. Elliot (Origin), Cape Town CBD (City of Cape Town) (Destination) ecbrcchd009(3100544209SS10045987)From authorized Elliot Rank, along R56 via Molteno to Middelburg, along N9 to N10 turn-off to Hanover, then along N1 via Beaufort West and Laingsburg to authorized Cape Town Rank and return.
- 7.1.1.7. Elliot (Origin), Johannesburg Other (Johannesburg South) (Destination) ecbrcchd010(31005412059J10045988)From authorized Elliot Rank, along R58 via Aliwal North then along N6 through Smithfield, join the N1 and bypass Bloemfontein, along N1 to Kroonstad, along R76 via Orkney to Klerksdorp, along N12 via Potchefstroom to authorized Johannesburg Rank and return.
- 7.1.1.8. Elliot (Origin), Rustenburg (Destination) ecbrcchd249(3100546100IN10048009)From Elliot Taxi rank to Barkley East, Aliwal North, Bloemfontein, Welkom, Klerksdorp, Ventersdorp, Rustenburg and return.
- 7.1.1.9. Elliot (Origin), Cape Town CBD (City of Cape Town) (Destination) ecbrcchd246(3100544209SS10048010)From Elliot Taxi rank to Engcobo, join R61 to Tsomo, Ngqamakwe, join N2 to East London, King William's Town, Grahamstown, Port Elizabeth, Cape Town and return.
- Elliot (Origin), Port Elizabeth (Destination) ecbrcchd248(3100543100NP10048011)From Elliot taxi rank to Queenstown, 7.1.1.1 Fort Beaufort, Grahamstown, Port Elizabeth and return.
- 7.1.1.1 Elliot (Origin), Pietermaritzburg (PMB/Msunduzi) (Destination) ecbrcchd245(31005422068T10048012)From Elliot taxi rank to Ugie, Maclear, Tsolo, Ioin N2 to Durban, Pietermaritzburg and return.
- 7.1.1.1 Elliot (Origin), Cape Town CBD (City of Cape Town) (Destination) ecbrcchd247(3100544209SS10048013)From Elliot to Queenstown, Tarkastad, Cradock, Graaff Reinet, Aberdeen, Beaufort West, Cape Town and return.
- 1) AOECCHLB11236 2) M L Madikizela 6003155978081

3) P O BOX 4, ENGCOBO, ENGCOBO, 5050 United Engcobo Taxi Association

4) LECCHLB16545 Amendment of Route

5) 1 x 15 (Seating)

7.1.) Proposed List of Routes

6)

- 7.1.1.) Minibus taxi-type service
- 7.1.1.1. Engcobo (Origin), Kokstad (Destination) ecbrcchd238(31005D21009Z10047010)Passengers and their personal effects from Ngcobo join R61 to Umthatha join N2 to Tsolo, Qumbu, Mt'Frere, Mt' Ayliff, Kokstad, Mgababa and return
- 7.1.1.2. Engcobo (Origin), Paarl (Destination) ecbrcchd239(31005D4100GH10047011)From Ngcobo taxi rank join R61 to Tsomo, Cofimvaba, Queenstown, Tarkatad, Cradock, Graafreinet, Arbedeen, Beaufort West, Lynsburg, Toiseriver, Wocester, Paarl and return
- 7.1.1.3. Engcobo (Origin), Cape Town CBD (City of Cape Town) (Destination) ecbrcchd240(31005D4209SS10047012)From Ngcobo taxi rank join R61 to Umthatha via Mqanduli, join N2 to Idutywa, Butterworth, East London, King Williams'town, Grahamstown, Port Elizabeth, Cape Town and return.

- 7.1.1.4. Engcobo (Origin), Bizana (Destination) ecbrcchd241(31005D31001F10047013)From Ngcobo taxi rank join R61 to Umthatha Lebode, Ngqeleni, Port St Johns, Flagstaff, Bizana and return
- 7.1.1.5. Engcobo (Origin), Pretoria (Destination) ecbrcchd242(31005D1100HM10047014)From Ngcobo taxi rank join N1 to Bloemfontein, Germiston, Johannesburg, Pretoria and return.
- 7.1.1.6. Engcobo (Origin), Pietermaritzburg (PMB/Msunduzi) (Destination) ecbrcchd243(31005D22068T10047015)From Ngcobo taxi rank join R61 to Umthatha join N2 to Umzimkhulu join R56 to Matatiele, Mt'Fletcher, Ixhopo, Richmond, Pietermaritzburg and return
- 7.1.1.7. Engcobo (Origin), Welkom (Via Point 1), Rustenburg (Via Point 2), Klerksdorp (Destination) ecbrcchd244(31005D61009S10047016)From Ngcobo taxi rank join R30 to Welkom, Rusternburg, Klerksdorp and return on the same route
- 7.1.1.8. Engcobo (Origin), Durban Taxi Rank (Destination) ecbrcchd2440(31005D20018410200557)From Engcobo Taxi Rang towards Mqanduli via Idutywa, Port St Johns, Lusikisiki, Flagstaff, Bizana, Port Edward or via Bulwa, Underberg, Bethlehem, Villiers, Standerton or towards Umtata via Tsolo Qumbu, Mount Frere, Mount Ayliff, Kokstad, Umzimkulu, Ixopo, Pietermaritzburg or via Portshepston to Durban and return either way.
- 7.1.1.9. Engcobo (Origin), Cape Town Taxi Rank(Cape Town) (Destination) ecbrcchd2441(31005D4000WB10200558)From Engcobo Taxi Rank via Tsomo, Cofimvaba, Queenstown, take R61 via Tarkastad, Cradock join Graaff-Reinet, Aberdeen, Bloemfontein, Leeu-Gamka, Laingsburg, Toiseriver, Worcester, Paarl take N6 via Cathcart, Stutterheim, King William's Town, East London, Port Alfred, Alexandria, or join R67 via Whittlesea, Fort Beaufort, Grahamstown, join N2 via Port Elizabeth, Humansdorp, Plettenberg bay, Knysna, Wilderness, George, Mosselbay, Riversdale, Heideberg, Swellendam via Montagu or join R72 via Durbanville, Bellville, Milnerton, Kraaifontein, Kuilsriver, Stellenbosch join N2 via Caledon, Campsbay, Grabouw, Somerset west, Strand or join R397 via Molteno, Burgersdorp, Bethuli, Steynsberg, Middleburg or join N9 via Willowmore, Uniondale join N12 via Oudtshoorn, join R62 via Ladysmith, via Ceres, Wellington, Boland area, Khayelitsha, Nyanga, Phillipi, Langa to Cape Town and return either way.
- 7.1.1.1 Engcobo (Origin), JOHANNESBURG PARK CITY MAIN TAXI RANK (Destination) ecbrcchd2442(31005D1001S010200559)From Engcobo via Elliot, Barkly East, Lady Grey, Sterkspruit, Zastron,
 Wepener, Hobhouse, Tweespruit, Verkeerdevlei, join N1 via Lady Brand, Clocolan, Wellington, Senekal, Heilbron,
 Sasolburg, Vereeniging, Natalspruit, Germiston, Voslorus, Daveyton, Witbank or via Indwe, Dordrecht, Jamestown, Aliwal
 North, Rouxville, Smithfield, Redersburg, Bloemfontein, join N1 via Wynburg, Ventersburg, Kroonstad, Pretoria,
 Polokwane, or via Brandfort, Theunissen, Welkom, Virginia, Orkney, Klerksdorp, Ventersdorp, Rustenburg, Northern,
 Thabazimbi, Liphalele, or via Parys, Fochville Carletonville to Johannesburg and return either way
- 7.2.) Current List of Routes
- 7.2.1.) Minibus taxi-type service
- 7.2.1.1. Engcobo (Origin), Kokstad (Destination) ecbrcchd238(31005D21009Z10047010)Passengers and their personal effects from Ngcobo join R61 to Umthatha join N2 to Tsolo, Qumbu, Mt'Frere, Mt' Ayliff, Kokstad, Mgababa and return
- 7.2.1.2. Engcobo (Origin), Paarl (Destination) ecbrcchd239(31005D4100GH10047011)From Ngcobo taxi rank join R61 to Tsomo, Cofimvaba, Queenstown, Tarkatad, Cradock, Graafreinet, Arbedeen, Beaufort West, Lynsburg, Toiseriver, Wocester, Paarl and return
- 7.2.1.3. Engcobo (Origin), Cape Town CBD (City of Cape Town) (Destination) ecbrcchd240(31005D4209SS10047012)From Ngcobo taxi rank join R61 to Umthatha via Mqanduli, join N2 to Idutywa, Butterworth, East London, King Williams'town, Grahamstown, Port Elizabeth, Cape Town and return.
- 7.2.1.4. Engcobo (Origin), Bizana (Destination) ecbrcchd241(31005D31001F10047013)From Ngcobo taxi rank join R61 to Umthatha Lebode, Ngqeleni, Port St Johns, Flagstaff, Bizana and return
- 7.2.1.5. Engcobo (Origin), Pretoria (Destination) ecbrcchd242(31005D1100HM10047014)From Ngcobo taxi rank join N1 to Bloemfontein, Germiston, Johannesburg, Pretoria and return.
- 7.2.1.6. Engcobo (Origin), Pietermaritzburg (PMB/Msunduzi) (Destination) ecbrcchd243(31005D22068T10047015)From Ngcobo taxi rank join R61 to Umthatha join N2 to Umzimkhulu join R56 to Matatiele, Mt'Fletcher, Ixhopo, Richmond, Pietermaritzburg and return
- 7.2.1.7. Engcobo (Origin), Welkom (Via Point 1), Rustenburg (Via Point 2), Klerksdorp (Destination) ecbrcchd244(31005D61009S10047016)From Ngcobo taxi rank join R30 to Welkom, Rusternburg, Klerksdorp and return on the same route

6709245373089

Uncedo Service Taxi Association

4) not available

New OL

5) 1 x 15 (Seating)

Gazette Number: CHRIS HANI (20 Oct 2015)

- 7.1.) Proposed List of Routes
- 7.1.1.) Minibus taxi-type service
- 7.1.1.1. Cradock (Origin), Steynsburg (Destination) ecbrcwd070(31003H3100K310045427)From Eluxolweni Str taxi rank join the R390 to Hofmeyr, opposite the Post Office, Main Str (pick up & drop off) proceed to Niel Str taxi rank, Steynsburg (pick up & drop off) and ruturn via the same route.
- 7.1.1.2. Cradock (Origin), Somerset East (Destination) ecbrcwd071(31003H3100JI10045428)From Eluxolweni Str taxi rank onto N10 to Cookhouse taxi rank (pick up & drop off) onto R63 to Charles Str taxi rank, Somerset East (pick up & drop off) and return via the same route.
- 7.1.1.3. Cradock (Origin), George (Destination) ecbrcwd072(31003H41006410045429)From Eluxolweni Str taxi rank into Eluxolweni Str onto N10 join R61 to Goedhals Square taxi rank, Graaff-Reinet (pick up & drop off), join N9 pass Aberdeen, Willowmore, Uniondale to Uncedo taxi rank at Cradock Str, George (pick up & drop off) and return via the same route.
- 7.1.1.4. Cradock (Origin), Khayelitsha (Khayelitsha) (Destination) ecbrcwd073(31003H4200P910045430)From Eluxolweni Str taxi rank into Eluxolweni Str onto N10 join R61 to Goedhals Square taxi rank, Graaff-Reinet (pick up & drop off), join N9 pass Aberdeen, proceed via Beaufort West, join the N1 via Laingsburg, Worcester, to Trek taxi rank, Khayelitsha, Cape Town (pick up & drop off) and return via the same route.
- 7.1.1.5. Cradock (Origin), Graaff-Reinet (Destination) ecbrcwd069(31003H31006B10045426)From Eluxolweni Str taxi rank, into Eluxolweni Str onto N10 and join R32 pass Baroda and Fish River to Middelburg, opposite Post Office (pick up & drop off) U-turn and onto the R32 to Goedhals Square taxi rank, Graaff-Reinet (pick up & drop off) and return via the same
- 7.1.1.6. Cradock (Origin), Port Elizabeth (Destination) ecbrcwd068(31003H3100NP10045425)From Eluxolweni Str taxi rank, into Eluxolweni Str onto N10, pass Cookhouse, Middleton, Paterson then join N2 pass Motherwell to Njoli Square taxi rank, Kwazakhele, Port Elizabeth (pick up & drop off) and return via the same route.
 - Or From Eluxolweni Str taxi rank, into Eluxolweni Str onto N10, pass Cookhouse, Middleton, Paterson then join N2 onto M4 into Strand Str to Norwich taxi rank, Port Elizabeth (pick up & drop off) and return via the same route.
- 7.1.1.7. Cradock (Origin), Siwalala Taxi Rank (Destination) ecbrcwd067(31003H30014I10045424)From Eluxolweni Str taxi rank, into Eluxolweni Str onto N10 then onto R61 via Tarkastad, Queenstown, Cofimvaba, Tsomo, Ngqamakwe onto N2 via Idutywa to Madeira taxi rank, Umtata (pick up & drop off) and return via the same route.
- 7.1.1.8. Cradock (Origin), East London Taxi Rank (Destination) ecbrcwd066(31003H30012M10045423)From Eluxolweni Str taxi rank into Eluxolweni str onto N10 then onto R63 via Bedford, Adelaide, Fort Beaufort, Alice, Middledrift proceed to Dimbaza Shopping Centre (pick Up & drop off) proceed to Uncedo taxi rank in Buffalo Str. King William's Town (pick up & drop off) and proceed to Uncedo taxi rank in Buffalo Str , East London (pick up & drop off) and return via the same
- 7.1.1.9. Cradock (Origin), Queenstown (Destination) ecbrcwd065(31003H3100HT10045369)From Eluxolweni Str taxi rank into Eluxolweni str onto N1 turn onto R61 via Main Str, Tarka Garage, Tarkastad (pick up & drop off) proceed to Komani Str taxi rank, Queenstown (pick up & drop off) and return via the same route.
- 7.1.1.1 Cradock (Origin), Cradock (Destination) ecbrcwd064(31003H31003H00045368)From Beeren Str taxi rank into Church Str into Stockenstroom Str into Hospital Str (N1, Port Elizabeth Rd) onto R61 (Qeenstown Rd) into Main Str, Michausdal into Kudu Str into Steenbok Str into Sharon Str into Bantom Str over to Eluxolweni Str into Ernest Tali Rd and U-turn straight up Ernest Tali Str into Ntenetyana Str into Sikulu Str, U-turn at the junction of Sikulu Str straight back to Sikulu Str into Ntenetyana Str into Kwezi Str into Siyabulela Str into Sikula Str into Stockenstroom Str into Market Str into Adderley Str into Victoria Str up to Beeren Str taxi rank.
- 7.1.1.1 Cradock (Origin), Cradock (Destination) ecbrcwd063(31003H31003H00045367)From Sikulu and Eluxolweni junction into Sikulu Str, into Ntenetyana Str into Ernest Tali Str into Eluxolweni Str into Bantom Str, Michausdal; turn into Main Str onto R61 road; turn into Hospital Str into Voortrekker rd into Adderley Str into Victoria Str into Beeren Str taxi rank and return via the same route.

1) AOECCHLB11239 2) LS Ngqakase 6007016033085 5

3) P.O. BOX 774, LADY FRERE, LADY FRERE, 5410 Lady Frere Taxi Association 5) 1 x 15 (Seating)

4) not available New OL

6)

Gazette Number: CHRIS HANI (20 Oct 2015)

- 7.1.) Proposed List of Routes
- 7.1.1.) Minibus taxi-type service
- 7.1.1.1. Lady Frere (Origin), Askeaton (Emalahleni Rural) (Destination) ecbrcchd046(3100BC320AGP00046024)From authorized Lady Frere Rank, along R396 to Mkapusi, Driver's Drift and Askeaton and return.
- 7.1.1.2. Lady Frere (Origin), Bolotwa (Destination) ecbrcchd047(3100BC3100NY10046025)From authorized Lady Frere Rank, along R396, join unmarked gravel road to Bolotwa and return.
- 7.1.1.3. Lady Frere (Origin), Indwe (Destination) ecbrcchd048(3100BC31008I00046026)From authorized Lady Frere Rank, along R396, join secondary road to Indwe Rank and return.
- 7.1.1.4. Lady Frere (Origin), Cofimvaba (Destination) ecbrcchd049(3100BC31003910046027)From authorized Lady Frere Rank, along R396, join unmarked gravel road, join R61 to Cofimvaba Rank and return.
- 7.1.1.5. Lady Frere (Origin), Queenstown (Destination) ecbrcchd050(3100BC3100HT10046028)From authorized Lady Frere Rank, along R396 to authorized Queenstown Rank and return.
- 7.1.1.6. Lady Frere (Origin), King Williams Town (Destination) ecbrcchd051(3100BC31009P10046029)From authorized Lady Frere Rank, along R396 to Queenstown, along N6 to Stutterheim, along R346 to authorized King Williams Town Rank and return.
- 7.1.1.7. Lady Frere (Origin), East London (Destination) ecbrcchd052(3100BC31004U10046030)From authorized Lady Frere Rank, along R396 to Queenstown, along N6, join Northeast Expressway to authorized East London Rank and return.
- 7.1.1.8. Lady Frere (Origin), Cala (Destination) ecbrcchd053(3100BC31002G10046031)From authorized Lady Frere Rank, along R396 to Cala Rank and return.
- 7.1.1.9. Lady Frere (Origin), Umtata (Destination) ecbrcchd054(3100BC3100LI10046032)From authorized Lady Frere Rank, along R396, join unmarked gravel road to R61 via Cofimvaba to authorized Umtata Rank and return.
- 7.1.1.1 Lady Frere (Origin), Sterkspruit (Destination) ecbrcchd055(3100BC3100K110046033)From authorized Lady Frere Rank, along R396 to Elliot, along R58 via Barkly East, join R392 to authorized Sterkspruit Rank and return.
- 7.1.1.1 Lady Frere (Origin), Port Elizabeth (Destination) ecbrcchd056(3100BC3100NP10046034)From authorized Lady Frere Rank, along R396 to Queenstown, along N6 via Stutterheim, join R346 to King Williams Town, along N2 via Grahamstown to authorized Port Elizabeth Rank and return.
- 7.1.1.1 Lady Frere (Origin), George (Destination) ecbrcchd057(3100BC41006410046035)From authorized Lady Frere Rank, along R396 to Queenstown, along N6 via Stutterheim, join R346 to King Williams Town, along N2 via Grahamstown, Port Elizabeth and Knysna to authorized George Rank and return.
- 7.1.1.1 Lady Frere (Origin), Mosselbay (Destination) ecbrcchd058(3100BC4100EE10046036)From authorized Lady Frere Rank, along R396 to Queenstown, along N6 via Stutterheim, join R346 to King Williams Town, along N2 via Port Elizabeth and George to authorized Mosselbay Rank and return.
- 7.1.1.1 Lady Frere (Origin), Paarl (Destination) ecbrcchd059(3100BC4100GH10046037)From authorized Lady Frere Rank, along R396 to Queenstown, along R61 via Cradock, join N9 to Aberdeen, along R61 to Beaufort West, along N1 via Laingsburg to authorized Paarl Rank and return.
- 7.1.1.1 Lady Frere (Origin), Cape Town CBD (City of Cape Town) (Destination) ecbrcchd060(3100BC4209SS10046038)From authorized Lady Frere Rank, along R396 to Queenstown, along N6 via Stutterheim, join R346 to King Williams Town, along N2 via Port Elizabeth, Mosselbay and Somerset West to authorized Cape Town Rank and return.
- 7.1.1.1 Lady Frere (Origin), Cape Town CBD (City of Cape Town) (Destination) ecbrcchd061(3100BC4209SS10046039)From authorized Lady Frere Rank, along R396 to Queenstown, along R61 via Cradock, join N9 to Aberdeen, along R61 to Beaufort West, along N1 via Laingsburg and Paarl to authorized Cape Town Rank and return.
- 7.1.1.1 Lady Frere (Origin), Welkom (Destination) ecbrcchd062(3100BC7100MF10046040)From authorized Lady Frere Rank, along R396 to Elliot, along R58 via Barkley East to Aliwal North, along N6 to Bloemfontein, along R30 via Theunissen to authorized Welkom Rank and return.
- 7.1.1.1 Lady Frere (Origin), Johannesburg Other (Johannesburg South) (Destination) ecbrcchd063(3100BC12059J10046041)From authorized Lady Frere Rank, along R396 to Elliot, along R58 via Barkley
 East to Aliwal North, along N6, join N1 bypassing Bloemfontein via Kroonstad and Vanderbijlpark to authorized
 Johannesburg Rank and return.
- 7.1.1.1 Lady Frere (Origin), Johannesburg Other (Johannesburg South) (Destination) -

ecbrcchd064(3100BC12059J10046042)From authorized Lady Frere Rank, along R396 to Elliot, along R58 via Barkley East to Aliwal North, along N6 to Bloemfontein, along R30 via Theunissen and Orkney to Klerksdorp, along N12 via Potchefstroom to authorized Johannesburg Rank and return.

- 7.1.1.2 Lady Frere (Origin), Durban Metro (Destination) ecbrcchd065(3100BC21004R10046043)From authorized Lady Frere Rank, along unmarked gravel road, along R61 via Cofimvaba to Umtata, along N2 via Port Shepstone to authorized Durban Rank and return.
- 7.1.1.2 Lady Frere (Origin), Musina Rural (Destination) ecbrcchd0650(3100BC5100EP10199027)From Lady Frere Taxi Rank join R396 via Queenstown, join N6 via Jamestown, Aliwal North, Rouxville, Smithfield, Reddersburg, Bloemfontein, or join N8 via Kimberley, join N1 via Ventersburg, Kroonstad, or join R26 via Zastron, Wepener, join R702 vis Dewetsdorp, or join R26 via Hobhouse, Tweespruit, join R707 via Senekal, Petrustein, Helbron, Vereeniging, Meyerton, Alberton, Germiston, Boksburg, Benoni, Brakpan, Springs, Kempton Park, Tembisa, Sandton, Randburg, Krugersdorp, Randfontein, Johannesburg, Soweto, Westonaria, Carletonville, Rustenburg, or join R30 via Virginia, Welkom, Odendaalrus, Bothaville, Orkney, Stilfontein, Kleksdorp, Potchestroom, Sasolburg, Sebokeng, Vandebilpark, Lichtenburg, Swartruggens, Pretoria, or join R26 via Hobhouse, Lady Brand, Ficksburg, Fourisburg, Bethlehem, Harrismith, Vrede, Standerton, Ermelo, join N17 via Bethal, Secunda, Middelburg, join N4 via Komatipoort, or join R392 via Dordrecht, Indwe, Cala, join R56 via Elliot, Ugie, Maclear, Mount Fletcher, Matatiele, Kokstad, or join R61 via Cofimvaba, Engcobo, or join R409 via Tsomo, join N2 via Butterworth, Idutywa, Umtata, Tsolo, Qumbu, Kokstad, join R56 via Umzimkulu, Harding, Port Shepstone, Richmond, Durban, Richards Bay, Howick, Escourt, Ladysmith, or via Marikana, Britz, Garankuwa, Mabopane, Themba, Warmbath, Madimolle, Polokwane, Mokopane to Musina and return either way
- 7.1.1.2 Lady Frere Taxi Rank (Origin), Cape Town Taxi Rank(Cape Town) (Destination) ecbrcchd0651(30014K4000WB10199034)From Lady Frere Taxi Rank join R396 via Queenstown, join R61 via Tarkastad, Cradock, join N9 via GraafF-Reinet, Aberdeen, or join N6 via Cartcath, Stuttereim, King William's Town, Bisho, East London, join R72 via Port Alfred, Alexandria, or join R61 via Beafort West, join N1 via Lainsburg, Worcester, Wellington, Paarl, Durbanville, Bellville, Milnerton, Kraaifontein, Kuilsriver, Stellenbosch, or join R67 via Whittlesea, Fort Beaufort, Grahamstown, join N2 via Port Elizabeth, Humansdorp, Plettenberg Bay, Knysna, Wilderness, George, Mosselbay, Riversdale, Heidelberg, Swellendam, join R60 via Montagu, or join R318 via Ashton, Villiersdorp, join N2 via Caledon, Cansbaai, Hermanus, Grabouw, Somerset West, Strand, or join R397 via Molteno, Burgersdorp, Bethulie, join R56 via Stynsburg, Middelburg, Hanover, De Aar, Britstown, Upington, Springbok, Malmersbury, Houtbay, Simonstown, or join N9 via Arbedeen, Willowmore, Uniondale, join N12 via Oudshoorn, join R62 via Ladysmith or via Ceres, Wellington, Boland Areas, Khayelitsha, Nyanga, Phillipi, Langa to Cape Town and return either way.
- 7.1.1.2 Lady Frere AA (Lady Frere) (Origin), Lady Frere Taxi Rank (Destination) ecbrcchd0652(3201IO30014K00199035)From Percy, Trust, Hala No. 1 Hala No. 2 or join Secondary Road towards Indwe or unmarked gravel road via Maqashu, Ezingqolweni, Lower Ndonga, Seplan, Lubisi, Askeaton, or from Ngcuka, Ngqoko, Bengu, Lanti, Mbinzana, Luqolo, Rwantsana, Tshatshu, Nkolonga, Sikhwanqeni, Nqiningana, Bolotwa, Mpotulo, Xonxa, Kundulu, Gqebenya, Matyantya, Macibini, Mckaysnek, Dubeni, Mtsheko, or from Cacadu, Mount Arthur, Makapusi, Jojweni, Vaalbank, Zingquthu, Swartwater, Qoqodala, Tsembeyi, Buffeldorrens, Mgqukhwebe, Bankies, Mhlanga, Macubeni, Guba, Maqubela, Greyspan, Cumakala, Ngqanda to Lady Frere and return either way.
- 1) AOECCHLB11240 2) SINDISWA PHEPHANI 52072907010813) 1675 DALIWE LOCATION, CATHCART, CATHCART, 4 5310 QUEENSTOWN UNCEDO TAXI ASSOCIATION
- 4) not available New OL

6) Gazette Number: CHRIS HANI (20 Oct 2015)

- 7.1.) Proposed List of Routes
- 7.1.1.) Minibus taxi-type service
- 7.1.1.1. Queenstown (Origin), Queenstown (Destination) ecbrcchd108(3100HT3100HT00046119)From authorized Queenstown Rank, along Victoria Road to Mlungisi and return.

5) 1 x 15 (Seating)

- 7.1.1.2. Queenstown (Origin), Ilinge (Queenstown) (Destination) ecbrcchd109(3100HT320AGM00046120)From authorized Queenstown rank, along N6 to Lessyton, Ezibeleni and Ilinge and return.
- 7.1.1.3. Queenstown (Origin), Thornhill (Tsolwana Rural) (Destination) ecbrcchd110(3100HT3200IJ10046121)From authorized Queenstown Rank, along R61 to Thornhill Rank and return.
- 7.1.1.4. Queenstown (Origin), Whittlesea/Sada (Destination) ecbrcchd111(3100HT3100MO00046122)From authorized Queenstown Rank, along N6, join R67 to authorized Whittlesea Rank and return.
- 7.1.1.5. Queenstown (Origin), Cofimvaba (Destination) ecbrcchd112(3100HT31003910046123)From authorized Queenstown Rank, along N6, join R61 to Cofimvaba Rank and return.
- 7.1.1.6. Queenstown (Origin), Butterworth (Destination) ecbrcchd113(3100HT31002F10046124)From authorized Queenstown Rank, along N6, along R61, join Tsomo Raod via Nqamakwe to Ndabakazi junction, join N2 to authorized Butterworth Rank and return.

- 7.1.1.7. Queenstown (Origin), Tarkastad (Destination) ecbrcchd114(3100HT3100KJ10046125)From authorized Queenstown Rank, along R61 to Tarkastad and return.
- 7.1.1.8. Queenstown (Origin), Cradock (Destination) ecbrcchd115(3100HT31003H10046126)From authorized Queenstown Rank, along R61 via Tarkastad to Cradock and return.
- 7.1.1.9. Queenstown (Origin), King Williams Town (Destination) ecbrcchd116(3100HT31009P10046127)From authorized Queenstown Rank, along N6 to Stutterheim, join R346 to authorized King Williams Town Rank and return.
- 7.1.1.1 Queenstown (Origin), Mdantsane (East London) (Destination) ecbrcchd117(3100HT3204IW10046128)From authorized Queenstown Rank, along N6 to Stutterheim, join R346 to King Williams Town, along N2 to authorized Mdantsane Rank and return
- 7.1.1.1 Queenstown (Origin), East London (Destination) ecbrcchd118(3100HT31004U10046129)From authorized Queenstown Rank, along N6 via Stutterheim, join Northeast Expressway, along Fitzpatrick Road to authorized East London Rank and return
- 7.1.1.1 Queenstown (Origin), Lady Frere (Destination) ecbrcchd119(3100HT3100BC10046130)From authorized Queenstown Rank, along N6, join R396 to authorized Lady Frere Rank and return.
- 7.1.1.1 Queenstown (Origin), Dordrecht (Destination) ecbrcchd120(3100HT31004H10046131)From authorized Queenstown Rank, along R392 to authorized Dordrecht Rank and return.
- 7.1.1.1 Queenstown (Origin), Sterkstroom (Destination) ecbrcchd121(3100HT3100K210046132)From authorized Queenstown Rank, along N6, join R56 to authorized Sterkstroom Rank and return.
- 7.1.1.1 Queenstown (Origin), Steynsburg (Destination) ecbrcchd122(3100HT3100K310046133)From authorized Queenstown Rank, along N6, join R56 via Molteno to authorized Steynsburg Rank and return.
- 7.1.1.1 Queenstown (Origin), Burgersdorp (Destination) ecbrcchd123(3100HT31002C10046134)From authorized Queenstown Rank, along N6, join R56 to Molteno, along R397 to authorized Burgersdorp Rank and return.
- 7.1.1.1 Queenstown (Origin), Port Elizabeth (Destination) ecbrcchd124(3100HT3100NP10046135)From authorized Queenstown Rank, along N6 to R61, along R61 to R67, along R67 via Whittlesea, join N2 via Grahamstown to authorized Port Elizabeth Rank and return.
- 7.1.1.1 Queenstown (Origin), George (Destination) ecbrcchd125(3100HT41006410046136)From authorized Queenstown Rank, along N6 to R61, along R61 to R67, along R67 via Whittlesea, join N2 via Grahamstown, Port Elizabeth and Knysna to authorized George Rank and return.
- 7.1.1.1 Queenstown (Origin), George (Destination) ecbrcchd126(3100HT41006410046137)From authorized Queenstown Rank, along N6, along R61 via Cradock, join N9, along N9 via Graaff Reinet and Uniondale, join N12, along N12 to authorized George Rank and return.
- 7.1.1.2 Queenstown (Origin), Mosselbay (Destination) ecbrcchd127(3100HT4100EE10046139)From authorized Queenstown Rank, along N6 to R61, along R61 to R67, along R67 via Whittlesea, join N2 via Grahamstown, Port Elizabeth and George to authorized Mosselbay Rank and return.
- 7.1.1.2 Queenstown (Origin), Mosselbay (Destination) ecbrcchd128(3100HT4100EE10046140)From authorized Queenstown Rank, along N6, along R61 via Cradock, join N9, along N9 via Graaff Reinet and Uniondale, join N12, along N12 to George, along N2 to authorized Mosselbay Rank and return.
- 7.1.1.2 Queenstown (Origin), Cape Town CBD (City of Cape Town) (Destination) ecbrcchd129(3100HT4209SS10046141)From authorized Queenstown Rank, along N6, join R61, join R67 via Whittlesea, join N2 via Grahamstown and Somerset West to authorized Cape Town Rank and return.
- 7.1.1.2 Queenstown (Origin), Cape Town CBD (City of Cape Town) (Destination) ecbrcchd130(3100HT4209SS10046142)From authorized Queenstown Rank, along N6, join R61 via Cradock, join N9 via Graaff-Reinet and Uniondale, join N12 to Geoge, along N2 via Mossel Bay and Somerset West to authorized Cape Town Rank and return.
- 7.1.1.2 Queenstown (Origin), Cape Town CBD (City of Cape Town) (Destination) ecbrcchd131(3100HT4209SS10046143)From authorized Queenstown Rank, along N6, join R61 via Cradock, join N9 to Aberdeen, along R61 to Beaufort West, along N1 via Laingsburg and Paarl to authorized Cape Town Rank and return.
- 7.1.1.2 Queenstown (Origin), Sterkspruit (Destination) ecbrcchd132(3100HT3100K110046144)From authorized Queenstown Rank, along N6 via Jamestown to Aliwal North, along R58, along R392 via Herschel to authorized Sterkspruit Rank and return.

- 7.1.1.2 Queenstown (Origin), Welkom (Destination) ecbrcchd133(3100HT7100MF10046145)From authorized Queenstown Rank, along N6 via Aliwal North to Bloemfontein, along R30 via Theunissen to authorized Welkom Rank and return.
- 7.1.1.2 Queenstown (Origin), Johannesburg Other (Johannesburg South) (Destination) ecbrcchd134(3100HT12059J10046147)From authorized Queenstown Rank, along N6 via Aliwal North and Smithfield, join the N1 and bypass Bloemfontein, along N1 via Kroonstad and the Kroonval Toll Gate to authorized Johannesburg Rank and return.
- 7.1.1.2 Queenstown (Origin), Johannesburg Other (Johannesburg South) (Destination) ecbrcchd135(3100HT12059J10046148)From authorized Queenstown Rank, along N6 via Aliwal North to Bloemfontein, along R30 via Theunissen and Orkney to Klerksdorp, along N12 via Potchefstroom to authorized Johannesburg Rank and return.
- 7.1.1.2 Queenstown (Origin), Umtata (Destination) ecbrcchd136(3100HT3100LI10046149)From authorized Queenstown Rank, along N6, along R61, join Tsomo Raod via Nqamakwe to Ndabakazi junction, join N2, join Tsomo Raod via Nqamakwe to Ndabakazi junction, join N2 via Butterworth to authorized Umtata Rank and return.
- 7.1.1.3 Queenstown (Origin), Umtata (Destination) ecbrcchd137(3100HT3100LI10046150)From authorized Queenstown Rank, along N6, along R61 via Cofimvaba and Engcobo to authorized Umtata Rank and return.
- 7.1.1.3 Queenstown (Origin), Durban CBD (Durban Metro) (Destination) ecbrcchd138(3100HT2206LS10046151)From authorized Queenstown Rank, along N6, along R61 via Cofimvaba to Umtata, along N2 via Qumbu and Mount Frere, bypassing Kokstad, along R56 via Umzimkulu and Pietermaritzburg, along N3 to authorized Durban Rank and return.
- 1) AOECCHLB11240 2) SITHEMBELE NKELE 5508055180084 3) P O BOX 4, ENGCOBO, ENGCOBO, 5050 United Engcobo Taxi Association
- 4) LECCHLB22972 Amendment of Route
-) Gazette Number: CHRIS HANI (20 Oct 2015)
- 7.1.) Proposed List of Routes
- 7.1.1.) Minibus taxi-type service
- 7.1.1.1. Engcobo (Origin), Kokstad (Destination) ecbrcchd238(31005D21009Z10047010)Passengers and their personal effects from Ngcobo join R61 to Umthatha join N2 to Tsolo, Qumbu, Mt'Frere, Mt' Ayliff, Kokstad, Mgababa and return

5) 1 x 15 (Seating)

- 7.1.1.2. Engcobo (Origin), Bizana (Destination) ecbrcchd241(31005D31001F10047013)From Ngcobo taxi rank join R61 to Umthatha Lebode, Ngqeleni, Port St Johns, Flagstaff, Bizana and return
- 7.1.1.3. Engcobo (Origin), Pretoria (Destination) ecbrcchd242(31005D1100HM10047014)From Ngcobo taxi rank join N1 to Bloemfontein, Germiston, Johannesburg, Pretoria and return.
- 7.1.1.4. Engcobo (Origin), Pietermaritzburg (PMB/Msunduzi) (Destination) ecbrcchd243(31005D22068T10047015)From Ngcobo taxi rank join R61 to Umthatha join N2 to Umzimkhulu join R56 to Matatiele, Mt'Fletcher, Ixhopo, Richmond, Pietermaritzburg and return
- 7.1.1.5. Engcobo (Origin), Paarl (Destination) ecbrcchd239(31005D4100GH10047011)From Ngcobo taxi rank join R61 to Tsomo, Cofimvaba, Queenstown, Tarkatad, Cradock, Graafreinet, Arbedeen, Beaufort West, Lynsburg, Toiseriver, Wocester, Paarl and return
- 7.1.1.6. Engcobo (Origin), Cape Town CBD (City of Cape Town) (Destination) ecbrcchd240(31005D4209SS10047012)From Ngcobo taxi rank join R61 to Umthatha via Mqanduli, join N2 to Idutywa, Butterworth, East London, King Williams'town, Grahamstown, Port Elizabeth, Cape Town and return.
- 7.1.1.7. Engcobo (Origin), Welkom (Via Point 1), Rustenburg (Via Point 2), Klerksdorp (Destination) ecbrcchd244(31005D61009S10047016)From Ngcobo taxi rank join R30 to Welkom, Rusternburg, Klerksdorp and return on the same route
- 7.1.1.8. Engcobo (Origin), Durban Taxi Rank (Destination) ecbrcchd2440(31005D20018410200557)From Engcobo Taxi Rang towards Mqanduli via Idutywa, Port St Johns, Lusikisiki, Flagstaff, Bizana, Port Edward or via Bulwa, Underberg, Bethlehem, Villiers, Standerton or towards Umtata via Tsolo Qumbu, Mount Frere, Mount Ayliff, Kokstad, Umzimkulu, Ixopo, Pietermaritzburg or via Portshepston to Durban and return either way.
- 7.1.1.9. Engcobo (Origin), Cape Town Taxi Rank(Cape Town) (Destination) ecbrcchd2441(31005D4000WB10200558)From Engcobo Taxi Rank via Tsomo, Cofimvaba, Queenstown, take R61 via Tarkastad, Cradock join Graaff-Reinet, Aberdeen, Bloemfontein, Leeu-Gamka, Laingsburg, Toiseriver, Worcester, Paarl take N6 via Cathcart, Stutterheim, King William's Town, East London, Port Alfred, Alexandria, or join R67 via Whittlesea, Fort Beaufort, Grahamstown, join N2 via Port Elizabeth, Humansdorp, Plettenberg bay, Knysna, Wilderness, George, Mosselbay, Riversdale, Heideberg, Swellendam

via Montagu or join R72 via Durbanville, Bellville, Milnerton, Kraaifontein, Kuilsriver, Stellenbosch join N2 via Caledon, Campsbay, Grabouw, Somerset west, Strand or join R397 via Molteno, Burgersdorp, Bethuli, Steynsberg, Middleburg or join N9 via Willowmore, Uniondale join N12 via Oudtshoorn, join R62 via Ladysmith, via Ceres, Wellington, Boland area, Khayelitsha, Nyanga, Phillipi, Langa to Cape Town and return either way.

7.1.1.1 Engcobo (Origin), JOHANNESBURG PARK CITY MAIN TAXI RANK (Destination) ecbrcchd2442(31005D1001S010200559)From Engcobo via Elliot, Barkly East, Lady Grey, Sterkspruit, Zastron, Wepener, Hobhouse, Tweespruit, Verkeerdevlei, join N1 via Lady Brand, Clocolan, Wellington, Senekal, Heilbron, Sasolburg, Vereeniging, Natalspruit, Germiston, Voslorus, Daveyton, Witbank or via Indwe, Dordrecht, Jamestown, Aliwal North, Rouxville, Smithfield, Redersburg, Bloemfontein, join N1 via Wynburg, Ventersburg, Kroonstad, Pretoria, Polokwane, or via Brandfort, Theunissen, Welkom, Virginia, Orkney, Klerksdorp, Ventersdorp, Rustenburg, Northern, Thabazimbi, Liphalele, or via Parys, Fochville Carletonville to Johannesburg and return either way

7.2.) Current List of Routes

- 7.2.1.) Minibus taxi-type service
- 7.2.1.1. Engcobo (Origin), Kokstad (Destination) ecbrcchd238(31005D21009Z10047010)Passengers and their personal effects from Ngcobo join R61 to Umthatha join N2 to Tsolo, Qumbu, Mt'Frere, Mt' Ayliff, Kokstad, Mgababa and return
- 7.2.1.2. Engcobo (Origin), Bizana (Destination) ecbrcchd241(31005D31001F10047013)From Ngcobo taxi rank join R61 to Umthatha Lebode, Ngqeleni, Port St Johns, Flagstaff, Bizana and return
- 7.2.1.3. Engcobo (Origin), Pietermaritzburg (PMB/Msunduzi) (Destination) ecbrcchd243(31005D22068T10047015)From Ngcobo taxi rank join R61 to Umthatha join N2 to Umzimkhulu join R56 to Matatiele, Mt'Fletcher, Ixhopo, Richmond, Pietermaritzburg and return
- 7.2.1.4. Engcobo (Origin), Pretoria (Destination) ecbrcchd242(31005D1100HM10047014)From Ngcobo taxi rank join N1 to Bloemfontein, Germiston, Johannesburg, Pretoria and return.

1) AOECCHLB11249 2) LS Ngqakase 6007016033085

4) not available

6)

New OL

3) P.O. BOX 774, LADY FRERE, LADY FRERE, 5410 Lady Frere Taxi Association

5) 1 x 21 (Seating)

Gazette Number: CHRIS HANI (20 Oct 2015)

- 7.1.) Proposed List of Routes
- 7.1.1.) Minibus taxi-type service
- 7.1.1.1. Lady Frere (Origin), Askeaton (Emalahleni Rural) (Destination) ecbrcchd046(3100BC320AGP00046024)From authorized Lady Frere Rank, along R396 to Mkapusi, Driver's Drift and Askeaton and return.
- 7.1.1.2. Lady Frere (Origin), Bolotwa (Destination) ecbrcchd047(3100BC3100NY10046025)From authorized Lady Frere Rank, along R396, join unmarked gravel road to Bolotwa and return.
- 7.1.1.3. Lady Frere (Origin), Indwe (Destination) ecbrcchd048(3100BC31008I00046026)From authorized Lady Frere Rank, along R396, join secondary road to Indwe Rank and return.
- 7.1.1.4. Lady Frere (Origin), Cofimvaba (Destination) ecbrcchd049(3100BC31003910046027)From authorized Lady Frere Rank, along R396, join unmarked gravel road, join R61 to Cofimvaba Rank and return.
- 7.1.1.5. Lady Frere (Origin), Queenstown (Destination) ecbrcchd050(3100BC3100HT10046028)From authorized Lady Frere Rank, along R396 to authorized Queenstown Rank and return.
- 7.1.1.6. Lady Frere (Origin), King Williams Town (Destination) ecbrcchd051(3100BC31009P10046029)From authorized Lady Frere Rank, along R396 to Queenstown, along N6 to Stutterheim, along R346 to authorized King Williams Town Rank and return
- 7.1.1.7. Lady Frere (Origin), East London (Destination) ecbrcchd052(3100BC31004U10046030)From authorized Lady Frere Rank, along R396 to Queenstown, along N6, join Northeast Expressway to authorized East London Rank and return.
- 7.1.1.8. Lady Frere (Origin), Cala (Destination) ecbrcchd053(3100BC31002G10046031)From authorized Lady Frere Rank, along R396 to Cala Rank and return.
- 7.1.1.9. Lady Frere (Origin), Umtata (Destination) ecbrcchd054(3100BC3100LI10046032)From authorized Lady Frere Rank, along R396, join unmarked gravel road to R61 via Cofimvaba to authorized Umtata Rank and return.
- 7.1.1.1 Lady Frere (Origin), Sterkspruit (Destination) ecbrcchd055(3100BC3100K110046033)From authorized Lady Frere

- Rank, along R396 to Elliot, along R58 via Barkly East, join R392 to authorized Sterkspruit Rank and return.
- 7.1.1.1 Lady Frere (Origin), Port Elizabeth (Destination) ecbrcchd056(3100BC3100NP10046034)From authorized Lady Frere Rank, along R396 to Queenstown, along N6 via Stutterheim, join R346 to King Williams Town, along N2 via Grahamstown to authorized Port Elizabeth Rank and return.
- 7.1.1.1 Lady Frere (Origin), George (Destination) ecbrcchd057(3100BC41006410046035)From authorized Lady Frere Rank, along R396 to Queenstown, along N6 via Stutterheim, join R346 to King Williams Town, along N2 via Grahamstown, Port Elizabeth and Knysna to authorized George Rank and return.
- 7.1.1.1 Lady Frere (Origin), Mosselbay (Destination) ecbrcchd058(3100BC4100EE10046036)From authorized Lady Frere Rank, along R396 to Queenstown, along N6 via Stutterheim, join R346 to King Williams Town, along N2 via Port Elizabeth and George to authorized Mosselbay Rank and return.
- 7.1.1.1 Lady Frere (Origin), Paarl (Destination) ecbrcchd059(3100BC4100GH10046037)From authorized Lady Frere Rank, along R396 to Queenstown, along R61 via Cradock, join N9 to Aberdeen, along R61 to Beaufort West, along N1 via Laingsburg to authorized Paarl Rank and return.
- 7.1.1.1 Lady Frere (Origin), Cape Town CBD (City of Cape Town) (Destination) ecbrcchd060(3100BC4209SS10046038)From authorized Lady Frere Rank, along R396 to Queenstown, along N6 via Stutterheim, join R346 to King Williams Town, along N2 via Port Elizabeth, Mosselbay and Somerset West to authorized Cape Town Rank and return.
- 7.1.1.1 Lady Frere (Origin), Cape Town CBD (City of Cape Town) (Destination) ecbrcchd061(3100BC4209SS10046039)From authorized Lady Frere Rank, along R396 to Queenstown, along R61 via Cradock, join N9 to Aberdeen, along R61 to Beaufort West, along N1 via Laingsburg and Paarl to authorized Cape Town Rank and return.
- 7.1.1.1 Lady Frere (Origin), Welkom (Destination) ecbrcchd062(3100BC7100MF10046040)From authorized Lady Frere Rank, along R396 to Elliot, along R58 via Barkley East to Aliwal North, along N6 to Bloemfontein, along R30 via Theunissen to authorized Welkom Rank and return.
- 7.1.1.1 Lady Frere (Origin), Johannesburg Other (Johannesburg South) (Destination) ecbrcchd063(3100BC12059J10046041)From authorized Lady Frere Rank, along R396 to Elliot, along R58 via Barkley East to Aliwal North, along N6, join N1 bypassing Bloemfontein via Kroonstad and Vanderbijlpark to authorized Johannesburg Rank and return.
- 7.1.1.1 Lady Frere (Origin), Johannesburg Other (Johannesburg South) (Destination) ecbrcchd064(3100BC12059J10046042)From authorized Lady Frere Rank, along R396 to Elliot, along R58 via Barkley
 East to Aliwal North, along N6 to Bloemfontein, along R30 via Theunissen and Orkney to Klerksdorp, along N12 via
 Potchefstroom to authorized Johannesburg Rank and return.
- 7.1.1.2 Lady Frere (Origin), Durban Metro (Destination) ecbrcchd065(3100BC21004R10046043)From authorized Lady Frere Rank, along unmarked gravel road, along R61 via Cofimvaba to Umtata, along N2 via Port Shepstone to authorized Durban Rank and return.
- 7.1.1.2 Lady Frere (Origin), Musina Rural (Destination) ecbrcchd0650(3100BC5100EP10199027)From Lady Frere Taxi Rank join R396 via Queenstown, join N6 via Jamestown, Aliwal North, Rouxville, Smithfield, Reddersburg, Bloemfontein, or join N8 via Kimberley, join N1 via Ventersburg, Kroonstad, or join R26 via Zastron, Wepener, join R702 vis Dewetsdorp, or join R26 via Hobhouse, Tweespruit, join R707 via Senekal, Petrustein, Helbron, Vereeniging, Meyerton, Alberton, Germiston, Boksburg, Benoni, Brakpan, Springs, Kempton Park, Tembisa, Sandton, Randburg, Krugersdorp, Randfontein, Johannesburg, Soweto, Westonaria, Carletonville, Rustenburg, or join R30 via Virginia, Welkom, Odendaalrus, Bothaville, Orkney, Stilfontein, Kleksdorp, Potchestroom, Sasolburg, Sebokeng, Vandebilpark, Lichtenburg, Swartruggens, Pretoria, or join R26 via Hobhouse, Lady Brand, Ficksburg, Fourisburg, Bethlehem, Harrismith, Vrede, Standerton, Ermelo, join N17 via Bethal, Secunda, Middelburg, join N4 via Komatipoort, or join R392 via Dordrecht, Indwe, Cala, join R56 via Elliot, Ugie, Maclear, Mount Fletcher, Matatiele, Kokstad, or join R61 via Cofimvaba, Engcobo, or join R409 via Tsomo, join N2 via Butterworth, Idutywa, Umtata, Tsolo, Qumbu, Kokstad, join R56 via Umzimkulu, Harding, Port Shepstone, Richmond, Durban, Richards Bay, Howick, Escourt, Ladysmith, or via Marikana, Britz, Garankuwa, Mabopane, Themba, Warmbath, Madimolle, Polokwane, Mokopane to Musina and return either way
- 7.1.1.2 Lady Frere Taxi Rank (Origin), Cape Town Taxi Rank(Cape Town) (Destination) ecbrcchd0651(30014K4000WB10199034)From Lady Frere Taxi Rank join R396 via Queenstown, join R61 via Tarkastad, Cradock, join N9 via GraafF-Reinet, Aberdeen, or join N6 via Cartcath, Stuttereim, King William's Town, Bisho, East London, join R72 via Port Alfred, Alexandria, or join R61 via Beafort West, join N1 via Lainsburg, Worcester, Wellington, Paarl, Durbanville, Bellville, Milnerton, Kraaifontein, Kuilsriver, Stellenbosch, or join R67 via Whittlesea, Fort Beaufort, Grahamstown, join N2 via Port Elizabeth, Humansdorp, Plettenberg Bay, Knysna, Wilderness, George, Mosselbay, Riversdale, Heidelberg, Swellendam, join R60 via Montagu, or join R318 via Ashton, Villiersdorp, join N2 via Caledon, Cansbaai, Hermanus, Grabouw, Somerset West, Strand, or join R397 via Molteno, Burgersdorp, Bethulie, join R56 via Stynsburg, Middelburg, Hanover, De Aar, Britstown, Upington, Springbok, Malmersbury, Houtbay, Simonstown, or join N9 via Arbedeen, Willowmore, Uniondale, join N12 via Oudshoorn, join R62 via Ladysmith or via Ceres, Wellington, Boland Areas, Khayelitsha, Nyanga, Phillipi, Langa to Cape Town and return either way.

7.1.1.2 Lady Frere AA (Lady Frere) (Origin), Lady Frere Taxi Rank (Destination) - ecbrcchd0652(3201IO30014K00199035)From Percy, Trust, Hala No. 1 Hala No. 2 or join Secondary Road towards Indwe or unmarked gravel road via Maqashu, Ezingqolweni, Lower Ndonga, Seplan, Lubisi, Askeaton, or from Ngcuka, Ngqoko, Bengu, Lanti, Mbinzana, Luqolo, Rwantsana, Tshatshu, Nkolonga, Sikhwanqeni, Nqiningana, Bolotwa, Mpotulo, Xonxa, Kundulu, Gqebenya, Matyantya, Macibini, Mckaysnek, Dubeni, Mtsheko, or from Cacadu, Mount Arthur, Makapusi, Jojweni, Vaalbank, Zingquthu, Swartwater, Qoqodala, Tsembeyi, Buffeldorrens, Mgqukhwebe, Bankies, Mhlanga, Macubeni, Guba, Maqubela, Greyspan, Cumakala, Ngqanda to Lady Frere and return either way.

1) AOECCHLB11253 2) ZL NKUNKUMA 6311155994085

3) PO BOX 9105, QUEENSTOWN, QUEENSTOWN, 5320 QUEENSTOWN UNCEDO TAXI ASSOCIATION

4) not available New OL

5) 1 x 15 (Seating)

6)

- 7.1.) Proposed List of Routes
- 7.1.1.) Minibus taxi-type service
- 7.1.1.1. Queenstown (Origin), Queenstown (Destination) ecbrcchd108(3100HT3100HT00046119)From authorized Queenstown Rank, along Victoria Road to Mlungisi and return.
- 7.1.1.2. Queenstown (Origin), Ilinge (Queenstown) (Destination) ecbrcchd109(3100HT320AGM00046120)From authorized Queenstown rank, along N6 to Lessyton, Ezibeleni and Ilinge and return.
- 7.1.1.3. Queenstown (Origin), Thornhill (Tsolwana Rural) (Destination) ecbrcchd110(3100HT3200IJ10046121)From authorized Queenstown Rank, along R61 to Thornhill Rank and return.
- 7.1.1.4. Queenstown (Origin), Whittlesea/Sada (Destination) ecbrcchd111(3100HT3100MO00046122)From authorized Queenstown Rank, along N6, join R67 to authorized Whittlesea Rank and return.
- 7.1.1.5. Queenstown (Origin), Cofimvaba (Destination) ecbrcchd112(3100HT31003910046123)From authorized Queenstown Rank, along N6, join R61 to Cofimvaba Rank and return.
- 7.1.1.6. Queenstown (Origin), Butterworth (Destination) ecbrcchd113(3100HT31002F10046124)From authorized Queenstown Rank, along N6, along R61, join Tsomo Raod via Nqamakwe to Ndabakazi junction, join N2 to authorized Butterworth Rank and return
- 7.1.1.7. Queenstown (Origin), Tarkastad (Destination) ecbrcchd114(3100HT3100KJ10046125)From authorized Queenstown Rank, along R61 to Tarkastad and return.
- 7.1.1.8. Queenstown (Origin), Cradock (Destination) ecbrcchd115(3100HT31003H10046126)From authorized Queenstown Rank, along R61 via Tarkastad to Cradock and return.
- 7.1.1.9. Queenstown (Origin), King Williams Town (Destination) ecbrcchd116(3100HT31009P10046127)From authorized Queenstown Rank, along N6 to Stutterheim, join R346 to authorized King Williams Town Rank and return.
- 7.1.1.1 Queenstown (Origin), Mdantsane (East London) (Destination) ecbrcchd117(3100HT3204IW10046128)From authorized Queenstown Rank, along N6 to Stutterheim, join R346 to King Williams Town, along N2 to authorized Mdantsane Rank and return.
- 7.1.1.1 Queenstown (Origin), East London (Destination) ecbrcchd118(3100HT31004U10046129)From authorized Queenstown Rank, along N6 via Stutterheim, join Northeast Expressway, along Fitzpatrick Road to authorized East London Rank and return
- 7.1.1.1 Queenstown (Origin), Lady Frere (Destination) ecbrcchd119(3100HT3100BC10046130)From authorized Queenstown Rank, along N6, join R396 to authorized Lady Frere Rank and return.
- 7.1.1.1 Queenstown (Origin), Dordrecht (Destination) ecbrcchd120(3100HT31004H10046131)From authorized Queenstown Rank, along R392 to authorized Dordrecht Rank and return.
- 7.1.1.1 Queenstown (Origin), Sterkstroom (Destination) ecbrcchd121(3100HT3100K210046132)From authorized Queenstown Rank, along N6, join R56 to authorized Sterkstroom Rank and return.
- 7.1.1.1 Queenstown (Origin), Steynsburg (Destination) ecbrcchd122(3100HT3100K310046133)From authorized Queenstown Rank, along N6, join R56 via Molteno to authorized Steynsburg Rank and return.
- 7.1.1.1 Queenstown (Origin), Burgersdorp (Destination) ecbrcchd123(3100HT31002C10046134)From authorized Queenstown Rank, along N6, join R56 to Molteno, along R397 to authorized Burgersdorp Rank and return.

- 7.1.1.1 Queenstown (Origin), Port Elizabeth (Destination) ecbrcchd124(3100HT3100NP10046135)From authorized Queenstown Rank, along N6 to R61, along R61 to R67, along R67 via Whittlesea, join N2 via Grahamstown to authorized Port Elizabeth Rank and return.
- Queenstown (Origin), George (Destination) ecbrcchd125(3100HT41006410046136)From authorized Queenstown Rank, along N6 to R61, along R61 to R67, along R67 via Whittlesea, join N2 via Grahamstown, Port Elizabeth and Knysna to authorized George Rank and return.
- 7.1.1.1 Queenstown (Origin), George (Destination) ecbrcchd126(3100HT41006410046137) From authorized Queenstown Rank, along N6, along R61 via Cradock, join N9, along N9 via Graaff Reinet and Uniondale, join N12, along N12 to authorized George Rank and return.
- 7.1.1.2 Queenstown (Origin), Mosselbay (Destination) ecbrcchd127(3100HT4100EE10046139)From authorized Queenstown Rank, along N6 to R61, along R61 to R67, along R67 via Whittlesea, join N2 via Grahamstown, Port Elizabeth and George to authorized Mosselbay Rank and return.
- Queenstown (Origin), Mosselbay (Destination) ecbrcchd128(3100HT4100EE10046140)From authorized Queenstown Rank, along N6, along R61 via Cradock, join N9, along N9 via Graaff Reinet and Uniondale, join N12, along N12 to George, along N2 to authorized Mosselbay Rank and return.
- 7.1.1.2 Queenstown (Origin), Cape Town CBD (City of Cape Town) (Destination) ecbrcchd129(3100HT4209SS10046141)From authorized Queenstown Rank, along Nô, join R61, join R67 via Whittlesea, join N2 via Grahamstown and Somerset West to authorized Cape Town Rank and return.
- 7.1.1.2 Queenstown (Origin), Cape Town CBD (City of Cape Town) (Destination) ecbrcchd130(3100HT4209SS10046142)From authorized Queenstown Rank, along N6, join R61 via Cradock, join N9 via Graaff-Reinet and Uniondale, join N12 to Geoge, along N2 via Mossel Bay and Somerset West to authorized Cape Town Rank and return.
- Queenstown (Origin), Cape Town CBD (City of Cape Town) (Destination) ecbrcchd131(3100HT4209SS10046143)From authorized Queenstown Rank, along N6, join R61 via Cradock, join N9 to Aberdeen, along R61 to Beaufort West, along N1 via Laingsburg and Paarl to authorized Cape Town Rank and return.
- 7.1.1.2 Queenstown (Origin), Sterkspruit (Destination) ecbrcchd132(3100HT3100K110046144)From authorized Queenstown Rank, along N6 via Jamestown to Aliwal North, along R58, along R392 via Herschel to authorized Sterkspruit Rank and return.
- 7.1.1.2 Queenstown (Origin), Welkom (Destination) ecbrcchd133(3100HT7100MF10046145)From authorized Queenstown Rank, along N6 via Aliwal North to Bloemfontein, along R30 via Theunissen to authorized Welkom Rank and return.
- 7.1.1.2 Queenstown (Origin), Johannesburg Other (Johannesburg South) (Destination) ecbrcchd134(3100HT12059J10046147)From authorized Queenstown Rank, along N6 via Aliwal North and Smithfield. join the N1 and bypass Bloemfontein, along N1 via Kroonstad and the Kroonval Toll Gate to authorized Johannesburg Rank and return.
- 7.1.1.2 Queenstown (Origin), Johannesburg Other (Johannesburg South) (Destination) ecbrcchd135(3100HT12059J10046148)From authorized Queenstown Rank, along N6 via Aliwal North to Bloemfontein, along R30 via Theunissen and Orkney to Klerksdorp, along N12 via Potchefstroom to authorized Johannesburg Rank and return.
- 7.1.1.2 Queenstown (Origin), Umtata (Destination) ecbrcchd136(3100HT3100LI10046149)From authorized Queenstown Rank, along N6, along R61, join Tsomo Raod via Ngamakwe to Ndabakazi junction, join N2, join Tsomo Raod via Ngamakwe to Ndabakazi junction, join N2 via Butterworth to authorized Umtata Rank and return.
- 7.1.1.3 Queenstown (Origin), Umtata (Destination) - ecbrcchd137(3100HT3100LI10046150)From authorized Queenstown Rank, along N6, along R61 via Cofimvaba and Engcobo to authorized Umtata Rank and return.
- 7.1.1.3 Queenstown (Origin), Durban CBD (Durban Metro) (Destination) ecbrcchd138(3100HT2206LS10046151)From authorized Queenstown Rank, along N6, along R61 via Cofimvaba to Umtata, along N2 via Qumbu and Mount Frere, bypassing Kokstad, along R56 via Umzimkulu and Pietermaritzburg, along N3 to authorized Durban Rank and return.

1) AOECCHLB112532) MD Tyatyeka 6509155525086 8

Service Taxi Association 5) 1 x 21 (Seating)

4) not available

New OL

6)

Gazette Number: CHRIS HANI (20 Oct 2015)

3) Box 11298, Lingelihle, Cradock, 5881 Cradock Uncedo

7.1.) Proposed List of Routes

7.1.1.) Minibus taxi-type service

- 7.1.1.1. Cradock (Origin), Cradock (Destination) ecbrcwd063(31003H31003H00045367)From Sikulu and Eluxolweni junction into Sikulu Str, into Ntenetyana Str into Ernest Tali Str into Eluxolweni Str into Bantom Str, Michausdal; turn into Main Str onto R61 road; turn into Hospital Str into Voortrekker rd into Adderley Str into Victoria Str into Beeren Str taxi rank and return via the same route.
- 7.1.1.2. Cradock (Origin), Cradock (Destination) ecbrcwd064(31003H31003H00045368)From Beeren Str taxi rank into Church Str into Stockenstroom Str into Hospital Str (N1, Port Elizabeth Rd) onto R61 (Qeenstown Rd) into Main Str, Michausdal into Kudu Str into Steenbok Str into Sharon Str into Bantom Str over to Eluxolweni Str into Ernest Tali Rd and U-turn straight up Ernest Tali Str into Ntenetyana Str into Sikulu Str, U-turn at the junction of Sikulu Str straight back to Sikulu Str into Ntenetyana Str into Kwezi Str into Siyabulela Str into Sikula Str into Stockenstroom Str into Market Str into Adderley Str into Victoria Str up to Beeren Str taxi rank.
- 7.1.1.3. Cradock (Origin), Queenstown (Destination) ecbrcwd065(31003H3100HT10045369)From Eluxolweni Str taxi rank into Eluxolweni str onto N1 turn onto R61 via Main Str, Tarka Garage, Tarkastad (pick up & drop off) proceed to Komani Str taxi rank, Queenstown (pick up & drop off) and return via the same route.
- 7.1.1.4. Cradock (Origin), East London Taxi Rank (Destination) ecbrcwd066(31003H30012M10045423)From Eluxolweni Str taxi rank into Eluxolweni str onto N10 then onto R63 via Bedford, Adelaide, Fort Beaufort, Alice, Middledrift proceed to Dimbaza Shopping Centre (pick Up & drop off) proceed to Uncedo taxi rank in Buffalo Str, King William's Town (pick up & drop off) and proceed to Uncedo taxi rank in Buffalo Str , East London (pick up & drop off) and return via the same
- 7.1.1.5. Cradock (Origin), Siwalala Taxi Rank (Destination) ecbrcwd067(31003H30014l10045424)From Eluxolweni Str taxi rank, into Eluxolweni Str onto N10 then onto R61 via Tarkastad, Queenstown, Cofimvaba, Tsomo, Ngqamakwe onto N2 via Idutywa to Madeira taxi rank, Umtata (pick up & drop off) and return via the same route.
- 7.1.1.6. Cradock (Origin), Port Elizabeth (Destination) ecbrcwd068(31003H3100NP10045425)From Eluxolweni Str taxi rank, into Eluxolweni Str onto N10, pass Cookhouse, Middleton, Paterson then join N2 pass Motherwell to Njoli Square taxi rank, Kwazakhele, Port Elizabeth (pick up & drop off) and return via the same route.
 - Or From Eluxolweni Str taxi rank, into Eluxolweni Str onto N10, pass Cookhouse, Middleton, Paterson then join N2 onto M4 into Strand Str to Norwich taxi rank, Port Elizabeth (pick up & drop off) and return via the same route.
- 7.1.1.7. Cradock (Origin), Graaff-Reinet (Destination) ecbrcwd069(31003H31006B10045426)From Eluxolweni Str taxi rank, into Eluxolweni Str onto N10 and join R32 pass Baroda and Fish River to Middelburg, opposite Post Office (pick up & drop off) U-turn and onto the R32 to Goedhals Square taxi rank, Graaff-Reinet (pick up & drop off) and return via the same route.
- 7.1.1.8. Cradock (Origin), Steynsburg (Destination) ecbrcwd070(31003H3100K310045427)From Eluxolweni Str taxi rank join the R390 to Hofmeyr, opposite the Post Office, Main Str (pick up & drop off) proceed to Niel Str taxi rank, Steynsburg (pick up & drop off) and ruturn via the same route.
- 7.1.1.9. Cradock (Origin), Somerset East (Destination) ecbrcwd071(31003H3100JI10045428)From Eluxolweni Str taxi rank onto N10 to Cookhouse taxi rank (pick up & drop off) onto R63 to Charles Str taxi rank, Somerset East (pick up & drop off) and return via the same route.
- Cradock (Origin), George (Destination) ecbrcwd072(31003H41006410045429)From Eluxolweni Str taxi rank into Eluxolweni Str onto N10 join R61 to Goedhals Square taxi rank, Graaff-Reinet (pick up & drop off), join N9 pass Aberdeen, Willowmore, Uniondale to Uncedo taxi rank at Cradock Str, George (pick up & drop off) and return via the same route.
- 7.1.1.1 Cradock (Origin), Khayelitsha (Khayelitsha) (Destination) ecbrcwd073(31003H4200P910045430)From Eluxolweni Str taxi rank into Eluxolweni Str onto N10 join R61 to Goedhals Square taxi rank, Graaff-Reinet (pick up & drop off), join N9 pass Aberdeen, proceed via Beaufort West, join the N1 via Laingsburg, Worcester, to Trek taxi rank, Khayelitsha, Cape Town (pick up & drop off) and return via the same route.

1) AOECCHLB11254 2) ZL NKUNKUMA 6311155994085

4) not available New OL

6)

- 3) PO BOX 9105, QUEENSTOWN, QUEENSTOWN, 5320 QUEENSTOWN UNCEDO TAXI ASSOCIATION
- 5) 1 x 7 (Seating)

- 7.1.) Proposed List of Routes
- 7.1.1.) Minibus taxi-type service
- 7.1.1.1. Queenstown (Origin), Queenstown (Destination) ecbrcchd108(3100HT3100HT00046119)From authorized Queenstown Rank, along Victoria Road to Mlungisi and return.

- 7.1.1.2. Queenstown (Origin), Ilinge (Queenstown) (Destination) ecbrcchd109(3100HT320AGM00046120)From authorized Queenstown rank, along N6 to Lessyton, Ezibeleni and Ilinge and return.
- 7.1.1.3. Queenstown (Origin), Thornhill (Tsolwana Rural) (Destination) ecbrcchd110(3100HT3200IJ10046121)From authorized Queenstown Rank, along R61 to Thornhill Rank and return.
- 7.1.1.4. Queenstown (Origin), Whittlesea/Sada (Destination) ecbrcchd111(3100HT3100MO00046122)From authorized Queenstown Rank, along N6, join R67 to authorized Whittlesea Rank and return.
- 7.1.1.5. Queenstown (Origin), Cofimvaba (Destination) ecbrcchd112(3100HT31003910046123)From authorized Queenstown Rank, along N6, join R61 to Cofimvaba Rank and return.
- 7.1.1.6. Queenstown (Origin), Butterworth (Destination) ecbrcchd113(3100HT31002F10046124)From authorized Queenstown Rank, along N6, along R61, join Tsomo Raod via Nqamakwe to Ndabakazi junction, join N2 to authorized Butterworth Rank and return
- 7.1.1.7. Queenstown (Origin), Tarkastad (Destination) ecbrcchd114(3100HT3100KJ10046125)From authorized Queenstown Rank, along R61 to Tarkastad and return.
- 7.1.1.8. Queenstown (Origin), Cradock (Destination) ecbrcchd115(3100HT31003H10046126)From authorized Queenstown Rank, along R61 via Tarkastad to Cradock and return.
- 7.1.1.9. Queenstown (Origin), King Williams Town (Destination) ecbrcchd116(3100HT31009P10046127)From authorized Queenstown Rank, along N6 to Stutterheim, join R346 to authorized King Williams Town Rank and return.
- 7.1.1.1 Queenstown (Origin), Mdantsane (East London) (Destination) ecbrcchd117(3100HT3204IW10046128)From authorized Queenstown Rank, along N6 to Stutterheim, join R346 to King Williams Town, along N2 to authorized Mdantsane Rank and return.
- 7.1.1.1 Queenstown (Origin), East London (Destination) ecbrcchd118(3100HT31004U10046129)From authorized Queenstown Rank, along N6 via Stutterheim, join Northeast Expressway, along Fitzpatrick Road to authorized East London Rank and return.
- 7.1.1.1 Queenstown (Origin), Lady Frere (Destination) ecbrcchd119(3100HT3100BC10046130)From authorized Queenstown Rank, along N6, join R396 to authorized Lady Frere Rank and return.
- 7.1.1.1 Queenstown (Origin), Dordrecht (Destination) ecbrcchd120(3100HT31004H10046131)From authorized Queenstown Rank, along R392 to authorized Dordrecht Rank and return.
- 7.1.1.1 Queenstown (Origin), Sterkstroom (Destination) ecbrcchd121(3100HT3100K210046132)From authorized Queenstown Rank, along N6, join R56 to authorized Sterkstroom Rank and return.
- 7.1.1.1 Queenstown (Origin), Steynsburg (Destination) ecbrcchd122(3100HT3100K310046133)From authorized Queenstown Rank, along N6, join R56 via Molteno to authorized Steynsburg Rank and return.
- 7.1.1.1 Queenstown (Origin), Burgersdorp (Destination) ecbrcchd123(3100HT31002C10046134)From authorized Queenstown Rank, along N6, join R56 to Molteno, along R397 to authorized Burgersdorp Rank and return.
- 7.1.1.1 Queenstown (Origin), Port Elizabeth (Destination) ecbrcchd124(3100HT3100NP10046135)From authorized Queenstown Rank, along N6 to R61, along R61 to R67, along R67 via Whittlesea, join N2 via Grahamstown to authorized Port Elizabeth Rank and return.
- 7.1.1.1 Queenstown (Origin), George (Destination) ecbrcchd125(3100HT41006410046136)From authorized Queenstown Rank, along N6 to R61, along R61 to R67, along R67 via Whittlesea, join N2 via Grahamstown, Port Elizabeth and Knysna to authorized George Rank and return.
- 7.1.1.1 Queenstown (Origin), George (Destination) ecbrcchd126(3100HT41006410046137)From authorized Queenstown Rank, along N6, along R61 via Cradock, join N9, along N9 via Graaff Reinet and Uniondale, join N12, along N12 to authorized George Rank and return.
- 7.1.1.2 Queenstown (Origin), Mosselbay (Destination) ecbrcchd127(3100HT4100EE10046139)From authorized Queenstown Rank, along N6 to R61, along R61 to R67, along R67 via Whittlesea, join N2 via Grahamstown, Port Elizabeth and George to authorized Mosselbay Rank and return.
- 7.1.1.2 Queenstown (Origin), Mosselbay (Destination) ecbrcchd128(3100HT4100EE10046140)From authorized Queenstown Rank, along N6, along R61 via Cradock, join N9, along N9 via Graaff Reinet and Uniondale, join N12, along N12 to George, along N2 to authorized Mosselbay Rank and return.
- 7.1.1.2 Queenstown (Origin), Cape Town CBD (City of Cape Town) (Destination) ecbrcchd129(3100HT4209SS10046141)From

- authorized Queenstown Rank, along N6, join R61, join R67 via Whittlesea, join N2 via Grahamstown and Somerset West to authorized Cape Town Rank and return.
- 7.1.1.2 Queenstown (Origin), Cape Town CBD (City of Cape Town) (Destination) ecbrcchd130(3100HT4209SS10046142)From authorized Queenstown Rank, along N6, join R61 via Cradock, join N9 via Graaff-Reinet and Uniondale, join N12 to Geoge, along N2 via Mossel Bay and Somerset West to authorized Cape Town Rank and return.
- 7.1.1.2 Queenstown (Origin), Cape Town CBD (City of Cape Town) (Destination) ecbrcchd131(3100HT4209SS10046143)From authorized Queenstown Rank, along N6, join R61 via Cradock, join N9 to Aberdeen, along R61 to Beaufort West, along N1 via Laingsburg and Paarl to authorized Cape Town Rank and return.
- 7.1.1.2 Queenstown (Origin), Sterkspruit (Destination) ecbrcchd132(3100HT3100K110046144)From authorized Queenstown Rank, along N6 via Jamestown to Aliwal North, along R58, along R392 via Herschel to authorized Sterkspruit Rank and return
- 7.1.1.2 Queenstown (Origin), Welkom (Destination) ecbrcchd133(3100HT7100MF10046145)From authorized Queenstown Rank, along N6 via Aliwal North to Bloemfontein, along R30 via Theunissen to authorized Welkom Rank and return.
- 7.1.1.2 Queenstown (Origin), Johannesburg Other (Johannesburg South) (Destination) ecbrcchd134(3100HT12059J10046147)From authorized Queenstown Rank, along N6 via Aliwal North and Smithfield, join the N1 and bypass Bloemfontein, along N1 via Kroonstad and the Kroonval Toll Gate to authorized Johannesburg Rank and return.
- 7.1.1.2 Queenstown (Origin), Johannesburg Other (Johannesburg South) (Destination) ecbrcchd135(3100HT12059J10046148)From authorized Queenstown Rank, along N6 via Aliwal North to Bloemfontein, along R30 via Theunissen and Orkney to Klerksdorp, along N12 via Potchefstroom to authorized Johannesburg Rank and return.
- 7.1.1.2 Queenstown (Origin), Umtata (Destination) ecbrcchd136(3100HT3100LI10046149)From authorized Queenstown Rank, along N6, along R61, join Tsomo Raod via Nqamakwe to Ndabakazi junction, join N2, join Tsomo Raod via Nqamakwe to Ndabakazi junction, join N2 via Butterworth to authorized Umtata Rank and return.
- 7.1.1.3 Queenstown (Origin), Umtata (Destination) ecbrcchd137(3100HT3100LI10046150)From authorized Queenstown Rank, along N6, along R61 via Cofimvaba and Engcobo to authorized Umtata Rank and return.
- 7.1.1.3 Queenstown (Origin), Durban CBD (Durban Metro) (Destination) ecbrcchd138(3100HT2206LS10046151)From authorized Queenstown Rank, along N6, along R61 via Cofimvaba to Umtata, along N2 via Qumbu and Mount Frere, bypassing Kokstad, along R56 via Umzimkulu and Pietermaritzburg, along N3 to authorized Durban Rank and return.

1) AOECCHLB11254 2) M.E NOFEMELE 6509125806087

3) P.O BOX 397, BRAKLOOF, QUEENSTOWN, 5320 WHITTLESEA UNCEDO SERVICE TAXI ASSOCIATION

4) not available New OL

not available 14cW C

6)

5) 1 x 15 (Seating)

- 7.1.) Proposed List of Routes
- 7.1.1.) Minibus taxi-type service
- 7.1.1.1. Whittlesea/Sada (Origin), Whittlesea/Sada (Destination) ecbrcchd215(3100MO3100MO00046238)From authorized Whittlesea Rank, along R67 to Sada and Ekuphumleni and return.
- 7.1.1.2. Whittlesea/Sada (Origin), Lady Frere (Destination) ecbrcchd216(3100MO3100BC10046239)From authorized Whittlesea Rank, along R67, join R61 to Queenstown, along R396 to authorized Lady Frere Rank and return.
- 7.1.1.3. Whittlesea/Sada (Origin), Butterworth (Destination) ecbrcchd217(3100MO31002F10046240)From authorized Whittlesea Rank, along R67, join R345 to Cathcart, along R351, join R61 via Tsomo and Nqamakwe, join N2 to authorized Butterworth Rank and return.
- 7.1.1.4. Whittlesea/Sada (Origin), East London (Destination) ecbrcchd218(3100MO31004U10046241)From authorized Whittlesea Rank, along R67, join R345 to Cathcart, along N6, join Northeast Expressway to authorized East London Rank and return
- 7.1.1.5. Whittlesea/Sada (Origin), Fort Beaufort (Destination) ecbrcchd219(3100MO31005Q10046242)From authorized Whittlesea Rank, along R67 to authorized Fort Beaufort Rank and return.
- 7.1.1.6. Whittlesea/Sada (Origin), Grahamstown (Destination) ecbrcchd220(3100MO31006E10046243)From authorized Whittlesea Rank, along R67 via Fort Beaufort, join N2 to authorized Grahamstown Rank and return.

- 7.1.1.7. Whittlesea/Sada (Origin), George (Destination) ecbrcchd222(3100MO41006410046244)From authorized Whittlesea Rank, along R67, join R61 via Cradock, join N9, along N9 via Graaff Reinet and Uniondale, join N12, along N12 to authorized George Rank and return.
- 7.1.1.8. Whittlesea/Sada (Origin), George (Destination) ecbrcchd221(3100MO41006410046245)From authorized Whittlesea Rank, along R67 via Fort Beaufort, join N2 via Grahamstown, Port Elizabeth and Knysna to authorized George Rank and return.
- 7.1.1.9. Whittlesea/Sada (Origin), Cape Town CBD (City of Cape Town) (Destination) ecbrcchd223(3100MO4209SS10046246)From authorized Whittlesea Rank, along R67, join R61 via Cradock, join N9, along N9 via Graaff Reinet and Uniondale, join N12 towards George, join N2 towards Mosselbay, Somerset West to authorized Cape Town Rank ONLY off-loading on demarcated taxi stops WITHOUT loading and return the same route backwards.
- 7.1.1.1 Whittlesea/Sada (Origin), Umtata (Destination) ecbrcchd224(3100MO3100LI10046247)From authorized Whittlesea Rank, along R67, join R345 to Cathcart, join R351, along R61, join Tsomo Raod via Nqamakwe to Ndabakazi junction, join N2, join Tsomo Raod via Nqamakwe to Ndabakazi junction, join N2 via Butterworth to authorized Umtata Rank and return
- 7.1.1.1 Whittlesea/Sada (Origin), Umtata (Destination) ecbrcchd225(3100MO3100LI10046248)From authorized Whittlesea Rank, along R67, join R345 to Cathcart, along R351, join R61 via Engcobo to authorized Umtata Rank and return.
- 7.1.1.1 Whittlesea (Hewu) (Origin), Cape Town Taxi Rank(Cape Town) (Destination) ecbrccd503(3001DS4000WB10201388)From Whittlesea Taxi Rank via Queenstown join R61 via Tarkastad, Cradock, join N9 via Graaff-Reinet, Aberdeen, turn right and join R61 via Beaufort West, join N1 via Laingsburg, Worcester, Wellington, Paarl, Durbanville, Milnerton, Kraaifontein, Kuilsriver, Stellenbosch, or via Fort Beaufort, Grahamstown join N2 via Port Elizabeth, Humansdorp, Plettenbergbay, Knysna, Wilderness, George, Mosselbay, Riversdale, Heidelberg, Swellendam, join R318 via Montagu, Robertson, Ashton, Villersdorp, Caledon, join N2 via Cansbaai, Hermanus, Grabouw, Somerset West, Strand, Ceres, Wellington, Boland Areas, Khayelitsha, Nyanga, Phillipi, Langa or join R397 via Molteno, Burgersdorp, Bethuli, join N1 via Richmond, Middleburg join N10 via Hannover, join N1 via Richmond, De Aar, Beaufort West to Cape Town and return either way on the same route.
- 7.1.1.1 Whittlesea (Hewu) (Origin), MESSINA TAXI RANK (Destination) ecbrccd502(3001DS5001CQ10201387)From Whittlesea Taxi Rank join R67 via Queenstown, join N6 via Jamestown, Aliwal North, Rouxville, Smithfield, Reddersburg, Bloemfontein, join N1 via Ventersburg, Kroonstad or join R26 via Zastron, Wepener, join R702 via Dewetsdorp, or via Branford, Theunissen, join R30 via Virginia, Welkom, Odendaalsrus, Bothaville, Orkney, Stilfontein, Klerksdorp, Ventersdorp, Rustenburg or via Potchefstroom, Sasolburg, Sebokeng, Vandebylpark, Lichtenburg, Swartruggens, or take R26 via Hobhouse, Ladybrand, Ficksburg, Fouriesburg, Bethlehem, Harrismith, Vrede, Standerton, Ermelo, take N17 via Batplas, Barberton, Bethal, Secunda, join R35 via Middelburg, Nelspruit, or join R26 via Hobhouse, Tweespruit, join R707 via Senekal, Petrustein, Helbron, Vereeniging, Meyerton, Alberton, Germiston, Boksburg, Benoni, Brakpan, Springs, Kempton Park, Tembisa, Sandton, Randburg, Krugersdorp, Roodepoort, Randfontein, Johannesburg, Soweto, Westonaria, Carletonville, Rustenburg, Marikana, Britz, Garankuwa, Mabopane, Themba, Wambath, Modimolle, Polokwane to Musina and return either way on the same route.
- 7.1.1.1 Whittlesea (Hewu) (Origin), Durban Taxi Rank (Destination) ecbrccd501(3001DS20018410201386)From Whittlesea Taxi Rank join R66 via Queenstown, join R392 via Dordrecht, Maclear, Tsolo, join N2, join R61 via Cofimvaba, Engcobo, Umtata, Tsomo, Ngqamakwe, Ndabakazi, join N2 via Butterworth, Idutywa, Tsolo, Qumbu, Mount Frere, Mount Ayliff, Kokstad, join R56 via UMzimkhulu, Harding, Port Shepstone, Umzinto, Ixopo, Amanzimtoti, Isipingo, Umlazi, via Richmond, Pietermaritzburg to Durban and return either way on the same routes.
- 7.1.1.1 Whittlesea (Uncedo) (Origin), King Williams Town (Destination) ecbrccd512(3001DU31009P10138505)From authorized Whittlesea rank, along R67 join R345 towards Carthcart turn right and join N6 towards Stutterheim turn right and join R346 to authorized King William's Town rank ONLY off-loading passengers on demarcated taxi stops WITHOUT loading enroute to the destination and return the same route backwards
- 7.1.1.1 Whittlesea (Uncedo) (Origin), Queenstown Taxi Rank (Destination) ecbrccd511(30012K3100MO00138503)From authorized Whittlesea rank joining R61 to authorized Queenstown rank off-loading and loading passengers on designated taxi stops enroute to the destination and return the same route backwards WITHOUT Loading enroute.
- 7.1.1.1 Whittlesea/Sada (Origin), PARK CITY MAIN TAXI RANK (Johannesburg) (Destination) ecbrcch510(3100MO1000Z710138491)From authorized whittlesea rank along R67 join R61 towards Queenstown and
 join N6 towards James town, Alwal North, Rouxville,Smithfield, Reddersburg, bypass Bloemfontein join N1 towards
 Kroonstad to authorized rank in Johannesburg ONL off-loading WITHOUT loadind enroute and return the same rooute
 backwards

1) AOECCHLB11255 2) NOLUTHANDO SALIMANI 0 6706240282083

4) not available New OL

3) 38 FLETCHER STREET, INDWE, INDWE, 5445 INDWE TAXI ASSOCIATION

5) 1 x 14 (Seating)

6) Gazette Number: CHRIS HANI (20 Oct 2015)

- 7.1.) Proposed List of Routes
- 7.1.1.) Minibus taxi-type service
- 7.1.1.1. Indwe Taxi Rank (Origin), Indwe (Indwe) (Destination) ecbrcchd0049(30013C3202NR00201407)From Indwe Taxi Rank via Vukani Village, Guba Farms, Guba Hoek, Platkop, Machibeni, Mhlanga, Mgwalana, Lupapasi, Mceula, Hala No. 1 Hala No. 2, Ida Farms, and all surrounding farms and return back to Indwe Taxi Rank either way.
- 7.1.1.2. Indwe Taxi Rank (Origin), Durban Taxi Rank (Destination) ecbrcchd0048(30013C20018410201403)From Indwe Taxi Rank join R56 via Elliot, Ugie, Maclear, Mount Fletcher, Matatiele, Kokstad or towards Tsolo join N2 via Engcobo, Umtata, Qumbu, Mount Ayliff or towards UMzimkhulu, Harding, Port Shepstone, Richmond, Pietmaritzburg, join N3 to Durban Taxi Rank and return either way on the same route.
- 7.1.1.3. Indwe Taxi Rank (Origin), MESSINA TAXI RANK (Destination) ecbrcchd0047(30013C5001CQ10201400)From Indwe Taxi Rank join R56 via Dordrecht join N6 via Jamestown, Aliwal North, Rouxville, Smithfield, Redersburg, Bloemfontein join N1 via Ventersburg, Kroonstad, Johannesburg or join R56 via Elliot, Barkley East, turn right via Sterkspruit, Zastron, Wepener, Lady Brand, Dewetsdorp, Hobhouse, Tweespruit, Senekal, Petrustein, Helbron, Sasolburg, Vereeniging, Germiston, Meyerton, Alberton, Boksburg, Benoni, Brakpan, Springs, Kempton Park, Tembisa, Sandton, Randburg, Krugersdorp, Roodepoort, Randfontein, Soweto, Westonaria, Carletonville, Rustenburg, Marikana, Brits, Garankuwa, Mabopane, Themba, Modimolle or join R30 via Virginia, Welkom, Odendaalsrus, Bothaville, Orkney, Stilfontein, Klerksdorp, Potchefstroom, Sebokeng, Vanderbeilpark, Lichtenburg, Parys, Foschville, Evaton, Nigel, Springs or join R26 via Lady brand, Ficksburg, Fouriesburg, Bethlehem, Harrismith, Vrede, Standerton, Ermelo join N17 via Bethel, Secunda join R35 via Middleburg join N4 towards via Komatipoort to Musina and return either way on the same route.
- 7.1.1.4. Indwe Taxi Rank (Origin), Cape Town Taxi Rank(Cape Town) (Destination) ecbrcchd0046(30013C4000WB10201398)From Indwe Taxi Rank join R56 towards Dordrecht, Molteno, Steynsburg, Middleburg, join N10 via Hannover, join N1 via Richmond, Three Sisters, Beaufort West, Laingsburg, Worcester, Paarl or join N9 via Graaff-Reinet, Arbedeen or join R392 via Queenstown or join R61 via Tarkastad, Cradock or join R67 via Whittlesea, Fortbeaufort, Grahamstown, join N2 towards Port Elizabeth, Humansdorp, Plettenberg bay, Knysna, Wilderness, George, Mosselbay, Riversdale, Heidelberg, Swellendam, join R318 via Montagu, Robertson, Ashton, Villersdorp, Caledon, Cansbaai, Harmanus, Grabouw, Somerset West, Strand, Ceres, Boland Areas, Khayelitsha, Nyanga, Phillipi, Langa, Mfuleni, Mitchelsplain or join R56 via De Aar, Britstown, Prieska, Upington or join N7 via Malmasberry, Houtbay, Simonstown or join N9 via Willowmore, Uniondale or join N12 via Oudtshoorn, Ladysmith to Cape Town Taxi Rank and return either way on the same route.
- 7.1.1.5. Indwe (Origin), Lady Frere (Destination) ecbrcchd039(31008I3100BC00046017)From Indwe Rank, along R56, dropping off and picking up passengers at Villages, join R396 to Villages, continue along R396 to Lady Frere Rank and return.
- 7.1.1.6. Indwe (Origin), Dordrecht (Destination) ecbrcchd038(31008I31004H00046016)From Indwe Rank, along R56, dropping off and picking up passengers at Farms, continue along R56 to Dordrecht Rank and return.
- 7.1.1.7. Indwe (Origin), Elliot (Destination) ecbrcchd040(31008I31005410046018)From Indwe Rank, along R56, dropping off and picking up passengers at Ida, continue along R56 to Elliot Rank and return.
- 7.1.1.8. Indwe (Origin), Cala (Destination) ecbrcchd041(31008I31002G10046019)From Indwe Rank, along R56, dropping off and picking up passengers at Villages, join R396 to Villages, continue along R396 to Cala Rank and return.
- 7.1.1.9. Indwe (Origin), Queenstown (Destination) ecbrcchd042(31008l3100HT10046020)From Indwe Rank, along R56, join R392, join R396 to authorized Queenstown Rank and return.
- 7.1.1.1 Indwe (Origin), Cape Town CBD (City of Cape Town) (Destination) ecbrcchd043(31008l4209SS10046021)From authorized indwe Rank, along R56 via Molteno to Middelburg, along R398 to N1, along N1 via Beaufort West and Laingsburg to authorized Cape Town Rank and return.
- 7.1.1.1 Indwe (Origin), Johannesburg Other (Johannesburg South) (Destination) ecbrcchd044(31008l12059J10046022)From authorized Indwe Rank, along R56, join N6 via Aliwal North and Smithfield, join the N1 and bypass Bloemfontein, along N1 via Kroonstad to authorized Johannesburg Rank and return.
- 7.1.1.1 Indwe (Origin), Durban Metro (Destination) ecbrcchd045(31008I21004R10046023)From authorized Indwe Rank, along R56 via Elliot, along R396 via Maclear and Tsolo, join N2 via Port Shepstone to authorized Durban Rank and return.

1)	AOECCHLB11255 2) NOSE LILLIAN MOHALI 4102170209084	B) 214 NEW LOCATION, STERKSTOOM,
	5	STERKSTROOM, 5421 STERKSTROOM UMANYANG
		TAVLASSOCIATION

4) not available New OL 5) 1 x 13 (Seating)

6) Gazette Number: CHRIS HANI (20 Oct 2015)

- 7.1.) Proposed List of Routes
- 7.1.1.) Minibus taxi-type service
- 7.1.1.1. Sterkstroom (Origin), Sterkstroom (Destination) ecbrcchd139(3100K23100K200046152)From Sterkstroom Rank to any point within Sterkstroom and return.
- 7.1.1.2. Sterkstroom (Origin), East London (Destination) ecbrcchd147(3100K231004U10046160)From authorized Sterkstroom Rank, along R397, join N6 to Queenstown, along R61, along R67 to Fort Beaufort, along R63 to King Williams Town, join N2 to authorized East London Rank and return.
- 7.1.1.3. Sterkstroom (Origin), Port Elizabeth (Destination) ecbrcchd148(3100K23100NP10046161)From authorized Sterkstroom Rank, along R397, join N6 to Queenstown, along R61, along R67 via Whittlesea, along N2 via Grahamstown to authorized Port Elizabeth Rank and return.
- 7.1.1.4. Sterkstroom (Origin), Plettenberg Bay (Greater Plettenberg Bay) (Destination) ecbrcchd149(3100K24200C010046162)From authorized Sterkstroom Rank, along R397, join N6 to Queenstown, along R61, join R67 via Fort Beaufort, join N2 via Port Elizabeth, join R340 to authorized Plettenberg Bay Rank and return.
- 7.1.1.5. Sterkstroom (Origin), George (Destination) ecbrcchd150(3100K241006410046163)From authorized Sterkstroom Rank, along R397, join N6 to Queenstown, along R61, join R67 via Fort Beaufort to N2, along N2 via Port Elizabeth and Knysna to authorized George Rank and return.
- 7.1.1.6. Sterkstroom (Origin), Mosselbay (Destination) ecbrcchd151(3100K24100EE10046164)From authorized Sterkstroom Rank, along R397, join N6 to Queenstown, along R61, join R67 via Fort Beaufort to N2, along N2 via Port Elizabeth and Knysna, join R328 to authorized Mossel Bay Rank and return.
- 7.1.1.7. Sterkstroom (Origin), Cape Town CBD (City of Cape Town) (Destination) ecbrcchd152(3100K24209SS10046165)From authorized Sterkstroom Rank, along R397, join N6 to Queenstown, along R61, along R67 via Whittlesea, along N2 via Grahamstown and Somerset West to authorized Cape Town Rank and return.
- 7.1.1.8. Sterkstroom (Origin), Cape Town CBD (City of Cape Town) (Destination) ecbrcchd153(3100K24209SS10046166)From authorized Sterkstroom Rank, along R397, join R56 via Steynsburg, join N9 to Aberdeen, along R61 to Beaufort West, along N1 to Paarl, join R300 to authorized Cape Town Rank and return.
- 7.1.1.9. Sterkstroom (Origin), Saldanha (West Coast Peninsula) (Destination) ecbrcchd154(3100K24200IP10046167)From authorized Sterkstroom Rank, along R397, join R56 via Steynsburg to N9, along N9 via Graaff-Reinet to Aberdeen, along R61 to Beaufort West, along N1 to Paarl, join R44 via Wellington, along R46 and R45 via Malmesbury, join R27 to authorized Saldanha Bay Rank and return.
- 7.1.1.1 Sterkstroom (Origin), Welkom (Destination) ecbrcchd155(3100K27100MF10046168)From authorized Sterkstroom Rank, along R397, join N6 via Jamestown and Rouxvile to Bloemfontein, along R30 via Virginia to authorized Welkom Rank and return.
- 7.1.1.1 Sterkstroom (Origin), Rustenburg (Destination) ecbrcchd156(3100K26100IN10046169)From authorized Sterkstroom Rank, along R397, join N6 via Jamestown and Rouxville to Bloemfontein, along R30 via Welkom and Klerksdorp and Ventersdorp to authorized Rustenburg Rank and return.
- 7.1.1.1 Sterkstroom (Origin), Johannesburg Other (Johannesburg South) (Destination) ecbrcchd157(3100K212059J10046170)From authorized Sterkstroom Rank, along R344, join N6 via Aliwal North and Smithfield, join the N1 and bypass Bloemfontein, along N1 via Kroonstad to authorized Johannesburg Rank and return.
- 7.1.1.1 Sterkstroom (Origin), Pretoria (Destination) ecbrcchd158(3100K21100HM10046172)From authorized Sterkstroom Rank, along R397, along N6, join N1 and bypass Bloemfontein, along N1 via Johannesburg to authorized Pretoria Rank and return.
- 7.1.1.1 Sterkstroom (Origin), Umtata (Destination) ecbrcchd159(3100K23100LI10046173)From authorized Sterkstroom Rank, along R397, join N6 via Queenstown, join R61 via Engcobo to authorized Umtata Rank and return.
- 7.1.1.1 Sterkstroom (Origin), Matatiele (Destination) ecbrcchd160(3100K22100D510046174)From authorized Sterkstroom Rank, along R397, join R56 via Dordrecht and Elliot to authorized Matatiele Rank and return.
- 7.1.1.1 Sterkstroom (Origin), Matatiele (Destination) ecbrcchd161(3100K22100D510046175)From authorized Sterkstroom Rank, along R397, join R56 via Dordrecht and Elliot, join R396 via Maclear and Tsolo, join N2 via Mount Frere, join R56 via Kokstad to authorized Matatiele Rank and return.
- 7.1.1.1 Sterkstroom (Origin), Durban Metro (Destination) ecbrcchd162(3100K221004R10046176)From authorized Sterkstroom Rank, along R397, join N6 to Queenstown, along R61 via Engcobo to Umtata, along R56 via Umzimkhulu to Pietermaritzburg, along N3 to authorized Durban Rank and return.

- Sterkstroom (Origin), Sterkstroom (Destination) ecbrcchd140(3100K23100K200046153)From Sterkstroom Rank to Old 7 1 1 1 Location, New Location and Hofmansville and return.
- 7.1.1.1 Sterkstroom (Origin), Queenstown (Destination) ecbrcchd141(3100K23100HT10046154)From Sterkstroom Rank, along John Vorster Drive, along R397, join N6 to authorized Queenstown Rank and return.
- 7.1.1.2 Sterkstroom (Origin), Whittlesea/Sada (Destination) ecbrcchd142(3100K23100MO10046155)From Sterkstroom Rank, along John Vorster Drive, along R397, join N6 to Queenstown, along R61, join R67 to Whittlesea Rank and return.
- Sterkstroom (Origin), King Williams Town (Destination) ecbrcchd143(3100K231009P10046156)From authorized 7.1.1.2 Sterkstroom Rank, along R397, join N6 to Stutterheim, along R346 to authorized King Williams Town Rank and return.
- 7.1.1.2 Sterkstroom (Origin), Sterkspruit (Destination) ecbrcchd144(3100K23100K110046157)From Sterkstroom Rank, along John Vorster Drive, along R397, join N6 to Aliwal North, along R58, join R392 to authorized Sterkspruit Rank and return.
- Sterkstroom (Origin), Mdantsane (East London) (Destination) ecbrcchd145(3100K23204IW10046158)From authorized Sterkstroom Rank, along R397, join N6 to Stutterheim, along R346 to King Williams Town Rank, along N2 to Fort Jackson turn-off, along Mdantsane Access Road to authorized Mdantsane Rank and return.
- Sterkstroom (Origin), East London (Destination) ecbrcchd146(3100K231004U10046159)From authorized Sterkstroom Rank, along R397, join N6 via Stutterheim to North East Expressway, Beacon Bay, along Fitzpatrick Road to authorized East London Rank and return.

1) AOECCHLB11256 2) SIDWELL ZWELITSHA MDLOYI

6312235795088

4) not available New OL

6)

3) PRIVATE BAG X1251, COFIMVABA, COFIMVABA, 5380 COFIMVABA TAXI ASSOCIATION

5) 1 x 21 (Seating)

Gazette Number: CHRIS HANI (20 Oct 2015)

- 7.1.) Proposed List of Routes
- 7.1.1.) Minibus taxi-type service
- 7.1.1.1. Cofimvaba (Origin), King Williams Town (Destination) ecbrcud121(31003931009P10047008)From Cofimvaba taxi rank join R61 and N6 to Cathcart, Stutterheim to King William's town and return
- 7.1.1.2. Cofimvaba (Origin), Port Elizabeth (Destination) ecbrcud122(3100393100NP10047009)From Cofimvaba taxi rank join T61 and N6 to Cathcart, Seymour, Fort Beafort, Grahamstown join N2 to Port Elizabeth and return on the same route with passengers.
- 7.1.1.3. Cofimvaba (Origin), East London (Destination) ecbrcud119(31003931004U10047006)From Cofimvaba taxi rank join R61 and T36 to Tsomo, Ngqamakwe, Ndabakazi, join N2 to Kei River to East London and return.
- 7.1.1.4. Cofimvaba (Origin), Butterworth (Destination) ecbrcud120(31003931002F10047007)From Cofimvaba taxi rank join R61 and T36 to Tsomo, NNdabakazi to Butterworth and return.
- Cofimvaba (Origin), Durban Metro (Destination) ecbrcud117(31003921004R10047002)From Cofimvaba taxi rank join R61 to Ngcobo, Umthatha, join N2 via Tsolo to Qumbu, Mt Frere, Mt'Ayliff, Kokstad, Umzimkhulu join R56 to Durban.
- 7.1.1.6. Cofimvaba (Origin), Pretoria (Destination) ecbrcud118(3100391100HM10047005)From Cofimvaba taxi rank join R61 and N6 to Queenstown, Jamestown Aliwal North, Rouxville, Smithfield, Reedersburg, Bloemfontein, Welkom, Orkney, Klerksdorp, Rustenburg, join N1 to Johannesburg, Kroonstad, Parys, Vereeniging, Sasol, Pretoria and retun.
- 7.1.1.7. Cofimvaba (Origin), Cape Town CBD (City of Cape Town) (Destination) ecbrcud116(3100394209SS10047001)Taxi passengers and their personal effects from Cofimvaba taxi rank join R61 and N6 to Queenstown, Tarkastad, Cradock, Graafreinet join N9 to Arbdeen, Beaufort West, Langeen, Lainsburg, Tourism, Deperence, Worcester, Paarl, Khayelitsha, Langa, Gugulethu, Nyanga, Capetown and return the same route

1) AOECCHLB11256 2) Tunyiwe Olivia Madywabe 6309090983080 P.O. BOX 803, QUEENSTOWN, QUEENSTOWN, 5320 QUEENSTOWN UNCEDO TAXI ASSOCIATION

4) not available New OI 5) 1 x 21 (Seating)

- 7.1.) Proposed List of Routes
- 7.1.1.) Minibus taxi-type service
- 7.1.1.1. Queenstown (Origin), East London (Destination) ecbrcchd118(3100HT31004U10046129)From authorized Queenstown Rank, along N6 via Stutterheim, join Northeast Expressway, along Fitzpatrick Road to authorized East London Rank and

return

- 7.1.1.2. Queenstown (Origin), Lady Frere (Destination) ecbrcchd119(3100HT3100BC10046130)From authorized Queenstown Rank, along N6, join R396 to authorized Lady Frere Rank and return.
- 7.1.1.3. Queenstown (Origin), Dordrecht (Destination) ecbrcchd120(3100HT31004H10046131)From authorized Queenstown Rank, along R392 to authorized Dordrecht Rank and return.
- 7.1.1.4. Queenstown (Origin), Sterkstroom (Destination) ecbrcchd121(3100HT3100K210046132)From authorized Queenstown Rank, along N6, join R56 to authorized Sterkstroom Rank and return.
- 7.1.1.5. Queenstown (Origin), Steynsburg (Destination) ecbrcchd122(3100HT3100K310046133)From authorized Queenstown Rank, along N6, join R56 via Molteno to authorized Steynsburg Rank and return.
- 7.1.1.6. Queenstown (Origin), Ilinge (Queenstown) (Destination) ecbrcchd109(3100HT320AGM00046120)From authorized Queenstown rank, along N6 to Lessyton, Ezibeleni and Ilinge and return.
- 7.1.1.7. Queenstown (Origin), Thornhill (Tsolwana Rural) (Destination) ecbrcchd110(3100HT3200IJ10046121)From authorized Queenstown Rank, along R61 to Thornhill Rank and return.
- 7.1.1.8. Queenstown (Origin), Whittlesea/Sada (Destination) ecbrcchd111(3100HT3100MO00046122)From authorized Queenstown Rank, along N6, join R67 to authorized Whittlesea Rank and return.
- 7.1.1.9. Queenstown (Origin), Cofimvaba (Destination) ecbrcchd112(3100HT31003910046123)From authorized Queenstown Rank, along N6, join R61 to Cofimvaba Rank and return.
- 7.1.1.1 Queenstown (Origin), Umtata (Destination) ecbrcchd137(3100HT3100LI10046150)From authorized Queenstown Rank, along N6, along R61 via Cofimvaba and Engcobo to authorized Umtata Rank and return.
- 7.1.1.1 Queenstown (Origin), Durban CBD (Durban Metro) (Destination) ecbrcchd138(3100HT2206LS10046151)From authorized Queenstown Rank, along N6, along R61 via Cofimvaba to Umtata, along N2 via Qumbu and Mount Frere, bypassing Kokstad, along R56 via Umzimkulu and Pietermaritzburg, along N3 to authorized Durban Rank and return.
- 7.1.1.1 Queenstown (Origin), Butterworth (Destination) ecbrcchd113(3100HT31002F10046124)From authorized Queenstown Rank, along N6, along R61, join Tsomo Raod via Nqamakwe to Ndabakazi junction, join N2 to authorized Butterworth Rank and return.
- 7.1.1.1 Queenstown (Origin), Tarkastad (Destination) ecbrcchd114(3100HT3100KJ10046125)From authorized Queenstown Rank, along R61 to Tarkastad and return.
- 7.1.1.1 Queenstown (Origin), Queenstown (Destination) ecbrcchd108(3100HT3100HT00046119)From authorized Queenstown Rank, along Victoria Road to Mlungisi and return.
- 7.1.1.1 Queenstown (Origin), Burgersdorp (Destination) ecbrcchd123(3100HT31002C10046134)From authorized Queenstown Rank, along N6, join R56 to Molteno, along R397 to authorized Burgersdorp Rank and return.
- 7.1.1.1 Queenstown (Origin), Port Elizabeth (Destination) ecbrcchd124(3100HT3100NP10046135)From authorized Queenstown Rank, along N6 to R61, along R61 to R67, along R67 via Whittlesea, join N2 via Grahamstown to authorized Port Elizabeth Rank and return.
- 7.1.1.1 Queenstown (Origin), George (Destination) ecbrcchd125(3100HT41006410046136)From authorized Queenstown Rank, along N6 to R61, along R61 to R67, along R67 via Whittlesea, join N2 via Grahamstown, Port Elizabeth and Knysna to authorized George Rank and return.
- 7.1.1.1 Queenstown (Origin), George (Destination) ecbrcchd126(3100HT41006410046137)From authorized Queenstown Rank, along N6, along R61 via Cradock, join N9, along N9 via Graaff Reinet and Uniondale, join N12, along N12 to authorized George Rank and return.
- 7.1.1.1 Queenstown (Origin), Mosselbay (Destination) ecbrcchd127(3100HT4100EE10046139)From authorized Queenstown Rank, along N6 to R61, along R61 to R67, along R67 via Whittlesea, join N2 via Grahamstown, Port Elizabeth and George to authorized Mosselbay Rank and return.
- 7.1.1.2 Queenstown (Origin), Mosselbay (Destination) ecbrcchd128(3100HT4100EE10046140)From authorized Queenstown Rank, along N6, along R61 via Cradock, join N9, along N9 via Graaff Reinet and Uniondale, join N12, along N12 to George, along N2 to authorized Mosselbay Rank and return.
- 7.1.1.2 Queenstown (Origin), Cape Town CBD (City of Cape Town) (Destination) ecbrcchd129(3100HT4209SS10046141)From authorized Queenstown Rank, along N6, join R61, join R67 via Whittlesea, join N2 via Grahamstown and Somerset West to authorized Cape Town Rank and return.

- 7.1.1.2 Queenstown (Origin), Cape Town CBD (City of Cape Town) (Destination) ecbrcchd130(3100HT4209SS10046142)From authorized Queenstown Rank, along N6, join R61 via Cradock, join N9 via Graaff-Reinet and Uniondale, join N12 to Geoge, along N2 via Mossel Bay and Somerset West to authorized Cape Town Rank and return.
- 7.1.1.2 Queenstown (Origin), Cape Town CBD (City of Cape Town) (Destination) ecbrcchd131(3100HT4209SS10046143)From authorized Queenstown Rank, along N6, join R61 via Cradock, join N9 to Aberdeen, along R61 to Beaufort West, along N1 via Laingsburg and Paarl to authorized Cape Town Rank and return.
- 7.1.1.2 Queenstown (Origin), Sterkspruit (Destination) ecbrcchd132(3100HT3100K110046144)From authorized Queenstown Rank, along N6 via Jamestown to Aliwal North, along R58, along R392 via Herschel to authorized Sterkspruit Rank and return.
- 7.1.1.2 Queenstown (Origin), Welkom (Destination) ecbrcchd133(3100HT7100MF10046145)From authorized Queenstown Rank, along N6 via Aliwal North to Bloemfontein, along R30 via Theunissen to authorized Welkom Rank and return.
- 7.1.1.2 Queenstown (Origin), Cradock (Destination) ecbrcchd115(3100HT31003H10046126)From authorized Queenstown Rank, along R61 via Tarkastad to Cradock and return.
- 7.1.1.2 Queenstown (Origin), King Williams Town (Destination) ecbrcchd116(3100HT31009P10046127)From authorized Queenstown Rank, along N6 to Stutterheim, join R346 to authorized King Williams Town Rank and return.
- 7.1.1.2 Queenstown (Origin), Mdantsane (East London) (Destination) ecbrcchd117(3100HT3204IW10046128)From authorized Queenstown Rank, along N6 to Stutterheim, join R346 to King Williams Town, along N2 to authorized Mdantsane Rank and return
- 7.1.1.2 Queenstown (Origin), Johannesburg Other (Johannesburg South) (Destination) ecbrcchd134(3100HT12059J10046147)From authorized Queenstown Rank, along N6 via Aliwal North and Smithfield, join the N1 and bypass Bloemfontein, along N1 via Kroonstad and the Kroonval Toll Gate to authorized Johannesburg Rank and return.
- 7.1.1.3 Queenstown (Origin), Johannesburg Other (Johannesburg South) (Destination) ecbrcchd135(3100HT12059J10046148)From authorized Queenstown Rank, along N6 via Aliwal North to Bloemfontein, along R30 via Theunissen and Orkney to Klerksdorp, along N12 via Potchefstroom to authorized Johannesburg Rank and return.
- 7.1.1.3 Queenstown (Origin), Umtata (Destination) ecbrcchd136(3100HT3100LI10046149)From authorized Queenstown Rank, along N6, along R61, join Tsomo Raod via Nqamakwe to Ndabakazi junction, join N2, join Tsomo Raod via Nqamakwe to Ndabakazi junction, join N2 via Butterworth to authorized Umtata Rank and return.

1) AOECCHLB11273 2) XOLILE NDESI 7306225997083

1

4) not available New OL

6)

- 3) 689 NEW LOCATIO, CATHCART, CATHCART, 5310 QUEENSTOWN UNCEDO TAXI ASSOCIATION
- 5) 1 x 15 (Seating)

- 7.1.) Proposed List of Routes
- 7.1.1.) Minibus taxi-type service
- 7.1.1.1. Queenstown (Origin), Umtata (Destination) ecbrcchd136(3100HT3100LI10046149)From authorized Queenstown Rank, along N6, along R61, join Tsomo Raod via Nqamakwe to Ndabakazi junction, join N2, join Tsomo Raod via Nqamakwe to Ndabakazi junction, join N2 via Butterworth to authorized Umtata Rank and return.
- 7.1.1.2. Queenstown (Origin), Umtata (Destination) ecbrcchd137(3100HT3100LI10046150)From authorized Queenstown Rank, along N6, along R61 via Cofimvaba and Engcobo to authorized Umtata Rank and return.
- 7.1.1.3. Queenstown (Origin), Johannesburg Other (Johannesburg South) (Destination) ecbrcchd134(3100HT12059J10046147)From authorized Queenstown Rank, along N6 via Aliwal North and Smithfield, join the N1 and bypass Bloemfontein, along N1 via Kroonstad and the Kroonval Toll Gate to authorized Johannesburg Rank and return.
- 7.1.1.4. Queenstown (Origin), Johannesburg Other (Johannesburg South) (Destination) ecbrcchd135(3100HT12059J10046148)From authorized Queenstown Rank, along N6 via Aliwal North to Bloemfontein, along R30 via Theunissen and Orkney to Klerksdorp, along N12 via Potchefstroom to authorized Johannesburg Rank and return.
- 7.1.1.5. Queenstown (Origin), Tarkastad (Destination) ecbrcchd114(3100HT3100KJ10046125)From authorized Queenstown Rank, along R61 to Tarkastad and return.

- 7.1.1.6. Queenstown (Origin), Cradock (Destination) ecbrcchd115(3100HT31003H10046126)From authorized Queenstown Rank, along R61 via Tarkastad to Cradock and return.
- 7.1.1.7. Queenstown (Origin), King Williams Town (Destination) ecbrcchd116(3100HT31009P10046127)From authorized Queenstown Rank, along N6 to Stutterheim, join R346 to authorized King Williams Town Rank and return.
- 7.1.1.8. Queenstown (Origin), Mdantsane (East London) (Destination) ecbrcchd117(3100HT3204IW10046128)From authorized Queenstown Rank, along N6 to Stutterheim, join R346 to King Williams Town, along N2 to authorized Mdantsane Rank and return.
- 7.1.1.9. Queenstown (Origin), Sterkspruit (Destination) ecbrcchd132(3100HT3100K110046144)From authorized Queenstown Rank, along N6 via Jamestown to Aliwal North, along R58, along R392 via Herschel to authorized Sterkspruit Rank and return.
- 7.1.1.1 Queenstown (Origin), Welkom (Destination) ecbrcchd133(3100HT7100MF10046145)From authorized Queenstown Rank, along N6 via Aliwal North to Bloemfontein, along R30 via Theunissen to authorized Welkom Rank and return.
- 7.1.1.1 Queenstown (Origin), Cape Town CBD (City of Cape Town) (Destination) ecbrcchd130(3100HT4209SS10046142)From authorized Queenstown Rank, along N6, join R61 via Cradock, join N9 via Graaff-Reinet and Uniondale, join N12 to Geoge, along N2 via Mossel Bay and Somerset West to authorized Cape Town Rank and return.
- 7.1.1.1 Queenstown (Origin), Cape Town CBD (City of Cape Town) (Destination) ecbrcchd131(3100HT4209SS10046143)From authorized Queenstown Rank, along N6, join R61 via Cradock, join N9 to Aberdeen, along R61 to Beaufort West, along N1 via Laingsburg and Paarl to authorized Cape Town Rank and return.
- 7.1.1.1 Queenstown (Origin), Mosselbay (Destination) ecbrcchd128(3100HT4100EE10046140)From authorized Queenstown Rank, along N6, along R61 via Cradock, join N9, along N9 via Graaff Reinet and Uniondale, join N12, along N12 to George, along N2 to authorized Mosselbay Rank and return.
- 7.1.1.1 Queenstown (Origin), Cape Town CBD (City of Cape Town) (Destination) ecbrcchd129(3100HT4209SS10046141)From authorized Queenstown Rank, along N6, join R61, join R67 via Whittlesea, join N2 via Grahamstown and Somerset West to authorized Cape Town Rank and return.
- 7.1.1.1 Queenstown (Origin), George (Destination) ecbrcchd126(3100HT41006410046137)From authorized Queenstown Rank, along N6, along R61 via Cradock, join N9, along N9 via Graaff Reinet and Uniondale, join N12, along N12 to authorized George Rank and return.
- 7.1.1.1 Queenstown (Origin), Mosselbay (Destination) ecbrcchd127(3100HT4100EE10046139)From authorized Queenstown Rank, along N6 to R61, along R61 to R67, along R67 via Whittlesea, join N2 via Grahamstown, Port Elizabeth and George to authorized Mosselbay Rank and return.
- 7.1.1.1 Queenstown (Origin), Port Elizabeth (Destination) ecbrcchd124(3100HT3100NP10046135)From authorized Queenstown Rank, along N6 to R61, along R61 to R67, along R67 via Whittlesea, join N2 via Grahamstown to authorized Port Elizabeth Rank and return.
- 7.1.1.1 Queenstown (Origin), George (Destination) ecbrcchd125(3100HT41006410046136)From authorized Queenstown Rank, along N6 to R61, along R61 to R67, along R67 via Whittlesea, join N2 via Grahamstown, Port Elizabeth and Knysna to authorized George Rank and return.
- 7.1.1.1 Queenstown (Origin), Queenstown (Destination) ecbrcchd108(3100HT3100HT00046119)From authorized Queenstown Rank, along Victoria Road to Mlungisi and return.
- 7.1.1.2 Queenstown (Origin), Ilinge (Queenstown) (Destination) ecbrcchd109(3100HT320AGM00046120)From authorized Queenstown rank, along N6 to Lessyton, Ezibeleni and Ilinge and return.
- 7.1.1.2 Queenstown (Origin), Durban CBD (Durban Metro) (Destination) ecbrcchd138(3100HT2206LS10046151)From authorized Queenstown Rank, along N6, along R61 via Cofimvaba to Umtata, along N2 via Qumbu and Mount Frere, bypassing Kokstad, along R56 via Umzimkulu and Pietermaritzburg, along N3 to authorized Durban Rank and return.
- 7.1.1.2 Queenstown (Origin), Cofimvaba (Destination) ecbrcchd112(3100HT31003910046123)From authorized Queenstown Rank, along N6, join R61 to Cofimvaba Rank and return.
- 7.1.1.2 Queenstown (Origin), Butterworth (Destination) ecbrcchd113(3100HT31002F10046124)From authorized Queenstown Rank, along N6, along R61, join Tsomo Raod via Nqamakwe to Ndabakazi junction, join N2 to authorized Butterworth Rank and return.
- 7.1.1.2 Queenstown (Origin), Thornhill (Tsolwana Rural) (Destination) ecbrcchd110(3100HT3200IJ10046121)From authorized Queenstown Rank, along R61 to Thornhill Rank and return.

- 7.1.1.2 Queenstown (Origin), Whittlesea/Sada (Destination) ecbrcchd111(3100HT3100MO00046122)From authorized Queenstown Rank, along N6, join R67 to authorized Whittlesea Rank and return.
- 7.1.1.2 Queenstown (Origin), Steynsburg (Destination) ecbrcchd122(3100HT3100K310046133)From authorized Queenstown Rank, along N6, join R56 via Molteno to authorized Steynsburg Rank and return.
- Queenstown (Origin), Burgersdorp (Destination) ecbrcchd123(3100HT31002C10046134)From authorized Queenstown 7.1.1.2 Rank, along N6, join R56 to Molteno, along R397 to authorized Burgersdorp Rank and return.
- Queenstown (Origin), Dordrecht (Destination) ecbrcchd120(3100HT31004H10046131)From authorized Queenstown 7.1.1.2 Rank, along R392 to authorized Dordrecht Rank and return.
- 7.1.1.2 Queenstown (Origin), Sterkstroom (Destination) ecbrcchd121(3100HT3100K210046132)From authorized Queenstown Rank, along N6, join R56 to authorized Sterkstroom Rank and return.
- Queenstown (Origin), East London (Destination) ecbrcchd118(3100HT31004U10046129)From authorized Queenstown Rank, along N6 via Stutterheim, join Northeast Expressway, along Fitzpatrick Road to authorized East London Rank and return.
- 7.1.1.3 Queenstown (Origin), Lady Frere (Destination) ecbrcchd119(3100HT3100BC10046130)From authorized Queenstown Rank, along N6, join R396 to authorized Lady Frere Rank and return.

1) AOECCHLB11317 2) KHANYISILE QEQE 8605075461085

3) 70 DUNN STREET, INDWE, INDWE, 5445 INDWE TAXI ASSOCIATION

4) not available

5) 1 x 21 (Seating)

New OL 6)

- 7.1.) Proposed List of Routes
- 7.1.1.) Minibus taxi-type service
- 7.1.1.1. Indwe (Origin), Dordrecht (Destination) ecbrcchd038(31008I31004H00046016)From Indwe Rank, along R56, dropping off and picking up passengers at Farms, continue along R56 to Dordrecht Rank and return.
- 7.1.1.2. Indwe (Origin), Lady Frere (Destination) ecbrcchd039(31008I3100BC00046017)From Indwe Rank, along R56, dropping off and picking up passengers at Villages, join R396 to Villages, continue along R396 to Lady Frere Rank and return.
- 7.1.1.3. Indwe (Origin), Elliot (Destination) ecbrcchd040(31008I31005410046018)From Indwe Rank, along R56, dropping off and picking up passengers at Ida, continue along R56 to Elliot Rank and return.
- 7.1.1.4. Indwe (Origin), Cala (Destination) ecbrcchd041(31008I31002G10046019)From Indwe Rank, along R56, dropping off and picking up passengers at Villages, join R396 to Villages, continue along R396 to Cala Rank and return.
- 7.1.1.5. Indwe (Origin), Queenstown (Destination) ecbrcchd042(31008I3100HT10046020)From Indwe Rank, along R56, join R392, join R396 to authorized Queenstown Rank and return.
- 7.1.1.6. Indwe (Origin), Cape Town CBD (City of Cape Town) (Destination) ecbrcchd043(31008I4209SS10046021)From authorized indwe Rank, along R56 via Molteno to Middelburg, along R398 to N1, along N1 via Beaufort West and Laingsburg to authorized Cape Town Rank and return.
- 7.1.1.7. Indwe (Origin), Johannesburg Other (Johannesburg South) (Destination) ecbrcchd044(31008I12059J10046022)From authorized Indwe Rank, along R56, join N6 via Aliwal North and Smithfield, join the N1 and bypass Bloemfontein, along N1 via Kroonstad to authorized Johannesburg Rank and return.
- 7.1.1.8. Indwe (Origin), Durban Metro (Destination) ecbrcchd045(31008I21004R10046023)From authorized Indwe Rank, along R56 via Elliot, along R396 via Maclear and Tsolo, join N2 via Port Shepstone to authorized Durban Rank and return.
- 7.1.1.9. Indwe Taxi Rank (Origin), Cape Town Taxi Rank (Cape Town) (Destination) ecbrcchd0046(30013C4000WB10201398)From Indwe Taxi Rank join R56 towards Dordrecht, Molteno, Steynsburg, Middleburg, join N10 via Hannover, join N1 via Richmond, Three Sisters, Beaufort West, Laingsburg, Worcester, Paarl or join N9 via Graaff-Reinet, Arbedeen or join R392 via Queenstown or join R61 via Tarkastad, Cradock or join R67 via Whittlesea, Fortbeaufort, Grahamstown, join N2 towards Port Elizabeth, Humansdorp, Plettenberg bay, Knysna, Wilderness, George, Mosselbay, Riversdale, Heidelberg, Swellendam, join R318 via Montagu, Robertson, Ashton, Villersdorp, Caledon, Cansbaai, Harmanus, Grabouw, Somerset West, Strand, Ceres, Boland Areas, Khayelitsha, Nyanga, Phillipi, Langa, Mfuleni, Mitchelsplain or join R56 via De Aar, Britstown, Prieska, Upington or join N7 via Malmasberry, Houtbay, Simonstown or join N9 via Willowmore, Uniondale or join N12 via Oudtshoorn, Ladysmith to Cape Town Taxi Rank and return either way on the same route.

- 7.1.1.1 Indwe Taxi Rank (Origin), MESSINA TAXI RANK (Destination) ecbrcchd0047(30013C5001CQ10201400)From Indwe Taxi Rank join R56 via Dordrecht join N6 via Jamestown, Aliwal North, Rouxville, Smithfield, Redersburg, Bloemfontein join N1 via Ventersburg, Kroonstad, Johannesburg or join R56 via Elliot, Barkley East, turn right via Sterkspruit, Zastron, Wepener, Lady Brand, Dewetsdorp, Hobhouse, Tweespruit, Senekal, Petrustein, Helbron, Sasolburg, Vereeniging, Germiston, Meyerton, Alberton, Boksburg, Benoni, Brakpan, Springs, Kempton Park, Tembisa, Sandton, Randburg, Krugersdorp, Roodepoort, Randfontein, Soweto, Westonaria, Carletonville, Rustenburg, Marikana, Brits, Garankuwa, Mabopane, Themba, Modimolle or join R30 via Virginia, Welkom, Odendaalsrus, Bothaville, Orkney, Stilfontein, Klerksdorp, Potchefstroom, Sebokeng, Vanderbeilpark, Lichtenburg, Parys, Foschville, Evaton, Nigel, Springs or join R26 via Lady brand, Ficksburg, Fouriesburg, Bethlehem, Harrismith, Vrede, Standerton, Ermelo join N17 via Bethel, Secunda join R35 via Middleburg join N4 towards via Komatipoort to Musina and return either way on the same route.
- 7.1.1.1 Indwe Taxi Rank (Origin), Durban Taxi Rank (Destination) ecbrcchd0048(30013C20018410201403)From Indwe Taxi Rank join R56 via Elliot, Ugie, Maclear, Mount Fletcher, Matatiele, Kokstad or towards Tsolo join N2 via Engcobo, Umtata, Qumbu, Mount Ayliff or towards UMzimkhulu, Harding, Port Shepstone, Richmond, Pietmaritzburg, join N3 to Durban Taxi Rank and return either way on the same route.
- 7.1.1.1 Indwe Taxi Rank (Origin), Indwe (Indwe) (Destination) ecbrcchd0049(30013C3202NR00201407)From Indwe Taxi Rank via Vukani Village, Guba Farms, Guba Hoek, Platkop, Machibeni, Mhlanga, Mgwalana, Lupapasi, Mceula, Hala No. 1 Hala No. 2, Ida Farms, and all surrounding farms and return back to Indwe Taxi Rank either way.

1) AOECCHLB10610 2) SITHEMBELE NKELE 5508055180084 3) P O BOX 4, ENGCOBO, ENGCOBO, 5050 United Engcobo Taxi Association

4) not available New OL 5) 1 x 15 (Seating)

6) Gazette Number: CHRIS HANI (20 Oct 2015)

- 7.1.) Proposed List of Routes
- 7.1.1.) Minibus taxi-type service
- 7.1.1.1. Engcobo (Origin), JOHANNESBURG PARK CITY MAIN TAXI RANK (Destination) ecbrcchd2442(31005D1001S010200559)From Engcobo via Elliot, Barkly East, Lady Grey, Sterkspruit, Zastron, Wepener, Hobhouse, Tweespruit, Verkeerdevlei, join N1 via Lady Brand, Clocolan, Wellington, Senekal, Heilbron, Sasolburg, Vereeniging, Natalspruit, Germiston, Voslorus, Daveyton, Witbank or via Indwe, Dordrecht, Jamestown, Aliwal North, Rouxville, Smithfield, Redersburg, Bloemfontein, join N1 via Wynburg, Ventersburg, Kroonstad, Pretoria, Polokwane, or via Brandfort, Theunissen, Welkom, Virginia, Orkney, Klerksdorp, Ventersdorp, Rustenburg, Northern, Thabazimbi, Liphalele, or via Parys, Fochville Carletonville to Johannesburg and return either way
- 7.1.1.2. Engcobo (Origin), Cape Town Taxi Rank(Cape Town) (Destination) ecbrcchd2441(31005D4000WB10200558)From Engcobo Taxi Rank via Tsomo, Cofimvaba, Queenstown, take R61 via Tarkastad, Cradock join Graaff-Reinet, Aberdeen, Bloemfontein, Leeu-Gamka, Laingsburg, Toiseriver, Worcester, Paarl take N6 via Cathcart, Stutterheim, King William's Town, East London, Port Alfred, Alexandria, or join R67 via Whittlesea, Fort Beaufort, Grahamstown, join N2 via Port Elizabeth, Humansdorp, Plettenberg bay, Knysna, Wilderness, George, Mosselbay, Riversdale, Heideberg, Swellendam via Montagu or join R72 via Durbanville, Bellville, Milnerton, Kraaifontein, Kuilsriver, Stellenbosch join N2 via Caledon, Campsbay, Grabouw, Somerset west, Strand or join R397 via Molteno, Burgersdorp, Bethuli, Steynsberg, Middleburg or join N9 via Willowmore, Uniondale join N12 via Oudtshoorn, join R62 via Ladysmith, via Ceres, Wellington, Boland area, Khayelitsha, Nyanga, Phillipi, Langa to Cape Town and return either way.
- 7.1.1.3. Engcobo (Origin), Durban Taxi Rank (Destination) ecbrcchd2440(31005D20018410200557)From Engcobo Taxi Rang towards Mqanduli via Idutywa, Port St Johns, Lusikisiki, Flagstaff, Bizana, Port Edward or via Bulwa, Underberg, Bethlehem, Villiers, Standerton or towards Umtata via Tsolo Qumbu, Mount Frere, Mount Ayliff, Kokstad, Umzimkulu, Ixopo, Pietermaritzburg or via Portshepston to Durban and return either way.
- 7.1.1.4. Engcobo (Origin), Kokstad (Destination) ecbrcchd238(31005D21009Z10047010)Passengers and their personal effects from Ngcobo join R61 to Umthatha join N2 to Tsolo, Qumbu, Mt'Frere, Mt' Ayliff, Kokstad, Mgababa and return
- Engcobo (Origin), Paarl (Destination) ecbrcchd239(31005D4100GH10047011)From Ngcobo taxi rank join R61 to Tsomo, Cofimvaba, Queenstown, Tarkatad, Cradock, Graafreinet, Arbedeen, Beaufort West, Lynsburg, Toiseriver, Wocester, Paarl and return
- 7.1.1.6. Engcobo (Origin), Cape Town CBD (City of Cape Town) (Destination) ecbrcchd240(31005D4209SS10047012)From Ngcobo taxi rank join R61 to Umthatha via Mqanduli, join N2 to Idutywa, Butterworth, East London, King Williams'town, Grahamstown, Port Elizabeth, Cape Town and return.
- 7.1.1.7. Engcobo (Origin), Bizana (Destination) ecbrcchd241(31005D31001F10047013)From Ngcobo taxi rank join R61 to Umthatha Lebode, Nggeleni, Port St Johns, Flagstaff, Bizana and return
- 7.1.1.8. Engcobo (Origin), Pretoria (Destination) ecbrcchd242(31005D1100HM10047014)From Ngcobo taxi rank join N1 to Bloemfontein, Germiston, Johannesburg, Pretoria and return.
- 7.1.1.9. Engcobo (Origin), Pietermaritzburg (PMB/Msunduzi) (Destination) ecbrcchd243(31005D22068T10047015)From Ngcobo taxi rank join R61 to Umthatha join N2 to Umzimkhulu join R56 to Matatiele, Mt'Fletcher, Ixhopo, Richmond, Pietermaritzburg and return
- 7.1.1.1 Engcobo (Origin), Welkom (Via Point 1), Rustenburg (Via Point 2), Klerksdorp (Destination) ecbrcchd244(31005D61009S10047016)From Ngcobo taxi rank join R30 to Welkom, Rusternburg, Klerksdorp and return on the same route

1) AOECCHLB10939 2) T MAHLASELA 4906115683082

New OL

3) PO BOX 506, COFIMVABA, COFIMVABA, 5380 COFIMVABA TAXI ASSOCIATION

5) 1 x 15 (Seating)

4) not available 6)

- 7.1.) Proposed List of Routes
- 7.1.1.) Minibus taxi-type service
- 7.1.1.1. Cofimvaba (Origin), Butterworth (Destination) ecbrcud120(31003931002F10047007)From Cofimvaba taxi rank join R61 and T36 to Tsomo, NNdabakazi to Butterworth and return.

493

- 7.1.1.2. Cofimvaba (Origin), East London (Destination) ecbrcud119(31003931004U10047006)From Cofimvaba taxi rank join R61 and T36 to Tsomo, Ngqamakwe, Ndabakazi, join N2 to Kei River to East London and return.
- 7.1.1.3. Cofimvaba (Origin), Pretoria (Destination) ecbrcud118(3100391100HM10047005)From Cofimvaba taxi rank join R61 and N6 to Queenstown, Jamestown Aliwal North, Rouxville, Smithfield, Reedersburg, Bloemfontein, Welkom, Orkney, Klerksdorp, Rustenburg, join N1 to Johannesburg, Kroonstad, Parys, Vereeniging, Sasol, Pretoria and retun.
- 7.1.1.4. Cofimvaba (Origin), Durban Metro (Destination) ecbrcud117(31003921004R10047002)From Cofimvaba taxi rank join R61 to Ngcobo, Umthatha, join N2 via Tsolo to Qumbu, Mt Frere, Mt'Ayliff, Kokstad, Umzimkhulu join R56 to Durban.
- 7.1.1.5. Cofimvaba (Origin), Cape Town CBD (City of Cape Town) (Destination) ecbrcud116(3100394209SS10047001)Taxi passengers and their personal effects from Cofimvaba taxi rank join R61 and N6 to Queenstown, Tarkastad, Cradock, Graafreinet join N9 to Arbdeen, Beaufort West, Langeen, Lainsburg, Tourism, Deperence, Worcester, Paarl, Khayelitsha, Langa, Gugulethu, Nyanga, Capetown and return the same route
- 7.1.1.6. Cofimvaba (Origin), King Williams Town (Destination) ecbrcud121(31003931009P10047008)From Cofimvaba taxi rank join R61 and N6 to Cathcart, Stutterheim to King William's town and return
- 7.1.1.7. Cofimvaba (Origin), Port Elizabeth (Destination) ecbrcud122(3100393100NP10047009)From Cofimvaba taxi rank join T61 and N6 to Cathcart, Seymour, Fort Beafort, Grahamstown join N2 to Port Elizabeth and return on the same route with passengers.

1) AOECCHLB109412) CDA Constraction 10300027v0002

3) Box 457, Plot 6103, Cradock, 5880

4) not available New OL 5) 1 x 21 (Seating)

6)

Gazette Number: CHRIS HANI (20 Oct 2015)

- 7.1.) Proposed List of Routes
- 7.1.1.) Charter service
- 7.1.1.1. Cradock (Origin), Cradock (Destination) ecbrcchdchar009(31003H31003H00135990)The conveyence of persons and their personal effects on pre-arranged trips from Cradock to points within RSA and return back. No passengers to be picked up on the route

1) AOECCHLB10973 2) B MQWEBA 6706235674088 New OL

3) R366 WHITE CITY, QUEENSTOWN, QUEENSTOWN, 5320 QUEENSTOWN UNCEDO TAXI ASSOCIATION

4) not available

5) 1 x 13 (Seating)

6)

- 7.1.) Proposed List of Routes
- 7.1.1.) Minibus taxi-type service
- 7.1.1.1. Queenstown (Origin), Queenstown (Destination) ecbrcchd108(3100HT3100HT00046119)From authorized Queenstown Rank, along Victoria Road to Mlungisi and return.
- 7.1.1.2. Queenstown (Origin), Ilinge (Queenstown) (Destination) ecbrcchd109(3100HT320AGM00046120)From authorized Queenstown rank, along N6 to Lessyton, Ezibeleni and Ilinge and return.
- 7.1.1.3. Queenstown (Origin), Thornhill (Tsolwana Rural) (Destination) ecbrcchd110(3100HT3200IJ10046121)From authorized Queenstown Rank, along R61 to Thornhill Rank and return.
- 7.1.1.4. Queenstown (Origin), Whittlesea/Sada (Destination) ecbrcchd111(3100HT3100MO00046122)From authorized Queenstown Rank, along N6, join R67 to authorized Whittlesea Rank and return.
- 7.1.1.5. Queenstown (Origin), Cofimvaba (Destination) ecbrcchd112(3100HT31003910046123)From authorized Queenstown Rank, along N6, join R61 to Cofimvaba Rank and return.
- 7.1.1.6. Queenstown (Origin), Butterworth (Destination) ecbrcchd113(3100HT31002F10046124)From authorized Queenstown Rank, along N6, along R61, join Tsomo Raod via Ngamakwe to Ndabakazi junction, join N2 to authorized Butterworth Rank and return.
- 7.1.1.7. Queenstown (Origin), Tarkastad (Destination) ecbrcchd114(3100HT3100KJ10046125)From authorized Queenstown Rank, along R61 to Tarkastad and return.
- 7.1.1.8. Queenstown (Origin), Cradock (Destination) ecbrcchd115(3100HT31003H10046126)From authorized Queenstown Rank, along R61 via Tarkastad to Cradock and return.

- 7.1.1.9. Queenstown (Origin), King Williams Town (Destination) ecbrcchd116(3100HT31009P10046127)From authorized Queenstown Rank, along N6 to Stutterheim, join R346 to authorized King Williams Town Rank and return.
- 7.1.1.1 Queenstown (Origin), Mdantsane (East London) (Destination) ecbrcchd117(3100HT3204IW10046128)From authorized Queenstown Rank, along N6 to Stutterheim, join R346 to King Williams Town, along N2 to authorized Mdantsane Rank and return.
- 7.1.1.1 Queenstown (Origin), East London (Destination) ecbrcchd118(3100HT31004U10046129)From authorized Queenstown Rank, along N6 via Stutterheim, join Northeast Expressway, along Fitzpatrick Road to authorized East London Rank and return.
- 7.1.1.1 Queenstown (Origin), Lady Frere (Destination) ecbrcchd119(3100HT3100BC10046130)From authorized Queenstown Rank, along N6, join R396 to authorized Lady Frere Rank and return.
- 7.1.1.1 Queenstown (Origin), Dordrecht (Destination) ecbrcchd120(3100HT31004H10046131)From authorized Queenstown Rank, along R392 to authorized Dordrecht Rank and return.
- 7.1.1.1 Queenstown (Origin), Sterkstroom (Destination) ecbrcchd121(3100HT3100K210046132)From authorized Queenstown Rank, along N6, join R56 to authorized Sterkstroom Rank and return.
- 7.1.1.1 Queenstown (Origin), Steynsburg (Destination) ecbrcchd122(3100HT3100K310046133)From authorized Queenstown Rank, along N6, join R56 via Molteno to authorized Steynsburg Rank and return.
- 7.1.1.1 Queenstown (Origin), Burgersdorp (Destination) ecbrcchd123(3100HT31002C10046134)From authorized Queenstown Rank, along N6, join R56 to Molteno, along R397 to authorized Burgersdorp Rank and return.
- 7.1.1.1 Queenstown (Origin), Port Elizabeth (Destination) ecbrcchd124(3100HT3100NP10046135)From authorized Queenstown Rank, along N6 to R61, along R61 to R67, along R67 via Whittlesea, join N2 via Grahamstown to authorized Port Elizabeth Rank and return.
- 7.1.1.1 Queenstown (Origin), George (Destination) ecbrcchd125(3100HT41006410046136)From authorized Queenstown Rank, along N6 to R61, along R61 to R67, along R67 via Whittlesea, join N2 via Grahamstown, Port Elizabeth and Knysna to authorized George Rank and return.
- 7.1.1.1 Queenstown (Origin), George (Destination) ecbrcchd126(3100HT41006410046137)From authorized Queenstown Rank, along N6, along R61 via Cradock, join N9, along N9 via Graaff Reinet and Uniondale, join N12, along N12 to authorized George Rank and return.
- 7.1.1.2 Queenstown (Origin), Mosselbay (Destination) ecbrcchd127(3100HT4100EE10046139)From authorized Queenstown Rank, along N6 to R61, along R61 to R67, along R67 via Whittlesea, join N2 via Grahamstown, Port Elizabeth and George to authorized Mosselbay Rank and return.
- 7.1.1.2 Queenstown (Origin), Mosselbay (Destination) ecbrcchd128(3100HT4100EE10046140)From authorized Queenstown Rank, along N6, along R61 via Cradock, join N9, along N9 via Graaff Reinet and Uniondale, join N12, along N12 to George, along N2 to authorized Mosselbay Rank and return.
- 7.1.1.2 Queenstown (Origin), Cape Town CBD (City of Cape Town) (Destination) ecbrcchd129(3100HT4209SS10046141)From authorized Queenstown Rank, along N6, join R61, join R67 via Whittlesea, join N2 via Grahamstown and Somerset West to authorized Cape Town Rank and return.
- 7.1.1.2 Queenstown (Origin), Cape Town CBD (City of Cape Town) (Destination) ecbrcchd130(3100HT4209SS10046142)From authorized Queenstown Rank, along N6, join R61 via Cradock, join N9 via Graaff-Reinet and Uniondale, join N12 to Geoge, along N2 via Mossel Bay and Somerset West to authorized Cape Town Rank and return.
- 7.1.1.2 Queenstown (Origin), Cape Town CBD (City of Cape Town) (Destination) ecbrcchd131(3100HT4209SS10046143)From authorized Queenstown Rank, along N6, join R61 via Cradock, join N9 to Aberdeen, along R61 to Beaufort West, along N1 via Laingsburg and Paarl to authorized Cape Town Rank and return.
- 7.1.1.2 Queenstown (Origin), Sterkspruit (Destination) ecbrcchd132(3100HT3100K110046144)From authorized Queenstown Rank, along N6 via Jamestown to Aliwal North, along R58, along R392 via Herschel to authorized Sterkspruit Rank and return
- 7.1.1.2 Queenstown (Origin), Welkom (Destination) ecbrcchd133(3100HT7100MF10046145)From authorized Queenstown Rank, along N6 via Aliwal North to Bloemfontein, along R30 via Theunissen to authorized Welkom Rank and return.
- 7.1.1.2 Queenstown (Origin), Johannesburg Other (Johannesburg South) (Destination) ecbrcchd134(3100HT12059J10046147)From authorized Queenstown Rank, along N6 via Aliwal North and Smithfield, join the N1 and bypass Bloemfontein, along N1 via Kroonstad and the Kroonval Toll Gate to authorized Johannesburg

Rank and return.

- 7.1.1.2 Queenstown (Origin), Johannesburg Other (Johannesburg South) (Destination) ecbrcchd135(3100HT12059J10046148)From authorized Queenstown Rank, along N6 via Aliwal North to Bloemfontein, along R30 via Theunissen and Orkney to Klerksdorp, along N12 via Potchefstroom to authorized Johannesburg Rank
- 7.1.1.2 Queenstown (Origin), Umtata (Destination) ecbrcchd136(3100HT3100LI10046149)From authorized Queenstown Rank, along N6, along R61, join Tsomo Raod via Ngamakwe to Ndabakazi junction, join N2, join Tsomo Raod via Ngamakwe to Ndabakazi junction, join N2 via Butterworth to authorized Umtata Rank and return.
- 7.1.1.3 Queenstown (Origin), Umtata (Destination) ecbrcchd137(3100HT3100LI10046150)From authorized Queenstown Rank, along N6, along R61 via Cofimvaba and Engcobo to authorized Umtata Rank and return.
- 7.1.1.3 Queenstown (Origin), Durban CBD (Durban Metro) (Destination) ecbrcchd138(3100HT2206LS10046151)From authorized Queenstown Rank, along N6, along R61 via Cofimvaba to Umtata, along N2 via Qumbu and Mount Frere, bypassing Kokstad, along R56 via Umzimkulu and Pietermaritzburg, along N3 to authorized Durban Rank and return.

1) AOECCHLB110102) Z H Mpolo 5612085711080

4) not available

6)

New OL

MACHIBINI-ILINGE TAXI ORGANISATION 5) 1 x 13 (Seating)

Gazette Number: CHRIS HANI (20 Oct 2015)

3) P.O.Box 266, Queenstown, Queenstown, 5320

- 7.1.) Proposed List of Routes
- 7.1.1.) Minibus taxi-type service
- 7.1.1.1. Machibini (Origin), Lady Frere (Destination) ecbrochd0726(3001DR3100BC10209176)From Machibini, Mamfeneni, Mampondweni, Kopisi, Strongyard, Fransbury, Mtebele, Tyutyutyu, taking DR08571 join R41 to Lady Frere, drop off and pick up and return on the same route.
- 7.1.1.2. Machibini (Origin), Queenstown (Destination) ecbrcochd0725(3001DR3100HT00209175)From Machibini, Mamfeneni, Mampondweni, Kopisi, Strongyard, Fransbury, Mtebele, Tyutyutyu taking DR08571, via Ilinge, join R61 to Queenstown drop off and pick up and return on the same route.
- 7.1.1.3. Machibini (Origin), Durban Taxi Rank (Destination) ecbrochd0724(3001DR20018410209174)From Machibini taking DR08571 join R61 via Cofimvaba, Ngcobo or via Tsomo, Ngqamakhwe, via Butterworth, Idutywa, Mthatha, Tsolo, Qumbu, Mount Frere, Mount Ayliff, Kokstad, Harding, Portshepstone, Scotburough, Umgababa, Manzimtoti, Cleremont, Umlazi or join R61 Mthatha, via Port St Johns, Lusikisiki, Flagstaff, Bizana, Margate, Port Shepstone or join R54 from Kokstad via Mzimkhulu, Ixopo, Richmond, Pietermaritzburg, join N3 via Pinetown or join R41 via Lady Frere, Cala join R56 via Elliot, Ugie, Maclear, Mount Fletcher, Matatiele, Kokstad, Harding, Port Shepstone, Scotburough, Umgababa, Manzimtoti, Cleremont, Umlazi to Durban Taxi Rank, drop off and pick up and return either way on the same route.
- 7.1.1.4. Machibini (Origin), Cape Town Taxi Rank(Cape Town) (Destination) ecbrochd0723(3001DR4000WB10209173)From Machibini taking DR08571 join N6/R61 via Queenstown, via King William's Town, Peddie, Grahamstown, Port Elizabeth, Jeffrey's Bay, Humansdorp, Storms River, Plettenberg Bay, Knysna, Wilderness, George, Mossel Bay, Riversdale, Herdelberg, Swellendam, via Montagu, Robertson, Ashton, Villiersdorp, Gransbaai, Macassar, via Khayelitsha, Phillipi, (Joe Ggabi Rank), via Nyanga Rank, drop off, Gugulethu, Langa Rank drop off or from R61 join R67 towards Whittlesea via Fort Beaufort, Adelaide, Bedford, Cookhouse, Somerset East, join N9 via Abardeen, Graaff-Reinet, Beaufort West, Laingsburg, Worcester, Paarl, Belville, Kuilsrivier, Mfuleni, Delft, Khayelitsha, Phillipi, Nyanga, Gufulethu, Langa or join R61 via Queenstown, Tarkastad, Cradock, join N1 via Graaff-Reinet or join N6 towards Jamestown, turn left and join R397 via Sterkstroom, Molteno, Burgersdorp, Bethulie, join R56 via Steynsburg, Middleburg, join N10 via Hanover, De Aar, Britstown, Priska, Upington, join N14 via Springbok, join N7 via Malmesbury, Danoon, Tygerburg, Milnerton, Houtbay, Simonstown to Cape Town Taxi Rank, drop off and pick up and return either way on the same route.
- 7.1.1.5. Machibini (Origin), Messina (Destination) ecbrochd0722(3001DR5100DI10209172)From Machibini taking DR08571 and join N6/R61 via Queenstown, Jamestown, Aliwal North, Rouxville, Smithfield, Reddersberg, via Mangaung, Bloemfontein, join N1 via Kroonstad, Viljoenskroon, Vanderbijlpark, Vereeniging, Sharpville, Sebokeng, Evaton, Helderberg, Nigel, Devos, Alberton, Carletonville, Germiston, Springs, Benoni, Delmas, Johannesburg, join M1 via Soweto, Roodeport, Randfontein, Randburg, Krufersdorp, Britz, Mahikeng, Marikana, Rustenburg, Notham, or join R41 via Lady Frere, Cala join R56 via Elliot, turn left near Spar and join R58 via Barkley East, Lady Grey, Aliwal North, or join R41 and turn right and join R56 towards Dordrecht, Indwe, Elliot, or from R58 turn rigth towards Herschel, via Sterkspruit, Zastron, or join R30 cia Ventersdorp, Coligny, Koster, Lichtenburg, Bakerville, Mafikeng, Notham, Gambly, Marikana, via Rustenburg, Makgolwaneng, Thabazimbi, Modintle, or join R21 via Kempton Park, Tembisa, Pretoria, Ga-Rankuwa, Mabopane, Soshanguve, Marokolng, Temba, Bela-Bela, Morgophong, Mokopane, Seshego, Tzaneen, Duivelskloof, Soekmekaar, or via Brandfort, Theunissen, Virginia, Welkom, Oendalsrus, Alanridge, Vredfort, Parys, Vierfontein, Orkney, Klerksdorp, Stilfontein, Potchefstroom, Delmas, Ogies, Westonoria, Orange Farm, Johannesburg, join N1 via Polokwana, Makhado, Thohoyandou or join Road towards Thaba Nchu, via Botshabelo, or join join R26 via Zastron, Wepenaar, join R701 via Hobhouse, Ladybrandt, Chlokolan, Ficksburg, Fourisburg, Clarens, Kestel, Bethelehem, Waden, Reitz, Cornelia, Villiers,

Standerton, Morgenza, Emerlo, Bethal, Hendriena, Stoffberg, Globlersdal, Malherble's Halt, Roedlan, Zebediela, Tzaneen, Duivelskloof, Soekmekaar, Makhado, Thohoyandou to Messina, drop off and pick up and return either way on the same route.

1) AOECCHLB11048 2) MANDISI MBANGI 8212045489088

3) P.O. BOX 506, COFIMVABA, COFIMVABA, 5380 COFIMVABA TAXI ASSOCIATION

4) not available New OL

5) 1 x 15 (Seating)

6)

Gazette Number: CHRIS HANI (20 Oct 2015)

- 7.1.) Proposed List of Routes
- 7.1.1.) Minibus taxi-type service
- 7.1.1.1. Cofimvaba (Origin), Port Elizabeth (Destination) ecbrcud122(3100393100NP10047009)From Cofimvaba taxi rank join T61 and N6 to Cathcart, Seymour, Fort Beafort, Grahamstown join N2 to Port Elizabeth and return on the same route with passengers.
- 7.1.1.2. Cofimvaba (Origin), King Williams Town (Destination) ecbrcud121(31003931009P10047008)From Cofimvaba taxi rank join R61 and N6 to Cathcart, Stutterheim to King William's town and return
- 7.1.1.3. Cofimvaba (Origin), Butterworth (Destination) ecbrcud120(31003931002F10047007)From Cofimvaba taxi rank join R61 and T36 to Tsomo, NNdabakazi to Butterworth and return.
- 7.1.1.4. Cofimvaba (Origin), East London (Destination) ecbrcud119(31003931004U10047006)From Cofimvaba taxi rank join R61 and T36 to Tsomo, Ngqamakwe, Ndabakazi, join N2 to Kei River to East London and return.
- 7.1.1.5. Cofimvaba (Origin), Pretoria (Destination) ecbrcud118(3100391100HM10047005)From Cofimvaba taxi rank join R61 and N6 to Queenstown, Jamestown Aliwal North, Rouxville, Smithfield, Reedersburg, Bloemfontein, Welkom, Orkney, Klerksdorp, Rustenburg, join N1 to Johannesburg, Kroonstad, Parys, Vereeniging, Sasol, Pretoria and retun.
- 7.1.1.6. Cofimvaba (Origin), Durban Metro (Destination) ecbrcud117(31003921004R10047002)From Cofimvaba taxi rank join R61 to Ngcobo, Umthatha, join N2 via Tsolo to Qumbu, Mt Frere, Mt'Ayliff, Kokstad, Umzimkhulu join R56 to Durban.
- 7.1.1.7. Cofimvaba (Origin), Cape Town CBD (City of Cape Town) (Destination) ecbrcud116(3100394209SS10047001)Taxi passengers and their personal effects from Cofimvaba taxi rank join R61 and N6 to Queenstown, Tarkastad, Cradock, Graafreinet join N9 to Arbdeen, Beaufort West, Langeen, Lainsburg, Tourism, Deperence, Worcester, Paarl, Khayelitsha, Langa, Gugulethu, Nyanga, Capetown and return the same route

1) AOECCHLB11067 2) N F KONI 7706140509089

3) P.O. BOX 803, QUEENSTOWN, QUEENSTOWN, 5320 QUEENSTOWN UNCEDO TAXI ASSOCIATION

4) not available New OL

5) 1 x 15 (Seating)

6)

Gazette Number: CHRIS HANI (20 Oct 2015)

- 7.1.) Proposed List of Routes
- 7.1.1.) Minibus taxi-type service
- 7.1.1.1. Queenstown (Origin), Queenstown (Destination) ecbrcchd108(3100HT3100HT00046119)From authorized Queenstown Rank, along Victoria Road to Mlungisi and return.
- 7.1.1.2. Queenstown (Origin), Ilinge (Queenstown) (Destination) ecbrcchd109(3100HT320AGM00046120)From authorized Queenstown rank, along N6 to Lessyton, Ezibeleni and Ilinge and return.
- 7.1.1.3. Queenstown (Origin), Thornhill (Tsolwana Rural) (Destination) ecbrcchd110(3100HT3200IJ10046121)From authorized Queenstown Rank, along R61 to Thornhill Rank and return.
- 7.1.1.4. Queenstown (Origin), Whittlesea/Sada (Destination) ecbrcchd111(3100HT3100MO00046122)From authorized Queenstown Rank, along N6, join R67 to authorized Whittlesea Rank and return.
- 7.1.1.5. Queenstown (Origin), Cofimvaba (Destination) ecbrcchd112(3100HT31003910046123)From authorized Queenstown Rank, along N6, join R61 to Cofimvaba Rank and return.
- 7.1.1.6. Queenstown (Origin), Butterworth (Destination) ecbrcchd113(3100HT31002F10046124)From authorized Queenstown Rank, along N6, along R61, join Tsomo Raod via Nqamakwe to Ndabakazi junction, join N2 to authorized Butterworth Rank and return.
- 7.1.1.7. Queenstown (Origin), Tarkastad (Destination) ecbrcchd114(3100HT3100KJ10046125)From authorized Queenstown Rank, along R61 to Tarkastad and return.

- 7.1.1.8. Queenstown (Origin), Cradock (Destination) ecbrcchd115(3100HT31003H10046126)From authorized Queenstown Rank, along R61 via Tarkastad to Cradock and return.
- 7.1.1.9. Queenstown (Origin), King Williams Town (Destination) ecbrcchd116(3100HT31009P10046127)From authorized Queenstown Rank, along N6 to Stutterheim, join R346 to authorized King Williams Town Rank and return.
- 7.1.1.1 Queenstown (Origin), Mdantsane (East London) (Destination) ecbrcchd117(3100HT3204IW10046128)From authorized Queenstown Rank, along N6 to Stutterheim, join R346 to King Williams Town, along N2 to authorized Mdantsane Rank and return.
- 7.1.1.1 Queenstown (Origin), East London (Destination) ecbrcchd118(3100HT31004U10046129)From authorized Queenstown Rank, along N6 via Stutterheim, join Northeast Expressway, along Fitzpatrick Road to authorized East London Rank and return.
- 7.1.1.1 Queenstown (Origin), Lady Frere (Destination) ecbrcchd119(3100HT3100BC10046130)From authorized Queenstown Rank, along N6, join R396 to authorized Lady Frere Rank and return.
- 7.1.1.1 Queenstown (Origin), Dordrecht (Destination) ecbrcchd120(3100HT31004H10046131)From authorized Queenstown Rank, along R392 to authorized Dordrecht Rank and return.
- 7.1.1.1 Queenstown (Origin), Sterkstroom (Destination) ecbrcchd121(3100HT3100K210046132)From authorized Queenstown Rank, along N6, join R56 to authorized Sterkstroom Rank and return.
- 7.1.1.1 Queenstown (Origin), Steynsburg (Destination) ecbrcchd122(3100HT3100K310046133)From authorized Queenstown Rank, along N6, join R56 via Molteno to authorized Steynsburg Rank and return.
- 7.1.1.1 Queenstown (Origin), Burgersdorp (Destination) ecbrcchd123(3100HT31002C10046134)From authorized Queenstown Rank, along N6, join R56 to Molteno, along R397 to authorized Burgersdorp Rank and return.
- 7.1.1.1 Queenstown (Origin), Port Elizabeth (Destination) ecbrcchd124(3100HT3100NP10046135)From authorized Queenstown Rank, along N6 to R61, along R61 to R67, along R67 via Whittlesea, join N2 via Grahamstown to authorized Port Elizabeth Rank and return.
- 7.1.1.1 Queenstown (Origin), George (Destination) ecbrcchd125(3100HT41006410046136)From authorized Queenstown Rank, along N6 to R61, along R61 to R67, along R67 via Whittlesea, join N2 via Grahamstown, Port Elizabeth and Knysna to authorized George Rank and return.
- 7.1.1.1 Queenstown (Origin), George (Destination) ecbrcchd126(3100HT41006410046137)From authorized Queenstown Rank, along N6, along R61 via Cradock, join N9, along N9 via Graaff Reinet and Uniondale, join N12, along N12 to authorized George Rank and return.
- 7.1.1.2 Queenstown (Origin), Mosselbay (Destination) ecbrcchd127(3100HT4100EE10046139)From authorized Queenstown Rank, along N6 to R61, along R61 to R67, along R67 via Whittlesea, join N2 via Grahamstown, Port Elizabeth and George to authorized Mosselbay Rank and return.
- 7.1.1.2 Queenstown (Origin), Mosselbay (Destination) ecbrcchd128(3100HT4100EE10046140)From authorized Queenstown Rank, along N6, along R61 via Cradock, join N9, along N9 via Graaff Reinet and Uniondale, join N12, along N12 to George, along N2 to authorized Mosselbay Rank and return.
- 7.1.1.2 Queenstown (Origin), Cape Town CBD (City of Cape Town) (Destination) ecbrcchd129(3100HT4209SS10046141)From authorized Queenstown Rank, along N6, join R61, join R67 via Whittlesea, join N2 via Grahamstown and Somerset West to authorized Cape Town Rank and return.
- 7.1.1.2 Queenstown (Origin), Cape Town CBD (City of Cape Town) (Destination) ecbrcchd130(3100HT4209SS10046142)From authorized Queenstown Rank, along N6, join R61 via Cradock, join N9 via Graaff-Reinet and Uniondale, join N12 to Geoge, along N2 via Mossel Bay and Somerset West to authorized Cape Town Rank and return.
- 7.1.1.2 Queenstown (Origin), Cape Town CBD (City of Cape Town) (Destination) ecbrcchd131(3100HT4209SS10046143)From authorized Queenstown Rank, along N6, join R61 via Cradock, join N9 to Aberdeen, along R61 to Beaufort West, along N1 via Laingsburg and Paarl to authorized Cape Town Rank and return.
- 7.1.1.2 Queenstown (Origin), Sterkspruit (Destination) ecbrcchd132(3100HT3100K110046144)From authorized Queenstown Rank, along N6 via Jamestown to Aliwal North, along R58, along R392 via Herschel to authorized Sterkspruit Rank and return.
- 7.1.1.2 Queenstown (Origin), Welkom (Destination) ecbrcchd133(3100HT7100MF10046145)From authorized Queenstown Rank, along N6 via Aliwal North to Bloemfontein, along R30 via Theunissen to authorized Welkom Rank and return.

- 7.1.1.2 Queenstown (Origin), Johannesburg Other (Johannesburg South) (Destination) ecbrcchd134(3100HT12059J10046147)From authorized Queenstown Rank, along N6 via Aliwal North and Smithfield, join the N1 and bypass Bloemfontein, along N1 via Kroonstad and the Kroonval Toll Gate to authorized Johannesburg Rank and return.
- 7.1.1.2 Queenstown (Origin), Johannesburg Other (Johannesburg South) (Destination) ecbrcchd135(3100HT12059J10046148)From authorized Queenstown Rank, along N6 via Aliwal North to Bloemfontein, along R30 via Theunissen and Orkney to Klerksdorp, along N12 via Potchefstroom to authorized Johannesburg Rank and return.
- 7.1.1.2 Queenstown (Origin), Umtata (Destination) ecbrcchd136(3100HT3100LI10046149)From authorized Queenstown Rank, along N6, along R61, join Tsomo Raod via Nqamakwe to Ndabakazi junction, join N2, join Tsomo Raod via Nqamakwe to Ndabakazi junction, join N2 via Butterworth to authorized Umtata Rank and return.
- 7.1.1.3 Queenstown (Origin), Umtata (Destination) ecbrcchd137(3100HT3100LI10046150)From authorized Queenstown Rank, along N6, along R61 via Cofimvaba and Engcobo to authorized Umtata Rank and return.
- 7.1.1.3 Queenstown (Origin), Durban CBD (Durban Metro) (Destination) ecbrcchd138(3100HT2206LS10046151)From authorized Queenstown Rank, along N6, along R61 via Cofimvaba to Umtata, along N2 via Qumbu and Mount Frere, bypassing Kokstad, along R56 via Umzimkulu and Pietermaritzburg, along N3 to authorized Durban Rank and return.

1) AOECCHLB11072 2) MB Mbilini 6703195431088

3) 1A TAYLOR STR, TARKASTAD, Eastern Cape, 5370

U

4) not available New OL

5) 1 x 35 (Seating)

6)

Gazette Number: CHRIS HANI (20 Oct 2015)

- 7.1.) Proposed List of Routes
- 7.1.1.) Charter service
- 7.1.1.1. Tarkastad (Origin), Tarkastad (Destination) ecbrcchdchar028(3100KJ3100KJ00158522)The conveyence of persons and their personal effects on pre-arranged trips from Tarkastad to points within RSA and return with the same persons, subject to specified conditions.
- 1) AOECCHLB11072 2) TEMBILE ELLIOT MRALI 65071657000837 P.O.BOX 110, COFIMVABA, QUEENSTOWN, 5380 COFIMVABA TAXI ASSOCIATION

4) not available New OL 5) 1 x 14 (Seating)

- 7.1.) Proposed List of Routes
- 7.1.1.) Minibus taxi-type service
- 7.1.1.1. Cofimvaba (Origin), King Williams Town (Destination) ecbrcud121(31003931009P10047008)From Cofimvaba taxi rank join R61 and N6 to Cathcart, Stutterheim to King William's town and return
- 7.1.1.2. Cofimvaba (Origin), Butterworth (Destination) ecbrcud120(31003931002F10047007)From Cofimvaba taxi rank join R61 and T36 to Tsomo, NNdabakazi to Butterworth and return.
- 7.1.1.3. Cofimvaba (Origin), East London (Destination) ecbrcud119(31003931004U10047006)From Cofimvaba taxi rank join R61 and T36 to Tsomo, Ngqamakwe, Ndabakazi, join N2 to Kei River to East London and return.
- 7.1.1.4. Cofimvaba (Origin), Pretoria (Destination) ecbrcud118(3100391100HM10047005)From Cofimvaba taxi rank join R61 and N6 to Queenstown, Jamestown Aliwal North, Rouxville, Smithfield, Reedersburg, Bloemfontein, Welkom, Orkney, Klerksdorp, Rustenburg, join N1 to Johannesburg, Kroonstad, Parys, Vereeniging, Sasol, Pretoria and retun.
- 7.1.1.5. Cofimvaba (Origin), Durban Metro (Destination) ecbrcud117(31003921004R10047002)From Cofimvaba taxi rank join R61 to Ngcobo, Umthatha, join N2 via Tsolo to Qumbu, Mt Frere, Mt'Ayliff, Kokstad, Umzimkhulu join R56 to Durban.
- 7.1.1.6. Cofimvaba (Origin), Cape Town CBD (City of Cape Town) (Destination) ecbrcud116(3100394209SS10047001)Taxi passengers and their personal effects from Cofimvaba taxi rank join R61 and N6 to Queenstown, Tarkastad, Cradock, Graafreinet join N9 to Arbdeen, Beaufort West, Langeen, Lainsburg, Tourism, Deperence, Worcester, Paarl, Khayelitsha, Langa, Gugulethu, Nyanga, Capetown and return the same route
- 7.1.1.7. Cofimvaba (Origin), Port Elizabeth (Destination) ecbrcud122(3100393100NP10047009)From Cofimvaba taxi rank join T61 and N6 to Cathcart, Seymour, Fort Beafort, Grahamstown join N2 to Port Elizabeth and return on the same route with passengers.

- 1) AOECCHLB11075 2) S NOMANA 8102255404085
- 4) not available New OL

- 3) P.O. BOX 509, QUEENSTOWN, QUEENSTOWN, 5320 Lady Frere Taxi Association
- 5) 1 x 15 (Seating)

- 7.1.) Proposed List of Routes
- 7.1.1.) Minibus taxi-type service
- 7.1.1.1. Lady Frere AA (Lady Frere) (Origin), Lady Frere Taxi Rank (Destination) ecbrcchd0652(3201IO30014K00199035)From Percy, Trust, Hala No. 1 Hala No. 2 or join Secondary Road towards Indwe or unmarked gravel road via Maqashu, Ezinggolweni, Lower Ndonga, Seplan, Lubisi, Askeaton, or from Ngcuka, Ngqoko, Bengu, Lanti, Mbinzana, Luqolo, Rwantsana, Tshatshu, Nkolonga, Sikhwangeni, Nginingana, Bolotwa, Mpotulo, Xonxa, Kundulu, Ggebenya, Matyantya, Macibini, Mckaysnek, Dubeni, Mtsheko, or from Cacadu, Mount Arthur, Makapusi, Jojweni, Vaalbank, Zingquthu, Swartwater, Qoqodala, Tsembeyi, Buffeldorrens, Mgqukhwebe, Bankies, Mhlanga, Macubeni, Guba, Maqubela, Greyspan, Cumakala, Ngqanda to Lady Frere and return either way.
- 7.1.1.2. Lady Frere Taxi Rank (Origin), Cape Town Taxi Rank (Cape Town) (Destination) ecbrcchd0651(30014K4000WB10199034)From Lady Frere Taxi Rank join R396 via Queenstown, join R61 via Tarkastad, Cradock, join N9 via GraafF-Reinet, Aberdeen, or join N6 via Cartcath, Stuttereim, King William's Town, Bisho, East London, join R72 via Port Alfred, Alexandria, or join R61 via Beafort West, join N1 via Lainsburg, Worcester, Wellington, Paarl, Durbanville, Bellville, Milnerton, Kraaifontein, Kuilsriver, Stellenbosch, or join R67 via Whittlesea, Fort Beaufort, Grahamstown, join N2 via Port Elizabeth, Humansdorp, Plettenberg Bay, Knysna, Wilderness, George, Mosselbay, Riversdale, Heidelberg, Swellendam, join R60 via Montagu, or join R318 via Ashton, Villiersdorp, join N2 via Caledon, Cansbaai, Hermanus, Grabouw, Somerset West, Strand, or join R397 via Molteno, Burgersdorp, Bethulie, join R56 via Stynsburg, Middelburg, Hanover, De Aar, Britstown, Upington, Springbok, Malmersbury, Houtbay, Simonstown, or join N9 via Arbedeen, Willowmore, Uniondale, join N12 via Oudshoorn, join R62 via Ladysmith or via Ceres, Wellington, Boland Areas, Khayelitsha, Nyanga, Phillipi, Langa to Cape Town and return either way.
- 7.1.1.3. Lady Frere (Origin), Musina Rural (Destination) ecbrcchd0650(3100BC5100EP10199027)From Lady Frere Taxi Rank join R396 via Queenstown, join N6 via Jamestown, Aliwal North, Rouxville, Smithfield, Reddersburg, Bloemfontein, or join N8 via Kimberley, join N1 via Ventersburg, Kroonstad, or join R26 via Zastron, Wepener, join R702 vis Dewetsdorp, or join R26 via Hobhouse, Tweespruit, join R707 via Senekal, Petrustein, Helbron, Vereeniging, Meyerton, Alberton, Germiston, Boksburg, Benoni, Brakpan, Springs, Kempton Park, Tembisa, Sandton, Randburg, Krugersdorp, Randfontein, Johannesburg, Soweto, Westonaria, Carletonville, Rustenburg, or join R30 via Virginia, Welkom, Odendaalrus, Bothaville, Orkney, Stilfontein, Kleksdorp, Potchestroom, Sasolburg, Sebokeng, Vandebilpark, Lichtenburg, Swartruggens, Pretoria, or join R26 via Hobhouse, Lady Brand, Ficksburg, Fourisburg, Bethlehem, Harrismith, Vrede, Standerton, Ermelo, join N17 via Bethal, Secunda, Middelburg, join N4 via Komatipoort, or join R392 via Dordrecht, Indwe, Cala, join R56 via Elliot, Ugie, Maclear, Mount Fletcher, Matatiele, Kokstad, or join R61 via Cofimvaba, Engcobo, or join R409 via Tsomo, join N2 via Butterworth, Idutywa, Umtata, Tsolo, Qumbu, Kokstad, join R56 via Umzimkulu, Harding, Port Shepstone, Richmond, Durban, Richards Bay, Howick, Escourt, Ladysmith, or via Marikana, Britz, Garankuwa, Mabopane, Themba, Warmbath, Madimolle, Polokwane, Mokopane to Musina and return either way
- 7.1.1.4. Lady Frere (Origin), Durban Metro (Destination) ecbrcchd065(3100BC21004R10046043)From authorized Lady Frere Rank, along unmarked gravel road, along R61 via Cofimvaba to Umtata, along N2 via Port Shepstone to authorized Durban Rank and return.
- 7.1.1.5. Lady Frere (Origin), George (Destination) ecbrcchd057(3100BC41006410046035)From authorized Lady Frere Rank, along R396 to Queenstown, along N6 via Stutterheim, join R346 to King Williams Town, along N2 via Grahamstown, Port Elizabeth and Knysna to authorized George Rank and return.
- 7.1.1.6. Lady Frere (Origin), Johannesburg Other (Johannesburg South) (Destination) ecbrcchd064(3100BC12059J10046042)From authorized Lady Frere Rank, along R396 to Elliot, along R58 via Barkley East to Aliwal North, along N6 to Bloemfontein, along R30 via Theunissen and Orkney to Klerksdorp, along N12 via Potchefstroom to authorized Johannesburg Rank and return.
- 7.1.1.7. Lady Frere (Origin), Johannesburg Other (Johannesburg South) (Destination) ecbrcchd063(3100BC12059J10046041)From authorized Lady Frere Rank, along R396 to Elliot, along R58 via Barkley East to Aliwal North, along N6, join N1 bypassing Bloemfontein via Kroonstad and Vanderbijlpark to authorized Johannesburg Rank and return.
- 7.1.1.8. Lady Frere (Origin), Umtata (Destination) ecbrcchd054(3100BC3100LI10046032)From authorized Lady Frere Rank, along R396, join unmarked gravel road to R61 via Cofimvaba to authorized Umtata Rank and return.
- 7.1.1.9. Lady Frere (Origin), Welkom (Destination) ecbrcchd062(3100BC7100MF10046040)From authorized Lady Frere Rank, along R396 to Elliot, along R58 via Barkley East to Aliwal North, along N6 to Bloemfontein, along R30 via Theunissen to authorized Welkom Rank and return.
- 7.1.1.1 Lady Frere (Origin), Cape Town CBD (City of Cape Town) (Destination) ecbrcchd061(3100BC4209SS10046039)From

- authorized Lady Frere Rank, along R396 to Queenstown, along R61 via Cradock, join N9 to Aberdeen, along R61 to Beaufort West, along N1 via Laingsburg and Paarl to authorized Cape Town Rank and return.
- 7.1.1.1 Lady Frere (Origin), Paarl (Destination) ecbrcchd059(3100BC4100GH10046037)From authorized Lady Frere Rank, along R396 to Queenstown, along R61 via Cradock, join N9 to Aberdeen, along R61 to Beaufort West, along N1 via Laingsburg to authorized Paarl Rank and return.
- 7.1.1.1 Lady Frere (Origin), Mosselbay (Destination) ecbrcchd058(3100BC4100EE10046036)From authorized Lady Frere Rank, along R396 to Queenstown, along N6 via Stutterheim, join R346 to King Williams Town, along N2 via Port Elizabeth and George to authorized Mosselbay Rank and return.
- 7.1.1.1 Lady Frere (Origin), Cape Town CBD (City of Cape Town) (Destination) ecbrcchd060(3100BC4209SS10046038)From authorized Lady Frere Rank, along R396 to Queenstown, along N6 via Stutterheim, join R346 to King Williams Town, along N2 via Port Elizabeth, Mosselbay and Somerset West to authorized Cape Town Rank and return.
- 7.1.1.1 Lady Frere (Origin), Port Elizabeth (Destination) ecbrcchd056(3100BC3100NP10046034)From authorized Lady Frere Rank, along R396 to Queenstown, along N6 via Stutterheim, join R346 to King Williams Town, along N2 via Grahamstown to authorized Port Elizabeth Rank and return.
- 7.1.1.1 Lady Frere (Origin), Sterkspruit (Destination) ecbrcchd055(3100BC3100K110046033)From authorized Lady Frere Rank, along R396 to Elliot, along R58 via Barkly East, join R392 to authorized Sterkspruit Rank and return.
- 7.1.1.1 Lady Frere (Origin), Cala (Destination) ecbrcchd053(3100BC31002G10046031)From authorized Lady Frere Rank, along R396 to Cala Rank and return.
- 7.1.1.1 Lady Frere (Origin), East London (Destination) ecbrcchd052(3100BC31004U10046030)From authorized Lady Frere Rank, along R396 to Queenstown, along N6, join Northeast Expressway to authorized East London Rank and return.
- 7.1.1.1 Lady Frere (Origin), King Williams Town (Destination) ecbrcchd051(3100BC31009P10046029)From authorized Lady Frere Rank, along R396 to Queenstown, along N6 to Stutterheim, along R346 to authorized King Williams Town Rank and return.
- 7.1.1.1 Lady Frere (Origin), Queenstown (Destination) ecbrcchd050(3100BC3100HT10046028)From authorized Lady Frere Rank, along R396 to authorized Queenstown Rank and return.
- 7.1.1.2 Lady Frere (Origin), Cofimvaba (Destination) ecbrcchd049(3100BC31003910046027)From authorized Lady Frere Rank, along R396, join unmarked gravel road, join R61 to Cofimvaba Rank and return.
- 7.1.1.2 Lady Frere (Origin), Indwe (Destination) ecbrcchd048(3100BC31008I00046026)From authorized Lady Frere Rank, along R396, join secondary road to Indwe Rank and return.
- 7.1.1.2 Lady Frere (Origin), Bolotwa (Destination) ecbrcchd047(3100BC3100NY10046025)From authorized Lady Frere Rank, along R396, join unmarked gravel road to Bolotwa and return.
- 7.1.1.2 Lady Frere (Origin), Askeaton (Emalahleni Rural) (Destination) ecbrcchd046(3100BC320AGP00046024)From authorized Lady Frere Rank, along R396 to Mkapusi, Driver's Drift and Askeaton and return.

1) AOECCHLB11077 2) G.V. XUZA 6712256195086

3) NGCONGCOLORA LOCATION, P.O. BOX 24, TSOMO, 5400 TSOMO TAXI ASSOCIATION

4) not available New OL

5) 1 x 15 (Seating)

6)

- 7.1.) Proposed List of Routes
- 7.1.1.) Minibus taxi-type service
- 7.1.1.1. Tsomo (Origin), Johannesburg Other (Johannesburg South) (Destination) ecbrcchd209(3100L212059J10046231)From Tsomo Rank, along T1, along R61, join N6 via Queenstown, join N1 bypassing Bloemfontein via Kroonstad to authorized Johannesburg Rank and return.
- 7.1.1.2. Tsomo (Origin), Cape Town CBD (City of Cape Town) (Destination) ecbrcchd208(3100L24209SS10046230)From Tsomo Rank, along T1, along R61, along N6 to Queenstown, along R61 via Cradock to N9, along N9 via Graaff-Reinet to Aberdeen, along R61 to Beaufort West, along N1 through Laingsburg and Paarl to authorized Cape Town Rank and return
- 7.1.1.3. Tsomo (Origin), Port Elizabeth (Destination) ecbrcchd207(3100L23100NP10046228)From Tsomo Rank, along T1, join N2 to Komga, along R63 to King Williams Town, join N2 to authorized Port Elizabeth Rank and return.

- 7.1.1.4. Tsomo (Origin), East London (Destination) ecbrcchd206(3100L231004U10046227)From Tsomo Rank, along T1, along N2, join Northeast Expressway to authorized East London Rank and return.
- 7.1.1.5. Tsomo (Origin), Nqamakwe AA (Mnquma Rural) (Destination) ecbrcchd205(3100L23202OK10046226)From Tsomo Rank, along T1 to Nqamakwe and return.
- 7.1.1.6. Tsomo (Origin), Kentani (Destination) ecbrcchd204(3100L231009G10046224)From Tsomo Rank, along T1, join N2 to Butterworth, along gravel road to Kentani and return.
- 7.1.1.7. Tsomo (Origin), Butterworth (Destination) ecbrcchd203(3100L231002F10046223)From Tsomo Rank, along T1, join N2 to Butterworth and return.
- 7.1.1.8. Tsomo (Origin), Engcobo (Destination) ecbrcchd202(3100L231005D10046222)From Tsomo Rank, along T1, along R61 to Engcobo Rank and return.
- 7.1.1.9. Tsomo (Origin), Cofimvaba (Destination) ecbrcchd201(3100L231003900046221)From Tsomo Rank, along T1, along R61 to Cofimvaba Rank and return.
- 7.1.1.1 Tsomo (Origin), Tsomo (Destination) ecbrcchd200(3100L23100L200046220)From Tsomo Rank to Gqogqora or Ncora and return.
- 7.1.1.1 Tsomo (Origin), Durban Metro (Destination) ecbrcchd210(3100L221004R10046232)From Tsomo Rank, along T1, along R61 via Engcobo to Umtata, along N2 via Mount Frere and Port Shepstone to authorized Durban Rank and return.

1) AOECCHLB11077 2) Xolani Prusente 7303275996081

3) P.O BOX 43, DORDRECHT, DORDRECHT, 5435 Dordrecht Taxi Association

not available

New OL

5) 1 x 15 (Seating)

6)

Gazette Number: CHRIS HANI (20 Oct 2015)

- 7.1.) Proposed List of Routes
- 7.1.1.) Minibus taxi-type service
- 7.1.1.1. Dordrecht (Origin), Langa (Ndabeni) (Destination) ecbrcchd265(31004H1000Z310056060)From Dordrecht Taxi Rank,right into Grey Street, along R392, along R396 to Queenstown, then along R61 to Cradock, along N10 to Addo Road, along N2 through Port Elizabeth, Mossel Bay, Somerset West to Cape Town, Langa Taxi Rank and return.
- 7.1.1.2. Dordrecht (Origin), Johannesburg Taxi Rank (Destination) ecbrcchd264(31004H1000Z310056059)From Dordrecht Taxi Rank, left into Grey Street to 3-way stop, left into R56 to Gimbar Bridge, join N6 through Jamestown and Reddersburg to Bloemfontein, join the N1, then the R30 through Virginia, Welkom, Bothaville, Orkney and Klerksdorp, then along the N12 hrough Potchefstroom to Johannesburg Taxi Rank as per agreement. Option to return to Dordrecht or to continue via the N1 to Pretoria Taxi Rank as per agreement and return to Dordrecht.
- 7.1.1.3. Dordrecht (Origin), Langa (Ndabeni) (Destination) ecbrcchd263(31004H1000Z310056051)From Dordrecht Taxi Rank, left into Grey Street to 3-way stop, left into R56 through Molteno to Middleburg, along R398 to N1 turn-off, along N1 through Richmond, Three Sisters, Worcester and Paarl to Cape Town, Langa Taxi Rank and Return
- 7.1.1.4. Dordrecht (Origin), Dordrecht (Destination) ecbrcchd262(31004H31004H00056048)From Dordrecht Taxi Rank along Grey Street, right into Church Street to Sinako Location and return
- 7.1.1.5. Dordrecht (Origin), Dordrecht (Destination) ecbrcchd261(31004H31004H00056047)From Dordrecht Taxi Rank, along Grey Street, which bacomes R392, left into R64 to the farms and return
- 7.1.1.6. Dordrecht (Origin), Dordrecht (Destination) ecbrcchd260(31004H31004H00056045)Return from Mhlanga to R392, right along R392, right into the R64 to Rossouw demarcated stops and return to Dordrecht
- 7.1.1.7. Dordrecht (Origin), Dordrecht (Destination) ecbrcchd259(31004H31004H00056044)From Dordrecht Taxi Rank, left into Grey Street, which becomes R392 to Mhlanga turn-off, right along unmarked gravel road for about 5KM to Mhlanga demarcated stops. Option to pick up passengers and return to Dordrecht or to onlly set down passengers and then continue to Rossouw as per Rossouw route

AOECCHLB11078 2) Xolani Prusente 7303275996081
 1

3) P.O BOX 43, DORDRECHT, DORDRECHT, 5435 Dordrecht Taxi Association

4) not available

New OL

5) 1 x 15 (Seating)

6)

- 7.1.) Proposed List of Routes
- 7.1.1.) Minibus taxi-type service
- 7.1.1.1. Dordrecht (Origin), Langa (Ndabeni) (Destination) ecbrcchd263(31004H1000Z310056051)From Dordrecht Taxi Rank, left into Grey Street to 3-way stop, left into R56 through Molteno to Middleburg, along R398 to N1 turn-off, along N1 through Richmond, Three Sisters, Worcester and Paarl to Cape Town, Langa Taxi Rank and Return
- 7.1.1.2. Dordrecht (Origin), Dordrecht (Destination) ecbrcchd262(31004H31004H00056048)From Dordrecht Taxi Rank along Grey Street, right into Church Street to Sinako Location and return
- 7.1.1.3. Dordrecht (Origin), Dordrecht (Destination) ecbrcchd261(31004H31004H00056047)From Dordrecht Taxi Rank, along Grey Street, which bacomes R392, left into R64 to the farms and return
- 7.1.1.4. Dordrecht (Origin), Dordrecht (Destination) ecbrcchd260(31004H31004H00056045)Return from Mhlanga to R392, right along R392, right into the R64 to Rossouw demarcated stops and return to Dordrecht
- 7.1.1.5. Dordrecht (Origin), Dordrecht (Destination) ecbrcchd259(31004H31004H00056044)From Dordrecht Taxi Rank, left into Grey Street, which becomes R392 to Mhlanga turn-off, right along unmarked gravel road for about 5KM to Mhlanga demarcated stops. Option to pick up passengers and return to Dordrecht or to only set down passengers and then continue to Rossouw as per Rossouw route
- 7.1.1.6. Dordrecht (Origin), Langa (Ndabeni) (Destination) ecbrcchd265(31004H1000Z310056060)From Dordrecht Taxi Rank,right into Grey Street, along R392, along R396 to Queenstown, then along R61 to Cradock, along N10 to Addo Road, along N2 through Port Elizabeth, Mossel Bay, Somerset West to Cape Town, Langa Taxi Rank and return.
- 7.1.1.7. Dordrecht (Origin), Johannesburg Taxi Rank (Destination) ecbrcchd264(31004H1000Z310056059)From Dordrecht Taxi Rank, left into Grey Street to 3-way stop, left into R56 to Gimbar Bridge, join N6 through Jamestown and Reddersburg to Bloemfontein, join the N1, then the R30 through Virginia, Welkom, Bothaville, Orkney and Klerksdorp, then along the N12 hrough Potchefstroom to Johannesburg Taxi Rank as per agreement. Option to return to Dordrecht or to continue via the N1 to Pretoria Taxi Rank as per agreement and return to Dordrecht.

1) AOECCHLB11078 2) CAROLINE JOCABA VISAGIE 6 4808150146084

) not available New OL

4) not available New (6)

3) P.O.BOX 456, MIDDELBURG, EASTERN CAPE, 5900 MIDDELBURG EC TAXI ASSOCIATION

5) 1 x 20 (Seating)

Gazette Number: CHRIS HANI (20 Oct 2015)

- 7.1.) Proposed List of Routes
- 7.1.1.) Minibus taxi-type service
- 7.1.1.1. Middelburg EC (Origin), East London (Destination) ecbrcwd181(3100DM31004U10045559)From taxi rank in Van der Walt Str, Middelburg onto N10 via Cradock onto R63 via Bedford via Adelaide via Fort Beaufort via Alice via King Williams Town via Dimbaza to Buffalo str taxi rank, East London (pick up & drop off) and return via the same route.
- 7.1.1.2. Middelburg EC (Origin), Queenstown (Destination) ecbrcwd180(3100DM3100HT10045558)From taxi rank in Van der Walt Str, Middelburg onto R56 via Rosmead via Steynsburg via Molteno via Sterkstroom proceed to Victoria str taxi rank, Queenstown (pick up & drop off) and return via the same route.
- 7.1.1.3. Middelburg EC (Origin), Queenstown (Destination) ecbrcwd179(3100DM3100HT10045557)From taxi rank in Van der Walt Str, Middelburg onto N10 via Cradock via Tarkastad proceed to Victoria str taxi rank, Queenstown (pick up & drop off) and return via the same route.
- 7.1.1.4. Middelburg EC (Origin), Port Elizabeth (Destination) ecbrcwd178(3100DM3100NP10045556)From taxi rank in Van der Walt Str, Middelburg onto N10 via Cradock via Cookhouse via Paterson proceed to Port Elizabeth station (pick up & drop off) and return via the same route.
- 7.1.1.5. Middelburg EC (Origin), Middelburg EC (Destination) ecbrcwd177(3100DM3100DM00045555)From Nombewu Str into Cetyiwe Str into Meintjies Str proceed to Smith Str taxi rank proceed into Enslin Str into Van Niekerk Str into Du Plessis Str into Meintjies Str back to Cetyiwe Str.
- 7.1.1.6. Middelburg EC (Origin), Middelburg EC (Destination) ecbrcwd176(3100DM3100DM00045554)From taxi rank in Van der Walt Str into Meintjies Str proceed to taxi rank in Cetyiwe Str and return via the same route.
- 7.1.1.7. Middelburg EC (Origin), Middelburg EC (Destination) ecbrcwd175(3100DM3100DM00045553)From taxi rank in Van der Walt Str into Jubilee Str into Riviersweg proceed into Esau Ave into Stevens Ave to taxi rank in Olivier Ave and return via the same route.
- 7.1.1.8. Middelburg EC (Origin), Noupoort (Destination) ecbrcwd188(3100DM9100FO10045566)From taxi rank in Van der Walt Str, Middelburg to Noupoort Station (pick up & drop off) and return via the same route.

- 7.1.1.9. Middelburg EC (Origin), Aliwal North (Destination) ecbrcwd189(3100DM31000D10045568)From taxi rank in Van der Walt Str, Middelburg onto R56 via Rosmead via Steynsburg via Burgersdorp to taxi rank at Pick & Pay, Aliwal North (pick up & drop off) and return via the same route.
- 7.1.1.1 Middelburg EC (Origin), East London (Destination) ecbrcwd182(3100DM31004U10045560)From taxi rank in Van der Walt Str, Middelburg onto N10 via Cradock via Tarkastad via Queenstown onto R61 via Wittlesea via Sada via Cathcart via Stutterheim via Kei Rd onto N6 via Mdantsane to Buffalo str taxi rank, East London (pick up & drop off) and return via the same route.
- 7.1.1.1 Middelburg EC (Origin), Bellville (City of Cape Town) (Destination) ecbrcwd183(3100DM4209SB10045561)From taxi rank in Van der Walt Str, Middelburg onto N9 via Graaff-Reinet via Aberdeen via Beaufort West on N1 via Laingsburg via Touwsriver via De Doorns via Worcester via Paarl via Bellville station to Cape Town Station (pick up & drop off) and return via same route
- Middelburg EC (Origin), Durban Metro (Destination) ecbrcwd184(3100DM21004R10045562)From taxi rank in Van der Walt Str, Middelburg onto R56 via Rosmead via Steynsburg via Molteno via Dordrecht via Elliot via Ugie via Maclear via Tsolo via Qumba via Mount Frere via Mount Ayliff via Kokstad via Ixopo via Richmond proceed to Durban station (drop off only) and return via the same route.
- 7.1.1.1 Middelburg EC (Origin), Cradock (Destination) ecbrcwd185(3100DM31003H00045563)From taxi rank in Van der Walt Str, Middelburg onto R56 via Rosmead via Steynsburg via Burgersdorp via Hofmeyr to Shoprite taxi rank, Cradock (pick up & drop off) and return via the same route.
- Middelburg EC (Origin), Louis Trichardt (Destination) ecbrcwd186(3100DM5100C310045564)From taxi rank in Van der Walt Str, Middelburg onto N9 via Noupoort via Colesburg on N1 via Springfontein via Trompsburg via Edenburg via Reddersburg via Bloemfontein via Windburg via Ventersburg via Kroonstad via Parys via Vanderbijlpark via Vereeniging via Germiston via Johannesburg via Pretoria via Hamanskraal via Warmbad via Naboomspruit via Potgietersrus via Pietersburg proceed to Louis Trichart Station (drop off only) and return via the same route.
- 7.1.1.1 Middelburg EC (Origin), George (Destination) ecbrcwd187(3100DM41006410045565)From taxi rank in Van der Walt Str, Middelburg onto R57 via Graaff-Reinet (N9) via Aberdeen via Willowmore via Uniondale to Tembaletu taxi rank, George (drop off) and return via the same route.
- Middelburg EC (Origin), Upington (Destination) ecbrcwd190(3100DM9100LS10045570)From taxi rank in Van der Walt Str, Middelburg via Hanover via De Aar via Britstown via Prieska via Marydale via Groblershoop to taxi rank at Pick & Pay, Scott Str, Upington (pick up & drop off) and return via the same route.

1) AOECCHLB11079 2) MAGRONGO MAXIN QWAYI

4808235341080

4) not available New OL

3) P.O. BOX 85, WHITTLESEA, WHITTLESEA, 5360 **HEWU TAXI ASSOCIATION**

5) 1 x 15 (Seating)

- 7.1.) Proposed List of Routes
- 7.1.1.) Minibus taxi-type service
- 7.1.1.1. Whittlesea (Hewu) (Origin), Cape Town Taxi Rank(Cape Town) (Destination) ecbrcchd0012(3001DS4000WB10190052)From Whittlesea to Cape Town along R67 via Queenstown, Sterkstroom, Molteno, Burgesdorp, Venterstad, Colesburg, Middleburg Cape, or along R61 via Tarkastad, Cradock, Graaf-Reinet, Aberdeen, Willowmore, George, Oudtshoorn, Uniondale, Mosselbay, Riversdale, Stellenbosch, Strand or Beaufort West, Wocerster, Robertson, Paarl, Belville, Khayelitsha, Phillipi, Nyanga, Langa to Cape Town and return either way on the same routes
- 7.1.1.2. Whittlesea (Hewu) (Origin), Rustenburg Taxi Rank(Rustenburg) (Destination) ecbrcchd0011(3001DS6000YJ10190050)From Whittlesea taxi rank to Rustenburg taking R67 towards Queenstown, via Queenstion along N6 towards Jamestown, via Jamestown, Alwal North, Rouxville, along R28 towards Wepenaar, via Wepenaar, Houbhouse, Ladybrandt, Ficksburg, Clocolan, Bethelehem, Waden, Frede, Standerton, Bethalie, Emerlo, Caroline, Nelspruit, Middleberg, Secunda, Witbank, Polokwana or along N6 via Smithfield, Reddersburg, Bloemfontein, join N1 towards Kroonstad via Brandford, Theunesson, Virginia, Welkom, Bothaville, Oddendaalsrust, Klerksdorp, Johannesburg, Pretoria, Orkney, Ventersdorp, Debby to Rustenburg and return either way on the same routes
- 7.1.1.3. Whittlesea/Sada (Origin), Whittlesea/Sada (Destination) ecbrcchd011(3100MO3100MO00045989)From authorized Whittlesea Rank, along R67 to Lambo, McBride, Mkula, Kamastone, Didimana, Gonshini, Sada, Dyamala, Engojimi, Enbekweni, Qxton, Yonda, Zweledinga, Hakney, Muswa, Echibini and Eardley and return.
- 7.1.1.4. Whittlesea/Sada (Origin), Queenstown (Destination) ecbrcchd012(3100MO3100HT00045990)From authorized Whittlesea Rank, along R67, join R61 to authorized Queenstown Rank and return.

- 7.1.1.5. Whittlesea/Sada (Origin), King Williams Town (Destination) ecbrcchd013(3100MO31009P10045991)From authorized Whittlesea Rank, along R67, join R345 to Cathcart, along N6 to Stutterheim, along R346 to authorized King Williams Town Rank and return.
- 7.1.1.6. Whittlesea/Sada (Origin), King Williams Town (Destination) ecbrcchd014(3100MO31009P10045992)From authorized Whittlesea Rank, along R67 to Fort Beaufort, along R63 via Alice to authorized King Williams Town Rank and return.
- 7.1.1.7. Whittlesea/Sada (Origin), Johannesburg Other (Johannesburg South) (Destination) ecbrcchd015(3100MO12059J10045993)From authorized Whittlesea Rank, along R67, join R61 to Queenstown, along N6 via Aliwal North and Smithfield, join the N1 and bypass Bloemfontein, along N1 via Kroonstad and the Kroonval Toll Gate to authorized Johannesburg Rank and return.
- 7.1.1.8. Whittlesea/Sada (Origin), Port Elizabeth (Destination) ecbrcchd016(3100MO3100NP10045994)From authorized Whittlesea Rank, along R67 via Fort Beaufort, join N2 via Grahamstown to authorized Port Elizabeth Rank and return.
- 7.1.1.9. Whittlesea/Sada (Origin), Mosselbay (Destination) ecbrcchd017(3100MO4100EE10045995)From authorized Whittlesea Rank, along R67 via Fort Beaufort, join N2 via Grahamstown, Port Elizabeth and George to authorized Mosselbay Rank and return.
- 7.1.1.1 Whittlesea/Sada (Origin), Cape Town CBD (City of Cape Town) (Destination) ecbrcchd018(3100MO4209SS10045996)From authorized Whittlesea Rank, along R67 via Fort Beaufort, join N2 via Grahamstown, Port Elizabeth, Mosselbay and Somerset West to authorized Cape Town Rank and return.
- Whittlesea/Sada (Origin), Cape Town CBD (City of Cape Town) (Destination) ecbrcchd019(3100MO4209SS10045997)From authorized Whittlesea Rank, along R67, join R61, along R61 via Cradock, join N9 to Aberdeen, along R61 to Beaufort West, along N1 via Laingsburg and Paarl to authorized Cape Town Rank and
- 7.1.1.1 Whittlesea (Hewu) (Origin), Cape Town Taxi Rank(Cape Town) (Destination) ecbrcchd0023(3001DS4000WB10201392)From Whittlesea Taxi Rank via Queenstown join R61 via Tarkastad. Cradock, join N9 via Graaff-Reinet, Aberdeen, turn right and join R61 via Beaufort West, join N1 via Laingsburg, Worcester, Wellington, Paarl, Durbanville, Milnerton, Kraaifontein, Kuilsriver, Stellenbosch, or via Fort Beaufort, Grahamstown, join N2 via Port Elizabeth, Humansdorp, Plettenbergbay, Knysna, Wilderness, George, Mosselbay, Riversdale, Heidelberg, Swellendam, join R318 via Montagu, Robertson, Ashton, Villersdorp, Caledon, join N2 via Cansbaai, Hermanus, Grabouw, Somerset West, Strand, Ceres, Wellington, Boland Areas, Khayelitsha, Nyanga, Phillipi, Langa, or join R397 via Molteno, Burgersdorp, Bethuli, join N1 via Richmond, Middleburg, join N10 via Hannover, join N1 via Richmond, De Aar, Beaufort West to Cape Town and return either way on the same route.
- 7.1.1.1 Whittlesea (Hewu) (Origin), MESSINA TAXI RANK (Destination) ecbrcchd0022(3001DS5001CQ10201391)From Whittlesea Taxi Rank join R67 via Queenstown, join N6 via Jamestown, Aliwal North, Rouxville, Smithfield, Reddersburg, Bloemfontein, join N1 via Ventersburg, Kroonstad, or join R26 via Zastron, Wepener, join R702 via Dewetsdorp, or via Bramfort, Theunissen, join R30 via Virginia, Welkom, Odendaalsrus, Bothaville, Orkney, Stifontein, Klerksdorp, Ventersdorp, Rustenburg, or via Potchefstroom, Sasolburg, Sebokeng, Vanderbylpark, Lichtenburg, Swartruggens, or take R26 via Hobhouse, Ladybrand, Fickburg, Foriesburg, Bethlehem, Harrismith, Vrede, Standerton, Ermelo, take N17 via Batplas, Barberton, Bethal, Secunda, join R35 via Middelburg, Nelspruit, or join R26 via Hobhouse, Tweespruit, join R707 via Senekal, Petrustein, Helbron, Vereeniging, Meyerton, Alberton, Germiston, Boksburg, Benoni, Brakpan, Springs, Kempton Park, Tembisa, Sandton, Randburg, Krugersdorp, Roodepoort, Randfontein, Johannesburg, Soweto, Westonaria, Carletonville, Rustenburg, Marikana, Britz, Garankuwa, Mabopane, Themba, Wambath, Modimolle, Polokwane, to Musina and return either way on the same route.
- 7.1.1.1 Whittlesea (Hewu) (Origin), Durban Taxi Rank (Destination) ecbrcchd0021(3001DS20018410201389)From Whittlesea Taxi Rank join R66 via Queenstown, join R392 via Dordrecht, Maclear, Tsolo, join R61 via Cofimvaba, Engcobo, Umtata, Tsomo, Ngqamakwe, Ndabakazi, join N2 via Butterworth, Idutywa, Tsolo, Qumbu, Mount Frere, Mount Ayliff, Kokstad, join R56 via Umzimkhulu, Harding, Port Shepstone, Umzinto, İxopo, Amanzimtoti, İsipingo, Umlazi, via Richmnond, Pietermaritzburg to Durban and return either way on the same route.

1) AOECCHLB11080 2) Mzwandile Bolomani 5202035772083 3) 2746 Unifound Area, Mlungisi, Queenstown, 5319

QUEENSTOWN UNCEDO TAXI ASSOCIATION

4) not available New OL 5) 1 x 15 (Seating)

7.1.) Proposed List of Routes

6)

- 7.1.1.) Minibus taxi-type service
- 7.1.1.1. Queenstown (Origin), Queenstown (Destination) ecbrcchd108(3100HT3100HT00046119)From authorized Queenstown Rank, along Victoria Road to Mlungisi and return.
- 7.1.1.2. Queenstown (Origin), Ilinge (Queenstown) (Destination) ecbrcchd109(3100HT320AGM00046120)From authorized

- Queenstown rank, along N6 to Lessyton, Ezibeleni and Ilinge and return.
- 7.1.1.3. Queenstown (Origin), Thornhill (Tsolwana Rural) (Destination) ecbrcchd110(3100HT3200IJ10046121)From authorized Queenstown Rank, along R61 to Thornhill Rank and return.
- 7.1.1.4. Queenstown (Origin), Whittlesea/Sada (Destination) ecbrcchd111(3100HT3100MO00046122)From authorized Queenstown Rank, along N6, join R67 to authorized Whittlesea Rank and return.
- 7.1.1.5. Queenstown (Origin), Cofimvaba (Destination) ecbrcchd112(3100HT31003910046123)From authorized Queenstown Rank, along N6, join R61 to Cofimvaba Rank and return.
- 7.1.1.6. Queenstown (Origin), Butterworth (Destination) ecbrcchd113(3100HT31002F10046124)From authorized Queenstown Rank, along N6, along R61, join Tsomo Raod via Nqamakwe to Ndabakazi junction, join N2 to authorized Butterworth Rank and return.
- 7.1.1.7. Queenstown (Origin), Tarkastad (Destination) ecbrcchd114(3100HT3100KJ10046125)From authorized Queenstown Rank, along R61 to Tarkastad and return.
- 7.1.1.8. Queenstown (Origin), Cradock (Destination) ecbrcchd115(3100HT31003H10046126)From authorized Queenstown Rank, along R61 via Tarkastad to Cradock and return.
- 7.1.1.9. Queenstown (Origin), King Williams Town (Destination) ecbrcchd116(3100HT31009P10046127)From authorized Queenstown Rank, along N6 to Stutterheim, join R346 to authorized King Williams Town Rank and return.
- 7.1.1.1 Queenstown (Origin), Mdantsane (East London) (Destination) ecbrcchd117(3100HT3204IW10046128)From authorized Queenstown Rank, along N6 to Stutterheim, join R346 to King Williams Town, along N2 to authorized Mdantsane Rank and return.
- 7.1.1.1 Queenstown (Origin), East London (Destination) ecbrcchd118(3100HT31004U10046129)From authorized Queenstown Rank, along N6 via Stutterheim, join Northeast Expressway, along Fitzpatrick Road to authorized East London Rank and return
- 7.1.1.1 Queenstown (Origin), Lady Frere (Destination) ecbrcchd119(3100HT3100BC10046130)From authorized Queenstown Rank, along N6, join R396 to authorized Lady Frere Rank and return.
- 7.1.1.1 Queenstown (Origin), Dordrecht (Destination) ecbrcchd120(3100HT31004H10046131)From authorized Queenstown Rank, along R392 to authorized Dordrecht Rank and return.
- 7.1.1.1 Queenstown (Origin), Sterkstroom (Destination) ecbrcchd121(3100HT3100K210046132)From authorized Queenstown Rank, along N6, join R56 to authorized Sterkstroom Rank and return.
- 7.1.1.1 Queenstown (Origin), Steynsburg (Destination) ecbrcchd122(3100HT3100K310046133)From authorized Queenstown Rank, along N6, join R56 via Molteno to authorized Steynsburg Rank and return.
- 7.1.1.1 Queenstown (Origin), Burgersdorp (Destination) ecbrcchd123(3100HT31002C10046134)From authorized Queenstown Rank, along N6, join R56 to Molteno, along R397 to authorized Burgersdorp Rank and return.
- 7.1.1.1 Queenstown (Origin), Port Elizabeth (Destination) ecbrcchd124(3100HT3100NP10046135)From authorized Queenstown Rank, along N6 to R61, along R61 to R67, along R67 via Whittlesea, join N2 via Grahamstown to authorized Port Elizabeth Rank and return.
- 7.1.1.1 Queenstown (Origin), George (Destination) ecbrcchd125(3100HT41006410046136)From authorized Queenstown Rank, along N6 to R61, along R61 to R67, along R67 via Whittlesea, join N2 via Grahamstown, Port Elizabeth and Knysna to authorized George Rank and return.
- 7.1.1.1 Queenstown (Origin), George (Destination) ecbrcchd126(3100HT41006410046137)From authorized Queenstown Rank, along N6, along R61 via Cradock, join N9, along N9 via Graaff Reinet and Uniondale, join N12, along N12 to authorized George Rank and return.
- 7.1.1.2 Queenstown (Origin), Mosselbay (Destination) ecbrcchd127(3100HT4100EE10046139)From authorized Queenstown Rank, along N6 to R61, along R61 to R67, along R67 via Whittlesea, join N2 via Grahamstown, Port Elizabeth and George to authorized Mosselbay Rank and return.
- 7.1.1.2 Queenstown (Origin), Mosselbay (Destination) ecbrcchd128(3100HT4100EE10046140)From authorized Queenstown Rank, along N6, along R61 via Cradock, join N9, along N9 via Graaff Reinet and Uniondale, join N12, along N12 to George, along N2 to authorized Mosselbay Rank and return.
- 7.1.1.2 Queenstown (Origin), Cape Town CBD (City of Cape Town) (Destination) ecbrcchd129(3100HT4209SS10046141)From authorized Queenstown Rank, along N6, join R61, join R67 via Whittlesea, join N2 via Grahamstown and Somerset West

to authorized Cape Town Rank and return.

- 7.1.1.2 Queenstown (Origin), Cape Town CBD (City of Cape Town) (Destination) ecbrcchd130(3100HT4209SS10046142)From authorized Queenstown Rank, along N6, join R61 via Cradock, join N9 via Graaff-Reinet and Uniondale, join N12 to Geoge, along N2 via Mossel Bay and Somerset West to authorized Cape Town Rank and return.
- 7.1.1.2 Queenstown (Origin), Cape Town CBD (City of Cape Town) (Destination) ecbrcchd131(3100HT4209SS10046143)From authorized Queenstown Rank, along N6, join R61 via Cradock, join N9 to Aberdeen, along R61 to Beaufort West, along N1 via Laingsburg and Paarl to authorized Cape Town Rank and return.
- 7.1.1.2 Queenstown (Origin), Sterkspruit (Destination) ecbrcchd132(3100HT3100K110046144)From authorized Queenstown Rank, along N6 via Jamestown to Aliwal North, along R58, along R392 via Herschel to authorized Sterkspruit Rank and return
- 7.1.1.2 Queenstown (Origin), Welkom (Destination) ecbrcchd133(3100HT7100MF10046145)From authorized Queenstown Rank, along N6 via Aliwal North to Bloemfontein, along R30 via Theunissen to authorized Welkom Rank and return.
- 7.1.1.2 Queenstown (Origin), Johannesburg Other (Johannesburg South) (Destination) ecbrcchd134(3100HT12059J10046147)From authorized Queenstown Rank, along N6 via Aliwal North and Smithfield, join the N1 and bypass Bloemfontein, along N1 via Kroonstad and the Kroonval Toll Gate to authorized Johannesburg Rank and return.
- 7.1.1.2 Queenstown (Origin), Johannesburg Other (Johannesburg South) (Destination) ecbrcchd135(3100HT12059J10046148)From authorized Queenstown Rank, along N6 via Aliwal North to Bloemfontein, along R30 via Theunissen and Orkney to Klerksdorp, along N12 via Potchefstroom to authorized Johannesburg Rank and return.
- 7.1.1.2 Queenstown (Origin), Umtata (Destination) ecbrcchd136(3100HT3100LI10046149)From authorized Queenstown Rank, along N6, along R61, join Tsomo Raod via Nqamakwe to Ndabakazi junction, join N2, join Tsomo Raod via Nqamakwe to Ndabakazi junction, join N2 via Butterworth to authorized Umtata Rank and return.
- 7.1.1.3 Queenstown (Origin), Umtata (Destination) ecbrcchd137(3100HT3100LI10046150)From authorized Queenstown Rank, along N6, along R61 via Cofimvaba and Engcobo to authorized Umtata Rank and return.
- 7.1.1.3 Queenstown (Origin), Durban CBD (Durban Metro) (Destination) ecbrcchd138(3100HT2206LS10046151)From authorized Queenstown Rank, along N6, along R61 via Cofimvaba to Umtata, along N2 via Qumbu and Mount Frere, bypassing Kokstad, along R56 via Umzimkulu and Pietermaritzburg, along N3 to authorized Durban Rank and return.

1) AOECCHLB11080 2) TZ MZINZI 5908185914081

3) P.O. BOX 334, ENGCOBO, ENGCOBO, 5050 Engcobo Bus Association

4) not available New OL

5) 1 x 21 (Seating)

5)

- 7.1.) Proposed List of Routes
- 7.1.1.) Bus-type-service
- 7.1.1.1. Engcobo (Origin), Vredenburg (West Coast Peninsula) (Destination) ecbrcchdbus016(31005D4200IR10140142)Persons and their personal effects on a particular bus route from Engcobo along R61 to Cofimvaba, join N6 to Queentown joining R61 via Cradock, join N9 via Graff-Reinett to Aberdeen, join R61 to Beaufort West, join N1 via Laingsburg, Toise River, De Doorns, Worcester, Paarl, Cape Town, Velddrift to Vredenburg bus rank and return along the same route in the opposite direction.
- 7.1.1.2. Engcobo (Origin), Philippi (City of Cape Town) (Destination) ecbrcchdbus003(31005D4209J210133745)Persons and their personal effects on a particular bus route from Engcobo along R61 to Cofimvaba, join N6 to Queentown joining R61 via Cradock, join N9 via Graff-Reinett to Aberdeen, join R61 to Beaufort West, join N1 via Laingsburg towards Paarl, join R300 to Stock Road to Joe Gqabi Bus rank and return along the same route in the opposite direction.
- 7.1.1.3. Engcobo (Origin), Johannesburg Other (Johannesburg South) (Destination) ecbrcchdbus005(31005D12059J10136005)The conveyence of bus passengers and their personal effects Engcobo join
 Join R61 to Indwe, Dordrecht, Jamestown, Aliwal North along N1 to Smithfield, Rouxville, Reddersburg, Dewetsdorp
 straight to Bloemfontein, Kroonstad, Vereeninging, Baragwanath, Johannesburg to Natalspruit
- 7.1.1.4. Engcobo (Origin), Johannesburg Other (Johannesburg South) (Destination) ecbrcchdbus014(31005D12059J10136377)The conveyence of bus passengers and their personal effects from Engcobo join Join R61 to Indwe, Dordrecht, Jamestown, Aliwal North along N6 to Smithfield, Bloemfontein, Kroonstad, to Johannesburg park station to Pola park bus rank.

- 1) AOECCHLB11080 2) SM MABECE 5801165878089
- 3) P O BOX 476, WHITTLESEA, WHITTLESEA, 5360 WHITTLESEA UNCEDO SERVICE TAXI ASSOCIATION
- 5) 1 x 16 (Seating)

Gazette Number: CHRIS HANI (20 Oct 2015)

4) not available New OL

6)

- 7.1.) Proposed List of Routes7.1.1.) Minibus taxi-type service
- 7.1.1.1. Whittlesea/Sada (Origin), Umtata (Destination) ecbrcchd225(3100MO3100LI10046248)From authorized Whittlesea Rank, along R67, join R345 to Cathcart, along R351, join R61 via Engcobo to authorized Umtata Rank and return.
- 7.1.1.2. Whittlesea (Hewu) (Origin), Cape Town Taxi Rank(Cape Town) (Destination) ecbrccd503(3001DS4000WB10201388)From Whittlesea Taxi Rank via Queenstown join R61 via Tarkastad, Cradock, join N9 via Graaff-Reinet, Aberdeen, turn right and join R61 via Beaufort West, join N1 via Laingsburg, Worcester, Wellington, Paarl, Durbanville, Milnerton, Kraaifontein, Kuilsriver, Stellenbosch, or via Fort Beaufort, Grahamstown join N2 via Port Elizabeth, Humansdorp, Plettenbergbay, Knysna, Wilderness, George, Mosselbay, Riversdale, Heidelberg, Swellendam, join R318 via Montagu, Robertson, Ashton, Villersdorp, Caledon, join N2 via Cansbaai, Hermanus, Grabouw, Somerset West, Strand, Ceres, Wellington, Boland Areas, Khayelitsha, Nyanga, Phillipi, Langa or join R397 via Molteno, Burgersdorp, Bethuli, join N1 via Richmond, Middleburg join N10 via Hannover, join N1 via Richmond, De Aar, Beaufort West to Cape Town and return either way on the same route.
- 7.1.1.3. Whittlesea (Hewu) (Origin), MESSINA TAXI RANK (Destination) ecbrccd502(3001DS5001CQ10201387)From Whittlesea Taxi Rank join R67 via Queenstown, join N6 via Jamestown, Aliwal North, Rouxville, Smithfield, Reddersburg, Bloemfontein, join N1 via Ventersburg, Kroonstad or join R26 via Zastron, Wepener, join R702 via Dewetsdorp, or via Branford, Theunissen, join R30 via Virginia, Welkom, Odendaalsrus, Bothaville, Orkney, Stilfontein, Klerksdorp, Ventersdorp, Rustenburg or via Potchefstroom, Sasolburg, Sebokeng, Vandebylpark, Lichtenburg, Swartruggens, or take R26 via Hobhouse, Ladybrand, Ficksburg, Fouriesburg, Bethlehem, Harrismith, Vrede, Standerton, Ermelo, take N17 via Batplas, Barberton, Bethal, Secunda, join R35 via Middelburg, Nelspruit, or join R26 via Hobhouse, Tweespruit, join R707 via Senekal, Petrustein, Helbron, Vereeniging, Meyerton, Alberton, Germiston, Boksburg, Benoni, Brakpan, Springs, Kempton Park, Tembisa, Sandton, Randburg, Krugersdorp, Roodepoort, Randfontein, Johannesburg, Soweto, Westonaria, Carletonville, Rustenburg, Marikana, Britz, Garankuwa, Mabopane, Themba, Wambath, Modimolle, Polokwane to Musina and return either way on the same route.
- 7.1.1.4. Whittlesea (Hewu) (Origin), Durban Taxi Rank (Destination) ecbrccd501(3001DS20018410201386)From Whittlesea Taxi Rank join R66 via Queenstown, join R392 via Dordrecht, Maclear, Tsolo, join N2, join R61 via Cofimvaba, Engcobo, Umtata, Tsomo, Ngqamakwe, Ndabakazi, join N2 via Butterworth, Idutywa, Tsolo, Qumbu, Mount Frere, Mount Ayliff, Kokstad, join R56 via UMzimkhulu, Harding, Port Shepstone, Umzinto, Ixopo, Amanzimtoti, Isipingo, Umlazi, via Richmond, Pietermaritzburg to Durban and return either way on the same routes.
- 7.1.1.5. Whittlesea (Uncedo) (Origin), King Williams Town (Destination) ecbrccd512(3001DU31009P10138505)From authorized Whittlesea rank, along R67 join R345 towards Carthcart turn right and join N6 towards Stutterheim turn right and join R346 to authorized King William's Town rank ONLY off-loading passengers on demarcated taxi stops WITHOUT loading enroute to the destination and return the same route backwards
- 7.1.1.6. Whittlesea (Uncedo) (Origin), Queenstown Taxi Rank (Destination) ecbrccd511(30012K3100MO00138503)From authorized Whittlesea rank joining R61 to authorized Queenstown rank off-loading and loading passengers on designated taxi stops enroute to the destination and return the same route backwards WITHOUT Loading enroute.
- 7.1.1.7. Whittlesea/Sada (Origin), PARK CITY MAIN TAXI RANK (Johannesburg) (Destination) ecbrcch510(3100MO1000Z710138491)From authorized whittlesea rank along R67 join R61 towards Queenstown and
 join N6 towards James town, Alwal North, Rouxville, Smithfield, Reddersburg, bypass Bloemfontein join N1 towards
 Kroonstad to authorized rank in Johannesburg ONL off-loading WITHOUT loadind enroute and return the same rooute
 backwards
- 7.1.1.8. Whittlesea/Sada (Origin), Whittlesea/Sada (Destination) ecbrcchd215(3100MO3100MO00046238)From authorized Whittlesea Rank, along R67 to Sada and Ekuphumleni and return.
- 7.1.1.9. Whittlesea/Sada (Origin), Lady Frere (Destination) ecbrcchd216(3100MO3100BC10046239)From authorized Whittlesea Rank, along R67, join R61 to Queenstown, along R396 to authorized Lady Frere Rank and return.
- 7.1.1.1 Whittlesea/Sada (Origin), Butterworth (Destination) ecbrcchd217(3100MO31002F10046240)From authorized Whittlesea Rank, along R67, join R345 to Cathcart, along R351, join R61 via Tsomo and Nqamakwe, join N2 to authorized Butterworth Rank and return.
- 7.1.1.1 Whittlesea/Sada (Origin), East London (Destination) ecbrcchd218(3100MO31004U10046241)From authorized Whittlesea Rank, along R67, join R345 to Cathcart, along N6, join Northeast Expressway to authorized East London Rank and return.

- Whittlesea/Sada (Origin), Fort Beaufort (Destination) ecbrcchd219(3100MO31005Q10046242)From authorized 7 1 1 1 Whittlesea Rank, along R67 to authorized Fort Beaufort Rank and return.
- Whittlesea/Sada (Origin), Grahamstown (Destination) ecbrcchd220(3100MO31006E10046243)From authorized 7.1.1.1 Whittlesea Rank, along R67 via Fort Beaufort, join N2 to authorized Grahamstown Rank and return.
- Whittlesea/Sada (Origin), George (Destination) ecbrcchd222(3100MO41006410046244)From authorized Whittlesea 7.1.1.1 Rank, along R67, join R61 via Cradock, join N9, along N9 via Graaff Reinet and Uniondale, join N12, along N12 to authorized George Rank and return.
- Whittlesea/Sada (Origin), George (Destination) ecbrcchd221(3100MO41006410046245)From authorized Whittlesea Rank, along R67 via Fort Beaufort, join N2 via Grahamstown, Port Elizabeth and Knysna to authorized George Rank and
- 7.1.1.1 Whittlesea/Sada (Origin), Cape Town CBD (City of Cape Town) (Destination) ecbrcchd223(3100MO4209SS10046246)From authorized Whittlesea Rank, along R67, join R61 via Cradock, join N9, along N9 via Graaff Reinet and Uniondale, join N12 towards George, join N2 towards Mosselbay, Somerset West to authorized Cape Town Rank ONLY off-loading on demarcated taxi stops WITHOUT loading and return the same route backwards.
- 7.1.1.1 Whittlesea/Sada (Origin), Umtata (Destination) ecbrcchd224(3100MO3100LI10046247)From authorized Whittlesea Rank, along R67, join R345 to Cathcart, join R351, along R61, join Tsomo Raod via Ngamakwe to Ndabakazi junction, join N2, join Tsomo Raod via Ngamakwe to Ndabakazi junction, join N2 via Butterworth to authorized Umtata Rank and

1) AOECCHLB11080 2) Thabo Palaza 7807185482081

New OL

3) P.O. Box 4, Engcobo, Engcobo, 5050 United Engcobo Taxi Association

5) 1 x 15 (Seating)

4) not available

6)

- 7.1.) Proposed List of Routes
- 7.1.1.) Minibus taxi-type service
- 7.1.1.1. Engcobo (Origin), Pretoria (Destination) ecbrcchd242(31005D1100HM10047014)From Ngcobo taxi rank join N1 to Bloemfontein, Germiston, Johannesburg, Pretoria and return.
- 7.1.1.2. Engcobo (Origin), Kokstad (Destination) ecbrcchd238(31005D21009Z10047010)Passengers and their personal effects from Ngcobo join R61 to Umthatha join N2 to Tsolo, Qumbu, Mt'Frere, Mt' Ayliff, Kokstad, Mgababa and return
- 7.1.1.3. Engcobo (Origin), Cape Town CBD (City of Cape Town) (Destination) ecbrcchd240(31005D4209SS10047012)From Ngcobo taxi rank join R61 to Umthatha via Mganduli, join N2 to Idutywa, Butterworth, East London, King Williams'town, Grahamstown, Port Elizabeth, Cape Town and return.
- 7.1.1.4. Engcobo (Origin), Bizana (Destination) ecbrcchd241(31005D31001F10047013)From Ngcobo taxi rank join R61 to Umthatha Lebode, Ngqeleni, Port St Johns, Flagstaff, Bizana and return
- 7.1.1.5. Engcobo (Origin), Paarl (Destination) ecbrcchd239(31005D4100GH10047011)From Ngcobo taxi rank join R61 to Tsomo, Cofimvaba, Queenstown, Tarkatad, Cradock, Graafreinet, Arbedeen, Beaufort West, Lynsburg, Toiseriver, Wocester, Paarl and return
- 7.1.1.6. Engcobo (Origin), JOHANNESBURG PARK CITY MAIN TAXI RANK (Destination) ecbrcchd2442(31005D1001S010200559)From Engcobo via Elliot, Barkly East, Lady Grey, Sterkspruit, Zastron, Wepener, Hobhouse, Tweespruit, Verkeerdevlei, join N1 via Lady Brand, Clocolan, Wellington, Senekal, Heilbron, Sasolburg, Vereeniging, Natalspruit, Germiston, Voslorus, Daveyton, Witbank or via Indwe, Dordrecht, Jamestown, Aliwal North, Rouxville, Smithfield, Redersburg, Bloemfontein, join N1 via Wynburg, Ventersburg, Kroonstad, Pretoria, Polokwane, or via Brandfort, Theunissen, Welkom, Virginia, Orkney, Klerksdorp, Ventersdorp, Rustenburg, Northern, Thabazimbi, Liphalele, or via Parys, Fochville Carletonville to Johannesburg and return either way
- 7.1.1.7. Engcobo (Origin), Cape Town Taxi Rank(Cape Town) (Destination) ecbrcchd2441(31005D4000WB10200558)From Engcobo Taxi Rank via Tsomo, Cofimvaba, Queenstown, take R61 via Tarkastad, Cradock join Graaff-Reinet, Aberdeen, Bloemfontein, Leeu-Gamka, Laingsburg, Toiseriver, Worcester, Paarl take N6 via Cathcart, Stutterheim, King William's Town, East London, Port Alfred, Alexandria, or join R67 via Whittlesea, Fort Beaufort, Grahamstown, join N2 via Port Elizabeth, Humansdorp, Plettenberg bay, Knysna, Wilderness, George, Mosselbay, Riversdale, Heideberg, Swellendam via Montagu or join R72 via Durbanville, Bellville, Milnerton, Kraaifontein, Kuilsriver, Stellenbosch join N2 via Caledon, Campsbay, Grabouw, Somerset west, Strand or join R397 via Molteno, Burgersdorp, Bethuli, Steynsberg, Middleburg or join N9 via Willowmore, Uniondale join N12 via Oudtshoorn, join R62 via Ladysmith, via Ceres, Wellington, Boland area, Khayelitsha, Nyanga, Phillipi, Langa to Cape Town and return either way.

- 7.1.1.8. Engcobo (Origin), Durban Taxi Rank (Destination) ecbrcchd2440(31005D20018410200557)From Engcobo Taxi Rang towards Mqanduli via Idutywa, Port St Johns, Lusikisiki, Flagstaff, Bizana, Port Edward or via Bulwa, Underberg, Bethlehem, Villiers, Standerton or towards Umtata via Tsolo Qumbu, Mount Frere, Mount Ayliff, Kokstad, Umzimkulu, Ixopo, Pietermaritzburg or via Portshepston to Durban and return either way.
- 7.1.1.9. Engcobo (Origin), Welkom (Via Point 1), Rustenburg (Via Point 2), Klerksdorp (Destination) ecbrcchd244(31005D61009S10047016)From Ngcobo taxi rank join R30 to Welkom, Rusternburg, Klerksdorp and return on the same route
- 7.1.1.1 Engcobo (Origin), Pietermaritzburg (PMB/Msunduzi) (Destination) ecbrcchd243(31005D22068T10047015)From Ngcobo taxi rank join R61 to Umthatha join N2 to Umzimkhulu join R56 to Matatiele, Mt'Fletcher, Ixhopo, Richmond, Pietermaritzburg and return
- 1) AOECCHLB11083 2) LIZO. A. THAMBA 3801045184080

3) P.O. BOX 2662, QUEENSTOWN, QUEENSTOWN, 5322 QUEENSTOWN UNCEDO TAXI ASSOCIATION

4) not available New OL

5) 1 x 15 (Seating)

6)

- 7.1.) Proposed List of Routes
- 7.1.1.) Minibus taxi-type service
- 7.1.1.1. Queenstown (Origin), Ilinge (Queenstown) (Destination) ecbrcchd109(3100HT320AGM00046120)From authorized Queenstown rank, along N6 to Lessyton, Ezibeleni and Ilinge and return.
- 7.1.1.2. Queenstown (Origin), Thornhill (Tsolwana Rural) (Destination) ecbrcchd110(3100HT3200IJ10046121)From authorized Queenstown Rank, along R61 to Thornhill Rank and return.
- 7.1.1.3. Queenstown (Origin), Whittlesea/Sada (Destination) ecbrcchd111(3100HT3100MO00046122)From authorized Queenstown Rank, along N6, join R67 to authorized Whittlesea Rank and return.
- 7.1.1.4. Queenstown (Origin), Cofimvaba (Destination) ecbrcchd112(3100HT31003910046123)From authorized Queenstown Rank, along N6, join R61 to Cofimvaba Rank and return.
- 7.1.1.5. Queenstown (Origin), Butterworth (Destination) ecbrcchd113(3100HT31002F10046124)From authorized Queenstown Rank, along N6, along R61, join Tsomo Raod via Nqamakwe to Ndabakazi junction, join N2 to authorized Butterworth Rank and return.
- 7.1.1.6. Queenstown (Origin), Tarkastad (Destination) ecbrcchd114(3100HT3100KJ10046125)From authorized Queenstown Rank, along R61 to Tarkastad and return.
- 7.1.1.7. Queenstown (Origin), Cradock (Destination) ecbrcchd115(3100HT31003H10046126)From authorized Queenstown Rank, along R61 via Tarkastad to Cradock and return.
- 7.1.1.8. Queenstown (Origin), King Williams Town (Destination) ecbrcchd116(3100HT31009P10046127)From authorized Queenstown Rank, along N6 to Stutterheim, join R346 to authorized King Williams Town Rank and return.
- 7.1.1.9. Queenstown (Origin), Mdantsane (East London) (Destination) ecbrcchd117(3100HT3204IW10046128)From authorized Queenstown Rank, along N6 to Stutterheim, join R346 to King Williams Town, along N2 to authorized Mdantsane Rank and return.
- 7.1.1.1 Queenstown (Origin), East London (Destination) ecbrcchd118(3100HT31004U10046129)From authorized Queenstown Rank, along N6 via Stutterheim, join Northeast Expressway, along Fitzpatrick Road to authorized East London Rank and
- 7.1.1.1 Queenstown (Origin), Lady Frere (Destination) ecbrcchd119(3100HT3100BC10046130)From authorized Queenstown Rank, along N6, join R396 to authorized Lady Frere Rank and return.
- 7.1.1.1 Queenstown (Origin), Dordrecht (Destination) ecbrcchd120(3100HT31004H10046131)From authorized Queenstown Rank, along R392 to authorized Dordrecht Rank and return.
- 7.1.1.1 Queenstown (Origin), Sterkstroom (Destination) ecbrcchd121(3100HT3100K210046132)From authorized Queenstown Rank, along N6, join R56 to authorized Sterkstroom Rank and return.
- 7.1.1.1 Queenstown (Origin), Steynsburg (Destination) ecbrcchd122(3100HT3100K310046133)From authorized Queenstown Rank, along N6, join R56 via Molteno to authorized Steynsburg Rank and return.
- 7.1.1.1 Queenstown (Origin), Burgersdorp (Destination) ecbrcchd123(3100HT31002C10046134)From authorized Queenstown

- Rank, along N6, join R56 to Molteno, along R397 to authorized Burgersdorp Rank and return.
- 7.1.1.1 Queenstown (Origin), Queenstown (Destination) ecbrcchd108(3100HT3100HT00046119)From authorized Queenstown Rank, along Victoria Road to Mlungisi and return.
- 7.1.1.1 Queenstown (Origin), Port Elizabeth (Destination) ecbrcchd124(3100HT3100NP10046135)From authorized Queenstown Rank, along N6 to R61, along R61 to R67, along R67 via Whittlesea, join N2 via Grahamstown to authorized Port Elizabeth Rank and return.
- 7.1.1.1 Queenstown (Origin), George (Destination) ecbrcchd125(3100HT41006410046136)From authorized Queenstown Rank, along N6 to R61, along R61 to R67, along R67 via Whittlesea, join N2 via Grahamstown, Port Elizabeth and Knysna to authorized George Rank and return.
- 7.1.1.1 Queenstown (Origin), George (Destination) ecbrcchd126(3100HT41006410046137)From authorized Queenstown Rank, along N6, along R61 via Cradock, join N9, along N9 via Graaff Reinet and Uniondale, join N12, along N12 to authorized George Rank and return.
- 7.1.1.2 Queenstown (Origin), Mosselbay (Destination) ecbrcchd127(3100HT4100EE10046139)From authorized Queenstown Rank, along N6 to R61, along R61 to R67, along R67 via Whittlesea, join N2 via Grahamstown, Port Elizabeth and George to authorized Mosselbay Rank and return.
- 7.1.1.2 Queenstown (Origin), Mosselbay (Destination) ecbrcchd128(3100HT4100EE10046140)From authorized Queenstown Rank, along N6, along R61 via Cradock, join N9, along N9 via Graaff Reinet and Uniondale, join N12, along N12 to George, along N2 to authorized Mosselbay Rank and return.
- 7.1.1.2 Queenstown (Origin), Cape Town CBD (City of Cape Town) (Destination) ecbrcchd129(3100HT4209SS10046141)From authorized Queenstown Rank, along N6, join R61, join R67 via Whittlesea, join N2 via Grahamstown and Somerset West to authorized Cape Town Rank and return.
- 7.1.1.2 Queenstown (Origin), Cape Town CBD (City of Cape Town) (Destination) ecbrcchd130(3100HT4209SS10046142)From authorized Queenstown Rank, along N6, join R61 via Cradock, join N9 via Graaff-Reinet and Uniondale, join N12 to Geoge, along N2 via Mossel Bay and Somerset West to authorized Cape Town Rank and return.
- 7.1.1.2 Queenstown (Origin), Cape Town CBD (City of Cape Town) (Destination) ecbrcchd131(3100HT4209SS10046143)From authorized Queenstown Rank, along N6, join R61 via Cradock, join N9 to Aberdeen, along R61 to Beaufort West, along N1 via Laingsburg and Paarl to authorized Cape Town Rank and return.
- 7.1.1.2 Queenstown (Origin), Sterkspruit (Destination) ecbrcchd132(3100HT3100K110046144)From authorized Queenstown Rank, along N6 via Jamestown to Aliwal North, along R58, along R392 via Herschel to authorized Sterkspruit Rank and return.
- 7.1.1.2 Queenstown (Origin), Welkom (Destination) ecbrcchd133(3100HT7100MF10046145)From authorized Queenstown Rank, along N6 via Aliwal North to Bloemfontein, along R30 via Theunissen to authorized Welkom Rank and return.
- 7.1.1.2 Queenstown (Origin), Johannesburg Other (Johannesburg South) (Destination) ecbrcchd134(3100HT12059J10046147)From authorized Queenstown Rank, along N6 via Aliwal North and Smithfield, join the N1 and bypass Bloemfontein, along N1 via Kroonstad and the Kroonval Toll Gate to authorized Johannesburg Rank and return.
- 7.1.1.2 Queenstown (Origin), Johannesburg Other (Johannesburg South) (Destination) ecbrcchd135(3100HT12059J10046148)From authorized Queenstown Rank, along N6 via Aliwal North to Bloemfontein, along R30 via Theunissen and Orkney to Klerksdorp, along N12 via Potchefstroom to authorized Johannesburg Rank and return
- 7.1.1.2 Queenstown (Origin), Umtata (Destination) ecbrcchd136(3100HT3100LI10046149)From authorized Queenstown Rank, along N6, along R61, join Tsomo Raod via Nqamakwe to Ndabakazi junction, join N2, join Tsomo Raod via Nqamakwe to Ndabakazi junction, join N2 via Butterworth to authorized Umtata Rank and return.
- 7.1.1.3 Queenstown (Origin), Umtata (Destination) ecbrcchd137(3100HT3100LI10046150)From authorized Queenstown Rank, along N6, along R61 via Cofimvaba and Engcobo to authorized Umtata Rank and return.
- 7.1.1.3 Queenstown (Origin), Durban CBD (Durban Metro) (Destination) ecbrcchd138(3100HT2206LS10046151)From authorized Queenstown Rank, along N6, along R61 via Cofimvaba to Umtata, along N2 via Qumbu and Mount Frere, bypassing Kokstad, along R56 via Umzimkulu and Pietermaritzburg, along N3 to authorized Durban Rank and return.

4) not available New OL 5) 1 x 13 (Seating)

Gazette Number: CHRIS HANI (20 Oct 2015) 6)

- 7.1.) Proposed List of Routes
- 7.1.1.) Minibus taxi-type service
- 7.1.1.1. Machibini (Origin), Lady Frere (Destination) ecbrochd0726(3001DR3100BC10209176)From Machibini, Mamfeneni, Mampondweni, Kopisi, Strongyard, Fransbury, Mtebele, Tyutyutyu, taking DR08571 join R41 to Lady Frere, drop off and pick up and return on the same route.
- 7.1.1.2. Machibini (Origin), Queenstown (Destination) ecbrcochd0725(3001DR3100HT00209175)From Machibini, Mamfeneni, Mampondweni, Kopisi, Strongyard, Fransbury, Mtebele, Tyutyutyu taking DR08571, via Ilinge, join R61 to Queenstown drop off and pick up and return on the same route.
- 7.1.1.3. Machibini (Origin), Durban Taxi Rank (Destination) ecbrochd0724(3001DR20018410209174)From Machibini taking DR08571 join R61 via Cofimvaba, Ngcobo or via Tsomo, Ngqamakhwe, via Butterworth, Idutywa, Mthatha, Tsolo, Qumbu, Mount Frere, Mount Ayliff, Kokstad, Harding, Portshepstone, Scotburough, Umgababa, Manzimtoti, Cleremont, Umlazi or join R61 Mthatha, via Port St Johns, Lusikisiki, Flagstaff, Bizana, Margate, Port Shepstone or join R54 from Kokstad via Mzimkhulu, Ixopo, Richmond, Pietermaritzburg, join N3 via Pinetown or join R41 via Lady Frere, Cala join R56 via Elliot, Ugie, Maclear, Mount Fletcher, Matatiele, Kokstad, Harding, Port Shepstone, Scotburough, Umgababa, Manzimtoti, Cleremont, Umlazi to Durban Taxi Rank, drop off and pick up and return either way on the same route.
- 7.1.1.4. Machibini (Origin), Messina (Destination) ecbrochd0722(3001DR5100DI10209172)From Machibini taking DR08571 and join N6/R61 via Queenstown, Jamestown, Aliwal North, Rouxville, Smithfield, Reddersberg, via Mangaung, Bloemfontein, join N1 via Kroonstad, Viljoenskroon, Vanderbijlpark, Vereeniging, Sharpville, Sebokeng, Ēvaton, Helderberg, Nigel, Devos, Alberton, Carletonville, Germiston, Springs, Benoni, Delmas, Johannesburg, join M1 via Soweto, Roodeport, Randfontein, Randburg, Krufersdorp, Britz, Mahikeng, Marikana, Rustenburg, Notham, or join R41 via Lady Frere, Cala join R56 via Elliot, turn left near Spar and join R58 via Barkley East, Lady Grey, Aliwal North, or join R41 and turn right and join R56 towards Dordrecht, Indwe, Elliot, or from R58 turn rigth towards Herschel, via Sterkspruit, Zastron, or join R30 cia Ventersdorp, Coligny, Koster, Lichtenburg, Bakerville, Mafikeng, Notham, Gambly, Marikana, via Rustenburg, Makgolwaneng, Thabazimbi, Modintle, or join R21 via Kempton Park, Tembisa, Pretoria, Ga-Rankuwa, Mabopane, Soshanguve, Marokolng, Temba, Bela-Bela, Morgophong, Mokopane, Seshego, Tzaneen, Duivelskloof, Soekmekaar, or via Brandfort, Theunissen, Virginia, Welkom, Oendalsrus, Alanridge, Vredfort, Parys, Vierfontein, Orkney, Klerksdorp, Stilfontein, Potchefstroom, Delmas, Ogies, Westonoria, Orange Farm, Johannesburg, join N1 via Polokwana, Makhado, Thohoyandou or join Road towards Thaba Nchu, via Botshabelo, or join join R26 via Zastron, Wepenaar, join R701 via Hobhouse, Ladybrandt, Chlokolan, Ficksburg, Fourisburg, Clarens, Kestel, Bethelehem, Waden, Reitz, Cornelia, Villiers, Standerton, Morgenza, Emerlo, Bethal, Hendriena, Stoffberg, Globlersdal, Malherble's Halt, Roedlan, Zebediela, Tzaneen, Duivelskloof, Soekmekaar, Makhado, Thohoyandou to Messina, drop off and pick up and return either way on the same route.
- 7.1.1.5. Machibini (Origin), Cape Town Taxi Rank(Cape Town) (Destination) ecbrochd0723(3001DR4000WB10209173)From Machibini taking DR08571 join N6/R61 via Queenstown, via King William's Town, Peddie, Grahamstown, Port Elizabeth, Jeffrey's Bay, Humansdorp, Storms River, Plettenberg Bay, Knysna, Wilderness, George, Mossel Bay, Riversdale, Herdelberg, Swellendam, via Montagu, Robertson, Ashton, Villiersdorp, Gransbaai, Macassar, via Khayelitsha, Phillipi, (Joe Gqabi Rank), via Nyanga Rank, drop off, Gugulethu, Langa Rank drop off or from R61 join R67 towards Whittlesea via Fort Beaufort, Adelaide, Bedford, Cookhouse, Somerset East, join N9 via Abardeen, Graaff-Reinet, Beaufort West, Laingsburg, Worcester, Paarl, Belville, Kuilsrivier, Mfuleni, Delft, Khayelitsha, Phillipi, Nyanga, Gufulethu, Langa or join R61 via Queenstown, Tarkastad, Cradock, join N1 via Graaff-Reinet or join N6 towards Jamestown, turn left and join R397 via Sterkstroom, Molteno, Burgersdorp, Bethulie, join R56 via Steynsburg, Middleburg, join N10 via Hanover, De Aar, Britstown, Priska, Upington, join N14 via Springbok, join N7 via Malmesbury, Danoon, Tygerburg, Milnerton, Houtbay, Simonstown to Cape Town Taxi Rank, drop off and pick up and return either way on the same route.

1) AOECCHLB11084 2) M Mabadi 4803275586082

New OL

4) not available

3) Cala Reserve, Cala, Eastern Cape, 5455 Xalanga Taxi Association

5) 1 x 9 (Seating)

- 7.1.) Proposed List of Routes
- 7.1.1.) Minibus taxi-type service
- 7.1.1.1. Cala (Origin), Johannesburg Other (Johannesburg South) (Destination) ecbrcchd237(31002G12059J10046266)From Cala Rank, along R396 to Elliot, along R58 via Barkley East to Aliwal North, along N6 to Bloemfontein, along R30 via Theunissen and Orkney to Klerksdorp, along N12 via Potchefstroom to authorized Johannesburg Rank and return.
- 7.1.1.2. Cala (Origin), Cofimvaba (Destination) ecbrcchd228(31002G31003910046251)From Cala Rank, along R396, join unmarked gravel road, along R61 to Cofimvaba Rank and return.
- 7.1.1.3. Cala (Origin), Cala (Destination) ecbrcchd227(31002G31002G00046250)From Cala Rank to Askeaton, Indwana,

CONTINUES ON PAGE 514 - PART 5



Government Gazette Staatskoerant

REPUBLIC OF SOUTH AFRICA REPUBLIEK VAN SUID AFRIKA

Vol. 605

November November 2015

No. 39389

Part 5 of 6

N.B. The Government Printing Works will not be held responsible for the quality of "Hard Copies" or "Electronic Files" submitted for publication purposes ISSN 1682-5843







- Seplana, Zuphaphasi, Manzimahle, Langanci, Mthingwevu, Taleni, Nbenge, Nyalasa, Sifondile, Mceula, Zikhonwane, Lafuta, Tsengiwe, Ncora, Mbewula, Manzimdaka, Mnxe, Mgwalana, Rabers and Endwana.
- 7.1.1.4. Cala (Origin), Elliot (Destination) ecbrcchd226(31002G31005400046249)From Cala Rank, along R396 to Elliot Rank and return.
- 7.1.1.5. Cala (Origin), Tsomo (Destination) ecbrcchd229(31002G3100L210046252)From Cala Rank, along unmarked road, join R61 to Tsomo and return.
- 7.1.1.6. Cala (Origin), Engcobo (Destination) ecbrcchd230(31002G31005D10046259)From Cala Rank, along R396, join unmarked road via Cala Pass to Engcobo and return.
- 7.1.1.7. Cala (Origin), Lady Frere (Destination) ecbrcchd231(31002G3100BC10046260)From Cala Rank, along R396 to Lady Frere Rank and return.
- 7.1.1.8. Cala (Origin), Indwe (Destination) ecbrcchd232(31002G31008I10046261)From Cala Rank, along R396, join secondary road to Indwe Rank and return.
- 7.1.1.9. Cala (Origin), Dordrecht (Destination) ecbrcchd233(31002G31004H10046262)From Cala Rank, along R396, join secondary road to Indwe, along R56 to Dordrecht Rank and return.
- 7.1.1.1 Cala (Origin), Cape Town CBD (City of Cape Town) (Destination) ecbrcchd234(31002G4209SS10046263)From Cala Rank, along R396 to Queenstown, along N6 via Stutterheim, join R346 to King Williams Town, along N2 via Port Elizabeth, Mosselbay and Somerset West to authorized Cape Town Rank and return.
- 7.1.1.1 Cala (Origin), Cape Town CBD (City of Cape Town) (Destination) ecbrcchd235(31002G4209SS10046264)From Cala Rank, along R396 to Queenstown, along N6, along R61 via Cradock, join N9 to Aberdeen, along R61 to Beaufort West, along N1 via Laingsburg and Paarl to authorized Cape Town Rank and return.
- Cala Taxi Rank (Origin), MESSINA TAXI RANK (Destination) ecbrcchd0238(3001DW5001CQ10201441)From Cala Taxi Rank along R396 via Elliot, via Barkley East, Aliwal North, or via Indwe, Dordrecht, Jamestown, Rouxville, Smithfield, Redersburg, Bloemfontein, or join N8 via Kimberley, join N1 via Ventersburg, Kroonstad, or join R392 via Herschel, Sterkspruit, or join R26 via Zastron, Wepener, join R07 via Senekal, Petrustein, Helbrow, Vereeniging, Meyerton, Alberton, Germiston, Boksburg, Benoni, Brakpan, Springs, Kemptonpark, Tembisa, Sandton, Randburg, Krugersdorp, Randfontein, Johannesburg, Soweto, Westonaria, Carletonville, Rustenburg or join R30 via Virginia, Welkom, Odendaalsrus, Bothaville, Örkney, Stilfontein, Klerksdorp, Potchefstroom, Sasolburg, Sebokeng, Vanderbeilpark, Lichtenburg, Swartruggens, Pretoria or join R26 via Lady Brand, Ficksburg, Fouriesburg, Bethlehem, Harrismith, Vrede, Standerton, Ermelo, join N17 via Bethal, Secunda, Middleburg, join N4 via Komartipoort, or join R392 via Ugie, Maclear, Mount Fletcher, Matatiele, Kokstad, or join R61 via Cofimvaba, Engcobo, Umtata or join R409 via Tsomo, join N2 via Butterworth, Idutywa, Tsolo, Qumbu or join R56 towards Umzimkulu, Harding, Portshepston, Richmond, Durban, Richardsbay, Howick, Escourt, Ladysmith, or via Marikana, Brits, Garankuwa, Mabopane, Themba, Wambath, Modimolle, Polokwane to Musina and return either way.
- 7.1.1.1 Cala Taxi Rank (Origin), Cape Town Taxi Rank(Cape Town) (Destination) ecbkrcchd0239(3001DW4000WB10201444)From Cala Taxí Rank via Lady Frere join R396 via Queenstown, take R61 via Tarkastad, Cradock, join N9 via Graaff-Reinet, Aberdeen or join N6 via Cathcart, Stutterheim, King William's Town, East London, Port Alfred, Alexandria or take R67 via Whittlesea, Fortbeaufort, Grahamstown, join N2 via Port Elizabeth, Humansdorp, Plettenberg bay, Knysna, Wilderness, George, Mosselbay, Riversdale, Heideberg, Swellendam, Montagu or join R72 via Durbanville, Bellville, Milnerton, Kraaifontein, Kuilsriver, Stellenbosch or join R318 via Molteno, Burgersdorp, Bethuli, join R56 via Steynsburg, Middleburg, De Aar, Britstown, Upington, Springbok, Malmasberry, Houtbay, Simonstown, or join N9 via Aberdeen, Willmore, Uniondale, join N12 via Oudtshoorn, join R62 via Ladysmith or via Ceres, Wellington, Boland Areas, Khayelitsha, Nyanga, Phillipi, Langa to Cape Town and return either way.
- Cala (Origin), Johannesburg Other (Johannesburg South) (Destination) ecbrcchd236(31002G12059J10046265)From Cala Rank, along R396 to Elliot, along R58 via Barkley East to Aliwal North, along N6, join N1 bypassing Bloemfontein via Kroonstad and Vanderbijlpark to authorized Johannesburg Rank and return.

1) AOECCHLB11084 2) MZUKISI CAIPHUS NDZONGANA 6811286056084

New OL

4) not available

3) P.O.Box 727, Queenstown, Queenstown, 5320 Ntabethemba Taxi Association

5) 1 x 21 (Seating)

- 7.1.) Proposed List of Routes
- 7.1.1.) Minibus taxi-type service
- 7.1.1.1. Thornhill (Tsolwana Rural) (Origin), Ceres (Destination) ecbrcchd102(3200IJ41003010046112)From authorized Thornhill Rank, along R61 via Cradock, join N9 to Aberdeen, along R61 to Beaufort West, along N1 via Laingsburg and Touwsriver, join R46 to authorized Ceres Rank and return.

- 7.1.1.2. Thornhill (Tsolwana Rural) (Origin), Cape Town CBD (City of Cape Town) (Destination) ecbrcchd103(3200IJ4209SS10046113)From authorized Thornhill Rank, along R61 via Cradock, join N9 to Aberdeen, along R61 to Beaufort West, along N1 via Laingsburg and Paarl, join R300, join N2 to authorized Cape Town Rank and return.
- 7.1.1.3. Thornhill (Tsolwana Rural) (Origin), Sterkspruit AA (Senqu Rural) (Destination) ecbrcchd104(3200IJ3202M910046114)From authorized Thornhill Rank, along R61 to Queenstown, along N6 via Jamestown to Aliwal North, along R58, along R392 via Herschel to authorized Sterkspruit Rank and return.
- 7.1.1.4. Thornhill (Tsolwana Rural) (Origin), Germiston (Destination) ecbrcchd105(3200IJ11006610046116)From authorized Thornhill Rank, along R61 to Queenstown, along N6 via Aliwal North to Rouxville, along R26 via Wepener, Bethlehem, Frankfort, Vanderbijlpark, Vereeniging and Alberton to authorized Germiston Rank and return.
- 7.1.1.5. Thornhill (Tsolwana Rural) (Origin), Thornhill (Tsolwana Rural) (Destination) ecbrcchd098(3200IJ3200IJ00046087)From the 11-interlinked villages within Ntabathemba, along unmarked gravel roads to Thornhill Rank and return.
- 7.1.1.6. Thornhill (Tsolwana Rural) (Origin), Queenstown (Destination) ecbrcchd099(3200IJ3100HT10046108)From the 11-interlinked villages within Ntabathemba to Thornhill Rank, along R61 to authorized Queenstown Rank and return.
- 7.1.1.7. Thornhill (Tsolwana Rural) (Origin), Johannesburg Other (Johannesburg South) (Destination) ecbrcchd106(3200IJ12059J10046117)From authorized Thornhill Rank, along R61 to Queenstown, along N6 via Aliwal North, join N1 bypassing Bloemfontein via Kroonstad and Vanderbijlpark to authorized Johannesburg Rank and return.
- 7.1.1.8. Thornhill (Tsolwana Rural) (Origin), Johannesburg Other (Johannesburg South) (Destination) ecbrcchd107(3200IJ12059J10046118)From authorized Thornhill Rank, along R61 to Queenstown, along N6 via Aliwal North to Rouxville, along R26 via Wepener, Bethlehem, Frankfort, Vanderbijlpark and Vereeniging to authorized Johannesburg Rank and return.
- 7.1.1.9. Thornhill (Tsolwana Rural) (Origin), Queenstown (Destination) ecbrcchd100(3200IJ3100HT10046109)From Thornhill Rank, along R61 to authorized Queenstown Rank and return.
- 7.1.1.1 Thornhill (Tsolwana Rural) (Origin), Port Elizabeth (Destination) ecbrcchd101(3200IJ3100NP10046110)From authorized Thornhill Rank, along R61 to R67, along R67 via Whittlesea and Fort Beaufort, join N2 via Grahamstown to authorized Port Elizabeth Rank and return.
- 7.1.1.1 Ntabethemba (Origin), Bloemfontein (Destination) ecbrcchd1015(3001DV71001G10207974)From Thornhill taxi rank join R61 to Queenstown along N6 to Jamestown ,Aliwal North, Smithfield,Redderburg to Bloemfontein and return on the same route.
- 7.1.1.1 Ntabethemba (Origin), Port Alfred (Destination) ecbrcchd1014(3001DV3100HC10207973)From Thornhill taxi rank along R61 tp Queenstown join N6 to Stutterhem,East London join R75 to Port Alfred, and return on the same route.
- 7.1.1.1 Ntabethemba (Origin), Durban Taxi Rank (Destination) ecbrcchd1013(3001DV20018410207971)From Thornhill taxi rank along R61 to Queenstown, Engcobo, Umtata, join N2 to Qumbu, Kokstad, Portshepstone, to Durban or Queenstown join R396 or join R3923 via Ladyfrere to Maclear, join R56 to Matatiele, Kokstad join N2 to Durban and return on the same route
- 7.1.1.1 Ntabethemba (Origin), Kimberley Taxi Rank (Destination) ecbrcchd1012(3001DV90011V10207970)From Thornhill taxi rank along R61 to Queenstown join R6 to Aliwal North, Bloemfontein join r64 to Boshof, Kimberly and return on the same route.
- 7.1.1.1 Ntabethemba (Origin), MESSINA TAXI RANK (Destination) ecbrcchd1016(3001DV5001CQ10207975)From Thornhill taxi rank along R61 to Queenstown along N6 to Aliwal North, join N1 bypass Bloemfontein join R30 to Klerksdorp. Join N12 to Carltonville, join N1 to Johannesburg to Pretoria, Pietersburg to Messina or join R103 to Warden,join R546 to Standerton, join R547 to Witbank, join N4 to Pretoria join N1 to Messina and return on the same route.
- 7.1.1.1 Ntabethemba (Origin), East London Taxi Rank (Destination) ecbrcchcd1011(3001DV30012M10207967)From Thornhill taxi rank along R61 to Queenstown join N6 to Cathcart, Stutterheim to East London or Join R346 to Kingwilliamstown, to EastLondon and return on the same route
- 7.1.1.1 Ntabethemba (Origin), Thabazimbi (Destination) ecbrcchd1010(3001DV5100KO10207962)From Thornhill taxi rank along R61 to Queenstown along N6 to Aliwal North, join N1 to Bloemfontein join R30 to Welkom, Klerksdorp, Rustenberg, join R570 to Thabazimbi and return on the same route.

4) not available New OL 5) 1 x 15 (Seating)

6) Gazette Number: CHRIS HANI (20 Oct 2015)

- 7.1.) Proposed List of Routes
- 7.1.1.) Minibus taxi-type service
- 7.1.1.1. Engcobo (Origin), Durban Taxi Rank (Destination) ecbrcchd2440(31005D20018410200557)From Engcobo Taxi Rang towards Mqanduli via Idutywa, Port St Johns, Lusikisiki, Flagstaff, Bizana, Port Edward or via Bulwa, Underberg, Bethlehem, Villiers, Standerton or towards Umtata via Tsolo Qumbu, Mount Frere, Mount Ayliff, Kokstad, Umzimkulu, Ixopo, Pietermaritzburg or via Portshepston to Durban and return either way.
- 7.1.1.2. Engcobo (Origin), Cape Town Taxi Rank(Cape Town) (Destination) ecbrcchd2441(31005D4000WB10200558)From Engcobo Taxi Rank via Tsomo, Cofimvaba, Queenstown, take R61 via Tarkastad, Cradock join Graaff-Reinet, Aberdeen, Bloemfontein, Leeu-Gamka, Laingsburg, Toiseriver, Worcester, Paarl take N6 via Cathcart, Stutterheim, King William's Town, East London, Port Alfred, Alexandria, or join R67 via Whittlesea, Fort Beaufort, Grahamstown, join N2 via Port Elizabeth, Humansdorp, Plettenberg bay, Knysna, Wilderness, George, Mosselbay, Riversdale, Heideberg, Swellendam via Montagu or join R72 via Durbanville, Bellville, Milnerton, Kraaifontein, Kuilsriver, Stellenbosch join N2 via Caledon, Campsbay, Grabouw, Somerset west, Strand or join R397 via Molteno, Burgersdorp, Bethuli, Steynsberg, Middleburg or join N9 via Willowmore, Uniondale join N12 via Oudtshoorn, join R62 via Ladysmith, via Ceres, Wellington, Boland area, Khayelitsha, Nyanga, Phillipi, Langa to Cape Town and return either way.
- 7.1.1.3. Engcobo (Origin), Kokstad (Destination) ecbrcchd238(31005D21009Z10047010)Passengers and their personal effects from Ngcobo join R61 to Umthatha join N2 to Tsolo, Qumbu, Mt'Frere, Mt' Ayliff, Kokstad, Mgababa and return
- 7.1.1.4. Engcobo (Origin), Paarl (Destination) ecbrcchd239(31005D4100GH10047011)From Ngcobo taxi rank join R61 to Tsomo, Cofimvaba, Queenstown, Tarkatad, Cradock, Graafreinet, Arbedeen, Beaufort West, Lynsburg, Toiseriver, Wocester, Paarl and return
- 7.1.1.5. Engcobo (Origin), Cape Town CBD (City of Cape Town) (Destination) ecbrcchd240(31005D4209SS10047012)From Ngcobo taxi rank join R61 to Umthatha via Mqanduli, join N2 to Idutywa, Butterworth, East London, King Williams'town, Grahamstown, Port Elizabeth, Cape Town and return.
- 7.1.1.6. Engcobo (Origin), Bizana (Destination) ecbrcchd241(31005D31001F10047013)From Ngcobo taxi rank join R61 to Umthatha Lebode, Ngqeleni, Port St Johns, Flagstaff, Bizana and return
- 7.1.1.7. Engcobo (Origin), Pretoria (Destination) ecbrcchd242(31005D1100HM10047014)From Ngcobo taxi rank join N1 to Bloemfontein, Germiston, Johannesburg, Pretoria and return.
- 7.1.1.8. Engcobo (Origin), Pietermaritzburg (PMB/Msunduzi) (Destination) ecbrcchd243(31005D22068T10047015)From Ngcobo taxi rank join R61 to Umthatha join N2 to Umzimkhulu join R56 to Matatiele, Mt'Fletcher, Ixhopo, Richmond, Pietermaritzburg and return
- 7.1.1.9. Engcobo (Origin), Welkom (Via Point 1), Rustenburg (Via Point 2), Klerksdorp (Destination) ecbrcchd244(31005D61009S10047016)From Ngcobo taxi rank join R30 to Welkom, Rusternburg, Klerksdorp and return on the same route
- 7.1.1.1 Engcobo (Origin), JOHANNESBURG PARK CITY MAIN TAXI RANK (Destination) ecbrcchd2442(31005D1001S010200559)From Engcobo via Elliot, Barkly East, Lady Grey, Sterkspruit, Zastron, Wepener, Hobhouse, Tweespruit, Verkeerdevlei, join N1 via Lady Brand, Clocolan, Wellington, Senekal, Heilbron, Sasolburg, Vereeniging, Natalspruit, Germiston, Voslorus, Daveyton, Witbank or via Indwe, Dordrecht, Jamestown, Aliwal North, Rouxville, Smithfield, Redersburg, Bloemfontein, join N1 via Wynburg, Ventersburg, Kroonstad, Pretoria, Polokwane, or via Brandfort, Theunissen, Welkom, Virginia, Orkney, Klerksdorp, Ventersdorp, Rustenburg, Northern, Thabazimbi, Liphalele, or via Parys, Fochville Carletonville to Johannesburg and return either way

1) AOECCHLB11088 2) SAM NGXIYA 5109255634085 3) 1287 ZONE 2, EZIBELENI, 5326

4) not available New OL

5) 1 x 15 (Seating)

- 7.1.) Proposed List of Routes
- 7.1.1.) Charter service
- 7.1.1.1. Queenstown (Origin), Queenstown (Destination) ecbrcchdchar003(3100HT3100HT00132880)The conveyence of persons and their personal effects on pre-arranged trips from Lukhanji municipality to points within RSA and return back
- 1) AOECCHLB11092 2) EDGAR VAN HEERDEN 6701075137088) NY 1 179, SECTION 3, GUGULETU, 7750

7

5) 1 x 79 (Seating) 4) not available New OL

Gazette Number: CHRIS HANI (20 Oct 2015)

7.1.) Proposed List of Routes

7.1.1.) Charter service

- 7.1.1.1. Queenstown (Origin), Queenstown (Destination) ecbrcchdchar003(3100HT3100HT00132880)The conveyence of persons and their personal effects on pre-arranged trips from Lukhanji municipality to points within RSA and return back
- 7.1.1.2. Queenstown (Origin), Ladybrand (Destination) ecbrcchdchar024(3100HT7100BE10144593)The conveyence of persons and their personal effects on a pre-arranged trip from Queenstown to Ladybrand for Traditional Sermon and return with the same persons, subject to specified conditions.

1) AOECCHLB110932) WOTILE RASMENI 3503255252082

3) P.O.BOX 9330, QUEENSTOWN, EASTERN CAPE, 5320

4) not available

New OI

5) 1 x 13 (Seating)

6)

Gazette Number: CHRIS HANI (20 Oct 2015)

7.1.) Proposed List of Routes

7.1.1.) Charter service

7.1.1.1. Queenstown (Origin), Queenstown (Destination) - ecbrcchdchar007(3100HT3100HT00133837)The conveyence of persons and their personal effects on pre-arranged trips from Queenstown to points within RSA and return with the same

1) AOECCHLB11093 2) MASHALL MBONGENI KANI 1

5807235847087

3) 944 ZONE 2, EZIBELENI, EZIBELENI, 5326

4) not available New OL

6)

5) 1 x 14 (Seating) Gazette Number: CHRIS HANI (20 Oct 2015)

7.1.) Proposed List of Routes

7.1.1.) Charter service

- 7.1.1.1. Lady Frere (Origin), Lady Frere (Destination) ecbrcchdchar002(3100BC3100BC00132877)The conveyence of persons and their personal effects on pre-arranged trips from Lady Frere to points within RSA and return back
- 1) AOECCHLB11093 2) PUTSU BUSIT LAMANI 46110352790823) 330 MPUMELELO STR, NOMONDE LOC., MOLTENO, 5

5500

5) 1 x 21 (Seating) 4) not available New OI

Gazette Number: CHRIS HANI (20 Oct 2015) 6)

- 7.1.) Proposed List of Routes
- 7.1.1.) Charter service
- 7.1.1.1. Molteno (Origin), Molteno (Destination) ecbrcchdchar031(3100E53100E500195607)The conveyence of persons and their personal effects on pre-arranged trips from Molteno to points within RSA to points within RSA and return, subject to specified conditions.

1) AOECCHLB11093 2) XOLO DARYN LALO 8209215335083

3) 30 ROSS STREET, WHITTLESESA, WHITTLESEA

5360 QUEENSTOWN UNCEDO TAXI ASSOCIATION

4) not available New OL 5) 1 x 21 (Seating)

6) Gazette Number: CHRIS HANI (20 Oct 2015)

- 7.1.) Proposed List of Routes
- 7.1.1.) Minibus taxi-type service
- 7.1.1.1. Queenstown (Origin), Ilinge (Queenstown) (Destination) ecbrcchd109(3100HT320AGM00046120)From authorized Queenstown rank, along N6 to Lessyton, Ezibeleni and Ilinge and return.
- 7.1.1.2. Queenstown (Origin), Thornhill (Tsolwana Rural) (Destination) ecbrcchd110(3100HT3200IJ10046121)From authorized Queenstown Rank, along R61 to Thornhill Rank and return.

24

- 7.1.1.3. Queenstown (Origin), Whittlesea/Sada (Destination) ecbrcchd111(3100HT3100MO00046122)From authorized Queenstown Rank, along N6, join R67 to authorized Whittlesea Rank and return.
- 7.1.1.4. Queenstown (Origin), Cofimvaba (Destination) ecbrcchd112(3100HT31003910046123)From authorized Queenstown Rank, along N6, join R61 to Cofimvaba Rank and return.
- 7.1.1.5. Queenstown (Origin), Butterworth (Destination) ecbrcchd113(3100HT31002F10046124)From authorized Queenstown Rank, along N6, along R61, join Tsomo Raod via Nqamakwe to Ndabakazi junction, join N2 to authorized Butterworth Rank and return.
- 7.1.1.6. Queenstown (Origin), Tarkastad (Destination) ecbrcchd114(3100HT3100KJ10046125)From authorized Queenstown Rank, along R61 to Tarkastad and return.
- 7.1.1.7. Queenstown (Origin), Cradock (Destination) ecbrcchd115(3100HT31003H10046126)From authorized Queenstown Rank, along R61 via Tarkastad to Cradock and return.
- 7.1.1.8. Queenstown (Origin), King Williams Town (Destination) ecbrcchd116(3100HT31009P10046127)From authorized Queenstown Rank, along N6 to Stutterheim, join R346 to authorized King Williams Town Rank and return.
- 7.1.1.9. Queenstown (Origin), Mdantsane (East London) (Destination) ecbrcchd117(3100HT3204IW10046128)From authorized Queenstown Rank, along N6 to Stutterheim, join R346 to King Williams Town, along N2 to authorized Mdantsane Rank and return.
- 7.1.1.1 Queenstown (Origin), East London (Destination) ecbrcchd118(3100HT31004U10046129)From authorized Queenstown Rank, along N6 via Stutterheim, join Northeast Expressway, along Fitzpatrick Road to authorized East London Rank and return
- 7.1.1.1 Queenstown (Origin), Lady Frere (Destination) ecbrcchd119(3100HT3100BC10046130)From authorized Queenstown Rank, along N6, join R396 to authorized Lady Frere Rank and return.
- 7.1.1.1 Queenstown (Origin), Dordrecht (Destination) ecbrcchd120(3100HT31004H10046131)From authorized Queenstown Rank, along R392 to authorized Dordrecht Rank and return.
- 7.1.1.1 Queenstown (Origin), Sterkstroom (Destination) ecbrcchd121(3100HT3100K210046132)From authorized Queenstown Rank, along N6, join R56 to authorized Sterkstroom Rank and return.
- 7.1.1.1 Queenstown (Origin), Steynsburg (Destination) ecbrcchd122(3100HT3100K310046133)From authorized Queenstown Rank, along N6, join R56 via Molteno to authorized Steynsburg Rank and return.
- 7.1.1.1 Queenstown (Origin), Burgersdorp (Destination) ecbrcchd123(3100HT31002C10046134)From authorized Queenstown Rank, along N6, join R56 to Molteno, along R397 to authorized Burgersdorp Rank and return.
- 7.1.1.1 Queenstown (Origin), Port Elizabeth (Destination) ecbrcchd124(3100HT3100NP10046135)From authorized Queenstown Rank, along N6 to R61, along R61 to R67, along R67 via Whittlesea, join N2 via Grahamstown to authorized Port Elizabeth Rank and return.
- 7.1.1.1 Queenstown (Origin), George (Destination) ecbrcchd125(3100HT41006410046136)From authorized Queenstown Rank, along N6 to R61, along R61 to R67, along R67 via Whittlesea, join N2 via Grahamstown, Port Elizabeth and Knysna to authorized George Rank and return.
- 7.1.1.1 Queenstown (Origin), George (Destination) ecbrcchd126(3100HT41006410046137)From authorized Queenstown Rank, along N6, along R61 via Cradock, join N9, along N9 via Graaff Reinet and Uniondale, join N12, along N12 to authorized George Rank and return.
- 7.1.1.1 Queenstown (Origin), Mosselbay (Destination) ecbrcchd127(3100HT4100EE10046139)From authorized Queenstown Rank, along N6 to R61, along R61 to R67, along R67 via Whittlesea, join N2 via Grahamstown, Port Elizabeth and George to authorized Mosselbay Rank and return.
- 7.1.1.2 Queenstown (Origin), Mosselbay (Destination) ecbrcchd128(3100HT4100EE10046140)From authorized Queenstown Rank, along N6, along R61 via Cradock, join N9, along N9 via Graaff Reinet and Uniondale, join N12, along N12 to George, along N2 to authorized Mosselbay Rank and return.
- 7.1.1.2 Queenstown (Origin), Cape Town CBD (City of Cape Town) (Destination) ecbrcchd129(3100HT4209SS10046141)From authorized Queenstown Rank, along N6, join R61, join R67 via Whittlesea, join N2 via Grahamstown and Somerset West to authorized Cape Town Rank and return.
- 7.1.1.2 Queenstown (Origin), Cape Town CBD (City of Cape Town) (Destination) ecbrcchd130(3100HT4209SS10046142)From authorized Queenstown Rank, along N6, join R61 via Cradock, join N9 via Graaff-Reinet and Uniondale, join N12 to Geoge, along N2 via Mossel Bay and Somerset West to authorized Cape Town Rank and return.

- 7.1.1.2 Queenstown (Origin), Cape Town CBD (City of Cape Town) (Destination) ecbrcchd131(3100HT4209SS10046143)From authorized Queenstown Rank, along N6, join R61 via Cradock, join N9 to Aberdeen, along R61 to Beaufort West, along N1 via Laingsburg and Paarl to authorized Cape Town Rank and return.
- 7.1.1.2 Queenstown (Origin), Sterkspruit (Destination) ecbrcchd132(3100HT3100K110046144)From authorized Queenstown Rank, along N6 via Jamestown to Aliwal North, along R58, along R392 via Herschel to authorized Sterkspruit Rank and return.
- Queenstown (Origin). Welkom (Destination) ecbrcchd133(3100HT7100MF10046145)From authorized Queenstown 7112 Rank, along N6 via Aliwal North to Bloemfontein, along R30 via Theunissen to authorized Welkom Rank and return.
- 7.1.1.2 Queenstown (Origin), Johannesburg Other (Johannesburg South) (Destination) ecbrcchd134(3100HT12059J10046147)From authorized Queenstown Rank, along N6 via Aliwal North and Smithfield, join the N1 and bypass Bloemfontein, along N1 via Kroonstad and the Kroonval Toll Gate to authorized Johannesburg Rank and return
- 7.1.1.2 Queenstown (Origin), Johannesburg Other (Johannesburg South) (Destination) ecbrcchd135(3100HT12059J10046148)From authorized Queenstown Rank, along N6 via Aliwal North to Bloemfontein, along R30 via Theunissen and Orkney to Klerksdorp, along N12 via Potchefstroom to authorized Johannesburg Rank and return.
- 7.1.1.2 Queenstown (Origin), Umtata (Destination) ecbrcchd136(3100HT3100LI10046149)From authorized Queenstown Rank, along N6, along R61, join Tsomo Raod via Ngamakwe to Ndabakazi junction, join N2, join Tsomo Raod via Ngamakwe to Ndabakazi junction, join N2 via Butterworth to authorized Umtata Rank and return.
- 7.1.1.2 Queenstown (Origin), Umtata (Destination) ecbrcchd137(3100HT3100LI10046150)From authorized Queenstown Rank, along N6, along R61 via Cofimvaba and Engcobo to authorized Umtata Rank and return.
- 7.1.1.3 Queenstown (Origin), Durban CBD (Durban Metro) (Destination) ecbrcchd138(3100HT2206LS10046151)From authorized Queenstown Rank, along N6, along R61 via Cofimvaba to Umtata, along N2 via Qumbu and Mount Frere, bypassing Kokstad, along R56 via Umzimkulu and Pietermaritzburg, along N3 to authorized Durban Rank and return.
- 7.1.1.3 Queenstown (Origin), Queenstown (Destination) ecbrcchd108(3100HT3100HT00046119)From authorized Queenstown Rank, along Victoria Road to Mlungisi and return.

1) AOECCHLB110932) ZINGISILE ALFRED KOBESE

5704135910083

3) p.o box 1582, queenstown, queenstown, 5320

New OL

5) 1 x 14 (Seating)

4) not available 6)

Gazette Number: CHRIS HANI (20 Oct 2015)

- 7.1.) Proposed List of Routes
- 7.1.1.) Charter service
- 7.1.1.1. Queenstown (Origin), Queenstown (Destination) ecbrcchdchar007(3100HT3100HT00133837)The conveyence of persons and their personal effects on pre-arranged trips from Queenstown to points within RSA and return with the same

1) AOECCHLB11093 2) XOLO DARYN LALO 8209215335083 3) 30 ROSS STREET, WHITTLESESA, WHITTLESEA, 9

5360 QUEENSTOWN UNCEDO TAXI ASSOCIATION

4) not available New OL

6)

5) 1 x 15 (Seating) Gazette Number: CHRIS HANI (20 Oct 2015)

7.1.) Proposed List of Routes

- 7.1.1.) Minibus taxi-type service
- 7.1.1.1. Queenstown (Origin), Queenstown (Destination) ecbrcchd108(3100HT3100HT00046119)From authorized Queenstown Rank, along Victoria Road to Mlungisi and return.
- 7.1.1.2. Queenstown (Origin), Ilinge (Queenstown) (Destination) ecbrcchd109(3100HT320AGM00046120)From authorized Queenstown rank, along N6 to Lessyton, Ezibeleni and Ilinge and return.
- 7.1.1.3. Queenstown (Origin), Thornhill (Tsolwana Rural) (Destination) ecbrcchd110(3100HT3200IJ10046121)From authorized Queenstown Rank, along R61 to Thornhill Rank and return.
- 7.1.1.4. Queenstown (Origin), Whittlesea/Sada (Destination) ecbrcchd111(3100HT3100MO00046122)From authorized Queenstown Rank, along N6, join R67 to authorized Whittlesea Rank and return.

- 7.1.1.5. Queenstown (Origin), Cofimvaba (Destination) ecbrcchd112(3100HT31003910046123)From authorized Queenstown Rank, along N6, join R61 to Cofimvaba Rank and return.
- 7.1.1.6. Queenstown (Origin), Butterworth (Destination) ecbrcchd113(3100HT31002F10046124)From authorized Queenstown Rank, along N6, along R61, join Tsomo Raod via Nqamakwe to Ndabakazi junction, join N2 to authorized Butterworth Rank and return.
- 7.1.1.7. Queenstown (Origin), Tarkastad (Destination) ecbrcchd114(3100HT3100KJ10046125)From authorized Queenstown Rank, along R61 to Tarkastad and return.
- 7.1.1.8. Queenstown (Origin), Cradock (Destination) ecbrcchd115(3100HT31003H10046126)From authorized Queenstown Rank, along R61 via Tarkastad to Cradock and return.
- 7.1.1.9. Queenstown (Origin), King Williams Town (Destination) ecbrcchd116(3100HT31009P10046127)From authorized Queenstown Rank, along N6 to Stutterheim, join R346 to authorized King Williams Town Rank and return.
- 7.1.1.1 Queenstown (Origin), Mdantsane (East London) (Destination) ecbrcchd117(3100HT3204IW10046128)From authorized Queenstown Rank, along N6 to Stutterheim, join R346 to King Williams Town, along N2 to authorized Mdantsane Rank and return.
- 7.1.1.1 Queenstown (Origin), East London (Destination) ecbrcchd118(3100HT31004U10046129)From authorized Queenstown Rank, along N6 via Stutterheim, join Northeast Expressway, along Fitzpatrick Road to authorized East London Rank and return.
- 7.1.1.1 Queenstown (Origin), Lady Frere (Destination) ecbrcchd119(3100HT3100BC10046130)From authorized Queenstown Rank, along N6, join R396 to authorized Lady Frere Rank and return.
- 7.1.1.1 Queenstown (Origin), Dordrecht (Destination) ecbrcchd120(3100HT31004H10046131)From authorized Queenstown Rank, along R392 to authorized Dordrecht Rank and return.
- 7.1.1.1 Queenstown (Origin), Sterkstroom (Destination) ecbrcchd121(3100HT3100K210046132)From authorized Queenstown Rank, along N6, join R56 to authorized Sterkstroom Rank and return.
- 7.1.1.1 Queenstown (Origin), Steynsburg (Destination) ecbrcchd122(3100HT3100K310046133)From authorized Queenstown Rank, along N6, join R56 via Molteno to authorized Steynsburg Rank and return.
- 7.1.1.1 Queenstown (Origin), Burgersdorp (Destination) ecbrcchd123(3100HT31002C10046134)From authorized Queenstown Rank, along N6, join R56 to Molteno, along R397 to authorized Burgersdorp Rank and return.
- 7.1.1.1 Queenstown (Origin), Port Elizabeth (Destination) ecbrcchd124(3100HT3100NP10046135)From authorized Queenstown Rank, along N6 to R61, along R61 to R67, along R67 via Whittlesea, join N2 via Grahamstown to authorized Port Elizabeth Rank and return.
- 7.1.1.1 Queenstown (Origin), George (Destination) ecbrcchd125(3100HT41006410046136)From authorized Queenstown Rank, along N6 to R61, along R61 to R67, along R67 via Whittlesea, join N2 via Grahamstown, Port Elizabeth and Knysna to authorized George Rank and return.
- 7.1.1.1 Queenstown (Origin), George (Destination) ecbrcchd126(3100HT41006410046137)From authorized Queenstown Rank, along N6, along R61 via Cradock, join N9, along N9 via Graaff Reinet and Uniondale, join N12, along N12 to authorized George Rank and return.
- 7.1.1.2 Queenstown (Origin), Mosselbay (Destination) ecbrcchd127(3100HT4100EE10046139)From authorized Queenstown Rank, along N6 to R61, along R61 to R67, along R67 via Whittlesea, join N2 via Grahamstown, Port Elizabeth and George to authorized Mosselbay Rank and return.
- 7.1.1.2 Queenstown (Origin), Mosselbay (Destination) ecbrcchd128(3100HT4100EE10046140)From authorized Queenstown Rank, along N6, along R61 via Cradock, join N9, along N9 via Graaff Reinet and Uniondale, join N12, along N12 to George, along N2 to authorized Mosselbay Rank and return.
- 7.1.1.2 Queenstown (Origin), Cape Town CBD (City of Cape Town) (Destination) ecbrcchd129(3100HT4209SS10046141)From authorized Queenstown Rank, along N6, join R61, join R67 via Whittlesea, join N2 via Grahamstown and Somerset West to authorized Cape Town Rank and return.
- 7.1.1.2 Queenstown (Origin), Cape Town CBD (City of Cape Town) (Destination) ecbrcchd130(3100HT4209SS10046142)From authorized Queenstown Rank, along N6, join R61 via Cradock, join N9 via Graaff-Reinet and Uniondale, join N12 to Geoge, along N2 via Mossel Bay and Somerset West to authorized Cape Town Rank and return.
- 7.1.1.2 Queenstown (Origin), Cape Town CBD (City of Cape Town) (Destination) ecbrcchd131(3100HT4209SS10046143)From authorized Queenstown Rank, along N6, join R61 via Cradock, join N9 to Aberdeen, along R61 to Beaufort West, along

N1 via Laingsburg and Paarl to authorized Cape Town Rank and return.

- 7.1.1.2 Queenstown (Origin), Sterkspruit (Destination) ecbrcchd132(3100HT3100K110046144)From authorized Queenstown Rank, along N6 via Jamestown to Aliwal North, along R58, along R392 via Herschel to authorized Sterkspruit Rank and return.
- 7.1.1.2 Queenstown (Origin), Welkom (Destination) ecbrcchd133(3100HT7100MF10046145)From authorized Queenstown Rank, along N6 via Aliwal North to Bloemfontein, along R30 via Theunissen to authorized Welkom Rank and return.
- 7.1.1.2 Queenstown (Origin), Johannesburg Other (Johannesburg South) (Destination) ecbrcchd134(3100HT12059J10046147)From authorized Queenstown Rank, along N6 via Aliwal North and Smithfield, join the N1 and bypass Bloemfontein, along N1 via Kroonstad and the Kroonval Toll Gate to authorized Johannesburg Rank and return.
- 7.1.1.2 Queenstown (Origin), Johannesburg Other (Johannesburg South) (Destination) ecbrcchd135(3100HT12059J10046148)From authorized Queenstown Rank, along N6 via Aliwal North to Bloemfontein, along R30 via Theunissen and Orkney to Klerksdorp, along N12 via Potchefstroom to authorized Johannesburg Rank and return.
- 7.1.1.2 Queenstown (Origin), Umtata (Destination) ecbrcchd136(3100HT3100LI10046149)From authorized Queenstown Rank, along N6, along R61, join Tsomo Raod via Nqamakwe to Ndabakazi junction, join N2, join Tsomo Raod via Nqamakwe to Ndabakazi junction, join N2 via Butterworth to authorized Umtata Rank and return.
- 7.1.1.3 Queenstown (Origin), Umtata (Destination) ecbrcchd137(3100HT3100LI10046150)From authorized Queenstown Rank, along N6, along R61 via Cofimvaba and Engcobo to authorized Umtata Rank and return.
- 7.1.1.3 Queenstown (Origin), Durban CBD (Durban Metro) (Destination) ecbrcchd138(3100HT2206LS10046151)From authorized Queenstown Rank, along N6, along R61 via Cofimvaba to Umtata, along N2 via Qumbu and Mount Frere, bypassing Kokstad, along R56 via Umzimkulu and Pietermaritzburg, along N3 to authorized Durban Rank and return.

1) AOECCHLB11094 2) D P Gunya 4506135509083

3) P.O.Box 1321, Queenstown, Queenstown, 5320 Vaalbank Taxi Association

4) not available New OL

5) 1 x 13 (Seating)

0)

Gazette Number: CHRIS HANI (20 Oct 2015)

- 7.1.) Proposed List of Routes
- 7.1.1.) Minibus taxi-type service
- 7.1.1.1. Lady Frere AA (Lady Frere) (Origin), Lady Frere Taxi Rank (Destination) ecbrcchd2122(3201IO30014K00200439)From Jojweni, Zigquthu, Zwartwater, Qoqodala, Tsembeyi, Buffeldorrens, Mgqukhwebe, Bankies, Mhlanga, Macubeni, Guba, Maqubela, Greyspan, Cumakala, Ngqanda, Zingcaceni, Manyosi, Bhoqo, Ngonyama, Dubeni, Matyhantya, Makhapusi, Percy, Trust, Hala No. 1, Hala No. 2, or join second road towards Indwe, or unmarked gravel road via Maqashu, Ezingqolweni, Lower Ndonga, Soplan, Lubisi, Askenton, or via Ngcuka, Ngqoko, Bengu, Lanti, Mbinzana, Luqololo, Rwantsana, Tshatshu, Nkolonga, Sikhwanqeni, Nqiningana, Bolotwa, Mpotulo, Xonxa, Kundulu, Gqebenya, Cacadu, Mount Authur to Vaalbank Taxi Rank and return either way.
- 7.1.1.2. Lady Frere Taxi Rank (Origin), MESSINA TAXI RANK (Destination) ecbrcchd2121(30014K5001CQ10200436)From Vaalbank Taxi Rank via Lady Frere join R396 via Queenstown via Jamestown, Aliwal North, Rouxville, Smithfield, Redderburg, Bloemfontein, or join N8 via Kimberley, join N1 via Ventersburg, Kroonstad, or join R26 via Zastron, Wepener, join R702 via Dewetsdorp or join R26 via Hobhouse, Tweespruit, join R707 via Senekal, Petrustein, Helbrow, Vereeniging, Meyerton, Alberton, Germiston, Boksburg, Benoni, Brakpan, Springs, Kemptonpark, Tembisa, Sandton, Randburg, Krugersdorp, Randfontein, Johannesburg, Soweto, Westonaria, Carletonville, Rustenburg, or join R30 via Virginia, Welkom, Odendaalsrus, Bothaville, Orkney, Stilfontein, Klerksdorp, Potchefstroom, Sasolburg, Sebokeng, Vanderbeilpark, Lichtenburg, Swartruggens, Pretoria, or join R26 via Hobhouse, Lady Brand, Ficksburg, Fouriesburg, Bethlehem, Harrismith, Vrede, Standerton, Ermelo, join N17 via Bethal, Secunda, Middleburg, join N4 via Komatipoort, or join R392 via Dordrecht, Indwe, Cala, join R56 via Elliot, Ugie, Maclear, Mount Fletcher, Matatiele, Kokstad, or join R61 via Cofimvaba, Engcobo, or join R409 via Tsomo, join N2 via Butterworth, Idutywa, Umtata, Tsolo, Qumbu, or join R56 towards Umzimkulu, Harding, Portshepston, Richmond, Durban, Richardsbay, Howick, Escourt, Ladysmith, or via Marikana, Britz, Garankuwa, Mabopane, Themba, Wambath, Modimolle, Polokwane to Musina and return either way.
- 7.1.1.3. Lady Frere Taxi Rank (Origin), Cape Town Taxi Rank(Cape Town) (Destination) ecbrcchd2120(30014K4000WB10200424)From Vaalbank Taxi Rank via Lady Frere join R396 via Queenstown, take R61 via Tarkastad, Cradock, join N9 via Graaff-Reinet, Aberdeen, or join N6 via Cathcart, Stutterheim, King William's Town, East London, Port Alfred, Alexandria, or join R67 via Whittlesea, Fort Beaufort, Grahamstown, join N2 via Port Elizabeth, Humansdorp, Plettenberg Bay, Knysna, Wilderness, George, Mosselbay, Riversdale, Heideberg, Swellendam, via Montagu, or join R72 via Durbanville, Bellville, Milnerton, Kraaifontein, Kuilsriver, Stellenbosch, or join R318 via Ashton, Villersdorp, join N2 via Caledon, Cansbaai, Grabouw, Somerset West, Strand or join R397 via Molteno, Burgersdorp, Bethuli, join R56 via Steynsburg, Middleburg, De Aar, Britstown, Upington, Springbok, Malmasberry, Houtbay,

28

- Simonstown or join N9 via Arbedeen, Willmore, Uniondale, join N12 via Oudtshoorn, join R62 via Ladysmith, or via Ceres, Wellington, Boland Areas, Khayelitsha, Nyanga, Phillipi, Langa to Cape Town and return either way.
- 7.1.1.4. Queenstown (Origin), Durban CBD (Durban Metro) (Destination) ecbrcchd138(3100HT2206LS10046151)From authorized Queenstown Rank, along N6, along R61 via Cofimvaba to Umtata, along N2 via Qumbu and Mount Frere, bypassing Kokstad, along R56 via Umzimkulu and Pietermaritzburg, along N3 to authorized Durban Rank and return.
- 7.1.1.5. Queenstown (Origin), Vaalbank (Queenstown) (Destination) ecbrcchd212(3100HT320AGR00047758)From authorized Queenstown Rank, along N6 to Vaalbank and return (May operate in reverse direction).
- 7.1.1.6. Queenstown (Origin), Ezibeleni AA (Queenstown) (Destination) ecbrcchd211(3100HT32041500046233)From authorized Queenstown rank, along N6 to Lessyton and Ezibeleni and return.
- 7.1.1.7. Queenstown (Origin), Molteno (Destination) ecbrcchd213(3100HT3100E510046235)From authorized Queenstown Rank, along N6, join R56 to Molteno and return.
- 7.1.1.8. Queenstown (Origin), Johannesburg Other (Johannesburg South) (Destination) ecbrcchd214(3100HT12059J10046236)From authorized Queenstown Rank, along N6 via Aliwal North to Rouxville, along R26 via Wepener, Bethlehem, Frankfort, Vanderbijlpark and Vereeniging to authorized Johannesburg Rank and return.
- 7.1.1.9. Queenstown (Origin), Cofimvaba (Destination) ecbrcchd112(3100HT31003910046123)From authorized Queenstown Rank, along N6, join R61 to Cofimvaba Rank and return.
- 7.1.1.1 Queenstown (Origin), Butterworth (Destination) ecbrcchd113(3100HT31002F10046124)From authorized Queenstown Rank, along N6, along R61, join Tsomo Raod via Nqamakwe to Ndabakazi junction, join N2 to authorized Butterworth Rank and return.
- 7.1.1.1 Queenstown (Origin), Tarkastad (Destination) ecbrcchd114(3100HT3100KJ10046125)From authorized Queenstown Rank, along R61 to Tarkastad and return.
- 7.1.1.1 Queenstown (Origin), King Williams Town (Destination) ecbrcchd116(3100HT31009P10046127)From authorized Queenstown Rank, along N6 to Stutterheim, join R346 to authorized King Williams Town Rank and return.
- 7.1.1.1 Queenstown (Origin), East London (Destination) ecbrcchd118(3100HT31004U10046129)From authorized Queenstown Rank, along N6 via Stutterheim, join Northeast Expressway, along Fitzpatrick Road to authorized East London Rank and return.
- 7.1.1.1 Queenstown (Origin), Lady Frere (Destination) ecbrcchd119(3100HT3100BC10046130)From authorized Queenstown Rank, along N6, join R396 to authorized Lady Frere Rank and return.
- 7.1.1.1 Queenstown (Origin), Sterkstroom (Destination) ecbrcchd121(3100HT3100K210046132)From authorized Queenstown Rank, along N6, join R56 to authorized Sterkstroom Rank and return.
- 7.1.1.1 Queenstown (Origin), Steynsburg (Destination) ecbrcchd122(3100HT3100K310046133)From authorized Queenstown Rank, along N6, join R56 via Molteno to authorized Steynsburg Rank and return.
- 7.1.1.1 Queenstown (Origin), Burgersdorp (Destination) ecbrcchd123(3100HT31002C10046134)From authorized Queenstown Rank, along N6, join R56 to Molteno, along R397 to authorized Burgersdorp Rank and return.
- 7.1.1.1 Queenstown (Origin), Port Elizabeth (Destination) ecbrcchd124(3100HT3100NP10046135)From authorized Queenstown Rank, along N6 to R61, along R61 to R67, along R67 via Whittlesea, join N2 via Grahamstown to authorized Port Elizabeth Rank and return.
- 7.1.1.1 Queenstown (Origin), George (Destination) ecbrcchd125(3100HT41006410046136)From authorized Queenstown Rank, along N6 to R61, along R61 to R67, along R67 via Whittlesea, join N2 via Grahamstown, Port Elizabeth and Knysna to authorized George Rank and return.
- 7.1.1.2 Queenstown (Origin), George (Destination) ecbrcchd126(3100HT41006410046137)From authorized Queenstown Rank, along N6, along R61 via Cradock, join N9, along N9 via Graaff Reinet and Uniondale, join N12, along N12 to authorized George Rank and return.
- 7.1.1.2 Queenstown (Origin), Mosselbay (Destination) ecbrcchd127(3100HT4100EE10046139)From authorized Queenstown Rank, along N6 to R61, along R61 to R67, along R67 via Whittlesea, join N2 via Grahamstown, Port Elizabeth and George to authorized Mosselbay Rank and return.
- 7.1.1.2 Queenstown (Origin), Mosselbay (Destination) ecbrcchd128(3100HT4100EE10046140)From authorized Queenstown Rank, along N6, along R61 via Cradock, join N9, along N9 via Graaff Reinet and Uniondale, join N12, along N12 to George, along N2 to authorized Mosselbay Rank and return.

- 7.1.1.2 Queenstown (Origin), Cape Town CBD (City of Cape Town) (Destination) ecbrcchd129(3100HT4209SS10046141)From authorized Queenstown Rank, along N6, join R61, join R67 via Whittlesea, join N2 via Grahamstown and Somerset West to authorized Cape Town Rank and return.
- Queenstown (Origin), Cape Town CBD (City of Cape Town) (Destination) ecbrcchd130(3100HT4209SS10046142)From authorized Queenstown Rank, along N6, join R61 via Cradock, join N9 via Graaff-Reinet and Uniondale, join N12 to Geoge, along N2 via Mossel Bay and Somerset West to authorized Cape Town Rank and return.
- 7.1.1.2 Queenstown (Origin), Sterkspruit (Destination) ecbrcchd132(3100HT3100K110046144)From authorized Queenstown Rank, along N6 via Jamestown to Aliwal North, along R58, along R392 via Herschel to authorized Sterkspruit Rank and return
- 7.1.1.2 Queenstown (Origin), Welkom (Destination) ecbrcchd133(3100HT7100MF10046145)From authorized Queenstown Rank, along N6 via Aliwal North to Bloemfontein, along R30 via Theunissen to authorized Welkom Rank and return.
- 7.1.1.2 Queenstown (Origin), Johannesburg Other (Johannesburg South) (Destination) ecbrcchd134(3100HT12059J10046147)From authorized Queenstown Rank, along N6 via Aliwal North and Smithfield, join the N1 and bypass Bloemfontein, along N1 via Kroonstad and the Kroonval Toll Gate to authorized Johannesburg Rank and return.
- 7.1.1.2 Queenstown (Origin), Johannesburg Other (Johannesburg South) (Destination) ecbrcchd135(3100HT12059J10046148)From authorized Queenstown Rank, along N6 via Aliwal North to Bloemfontein, along R30 via Theunissen and Orkney to Klerksdorp, along N12 via Potchefstroom to authorized Johannesburg Rank and return.
- 7.1.1.2 Queenstown (Origin), Umtata (Destination) ecbrcchd136(3100HT3100LI10046149)From authorized Queenstown Rank, along N6, along R61, join Tsomo Raod via Ngamakwe to Ndabakazi junction, join N2, join Tsomo Raod via Ngamakwe to Ndabakazi junction, join N2 via Butterworth to authorized Umtata Rank and return.
- Queenstown (Origin), Umtata (Destination) ecbrcchd137(3100HT3100LI10046150)From authorized Queenstown Rank, 7.1.1.3 along N6, along R61 via Cofimvaba and Engcobo to authorized Umtata Rank and return.
- 7.1.1.3 Queenstown (Origin), Cape Town CBD (City of Cape Town) (Destination) ecbrcchd131(3100HT4209SS10046143)From authorized Queenstown Rank, along N6, join R61 via Cradock, join N9 to Aberdeen, along R61 to Beaufort West, along N1 via Laingsburg and Paarl to authorized Cape Town Rank and return.

1) AOECCHLB110942) SICELO LITAKA 8303035845080

3) 799 ZONE 2, EZIBELENI, 5326

5

4) not available New OL

5) 1 x 15 (Seating)

6)

Gazette Number: CHRIS HANI (20 Oct 2015)

- 7.1.) Proposed List of Routes
- 7.1.1.) Charter service
- 7.1.1.1. Cofimvaba (Origin), Cofimvaba (Destination) ecbrcchdchar013(31003931003900135998)The conveyence of persons and their personal effects on pre-arranged trips from Cofimvaba to points within RSA and return back. No passengers to be picked up on the route

1) AOECCHLB110952) Elphin Mninawe magoqoza

3) BOX 246, NGCONGCOLORA A/A, TSOMO, 5400

6003105948085

5) 1 x 15 (Seating)

4) not available New OL

Gazette Number: CHRIS HANI (20 Oct 2015)

- 7.1.) Proposed List of Routes
- 7.1.1.) Charter service
- 7.1.1.1. Tsomo (Origin), Tsomo (Destination) ecbrcchdchar004(3100L23100L200132882)The conveyence of persons and their personal effects on pre-arranged trips from Ntsika yethu municipality to points within RSA and return back

1) AOECCHLB11095 2) SG YABO 4905285333080

3) 453 NEW LOC, STERKSTROOM, STERKSTROOM, 5425 STERKSTROOM UMANYANO TAXI **ASSOCIATION**

New OI 4) not available

6)

5) 1 x 13 (Seating)

Gazette Number: CHRIS HANI (20 Oct 2015)

30

- 7.1.) Proposed List of Routes
- 7.1.1.) Charter service
- 7.1.1.1. Sterkstroom (Origin), Sterkstroom (Destination) ecbrcchdchar021(3100K23100K200138962)The conveyence of persons and their personal effects on pre-arranged trips from from Sterkstroom to points within RSA and return back.
- 1) AOECCHLB11096 2) ABISHAI TYALENI 6412245613089
- 3) P.O. BOX 1680, QUEENSTOWN, QUEENSTOWN, 5320 QUEENSTOWN UNCEDO TAXI ASSOCIATION

4) not available New OL

5) 1 x 15 (Seating)

1) Hot available New C

- 7.1.) Proposed List of Routes
- 7.1.1.) Minibus taxi-type service
- 7.1.1.1. Queenstown (Origin), Tarkastad (Destination) ecbrcchd114(3100HT3100KJ10046125)From authorized Queenstown Rank, along R61 to Tarkastad and return.
- 7.1.1.2. Queenstown (Origin), King Williams Town (Destination) ecbrcchd116(3100HT31009P10046127)From authorized Queenstown Rank, along N6 to Stutterheim, join R346 to authorized King Williams Town Rank and return.
- 7.1.1.3. Queenstown (Origin), Mdantsane (East London) (Destination) ecbrcchd117(3100HT3204IW10046128)From authorized Queenstown Rank, along N6 to Stutterheim, join R346 to King Williams Town, along N2 to authorized Mdantsane Rank and return.
- 7.1.1.4. Queenstown (Origin), East London (Destination) ecbrcchd118(3100HT31004U10046129)From authorized Queenstown Rank, along N6 via Stutterheim, join Northeast Expressway, along Fitzpatrick Road to authorized East London Rank and return
- 7.1.1.5. Queenstown (Origin), Lady Frere (Destination) ecbrcchd119(3100HT3100BC10046130)From authorized Queenstown Rank, along N6, join R396 to authorized Lady Frere Rank and return.
- 7.1.1.6. Queenstown (Origin), Dordrecht (Destination) ecbrcchd120(3100HT31004H10046131)From authorized Queenstown Rank, along R392 to authorized Dordrecht Rank and return.
- 7.1.1.7. Queenstown (Origin), Sterkstroom (Destination) ecbrcchd121(3100HT3100K210046132)From authorized Queenstown Rank, along N6, join R56 to authorized Sterkstroom Rank and return.
- 7.1.1.8. Queenstown (Origin), Steynsburg (Destination) ecbrcchd122(3100HT3100K310046133)From authorized Queenstown Rank, along N6, join R56 via Molteno to authorized Steynsburg Rank and return.
- 7.1.1.9. Queenstown (Origin), Burgersdorp (Destination) ecbrcchd123(3100HT31002C10046134)From authorized Queenstown Rank, along N6, join R56 to Molteno, along R397 to authorized Burgersdorp Rank and return.
- 7.1.1.1 Queenstown (Origin), Port Elizabeth (Destination) ecbrcchd124(3100HT3100NP10046135)From authorized Queenstown Rank, along N6 to R61, along R61 to R67, along R67 via Whittlesea, join N2 via Grahamstown to authorized Port Elizabeth Rank and return.
- 7.1.1.1 Queenstown (Origin), George (Destination) ecbrcchd125(3100HT41006410046136)From authorized Queenstown Rank, along N6 to R61, along R61 to R67, along R67 via Whittlesea, join N2 via Grahamstown, Port Elizabeth and Knysna to authorized George Rank and return.
- 7.1.1.1 Queenstown (Origin), George (Destination) ecbrcchd126(3100HT41006410046137)From authorized Queenstown Rank, along N6, along R61 via Cradock, join N9, along N9 via Graaff Reinet and Uniondale, join N12, along N12 to authorized George Rank and return.
- 7.1.1.1 Queenstown (Origin), Mosselbay (Destination) ecbrcchd127(3100HT4100EE10046139)From authorized Queenstown Rank, along N6 to R61, along R61 to R67, along R67 via Whittlesea, join N2 via Grahamstown, Port Elizabeth and George to authorized Mosselbay Rank and return.
- 7.1.1.1 Queenstown (Origin), Mosselbay (Destination) ecbrcchd128(3100HT4100EE10046140)From authorized Queenstown Rank, along N6, along R61 via Cradock, join N9, along N9 via Graaff Reinet and Uniondale, join N12, along N12 to George, along N2 to authorized Mosselbay Rank and return.
- 7.1.1.1 Queenstown (Origin), Cape Town CBD (City of Cape Town) (Destination) ecbrcchd129(3100HT4209SS10046141)From authorized Queenstown Rank, along N6, join R61, join R67 via Whittlesea, join N2 via Grahamstown and Somerset West to authorized Cape Town Rank and return.

- 7.1.1.1 Queenstown (Origin), Cape Town CBD (City of Cape Town) (Destination) ecbrcchd130(3100HT4209SS10046142)From authorized Queenstown Rank, along N6, join R61 via Cradock, join N9 via Graaff-Reinet and Uniondale, join N12 to Geoge, along N2 via Mossel Bay and Somerset West to authorized Cape Town Rank and return.
- 7.1.1.1 Queenstown (Origin), Cradock (Destination) ecbrcchd115(3100HT31003H10046126)From authorized Queenstown Rank, along R61 via Tarkastad to Cradock and return.
- 7.1.1.1 Queenstown (Origin), Queenstown (Destination) ecbrcchd108(3100HT3100HT00046119)From authorized Queenstown Rank, along Victoria Road to Mlungisi and return.
- 7.1.1.1 Queenstown (Origin), Ilinge (Queenstown) (Destination) ecbrcchd109(3100HT320AGM00046120)From authorized Queenstown rank, along N6 to Lessyton, Ezibeleni and Ilinge and return.
- 7.1.1.2 Queenstown (Origin), Thornhill (Tsolwana Rural) (Destination) ecbrcchd110(3100HT3200IJ10046121)From authorized Queenstown Rank, along R61 to Thornhill Rank and return.
- 7.1.1.2 Queenstown (Origin), Whittlesea/Sada (Destination) ecbrcchd111(3100HT3100MO00046122)From authorized Queenstown Rank, along N6, join R67 to authorized Whittlesea Rank and return.
- 7.1.1.2 Queenstown (Origin), Cofimvaba (Destination) ecbrcchd112(3100HT31003910046123)From authorized Queenstown Rank, along N6, join R61 to Cofimvaba Rank and return.
- 7.1.1.2 Queenstown (Origin), Umtata (Destination) ecbrcchd137(3100HT3100LI10046150)From authorized Queenstown Rank, along N6, along R61 via Cofimvaba and Engcobo to authorized Umtata Rank and return.
- 7.1.1.2 Queenstown (Origin), Durban CBD (Durban Metro) (Destination) ecbrcchd138(3100HT2206LS10046151)From authorized Queenstown Rank, along N6, along R61 via Cofimvaba to Umtata, along N2 via Qumbu and Mount Frere, bypassing Kokstad, along R56 via Umzimkulu and Pietermaritzburg, along N3 to authorized Durban Rank and return.
- 7.1.1.2 Queenstown (Origin), Butterworth (Destination) ecbrcchd113(3100HT31002F10046124)From authorized Queenstown Rank, along N6, along R61, join Tsomo Raod via Nqamakwe to Ndabakazi junction, join N2 to authorized Butterworth Rank and return.
- 7.1.1.2 Queenstown (Origin), Cape Town CBD (City of Cape Town) (Destination) ecbrcchd131(3100HT4209SS10046143)From authorized Queenstown Rank, along N6, join R61 via Cradock, join N9 to Aberdeen, along R61 to Beaufort West, along N1 via Laingsburg and Paarl to authorized Cape Town Rank and return.
- 7.1.1.2 Queenstown (Origin), Sterkspruit (Destination) ecbrcchd132(3100HT3100K110046144)From authorized Queenstown Rank, along N6 via Jamestown to Aliwal North, along R58, along R392 via Herschel to authorized Sterkspruit Rank and return.
- 7.1.1.2 Queenstown (Origin), Welkom (Destination) ecbrcchd133(3100HT7100MF10046145)From authorized Queenstown Rank, along N6 via Aliwal North to Bloemfontein, along R30 via Theunissen to authorized Welkom Rank and return.
- 7.1.1.2 Queenstown (Origin), Johannesburg Other (Johannesburg South) (Destination) ecbrcchd134(3100HT12059J10046147)From authorized Queenstown Rank, along N6 via Aliwal North and Smithfield, join the N1 and bypass Bloemfontein, along N1 via Kroonstad and the Kroonval Toll Gate to authorized Johannesburg Rank and return.
- 7.1.1.3 Queenstown (Origin), Johannesburg Other (Johannesburg South) (Destination) ecbrcchd135(3100HT12059J10046148)From authorized Queenstown Rank, along N6 via Aliwal North to Bloemfontein, along R30 via Theunissen and Orkney to Klerksdorp, along N12 via Potchefstroom to authorized Johannesburg Rank and return.
- 7.1.1.3 Queenstown (Origin), Umtata (Destination) ecbrcchd136(3100HT3100LI10046149)From authorized Queenstown Rank, along N6, along R61, join Tsomo Raod via Nqamakwe to Ndabakazi junction, join N2, join Tsomo Raod via Nqamakwe to Ndabakazi junction, join N2 via Butterworth to authorized Umtata Rank and return.

1) AOECCHLB11097 2) KENNETH SYLVESTER 7406156083083) P.O. BOX 506, COFIMVABA, COFIMVABA, 5380 COFIMVABA TAXI ASSOCIATION

4) not available New OL 5) 1 x 9 (Seating)

- 7.1.) Proposed List of Routes
- 7.1.1.) Minibus taxi-type service
- 7.1.1.1. Cofimvaba (Origin), Cape Town CBD (City of Cape Town) (Destination) ecbrcud116(3100394209SS10047001)Taxi

passengers and their personal effects from Cofimvaba taxi rank join R61 and N6 to Queenstown, Tarkastad, Cradock, Graafreinet join N9 to Arbdeen, Beaufort West, Langeen, Lainsburg, Tourism, Deperence, Worcester, Paarl, Khayelitsha, Langa, Gugulethu, Nyanga, Capetown and return the same route

- 7.1.1.2. Cofimvaba (Origin), Durban Metro (Destination) ecbrcud117(31003921004R10047002)From Cofimvaba taxi rank join R61 to Ngcobo, Umthatha, join N2 via Tsolo to Qumbu, Mt Frere, Mt'Ayliff, Kokstad, Umzimkhulu join R56 to Durban.
- 7.1.1.3. Cofimvaba (Origin), Pretoria (Destination) ecbrcud118(3100391100HM10047005)From Cofimvaba taxi rank join R61 and N6 to Queenstown, Jamestown Aliwal North, Rouxville, Smithfield, Reedersburg, Bloemfontein, Welkom, Orkney, Klerksdorp, Rustenburg, join N1 to Johannesburg, Kroonstad, Parys, Vereeniging, Sasol, Pretoria and retun.
- 7.1.1.4. Cofimvaba (Origin), East London (Destination) ecbrcud119(31003931004U10047006)From Cofimvaba taxi rank join R61 and T36 to Tsomo, Ngqamakwe, Ndabakazi, join N2 to Kei River to East London and return.
- 7.1.1.5. Cofimvaba (Origin), Butterworth (Destination) ecbrcud120(31003931002F10047007)From Cofimvaba taxi rank join R61 and T36 to Tsomo, NNdabakazi to Butterworth and return.
- 7.1.1.6. Cofimvaba (Origin), King Williams Town (Destination) ecbrcud121(31003931009P10047008)From Cofimvaba taxi rank join R61 and N6 to Cathcart, Stutterheim to King William's town and return
- 7.1.1.7. Cofimvaba (Origin), Port Elizabeth (Destination) ecbrcud122(3100393100NP10047009)From Cofimvaba taxi rank join T61 and N6 to Cathcart, Seymour, Fort Beafort, Grahamstown join N2 to Port Elizabeth and return on the same route with passengers.

1) AOECCHLB11097 2) Z F MOYAKHE 6208245823086

Ö

4) not available New OL

6)

3) P.O. BOX 670, QUEENSTOWN, QUEENSTOWN, 5320 MACHIBINI-ILINGE TAXI ORGANISATION

5) 1 x 13 (Seating)

- 7.1.) Proposed List of Routes
- 7.1.1.) Minibus taxi-type service
- 7.1.1.1. Machibini (Origin), Cape Town Taxi Rank(Cape Town) (Destination) ecbrochd0723(3001DR4000WB10209173)From Machibini taking DR08571 join N6/R61 via Queenstown, via King William's Town, Peddie, Grahamstown, Port Elizabeth, Jeffrey's Bay, Humansdorp, Storms River, Plettenberg Bay, Knysna, Wilderness, George, Mossel Bay, Riversdale, Herdelberg, Swellendam, via Montagu, Robertson, Ashton, Villiersdorp, Gransbaai, Macassar, via Khayelitsha, Phillipi, (Joe Gqabi Rank), via Nyanga Rank, drop off, Gugulethu, Langa Rank drop off or from R61 join R67 towards Whittlesea via Fort Beaufort, Adelaide, Bedford, Cookhouse, Somerset East, join N9 via Abardeen, Graaff-Reinet, Beaufort West, Laingsburg, Worcester, Paarl, Belville, Kuilsrivier, Mfuleni, Delft, Khayelitsha, Phillipi, Nyanga, Gufulethu, Langa or join R61 via Queenstown, Tarkastad, Cradock, join N1 via Graaff-Reinet or join N6 towards Jamestown, turn left and join R397 via Sterkstroom, Molteno, Burgersdorp, Bethulie, join R56 via Steynsburg, Middleburg, join N10 via Hanover, De Aar, Britstown, Priska, Upington, join N14 via Springbok, join N7 via Malmesbury, Danoon, Tygerburg, Milnerton, Houtbay, Simonstown to Cape Town Taxi Rank, drop off and pick up and return either way on the same route.
- 7.1.1.2. Machibini (Origin), Messina (Destination) ecbrochd0722(3001DR5100DI10209172)From Machibini taking DR08571 and join N6/R61 via Queenstown, Jamestown, Aliwal North, Rouxville, Smithfield, Reddersberg, via Mangaung, Bloemfontein, join N1 via Kroonstad, Viljoenskroon, Vanderbijlpark, Vereeniging, Sharpville, Sebokeng, Evaton, Helderberg, Nigel, Devos, Alberton, Carletonville, Germiston, Springs, Benoni, Delmas, Johannesburg, join M1 via Soweto, Roodeport, Randfontein, Randburg, Krufersdorp, Britz, Mahikeng, Marikana, Rustenburg, Notham, or join R41 via Lady Frere, Cala join R56 via Elliot, turn left near Spar and join R58 via Barkley East, Lady Grey, Aliwal North, or join R41 and turn right and join R56 towards Dordrecht, Indwe, Elliot, or from R58 turn rigth towards Herschel, via Sterkspruit, Zastron, or join R30 cia Ventersdorp, Coligny, Koster, Lichtenburg, Bakerville, Mafikeng, Notham, Gambly, Marikana, via Rustenburg, Makgolwaneng, Thabazimbi, Modintle, or join R21 via Kempton Park, Tembisa, Pretoria, Ga-Rankuwa, Mabopane, Soshanguve, Marokolng, Temba, Bela-Bela, Morgophong, Mokopane, Seshego, Tzaneen, Duivelskloof, Soekmekaar, or via Brandfort, Theunissen, Virginia, Welkom, Oendalsrus, Alanridge, Vredfort, Parys, Vierfontein, Orkney, Klerksdorp, Stilfontein, Potchefstroom, Delmas, Ogies, Westonoria, Orange Farm, Johannesburg, join N1 via Polokwana, Makhado, Thohoyandou or join Road towards Thaba Nchu, via Botshabelo, or join join R26 via Zastron, Wepenaar, join R701 via Hobhouse, Ladybrandt, Chlokolan, Ficksburg, Fourisburg, Clarens, Kestel, Bethelehem, Waden, Reitz, Cornelia, Villiers, Standerton, Morgenza, Emerlo, Bethal, Hendriena, Stoffberg, Globlersdal, Malherble's Halt, Roedlan, Zebediela, Tzaneen, Duivelskloof, Soekmekaar, Makhado, Thohoyandou to Messina, drop off and pick up and return either way on the same route.
- 7.1.1.3. Machibini (Origin), Queenstown (Destination) ecbrcochd0725(3001DR3100HT00209175)From Machibini, Mamfeneni, Mampondweni, Kopisi, Strongyard, Fransbury, Mtebele, Tyutyutyu taking DR08571, via Ilinge, join R61 to Queenstown drop off and pick up and return on the same route.
- 7.1.1.4. Machibini (Origin), Durban Taxi Rank (Destination) ecbrochd0724(3001DR20018410209174)From Machibini taking DR08571 join R61 via Cofimvaba, Ngcobo or via Tsomo, Ngqamakhwe, via Butterworth, Idutywa, Mthatha, Tsolo,

Qumbu, Mount Frere, Mount Ayliff, Kokstad, Harding, Portshepstone, Scotburough, Umgababa, Manzimtoti, Cleremont, Umlazi or join R61 Mthatha, via Port St Johns, Lusikisiki, Flagstaff, Bizana, Margate, Port Shepstone or join R54 from Kokstad via Mzimkhulu, Ixopo, Richmond, Pietermaritzburg, join N3 via Pinetown or join R41 via Lady Frere, Cala join R56 via Elliot, Ugie, Maclear, Mount Fletcher, Matatiele, Kokstad, Harding, Port Shepstone, Scotburough, Umgababa, Manzimtoti, Cleremont, Umlazi to Durban Taxi Rank, drop off and pick up and return either way on the same route.

7.1.1.5. Machibini (Origin), Lady Frere (Destination) - ecbrochd0726(3001DR3100BC10209176)From Machibini, Mamfeneni, Mampondweni, Kopisi, Strongyard, Fransbury, Mtebele, Tyutyutyu, taking DR08571 join R41 to Lady Frere, drop off and pick up and return on the same route.

1) AOECCHLB11097 2) SIDNEY MONGAMELI SOKWEBA 9 5406195592088

- N----Ol

4) not available New Ol

6)

- 3) P.O. BOX 85, WHITTLESEA, WHITTLESEA, 5360 HEWU TAXI ASSOCIATION
- 5) 1 x 15 (Seating)

- 7.1.) Proposed List of Routes
- 7.1.1.) Minibus taxi-type service
- 7.1.1.1. Whittlesea (Hewu) (Origin), Cape Town Taxi Rank(Cape Town) (Destination) ecbrcchd0012(3001DS4000WB10190052)From Whittlesea to Cape Town along R67 via Queenstown, Sterkstroom, Molteno, Burgesdorp, Venterstad, Colesburg, Middleburg Cape, or along R61 via Tarkastad, Cradock, Graaf-Reinet, Aberdeen, Willowmore, George, Oudtshoorn, Uniondale, Mosselbay, Riversdale, Stellenbosch, Strand or Beaufort West, Wocerster, Robertson, Paarl, Belville, Khayelitsha, Phillipi, Nyanga, Langa to Cape Town and return either way on the same routes
- 7.1.1.2. Whittlesea/Sada (Origin), Whittlesea/Sada (Destination) ecbrcchd011(3100MO3100MO00045989)From authorized Whittlesea Rank, along R67 to Lambo, McBride, Mkula, Kamastone, Didimana, Gonshini, Sada, Dyamala, Engojimi, Enbekweni, Qxton, Yonda, Zweledinga, Hakney, Muswa, Echibini and Eardley and return.
- 7.1.1.3. Whittlesea/Sada (Origin), Queenstown (Destination) ecbrcchd012(3100MO3100HT00045990)From authorized Whittlesea Rank, along R67, join R61 to authorized Queenstown Rank and return.
- 7.1.1.4. Whittlesea (Hewu) (Origin), Rustenburg Taxi Rank(Rustenburg) (Destination) ecbrcchd0011(3001DS6000YJ10190050)From Whittlesea taxi rank to Rustenburg taking R67 towards Queenstown, via Queenstion along N6 towards Jamestown, via Jamestown, Alwal North, Rouxville, along R28 towards Wepenaar, via Wepenaar, Houbhouse, Ladybrandt, Ficksburg, Clocolan, Bethelehem, Waden, Frede, Standerton, Bethalie, Emerlo, Caroline, Nelspruit, Middleberg, Secunda, Witbank, Polokwana or along N6 via Smithfield, Reddersburg, Bloemfontein, join N1 towards Kroonstad via Brandford, Theunesson, Virginia, Welkom, Bothaville, Oddendaalsrust, Klerksdorp, Johannesburg, Pretoria, Orkney, Ventersdorp, Debby to Rustenburg and return either way on the same routes
- 7.1.1.5. Whittlesea (Hewu) (Origin), Cape Town Taxi Rank(Cape Town) (Destination) ecbrcchd0023(3001DS4000WB10201392)From Whittlesea Taxi Rank via Queenstown join R61 via Tarkastad, Cradock, join N9 via Graaff-Reinet, Aberdeen, turn right and join R61 via Beaufort West, join N1 via Laingsburg, Worcester, Wellington, Paarl, Durbanville, Milnerton, Kraaifontein, Kuilsriver, Stellenbosch, or via Fort Beaufort, Grahamstown, join N2 via Port Elizabeth, Humansdorp, Plettenbergbay, Knysna, Wilderness, George, Mosselbay, Riversdale, Heidelberg, Swellendam, join R318 via Montagu, Robertson, Ashton, Villersdorp, Caledon, join N2 via Cansbaai, Hermanus, Grabouw, Somerset West, Strand, Ceres, Wellington, Boland Areas, Khayelitsha, Nyanga, Phillipi, Langa, or join R397 via Molteno, Burgersdorp, Bethuli, join N1 via Richmond, Middleburg, join N10 via Hannover, join N1 via Richmond, De Aar, Beaufort West to Cape Town and return either way on the same route.
- 7.1.1.6. Whittlesea (Hewu) (Origin), MESSINA TAXI RANK (Destination) ecbrcchd0022(3001DS5001CQ10201391)From Whittlesea Taxi Rank join R67 via Queenstown, join N6 via Jamestown, Aliwal North, Rouxville, Smithfield, Reddersburg, Bloemfontein, join N1 via Ventersburg, Kroonstad, or join R26 via Zastron, Wepener, join R702 via Dewetsdorp, or via Bramfort, Theunissen, join R30 via Virginia, Welkom, Odendaalsrus, Bothaville, Orkney, Stifontein, Klerksdorp, Ventersdorp, Rustenburg, or via Potchefstroom, Sasolburg, Sebokeng, Vanderbylpark, Lichtenburg, Swartruggens, or take R26 via Hobhouse, Ladybrand, Fickburg, Foriesburg, Bethlehem, Harrismith, Vrede, Standerton, Ermelo, take N17 via Batplas, Barberton, Bethal, Secunda, join R35 via Middelburg, Nelspruit, or join R26 via Hobhouse, Tweespruit, join R707 via Senekal, Petrustein, Helbron, Vereeniging, Meyerton, Alberton, Germiston, Boksburg, Benoni, Brakpan, Springs, Kempton Park, Tembisa, Sandton, Randburg, Krugersdorp, Roodepoort, Randfontein, Johannesburg, Soweto, Westonaria, Carletonville, Rustenburg, Marikana, Britz, Garankuwa, Mabopane, Themba, Wambath, Modimolle, Polokwane, to Musina and return either way on the same route.
- 7.1.1.7. Whittlesea/Sada (Origin), Cape Town CBD (City of Cape Town) (Destination) ecbrcchd019(3100MO4209SS10045997)From authorized Whittlesea Rank, along R67, join R61, along R61 via Cradock, join N9 to Aberdeen, along R61 to Beaufort West, along N1 via Laingsburg and Paarl to authorized Cape Town Rank and return.
- 7.1.1.8. Whittlesea/Sada (Origin), Mosselbay (Destination) ecbrcchd017(3100MO4100EE10045995)From authorized Whittlesea

Rank, along R67 via Fort Beaufort, join N2 via Grahamstown, Port Elizabeth and George to authorized Mosselbay Rank and return.

- 7.1.1.9. Whittlesea/Sada (Origin), Cape Town CBD (City of Cape Town) (Destination) ecbrcchd018(3100MO4209SS10045996)From authorized Whittlesea Rank, along R67 via Fort Beaufort, join N2 via Grahamstown, Port Elizabeth, Mosselbay and Somerset West to authorized Cape Town Rank and return.
- 7.1.1.1 Whittlesea/Sada (Origin), Johannesburg Other (Johannesburg South) (Destination) ecbrcchd015(3100MO12059J10045993)From authorized Whittlesea Rank, along R67, join R61 to Queenstown, along N6 via Aliwal North and Smithfield, join the N1 and bypass Bloemfontein, along N1 via Kroonstad and the Kroonval Toll Gate to authorized Johannesburg Rank and return.
- 7.1.1.1 Whittlesea/Sada (Origin), Port Elizabeth (Destination) ecbrcchd016(3100MO3100NP10045994)From authorized Whittlesea Rank, along R67 via Fort Beaufort, join N2 via Grahamstown to authorized Port Elizabeth Rank and return.
- 7.1.1.1 Whittlesea/Sada (Origin), King Williams Town (Destination) ecbrcchd013(3100MO31009P10045991)From authorized Whittlesea Rank, along R67, join R345 to Cathcart, along N6 to Stutterheim, along R346 to authorized King Williams Town Rank and return.
- 7.1.1.1 Whittlesea/Sada (Origin), King Williams Town (Destination) ecbrcchd014(3100MO31009P10045992)From authorized Whittlesea Rank, along R67 to Fort Beaufort, along R63 via Alice to authorized King Williams Town Rank and return.
- 7.1.1.1 Whittlesea (Hewu) (Origin), Durban Taxi Rank (Destination) ecbrcchd0021(3001DS20018410201389)From Whittlesea Taxi Rank join R66 via Queenstown, join R392 via Dordrecht, Maclear, Tsolo, join R61 via Cofimvaba, Engcobo, Umtata, Tsomo, Ngqamakwe, Ndabakazi, join N2 via Butterworth, Idutywa, Tsolo, Qumbu, Mount Frere, Mount Ayliff, Kokstad, join R56 via Umzimkhulu, Harding, Port Shepstone, Umzinto, Ixopo, Amanzimtoti, Isipingo, Umlazi, via Richmnond, Pietermaritzburg to Durban and return either way on the same route.
- 1) AOECCHLB11098 2) Zimisele Naye 6609125747081
- P.O. Box 9154, Who can tell, QUEENSTOWN, 5360 WHITTLESEA UNCEDO SERVICE TAXI ASSOCIATION
- 4) not available New OL 5) 1 x 15 (Seating)

- 7.1.) Proposed List of Routes
- 7.1.1.) Minibus taxi-type service
- 7.1.1.1. Whittlesea/Sada (Origin), Umtata (Destination) ecbrcchd224(3100MO3100LI10046247)From authorized Whittlesea Rank, along R67, join R345 to Cathcart, join R351, along R61, join Tsomo Raod via Nqamakwe to Ndabakazi junction, join N2, join Tsomo Raod via Nqamakwe to Ndabakazi junction, join N2 via Butterworth to authorized Umtata Rank and return.
- 7.1.1.2. Whittlesea/Sada (Origin), Umtata (Destination) ecbrcchd225(3100MO3100LI10046248)From authorized Whittlesea Rank, along R67, join R345 to Cathcart, along R351, join R61 via Engcobo to authorized Umtata Rank and return.
- 7.1.1.3. Whittlesea/Sada (Origin), George (Destination) ecbrcchd221(3100MO41006410046245)From authorized Whittlesea Rank, along R67 via Fort Beaufort, join N2 via Grahamstown, Port Elizabeth and Knysna to authorized George Rank and return.
- 7.1.1.4. Whittlesea/Sada (Origin), Cape Town CBD (City of Cape Town) (Destination) ecbrcchd223(3100MO4209SS10046246)From authorized Whittlesea Rank, along R67, join R61 via Cradock, join N9, along N9 via Graaff Reinet and Uniondale, join N12 towards George, join N2 towards Mosselbay, Somerset West to authorized Cape Town Rank ONLY off-loading on demarcated taxi stops WITHOUT loading and return the same route backwards.
- 7.1.1.5. Whittlesea/Sada (Origin), Grahamstown (Destination) ecbrcchd220(3100MO31006E10046243)From authorized Whittlesea Rank, along R67 via Fort Beaufort, join N2 to authorized Grahamstown Rank and return.
- 7.1.1.6. Whittlesea/Sada (Origin), George (Destination) ecbrcchd222(3100MO41006410046244)From authorized Whittlesea Rank, along R67, join R61 via Cradock, join N9, along N9 via Graaff Reinet and Uniondale, join N12, along N12 to authorized George Rank and return.
- 7.1.1.7. Whittlesea/Sada (Origin), East London (Destination) ecbrcchd218(3100MO31004U10046241)From authorized Whittlesea Rank, along R67, join R345 to Cathcart, along N6, join Northeast Expressway to authorized East London Rank and return.
- $7.1.1.8. \ \ Whittlesea/Sada\ (Origin), Fort\ Beaufort\ (Destination) ecbrcchd 219 (3100MO 31005Q10046242) From\ authorized$

Whittlesea Rank, along R67 to authorized Fort Beaufort Rank and return.

- 7.1.1.9. Whittlesea/Sada (Origin), Lady Frere (Destination) ecbrcchd216(3100MO3100BC10046239)From authorized Whittlesea Rank, along R67, join R61 to Queenstown, along R396 to authorized Lady Frere Rank and return.
- 7.1.1.1 Whittlesea/Sada (Origin), Butterworth (Destination) ecbrcchd217(3100MO31002F10046240)From authorized Whittlesea Rank, along R67, join R345 to Cathcart, along R351, join R61 via Tsomo and Nqamakwe, join N2 to authorized Butterworth Rank and return.
- 7.1.1.1 Whittlesea/Sada (Origin), PARK CITY MAIN TAXI RANK (Johannesburg) (Destination) ecbrcch510(3100MO1000Z710138491)From authorized whittlesea rank along R67 join R61 towards Queenstown and join N6 towards James town, Alwal North, Rouxville,Smithfield, Reddersburg, bypass Bloemfontein join N1 towards Kroonstad to authorized rank in Johannesburg ONL off-loading WITHOUT loadind enroute and return the same rooute backwards
- 7.1.1.1 Whittlesea/Sada (Origin), Whittlesea/Sada (Destination) ecbrcchd215(3100MO3100MO00046238)From authorized Whittlesea Rank, along R67 to Sada and Ekuphumleni and return.
- 7.1.1.1 Whittlesea (Uncedo) (Origin), King Williams Town (Destination) ecbrccd512(3001DU31009P10138505)From authorized Whittlesea rank, along R67 join R345 towards Carthcart turn right and join N6 towards Stutterheim turn right and join R346 to authorized King William's Town rank ONLY off-loading passengers on demarcated taxi stops WITHOUT loading enroute to the destination and return the same route backwards
- 7.1.1.1 Whittlesea (Uncedo) (Origin), Queenstown Taxi Rank (Destination) ecbrccd511(30012K3100M000138503)From authorized Whittlesea rank joining R61 to authorized Queenstown rank off-loading and loading passengers on designated taxi stops enroute to the destination and return the same route backwards WITHOUT Loading enroute.
- 7.1.1.1 Whittlesea (Hewu) (Origin), MESSINA TAXI RANK (Destination) ecbrccd502(3001DS5001CQ10201387)From Whittlesea Taxi Rank join R67 via Queenstown, join N6 via Jamestown, Aliwal North, Rouxville, Smithfield, Reddersburg, Bloemfontein, join N1 via Ventersburg, Kroonstad or join R26 via Zastron, Wepener, join R702 via Dewetsdorp, or via Branford, Theunissen, join R30 via Virginia, Welkom, Odendaalsrus, Bothaville, Orkney, Stilfontein, Klerksdorp, Ventersdorp, Rustenburg or via Potchefstroom, Sasolburg, Sebokeng, Vandebylpark, Lichtenburg, Swartruggens, or take R26 via Hobhouse, Ladybrand, Ficksburg, Fouriesburg, Bethlehem, Harrismith, Vrede, Standerton, Ermelo, take N17 via Batplas, Barberton, Bethal, Secunda, join R35 via Middelburg, Nelspruit, or join R26 via Hobhouse, Tweespruit, join R707 via Senekal, Petrustein, Helbron, Vereeniging, Meyerton, Alberton, Germiston, Boksburg, Benoni, Brakpan, Springs, Kempton Park, Tembisa, Sandton, Randburg, Krugersdorp, Roodepoort, Randfontein, Johannesburg, Soweto, Westonaria, Carletonville, Rustenburg, Marikana, Britz, Garankuwa, Mabopane, Themba, Wambath, Modimolle, Polokwane to Musina and return either way on the same route.
- 7.1.1.1 Whittlesea (Hewu) (Origin), Durban Taxi Rank (Destination) ecbrccd501(3001DS20018410201386)From Whittlesea Taxi Rank join R66 via Queenstown, join R392 via Dordrecht, Maclear, Tsolo, join N2, join R61 via Cofimvaba, Engcobo, Umtata, Tsomo, Ngqamakwe, Ndabakazi, join N2 via Butterworth, Idutywa, Tsolo, Qumbu, Mount Frere, Mount Ayliff, Kokstad, join R56 via UMzimkhulu, Harding, Port Shepstone, Umzinto, Ixopo, Amanzimtoti, Isipingo, Umlazi, via Richmond, Pietermaritzburg to Durban and return either way on the same routes.
- 7.1.1.1 Whittlesea (Hewu) (Origin), Cape Town Taxi Rank(Cape Town) (Destination) ecbrccd503(3001DS4000WB10201388)From Whittlesea Taxi Rank via Queenstown join R61 via Tarkastad, Cradock, join N9 via Graaff-Reinet, Aberdeen, turn right and join R61 via Beaufort West, join N1 via Laingsburg, Worcester, Wellington, Paarl, Durbanville, Milnerton, Kraaifontein, Kuilsriver, Stellenbosch, or via Fort Beaufort, Grahamstown join N2 via Port Elizabeth, Humansdorp, Plettenbergbay, Knysna, Wilderness, George, Mosselbay, Riversdale, Heidelberg, Swellendam, join R318 via Montagu, Robertson, Ashton, Villersdorp, Caledon, join N2 via Cansbaai, Hermanus, Grabouw, Somerset West, Strand, Ceres, Wellington, Boland Areas, Khayelitsha, Nyanga, Phillipi, Langa or join R397 via Molteno, Burgersdorp, Bethuli, join N1 via Richmond, Middleburg join N10 via Hannover, join N1 via Richmond, De Aar, Beaufort West to Cape Town and return either way on the same route.
- 1) AOECCHLB11098 2) ILIPA LETHU MANUFACTURING ILIPA 3) P.O. BOX 878, LADY FRERE, LADY FRERE, 5410 LETHU MANUFACTURING

Z091454360015

4) not available New OL 5) 1 x 15 (Seating)

- 7.1.) Proposed List of Routes
- 7.1.1.) Charter service
- 7.1.1.1. Lady Frere (Origin), Lady Frere (Destination) ecbrcchdchar002(3100BC3100BC00132877)The conveyence of persons and their personal effects on pre-arranged trips from Lady Frere to points within RSA and return back

1) AOECCHLB11098 2) Nomgqibelo Mavis Muma 7001071130083) 1054 Phelandaba, Tyhala Street, Molteno, 5500

4

4) not available New OL 5) 1 x 15 (Seating)

6) Gazette Number: CHRIS HANI (20 Oct 2015)

- 7.1.) Proposed List of Routes
- 7.1.1.) Charter service
- 7.1.1.1. Molteno (Origin), Molteno (Destination) ecbrcchdchar031(3100E53100E500195607)The conveyence of persons and their personal effects on pre-arranged trips from Molteno to points within RSA to points within RSA and return, subject to specified conditions.

1) AOECCHLB11098 2) DUMISANI FUNDA 6808086144086 6

3) 3 POPLAR STR, WESTBOURNE, QUEENSTOWN,

5320

4) not available New OL

5) 1 x 15 (Seating)

6)

Gazette Number: CHRIS HANI (20 Oct 2015)

- 7.1.) Proposed List of Routes
- 7.1.1.) Charter service
- 7.1.1.1. Queenstown (Origin), Queenstown (Destination) ecbrcchdchar007(3100HT3100HT00133837)The conveyence of persons and their personal effects on pre-arranged trips from Queenstown to points within RSA and return with the same
- 1) AOECCHLB11099 2) Henderson M Vumazonke 5304015316087 P.O.Box 727, Queenstown, Queenstown, 5320

0 Ntabethemba Taxi Association

4) not available New OL 5) 1 x 15 (Seating)

- 7.1.) Proposed List of Routes
- 7.1.1.) Minibus taxi-type service
- 7.1.1.1 Thornhill (Tsolwana Rural) (Origin), Port Elizabeth (Destination) ecbrcchd101(3200IJ3100NP10046110)From authorized Thornhill Rank, along R61 to R67, along R67 via Whittlesea and Fort Beaufort, join N2 via Grahamstown to authorized Port Elizabeth Rank and return.
- 7.1.1.2. Thornhill (Tsolwana Rural) (Origin), Ceres (Destination) ecbrcchd102(3200IJ41003010046112)From authorized Thornhill Rank, along R61 via Cradock, join N9 to Aberdeen, along R61 to Beaufort West, along N1 via Laingsburg and Touwsriver, join R46 to authorized Ceres Rank and return.
- 7.1.1.3. Thornhill (Tsolwana Rural) (Origin), Cape Town CBD (City of Cape Town) (Destination) ecbrcchd103(3200IJ4209SS10046113)From authorized Thornhill Rank, along R61 via Cradock, join N9 to Aberdeen, along R61 to Beaufort West, along N1 via Laingsburg and Paarl, join R300, join N2 to authorized Cape Town Rank and return.
- 7.1.1.4. Thornhill (Tsolwana Rural) (Origin), Sterkspruit AA (Senqu Rural) (Destination) ecbrcchd104(3200IJ3202M910046114)From authorized Thornhill Rank, along R61 to Queenstown, along N6 via Jamestown to Aliwal North, along R58, along R392 via Herschel to authorized Sterkspruit Rank and return.
- 7.1.1.5. Thornhill (Tsolwana Rural) (Origin), Queenstown (Destination) ecbrcchd099(3200IJ3100HT10046108)From the 11-interlinked villages within Ntabathemba to Thornhill Rank, along R61 to authorized Queenstown Rank and return.
- 7.1.1.6. Thornhill (Tsolwana Rural) (Origin), Queenstown (Destination) ecbrcchd100(3200IJ3100HT10046109)From Thornhill Rank, along R61 to authorized Queenstown Rank and return.
- 7.1.1.7. Thornhill (Tsolwana Rural) (Origin), Germiston (Destination) ecbrcchd105(3200IJ11006610046116)From authorized Thornhill Rank, along R61 to Queenstown, along N6 via Aliwal North to Rouxville, along R26 via Wepener, Bethlehem, Frankfort, Vanderbijlpark, Vereeniging and Alberton to authorized Germiston Rank and return.
- 7.1.1.8. Thornhill (Tsolwana Rural) (Origin), Johannesburg Other (Johannesburg South) (Destination) ecbrcchd106(3200IJ12059J10046117)From authorized Thornhill Rank, along R61 to Queenstown, along N6 via Aliwal North, join N1 bypassing Bloemfontein via Kroonstad and Vanderbijlpark to authorized Johannesburg Rank and return.
- 7.1.1.9. Ntabethemba (Origin), Thabazimbi (Destination) ecbrcchd1010(3001DV5100KO10207962)From Thornhill taxi rank along R61 to Queenstown along N6 to Aliwal North, join N1 to Bloemfontein join R30 to Welkom, Klerksdorp, Rustenberg, join R570 to Thabazimbi and return on the same route.

- 7.1.1.1 Ntabethemba (Origin), MESSINA TAXI RANK (Destination) ecbrcchd1016(3001DV5001CQ10207975)From Thornhill taxi rank along R61 to Queenstown along N6 to Aliwal North, join N1 bypass Bloemfontein join R30 to Klerksdorp. Join N12 to Carltonville, join N1 to Johannesburg to Pretoria, Pietersburg to Messina or join R103 to Warden, join R546 to Standerton, join R547 to Witbank, join N4 to Pretoria join N1 to Messina and return on the same route.
- 7.1.1.1 Ntabethemba (Origin), Bloemfontein (Destination) ecbrcchd1015(3001DV71001G10207974)From Thornhill taxi rank join R61 to Queenstown along N6 to Jamestown ,Aliwal North, Smithfield,Redderburg to Bloemfontein and return on the same route.
- 7.1.1.1 Ntabethemba (Origin), Kimberley Taxi Rank (Destination) ecbrcchd1012(3001DV90011V10207970)From Thornhill taxi rank along R61 to Queenstown join R6 to Aliwal North, Bloemfontein join r64 to Boshof, Kimberly and return on the same route
- 7.1.1.1 Ntabethemba (Origin), East London Taxi Rank (Destination) ecbrcchcd1011(3001DV30012M10207967)From Thornhill taxi rank along R61 to Queenstown join N6 to Cathcart,Stutterheim to East London or Join R346 to Kingwilliamstown, to EastLondon and return on the same route
- 7.1.1.1 Ntabethemba (Origin), Port Alfred (Destination) ecbrcchd1014(3001DV3100HC10207973)From Thornhill taxi rank along R61 tp Queenstown join N6 to Stutterhem, East London join R75 to Port Alfred, and return on the same route.
- 7.1.1.1 Ntabethemba (Origin), Durban Taxi Rank (Destination) ecbrcchd1013(3001DV20018410207971)From Thornhill taxi rank along R61 to Queenstown, Engcobo, Umtata, join N2 to Qumbu, Kokstad, Portshepstone, to Durban or Queenstown join R396 or join R3923 via Ladyfrere to Maclear, join R56 to Matatiele, Kokstad join N2 to Durban and return on the same route
- 7.1.1.1 Thornhill (Tsolwana Rural) (Origin), Thornhill (Tsolwana Rural) (Destination) ecbrcchd098(3200IJ3200IJ00046087)From the 11-interlinked villages within Ntabathemba, along unmarked gravel roads to Thornhill Rank and return.
- 7.1.1.1 Thornhill (Tsolwana Rural) (Origin), Johannesburg Other (Johannesburg South) (Destination) ecbrcchd107(3200IJ12059J10046118)From authorized Thornhill Rank, along R61 to Queenstown, along N6 via Aliwal North to Rouxville, along R26 via Wepener, Bethlehem, Frankfort, Vanderbijlpark and Vereeniging to authorized Johannesburg Rank and return.

1) AOECCHLB11099 2) HL Arosi 6005265890080

 P.O. Box 220, Cala, Cala, 5455 Xalanga Taxi Association

4) not available New OL

6)

5) 1 x 15 (Seating)
Gazette Number: CHRIS HANI (20 Oct 2015)

7.1.) Proposed List of Routes

- 7.1.1.) Minibus taxi-type service
- 7.1.1.1. Cala (Origin), Elliot (Destination) ecbrcchd226(31002G31005400046249)From Cala Rank, along R396 to Elliot Rank and return
- 7.1.1.2. Cala (Origin), Cala (Destination) ecbrcchd227(31002G31002G00046250)From Cala Rank to Askeaton, Indwana, Seplana, Zuphaphasi, Manzimahle, Langanci, Mthingwevu, Taleni, Nbenge, Nyalasa, Sifondile, Mceula, Zikhonwane, Lafuta, Tsengiwe, Ncora, Mbewula, Manzimdaka, Mnxe, Mgwalana, Rabers and Endwana.
- 7.1.1.3. Cala (Origin), Cofimvaba (Destination) ecbrcchd228(31002G31003910046251)From Cala Rank, along R396, join unmarked gravel road, along R61 to Cofimvaba Rank and return.
- 7.1.1.4. Cala (Origin), Tsomo (Destination) ecbrcchd229(31002G3100L210046252)From Cala Rank, along unmarked road, join R61 to Tsomo and return.
- 7.1.1.5. Cala (Origin), Engcobo (Destination) ecbrcchd230(31002G31005D10046259)From Cala Rank, along R396, join unmarked road via Cala Pass to Engcobo and return.
- 7.1.1.6. Cala (Origin), Lady Frere (Destination) ecbrcchd231(31002G3100BC10046260)From Cala Rank, along R396 to Lady Frere Rank and return.
- 7.1.1.7. Cala (Origin), Indwe (Destination) ecbrcchd232(31002G31008I10046261)From Cala Rank, along R396, join secondary road to Indwe Rank and return.
- 7.1.1.8. Cala (Origin), Dordrecht (Destination) ecbrcchd233(31002G31004H10046262)From Cala Rank, along R396, join secondary road to Indwe, along R56 to Dordrecht Rank and return.
- 7.1.1.9. Cala (Origin), Cape Town CBD (City of Cape Town) (Destination) ecbrcchd234(31002G4209SS10046263)From Cala

- Rank, along R396 to Queenstown, along N6 via Stutterheim, join R346 to King Williams Town, along N2 via Port Elizabeth, Mosselbay and Somerset West to authorized Cape Town Rank and return.
- 7.1.1.1 Cala (Origin), Cape Town CBD (City of Cape Town) (Destination) ecbrcchd235(31002G4209SS10046264)From Cala Rank, along R396 to Queenstown, along R61 via Cradock, join N9 to Aberdeen, along R61 to Beaufort West, along N1 via Laingsburg and Paarl to authorized Cape Town Rank and return.
- 7.1.1.1 Cala (Origin), Johannesburg Other (Johannesburg South) (Destination) ecbrcchd236(31002G12059J10046265)From Cala Rank, along R396 to Elliot, along R58 via Barkley East to Aliwal North, along N6, join N1 bypassing Bloemfontein via Kroonstad and Vanderbijlpark to authorized Johannesburg Rank and return.
- 7.1.1.1 Cala (Origin), Johannesburg Other (Johannesburg South) (Destination) ecbrcchd237(31002G12059J10046266)From Cala Rank, along R396 to Elliot, along R58 via Barkley East to Aliwal North, along N6 to Bloemfontein, along R30 via Theunissen and Orkney to Klerksdorp, along N12 via Potchefstroom to authorized Johannesburg Rank and return.
- 7.1.1.1 Cala Taxi Rank (Origin), MESSINA TAXI RANK (Destination) ecbrcchd0238(3001DW5001CQ10201441)From Cala Taxi Rank along R396 via Elliot, via Barkley East, Aliwal North, or via Indwe, Dordrecht, Jamestown, Rouxville, Smithfield, Redersburg, Bloemfontein, or join N8 via Kimberley, join N1 via Ventersburg, Kroonstad, or join R392 via Herschel, Sterkspruit, or join R26 via Zastron, Wepener, join R07 via Senekal, Petrustein, Helbrow, Vereeniging, Meyerton, Alberton, Germiston, Boksburg, Benoni, Brakpan, Springs, Kemptonpark, Tembisa, Sandton, Randburg, Krugersdorp, Randfontein, Johannesburg, Soweto, Westonaria, Carletonville, Rustenburg or join R30 via Virginia, Welkom, Odendaalsrus, Bothaville, Orkney, Stilfontein, Klerksdorp, Potchefstroom, Sasolburg, Sebokeng, Vanderbeilpark, Lichtenburg, Swartruggens, Pretoria or join R26 via Lady Brand, Ficksburg, Fouriesburg, Bethlehem, Harrismith, Vrede, Standerton, Ermelo, join N17 via Bethal, Secunda, Middleburg, join N4 via Komartipoort, or join R392 via Ugie, Maclear, Mount Fletcher, Matatiele, Kokstad, or join R61 via Cofimvaba, Engcobo, Umtata or join R409 via Tsomo, join N2 via Butterworth, Idutywa, Tsolo, Qumbu or join R56 towards Umzimkulu, Harding, Portshepston, Richmond, Durban, Richardsbay, Howick, Escourt, Ladysmith, or via Marikana, Brits, Garankuwa, Mabopane, Themba, Wambath, Modimolle, Polokwane to Musina and return either way.
- 7.1.1.1 Cala Taxi Rank (Origin), Cape Town Taxi Rank(Cape Town) (Destination) ecbkrcchd0239(3001DW4000WB10201444)From Cala Taxi Rank via Lady Frere join R396 via Queenstown, take R61
 via Tarkastad, Cradock, join N9 via Graaff-Reinet, Aberdeen or join N6 via Cathcart, Stutterheim, King William's Town,
 East London, Port Alfred, Alexandria or take R67 via Whittlesea, Fortbeaufort, Grahamstown, join N2 via Port Elizabeth,
 Humansdorp, Plettenberg bay, Knysna, Wilderness, George, Mosselbay, Riversdale, Heideberg, Swellendam, Montagu
 or join R72 via Durbanville, Bellville, Milnerton, Kraaifontein, Kuilsriver, Stellenbosch or join R318 via Molteno,
 Burgersdorp, Bethuli, join R56 via Steynsburg, Middleburg, De Aar, Britstown, Upington, Springbok, Malmasberry,
 Houtbay, Simonstown, or join N9 via Aberdeen, Willmore, Uniondale, join N12 via Oudtshoorn, join R62 via Ladysmith or
 via Ceres, Wellington, Boland Areas, Khayelitsha, Nyanga, Phillipi, Langa to Cape Town and return either way.
- 1) AOECCHLB11100 2) NKOSEKHAYA SOHUMA 630314599708§ P.O.BOX 23, ENGCOBO, EASTERN CAPE, 5050 United Engcobo Taxi Association

4) not available New OL 5) 1 x 15 (Seating)

6) Gazette Number: CHRIS HANI (20 Oct 2015)

- 7.1.) Proposed List of Routes
- 7.1.1.) Minibus taxi-type service
- 7.1.1.1. Engcobo (Origin), Bizana (Destination) ecbrcchd241(31005D31001F10047013)From Ngcobo taxi rank join R61 to Umthatha Lebode, Ngqeleni, Port St Johns, Flagstaff, Bizana and return
- 7.1.1.2. Engcobo (Origin), Pretoria (Destination) ecbrcchd242(31005D1100HM10047014)From Ngcobo taxi rank join N1 to Bloemfontein, Germiston, Johannesburg, Pretoria and return.
- 7.1.1.3. Engcobo (Origin), Pietermaritzburg (PMB/Msunduzi) (Destination) ecbrcchd243(31005D22068T10047015)From Ngcobo taxi rank join R61 to Umthatha join N2 to Umzimkhulu join R56 to Matatiele, Mt'Fletcher, Ixhopo, Richmond, Pietermaritzburg and return
- 7.1.1.4. Engcobo (Origin), Welkom (Via Point 1), Rustenburg (Via Point 2), Klerksdorp (Destination) ecbrcchd244(31005D61009S10047016)From Ngcobo taxi rank join R30 to Welkom, Rusternburg, Klerksdorp and return on the same route
- 7.1.1.5. Engcobo (Origin), Durban Taxi Rank (Destination) ecbrcchd2440(31005D20018410200557)From Engcobo Taxi Rang towards Mqanduli via Idutywa, Port St Johns, Lusikisiki, Flagstaff, Bizana, Port Edward or via Bulwa, Underberg, Bethlehem, Villiers, Standerton or towards Umtata via Tsolo Qumbu, Mount Frere, Mount Ayliff, Kokstad, Umzimkulu, Ixopo, Pietermaritzburg or via Portshepston to Durban and return either way.
- 7.1.1.6. Engcobo (Origin), JOHANNESBURG PARK CITY MAIN TAXI RANK (Destination) ecbrcchd2442(31005D1001S010200559)From Engcobo via Elliot, Barkly East, Lady Grey, Sterkspruit, Zastron,

39

Wepener, Hobhouse, Tweespruit, Verkeerdevlei, join N1 via Lady Brand, Clocolan, Wellington, Senekal, Heilbron, Sasolburg, Vereeniging, Natalspruit, Germiston, Voslorus, Daveyton, Witbank or via Indwe, Dordrecht, Jamestown, Aliwal North, Rouxville, Smithfield, Redersburg, Bloemfontein, join N1 via Wynburg, Ventersburg, Kroonstad, Pretoria, Polokwane, or via Brandfort, Theunissen, Welkom, Virginia, Orkney, Klerksdorp, Ventersdorp, Rustenburg, Northern, Thabazimbi, Liphalele, or via Parys, Fochville Carletonville to Johannesburg and return either way

- 7.1.1.7. Engcobo (Origin), Kokstad (Destination) ecbrcchd238(31005D21009Z10047010)Passengers and their personal effects from Ngcobo join R61 to Umthatha join N2 to Tsolo, Qumbu, Mt'Frere, Mt' Ayliff, Kokstad, Mgababa and return
- 7.1.1.8. Engcobo (Origin), Paarl (Destination) ecbrcchd239(31005D4100GH10047011)From Ngcobo taxi rank join R61 to Tsomo, Cofimvaba, Queenstown, Tarkatad, Cradock, Graafreinet, Arbedeen, Beaufort West, Lynsburg, Toiseriver, Wocester. Paarl and return
- 7.1.1.9. Engcobo (Origin), Cape Town CBD (City of Cape Town) (Destination) ecbrcchd240(31005D4209SS10047012)From Ngcobo taxi rank join R61 to Umthatha via Mqanduli, join N2 to Idutywa, Butterworth, East London, King Williams'town, Grahamstown, Port Elizabeth, Cape Town and return.
- 7.1.1.1 Engcobo (Origin), Cape Town Taxi Rank(Cape Town) (Destination) ecbrcchd2441(31005D4000WB10200558)From Engcobo Taxi Rank via Tsomo, Cofimvaba, Queenstown, take R61 via Tarkastad, Cradock join Graaff-Reinet, Aberdeen, Bloemfontein, Leeu-Gamka, Laingsburg, Toiseriver, Worcester, Paarl take N6 via Cathcart, Stutterheim, King William's Town, East London, Port Alfred, Alexandria, or join R67 via Whittlesea, Fort Beaufort, Grahamstown, join N2 via Port Elizabeth, Humansdorp, Plettenberg bay, Knysna, Wilderness, George, Mosselbay, Riversdale, Heideberg, Swellendam via Montagu or join R72 via Durbanville, Bellville, Milnerton, Kraaifontein, Kuilsriver, Stellenbosch join N2 via Caledon, Campsbay, Grabouw, Somerset west, Strand or join R397 via Molteno, Burgersdorp, Bethuli, Steynsberg, Middleburg or join N9 via Willowmore, Uniondale join N12 via Oudtshoorn, join R62 via Ladysmith, via Ceres, Wellington, Boland area, Khayelitsha, Nyanga, Phillipi, Langa to Cape Town and return either way.
- 1) AOECCHLB11208 2) WISEMAN BUHLUNGWINI NOMANA 5 5505265311087 Association
 4) not available New OL 5) 1 x 21 (Seating)

- 7.1.) Proposed List of Routes
- 7.1.1.) Minibus taxi-type service
- 7.1.1.1. Cala (Origin), Cape Town CBD (City of Cape Town) (Destination) ecbrcchd235(31002G4209SS10046264)From Cala Rank, along R396 to Queenstown, along R61 via Cradock, join N9 to Aberdeen, along R61 to Beaufort West, along N1 via Laingsburg and Paarl to authorized Cape Town Rank and return.
- 7.1.1.2. Cala (Origin), Johannesburg Other (Johannesburg South) (Destination) ecbrcchd236(31002G12059J10046265)From Cala Rank, along R396 to Elliot, along R58 via Barkley East to Aliwal North, along N6, join N1 bypassing Bloemfontein via Kroonstad and Vanderbijlpark to authorized Johannesburg Rank and return.
- 7.1.1.3. Cala (Origin), Johannesburg Other (Johannesburg South) (Destination) ecbrcchd237(31002G12059J10046266)From Cala Rank, along R396 to Elliot, along R58 via Barkley East to Aliwal North, along N6 to Bloemfontein, along R30 via Theunissen and Orkney to Klerksdorp, along N12 via Potchefstroom to authorized Johannesburg Rank and return.
- 7.1.1.4. Cala (Origin), Elliot (Destination) ecbrcchd226(31002G31005400046249)From Cala Rank, along R396 to Elliot Rank and return.
- 7.1.1.5. Cala (Origin), Cala (Destination) ecbrcchd227(31002G31002G00046250)From Cala Rank to Askeaton, Indwana, Seplana, Zuphaphasi, Manzimahle, Langanci, Mthingwevu, Taleni, Nbenge, Nyalasa, Sifondile, Mceula, Zikhonwane, Lafuta, Tsengiwe, Ncora, Mbewula, Manzimdaka, Mnxe, Mgwalana, Rabers and Endwana.
- 7.1.1.6. Cala Taxi Rank (Origin), MESSINA TAXI RANK (Destination) ecbrcchd0238(3001DW5001CQ10201441)From Cala Taxi Rank along R396 via Elliot, via Barkley East, Aliwal North, or via Indwe, Dordrecht, Jamestown, Rouxville, Smithfield, Redersburg, Bloemfontein, or join N8 via Kimberley, join N1 via Ventersburg, Kroonstad, or join R392 via Herschel, Sterkspruit, or join R26 via Zastron, Wepener, join R07 via Senekal, Petrustein, Helbrow, Vereeniging, Meyerton, Alberton, Germiston, Boksburg, Benoni, Brakpan, Springs, Kemptonpark, Tembisa, Sandton, Randburg, Krugersdorp, Randfontein, Johannesburg, Soweto, Westonaria, Carletonville, Rustenburg or join R30 via Virginia, Welkom, Odendaalsrus, Bothaville, Orkney, Stilfontein, Klerksdorp, Potchefstroom, Sasolburg, Sebokeng, Vanderbeilpark, Lichtenburg, Swartruggens, Pretoria or join R26 via Lady Brand, Ficksburg, Fouriesburg, Bethlehem, Harrismith, Vrede, Standerton, Ermelo, join N17 via Bethal, Secunda, Middleburg, join N4 via Komartipoort, or join R392 via Ugie, Maclear, Mount Fletcher, Matatiele, Kokstad, or join R61 via Cofimvaba, Engcobo, Umtata or join R409 via Tsomo, join N2 via Butterworth, Idutywa, Tsolo, Qumbu or join R56 towards Umzimkulu, Harding, Portshepston, Richmond, Durban, Richardsbay, Howick, Escourt, Ladysmith, or via Marikana, Brits, Garankuwa, Mabopane, Themba, Wambath, Modimolle, Polokwane to Musina and return either way.

- 7.1.1.7. Cala Taxi Rank (Origin), Cape Town Taxi Rank(Cape Town) (Destination) ecbkrcchd0239(3001DW4000WB10201444)From Cala Taxi Rank via Lady Frere join R396 via Queenstown, take R61 via Tarkastad, Cradock, join N9 via Graaff-Reinet, Aberdeen or join N6 via Cathcart, Stutterheim, King William's Town, East London, Port Alfred, Alexandria or take R67 via Whittlesea, Fortbeaufort, Grahamstown, join N2 via Port Elizabeth, Humansdorp, Plettenberg bay, Knysna, Wilderness, George, Mosselbay, Riversdale, Heideberg, Swellendam, Montagu or join R72 via Durbanville, Bellville, Milnerton, Kraaifontein, Kuilsriver, Stellenbosch or join R318 via Molteno, Burgersdorp, Bethuli, join R56 via Steynsburg, Middleburg, De Aar, Britstown, Upington, Springbok, Malmasberry, Houtbay, Simonstown, or join N9 via Aberdeen, Willmore, Uniondale, join N12 via Oudtshoorn, join R62 via Ladysmith or via Ceres, Wellington, Boland Areas, Khayelitsha, Nyanga, Phillipi, Langa to Cape Town and return either way.
- 7.1.1.8. Cala (Origin), Cofimvaba (Destination) ecbrcchd228(31002G31003910046251)From Cala Rank, along R396, join unmarked gravel road, along R61 to Cofimvaba Rank and return.
- 7.1.1.9. Cala (Origin), Tsomo (Destination) ecbrcchd229(31002G3100L210046252)From Cala Rank, along unmarked road, join R61 to Tsomo and return.
- 7.1.1.1 Cala (Origin), Engcobo (Destination) ecbrcchd230(31002G31005D10046259)From Cala Rank, along R396, join unmarked road via Cala Pass to Engcobo and return.
- 7.1.1.1 Cala (Origin), Lady Frere (Destination) ecbrcchd231(31002G3100BC10046260)From Cala Rank, along R396 to Lady Frere Rank and return.
- 7.1.1.1 Cala (Origin), Indwe (Destination) ecbrcchd232(31002G31008I10046261)From Cala Rank, along R396, join secondary road to Indwe Rank and return.
- 7.1.1.1 Cala (Origin), Dordrecht (Destination) ecbrcchd233(31002G31004H10046262)From Cala Rank, along R396, join secondary road to Indwe, along R56 to Dordrecht Rank and return.
- 7.1.1.1 Cala (Origin), Cape Town CBD (City of Cape Town) (Destination) ecbrcchd234(31002G4209SS10046263)From Cala Rank, along R396 to Queenstown, along N6 via Stutterheim, join R346 to King Williams Town, along N2 via Port Elizabeth, Mosselbay and Somerset West to authorized Cape Town Rank and return.

- 1) AOECCHLB10937 2) MG ANTONY 6907315513085
- 4) not available New OL
- 6)

3) 1293 ILINGE, ILINGE, ILINGE, 5320 MACHIBINI-ILINGE TAXI ORGANISATION

5) 1 x 14 (Seating)

Gazette Number: CHRIS HANI (20 Oct 2015)

- 7.1.) Proposed List of Routes
- 7.1.1.) Minibus taxi-type service
- 7.1.1.1. Machibini (Origin), Messina (Destination) ecbrochd0722(3001DR5100DI10209172)From Machibini taking DR08571 and join N6/R61 via Queenstown, Jamestown, Aliwal North, Rouxville, Smithfield, Reddersberg, via Mangaung, Bloemfontein, join N1 via Kroonstad, Viljoenskroon, Vanderbijlpark, Vereeniging, Sharpville, Sebokeng, Evaton, Helderberg, Nigel, Devos, Alberton, Carletonville, Germiston, Springs, Benoni, Delmas, Johannesburg, join M1 via Soweto, Roodeport, Randfontein, Randburg, Krufersdorp, Britz, Mahikeng, Marikana, Rustenburg, Notham, or join R41 via Lady Frere, Cala join R56 via Elliot, turn left near Spar and join R58 via Barkley East, Lady Grey, Aliwal North, or join R41 and turn right and join R56 towards Dordrecht, Indwe, Elliot, or from R58 turn rigth towards Herschel, via Sterkspruit, Zastron, or join R30 cia Ventersdorp, Coligny, Koster, Lichtenburg, Bakerville, Mafikeng, Notham, Gambly, Marikana, via Rustenburg, Makgolwaneng, Thabazimbi, Modintle, or join R21 via Kempton Park, Tembisa, Pretoria, Ga-Rankuwa, Mabopane, Soshanguve, Marokolng, Temba, Bela-Bela, Morgophong, Mokopane, Seshego, Tzaneen, Duivelskloof, Soekmekaar, or via Brandfort, Theunissen, Virginia, Welkom, Oendalsrus, Alanridge, Vredfort, Parys, Vierfontein, Orkney, Klerksdorp, Stilfontein, Potchefstroom, Delmas, Ogies, Westonoria, Orange Farm, Johannesburg, join N1 via Polokwana, Makhado, Thohoyandou or join Road towards Thaba Nchu, via Botshabelo, or join join R26 via Zastron, Wepenaar, join R701 via Hobhouse, Ladybrandt, Chlokolan, Ficksburg, Fourisburg, Clarens, Kestel, Bethelehem, Waden, Reitz, Cornelia, Villiers, Standerton, Morgenza, Emerlo, Bethal, Hendriena, Stoffberg, Globlersdal, Malherble's Halt, Roedlan, Zebediela, Tzaneen, Duivelskloof, Soekmekaar, Makhado, Thohoyandou to Messina, drop off and pick up and return either way on the same route.
- 7.1.1.2. Machibini (Origin), Cape Town Taxi Rank(Cape Town) (Destination) ecbrochd0723(3001DR4000WB10209173)From Machibini taking DR08571 join N6/R61 via Queenstown, via King William's Town, Peddie, Grahamstown, Port Elizabeth, Jeffrey's Bay, Humansdorp, Storms River, Plettenberg Bay, Knysna, Wilderness, George, Mossel Bay, Riversdale, Herdelberg, Swellendam, via Montagu, Robertson, Ashton, Villiersdorp, Gransbaai, Macassar, via Khayelitsha, Phillipi, (Joe Gqabi Rank), via Nyanga Rank, drop off, Gugulethu, Langa Rank drop off or from R61 join R67 towards Whittlesea via Fort Beaufort, Adelaide, Bedford, Cookhouse, Somerset East, join N9 via Abardeen, Graaff-Reinet, Beaufort West, Laingsburg, Worcester, Paarl, Belville, Kuilsrivier, Mfuleni, Delft, Khayelitsha, Phillipi, Nyanga, Gufulethu, Langa or join R61 via Queenstown, Tarkastad, Cradock, join N1 via Graaff-Reinet or join N6 towards Jamestown, turn left and join R397 via Sterkstroom, Molteno, Burgersdorp, Bethulie, join R56 via Steynsburg, Middleburg, join N10 via Hanover, De Aar, Britstown, Priska, Upington, join N14 via Springbok, join N7 via Malmesbury, Danoon, Tygerburg, Milnerton, Houtbay, Simonstown to Cape Town Taxi Rank, drop off and pick up and return either way on the same route.
- 7.1.1.3. Machibini (Origin), Durban Taxi Rank (Destination) ecbrochd0724(3001DR20018410209174)From Machibini taking DR08571 join R61 via Cofimvaba, Ngcobo or via Tsomo, Ngqamakhwe, via Butterworth, Idutywa, Mthatha, Tsolo, Qumbu, Mount Frere, Mount Ayliff, Kokstad, Harding, Portshepstone, Scotburough, Umgababa, Manzimtoti, Cleremont, Umlazi or join R61 Mthatha, via Port St Johns, Lusikisiki, Flagstaff, Bizana, Margate, Port Shepstone or join R54 from Kokstad via Mzimkhulu, Ixopo, Richmond, Pietermaritzburg, join N3 via Pinetown or join R41 via Lady Frere, Cala join R56 via Elliot, Ugie, Maclear, Mount Fletcher, Matatiele, Kokstad, Harding, Port Shepstone, Scotburough, Umgababa, Manzimtoti, Cleremont, Umlazi to Durban Taxi Rank, drop off and pick up and return either way on the same route.
- 7.1.1.4. Machibini (Origin), Queenstown (Destination) ecbrcochd0725(3001DR3100HT00209175)From Machibini, Mamfeneni, Mampondweni, Kopisi, Strongyard, Fransbury, Mtebele, Tyutyutyu taking DR08571, via Ilinge, join R61 to Queenstown drop off and pick up and return on the same route.
- 7.1.1.5. Machibini (Origin), Lady Frere (Destination) ecbrochd0726(3001DR3100BC10209176)From Machibini, Mamfeneni, Mampondweni, Kopisi, Strongyard, Fransbury, Mtebele, Tyutyutyu, taking DR08571 join R41 to Lady Frere, drop off and pick up and return on the same route.

1) AOECCHLB10940 2) Simon Sabelo Geqeza 6305106001081 3) Box 10, 2670 Ndondo Squere, Cala, 5455

4) not available New OL

5) 1 x 15 (Seating)

6)

- 7.1.) Proposed List of Routes
- 7.1.1.) Charter service
- 7.1.1.1. Cala (Origin), Cala (Destination) ecbrcchdchar010(31002G31002G00135995)The conveyence of persons and their personal effects on pre-arranged trips from Cala to points within RSA and return back. No passengers to be picked up on the route

1) AOECCHLB11000 2) M Mndini 7004115723087 2

4) not available New OL

6)

 P.O. Box 37, INDWE, CHRIS HANI, 5455 Xalanga Taxi Association

5) 1 x 15 (Seating)

- 7.1.) Proposed List of Routes
- 7.1.1.) Minibus taxi-type service
- 7.1.1.1. Cala Taxi Rank (Origin), Cape Town Taxi Rank(Cape Town) (Destination) ecbkrcchd0239(3001DW4000WB10201444)From Cala Taxi Rank via Lady Frere join R396 via Queenstown, take R61 via Tarkastad, Cradock, join N9 via Graaff-Reinet, Aberdeen or join N6 via Cathcart, Stutterheim, King William's Town, East London, Port Alfred, Alexandria or take R67 via Whittlesea, Fortbeaufort, Grahamstown, join N2 via Port Elizabeth, Humansdorp, Plettenberg bay, Knysna, Wilderness, George, Mosselbay, Riversdale, Heideberg, Swellendam, Montagu or join R72 via Durbanville, Bellville, Milnerton, Kraaifontein, Kuilsriver, Stellenbosch or join R318 via Molteno, Burgersdorp, Bethuli, join R56 via Steynsburg, Middleburg, De Aar, Britstown, Upington, Springbok, Malmasberry, Houtbay, Simonstown, or join N9 via Aberdeen, Willmore, Uniondale, join N12 via Oudtshoorn, join R62 via Ladysmith or via Ceres, Wellington, Boland Areas, Khayelitsha, Nyanga, Phillipi, Langa to Cape Town and return either way.
- 7.1.1.2. Cala Taxi Rank (Origin), MESSINA TAXI RANK (Destination) ecbrcchd0238(3001DW5001CQ10201441)From Cala Taxi Rank along R396 via Elliot, via Barkley East, Aliwal North, or via Indwe, Dordrecht, Jamestown, Rouxville, Smithfield, Redersburg, Bloemfontein, or join N8 via Kimberley, join N1 via Ventersburg, Kroonstad, or join R392 via Herschel, Sterkspruit, or join R26 via Zastron, Wepener, join R07 via Senekal, Petrustein, Helbrow, Vereeniging, Meyerton, Alberton, Germiston, Boksburg, Benoni, Brakpan, Springs, Kemptonpark, Tembisa, Sandton, Randburg, Krugersdorp, Randfontein, Johannesburg, Soweto, Westonaria, Carletonville, Rustenburg or join R30 via Virginia, Welkom, Odendaalsrus, Bothaville, Orkney, Stilfontein, Klerksdorp, Potchefstroom, Sasolburg, Sebokeng, Vanderbeilpark, Lichtenburg, Swartruggens, Pretoria or join R26 via Lady Brand, Ficksburg, Fouriesburg, Bethlehem, Harrismith, Vrede, Standerton, Ermelo, join N17 via Bethal, Secunda, Middleburg, join N4 via Komartipoort, or join R392 via Ugie, Maclear, Mount Fletcher, Matatiele, Kokstad, or join R61 via Cofimvaba, Engcobo, Umtata or join R409 via Tsomo, join N2 via Butterworth, Idutywa, Tsolo, Qumbu or join R56 towards Umzimkulu, Harding, Portshepston, Richmond, Durban, Richardsbay, Howick, Escourt, Ladysmith, or via Marikana, Brits, Garankuwa, Mabopane, Themba, Wambath, Modimolle, Polokwane to Musina and return either way.
- 7.1.1.3. Cala (Origin), Elliot (Destination) ecbrcchd226(31002G31005400046249)From Cala Rank, along R396 to Elliot Rank and return.
- 7.1.1.4. Cala (Origin), Cala (Destination) ecbrcchd227(31002G31002G00046250)From Cala Rank to Askeaton, Indwana, Seplana, Zuphaphasi, Manzimahle, Langanci, Mthingwevu, Taleni, Nbenge, Nyalasa, Sifondile, Mceula, Zikhonwane, Lafuta, Tsengiwe, Ncora, Mbewula, Manzimdaka, Mnxe, Mgwalana, Rabers and Endwana.
- 7.1.1.5. Cala (Origin), Cofimvaba (Destination) ecbrcchd228(31002G31003910046251)From Cala Rank, along R396, join unmarked gravel road, along R61 to Cofimvaba Rank and return.
- 7.1.1.6. Cala (Origin), Tsomo (Destination) ecbrcchd229(31002G3100L210046252)From Cala Rank, along unmarked road, join R61 to Tsomo and return.
- 7.1.1.7. Cala (Origin), Engcobo (Destination) ecbrcchd230(31002G31005D10046259)From Cala Rank, along R396, join unmarked road via Cala Pass to Engcobo and return.
- 7.1.1.8. Cala (Origin), Lady Frere (Destination) ecbrcchd231(31002G3100BC10046260)From Cala Rank, along R396 to Lady Frere Rank and return.
- 7.1.1.9. Cala (Origin), Indwe (Destination) ecbrcchd232(31002G31008I10046261)From Cala Rank, along R396, join secondary road to Indwe Rank and return.
- 7.1.1.1 Cala (Origin), Dordrecht (Destination) ecbrcchd233(31002G31004H10046262)From Cala Rank, along R396, join secondary road to Indwe, along R56 to Dordrecht Rank and return.
- 7.1.1.1 Cala (Origin), Cape Town CBD (City of Cape Town) (Destination) ecbrcchd234(31002G4209SS10046263)From Cala Rank, along R396 to Queenstown, along N6 via Stutterheim, join R346 to King Williams Town, along N2 via Port Elizabeth, Mosselbay and Somerset West to authorized Cape Town Rank and return.
- 7.1.1.1 Cala (Origin), Cape Town CBD (City of Cape Town) (Destination) ecbrcchd235(31002G4209SS10046264)From Cala Rank, along R396 to Queenstown, along R61 via Cradock, join N9 to Aberdeen, along R61 to Beaufort West, along N1 via Laingsburg and Paarl to authorized Cape Town Rank and return.
- 7.1.1.1 Cala (Origin), Johannesburg Other (Johannesburg South) (Destination) ecbrcchd236(31002G12059J10046265)From Cala Rank, along R396 to Elliot, along R58 via Barkley East to Aliwal North, along N6, join N1 bypassing Bloemfontein via Kroonstad and Vanderbijlpark to authorized Johannesburg Rank and return.

7.1.1.1 Cala (Origin), Johannesburg Other (Johannesburg South) (Destination) - ecbrcchd237(31002G12059J10046266)From Cala Rank, along R396 to Elliot, along R58 via Barkley East to Aliwal North, along N6 to Bloemfontein, along R30 via Theunissen and Orkney to Klerksdorp, along N12 via Potchefstroom to authorized Johannesburg Rank and return.

1) AOECCHLB11074 2) THEMBINKOSI PATRICK MEKILE 3 7306045475088

3) P.O. BOX 1680, QUEENSTOWN, QUEENSTOWN, 5320 QUEENSTOWN UNCEDO TAXI ASSOCIATION

4) not available New OL

5) 1 x 15 (Seating)
Gazette Number: CHRIS HANI (20 Oct 2015)

7.1.) Proposed List of Routes

6)

7.1.1.) Minibus taxi-type service

- 7.1.1.1. Queenstown (Origin), Welkom (Destination) ecbrcchd133(3100HT7100MF10046145)From authorized Queenstown Rank, along N6 via Aliwal North to Bloemfontein, along R30 via Theunissen to authorized Welkom Rank and return.
- 7.1.1.2. Queenstown (Origin), Johannesburg Other (Johannesburg South) (Destination) ecbrcchd134(3100HT12059J10046147)From authorized Queenstown Rank, along N6 via Aliwal North and Smithfield, join the N1 and bypass Bloemfontein, along N1 via Kroonstad and the Kroonval Toll Gate to authorized Johannesburg Rank and return.
- 7.1.1.3. Queenstown (Origin), Cape Town CBD (City of Cape Town) (Destination) ecbrcchd131(3100HT4209SS10046143)From authorized Queenstown Rank, along N6, join R61 via Cradock, join N9 to Aberdeen, along R61 to Beaufort West, along N1 via Laingsburg and Paarl to authorized Cape Town Rank and return.
- 7.1.1.4. Queenstown (Origin), Sterkspruit (Destination) ecbrcchd132(3100HT3100K110046144)From authorized Queenstown Rank, along N6 via Jamestown to Aliwal North, along R58, along R392 via Herschel to authorized Sterkspruit Rank and return.
- 7.1.1.5. Queenstown (Origin), Cape Town CBD (City of Cape Town) (Destination) ecbrcchd129(3100HT4209SS10046141)From authorized Queenstown Rank, along N6, join R61, join R67 via Whittlesea, join N2 via Grahamstown and Somerset West to authorized Cape Town Rank and return.
- 7.1.1.6. Queenstown (Origin), Cape Town CBD (City of Cape Town) (Destination) ecbrcchd130(3100HT4209SS10046142)From authorized Queenstown Rank, along N6, join R61 via Cradock, join N9 via Graaff-Reinet and Uniondale, join N12 to Geoge, along N2 via Mossel Bay and Somerset West to authorized Cape Town Rank and return.
- 7.1.1.7. Queenstown (Origin), Mosselbay (Destination) ecbrcchd127(3100HT4100EE10046139)From authorized Queenstown Rank, along N6 to R61, along R61 to R67, along R67 via Whittlesea, join N2 via Grahamstown, Port Elizabeth and George to authorized Mosselbay Rank and return.
- 7.1.1.8. Queenstown (Origin), Mosselbay (Destination) ecbrcchd128(3100HT4100EE10046140)From authorized Queenstown Rank, along N6, along R61 via Cradock, join N9, along N9 via Graaff Reinet and Uniondale, join N12, along N12 to George, along N2 to authorized Mosselbay Rank and return.
- 7.1.1.9. Queenstown (Origin), George (Destination) ecbrcchd125(3100HT41006410046136)From authorized Queenstown Rank, along N6 to R61, along R61 to R67, along R67 via Whittlesea, join N2 via Grahamstown, Port Elizabeth and Knysna to authorized George Rank and return.
- 7.1.1.1 Queenstown (Origin), George (Destination) ecbrcchd126(3100HT41006410046137)From authorized Queenstown Rank, along N6, along R61 via Cradock, join N9, along N9 via Graaff Reinet and Uniondale, join N12, along N12 to authorized George Rank and return.
- 7.1.1.1 Queenstown (Origin), Burgersdorp (Destination) ecbrcchd123(3100HT31002C10046134)From authorized Queenstown Rank, along N6, join R56 to Molteno, along R397 to authorized Burgersdorp Rank and return.
- 7.1.1.1 Queenstown (Origin), Port Elizabeth (Destination) ecbrcchd124(3100HT3100NP10046135)From authorized Queenstown Rank, along N6 to R61, along R61 to R67, along R67 via Whittlesea, join N2 via Grahamstown to authorized Port Elizabeth Rank and return.
- 7.1.1.1 Queenstown (Origin), Sterkstroom (Destination) ecbrcchd121(3100HT3100K210046132)From authorized Queenstown Rank, along N6, join R56 to authorized Sterkstroom Rank and return.
- 7.1.1.1 Queenstown (Origin), Steynsburg (Destination) ecbrcchd122(3100HT3100K310046133)From authorized Queenstown Rank, along N6, join R56 via Molteno to authorized Steynsburg Rank and return.
- 7.1.1.1 Queenstown (Origin), Lady Frere (Destination) ecbrcchd119(3100HT3100BC10046130)From authorized Queenstown Rank, along N6, join R396 to authorized Lady Frere Rank and return.

- 7.1.1.1 Queenstown (Origin), Dordrecht (Destination) ecbrcchd120(3100HT31004H10046131)From authorized Queenstown Rank, along R392 to authorized Dordrecht Rank and return.
- 7.1.1.1 Queenstown (Origin), Mdantsane (East London) (Destination) ecbrcchd117(3100HT3204IW10046128)From authorized Queenstown Rank, along N6 to Stutterheim, join R346 to King Williams Town, along N2 to authorized Mdantsane Rank and return.
- 7.1.1.1 Queenstown (Origin), East London (Destination) ecbrcchd118(3100HT31004U10046129)From authorized Queenstown Rank, along N6 via Stutterheim, join Northeast Expressway, along Fitzpatrick Road to authorized East London Rank and return
- 7.1.1.1 Queenstown (Origin), Cradock (Destination) ecbrcchd115(3100HT31003H10046126)From authorized Queenstown Rank, along R61 via Tarkastad to Cradock and return.
- 7.1.1.2 Queenstown (Origin), King Williams Town (Destination) ecbrcchd116(3100HT31009P10046127)From authorized Queenstown Rank, along N6 to Stutterheim, join R346 to authorized King Williams Town Rank and return.
- 7.1.1.2 Queenstown (Origin), Butterworth (Destination) ecbrcchd113(3100HT31002F10046124)From authorized Queenstown Rank, along N6, along R61, join Tsomo Raod via Nqamakwe to Ndabakazi junction, join N2 to authorized Butterworth Rank and return.
- 7.1.1.2 Queenstown (Origin), Tarkastad (Destination) ecbrcchd114(3100HT3100KJ10046125)From authorized Queenstown Rank, along R61 to Tarkastad and return.
- 7.1.1.2 Queenstown (Origin), Queenstown (Destination) ecbrcchd108(3100HT3100HT00046119)From authorized Queenstown Rank, along Victoria Road to Mlungisi and return.
- 7.1.1.2 Queenstown (Origin), Ilinge (Queenstown) (Destination) ecbrcchd109(3100HT320AGM00046120)From authorized Queenstown rank, along N6 to Lessyton, Ezibeleni and Ilinge and return.
- 7.1.1.2 Queenstown (Origin), Thornhill (Tsolwana Rural) (Destination) ecbrcchd110(3100HT3200IJ10046121)From authorized Queenstown Rank, along R61 to Thornhill Rank and return.
- 7.1.1.2 Queenstown (Origin), Whittlesea/Sada (Destination) ecbrcchd111(3100HT3100MO00046122)From authorized Queenstown Rank, along N6, join R67 to authorized Whittlesea Rank and return.
- 7.1.1.2 Queenstown (Origin), Cofimvaba (Destination) ecbrcchd112(3100HT31003910046123)From authorized Queenstown Rank, along N6, join R61 to Cofimvaba Rank and return.
- 7.1.1.2 Queenstown (Origin), Johannesburg Other (Johannesburg South) (Destination) ecbrcchd135(3100HT12059J10046148)From authorized Queenstown Rank, along N6 via Aliwal North to Bloemfontein, along R30 via Theunissen and Orkney to Klerksdorp, along N12 via Potchefstroom to authorized Johannesburg Rank and return.
- 7.1.1.2 Queenstown (Origin), Umtata (Destination) ecbrcchd136(3100HT3100LI10046149)From authorized Queenstown Rank, along N6, along R61, join Tsomo Raod via Nqamakwe to Ndabakazi junction, join N2, join Tsomo Raod via Nqamakwe to Ndabakazi junction, join N2 via Butterworth to authorized Umtata Rank and return.
- 7.1.1.3 Queenstown (Origin), Umtata (Destination) ecbrcchd137(3100HT3100LI10046150)From authorized Queenstown Rank, along N6, along R61 via Cofimvaba and Engcobo to authorized Umtata Rank and return.
- 7.1.1.3 Queenstown (Origin), Durban CBD (Durban Metro) (Destination) ecbrcchd138(3100HT2206LS10046151)From authorized Queenstown Rank, along N6, along R61 via Cofimvaba to Umtata, along N2 via Qumbu and Mount Frere, bypassing Kokstad, along R56 via Umzimkulu and Pietermaritzburg, along N3 to authorized Durban Rank and return.

1) AOECCHLB11074 2) EN BOOI 5804066091083

3) PO BOX 9567, QUEENSTOWN, QUEENSTOWN, 5320 QUEENSTOWN UNCEDO TAXI ASSOCIATION

4) not available New OL

6)

5) 1 x 15 (Seating)

- 7.1.) Proposed List of Routes
- 7.1.1.) Minibus taxi-type service
- 7.1.1.1. Queenstown (Origin), Umtata (Destination) ecbrcchd137(3100HT3100LI10046150)From authorized Queenstown Rank, along N6, along R61 via Cofimvaba and Engcobo to authorized Umtata Rank and return.
- $7.1.1.2. \quad Queenstown \ (Origin), \ Durban \ CBD \ (Durban \ Metro) \ (Destination) ecbrcchd \ 138 (3100 HT 2206 LS 10046151) From \ (Origin) ecbrcchd \ (Origin) ecbrcc$

- authorized Queenstown Rank, along N6, along R61 via Cofimvaba to Umtata, along N2 via Qumbu and Mount Frere, bypassing Kokstad, along R56 via Umzimkulu and Pietermaritzburg, along N3 to authorized Durban Rank and return.
- 7.1.1.3. Queenstown (Origin), Johannesburg Other (Johannesburg South) (Destination) ecbrcchd135(3100HT12059J10046148)From authorized Queenstown Rank, along N6 via Aliwal North to Bloemfontein, along R30 via Theunissen and Orkney to Klerksdorp, along N12 via Potchefstroom to authorized Johannesburg Rank and return.
- 7.1.1.4. Queenstown (Origin), Umtata (Destination) ecbrcchd136(3100HT3100L110046149)From authorized Queenstown Rank, along N6, along R61, join Tsomo Raod via Nqamakwe to Ndabakazi junction, join N2, join Tsomo Raod via Nqamakwe to Ndabakazi junction, join N2 via Butterworth to authorized Umtata Rank and return.
- 7.1.1.5. Queenstown (Origin), Whittlesea/Sada (Destination) ecbrcchd111(3100HT3100MO00046122)From authorized Queenstown Rank, along N6, join R67 to authorized Whittlesea Rank and return.
- 7.1.1.6. Queenstown (Origin), Cofimvaba (Destination) ecbrcchd112(3100HT31003910046123)From authorized Queenstown Rank, along N6, join R61 to Cofimvaba Rank and return.
- 7.1.1.7. Queenstown (Origin), Ilinge (Queenstown) (Destination) ecbrcchd109(3100HT320AGM00046120)From authorized Queenstown rank, along N6 to Lessyton, Ezibeleni and Ilinge and return.
- 7.1.1.8. Queenstown (Origin), Thornhill (Tsolwana Rural) (Destination) ecbrcchd110(3100HT3200IJ10046121)From authorized Queenstown Rank, along R61 to Thornhill Rank and return.
- 7.1.1.9. Queenstown (Origin), Queenstown (Destination) ecbrcchd108(3100HT3100HT00046119)From authorized Queenstown Rank, along Victoria Road to Mlungisi and return.
- 7.1.1.1 Queenstown (Origin), Butterworth (Destination) ecbrcchd113(3100HT31002F10046124)From authorized Queenstown Rank, along N6, along R61, join Tsomo Raod via Nqamakwe to Ndabakazi junction, join N2 to authorized Butterworth Rank and return.
- 7.1.1.1 Queenstown (Origin), Tarkastad (Destination) ecbrcchd114(3100HT3100KJ10046125)From authorized Queenstown Rank, along R61 to Tarkastad and return.
- 7.1.1.1 Queenstown (Origin), Cradock (Destination) ecbrcchd115(3100HT31003H10046126)From authorized Queenstown Rank, along R61 via Tarkastad to Cradock and return.
- 7.1.1.1 Queenstown (Origin), King Williams Town (Destination) ecbrcchd116(3100HT31009P10046127)From authorized Queenstown Rank, along N6 to Stutterheim, join R346 to authorized King Williams Town Rank and return.
- 7.1.1.1 Queenstown (Origin), Mdantsane (East London) (Destination) ecbrcchd117(3100HT3204IW10046128)From authorized Queenstown Rank, along N6 to Stutterheim, join R346 to King Williams Town, along N2 to authorized Mdantsane Rank and return.
- 7.1.1.1 Queenstown (Origin), East London (Destination) ecbrcchd118(3100HT31004U10046129)From authorized Queenstown Rank, along N6 via Stutterheim, join Northeast Expressway, along Fitzpatrick Road to authorized East London Rank and return.
- 7.1.1.1 Queenstown (Origin), Lady Frere (Destination) ecbrcchd119(3100HT3100BC10046130)From authorized Queenstown Rank, along N6, join R396 to authorized Lady Frere Rank and return.
- 7.1.1.1 Queenstown (Origin), Dordrecht (Destination) ecbrcchd120(3100HT31004H10046131)From authorized Queenstown Rank, along R392 to authorized Dordrecht Rank and return.
- 7.1.1.1 Queenstown (Origin), Burgersdorp (Destination) ecbrcchd123(3100HT31002C10046134)From authorized Queenstown Rank, along N6, join R56 to Molteno, along R397 to authorized Burgersdorp Rank and return.
- 7.1.1.1 Queenstown (Origin), Port Elizabeth (Destination) ecbrcchd124(3100HT3100NP10046135)From authorized Queenstown Rank, along N6 to R61, along R61 to R67, along R67 via Whittlesea, join N2 via Grahamstown to authorized Port Elizabeth Rank and return.
- 7.1.1.2 Queenstown (Origin), Sterkstroom (Destination) ecbrcchd121(3100HT3100K210046132)From authorized Queenstown Rank, along N6, join R56 to authorized Sterkstroom Rank and return.
- 7.1.1.2 Queenstown (Origin), Steynsburg (Destination) ecbrcchd122(3100HT3100K310046133)From authorized Queenstown Rank, along N6, join R56 via Molteno to authorized Steynsburg Rank and return.
- 7.1.1.2 Queenstown (Origin), George (Destination) ecbrcchd125(3100HT41006410046136)From authorized Queenstown Rank, along N6 to R61, along R61 to R67, along R67 via Whittlesea, join N2 via Grahamstown, Port Elizabeth and Knysna to

authorized George Rank and return.

- 7.1.1.2 Queenstown (Origin), George (Destination) ecbrcchd126(3100HT41006410046137)From authorized Queenstown Rank, along N6, along R61 via Cradock, join N9, along N9 via Graaff Reinet and Uniondale, join N12, along N12 to authorized George Rank and return.
- 7.1.1.2 Queenstown (Origin), Mosselbay (Destination) ecbrcchd127(3100HT4100EE10046139)From authorized Queenstown Rank, along N6 to R61, along R61 to R67, along R67 via Whittlesea, join N2 via Grahamstown, Port Elizabeth and George to authorized Mosselbay Rank and return.
- 7.1.1.2 Queenstown (Origin), Mosselbay (Destination) ecbrcchd128(3100HT4100EE10046140)From authorized Queenstown Rank, along N6, along R61 via Cradock, join N9, along N9 via Graaff Reinet and Uniondale, join N12, along N12 to George, along N2 to authorized Mosselbay Rank and return.
- 7.1.1.2 Queenstown (Origin), Cape Town CBD (City of Cape Town) (Destination) ecbrcchd129(3100HT4209SS10046141)From authorized Queenstown Rank, along N6, join R61, join R67 via Whittlesea, join N2 via Grahamstown and Somerset West to authorized Cape Town Rank and return.
- 7.1.1.2 Queenstown (Origin), Cape Town CBD (City of Cape Town) (Destination) ecbrcchd130(3100HT4209SS10046142)From authorized Queenstown Rank, along N6, join R61 via Cradock, join N9 via Graaff-Reinet and Uniondale, join N12 to Geoge, along N2 via Mossel Bay and Somerset West to authorized Cape Town Rank and return.
- 7.1.1.2 Queenstown (Origin), Cape Town CBD (City of Cape Town) (Destination) ecbrcchd131(3100HT4209SS10046143)From authorized Queenstown Rank, along N6, join R61 via Cradock, join N9 to Aberdeen, along R61 to Beaufort West, along N1 via Laingsburg and Paarl to authorized Cape Town Rank and return.
- 7.1.1.2 Queenstown (Origin), Sterkspruit (Destination) ecbrcchd132(3100HT3100K110046144)From authorized Queenstown Rank, along N6 via Jamestown to Aliwal North, along R58, along R392 via Herschel to authorized Sterkspruit Rank and return
- 7.1.1.3 Queenstown (Origin), Welkom (Destination) ecbrcchd133(3100HT7100MF10046145)From authorized Queenstown Rank, along N6 via Aliwal North to Bloemfontein, along R30 via Theunissen to authorized Welkom Rank and return.
- 7.1.1.3 Queenstown (Origin), Johannesburg Other (Johannesburg South) (Destination) ecbrcchd134(3100HT12059J10046147)From authorized Queenstown Rank, along N6 via Aliwal North and Smithfield, join the N1 and bypass Bloemfontein, along N1 via Kroonstad and the Kroonval Toll Gate to authorized Johannesburg Rank and return.
- 1) AOECCHLB11076 2) NONDUMISO NGWANE 7110030763080) 172 ZONE 1, EKUPHUMLENI, WHITTLESEA, 5360 9 HEWU TAXI ASSOCIATION
- 4) not available New OL 5) 1 x 15 (Seating)

- 7.1.) Proposed List of Routes
- 7.1.1.) Minibus taxi-type service
- 7.1.1.1. Whittlesea/Sada (Origin), Cape Town CBD (City of Cape Town) (Destination) ecbrcchd019(3100MO4209SS10045997)From authorized Whittlesea Rank, along R67, join R61, along R61 via Cradock, join N9 to Aberdeen, along R61 to Beaufort West, along N1 via Laingsburg and Paarl to authorized Cape Town Rank and return.
- 7.1.1.2. Whittlesea/Sada (Origin), Cape Town CBD (City of Cape Town) (Destination) ecbrcchd018(3100MO4209SS10045996)From authorized Whittlesea Rank, along R67 via Fort Beaufort, join N2 via Grahamstown, Port Elizabeth, Mosselbay and Somerset West to authorized Cape Town Rank and return.
- 7.1.1.3. Whittlesea (Hewu) (Origin), Durban Taxi Rank (Destination) ecbrcchd0021(3001DS20018410201389)From Whittlesea Taxi Rank join R66 via Queenstown, join R392 via Dordrecht, Maclear, Tsolo, join R61 via Cofimvaba, Engcobo, Umtata, Tsomo, Ngqamakwe, Ndabakazi, join N2 via Butterworth, Idutywa, Tsolo, Qumbu, Mount Frere, Mount Ayliff, Kokstad, join R56 via Umzimkhulu, Harding, Port Shepstone, Umzinto, Ixopo, Amanzimtoti, Isipingo, Umlazi, via Richmnond, Pietermaritzburg to Durban and return either way on the same route.
- 7.1.1.4. Whittlesea (Hewu) (Origin), MESSINA TAXI RANK (Destination) ecbrcchd0022(3001DS5001CQ10201391)From Whittlesea Taxi Rank join R67 via Queenstown, join N6 via Jamestown, Aliwal North, Rouxville, Smithfield, Reddersburg, Bloemfontein, join N1 via Ventersburg, Kroonstad, or join R26 via Zastron, Wepener, join R702 via Dewetsdorp, or via Bramfort, Theunissen, join R30 via Virginia, Welkom, Odendaalsrus, Bothaville, Orkney, Stifontein, Klerksdorp, Ventersdorp, Rustenburg, or via Potchefstroom, Sasolburg, Sebokeng, Vanderbylpark, Lichtenburg, Swartruggens, or take R26 via Hobhouse, Ladybrand, Fickburg, Foriesburg, Bethlehem, Harrismith, Vrede, Standerton, Ermelo, take N17

via Batplas, Barberton, Bethal, Secunda, join R35 via Middelburg, Nelspruit, or join R26 via Hobhouse, Tweespruit, join R707 via Senekal, Petrustein, Helbron, Vereeniging, Meyerton, Alberton, Germiston, Boksburg, Benoni, Brakpan, Springs, Kempton Park, Tembisa, Sandton, Randburg, Krugersdorp, Roodepoort, Randfontein, Johannesburg, Soweto, Westonaria, Carletonville, Rustenburg, Marikana, Britz, Garankuwa, Mabopane, Themba, Wambath, Modimolle, Polokwane, to Musina and return either way on the same route.

- 7.1.1.5. Whittlesea/Sada (Origin), Mosselbay (Destination) ecbrcchd017(3100MO4100EE10045995)From authorized Whittlesea Rank, along R67 via Fort Beaufort, join N2 via Grahamstown, Port Elizabeth and George to authorized Mosselbay Rank and return.
- 7.1.1.6. Whittlesea/Sada (Origin), Port Elizabeth (Destination) ecbrcchd016(3100MO3100NP10045994)From authorized Whittlesea Rank, along R67 via Fort Beaufort, join N2 via Grahamstown to authorized Port Elizabeth Rank and return.
- 7.1.1.7. Whittlesea/Sada (Origin), Johannesburg Other (Johannesburg South) (Destination) ecbrcchd015(3100MO12059J10045993)From authorized Whittlesea Rank, along R67, join R61 to Queenstown, along N6 via Aliwal North and Smithfield, join the N1 and bypass Bloemfontein, along N1 via Kroonstad and the Kroonval Toll Gate to authorized Johannesburg Rank and return.
- 7.1.1.8. Whittlesea/Sada (Origin), King Williams Town (Destination) ecbrcchd014(3100MO31009P10045992)From authorized Whittlesea Rank, along R67 to Fort Beaufort, along R63 via Alice to authorized King Williams Town Rank and return.
- 7.1.1.9. Whittlesea (Hewu) (Origin), Cape Town Taxi Rank(Cape Town) (Destination) ecbrcchd0023(3001DS4000WB10201392)From Whittlesea Taxi Rank via Queenstown join R61 via Tarkastad, Cradock, join N9 via Graaff-Reinet, Aberdeen, turn right and join R61 via Beaufort West, join N1 via Laingsburg, Worcester, Wellington, Paarl, Durbanville, Milnerton, Kraaifontein, Kuilsriver, Stellenbosch, or via Fort Beaufort, Grahamstown, join N2 via Port Elizabeth, Humansdorp, Plettenbergbay, Knysna, Wilderness, George, Mosselbay, Riversdale, Heidelberg, Swellendam, join R318 via Montagu, Robertson, Ashton, Villersdorp, Caledon, join N2 via Cansbaai, Hermanus, Grabouw, Somerset West, Strand, Ceres, Wellington, Boland Areas, Khayelitsha, Nyanga, Phillipi, Langa, or join R397 via Molteno, Burgersdorp, Bethuli, join N1 via Richmond, Middleburg, join N10 via Hannover, join N1 via Richmond, De Aar, Beaufort West to Cape Town and return either way on the same route.
- 7.1.1.1 Whittlesea/Sada (Origin), King Williams Town (Destination) ecbrcchd013(3100MO31009P10045991)From authorized Whittlesea Rank, along R67, join R345 to Cathcart, along N6 to Stutterheim, along R346 to authorized King Williams Town Rank and return.
- 7.1.1.1 Whittlesea/Sada (Origin), Queenstown (Destination) ecbrcchd012(3100MO3100HT00045990)From authorized Whittlesea Rank, along R67, join R61 to authorized Queenstown Rank and return.
- 7.1.1.1 Whittlesea (Hewu) (Origin), Cape Town Taxi Rank(Cape Town) (Destination) ecbrcchd0012(3001DS4000WB10190052)From Whittlesea to Cape Town along R67 via Queenstown, Sterkstroom, Molteno, Burgesdorp, Venterstad, Colesburg, Middleburg Cape, or along R61 via Tarkastad, Cradock, Graaf-Reinet, Aberdeen, Willowmore, George, Oudtshoorn, Uniondale, Mosselbay, Riversdale, Stellenbosch, Strand or Beaufort West, Wocerster, Robertson, Paarl, Belville, Khayelitsha, Phillipi, Nyanga, Langa to Cape Town and return either way on the same routes
- 7.1.1.1 Whittlesea/Sada (Origin), Whittlesea/Sada (Destination) ecbrcchd011(3100MO3100MO00045989)From authorized Whittlesea Rank, along R67 to Lambo, McBride, Mkula, Kamastone, Didimana, Gonshini, Sada, Dyamala, Engojimi, Enbekweni, Qxton, Yonda, Zweledinga, Hakney, Muswa, Echibini and Eardley and return.
- 7.1.1.1 Whittlesea (Hewu) (Origin), Rustenburg Taxi Rank(Rustenburg) (Destination) ecbrcchd0011(3001DS6000YJ10190050)From Whittlesea taxi rank to Rustenburg taking R67 towards Queenstown, via
 Queenstion along N6 towards Jamestown, via Jamestown, Alwal North, Rouxville, along R28 towards Wepenaar, via
 Wepenaar, Houbhouse, Ladybrandt, Ficksburg, Clocolan, Bethelehem, Waden, Frede, Standerton, Bethalie, Emerlo,
 Caroline, Nelspruit, Middleberg, Secunda, Witbank, Polokwana or along N6 via Smithfield, Reddersburg, Bloemfontein,
 join N1 towards Kroonstad via Brandford, Theunesson, Virginia, Welkom, Bothaville, Oddendaalsrust, Klerksdorp,
 Johannesburg, Pretoria, Orkney, Ventersdorp, Debby to Rustenburg and return either way on the same routes
- 1) AOECCHLB11077 2) NONDUMISO NGWANE 7110030763080) 172 ZONE 1, EKUPHUMLENI, WHITTLESEA, 5360 HEWU TAXI ASSOCIATION

4) not available New OL 5) 1 x 15 (Seating)

- 7.1.) Proposed List of Routes
- 7.1.1.) Minibus taxi-type service
- 7.1.1.1. Whittlesea (Hewu) (Origin), Rustenburg Taxi Rank(Rustenburg) (Destination) ecbrcchd0011(3001DS6000YJ10190050)From Whittlesea taxi rank to Rustenburg taking R67 towards Queenstown, via Queenstion along N6 towards Jamestown, via Jamestown, Alwal North, Rouxville, along R28 towards Wepenaar, via

Wepenaar, Houbhouse, Ladybrandt, Ficksburg, Clocolan, Bethelehem, Waden, Frede, Standerton, Bethalie, Emerlo, Caroline, Nelspruit, Middleberg, Secunda, Witbank, Polokwana or along N6 via Smithfield, Reddersburg, Bloemfontein, join N1 towards Kroonstad via Brandford, Theunesson, Virginia, Welkom, Bothaville, Oddendaalsrust, Klerksdorp, Johannesburg, Pretoria, Orkney, Ventersdorp, Debby to Rustenburg and return either way on the same routes

- 7.1.1.2. Whittlesea (Hewu) (Origin), Cape Town Taxi Rank(Cape Town) (Destination) ecbrcchd0012(3001DS4000WB10190052)From Whittlesea to Cape Town along R67 via Queenstown, Sterkstroom, Molteno, Burgesdorp, Venterstad, Colesburg, Middleburg Cape, or along R61 via Tarkastad, Cradock, Graaf-Reinet, Aberdeen, Willowmore, George, Oudtshoorn, Uniondale, Mosselbay, Riversdale, Stellenbosch, Strand or Beaufort West, Wocerster, Robertson, Paarl, Belville, Khayelitsha, Phillipi, Nyanga, Langa to Cape Town and return either way on the same routes
- 7.1.1.3. Whittlesea/Sada (Origin), Whittlesea/Sada (Destination) ecbrcchd011(3100MO3100MO00045989)From authorized Whittlesea Rank, along R67 to Lambo, McBride, Mkula, Kamastone, Didimana, Gonshini, Sada, Dyamala, Engojimi, Enbekweni, Qxton, Yonda, Zweledinga, Hakney, Muswa, Echibini and Eardley and return.
- 7.1.1.4. Whittlesea/Sada (Origin), Queenstown (Destination) ecbrcchd012(3100MO3100HT00045990)From authorized Whittlesea Rank, along R67, join R61 to authorized Queenstown Rank and return.
- 7.1.1.5. Whittlesea/Sada (Origin), Johannesburg Other (Johannesburg South) (Destination) ecbrcchd015(3100MO12059J10045993)From authorized Whittlesea Rank, along R67, join R61 to Queenstown, along N6 via Aliwal North and Smithfield, join the N1 and bypass Bloemfontein, along N1 via Kroonstad and the Kroonval Toll Gate to authorized Johannesburg Rank and return.
- 7.1.1.6. Whittlesea/Sada (Origin), King Williams Town (Destination) ecbrcchd013(3100MO31009P10045991)From authorized Whittlesea Rank, along R67, join R345 to Cathcart, along N6 to Stutterheim, along R346 to authorized King Williams Town Rank and return.
- 7.1.1.7. Whittlesea/Sada (Origin), King Williams Town (Destination) ecbrcchd014(3100MO31009P10045992)From authorized Whittlesea Rank, along R67 to Fort Beaufort, along R63 via Alice to authorized King Williams Town Rank and return.
- 7.1.1.8. Whittlesea/Sada (Origin), Port Elizabeth (Destination) ecbrcchd016(3100MO3100NP10045994)From authorized Whittlesea Rank, along R67 via Fort Beaufort, join N2 via Grahamstown to authorized Port Elizabeth Rank and return.
- 7.1.1.9. Whittlesea/Sada (Origin), Cape Town CBD (City of Cape Town) (Destination) ecbrcchd019(3100MO4209SS10045997)From authorized Whittlesea Rank, along R67, join R61, along R61 via Cradock, join N9 to Aberdeen, along R61 to Beaufort West, along N1 via Laingsburg and Paarl to authorized Cape Town Rank and return.
- 7.1.1.1 Whittlesea (Hewu) (Origin), Durban Taxi Rank (Destination) ecbrcchd0021(3001DS20018410201389)From Whittlesea Taxi Rank join R66 via Queenstown, join R392 via Dordrecht, Maclear, Tsolo, join R61 via Cofimvaba, Engcobo, Umtata, Tsomo, Ngqamakwe, Ndabakazi, join N2 via Butterworth, Idutywa, Tsolo, Qumbu, Mount Frere, Mount Ayliff, Kokstad, join R56 via Umzimkhulu, Harding, Port Shepstone, Umzinto, Ixopo, Amanzimtoti, Isipingo, Umlazi, via Richmnond, Pietermaritzburg to Durban and return either way on the same route.
- 7.1.1.1 Whittlesea (Hewu) (Origin), Cape Town Taxi Rank(Cape Town) (Destination) ecbrcchd0023(3001DS4000WB10201392)From Whittlesea Taxi Rank via Queenstown join R61 via Tarkastad, Cradock,
 join N9 via Graaff-Reinet, Aberdeen, turn right and join R61 via Beaufort West, join N1 via Laingsburg, Worcester,
 Wellington, Paarl, Durbanville, Milnerton, Kraaifontein, Kuilsriver, Stellenbosch, or via Fort Beaufort, Grahamstown, join
 N2 via Port Elizabeth, Humansdorp, Plettenbergbay, Knysna, Wilderness, George, Mosselbay, Riversdale, Heidelberg,
 Swellendam, join R318 via Montagu, Robertson, Ashton, Villersdorp, Caledon, join N2 via Cansbaai, Hermanus,
 Grabouw, Somerset West, Strand, Ceres, Wellington, Boland Areas, Khayelitsha, Nyanga, Phillipi, Langa, or join R397
 via Molteno, Burgersdorp, Bethuli, join N1 via Richmond, Middleburg, join N10 via Hannover, join N1 via Richmond, De
 Aar, Beaufort West to Cape Town and return either way on the same route.
- 7.1.1.1 Whittlesea/Sada (Origin), Mosselbay (Destination) ecbrcchd017(3100MO4100EE10045995)From authorized Whittlesea Rank, along R67 via Fort Beaufort, join N2 via Grahamstown, Port Elizabeth and George to authorized Mosselbay Rank and return.
- 7.1.1.1 Whittlesea (Hewu) (Origin), MESSINA TAXI RANK (Destination) ecbrcchd0022(3001DS5001CQ10201391)From Whittlesea Taxi Rank join R67 via Queenstown, join N6 via Jamestown, Aliwal North, Rouxville, Smithfield, Reddersburg, Bloemfontein, join N1 via Ventersburg, Kroonstad, or join R26 via Zastron, Wepener, join R702 via Dewetsdorp, or via Bramfort, Theunissen, join R30 via Virginia, Welkom, Odendaalsrus, Bothaville, Orkney, Stifontein, Klerksdorp, Ventersdorp, Rustenburg, or via Potchefstroom, Sasolburg, Sebokeng, Vanderbylpark, Lichtenburg, Swartruggens, or take R26 via Hobhouse, Ladybrand, Fickburg, Foriesburg, Bethlehem, Harrismith, Vrede, Standerton, Ermelo, take N17 via Batplas, Barberton, Bethal, Secunda, join R35 via Middelburg, Nelspruit, or join R26 via Hobhouse, Tweespruit, join R707 via Senekal, Petrustein, Helbron, Vereeniging, Meyerton, Alberton, Germiston, Boksburg, Benoni, Brakpan, Springs, Kempton Park, Tembisa, Sandton, Randburg, Krugersdorp, Roodepoort, Randfontein, Johannesburg, Soweto, Westonaria, Carletonville, Rustenburg, Marikana, Britz, Garankuwa, Mabopane, Themba, Wambath, Modimolle,

Polokwane, to Musina and return either way on the same route.

7.1.1.1 Whittlesea/Sada (Origin), Cape Town CBD (City of Cape Town) (Destination) - ecbrcchd018(3100MO4209SS10045996)From authorized Whittlesea Rank, along R67 via Fort Beaufort, join N2 via Grahamstown, Port Elizabeth, Mosselbay and Somerset West to authorized Cape Town Rank and return.

1) AOECCHLB11079 2) FEZEKA, VIRGINIA SIBOZO 5012050837087

3) BOX 98 KWATSHATSHU A/A, LADY FRERE, LADY FRERE, 5410 Lady Frere Taxi Association

4) not available New OL

5) 1 x 21 (Seating)

6)

- 7.1.) Proposed List of Routes
- 7.1.1.) Minibus taxi-type service
- 7.1.1.1. Lady Frere (Origin), Welkom (Destination) ecbrcchd062(3100BC7100MF10046040)From authorized Lady Frere Rank, along R396 to Elliot, along R58 via Barkley East to Aliwal North, along N6 to Bloemfontein, along R30 via Theunissen to authorized Welkom Rank and return.
- 7.1.1.2. Lady Frere (Origin), Johannesburg Other (Johannesburg South) (Destination) ecbrcchd063(3100BC12059J10046041)From authorized Lady Frere Rank, along R396 to Elliot, along R58 via Barkley East to Aliwal North, along N6, join N1 bypassing Bloemfontein via Kroonstad and Vanderbijlpark to authorized Johannesburg Rank and return.
- 7.1.1.3. Lady Frere (Origin), Johannesburg Other (Johannesburg South) (Destination) ecbrcchd064(3100BC12059J10046042)From authorized Lady Frere Rank, along R396 to Elliot, along R58 via Barkley East to Aliwal North, along N6 to Bloemfontein, along R30 via Theunissen and Orkney to Klerksdorp, along N12 via Potchefstroom to authorized Johannesburg Rank and return.
- 7.1.1.4. Lady Frere (Origin), Durban Metro (Destination) ecbrcchd065(3100BC21004R10046043)From authorized Lady Frere Rank, along unmarked gravel road, along R61 via Cofimvaba to Umtata, along N2 via Port Shepstone to authorized Durban Rank and return.
- 7.1.1.5. Lady Frere (Origin), Musina Rural (Destination) ecbrcchd0650(3100BC5100EP10199027)From Lady Frere Taxi Rank join R396 via Queenstown, join N6 via Jamestown, Aliwal North, Rouxville, Smithfield, Reddersburg, Bloemfontein, or join N8 via Kimberley, join N1 via Ventersburg, Kroonstad, or join R26 via Zastron, Wepener, join R702 vis Dewetsdorp, or join R26 via Hobhouse, Tweespruit, join R707 via Senekal, Petrustein, Helbron, Vereeniging, Meyerton, Alberton, Germiston, Boksburg, Benoni, Brakpan, Springs, Kempton Park, Tembisa, Sandton, Randburg, Krugersdorp, Randfontein, Johannesburg, Soweto, Westonaria, Carletonville, Rustenburg, or join R30 via Virginia, Welkom, Odendaalrus, Bothaville, Orkney, Stilfontein, Kleksdorp, Potchestroom, Sasolburg, Sebokeng, Vandebilpark, Lichtenburg, Swartruggens, Pretoria, or join R26 via Hobhouse, Lady Brand, Ficksburg, Fourisburg, Bethlehem, Harrismith, Vrede, Standerton, Ermelo, join N17 via Bethal, Secunda, Middelburg, join N4 via Komatipoort, or join R392 via Dordrecht, Indwe, Cala, join R56 via Elliot, Ugie, Maclear, Mount Fletcher, Matatiele, Kokstad, or join R61 via Cofimvaba, Engcobo, or join R409 via Tsomo, join N2 via Butterworth, Idutywa, Umtata, Tsolo, Qumbu, Kokstad, join R56 via Umzimkulu, Harding, Port Shepstone, Richmond, Durban, Richards Bay, Howick, Escourt, Ladysmith, or via Marikana, Britz, Garankuwa, Mabopane, Themba, Warmbath, Madimolle, Polokwane, Mokopane to Musina and return either way
- 7.1.1.6. Lady Frere AA (Lady Frere) (Origin), Lady Frere Taxi Rank (Destination) ecbrcchd0652(3201IO30014K00199035)From Percy, Trust, Hala No. 1 Hala No. 2 or join Secondary Road towards Indwe or unmarked gravel road via Maqashu, Ezingqolweni, Lower Ndonga, Seplan, Lubisi, Askeaton, or from Ngcuka, Ngqoko, Bengu, Lanti, Mbinzana, Luqolo, Rwantsana, Tshatshu, Nkolonga, Sikhwanqeni, Nqiningana, Bolotwa, Mpotulo, Xonxa, Kundulu, Gqebenya, Matyantya, Macibini, Mckaysnek, Dubeni, Mtsheko, or from Cacadu, Mount Arthur, Makapusi, Jojweni, Vaalbank, Zingquthu, Swartwater, Qoqodala, Tsembeyi, Buffeldorrens, Mgqukhwebe, Bankies, Mhlanga, Macubeni, Guba, Maqubela, Greyspan, Cumakala, Ngqanda to Lady Frere and return either way.
- 7.1.1.7. Lady Frere Taxi Rank (Origin), Cape Town Taxi Rank(Cape Town) (Destination) ecbrcchd0651(30014K4000WB10199034)From Lady Frere Taxi Rank join R396 via Queenstown, join R61 via Tarkastad, Cradock, join N9 via GraafF-Reinet, Aberdeen, or join N6 via Cartcath, Stuttereim, King William's Town, Bisho, East London, join R72 via Port Alfred, Alexandria, or join R61 via Beafort West, join N1 via Lainsburg, Worcester, Wellington, Paarl, Durbanville, Bellville, Milnerton, Kraalfontein, Kuilsriver, Stellenbosch, or join R67 via Whittlesea, Fort Beaufort, Grahamstown, join N2 via Port Elizabeth, Humansdorp, Plettenberg Bay, Knysna, Wilderness, George, Mosselbay, Riversdale, Heidelberg, Swellendam, join R60 via Montagu, or join R318 via Ashton, Villiersdorp, join N2 via Caledon, Cansbaai, Hermanus, Grabouw, Somerset West, Strand, or join R397 via Molteno, Burgersdorp, Bethulie, join R56 via Stynsburg, Middelburg, Hanover, De Aar, Britstown, Upington, Springbok, Malmersbury, Houtbay, Simonstown, or join N9 via Arbedeen, Willowmore, Uniondale, join N12 via Oudshoorn, join R62 via Ladysmith or via Ceres, Wellington, Boland Areas, Khayelitsha, Nyanga, Phillipi, Langa to Cape Town and return either way.
- 7.1.1.8. Lady Frere (Origin), Askeaton (Emalahleni Rural) (Destination) ecbrcchd046(3100BC320AGP00046024)From authorized Lady Frere Rank, along R396 to Mkapusi, Driver's Drift and Askeaton and return.

- 7.1.1.9. Lady Frere (Origin), Bolotwa (Destination) ecbrcchd047(3100BC3100NY10046025)From authorized Lady Frere Rank, along R396, join unmarked gravel road to Bolotwa and return.
- 7.1.1.1 Lady Frere (Origin), Indwe (Destination) ecbrcchd048(3100BC31008I00046026)From authorized Lady Frere Rank, along R396, join secondary road to Indwe Rank and return.
- 7.1.1.1 Lady Frere (Origin), Cofimvaba (Destination) ecbrcchd049(3100BC31003910046027)From authorized Lady Frere Rank, along R396, join unmarked gravel road, join R61 to Cofimvaba Rank and return.
- 7.1.1.1 Lady Frere (Origin), Queenstown (Destination) ecbrcchd050(3100BC3100HT10046028)From authorized Lady Frere Rank, along R396 to authorized Queenstown Rank and return.
- 7.1.1.1 Lady Frere (Origin), King Williams Town (Destination) ecbrcchd051(3100BC31009P10046029)From authorized Lady Frere Rank, along R396 to Queenstown, along N6 to Stutterheim, along R346 to authorized King Williams Town Rank and return.
- 7.1.1.1 Lady Frere (Origin), East London (Destination) ecbrcchd052(3100BC31004U10046030)From authorized Lady Frere Rank, along R396 to Queenstown, along N6, join Northeast Expressway to authorized East London Rank and return.
- 7.1.1.1 Lady Frere (Origin), Cala (Destination) ecbrcchd053(3100BC31002G10046031)From authorized Lady Frere Rank, along R396 to Cala Rank and return.
- 7.1.1.1 Lady Frere (Origin), Umtata (Destination) ecbrcchd054(3100BC3100LI10046032)From authorized Lady Frere Rank, along R396, join unmarked gravel road to R61 via Cofimvaba to authorized Umtata Rank and return.
- 7.1.1.1 Lady Frere (Origin), Sterkspruit (Destination) ecbrcchd055(3100BC3100K110046033)From authorized Lady Frere Rank, along R396 to Elliot, along R58 via Barkly East, join R392 to authorized Sterkspruit Rank and return.
- 7.1.1.1 Lady Frere (Origin), Port Elizabeth (Destination) ecbrcchd056(3100BC3100NP10046034)From authorized Lady Frere Rank, along R396 to Queenstown, along N6 via Stutterheim, join R346 to King Williams Town, along N2 via Grahamstown to authorized Port Elizabeth Rank and return.
- 7.1.1.1 Lady Frere (Origin), George (Destination) ecbrcchd057(3100BC41006410046035)From authorized Lady Frere Rank, along R396 to Queenstown, along N6 via Stutterheim, join R346 to King Williams Town, along N2 via Grahamstown, Port Elizabeth and Knysna to authorized George Rank and return.
- 7.1.1.2 Lady Frere (Origin), Mosselbay (Destination) ecbrcchd058(3100BC4100EE10046036)From authorized Lady Frere Rank, along R396 to Queenstown, along N6 via Stutterheim, join R346 to King Williams Town, along N2 via Port Elizabeth and George to authorized Mosselbay Rank and return.
- 7.1.1.2 Lady Frere (Origin), Paarl (Destination) ecbrcchd059(3100BC4100GH10046037)From authorized Lady Frere Rank, along R396 to Queenstown, along R61 via Cradock, join N9 to Aberdeen, along R61 to Beaufort West, along N1 via Laingsburg to authorized Paarl Rank and return.
- 7.1.1.2 Lady Frere (Origin), Cape Town CBD (City of Cape Town) (Destination) ecbrcchd060(3100BC4209SS10046038)From authorized Lady Frere Rank, along R396 to Queenstown, along N6 via Stutterheim, join R346 to King Williams Town, along N2 via Port Elizabeth, Mosselbay and Somerset West to authorized Cape Town Rank and return.
- 7.1.1.2 Lady Frere (Origin), Cape Town CBD (City of Cape Town) (Destination) ecbrcchd061(3100BC4209SS10046039)From authorized Lady Frere Rank, along R396 to Queenstown, along R61 via Cradock, join N9 to Aberdeen, along R61 to Beaufort West, along N1 via Laingsburg and Paarl to authorized Cape Town Rank and return.
- 1) AOECCHLB11079 2) Nkosinathi S Nondlazi 7009225783087 3) P.O.Box 8, Ezibeleni, Queenstown, 5320 QUEENSTOWN UNCEDO TAXI ASSOCIATION

4) not available New OL 5) 1 x 15 (Seating)

- 7.1.) Proposed List of Routes
- 7.1.1.) Minibus taxi-type service
- 7.1.1.1. Queenstown (Origin), Johannesburg Other (Johannesburg South) (Destination) ecbrcchd134(3100HT12059J10046147)From authorized Queenstown Rank, along N6 via Aliwal North and Smithfield, join the N1 and bypass Bloemfontein, along N1 via Kroonstad and the Kroonval Toll Gate to authorized Johannesburg Rank and return.
- 7.1.1.2. Queenstown (Origin), Welkom (Destination) ecbrcchd133(3100HT7100MF10046145)From authorized Queenstown

- Rank, along N6 via Aliwal North to Bloemfontein, along R30 via Theunissen to authorized Welkom Rank and return.
- 7.1.1.3. Queenstown (Origin), Sterkspruit (Destination) ecbrcchd132(3100HT3100K110046144)From authorized Queenstown Rank, along N6 via Jamestown to Aliwal North, along R58, along R392 via Herschel to authorized Sterkspruit Rank and return.
- 7.1.1.4. Queenstown (Origin), Cape Town CBD (City of Cape Town) (Destination) ecbrcchd130(3100HT4209SS10046142)From authorized Queenstown Rank, along N6, join R61 via Cradock, join N9 via Graaff-Reinet and Uniondale, join N12 to Geoge, along N2 via Mossel Bay and Somerset West to authorized Cape Town Rank and return.
- 7.1.1.5. Queenstown (Origin), Mosselbay (Destination) ecbrcchd128(3100HT4100EE10046140)From authorized Queenstown Rank, along N6, along R61 via Cradock, join N9, along N9 via Graaff Reinet and Uniondale, join N12, along N12 to George, along N2 to authorized Mosselbay Rank and return.
- 7.1.1.6. Queenstown (Origin), Cape Town CBD (City of Cape Town) (Destination) ecbrcchd131(3100HT4209SS10046143)From authorized Queenstown Rank, along N6, join R61 via Cradock, join N9 to Aberdeen, along R61 to Beaufort West, along N1 via Laingsburg and Paarl to authorized Cape Town Rank and return.
- 7.1.1.7. Queenstown (Origin), Umtata (Destination) ecbrcchd136(3100HT3100L110046149)From authorized Queenstown Rank, along N6, along R61, join Tsomo Raod via Nqamakwe to Ndabakazi junction, join N2, join Tsomo Raod via Nqamakwe to Ndabakazi junction, join N2 via Butterworth to authorized Umtata Rank and return.
- 7.1.1.8. Queenstown (Origin), Durban CBD (Durban Metro) (Destination) ecbrcchd138(3100HT2206LS10046151)From authorized Queenstown Rank, along N6, along R61 via Cofimvaba to Umtata, along N2 via Qumbu and Mount Frere, bypassing Kokstad, along R56 via Umzimkulu and Pietermaritzburg, along N3 to authorized Durban Rank and return.
- 7.1.1.9. Queenstown (Origin), Johannesburg Other (Johannesburg South) (Destination) ecbrcchd135(3100HT12059J10046148)From authorized Queenstown Rank, along N6 via Aliwal North to Bloemfontein, along R30 via Theunissen and Orkney to Klerksdorp, along N12 via Potchefstroom to authorized Johannesburg Rank and return.
- 7.1.1.1 Queenstown (Origin), Umtata (Destination) ecbrcchd137(3100HT3100LI10046150)From authorized Queenstown Rank, along N6, along R61 via Cofimvaba and Engcobo to authorized Umtata Rank and return.
- 7.1.1.1 Queenstown (Origin), Thornhill (Tsolwana Rural) (Destination) ecbrcchd110(3100HT3200IJ10046121)From authorized Queenstown Rank, along R61 to Thornhill Rank and return.
- 7.1.1.1 Queenstown (Origin), Ilinge (Queenstown) (Destination) ecbrcchd109(3100HT320AGM00046120)From authorized Queenstown rank, along N6 to Lessyton, Ezibeleni and Ilinge and return.
- 7.1.1.1 Queenstown (Origin), Cofimvaba (Destination) ecbrcchd112(3100HT31003910046123)From authorized Queenstown Rank, along N6, join R61 to Cofimvaba Rank and return.
- 7.1.1.1 Queenstown (Origin), Whittlesea/Sada (Destination) ecbrcchd111(3100HT3100MO00046122)From authorized Queenstown Rank, along N6, join R67 to authorized Whittlesea Rank and return.
- 7.1.1.1 Queenstown (Origin), George (Destination) ecbrcchd126(3100HT41006410046137)From authorized Queenstown Rank, along N6, along R61 via Cradock, join N9, along N9 via Graaff Reinet and Uniondale, join N12, along N12 to authorized George Rank and return.
- 7.1.1.1 Queenstown (Origin), Cape Town CBD (City of Cape Town) (Destination) ecbrcchd129(3100HT4209SS10046141)From authorized Queenstown Rank, along N6, join R61, join R67 via Whittlesea, join N2 via Grahamstown and Somerset West to authorized Cape Town Rank and return.
- 7.1.1.1 Queenstown (Origin), Mosselbay (Destination) ecbrcchd127(3100HT4100EE10046139)From authorized Queenstown Rank, along N6 to R61, along R61 to R67, along R67 via Whittlesea, join N2 via Grahamstown, Port Elizabeth and George to authorized Mosselbay Rank and return.
- 7.1.1.1 Queenstown (Origin), Steynsburg (Destination) ecbrcchd122(3100HT3100K310046133)From authorized Queenstown Rank, along N6, join R56 via Molteno to authorized Steynsburg Rank and return.
- 7.1.1.1 Queenstown (Origin), Port Elizabeth (Destination) ecbrcchd124(3100HT3100NP10046135)From authorized Queenstown Rank, along N6 to R61, along R61 to R67, along R67 via Whittlesea, join N2 via Grahamstown to authorized Port Elizabeth Rank and return.
- 7.1.1.2 Queenstown (Origin), George (Destination) ecbrcchd125(3100HT41006410046136)From authorized Queenstown Rank, along N6 to R61, along R61 to R67, along R67 via Whittlesea, join N2 via Grahamstown, Port Elizabeth and Knysna to authorized George Rank and return.

- 7.1.1.2 Queenstown (Origin), Burgersdorp (Destination) ecbrcchd123(3100HT31002C10046134)From authorized Queenstown Rank, along N6, join R56 to Molteno, along R397 to authorized Burgersdorp Rank and return.
- 7.1.1.2 Queenstown (Origin), Dordrecht (Destination) ecbrcchd120(3100HT31004H10046131)From authorized Queenstown Rank, along R392 to authorized Dordrecht Rank and return.
- 7.1.1.2 Queenstown (Origin), East London (Destination) ecbrcchd118(3100HT31004U10046129)From authorized Queenstown Rank, along N6 via Stutterheim, join Northeast Expressway, along Fitzpatrick Road to authorized East London Rank and return.
- 7.1.1.2 Queenstown (Origin), Mdantsane (East London) (Destination) ecbrcchd117(3100HT3204IW10046128)From authorized Queenstown Rank, along N6 to Stutterheim, join R346 to King Williams Town, along N2 to authorized Mdantsane Rank and return.
- 7.1.1.2 Queenstown (Origin), Sterkstroom (Destination) ecbrcchd121(3100HT3100K210046132)From authorized Queenstown Rank, along N6, join R56 to authorized Sterkstroom Rank and return.
- 7.1.1.2 Queenstown (Origin), Lady Frere (Destination) ecbrcchd119(3100HT3100BC10046130)From authorized Queenstown Rank, along N6, join R396 to authorized Lady Frere Rank and return.
- 7.1.1.2 Queenstown (Origin), King Williams Town (Destination) ecbrcchd116(3100HT31009P10046127)From authorized Queenstown Rank, along N6 to Stutterheim, join R346 to authorized King Williams Town Rank and return.
- 7.1.1.2 Queenstown (Origin), Cradock (Destination) ecbrcchd115(3100HT31003H10046126)From authorized Queenstown Rank, along R61 via Tarkastad to Cradock and return.
- 7.1.1.2 Queenstown (Origin), Tarkastad (Destination) ecbrcchd114(3100HT3100KJ10046125)From authorized Queenstown Rank, along R61 to Tarkastad and return.
- 7.1.1.3 Queenstown (Origin), Butterworth (Destination) ecbrcchd113(3100HT31002F10046124)From authorized Queenstown Rank, along N6, along R61, join Tsomo Raod via Nqamakwe to Ndabakazi junction, join N2 to authorized Butterworth Rank and return.
- 7.1.1.3 Queenstown (Origin), Queenstown (Destination) ecbrcchd108(3100HT3100HT00046119)From authorized Queenstown Rank, along Victoria Road to Mlungisi and return.

1) AOECCHLB11080 2) TZ MZINZI 5908185914081

0 4) not available

New OL

3) P.O. BOX 334, ENGCOBO, ENGCOBO, 5050 Engcobo Bus Association

5) 1 x 21 (Seating)

6)

- 7.1.) Proposed List of Routes
- 7.1.1.) Bus-type-service
- 7.1.1.1. Engcobo (Origin), Johannesburg Other (Johannesburg South) (Destination) ecbrcchdbus014(31005D12059J10136377)The conveyence of bus passengers and their personal effects from Engcobo join Join R61 to Indwe, Dordrecht, Jamestown, Aliwal North along N6 to Smithfield, Bloemfontein, Kroonstad, to Johannesburg park station to Pola park bus rank.
- 7.1.1.2. Engcobo (Origin), Vredenburg (West Coast Peninsula) (Destination) ecbrcchdbus016(31005D4200IR10140142)Persons and their personal effects on a particular bus route from Engcobo along R61 to Cofimvaba, join N6 to Queentown joining R61 via Cradock, join N9 via Graff-Reinett to Aberdeen, join R61 to Beaufort West, join N1 via Laingsburg, Toise River, De Doorns, Worcester, Paarl, Cape Town, Velddrift to Vredenburg bus rank and return along the same route in the opposite direction.
- 7.1.1.3. Engcobo (Origin), Philippi (City of Cape Town) (Destination) ecbrcchdbus003(31005D4209J210133745)Persons and their personal effects on a particular bus route from Engcobo along R61 to Cofimvaba, join N6 to Queentown joining R61 via Cradock, join N9 via Graff-Reinett to Aberdeen, join R61 to Beaufort West, join N1 via Laingsburg towards Paarl, join R300 to Stock Road to Joe Gqabi Bus rank and return along the same route in the opposite direction.
- 7.1.1.4. Engcobo (Origin), Johannesburg Other (Johannesburg South) (Destination) ecbrcchdbus005(31005D12059J10136005)The conveyence of bus passengers and their personal effects Engcobo join
 Join R61 to Indwe, Dordrecht, Jamestown, Aliwal North along N1 to Smithfield, Rouxville, Reddersburg, Dewetsdorp
 straight to Bloemfontein, Kroonstad, Vereeninging, Baragwanath, Johannesburg to Natalspruit
- 1) AOECCHLB11080 2) ZAMELEKHAYA LOQO 67071157040863) P.O. BOX 266, ENGCOBO, ENGCOBO, 5050 Engcobo

1 Bus Association
4) not available New OL 5) 1 x 21 (Seating)

6) Gazette Number: CHRIS HANI (20 Oct 2015)

- 7.1.) Proposed List of Routes
- 7.1.1.) Bus-type-service
- 7.1.1.1. Engcobo (Origin), Philippi (City of Cape Town) (Destination) ecbrcchdbus003(31005D4209J210133745)Persons and their personal effects on a particular bus route from Engcobo along R61 to Cofimvaba, join N6 to Queentown joining R61 via Cradock, join N9 via Graff-Reinett to Aberdeen, join R61 to Beaufort West, join N1 via Laingsburg towards Paarl, join R300 to Stock Road to Joe Gqabi Bus rank and return along the same route in the opposite direction.
- 7.1.1.2. Engcobo (Origin), Johannesburg Other (Johannesburg South) (Destination) ecbrcchdbus005(31005D12059J10136005)The conveyence of bus passengers and their personal effects Engcobo join Join R61 to Indwe, Dordrecht, Jamestown, Aliwal North along N1 to Smithfield, Rouxville, Reddersburg, Dewetsdorp straight to Bloemfontein, Kroonstad, Vereeninging, Baragwanath, Johannesburg to Natalspruit
- 7.1.1.3. Engcobo (Origin), Johannesburg Other (Johannesburg South) (Destination) ecbrcchdbus014(31005D12059J10136377)The conveyence of bus passengers and their personal effects from Engcobo
 join Join R61 to Indwe, Dordrecht, Jamestown, Aliwal North along N6 to Smithfield, Bloemfontein, Kroonstad, to
 Johannesburg park station to Pola park bus rank.
- 7.1.1.4. Engcobo (Origin), Vredenburg (West Coast Peninsula) (Destination) ecbrcchdbus016(31005D4200IR10140142)Persons and their personal effects on a particular bus route from Engcobo along R61 to Cofimvaba, join N6 to Queentown joining R61 via Cradock, join N9 via Graff-Reinett to Aberdeen, join R61 to Beaufort West, join N1 via Laingsburg, Toise River, De Doorns, Worcester, Paarl, Cape Town, Velddrift to Vredenburg bus rank and return along the same route in the opposite direction.

1) AOECCHLB11096 2) C N Bomvana 5909270926089

 PO Box 83, Indwe, Chris Hani, 5445 Lady Frere Taxi Association

4) not available New OL

5) 1 x 15 (Seating)

6)

- 7.1.) Proposed List of Routes
- 7.1.1.) Minibus taxi-type service
- 7.1.1.1. Lady Frere (Origin), Cape Town CBD (City of Cape Town) (Destination) ecbrcchd060(3100BC4209SS10046038)From authorized Lady Frere Rank, along R396 to Queenstown, along N6 via Stutterheim, join R346 to King Williams Town, along N2 via Port Elizabeth, Mosselbay and Somerset West to authorized Cape Town Rank and return.
- 7.1.1.2. Lady Frere (Origin), Cape Town CBD (City of Cape Town) (Destination) ecbrcchd061(3100BC4209SS10046039)From authorized Lady Frere Rank, along R396 to Queenstown, along R61 via Cradock, join N9 to Aberdeen, along R61 to Beaufort West, along N1 via Laingsburg and Paarl to authorized Cape Town Rank and return.
- 7.1.1.3. Lady Frere (Origin), Mosselbay (Destination) ecbrcchd058(3100BC4100EE10046036)From authorized Lady Frere Rank, along R396 to Queenstown, along N6 via Stutterheim, join R346 to King Williams Town, along N2 via Port Elizabeth and George to authorized Mosselbay Rank and return.
- 7.1.1.4. Lady Frere (Origin), Paarl (Destination) ecbrcchd059(3100BC4100GH10046037)From authorized Lady Frere Rank, along R396 to Queenstown, along R61 via Cradock, join N9 to Aberdeen, along R61 to Beaufort West, along N1 via Laingsburg to authorized Paarl Rank and return.
- 7.1.1.5. Lady Frere (Origin), Port Elizabeth (Destination) ecbrcchd056(3100BC3100NP10046034)From authorized Lady Frere Rank, along R396 to Queenstown, along N6 via Stutterheim, join R346 to King Williams Town, along N2 via Grahamstown to authorized Port Elizabeth Rank and return.
- 7.1.1.6. Lady Frere (Origin), George (Destination) ecbrcchd057(3100BC41006410046035)From authorized Lady Frere Rank, along R396 to Queenstown, along N6 via Stutterheim, join R346 to King Williams Town, along N2 via Grahamstown, Port Elizabeth and Knysna to authorized George Rank and return.
- 7.1.1.7. Lady Frere (Origin), Umtata (Destination) ecbrcchd054(3100BC3100LI10046032)From authorized Lady Frere Rank, along R396, join unmarked gravel road to R61 via Cofimvaba to authorized Umtata Rank and return.
- 7.1.1.8. Lady Frere (Origin), Sterkspruit (Destination) ecbrcchd055(3100BC3100K110046033)From authorized Lady Frere Rank, along R396 to Elliot, along R58 via Barkly East, join R392 to authorized Sterkspruit Rank and return.
- 7.1.1.9. Lady Frere (Origin), East London (Destination) ecbrcchd052(3100BC31004U10046030)From authorized Lady Frere

Rank, along R396 to Queenstown, along N6, join Northeast Expressway to authorized East London Rank and return.

- 7.1.1.1 Lady Frere (Origin), Cala (Destination) ecbrcchd053(3100BC31002G10046031)From authorized Lady Frere Rank, along R396 to Cala Rank and return.
- 7.1.1.1 Lady Frere (Origin), Queenstown (Destination) ecbrcchd050(3100BC3100HT10046028)From authorized Lady Frere Rank, along R396 to authorized Queenstown Rank and return.
- 7.1.1.1 Lady Frere (Origin), King Williams Town (Destination) ecbrcchd051(3100BC31009P10046029)From authorized Lady Frere Rank, along R396 to Queenstown, along N6 to Stutterheim, along R346 to authorized King Williams Town Rank and return.
- 7.1.1.1 Lady Frere (Origin), Indwe (Destination) ecbrcchd048(3100BC31008I00046026)From authorized Lady Frere Rank, along R396, join secondary road to Indwe Rank and return.
- 7.1.1.1 Lady Frere (Origin), Cofimvaba (Destination) ecbrcchd049(3100BC31003910046027)From authorized Lady Frere Rank, along R396, join unmarked gravel road, join R61 to Cofimvaba Rank and return.
- 7.1.1.1 Lady Frere (Origin), Askeaton (Emalahleni Rural) (Destination) ecbrcchd046(3100BC320AGP00046024)From authorized Lady Frere Rank, along R396 to Mkapusi, Driver's Drift and Askeaton and return.
- 7.1.1.1 Lady Frere (Origin), Bolotwa (Destination) ecbrcchd047(3100BC3100NY10046025)From authorized Lady Frere Rank, along R396, join unmarked gravel road to Bolotwa and return.
- 7.1.1.1 Lady Frere AA (Lady Frere) (Origin), Lady Frere Taxi Rank (Destination) ecbrcchd0652(3201IO30014K00199035)From Percy, Trust, Hala No. 1 Hala No. 2 or join Secondary Road towards Indwe or unmarked gravel road via Maqashu, Ezingqolweni, Lower Ndonga, Seplan, Lubisi, Askeaton, or from Ngcuka, Ngqoko, Bengu, Lanti, Mbinzana, Luqolo, Rwantsana, Tshatshu, Nkolonga, Sikhwanqeni, Nqiningana, Bolotwa, Mpotulo, Xonxa, Kundulu, Gqebenya, Matyantya, Macibini, Mckaysnek, Dubeni, Mtsheko, or from Cacadu, Mount Arthur, Makapusi, Jojweni, Vaalbank, Zingquthu, Swartwater, Qoqodala, Tsembeyi, Buffeldorrens, Mgqukhwebe, Bankies, Mhlanga, Macubeni, Guba, Maqubela, Greyspan, Cumakala, Ngqanda to Lady Frere and return either way.
- 7.1.1.1 Lady Frere (Origin), Musina Rural (Destination) ecbrcchd0650(3100BC5100EP10199027)From Lady Frere Taxi Rank join R396 via Queenstown, join N6 via Jamestown, Aliwal North, Rouxville, Smithfield, Reddersburg, Bloemfontein, or join N8 via Kimberley, join N1 via Ventersburg, Kroonstad, or join R26 via Zastron, Wepener, join R702 vis Dewetsdorp, or join R26 via Hobhouse, Tweespruit, join R707 via Senekal, Petrustein, Helbron, Vereeniging, Meyerton, Alberton, Germiston, Boksburg, Benoni, Brakpan, Springs, Kempton Park, Tembisa, Sandton, Randburg, Krugersdorp, Randfontein, Johannesburg, Soweto, Westonaria, Carletonville, Rustenburg, or join R30 via Virginia, Welkom, Odendaalrus, Bothaville, Orkney, Stilfontein, Kleksdorp, Potchestroom, Sasolburg, Sebokeng, Vandebilpark, Lichtenburg, Swartruggens, Pretoria, or join R26 via Hobhouse, Lady Brand, Ficksburg, Fourisburg, Bethlehem, Harrismith, Vrede, Standerton, Ermelo, join N17 via Bethal, Secunda, Middelburg, join N4 via Komatipoort, or join R392 via Dordrecht, Indwe, Cala, join R56 via Elliot, Ugie, Maclear, Mount Fletcher, Matatiele, Kokstad, or join R61 via Cofimvaba, Engcobo, or join R409 via Tsomo, join N2 via Butterworth, Idutywa, Umtata, Tsolo, Qumbu, Kokstad, join R56 via Umzimkulu, Harding, Port Shepstone, Richmond, Durban, Richards Bay, Howick, Escourt, Ladysmith, or via Marikana, Britz, Garankuwa, Mabopane, Themba, Warmbath, Madimolle, Polokwane, Mokopane to Musina and return either way
- 7.1.1.1 Lady Frere Taxi Rank (Origin), Cape Town Taxi Rank(Cape Town) (Destination) ecbrcchd0651(30014K4000WB10199034)From Lady Frere Taxi Rank join R396 via Queenstown, join R61 via Tarkastad, Cradock, join N9 via GraafF-Reinet, Aberdeen, or join N6 via Cartcath, Stuttereim, King William's Town, Bisho, East London, join R72 via Port Alfred, Alexandria, or join R61 via Beafort West, join N1 via Lainsburg, Worcester, Wellington, Paarl, Durbanville, Bellville, Milnerton, Kraaifontein, Kuilsriver, Stellenbosch, or join R67 via Whittlesea, Fort Beaufort, Grahamstown, join N2 via Port Elizabeth, Humansdorp, Plettenberg Bay, Knysna, Wilderness, George, Mosselbay, Riversdale, Heidelberg, Swellendam, join R60 via Montagu, or join R318 via Ashton, Villiersdorp, join N2 via Caledon, Cansbaai, Hermanus, Grabouw, Somerset West, Strand, or join R397 via Molteno, Burgersdorp, Bethulie, join R56 via Stynsburg, Middelburg, Hanover, De Aar, Britstown, Upington, Springbok, Malmersbury, Houtbay, Simonstown, or join N9 via Arbedeen, Willowmore, Uniondale, join N12 via Oudshoorn, join R62 via Ladysmith or via Ceres, Wellington, Boland Areas, Khayelitsha, Nyanga, Phillipi, Langa to Cape Town and return either way.
- 7.1.1.2 Lady Frere (Origin), Johannesburg Other (Johannesburg South) (Destination) ecbrcchd064(3100BC12059J10046042)From authorized Lady Frere Rank, along R396 to Elliot, along R58 via Barkley
 East to Aliwal North, along N6 to Bloemfontein, along R30 via Theunissen and Orkney to Klerksdorp, along N12 via
 Potchefstroom to authorized Johannesburg Rank and return.
- 7.1.1.2 Lady Frere (Origin), Durban Metro (Destination) ecbrcchd065(3100BC21004R10046043)From authorized Lady Frere Rank, along unmarked gravel road, along R61 via Cofimvaba to Umtata, along N2 via Port Shepstone to authorized Durban Rank and return.
- 7.1.1.2 Lady Frere (Origin), Welkom (Destination) ecbrcchd062(3100BC7100MF10046040)From authorized Lady Frere Rank, along R396 to Elliot, along R58 via Barkley East to Aliwal North, along N6 to Bloemfontein, along R30 via Theunissen to

authorized Welkom Rank and return.

7.1.1.2 Lady Frere (Origin), Johannesburg Other (Johannesburg South) (Destination) ecbrcchd063(3100BC12059J10046041)From authorized Lady Frere Rank, along R396 to Elliot, along R58 via Barkley East to Aliwal North, along N6, join N1 bypassing Bloemfontein via Kroonstad and Vanderbijlpark to authorized Johannesburg Rank and return.

1) AOECCHLB11111 2) MAFISWANA TRADING 40 CC

Z110047610015

3) P.O. BOX 11, QAMATA A/A, COFIMVABA, 5327

4) not available New OL

5) 1 x 13 (Seating)

Gazette Number: CHRIS HANI (20 Oct 2015)

- 7.1.) Proposed List of Routes
- 7.1.1.) Charter service
- 7.1.1.1. Cofimvaba (Origin), Cofimvaba (Destination) ecbrcchdchar013(31003931003900135998)The conveyence of persons and their personal effects on pre-arranged trips from Cofimvaba to points within RSA and return back. No passengers to be picked up on the route

1) AOECCHLB11111 2) M Fumbalele 6002036199081

3) P O Box 389, Cofimvaba, Chris Hani, 5380 COFIMVABA TAXI ASSOCIATION

4) not available

New OL

5) 1 x 15 (Seating)

6)

Gazette Number: CHRIS HANI (20 Oct 2015)

- 7.1.) Proposed List of Routes
- 7.1.1.) Minibus taxi-type service
- 7.1.1.1. Cofimvaba (Origin), Cape Town CBD (City of Cape Town) (Destination) ecbrcud116(3100394209SS10047001)Taxi passengers and their personal effects from Cofimvaba taxi rank join R61 and N6 to Queenstown, Tarkastad, Cradock, Graafreinet join N9 to Arbdeen, Beaufort West, Langeen, Lainsburg, Tourism, Deperence, Worcester, Paarl, Khayelitsha, Langa, Gugulethu, Nyanga, Capetown and return the same route
- 7.1.1.2. Cofimvaba (Origin), Durban Metro (Destination) ecbrcud117(31003921004R10047002)From Cofimvaba taxi rank join R61 to Ngcobo, Umthatha, join N2 via Tsolo to Qumbu, Mt Frere, Mt'Ayliff, Kokstad, Umzimkhulu join R56 to Durban.
- 7.1.1.3. Cofimvaba (Origin), Pretoria (Destination) ecbrcud118(3100391100HM10047005)From Cofimvaba taxi rank join R61 and N6 to Queenstown, Jamestown Aliwal North, Rouxville, Smithfield, Reedersburg, Bloemfontein, Welkom, Orkney, Klerksdorp, Rustenburg, join N1 to Johannesburg, Kroonstad, Parys, Vereeniging, Sasol, Pretoria and retun.
- 7.1.1.4. Cofimvaba (Origin), East London (Destination) ecbrcud119(31003931004U10047006)From Cofimvaba taxi rank join R61 and T36 to Tsomo, Ngqamakwe, Ndabakazi, join N2 to Kei River to East London and return.
- 7.1.1.5. Cofimvaba (Origin), Butterworth (Destination) ecbrcud120(31003931002F10047007)From Cofimvaba taxi rank join R61 and T36 to Tsomo, NNdabakazi to Butterworth and return.
- 7.1.1.6. Cofimvaba (Origin), King Williams Town (Destination) ecbrcud121(31003931009P10047008)From Cofimvaba taxi rank join R61 and N6 to Cathcart, Stutterheim to King William's town and return
- 7.1.1.7. Cofimvaba (Origin), Port Elizabeth (Destination) ecbrcud122(3100393100NP10047009)From Cofimvaba taxi rank join T61 and N6 to Cathcart, Seymour, Fort Beafort, Grahamstown join N2 to Port Elizabeth and return on the same route with passengers.

1) AOECCHLB111132) MBONISO JACKSON Kondile

3) P.O. BOX 105, CALA, CHRIS HANI, 5455

5706065883081 New OL

5) 1 x 15 (Seating)

4) not available 6)

- 7.1.) Proposed List of Routes
- 7.1.1.) Charter service
- 7.1.1.1. Cala (Origin), Cala (Destination) ecbrcchdchar010(31002G31002G00135995)The conveyence of persons and their personal effects on pre-arranged trips from Cala to points within RSA and return back. No passengers to be picked up on the route

1) AOECCHLB11119 2) L.V. MITI 5307310702083

0

4) not available New OL

6)

3) P.O. BOX 76, MEKENI LOCALITY, NQAMAKWE, 4990 TSOMO TAXI ASSOCIATION

5) 1 x 13 (Seating)

Gazette Number: CHRIS HANI (20 Oct 2015)

- 7.1.) Proposed List of Routes
- 7.1.1.) Minibus taxi-type service
- 7.1.1.1. Tsomo (Origin), Tsomo (Destination) ecbrcchd200(3100L23100L200046220)From Tsomo Rank to Gqogqora or Ncora and return.
- 7.1.1.2. Tsomo (Origin), Cofimvaba (Destination) ecbrcchd201(3100L231003900046221)From Tsomo Rank, along T1, along R61 to Cofimvaba Rank and return.
- 7.1.1.3. Tsomo (Origin), Engcobo (Destination) ecbrcchd202(3100L231005D10046222)From Tsomo Rank, along T1, along R61 to Engcobo Rank and return.
- 7.1.1.4. Tsomo (Origin), Butterworth (Destination) ecbrcchd203(3100L231002F10046223)From Tsomo Rank, along T1, join N2 to Butterworth and return.
- 7.1.1.5. Tsomo (Origin), Kentani (Destination) ecbrcchd204(3100L231009G10046224)From Tsomo Rank, along T1, join N2 to Butterworth, along gravel road to Kentani and return.
- 7.1.1.6. Tsomo (Origin), Nqamakwe AA (Mnquma Rural) (Destination) ecbrcchd205(3100L23202OK10046226)From Tsomo Rank, along T1 to Nqamakwe and return.
- 7.1.1.7. Tsomo (Origin), East London (Destination) ecbrcchd206(3100L231004U10046227)From Tsomo Rank, along T1, along N2, join Northeast Expressway to authorized East London Rank and return.
- 7.1.1.8. Tsomo (Origin), Port Elizabeth (Destination) ecbrcchd207(3100L23100NP10046228)From Tsomo Rank, along T1, join N2 to Komga, along R63 to King Williams Town, join N2 to authorized Port Elizabeth Rank and return.
- 7.1.1.9. Tsomo (Origin), Cape Town CBD (City of Cape Town) (Destination) ecbrcchd208(3100L24209SS10046230)From Tsomo Rank, along T1, along R61, along N6 to Queenstown, along R61 via Cradock to N9, along N9 via Graaff-Reinet to Aberdeen, along R61 to Beaufort West, along N1 through Laingsburg and Paarl to authorized Cape Town Rank and return.
- 7.1.1.1 Tsomo (Origin), Johannesburg Other (Johannesburg South) (Destination) ecbrcchd209(3100L212059J10046231)From Tsomo Rank, along T1, along R61, join N6 via Queenstown, join N1 bypassing Bloemfontein via Kroonstad to authorized Johannesburg Rank and return.
- 7.1.1.1 Tsomo (Origin), Durban Metro (Destination) ecbrcchd210(3100L221004R10046232)From Tsomo Rank, along T1, along R61 via Engcobo to Umtata, along N2 via Mount Frere and Port Shepstone to authorized Durban Rank and return.

1) AOECCHLB111952) SIDIMA SONDARA 6703215658082

2

4) not available

New OL

6)

3) 27 MARKET STREET, INDWE, INDWE, 5445 INDWE TAXI ASSOCIATION

5) 1 x 15 (Seating)

- 7.1.) Proposed List of Routes
- 7.1.1.) Minibus taxi-type service
- 7.1.1.1. Indwe (Origin), Durban Metro (Destination) ecbrcchd045(31008I21004R10046023)From authorized Indwe Rank, along R56 via Elliot, along R396 via Maclear and Tsolo, join N2 via Port Shepstone to authorized Durban Rank and return.
- 7.1.1.2. Indwe (Origin), Johannesburg Other (Johannesburg South) (Destination) ecbrcchd044(31008I12059J10046022)From authorized Indwe Rank, along R56, join N6 via Aliwal North and Smithfield, join the N1 and bypass Bloemfontein, along N1 via Kroonstad to authorized Johannesburg Rank and return.
- 7.1.1.3. Indwe (Origin), Cape Town CBD (City of Cape Town) (Destination) ecbrcchd043(31008I4209SS10046021)From authorized indwe Rank, along R56 via Molteno to Middelburg, along R398 to N1, along N1 via Beaufort West and Laingsburg to authorized Cape Town Rank and return.
- 7.1.1.4. Indwe (Origin), Queenstown (Destination) ecbrcchd042(31008I3100HT10046020)From Indwe Rank, along R56, join R392, join R396 to authorized Queenstown Rank and return.

- 7.1.1.5. Indwe (Origin), Cala (Destination) ecbrcchd041(31008I31002G10046019)From Indwe Rank, along R56, dropping off and picking up passengers at Villages, join R396 to Villages, continue along R396 to Cala Rank and return.
- 7.1.1.6. Indwe (Origin), Elliot (Destination) ecbrcchd040(31008l31005410046018)From Indwe Rank, along R56, dropping off and picking up passengers at Ida, continue along R56 to Elliot Rank and return.
- 7.1.1.7. Indwe (Origin), Lady Frere (Destination) ecbrcchd039(31008I3100BC00046017)From Indwe Rank, along R56, dropping off and picking up passengers at Villages, join R396 to Villages, continue along R396 to Lady Frere Rank and return.
- 7.1.1.8. Indwe (Origin), Dordrecht (Destination) ecbrcchd038(31008I31004H00046016)From Indwe Rank, along R56, dropping off and picking up passengers at Farms, continue along R56 to Dordrecht Rank and return.
- 7.1.1.9. Indwe Taxi Rank (Origin), Indwe (Indwe) (Destination) ecbrcchd0049(30013C3202NR00201407)From Indwe Taxi Rank via Vukani Village, Guba Farms, Guba Hoek, Platkop, Machibeni, Mhlanga, Mgwalana, Lupapasi, Mceula, Hala No. 1 Hala No. 2, Ida Farms, and all surrounding farms and return back to Indwe Taxi Rank either way.
- Indwe Taxi Rank (Origin), Durban Taxi Rank (Destination) ecbrcchd0048(30013C20018410201403)From Indwe Taxi Rank join R56 via Elliot, Ugie, Maclear, Mount Fletcher, Matatiele, Kokstad or towards Tsolo join N2 via Engcobo, Umtata, Qumbu, Mount Ayliff or towards UMzimkhulu, Harding, Port Shepstone, Richmond, Pietmaritzburg, join N3 to Durban Taxi Rank and return either way on the same route.
- 7.1.1.1 Indwe Taxi Rank (Origin), MESSINA TAXI RANK (Destination) ecbrcchd0047(30013C5001CQ10201400)From Indwe Taxi Rank join R56 via Dordrecht join N6 via Jamestown, Aliwal North, Rouxville, Smithfield, Redersburg, Bloemfontein join N1 via Ventersburg, Kroonstad, Johannesburg or join R56 via Elliot, Barkley East, turn right via Sterkspruit, Zastron, Wepener, Lady Brand, Dewetsdorp, Hobhouse, Tweespruit, Senekal, Petrustein, Helbron, Sasolburg, Vereeniging, Germiston, Meyerton, Alberton, Boksburg, Benoni, Brakpan, Springs, Kempton Park, Tembisa, Sandton, Randburg, Krugersdorp, Roodepoort, Randfontein, Soweto, Westonaria, Carletonville, Rustenburg, Marikana, Brits, Garankuwa, Mabopane, Themba, Modimolle or join R30 via Virginia, Welkom, Odendaalsrus, Bothaville, Orkney, Stilfontein, Klerksdorp, Potchefstroom, Sebokeng, Vanderbeilpark, Lichtenburg, Parys, Foschville, Evaton, Nigel, Springs or join R26 via Lady brand, Ficksburg, Fouriesburg, Bethlehem, Harrismith, Vrede, Standerton, Ermelo join N17 via Bethel, Secunda join R35 via Middleburg join N4 towards via Komatipoort to Musina and return either way on the same route.
- 7.1.1.1 Indwe Taxi Rank (Origin), Cape Town Taxi Rank(Cape Town) (Destination) ecbrcchd0046(30013C4000WB10201398)From Indwe Taxi Rank join R56 towards Dordrecht, Molteno, Steynsburg, Middleburg, join N10 via Hannover, join N1 via Richmond, Three Sisters, Beaufort West, Laingsburg, Worcester, Paarl or join N9 via Graaff-Reinet, Arbedeen or join R392 via Queenstown or join R61 via Tarkastad, Cradock or join R67 via Whittlesea, Fortbeaufort, Grahamstown, join N2 towards Port Elizabeth, Humansdorp, Plettenberg bay, Knysna, Wilderness, George, Mosselbay, Riversdale, Heidelberg, Swellendam, join R318 via Montagu, Robertson, Ashton, Villersdorp, Caledon, Cansbaai, Harmanus, Grabouw, Somerset West, Strand, Ceres, Boland Areas, Khayelitsha, Nyanga, Phillipi, Langa, Mfuleni, Mitchelsplain or join R56 via De Aar, Britstown, Prieska, Upington or join N7 via Malmasberry, Houtbay, Simonstown or join N9 via Willowmore, Uniondale or join N12 via Oudtshoorn, Ladysmith to Cape Town Taxi Rank and return either way on the same route.

1) AOECCHLB11235 2) CS MPEKULA 5303280849087

New OL

4) not available

3) P.O BOX 297, ENGCOBO, ENGCOBO, 5050 Engcobo **Bus Association**

5) 1 x 62 (Seating)

- 7.1.) Proposed List of Routes
- 7.1.1.) Bus-type-service
- 7.1.1.1. Engcobo (Origin), Vredenburg (West Coast Peninsula) (Destination) ecbrcchdbus016(31005D4200IR10140142)Persons and their personal effects on a particular bus route from Engcobo along R61 to Cofimvaba, join N6 to Queentown joining R61 via Cradock, join N9 via Graff-Reinett to Aberdeen, join R61 to Beaufort West, join N1 via Laingsburg, Toise River, De Doorns, Worcester, Paarl, Cape Town, Velddrift to Vredenburg bus rank and return along the same route in the opposite direction.
- 7.1.1.2. Engcobo (Origin), Johannesburg Other (Johannesburg South) (Destination) ecbrcchdbus014(31005D12059J10136377)The conveyence of bus passengers and their personal effects from Engcobo join Join R61 to Indwe, Dordrecht, Jamestown, Aliwal North along N6 to Smithfield, Bloemfontein, Kroonstad, to Johannesburg park station to Pola park bus rank.
- 7.1.1.3. Engcobo (Origin), Johannesburg Other (Johannesburg South) (Destination) ecbrcchdbus005(31005D12059J10136005)The conveyence of bus passengers and their personal effects Engcobo join Join R61 to Indwe, Dordrecht, Jamestown, Aliwal North along N1 to Smithfield, Rouxville, Reddersburg, Dewetsdorp straight to Bloemfontein, Kroonstad, Vereeninging, Baragwanath, Johannesburg to Natalspruit
- 7.1.1.4. Engcobo (Origin), Philippi (City of Cape Town) (Destination) ecbrcchdbus003(31005D4209J210133745)Persons and

their personal effects on a particular bus route from Engcobo along R61 to Cofimvaba, join N6 to Queentown joining R61 via Cradock, join N9 via Graff-Reinett to Aberdeen, join R61 to Beaufort West, join N1 via Laingsburg towards Paarl, join R300 to Stock Road to Joe Gqabi Bus rank and return along the same route in the opposite direction.

1) AOECCHLB11237 2) TL NGAMLANA 5503065722082

3) PO BOX 127, GUGULETU, CAPE TOWN, 7550 COFIMVABA TAXI ASSOCIATION

4) not available New OL

5) 1 x 15 (Seating)

6)

Gazette Number: CHRIS HANI (20 Oct 2015)

- 7.1.) Proposed List of Routes
- 7.1.1.) Minibus taxi-type service
- 7.1.1.1. Cofimvaba (Origin), Port Elizabeth (Destination) ecbrcud122(3100393100NP10047009)From Cofimvaba taxi rank join T61 and N6 to Cathcart, Seymour, Fort Beafort, Grahamstown join N2 to Port Elizabeth and return on the same route with passengers.
- 7.1.1.2. Cofimvaba (Origin), King Williams Town (Destination) ecbrcud121(31003931009P10047008)From Cofimvaba taxi rank join R61 and N6 to Cathcart, Stutterheim to King William's town and return
- 7.1.1.3. Cofimvaba (Origin), Butterworth (Destination) ecbrcud120(31003931002F10047007)From Cofimvaba taxi rank join R61 and T36 to Tsomo, NNdabakazi to Butterworth and return.
- 7.1.1.4. Cofimvaba (Origin), East London (Destination) ecbrcud119(31003931004U10047006)From Cofimvaba taxi rank join R61 and T36 to Tsomo, Ngqamakwe, Ndabakazi, join N2 to Kei River to East London and return.
- 7.1.1.5. Cofimvaba (Origin), Pretoria (Destination) ecbrcud118(3100391100HM10047005)From Cofimvaba taxi rank join R61 and N6 to Queenstown, Jamestown Aliwal North, Rouxville, Smithfield, Reedersburg, Bloemfontein, Welkom, Orkney, Klerksdorp, Rustenburg, join N1 to Johannesburg, Kroonstad, Parys, Vereeniging, Sasol, Pretoria and retun.
- 7.1.1.6. Cofimvaba (Origin), Durban Metro (Destination) ecbrcud117(31003921004R10047002)From Cofimvaba taxi rank join R61 to Ngcobo, Umthatha, join N2 via Tsolo to Qumbu, Mt Frere, Mt'Ayliff, Kokstad, Umzimkhulu join R56 to Durban.
- 7.1.1.7. Cofimvaba (Origin), Cape Town CBD (City of Cape Town) (Destination) ecbrcud116(3100394209SS10047001)Taxi passengers and their personal effects from Cofimvaba taxi rank join R61 and N6 to Queenstown, Tarkastad, Cradock, Graafreinet join N9 to Arbdeen, Beaufort West, Langeen, Lainsburg, Tourism, Deperence, Worcester, Paarl, Khayelitsha, Langa, Gugulethu, Nyanga, Capetown and return the same route

1) AOECCHLB11238 2) WONGAMA GELA 7904215270089

3) P.O. BOX 803, QUEENSTOWN, QUEENSTOWN, 5320 QUEENSTOWN UNCEDO TAXI ASSOCIATION

4) not available New OL

5) 1 x 15 (Seating)

6)

- 7.1.) Proposed List of Routes
- 7.1.1.) Minibus taxi-type service
- 7.1.1.1. Queenstown (Origin), Cradock (Destination) ecbrcchd115(3100HT31003H10046126)From authorized Queenstown Rank, along R61 via Tarkastad to Cradock and return.
- 7.1.1.2. Queenstown (Origin), King Williams Town (Destination) ecbrcchd116(3100HT31009P10046127)From authorized Queenstown Rank, along N6 to Stutterheim, join R346 to authorized King Williams Town Rank and return.
- 7.1.1.3. Queenstown (Origin), Mdantsane (East London) (Destination) ecbrcchd117(3100HT3204IW10046128)From authorized Queenstown Rank, along N6 to Stutterheim, join R346 to King Williams Town, along N2 to authorized Mdantsane Rank and return.
- 7.1.1.4. Queenstown (Origin), East London (Destination) ecbrcchd118(3100HT31004U10046129)From authorized Queenstown Rank, along N6 via Stutterheim, join Northeast Expressway, along Fitzpatrick Road to authorized East London Rank and return.
- 7.1.1.5. Queenstown (Origin), Lady Frere (Destination) ecbrcchd119(3100HT3100BC10046130)From authorized Queenstown Rank, along N6, join R396 to authorized Lady Frere Rank and return.
- 7.1.1.6. Queenstown (Origin), Dordrecht (Destination) ecbrcchd120(3100HT31004H10046131)From authorized Queenstown Rank, along R392 to authorized Dordrecht Rank and return.
- 7.1.1.7. Queenstown (Origin), Sterkstroom (Destination) ecbrcchd121(3100HT3100K210046132)From authorized Queenstown

- Rank, along N6, join R56 to authorized Sterkstroom Rank and return.
- 7.1.1.8. Queenstown (Origin), Steynsburg (Destination) ecbrcchd122(3100HT3100K310046133)From authorized Queenstown Rank, along N6, join R56 via Molteno to authorized Steynsburg Rank and return.
- 7.1.1.9. Queenstown (Origin), Burgersdorp (Destination) ecbrcchd123(3100HT31002C10046134)From authorized Queenstown Rank, along N6, join R56 to Molteno, along R397 to authorized Burgersdorp Rank and return.
- 7.1.1.1 Queenstown (Origin), Port Elizabeth (Destination) ecbrcchd124(3100HT3100NP10046135)From authorized Queenstown Rank, along N6 to R61, along R61 to R67, along R67 via Whittlesea, join N2 via Grahamstown to authorized Port Elizabeth Rank and return.
- 7.1.1.1 Queenstown (Origin), George (Destination) ecbrcchd125(3100HT41006410046136)From authorized Queenstown Rank, along N6 to R61, along R61 to R67, along R67 via Whittlesea, join N2 via Grahamstown, Port Elizabeth and Knysna to authorized George Rank and return.
- 7.1.1.1 Queenstown (Origin), George (Destination) ecbrcchd126(3100HT41006410046137)From authorized Queenstown Rank, along N6, along R61 via Cradock, join N9, along N9 via Graaff Reinet and Uniondale, join N12, along N12 to authorized George Rank and return.
- 7.1.1.1 Queenstown (Origin), Mosselbay (Destination) ecbrcchd127(3100HT4100EE10046139)From authorized Queenstown Rank, along N6 to R61, along R61 to R67, along R67 via Whittlesea, join N2 via Grahamstown, Port Elizabeth and George to authorized Mosselbay Rank and return.
- 7.1.1.1 Queenstown (Origin), Mosselbay (Destination) ecbrcchd128(3100HT4100EE10046140)From authorized Queenstown Rank, along N6, along R61 via Cradock, join N9, along N9 via Graaff Reinet and Uniondale, join N12, along N12 to George, along N2 to authorized Mosselbay Rank and return.
- 7.1.1.1 Queenstown (Origin), Cape Town CBD (City of Cape Town) (Destination) ecbrcchd129(3100HT4209SS10046141)From authorized Queenstown Rank, along N6, join R61, join R67 via Whittlesea, join N2 via Grahamstown and Somerset West to authorized Cape Town Rank and return.
- 7.1.1.1 Queenstown (Origin), Cape Town CBD (City of Cape Town) (Destination) ecbrcchd130(3100HT4209SS10046142)From authorized Queenstown Rank, along N6, join R61 via Cradock, join N9 via Graaff-Reinet and Uniondale, join N12 to Geoge, along N2 via Mossel Bay and Somerset West to authorized Cape Town Rank and return.
- 7.1.1.1 Queenstown (Origin), Tarkastad (Destination) ecbrcchd114(3100HT3100KJ10046125)From authorized Queenstown Rank, along R61 to Tarkastad and return.
- 7.1.1.1 Queenstown (Origin), Butterworth (Destination) ecbrcchd113(3100HT31002F10046124)From authorized Queenstown Rank, along N6, along R61, join Tsomo Raod via Nqamakwe to Ndabakazi junction, join N2 to authorized Butterworth Rank and return.
- 7.1.1.1 Queenstown (Origin), Cofimvaba (Destination) ecbrcchd112(3100HT31003910046123)From authorized Queenstown Rank, along N6, join R61 to Cofimvaba Rank and return.
- 7.1.1.2 Queenstown (Origin), Whittlesea/Sada (Destination) ecbrcchd111(3100HT3100MO00046122)From authorized Queenstown Rank, along N6, join R67 to authorized Whittlesea Rank and return.
- 7.1.1.2 Queenstown (Origin), Thornhill (Tsolwana Rural) (Destination) ecbrcchd110(3100HT3200IJ10046121)From authorized Queenstown Rank, along R61 to Thornhill Rank and return.
- 7.1.1.2 Queenstown (Origin), Ilinge (Queenstown) (Destination) ecbrcchd109(3100HT320AGM00046120)From authorized Queenstown rank, along N6 to Lessyton, Ezibeleni and Ilinge and return.
- 7.1.1.2 Queenstown (Origin), Queenstown (Destination) ecbrcchd108(3100HT3100HT00046119)From authorized Queenstown Rank, along Victoria Road to Mlungisi and return.
- 7.1.1.2 Queenstown (Origin), Cape Town CBD (City of Cape Town) (Destination) ecbrcchd131(3100HT4209SS10046143)From authorized Queenstown Rank, along N6, join R61 via Cradock, join N9 to Aberdeen, along R61 to Beaufort West, along N1 via Laingsburg and Paarl to authorized Cape Town Rank and return.
- 7.1.1.2 Queenstown (Origin), Durban CBD (Durban Metro) (Destination) ecbrcchd138(3100HT2206LS10046151)From authorized Queenstown Rank, along N6, along R61 via Cofimvaba to Umtata, along N2 via Qumbu and Mount Frere, bypassing Kokstad, along R56 via Umzimkulu and Pietermaritzburg, along N3 to authorized Durban Rank and return.
- 7.1.1.2 Queenstown (Origin), Umtata (Destination) ecbrcchd137(3100HT3100LI10046150)From authorized Queenstown Rank, along N6, along R61 via Cofimvaba and Engcobo to authorized Umtata Rank and return.

- 7.1.1.2 Queenstown (Origin), Umtata (Destination) ecbrcchd136(3100HT3100LI10046149)From authorized Queenstown Rank, along N6, along R61, join Tsomo Raod via Nqamakwe to Ndabakazi junction, join N2, join Tsomo Raod via Nqamakwe to Ndabakazi junction, join N2 via Butterworth to authorized Umtata Rank and return.
- 7.1.1.2 Queenstown (Origin), Johannesburg Other (Johannesburg South) (Destination) ecbrcchd135(3100HT12059J10046148)From authorized Queenstown Rank, along N6 via Aliwal North to Bloemfontein, along R30 via Theunissen and Orkney to Klerksdorp, along N12 via Potchefstroom to authorized Johannesburg Rank and return.
- 7.1.1.2 Queenstown (Origin), Johannesburg Other (Johannesburg South) (Destination) ecbrcchd134(3100HT12059J10046147)From authorized Queenstown Rank, along N6 via Aliwal North and Smithfield, join the N1 and bypass Bloemfontein, along N1 via Kroonstad and the Kroonval Toll Gate to authorized Johannesburg Rank and return.
- 7.1.1.3 Queenstown (Origin), Welkom (Destination) ecbrcchd133(3100HT7100MF10046145)From authorized Queenstown Rank, along N6 via Aliwal North to Bloemfontein, along R30 via Theunissen to authorized Welkom Rank and return.
- 7.1.1.3 Queenstown (Origin), Sterkspruit (Destination) ecbrcchd132(3100HT3100K110046144)From authorized Queenstown Rank, along N6 via Jamestown to Aliwal North, along R58, along R392 via Herschel to authorized Sterkspruit Rank and return.
- 1) AOECCHLB11238 2) ZOLA VICTOR BEBEZA 740916537608**4**) P.O BOX 1680, QUEENSTOWN, QUEENSTOWN, 1 5320 QUEENSTOWN UNCEDO TAXI ASSOCIATION
- 4) not available New OL 5) 1 x 15 (Seating)
- 6) Gazette Number: CHRIS HANI (20 Oct 2015)
- 7.1.) Proposed List of Routes
- 7.1.1.) Minibus taxi-type service
- 7.1.1.1. Queenstown (Origin), Queenstown (Destination) ecbrcchd108(3100HT3100HT00046119)From authorized Queenstown Rank, along Victoria Road to Mlungisi and return.
- 7.1.1.2. Queenstown (Origin), Ilinge (Queenstown) (Destination) ecbrcchd109(3100HT320AGM00046120)From authorized Queenstown rank, along N6 to Lessyton, Ezibeleni and Ilinge and return.
- 7.1.1.3. Queenstown (Origin), Thornhill (Tsolwana Rural) (Destination) ecbrcchd110(3100HT3200IJ10046121)From authorized Queenstown Rank, along R61 to Thornhill Rank and return.
- 7.1.1.4. Queenstown (Origin), Whittlesea/Sada (Destination) ecbrcchd111(3100HT3100MO00046122)From authorized Queenstown Rank, along N6, join R67 to authorized Whittlesea Rank and return.
- 7.1.1.5. Queenstown (Origin), Cofimvaba (Destination) ecbrcchd112(3100HT31003910046123)From authorized Queenstown Rank, along N6, join R61 to Cofimvaba Rank and return.
- 7.1.1.6. Queenstown (Origin), Butterworth (Destination) ecbrcchd113(3100HT31002F10046124)From authorized Queenstown Rank, along N6, along R61, join Tsomo Raod via Nqamakwe to Ndabakazi junction, join N2 to authorized Butterworth Rank and return
- 7.1.1.7. Queenstown (Origin), Tarkastad (Destination) ecbrcchd114(3100HT3100KJ10046125)From authorized Queenstown Rank, along R61 to Tarkastad and return.
- 7.1.1.8. Queenstown (Origin), Cradock (Destination) ecbrcchd115(3100HT31003H10046126)From authorized Queenstown Rank, along R61 via Tarkastad to Cradock and return.
- 7.1.1.9. Queenstown (Origin), King Williams Town (Destination) ecbrcchd116(3100HT31009P10046127)From authorized Queenstown Rank, along N6 to Stutterheim, join R346 to authorized King Williams Town Rank and return.
- 7.1.1.1 Queenstown (Origin), Mdantsane (East London) (Destination) ecbrcchd117(3100HT3204IW10046128)From authorized Queenstown Rank, along N6 to Stutterheim, join R346 to King Williams Town, along N2 to authorized Mdantsane Rank and return.
- 7.1.1.1 Queenstown (Origin), East London (Destination) ecbrcchd118(3100HT31004U10046129)From authorized Queenstown Rank, along N6 via Stutterheim, join Northeast Expressway, along Fitzpatrick Road to authorized East London Rank and return.
- 7.1.1.1 Queenstown (Origin), Lady Frere (Destination) ecbrcchd119(3100HT3100BC10046130)From authorized Queenstown Rank, along N6, join R396 to authorized Lady Frere Rank and return.

- 7.1.1.1 Queenstown (Origin), Dordrecht (Destination) ecbrcchd120(3100HT31004H10046131)From authorized Queenstown Rank, along R392 to authorized Dordrecht Rank and return.
- 7.1.1.1 Queenstown (Origin), Sterkstroom (Destination) ecbrcchd121(3100HT3100K210046132)From authorized Queenstown Rank, along N6, join R56 to authorized Sterkstroom Rank and return.
- 7.1.1.1 Queenstown (Origin), Steynsburg (Destination) ecbrcchd122(3100HT3100K310046133)From authorized Queenstown Rank, along N6, join R56 via Molteno to authorized Steynsburg Rank and return.
- 7.1.1.1 Queenstown (Origin), Burgersdorp (Destination) ecbrcchd123(3100HT31002C10046134)From authorized Queenstown Rank, along N6, join R56 to Molteno, along R397 to authorized Burgersdorp Rank and return.
- 7.1.1.1 Queenstown (Origin), Port Elizabeth (Destination) ecbrcchd124(3100HT3100NP10046135)From authorized Queenstown Rank, along N6 to R61, along R61 to R67, along R67 via Whittlesea, join N2 via Grahamstown to authorized Port Elizabeth Rank and return.
- 7.1.1.1 Queenstown (Origin), George (Destination) ecbrcchd125(3100HT41006410046136)From authorized Queenstown Rank, along N6 to R61, along R61 to R67, along R67 via Whittlesea, join N2 via Grahamstown, Port Elizabeth and Knysna to authorized George Rank and return.
- 7.1.1.1 Queenstown (Origin), George (Destination) ecbrcchd126(3100HT41006410046137)From authorized Queenstown Rank, along N6, along R61 via Cradock, join N9, along N9 via Graaff Reinet and Uniondale, join N12, along N12 to authorized George Rank and return.
- 7.1.1.2 Queenstown (Origin), Mosselbay (Destination) ecbrcchd127(3100HT4100EE10046139)From authorized Queenstown Rank, along N6 to R61, along R61 to R67, along R67 via Whittlesea, join N2 via Grahamstown, Port Elizabeth and George to authorized Mosselbay Rank and return.
- 7.1.1.2 Queenstown (Origin), Mosselbay (Destination) ecbrcchd128(3100HT4100EE10046140)From authorized Queenstown Rank, along N6, along R61 via Cradock, join N9, along N9 via Graaff Reinet and Uniondale, join N12, along N12 to George, along N2 to authorized Mosselbay Rank and return.
- 7.1.1.2 Queenstown (Origin), Cape Town CBD (City of Cape Town) (Destination) ecbrcchd129(3100HT4209SS10046141)From authorized Queenstown Rank, along N6, join R61, join R67 via Whittlesea, join N2 via Grahamstown and Somerset West to authorized Cape Town Rank and return.
- 7.1.1.2 Queenstown (Origin), Cape Town CBD (City of Cape Town) (Destination) ecbrcchd130(3100HT4209SS10046142)From authorized Queenstown Rank, along N6, join R61 via Cradock, join N9 via Graaff-Reinet and Uniondale, join N12 to Geoge, along N2 via Mossel Bay and Somerset West to authorized Cape Town Rank and return.
- 7.1.1.2 Queenstown (Origin), Cape Town CBD (City of Cape Town) (Destination) ecbrcchd131(3100HT4209SS10046143)From authorized Queenstown Rank, along N6, join R61 via Cradock, join N9 to Aberdeen, along R61 to Beaufort West, along N1 via Laingsburg and Paarl to authorized Cape Town Rank and return.
- 7.1.1.2 Queenstown (Origin), Sterkspruit (Destination) ecbrcchd132(3100HT3100K110046144)From authorized Queenstown Rank, along N6 via Jamestown to Aliwal North, along R58, along R392 via Herschel to authorized Sterkspruit Rank and return.
- 7.1.1.2 Queenstown (Origin), Welkom (Destination) ecbrcchd133(3100HT7100MF10046145)From authorized Queenstown Rank, along N6 via Aliwal North to Bloemfontein, along R30 via Theunissen to authorized Welkom Rank and return.
- 7.1.1.2 Queenstown (Origin), Johannesburg Other (Johannesburg South) (Destination) ecbrcchd134(3100HT12059J10046147)From authorized Queenstown Rank, along N6 via Aliwal North and Smithfield, join the N1 and bypass Bloemfontein, along N1 via Kroonstad and the Kroonval Toll Gate to authorized Johannesburg Rank and return.
- 7.1.1.2 Queenstown (Origin), Johannesburg Other (Johannesburg South) (Destination) ecbrcchd135(3100HT12059J10046148)From authorized Queenstown Rank, along N6 via Aliwal North to Bloemfontein, along R30 via Theunissen and Orkney to Klerksdorp, along N12 via Potchefstroom to authorized Johannesburg Rank and return.
- 7.1.1.2 Queenstown (Origin), Umtata (Destination) ecbrcchd136(3100HT3100LI10046149)From authorized Queenstown Rank, along N6, along R61, join Tsomo Raod via Nqamakwe to Ndabakazi junction, join N2, join Tsomo Raod via Nqamakwe to Ndabakazi junction, join N2 via Butterworth to authorized Umtata Rank and return.
- 7.1.1.3 Queenstown (Origin), Umtata (Destination) ecbrcchd137(3100HT3100LI10046150)From authorized Queenstown Rank, along N6, along R61 via Cofimvaba and Engcobo to authorized Umtata Rank and return.
- 7.1.1.3 Queenstown (Origin), Durban CBD (Durban Metro) (Destination) ecbrcchd138(3100HT2206LS10046151)From

authorized Queenstown Rank, along N6, along R61 via Cofimvaba to Umtata, along N2 via Qumbu and Mount Frere, bypassing Kokstad, along R56 via Umzimkulu and Pietermaritzburg, along N3 to authorized Durban Rank and return.

1) AOECCHLB11238 2) QK TRADING AND PROJECTS QK TRADING AND PROJECTS

3) P.O BOX 19, CRADOCK, 5880

F131336980018

4) not available New OL 5) 1 x 21 (Seating)

Gazette Number: CHRIS HANI (20 Oct 2015) 6)

- 7.1.) Proposed List of Routes
- 7.1.1.) Charter service
- 7.1.1.1. Cradock (Origin), Cradock (Destination) ecbrcchdchar009(31003H31003H00135990)The conveyence of persons and their personal effects on pre-arranged trips from Cradock to points within RSA and return back. No passengers to be picked up on the route
- 1) AOECCHLB11240 2) SITHEMBELE NKELE 5508055180084 3) P O BOX 4, ENGCOBO, ENGCOBO, 5050 United Engcobo Taxi Association
- 4) LECCHLB17946 Amendment of Route 5) 1 x 15 (Seating)

Gazette Number: CHRIS HANI (20 Oct 2015)

- 7.1.) Proposed List of Routes
- 7.1.1.) Minibus taxi-type service
- 7.1.1.1. Engcobo (Origin), Kokstad (Destination) ecbrcchd238(31005D21009Z10047010)Passengers and their personal effects from Ngcobo join R61 to Umthatha join N2 to Tsolo, Qumbu, Mt'Frere, Mt' Ayliff, Kokstad, Mgababa and return
- 7.1.1.2. Engcobo (Origin), Paarl (Destination) ecbrcchd239(31005D4100GH10047011)From Ngcobo taxi rank join R61 to Tsomo, Cofimvaba, Queenstown, Tarkatad, Cradock, Graafreinet, Arbedeen, Beaufort West, Lynsburg, Toiseriver, Wocester, Paarl and return
- 7.1.1.3. Engcobo (Origin), Cape Town CBD (City of Cape Town) (Destination) ecbrcchd240(31005D4209SS10047012)From Ngcobo taxi rank join R61 to Umthatha via Mqanduli, join N2 to Idutywa, Butterworth, East London, King Williams'town, Grahamstown, Port Elizabeth, Cape Town and return.
- 7.1.1.4. Engcobo (Origin), Bizana (Destination) ecbrcchd241(31005D31001F10047013)From Ngcobo taxi rank join R61 to Umthatha Lebode, Nggeleni, Port St Johns, Flagstaff, Bizana and return
- 7.1.1.5. Engcobo (Origin), Pretoria (Destination) ecbrcchd242(31005D1100HM10047014)From Ngcobo taxi rank join N1 to Bloemfontein, Germiston, Johannesburg, Pretoria and return.
- 7.1.1.6. Engcobo (Origin), Pietermaritzburg (PMB/Msunduzi) (Destination) ecbrcchd243(31005D22068T10047015)From Ngcobo taxi rank join R61 to Umthatha join N2 to Umzimkhulu join R56 to Matatiele, Mt'Fletcher, Ixhopo, Richmond, Pietermaritzburg and return
- 7.1.1.7. Engcobo (Origin), Welkom (Via Point 1), Rustenburg (Via Point 2), Klerksdorp (Destination) ecbrcchd244(31005D61009S10047016)From Ngcobo taxi rank join R30 to Welkom, Rusternburg, Klerksdorp and return on the same route
- 7.2.) Current List of Routes
- 7.2.1.) Minibus taxi-type service
- 7.2.1.1. Engcobo (Origin), Welkom (Via Point 1), Rustenburg (Via Point 2), Klerksdorp (Destination) ecbrcchd244(31005D61009S10047016)From Ngcobo taxi rank join R30 to Welkom, Rusternburg, Klerksdorp and return on the same route
- 7.2.1.2. Engcobo (Origin), Pietermaritzburg (PMB/Msunduzi) (Destination) ecbrcchd243(31005D22068T10047015)From Ngcobo taxi rank join R61 to Umthatha join N2 to Umzimkhulu join R56 to Matatiele, Mt'Fletcher, Ixhopo, Richmond, Pietermaritzburg and return
- 7.2.1.3. Engcobo (Origin), Pretoria (Destination) ecbrcchd242(31005D1100HM10047014)From Ngcobo taxi rank join N1 to Bloemfontein, Germiston, Johannesburg, Pretoria and return.
- 7.2.1.4. Engcobo (Origin), Bizana (Destination) ecbrcchd241(31005D31001F10047013)From Ngcobo taxi rank join R61 to

22

- Umthatha Lebode, Nggeleni, Port St Johns, Flagstaff, Bizana and return
- 7.2.1.5. Engcobo (Origin), Cape Town CBD (City of Cape Town) (Destination) ecbrcchd240(31005D4209SS10047012)From Ngcobo taxi rank join R61 to Umthatha via Mqanduli, join N2 to Idutywa, Butterworth, East London, King Williams'town, Grahamstown, Port Elizabeth, Cape Town and return.
- 7.2.1.6. Engcobo (Origin), Paarl (Destination) ecbrcchd239(31005D4100GH10047011)From Ngcobo taxi rank join R61 to Tsomo, Cofimvaba, Queenstown, Tarkatad, Cradock, Graafreinet, Arbedeen, Beaufort West, Lynsburg, Toiseriver, Wocester, Paarl and return
- 7.2.1.7. Engcobo (Origin), Kokstad (Destination) ecbrcchd238(31005D21009Z10047010)Passengers and their personal effects from Ngcobo join R61 to Umthatha join N2 to Tsolo, Qumbu, Mt'Frere, Mt' Ayliff, Kokstad, Mgababa and return
- 1) AOECCHLB11249 2) S.S. MAPONGWANA 5809166026087 3) P.O. BOX 196, TSOMO, TSOMO, 5400 TSOMO TAXI ASSOCIATION

4) not available New OL 5) 1 x 9 (Seating)

6) Gazette Number: CHRIS HANI (20 Oct 2015)

- 7.1.) Proposed List of Routes
- 7.1.1.) Minibus taxi-type service
- 7.1.1.1. Tsomo (Origin), Tsomo (Destination) ecbrcchd200(3100L23100L200046220)From Tsomo Rank to Gqogqora or Ncora and return.
- 7.1.1.2. Tsomo (Origin), Cofimvaba (Destination) ecbrcchd201(3100L231003900046221)From Tsomo Rank, along T1, along R61 to Cofimvaba Rank and return.
- 7.1.1.3. Tsomo (Origin), Engcobo (Destination) ecbrcchd202(3100L231005D10046222)From Tsomo Rank, along T1, along R61 to Engcobo Rank and return.
- 7.1.1.4. Tsomo (Origin), Butterworth (Destination) ecbrcchd203(3100L231002F10046223)From Tsomo Rank, along T1, join N2 to Butterworth and return.
- 7.1.1.5. Tsomo (Origin), Kentani (Destination) ecbrcchd204(3100L231009G10046224)From Tsomo Rank, along T1, join N2 to Butterworth, along gravel road to Kentani and return.
- 7.1.1.6. Tsomo (Origin), Nqamakwe AA (Mnquma Rural) (Destination) ecbrcchd205(3100L23202OK10046226)From Tsomo Rank, along T1 to Nqamakwe and return.
- 7.1.1.7. Tsomo (Origin), East London (Destination) ecbrcchd206(3100L231004U10046227)From Tsomo Rank, along T1, along N2, join Northeast Expressway to authorized East London Rank and return.
- 7.1.1.8. Tsomo (Origin), Port Elizabeth (Destination) ecbrcchd207(3100L23100NP10046228)From Tsomo Rank, along T1, join N2 to Komga, along R63 to King Williams Town, join N2 to authorized Port Elizabeth Rank and return.
- 7.1.1.9. Tsomo (Origin), Cape Town CBD (City of Cape Town) (Destination) ecbrcchd208(3100L24209SS10046230)From Tsomo Rank, along T1, along R61, along N6 to Queenstown, along R61 via Cradock to N9, along N9 via Graaff-Reinet to Aberdeen, along R61 to Beaufort West, along N1 through Laingsburg and Paarl to authorized Cape Town Rank and return.
- 7.1.1.1 Tsomo (Origin), Johannesburg Other (Johannesburg South) (Destination) ecbrcchd209(3100L212059J10046231)From Tsomo Rank, along T1, along R61, join N6 via Queenstown, join N1 bypassing Bloemfontein via Kroonstad to authorized Johannesburg Rank and return.
- 7.1.1.1 Tsomo (Origin), Durban Metro (Destination) ecbrcchd210(3100L221004R10046232)From Tsomo Rank, along T1, along R61 via Engcobo to Umtata, along N2 via Mount Frere and Port Shepstone to authorized Durban Rank and return.

1) AOECCHLB11249 2) S.S. MAPONGWANA 5809166026087 3) P.O. BOX 196, TSOMO, TSOMO, 5400 TSOMO TAXI ASSOCIATION

4) not available New OL 5) 1 x 15 (Seating)

- 7.1.) Proposed List of Routes
- 7.1.1.) Minibus taxi-type service

- 7.1.1.1. Tsomo (Origin), Tsomo (Destination) ecbrcchd200(3100L23100L200046220)From Tsomo Rank to Ggoggora or Ncora and return.
- 7.1.1.2. Tsomo (Origin), Cofimvaba (Destination) ecbrcchd201(3100L231003900046221)From Tsomo Rank, along T1, along R61 to Cofimvaba Rank and return.
- 7.1.1.3. Tsomo (Origin), Engcobo (Destination) ecbrcchd202(3100L231005D10046222)From Tsomo Rank, along T1, along R61 to Engcobo Rank and return.
- 7.1.1.4. Tsomo (Origin), Butterworth (Destination) ecbrcchd203(3100L231002F10046223)From Tsomo Rank, along T1, join N2 to Butterworth and return.
- 7.1.1.5. Tsomo (Origin), Kentani (Destination) ecbrcchd204(3100L231009G10046224)From Tsomo Rank, along T1, join N2 to Butterworth, along gravel road to Kentani and return.
- 7.1.1.6. Tsomo (Origin), Nqamakwe AA (Mnquma Rural) (Destination) ecbrcchd205(3100L23202OK10046226)From Tsomo Rank, along T1 to Nqamakwe and return.
- 7.1.1.7. Tsomo (Origin), East London (Destination) ecbrcchd206(3100L231004U10046227)From Tsomo Rank, along T1, along N2, join Northeast Expressway to authorized East London Rank and return.
- 7.1.1.8. Tsomo (Origin), Port Elizabeth (Destination) ecbrcchd207(3100L23100NP10046228)From Tsomo Rank, along T1, join N2 to Komga, along R63 to King Williams Town, join N2 to authorized Port Elizabeth Rank and return.
- 7.1.1.9. Tsomo (Origin), Cape Town CBD (City of Cape Town) (Destination) ecbrcchd208(3100L24209SS10046230)From Tsomo Rank, along T1, along R61, along N6 to Queenstown, along R61 via Cradock to N9, along N9 via Graaff-Reinet to Aberdeen, along R61 to Beaufort West, along N1 through Laingsburg and Paarl to authorized Cape Town Rank and return.
- Tsomo (Origin), Johannesburg Other (Johannesburg South) (Destination) ecbrcchd209(3100L212059J10046231)From Tsomo Rank, along T1, along R61, join N6 via Queenstown, join N1 bypassing Bloemfontein via Kroonstad to authorized Johannesburg Rank and return.
- 7.1.1.1 Tsomo (Origin), Durban Metro (Destination) ecbrcchd210(3100L221004R10046232)From Tsomo Rank, along T1, along R61 via Engcobo to Umtata, along N2 via Mount Frere and Port Shepstone to authorized Durban Rank and return.

1) AOECCHLB11253 2) LWETHU SISUSA 8909195956085

3) P.O BOX 219, CALA, 5455

4) not available New OL 5) 1 x 15 (Seating)

6)

Gazette Number: CHRIS HANI (20 Oct 2015)

- 7.1.) Proposed List of Routes
- 7.1.1.) Charter service
- 7.1.1.1. Cala (Origin), Cala (Destination) ecbrcchdchar010(31002G31002G00135995)The conveyence of persons and their personal effects on pre-arranged trips from Cala to points within RSA and return back. No passengers to be picked up on the route

1) AOECCHLB11256 2) SIDWELL ZWELITSHA MDLOYI

6312235795088

New OL 4) not available

6)

3) PRIVATE BAG X1251, COFIMVABA, COFIMVABA, 5380 COFIMVABA TAXI ASSOCIATION

5) 1 x 14 (Seating)

Gazette Number: CHRIS HANI (20 Oct 2015)

- 7.1.) Proposed List of Routes
- 7.1.1.) Minibus taxi-type service
- 7.1.1.1. Cofimvaba (Origin), Cape Town CBD (City of Cape Town) (Destination) ecbrcud116(3100394209SS10047001)Taxi passengers and their personal effects from Cofimvaba taxi rank join R61 and N6 to Queenstown, Tarkastad, Cradock, Graafreinet join N9 to Arbdeen, Beaufort West, Langeen, Lainsburg, Tourism, Deperence, Worcester, Paarl, Khayelitsha, Langa, Gugulethu, Nyanga, Capetown and return the same route
- 7.1.1.2. Cofimvaba (Origin), Durban Metro (Destination) ecbrcud117(31003921004R10047002)From Cofimvaba taxi rank join R61 to Ngcobo, Umthatha, join N2 via Tsolo to Qumbu, Mt Frere, Mt'Ayliff, Kokstad, Umzimkhulu join R56 to Durban.
- 7.1.1.3. Cofimvaba (Origin), Pretoria (Destination) ecbrcud118(3100391100HM10047005)From Cofimvaba taxi rank join R61 and N6 to Queenstown, Jamestown Aliwal North, Rouxville, Smithfield, Reedersburg, Bloemfontein, Welkom, Orkney,

24

- Klerksdorp, Rustenburg, join N1 to Johannesburg, Kroonstad, Parys, Vereeniging, Sasol, Pretoria and retun.
- 7.1.1.4. Cofimvaba (Origin), East London (Destination) ecbrcud119(31003931004U10047006)From Cofimvaba taxi rank join R61 and T36 to Tsomo, Ngqamakwe, Ndabakazi, join N2 to Kei River to East London and return.
- 7.1.1.5. Cofimvaba (Origin), Butterworth (Destination) ecbrcud120(31003931002F10047007)From Cofimvaba taxi rank join R61 and T36 to Tsomo, NNdabakazi to Butterworth and return.
- 7.1.1.6. Cofimvaba (Origin), King Williams Town (Destination) ecbrcud121(31003931009P10047008)From Cofimvaba taxi rank join R61 and N6 to Cathcart, Stutterheim to King William's town and return
- 7.1.1.7. Cofimvaba (Origin), Port Elizabeth (Destination) ecbrcud122(3100393100NP10047009)From Cofimvaba taxi rank join T61 and N6 to Cathcart, Seymour, Fort Beafort, Grahamstown join N2 to Port Elizabeth and return on the same route with passengers.
- 1) AOECCHLB11265 2) YANDISA MAYONGO 8508165821087 3) P.O. BOX 210, ENGCOBO, ENGCOBO, 0000 United Engcobo Taxi Association

4) not available New OL 5) 1 x 15 (Seating)

- 7.1.) Proposed List of Routes
- 7.1.1.) Minibus taxi-type service
- 7.1.1.1. Engcobo (Origin), Kokstad (Destination) ecbrcchd238(31005D21009Z10047010)Passengers and their personal effects from Ngcobo join R61 to Umthatha join N2 to Tsolo, Qumbu, Mt'Frere, Mt' Ayliff, Kokstad, Mgababa and return
- 7.1.1.2. Engcobo (Origin), Paarl (Destination) ecbrcchd239(31005D4100GH10047011)From Ngcobo taxi rank join R61 to Tsomo, Cofimvaba, Queenstown, Tarkatad, Cradock, Graafreinet, Arbedeen, Beaufort West, Lynsburg, Toiseriver, Wocester, Paarl and return
- 7.1.1.3. Engcobo (Origin), Cape Town CBD (City of Cape Town) (Destination) ecbrcchd240(31005D4209SS10047012)From Ngcobo taxi rank join R61 to Umthatha via Mqanduli, join N2 to Idutywa, Butterworth, East London, King Williams'town, Grahamstown, Port Elizabeth, Cape Town and return.
- 7.1.1.4. Engcobo (Origin), Bizana (Destination) ecbrcchd241(31005D31001F10047013)From Ngcobo taxi rank join R61 to Umthatha Lebode, Ngqeleni, Port St Johns, Flagstaff, Bizana and return
- 7.1.1.5. Engcobo (Origin), Pretoria (Destination) ecbrcchd242(31005D1100HM10047014)From Ngcobo taxi rank join N1 to Bloemfontein, Germiston, Johannesburg, Pretoria and return.
- 7.1.1.6. Engcobo (Origin), Pietermaritzburg (PMB/Msunduzi) (Destination) ecbrcchd243(31005D22068T10047015)From Ngcobo taxi rank join R61 to Umthatha join N2 to Umzimkhulu join R56 to Matatiele, Mt'Fletcher, Ixhopo, Richmond, Pietermaritzburg and return
- 7.1.1.7. Engcobo (Origin), Welkom (Via Point 1), Rustenburg (Via Point 2), Klerksdorp (Destination) ecbrcchd244(31005D61009S10047016)From Ngcobo taxi rank join R30 to Welkom, Rusternburg, Klerksdorp and return on the same route
- 7.1.1.8. Engcobo (Origin), Durban Taxi Rank (Destination) ecbrcchd2440(31005D20018410200557)From Engcobo Taxi Rang towards Mqanduli via Idutywa, Port St Johns, Lusikisiki, Flagstaff, Bizana, Port Edward or via Bulwa, Underberg, Bethlehem, Villiers, Standerton or towards Umtata via Tsolo Qumbu, Mount Frere, Mount Ayliff, Kokstad, Umzimkulu, Ixopo, Pietermaritzburg or via Portshepston to Durban and return either way.
- 7.1.1.9. Engcobo (Origin), Cape Town Taxi Rank(Cape Town) (Destination) ecbrcchd2441(31005D4000WB10200558)From Engcobo Taxi Rank via Tsomo, Cofimvaba, Queenstown, take R61 via Tarkastad, Cradock join Graaff-Reinet, Aberdeen, Bloemfontein, Leeu-Gamka, Laingsburg, Toiseriver, Worcester, Paarl take N6 via Cathcart, Stutterheim, King William's Town, East London, Port Alfred, Alexandria, or join R67 via Whittlesea, Fort Beaufort, Grahamstown, join N2 via Port Elizabeth, Humansdorp, Plettenberg bay, Knysna, Wilderness, George, Mosselbay, Riversdale, Heideberg, Swellendam via Montagu or join R72 via Durbanville, Bellville, Milnerton, Kraaifontein, Kuilsriver, Stellenbosch join N2 via Caledon, Campsbay, Grabouw, Somerset west, Strand or join R397 via Molteno, Burgersdorp, Bethuli, Steynsberg, Middleburg or join N9 via Willowmore, Uniondale join N12 via Oudtshoorn, join R62 via Ladysmith, via Ceres, Wellington, Boland area, Khayelitsha, Nyanga, Phillipi, Langa to Cape Town and return either way.
- 7.1.1.1 Engcobo (Origin), JOHANNESBURG PARK CITY MAIN TAXI RANK (Destination) ecbrcchd2442(31005D1001S010200559)From Engcobo via Elliot, Barkly East, Lady Grey, Sterkspruit, Zastron,
 Wepener, Hobhouse, Tweespruit, Verkeerdevlei, join N1 via Lady Brand, Clocolan, Wellington, Senekal, Heilbron,
 Sasolburg, Vereeniging, Natalspruit, Germiston, Voslorus, Daveyton, Witbank or via Indwe, Dordrecht, Jamestown, Aliwal

4) not available

6)

North, Rouxville, Smithfield, Redersburg, Bloemfontein, join N1 via Wynburg, Ventersburg, Kroonstad, Pretoria, Polokwane, or via Brandfort, Theunissen, Welkom, Virginia, Orkney, Klerksdorp, Ventersdorp, Rustenburg, Northern, Thabazimbi, Liphalele, or via Parys, Fochville Carletonville to Johannesburg and return either way

1) AOECCHLB11265 2) N.S. MVIMBI-SOMERSALL 6 7011290614080

New OL

3) NONESI MALL, VICTORIA ROAD, P.O. BOX 803, QUEENSTOWN, 5310 QUEENSTOWN UNCEDO TAXI ASSOCIATION

5) 1 x 15 (Seating)

- 7.1.) Proposed List of Routes
- 7.1.1.) Minibus taxi-type service
- 7.1.1.1. Queenstown (Origin), Queenstown (Destination) ecbrcchd108(3100HT3100HT00046119)From authorized Queenstown Rank, along Victoria Road to Mlungisi and return.
- 7.1.1.2. Queenstown (Origin), Ilinge (Queenstown) (Destination) ecbrcchd109(3100HT320AGM00046120)From authorized Queenstown rank, along N6 to Lessyton, Ezibeleni and Ilinge and return.
- 7.1.1.3. Queenstown (Origin), Thornhill (Tsolwana Rural) (Destination) ecbrcchd110(3100HT3200IJ10046121)From authorized Queenstown Rank, along R61 to Thornhill Rank and return.
- 7.1.1.4. Queenstown (Origin), Whittlesea/Sada (Destination) ecbrcchd111(3100HT3100MO00046122)From authorized Queenstown Rank, along N6, join R67 to authorized Whittlesea Rank and return.
- 7.1.1.5. Queenstown (Origin), Cofimvaba (Destination) ecbrcchd112(3100HT31003910046123)From authorized Queenstown Rank, along N6, join R61 to Cofimvaba Rank and return.
- 7.1.1.6. Queenstown (Origin), Butterworth (Destination) ecbrcchd113(3100HT31002F10046124)From authorized Queenstown Rank, along N6, along R61, join Tsomo Raod via Nqamakwe to Ndabakazi junction, join N2 to authorized Butterworth Rank and return.
- 7.1.1.7. Queenstown (Origin), Tarkastad (Destination) ecbrcchd114(3100HT3100KJ10046125)From authorized Queenstown Rank, along R61 to Tarkastad and return.
- 7.1.1.8. Queenstown (Origin), Cradock (Destination) ecbrcchd115(3100HT31003H10046126)From authorized Queenstown Rank, along R61 via Tarkastad to Cradock and return.
- 7.1.1.9. Queenstown (Origin), King Williams Town (Destination) ecbrcchd116(3100HT31009P10046127)From authorized Queenstown Rank, along N6 to Stutterheim, join R346 to authorized King Williams Town Rank and return.
- 7.1.1.1 Queenstown (Origin), Mdantsane (East London) (Destination) ecbrcchd117(3100HT3204IW10046128)From authorized Queenstown Rank, along N6 to Stutterheim, join R346 to King Williams Town, along N2 to authorized Mdantsane Rank and return.
- 7.1.1.1 Queenstown (Origin), East London (Destination) ecbrcchd118(3100HT31004U10046129)From authorized Queenstown Rank, along N6 via Stutterheim, join Northeast Expressway, along Fitzpatrick Road to authorized East London Rank and return.
- 7.1.1.1 Queenstown (Origin), Lady Frere (Destination) ecbrcchd119(3100HT3100BC10046130)From authorized Queenstown Rank, along N6, join R396 to authorized Lady Frere Rank and return.
- 7.1.1.1 Queenstown (Origin), Dordrecht (Destination) ecbrcchd120(3100HT31004H10046131)From authorized Queenstown Rank, along R392 to authorized Dordrecht Rank and return.
- 7.1.1.1 Queenstown (Origin), Sterkstroom (Destination) ecbrcchd121(3100HT3100K210046132)From authorized Queenstown Rank, along N6, join R56 to authorized Sterkstroom Rank and return.
- 7.1.1.1 Queenstown (Origin), Steynsburg (Destination) ecbrcchd122(3100HT3100K310046133)From authorized Queenstown Rank, along N6, join R56 via Molteno to authorized Steynsburg Rank and return.
- 7.1.1.1 Queenstown (Origin), Burgersdorp (Destination) ecbrcchd123(3100HT31002C10046134)From authorized Queenstown Rank, along N6, join R56 to Molteno, along R397 to authorized Burgersdorp Rank and return.
- 7.1.1.1 Queenstown (Origin), Port Elizabeth (Destination) ecbrcchd124(3100HT3100NP10046135)From authorized Queenstown Rank, along N6 to R61, along R61 to R67, along R67 via Whittlesea, join N2 via Grahamstown to authorized Port Elizabeth Rank and return.

- 7.1.1.1 Queenstown (Origin), George (Destination) ecbrcchd125(3100HT41006410046136)From authorized Queenstown Rank, along N6 to R61, along R61 to R67, along R67 via Whittlesea, join N2 via Grahamstown, Port Elizabeth and Knysna to authorized George Rank and return.
- 7.1.1.1 Queenstown (Origin), George (Destination) ecbrcchd126(3100HT41006410046137)From authorized Queenstown Rank, along N6, along R61 via Cradock, join N9, along N9 via Graaff Reinet and Uniondale, join N12, along N12 to authorized George Rank and return.
- 7.1.1.2 Queenstown (Origin), Mosselbay (Destination) ecbrcchd127(3100HT4100EE10046139)From authorized Queenstown Rank, along N6 to R61, along R61 to R67, along R67 via Whittlesea, join N2 via Grahamstown, Port Elizabeth and George to authorized Mosselbay Rank and return.
- 7.1.1.2 Queenstown (Origin), Mosselbay (Destination) ecbrcchd128(3100HT4100EE10046140)From authorized Queenstown Rank, along N6, along R61 via Cradock, join N9, along N9 via Graaff Reinet and Uniondale, join N12, along N12 to George, along N2 to authorized Mosselbay Rank and return.
- 7.1.1.2 Queenstown (Origin), Cape Town CBD (City of Cape Town) (Destination) ecbrcchd129(3100HT4209SS10046141)From authorized Queenstown Rank, along N6, join R61, join R67 via Whittlesea, join N2 via Grahamstown and Somerset West to authorized Cape Town Rank and return.
- 7.1.1.2 Queenstown (Origin), Cape Town CBD (City of Cape Town) (Destination) ecbrcchd130(3100HT4209SS10046142)From authorized Queenstown Rank, along N6, join R61 via Cradock, join N9 via Graaff-Reinet and Uniondale, join N12 to Geoge, along N2 via Mossel Bay and Somerset West to authorized Cape Town Rank and return.
- 7.1.1.2 Queenstown (Origin), Cape Town CBD (City of Cape Town) (Destination) ecbrcchd131(3100HT4209SS10046143)From authorized Queenstown Rank, along N6, join R61 via Cradock, join N9 to Aberdeen, along R61 to Beaufort West, along N1 via Laingsburg and Paarl to authorized Cape Town Rank and return.
- 7.1.1.2 Queenstown (Origin), Sterkspruit (Destination) ecbrcchd132(3100HT3100K110046144)From authorized Queenstown Rank, along N6 via Jamestown to Aliwal North, along R58, along R392 via Herschel to authorized Sterkspruit Rank and return.
- 7.1.1.2 Queenstown (Origin), Welkom (Destination) ecbrcchd133(3100HT7100MF10046145)From authorized Queenstown Rank, along N6 via Aliwal North to Bloemfontein, along R30 via Theunissen to authorized Welkom Rank and return.
- 7.1.1.2 Queenstown (Origin), Johannesburg Other (Johannesburg South) (Destination) ecbrcchd134(3100HT12059J10046147)From authorized Queenstown Rank, along N6 via Aliwal North and Smithfield, join the N1 and bypass Bloemfontein, along N1 via Kroonstad and the Kroonval Toll Gate to authorized Johannesburg Rank and return.
- 7.1.1.2 Queenstown (Origin), Johannesburg Other (Johannesburg South) (Destination) ecbrcchd135(3100HT12059J10046148)From authorized Queenstown Rank, along N6 via Aliwal North to Bloemfontein, along R30 via Theunissen and Orkney to Klerksdorp, along N12 via Potchefstroom to authorized Johannesburg Rank and return.
- 7.1.1.2 Queenstown (Origin), Umtata (Destination) ecbrcchd136(3100HT3100LI10046149)From authorized Queenstown Rank, along N6, along R61, join Tsomo Raod via Nqamakwe to Ndabakazi junction, join N2, join Tsomo Raod via Nqamakwe to Ndabakazi junction, join N2 via Butterworth to authorized Umtata Rank and return.
- 7.1.1.3 Queenstown (Origin), Umtata (Destination) ecbrcchd137(3100HT3100LI10046150)From authorized Queenstown Rank, along N6, along R61 via Cofimvaba and Engcobo to authorized Umtata Rank and return.
- 7.1.1.3 Queenstown (Origin), Durban CBD (Durban Metro) (Destination) ecbrcchd138(3100HT2206LS10046151)From authorized Queenstown Rank, along N6, along R61 via Cofimvaba to Umtata, along N2 via Qumbu and Mount Frere, bypassing Kokstad, along R56 via Umzimkulu and Pietermaritzburg, along N3 to authorized Durban Rank and return.

1) AOECCHLB11266 2) I.M Kelepu 5012225699081 2

3) PO BOX 1524, QUEENSTOWN, QUEENSTOWN, 5320 QUEENSTOWN UNCEDO TAXI ASSOCIATION

4) not available New OL

5) 1 x 15 (Seating)

7.1.) Proposed List of Routes

- 7.1.1.) Minibus taxi-type service
- 7.1.1.1. Queenstown (Origin), Queenstown (Destination) ecbrcchd108(3100HT3100HT00046119)From authorized Queenstown Rank, along Victoria Road to Mlungisi and return.

- 7.1.1.2. Queenstown (Origin), Ilinge (Queenstown) (Destination) ecbrcchd109(3100HT320AGM00046120)From authorized Queenstown rank, along N6 to Lessyton, Ezibeleni and Ilinge and return.
- 7.1.1.3. Queenstown (Origin), Thornhill (Tsolwana Rural) (Destination) ecbrcchd110(3100HT3200IJ10046121)From authorized Queenstown Rank, along R61 to Thornhill Rank and return.
- 7.1.1.4. Queenstown (Origin), Whittlesea/Sada (Destination) ecbrcchd111(3100HT3100MO00046122)From authorized Queenstown Rank, along N6, join R67 to authorized Whittlesea Rank and return.
- 7.1.1.5. Queenstown (Origin), Cofimvaba (Destination) ecbrcchd112(3100HT31003910046123)From authorized Queenstown Rank, along N6, join R61 to Cofimvaba Rank and return.
- 7.1.1.6. Queenstown (Origin), Butterworth (Destination) ecbrcchd113(3100HT31002F10046124)From authorized Queenstown Rank, along N6, along R61, join Tsomo Raod via Nqamakwe to Ndabakazi junction, join N2 to authorized Butterworth Rank and return
- 7.1.1.7. Queenstown (Origin), Tarkastad (Destination) ecbrcchd114(3100HT3100KJ10046125)From authorized Queenstown Rank, along R61 to Tarkastad and return.
- 7.1.1.8. Queenstown (Origin), Cradock (Destination) ecbrcchd115(3100HT31003H10046126)From authorized Queenstown Rank, along R61 via Tarkastad to Cradock and return.
- 7.1.1.9. Queenstown (Origin), King Williams Town (Destination) ecbrcchd116(3100HT31009P10046127)From authorized Queenstown Rank, along N6 to Stutterheim, join R346 to authorized King Williams Town Rank and return.
- 7.1.1.1 Queenstown (Origin), Mdantsane (East London) (Destination) ecbrcchd117(3100HT3204IW10046128)From authorized Queenstown Rank, along N6 to Stutterheim, join R346 to King Williams Town, along N2 to authorized Mdantsane Rank and return.
- 7.1.1.1 Queenstown (Origin), East London (Destination) ecbrcchd118(3100HT31004U10046129)From authorized Queenstown Rank, along N6 via Stutterheim, join Northeast Expressway, along Fitzpatrick Road to authorized East London Rank and return.
- 7.1.1.1 Queenstown (Origin), Lady Frere (Destination) ecbrcchd119(3100HT3100BC10046130)From authorized Queenstown Rank, along N6, join R396 to authorized Lady Frere Rank and return.
- 7.1.1.1 Queenstown (Origin), Dordrecht (Destination) ecbrcchd120(3100HT31004H10046131)From authorized Queenstown Rank, along R392 to authorized Dordrecht Rank and return.
- 7.1.1.1 Queenstown (Origin), Sterkstroom (Destination) ecbrcchd121(3100HT3100K210046132)From authorized Queenstown Rank, along N6, join R56 to authorized Sterkstroom Rank and return.
- 7.1.1.1 Queenstown (Origin), Steynsburg (Destination) ecbrcchd122(3100HT3100K310046133)From authorized Queenstown Rank, along N6, join R56 via Molteno to authorized Steynsburg Rank and return.
- 7.1.1.1 Queenstown (Origin), Burgersdorp (Destination) ecbrcchd123(3100HT31002C10046134)From authorized Queenstown Rank, along N6, join R56 to Molteno, along R397 to authorized Burgersdorp Rank and return.
- 7.1.1.1 Queenstown (Origin), Port Elizabeth (Destination) ecbrcchd124(3100HT3100NP10046135)From authorized Queenstown Rank, along N6 to R61, along R61 to R67, along R67 via Whittlesea, join N2 via Grahamstown to authorized Port Elizabeth Rank and return.
- 7.1.1.1 Queenstown (Origin), George (Destination) ecbrcchd125(3100HT41006410046136)From authorized Queenstown Rank, along N6 to R61, along R61 to R67, along R67 via Whittlesea, join N2 via Grahamstown, Port Elizabeth and Knysna to authorized George Rank and return.
- 7.1.1.1 Queenstown (Origin), George (Destination) ecbrcchd126(3100HT41006410046137)From authorized Queenstown Rank, along N6, along R61 via Cradock, join N9, along N9 via Graaff Reinet and Uniondale, join N12, along N12 to authorized George Rank and return.
- 7.1.1.2 Queenstown (Origin), Mosselbay (Destination) ecbrcchd127(3100HT4100EE10046139)From authorized Queenstown Rank, along N6 to R61, along R61 to R67, along R67 via Whittlesea, join N2 via Grahamstown, Port Elizabeth and George to authorized Mosselbay Rank and return.
- 7.1.1.2 Queenstown (Origin), Mosselbay (Destination) ecbrcchd128(3100HT4100EE10046140)From authorized Queenstown Rank, along N6, along R61 via Cradock, join N9, along N9 via Graaff Reinet and Uniondale, join N12, along N12 to George, along N2 to authorized Mosselbay Rank and return.
- 7.1.1.2 Queenstown (Origin), Cape Town CBD (City of Cape Town) (Destination) ecbrcchd129(3100HT4209SS10046141)From

563

- authorized Queenstown Rank, along N6, join R61, join R67 via Whittlesea, join N2 via Grahamstown and Somerset West to authorized Cape Town Rank and return.
- 7.1.1.2 Queenstown (Origin), Cape Town CBD (City of Cape Town) (Destination) ecbrcchd130(3100HT4209SS10046142)From authorized Queenstown Rank, along N6, join R61 via Cradock, join N9 via Graaff-Reinet and Uniondale, join N12 to Geoge, along N2 via Mossel Bay and Somerset West to authorized Cape Town Rank and return.
- 7.1.1.2 Queenstown (Origin), Cape Town CBD (City of Cape Town) (Destination) ecbrcchd131(3100HT4209SS10046143)From authorized Queenstown Rank, along N6, join R61 via Cradock, join N9 to Aberdeen, along R61 to Beaufort West, along N1 via Laingsburg and Paarl to authorized Cape Town Rank and return.
- 7.1.1.2 Queenstown (Origin), Sterkspruit (Destination) ecbrcchd132(3100HT3100K110046144)From authorized Queenstown Rank, along N6 via Jamestown to Aliwal North, along R58, along R392 via Herschel to authorized Sterkspruit Rank and return.
- 7.1.1.2 Queenstown (Origin), Welkom (Destination) ecbrcchd133(3100HT7100MF10046145)From authorized Queenstown Rank, along N6 via Aliwal North to Bloemfontein, along R30 via Theunissen to authorized Welkom Rank and return.
- 7.1.1.2 Queenstown (Origin), Johannesburg Other (Johannesburg South) (Destination) ecbrcchd134(3100HT12059J10046147)From authorized Queenstown Rank, along N6 via Aliwal North and Smithfield, join the N1 and bypass Bloemfontein, along N1 via Kroonstad and the Kroonval Toll Gate to authorized Johannesburg Rank and return.
- 7.1.1.2 Queenstown (Origin), Johannesburg Other (Johannesburg South) (Destination) ecbrcchd135(3100HT12059J10046148)From authorized Queenstown Rank, along N6 via Aliwal North to Bloemfontein, along R30 via Theunissen and Orkney to Klerksdorp, along N12 via Potchefstroom to authorized Johannesburg Rank and return
- 7.1.1.2 Queenstown (Origin), Umtata (Destination) ecbrcchd136(3100HT3100LI10046149)From authorized Queenstown Rank, along N6, along R61, join Tsomo Raod via Nqamakwe to Ndabakazi junction, join N2, join Tsomo Raod via Nqamakwe to Ndabakazi junction, join N2 via Butterworth to authorized Umtata Rank and return.
- 7.1.1.3 Queenstown (Origin), Umtata (Destination) ecbrcchd137(3100HT3100LI10046150)From authorized Queenstown Rank, along N6, along R61 via Cofimvaba and Engcobo to authorized Umtata Rank and return.
- 7.1.1.3 Queenstown (Origin), Durban CBD (Durban Metro) (Destination) ecbrcchd138(3100HT2206LS10046151)From authorized Queenstown Rank, along N6, along R61 via Cofimvaba to Umtata, along N2 via Qumbu and Mount Frere, bypassing Kokstad, along R56 via Umzimkulu and Pietermaritzburg, along N3 to authorized Durban Rank and return.

1) AOECCHLB112662) S M Dlikilili 6110075688086 3 3) P.O.BOX 59, LADY FRERE, LADY FRERE, 5410 Lady Frere Taxi Association

4) not available New OL

5) 1 x 13 (Seating)
Gazette Number: CHRIS HANI (20 Oct 2015)

7.1.) Proposed List of Routes

7.1.1.) Minibus taxi-type service

- 7.1.1.1. Lady Frere (Origin), Askeaton (Emalahleni Rural) (Destination) ecbrcchd046(3100BC320AGP00046024)From authorized Lady Frere Rank, along R396 to Mkapusi, Driver's Drift and Askeaton and return.
- 7.1.1.2. Lady Frere (Origin), Bolotwa (Destination) ecbrcchd047(3100BC3100NY10046025)From authorized Lady Frere Rank, along R396, join unmarked gravel road to Bolotwa and return.
- 7.1.1.3. Lady Frere (Origin), Indwe (Destination) ecbrcchd048(3100BC31008I00046026)From authorized Lady Frere Rank, along R396, join secondary road to Indwe Rank and return.
- 7.1.1.4. Lady Frere (Origin), Cofimvaba (Destination) ecbrcchd049(3100BC31003910046027)From authorized Lady Frere Rank, along R396, join unmarked gravel road, join R61 to Cofimvaba Rank and return.
- 7.1.1.5. Lady Frere (Origin), Queenstown (Destination) ecbrcchd050(3100BC3100HT10046028)From authorized Lady Frere Rank, along R396 to authorized Queenstown Rank and return.
- 7.1.1.6. Lady Frere (Origin), King Williams Town (Destination) ecbrcchd051(3100BC31009P10046029)From authorized Lady Frere Rank, along R396 to Queenstown, along N6 to Stutterheim, along R346 to authorized King Williams Town Rank and return.
- 7.1.1.7. Lady Frere (Origin), East London (Destination) ecbrcchd052(3100BC31004U10046030)From authorized Lady Frere

- Rank, along R396 to Queenstown, along N6, join Northeast Expressway to authorized East London Rank and return.
- 7.1.1.8. Lady Frere (Origin), Cala (Destination) ecbrcchd053(3100BC31002G10046031)From authorized Lady Frere Rank, along R396 to Cala Rank and return.
- 7.1.1.9. Lady Frere (Origin), Umtata (Destination) ecbrcchd054(3100BC3100LI10046032)From authorized Lady Frere Rank, along R396, join unmarked gravel road to R61 via Cofimvaba to authorized Umtata Rank and return.
- 7.1.1.1 Lady Frere (Origin), Sterkspruit (Destination) ecbrcchd055(3100BC3100K110046033)From authorized Lady Frere Rank, along R396 to Elliot, along R58 via Barkly East, join R392 to authorized Sterkspruit Rank and return.
- 7.1.1.1 Lady Frere (Origin), Port Elizabeth (Destination) ecbrcchd056(3100BC3100NP10046034)From authorized Lady Frere Rank, along R396 to Queenstown, along N6 via Stutterheim, join R346 to King Williams Town, along N2 via Grahamstown to authorized Port Elizabeth Rank and return.
- 7.1.1.1 Lady Frere (Origin), George (Destination) ecbrcchd057(3100BC41006410046035)From authorized Lady Frere Rank, along R396 to Queenstown, along N6 via Stutterheim, join R346 to King Williams Town, along N2 via Grahamstown, Port Elizabeth and Knysna to authorized George Rank and return.
- 7.1.1.1 Lady Frere (Origin), Mosselbay (Destination) ecbrcchd058(3100BC4100EE10046036)From authorized Lady Frere Rank, along R396 to Queenstown, along N6 via Stutterheim, join R346 to King Williams Town, along N2 via Port Elizabeth and George to authorized Mosselbay Rank and return.
- 7.1.1.1 Lady Frere (Origin), Paarl (Destination) ecbrcchd059(3100BC4100GH10046037)From authorized Lady Frere Rank, along R396 to Queenstown, along R61 via Cradock, join N9 to Aberdeen, along R61 to Beaufort West, along N1 via Laingsburg to authorized Paarl Rank and return.
- 7.1.1.1 Lady Frere (Origin), Cape Town CBD (City of Cape Town) (Destination) ecbrcchd060(3100BC4209SS10046038)From authorized Lady Frere Rank, along R396 to Queenstown, along N6 via Stutterheim, join R346 to King Williams Town, along N2 via Port Elizabeth, Mosselbay and Somerset West to authorized Cape Town Rank and return.
- 7.1.1.1 Lady Frere (Origin), Cape Town CBD (City of Cape Town) (Destination) ecbrcchd061(3100BC4209SS10046039)From authorized Lady Frere Rank, along R396 to Queenstown, along R61 via Cradock, join N9 to Aberdeen, along R61 to Beaufort West, along N1 via Laingsburg and Paarl to authorized Cape Town Rank and return.
- 7.1.1.1 Lady Frere (Origin), Welkom (Destination) ecbrcchd062(3100BC7100MF10046040)From authorized Lady Frere Rank, along R396 to Elliot, along R58 via Barkley East to Aliwal North, along N6 to Bloemfontein, along R30 via Theunissen to authorized Welkom Rank and return.
- 7.1.1.1 Lady Frere (Origin), Johannesburg Other (Johannesburg South) (Destination) ecbrcchd063(3100BC12059J10046041)From authorized Lady Frere Rank, along R396 to Elliot, along R58 via Barkley East to Aliwal North, along N6, join N1 bypassing Bloemfontein via Kroonstad and Vanderbijlpark to authorized Johannesburg Rank and return.
- 7.1.1.1 Lady Frere (Origin), Johannesburg Other (Johannesburg South) (Destination) ecbrcchd064(3100BC12059J10046042)From authorized Lady Frere Rank, along R396 to Elliot, along R58 via Barkley
 East to Aliwal North, along N6 to Bloemfontein, along R30 via Theunissen and Orkney to Klerksdorp, along N12 via
 Potchefstroom to authorized Johannesburg Rank and return.
- 7.1.1.2 Lady Frere (Origin), Durban Metro (Destination) ecbrcchd065(3100BC21004R10046043)From authorized Lady Frere Rank, along unmarked gravel road, along R61 via Cofimvaba to Umtata, along N2 via Port Shepstone to authorized Durban Rank and return.
- 7.1.1.2 Lady Frere (Origin), Musina Rural (Destination) ecbrcchd0650(3100BC5100EP10199027)From Lady Frere Taxi Rank join R396 via Queenstown, join N6 via Jamestown, Aliwal North, Rouxville, Smithfield, Reddersburg, Bloemfontein, or join N8 via Kimberley, join N1 via Ventersburg, Kroonstad, or join R26 via Zastron, Wepener, join R702 vis Dewetsdorp, or join R26 via Hobhouse, Tweespruit, join R707 via Senekal, Petrustein, Helbron, Vereeniging, Meyerton, Alberton, Germiston, Boksburg, Benoni, Brakpan, Springs, Kempton Park, Tembisa, Sandton, Randburg, Krugersdorp, Randfontein, Johannesburg, Soweto, Westonaria, Carletonville, Rustenburg, or join R30 via Virginia, Welkom, Odendaalrus, Bothaville, Orkney, Stilfontein, Kleksdorp, Potchestroom, Sasolburg, Sebokeng, Vandebilpark, Lichtenburg, Swartruggens, Pretoria, or join R26 via Hobhouse, Lady Brand, Ficksburg, Fourisburg, Bethlehem, Harrismith, Vrede, Standerton, Ermelo, join N17 via Bethal, Secunda, Middelburg, join N4 via Komatipoort, or join R392 via Dordrecht, Indwe, Cala, join R56 via Elliot, Ugie, Maclear, Mount Fletcher, Matatiele, Kokstad, or join R61 via Cofimvaba, Engcobo, or join R409 via Tsomo, join N2 via Butterworth, Idutywa, Umtata, Tsolo, Qumbu, Kokstad, join R56 via Umzimkulu, Harding, Port Shepstone, Richmond, Durban, Richards Bay, Howick, Escourt, Ladysmith, or via Marikana, Britz, Garankuwa, Mabopane, Themba, Warmbath, Madimolle, Polokwane, Mokopane to Musina and return either way
- 7.1.1.2 Lady Frere Taxi Rank (Origin), Cape Town Taxi Rank(Cape Town) (Destination) ecbrcchd0651(30014K4000WB10199034)From Lady Frere Taxi Rank join R396 via Queenstown, join R61 via Tarkastad,

Cradock, join N9 via GraafF-Reinet, Aberdeen, or join N6 via Cartcath, Stuttereim, King William's Town, Bisho, East London, join R72 via Port Alfred, Alexandria, or join R61 via Beafort West, join N1 via Lainsburg, Worcester, Wellington, Paarl, Durbanville, Bellville, Milnerton, Kraaifontein, Kuilsriver, Stellenbosch, or join R67 via Whittlesea, Fort Beaufort, Grahamstown, join N2 via Port Elizabeth, Humansdorp, Plettenberg Bay, Knysna, Wilderness, George, Mosselbay, Riversdale, Heidelberg, Swellendam, join R60 via Montagu, or join R318 via Ashton, Villiersdorp, join N2 via Caledon, Cansbaai, Hermanus, Grabouw, Somerset West, Strand, or join R397 via Molteno, Burgersdorp, Bethulie, join R56 via Stynsburg, Middelburg, Hanover, De Aar, Britstown, Upington, Springbok, Malmersbury, Houtbay, Simonstown, or join N9 via Arbedeen, Willowmore, Uniondale, join N12 via Oudshoorn, join R62 via Ladysmith or via Ceres, Wellington, Boland Areas, Khayelitsha, Nyanga, Phillipi, Langa to Cape Town and return either way.

7.1.1.2 Lady Frere AA (Lady Frere) (Origin), Lady Frere Taxi Rank (Destination) - ecbrcchd0652(3201IO30014K00199035)From Percy, Trust, Hala No. 1 Hala No. 2 or join Secondary Road towards Indwe or unmarked gravel road via Maqashu, Ezingqolweni, Lower Ndonga, Seplan, Lubisi, Askeaton, or from Ngcuka, Ngqoko, Bengu, Lanti, Mbinzana, Luqolo, Rwantsana, Tshatshu, Nkolonga, Sikhwanqeni, Nqiningana, Bolotwa, Mpotulo, Xonxa, Kundulu, Gqebenya, Matyantya, Macibini, Mckaysnek, Dubeni, Mtsheko, or from Cacadu, Mount Arthur, Makapusi, Jojweni, Vaalbank, Zingquthu, Swartwater, Qoqodala, Tsembeyi, Buffeldorrens, Mgqukhwebe, Bankies, Mhlanga, Macubeni, Guba, Maqubela, Greyspan, Cumakala, Ngqanda to Lady Frere and return either way.

1) AOECCHLB11266 2) S M Dlikilili 6110075688086

3) P.O.BOX 59, LADY FRERE, LADY FRERE, 5410 Lady Frere Taxi Association

4) not available New OL

5) 1 x 13 (Seating)

6)

- 7.1.) Proposed List of Routes
- 7.1.1.) Minibus taxi-type service
- 7.1.1.1. Lady Frere (Origin), Askeaton (Emalahleni Rural) (Destination) ecbrcchd046(3100BC320AGP00046024)From authorized Lady Frere Rank, along R396 to Mkapusi, Driver's Drift and Askeaton and return.
- 7.1.1.2. Lady Frere (Origin), Bolotwa (Destination) ecbrcchd047(3100BC3100NY10046025)From authorized Lady Frere Rank, along R396, join unmarked gravel road to Bolotwa and return.
- 7.1.1.3. Lady Frere (Origin), Indwe (Destination) ecbrcchd048(3100BC31008I00046026)From authorized Lady Frere Rank, along R396, join secondary road to Indwe Rank and return.
- 7.1.1.4. Lady Frere (Origin), Cofimvaba (Destination) ecbrcchd049(3100BC31003910046027)From authorized Lady Frere Rank, along R396, join unmarked gravel road, join R61 to Cofimvaba Rank and return.
- 7.1.1.5. Lady Frere (Origin), Queenstown (Destination) ecbrcchd050(3100BC3100HT10046028)From authorized Lady Frere Rank, along R396 to authorized Queenstown Rank and return.
- 7.1.1.6. Lady Frere (Origin), King Williams Town (Destination) ecbrcchd051(3100BC31009P10046029)From authorized Lady Frere Rank, along R396 to Queenstown, along N6 to Stutterheim, along R346 to authorized King Williams Town Rank and return.
- 7.1.1.7. Lady Frere (Origin), East London (Destination) ecbrcchd052(3100BC31004U10046030)From authorized Lady Frere Rank, along R396 to Queenstown, along N6, join Northeast Expressway to authorized East London Rank and return.
- 7.1.1.8. Lady Frere (Origin), Cala (Destination) ecbrcchd053(3100BC31002G10046031)From authorized Lady Frere Rank, along R396 to Cala Rank and return.
- 7.1.1.9. Lady Frere (Origin), Umtata (Destination) ecbrcchd054(3100BC3100LI10046032)From authorized Lady Frere Rank, along R396, join unmarked gravel road to R61 via Cofimvaba to authorized Umtata Rank and return.
- 7.1.1.1 Lady Frere (Origin), Sterkspruit (Destination) ecbrcchd055(3100BC3100K110046033)From authorized Lady Frere Rank, along R396 to Elliot, along R58 via Barkly East, join R392 to authorized Sterkspruit Rank and return.
- 7.1.1.1 Lady Frere (Origin), Port Elizabeth (Destination) ecbrcchd056(3100BC3100NP10046034)From authorized Lady Frere Rank, along R396 to Queenstown, along N6 via Stutterheim, join R346 to King Williams Town, along N2 via Grahamstown to authorized Port Elizabeth Rank and return.
- 7.1.1.1 Lady Frere (Origin), George (Destination) ecbrcchd057(3100BC41006410046035)From authorized Lady Frere Rank, along R396 to Queenstown, along N6 via Stutterheim, join R346 to King Williams Town, along N2 via Grahamstown, Port Elizabeth and Knysna to authorized George Rank and return.
- 7.1.1.1 Lady Frere (Origin), Mosselbay (Destination) ecbrcchd058(3100BC4100EE10046036)From authorized Lady Frere Rank, along R396 to Queenstown, along N6 via Stutterheim, join R346 to King Williams Town, along N2 via Port

Elizabeth and George to authorized Mosselbay Rank and return.

- 7.1.1.1 Lady Frere (Origin), Paarl (Destination) ecbrcchd059(3100BC4100GH10046037)From authorized Lady Frere Rank, along R396 to Queenstown, along R61 via Cradock, join N9 to Aberdeen, along R61 to Beaufort West, along N1 via Laingsburg to authorized Paarl Rank and return.
- 7.1.1.1 Lady Frere (Origin), Johannesburg Other (Johannesburg South) (Destination) ecbrcchd064(3100BC12059J10046042)From authorized Lady Frere Rank, along R396 to Elliot, along R58 via Barkley East to Aliwal North, along N6 to Bloemfontein, along R30 via Theunissen and Orkney to Klerksdorp, along N12 via Potchefstroom to authorized Johannesburg Rank and return.
- 7.1.1.1 Lady Frere (Origin), Durban Metro (Destination) ecbrcchd065(3100BC21004R10046043)From authorized Lady Frere Rank, along unmarked gravel road, along R61 via Cofimvaba to Umtata, along N2 via Port Shepstone to authorized Durban Rank and return.
- 7.1.1.1 Lady Frere (Origin), Cape Town CBD (City of Cape Town) (Destination) ecbrcchd060(3100BC4209SS10046038)From authorized Lady Frere Rank, along R396 to Queenstown, along N6 via Stutterheim, join R346 to King Williams Town, along N2 via Port Elizabeth, Mosselbay and Somerset West to authorized Cape Town Rank and return.
- 7.1.1.1 Lady Frere (Origin), Cape Town CBD (City of Cape Town) (Destination) ecbrcchd061(3100BC4209SS10046039)From authorized Lady Frere Rank, along R396 to Queenstown, along R61 via Cradock, join N9 to Aberdeen, along R61 to Beaufort West, along N1 via Laingsburg and Paarl to authorized Cape Town Rank and return.
- 7.1.1.1 Lady Frere (Origin), Welkom (Destination) ecbrcchd062(3100BC7100MF10046040)From authorized Lady Frere Rank, along R396 to Elliot, along R58 via Barkley East to Aliwal North, along N6 to Bloemfontein, along R30 via Theunissen to authorized Welkom Rank and return.
- 7.1.1.2 Lady Frere (Origin), Johannesburg Other (Johannesburg South) (Destination) ecbrcchd063(3100BC12059J10046041)From authorized Lady Frere Rank, along R396 to Elliot, along R58 via Barkley
 East to Aliwal North, along N6, join N1 bypassing Bloemfontein via Kroonstad and Vanderbijlpark to authorized
 Johannesburg Rank and return.
- 7.1.1.2 Lady Frere AA (Lady Frere) (Origin), Lady Frere Taxi Rank (Destination) ecbrcchd0652(3201IO30014K00199035)From Percy, Trust, Hala No. 1 Hala No. 2 or join Secondary Road towards Indwe or unmarked gravel road via Maqashu, Ezingqolweni, Lower Ndonga, Seplan, Lubisi, Askeaton, or from Ngcuka, Ngqoko, Bengu, Lanti, Mbinzana, Luqolo, Rwantsana, Tshatshu, Nkolonga, Sikhwanqeni, Nqiningana, Bolotwa, Mpotulo, Xonxa, Kundulu, Gqebenya, Matyantya, Macibini, Mckaysnek, Dubeni, Mtsheko, or from Cacadu, Mount Arthur, Makapusi, Jojweni, Vaalbank, Zingquthu, Swartwater, Qoqodala, Tsembeyi, Buffeldorrens, Mgqukhwebe, Bankies, Mhlanga, Macubeni, Guba, Maqubela, Greyspan, Cumakala, Ngqanda to Lady Frere and return either way.
- 7.1.1.2 Lady Frere Taxi Rank (Origin), Cape Town Taxi Rank(Cape Town) (Destination) ecbrcchd0651(30014K4000WB10199034)From Lady Frere Taxi Rank join R396 via Queenstown, join R61 via Tarkastad, Cradock, join N9 via GraafF-Reinet, Aberdeen, or join N6 via Cartcath, Stuttereim, King William's Town, Bisho, East London, join R72 via Port Alfred, Alexandria, or join R61 via Beafort West, join N1 via Lainsburg, Worcester, Wellington, Paarl, Durbanville, Bellville, Milnerton, Kraaifontein, Kuilsriver, Stellenbosch, or join R67 via Whittlesea, Fort Beaufort, Grahamstown, join N2 via Port Elizabeth, Humansdorp, Plettenberg Bay, Knysna, Wilderness, George, Mosselbay, Riversdale, Heidelberg, Swellendam, join R60 via Montagu, or join R318 via Ashton, Villiersdorp, join N2 via Caledon, Cansbaai, Hermanus, Grabouw, Somerset West, Strand, or join R397 via Molteno, Burgersdorp, Bethulie, join R56 via Stynsburg, Middelburg, Hanover, De Aar, Britstown, Upington, Springbok, Malmersbury, Houtbay, Simonstown, or join N9 via Arbedeen, Willowmore, Uniondale, join N12 via Oudshoorn, join R62 via Ladysmith or via Ceres, Wellington, Boland Areas, Khayelitsha, Nyanga, Phillipi, Langa to Cape Town and return either way.
- 7.1.1.2 Lady Frere (Origin), Musina Rural (Destination) ecbrcchd0650(3100BC5100EP10199027)From Lady Frere Taxi Rank join R396 via Queenstown, join N6 via Jamestown, Aliwal North, Rouxville, Smithfield, Reddersburg, Bloemfontein, or join N8 via Kimberley, join N1 via Ventersburg, Kroonstad, or join R26 via Zastron, Wepener, join R702 vis Dewetsdorp, or join R26 via Hobhouse, Tweespruit, join R707 via Senekal, Petrustein, Helbron, Vereeniging, Meyerton, Alberton, Germiston, Boksburg, Benoni, Brakpan, Springs, Kempton Park, Tembisa, Sandton, Randburg, Krugersdorp, Randfontein, Johannesburg, Soweto, Westonaria, Carletonville, Rustenburg, or join R30 via Virginia, Welkom, Odendaalrus, Bothaville, Orkney, Stilfontein, Kleksdorp, Potchestroom, Sasolburg, Sebokeng, Vandebilpark, Lichtenburg, Swartruggens, Pretoria, or join R26 via Hobhouse, Lady Brand, Ficksburg, Fourisburg, Bethlehem, Harrismith, Vrede, Standerton, Ermelo, join N17 via Bethal, Secunda, Middelburg, join N4 via Komatipoort, or join R392 via Dordrecht, Indwe, Cala, join R56 via Elliot, Ugie, Maclear, Mount Fletcher, Matatiele, Kokstad, or join R61 via Cofimvaba, Engcobo, or join R409 via Tsomo, join N2 via Butterworth, Idutywa, Umtata, Tsolo, Qumbu, Kokstad, join R56 via Umzimkulu, Harding, Port Shepstone, Richmond, Durban, Richards Bay, Howick, Escourt, Ladysmith, or via Marikana, Britz, Garankuwa, Mabopane, Themba, Warmbath, Madimolle, Polokwane, Mokopane to Musina and return either way

1) AOECCHLB11271 2) VUYO DERICK NTAMBO 74071855220**83** QAMATA A/A, SECRETS HILL LOCATION, 6 COFIMVABA, 5380 COFIMVABA TAXI ASSOCIATION

4) not available New OL 5) 1 x 15 (Seating)

6) Gazette Number: CHRIS HANI (20 Oct 2015)

- 7.1.) Proposed List of Routes
- 7.1.1.) Minibus taxi-type service
- 7.1.1.1. Cofimvaba (Origin), Cape Town CBD (City of Cape Town) (Destination) ecbrcud116(3100394209SS10047001)Taxi passengers and their personal effects from Cofimvaba taxi rank join R61 and N6 to Queenstown, Tarkastad, Cradock, Graafreinet join N9 to Arbdeen, Beaufort West, Langeen, Lainsburg, Tourism, Deperence, Worcester, Paarl, Khayelitsha, Langa, Gugulethu, Nyanga, Capetown and return the same route
- 7.1.1.2. Cofimvaba (Origin), Durban Metro (Destination) ecbrcud117(31003921004R10047002)From Cofimvaba taxi rank join R61 to Ngcobo, Umthatha, join N2 via Tsolo to Qumbu, Mt Frere, Mt'Ayliff, Kokstad, Umzimkhulu join R56 to Durban.
- 7.1.1.3. Cofimvaba (Origin), Pretoria (Destination) ecbrcud118(3100391100HM10047005)From Cofimvaba taxi rank join R61 and N6 to Queenstown, Jamestown Aliwal North, Rouxville, Smithfield, Reedersburg, Bloemfontein, Welkom, Orkney, Klerksdorp, Rustenburg, join N1 to Johannesburg, Kroonstad, Parys, Vereeniging, Sasol, Pretoria and retun.
- 7.1.1.4. Cofimvaba (Origin), East London (Destination) ecbrcud119(31003931004U10047006)From Cofimvaba taxi rank join R61 and T36 to Tsomo, Ngqamakwe, Ndabakazi, join N2 to Kei River to East London and return.
- 7.1.1.5. Cofimvaba (Origin), Butterworth (Destination) ecbrcud120(31003931002F10047007)From Cofimvaba taxi rank join R61 and T36 to Tsomo, NNdabakazi to Butterworth and return.
- 7.1.1.6. Cofimvaba (Origin), King Williams Town (Destination) ecbrcud121(31003931009P10047008)From Cofimvaba taxi rank join R61 and N6 to Cathcart, Stutterheim to King William's town and return
- 7.1.1.7. Cofimvaba (Origin), Port Elizabeth (Destination) ecbrcud122(3100393100NP10047009)From Cofimvaba taxi rank join T61 and N6 to Cathcart, Seymour, Fort Beafort, Grahamstown join N2 to Port Elizabeth and return on the same route with passengers.
- 1) AOECCHLB11271 2) VUYO DERICK NTAMBO 74071855220**83** QAMATA A/A, SECRETS HILL LOCATION, 8 COFIMVABA, 5380 COFIMVABA TAXI ASSOCIATION

4) not available New OL 5) 1 x 15 (Seating)

6) Gazette Number: CHRIS HANI (20 Oct 2015)

- 7.1.) Proposed List of Routes
- 7.1.1.) Minibus taxi-type service
- 7.1.1.1. Cofimvaba (Origin), Cape Town CBD (City of Cape Town) (Destination) ecbrcud116(3100394209SS10047001)Taxi passengers and their personal effects from Cofimvaba taxi rank join R61 and N6 to Queenstown, Tarkastad, Cradock, Graafreinet join N9 to Arbdeen, Beaufort West, Langeen, Lainsburg, Tourism, Deperence, Worcester, Paarl, Khayelitsha, Langa, Gugulethu, Nyanga, Capetown and return the same route
- 7.1.1.2. Cofimvaba (Origin), Durban Metro (Destination) ecbrcud117(31003921004R10047002)From Cofimvaba taxi rank join R61 to Ngcobo, Umthatha, join N2 via Tsolo to Qumbu, Mt Frere, Mt'Ayliff, Kokstad, Umzimkhulu join R56 to Durban.
- 7.1.1.3. Cofimvaba (Origin), Pretoria (Destination) ecbrcud118(3100391100HM10047005)From Cofimvaba taxi rank join R61 and N6 to Queenstown, Jamestown Aliwal North, Rouxville, Smithfield, Reedersburg, Bloemfontein, Welkom, Orkney, Klerksdorp, Rustenburg, join N1 to Johannesburg, Kroonstad, Parys, Vereeniging, Sasol, Pretoria and retun.
- 7.1.1.4. Cofimvaba (Origin), East London (Destination) ecbrcud119(31003931004U10047006)From Cofimvaba taxi rank join R61 and T36 to Tsomo, Ngqamakwe, Ndabakazi, join N2 to Kei River to East London and return.
- 7.1.1.5. Cofimvaba (Origin), Butterworth (Destination) ecbrcud120(31003931002F10047007)From Cofimvaba taxi rank join R61 and T36 to Tsomo, NNdabakazi to Butterworth and return.
- 7.1.1.6. Cofimvaba (Origin), King Williams Town (Destination) ecbrcud121(31003931009P10047008)From Cofimvaba taxi rank join R61 and N6 to Cathcart, Stutterheim to King William's town and return
- 7.1.1.7. Cofimvaba (Origin), Port Elizabeth (Destination) ecbrcud122(3100393100NP10047009)From Cofimvaba taxi rank join T61 and N6 to Cathcart, Seymour, Fort Beafort, Grahamstown join N2 to Port Elizabeth and return on the same route with passengers.

1) AOECCHLB11272 2) MZWANELE BATATU 6604046233089 3) 27 MARKET STREET, INDWE, INDWE, 5445 INDWE 0 TAXI ASSOCIATION

33

4) not available New OL 5) 1 x 15 (Seating)

6) Gazette Number: CHRIS HANI (20 Oct 2015)

- 7.1.) Proposed List of Routes
- 7.1.1.) Minibus taxi-type service
- 7.1.1.1. Indwe (Origin), Dordrecht (Destination) ecbrcchd038(31008I31004H00046016)From Indwe Rank, along R56, dropping off and picking up passengers at Farms, continue along R56 to Dordrecht Rank and return.
- 7.1.1.2. Indwe (Origin), Lady Frere (Destination) ecbrcchd039(31008I3100BC00046017)From Indwe Rank, along R56, dropping off and picking up passengers at Villages, join R396 to Villages, continue along R396 to Lady Frere Rank and return.
- 7.1.1.3. Indwe (Origin), Elliot (Destination) ecbrcchd040(31008I31005410046018)From Indwe Rank, along R56, dropping off and picking up passengers at Ida, continue along R56 to Elliot Rank and return.
- 7.1.1.4. Indwe (Origin), Cala (Destination) ecbrcchd041(31008I31002G10046019)From Indwe Rank, along R56, dropping off and picking up passengers at Villages, join R396 to Villages, continue along R396 to Cala Rank and return.
- 7.1.1.5. Indwe (Origin), Queenstown (Destination) ecbrcchd042(31008I3100HT10046020)From Indwe Rank, along R56, join R392, join R396 to authorized Queenstown Rank and return.
- 7.1.1.6. Indwe (Origin), Cape Town CBD (City of Cape Town) (Destination) ecbrcchd043(31008I4209SS10046021)From authorized indwe Rank, along R56 via Molteno to Middelburg, along R398 to N1, along N1 via Beaufort West and Laingsburg to authorized Cape Town Rank and return.
- 7.1.1.7. Indwe (Origin), Johannesburg Other (Johannesburg South) (Destination) ecbrcchd044(31008I12059J10046022)From authorized Indwe Rank, along R56, join N6 via Aliwal North and Smithfield, join the N1 and bypass Bloemfontein, along N1 via Kroonstad to authorized Johannesburg Rank and return.
- 7.1.1.8. Indwe (Origin), Durban Metro (Destination) ecbrcchd045(31008I21004R10046023)From authorized Indwe Rank, along R56 via Elliot, along R396 via Maclear and Tsolo, join N2 via Port Shepstone to authorized Durban Rank and return.
- 7.1.1.9. Indwe Taxi Rank (Origin), Cape Town Taxi Rank(Cape Town) (Destination) ecbrcchd0046(30013C4000WB10201398)From Indwe Taxi Rank join R56 towards Dordrecht, Molteno, Steynsburg, Middleburg, join N10 via Hannover, join N1 via Richmond, Three Sisters, Beaufort West, Laingsburg, Worcester, Paarl or join N9 via Graaff-Reinet, Arbedeen or join R392 via Queenstown or join R61 via Tarkastad, Cradock or join R67 via Whittlesea, Fortbeaufort, Grahamstown, join N2 towards Port Elizabeth, Humansdorp, Plettenberg bay, Knysna, Wilderness, George, Mosselbay, Riversdale, Heidelberg, Swellendam, join R318 via Montagu, Robertson, Ashton, Villersdorp, Caledon, Cansbaai, Harmanus, Grabouw, Somerset West, Strand, Ceres, Boland Areas, Khayelitsha, Nyanga, Phillipi, Langa, Mfuleni, Mitchelsplain or join R56 via De Aar, Britstown, Prieska, Upington or join N7 via Malmasberry, Houtbay, Simonstown or join N9 via Willowmore, Uniondale or join N12 via Oudtshoorn, Ladysmith to Cape Town Taxi Rank and return either way on the same route.
- 7.1.1.1 Indwe Taxi Rank (Origin), MESSINA TAXI RANK (Destination) ecbrcchd0047(30013C5001CQ10201400)From Indwe Taxi Rank join R56 via Dordrecht join N6 via Jamestown, Aliwal North, Rouxville, Smithfield, Redersburg, Bloemfontein join N1 via Ventersburg, Kroonstad, Johannesburg or join R56 via Elliot, Barkley East, turn right via Sterkspruit, Zastron, Wepener, Lady Brand, Dewetsdorp, Hobhouse, Tweespruit, Senekal, Petrustein, Helbron, Sasolburg, Vereeniging, Germiston, Meyerton, Alberton, Boksburg, Benoni, Brakpan, Springs, Kempton Park, Tembisa, Sandton, Randburg, Krugersdorp, Roodepoort, Randfontein, Soweto, Westonaria, Carletonville, Rustenburg, Marikana, Brits, Garankuwa, Mabopane, Themba, Modimolle or join R30 via Virginia, Welkom, Odendaalsrus, Bothaville, Orkney, Stilfontein, Klerksdorp, Potchefstroom, Sebokeng, Vanderbeilpark, Lichtenburg, Parys, Foschville, Evaton, Nigel, Springs or join R26 via Lady brand, Ficksburg, Fouriesburg, Bethlehem, Harrismith, Vrede, Standerton, Ermelo join N17 via Bethel, Secunda join R35 via Middleburg join N4 towards via Komatipoort to Musina and return either way on the same route.
- 7.1.1.1 Indwe Taxi Rank (Origin), Durban Taxi Rank (Destination) ecbrcchd0048(30013C20018410201403)From Indwe Taxi Rank join R56 via Elliot, Ugie, Maclear, Mount Fletcher, Matatiele, Kokstad or towards Tsolo join N2 via Engcobo, Umtata, Qumbu, Mount Ayliff or towards UMzimkhulu, Harding, Port Shepstone, Richmond, Pietmaritzburg, join N3 to Durban Taxi Rank and return either way on the same route.
- 7.1.1.1 Indwe Taxi Rank (Origin), Indwe (Indwe) (Destination) ecbrcchd0049(30013C3202NR00201407)From Indwe Taxi Rank via Vukani Village, Guba Farms, Guba Hoek, Platkop, Machibeni, Mhlanga, Mgwalana, Lupapasi, Mceula, Hala No. 1 Hala No. 2, Ida Farms, and all surrounding farms and return back to Indwe Taxi Rank either way.

1) AOECCHLB11272 2) T NKOMOMBINI 7908295590084

3) 30 ROSS STREET, WHITTLESEA, WHITTLESE, 5360 WHITTLESEA UNCEDO SERVICE TAXI ASSOCIATION

4) not available New OL

5) 1 x 13 (Seating)

6)

7.1.) Proposed List of Routes

- 7.1.1.) Minibus taxi-type service
- 7.1.1.1. Whittlesea/Sada (Origin), Whittlesea/Sada (Destination) ecbrcchd215(3100MO3100MO00046238)From authorized Whittlesea Rank, along R67 to Sada and Ekuphumleni and return.
- 7.1.1.2. Whittlesea/Sada (Origin), Cape Town CBD (City of Cape Town) (Destination) ecbrcchd223(3100MO4209SS10046246)From authorized Whittlesea Rank, along R67, join R61 via Cradock, join N9, along N9 via Graaff Reinet and Uniondale, join N12 towards George, join N2 towards Mosselbay, Somerset West to authorized Cape Town Rank ONLY off-loading on demarcated taxi stops WITHOUT loading and return the same route backwards.
- 7.1.1.3. Whittlesea/Sada (Origin), Umtata (Destination) ecbrcchd224(3100MO3100LI10046247)From authorized Whittlesea Rank, along R67, join R345 to Cathcart, join R351, along R61, join Tsomo Raod via Nqamakwe to Ndabakazi junction, join N2, join Tsomo Raod via Nqamakwe to Ndabakazi junction, join N2 via Butterworth to authorized Umtata Rank and return
- 7.1.1.4. Whittlesea/Sada (Origin), Umtata (Destination) ecbrcchd225(3100MO3100LI10046248)From authorized Whittlesea Rank, along R67, join R345 to Cathcart, along R351, join R61 via Engcobo to authorized Umtata Rank and return.
- 7.1.1.5. Whittlesea/Sada (Origin), PARK CITY MAIN TAXI RANK (Johannesburg) (Destination) ecbrcch510(3100MO1000Z710138491)From authorized whittlesea rank along R67 join R61 towards Queenstown and join N6 towards James town, Alwal North, Rouxville,Smithfield, Reddersburg, bypass Bloemfontein join N1 towards Kroonstad to authorized rank in Johannesburg ONL off-loading WITHOUT loadind enroute and return the same rooute backwards
- 7.1.1.6. Whittlesea (Uncedo) (Origin), Queenstown Taxi Rank (Destination) ecbrccd511(30012K3100MO00138503)From authorized Whittlesea rank joining R61 to authorized Queenstown rank off-loading and loading passengers on designated taxi stops enroute to the destination and return the same route backwards WITHOUT Loading enroute.
- 7.1.1.7. Whittlesea (Uncedo) (Origin), King Williams Town (Destination) ecbrccd512(3001DU31009P10138505)From authorized Whittlesea rank, along R67 join R345 towards Carthcart turn right and join N6 towards Stutterheim turn right and join R346 to authorized King William's Town rank ONLY off-loading passengers on demarcated taxi stops WITHOUT loading enroute to the destination and return the same route backwards
- 7.1.1.8. Whittlesea (Hewu) (Origin), Durban Taxi Rank (Destination) ecbrccd501(3001DS20018410201386)From Whittlesea Taxi Rank join R66 via Queenstown, join R392 via Dordrecht, Maclear, Tsolo, join N2, join R61 via Cofimvaba, Engcobo, Umtata, Tsomo, Ngqamakwe, Ndabakazi, join N2 via Butterworth, Idutywa, Tsolo, Qumbu, Mount Frere, Mount Ayliff, Kokstad, join R56 via UMzimkhulu, Harding, Port Shepstone, Umzinto, Ixopo, Amanzimtoti, Isipingo, Umlazi, via Richmond, Pietermaritzburg to Durban and return either way on the same routes.
- 7.1.1.9. Whittlesea (Hewu) (Origin), MESSINA TAXI RANK (Destination) ecbrccd502(3001DS5001CQ10201387)From Whittlesea Taxi Rank join R67 via Queenstown, join N6 via Jamestown, Aliwal North, Rouxville, Smithfield, Reddersburg, Bloemfontein, join N1 via Ventersburg, Kroonstad or join R26 via Zastron, Wepener, join R702 via Dewetsdorp, or via Branford, Theunissen, join R30 via Virginia, Welkom, Odendaalsrus, Bothaville, Orkney, Stilfontein, Klerksdorp, Ventersdorp, Rustenburg or via Potchefstroom, Sasolburg, Sebokeng, Vandebylpark, Lichtenburg, Swartruggens, or take R26 via Hobhouse, Ladybrand, Ficksburg, Fouriesburg, Bethlehem, Harrismith, Vrede, Standerton, Ermelo, take N17 via Batplas, Barberton, Bethal, Secunda, join R35 via Middelburg, Nelspruit, or join R26 via Hobhouse, Tweespruit, join R707 via Senekal, Petrustein, Helbron, Vereeniging, Meyerton, Alberton, Germiston, Boksburg, Benoni, Brakpan, Springs, Kempton Park, Tembisa, Sandton, Randburg, Krugersdorp, Roodepoort, Randfontein, Johannesburg, Soweto, Westonaria, Carletonville, Rustenburg, Marikana, Britz, Garankuwa, Mabopane, Themba, Wambath, Modimolle, Polokwane to Musina and return either way on the same route.
- 7.1.1.1 Whittlesea (Hewu) (Origin), Cape Town Taxi Rank(Cape Town) (Destination) ecbrccd503(3001DS4000WB10201388)From Whittlesea Taxi Rank via Queenstown join R61 via Tarkastad, Cradock, join N9 via Graaff-Reinet, Aberdeen, turn right and join R61 via Beaufort West, join N1 via Laingsburg, Worcester, Wellington, Paarl, Durbanville, Milnerton, Kraaifontein, Kuilsriver, Stellenbosch, or via Fort Beaufort, Grahamstown join N2 via Port Elizabeth, Humansdorp, Plettenbergbay, Knysna, Wilderness, George, Mosselbay, Riversdale, Heidelberg, Swellendam, join R318 via Montagu, Robertson, Ashton, Villersdorp, Caledon, join N2 via Cansbaai, Hermanus, Grabouw, Somerset West, Strand, Ceres, Wellington, Boland Areas, Khayelitsha, Nyanga, Phillipi, Langa or join R397 via Molteno, Burgersdorp, Bethuli, join N1 via Richmond, Middleburg join N10 via Hannover, join N1 via Richmond, De Aar, Beaufort West to Cape Town and return either way on the same route.
- 7.1.1.1 Whittlesea/Sada (Origin), Lady Frere (Destination) ecbrcchd216(3100MO3100BC10046239)From authorized Whittlesea Rank, along R67, join R61 to Queenstown, along R396 to authorized Lady Frere Rank and return.
- 7.1.1.1 Whittlesea/Sada (Origin), Butterworth (Destination) ecbrcchd217(3100MO31002F10046240)From authorized Whittlesea Rank, along R67, join R345 to Cathcart, along R351, join R61 via Tsomo and Nqamakwe, join N2 to authorized

35

Butterworth Rank and return.

- Whittlesea/Sada (Origin), East London (Destination) ecbrcchd218(3100MO31004U10046241)From authorized Whittlesea Rank, along R67, join R345 to Cathcart, along N6, join Northeast Expressway to authorized East London Rank and return.
- 7.1.1.1 Whittlesea/Sada (Origin), Fort Beaufort (Destination) - ecbrcchd219(3100MO31005Q10046242)From authorized Whittlesea Rank, along R67 to authorized Fort Beaufort Rank and return.
- Whittlesea/Sada (Origin), Grahamstown (Destination) ecbrcchd220(3100MO31006E10046243)From authorized Whittlesea Rank, along R67 via Fort Beaufort, join N2 to authorized Grahamstown Rank and return.
- 7.1.1.1 Whittlesea/Sada (Origin), George (Destination) ecbrcchd222(3100MO41006410046244)From authorized Whittlesea Rank, along R67, join R61 via Cradock, join N9, along N9 via Graaff Reinet and Uniondale, join N12, along N12 to authorized George Rank and return.
- Whittlesea/Sada (Origin), George (Destination) ecbrcchd221(3100MO41006410046245)From authorized Whittlesea Rank, along R67 via Fort Beaufort, join N2 via Grahamstown, Port Elizabeth and Knysna to authorized George Rank and
- 1) AOECCHLB11272 2) ZC Mtyobile 5308025577083
- 4) not available

6)

New OL

5) 1 x 15 (Seating)

Gazette Number: CHRIS HANI (20 Oct 2015)

Ntabethemba Taxi Association

3) P.O.Box 1396, Queenstown, Queenstown, 5320

- 7.1.) Proposed List of Routes
- 7.1.1.) Minibus taxi-type service
- 7.1.1.1. Thornhill (Tsolwana Rural) (Origin), Thornhill (Tsolwana Rural) (Destination) ecbrcchd098(3200IJ3200IJ00046087)From the 11-interlinked villages within Ntabathemba, along unmarked gravel roads to Thornhill Rank and return.
- 7.1.1.2. Thornhill (Tsolwana Rural) (Origin), Queenstown (Destination) ecbrcchd099(3200IJ3100HT10046108)From the 11-interlinked villages within Ntabathemba to Thornhill Rank, along R61 to authorized Queenstown Rank and return.
- 7.1.1.3. Thornhill (Tsolwana Rural) (Origin), Queenstown (Destination) ecbrcchd100(3200IJ3100HT10046109)From Thornhill Rank, along R61 to authorized Queenstown Rank and return.
- 7.1.1.4. Thornhill (Tsolwana Rural) (Origin), Port Elizabeth (Destination) ecbrcchd101(3200IJ3100NP10046110)From authorized Thornhill Rank, along R61 to R67, along R67 via Whittlesea and Fort Beaufort, join N2 via Grahamstown to authorized Port Elizabeth Rank and return.
- 7.1.1.5. Thornhill (Tsolwana Rural) (Origin), Ceres (Destination) ecbrcchd102(3200IJ41003010046112)From authorized Thornhill Rank, along R61 via Cradock, join N9 to Aberdeen, along R61 to Beaufort West, along N1 via Laingsburg and Touwsriver, join R46 to authorized Ceres Rank and return.
- 7.1.1.6. Thornhill (Tsolwana Rural) (Origin), Cape Town CBD (City of Cape Town) (Destination) ecbrcchd103(3200IJ4209SS10046113)From authorized Thornhill Rank, along R61 via Cradock, join N9 to Aberdeen, along R61 to Beaufort West, along N1 via Laingsburg and Paarl, join R300, join N2 to authorized Cape Town Rank and return.
- 7.1.1.7. Thornhill (Tsolwana Rural) (Origin), Sterkspruit AA (Senqu Rural) (Destination) ecbrcchd104(3200IJ3202M910046114)From authorized Thornhill Rank, along R61 to Queenstown, along N6 via Jamestown to Aliwal North, along R58, along R392 via Herschel to authorized Sterkspruit Rank and return.
- 7.1.1.8. Thornhill (Tsolwana Rural) (Origin), Germiston (Destination) ecbrcchd105(3200IJ11006610046116)From authorized Thornhill Rank, along R61 to Queenstown, along N6 via Aliwal North to Rouxville, along R26 via Wepener, Bethlehem, Frankfort, Vanderbijlpark, Vereeniging and Alberton to authorized Germiston Rank and return.
- 7.1.1.9. Thornhill (Tsolwana Rural) (Origin), Johannesburg Other (Johannesburg South) (Destination) ecbrcchd106(3200IJ12059J10046117)From authorized Thornhill Rank, along R61 to Queenstown, along N6 via Aliwal North, join N1 bypassing Bloemfontein via Kroonstad and Vanderbijlpark to authorized Johannesburg Rank and return.
- Thornhill (Tsolwana Rural) (Origin), Johannesburg Other (Johannesburg South) (Destination) ecbrcchd107(3200IJ12059J10046118)From authorized Thornhill Rank, along R61 to Queenstown, along N6 via Aliwal North to Rouxville, along R26 via Wepener, Bethlehem, Frankfort, Vanderbijlpark and Vereeniging to authorized Johannesburg Rank and return.

- 7.1.1.1 Ntabethemba (Origin), Thabazimbi (Destination) ecbrcchd1010(3001DV5100KO10207962)From Thornhill taxi rank along R61 to Queenstown along N6 to Aliwal North, join N1 to Bloemfontein join R30 to Welkom, Klerksdorp, Rustenberg, join R570 to Thabazimbi and return on the same route.
- 7.1.1.1 Ntabethemba (Origin), East London Taxi Rank (Destination) ecbrcchcd1011(3001DV30012M10207967)From Thornhill taxi rank along R61 to Queenstown join N6 to Cathcart, Stutterheim to East London or Join R346 to Kingwilliamstown, to EastLondon and return on the same route
- 7.1.1.1 Ntabethemba (Origin), Kimberley Taxi Rank (Destination) ecbrcchd1012(3001DV90011V10207970)From Thornhill taxi rank along R61 to Queenstown join R6 to Aliwal North, Bloemfontein join r64 to Boshof, Kimberly and return on the same route
- 7.1.1.1 Ntabethemba (Origin), Durban Taxi Rank (Destination) ecbrcchd1013(3001DV20018410207971)From Thornhill taxi rank along R61 to Queenstown, Engcobo, Umtata, join N2 to Qumbu, Kokstad, Portshepstone, to Durban or Queenstown join R396 or join R3923 via Ladyfrere to Maclear, join R56 to Matatiele, Kokstad join N2 to Durban and return on the same route
- 7.1.1.1 Ntabethemba (Origin), Port Alfred (Destination) ecbrcchd1014(3001DV3100HC10207973)From Thornhill taxi rank along R61 tp Queenstown join N6 to Stutterhem,East London join R75 to Port Alfred, and return on the same route.
- 7.1.1.1 Ntabethemba (Origin), Bloemfontein (Destination) ecbrcchd1015(3001DV71001G10207974)From Thornhill taxi rank join R61 to Queenstown along N6 to Jamestown ,Aliwal North, Smithfield,Redderburg to Bloemfontein and return on the same route.
- 7.1.1.1 Ntabethemba (Origin), MESSINA TAXI RANK (Destination) ecbrcchd1016(3001DV5001CQ10207975)From Thornhill taxi rank along R61 to Queenstown along N6 to Aliwal North, join N1 bypass Bloemfontein join R30 to Klerksdorp. Join N12 to Carltonville, join N1 to Johannesburg to Pretoria, Pietersburg to Messina or join R103 to Warden,join R546 to Standerton, join R547 to Witbank, join N4 to Pretoria join N1 to Messina and return on the same route.

1) AOECCHLB11272 2) MA BAMBISO 5006205659081

3) J158 MLUNGISI, WHITE CITY, QUEENSTOWN, 5320 QUEENSTOWN UNCEDO TAXI ASSOCIATION

not available New OL

6)

5) 1 x 11 (Seating)
Gazette Number: CHRIS HANI (20 Oct 2015)

- 7.1.) Proposed List of Routes
- 7.1.1.) Minibus taxi-type service
- 7.1.1.1. Queenstown (Origin), Queenstown (Destination) ecbrcchd108(3100HT3100HT00046119)From authorized Queenstown Rank, along Victoria Road to Mlungisi and return.
- 7.1.1.2. Queenstown (Origin), King Williams Town (Destination) ecbrcchd116(3100HT31009P10046127)From authorized Queenstown Rank, along N6 to Stutterheim, join R346 to authorized King Williams Town Rank and return.
- 7.1.1.3. Queenstown (Origin), Mdantsane (East London) (Destination) ecbrcchd117(3100HT3204IW10046128)From authorized Queenstown Rank, along N6 to Stutterheim, join R346 to King Williams Town, along N2 to authorized Mdantsane Rank and return
- 7.1.1.4. Queenstown (Origin), East London (Destination) ecbrcchd118(3100HT31004U10046129)From authorized Queenstown Rank, along N6 via Stutterheim, join Northeast Expressway, along Fitzpatrick Road to authorized East London Rank and return.
- 7.1.1.5. Queenstown (Origin), Lady Frere (Destination) ecbrcchd119(3100HT3100BC10046130)From authorized Queenstown Rank, along N6, join R396 to authorized Lady Frere Rank and return.
- 7.1.1.6. Queenstown (Origin), Dordrecht (Destination) ecbrcchd120(3100HT31004H10046131)From authorized Queenstown Rank, along R392 to authorized Dordrecht Rank and return.
- 7.1.1.7. Queenstown (Origin), Sterkstroom (Destination) ecbrcchd121(3100HT3100K210046132)From authorized Queenstown Rank, along N6, join R56 to authorized Sterkstroom Rank and return.
- 7.1.1.8. Queenstown (Origin), Steynsburg (Destination) ecbrcchd122(3100HT3100K310046133)From authorized Queenstown Rank, along N6, join R56 via Molteno to authorized Steynsburg Rank and return.
- 7.1.1.9. Queenstown (Origin), Burgersdorp (Destination) ecbrcchd123(3100HT31002C10046134)From authorized Queenstown Rank, along N6, join R56 to Molteno, along R397 to authorized Burgersdorp Rank and return.
- 7.1.1.1 Queenstown (Origin), Port Elizabeth (Destination) ecbrcchd124(3100HT3100NP10046135)From authorized

- Queenstown Rank, along N6 to R61, along R61 to R67, along R67 via Whittlesea, join N2 via Grahamstown to authorized Port Elizabeth Rank and return.
- 7.1.1.1 Queenstown (Origin), George (Destination) ecbrcchd125(3100HT41006410046136)From authorized Queenstown Rank, along N6 to R61, along R61 to R67, along R67 via Whittlesea, join N2 via Grahamstown, Port Elizabeth and Knysna to authorized George Rank and return.
- 7.1.1.1 Queenstown (Origin), George (Destination) ecbrcchd126(3100HT41006410046137)From authorized Queenstown Rank, along N6, along R61 via Cradock, join N9, along N9 via Graaff Reinet and Uniondale, join N12, along N12 to authorized George Rank and return.
- 7.1.1.1 Queenstown (Origin), Mosselbay (Destination) ecbrcchd127(3100HT4100EE10046139)From authorized Queenstown Rank, along N6 to R61, along R61 to R67, along R67 via Whittlesea, join N2 via Grahamstown, Port Elizabeth and George to authorized Mosselbay Rank and return.
- 7.1.1.1 Queenstown (Origin), Mosselbay (Destination) ecbrcchd128(3100HT4100EE10046140)From authorized Queenstown Rank, along N6, along R61 via Cradock, join N9, along N9 via Graaff Reinet and Uniondale, join N12, along N12 to George, along N2 to authorized Mosselbay Rank and return.
- 7.1.1.1 Queenstown (Origin), Cape Town CBD (City of Cape Town) (Destination) ecbrcchd129(3100HT4209SS10046141)From authorized Queenstown Rank, along N6, join R61, join R67 via Whittlesea, join N2 via Grahamstown and Somerset West to authorized Cape Town Rank and return.
- 7.1.1.1 Queenstown (Origin), Cape Town CBD (City of Cape Town) (Destination) ecbrcchd130(3100HT4209SS10046142)From authorized Queenstown Rank, along N6, join R61 via Cradock, join N9 via Graaff-Reinet and Uniondale, join N12 to Geoge, along N2 via Mossel Bay and Somerset West to authorized Cape Town Rank and return.
- 7.1.1.1 Queenstown (Origin), Cape Town CBD (City of Cape Town) (Destination) ecbrcchd131(3100HT4209SS10046143)From authorized Queenstown Rank, along N6, join R61 via Cradock, join N9 to Aberdeen, along R61 to Beaufort West, along N1 via Laingsburg and Paarl to authorized Cape Town Rank and return.
- 7.1.1.1 Queenstown (Origin), Sterkspruit (Destination) ecbrcchd132(3100HT3100K110046144)From authorized Queenstown Rank, along N6 via Jamestown to Aliwal North, along R58, along R392 via Herschel to authorized Sterkspruit Rank and return.
- 7.1.1.1 Queenstown (Origin), Welkom (Destination) ecbrcchd133(3100HT7100MF10046145)From authorized Queenstown Rank, along N6 via Aliwal North to Bloemfontein, along R30 via Theunissen to authorized Welkom Rank and return.
- 7.1.1.2 Queenstown (Origin), Johannesburg Other (Johannesburg South) (Destination) ecbrcchd134(3100HT12059J10046147)From authorized Queenstown Rank, along N6 via Aliwal North and Smithfield, join the N1 and bypass Bloemfontein, along N1 via Kroonstad and the Kroonval Toll Gate to authorized Johannesburg Rank and return.
- 7.1.1.2 Queenstown (Origin), Johannesburg Other (Johannesburg South) (Destination) ecbrcchd135(3100HT12059J10046148)From authorized Queenstown Rank, along N6 via Aliwal North to Bloemfontein, along R30 via Theunissen and Orkney to Klerksdorp, along N12 via Potchefstroom to authorized Johannesburg Rank and return.
- 7.1.1.2 Queenstown (Origin), Umtata (Destination) ecbrcchd136(3100HT3100LI10046149)From authorized Queenstown Rank, along N6, along R61, join Tsomo Raod via Nqamakwe to Ndabakazi junction, join N2, join Tsomo Raod via Nqamakwe to Ndabakazi junction, join N2 via Butterworth to authorized Umtata Rank and return.
- 7.1.1.2 Queenstown (Origin), Umtata (Destination) ecbrcchd137(3100HT3100LI10046150)From authorized Queenstown Rank, along N6, along R61 via Cofimvaba and Engcobo to authorized Umtata Rank and return.
- 7.1.1.2 Queenstown (Origin), Durban CBD (Durban Metro) (Destination) ecbrcchd138(3100HT2206LS10046151)From authorized Queenstown Rank, along N6, along R61 via Cofimvaba to Umtata, along N2 via Qumbu and Mount Frere, bypassing Kokstad, along R56 via Umzimkulu and Pietermaritzburg, along N3 to authorized Durban Rank and return.
- 7.1.1.2 Queenstown (Origin), Ilinge (Queenstown) (Destination) ecbrcchd109(3100HT320AGM00046120)From authorized Queenstown rank, along N6 to Lessyton, Ezibeleni and Ilinge and return.
- 7.1.1.2 Queenstown (Origin), Thornhill (Tsolwana Rural) (Destination) ecbrcchd110(3100HT3200IJ10046121)From authorized Queenstown Rank, along R61 to Thornhill Rank and return.
- 7.1.1.2 Queenstown (Origin), Whittlesea/Sada (Destination) ecbrcchd111(3100HT3100MO00046122)From authorized Queenstown Rank, along N6, join R67 to authorized Whittlesea Rank and return.
- 7.1.1.2 Queenstown (Origin), Cofimvaba (Destination) ecbrcchd112(3100HT31003910046123)From authorized Queenstown

Rank, along N6, join R61 to Cofimvaba Rank and return.

- 7.1.1.2 Queenstown (Origin), Butterworth (Destination) ecbrcchd113(3100HT31002F10046124)From authorized Queenstown Rank, along N6, along R61, join Tsomo Raod via Nqamakwe to Ndabakazi junction, join N2 to authorized Butterworth Rank and return.
- 7.1.1.3 Queenstown (Origin), Tarkastad (Destination) ecbrcchd114(3100HT3100KJ10046125)From authorized Queenstown Rank, along R61 to Tarkastad and return.
- 7.1.1.3 Queenstown (Origin), Cradock (Destination) ecbrcchd115(3100HT31003H10046126)From authorized Queenstown Rank, along R61 via Tarkastad to Cradock and return.

1) AOECCHLB11273 2) Khanyiso Welcome Bobelo

7702085342081

4) not available New OL

4) Hot available Hew (

 37 Vuya Street, Lingelihle, Cradock, 5880 Cradock Uncedo Service Taxi Association

5) 1 x 15 (Seating)

- 7.1.) Proposed List of Routes
- 7.1.1.) Minibus taxi-type service
- 7.1.1.1. Cradock (Origin), Steynsburg (Destination) ecbrcwd070(31003H3100K310045427)From Eluxolweni Str taxi rank join the R390 to Hofmeyr, opposite the Post Office, Main Str (pick up & drop off) proceed to Niel Str taxi rank, Steynsburg (pick up & drop off) and ruturn via the same route.
- 7.1.1.2. Cradock (Origin), Somerset East (Destination) ecbrcwd071(31003H3100JI10045428)From Eluxolweni Str taxi rank onto N10 to Cookhouse taxi rank (pick up & drop off) onto R63 to Charles Str taxi rank, Somerset East (pick up & drop off) and return via the same route.
- 7.1.1.3. Cradock (Origin), George (Destination) ecbrcwd072(31003H41006410045429)From Eluxolweni Str taxi rank into Eluxolweni Str onto N10 join R61 to Goedhals Square taxi rank, Graaff-Reinet (pick up & drop off), join N9 pass Aberdeen, Willowmore, Uniondale to Uncedo taxi rank at Cradock Str, George (pick up & drop off) and return via the same route.
- 7.1.1.4. Cradock (Origin), Khayelitsha (Khayelitsha) (Destination) ecbrcwd073(31003H4200P910045430)From Eluxolweni Str taxi rank into Eluxolweni Str onto N10 join R61 to Goedhals Square taxi rank, Graaff-Reinet (pick up & drop off), join N9 pass Aberdeen, proceed via Beaufort West, join the N1 via Laingsburg, Worcester, to Trek taxi rank, Khayelitsha, Cape Town (pick up & drop off) and return via the same route.
- 7.1.1.5. Cradock (Origin), Graaff-Reinet (Destination) ecbrcwd069(31003H31006B10045426)From Eluxolweni Str taxi rank, into Eluxolweni Str onto N10 and join R32 pass Baroda and Fish River to Middelburg, opposite Post Office (pick up & drop off) U-turn and onto the R32 to Goedhals Square taxi rank, Graaff-Reinet (pick up & drop off) and return via the same route.
- 7.1.1.6. Cradock (Origin), Port Elizabeth (Destination) ecbrcwd068(31003H3100NP10045425)From Eluxolweni Str taxi rank, into Eluxolweni Str onto N10, pass Cookhouse, Middleton, Paterson then join N2 pass Motherwell to Njoli Square taxi rank, Kwazakhele, Port Elizabeth (pick up & drop off) and return via the same route.
 - Or From Eluxolweni Str taxi rank, into Eluxolweni Str onto N10, pass Cookhouse, Middleton, Paterson then join N2 onto M4 into Strand Str to Norwich taxi rank, Port Elizabeth (pick up & drop off) and return via the same route.
- 7.1.1.7. Cradock (Origin), Siwalala Taxi Rank (Destination) ecbrcwd067(31003H30014I10045424)From Eluxolweni Str taxi rank, into Eluxolweni Str onto N10 then onto R61 via Tarkastad, Queenstown, Cofimvaba, Tsomo, Ngqamakwe onto N2 via Idutywa to Madeira taxi rank, Umtata (pick up & drop off) and return via the same route.
- 7.1.1.8. Cradock (Origin), East London Taxi Rank (Destination) ecbrcwd066(31003H30012M10045423)From Eluxolweni Str taxi rank into Eluxolweni str onto N10 then onto R63 via Bedford, Adelaide, Fort Beaufort, Alice, Middledrift proceed to Dimbaza Shopping Centre (pick Up & drop off) proceed to Uncedo taxi rank in Buffalo Str, King William's Town (pick up & drop off) and proceed to Uncedo taxi rank in Buffalo Str, East London (pick up & drop off) and return via the same route.
- 7.1.1.9. Cradock (Origin), Queenstown (Destination) ecbrcwd065(31003H3100HT10045369)From Eluxolweni Str taxi rank into Eluxolweni str onto N1 turn onto R61 via Main Str,Tarka Garage, Tarkastad (pick up & drop off) proceed to Komani Str taxi rank, Queenstown (pick up & drop off) and return via the same route.
- 7.1.1.1 Cradock (Origin), Cradock (Destination) ecbrcwd064(31003H31003H00045368)From Beeren Str taxi rank into Church Str into Stockenstroom Str into Hospital Str (N1, Port Elizabeth Rd) onto R61 (Qeenstown Rd) into Main Str, Michausdal into Kudu Str into Steenbok Str into Sharon Str into Bantom Str over to Eluxolweni Str into Ernest Tali Rd and U-turn

straight up Ernest Tali Str into Ntenetyana Str into Sikulu Str, U-turn at the junction of Sikulu Str straight back to Sikulu Str into Ntenetyana Str into Kwezi Str into Siyabulela Str into Sikula Str into Stockenstroom Str into Market Str into Adderley Str into Victoria Str up to Beeren Str taxi rank.

7.1.1.1 Cradock (Origin), Cradock (Destination) - ecbrcwd063(31003H31003H00045367)From Sikulu and Eluxolweni junction into Sikulu Str, into Ntenetyana Str into Ernest Tali

Str into Eluxolweni Str into Bantom Str, Michausdal; turn into Main Str onto R61 road;

turn into Hospital Str into Voortrekker rd into Adderley Str into Victoria Str into

Beeren Str taxi rank and return via the same route.

1) AOECCHLB11273 2) Khanyiso Welcome Bobelo 6 7702085342081

170200334200

4) not available

New OL

6)

Uncedo Service Taxi Association
5) 1 x 15 (Seating)

Gazette Number: CHRIS HANI (20 Oct 2015)

3) 37 Vuya Street, Lingelihle, Cradock, 5880 Cradock

- 7.1.) Proposed List of Routes
- 7.1.1.) Minibus taxi-type service
- 7.1.1.1. Cradock (Origin), Cradock (Destination) ecbrcwd063(31003H31003H00045367)From Sikulu and Eluxolweni junction into Sikulu Str, into Ntenetyana Str into Ernest Tali

Str into Eluxolweni Str into Bantom Str, Michausdal; turn into Main Str onto R61 road;

turn into Hospital Str into Voortrekker rd into Adderley Str into Victoria Str into

Beeren Str taxi rank and return via the same route.

- 7.1.1.2. Cradock (Origin), Cradock (Destination) ecbrcwd064(31003H31003H00045368)From Beeren Str taxi rank into Church Str into Stockenstroom Str into Hospital Str (N1, Port Elizabeth Rd) onto R61 (Qeenstown Rd) into Main Str, Michausdal into Kudu Str into Steenbok Str into Sharon Str into Bantom Str over to Eluxolweni Str into Ernest Tali Rd and U-turn straight up Ernest Tali Str into Ntenetyana Str into Sikulu Str, U-turn at the junction of Sikulu Str straight back to Sikulu Str into Ntenetyana Str into Kwezi Str into Siyabulela Str into Sikula Str into Stockenstroom Str into Market Str into Adderley Str into Victoria Str up to Beeren Str taxi rank.
- 7.1.1.3. Cradock (Origin), Queenstown (Destination) ecbrcwd065(31003H3100HT10045369)From Eluxolweni Str taxi rank into Eluxolweni str onto N1 turn onto R61 via Main Str,Tarka Garage, Tarkastad (pick up & drop off) proceed to Komani Str taxi rank, Queenstown (pick up & drop off) and return via the same route.
- 7.1.1.4. Cradock (Origin), East London Taxi Rank (Destination) ecbrcwd066(31003H30012M10045423)From Eluxolweni Str taxi rank into Eluxolweni str onto N10 then onto R63 via Bedford, Adelaide, Fort Beaufort, Alice, Middledrift proceed to Dimbaza Shopping Centre (pick Up & drop off) proceed to Uncedo taxi rank in Buffalo Str, King William's Town (pick up & drop off) and proceed to Uncedo taxi rank in Buffalo Str, East London (pick up & drop off) and return via the same
- 7.1.1.5. Cradock (Origin), Siwalala Taxi Rank (Destination) ecbrcwd067(31003H30014I10045424)From Eluxolweni Str taxi rank, into Eluxolweni Str onto N10 then onto R61 via Tarkastad, Queenstown, Cofimvaba, Tsomo, Ngqamakwe onto N2 via Idutywa to Madeira taxi rank, Umtata (pick up & drop off) and return via the same route.
- 7.1.1.6. Cradock (Origin), Port Elizabeth (Destination) ecbrcwd068(31003H3100NP10045425)From Eluxolweni Str taxi rank, into Eluxolweni Str onto N10, pass Cookhouse, Middleton,Paterson then join N2 pass Motherwell to Njoli Square taxi rank, Kwazakhele, Port Elizabeth (pick up & drop off) and return via the same route.
 - Or From Eluxolweni Str taxi rank, into Eluxolweni Str onto N10, pass Cookhouse, Middleton, Paterson then join N2 onto M4 into Strand Str to Norwich taxi rank, Port Elizabeth (pick up & drop off) and return via the same route.
- 7.1.1.7. Cradock (Origin), Graaff-Reinet (Destination) ecbrcwd069(31003H31006B10045426)From Eluxolweni Str taxi rank, into Eluxolweni Str onto N10 and join R32 pass Baroda and Fish River to Middelburg, opposite Post Office (pick up & drop off) U-turn and onto the R32 to Goedhals Square taxi rank, Graaff-Reinet (pick up & drop off) and return via the same route.
- 7.1.1.8. Cradock (Origin), Steynsburg (Destination) ecbrcwd070(31003H3100K310045427)From Eluxolweni Str taxi rank join the R390 to Hofmeyr, opposite the Post Office, Main Str (pick up & drop off) proceed to Niel Str taxi rank, Steynsburg (pick up & drop off) and ruturn via the same route.
- 7.1.1.9. Cradock (Origin), Somerset East (Destination) ecbrcwd071(31003H3100JI10045428)From Eluxolweni Str taxi rank onto N10 to Cookhouse taxi rank (pick up & drop off) onto R63 to Charles Str taxi rank, Somerset East (pick up & drop off) and return via the same route.
- 7.1.1.1 Cradock (Origin), George (Destination) ecbrcwd072(31003H41006410045429)From Eluxolweni Str taxi rank into Eluxolweni Str onto N10 join R61 to Goedhals Square taxi rank, Graaff-Reinet (pick up & drop off), join N9 pass Aberdeen, Willowmore, Uniondale to Uncedo taxi rank at Cradock Str, George (pick up & drop off) and return

40

via the same route.

7.1.1.1 Cradock (Origin), Khayelitsha (Khayelitsha) (Destination) - ecbrcwd073(31003H4200P910045430)From Eluxolweni Str taxi rank into Eluxolweni Str onto N10 join R61 to Goedhals Square taxi rank, Graaff-Reinet (pick up & drop off), join N9 pass Aberdeen, proceed via Beaufort West, join the N1 via Laingsburg, Worcester, to Trek taxi rank, Khayelitsha, Cape Town (pick up & drop off) and return via the same route.

1) AOECCHLB11273 2) Khanyiso Welcome Bobelo 7702085342081

3) 37 Vuya Street, Lingelihle, Cradock, 5880 Cradock Uncedo Service Taxi Association

4) not available New OL 5) 1 x 21 (Seating)

- 7.1.) Proposed List of Routes
- 7.1.1.) Minibus taxi-type service
- 7.1.1.1. Cradock (Origin), Steynsburg (Destination) ecbrcwd070(31003H3100K310045427)From Eluxolweni Str taxi rank join the R390 to Hofmeyr, opposite the Post Office, Main Str (pick up & drop off) proceed to Niel Str taxi rank, Steynsburg (pick up & drop off) and ruturn via the same route.
- Cradock (Origin), Somerset East (Destination) ecbrcwd071(31003H3100JI10045428)From Eluxolweni Str taxi rank onto N10 to Cookhouse taxi rank (pick up & drop off) onto R63 to Charles Str taxi rank, Somerset East (pick up & drop off) and return via the same route.
- 7.1.1.3. Cradock (Origin), George (Destination) ecbrcwd072(31003H41006410045429)From Eluxolweni Str taxi rank into Eluxolweni Str onto N10 join R61 to Goedhals Square taxi rank, Graaff-Reinet (pick up & drop off), join N9 pass Aberdeen, Willowmore, Uniondale to Uncedo taxi rank at Cradock Str. George (pick up & drop off) and return via the same route.
- 7.1.1.4. Cradock (Origin), Khayelitsha (Khayelitsha) (Destination) ecbrcwd073(31003H4200P910045430)From Eluxolweni Str taxi rank into Eluxolweni Str onto N10 join R61 to Goedhals Square taxi rank, Graaff-Reinet (pick up & drop off), join N9 pass Aberdeen, proceed via Beaufort West, join the N1 via Laingsburg, Worcester, to Trek taxi rank, Khayelitsha, Cape Town (pick up & drop off) and return via the same route.
- 7.1.1.5. Cradock (Origin), Cradock (Destination) ecbrcwd063(31003H31003H00045367)From Sikulu and Eluxolweni junction into Sikulu Str, into Ntenetyana Str into Ernest Tali Str into Eluxolweni Str into Bantom Str, Michausdal; turn into Main Str onto R61 road; turn into Hospital Str into Voortrekker rd into Adderley Str into Victoria Str into Beeren Str taxi rank and return via the same route.
- 7.1.1.6. Cradock (Origin), Cradock (Destination) ecbrcwd064(31003H31003H00045368)From Beeren Str taxi rank into Church Str into Stockenstroom Str into Hospital Str (N1, Port Élizabeth Rd) onto R61 (Qeenstown Rd) into Main Str, Michausdal into Kudu Str into Steenbok Str into Sharon Str into Bantom Str over to Eluxolweni Str into Ernest Tali Rd and U-turn straight up Ernest Tali Str into Ntenetyana Str into Sikulu Str, U-turn at the junction of Sikulu Str straight back to Sikulu Str into Ntenetyana Str into Kwezi Str into Siyabulela Str into Sikula Str into Stockenstroom Str into Market Str into Adderley Str into Victoria Str up to Beeren Str taxi rank.
- 7.1.1.7. Cradock (Origin), Queenstown (Destination) ecbrcwd065(31003H3100HT10045369)From Eluxolweni Str taxi rank into Eluxolweni str onto N1 turn onto R61 via Main Str,Tarka Garage, Tarkastad (pick up & drop off) proceed to Komani Str taxi rank, Queenstown (pick up & drop off) and return via the same route.
- 7.1.1.8. Cradock (Origin), East London Taxi Rank (Destination) ecbrcwd066(31003H30012M10045423)From Eluxolweni Str taxi rank into Eluxolweni str onto N10 then onto R63 via Bedford, Adelaide, Fort Beaufort, Alice, Middledrift proceed to Dimbaza Shopping Centre (pick Up & drop off) proceed to Uncedo taxi rank in Buffalo Str, King William's Town (pick up & drop off) and proceed to Uncedo taxi rank in Buffalo Str , East London (pick up & drop off) and return via the same route.
- 7.1.1.9. Cradock (Origin), Siwalala Taxi Rank (Destination) ecbrcwd067(31003H30014I10045424)From Eluxolweni Str taxi rank, into Eluxolweni Str onto N10 then onto R61 via Tarkastad, Queenstown, Cofimvaba, Tsomo, Ngqamakwe onto N2 via Idutywa to Madeira taxi rank, Umtata (pick up & drop off) and return via the same route.
- Cradock (Origin), Port Elizabeth (Destination) ecbrcwd068(31003H3100NP10045425)From Eluxolweni Str taxi rank, into Eluxolweni Str onto N10, pass Cookhouse, Middleton, Paterson then join N2 pass Motherwell to Njoli Square taxi rank, Kwazakhele, Port Elizabeth (pick up & drop off) and return via the same route.
 - Or From Eluxolweni Str taxi rank, into Eluxolweni Str onto N10, pass Cookhouse, Middleton, Paterson then join N2 onto M4 into Strand Str to Norwich taxi rank, Port Elizabeth (pick up & drop off) and return via the same route.
- 7.1.1.1 Cradock (Origin), Graaff-Reinet (Destination) ecbrcwd069(31003H31006B10045426)From Eluxolweni Str taxi rank, into

Eluxolweni Str onto N10 and join R32 pass Baroda and Fish River to Middelburg, opposite Post Office (pick up & drop off) U-turn and onto the R32 to Goedhals Square taxi rank, Graaff-Reinet (pick up & drop off) and return via the same route.

AOECCHLB11275 2) LUVUYO NCAPAYI 7709095492087
 3

3) 1581 DALIWE LOCATION, CATHCART, CATHCART, 5310 QUEENSTOWN UNCEDO TAXI ASSOCIATION

4) not available New OL 5) 1 x 15 (Seating)

- 7.1.) Proposed List of Routes
- 7.1.1.) Minibus taxi-type service
- 7.1.1.1. Queenstown (Origin), East London (Destination) ecbrcchd118(3100HT31004U10046129)From authorized Queenstown Rank, along N6 via Stutterheim, join Northeast Expressway, along Fitzpatrick Road to authorized East London Rank and return.
- 7.1.1.2. Queenstown (Origin), Lady Frere (Destination) ecbrcchd119(3100HT3100BC10046130)From authorized Queenstown Rank, along N6, join R396 to authorized Lady Frere Rank and return.
- 7.1.1.3. Queenstown (Origin), Dordrecht (Destination) ecbrcchd120(3100HT31004H10046131)From authorized Queenstown Rank, along R392 to authorized Dordrecht Rank and return.
- 7.1.1.4. Queenstown (Origin), Sterkstroom (Destination) ecbrcchd121(3100HT3100K210046132)From authorized Queenstown Rank, along N6, join R56 to authorized Sterkstroom Rank and return.
- 7.1.1.5. Queenstown (Origin), Steynsburg (Destination) ecbrcchd122(3100HT3100K310046133)From authorized Queenstown Rank, along N6, join R56 via Molteno to authorized Steynsburg Rank and return.
- 7.1.1.6. Queenstown (Origin), Burgersdorp (Destination) ecbrcchd123(3100HT31002C10046134)From authorized Queenstown Rank, along N6, join R56 to Molteno, along R397 to authorized Burgersdorp Rank and return.
- 7.1.1.7. Queenstown (Origin), Port Elizabeth (Destination) ecbrcchd124(3100HT3100NP10046135)From authorized Queenstown Rank, along N6 to R61, along R61 to R67, along R67 via Whittlesea, join N2 via Grahamstown to authorized Port Elizabeth Rank and return.
- 7.1.1.8. Queenstown (Origin), George (Destination) ecbrcchd125(3100HT41006410046136)From authorized Queenstown Rank, along N6 to R61, along R61 to R67, along R67 via Whittlesea, join N2 via Grahamstown, Port Elizabeth and Knysna to authorized George Rank and return.
- 7.1.1.9. Queenstown (Origin), George (Destination) ecbrcchd126(3100HT41006410046137)From authorized Queenstown Rank, along N6, along R61 via Cradock, join N9, along N9 via Graaff Reinet and Uniondale, join N12, along N12 to authorized George Rank and return.
- 7.1.1.1 Queenstown (Origin), Mosselbay (Destination) ecbrcchd127(3100HT4100EE10046139)From authorized Queenstown Rank, along N6 to R61, along R61 to R67, along R67 via Whittlesea, join N2 via Grahamstown, Port Elizabeth and George to authorized Mosselbay Rank and return.
- 7.1.1.1 Queenstown (Origin), Mosselbay (Destination) ecbrcchd128(3100HT4100EE10046140)From authorized Queenstown Rank, along N6, along R61 via Cradock, join N9, along N9 via Graaff Reinet and Uniondale, join N12, along N12 to George, along N2 to authorized Mosselbay Rank and return.
- 7.1.1.1 Queenstown (Origin), Cape Town CBD (City of Cape Town) (Destination) ecbrcchd129(3100HT4209SS10046141)From authorized Queenstown Rank, along N6, join R61, join R67 via Whittlesea, join N2 via Grahamstown and Somerset West to authorized Cape Town Rank and return.
- 7.1.1.1 Queenstown (Origin), Cape Town CBD (City of Cape Town) (Destination) ecbrcchd130(3100HT4209SS10046142)From authorized Queenstown Rank, along N6, join R61 via Cradock, join N9 via Graaff-Reinet and Uniondale, join N12 to Geoge, along N2 via Mossel Bay and Somerset West to authorized Cape Town Rank and return.
- 7.1.1.1 Queenstown (Origin), Cape Town CBD (City of Cape Town) (Destination) ecbrcchd131(3100HT4209SS10046143)From authorized Queenstown Rank, along N6, join R61 via Cradock, join N9 to Aberdeen, along R61 to Beaufort West, along N1 via Laingsburg and Paarl to authorized Cape Town Rank and return.
- 7.1.1.1 Queenstown (Origin), Sterkspruit (Destination) ecbrcchd132(3100HT3100K110046144)From authorized Queenstown Rank, along N6 via Jamestown to Aliwal North, along R58, along R392 via Herschel to authorized Sterkspruit Rank and return.

- Queenstown (Origin). Welkom (Destination) ecbrcchd133(3100HT7100MF10046145)From authorized Queenstown 7 1 1 1 Rank, along N6 via Aliwal North to Bloemfontein, along R30 via Theunissen to authorized Welkom Rank and return.
- Queenstown (Origin), Johannesburg Other (Johannesburg South) (Destination) ecbrcchd134(3100HT12059J10046147)From authorized Queenstown Rank, along N6 via Aliwal North and Smithfield, join the N1 and bypass Bloemfontein, along N1 via Kroonstad and the Kroonval Toll Gate to authorized Johannesburg Rank and return.
- 7.1.1.1 Queenstown (Origin), Johannesburg Other (Johannesburg South) (Destination) ecbrcchd135(3100HT12059J10046148)From authorized Queenstown Rank, along N6 via Aliwal North to Bloemfontein, along R30 via Theunissen and Orkney to Klerksdorp, along N12 via Potchefstroom to authorized Johannesburg Rank and return.
- 7.1.1.1 Queenstown (Origin), Umtata (Destination) ecbrcchd136(3100HT3100LI10046149)From authorized Queenstown Rank, along N6, along R61, join Tsomo Raod via Ngamakwe to Ndabakazi junction, join N2, join Tsomo Raod via Ngamakwe to Ndabakazi junction, join N2 via Butterworth to authorized Umtata Rank and return.
- 7.1.1.2 Queenstown (Origin), Umtata (Destination) ecbrcchd137(3100HT3100LI10046150)From authorized Queenstown Rank, along N6, along R61 via Cofimvaba and Engcobo to authorized Umtata Rank and return.
- 7.1.1.2 Queenstown (Origin), Durban CBD (Durban Metro) (Destination) ecbrcchd138(3100HT2206LS10046151)From authorized Queenstown Rank, along N6, along R61 via Cofimvaba to Umtata, along N2 via Qumbu and Mount Frere, bypassing Kokstad, along R56 via Umzimkulu and Pietermaritzburg, along N3 to authorized Durban Rank and return.
- 7.1.1.2 Queenstown (Origin), Mdantsane (East London) (Destination) ecbrcchd117(3100HT3204IW10046128)From authorized Queenstown Rank, along N6 to Stutterheim, join R346 to King Williams Town, along N2 to authorized Mdantsane Rank and return
- Queenstown (Origin), King Williams Town (Destination) ecbrcchd116(3100HT31009P10046127)From authorized Queenstown Rank, along N6 to Stutterheim, join R346 to authorized King Williams Town Rank and return.
- Queenstown (Origin), Cradock (Destination) ecbrcchd115(3100HT31003H10046126)From authorized Queenstown 7.1.1.2 Rank, along R61 via Tarkastad to Cradock and return.
- Queenstown (Origin), Tarkastad (Destination) ecbrcchd114(3100HT3100KJ10046125)From authorized Queenstown 7.1.1.2 Rank, along R61 to Tarkastad and return.
- Queenstown (Origin), Butterworth (Destination) ecbrcchd113(3100HT31002F10046124)From authorized Queenstown Rank, along N6, along R61, join Tsomo Raod via Nqamakwe to Ndabakazi junction, join N2 to authorized Butterworth Rank and return.
- Queenstown (Origin), Cofimvaba (Destination) ecbrcchd112(3100HT31003910046123)From authorized Queenstown Rank, along N6, join R61 to Cofimvaba Rank and return.
- 7.1.1.2 Queenstown (Origin), Whittlesea/Sada (Destination) ecbrcchd111(3100HT3100MO00046122)From authorized Queenstown Rank, along N6, join R67 to authorized Whittlesea Rank and return.
- Queenstown (Origin), Thornhill (Tsolwana Rural) (Destination) ecbrcchd110(3100HT3200IJ10046121)From authorized Queenstown Rank, along R61 to Thornhill Rank and return.
- 7.1.1.3 Queenstown (Origin), Ilinge (Queenstown) (Destination) ecbrcchd109(3100HT320AGM00046120)From authorized Queenstown rank, along N6 to Lessyton, Ezibeleni and Ilinge and return.
- Queenstown (Origin), Queenstown (Destination) ecbrcchd108(3100HT3100HT00046119)From authorized Queenstown Rank, along Victoria Road to Mlungisi and return.

1) AOECCHLB11275 2) S A NGUBO 8602055554088

New OL

4) not available

3) P.O. BOX 506, COFIMVABA, COFIMVABA, 5380 COFIMVABA TAXI ASSOCIATION

5) 1 x 15 (Seating)

CHRIS HANI (20 Oct 2015) Gazette Number:

- 7.1.) Proposed List of Routes
- 7.1.1.) Minibus taxi-type service
- 7.1.1.1. Cofimvaba (Origin), Cape Town CBD (City of Cape Town) (Destination) ecbrcud116(3100394209SS10047001)Taxi passengers and their personal effects from Cofimvaba taxi rank join R61 and N6 to Queenstown, Tarkastad, Cradock, Graafreinet join N9 to Arbdeen, Beaufort West, Langeen, Lainsburg, Tourism, Deperence, Worcester, Paarl, Khayelitsha,

Langa, Gugulethu, Nyanga, Capetown and return the same route

- 7.1.1.2. Cofimvaba (Origin), King Williams Town (Destination) ecbrcud121(31003931009P10047008)From Cofimvaba taxi rank join R61 and N6 to Cathcart, Stutterheim to King William's town and return
- 7.1.1.3. Cofimvaba (Origin), Port Elizabeth (Destination) ecbrcud122(3100393100NP10047009)From Cofimvaba taxi rank join T61 and N6 to Cathcart, Seymour, Fort Beafort, Grahamstown join N2 to Port Elizabeth and return on the same route with passengers.
- 7.1.1.4. Cofimvaba (Origin), East London (Destination) ecbrcud119(31003931004U10047006)From Cofimvaba taxi rank join R61 and T36 to Tsomo, Ngqamakwe, Ndabakazi, join N2 to Kei River to East London and return.
- 7.1.1.5. Cofimvaba (Origin), Butterworth (Destination) ecbrcud120(31003931002F10047007)From Cofimvaba taxi rank join R61 and T36 to Tsomo, NNdabakazi to Butterworth and return.
- 7.1.1.6. Cofimvaba (Origin), Durban Metro (Destination) ecbrcud117(31003921004R10047002)From Cofimvaba taxi rank join R61 to Ngcobo, Umthatha, join N2 via Tsolo to Qumbu, Mt Frere, Mt'Ayliff, Kokstad, Umzimkhulu join R56 to Durban.
- 7.1.1.7. Cofimvaba (Origin), Pretoria (Destination) ecbrcud118(3100391100HM10047005)From Cofimvaba taxi rank join R61 and N6 to Queenstown, Jamestown Aliwal North, Rouxville, Smithfield, Reedersburg, Bloemfontein, Welkom, Orkney, Klerksdorp, Rustenburg, join N1 to Johannesburg, Kroonstad, Parys, Vereeniging, Sasol, Pretoria and retun.
- 1) AOECCHLB11275 2) BONGANI NKWENTSHA 67110655130839 P.O. BOX 93, CATHCART, CATHCART, 5310 QUEENSTOWN UNCEDO TAXI ASSOCIATION

4) not available New OL

5) 1 x 15 (Seating)

5) TX T5 (Seating)

Gazette Number: CHRIS HANI (20 Oct 2015)

- 7.1.) Proposed List of Routes
- 7.1.1.) Minibus taxi-type service
- 7.1.1.1. Queenstown (Origin), George (Destination) ecbrcchd126(3100HT41006410046137)From authorized Queenstown Rank, along N6, along R61 via Cradock, join N9, along N9 via Graaff Reinet and Uniondale, join N12, along N12 to authorized George Rank and return.
- 7.1.1.2. Queenstown (Origin), Mosselbay (Destination) ecbrcchd127(3100HT4100EE10046139)From authorized Queenstown Rank, along N6 to R61, along R61 to R67, along R67 via Whittlesea, join N2 via Grahamstown, Port Elizabeth and George to authorized Mosselbay Rank and return.
- 7.1.1.3. Queenstown (Origin), Cape Town CBD (City of Cape Town) (Destination) ecbrcchd130(3100HT4209SS10046142)From authorized Queenstown Rank, along N6, join R61 via Cradock, join N9 via Graaff-Reinet and Uniondale, join N12 to Geoge, along N2 via Mossel Bay and Somerset West to authorized Cape Town Rank and return.
- 7.1.1.4. Queenstown (Origin), Cape Town CBD (City of Cape Town) (Destination) ecbrcchd131(3100HT4209SS10046143)From authorized Queenstown Rank, along N6, join R61 via Cradock, join N9 to Aberdeen, along R61 to Beaufort West, along N1 via Laingsburg and Paarl to authorized Cape Town Rank and return.
- 7.1.1.5. Queenstown (Origin), Mosselbay (Destination) ecbrcchd128(3100HT4100EE10046140)From authorized Queenstown Rank, along N6, along R61 via Cradock, join N9, along N9 via Graaff Reinet and Uniondale, join N12, along N12 to George, along N2 to authorized Mosselbay Rank and return.
- 7.1.1.6. Queenstown (Origin), Cape Town CBD (City of Cape Town) (Destination) ecbrcchd129(3100HT4209SS10046141)From authorized Queenstown Rank, along N6, join R61, join R67 via Whittlesea, join N2 via Grahamstown and Somerset West to authorized Cape Town Rank and return.
- 7.1.1.7. Queenstown (Origin), Queenstown (Destination) ecbrcchd108(3100HT3100HT00046119)From authorized Queenstown Rank, along Victoria Road to Mlungisi and return.
- 7.1.1.8. Queenstown (Origin), Ilinge (Queenstown) (Destination) ecbrcchd109(3100HT320AGM00046120)From authorized Queenstown rank, along N6 to Lessyton, Ezibeleni and Ilinge and return.
- 7.1.1.9. Queenstown (Origin), Thornhill (Tsolwana Rural) (Destination) ecbrcchd110(3100HT3200IJ10046121)From authorized Queenstown Rank, along R61 to Thornhill Rank and return.
- 7.1.1.1 Queenstown (Origin), Whittlesea/Sada (Destination) ecbrcchd111(3100HT3100MO00046122)From authorized Queenstown Rank, along N6, join R67 to authorized Whittlesea Rank and return.
- 7.1.1.1 Queenstown (Origin), Cofimvaba (Destination) ecbrcchd112(3100HT31003910046123)From authorized Queenstown

- Rank, along N6, join R61 to Cofimvaba Rank and return.
- 7.1.1.1 Queenstown (Origin), Butterworth (Destination) ecbrcchd113(3100HT31002F10046124)From authorized Queenstown Rank, along N6, along R61, join Tsomo Raod via Nqamakwe to Ndabakazi junction, join N2 to authorized Butterworth Rank and return.
- 7.1.1.1 Queenstown (Origin), Tarkastad (Destination) ecbrcchd114(3100HT3100KJ10046125)From authorized Queenstown Rank, along R61 to Tarkastad and return.
- 7.1.1.1 Queenstown (Origin), Durban CBD (Durban Metro) (Destination) ecbrcchd138(3100HT2206LS10046151)From authorized Queenstown Rank, along N6, along R61 via Cofimvaba to Umtata, along N2 via Qumbu and Mount Frere, bypassing Kokstad, along R56 via Umzimkulu and Pietermaritzburg, along N3 to authorized Durban Rank and return.
- 7.1.1.1 Queenstown (Origin), Umtata (Destination) ecbrcchd136(3100HT3100LI10046149)From authorized Queenstown Rank, along N6, along R61, join Tsomo Raod via Nqamakwe to Ndabakazi junction, join N2, join Tsomo Raod via Nqamakwe to Ndabakazi junction, join N2 via Butterworth to authorized Umtata Rank and return.
- 7.1.1.1 Queenstown (Origin), Umtata (Destination) ecbrcchd137(3100HT3100LI10046150)From authorized Queenstown Rank, along N6, along R61 via Cofimvaba and Engcobo to authorized Umtata Rank and return.
- 7.1.1.1 Queenstown (Origin), Johannesburg Other (Johannesburg South) (Destination) ecbrcchd134(3100HT12059J10046147)From authorized Queenstown Rank, along N6 via Aliwal North and Smithfield, join the N1 and bypass Bloemfontein, along N1 via Kroonstad and the Kroonval Toll Gate to authorized Johannesburg Rank and return.
- 7.1.1.1 Queenstown (Origin), Johannesburg Other (Johannesburg South) (Destination) ecbrcchd135(3100HT12059J10046148)From authorized Queenstown Rank, along N6 via Aliwal North to Bloemfontein, along R30 via Theunissen and Orkney to Klerksdorp, along N12 via Potchefstroom to authorized Johannesburg Rank and return.
- 7.1.1.1 Queenstown (Origin), Sterkspruit (Destination) ecbrcchd132(3100HT3100K110046144)From authorized Queenstown Rank, along N6 via Jamestown to Aliwal North, along R58, along R392 via Herschel to authorized Sterkspruit Rank and return.
- 7.1.1.2 Queenstown (Origin), Welkom (Destination) ecbrcchd133(3100HT7100MF10046145)From authorized Queenstown Rank, along N6 via Aliwal North to Bloemfontein, along R30 via Theunissen to authorized Welkom Rank and return.
- 7.1.1.2 Queenstown (Origin), King Williams Town (Destination) ecbrcchd116(3100HT31009P10046127)From authorized Queenstown Rank, along N6 to Stutterheim, join R346 to authorized King Williams Town Rank and return.
- 7.1.1.2 Queenstown (Origin), Dordrecht (Destination) ecbrcchd120(3100HT31004H10046131)From authorized Queenstown Rank, along R392 to authorized Dordrecht Rank and return.
- 7.1.1.2 Queenstown (Origin), Sterkstroom (Destination) ecbrcchd121(3100HT3100K210046132)From authorized Queenstown Rank, along N6, join R56 to authorized Sterkstroom Rank and return.
- 7.1.1.2 Queenstown (Origin), Mdantsane (East London) (Destination) ecbrcchd117(3100HT3204IW10046128)From authorized Queenstown Rank, along N6 to Stutterheim, join R346 to King Williams Town, along N2 to authorized Mdantsane Rank and return.
- 7.1.1.2 Queenstown (Origin), East London (Destination) ecbrcchd118(3100HT31004U10046129)From authorized Queenstown Rank, along N6 via Stutterheim, join Northeast Expressway, along Fitzpatrick Road to authorized East London Rank and return
- 7.1.1.2 Queenstown (Origin), Cradock (Destination) ecbrcchd115(3100HT31003H10046126)From authorized Queenstown Rank, along R61 via Tarkastad to Cradock and return.
- 7.1.1.2 Queenstown (Origin), Lady Frere (Destination) ecbrcchd119(3100HT3100BC10046130)From authorized Queenstown Rank, along N6, join R396 to authorized Lady Frere Rank and return.
- 7.1.1.2 Queenstown (Origin), Port Elizabeth (Destination) ecbrcchd124(3100HT3100NP10046135)From authorized Queenstown Rank, along N6 to R61, along R61 to R67, along R67 via Whittlesea, join N2 via Grahamstown to authorized Port Elizabeth Rank and return.
- 7.1.1.2 Queenstown (Origin), George (Destination) ecbrcchd125(3100HT41006410046136)From authorized Queenstown Rank, along N6 to R61, along R61 to R67, along R67 via Whittlesea, join N2 via Grahamstown, Port Elizabeth and Knysna to authorized George Rank and return.
- 7.1.1.3 Queenstown (Origin), Steynsburg (Destination) ecbrcchd122(3100HT3100K310046133)From authorized Queenstown

Rank, along N6, join R56 via Molteno to authorized Steynsburg Rank and return.

7.1.1.3 Queenstown (Origin), Burgersdorp (Destination) - ecbrcchd123(3100HT31002C10046134)From authorized Queenstown Rank, along N6, join R56 to Molteno, along R397 to authorized Burgersdorp Rank and return.

- 1) AOECCHLB11275 2) BONGANI NKWENTSHA 67110655130839 P.O. BOX 93, CATHCART, CATHCART, 5310 QUEENSTOWN UNCEDO TAXI ASSOCIATION
- 4) not available New OL 5) 1 x 15 (Seating)

- 7.1.) Proposed List of Routes
- 7.1.1.) Minibus taxi-type service
- 7.1.1.1. Queenstown (Origin), Queenstown (Destination) ecbrcchd108(3100HT3100HT00046119)From authorized Queenstown Rank, along Victoria Road to Mlungisi and return.
- 7.1.1.2. Queenstown (Origin), Ilinge (Queenstown) (Destination) ecbrcchd109(3100HT320AGM00046120)From authorized Queenstown rank, along N6 to Lessyton, Ezibeleni and Ilinge and return.
- 7.1.1.3. Queenstown (Origin), Thornhill (Tsolwana Rural) (Destination) ecbrcchd110(3100HT3200IJ10046121)From authorized Queenstown Rank, along R61 to Thornhill Rank and return.
- 7.1.1.4. Queenstown (Origin), Whittlesea/Sada (Destination) ecbrcchd111(3100HT3100MO00046122)From authorized Queenstown Rank, along N6, join R67 to authorized Whittlesea Rank and return.
- 7.1.1.5. Queenstown (Origin), Cofimvaba (Destination) ecbrcchd112(3100HT31003910046123)From authorized Queenstown Rank, along N6, join R61 to Cofimvaba Rank and return.
- 7.1.1.6. Queenstown (Origin), Butterworth (Destination) ecbrcchd113(3100HT31002F10046124)From authorized Queenstown Rank, along N6, along R61, join Tsomo Raod via Nqamakwe to Ndabakazi junction, join N2 to authorized Butterworth Rank and return.
- 7.1.1.7. Queenstown (Origin), Tarkastad (Destination) ecbrcchd114(3100HT3100KJ10046125)From authorized Queenstown Rank, along R61 to Tarkastad and return.
- 7.1.1.8. Queenstown (Origin), Cradock (Destination) ecbrcchd115(3100HT31003H10046126)From authorized Queenstown Rank, along R61 via Tarkastad to Cradock and return.
- 7.1.1.9. Queenstown (Origin), King Williams Town (Destination) ecbrcchd116(3100HT31009P10046127)From authorized Queenstown Rank, along N6 to Stutterheim, join R346 to authorized King Williams Town Rank and return.
- 7.1.1.1 Queenstown (Origin), Mdantsane (East London) (Destination) ecbrcchd117(3100HT3204IW10046128)From authorized Queenstown Rank, along N6 to Stutterheim, join R346 to King Williams Town, along N2 to authorized Mdantsane Rank and return.
- 7.1.1.1 Queenstown (Origin), East London (Destination) ecbrcchd118(3100HT31004U10046129)From authorized Queenstown Rank, along N6 via Stutterheim, join Northeast Expressway, along Fitzpatrick Road to authorized East London Rank and return.
- 7.1.1.1 Queenstown (Origin), Lady Frere (Destination) ecbrcchd119(3100HT3100BC10046130)From authorized Queenstown Rank, along N6, join R396 to authorized Lady Frere Rank and return.
- 7.1.1.1 Queenstown (Origin), Dordrecht (Destination) ecbrcchd120(3100HT31004H10046131)From authorized Queenstown Rank, along R392 to authorized Dordrecht Rank and return.
- 7.1.1.1 Queenstown (Origin), Sterkstroom (Destination) ecbrcchd121(3100HT3100K210046132)From authorized Queenstown Rank, along N6, join R56 to authorized Sterkstroom Rank and return.
- 7.1.1.1 Queenstown (Origin), Steynsburg (Destination) ecbrcchd122(3100HT3100K310046133)From authorized Queenstown Rank, along N6, join R56 via Molteno to authorized Steynsburg Rank and return.
- 7.1.1.1 Queenstown (Origin), Burgersdorp (Destination) ecbrcchd123(3100HT31002C10046134)From authorized Queenstown Rank, along N6, join R56 to Molteno, along R397 to authorized Burgersdorp Rank and return.
- 7.1.1.1 Queenstown (Origin), Port Elizabeth (Destination) ecbrcchd124(3100HT3100NP10046135)From authorized Queenstown Rank, along N6 to R61, along R61 to R67, along R67 via Whittlesea, join N2 via Grahamstown to authorized Port Elizabeth Rank and return.

- 7.1.1.1 Queenstown (Origin), George (Destination) ecbrcchd125(3100HT41006410046136)From authorized Queenstown Rank, along N6 to R61, along R61 to R67, along R67 via Whittlesea, join N2 via Grahamstown, Port Elizabeth and Knysna to authorized George Rank and return.
- 7.1.1.1 Queenstown (Origin), George (Destination) ecbrcchd126(3100HT41006410046137)From authorized Queenstown Rank, along N6, along R61 via Cradock, join N9, along N9 via Graaff Reinet and Uniondale, join N12, along N12 to authorized George Rank and return.
- 7.1.1.2 Queenstown (Origin), Mosselbay (Destination) ecbrcchd127(3100HT4100EE10046139)From authorized Queenstown Rank, along N6 to R61, along R61 to R67, along R67 via Whittlesea, join N2 via Grahamstown, Port Elizabeth and George to authorized Mosselbay Rank and return.
- 7.1.1.2 Queenstown (Origin), Mosselbay (Destination) ecbrcchd128(3100HT4100EE10046140)From authorized Queenstown Rank, along N6, along R61 via Cradock, join N9, along N9 via Graaff Reinet and Uniondale, join N12, along N12 to George, along N2 to authorized Mosselbay Rank and return.
- 7.1.1.2 Queenstown (Origin), Cape Town CBD (City of Cape Town) (Destination) ecbrcchd129(3100HT4209SS10046141)From authorized Queenstown Rank, along N6, join R61, join R67 via Whittlesea, join N2 via Grahamstown and Somerset West to authorized Cape Town Rank and return.
- 7.1.1.2 Queenstown (Origin), Cape Town CBD (City of Cape Town) (Destination) ecbrcchd130(3100HT4209SS10046142)From authorized Queenstown Rank, along N6, join R61 via Cradock, join N9 via Graaff-Reinet and Uniondale, join N12 to Geoge, along N2 via Mossel Bay and Somerset West to authorized Cape Town Rank and return.
- 7.1.1.2 Queenstown (Origin), Cape Town CBD (City of Cape Town) (Destination) ecbrcchd131(3100HT4209SS10046143)From authorized Queenstown Rank, along N6, join R61 via Cradock, join N9 to Aberdeen, along R61 to Beaufort West, along N1 via Laingsburg and Paarl to authorized Cape Town Rank and return.
- 7.1.1.2 Queenstown (Origin), Sterkspruit (Destination) ecbrcchd132(3100HT3100K110046144)From authorized Queenstown Rank, along N6 via Jamestown to Aliwal North, along R58, along R392 via Herschel to authorized Sterkspruit Rank and return
- 7.1.1.2 Queenstown (Origin), Welkom (Destination) ecbrcchd133(3100HT7100MF10046145)From authorized Queenstown Rank, along N6 via Aliwal North to Bloemfontein, along R30 via Theunissen to authorized Welkom Rank and return.
- 7.1.1.2 Queenstown (Origin), Johannesburg Other (Johannesburg South) (Destination) ecbrcchd134(3100HT12059J10046147)From authorized Queenstown Rank, along N6 via Aliwal North and Smithfield, join the N1 and bypass Bloemfontein, along N1 via Kroonstad and the Kroonval Toll Gate to authorized Johannesburg Rank and return.
- 7.1.1.2 Queenstown (Origin), Johannesburg Other (Johannesburg South) (Destination) ecbrcchd135(3100HT12059J10046148)From authorized Queenstown Rank, along N6 via Aliwal North to Bloemfontein, along R30 via Theunissen and Orkney to Klerksdorp, along N12 via Potchefstroom to authorized Johannesburg Rank and return.
- 7.1.1.2 Queenstown (Origin), Umtata (Destination) ecbrcchd136(3100HT3100LI10046149)From authorized Queenstown Rank, along N6, along R61, join Tsomo Raod via Nqamakwe to Ndabakazi junction, join N2, join Tsomo Raod via Nqamakwe to Ndabakazi junction, join N2 via Butterworth to authorized Umtata Rank and return.
- 7.1.1.3 Queenstown (Origin), Umtata (Destination) ecbrcchd137(3100HT3100LI10046150)From authorized Queenstown Rank, along N6, along R61 via Cofimvaba and Engcobo to authorized Umtata Rank and return.
- 7.1.1.3 Queenstown (Origin), Durban CBD (Durban Metro) (Destination) ecbrcchd138(3100HT2206LS10046151)From authorized Queenstown Rank, along N6, along R61 via Cofimvaba to Umtata, along N2 via Qumbu and Mount Frere, bypassing Kokstad, along R56 via Umzimkulu and Pietermaritzburg, along N3 to authorized Durban Rank and return.

1) AOECCHLB11276 2) XOLANI NDESI 7703206017081 9 3) 689 NEW LOCATION, CATHCART, CATHCART, 5310 QUEENSTOWN UNCEDO TAXI ASSOCIATION

4) not available New OL

5) 1 x 15 (Seating)

6)

Gazette Number: CHRIS HANI (20 Oct 2015)

7.1.) Proposed List of Routes

7.1.1.) Minibus taxi-type service

7.1.1.1. Queenstown (Origin), Mosselbay (Destination) - ecbrcchd128(3100HT4100EE10046140)From authorized Queenstown Rank, along N6, along R61 via Cradock, join N9, along N9 via Graaff Reinet and Uniondale, join N12, along N12 to George, along N2 to authorized Mosselbay Rank and return.

- 7.1.1.2. Queenstown (Origin), Mosselbay (Destination) ecbrcchd127(3100HT4100EE10046139)From authorized Queenstown Rank, along N6 to R61, along R61 to R67, along R67 via Whittlesea, join N2 via Grahamstown, Port Elizabeth and George to authorized Mosselbay Rank and return.
- 7.1.1.3. Queenstown (Origin), Cape Town CBD (City of Cape Town) (Destination) ecbrcchd130(3100HT4209SS10046142)From authorized Queenstown Rank, along N6, join R61 via Cradock, join N9 via Graaff-Reinet and Uniondale, join N12 to Geoge, along N2 via Mossel Bay and Somerset West to authorized Cape Town Rank and return.
- 7.1.1.4. Queenstown (Origin), Cape Town CBD (City of Cape Town) (Destination) ecbrcchd129(3100HT4209SS10046141)From authorized Queenstown Rank, along N6, join R61, join R67 via Whittlesea, join N2 via Grahamstown and Somerset West to authorized Cape Town Rank and return.
- 7.1.1.5. Queenstown (Origin), Cape Town CBD (City of Cape Town) (Destination) ecbrcchd131(3100HT4209SS10046143)From authorized Queenstown Rank, along N6, join R61 via Cradock, join N9 to Aberdeen, along R61 to Beaufort West, along N1 via Laingsburg and Paarl to authorized Cape Town Rank and return.
- 7.1.1.6. Queenstown (Origin), Steynsburg (Destination) ecbrcchd122(3100HT3100K310046133)From authorized Queenstown Rank, along N6, join R56 via Molteno to authorized Steynsburg Rank and return.
- 7.1.1.7. Queenstown (Origin), Sterkstroom (Destination) ecbrcchd121(3100HT3100K210046132)From authorized Queenstown Rank, along N6, join R56 to authorized Sterkstroom Rank and return.
- 7.1.1.8. Queenstown (Origin), Port Elizabeth (Destination) ecbrcchd124(3100HT3100NP10046135)From authorized Queenstown Rank, along N6 to R61, along R61 to R67, along R67 via Whittlesea, join N2 via Grahamstown to authorized Port Elizabeth Rank and return.
- 7.1.1.9. Queenstown (Origin), Burgersdorp (Destination) ecbrcchd123(3100HT31002C10046134)From authorized Queenstown Rank, along N6, join R56 to Molteno, along R397 to authorized Burgersdorp Rank and return.
- 7.1.1.1 Queenstown (Origin), George (Destination) ecbrcchd126(3100HT41006410046137)From authorized Queenstown Rank, along N6, along R61 via Cradock, join N9, along N9 via Graaff Reinet and Uniondale, join N12, along N12 to authorized George Rank and return.
- 7.1.1.1 Queenstown (Origin), George (Destination) ecbrcchd125(3100HT41006410046136)From authorized Queenstown Rank, along N6 to R61, along R61 to R67, along R67 via Whittlesea, join N2 via Grahamstown, Port Elizabeth and Knysna to authorized George Rank and return.
- 7.1.1.1 Queenstown (Origin), Lady Frere (Destination) ecbrcchd119(3100HT3100BC10046130)From authorized Queenstown Rank, along N6, join R396 to authorized Lady Frere Rank and return.
- 7.1.1.1 Queenstown (Origin), Cradock (Destination) ecbrcchd115(3100HT31003H10046126)From authorized Queenstown Rank, along R61 via Tarkastad to Cradock and return.
- 7.1.1.1 Queenstown (Origin), Mdantsane (East London) (Destination) ecbrcchd117(3100HT3204IW10046128)From authorized Queenstown Rank, along N6 to Stutterheim, join R346 to King Williams Town, along N2 to authorized Mdantsane Rank and return.
- 7.1.1.1 Queenstown (Origin), Dordrecht (Destination) ecbrcchd120(3100HT31004H10046131)From authorized Queenstown Rank, along R392 to authorized Dordrecht Rank and return.
- 7.1.1.1 Queenstown (Origin), Butterworth (Destination) ecbrcchd113(3100HT31002F10046124)From authorized Queenstown Rank, along N6, along R61, join Tsomo Raod via Nqamakwe to Ndabakazi junction, join N2 to authorized Butterworth Rank and return.
- 7.1.1.1 Queenstown (Origin), East London (Destination) ecbrcchd118(3100HT31004U10046129)From authorized Queenstown Rank, along N6 via Stutterheim, join Northeast Expressway, along Fitzpatrick Road to authorized East London Rank and return.
- 7.1.1.1 Queenstown (Origin), King Williams Town (Destination) ecbrcchd116(3100HT31009P10046127)From authorized Queenstown Rank, along N6 to Stutterheim, join R346 to authorized King Williams Town Rank and return.
- 7.1.1.1 Queenstown (Origin), Sterkspruit (Destination) ecbrcchd132(3100HT3100K110046144)From authorized Queenstown Rank, along N6 via Jamestown to Aliwal North, along R58, along R392 via Herschel to authorized Sterkspruit Rank and return.
- 7.1.1.2 Queenstown (Origin), Johannesburg Other (Johannesburg South) (Destination) ecbrcchd134(3100HT12059J10046147)From authorized Queenstown Rank, along N6 via Aliwal North and Smithfield, join the N1 and bypass Bloemfontein, along N1 via Kroonstad and the Kroonval Toll Gate to authorized Johannesburg Rank and return.

- 7.1.1.2 Queenstown (Origin), Welkom (Destination) ecbrcchd133(3100HT7100MF10046145)From authorized Queenstown Rank, along N6 via Aliwal North to Bloemfontein, along R30 via Theunissen to authorized Welkom Rank and return.
- 7.1.1.2 Queenstown (Origin), Durban CBD (Durban Metro) (Destination) ecbrcchd138(3100HT2206LS10046151)From authorized Queenstown Rank, along N6, along R61 via Cofimvaba to Umtata, along N2 via Qumbu and Mount Frere, bypassing Kokstad, along R56 via Umzimkulu and Pietermaritzburg, along N3 to authorized Durban Rank and return.
- 7.1.1.2 Queenstown (Origin), Umtata (Destination) ecbrcchd137(3100HT3100LI10046150)From authorized Queenstown Rank, along N6, along R61 via Cofimvaba and Engcobo to authorized Umtata Rank and return.
- 7.1.1.2 Queenstown (Origin), Umtata (Destination) ecbrcchd136(3100HT3100LI10046149)From authorized Queenstown Rank, along N6, along R61, join Tsomo Raod via Nqamakwe to Ndabakazi junction, join N2, join Tsomo Raod via Nqamakwe to Ndabakazi junction, join N2 via Butterworth to authorized Umtata Rank and return.
- 7.1.1.2 Queenstown (Origin), Johannesburg Other (Johannesburg South) (Destination) ecbrcchd135(3100HT12059J10046148)From authorized Queenstown Rank, along N6 via Aliwal North to Bloemfontein, along R30 via Theunissen and Orkney to Klerksdorp, along N12 via Potchefstroom to authorized Johannesburg Rank and return.
- 7.1.1.2 Queenstown (Origin), Cofimvaba (Destination) ecbrcchd112(3100HT31003910046123)From authorized Queenstown Rank, along N6, join R61 to Cofimvaba Rank and return.
- 7.1.1.2 Queenstown (Origin), Thornhill (Tsolwana Rural) (Destination) ecbrcchd110(3100HT3200IJ10046121)From authorized Queenstown Rank, along R61 to Thornhill Rank and return.
- 7.1.1.2 Queenstown (Origin), Whittlesea/Sada (Destination) ecbrcchd111(3100HT3100MO00046122)From authorized Queenstown Rank, along N6, join R67 to authorized Whittlesea Rank and return.
- 7.1.1.2 Queenstown (Origin), Tarkastad (Destination) ecbrcchd114(3100HT3100KJ10046125)From authorized Queenstown Rank, along R61 to Tarkastad and return.
- 7.1.1.3 Queenstown (Origin), Queenstown (Destination) ecbrcchd108(3100HT3100HT00046119)From authorized Queenstown Rank, along Victoria Road to Mlungisi and return.
- 7.1.1.3 Queenstown (Origin), Ilinge (Queenstown) (Destination) ecbrcchd109(3100HT320AGM00046120)From authorized Queenstown rank, along N6 to Lessyton, Ezibeleni and Ilinge and return.
- 1) AOECCHLB11277 2) BOMVU ALFRED TWANI 5905295723089 30 WILSON STREET, PO BOX1119, ROODEPORT, 9 1725 Dordrecht Taxi Association

4) not available New OL 5) 1 x 15 (Seating)

- 7.1.) Proposed List of Routes
- 7.1.1.) Minibus taxi-type service
- 7.1.1.1. Dordrecht (Origin), Dordrecht (Destination) ecbrcchd259(31004H31004H00056044)From Dordrecht Taxi Rank, left into Grey Street, which becomes R392 to Mhlanga turn-off, right along unmarked gravel road for about 5KM to Mhlanga demarcated stops. Option to pick up passengers and return to Dordrecht or to onlly set down passengers and then continue to Rossouw as per Rossouw route
- 7.1.1.2. Dordrecht (Origin), Dordrecht (Destination) ecbrcchd260(31004H31004H00056045)Return from Mhlanga to R392, right along R392, right into the R64 to Rossouw demarcated stops and return to Dordrecht
- 7.1.1.3. Dordrecht (Origin), Dordrecht (Destination) ecbrcchd261(31004H31004H00056047)From Dordrecht Taxi Rank, along Grey Street, which bacomes R392, left into R64 to the farms and return
- 7.1.1.4. Dordrecht (Origin), Dordrecht (Destination) ecbrcchd262(31004H31004H00056048)From Dordrecht Taxi Rank along Grey Street, right into Church Street to Sinako Location and return
- 7.1.1.5. Dordrecht (Origin), Langa (Ndabeni) (Destination) ecbrcchd263(31004H1000Z310056051)From Dordrecht Taxi Rank, left into Grey Street to 3-way stop, left into R56 through Molteno to Middleburg, along R398 to N1 turn-off, along N1 through Richmond, Three Sisters, Worcester and Paarl to Cape Town, Langa Taxi Rank and Return
- 7.1.1.6. Dordrecht (Origin), Johannesburg Taxi Rank (Destination) ecbrcchd264(31004H1000Z310056059)From Dordrecht Taxi Rank, left into Grey Street to 3-way stop, left into R56 to Gimbar Bridge, join N6 through Jamestown and Reddersburg to Bloemfontein, join the N1, then the R30 through Virginia, Welkom, Bothaville, Orkney and Klerksdorp, then along the N12 hrough Potchefstroom to Johannesburg Taxi Rank as per agreement. Option to return to Dordrecht or to continue via the

N1 to Pretoria Taxi Rank as per agreement and return to Dordrecht.

7.1.1.7. Dordrecht (Origin), Langa (Ndabeni) (Destination) - ecbrcchd265(31004H1000Z310056060)From Dordrecht Taxi Rank, right into Grey Street, along R392, along R396 to Queenstown, then along R61 to Cradock, along N10 to Addo Road, along N2 through Port Elizabeth, Mossel Bay, Somerset West to Cape Town, Langa Taxi Rank and return.

1) AOECCHLB11285 2) Ngqakase Transport Services z070390000018

3) P.O BOX 774, LADY FRERE, 5410

4) not available New OL

5) 1 x 14 (Seating)

6)

CHRIS HANI (20 Oct 2015) Gazette Number:

- 7.1.) Proposed List of Routes
- 7.1.1.) Charter service
- 7.1.1.1. Lady Frere (Origin), Lady Frere (Destination) ecbrcchdchar002(3100BC3100BC00132877)The conveyence of persons and their personal effects on pre-arranged trips from Lady Frere to points within RSA and return back

1) AOECCHLB11285 2) N.F MATYOLI 7406170266086

3) PRIVATE BAG X 1167, LADY FRERE, LADY FRERE, 5410 Vaalbank Taxi Association

5) 1 x 15 (Seating)

4) not available New OL 6)

Gazette Number: CHRIS HANI (20 Oct 2015)

- 7.1.) Proposed List of Routes
- 7.1.1.) Minibus taxi-type service
- 7.1.1.1. Queenstown (Origin), Umtata (Destination) ecbrcchd137(3100HT3100LI10046150)From authorized Queenstown Rank, along N6, along R61 via Cofimvaba and Engcobo to authorized Umtata Rank and return.
- 7.1.1.2. Queenstown (Origin), Durban CBD (Durban Metro) (Destination) ecbrcchd138(3100HT2206LS10046151)From authorized Queenstown Rank, along N6, along R61 via Cofimvaba to Umtata, along N2 via Qumbu and Mount Frere, bypassing Kokstad, along R56 via Umzimkulu and Pietermaritzburg, along N3 to authorized Durban Rank and return.
- 7.1.1.3. Queenstown (Origin), Cape Town CBD (City of Cape Town) (Destination) ecbrcchd130(3100HT4209SS10046142)From authorized Queenstown Rank, along N6, join R61 via Cradock, join N9 via Graaff-Reinet and Uniondale, join N12 to Geoge, along N2 via Mossel Bay and Somerset West to authorized Cape Town Rank and return.
- 7.1.1.4. Queenstown (Origin), Cape Town CBD (City of Cape Town) (Destination) ecbrcchd131(3100HT4209SS10046143)From authorized Queenstown Rank, along N6, join R61 via Cradock, join N9 to Aberdeen, along R61 to Beaufort West, along N1 via Laingsburg and Paarl to authorized Cape Town Rank and return.
- 7.1.1.5. Queenstown (Origin), Sterkspruit (Destination) ecbrcchd132(3100HT3100K110046144)From authorized Queenstown Rank, along N6 via Jamestown to Aliwal North, along R58, along R392 via Herschel to authorized Sterkspruit Rank and return.
- 7.1.1.6. Queenstown (Origin), Welkom (Destination) ecbrcchd133(3100HT7100MF10046145)From authorized Queenstown Rank, along N6 via Aliwal North to Bloemfontein, along R30 via Theunissen to authorized Welkom Rank and return.
- 7.1.1.7. Queenstown (Origin), Johannesburg Other (Johannesburg South) (Destination) ecbrcchd134(3100HT12059J10046147)From authorized Queenstown Rank, along N6 via Aliwal North and Smithfield, join the N1 and bypass Bloemfontein, along N1 via Kroonstad and the Kroonval Toll Gate to authorized Johannesburg Rank and return.
- 7.1.1.8. Queenstown (Origin), Johannesburg Other (Johannesburg South) (Destination) ecbrcchd135(3100HT12059J10046148)From authorized Queenstown Rank, along N6 via Aliwal North to Bloemfontein, along R30 via Theunissen and Orkney to Klerksdorp, along N12 via Potchefstroom to authorized Johannesburg Rank and return.
- 7.1.1.9. Queenstown (Origin), Umtata (Destination) ecbrcchd136(3100HT3100LI10046149)From authorized Queenstown Rank, along N6, along R61, join Tsomo Raod via Ngamakwe to Ndabakazi junction, join N2, join Tsomo Raod via Ngamakwe to Ndabakazi junction, join N2 via Butterworth to authorized Umtata Rank and return.
- 7.1.1.1 Lady Frere AA (Lady Frere) (Origin), Lady Frere Taxi Rank (Destination) ecbrcchd2122(3201IO30014K00200439)From Jojweni, Zigquthu, Zwartwater, Qoqodala, Tsembeyi, Buffeldorrens, Mgqukhwebe, Bankies, Mhlanga, Macubeni, Guba, Maqubela, Greyspan, Cumakala, Ngqanda, Zingcaceni, Manyosi, Bhoqo, Ngonyama, Dubeni, Matyhantya, Makhapusi, Percy, Trust, Hala No. 1, Hala No. 2, or join second road towards Indwe, or unmarked gravel road via Maqashu, Ezinggolweni, Lower Ndonga, Soplan, Lubisi, Askenton, or via Ngcuka, Ngqoko, Bengu, Lanti, Mbinzana, Luqololo,

Rwantsana, Tshatshu, Nkolonga, Sikhwanqeni, Nqiningana, Bolotwa, Mpotulo, Xonxa, Kundulu, Gqebenya, Cacadu, Mount Authur to Vaalbank Taxi Rank and return either way.

- 7.1.1.1 Lady Frere Taxi Rank (Origin), MESSINA TAXI RANK (Destination) ecbrcchd2121(30014K5001CQ10200436)From Vaalbank Taxi Rank via Lady Frere join R396 via Queenstown via Jamestown, Aliwal North, Rouxville, Smithfield, Redderburg, Bloemfontein, or join N8 via Kimberley, join N1 via Ventersburg, Kroonstad, or join R26 via Zastron, Wepener, join R702 via Dewetsdorp or join R26 via Hobhouse, Tweespruit, join R707 via Senekal, Petrustein, Helbrow, Vereeniging, Meyerton, Alberton, Germiston, Boksburg, Benoni, Brakpan, Springs, Kemptonpark, Tembisa, Sandton, Randburg, Krugersdorp, Randfontein, Johannesburg, Soweto, Westonaria, Carletonville, Rustenburg, or join R30 via Virginia, Welkom, Odendaalsrus, Bothaville, Orkney, Stilfontein, Klerksdorp, Potchefstroom, Sasolburg, Sebokeng, Vanderbeilpark, Lichtenburg, Swartruggens, Pretoria, or join R26 via Hobhouse, Lady Brand, Ficksburg, Fouriesburg, Bethlehem, Harrismith, Vrede, Standerton, Ermelo, join N17 via Bethal, Secunda, Middleburg, join N4 via Komatipoort, or join R392 via Dordrecht, Indwe, Cala, join R56 via Elliot, Ugie, Maclear, Mount Fletcher, Matatiele, Kokstad, or join R61 via Cofimvaba, Engcobo, or join R409 via Tsomo, join N2 via Butterworth, Idutywa, Umtata, Tsolo, Qumbu, or join R56 towards Umzimkulu, Harding, Portshepston, Richmond, Durban, Richardsbay, Howick, Escourt, Ladysmith, or via Marikana, Britz, Garankuwa, Mabopane, Themba, Wambath, Modimolle, Polokwane to Musina and return either way.
- 7.1.1.1 Lady Frere Taxi Rank (Origin), Cape Town Taxi Rank(Cape Town) (Destination) ecbrcchd2120(30014K4000WB10200424)From Vaalbank Taxi Rank via Lady Frere join R396 via Queenstown, take R61 via Tarkastad, Cradock, join N9 via Graaff-Reinet, Aberdeen, or join N6 via Cathcart, Stutterheim, King William's Town, East London, Port Alfred, Alexandria, or join R67 via Whittlesea, Fort Beaufort, Grahamstown, join N2 via Port Elizabeth, Humansdorp, Plettenberg Bay, Knysna, Wilderness, George, Mosselbay, Riversdale, Heideberg, Swellendam, via Montagu, or join R72 via Durbanville, Bellville, Milnerton, Kraaifontein, Kuilsriver, Stellenbosch, or join R318 via Ashton, Villersdorp, join N2 via Caledon, Cansbaai, Grabouw, Somerset West, Strand or join R397 via Molteno, Burgersdorp, Bethuli, join R56 via Steynsburg, Middleburg, De Aar, Britstown, Upington, Springbok, Malmasberry, Houtbay, Simonstown or join N9 via Arbedeen, Willmore, Uniondale, join N12 via Oudtshoorn, join R62 via Ladysmith, or via Ceres, Wellington, Boland Areas, Khayelitsha, Nyanga, Phillipi, Langa to Cape Town and return either way.
- 7.1.1.1 Queenstown (Origin), Ezibeleni AA (Queenstown) (Destination) ecbrcchd211(3100HT32041500046233)From authorized Queenstown rank, along N6 to Lessyton and Ezibeleni and return.
- 7.1.1.1 Queenstown (Origin), Molteno (Destination) ecbrcchd213(3100HT3100E510046235)From authorized Queenstown Rank, along N6, join R56 to Molteno and return.
- 7.1.1.1 Queenstown (Origin), Johannesburg Other (Johannesburg South) (Destination) ecbrcchd214(3100HT12059J10046236)From authorized Queenstown Rank, along N6 via Aliwal North to Rouxville, along R26 via Wepener, Bethlehem, Frankfort, Vanderbijlpark and Vereeniging to authorized Johannesburg Rank and return.
- 7.1.1.1 Queenstown (Origin), Vaalbank (Queenstown) (Destination) ecbrcchd212(3100HT320AGR00047758)From authorized Queenstown Rank, along N6 to Vaalbank and return (May operate in reverse direction).
- 7.1.1.1 Queenstown (Origin), Cofimvaba (Destination) ecbrcchd112(3100HT31003910046123)From authorized Queenstown Rank, along N6, join R61 to Cofimvaba Rank and return.
- 7.1.1.1 Queenstown (Origin), Butterworth (Destination) ecbrcchd113(3100HT31002F10046124)From authorized Queenstown Rank, along N6, along R61, join Tsomo Raod via Nqamakwe to Ndabakazi junction, join N2 to authorized Butterworth Rank and return.
- 7.1.1.1 Queenstown (Origin), Tarkastad (Destination) ecbrcchd114(3100HT3100KJ10046125)From authorized Queenstown Rank, along R61 to Tarkastad and return.
- 7.1.1.2 Queenstown (Origin), King Williams Town (Destination) ecbrcchd116(3100HT31009P10046127)From authorized Queenstown Rank, along N6 to Stutterheim, join R346 to authorized King Williams Town Rank and return.
- 7.1.1.2 Queenstown (Origin), East London (Destination) ecbrcchd118(3100HT31004U10046129)From authorized Queenstown Rank, along N6 via Stutterheim, join Northeast Expressway, along Fitzpatrick Road to authorized East London Rank and return.
- 7.1.1.2 Queenstown (Origin), Lady Frere (Destination) ecbrcchd119(3100HT3100BC10046130)From authorized Queenstown Rank, along N6, join R396 to authorized Lady Frere Rank and return.
- 7.1.1.2 Queenstown (Origin), Steynsburg (Destination) ecbrcchd122(3100HT3100K310046133)From authorized Queenstown Rank, along N6, join R56 via Molteno to authorized Steynsburg Rank and return.
- 7.1.1.2 Queenstown (Origin), Burgersdorp (Destination) ecbrcchd123(3100HT31002C10046134)From authorized Queenstown Rank, along N6, join R56 to Molteno, along R397 to authorized Burgersdorp Rank and return.
- 7.1.1.2 Queenstown (Origin), Port Elizabeth (Destination) ecbrcchd124(3100HT3100NP10046135)From authorized Queenstown Rank, along N6 to R61, along R61 to R67, along R67 via Whittlesea, join N2 via Grahamstown to

authorized Port Elizabeth Rank and return.

- 7.1.1.2 Queenstown (Origin), George (Destination) ecbrcchd125(3100HT41006410046136)From authorized Queenstown Rank, along N6 to R61, along R61 to R67, along R67 via Whittlesea, join N2 via Grahamstown, Port Elizabeth and Knysna to authorized George Rank and return.
- 7.1.1.2 Queenstown (Origin), Sterkstroom (Destination) ecbrcchd121(3100HT3100K210046132)From authorized Queenstown Rank, along N6, join R56 to authorized Sterkstroom Rank and return.
- 7.1.1.2 Queenstown (Origin), George (Destination) ecbrcchd126(3100HT41006410046137)From authorized Queenstown Rank, along N6, along R61 via Cradock, join N9, along N9 via Graaff Reinet and Uniondale, join N12, along N12 to authorized George Rank and return.
- 7.1.1.2 Queenstown (Origin), Mosselbay (Destination) ecbrcchd127(3100HT4100EE10046139)From authorized Queenstown Rank, along N6 to R61, along R61 to R67, along R67 via Whittlesea, join N2 via Grahamstown, Port Elizabeth and George to authorized Mosselbay Rank and return.
- 7.1.1.3 Queenstown (Origin), Mosselbay (Destination) ecbrcchd128(3100HT4100EE10046140)From authorized Queenstown Rank, along N6, along R61 via Cradock, join N9, along N9 via Graaff Reinet and Uniondale, join N12, along N12 to George, along N2 to authorized Mosselbay Rank and return.
- 7.1.1.3 Queenstown (Origin), Cape Town CBD (City of Cape Town) (Destination) ecbrcchd129(3100HT4209SS10046141)From authorized Queenstown Rank, along N6, join R61, join R67 via Whittlesea, join N2 via Grahamstown and Somerset West to authorized Cape Town Rank and return.

1) AOECCHLB11286 2) APHIWE XAKEKA 9103096223089 0

3) PRIVATE BAG X 1167, LADY FRERE, LANDY FRERE, 5410 Vaalbank Taxi Association

4) not available New OL

5) 1 x 13 (Seating)

6)

- 7.1.) Proposed List of Routes
- 7.1.1.) Minibus taxi-type service
- 7.1.1.1. Queenstown (Origin), Cape Town CBD (City of Cape Town) (Destination) ecbrcchd130(3100HT4209SS10046142)From authorized Queenstown Rank, along N6, join R61 via Cradock, join N9 via Graaff-Reinet and Uniondale, join N12 to Geoge, along N2 via Mossel Bay and Somerset West to authorized Cape Town Rank and return.
- 7.1.1.2. Queenstown (Origin), Mosselbay (Destination) ecbrcchd128(3100HT4100EE10046140)From authorized Queenstown Rank, along N6, along R61 via Cradock, join N9, along N9 via Graaff Reinet and Uniondale, join N12, along N12 to George, along N2 to authorized Mosselbay Rank and return.
- 7.1.1.3. Queenstown (Origin), Steynsburg (Destination) ecbrcchd122(3100HT3100K310046133)From authorized Queenstown Rank, along N6, join R56 via Molteno to authorized Steynsburg Rank and return.
- 7.1.1.4. Queenstown (Origin), Mosselbay (Destination) ecbrcchd127(3100HT4100EE10046139)From authorized Queenstown Rank, along N6 to R61, along R61 to R67, along R67 via Whittlesea, join N2 via Grahamstown, Port Elizabeth and George to authorized Mosselbay Rank and return.
- 7.1.1.5. Queenstown (Origin), George (Destination) ecbrcchd126(3100HT41006410046137)From authorized Queenstown Rank, along N6, along R61 via Cradock, join N9, along N9 via Graaff Reinet and Uniondale, join N12, along N12 to authorized George Rank and return.
- 7.1.1.6. Queenstown (Origin), Port Elizabeth (Destination) ecbrcchd124(3100HT3100NP10046135)From authorized Queenstown Rank, along N6 to R61, along R61 to R67, along R67 via Whittlesea, join N2 via Grahamstown to authorized Port Elizabeth Rank and return.
- 7.1.1.7. Queenstown (Origin), Burgersdorp (Destination) ecbrcchd123(3100HT31002C10046134)From authorized Queenstown Rank, along N6, join R56 to Molteno, along R397 to authorized Burgersdorp Rank and return.
- 7.1.1.8. Queenstown (Origin), Tarkastad (Destination) ecbrcchd114(3100HT3100KJ10046125)From authorized Queenstown Rank, along R61 to Tarkastad and return.
- 7.1.1.9. Queenstown (Origin), George (Destination) ecbrcchd125(3100HT41006410046136)From authorized Queenstown Rank, along N6 to R61, along R61 to R67, along R67 via Whittlesea, join N2 via Grahamstown, Port Elizabeth and Knysna to authorized George Rank and return.
- 7.1.1.1 Queenstown (Origin), Sterkstroom (Destination) ecbrcchd121(3100HT3100K210046132)From authorized Queenstown

- Rank, along N6, join R56 to authorized Sterkstroom Rank and return.
- 7.1.1.1 Queenstown (Origin), East London (Destination) ecbrcchd118(3100HT31004U10046129)From authorized Queenstown Rank, along N6 via Stutterheim, join Northeast Expressway, along Fitzpatrick Road to authorized East London Rank and return.
- 7.1.1.1 Queenstown (Origin), Lady Frere (Destination) ecbrcchd119(3100HT3100BC10046130)From authorized Queenstown Rank, along N6, join R396 to authorized Lady Frere Rank and return.
- 7.1.1.1 Queenstown (Origin), King Williams Town (Destination) ecbrcchd116(3100HT31009P10046127)From authorized Queenstown Rank, along N6 to Stutterheim, join R346 to authorized King Williams Town Rank and return.
- 7.1.1.1 Queenstown (Origin), Cofimvaba (Destination) ecbrcchd112(3100HT31003910046123)From authorized Queenstown Rank, along N6, join R61 to Cofimvaba Rank and return.
- 7.1.1.1 Queenstown (Origin), Butterworth (Destination) ecbrcchd113(3100HT31002F10046124)From authorized Queenstown Rank, along N6, along R61, join Tsomo Raod via Nqamakwe to Ndabakazi junction, join N2 to authorized Butterworth Rank and return.
- 7.1.1.1 Queenstown (Origin), Vaalbank (Queenstown) (Destination) ecbrcchd212(3100HT320AGR00047758)From authorized Queenstown Rank, along N6 to Vaalbank and return (May operate in reverse direction).
- 7.1.1.1 Queenstown (Origin), Johannesburg Other (Johannesburg South) (Destination) ecbrcchd214(3100HT12059J10046236)From authorized Queenstown Rank, along N6 via Aliwal North to Rouxville, along R26 via Wepener, Bethlehem, Frankfort, Vanderbijlpark and Vereeniging to authorized Johannesburg Rank and return.
- 7.1.1.1 Queenstown (Origin), Ezibeleni AA (Queenstown) (Destination) ecbrcchd211(3100HT32041500046233)From authorized Queenstown rank, along N6 to Lessyton and Ezibeleni and return.
- 7.1.1.1 Queenstown (Origin), Molteno (Destination) ecbrcchd213(3100HT3100E510046235)From authorized Queenstown Rank, along N6, join R56 to Molteno and return.
- 7.1.1.2 Lady Frere Taxi Rank (Origin), Cape Town Taxi Rank(Cape Town) (Destination) ecbrcchd2120(30014K4000WB10200424)From Vaalbank Taxi Rank via Lady Frere join R396 via Queenstown, take R61 via Tarkastad, Cradock, join N9 via Graaff-Reinet, Aberdeen, or join N6 via Cathcart, Stutterheim, King William's Town, East London, Port Alfred, Alexandria, or join R67 via Whittlesea, Fort Beaufort, Grahamstown, join N2 via Port Elizabeth, Humansdorp, Plettenberg Bay, Knysna, Wilderness, George, Mosselbay, Riversdale, Heideberg, Swellendam, via Montagu, or join R72 via Durbanville, Bellville, Milnerton, Kraaifontein, Kuilsriver, Stellenbosch, or join R318 via Ashton, Villersdorp, join N2 via Caledon, Cansbaai, Grabouw, Somerset West, Strand or join R397 via Molteno, Burgersdorp, Bethuli, join R56 via Steynsburg, Middleburg, De Dar, Britstown, Upington, Springbok, Malmasberry, Houtbay, Simonstown or join N9 via Arbedeen, Willmore, Uniondale, join N12 via Oudtshoorn, join R62 via Ladysmith, or via Ceres, Wellington, Boland Areas, Khayelitsha, Nyanga, Phillipi, Langa to Cape Town and return either way.
- 7.1.1.2 Lady Frere AA (Lady Frere) (Origin), Lady Frere Taxi Rank (Destination) ecbrcchd2122(3201IO30014K00200439)From Jojweni, Zigquthu, Zwartwater, Qoqodala, Tsembeyi, Buffeldorrens, Mgqukhwebe, Bankies, Mhlanga, Macubeni, Guba, Maqubela, Greyspan, Cumakala, Ngqanda, Zingcaceni, Manyosi, Bhoqo, Ngonyama, Dubeni, Matyhantya, Makhapusi, Percy, Trust, Hala No. 1, Hala No. 2, or join second road towards Indwe, or unmarked gravel road via Maqashu, Ezingqolweni, Lower Ndonga, Soplan, Lubisi, Askenton, or via Ngcuka, Ngqoko, Bengu, Lanti, Mbinzana, Luqololo, Rwantsana, Tshatshu, Nkolonga, Sikhwanqeni, Nqiningana, Bolotwa, Mpotulo, Xonxa, Kundulu, Gqebenya, Cacadu, Mount Authur to Vaalbank Taxi Rank and return either way.
- 7.1.1.2 Lady Frere Taxi Rank (Origin), MESSINA TAXI RANK (Destination) ecbrcchd2121(30014K5001CQ10200436)From Vaalbank Taxi Rank via Lady Frere join R396 via Queenstown via Jamestown, Aliwal North, Rouxville, Smithfield, Redderburg, Bloemfontein, or join N8 via Kimberley, join N1 via Ventersburg, Kroonstad, or join R26 via Zastron, Wepener, join R702 via Dewetsdorp or join R26 via Hobhouse, Tweespruit, join R707 via Senekal, Petrustein, Helbrow, Vereeniging, Meyerton, Alberton, Germiston, Boksburg, Benoni, Brakpan, Springs, Kemptonpark, Tembisa, Sandton, Randburg, Krugersdorp, Randfontein, Johannesburg, Soweto, Westonaria, Carletonville, Rustenburg, or join R30 via Virginia, Welkom, Odendaalsrus, Bothaville, Orkney, Stilfontein, Klerksdorp, Potchefstroom, Sasolburg, Sebokeng, Vanderbeilpark, Lichtenburg, Swartruggens, Pretoria, or join R26 via Hobhouse, Lady Brand, Ficksburg, Fouriesburg, Bethlehem, Harrismith, Vrede, Standerton, Ermelo, join N17 via Bethal, Secunda, Middleburg, join N4 via Komatipoort, or join R392 via Dordrecht, Indwe, Cala, join R56 via Elliot, Ugie, Maclear, Mount Fletcher, Matatiele, Kokstad, or join R61 via Cofimvaba, Engcobo, or join R409 via Tsomo, join N2 via Butterworth, Idutywa, Umtata, Tsolo, Qumbu, or join R56 towards Umzimkulu, Harding, Portshepston, Richmond, Durban, Richardsbay, Howick, Escourt, Ladysmith, or via Marikana, Britz, Garankuwa, Mabopane, Themba, Wambath, Modimolle, Polokwane to Musina and return either way.
- 7.1.1.2 Queenstown (Origin), Umtata (Destination) ecbrcchd136(3100HT3100LI10046149)From authorized Queenstown Rank, along N6, along R61, join Tsomo Raod via Nqamakwe to Ndabakazi junction, join N2, join Tsomo Raod via Nqamakwe to Ndabakazi junction, join N2 via Butterworth to authorized Umtata Rank and return.

- 7.1.1.2 Queenstown (Origin), Johannesburg Other (Johannesburg South) (Destination) ecbrcchd134(3100HT12059J10046147)From authorized Queenstown Rank, along N6 via Aliwal North and Smithfield, join the N1 and bypass Bloemfontein, along N1 via Kroonstad and the Kroonval Toll Gate to authorized Johannesburg Rank and return.
- 7.1.1.2 Queenstown (Origin), Cape Town CBD (City of Cape Town) (Destination) ecbrcchd131(3100HT4209SS10046143)From authorized Queenstown Rank, along N6, join R61 via Cradock, join N9 to Aberdeen, along R61 to Beaufort West, along N1 via Laingsburg and Paarl to authorized Cape Town Rank and return.
- 7.1.1.2 Queenstown (Origin), Cape Town CBD (City of Cape Town) (Destination) ecbrcchd129(3100HT4209SS10046141)From authorized Queenstown Rank, along N6, join R61, join R67 via Whittlesea, join N2 via Grahamstown and Somerset West to authorized Cape Town Rank and return.
- 7.1.1.2 Queenstown (Origin), Welkom (Destination) ecbrcchd133(3100HT7100MF10046145)From authorized Queenstown Rank, along N6 via Aliwal North to Bloemfontein, along R30 via Theunissen to authorized Welkom Rank and return.
- 7.1.1.2 Queenstown (Origin), Durban CBD (Durban Metro) (Destination) ecbrcchd138(3100HT2206LS10046151)From authorized Queenstown Rank, along N6, along R61 via Cofimvaba to Umtata, along N2 via Qumbu and Mount Frere, bypassing Kokstad, along R56 via Umzimkulu and Pietermaritzburg, along N3 to authorized Durban Rank and return.
- 7.1.1.2 Queenstown (Origin), Umtata (Destination) ecbrcchd137(3100HT3100LI10046150)From authorized Queenstown Rank, along N6, along R61 via Cofimvaba and Engcobo to authorized Umtata Rank and return.
- 7.1.1.3 Queenstown (Origin), Johannesburg Other (Johannesburg South) (Destination) ecbrcchd135(3100HT12059J10046148)From authorized Queenstown Rank, along N6 via Aliwal North to Bloemfontein, along R30 via Theunissen and Orkney to Klerksdorp, along N12 via Potchefstroom to authorized Johannesburg Rank and return
- 7.1.1.3 Queenstown (Origin), Sterkspruit (Destination) ecbrcchd132(3100HT3100K110046144)From authorized Queenstown Rank, along N6 via Jamestown to Aliwal North, along R58, along R392 via Herschel to authorized Sterkspruit Rank and

1) AOECCHLB11286 2) APHIWE XAKEKA 9103096223089

4) not available New OL

6)

3) PRIVATE BAG X 1167, LADY FRERE, LANDY FRERE, 5410 Vaalbank Taxi Association

5) 1 x 15 (Seating)

- 7.1.) Proposed List of Routes
- 7.1.1.) Minibus taxi-type service
- 7.1.1.1. Queenstown (Origin), Sterkspruit (Destination) ecbrcchd132(3100HT3100K110046144)From authorized Queenstown Rank, along N6 via Jamestown to Aliwal North, along R58, along R392 via Herschel to authorized Sterkspruit Rank and return.
- 7.1.1.2. Queenstown (Origin), Johannesburg Other (Johannesburg South) (Destination) ecbrcchd135(3100HT12059J10046148)From authorized Queenstown Rank, along N6 via Aliwal North to Bloemfontein, along R30 via Theunissen and Orkney to Klerksdorp, along N12 via Potchefstroom to authorized Johannesburg Rank and return.
- 7.1.1.3. Queenstown (Origin), Durban CBD (Durban Metro) (Destination) ecbrcchd138(3100HT2206LS10046151)From authorized Queenstown Rank, along N6, along R61 via Cofimvaba to Umtata, along N2 via Qumbu and Mount Frere, bypassing Kokstad, along R56 via Umzimkulu and Pietermaritzburg, along N3 to authorized Durban Rank and return.
- 7.1.1.4. Queenstown (Origin), Umtata (Destination) ecbrcchd137(3100HT3100LI10046150)From authorized Queenstown Rank, along N6, along R61 via Cofimvaba and Engcobo to authorized Umtata Rank and return.
- 7.1.1.5. Queenstown (Origin), Welkom (Destination) ecbrcchd133(3100HT7100MF10046145)From authorized Queenstown Rank, along N6 via Aliwal North to Bloemfontein, along R30 via Theunissen to authorized Welkom Rank and return.
- 7.1.1.6. Queenstown (Origin), Cape Town CBD (City of Cape Town) (Destination) ecbrcchd131(3100HT4209SS10046143)From authorized Queenstown Rank, along N6, join R61 via Cradock, join N9 to Aberdeen, along R61 to Beaufort West, along N1 via Laingsburg and Paarl to authorized Cape Town Rank and return.
- 7.1.1.7. Queenstown (Origin), Johannesburg Other (Johannesburg South) (Destination) ecbrcchd134(3100HT12059J10046147)From authorized Queenstown Rank, along N6 via Aliwal North and Smithfield, join the N1 and bypass Bloemfontein, along N1 via Kroonstad and the Kroonval Toll Gate to authorized Johannesburg Rank and return

- 7.1.1.8. Queenstown (Origin), Umtata (Destination) ecbrcchd136(3100HT3100LI10046149)From authorized Queenstown Rank, along N6, along R61, join Tsomo Raod via Nqamakwe to Ndabakazi junction, join N2, join Tsomo Raod via Nqamakwe to Ndabakazi junction, join N2 via Butterworth to authorized Umtata Rank and return.
- 7.1.1.9. Lady Frere Taxi Rank (Origin), MESSINA TAXI RANK (Destination) ecbrcchd2121(30014K5001CQ10200436)From Vaalbank Taxi Rank via Lady Frere join R396 via Queenstown via Jamestown, Aliwal North, Rouxville, Smithfield, Redderburg, Bloemfontein, or join N8 via Kimberley, join N1 via Ventersburg, Kroonstad, or join R26 via Zastron, Wepener, join R702 via Dewetsdorp or join R26 via Hobhouse, Tweespruit, join R707 via Senekal, Petrustein, Helbrow, Vereeniging, Meyerton, Alberton, Germiston, Boksburg, Benoni, Brakpan, Springs, Kemptonpark, Tembisa, Sandton, Randburg, Krugersdorp, Randfontein, Johannesburg, Soweto, Westonaria, Carletonville, Rustenburg, or join R30 via Virginia, Welkom, Odendaalsrus, Bothaville, Orkney, Stilfontein, Klerksdorp, Potchefstroom, Sasolburg, Sebokeng, Vanderbeilpark, Lichtenburg, Swartruggens, Pretoria, or join R26 via Hobhouse, Lady Brand, Ficksburg, Fouriesburg, Bethlehem, Harrismith, Vrede, Standerton, Ermelo, join N17 via Bethal, Secunda, Middleburg, join N4 via Komatipoort, or join R392 via Dordrecht, Indwe, Cala, join R56 via Elliot, Ugie, Maclear, Mount Fletcher, Matatiele, Kokstad, or join R61 via Cofimvaba, Engcobo, or join R409 via Tsomo, join N2 via Butterworth, Idutywa, Umtata, Tsolo, Qumbu, or join R56 towards Umzimkulu, Harding, Portshepston, Richmond, Durban, Richardsbay, Howick, Escourt, Ladysmith, or via Marikana, Britz, Garankuwa, Mabopane, Themba, Wambath, Modimolle, Polokwane to Musina and return either way.
- 7.1.1.1 Lady Frere AA (Lady Frere) (Origin), Lady Frere Taxi Rank (Destination) ecbrcchd2122(3201IO30014K00200439)From Jojweni, Zigquthu, Zwartwater, Qoqodala, Tsembeyi, Buffeldorrens, Mgqukhwebe, Bankies, Mhlanga, Macubeni, Guba, Maqubela, Greyspan, Cumakala, Ngqanda, Zingcaceni, Manyosi, Bhoqo, Ngonyama, Dubeni, Matyhantya, Makhapusi, Percy, Trust, Hala No. 1, Hala No. 2, or join second road towards Indwe, or unmarked gravel road via Maqashu, Ezingqolweni, Lower Ndonga, Soplan, Lubisi, Askenton, or via Ngcuka, Ngqoko, Bengu, Lanti, Mbinzana, Luqololo, Rwantsana, Tshatshu, Nkolonga, Sikhwanqeni, Nqiningana, Bolotwa, Mpotulo, Xonxa, Kundulu, Gqebenya, Cacadu, Mount Authur to Vaalbank Taxi Rank and return either way.
- 7.1.1.1 Lady Frere Taxi Rank (Origin), Cape Town Taxi Rank(Cape Town) (Destination) ecbrcchd2120(30014K4000WB10200424)From Vaalbank Taxi Rank via Lady Frere join R396 via Queenstown, take R61 via Tarkastad, Cradock, join N9 via Graaff-Reinet, Aberdeen, or join N6 via Cathcart, Stutterheim, King William's Town, East London, Port Alfred, Alexandria, or join R67 via Whittlesea, Fort Beaufort, Grahamstown, join N2 via Port Elizabeth, Humansdorp, Plettenberg Bay, Knysna, Wilderness, George, Mosselbay, Riversdale, Heideberg, Swellendam, via Montagu, or join R72 via Durbanville, Bellville, Milnerton, Kraaifontein, Kuilsriver, Stellenbosch, or join R318 via Ashton, Villersdorp, join N2 via Caledon, Cansbaai, Grabouw, Somerset West, Strand or join R397 via Molteno, Burgersdorp, Bethuli, join R56 via Steynsburg, Middleburg, De Aar, Britstown, Upington, Springbok, Malmasberry, Houtbay, Simonstown or join N9 via Arbedeen, Willmore, Uniondale, join N12 via Oudtshoorn, join R62 via Ladysmith, or via Ceres, Wellington, Boland Areas, Khayelitsha, Nyanga, Phillipi, Langa to Cape Town and return either way.
- 7.1.1.1 Queenstown (Origin), Molteno (Destination) ecbrcchd213(3100HT3100E510046235)From authorized Queenstown Rank, along N6, join R56 to Molteno and return.
- 7.1.1.1 Queenstown (Origin), Ezibeleni AA (Queenstown) (Destination) ecbrcchd211(3100HT32041500046233)From authorized Queenstown rank, along N6 to Lessyton and Ezibeleni and return.
- 7.1.1.1 Queenstown (Origin), Vaalbank (Queenstown) (Destination) ecbrcchd212(3100HT320AGR00047758)From authorized Queenstown Rank, along N6 to Vaalbank and return (May operate in reverse direction).
- 7.1.1.1 Queenstown (Origin), Johannesburg Other (Johannesburg South) (Destination) ecbrcchd214(3100HT12059J10046236)From authorized Queenstown Rank, along N6 via Aliwal North to Rouxville, along R26 via Wepener, Bethlehem, Frankfort, Vanderbijlpark and Vereeniging to authorized Johannesburg Rank and return.
- 7.1.1.1 Queenstown (Origin), Butterworth (Destination) ecbrcchd113(3100HT31002F10046124)From authorized Queenstown Rank, along N6, along R61, join Tsomo Raod via Nqamakwe to Ndabakazi junction, join N2 to authorized Butterworth Rank and return.
- 7.1.1.1 Queenstown (Origin), Cofimvaba (Destination) ecbrcchd112(3100HT31003910046123)From authorized Queenstown Rank, along N6, join R61 to Cofimvaba Rank and return.
- 7.1.1.1 Queenstown (Origin), King Williams Town (Destination) ecbrcchd116(3100HT31009P10046127)From authorized Queenstown Rank, along N6 to Stutterheim, join R346 to authorized King Williams Town Rank and return.
- 7.1.1.1 Queenstown (Origin), Tarkastad (Destination) ecbrcchd114(3100HT3100KJ10046125)From authorized Queenstown Rank, along R61 to Tarkastad and return.
- 7.1.1.2 Queenstown (Origin), Lady Frere (Destination) ecbrcchd119(3100HT3100BC10046130)From authorized Queenstown Rank, along N6, join R396 to authorized Lady Frere Rank and return.
- 7.1.1.2 Queenstown (Origin), East London (Destination) ecbrcchd118(3100HT31004U10046129)From authorized Queenstown Rank, along N6 via Stutterheim, join Northeast Expressway, along Fitzpatrick Road to authorized East London Rank and return.

- 7.1.1.2 Queenstown (Origin), Burgersdorp (Destination) ecbrcchd123(3100HT31002C10046134)From authorized Queenstown Rank, along N6, join R56 to Molteno, along R397 to authorized Burgersdorp Rank and return.
- 7.1.1.2 Queenstown (Origin), Sterkstroom (Destination) ecbrcchd121(3100HT3100K210046132)From authorized Queenstown Rank, along N6, join R56 to authorized Sterkstroom Rank and return.
- 7.1.1.2 Queenstown (Origin), George (Destination) ecbrcchd125(3100HT41006410046136)From authorized Queenstown Rank, along N6 to R61, along R61 to R67, along R67 via Whittlesea, join N2 via Grahamstown, Port Elizabeth and Knysna to authorized George Rank and return.
- 7.1.1.2 Queenstown (Origin), Port Elizabeth (Destination) ecbrcchd124(3100HT3100NP10046135)From authorized Queenstown Rank, along N6 to R61, along R61 to R67, along R67 via Whittlesea, join N2 via Grahamstown to authorized Port Elizabeth Rank and return.
- 7.1.1.2 Queenstown (Origin), George (Destination) ecbrcchd126(3100HT41006410046137)From authorized Queenstown Rank, along N6, along R61 via Cradock, join N9, along N9 via Graaff Reinet and Uniondale, join N12, along N12 to authorized George Rank and return.
- 7.1.1.2 Queenstown (Origin), Mosselbay (Destination) ecbrcchd127(3100HT4100EE10046139)From authorized Queenstown Rank, along N6 to R61, along R61 to R67, along R67 via Whittlesea, join N2 via Grahamstown, Port Elizabeth and George to authorized Mosselbay Rank and return.
- 7.1.1.2 Queenstown (Origin), Cape Town CBD (City of Cape Town) (Destination) ecbrcchd129(3100HT4209SS10046141)From authorized Queenstown Rank, along N6, join R61, join R67 via Whittlesea, join N2 via Grahamstown and Somerset West to authorized Cape Town Rank and return.
- 7.1.1.2 Queenstown (Origin), Steynsburg (Destination) ecbrcchd122(3100HT3100K310046133)From authorized Queenstown Rank, along N6, join R56 via Molteno to authorized Steynsburg Rank and return.
- 7.1.1.3 Queenstown (Origin), Mosselbay (Destination) ecbrcchd128(3100HT4100EE10046140)From authorized Queenstown Rank, along N6, along R61 via Cradock, join N9, along N9 via Graaff Reinet and Uniondale, join N12, along N12 to George, along N2 to authorized Mosselbay Rank and return.
- 7.1.1.3 Queenstown (Origin), Cape Town CBD (City of Cape Town) (Destination) ecbrcchd130(3100HT4209SS10046142)From authorized Queenstown Rank, along N6, join R61 via Cradock, join N9 via Graaff-Reinet and Uniondale, join N12 to Geoge, along N2 via Mossel Bay and Somerset West to authorized Cape Town Rank and return.

1) AOECCHLB11297 2) PP DAMOYI 5509105316082

4) not available

New OL

6)

3) P.O. BOX 1680, QUEENSTOWN, QUEENSTOWN, 5320 QUEENSTOWN UNCEDO TAXI ASSOCIATION

5) 1 x 15 (Seating)

Gazette Number: CHRIS HANI (20 Oct 2015)

- 7.1.) Proposed List of Routes
- 7.1.1.) Minibus taxi-type service
- 7.1.1.1. Queenstown (Origin), Welkom (Destination) ecbrcchd133(3100HT7100MF10046145)From authorized Queenstown Rank, along N6 via Aliwal North to Bloemfontein, along R30 via Theunissen to authorized Welkom Rank and return.
- 7.1.1.2. Queenstown (Origin), Sterkspruit (Destination) ecbrcchd132(3100HT3100K110046144)From authorized Queenstown Rank, along N6 via Jamestown to Aliwal North, along R58, along R392 via Herschel to authorized Sterkspruit Rank and return.
- 7.1.1.3. Queenstown (Origin), Cape Town CBD (City of Cape Town) (Destination) ecbrcchd131(3100HT4209SS10046143)From authorized Queenstown Rank, along N6, join R61 via Cradock, join N9 to Aberdeen, along R61 to Beaufort West, along N1 via Laingsburg and Paarl to authorized Cape Town Rank and return.
- 7.1.1.4. Queenstown (Origin), Johannesburg Other (Johannesburg South) (Destination) ecbrcchd134(3100HT12059J10046147)From authorized Queenstown Rank, along N6 via Aliwal North and Smithfield, join the N1 and bypass Bloemfontein, along N1 via Kroonstad and the Kroonval Toll Gate to authorized Johannesburg Rank and return.
- 7.1.1.5. Queenstown (Origin), Cape Town CBD (City of Cape Town) (Destination) ecbrcchd129(3100HT4209SS10046141)From authorized Queenstown Rank, along N6, join R61, join R67 via Whittlesea, join N2 via Grahamstown and Somerset West to authorized Cape Town Rank and return.
- 7.1.1.6. Queenstown (Origin), Mosselbay (Destination) ecbrcchd127(3100HT4100EE10046139)From authorized Queenstown Rank, along N6 to R61, along R61 to R67, along R67 via Whittlesea, join N2 via Grahamstown, Port Elizabeth and

- George to authorized Mosselbay Rank and return.
- 7.1.1.7. Queenstown (Origin), Cape Town CBD (City of Cape Town) (Destination) ecbrcchd130(3100HT4209SS10046142)From authorized Queenstown Rank, along N6, join R61 via Cradock, join N9 via Graaff-Reinet and Uniondale, join N12 to Geoge, along N2 via Mossel Bay and Somerset West to authorized Cape Town Rank and return.
- 7.1.1.8. Queenstown (Origin), Ilinge (Queenstown) (Destination) ecbrcchd109(3100HT320AGM00046120)From authorized Queenstown rank, along N6 to Lessyton, Ezibeleni and Ilinge and return.
- 7.1.1.9. Queenstown (Origin), Thornhill (Tsolwana Rural) (Destination) ecbrcchd110(3100HT3200IJ10046121)From authorized Queenstown Rank, along R61 to Thornhill Rank and return.
- 7.1.1.1 Queenstown (Origin), Whittlesea/Sada (Destination) ecbrcchd111(3100HT3100MO00046122)From authorized Queenstown Rank, along N6, join R67 to authorized Whittlesea Rank and return.
- 7.1.1.1 Queenstown (Origin), Cofimvaba (Destination) ecbrcchd112(3100HT31003910046123)From authorized Queenstown Rank, along N6, join R61 to Cofimvaba Rank and return.
- 7.1.1.1 Queenstown (Origin), Durban CBD (Durban Metro) (Destination) ecbrcchd138(3100HT2206LS10046151)From authorized Queenstown Rank, along N6, along R61 via Cofimvaba to Umtata, along N2 via Qumbu and Mount Frere, bypassing Kokstad, along R56 via Umzimkulu and Pietermaritzburg, along N3 to authorized Durban Rank and return.
- 7.1.1.1 Queenstown (Origin), Johannesburg Other (Johannesburg South) (Destination) ecbrcchd135(3100HT12059J10046148)From authorized Queenstown Rank, along N6 via Aliwal North to Bloemfontein, along R30 via Theunissen and Orkney to Klerksdorp, along N12 via Potchefstroom to authorized Johannesburg Rank and return.
- 7.1.1.1 Queenstown (Origin), Umtata (Destination) ecbrcchd137(3100HT3100LI10046150)From authorized Queenstown Rank, along N6, along R61 via Cofimvaba and Engcobo to authorized Umtata Rank and return.
- 7.1.1.1 Queenstown (Origin), Umtata (Destination) ecbrcchd136(3100HT3100LI10046149)From authorized Queenstown Rank, along N6, along R61, join Tsomo Raod via Nqamakwe to Ndabakazi junction, join N2, join Tsomo Raod via Nqamakwe to Ndabakazi junction, join N2 via Butterworth to authorized Umtata Rank and return.
- 7.1.1.1 Queenstown (Origin), Tarkastad (Destination) ecbrcchd114(3100HT3100KJ10046125)From authorized Queenstown Rank, along R61 to Tarkastad and return.
- 7.1.1.1 Queenstown (Origin), Queenstown (Destination) ecbrcchd108(3100HT3100HT00046119)From authorized Queenstown Rank, along Victoria Road to Mlungisi and return.
- 7.1.1.1 Queenstown (Origin), King Williams Town (Destination) ecbrcchd116(3100HT31009P10046127)From authorized Queenstown Rank, along N6 to Stutterheim, join R346 to authorized King Williams Town Rank and return.
- 7.1.1.1 Queenstown (Origin), Butterworth (Destination) ecbrcchd113(3100HT31002F10046124)From authorized Queenstown Rank, along N6, along R61, join Tsomo Raod via Nqamakwe to Ndabakazi junction, join N2 to authorized Butterworth Rank and return.
- 7.1.1.2 Queenstown (Origin), Dordrecht (Destination) ecbrcchd120(3100HT31004H10046131)From authorized Queenstown Rank, along R392 to authorized Dordrecht Rank and return.
- 7.1.1.2 Queenstown (Origin), Mdantsane (East London) (Destination) ecbrcchd117(3100HT3204IW10046128)From authorized Queenstown Rank, along N6 to Stutterheim, join R346 to King Williams Town, along N2 to authorized Mdantsane Rank and return.
- 7.1.1.2 Queenstown (Origin), Cradock (Destination) ecbrcchd115(3100HT31003H10046126)From authorized Queenstown Rank, along R61 via Tarkastad to Cradock and return.
- 7.1.1.2 Queenstown (Origin), East London (Destination) ecbrcchd118(3100HT31004U10046129)From authorized Queenstown Rank, along N6 via Stutterheim, join Northeast Expressway, along Fitzpatrick Road to authorized East London Rank and return
- 7.1.1.2 Queenstown (Origin), Steynsburg (Destination) ecbrcchd122(3100HT3100K310046133)From authorized Queenstown Rank, along N6, join R56 via Molteno to authorized Steynsburg Rank and return.
- 7.1.1.2 Queenstown (Origin), Lady Frere (Destination) ecbrcchd119(3100HT3100BC10046130)From authorized Queenstown Rank, along N6, join R396 to authorized Lady Frere Rank and return.
- 7.1.1.2 Queenstown (Origin), Port Elizabeth (Destination) ecbrcchd124(3100HT3100NP10046135)From authorized Queenstown Rank, along N6 to R61, along R61 to R67, along R67 via Whittlesea, join N2 via Grahamstown to

authorized Port Elizabeth Rank and return.

- 7.1.1.2 Queenstown (Origin), Sterkstroom (Destination) ecbrcchd121(3100HT3100K210046132)From authorized Queenstown Rank, along N6, join R56 to authorized Sterkstroom Rank and return.
- 7.1.1.2 Queenstown (Origin), Mosselbay (Destination) ecbrcchd128(3100HT4100EE10046140)From authorized Queenstown Rank, along N6, along R61 via Cradock, join N9, along N9 via Graaff Reinet and Uniondale, join N12, along N12 to George, along N2 to authorized Mosselbay Rank and return.
- 7.1.1.2 Queenstown (Origin), George (Destination) ecbrcchd125(3100HT41006410046136)From authorized Queenstown Rank, along N6 to R61, along R61 to R67, along R67 via Whittlesea, join N2 via Grahamstown, Port Elizabeth and Knysna to authorized George Rank and return.
- 7.1.1.3 Queenstown (Origin), Burgersdorp (Destination) ecbrcchd123(3100HT31002C10046134)From authorized Queenstown Rank, along N6, join R56 to Molteno, along R397 to authorized Burgersdorp Rank and return.
- Queenstown (Origin), George (Destination) ecbrcchd126(3100HT41006410046137)From authorized Queenstown Rank, along N6, along R61 via Cradock, join N9, along N9 via Graaff Reinet and Uniondale, join N12, along N12 to authorized George Rank and return.
- 1) AOECCHLB11297 2) PP DAMOYI 5509105316082

6)

New OL

4) not available

3) P.O. BOX 1680, QUEENSTOWN, QUEENSTOWN. 5320 QUEENSTOWN UNCEDO TAXI ASSOCIATION

5) 1 x 21 (Seating)

- 7.1.) Proposed List of Routes
- 7.1.1.) Minibus taxi-type service
- 7.1.1.1. Queenstown (Origin), George (Destination) ecbrcchd126(3100HT41006410046137)From authorized Queenstown Rank, along N6, along R61 via Cradock, join N9, along N9 via Graaff Reinet and Uniondale, join N12, along N12 to authorized George Rank and return.
- 7.1.1.2. Queenstown (Origin), Burgersdorp (Destination) ecbrcchd123(3100HT31002C10046134)From authorized Queenstown Rank, along N6, join R56 to Molteno, along R397 to authorized Burgersdorp Rank and return.
- 7.1.1.3. Queenstown (Origin), Mosselbay (Destination) ecbrcchd128(3100HT4100EE10046140)From authorized Queenstown Rank, along N6, along R61 via Cradock, join N9, along N9 via Graaff Reinet and Uniondale, join N12, along N12 to George, along N2 to authorized Mosselbay Rank and return.
- 7.1.1.4. Queenstown (Origin), George (Destination) ecbrcchd125(3100HT41006410046136)From authorized Queenstown Rank, along N6 to R61, along R61 to R67, along R67 via Whittlesea, join N2 via Grahamstown, Port Elizabeth and Knysna to authorized George Rank and return.
- 7.1.1.5. Queenstown (Origin), Port Elizabeth (Destination) ecbrcchd124(3100HT3100NP10046135)From authorized Queenstown Rank, along N6 to R61, along R61 to R67, along R67 via Whittlesea, join N2 via Grahamstown to authorized Port Elizabeth Rank and return.
- 7.1.1.6. Queenstown (Origin), Sterkstroom (Destination) ecbrcchd121(3100HT3100K210046132)From authorized Queenstown Rank, along N6, join R56 to authorized Sterkstroom Rank and return.
- 7.1.1.7. Queenstown (Origin), Steynsburg (Destination) ecbrcchd122(3100HT3100K310046133)From authorized Queenstown Rank, along N6, join R56 via Molteno to authorized Steynsburg Rank and return.
- 7.1.1.8. Queenstown (Origin), Lady Frere (Destination) ecbrcchd119(3100HT3100BC10046130)From authorized Queenstown Rank, along N6, join R396 to authorized Lady Frere Rank and return.
- 7.1.1.9. Queenstown (Origin), East London (Destination) ecbrcchd118(3100HT31004U10046129)From authorized Queenstown Rank, along N6 via Stutterheim, join Northeast Expressway, along Fitzpatrick Road to authorized East London Rank and return.
- 7.1.1.1 Queenstown (Origin), Cradock (Destination) ecbrcchd115(3100HT31003H10046126)From authorized Queenstown Rank, along R61 via Tarkastad to Cradock and return.
- Queenstown (Origin), Dordrecht (Destination) ecbrcchd120(3100HT31004H10046131)From authorized Queenstown Rank, along R392 to authorized Dordrecht Rank and return.
- 7.1.1.1 Queenstown (Origin), Mdantsane (East London) (Destination) ecbrcchd117(3100HT3204IW10046128)From authorized

- Queenstown Rank, along N6 to Stutterheim, join R346 to King Williams Town, along N2 to authorized Mdantsane Rank and return.
- 7.1.1.1 Queenstown (Origin), King Williams Town (Destination) ecbrcchd116(3100HT31009P10046127)From authorized Queenstown Rank, along N6 to Stutterheim, join R346 to authorized King Williams Town Rank and return.
- 7.1.1.1 Queenstown (Origin), Butterworth (Destination) ecbrcchd113(3100HT31002F10046124)From authorized Queenstown Rank, along N6, along R61, join Tsomo Raod via Nqamakwe to Ndabakazi junction, join N2 to authorized Butterworth Rank and return.
- 7.1.1.1 Queenstown (Origin), Queenstown (Destination) ecbrcchd108(3100HT3100HT00046119)From authorized Queenstown Rank, along Victoria Road to Mlungisi and return.
- 7.1.1.1 Queenstown (Origin), Tarkastad (Destination) ecbrcchd114(3100HT3100KJ10046125)From authorized Queenstown Rank, along R61 to Tarkastad and return.
- 7.1.1.1 Queenstown (Origin), Umtata (Destination) ecbrcchd136(3100HT3100LI10046149)From authorized Queenstown Rank, along N6, along R61, join Tsomo Raod via Nqamakwe to Ndabakazi junction, join N2, join Tsomo Raod via Nqamakwe to Ndabakazi junction, join N2 via Butterworth to authorized Umtata Rank and return.
- 7.1.1.1 Queenstown (Origin), Umtata (Destination) ecbrcchd137(3100HT3100LI10046150)From authorized Queenstown Rank, along N6, along R61 via Cofimvaba and Engcobo to authorized Umtata Rank and return.
- 7.1.1.1 Queenstown (Origin), Johannesburg Other (Johannesburg South) (Destination) ecbrcchd135(3100HT12059J10046148)From authorized Queenstown Rank, along N6 via Aliwal North to Bloemfontein, along R30 via Theunissen and Orkney to Klerksdorp, along N12 via Potchefstroom to authorized Johannesburg Rank and return
- 7.1.1.2 Queenstown (Origin), Durban CBD (Durban Metro) (Destination) ecbrcchd138(3100HT2206LS10046151)From authorized Queenstown Rank, along N6, along R61 via Cofimvaba to Umtata, along N2 via Qumbu and Mount Frere, bypassing Kokstad, along R56 via Umzimkulu and Pietermaritzburg, along N3 to authorized Durban Rank and return.
- 7.1.1.2 Queenstown (Origin), Cofimvaba (Destination) ecbrcchd112(3100HT31003910046123)From authorized Queenstown Rank, along N6, join R61 to Cofimvaba Rank and return.
- 7.1.1.2 Queenstown (Origin), Whittlesea/Sada (Destination) ecbrcchd111(3100HT3100MO00046122)From authorized Queenstown Rank, along N6, join R67 to authorized Whittlesea Rank and return.
- 7.1.1.2 Queenstown (Origin), Thornhill (Tsolwana Rural) (Destination) ecbrcchd110(3100HT3200IJ10046121)From authorized Queenstown Rank, along R61 to Thornhill Rank and return.
- 7.1.1.2 Queenstown (Origin), Ilinge (Queenstown) (Destination) ecbrcchd109(3100HT320AGM00046120)From authorized Queenstown rank, along N6 to Lessyton, Ezibeleni and Ilinge and return.
- 7.1.1.2 Queenstown (Origin), Cape Town CBD (City of Cape Town) (Destination) ecbrcchd130(3100HT4209SS10046142)From authorized Queenstown Rank, along N6, join R61 via Cradock, join N9 via Graaff-Reinet and Uniondale, join N12 to Geoge, along N2 via Mossel Bay and Somerset West to authorized Cape Town Rank and return.
- 7.1.1.2 Queenstown (Origin), Mosselbay (Destination) ecbrcchd127(3100HT4100EE10046139)From authorized Queenstown Rank, along N6 to R61, along R61 to R67, along R67 via Whittlesea, join N2 via Grahamstown, Port Elizabeth and George to authorized Mosselbay Rank and return.
- 7.1.1.2 Queenstown (Origin), Cape Town CBD (City of Cape Town) (Destination) ecbrcchd129(3100HT4209SS10046141)From authorized Queenstown Rank, along N6, join R61, join R67 via Whittlesea, join N2 via Grahamstown and Somerset West to authorized Cape Town Rank and return.
- 7.1.1.2 Queenstown (Origin), Johannesburg Other (Johannesburg South) (Destination) ecbrcchd134(3100HT12059J10046147)From authorized Queenstown Rank, along N6 via Aliwal North and Smithfield, join the N1 and bypass Bloemfontein, along N1 via Kroonstad and the Kroonval Toll Gate to authorized Johannesburg Rank and return.
- 7.1.1.2 Queenstown (Origin), Cape Town CBD (City of Cape Town) (Destination) ecbrcchd131(3100HT4209SS10046143)From authorized Queenstown Rank, along N6, join R61 via Cradock, join N9 to Aberdeen, along R61 to Beaufort West, along N1 via Laingsburg and Paarl to authorized Cape Town Rank and return.
- 7.1.1.3 Queenstown (Origin), Sterkspruit (Destination) ecbrcchd132(3100HT3100K110046144)From authorized Queenstown Rank, along N6 via Jamestown to Aliwal North, along R58, along R392 via Herschel to authorized Sterkspruit Rank and return.

6)

7.1.1.3 Queenstown (Origin), Welkom (Destination) - ecbrcchd133(3100HT7100MF10046145)From authorized Queenstown Rank, along N6 via Aliwal North to Bloemfontein, along R30 via Theunissen to authorized Welkom Rank and return.

1) AOECCHLB11297 2) ZE DYWILI 6303037031087

3) 313 ZONE 1, EZIBELENI, QUEENSTOWN, 5320 QUEENSTOWN UNCEDO TAXI ASSOCIATION

4) not available New OL

5) 1 x 13 (Seating)
Gazette Number: CHRIS HANI (20 Oct 2015)

- 7.1.) Proposed List of Routes
- 7.1.1.) Minibus taxi-type service
- 7.1.1.1. Queenstown (Origin), Sterkspruit (Destination) ecbrcchd132(3100HT3100K110046144)From authorized Queenstown Rank, along N6 via Jamestown to Aliwal North, along R58, along R392 via Herschel to authorized Sterkspruit Rank and return.
- 7.1.1.2. Queenstown (Origin), Johannesburg Other (Johannesburg South) (Destination) ecbrcchd134(3100HT12059J10046147)From authorized Queenstown Rank, along N6 via Aliwal North and Smithfield, join the N1 and bypass Bloemfontein, along N1 via Kroonstad and the Kroonval Toll Gate to authorized Johannesburg Rank and return.
- 7.1.1.3. Queenstown (Origin), Cape Town CBD (City of Cape Town) (Destination) ecbrcchd131(3100HT4209SS10046143)From authorized Queenstown Rank, along N6, join R61 via Cradock, join N9 to Aberdeen, along R61 to Beaufort West, along N1 via Laingsburg and Paarl to authorized Cape Town Rank and return.
- 7.1.1.4. Queenstown (Origin), Welkom (Destination) ecbrcchd133(3100HT7100MF10046145)From authorized Queenstown Rank, along N6 via Aliwal North to Bloemfontein, along R30 via Theunissen to authorized Welkom Rank and return.
- 7.1.1.5. Queenstown (Origin), Cape Town CBD (City of Cape Town) (Destination) ecbrcchd129(3100HT4209SS10046141)From authorized Queenstown Rank, along N6, join R61, join R67 via Whittlesea, join N2 via Grahamstown and Somerset West to authorized Cape Town Rank and return.
- 7.1.1.6. Queenstown (Origin), Cape Town CBD (City of Cape Town) (Destination) ecbrcchd130(3100HT4209SS10046142)From authorized Queenstown Rank, along N6, join R61 via Cradock, join N9 via Graaff-Reinet and Uniondale, join N12 to Geoge, along N2 via Mossel Bay and Somerset West to authorized Cape Town Rank and return.
- 7.1.1.7. Queenstown (Origin), Mosselbay (Destination) ecbrcchd127(3100HT4100EE10046139)From authorized Queenstown Rank, along N6 to R61, along R61 to R67, along R67 via Whittlesea, join N2 via Grahamstown, Port Elizabeth and George to authorized Mosselbay Rank and return.
- 7.1.1.8. Queenstown (Origin), Ilinge (Queenstown) (Destination) ecbrcchd109(3100HT320AGM00046120)From authorized Queenstown rank, along N6 to Lessyton, Ezibeleni and Ilinge and return.
- 7.1.1.9. Queenstown (Origin), Thornhill (Tsolwana Rural) (Destination) ecbrcchd110(3100HT3200IJ10046121)From authorized Queenstown Rank, along R61 to Thornhill Rank and return.
- 7.1.1.1 Queenstown (Origin), Whittlesea/Sada (Destination) ecbrcchd111(3100HT3100MO00046122)From authorized Queenstown Rank, along N6, join R67 to authorized Whittlesea Rank and return.
- 7.1.1.1 Queenstown (Origin), Cofimvaba (Destination) ecbrcchd112(3100HT31003910046123)From authorized Queenstown Rank, along N6, join R61 to Cofimvaba Rank and return.
- 7.1.1.1 Queenstown (Origin), Johannesburg Other (Johannesburg South) (Destination) ecbrcchd135(3100HT12059J10046148)From authorized Queenstown Rank, along N6 via Aliwal North to Bloemfontein, along R30 via Theunissen and Orkney to Klerksdorp, along N12 via Potchefstroom to authorized Johannesburg Rank and return.
- 7.1.1.1 Queenstown (Origin), Umtata (Destination) ecbrcchd136(3100HT3100LI10046149)From authorized Queenstown Rank, along N6, along R61, join Tsomo Raod via Nqamakwe to Ndabakazi junction, join N2, join Tsomo Raod via Nqamakwe to Ndabakazi junction, join N2 via Butterworth to authorized Umtata Rank and return.
- 7.1.1.1 Queenstown (Origin), Umtata (Destination) ecbrcchd137(3100HT3100LI10046150)From authorized Queenstown Rank, along N6, along R61 via Cofimvaba and Engcobo to authorized Umtata Rank and return.
- 7.1.1.1 Queenstown (Origin), Durban CBD (Durban Metro) (Destination) ecbrcchd138(3100HT2206LS10046151)From authorized Queenstown Rank, along N6, along R61 via Cofimvaba to Umtata, along N2 via Qumbu and Mount Frere, bypassing Kokstad, along R56 via Umzimkulu and Pietermaritzburg, along N3 to authorized Durban Rank and return.

- 7.1.1.1 Queenstown (Origin), Queenstown (Destination) ecbrcchd108(3100HT3100HT00046119)From authorized Queenstown Rank, along Victoria Road to Mlungisi and return.
- Queenstown (Origin), Tarkastad (Destination) ecbrcchd114(3100HT3100KJ10046125)From authorized Queenstown 7.1.1.1 Rank, along R61 to Tarkastad and return.
- Queenstown (Origin), Butterworth (Destination) ecbrcchd113(3100HT31002F10046124)From authorized Queenstown 7.1.1.1 Rank, along N6, along R61, join Tsomo Raod via Nqamakwe to Ndabakazi junction, join N2 to authorized Butterworth Rank and return.
- 7.1.1.1 Queenstown (Origin), King Williams Town (Destination) - ecbrcchd116(3100HT31009P10046127)From authorized Queenstown Rank, along N6 to Stutterheim, join R346 to authorized King Williams Town Rank and return.
- Queenstown (Origin), Dordrecht (Destination) ecbrcchd120(3100HT31004H10046131)From authorized Queenstown Rank, along R392 to authorized Dordrecht Rank and return.
- Queenstown (Origin), Mdantsane (East London) (Destination) ecbrcchd117(3100HT3204IW10046128)From authorized Queenstown Rank, along N6 to Stutterheim, join R346 to King Williams Town, along N2 to authorized Mdantsane Rank and return.
- 7.1.1.2 Queenstown (Origin), Cradock (Destination) ecbrcchd115(3100HT31003H10046126)From authorized Queenstown Rank, along R61 via Tarkastad to Cradock and return.
- 7.1.1.2 Queenstown (Origin), East London (Destination) ecbrcchd118(3100HT31004U10046129)From authorized Queenstown Rank, along N6 via Stutterheim, join Northeast Expressway, along Fitzpatrick Road to authorized East London Rank and return.
- 7.1.1.2 Queenstown (Origin), Steynsburg (Destination) ecbrcchd122(3100HT3100K310046133)From authorized Queenstown Rank, along N6, join R56 via Molteno to authorized Steynsburg Rank and return.
- Queenstown (Origin), Lady Frere (Destination) ecbrcchd119(3100HT3100BC10046130)From authorized Queenstown Rank, along N6, join R396 to authorized Lady Frere Rank and return.
- 7.1.1.2 Queenstown (Origin), Sterkstroom (Destination) ecbrcchd121(3100HT3100K210046132)From authorized Queenstown Rank, along N6, join R56 to authorized Sterkstroom Rank and return.
- Queenstown (Origin), Port Elizabeth (Destination) ecbrcchd124(3100HT3100NP10046135)From authorized Queenstown Rank, along N6 to R61, along R61 to R67, along R67 via Whittlesea, join N2 via Grahamstown to authorized Port Elizabeth Rank and return.
- Queenstown (Origin), Mosselbay (Destination) ecbrcchd128(3100HT4100EE10046140)From authorized Queenstown Rank, along N6, along R61 via Cradock, join N9, along N9 via Graaff Reinet and Uniondale, join N12, along N12 to George, along N2 to authorized Mosselbay Rank and return.
- 7.1.1.2 Queenstown (Origin), George (Destination) ecbrcchd126(3100HT41006410046137)From authorized Queenstown Rank, along N6, along R61 via Cradock, join N9, along N9 via Graaff Reinet and Uniondale, join N12, along N12 to authorized George Rank and return.
- Queenstown (Origin), Burgersdorp (Destination) ecbrcchd123(3100HT31002C10046134)From authorized Queenstown 7.1.1.3 Rank, along N6, join R56 to Molteno, along R397 to authorized Burgersdorp Rank and return.
- Queenstown (Origin), George (Destination) ecbrcchd125(3100HT41006410046136)From authorized Queenstown Rank, along N6 to R61, along R61 to R67, along R67 via Whittlesea, join N2 via Grahamstown, Port Elizabeth and Knysna to authorized George Rank and return.

1) AOECCHLB11297 2) ZONISILE MGUSHE 6804145748082 3) P.O. BOX 248, NGCOBO, NGCOBO, 5050 Engcobo

Bus Association

4) not available New OL 5) 1 x 21 (Seating)

- 7.1.) Proposed List of Routes
- 7.1.1.) Bus-type-service
- 7.1.1.1. Engcobo (Origin), Philippi (City of Cape Town) (Destination) ecbrcchdbus003(31005D4209J210133745)Persons and their personal effects on a particular bus route from Engcobo along R61 to Cofimvaba, join N6 to Queentown joining R61 via Cradock, join N9 via Graff-Reinett to Aberdeen, join R61 to Beaufort West, join N1 via Laingsburg towards Paarl, join R300 to Stock Road to Joe Gqabi Bus rank and return along the same route in the opposite direction.

- 7.1.1.2. Engcobo (Origin), Johannesburg Other (Johannesburg South) (Destination) ecbrcchdbus005(31005D12059J10136005)The conveyence of bus passengers and their personal effects Engcobo join Join R61 to Indwe, Dordrecht, Jamestown, Aliwal North along N1 to Smithfield, Rouxville, Reddersburg, Dewetsdorp straight to Bloemfontein, Kroonstad, Vereeninging, Baragwanath, Johannesburg to Natalspruit
- 7.1.1.3. Engcobo (Origin), Johannesburg Other (Johannesburg South) (Destination) ecbrcchdbus014(31005D12059J10136377)The conveyence of bus passengers and their personal effects from Engcobo join Join R61 to Indwe, Dordrecht, Jamestown, Aliwal North along N6 to Smithfield, Bloemfontein, Kroonstad, to Johannesburg park station to Pola park bus rank.
- 7.1.1.4. Engcobo (Origin), Vredenburg (West Coast Peninsula) (Destination) ecbrcchdbus016(31005D4200IR10140142)Persons and their personal effects on a particular bus route from Engcobo
 along R61 to Cofimvaba, join N6 to Queentown joining R61 via Cradock, join N9 via Graff-Reinett to Aberdeen, join R61
 to Beaufort West, join N1 via Laingsburg, Toise River, De Doorns, Worcester, Paarl, Cape Town, Velddrift to Vredenburg
 bus rank and return along the same route in the opposite direction.

1) AOECCHLB11307 2) M V SOMTSHU 7510035576082

3) 1293 ILINGE, P.O. BOX ILINGE TONSHIP, ILINGE, 5320 MACHIBINI-ILINGE TAXI ORGANISATION

4) not available New OL

5) 1 x 21 (Seating)

6)

Gazette Number: CHRIS HANI (20 Oct 2015)

- 7.1.) Proposed List of Routes
- 7.1.1.) Minibus taxi-type service
- 7.1.1.1. Machibini (Origin), Messina (Destination) ecbrochd0722(3001DR5100DI10209172)From Machibini taking DR08571 and join N6/R61 via Queenstown, Jamestown, Aliwal North, Rouxville, Smithfield, Reddersberg, via Mangaung, Bloemfontein, join N1 via Kroonstad, Viljoenskroon, Vanderbijlpark, Vereeniging, Sharpville, Sebokeng, Evaton, Helderberg, Nigel, Devos, Alberton, Carletonville, Germiston, Springs, Benoni, Delmas, Johannesburg, join M1 via Soweto, Roodeport, Randfontein, Randburg, Krufersdorp, Britz, Mahikeng, Marikana, Rustenburg, Notham, or join R41 via Lady Frere, Cala join R56 via Elliot, turn left near Spar and join R58 via Barkley East, Lady Grey, Aliwal North, or join R41 and turn right and join R56 towards Dordrecht, Indwe, Elliot, or from R58 turn rigth towards Herschel, via Sterkspruit, Zastron, or join R30 cia Ventersdorp, Coligny, Koster, Lichtenburg, Bakerville, Mafikeng, Notham, Gambly, Marikana, via Rustenburg, Makgolwaneng, Thabazimbi, Modintle, or join R21 via Kempton Park, Tembisa, Pretoria, Ga-Rankuwa, Mabopane, Soshanguve, Marokolng, Temba, Bela-Bela, Morgophong, Mokopane, Seshego, Tzaneen, Duivelskloof, Soekmekaar, or via Brandfort, Theunissen, Virginia, Welkom, Oendalsrus, Alanridge, Vredfort, Parys, Vierfontein, Orkney, Klerksdorp, Stilfontein, Potchefstroom, Delmas, Ogies, Westonoria, Orange Farm, Johannesburg, join N1 via Polokwana, Makhado, Thohoyandou or join Road towards Thaba Nchu, via Botshabelo, or join join R26 via Zastron, Wepenaar, join R701 via Hobhouse, Ladybrandt, Chlokolan, Ficksburg, Fourisburg, Clarens, Kestel, Bethelehem, Waden, Reitz, Cornelia, Villiers, Standerton, Morgenza, Emerlo, Bethal, Hendriena, Stoffberg, Globlersdal, Malherble's Halt, Roedlan, Zebediela, Tzaneen, Duivelskloof, Soekmekaar, Makhado, Thohoyandou to Messina, drop off and pick up and return either way on the same route.
- 7.1.1.2. Machibini (Origin), Cape Town Taxi Rank(Cape Town) (Destination) ecbrochd0723(3001DR4000WB10209173)From Machibini taking DR08571 join N6/R61 via Queenstown, via King William's Town, Peddie, Grahamstown, Port Elizabeth, Jeffrey's Bay, Humansdorp, Storms River, Plettenberg Bay, Knysna, Wilderness, George, Mossel Bay, Riversdale, Herdelberg, Swellendam, via Montagu, Robertson, Ashton, Villiersdorp, Gransbaai, Macassar, via Khayelitsha, Phillipi, (Joe Gqabi Rank), via Nyanga Rank, drop off, Gugulethu, Langa Rank drop off or from R61 join R67 towards Whittlesea via Fort Beaufort, Adelaide, Bedford, Cookhouse, Somerset East, join N9 via Abardeen, Graaff-Reinet, Beaufort West, Laingsburg, Worcester, Paarl, Belville, Kuilsrivier, Mfuleni, Delft, Khayelitsha, Phillipi, Nyanga, Gufulethu, Langa or join R61 via Queenstown, Tarkastad, Cradock, join N1 via Graaff-Reinet or join N6 towards Jamestown, turn left and join R397 via Sterkstroom, Molteno, Burgersdorp, Bethulie, join R56 via Steynsburg, Middleburg, join N10 via Hanover, De Aar, Britstown, Priska, Upington, join N14 via Springbok, join N7 via Malmesbury, Danoon, Tygerburg, Milnerton, Houtbay, Simonstown to Cape Town Taxi Rank, drop off and pick up and return either way on the same route.
- 7.1.1.3. Machibini (Origin), Lady Frere (Destination) ecbrochd0726(3001DR3100BC10209176)From Machibini, Mamfeneni, Mampondweni, Kopisi, Strongyard, Fransbury, Mtebele, Tyutyutyu, taking DR08571 join R41 to Lady Frere, drop off and pick up and return on the same route.
- 7.1.1.4. Machibini (Origin), Durban Taxi Rank (Destination) ecbrochd0724(3001DR20018410209174)From Machibini taking DR08571 join R61 via Cofimvaba, Ngcobo or via Tsomo, Ngqamakhwe, via Butterworth, Idutywa, Mthatha, Tsolo, Qumbu, Mount Frere, Mount Ayliff, Kokstad, Harding, Portshepstone, Scotburough, Umgababa, Manzimtoti, Cleremont, Umlazi or join R61 Mthatha, via Port St Johns, Lusikisiki, Flagstaff, Bizana, Margate, Port Shepstone or join R54 from Kokstad via Mzimkhulu, Ixopo, Richmond, Pietermaritzburg, join N3 via Pinetown or join R41 via Lady Frere, Cala join R56 via Elliot, Ugie, Maclear, Mount Fletcher, Matatiele, Kokstad, Harding, Port Shepstone, Scotburough, Umgababa, Manzimtoti, Cleremont, Umlazi to Durban Taxi Rank, drop off and pick up and return either way on the same route.
- 7.1.1.5. Machibini (Origin), Queenstown (Destination) ecbrcochd0725(3001DR3100HT00209175)From Machibini, Mamfeneni, Mampondweni, Kopisi, Strongyard, Fransbury, Mtebele, Tyutyutyu taking DR08571, via Ilinge, join R61 to Queenstown

drop off and pick up and return on the same route.

1) AOECCHLB11307 2) M V SOMTSHU 7510035576082

4) not available New OL

6)

3) 1293 ILINGE, P.O. BOX ILINGE TONSHIP, ILINGE, 5320 MACHIBINI-ILINGE TAXI ORGANISATION

5) 1 x 13 (Seating)

Gazette Number: CHRIS HANI (20 Oct 2015)

- 7.1.) Proposed List of Routes
- 7.1.1.) Minibus taxi-type service
- 7.1.1.1. Machibini (Origin), Durban Taxi Rank (Destination) ecbrochd0724(3001DR20018410209174)From Machibini taking DR08571 join R61 via Cofimvaba, Ngcobo or via Tsomo, Ngqamakhwe, via Butterworth, Idutywa, Mthatha, Tsolo, Qumbu, Mount Frere, Mount Ayliff, Kokstad, Harding, Portshepstone, Scotburough, Umgababa, Manzimtoti, Cleremont, Umlazi or join R61 Mthatha, via Port St Johns, Lusikisiki, Flagstaff, Bizana, Margate, Port Shepstone or join R54 from Kokstad via Mzimkhulu, Ixopo, Richmond, Pietermaritzburg, join N3 via Pinetown or join R41 via Lady Frere, Cala join R56 via Elliot, Ugie, Maclear, Mount Fletcher, Matatiele, Kokstad, Harding, Port Shepstone, Scotburough, Umgababa, Manzimtoti, Cleremont, Umlazi to Durban Taxi Rank, drop off and pick up and return either way on the same route.
- 7.1.1.2. Machibini (Origin), Lady Frere (Destination) ecbrochd0726(3001DR3100BC10209176)From Machibini, Mamfeneni, Mampondweni, Kopisi, Strongyard, Fransbury, Mtebele, Tyutyutyu, taking DR08571 join R41 to Lady Frere, drop off and pick up and return on the same route.
- 7.1.1.3. Machibini (Origin), Queenstown (Destination) ecbrcochd0725(3001DR3100HT00209175)From Machibini, Mamfeneni, Mampondweni, Kopisi, Strongyard, Fransbury, Mtebele, Tyutyutyu taking DR08571, via Ilinge, join R61 to Queenstown drop off and pick up and return on the same route.
- 7.1.1.4. Machibini (Origin), Cape Town Taxi Rank(Cape Town) (Destination) ecbrochd0723(3001DR4000WB10209173)From Machibini taking DR08571 join N6/R61 via Queenstown, via King William's Town, Peddie, Grahamstown, Port Elizabeth, Jeffrey's Bay, Humansdorp, Storms River, Plettenberg Bay, Knysna, Wilderness, George, Mossel Bay, Riversdale, Herdelberg, Swellendam, via Montagu, Robertson, Ashton, Villiersdorp, Gransbaai, Macassar, via Khayelitsha, Phillipi, (Joe Gqabi Rank), via Nyanga Rank, drop off, Gugulethu, Langa Rank drop off or from R61 join R67 towards Whittlesea via Fort Beaufort, Adelaide, Bedford, Cookhouse, Somerset East, join N9 via Abardeen, Graaff-Reinet, Beaufort West, Laingsburg, Worcester, Paarl, Belville, Kuilsrivier, Mfuleni, Delft, Khayelitsha, Phillipi, Nyanga, Gufulethu, Langa or join R61 via Queenstown, Tarkastad, Cradock, join N1 via Graaff-Reinet or join N6 towards Jamestown, turn left and join R397 via Sterkstroom, Molteno, Burgersdorp, Bethulie, join R56 via Steynsburg, Middleburg, join N10 via Hanover, De Aar, Britstown, Priska, Upington, join N14 via Springbok, join N7 via Malmesbury, Danoon, Tygerburg, Milnerton, Houtbay, Simonstown to Cape Town Taxi Rank, drop off and pick up and return either way on the same route.
- 7.1.1.5. Machibini (Origin), Messina (Destination) ecbrochd0722(3001DR5100DI10209172)From Machibini taking DR08571 and join N6/R61 via Queenstown, Jamestown, Aliwal North, Rouxville, Smithfield, Reddersberg, via Mangaung, Bloemfontein, join N1 via Kroonstad, Viljoenskroon, Vanderbijlpark, Vereeniging, Sharpville, Sebokeng, Evaton, Helderberg, Nigel, Devos, Alberton, Carletonville, Germiston, Springs, Benoni, Delmas, Johannesburg, join M1 via Soweto, Roodeport, Randfontein, Randburg, Krufersdorp, Britz, Mahikeng, Marikana, Rustenburg, Notham, or join R41 via Lady Frere, Cala join R56 via Elliot, turn left near Spar and join R58 via Barkley East, Lady Grey, Aliwal North, or join R41 and turn right and join R56 towards Dordrecht, Indwe, Elliot, or from R58 turn rigth towards Herschel, via Sterkspruit, Zastron, or join R30 cia Ventersdorp, Coligny, Koster, Lichtenburg, Bakerville, Mafikeng, Notham, Gambly, Marikana, via Rustenburg, Makgolwaneng, Thabazimbi, Modintle, or join R21 via Kempton Park, Tembisa, Pretoria, Ga-Rankuwa, Mabopane, Soshanguve, Marokolng, Temba, Bela-Bela, Morgophong, Mokopane, Seshego, Tzaneen, Duivelskloof, Soekmekaar, or via Brandfort, Theunissen, Virginia, Welkom, Oendalsrus, Alanridge, Vredfort, Parys, Vierfontein, Orkney, Klerksdorp, Stilfontein, Potchefstroom, Delmas, Ogies, Westonoria, Orange Farm, Johannesburg, join N1 via Polokwana, Makhado, Thohoyandou or join Road towards Thaba Nchu, via Botshabelo, or join join R26 via Zastron, Wepenaar, join R701 via Hobhouse, Ladybrandt, Chlokolan, Ficksburg, Fourisburg, Clarens, Kestel, Bethelehem, Waden, Reitz, Cornelia, Villiers, Standerton, Morgenza, Emerlo, Bethal, Hendriena, Stoffberg, Globlersdal, Malherble's Halt, Roedlan, Zebediela, Tzaneen, Duivelskloof, Soekmekaar, Makhado, Thohoyandou to Messina, drop off and pick up and return either way on the same route

1) AOECCHLB11307 2) MNINAWE B MTENGWANA 6 5006155681085

3) 6584 NKOBI STREET, NOMZAMO T/SHIP, QUEENSTOWN, 5320 QUEENSTOWN UNCEDO TAXI ASSOCIATION

4) not available New OL 5) 1 x 13 (Seating)

6) Gazette Number: CHRIS HANI (20 Oct 2015)

- 7.1.) Proposed List of Routes
- 7.1.1.) Minibus taxi-type service
- 7.1.1.1. Queenstown (Origin), George (Destination) ecbrcchd125(3100HT41006410046136)From authorized Queenstown Rank,

- along N6 to R61, along R61 to R67, along R67 via Whittlesea, join N2 via Grahamstown, Port Elizabeth and Knysna to authorized George Rank and return.
- 7.1.1.2. Queenstown (Origin), George (Destination) ecbrcchd126(3100HT41006410046137)From authorized Queenstown Rank, along N6, along R61 via Cradock, join N9, along N9 via Graaff Reinet and Uniondale, join N12, along N12 to authorized George Rank and return.
- 7.1.1.3. Queenstown (Origin), Burgersdorp (Destination) ecbrcchd123(3100HT31002C10046134)From authorized Queenstown Rank, along N6, join R56 to Molteno, along R397 to authorized Burgersdorp Rank and return.
- 7.1.1.4. Queenstown (Origin), Port Elizabeth (Destination) ecbrcchd124(3100HT3100NP10046135)From authorized Queenstown Rank, along N6 to R61, along R61 to R67, along R67 via Whittlesea, join N2 via Grahamstown to authorized Port Elizabeth Rank and return.
- 7.1.1.5. Queenstown (Origin), Steynsburg (Destination) ecbrcchd122(3100HT3100K310046133)From authorized Queenstown Rank, along N6, join R56 via Molteno to authorized Steynsburg Rank and return.
- 7.1.1.6. Queenstown (Origin), Lady Frere (Destination) ecbrcchd119(3100HT3100BC10046130)From authorized Queenstown Rank, along N6, join R396 to authorized Lady Frere Rank and return.
- 7.1.1.7. Queenstown (Origin), Dordrecht (Destination) ecbrcchd120(3100HT31004H10046131)From authorized Queenstown Rank, along R392 to authorized Dordrecht Rank and return.
- 7.1.1.8. Queenstown (Origin), Sterkstroom (Destination) ecbrcchd121(3100HT3100K210046132)From authorized Queenstown Rank, along N6, join R56 to authorized Sterkstroom Rank and return.
- 7.1.1.9. Queenstown (Origin), East London (Destination) ecbrcchd118(3100HT31004U10046129)From authorized Queenstown Rank, along N6 via Stutterheim, join Northeast Expressway, along Fitzpatrick Road to authorized East London Rank and return.
- 7.1.1.1 Queenstown (Origin), Cradock (Destination) ecbrcchd115(3100HT31003H10046126)From authorized Queenstown Rank, along R61 via Tarkastad to Cradock and return.
- 7.1.1.1 Queenstown (Origin), Mdantsane (East London) (Destination) ecbrcchd117(3100HT3204IW10046128)From authorized Queenstown Rank, along N6 to Stutterheim, join R346 to King Williams Town, along N2 to authorized Mdantsane Rank and return.
- 7.1.1.1 Queenstown (Origin), King Williams Town (Destination) ecbrcchd116(3100HT31009P10046127)From authorized Queenstown Rank, along N6 to Stutterheim, join R346 to authorized King Williams Town Rank and return.
- 7.1.1.1 Queenstown (Origin), Butterworth (Destination) ecbrcchd113(3100HT31002F10046124)From authorized Queenstown Rank, along N6, along R61, join Tsomo Raod via Nqamakwe to Ndabakazi junction, join N2 to authorized Butterworth Rank and return.
- 7.1.1.1 Queenstown (Origin), Tarkastad (Destination) ecbrcchd114(3100HT3100KJ10046125)From authorized Queenstown Rank, along R61 to Tarkastad and return.
- 7.1.1.1 Queenstown (Origin), Queenstown (Destination) ecbrcchd108(3100HT3100HT00046119)From authorized Queenstown Rank, along Victoria Road to Mlungisi and return.
- 7.1.1.1 Queenstown (Origin), Durban CBD (Durban Metro) (Destination) ecbrcchd138(3100HT2206LS10046151)From authorized Queenstown Rank, along N6, along R61 via Cofimvaba to Umtata, along N2 via Qumbu and Mount Frere, bypassing Kokstad, along R56 via Umzimkulu and Pietermaritzburg, along N3 to authorized Durban Rank and return.
- 7.1.1.1 Queenstown (Origin), Umtata (Destination) ecbrcchd137(3100HT3100LI10046150)From authorized Queenstown Rank, along N6, along R61 via Cofimvaba and Engcobo to authorized Umtata Rank and return.
- 7.1.1.1 Queenstown (Origin), Johannesburg Other (Johannesburg South) (Destination) ecbrcchd135(3100HT12059J10046148)From authorized Queenstown Rank, along N6 via Aliwal North to Bloemfontein, along R30 via Theunissen and Orkney to Klerksdorp, along N12 via Potchefstroom to authorized Johannesburg Rank and return.
- 7.1.1.1 Queenstown (Origin), Umtata (Destination) ecbrcchd136(3100HT3100LI10046149)From authorized Queenstown Rank, along N6, along R61, join Tsomo Raod via Nqamakwe to Ndabakazi junction, join N2, join Tsomo Raod via Nqamakwe to Ndabakazi junction, join N2 via Butterworth to authorized Umtata Rank and return.
- 7.1.1.2 Queenstown (Origin), Whittlesea/Sada (Destination) ecbrcchd111(3100HT3100MO00046122)From authorized Queenstown Rank, along N6, join R67 to authorized Whittlesea Rank and return.

- 7.1.1.2 Queenstown (Origin), Cofimvaba (Destination) ecbrcchd112(3100HT31003910046123)From authorized Queenstown Rank, along N6, join R61 to Cofimvaba Rank and return.
- 7.1.1.2 Queenstown (Origin), Thornhill (Tsolwana Rural) (Destination) ecbrcchd110(3100HT3200IJ10046121)From authorized Queenstown Rank, along R61 to Thornhill Rank and return.
- 7.1.1.2 Queenstown (Origin), Ilinge (Queenstown) (Destination) ecbrcchd109(3100HT320AGM00046120)From authorized Queenstown rank, along N6 to Lessyton, Ezibeleni and Ilinge and return.
- 7.1.1.2 Queenstown (Origin), Mosselbay (Destination) ecbrcchd127(3100HT4100EE10046139)From authorized Queenstown Rank, along N6 to R61, along R61 to R67, along R67 via Whittlesea, join N2 via Grahamstown, Port Elizabeth and George to authorized Mosselbay Rank and return.
- 7.1.1.2 Queenstown (Origin), Mosselbay (Destination) ecbrcchd128(3100HT4100EE10046140)From authorized Queenstown Rank, along N6, along R61 via Cradock, join N9, along N9 via Graaff Reinet and Uniondale, join N12, along N12 to George, along N2 to authorized Mosselbay Rank and return.
- 7.1.1.2 Queenstown (Origin), Cape Town CBD (City of Cape Town) (Destination) ecbrcchd130(3100HT4209SS10046142)From authorized Queenstown Rank, along N6, join R61 via Cradock, join N9 via Graaff-Reinet and Uniondale, join N12 to Geoge, along N2 via Mossel Bay and Somerset West to authorized Cape Town Rank and return.
- 7.1.1.2 Queenstown (Origin), Cape Town CBD (City of Cape Town) (Destination) ecbrcchd129(3100HT4209SS10046141)From authorized Queenstown Rank, along N6, join R61, join R67 via Whittlesea, join N2 via Grahamstown and Somerset West to authorized Cape Town Rank and return.
- 7.1.1.2 Queenstown (Origin), Welkom (Destination) ecbrcchd133(3100HT7100MF10046145)From authorized Queenstown Rank, along N6 via Aliwal North to Bloemfontein, along R30 via Theunissen to authorized Welkom Rank and return.
- 7.1.1.2 Queenstown (Origin), Johannesburg Other (Johannesburg South) (Destination) ecbrcchd134(3100HT12059J10046147)From authorized Queenstown Rank, along N6 via Aliwal North and Smithfield, join the N1 and bypass Bloemfontein, along N1 via Kroonstad and the Kroonval Toll Gate to authorized Johannesburg Rank and return.
- 7.1.1.3 Queenstown (Origin), Cape Town CBD (City of Cape Town) (Destination) ecbrcchd131(3100HT4209SS10046143)From authorized Queenstown Rank, along N6, join R61 via Cradock, join N9 to Aberdeen, along R61 to Beaufort West, along N1 via Laingsburg and Paarl to authorized Cape Town Rank and return.
- 7.1.1.3 Queenstown (Origin), Sterkspruit (Destination) ecbrcchd132(3100HT3100K110046144)From authorized Queenstown Rank, along N6 via Jamestown to Aliwal North, along R58, along R392 via Herschel to authorized Sterkspruit Rank and return.

1) AOECCHLB11307 2) K MZOLISA 7606235627087

3) P.O. BOX 164, ENGCOBO, ENGCOBO, 5050 United Engcobo Taxi Association

4) not available New OL

5) 1 x 15 (Seating)

6)

- 7.1.) Proposed List of Routes
- 7.1.1.) Minibus taxi-type service
- 7.1.1.1. Engcobo (Origin), Pietermaritzburg (PMB/Msunduzi) (Destination) ecbrcchd243(31005D22068T10047015)From Ngcobo taxi rank join R61 to Umthatha join N2 to Umzimkhulu join R56 to Matatiele, Mt'Fletcher, Ixhopo, Richmond, Pietermaritzburg and return
- 7.1.1.2. Engcobo (Origin), Welkom (Via Point 1), Rustenburg (Via Point 2), Klerksdorp (Destination) ecbrcchd244(31005D61009S10047016)From Ngcobo taxi rank join R30 to Welkom, Rusternburg, Klerksdorp and return on the same route
- 7.1.1.3. Engcobo (Origin), Bizana (Destination) ecbrcchd241(31005D31001F10047013)From Ngcobo taxi rank join R61 to Umthatha Lebode, Ngqeleni, Port St Johns, Flagstaff, Bizana and return
- 7.1.1.4. Engcobo (Origin), Pretoria (Destination) ecbrcchd242(31005D1100HM10047014)From Ngcobo taxi rank join N1 to Bloemfontein, Germiston, Johannesburg, Pretoria and return.
- 7.1.1.5. Engcobo (Origin), Durban Taxi Rank (Destination) ecbrcchd2440(31005D20018410200557)From Engcobo Taxi Rang towards Mqanduli via Idutywa, Port St Johns, Lusikisiki, Flagstaff, Bizana, Port Edward or via Bulwa, Underberg, Bethlehem, Villiers, Standerton or towards Umtata via Tsolo Qumbu, Mount Frere, Mount Ayliff, Kokstad, Umzimkulu, Ixopo, Pietermaritzburg or via Portshepston to Durban and return either way.

- 7.1.1.6. Engcobo (Origin), Cape Town Taxi Rank(Cape Town) (Destination) ecbrcchd2441(31005D4000WB10200558)From Engcobo Taxi Rank via Tsomo, Cofimvaba, Queenstown, take R61 via Tarkastad, Cradock join Graaff-Reinet, Aberdeen, Bloemfontein, Leeu-Gamka, Laingsburg, Toiseriver, Worcester, Paarl take N6 via Cathcart, Stutterheim, King William's Town, East London, Port Alfred, Alexandria, or join R67 via Whittlesea, Fort Beaufort, Grahamstown, join N2 via Port Elizabeth, Humansdorp, Plettenberg bay, Knysna, Wilderness, George, Mosselbay, Riversdale, Heideberg, Swellendam via Montagu or join R72 via Durbanville, Bellville, Milnerton, Kraaifontein, Kuilsriver, Stellenbosch join N2 via Caledon, Campsbay, Grabouw, Somerset west, Strand or join R397 via Molteno, Burgersdorp, Bethuli, Steynsberg, Middleburg or join N9 via Willowmore, Uniondale join N12 via Oudtshoorn, join R62 via Ladysmith, via Ceres, Wellington, Boland area, Khayelitsha, Nyanga, Phillipi, Langa to Cape Town and return either way.
- 7.1.1.7. Engcobo (Origin), Kokstad (Destination) ecbrcchd238(31005D21009Z10047010)Passengers and their personal effects from Ngcobo join R61 to Umthatha join N2 to Tsolo, Qumbu, Mt'Frere, Mt' Ayliff, Kokstad, Mgababa and return
- 7.1.1.8. Engcobo (Origin), JOHANNESBURG PARK CITY MAIN TAXI RANK (Destination) ecbrcchd2442(31005D1001S010200559)From Engcobo via Elliot, Barkly East, Lady Grey, Sterkspruit, Zastron, Wepener, Hobhouse, Tweespruit, Verkeerdevlei, join N1 via Lady Brand, Clocolan, Wellington, Senekal, Heilbron, Sasolburg, Vereeniging, Natalspruit, Germiston, Voslorus, Daveyton, Witbank or via Indwe, Dordrecht, Jamestown, Aliwal North, Rouxville, Smithfield, Redersburg, Bloemfontein, join N1 via Wynburg, Ventersburg, Kroonstad, Pretoria, Polokwane, or via Brandfort, Theunissen, Welkom, Virginia, Orkney, Klerksdorp, Ventersdorp, Rustenburg, Northern, Thabazimbi, Liphalele, or via Parys, Fochville Carletonville to Johannesburg and return either way
- 7.1.1.9. Engcobo (Origin), Paarl (Destination) ecbrcchd239(31005D4100GH10047011)From Ngcobo taxi rank join R61 to Tsomo, Cofimvaba, Queenstown, Tarkatad, Cradock, Graafreinet, Arbedeen, Beaufort West, Lynsburg, Toiseriver, Wocester, Paarl and return
- 7.1.1.1 Engcobo (Origin), Cape Town CBD (City of Cape Town) (Destination) ecbrcchd240(31005D4209SS10047012)From Ngcobo taxi rank join R61 to Umthatha via Mqanduli, join N2 to Idutywa, Butterworth, East London, King Williams'town, Grahamstown, Port Elizabeth, Cape Town and return.

1) AOECCHLB11307 2) SABELO RICKY NGUBENKOMO 9 7611205364083 3) P.O BOX 98 MAQWASHU A/A, LADY FRERE, LADY FRERE, 5410 Lady Frere Taxi Association

4) not available New OI

6)

5) 1 x 15 (Seating)
Gazette Number: CHRIS HANI (20 Oct 2015)

7.1.) Proposed List of Routes

- 7.1.1.) Minibus taxi-type service
- 7.1.1.1. Lady Frere (Origin), Durban Metro (Destination) ecbrcchd065(3100BC21004R10046043)From authorized Lady Frere Rank, along unmarked gravel road, along R61 via Cofimvaba to Umtata, along N2 via Port Shepstone to authorized Durban Rank and return.
- 7.1.1.2. Lady Frere (Origin), Johannesburg Other (Johannesburg South) (Destination) ecbrcchd063(3100BC12059J10046041)From authorized Lady Frere Rank, along R396 to Elliot, along R58 via Barkley East to Aliwal North, along N6, join N1 bypassing Bloemfontein via Kroonstad and Vanderbijlpark to authorized Johannesburg Rank and return.
- 7.1.1.3. Lady Frere (Origin), Johannesburg Other (Johannesburg South) (Destination) ecbrcchd064(3100BC12059J10046042)From authorized Lady Frere Rank, along R396 to Elliot, along R58 via Barkley East to Aliwal North, along N6 to Bloemfontein, along R30 via Theunissen and Orkney to Klerksdorp, along N12 via Potchefstroom to authorized Johannesburg Rank and return.
- 7.1.1.4. Lady Frere (Origin), Musina Rural (Destination) ecbrcchd0650(3100BC5100EP10199027)From Lady Frere Taxi Rank join R396 via Queenstown, join N6 via Jamestown, Aliwal North, Rouxville, Smithfield, Reddersburg, Bloemfontein, or join N8 via Kimberley, join N1 via Ventersburg, Kroonstad, or join R26 via Zastron, Wepener, join R702 vis Dewetsdorp, or join R26 via Hobhouse, Tweespruit, join R707 via Senekal, Petrustein, Helbron, Vereeniging, Meyerton, Alberton, Germiston, Boksburg, Benoni, Brakpan, Springs, Kempton Park, Tembisa, Sandton, Randburg, Krugersdorp, Randfontein, Johannesburg, Soweto, Westonaria, Carletonville, Rustenburg, or join R30 via Virginia, Welkom, Odendaalrus, Bothaville, Orkney, Stilfontein, Kleksdorp, Potchestroom, Sasolburg, Sebokeng, Vandebilpark, Lichtenburg, Swartruggens, Pretoria, or join R26 via Hobhouse, Lady Brand, Ficksburg, Fourisburg, Bethlehem, Harrismith, Vrede, Standerton, Ermelo, join N17 via Bethal, Secunda, Middelburg, join N4 via Komatipoort, or join R392 via Dordrecht, Indwe, Cala, join R56 via Elliot, Ugie, Maclear, Mount Fletcher, Matatiele, Kokstad, or join R61 via Cofimvaba, Engcobo, or join R409 via Tsomo, join N2 via Butterworth, Idutywa, Umtata, Tsolo, Qumbu, Kokstad, join R56 via Umzimkulu, Harding, Port Shepstone, Richmond, Durban, Richards Bay, Howick, Escourt, Ladysmith, or via Marikana, Britz, Garankuwa, Mabopane, Themba, Warmbath, Madimolle, Polokwane, Mokopane to Musina and return either way
- 7.1.1.5. Lady Frere Taxi Rank (Origin), Cape Town Taxi Rank(Cape Town) (Destination) ecbrcchd0651(30014K4000WB10199034)From Lady Frere Taxi Rank join R396 via Queenstown, join R61 via Tarkastad,

601

Cradock, join N9 via GraafF-Reinet, Aberdeen, or join N6 via Cartcath, Stuttereim, King William's Town, Bisho, East London, join R72 via Port Alfred, Alexandria, or join R61 via Beafort West, join N1 via Lainsburg, Worcester, Wellington, Paarl, Durbanville, Bellville, Milnerton, Kraaifontein, Kuilsriver, Stellenbosch, or join R67 via Whittlesea, Fort Beaufort, Grahamstown, join N2 via Port Elizabeth, Humansdorp, Plettenberg Bay, Knysna, Wilderness, George, Mosselbay, Riversdale, Heidelberg, Swellendam, join R60 via Montagu, or join R318 via Ashton, Villiersdorp, join N2 via Caledon, Cansbaai, Hermanus, Grabouw, Somerset West, Strand, or join R397 via Molteno, Burgersdorp, Bethulie, join R56 via Stynsburg, Middelburg, Hanover, De Aar, Britstown, Upington, Springbok, Malmersbury, Houtbay, Simonstown, or join N9 via Arbedeen, Willowmore, Uniondale, join N12 via Oudshoorn, join R62 via Ladysmith or via Ceres, Wellington, Boland Areas, Khayelitsha, Nyanga, Phillipi, Langa to Cape Town and return either way.

- 7.1.1.6. Lady Frere AA (Lady Frere) (Origin), Lady Frere Taxi Rank (Destination) ecbrcchd0652(3201IO30014K00199035)From Percy, Trust, Hala No. 1 Hala No. 2 or join Secondary Road towards Indwe or unmarked gravel road via Magashu, Ezinggolweni, Lower Ndonga, Seplan, Lubisi, Askeaton, or from Ngcuka, Ngqoko, Bengu, Lanti, Mbinzana, Luqolo, Rwantsana, Tshatshu, Nkolonga, Sikhwanqeni, Nqiningana, Bolotwa, Mpotulo, Xonxa, Kundulu, Gqebenya, Matyantya, Macibini, Mckaysnek, Dubeni, Mtsheko, or from Cacadu, Mount Arthur, Makapusi, Jojweni, Vaalbank, Zingguthu, Swartwater, Qoqodala, Tsembeyi, Buffeldorrens, Mgqukhwebe, Bankies, Mhlanga, Macubeni, Guba, Maqubela, Greyspan, Cumakala, Ngqanda to Lady Frere and return either way.
- 7.1.1.7. Lady Frere (Origin), Askeaton (Emalahleni Rural) (Destination) ecbrcchd046(3100BC320AGP00046024)From authorized Lady Frere Rank, along R396 to Mkapusi, Driver's Drift and Askeaton and return.
- 7.1.1.8. Lady Frere (Origin), Bolotwa (Destination) ecbrcchd047(3100BC3100NY10046025)From authorized Lady Frere Rank, along R396, join unmarked gravel road to Bolotwa and return.
- 7.1.1.9. Lady Frere (Origin), Indwe (Destination) ecbrcchd048(3100BC31008I00046026)From authorized Lady Frere Rank, along R396, join secondary road to Indwe Rank and return.
- 7.1.1.1 Lady Frere (Origin), Cofimvaba (Destination) ecbrcchd049(3100BC31003910046027)From authorized Lady Frere Rank, along R396, join unmarked gravel road, join R61 to Cofimvaba Rank and return.
- 7.1.1.1 Lady Frere (Origin), Queenstown (Destination) ecbrcchd050(3100BC3100HT10046028)From authorized Lady Frere Rank, along R396 to authorized Queenstown Rank and return.
- 7.1.1.1 Lady Frere (Origin), King Williams Town (Destination) ecbrcchd051(3100BC31009P10046029)From authorized Lady Frere Rank, along R396 to Queenstown, along N6 to Stutterheim, along R346 to authorized King Williams Town Rank and return.
- 7.1.1.1 Lady Frere (Origin), East London (Destination) ecbrcchd052(3100BC31004U10046030)From authorized Lady Frere Rank, along R396 to Queenstown, along N6, join Northeast Expressway to authorized East London Rank and return.
- 7.1.1.1 Lady Frere (Origin), Cala (Destination) ecbrcchd053(3100BC31002G10046031)From authorized Lady Frere Rank, along R396 to Cala Rank and return.
- 7.1.1.1 Lady Frere (Origin), Umtata (Destination) ecbrcchd054(3100BC3100LI10046032)From authorized Lady Frere Rank. along R396, join unmarked gravel road to R61 via Cofimvaba to authorized Umtata Rank and return.
- Lady Frere (Origin), Sterkspruit (Destination) ecbrcchd055(3100BC3100K110046033)From authorized Lady Frere 7.1.1.1 Rank, along R396 to Elliot, along R58 via Barkly East, join R392 to authorized Sterkspruit Rank and return.
- 7.1.1.1 Lady Frere (Origin), Port Elizabeth (Destination) ecbrcchd056(3100BC3100NP10046034)From authorized Lady Frere Rank, along R396 to Queenstown, along N6 via Stutterheim, join R346 to King Williams Town, along N2 via Grahamstown to authorized Port Elizabeth Rank and return.
- Lady Frere (Origin), George (Destination) ecbrcchd057(3100BC41006410046035)From authorized Lady Frere Rank, along R396 to Queenstown, along N6 via Stutterheim, join R346 to King Williams Town, along N2 via Grahamstown, Port Elizabeth and Knysna to authorized George Rank and return.
- 7.1.1.1 Lady Frere (Origin), Mosselbay (Destination) ecbrcchd058(3100BC4100EE10046036)From authorized Lady Frere Rank, along R396 to Queenstown, along N6 via Stutterheim, join R346 to King Williams Town, along N2 via Port Elizabeth and George to authorized Mosselbay Rank and return.
- 7.1.1.2 Lady Frere (Origin), Paarl (Destination) ecbrcchd059(3100BC4100GH10046037)From authorized Lady Frere Rank, along R396 to Queenstown, along N6, along R61 via Cradock, join N9 to Aberdeen, along R61 to Beaufort West, along N1 via Laingsburg to authorized Paarl Rank and return.
- 7.1.1.2 Lady Frere (Origin), Cape Town CBD (City of Cape Town) (Destination) ecbrcchd060(3100BC4209SS10046038)From authorized Lady Frere Rank, along R396 to Queenstown, along N6 via Stutterheim, join R346 to King Williams Town, along N2 via Port Elizabeth, Mosselbay and Somerset West to authorized Cape Town Rank and return.

7.1.1.2 Lady Frere (Origin), Cape Town CBD (City of Cape Town) (Destination) - ecbrcchd061(3100BC4209SS10046039)From authorized Lady Frere Rank, along R396 to Queenstown, along R61 via Cradock, join N9 to Aberdeen, along R61 to Beaufort West, along N1 via Laingsburg and Paarl to authorized Cape Town Rank and return.

7.1.1.2 Lady Frere (Origin), Welkom (Destination) - ecbrcchd062(3100BC7100MF10046040)From authorized Lady Frere Rank,

- along R396 to Elliot, along R58 via Barkley East to Aliwal North, along N6 to Bloemfontein, along R30 via Theunissen to authorized Welkom Rank and return.
- 1) AOECCHLB11308 2) N.E. JONGQO VENFOLO 8302170469086 P.O. BOX 9361, QUEENSTOWN, QUEENSTOWN,

0 5320 Lady Frere Taxi Association

4) not available New OL 5) 1 x 21 (Seating)
6) Gazette Number: CHRIS HANI (20 Oct 2015)

- 7.1.) Proposed List of Routes
- 7.1.1.) Minibus taxi-type service
- 7.1.1.1. Lady Frere (Origin), Cape Town CBD (City of Cape Town) (Destination) ecbrcchd061(3100BC4209SS10046039)From authorized Lady Frere Rank, along R396 to Queenstown, along R61 via Cradock, join N9 to Aberdeen, along R61 to Beaufort West, along N1 via Laingsburg and Paarl to authorized Cape Town Rank and return.
- 7.1.1.2. Lady Frere (Origin), Welkom (Destination) ecbrcchd062(3100BC7100MF10046040)From authorized Lady Frere Rank, along R396 to Elliot, along R58 via Barkley East to Aliwal North, along N6 to Bloemfontein, along R30 via Theunissen to authorized Welkom Rank and return.
- 7.1.1.3. Lady Frere (Origin), Paarl (Destination) ecbrcchd059(3100BC4100GH10046037)From authorized Lady Frere Rank, along R396 to Queenstown, along N6, along R61 via Cradock, join N9 to Aberdeen, along R61 to Beaufort West, along N1 via Laingsburg to authorized Paarl Rank and return.
- 7.1.1.4. Lady Frere (Origin), Cape Town CBD (City of Cape Town) (Destination) ecbrcchd060(3100BC4209SS10046038)From authorized Lady Frere Rank, along R396 to Queenstown, along N6 via Stutterheim, join R346 to King Williams Town, along N2 via Port Elizabeth, Mosselbay and Somerset West to authorized Cape Town Rank and return.
- 7.1.1.5. Lady Frere (Origin), George (Destination) ecbrcchd057(3100BC41006410046035)From authorized Lady Frere Rank, along R396 to Queenstown, along N6 via Stutterheim, join R346 to King Williams Town, along N2 via Grahamstown, Port Elizabeth and Knysna to authorized George Rank and return.
- 7.1.1.6. Lady Frere (Origin), Mosselbay (Destination) ecbrcchd058(3100BC4100EE10046036)From authorized Lady Frere Rank, along R396 to Queenstown, along N6 via Stutterheim, join R346 to King Williams Town, along N2 via Port Elizabeth and George to authorized Mosselbay Rank and return.
- 7.1.1.7. Lady Frere (Origin), Sterkspruit (Destination) ecbrcchd055(3100BC3100K110046033)From authorized Lady Frere Rank, along R396 to Elliot, along R58 via Barkly East, join R392 to authorized Sterkspruit Rank and return.
- 7.1.1.8. Lady Frere (Origin), Port Elizabeth (Destination) ecbrcchd056(3100BC3100NP10046034)From authorized Lady Frere Rank, along R396 to Queenstown, along N6 via Stutterheim, join R346 to King Williams Town, along N2 via Grahamstown to authorized Port Elizabeth Rank and return.
- 7.1.1.9. Lady Frere (Origin), Cala (Destination) ecbrcchd053(3100BC31002G10046031)From authorized Lady Frere Rank, along R396 to Cala Rank and return.
- 7.1.1.1 Lady Frere (Origin), Umtata (Destination) ecbrcchd054(3100BC3100LI10046032)From authorized Lady Frere Rank, along R396, join unmarked gravel road to R61 via Cofimvaba to authorized Umtata Rank and return.
- 7.1.1.1 Lady Frere (Origin), King Williams Town (Destination) ecbrcchd051(3100BC31009P10046029)From authorized Lady Frere Rank, along R396 to Queenstown, along N6 to Stutterheim, along R346 to authorized King Williams Town Rank and return.
- 7.1.1.1 Lady Frere (Origin), East London (Destination) ecbrcchd052(3100BC31004U10046030)From authorized Lady Frere Rank, along R396 to Queenstown, along N6, join Northeast Expressway to authorized East London Rank and return.
- 7.1.1.1 Lady Frere (Origin), Cofimvaba (Destination) ecbrcchd049(3100BC31003910046027)From authorized Lady Frere Rank, along R396, join unmarked gravel road, join R61 to Cofimvaba Rank and return.
- 7.1.1.1 Lady Frere (Origin), Queenstown (Destination) ecbrcchd050(3100BC3100HT10046028)From authorized Lady Frere Rank, along R396 to authorized Queenstown Rank and return.
- 7.1.1.1 Lady Frere (Origin), Bolotwa (Destination) ecbrcchd047(3100BC3100NY10046025)From authorized Lady Frere Rank,

along R396, join unmarked gravel road to Bolotwa and return.

- 7.1.1.1 Lady Frere (Origin), Indwe (Destination) ecbrcchd048(3100BC31008I00046026)From authorized Lady Frere Rank, along R396, join secondary road to Indwe Rank and return.
- 7.1.1.1 Lady Frere AA (Lady Frere) (Origin), Lady Frere Taxi Rank (Destination) ecbrcchd0652(3201IO30014K00199035)From Percy, Trust, Hala No. 1 Hala No. 2 or join Secondary Road towards Indwe or unmarked gravel road via Maqashu, Ezingqolweni, Lower Ndonga, Seplan, Lubisi, Askeaton, or from Ngcuka, Ngqoko, Bengu, Lanti, Mbinzana, Luqolo, Rwantsana, Tshatshu, Nkolonga, Sikhwanqeni, Nqiningana, Bolotwa, Mpotulo, Xonxa, Kundulu, Gqebenya, Matyantya, Macibini, Mckaysnek, Dubeni, Mtsheko, or from Cacadu, Mount Arthur, Makapusi, Jojweni, Vaalbank, Zingquthu, Swartwater, Qoqodala, Tsembeyi, Buffeldorrens, Mgqukhwebe, Bankies, Mhlanga, Macubeni, Guba, Maqubela, Greyspan, Cumakala, Ngqanda to Lady Frere and return either way.
- 7.1.1.1 Lady Frere Taxi Rank (Origin), Cape Town Taxi Rank(Cape Town) (Destination) ecbrcchd0651(30014K4000WB10199034)From Lady Frere Taxi Rank join R396 via Queenstown, join R61 via Tarkastad, Cradock, join N9 via GraafF-Reinet, Aberdeen, or join N6 via Cartcath, Stuttereim, King William's Town, Bisho, East London, join R72 via Port Alfred, Alexandria, or join R61 via Beafort West, join N1 via Lainsburg, Worcester, Wellington, Paarl, Durbanville, Bellville, Milnerton, Kraaifontein, Kuilsriver, Stellenbosch, or join R67 via Whittlesea, Fort Beaufort, Grahamstown, join N2 via Port Elizabeth, Humansdorp, Plettenberg Bay, Knysna, Wilderness, George, Mosselbay, Riversdale, Heidelberg, Swellendam, join R60 via Montagu, or join R318 via Ashton, Villiersdorp, join N2 via Caledon, Cansbaai, Hermanus, Grabouw, Somerset West, Strand, or join R397 via Molteno, Burgersdorp, Bethulie, join R56 via Stynsburg, Middelburg, Hanover, De Aar, Britstown, Upington, Springbok, Malmersbury, Houtbay, Simonstown, or join N9 via Arbedeen, Willowmore, Uniondale, join N12 via Oudshoorn, join R62 via Ladysmith or via Ceres, Wellington, Boland Areas, Khayelitsha, Nyanga, Phillipi, Langa to Cape Town and return either way.
- 7.1.1.1 Lady Frere (Origin), Musina Rural (Destination) ecbrcchd0650(3100BC5100EP10199027)From Lady Frere Taxi Rank join R396 via Queenstown, join N6 via Jamestown, Aliwal North, Rouxville, Smithfield, Reddersburg, Bloemfontein, or join N8 via Kimberley, join N1 via Ventersburg, Kroonstad, or join R26 via Zastron, Wepener, join R702 vis Dewetsdorp, or join R26 via Hobhouse, Tweespruit, join R707 via Senekal, Petrustein, Helbron, Vereeniging, Meyerton, Alberton, Germiston, Boksburg, Benoni, Brakpan, Springs, Kempton Park, Tembisa, Sandton, Randburg, Krugersdorp, Randfontein, Johannesburg, Soweto, Westonaria, Carletonville, Rustenburg, or join R30 via Virginia, Welkom, Odendaalrus, Bothaville, Orkney, Stilfontein, Kleksdorp, Potchestroom, Sasolburg, Sebokeng, Vandebilpark, Lichtenburg, Swartruggens, Pretoria, or join R26 via Hobhouse, Lady Brand, Ficksburg, Fourisburg, Bethlehem, Harrismith, Vrede, Standerton, Ermelo, join N17 via Bethal, Secunda, Middelburg, join N4 via Komatipoort, or join R392 via Dordrecht, Indwe, Cala, join R56 via Elliot, Ugie, Maclear, Mount Fletcher, Matatiele, Kokstad, or join R61 via Cofimvaba, Engcobo, or join R409 via Tsomo, join N2 via Butterworth, Idutywa, Umtata, Tsolo, Qumbu, Kokstad, join R56 via Umzimkulu, Harding, Port Shepstone, Richmond, Durban, Richards Bay, Howick, Escourt, Ladysmith, or via Marikana, Britz, Garankuwa, Mabopane, Themba, Warmbath, Madimolle, Polokwane, Mokopane to Musina and return either way
- 7.1.1.2 Lady Frere (Origin), Askeaton (Emalahleni Rural) (Destination) ecbrcchd046(3100BC320AGP00046024)From authorized Lady Frere Rank, along R396 to Mkapusi, Driver's Drift and Askeaton and return.
- 7.1.1.2 Lady Frere (Origin), Johannesburg Other (Johannesburg South) (Destination) ecbrcchd063(3100BC12059J10046041)From authorized Lady Frere Rank, along R396 to Elliot, along R58 via Barkley East to Aliwal North, along N6, join N1 bypassing Bloemfontein via Kroonstad and Vanderbijlpark to authorized Johannesburg Rank and return.
- 7.1.1.2 Lady Frere (Origin), Johannesburg Other (Johannesburg South) (Destination) ecbrcchd064(3100BC12059J10046042)From authorized Lady Frere Rank, along R396 to Elliot, along R58 via Barkley
 East to Aliwal North, along N6 to Bloemfontein, along R30 via Theunissen and Orkney to Klerksdorp, along N12 via
 Potchefstroom to authorized Johannesburg Rank and return.
- 7.1.1.2 Lady Frere (Origin), Durban Metro (Destination) ecbrcchd065(3100BC21004R10046043)From authorized Lady Frere Rank, along unmarked gravel road, along R61 via Cofimvaba to Umtata, along N2 via Port Shepstone to authorized Durban Rank and return.
- 1) AOECCHLB11308 2) N.E. JONGQO VENFOLO 8302170469086 P.O. BOX 9361, QUEENSTOWN, QUEENSTOWN,

5320 Lady Frere Taxi Association

4) not available New OL 5) 1 x 13 (Seating)

6) Gazette Number: CHRIS HANI (20 Oct 2015)

- 7.1.) Proposed List of Routes
- 7.1.1.) Minibus taxi-type service
- 7.1.1.1. Lady Frere (Origin), Johannesburg Other (Johannesburg South) (Destination) ecbrcchd064(3100BC12059J10046042)From authorized Lady Frere Rank, along R396 to Elliot, along R58 via Barkley East to Aliwal North, along N6 to Bloemfontein, along R30 via Theunissen and Orkney to Klerksdorp, along N12 via Potchefstroom to authorized Johannesburg Rank and return.

- 7.1.1.2. Lady Frere (Origin), Johannesburg Other (Johannesburg South) (Destination) ecbrcchd063(3100BC12059J10046041)From authorized Lady Frere Rank, along R396 to Elliot, along R58 via Barkley East to Aliwal North, along N6, join N1 bypassing Bloemfontein via Kroonstad and Vanderbijlpark to authorized Johannesburg Rank and return.
- 7.1.1.3. Lady Frere (Origin), Durban Metro (Destination) ecbrcchd065(3100BC21004R10046043)From authorized Lady Frere Rank, along unmarked gravel road, along R61 via Cofimvaba to Umtata, along N2 via Port Shepstone to authorized Durban Rank and return.
- 7.1.1.4. Lady Frere (Origin), Musina Rural (Destination) ecbrcchd0650(3100BC5100EP10199027)From Lady Frere Taxi Rank join R396 via Queenstown, join N6 via Jamestown, Aliwal North, Rouxville, Smithfield, Reddersburg, Bloemfontein, or join N8 via Kimberley, join N1 via Ventersburg, Kroonstad, or join R26 via Zastron, Wepener, join R702 vis Dewetsdorp, or join R26 via Hobhouse, Tweespruit, join R707 via Senekal, Petrustein, Helbron, Vereeniging, Meyerton, Alberton, Germiston, Boksburg, Benoni, Brakpan, Springs, Kempton Park, Tembisa, Sandton, Randburg, Krugersdorp, Randfontein, Johannesburg, Soweto, Westonaria, Carletonville, Rustenburg, or join R30 via Virginia, Welkom, Odendaalrus, Bothaville, Orkney, Stilfontein, Kleksdorp, Potchestroom, Sasolburg, Sebokeng, Vandebilpark, Lichtenburg, Swartruggens, Pretoria, or join R26 via Hobhouse, Lady Brand, Ficksburg, Fourisburg, Bethlehem, Harrismith, Vrede, Standerton, Ermelo, join N17 via Bethal, Secunda, Middelburg, join N4 via Komatipoort, or join R392 via Dordrecht, Indwe, Cala, join R56 via Elliot, Ugie, Maclear, Mount Fletcher, Matatiele, Kokstad, or join R61 via Cofimvaba, Engcobo, or join R409 via Tsomo, join N2 via Butterworth, Idutywa, Umtata, Tsolo, Qumbu, Kokstad, join R56 via Umzimkulu, Harding, Port Shepstone, Richmond, Durban, Richards Bay, Howick, Escourt, Ladysmith, or via Marikana, Britz, Garankuwa, Mabopane, Themba, Warmbath, Madimolle, Polokwane, Mokopane to Musina and return either way
- 7.1.1.5. Lady Frere Taxi Rank (Origin), Cape Town Taxi Rank(Cape Town) (Destination) ecbrcchd0651(30014K4000WB10199034)From Lady Frere Taxi Rank join R396 via Queenstown, join R61 via Tarkastad, Cradock, join N9 via GraafF-Reinet, Aberdeen, or join N6 via Cartcath, Stuttereim, King William's Town, Bisho, East London, join R72 via Port Alfred, Alexandria, or join R61 via Beafort West, join N1 via Lainsburg, Worcester, Wellington, Paarl, Durbanville, Bellville, Milnerton, Kraaifontein, Kuilsriver, Stellenbosch, or join R67 via Whittlesea, Fort Beaufort, Grahamstown, join N2 via Port Elizabeth, Humansdorp, Plettenberg Bay, Knysna, Wilderness, George, Mosselbay, Riversdale, Heidelberg, Swellendam, join R60 via Montagu, or join R318 via Ashton, Villiersdorp, join N2 via Caledon, Cansbaai, Hermanus, Grabouw, Somerset West, Strand, or join R397 via Molteno, Burgersdorp, Bethulie, join R56 via Stynsburg, Middelburg, Hanover, De Aar, Britstown, Upington, Springbok, Malmersbury, Houtbay, Simonstown, or join N9 via Arbedeen, Willowmore, Uniondale, join N12 via Oudshoorn, join R62 via Ladysmith or via Ceres, Wellington, Boland Areas, Khayelitsha, Nyanga, Phillipi, Langa to Cape Town and return either way.
- 7.1.1.6. Lady Frere AA (Lady Frere) (Origin), Lady Frere Taxi Rank (Destination) ecbrcchd0652(3201IO30014K00199035)From Percy, Trust, Hala No. 1 Hala No. 2 or join Secondary Road towards Indwe or unmarked gravel road via Maqashu, Ezingqolweni, Lower Ndonga, Seplan, Lubisi, Askeaton, or from Ngcuka, Ngqoko, Bengu, Lanti, Mbinzana, Luqolo, Rwantsana, Tshatshu, Nkolonga, Sikhwanqeni, Nqiningana, Bolotwa, Mpotulo, Xonxa, Kundulu, Gqebenya, Matyantya, Macibini, Mckaysnek, Dubeni, Mtsheko, or from Cacadu, Mount Arthur, Makapusi, Jojweni, Vaalbank, Zingquthu, Swartwater, Qoqodala, Tsembeyi, Buffeldorrens, Mgqukhwebe, Bankies, Mhlanga, Macubeni, Guba, Maqubela, Greyspan, Cumakala, Ngqanda to Lady Frere and return either way.
- 7.1.1.7. Lady Frere (Origin), Askeaton (Emalahleni Rural) (Destination) ecbrcchd046(3100BC320AGP00046024)From authorized Lady Frere Rank, along R396 to Mkapusi, Driver's Drift and Askeaton and return.
- 7.1.1.8. Lady Frere (Origin), Indwe (Destination) ecbrcchd048(3100BC31008I00046026)From authorized Lady Frere Rank, along R396, join secondary road to Indwe Rank and return.
- 7.1.1.9. Lady Frere (Origin), Bolotwa (Destination) ecbrcchd047(3100BC3100NY10046025)From authorized Lady Frere Rank, along R396, join unmarked gravel road to Bolotwa and return.
- 7.1.1.1 Lady Frere (Origin), Queenstown (Destination) ecbrcchd050(3100BC3100HT10046028)From authorized Lady Frere Rank, along R396 to authorized Queenstown Rank and return.
- 7.1.1.1 Lady Frere (Origin), Cofimvaba (Destination) ecbrcchd049(3100BC31003910046027)From authorized Lady Frere Rank, along R396, join unmarked gravel road, join R61 to Cofimvaba Rank and return.
- 7.1.1.1 Lady Frere (Origin), East London (Destination) ecbrcchd052(3100BC31004U10046030)From authorized Lady Frere Rank, along R396 to Queenstown, along N6, join Northeast Expressway to authorized East London Rank and return.
- 7.1.1.1 Lady Frere (Origin), King Williams Town (Destination) ecbrcchd051(3100BC31009P10046029)From authorized Lady Frere Rank, along R396 to Queenstown, along N6 to Stutterheim, along R346 to authorized King Williams Town Rank and return
- 7.1.1.1 Lady Frere (Origin), Umtata (Destination) ecbrcchd054(3100BC3100LI10046032)From authorized Lady Frere Rank, along R396, join unmarked gravel road to R61 via Cofimvaba to authorized Umtata Rank and return.

- 7.1.1.1 Lady Frere (Origin), Cala (Destination) ecbrcchd053(3100BC31002G10046031)From authorized Lady Frere Rank, along R396 to Cala Rank and return.
- 7.1.1.1 Lady Frere (Origin), Port Elizabeth (Destination) ecbrcchd056(3100BC3100NP10046034)From authorized Lady Frere Rank, along R396 to Queenstown, along N6 via Stutterheim, join R346 to King Williams Town, along N2 via Grahamstown to authorized Port Elizabeth Rank and return.
- 7.1.1.1 Lady Frere (Origin), Sterkspruit (Destination) ecbrcchd055(3100BC3100K110046033)From authorized Lady Frere Rank, along R396 to Elliot, along R58 via Barkly East, join R392 to authorized Sterkspruit Rank and return.
- 7.1.1.1 Lady Frere (Origin), Mosselbay (Destination) ecbrcchd058(3100BC4100EE10046036)From authorized Lady Frere Rank, along R396 to Queenstown, along N6 via Stutterheim, join R346 to King Williams Town, along N2 via Port Elizabeth and George to authorized Mosselbay Rank and return.
- 7.1.1.1 Lady Frere (Origin), George (Destination) ecbrcchd057(3100BC41006410046035)From authorized Lady Frere Rank, along R396 to Queenstown, along N6 via Stutterheim, join R346 to King Williams Town, along N2 via Grahamstown, Port Elizabeth and Knysna to authorized George Rank and return.
- 7.1.1.2 Lady Frere (Origin), Cape Town CBD (City of Cape Town) (Destination) ecbrcchd060(3100BC4209SS10046038)From authorized Lady Frere Rank, along R396 to Queenstown, along N6 via Stutterheim, join R346 to King Williams Town, along N2 via Port Elizabeth, Mosselbay and Somerset West to authorized Cape Town Rank and return.
- 7.1.1.2 Lady Frere (Origin), Paarl (Destination) ecbrcchd059(3100BC4100GH10046037)From authorized Lady Frere Rank, along R396 to Queenstown, along R61 via Cradock, join N9 to Aberdeen, along R61 to Beaufort West, along N1 via Laingsburg to authorized Paarl Rank and return.
- 7.1.1.2 Lady Frere (Origin), Welkom (Destination) ecbrcchd062(3100BC7100MF10046040)From authorized Lady Frere Rank, along R396 to Elliot, along R58 via Barkley East to Aliwal North, along N6 to Bloemfontein, along R30 via Theunissen to authorized Welkom Rank and return.
- 7.1.1.2 Lady Frere (Origin), Cape Town CBD (City of Cape Town) (Destination) ecbrcchd061(3100BC4209SS10046039)From authorized Lady Frere Rank, along R396 to Queenstown, along R61 via Cradock, join N9 to Aberdeen, along R61 to Beaufort West, along N1 via Laingsburg and Paarl to authorized Cape Town Rank and return.

1) AOECCHLB11308 2) G T Mdaka 5907055159082

3) P O BOX 4, ENGCOBO, ENGCOBO, 5050 United Engcobo Taxi Association

4) not available New OL

5) 1 x 15 (Seating)

6)

- 7.1.) Proposed List of Routes
- 7.1.1.) Minibus taxi-type service
- 7.1.1.1. Engcobo (Origin), Kokstad (Destination) ecbrcchd238(31005D21009Z10047010)Passengers and their personal effects from Ngcobo join R61 to Umthatha join N2 to Tsolo, Qumbu, Mt'Frere, Mt' Ayliff, Kokstad, Mgababa and return
- 7.1.1.2. Engcobo (Origin), Cape Town CBD (City of Cape Town) (Destination) ecbrcchd240(31005D4209SS10047012)From Ngcobo taxi rank join R61 to Umthatha via Mqanduli, join N2 to Idutywa, Butterworth, East London, King Williams'town, Grahamstown, Port Elizabeth, Cape Town and return.
- 7.1.1.3. Engcobo (Origin), JOHANNESBURG PARK CITY MAIN TAXI RANK (Destination) ecbrcchd2442(31005D1001S010200559)From Engcobo via Elliot, Barkly East, Lady Grey, Sterkspruit, Zastron, Wepener, Hobhouse, Tweespruit, Verkeerdevlei, join N1 via Lady Brand, Clocolan, Wellington, Senekal, Heilbron, Sasolburg, Vereeniging, Natalspruit, Germiston, Voslorus, Daveyton, Witbank or via Indwe, Dordrecht, Jamestown, Aliwal North, Rouxville, Smithfield, Redersburg, Bloemfontein, join N1 via Wynburg, Ventersburg, Kroonstad, Pretoria, Polokwane, or via Brandfort, Theunissen, Welkom, Virginia, Orkney, Klerksdorp, Ventersdorp, Rustenburg, Northern, Thabazimbi, Liphalele, or via Parys, Fochville Carletonville to Johannesburg and return either way
- 7.1.1.4. Engcobo (Origin), Cape Town Taxi Rank(Cape Town) (Destination) ecbrcchd2441(31005D4000WB10200558)From Engcobo Taxi Rank via Tsomo, Cofimvaba, Queenstown, take R61 via Tarkastad, Cradock join Graaff-Reinet, Aberdeen, Bloemfontein, Leeu-Gamka, Laingsburg, Toiseriver, Worcester, Paarl take N6 via Cathcart, Stutterheim, King William's Town, East London, Port Alfred, Alexandria, or join R67 via Whittlesea, Fort Beaufort, Grahamstown, join N2 via Port Elizabeth, Humansdorp, Plettenberg bay, Knysna, Wilderness, George, Mosselbay, Riversdale, Heideberg, Swellendam via Montagu or join R72 via Durbanville, Bellville, Milnerton, Kraaifontein, Kuilsriver, Stellenbosch join N2 via Caledon, Campsbay, Grabouw, Somerset west, Strand or join R397 via Molteno, Burgersdorp, Bethuli, Steynsberg, Middleburg or join N9 via Willowmore, Uniondale join N12 via Oudtshoorn, join R62 via Ladysmith, via Ceres, Wellington, Boland area, Khayelitsha, Nyanga, Phillipi, Langa to Cape Town and return either way.

- 7.1.1.5. Engcobo (Origin), Durban Taxi Rank (Destination) ecbrcchd2440(31005D20018410200557)From Engcobo Taxi Rang towards Mqanduli via Idutywa, Port St Johns, Lusikisiki, Flagstaff, Bizana, Port Edward or via Bulwa, Underberg, Bethlehem, Villiers, Standerton or towards Umtata via Tsolo Qumbu, Mount Frere, Mount Ayliff, Kokstad, Umzimkulu, Ixopo, Pietermaritzburg or via Portshepston to Durban and return either way.
- 7.1.1.6. Engcobo (Origin), Pretoria (Destination) ecbrcchd242(31005D1100HM10047014)From Ngcobo taxi rank join N1 to Bloemfontein, Germiston, Johannesburg, Pretoria and return.
- 7.1.1.7. Engcobo (Origin), Paarl (Destination) ecbrcchd239(31005D4100GH10047011)From Ngcobo taxi rank join R61 to Tsomo, Cofimvaba, Queenstown, Tarkatad, Cradock, Graafreinet, Arbedeen, Beaufort West, Lynsburg, Toiseriver, Wocester, Paarl and return
- 7.1.1.8. Engcobo (Origin), Bizana (Destination) ecbrcchd241(31005D31001F10047013)From Ngcobo taxi rank join R61 to Umthatha Lebode, Nggeleni, Port St Johns, Flagstaff, Bizana and return
- 7.1.1.9. Engcobo (Origin), Welkom (Via Point 1), Rustenburg (Via Point 2), Klerksdorp (Destination) ecbrcchd244(31005D61009S10047016)From Ngcobo taxi rank join R30 to Welkom, Rusternburg, Klerksdorp and return on the same route
- 7.1.1.1 Engcobo (Origin), Pietermaritzburg (PMB/Msunduzi) (Destination) ecbrcchd243(31005D22068T10047015)From Ngcobo taxi rank join R61 to Umthatha join N2 to Umzimkhulu join R56 to Matatiele, Mt'Fletcher, Ixhopo, Richmond, Pietermaritzburg and return

1) AOECCHLB11309 2) NYAKOMBI,DANIEL KHONTSIWE

5010205468089

5365 Ntabethemba Taxi Association 5) 1 x 15 (Seating)

4) not available New OL

6)

Gazette Number: CHRIS HANI (20 Oct 2015)

3) P.O. BOX 105, NTABETHEMBA, NTABATHEMBA,

- 7.1.) Proposed List of Routes
- 7.1.1.) Minibus taxi-type service
- 7.1.1.1. Ntabethemba (Origin), Thabazimbi (Destination) ecbrcchd1010(3001DV5100KO10207962)From Thornhill taxi rank along R61 to Queenstown along N6 to Aliwal North, join N1 to Bloemfontein join R30 to Welkom, Klerksdorp, Rustenberg, join R570 to Thabazimbi and return on the same route.
- 7.1.1.2. Ntabethemba (Origin), East London Taxi Rank (Destination) ecbrcchcd1011(3001DV30012M10207967)From Thornhill taxi rank along R61 to Queenstown join N6 to Cathcart, Stutterheim to East London or Join R346 to Kingwilliamstown, to EastLondon and return on the same route
- 7.1.1.3. Ntabethemba (Origin), Kimberley Taxi Rank (Destination) ecbrcchd1012(3001DV90011V10207970)From Thornhill taxi rank along R61 to Queenstown join R6 to Aliwal North, Bloemfontein join r64 to Boshof, Kimberly and return on the same route
- 7.1.1.4. Ntabethemba (Origin), Durban Taxi Rank (Destination) ecbrcchd1013(3001DV20018410207971)From Thornhill taxi rank along R61 to Queenstown, Engcobo, Umtata, join N2 to Qumbu, Kokstad, Portshepstone, to Durban or Queenstown join R396 or join R3923 via Ladyfrere to Maclear, join R56 to Matatiele, Kokstad join N2 to Durban and return on the same route
- 7.1.1.5. Ntabethemba (Origin), Port Alfred (Destination) ecbrcchd1014(3001DV3100HC10207973)From Thornhill taxi rank along R61 tp Queenstown join N6 to Stutterhem, East London join R75 to Port Alfred, and return on the same route.
- 7.1.1.6. Ntabethemba (Origin), Bloemfontein (Destination) ecbrcchd1015(3001DV71001G10207974)From Thornhill taxi rank join R61 to Queenstown along N6 to Jamestown ,Aliwal North, Smithfield,Redderburg to Bloemfontein and return on the same route.
- 7.1.1.7. Ntabethemba (Origin), MESSINA TAXI RANK (Destination) ecbrcchd1016(3001DV5001CQ10207975)From Thornhill taxi rank along R61 to Queenstown along N6 to Aliwal North, join N1 bypass Bloemfontein join R30 to Klerksdorp. Join N12 to Carltonville, join N1 to Johannesburg to Pretoria, Pietersburg to Messina or join R103 to Warden, join R546 to Standerton, join R547 to Witbank, join N4 to Pretoria join N1 to Messina and return on the same route.
- 7.1.1.8. Thornhill (Tsolwana Rural) (Origin), Thornhill (Tsolwana Rural) (Destination) ecbrcchd098(3200IJ3200IJ00046087)From the 11-interlinked villages within Ntabathemba, along unmarked gravel roads to Thornhill Rank and return.
- 7.1.1.9. Thornhill (Tsolwana Rural) (Origin), Johannesburg Other (Johannesburg South) (Destination) ecbrcchd106(3200IJ12059J10046117)From authorized Thornhill Rank, along R61 to Queenstown, along N6 via Aliwal North, join N1 bypassing Bloemfontein via Kroonstad and Vanderbijlpark to authorized Johannesburg Rank and return.

- 7.1.1.1 Thornhill (Tsolwana Rural) (Origin), Johannesburg Other (Johannesburg South) (Destination) ecbrcchd107(3200IJ12059J10046118)From authorized Thornhill Rank, along R61 to Queenstown, along N6 via Aliwal North to Rouxville, along R26 via Wepener, Bethlehem, Frankfort, Vanderbijlpark and Vereeniging to authorized Johannesburg Rank and return.
- 7.1.1.1 Thornhill (Tsolwana Rural) (Origin), Queenstown (Destination) ecbrcchd099(3200IJ3100HT10046108)From the 11-interlinked villages within Ntabathemba to Thornhill Rank, along R61 to authorized Queenstown Rank and return.
- 7.1.1.1 Thornhill (Tsolwana Rural) (Origin), Queenstown (Destination) ecbrcchd100(3200IJ3100HT10046109)From Thornhill Rank, along R61 to authorized Queenstown Rank and return.
- 7.1.1.1 Thornhill (Tsolwana Rural) (Origin), Port Elizabeth (Destination) ecbrcchd101(3200IJ3100NP10046110)From authorized Thornhill Rank, along R61 to R67, along R67 via Whittlesea and Fort Beaufort, join N2 via Grahamstown to authorized Port Elizabeth Rank and return.
- 7.1.1.1 Thornhill (Tsolwana Rural) (Origin), Ceres (Destination) ecbrcchd102(3200IJ41003010046112)From authorized Thornhill Rank, along R61 via Cradock, join N9 to Aberdeen, along R61 to Beaufort West, along N1 via Laingsburg and Touwsriver, join R46 to authorized Ceres Rank and return.
- 7.1.1.1 Thornhill (Tsolwana Rural) (Origin), Cape Town CBD (City of Cape Town) (Destination) ecbrcchd103(3200IJ4209SS10046113)From authorized Thornhill Rank, along R61 via Cradock, join N9 to Aberdeen, along R61 to Beaufort West, along N1 via Laingsburg and Paarl, join R300, join N2 to authorized Cape Town Rank and return.
- 7.1.1.1 Thornhill (Tsolwana Rural) (Origin), Sterkspruit AA (Senqu Rural) (Destination) ecbrcchd104(3200IJ3202M910046114)From authorized Thornhill Rank, along R61 to Queenstown, along N6 via Jamestown to Aliwal North, along R58, along R392 via Herschel to authorized Sterkspruit Rank and return.
- 7.1.1.1 Thornhill (Tsolwana Rural) (Origin), Germiston (Destination) ecbrcchd105(3200IJ11006610046116)From authorized Thornhill Rank, along R61 to Queenstown, along N6 via Aliwal North to Rouxville, along R26 via Wepener, Bethlehem, Frankfort, Vanderbijlpark, Vereeniging and Alberton to authorized Germiston Rank and return.

1) AOECCHLB11317 2) XE Mazwayi 5207195307083

3) P.O.BOX 80 Sada, Whittlesea, Whittlesea, 5360 HEWU TAXI ASSOCIATION

4) not available New OL

5) 1 x 13 (Seating)

6)

Gazette Number: CHRIS HANI (20 Oct 2015)

- 7.1.) Proposed List of Routes
- 7.1.1.) Minibus taxi-type service
- 7.1.1.1. Whittlesea (Hewu) (Origin), Rustenburg Taxi Rank(Rustenburg) (Destination) ecbrcchd0011(3001DS6000YJ10190050)From Whittlesea taxi rank to Rustenburg taking R67 towards Queenstown, via Queenstion along N6 towards Jamestown, via Jamestown, Alwal North, Rouxville, along R28 towards Wepenaar, via Wepenaar, Houbhouse, Ladybrandt, Ficksburg, Clocolan, Bethelehem, Waden, Frede, Standerton, Bethalie, Emerlo, Caroline, Nelspruit, Middleberg, Secunda, Witbank, Polokwana or along N6 via Smithfield, Reddersburg, Bloemfontein, join N1 towards Kroonstad via Brandford, Theunesson, Virginia, Welkom, Bothaville, Oddendaalsrust, Klerksdorp, Johannesburg, Pretoria, Orkney, Ventersdorp, Debby to Rustenburg and return either way on the same routes
- 7.1.1.2. Whittlesea (Hewu) (Origin), Cape Town Taxi Rank(Cape Town) (Destination) ecbrcchd0012(3001DS4000WB10190052)From Whittlesea to Cape Town along R67 via Queenstown, Sterkstroom, Molteno, Burgesdorp, Venterstad, Colesburg, Middleburg Cape, or along R61 via Tarkastad, Cradock, Graaf-Reinet, Aberdeen, Willowmore, George, Oudtshoorn, Uniondale, Mosselbay, Riversdale, Stellenbosch, Strand or Beaufort West, Wocerster, Robertson, Paarl, Belville, Khayelitsha, Phillipi, Nyanga, Langa to Cape Town and return either way on the same routes
- 7.1.1.3. Whittlesea (Hewu) (Origin), Durban Taxi Rank (Destination) ecbrcchd0021(3001DS20018410201389)From Whittlesea Taxi Rank join R66 via Queenstown, join R392 via Dordrecht, Maclear, Tsolo, join R61 via Cofimvaba, Engcobo, Umtata, Tsomo, Ngqamakwe, Ndabakazi, join N2 via Butterworth, Idutywa, Tsolo, Qumbu, Mount Frere, Mount Ayliff, Kokstad, join R56 via Umzimkhulu, Harding, Port Shepstone, Umzinto, Ixopo, Amanzimtoti, Isipingo, Umlazi, via Richmnond, Pietermaritzburg to Durban and return either way on the same route.
- 7.1.1.4. Whittlesea/Sada (Origin), Cape Town CBD (City of Cape Town) (Destination) ecbrcchd018(3100MO4209SS10045996)From authorized Whittlesea Rank, along R67 via Fort Beaufort, join N2 via Grahamstown, Port Elizabeth, Mosselbay and Somerset West to authorized Cape Town Rank and return.
- 7.1.1.5. Whittlesea/Sada (Origin), Mosselbay (Destination) ecbrcchd017(3100MO4100EE10045995)From authorized Whittlesea Rank, along R67 via Fort Beaufort, join N2 via Grahamstown, Port Elizabeth and George to authorized Mosselbay Rank and return.

- 7.1.1.6. Whittlesea (Hewu) (Origin), MESSINA TAXI RANK (Destination) ecbrcchd0022(3001DS5001CQ10201391)From Whittlesea Taxi Rank join R67 via Queenstown, join N6 via Jamestown, Aliwal North, Rouxville, Smithfield, Reddersburg, Bloemfontein, join N1 via Ventersburg, Kroonstad, or join R26 via Zastron, Wepener, join R702 via Dewetsdorp, or via Bramfort, Theunissen, join R30 via Virginia, Welkom, Odendaalsrus, Bothaville, Orkney, Stifontein, Klerksdorp, Ventersdorp, Rustenburg, or via Potchefstroom, Sasolburg, Sebokeng, Vanderbylpark, Lichtenburg, Swartruggens, or take R26 via Hobhouse, Ladybrand, Fickburg, Foriesburg, Bethlehem, Harrismith, Vrede, Standerton, Ermelo, take N17 via Batplas, Barberton, Bethal, Secunda, join R35 via Middelburg, Nelspruit, or join R26 via Hobhouse, Tweespruit, join R707 via Senekal, Petrustein, Helbron, Vereeniging, Meyerton, Alberton, Germiston, Boksburg, Benoni, Brakpan, Springs, Kempton Park, Tembisa, Sandton, Randburg, Krugersdorp, Roodepoort, Randfontein, Johannesburg, Soweto, Westonaria, Carletonville, Rustenburg, Marikana, Britz, Garankuwa, Mabopane, Themba, Wambath, Modimolle, Polokwane, to Musina and return either way on the same route.
- 7.1.1.7. Whittlesea (Hewu) (Origin), Cape Town Taxi Rank(Cape Town) (Destination) ecbrcchd0023(3001DS4000WB10201392)From Whittlesea Taxi Rank via Queenstown join R61 via Tarkastad, Cradock, join N9 via Graaff-Reinet, Aberdeen, turn right and join R61 via Beaufort West, join N1 via Laingsburg, Worcester, Wellington, Paarl, Durbanville, Milnerton, Kraaifontein, Kuilsriver, Stellenbosch, or via Fort Beaufort, Grahamstown, join N2 via Port Elizabeth, Humansdorp, Plettenbergbay, Knysna, Wilderness, George, Mosselbay, Riversdale, Heidelberg, Swellendam, join R318 via Montagu, Robertson, Ashton, Villersdorp, Caledon, join N2 via Cansbaai, Hermanus, Grabouw, Somerset West, Strand, Ceres, Wellington, Boland Areas, Khayelitsha, Nyanga, Phillipi, Langa, or join R397 via Molteno, Burgersdorp, Bethuli, join N1 via Richmond, Middleburg, join N10 via Hannover, join N1 via Richmond, De Aar, Beaufort West to Cape Town and return either way on the same route.
- 7.1.1.8. Whittlesea/Sada (Origin), Port Elizabeth (Destination) ecbrcchd016(3100MO3100NP10045994)From authorized Whittlesea Rank, along R67 via Fort Beaufort, join N2 via Grahamstown to authorized Port Elizabeth Rank and return.
- 7.1.1.9. Whittlesea/Sada (Origin), Johannesburg Other (Johannesburg South) (Destination) ecbrcchd015(3100MO12059J10045993)From authorized Whittlesea Rank, along R67, join R61 to Queenstown, along N6 via Aliwal North and Smithfield, join the N1 and bypass Bloemfontein, along N1 via Kroonstad and the Kroonval Toll Gate to authorized Johannesburg Rank and return.
- 7.1.1.1 Whittlesea/Sada (Origin), King Williams Town (Destination) ecbrcchd014(3100MO31009P10045992)From authorized Whittlesea Rank, along R67 to Fort Beaufort, along R63 via Alice to authorized King Williams Town Rank and return.
- Whittlesea/Sada (Origin), King Williams Town (Destination) ecbrcchd013(3100MO31009P10045991)From authorized Whittlesea Rank, along R67, join R345 to Cathcart, along N6 to Stutterheim, along R346 to authorized King Williams Town Rank and return.
- 7.1.1.1 Whittlesea/Sada (Origin), Cape Town CBD (City of Cape Town) (Destination) ecbrcchd019(3100MO4209SS10045997)From authorized Whittlesea Rank, along R67, join R61, along R61 via Cradock, join N9 to Aberdeen, along R61 to Beaufort West, along N1 via Laingsburg and Paarl to authorized Cape Town Rank and return.
- 7.1.1.1 Whittlesea/Sada (Origin), Queenstown (Destination) ecbrcchd012(3100MO3100HT00045990)From authorized Whittlesea Rank, along R67, join R61 to authorized Queenstown Rank and return.
- Whittlesea/Sada (Origin), Whittlesea/Sada (Destination) ecbrcchd011(3100MO3100MO00045989)From authorized Whittlesea Rank, along R67 to Lambo, McBride, Mkula, Kamastone, Didimana, Gonshini, Sada, Dyamala, Engojimi, Enbekweni, Qxton, Yonda, Zweledinga, Hakney, Muswa, Echibini and Eardley and return.

1) AOECCHLB11325 2) Concerd Sandile 7306106368081

3) P.O. Box 4, Engcobo, Engcobo, 5050 United Engcobo Taxi Association

4) not available New OL

5) 1 x 21 (Seating)

6)

Gazette Number: CHRIS HANI (20 Oct 2015)

- 7.1.) Proposed List of Routes
- 7.1.1.) Minibus taxi-type service
- 7.1.1.1. Engcobo (Origin), Welkom (Via Point 1), Rustenburg (Via Point 2), Klerksdorp (Destination) ecbrcchd244(31005D61009S10047016)From Ngcobo taxi rank join R30 to Welkom, Rusternburg, Klerksdorp and return on the same route
- 7.1.1.2. Engcobo (Origin), Pietermaritzburg (PMB/Msunduzi) (Destination) ecbrcchd243(31005D22068T10047015)From Ngcobo taxi rank join R61 to Umthatha join N2 to Umzimkhulu join R56 to Matatiele, Mt'Fletcher, Ixhopo, Richmond, Pietermaritzburg and return
- 7.1.1.3. Engcobo (Origin), Bizana (Destination) ecbrcchd241(31005D31001F10047013)From Ngcobo taxi rank join R61 to Umthatha Lebode, Ngqeleni, Port St Johns, Flagstaff, Bizana and return

- 7.1.1.4. Engcobo (Origin), Pretoria (Destination) ecbrcchd242(31005D1100HM10047014)From Ngcobo taxi rank join N1 to Bloemfontein, Germiston, Johannesburg, Pretoria and return.
- 7.1.1.5. Engcobo (Origin), Durban Taxi Rank (Destination) ecbrcchd2440(31005D20018410200557)From Engcobo Taxi Rang towards Mqanduli via Idutywa, Port St Johns, Lusikisiki, Flagstaff, Bizana, Port Edward or via Bulwa, Underberg, Bethlehem, Villiers, Standerton or towards Umtata via Tsolo Qumbu, Mount Frere, Mount Ayliff, Kokstad, Umzimkulu, Ixopo, Pietermaritzburg or via Portshepston to Durban and return either way.
- 7.1.1.6. Engcobo (Origin), Cape Town Taxi Rank(Cape Town) (Destination) ecbrcchd2441(31005D4000WB10200558)From Engcobo Taxi Rank via Tsomo, Cofimvaba, Queenstown, take R61 via Tarkastad, Cradock join Graaff-Reinet, Aberdeen, Bloemfontein, Leeu-Gamka, Laingsburg, Toiseriver, Worcester, Paarl take N6 via Cathcart, Stutterheim, King William's Town, East London, Port Alfred, Alexandria, or join R67 via Whittlesea, Fort Beaufort, Grahamstown, join N2 via Port Elizabeth, Humansdorp, Plettenberg bay, Knysna, Wilderness, George, Mosselbay, Riversdale, Heideberg, Swellendam via Montagu or join R72 via Durbanville, Bellville, Milnerton, Kraaifontein, Kuilsriver, Stellenbosch join N2 via Caledon, Campsbay, Grabouw, Somerset west, Strand or join R397 via Molteno, Burgersdorp, Bethuli, Steynsberg, Middleburg or join N9 via Willowmore, Uniondale join N12 via Oudtshoorn, join R62 via Ladysmith, via Ceres, Wellington, Boland area, Khayelitsha, Nyanga, Phillipi, Langa to Cape Town and return either way.
- 7.1.1.7. Engcobo (Origin), Paarl (Destination) ecbrcchd239(31005D4100GH10047011)From Ngcobo taxi rank join R61 to Tsomo, Cofimvaba, Queenstown, Tarkatad, Cradock, Graafreinet, Arbedeen, Beaufort West, Lynsburg, Toiseriver, Wocester, Paarl and return
- 7.1.1.8. Engcobo (Origin), JOHANNESBURG PARK CITY MAIN TAXI RANK (Destination) ecbrcchd2442(31005D1001S010200559)From Engcobo via Elliot, Barkly East, Lady Grey, Sterkspruit, Zastron, Wepener, Hobhouse, Tweespruit, Verkeerdevlei, join N1 via Lady Brand, Clocolan, Wellington, Senekal, Heilbron, Sasolburg, Vereeniging, Natalspruit, Germiston, Voslorus, Daveyton, Witbank or via Indwe, Dordrecht, Jamestown, Aliwal North, Rouxville, Smithfield, Redersburg, Bloemfontein, join N1 via Wynburg, Ventersburg, Kroonstad, Pretoria, Polokwane, or via Brandfort, Theunissen, Welkom, Virginia, Orkney, Klerksdorp, Ventersdorp, Rustenburg, Northern, Thabazimbi, Liphalele, or via Parys, Fochville Carletonville to Johannesburg and return either way
- 7.1.1.9. Engcobo (Origin), Cape Town CBD (City of Cape Town) (Destination) ecbrcchd240(31005D4209SS10047012)From Ngcobo taxi rank join R61 to Umthatha via Mqanduli, join N2 to Idutywa, Butterworth, East London, King Williams'town, Grahamstown, Port Elizabeth, Cape Town and return.
- 7.1.1.1 Engcobo (Origin), Kokstad (Destination) ecbrcchd238(31005D21009Z10047010)Passengers and their personal effects from Ngcobo join R61 to Umthatha join N2 to Tsolo, Qumbu, Mt'Frere, Mt' Ayliff, Kokstad, Mgababa and return

1) AOECCHLB11335 2) SIMILO NTOYAKHE 6506066216086 3) P.O.BOX 16, ENGCOBO, EASTERN CAPE, 5050 United Engcobo Taxi Association
4) not available New OL 5) 1 x 21 (Seating)

6) Gazette Number: CHRIS HANI (20 Oct 2015)

- 7.1.) Proposed List of Routes
- 7.1.1.) Minibus taxi-type service
- 7.1.1.1. Engcobo (Origin), Kokstad (Destination) ecbrcchd238(31005D21009Z10047010)Passengers and their personal effects from Ngcobo join R61 to Umthatha join N2 to Tsolo, Qumbu, Mt'Frere, Mt' Ayliff, Kokstad, Mgababa and return
- 7.1.1.2. Engcobo (Origin), Paarl (Destination) ecbrcchd239(31005D4100GH10047011)From Ngcobo taxi rank join R61 to Tsomo, Cofimvaba, Queenstown, Tarkatad, Cradock, Graafreinet, Arbedeen, Beaufort West, Lynsburg, Toiseriver, Wocester, Paarl and return
- 7.1.1.3. Engcobo (Origin), Cape Town Taxi Rank(Cape Town) (Destination) ecbrcchd2441(31005D4000WB10200558)From Engcobo Taxi Rank via Tsomo, Cofimvaba, Queenstown, take R61 via Tarkastad, Cradock join Graaff-Reinet, Aberdeen, Bloemfontein, Leeu-Gamka, Laingsburg, Toiseriver, Worcester, Paarl take N6 via Cathcart, Stutterheim, King William's Town, East London, Port Alfred, Alexandria, or join R67 via Whittlesea, Fort Beaufort, Grahamstown, join N2 via Port Elizabeth, Humansdorp, Plettenberg bay, Knysna, Wilderness, George, Mosselbay, Riversdale, Heideberg, Swellendam via Montagu or join R72 via Durbanville, Bellville, Milnerton, Kraaifontein, Kuilsriver, Stellenbosch join N2 via Caledon, Campsbay, Grabouw, Somerset west, Strand or join R397 via Molteno, Burgersdorp, Bethuli, Steynsberg, Middleburg or join N9 via Willowmore, Uniondale join N12 via Oudtshoorn, join R62 via Ladysmith, via Ceres, Wellington, Boland area, Khayelitsha, Nyanga, Phillipi, Langa to Cape Town and return either way.
- 7.1.1.4. Engcobo (Origin), JOHANNESBURG PARK CITY MAIN TAXI RANK (Destination) ecbrcchd2442(31005D1001S010200559)From Engcobo via Elliot, Barkly East, Lady Grey, Sterkspruit, Zastron, Wepener, Hobhouse, Tweespruit, Verkeerdevlei, join N1 via Lady Brand, Clocolan, Wellington, Senekal, Heilbron, Sasolburg, Vereeniging, Natalspruit, Germiston, Voslorus, Daveyton, Witbank or via Indwe, Dordrecht, Jamestown, Aliwal North, Rouxville, Smithfield, Redersburg, Bloemfontein, join N1 via Wynburg, Ventersburg, Kroonstad, Pretoria,

- Polokwane, or via Brandfort, Theunissen, Welkom, Virginia, Orkney, Klerksdorp, Ventersdorp, Rustenburg, Northern, Thabazimbi, Liphalele, or via Parys, Fochville Carletonville to Johannesburg and return either way
- 7.1.1.5. Engcobo (Origin), Cape Town CBD (City of Cape Town) (Destination) ecbrcchd240(31005D4209SS10047012)From Ngcobo taxi rank join R61 to Umthatha via Mqanduli, join N2 to Idutywa, Butterworth, East London, King Williams'town, Grahamstown, Port Elizabeth, Cape Town and return.
- 7.1.1.6. Engcobo (Origin), Bizana (Destination) ecbrcchd241(31005D31001F10047013)From Ngcobo taxi rank join R61 to Umthatha Lebode, Nggeleni, Port St Johns, Flagstaff, Bizana and return
- 7.1.1.7. Engcobo (Origin), Durban Taxi Rank (Destination) ecbrcchd2440(31005D20018410200557)From Engcobo Taxi Rang towards Mqanduli via Idutywa, Port St Johns, Lusikisiki, Flagstaff, Bizana, Port Edward or via Bulwa, Underberg, Bethlehem, Villiers, Standerton or towards Umtata via Tsolo Qumbu, Mount Frere, Mount Ayliff, Kokstad, Umzimkulu, Ixopo, Pietermaritzburg or via Portshepston to Durban and return either way.
- 7.1.1.8. Engcobo (Origin), Pretoria (Destination) ecbrcchd242(31005D1100HM10047014)From Ngcobo taxi rank join N1 to Bloemfontein, Germiston, Johannesburg, Pretoria and return.
- 7.1.1.9. Engcobo (Origin), Pietermaritzburg (PMB/Msunduzi) (Destination) ecbrcchd243(31005D22068T10047015)From Ngcobo taxi rank join R61 to Umthatha join N2 to Umzimkhulu join R56 to Matatiele, Mt'Fletcher, Ixhopo, Richmond, Pietermaritzburg and return
- 7.1.1.1 Engcobo (Origin), Welkom (Via Point 1), Rustenburg (Via Point 2), Klerksdorp (Destination) ecbrcchd244(31005D61009S10047016)From Ngcobo taxi rank join R30 to Welkom, Rusternburg, Klerksdorp and return on the same route

- 1) AOECCHLB109612) MCEBISI RODGER NGALO 6709215727082
- New OL 4) not available
- 6)

3) P.O. BOX 1680. QUEENSTOWN. QUEENSTOWN. 5320 QUEENSTOWN UNCEDO TAXI ASSOCIATION

5) 1 x 13 (Seating)

- 7.1.) Proposed List of Routes
- 7.1.1.) Minibus taxi-type service
- 7.1.1.1. Queenstown (Origin), Queenstown (Destination) ecbrcchd108(3100HT3100HT00046119)From authorized Queenstown Rank, along Victoria Road to Mlungisi and return.
- 7.1.1.2. Queenstown (Origin), Ilinge (Queenstown) (Destination) ecbrcchd109(3100HT320AGM00046120)From authorized Queenstown rank, along N6 to Lessyton, Ezibeleni and Ilinge and return.
- 7.1.1.3. Queenstown (Origin), Thornhill (Tsolwana Rural) (Destination) ecbrcchd110(3100HT3200IJ10046121)From authorized Queenstown Rank, along R61 to Thornhill Rank and return.
- 7.1.1.4. Queenstown (Origin), Whittlesea/Sada (Destination) ecbrcchd111(3100HT3100MO00046122)From authorized Queenstown Rank, along N6, join R67 to authorized Whittlesea Rank and return.
- 7.1.1.5. Queenstown (Origin), Cofimvaba (Destination) ecbrcchd112(3100HT31003910046123)From authorized Queenstown Rank, along N6, join R61 to Cofimvaba Rank and return.
- 7.1.1.6. Queenstown (Origin), Butterworth (Destination) ecbrcchd113(3100HT31002F10046124)From authorized Queenstown Rank, along N6, along R61, join Tsomo Raod via Nqamakwe to Ndabakazi junction, join N2 to authorized Butterworth Rank and return.
- 7.1.1.7. Queenstown (Origin), Tarkastad (Destination) ecbrcchd114(3100HT3100KJ10046125)From authorized Queenstown Rank, along R61 to Tarkastad and return.
- 7.1.1.8. Queenstown (Origin), Cradock (Destination) ecbrcchd115(3100HT31003H10046126)From authorized Queenstown Rank, along R61 via Tarkastad to Cradock and return.
- 7.1.1.9. Queenstown (Origin), King Williams Town (Destination) ecbrcchd116(3100HT31009P10046127)From authorized Queenstown Rank, along N6 to Stutterheim, join R346 to authorized King Williams Town Rank and return.
- Queenstown (Origin), Mdantsane (East London) (Destination) ecbrcchd117(3100HT3204IW10046128)From authorized Queenstown Rank, along N6 to Stutterheim, join R346 to King Williams Town, along N2 to authorized Mdantsane Rank and return.
- 7.1.1.1 Queenstown (Origin), East London (Destination) ecbrcchd118(3100HT31004U10046129)From authorized Queenstown Rank, along N6 via Stutterheim, join Northeast Expressway, along Fitzpatrick Road to authorized East London Rank and
- 7.1.1.1 Queenstown (Origin), Lady Frere (Destination) ecbrcchd119(3100HT3100BC10046130)From authorized Queenstown Rank, along N6, join R396 to authorized Lady Frere Rank and return.
- Queenstown (Origin), Dordrecht (Destination) ecbrcchd120(3100HT31004H10046131)From authorized Queenstown Rank, along R392 to authorized Dordrecht Rank and return.
- Queenstown (Origin), Sterkstroom (Destination) ecbrcchd121(3100HT3100K210046132)From authorized Queenstown Rank, along N6, join R56 to authorized Sterkstroom Rank and return.
- Queenstown (Origin), Steynsburg (Destination) ecbrcchd122(3100HT3100K310046133)From authorized Queenstown Rank, along N6, join R56 via Molteno to authorized Steynsburg Rank and return.
- Queenstown (Origin), Burgersdorp (Destination) ecbrcchd123(3100HT31002C10046134)From authorized Queenstown Rank, along N6, join R56 to Molteno, along R397 to authorized Burgersdorp Rank and return.
- Queenstown (Origin), Port Elizabeth (Destination) ecbrcchd124(3100HT3100NP10046135)From authorized Queenstown Rank, along N6 to R61, along R61 to R67, along R67 via Whittlesea, join N2 via Grahamstown to authorized Port Elizabeth Rank and return.
- 7.1.1.1 Queenstown (Origin), George (Destination) ecbrcchd125(3100HT41006410046136)From authorized Queenstown Rank, along N6 to R61, along R61 to R67, along R67 via Whittlesea, join N2 via Grahamstown, Port Elizabeth and Knysna to authorized George Rank and return.
- 7.1.1.1 Queenstown (Origin), George (Destination) ecbrcchd126(3100HT41006410046137)From authorized Queenstown Rank, along N6, along R61 via Cradock, join N9, along N9 via Graaff Reinet and Uniondale, join N12, along N12 to authorized

George Rank and return.

- 7.1.1.2 Queenstown (Origin), Mosselbay (Destination) ecbrcchd127(3100HT4100EE10046139)From authorized Queenstown Rank, along N6 to R61, along R61 to R67, along R67 via Whittlesea, join N2 via Grahamstown, Port Elizabeth and George to authorized Mosselbay Rank and return.
- 7.1.1.2 Queenstown (Origin), Mosselbay (Destination) ecbrcchd128(3100HT4100EE10046140)From authorized Queenstown Rank, along N6, along R61 via Cradock, join N9, along N9 via Graaff Reinet and Uniondale, join N12, along N12 to George, along N2 to authorized Mosselbay Rank and return.
- 7.1.1.2 Queenstown (Origin), Cape Town CBD (City of Cape Town) (Destination) ecbrcchd129(3100HT4209SS10046141)From authorized Queenstown Rank, along N6, join R61, join R67 via Whittlesea, join N2 via Grahamstown and Somerset West to authorized Cape Town Rank and return.
- 7.1.1.2 Queenstown (Origin), Cape Town CBD (City of Cape Town) (Destination) ecbrcchd130(3100HT4209SS10046142)From authorized Queenstown Rank, along N6, join R61 via Cradock, join N9 via Graaff-Reinet and Uniondale, join N12 to Geoge, along N2 via Mossel Bay and Somerset West to authorized Cape Town Rank and return.
- 7.1.1.2 Queenstown (Origin), Cape Town CBD (City of Cape Town) (Destination) ecbrcchd131(3100HT4209SS10046143)From authorized Queenstown Rank, along N6, join R61 via Cradock, join N9 to Aberdeen, along R61 to Beaufort West, along N1 via Laingsburg and Paarl to authorized Cape Town Rank and return.
- 7.1.1.2 Queenstown (Origin), Sterkspruit (Destination) ecbrcchd132(3100HT3100K110046144)From authorized Queenstown Rank, along N6 via Jamestown to Aliwal North, along R58, along R392 via Herschel to authorized Sterkspruit Rank and return.
- 7.1.1.2 Queenstown (Origin), Welkom (Destination) ecbrcchd133(3100HT7100MF10046145)From authorized Queenstown Rank, along N6 via Aliwal North to Bloemfontein, along R30 via Theunissen to authorized Welkom Rank and return.
- 7.1.1.2 Queenstown (Origin), Johannesburg Other (Johannesburg South) (Destination) ecbrcchd134(3100HT12059J10046147)From authorized Queenstown Rank, along N6 via Aliwal North and Smithfield, join the N1 and bypass Bloemfontein, along N1 via Kroonstad and the Kroonval Toll Gate to authorized Johannesburg Rank and return.
- 7.1.1.2 Queenstown (Origin), Johannesburg Other (Johannesburg South) (Destination) ecbrcchd135(3100HT12059J10046148)From authorized Queenstown Rank, along N6 via Aliwal North to Bloemfontein, along R30 via Theunissen and Orkney to Klerksdorp, along N12 via Potchefstroom to authorized Johannesburg Rank and return.
- 7.1.1.2 Queenstown (Origin), Umtata (Destination) ecbrcchd136(3100HT3100LI10046149)From authorized Queenstown Rank, along N6, along R61, join Tsomo Raod via Nqamakwe to Ndabakazi junction, join N2, join Tsomo Raod via Nqamakwe to Ndabakazi junction, join N2 via Butterworth to authorized Umtata Rank and return.
- 7.1.1.3 Queenstown (Origin), Umtata (Destination) ecbrcchd137(3100HT3100LI10046150)From authorized Queenstown Rank, along N6, along R61 via Cofimvaba and Engcobo to authorized Umtata Rank and return.
- 7.1.1.3 Queenstown (Origin), Durban CBD (Durban Metro) (Destination) ecbrcchd138(3100HT2206LS10046151)From authorized Queenstown Rank, along N6, along R61 via Cofimvaba to Umtata, along N2 via Qumbu and Mount Frere, bypassing Kokstad, along R56 via Umzimkulu and Pietermaritzburg, along N3 to authorized Durban Rank and return.

1) AOECCHLB10972 2) NJ LAKEYI 5508285353089

3

 152, MASAKHE NEW LOCATION, STERKSTROOM, 5425 STERKSTROOM UMANYANO TAXI ASSOCIATION

4) not available New OL

5) 1 x 13 (Seating)

6)

- 7.1.) Proposed List of Routes
- 7.1.1.) Minibus taxi-type service
- 7.1.1.1. Sterkstroom (Origin), Durban Metro (Destination) ecbrcchd162(3100K221004R10046176)From authorized Sterkstroom Rank, along R397, join N6 to Queenstown, along R61 via Engcobo to Umtata, along R56 via Umzimkhulu to Pietermaritzburg, along N3 to authorized Durban Rank and return.
- 7.1.1.2. Sterkstroom (Origin), Matatiele (Destination) ecbrcchd161(3100K22100D510046175)From authorized Sterkstroom Rank, along R397, join R56 via Dordrecht and Elliot, join R396 via Maclear and Tsolo, join N2 via Mount Frere, join R56 via Kokstad to authorized Matatiele Rank and return.

- 7.1.1.3. Sterkstroom (Origin), Matatiele (Destination) ecbrcchd160(3100K22100D510046174)From authorized Sterkstroom Rank, along R397, join R56 via Dordrecht and Elliot to authorized Matatiele Rank and return.
- 7.1.1.4. Sterkstroom (Origin), Umtata (Destination) ecbrcchd159(3100K23100LI10046173)From authorized Sterkstroom Rank, along R397, join N6 via Queenstown, join R61 via Engcobo to authorized Umtata Rank and return.
- 7.1.1.5. Sterkstroom (Origin), Pretoria (Destination) ecbrcchd158(3100K21100HM10046172)From authorized Sterkstroom Rank, along R397, along N6, join N1 and bypass Bloemfontein, along N1 via Johannesburg to authorized Pretoria Rank and return.
- 7.1.1.6. Sterkstroom (Origin), Johannesburg Other (Johannesburg South) (Destination) ecbrcchd157(3100K212059J10046170)From authorized Sterkstroom Rank, along R344, join N6 via Aliwal North and Smithfield, join the N1 and bypass Bloemfontein, along N1 via Kroonstad to authorized Johannesburg Rank and return.
- 7.1.1.7. Sterkstroom (Origin), Rustenburg (Destination) ecbrcchd156(3100K26100IN10046169)From authorized Sterkstroom Rank, along R397, join N6 via Jamestown and Rouxville to Bloemfontein, along R30 via Welkom and Klerksdorp and Ventersdorp to authorized Rustenburg Rank and return.
- 7.1.1.8. Sterkstroom (Origin), Welkom (Destination) ecbrcchd155(3100K27100MF10046168)From authorized Sterkstroom Rank, along R397, join N6 via Jamestown and Rouxvile to Bloemfontein, along R30 via Virginia to authorized Welkom Rank and return.
- 7.1.1.9. Sterkstroom (Origin), Saldanha (West Coast Peninsula) (Destination) ecbrcchd154(3100K24200IP10046167)From authorized Sterkstroom Rank, along R397, join R56 via Steynsburg to N9, along N9 via Graaff-Reinet to Aberdeen, along R61 to Beaufort West, along N1 to Paarl, join R44 via Wellington, along R46 and R45 via Malmesbury, join R27 to authorized Saldanha Bay Rank and return.
- 7.1.1.1 Sterkstroom (Origin), Cape Town CBD (City of Cape Town) (Destination) ecbrcchd153(3100K24209SS10046166)From authorized Sterkstroom Rank, along R397, join R56 via Steynsburg, join N9 to Aberdeen, along R61 to Beaufort West, along N1 to Paarl, join R300 to authorized Cape Town Rank and return.
- 7.1.1.1 Sterkstroom (Origin), Cape Town CBD (City of Cape Town) (Destination) ecbrcchd152(3100K24209SS10046165)From authorized Sterkstroom Rank, along R397, join N6 to Queenstown, along R61, along R67 via Whittlesea, along N2 via Grahamstown and Somerset West to authorized Cape Town Rank and return.
- 7.1.1.1 Sterkstroom (Origin), Mosselbay (Destination) ecbrcchd151(3100K24100EE10046164)From authorized Sterkstroom Rank, along R397, join N6 to Queenstown, along R61, join R67 via Fort Beaufort to N2, along N2 via Port Elizabeth and Knysna, join R328 to authorized Mossel Bay Rank and return.
- 7.1.1.1 Sterkstroom (Origin), George (Destination) ecbrcchd150(3100K241006410046163)From authorized Sterkstroom Rank, along R397, join N6 to Queenstown, along R61, join R67 via Fort Beaufort to N2, along N2 via Port Elizabeth and Knysna to authorized George Rank and return.
- 7.1.1.1 Sterkstroom (Origin), Plettenberg Bay (Greater Plettenberg Bay) (Destination) ecbrcchd149(3100K24200C010046162)From authorized Sterkstroom Rank, along R397, join N6 to Queenstown, along R61, join R67 via Fort Beaufort, join N2 via Port Elizabeth, join R340 to authorized Plettenberg Bay Rank and return.
- 7.1.1.1 Sterkstroom (Origin), Port Elizabeth (Destination) ecbrcchd148(3100K23100NP10046161)From authorized Sterkstroom Rank, along R397, join N6 to Queenstown, along R61, along R67 via Whittlesea, along N2 via Grahamstown to authorized Port Elizabeth Rank and return.
- 7.1.1.1 Sterkstroom (Origin), East London (Destination) ecbrcchd147(3100K231004U10046160)From authorized Sterkstroom Rank, along R397, join N6 to Queenstown, along R61, along R67 to Fort Beaufort, along R63 to King Williams Town, join N2 to authorized East London Rank and return.
- 7.1.1.1 Sterkstroom (Origin), East London (Destination) ecbrcchd146(3100K231004U10046159)From authorized Sterkstroom Rank, along R397, join N6 via Stutterheim to North East Expressway, Beacon Bay, along Fitzpatrick Road to authorized East London Rank and return.
- 7.1.1.1 Sterkstroom (Origin), Mdantsane (East London) (Destination) ecbrcchd145(3100K23204IW10046158)From authorized Sterkstroom Rank, along R397, join N6 to Stutterheim, along R346 to King Williams Town Rank, along N2 to Fort Jackson turn-off, along Mdantsane Access Road to authorized Mdantsane Rank and return.
- 7.1.1.1 Sterkstroom (Origin), Sterkspruit (Destination) ecbrcchd144(3100K23100K110046157)From Sterkstroom Rank, along John Vorster Drive, along R397, join N6 to Aliwal North, along R58, join R392 to authorized Sterkspruit Rank and return.
- 7.1.1.2 Sterkstroom (Origin), King Williams Town (Destination) ecbrcchd143(3100K231009P10046156)From authorized Sterkstroom Rank, along R397, join N6 to Stutterheim, along R346 to authorized King Williams Town Rank and return.

- 7.1.1.2 Sterkstroom (Origin), Whittlesea/Sada (Destination) ecbrcchd142(3100K23100MO10046155)From Sterkstroom Rank, along John Vorster Drive, along R397, join N6 to Queenstown, along R61, join R67 to Whittlesea Rank and return.
- 7.1.1.2 Sterkstroom (Origin), Queenstown (Destination) ecbrcchd141(3100K23100HT10046154)From Sterkstroom Rank, along John Vorster Drive, along R397, join N6 to authorized Queenstown Rank and return.
- 7.1.1.2 Sterkstroom (Origin), Sterkstroom (Destination) ecbrcchd140(3100K23100K200046153)From Sterkstroom Rank to Old Location, New Location and Hofmansville and return.
- 7.1.1.2 Sterkstroom (Origin), Sterkstroom (Destination) ecbrcchd139(3100K23100K200046152)From Sterkstroom Rank to any point within Sterkstroom and return.

1) AOECCHLB10992 2) MANDLA FRANS TYHULU

6 7707275646084

4) not available New OL

6)

3) P.O. BOX 803, QUEENSTOWN, QUEENSTOWN, 5320 QUEENSTOWN UNCEDO TAXI ASSOCIATION

5) 1 x 15 (Seating)

- 7.1.) Proposed List of Routes
- 7.1.1.) Minibus taxi-type service
- 7.1.1.1. Queenstown (Origin), Umtata (Destination) ecbrcchd137(3100HT3100LI10046150)From authorized Queenstown Rank, along N6, along R61 via Cofimvaba and Engcobo to authorized Umtata Rank and return.
- 7.1.1.2. Queenstown (Origin), Durban CBD (Durban Metro) (Destination) ecbrcchd138(3100HT2206LS10046151)From authorized Queenstown Rank, along N6, along R61 via Cofimvaba to Umtata, along N2 via Qumbu and Mount Frere, bypassing Kokstad, along R56 via Umzimkulu and Pietermaritzburg, along N3 to authorized Durban Rank and return.
- 7.1.1.3. Queenstown (Origin), Johannesburg Other (Johannesburg South) (Destination) ecbrcchd135(3100HT12059J10046148)From authorized Queenstown Rank, along N6 via Aliwal North to Bloemfontein, along R30 via Theunissen and Orkney to Klerksdorp, along N12 via Potchefstroom to authorized Johannesburg Rank and return.
- 7.1.1.4. Queenstown (Origin), Umtata (Destination) ecbrcchd136(3100HT3100LI10046149)From authorized Queenstown Rank, along N6, along R61, join Tsomo Raod via Nqamakwe to Ndabakazi junction, join N2, join Tsomo Raod via Nqamakwe to Ndabakazi junction, join N2 via Butterworth to authorized Umtata Rank and return.
- 7.1.1.5. Queenstown (Origin), Welkom (Destination) ecbrcchd133(3100HT7100MF10046145)From authorized Queenstown Rank, along N6 via Aliwal North to Bloemfontein, along R30 via Theunissen to authorized Welkom Rank and return.
- 7.1.1.6. Queenstown (Origin), Johannesburg Other (Johannesburg South) (Destination) ecbrcchd134(3100HT12059J10046147)From authorized Queenstown Rank, along N6 via Aliwal North and Smithfield, join the N1 and bypass Bloemfontein, along N1 via Kroonstad and the Kroonval Toll Gate to authorized Johannesburg Rank and return.
- 7.1.1.7. Queenstown (Origin), Cape Town CBD (City of Cape Town) (Destination) ecbrcchd131(3100HT4209SS10046143)From authorized Queenstown Rank, along N6, join R61 via Cradock, join N9 to Aberdeen, along R61 to Beaufort West, along N1 via Laingsburg and Paarl to authorized Cape Town Rank and return.
- 7.1.1.8. Queenstown (Origin), Sterkspruit (Destination) ecbrcchd132(3100HT3100K110046144)From authorized Queenstown Rank, along N6 via Jamestown to Aliwal North, along R58, along R392 via Herschel to authorized Sterkspruit Rank and return.
- 7.1.1.9. Queenstown (Origin), Queenstown (Destination) ecbrcchd108(3100HT3100HT00046119)From authorized Queenstown Rank, along Victoria Road to Mlungisi and return.
- 7.1.1.1 Queenstown (Origin), Ilinge (Queenstown) (Destination) ecbrcchd109(3100HT320AGM00046120)From authorized Queenstown rank, along N6 to Lessyton, Ezibeleni and Ilinge and return.
- 7.1.1.1 Queenstown (Origin), Thornhill (Tsolwana Rural) (Destination) ecbrcchd110(3100HT3200IJ10046121)From authorized Queenstown Rank, along R61 to Thornhill Rank and return.
- 7.1.1.1 Queenstown (Origin), Whittlesea/Sada (Destination) ecbrcchd111(3100HT3100MO00046122)From authorized Queenstown Rank, along N6, join R67 to authorized Whittlesea Rank and return.
- 7.1.1.1 Queenstown (Origin), Cofimvaba (Destination) ecbrcchd112(3100HT31003910046123)From authorized Queenstown Rank, along N6, join R61 to Cofimvaba Rank and return.

615

- 7.1.1.1 Queenstown (Origin), Butterworth (Destination) ecbrcchd113(3100HT31002F10046124)From authorized Queenstown Rank, along N6, along R61, join Tsomo Raod via Nqamakwe to Ndabakazi junction, join N2 to authorized Butterworth Rank and return.
- 7.1.1.1 Queenstown (Origin), Tarkastad (Destination) ecbrcchd114(3100HT3100KJ10046125)From authorized Queenstown Rank, along R61 to Tarkastad and return.
- 7.1.1.1 Queenstown (Origin), Cradock (Destination) ecbrcchd115(3100HT31003H10046126)From authorized Queenstown Rank, along R61 via Tarkastad to Cradock and return.
- 7.1.1.1 Queenstown (Origin), King Williams Town (Destination) ecbrcchd116(3100HT31009P10046127)From authorized Queenstown Rank, along N6 to Stutterheim, join R346 to authorized King Williams Town Rank and return.
- 7.1.1.1 Queenstown (Origin), Mdantsane (East London) (Destination) ecbrcchd117(3100HT3204IW10046128)From authorized Queenstown Rank, along N6 to Stutterheim, join R346 to King Williams Town, along N2 to authorized Mdantsane Rank and return.
- 7.1.1.1 Queenstown (Origin), East London (Destination) ecbrcchd118(3100HT31004U10046129)From authorized Queenstown Rank, along N6 via Stutterheim, join Northeast Expressway, along Fitzpatrick Road to authorized East London Rank and return
- 7.1.1.2 Queenstown (Origin), Lady Frere (Destination) ecbrcchd119(3100HT3100BC10046130)From authorized Queenstown Rank, along N6, join R396 to authorized Lady Frere Rank and return.
- 7.1.1.2 Queenstown (Origin), Dordrecht (Destination) ecbrcchd120(3100HT31004H10046131)From authorized Queenstown Rank, along R392 to authorized Dordrecht Rank and return.
- 7.1.1.2 Queenstown (Origin), Sterkstroom (Destination) ecbrcchd121(3100HT3100K210046132)From authorized Queenstown Rank, along N6, join R56 to authorized Sterkstroom Rank and return.
- 7.1.1.2 Queenstown (Origin), Steynsburg (Destination) ecbrcchd122(3100HT3100K310046133)From authorized Queenstown Rank, along N6, join R56 via Molteno to authorized Steynsburg Rank and return.
- 7.1.1.2 Queenstown (Origin), Burgersdorp (Destination) ecbrcchd123(3100HT31002C10046134)From authorized Queenstown Rank, along N6, join R56 to Molteno, along R397 to authorized Burgersdorp Rank and return.
- 7.1.1.2 Queenstown (Origin), Port Elizabeth (Destination) ecbrcchd124(3100HT3100NP10046135)From authorized Queenstown Rank, along N6 to R61, along R61 to R67, along R67 via Whittlesea, join N2 via Grahamstown to authorized Port Elizabeth Rank and return.
- 7.1.1.2 Queenstown (Origin), George (Destination) ecbrcchd125(3100HT41006410046136)From authorized Queenstown Rank, along N6 to R61, along R61 to R67, along R67 via Whittlesea, join N2 via Grahamstown, Port Elizabeth and Knysna to authorized George Rank and return.
- 7.1.1.2 Queenstown (Origin), George (Destination) ecbrcchd126(3100HT41006410046137)From authorized Queenstown Rank, along N6, along R61 via Cradock, join N9, along N9 via Graaff Reinet and Uniondale, join N12, along N12 to authorized George Rank and return.
- 7.1.1.2 Queenstown (Origin), Mosselbay (Destination) ecbrcchd127(3100HT4100EE10046139)From authorized Queenstown Rank, along N6 to R61, along R61 to R67, along R67 via Whittlesea, join N2 via Grahamstown, Port Elizabeth and George to authorized Mosselbay Rank and return.
- 7.1.1.2 Queenstown (Origin), Mosselbay (Destination) ecbrcchd128(3100HT4100EE10046140)From authorized Queenstown Rank, along N6, along R61 via Cradock, join N9, along N9 via Graaff Reinet and Uniondale, join N12, along N12 to George, along N2 to authorized Mosselbay Rank and return.
- 7.1.1.3 Queenstown (Origin), Cape Town CBD (City of Cape Town) (Destination) ecbrcchd129(3100HT4209SS10046141)From authorized Queenstown Rank, along N6, join R61, join R67 via Whittlesea, join N2 via Grahamstown and Somerset West to authorized Cape Town Rank and return.
- 7.1.1.3 Queenstown (Origin), Cape Town CBD (City of Cape Town) (Destination) ecbrcchd130(3100HT4209SS10046142)From authorized Queenstown Rank, along N6, join R61 via Cradock, join N9 via Graaff-Reinet and Uniondale, join N12 to Geoge, along N2 via Mossel Bay and Somerset West to authorized Cape Town Rank and return.

1) AOECCHLB10992 2) MANDLA FRANS TYHULU 7 7707275646084 3) P.O. BOX 803, QUEENSTOWN, QUEENSTOWN, 5320 QUEENSTOWN UNCEDO TAXI ASSOCIATION

4) not available New OL

5) 1 x 15 (Seating)

- 7.1.) Proposed List of Routes
- 7.1.1.) Minibus taxi-type service
- 7.1.1.1. Queenstown (Origin), Cape Town CBD (City of Cape Town) (Destination) ecbrcchd130(3100HT4209SS10046142)From authorized Queenstown Rank, along N6, join R61 via Cradock, join N9 via Graaff-Reinet and Uniondale, join N12 to Geoge, along N2 via Mossel Bay and Somerset West to authorized Cape Town Rank and return.
- 7.1.1.2. Queenstown (Origin), Cape Town CBD (City of Cape Town) (Destination) ecbrcchd131(3100HT4209SS10046143)From authorized Queenstown Rank, along N6, join R61 via Cradock, join N9 to Aberdeen, along R61 to Beaufort West, along N1 via Laingsburg and Paarl to authorized Cape Town Rank and return.
- 7.1.1.3. Queenstown (Origin), Mosselbay (Destination) ecbrcchd128(3100HT4100EE10046140)From authorized Queenstown Rank, along N6, along R61 via Cradock, join N9, along N9 via Graaff Reinet and Uniondale, join N12, along N12 to George, along N2 to authorized Mosselbay Rank and return.
- 7.1.1.4. Queenstown (Origin), Cape Town CBD (City of Cape Town) (Destination) ecbrcchd129(3100HT4209SS10046141)From authorized Queenstown Rank, along N6, join R61, join R67 via Whittlesea, join N2 via Grahamstown and Somerset West to authorized Cape Town Rank and return.
- 7.1.1.5. Queenstown (Origin), George (Destination) ecbrcchd126(3100HT41006410046137)From authorized Queenstown Rank, along N6, along R61 via Cradock, join N9, along N9 via Graaff Reinet and Uniondale, join N12, along N12 to authorized George Rank and return.
- 7.1.1.6. Queenstown (Origin), Mosselbay (Destination) ecbrcchd127(3100HT4100EE10046139)From authorized Queenstown Rank, along N6 to R61, along R61 to R67, along R67 via Whittlesea, join N2 via Grahamstown, Port Elizabeth and George to authorized Mosselbay Rank and return.
- 7.1.1.7. Queenstown (Origin), Port Elizabeth (Destination) ecbrcchd124(3100HT3100NP10046135)From authorized Queenstown Rank, along N6 to R61, along R61 to R67, along R67 via Whittlesea, join N2 via Grahamstown to authorized Port Elizabeth Rank and return.
- 7.1.1.8. Queenstown (Origin), George (Destination) ecbrcchd125(3100HT41006410046136)From authorized Queenstown Rank, along N6 to R61, along R61 to R67, along R67 via Whittlesea, join N2 via Grahamstown, Port Elizabeth and Knysna to authorized George Rank and return.
- 7.1.1.9. Queenstown (Origin), Steynsburg (Destination) ecbrcchd122(3100HT3100K310046133)From authorized Queenstown Rank, along N6, join R56 via Molteno to authorized Steynsburg Rank and return.
- 7.1.1.1 Queenstown (Origin), Burgersdorp (Destination) ecbrcchd123(3100HT31002C10046134)From authorized Queenstown Rank, along N6, join R56 to Molteno, along R397 to authorized Burgersdorp Rank and return.
- 7.1.1.1 Queenstown (Origin), Dordrecht (Destination) ecbrcchd120(3100HT31004H10046131)From authorized Queenstown Rank, along R392 to authorized Dordrecht Rank and return.
- 7.1.1.1 Queenstown (Origin), Sterkstroom (Destination) ecbrcchd121(3100HT3100K210046132)From authorized Queenstown Rank, along N6, join R56 to authorized Sterkstroom Rank and return.
- 7.1.1.1 Queenstown (Origin), East London (Destination) ecbrcchd118(3100HT31004U10046129)From authorized Queenstown Rank, along N6 via Stutterheim, join Northeast Expressway, along Fitzpatrick Road to authorized East London Rank and return.
- 7.1.1.1 Queenstown (Origin), Lady Frere (Destination) ecbrcchd119(3100HT3100BC10046130)From authorized Queenstown Rank, along N6, join R396 to authorized Lady Frere Rank and return.
- 7.1.1.1 Queenstown (Origin), King Williams Town (Destination) ecbrcchd116(3100HT31009P10046127)From authorized Queenstown Rank, along N6 to Stutterheim, join R346 to authorized King Williams Town Rank and return.
- 7.1.1.1 Queenstown (Origin), Mdantsane (East London) (Destination) ecbrcchd117(3100HT3204IW10046128)From authorized Queenstown Rank, along N6 to Stutterheim, join R346 to King Williams Town, along N2 to authorized Mdantsane Rank and return
- 7.1.1.1 Queenstown (Origin), Tarkastad (Destination) ecbrcchd114(3100HT3100KJ10046125)From authorized Queenstown Rank, along R61 to Tarkastad and return.
- 7.1.1.1 Queenstown (Origin), Cradock (Destination) ecbrcchd115(3100HT31003H10046126)From authorized Queenstown Rank, along R61 via Tarkastad to Cradock and return.

- 7.1.1.1 Queenstown (Origin), Cofimvaba (Destination) ecbrcchd112(3100HT31003910046123)From authorized Queenstown Rank, along N6, join R61 to Cofimvaba Rank and return.
- 7.1.1.2 Queenstown (Origin), Butterworth (Destination) ecbrcchd113(3100HT31002F10046124)From authorized Queenstown Rank, along N6, along R61, join Tsomo Raod via Nqamakwe to Ndabakazi junction, join N2 to authorized Butterworth Rank and return
- 7.1.1.2 Queenstown (Origin), Thornhill (Tsolwana Rural) (Destination) ecbrcchd110(3100HT3200IJ10046121)From authorized Queenstown Rank, along R61 to Thornhill Rank and return.
- 7.1.1.2 Queenstown (Origin), Whittlesea/Sada (Destination) ecbrcchd111(3100HT3100MO00046122)From authorized Queenstown Rank, along N6, join R67 to authorized Whittlesea Rank and return.
- 7.1.1.2 Queenstown (Origin), Queenstown (Destination) ecbrcchd108(3100HT3100HT00046119)From authorized Queenstown Rank, along Victoria Road to Mlungisi and return.
- 7.1.1.2 Queenstown (Origin), Ilinge (Queenstown) (Destination) ecbrcchd109(3100HT320AGM00046120)From authorized Queenstown rank, along N6 to Lessyton, Ezibeleni and Ilinge and return.
- 7.1.1.2 Queenstown (Origin), Sterkspruit (Destination) ecbrcchd132(3100HT3100K110046144)From authorized Queenstown Rank, along N6 via Jamestown to Aliwal North, along R58, along R392 via Herschel to authorized Sterkspruit Rank and return.
- 7.1.1.2 Queenstown (Origin), Welkom (Destination) ecbrcchd133(3100HT7100MF10046145)From authorized Queenstown Rank, along N6 via Aliwal North to Bloemfontein, along R30 via Theunissen to authorized Welkom Rank and return.
- 7.1.1.2 Queenstown (Origin), Johannesburg Other (Johannesburg South) (Destination) ecbrcchd134(3100HT12059J10046147)From authorized Queenstown Rank, along N6 via Aliwal North and Smithfield, join the N1 and bypass Bloemfontein, along N1 via Kroonstad and the Kroonval Toll Gate to authorized Johannesburg Rank and return.
- 7.1.1.2 Queenstown (Origin), Johannesburg Other (Johannesburg South) (Destination) ecbrcchd135(3100HT12059J10046148)From authorized Queenstown Rank, along N6 via Aliwal North to Bloemfontein, along R30 via Theunissen and Orkney to Klerksdorp, along N12 via Potchefstroom to authorized Johannesburg Rank and return.
- 7.1.1.2 Queenstown (Origin), Umtata (Destination) ecbrcchd136(3100HT3100LI10046149)From authorized Queenstown Rank, along N6, along R61, join Tsomo Raod via Nqamakwe to Ndabakazi junction, join N2, join Tsomo Raod via Nqamakwe to Ndabakazi junction, join N2 via Butterworth to authorized Umtata Rank and return.
- 7.1.1.3 Queenstown (Origin), Umtata (Destination) ecbrcchd137(3100HT3100LI10046150)From authorized Queenstown Rank, along N6, along R61 via Cofimvaba and Engcobo to authorized Umtata Rank and return.
- 7.1.1.3 Queenstown (Origin), Durban CBD (Durban Metro) (Destination) ecbrcchd138(3100HT2206LS10046151)From authorized Queenstown Rank, along N6, along R61 via Cofimvaba to Umtata, along N2 via Qumbu and Mount Frere, bypassing Kokstad, along R56 via Umzimkulu and Pietermaritzburg, along N3 to authorized Durban Rank and return.

1) AOECCHLB110052) N N DAYIMANI 6304061092086

1

4) not available New OL

6)

3) P.O. BOX 300, LADY FRERE, LADY FRERE, 5410 Lady Frere Taxi Association

5) 1 x 15 (Seating)

- 7.1.) Proposed List of Routes
- 7.1.1.) Minibus taxi-type service
- 7.1.1.1. Lady Frere (Origin), Musina Rural (Destination) ecbrcchd0650(3100BC5100EP10199027)From Lady Frere Taxi Rank join R396 via Queenstown, join N6 via Jamestown, Aliwal North, Rouxville, Smithfield, Reddersburg, Bloemfontein, or join N8 via Kimberley, join N1 via Ventersburg, Kroonstad, or join R26 via Zastron, Wepener, join R702 vis Dewetsdorp, or join R26 via Hobhouse, Tweespruit, join R707 via Senekal, Petrustein, Helbron, Vereeniging, Meyerton, Alberton, Germiston, Boksburg, Benoni, Brakpan, Springs, Kempton Park, Tembisa, Sandton, Randburg, Krugersdorp, Randfontein, Johannesburg, Soweto, Westonaria, Carletonville, Rustenburg, or join R30 via Virginia, Welkom, Odendaalrus, Bothaville, Orkney, Stilfontein, Kleksdorp, Potchestroom, Sasolburg, Sebokeng, Vandebilpark, Lichtenburg, Swartruggens, Pretoria, or join R26 via Hobhouse, Lady Brand, Ficksburg, Fourisburg, Bethlehem, Harrismith, Vrede, Standerton, Ermelo, join N17 via Bethal, Secunda, Middelburg, join N4 via Komatipoort, or join R392 via Dordrecht, Indwe, Cala, join R56 via Elliot, Ugie, Maclear, Mount Fletcher, Matatiele, Kokstad, or join R61 via Cofimvaba, Engcobo, or join R409 via Tsomo, join N2 via Butterworth, Idutywa, Umtata, Tsolo, Qumbu, Kokstad, join R56 via Umzimkulu, Harding, Port Shepstone, Richmond, Durban, Richards Bay, Howick, Escourt, Ladysmith, or via Marikana, Britz,

- Garankuwa, Mabopane, Themba, Warmbath, Madimolle, Polokwane, Mokopane to Musina and return either way
- 7.1.1.2. Lady Frere (Origin), Cofimvaba (Destination) ecbrcchd049(3100BC31003910046027)From authorized Lady Frere Rank, along R396, join unmarked gravel road, join R61 to Cofimvaba Rank and return.
- 7.1.1.3. Lady Frere (Origin), Cape Town CBD (City of Cape Town) (Destination) ecbrcchd061(3100BC4209SS10046039)From authorized Lady Frere Rank, along R396 to Queenstown, along R61 via Cradock, join N9 to Aberdeen, along R61 to Beaufort West, along N1 via Laingsburg and Paarl to authorized Cape Town Rank and return.
- 7.1.1.4. Lady Frere (Origin), Welkom (Destination) ecbrcchd062(3100BC7100MF10046040)From authorized Lady Frere Rank, along R396 to Elliot, along R58 via Barkley East to Aliwal North, along N6 to Bloemfontein, along R30 via Theunissen to authorized Welkom Rank and return.
- 7.1.1.5. Lady Frere (Origin), Johannesburg Other (Johannesburg South) (Destination) ecbrcchd063(3100BC12059J10046041)From authorized Lady Frere Rank, along R396 to Elliot, along R58 via Barkley East to Aliwal North, along N6, join N1 bypassing Bloemfontein via Kroonstad and Vanderbijlpark to authorized Johannesburg Rank and return.
- 7.1.1.6. Lady Frere (Origin), Johannesburg Other (Johannesburg South) (Destination) ecbrcchd064(3100BC12059J10046042)From authorized Lady Frere Rank, along R396 to Elliot, along R58 via Barkley East to Aliwal North, along N6 to Bloemfontein, along R30 via Theunissen and Orkney to Klerksdorp, along N12 via Potchefstroom to authorized Johannesburg Rank and return.
- 7.1.1.7. Lady Frere (Origin), Durban Metro (Destination) ecbrcchd065(3100BC21004R10046043)From authorized Lady Frere Rank, along unmarked gravel road, along R61 via Cofimvaba to Umtata, along N2 via Port Shepstone to authorized Durban Rank and return.
- 7.1.1.8. Lady Frere (Origin), Queenstown (Destination) ecbrcchd050(3100BC3100HT10046028)From authorized Lady Frere Rank, along R396 to authorized Queenstown Rank and return.
- 7.1.1.9. Lady Frere (Origin), Indwe (Destination) ecbrcchd048(3100BC31008I00046026)From authorized Lady Frere Rank, along R396, join secondary road to Indwe Rank and return.
- 7.1.1.1 Lady Frere (Origin), Bolotwa (Destination) ecbrcchd047(3100BC3100NY10046025)From authorized Lady Frere Rank, along R396, join unmarked gravel road to Bolotwa and return.
- 7.1.1.1 Lady Frere (Origin), Askeaton (Emalahleni Rural) (Destination) ecbrcchd046(3100BC320AGP00046024)From authorized Lady Frere Rank, along R396 to Mkapusi, Driver's Drift and Askeaton and return.
- 7.1.1.1 Lady Frere (Origin), George (Destination) ecbrcchd057(3100BC41006410046035)From authorized Lady Frere Rank, along R396 to Queenstown, along N6 via Stutterheim, join R346 to King Williams Town, along N2 via Grahamstown, Port Elizabeth and Knysna to authorized George Rank and return.
- 7.1.1.1 Lady Frere (Origin), Mosselbay (Destination) ecbrcchd058(3100BC4100EE10046036)From authorized Lady Frere Rank, along R396 to Queenstown, along N6 via Stutterheim, join R346 to King Williams Town, along N2 via Port Elizabeth and George to authorized Mosselbay Rank and return.
- 7.1.1.1 Lady Frere (Origin), Paarl (Destination) ecbrcchd059(3100BC4100GH10046037)From authorized Lady Frere Rank, along R396 to Queenstown, along R61 via Cradock, join N9 to Aberdeen, along R61 to Beaufort West, along N1 via Laingsburg to authorized Paarl Rank and return.
- 7.1.1.1 Lady Frere (Origin), Cape Town CBD (City of Cape Town) (Destination) ecbrcchd060(3100BC4209SS10046038)From authorized Lady Frere Rank, along R396 to Queenstown, along N6 via Stutterheim, join R346 to King Williams Town, along N2 via Port Elizabeth, Mosselbay and Somerset West to authorized Cape Town Rank and return.
- 7.1.1.1 Lady Frere (Origin), King Williams Town (Destination) ecbrcchd051(3100BC31009P10046029)From authorized Lady Frere Rank, along R396 to Queenstown, along N6 to Stutterheim, along R346 to authorized King Williams Town Rank and return.
- 7.1.1.1 Lady Frere (Origin), East London (Destination) ecbrcchd052(3100BC31004U10046030)From authorized Lady Frere Rank, along R396 to Queenstown, along N6, join Northeast Expressway to authorized East London Rank and return.
- 7.1.1.1 Lady Frere (Origin), Port Elizabeth (Destination) ecbrcchd056(3100BC3100NP10046034)From authorized Lady Frere Rank, along R396 to Queenstown, along N6 via Stutterheim, join R346 to King Williams Town, along N2 via Grahamstown to authorized Port Elizabeth Rank and return.
- 7.1.1.1 Lady Frere (Origin), Sterkspruit (Destination) ecbrcchd055(3100BC3100K110046033)From authorized Lady Frere Rank, along R396 to Elliot, along R58 via Barkly East, join R392 to authorized Sterkspruit Rank and return.

- 7.1.1.2 Lady Frere (Origin), Umtata (Destination) ecbrcchd054(3100BC3100LI10046032)From authorized Lady Frere Rank, along R396, join unmarked gravel road to R61 via Cofimvaba to authorized Umtata Rank and return.
- 7.1.1.2 Lady Frere (Origin), Cala (Destination) ecbrcchd053(3100BC31002G10046031)From authorized Lady Frere Rank, along R396 to Cala Rank and return.
- 7.1.1.2 Lady Frere AA (Lady Frere) (Origin), Lady Frere Taxi Rank (Destination) ecbrcchd0652(3201IO30014K00199035)From Percy, Trust, Hala No. 1 Hala No. 2 or join Secondary Road towards Indwe or unmarked gravel road via Maqashu, Ezingqolweni, Lower Ndonga, Seplan, Lubisi, Askeaton, or from Ngcuka, Ngqoko, Bengu, Lanti, Mbinzana, Luqolo, Rwantsana, Tshatshu, Nkolonga, Sikhwanqeni, Nqiningana, Bolotwa, Mpotulo, Xonxa, Kundulu, Gqebenya, Matyantya, Macibini, Mckaysnek, Dubeni, Mtsheko, or from Cacadu, Mount Arthur, Makapusi, Jojweni, Vaalbank, Zingquthu, Swartwater, Qoqodala, Tsembeyi, Buffeldorrens, Mgqukhwebe, Bankies, Mhlanga, Macubeni, Guba, Maqubela, Greyspan, Cumakala, Ngqanda to Lady Frere and return either way.
- 7.1.1.2 Lady Frere Taxi Rank (Origin), Cape Town Taxi Rank(Cape Town) (Destination) ecbrcchd0651(30014K4000WB10199034)From Lady Frere Taxi Rank join R396 via Queenstown, join R61 via Tarkastad, Cradock, join N9 via GraafF-Reinet, Aberdeen, or join N6 via Cartcath, Stuttereim, King William's Town, Bisho, East London, join R72 via Port Alfred, Alexandria, or join R61 via Beafort West, join N1 via Lainsburg, Worcester, Wellington, Paarl, Durbanville, Bellville, Milnerton, Kraaifontein, Kuilsriver, Stellenbosch, or join R67 via Whittlesea, Fort Beaufort, Grahamstown, join N2 via Port Elizabeth, Humansdorp, Plettenberg Bay, Knysna, Wilderness, George, Mosselbay, Riversdale, Heidelberg, Swellendam, join R60 via Montagu, or join R318 via Ashton, Villiersdorp, join N2 via Caledon, Cansbaai, Hermanus, Grabouw, Somerset West, Strand, or join R397 via Molteno, Burgersdorp, Bethulie, join R56 via Stynsburg, Middelburg, Hanover, De Aar, Britstown, Upington, Springbok, Malmersbury, Houtbay, Simonstown, or join N9 via Arbedeen, Willowmore, Uniondale, join N12 via Oudshoorn, join R62 via Ladysmith or via Ceres, Wellington, Boland Areas, Khayelitsha, Nyanga, Phillipi, Langa to Cape Town and return either way.

1) AOECCHLB11014 2) M.H. BHE 5003175766087

4) not available New OL

6)

3) P.O. BOX 105, NTABETHEMBA, NTABETHEMBA, 5365 Ntabethemba Taxi Association

5) 1 x 13 (Seating)

- 7.1.) Proposed List of Routes
- 7.1.1.) Minibus taxi-type service
- 7.1.1.1. Thornhill (Tsolwana Rural) (Origin), Thornhill (Tsolwana Rural) (Destination) ecbrcchd098(3200IJ3200IJ00046087)From the 11-interlinked villages within Ntabathemba, along unmarked gravel roads to Thornhill Rank and return.
- 7.1.1.2. Thornhill (Tsolwana Rural) (Origin), Queenstown (Destination) ecbrcchd099(3200IJ3100HT10046108)From the 11-interlinked villages within Ntabathemba to Thornhill Rank, along R61 to authorized Queenstown Rank and return.
- 7.1.1.3. Thornhill (Tsolwana Rural) (Origin), Queenstown (Destination) ecbrcchd100(3200IJ3100HT10046109)From Thornhill Rank, along R61 to authorized Queenstown Rank and return.
- 7.1.1.4. Thornhill (Tsolwana Rural) (Origin), Port Elizabeth (Destination) ecbrcchd101(3200IJ3100NP10046110)From authorized Thornhill Rank, along R61 to R67, along R67 via Whittlesea and Fort Beaufort, join N2 via Grahamstown to authorized Port Elizabeth Rank and return.
- 7.1.1.5. Thornhill (Tsolwana Rural) (Origin), Ceres (Destination) ecbrcchd102(3200IJ41003010046112)From authorized Thornhill Rank, along R61 via Cradock, join N9 to Aberdeen, along R61 to Beaufort West, along N1 via Laingsburg and Touwsriver, join R46 to authorized Ceres Rank and return.
- 7.1.1.6. Thornhill (Tsolwana Rural) (Origin), Cape Town CBD (City of Cape Town) (Destination) ecbrcchd103(3200IJ4209SS10046113)From authorized Thornhill Rank, along R61 via Cradock, join N9 to Aberdeen, along R61 to Beaufort West, along N1 via Laingsburg and Paarl, join R300, join N2 to authorized Cape Town Rank and return.
- 7.1.1.7. Thornhill (Tsolwana Rural) (Origin), Sterkspruit AA (Senqu Rural) (Destination) ecbrcchd104(3200IJ3202M910046114)From authorized Thornhill Rank, along R61 to Queenstown, along N6 via Jamestown to Aliwal North, along R58, along R392 via Herschel to authorized Sterkspruit Rank and return.
- 7.1.1.8. Thornhill (Tsolwana Rural) (Origin), Germiston (Destination) ecbrcchd105(3200IJ11006610046116)From authorized Thornhill Rank, along R61 to Queenstown, along N6 via Aliwal North to Rouxville, along R26 via Wepener, Bethlehem, Frankfort, Vanderbijlpark, Vereeniging and Alberton to authorized Germiston Rank and return.
- 7.1.1.9. Thornhill (Tsolwana Rural) (Origin), Johannesburg Other (Johannesburg South) (Destination) ecbrcchd106(3200IJ12059J10046117)From authorized Thornhill Rank, along R61 to Queenstown, along N6 via Aliwal North, join N1 bypassing Bloemfontein via Kroonstad and Vanderbijlpark to authorized Johannesburg Rank and return.

- 7.1.1.1 Thornhill (Tsolwana Rural) (Origin), Johannesburg Other (Johannesburg South) (Destination) ecbrcchd107(3200IJ12059J10046118)From authorized Thornhill Rank, along R61 to Queenstown, along N6 via Aliwal North to Rouxville, along R26 via Wepener, Bethlehem, Frankfort, Vanderbijlpark and Vereeniging to authorized Johannesburg Rank and return.
- 7.1.1.1 Ntabethemba (Origin), Port Alfred (Destination) ecbrcchd1014(3001DV3100HC10207973)From Thornhill taxi rank along R61 tp Queenstown join N6 to Stutterhem, East London join R75 to Port Alfred, and return on the same route.
- 7.1.1.1 Ntabethemba (Origin), Bloemfontein (Destination) ecbrcchd1015(3001DV71001G10207974)From Thornhill taxi rank join R61 to Queenstown along N6 to Jamestown ,Aliwal North, Smithfield,Redderburg to Bloemfontein and return on the same route.
- 7.1.1.1 Ntabethemba (Origin), MESSINA TAXI RANK (Destination) ecbrcchd1016(3001DV5001CQ10207975)From Thornhill taxi rank along R61 to Queenstown along N6 to Aliwal North, join N1 bypass Bloemfontein join R30 to Klerksdorp. Join N12 to Carltonville, join N1 to Johannesburg to Pretoria, Pietersburg to Messina or join R103 to Warden, join R546 to Standerton, join R547 to Witbank, join N4 to Pretoria join N1 to Messina and return on the same route.
- 7.1.1.1 Ntabethemba (Origin), Thabazimbi (Destination) ecbrcchd1010(3001DV5100KO10207962)From Thornhill taxi rank along R61 to Queenstown along N6 to Aliwal North, join N1 to Bloemfontein join R30 to Welkom, Klerksdorp, Rustenberg, join R570 to Thabazimbi and return on the same route.
- 7.1.1.1 Ntabethemba (Origin), East London Taxi Rank (Destination) ecbrcchcd1011(3001DV30012M10207967)From Thornhill taxi rank along R61 to Queenstown join N6 to Cathcart, Stutterheim to East London or Join R346 to Kingwilliamstown, to EastLondon and return on the same route
- 7.1.1.1 Ntabethemba (Origin), Kimberley Taxi Rank (Destination) ecbrcchd1012(3001DV90011V10207970)From Thornhill taxi rank along R61 to Queenstown join R6 to Aliwal North, Bloemfontein join r64 to Boshof, Kimberly and return on the same route.
- 7.1.1.1 Ntabethemba (Origin), Durban Taxi Rank (Destination) ecbrcchd1013(3001DV20018410207971)From Thornhill taxi rank along R61 to Queenstown, Engcobo, Umtata, join N2 to Qumbu, Kokstad, Portshepstone, to Durban or Queenstown join R396 or join R3923 via Ladyfrere to Maclear, join R56 to Matatiele, Kokstad join N2 to Durban and return on the same route

1) AOECCHLB11033 2) Z Dlongwana 6204106152087

,

4) not available New OL

6)

3) B98 IUUZI STREET, SITE C, KHAYELITSHA, 7784 United Engcobo Taxi Association

5) 1 x 21 (Seating)

- 7.1.) Proposed List of Routes
- 7.1.1.) Minibus taxi-type service
- 7.1.1.1. Engcobo (Origin), Kokstad (Destination) ecbrcchd238(31005D21009Z10047010)Passengers and their personal effects from Ngcobo join R61 to Umthatha join N2 to Tsolo, Qumbu, Mt'Frere, Mt' Ayliff, Kokstad, Mgababa and return
- 7.1.1.2. Engcobo (Origin), Paarl (Destination) ecbrcchd239(31005D4100GH10047011)From Ngcobo taxi rank join R61 to Tsomo, Cofimvaba, Queenstown, Tarkatad, Cradock, Graafreinet, Arbedeen, Beaufort West, Lynsburg, Toiseriver, Wocester, Paarl and return
- 7.1.1.3. Engcobo (Origin), Cape Town CBD (City of Cape Town) (Destination) ecbrcchd240(31005D4209SS10047012)From Ngcobo taxi rank join R61 to Umthatha via Mqanduli, join N2 to Idutywa, Butterworth, East London, King Williams'town, Grahamstown, Port Elizabeth, Cape Town and return.
- 7.1.1.4. Engcobo (Origin), Bizana (Destination) ecbrcchd241(31005D31001F10047013)From Ngcobo taxi rank join R61 to Umthatha Lebode, Ngqeleni, Port St Johns, Flagstaff, Bizana and return
- 7.1.1.5. Engcobo (Origin), Pretoria (Destination) ecbrcchd242(31005D1100HM10047014)From Ngcobo taxi rank join N1 to Bloemfontein, Germiston, Johannesburg, Pretoria and return.
- 7.1.1.6. Engcobo (Origin), Pietermaritzburg (PMB/Msunduzi) (Destination) ecbrcchd243(31005D22068T10047015)From Ngcobo taxi rank join R61 to Umthatha join N2 to Umzimkhulu join R56 to Matatiele, Mt'Fletcher, Ixhopo, Richmond, Pietermaritzburg and return
- 7.1.1.7. Engcobo (Origin), Welkom (Via Point 1), Rustenburg (Via Point 2), Klerksdorp (Destination) ecbrcchd244(31005D61009S10047016)From Ngcobo taxi rank join R30 to Welkom, Rusternburg, Klerksdorp and return on the same route

- 7.1.1.8. Engcobo (Origin), Durban Taxi Rank (Destination) ecbrcchd2440(31005D20018410200557)From Engcobo Taxi Rang towards Mqanduli via Idutywa, Port St Johns, Lusikisiki, Flagstaff, Bizana, Port Edward or via Bulwa, Underberg, Bethlehem, Villiers, Standerton or towards Umtata via Tsolo Qumbu, Mount Frere, Mount Ayliff, Kokstad, Umzimkulu, Ixopo, Pietermaritzburg or via Portshepston to Durban and return either way.
- 7.1.1.9. Engcobo (Origin), Cape Town Taxi Rank(Cape Town) (Destination) ecbrcchd2441(31005D4000WB10200558)From Engcobo Taxi Rank via Tsomo, Cofimvaba, Queenstown, take R61 via Tarkastad, Cradock join Graaff-Reinet, Aberdeen, Bloemfontein, Leeu-Gamka, Laingsburg, Toiseriver, Worcester, Paarl take N6 via Cathcart, Stutterheim, King William's Town, East London, Port Alfred, Alexandria, or join R67 via Whittlesea, Fort Beaufort, Grahamstown, join N2 via Port Elizabeth, Humansdorp, Plettenberg bay, Knysna, Wilderness, George, Mosselbay, Riversdale, Heideberg, Swellendam via Montagu or join R72 via Durbanville, Bellville, Milnerton, Kraaifontein, Kuilsriver, Stellenbosch join N2 via Caledon, Campsbay, Grabouw, Somerset west, Strand or join R397 via Molteno, Burgersdorp, Bethuli, Steynsberg, Middleburg or join N9 via Willowmore, Uniondale join N12 via Oudtshoorn, join R62 via Ladysmith, via Ceres, Wellington, Boland area, Khayelitsha, Nyanga, Phillipi, Langa to Cape Town and return either way.
- 7.1.1.1 Engcobo (Origin), JOHANNESBURG PARK CITY MAIN TAXI RANK (Destination) ecbrcchd2442(31005D1001S010200559)From Engcobo via Elliot, Barkly East, Lady Grey, Sterkspruit, Zastron, Wepener, Hobhouse, Tweespruit, Verkeerdevlei, join N1 via Lady Brand, Clocolan, Wellington, Senekal, Heilbron, Sasolburg, Vereeniging, Natalspruit, Germiston, Voslorus, Daveyton, Witbank or via Indwe, Dordrecht, Jamestown, Aliwal North, Rouxville, Smithfield, Redersburg, Bloemfontein, join N1 via Wynburg, Ventersburg, Kroonstad, Pretoria, Polokwane, or via Brandfort, Theunissen, Welkom, Virginia, Orkney, Klerksdorp, Ventersdorp, Rustenburg, Northern, Thabazimbi, Liphalele, or via Parys, Fochville Carletonville to Johannesburg and return either way

1) AOECCHLB11041 2) SIZWE SAM BUDA 7806255563085

3) P.O.BOX 9, NTABETHEMBA, QUEENSTOWN, 5365

5

4) not available New OL

5) 1 x 15 (Seating)

6)

Gazette Number: CHRIS HANI (20 Oct 2015)

- 7.1.) Proposed List of Routes
- 7.1.1.) Charter service
- 7.1.1.1. Lukanji Rural (Origin), Lukanji Rural (Destination) ecbrcchdchar026(3100C83100C800146524)The conveyence of persons and their personal effects on pre-arranged trips from Ntabethemba (Lukhanji Municipality) to places within RSA to and return with the same

1) AOECCHLB11041 2) AM Fuba 7102155823088 9

3) P.O.Box 327, Whittlesea, Wittlesea, 5360 HEWU TAXI ASSOCIATION

4) not available New OL

5) 1 x 15 (Seating)

6)

- 7.1.) Proposed List of Routes
- 7.1.1.) Minibus taxi-type service
- 7.1.1.1. Whittlesea (Hewu) (Origin), Rustenburg Taxi Rank(Rustenburg) (Destination) ecbrcchd0011(3001DS6000YJ10190050)From Whittlesea taxi rank to Rustenburg taking R67 towards Queenstown, via Queenstion along N6 towards Jamestown, via Jamestown, Alwal North, Rouxville, along R28 towards Wepenaar, via Wepenaar, Houbhouse, Ladybrandt, Ficksburg, Clocolan, Bethelehem, Waden, Frede, Standerton, Bethalie, Emerlo, Caroline, Nelspruit, Middleberg, Secunda, Witbank, Polokwana or along N6 via Smithfield, Reddersburg, Bloemfontein, join N1 towards Kroonstad via Brandford, Theunesson, Virginia, Welkom, Bothaville, Oddendaalsrust, Klerksdorp, Johannesburg, Pretoria, Orkney, Ventersdorp, Debby to Rustenburg and return either way on the same routes
- 7.1.1.2. Whittlesea (Hewu) (Origin), Cape Town Taxi Rank(Cape Town) (Destination) ecbrcchd0012(3001DS4000WB10190052)From Whittlesea to Cape Town along R67 via Queenstown, Sterkstroom, Molteno, Burgesdorp, Venterstad, Colesburg, Middleburg Cape, or along R61 via Tarkastad, Cradock, Graaf-Reinet, Aberdeen, Willowmore, George, Oudtshoorn, Uniondale, Mosselbay, Riversdale, Stellenbosch, Strand or Beaufort West, Wocerster, Robertson, Paarl, Belville, Khayelitsha, Phillipi, Nyanga, Langa to Cape Town and return either way on the same routes
- 7.1.1.3. Whittlesea (Hewu) (Origin), MESSINA TAXI RANK (Destination) ecbrcchd0022(3001DS5001CQ10201391)From Whittlesea Taxi Rank join R67 via Queenstown, join N6 via Jamestown, Aliwal North, Rouxville, Smithfield, Reddersburg, Bloemfontein, join N1 via Ventersburg, Kroonstad, or join R26 via Zastron, Wepener, join R702 via Dewetsdorp, or via Bramfort, Theunissen, join R30 via Virginia, Welkom, Odendaalsrus, Bothaville, Orkney, Stifontein, Klerksdorp, Ventersdorp, Rustenburg, or via Potchefstroom, Sasolburg, Sebokeng, Vanderbylpark, Lichtenburg, Swartruggens, or take R26 via Hobhouse, Ladybrand, Fickburg, Foriesburg, Bethlehem, Harrismith, Vrede, Standerton, Ermelo, take N17 via Batplas, Barberton, Bethal, Secunda, join R35 via Middelburg, Nelspruit, or join R26 via Hobhouse, Tweespruit, join R707 via Senekal, Petrustein, Helbron, Vereeniging, Meyerton, Alberton, Germiston, Boksburg, Benoni, Brakpan,

Springs, Kempton Park, Tembisa, Sandton, Randburg, Krugersdorp, Roodepoort, Randfontein, Johannesburg, Soweto, Westonaria, Carletonville, Rustenburg, Marikana, Britz, Garankuwa, Mabopane, Themba, Wambath, Modimolle, Polokwane, to Musina and return either way on the same route.

- 7.1.1.4. Whittlesea (Hewu) (Origin), Durban Taxi Rank (Destination) ecbrcchd0021(3001DS20018410201389)From Whittlesea Taxi Rank join R66 via Queenstown, join R392 via Dordrecht, Maclear, Tsolo, join R61 via Cofimvaba, Engcobo, Umtata, Tsomo, Ngqamakwe, Ndabakazi, join N2 via Butterworth, Idutywa, Tsolo, Qumbu, Mount Frere, Mount Ayliff, Kokstad, join R56 via Umzimkhulu, Harding, Port Shepstone, Umzinto, İxopo, Amanzimtoti, İsipingo, Umlazi, via Richmnond, Pietermaritzburg to Durban and return either way on the same route.
- 7.1.1.5. Whittlesea/Sada (Origin), Whittlesea/Sada (Destination) ecbrcchd011(3100MO3100MO00045989)From authorized Whittlesea Rank, along R67 to Lambo, McBride, Mkula, Kamastone, Didimana, Gonshini, Sada, Dyamala, Engojimi, Enbekweni, Qxton, Yonda, Zweledinga, Hakney, Muswa, Echibini and Eardley and return.
- 7.1.1.6. Whittlesea (Hewu) (Origin), Cape Town Taxi Rank(Cape Town) (Destination) ecbrcchd0023(3001DS4000WB10201392)From Whittlesea Taxi Rank via Queenstown join R61 via Tarkastad, Cradock, join N9 via Graaff-Reinet, Aberdeen, turn right and join R61 via Beaufort West, join N1 via Laingsburg, Worcester, Wellington, Paarl, Durbanville, Milnerton, Kraaifontein, Kuilsriver, Stellenbosch, or via Fort Beaufort, Grahamstown, join N2 via Port Elizabeth, Humansdorp, Plettenbergbay, Knysna, Wilderness, George, Mosselbay, Riversdale, Heidelberg, Swellendam, join R318 via Montagu, Robertson, Ashton, Villersdorp, Caledon, join N2 via Cansbaai, Hermanus, Grabouw, Somerset West, Strand, Ceres, Wellington, Boland Areas, Khayelitsha, Nyanga, Phillipi, Langa, or join R397 via Molteno, Burgersdorp, Bethuli, join N1 via Richmond, Middleburg, join N10 via Hannover, join N1 via Richmond, De Aar, Beaufort West to Cape Town and return either way on the same route.
- 7.1.1.7. Whittlesea/Sada (Origin), King Williams Town (Destination) ecbrcchd013(3100MO31009P10045991)From authorized Whittlesea Rank, along R67, join R345 to Cathcart, along N6 to Stutterheim, along R346 to authorized King Williams Town Rank and return.
- 7.1.1.8. Whittlesea/Sada (Origin), Queenstown (Destination) ecbrcchd012(3100MO3100HT00045990)From authorized Whittlesea Rank, along R67, join R61 to authorized Queenstown Rank and return.
- 7.1.1.9. Whittlesea/Sada (Origin), King Williams Town (Destination) ecbrcchd014(3100MO31009P10045992)From authorized Whittlesea Rank, along R67 to Fort Beaufort, along R63 via Alice to authorized King Williams Town Rank and return.
- Whittlesea/Sada (Origin), Johannesburg Other (Johannesburg South) (Destination) ecbrcchd015(3100MO12059J10045993)From authorized Whittlesea Rank, along R67, join R61 to Queenstown, along N6 via Aliwal North and Smithfield, join the N1 and bypass Bloemfontein, along N1 via Kroonstad and the Kroonval Toll Gate to authorized Johannesburg Rank and return.
- 7.1.1.1 Whittlesea/Sada (Origin), Port Elizabeth (Destination) ecbrcchd016(3100MO3100NP10045994)From authorized Whittlesea Rank, along R67 via Fort Beaufort, join N2 via Grahamstown to authorized Port Elizabeth Rank and return.
- 7.1.1.1 Whittlesea/Sada (Origin), Mosselbay (Destination) ecbrcchd017(3100MO4100EE10045995)From authorized Whittlesea Rank, along R67 via Fort Beaufort, join N2 via Grahamstown, Port Elizabeth and George to authorized Mosselbay Rank and return.
- Whittlesea/Sada (Origin), Cape Town CBD (City of Cape Town) (Destination) ecbrcchd019(3100MO4209SS10045997)From authorized Whittlesea Rank, along R67, join R61, along R61 via Cradock, join N9 to Aberdeen, along R61 to Beaufort West, along N1 via Laingsburg and Paarl to authorized Cape Town Rank and return.
- 7.1.1.1 Whittlesea/Sada (Origin), Cape Town CBD (City of Cape Town) (Destination) ecbrcchd018(3100MO4209SS10045996)From authorized Whittlesea Rank, along R67 via Fort Beaufort, join N2 via Grahamstown, Port Elizabeth, Mosselbay and Somerset West to authorized Cape Town Rank and return.

1) AOECCHLB11042 2) N N DAYIMANI 6304061092086

New OL

4) not available 6)

3) P.O. BOX 300, LADY FRERE, LADY FRERE, 5410 Lady Frere Taxi Association

5) 1 x 21 (Seating)

- 7.1.) Proposed List of Routes
- 7.1.1.) Minibus taxi-type service
- 7.1.1.1. Lady Frere AA (Lady Frere) (Origin), Lady Frere Taxi Rank (Destination) ecbrcchd0652(3201IO30014K00199035)From Percy, Trust, Hala No. 1 Hala No. 2 or join Secondary Road towards Indwe or unmarked gravel road via Maqashu, Ezingqolweni, Lower Ndonga, Seplan, Lubisi, Askeaton, or from Ngcuka, Ngqoko, Bengu, Lanti, Mbinzana, Luqolo, Rwantsana, Tshatshu, Nkolonga, Sikhwangeni, Nginingana, Bolotwa, Mpotulo, Xonxa, Kundulu, Ggebenya, Matyantya, Macibini, Mckaysnek, Dubeni, Mtsheko, or from Cacadu, Mount Arthur, Makapusi, Jojweni, Vaalbank, Zingquthu,

Swartwater, Qoqodala, Tsembeyi, Buffeldorrens, Mgqukhwebe, Bankies, Mhlanga, Macubeni, Guba, Maqubela, Greyspan, Cumakala, Ngqanda to Lady Frere and return either way.

- 7.1.1.2. Lady Frere Taxi Rank (Origin), Cape Town Taxi Rank(Cape Town) (Destination) ecbrcchd0651(30014K4000WB10199034)From Lady Frere Taxi Rank join R396 via Queenstown, join R61 via Tarkastad, Cradock, join N9 via GraafF-Reinet, Aberdeen, or join N6 via Cartcath, Stuttereim, King William's Town, Bisho, East London, join R72 via Port Alfred, Alexandria, or join R61 via Beafort West, join N1 via Lainsburg, Worcester, Wellington, Paarl, Durbanville, Bellville, Milnerton, Kraaifontein, Kuilsriver, Stellenbosch, or join R67 via Whittlesea, Fort Beaufort, Grahamstown, join N2 via Port Elizabeth, Humansdorp, Plettenberg Bay, Knysna, Wilderness, George, Mosselbay, Riversdale, Heidelberg, Swellendam, join R60 via Montagu, or join R318 via Ashton, Villiersdorp, join N2 via Caledon, Cansbaai, Hermanus, Grabouw, Somerset West, Strand, or join R397 via Molteno, Burgersdorp, Bethulie, join R56 via Stynsburg, Middelburg, Hanover, De Aar, Britstown, Upington, Springbok, Malmersbury, Houtbay, Simonstown, or join N9 via Arbedeen, Willowmore, Uniondale, join N12 via Oudshoorn, join R62 via Ladysmith or via Ceres, Wellington, Boland Areas, Khayelitsha, Nyanga, Phillipi, Langa to Cape Town and return either way.
- 7.1.1.3. Lady Frere (Origin), Musina Rural (Destination) ecbrcchd0650(3100BC5100EP10199027)From Lady Frere Taxi Rank join R396 via Queenstown, join N6 via Jamestown, Aliwal North, Rouxville, Smithfield, Reddersburg, Bloemfontein, or join N8 via Kimberley, join N1 via Ventersburg, Kroonstad, or join R26 via Zastron, Wepener, join R702 vis Dewetsdorp, or join R26 via Hobhouse, Tweespruit, join R707 via Senekal, Petrustein, Helbron, Vereeniging, Meyerton, Alberton, Germiston, Boksburg, Benoni, Brakpan, Springs, Kempton Park, Tembisa, Sandton, Randburg, Krugersdorp, Randfontein, Johannesburg, Soweto, Westonaria, Carletonville, Rustenburg, or join R30 via Virginia, Welkom, Odendaalrus, Bothaville, Orkney, Stilfontein, Kleksdorp, Potchestroom, Sasolburg, Sebokeng, Vandebilpark, Lichtenburg, Swartruggens, Pretoria, or join R26 via Hobhouse, Lady Brand, Ficksburg, Fourisburg, Bethlehem, Harrismith, Vrede, Standerton, Ermelo, join N17 via Bethal, Secunda, Middelburg, join N4 via Komatipoort, or join R392 via Dordrecht, Indwe, Cala, join R56 via Elliot, Ugie, Maclear, Mount Fletcher, Matatiele, Kokstad, or join R61 via Cofimvaba, Engcobo, or join R409 via Tsomo, join N2 via Butterworth, Idutywa, Umtata, Tsolo, Qumbu, Kokstad, join R56 via Umzimkulu, Harding, Port Shepstone, Richmond, Durban, Richards Bay, Howick, Escourt, Ladysmith, or via Marikana, Britz, Garankuwa, Mabopane, Themba, Warmbath, Madimolle, Polokwane, Mokopane to Musina and return either way
- 7.1.1.4. Lady Frere (Origin), Durban Metro (Destination) ecbrcchd065(3100BC21004R10046043)From authorized Lady Frere Rank, along unmarked gravel road, along R61 via Cofimvaba to Umtata, along N2 via Port Shepstone to authorized Durban Rank and return.
- 7.1.1.5. Lady Frere (Origin), Johannesburg Other (Johannesburg South) (Destination) ecbrcchd064(3100BC12059J10046042)From authorized Lady Frere Rank, along R396 to Elliot, along R58 via Barkley East to Aliwal North, along N6 to Bloemfontein, along R30 via Theunissen and Orkney to Klerksdorp, along N12 via Potchefstroom to authorized Johannesburg Rank and return.
- 7.1.1.6. Lady Frere (Origin), Johannesburg Other (Johannesburg South) (Destination) ecbrcchd063(3100BC12059J10046041)From authorized Lady Frere Rank, along R396 to Elliot, along R58 via Barkley East to Aliwal North, along N6, join N1 bypassing Bloemfontein via Kroonstad and Vanderbijlpark to authorized Johannesburg Rank and return.
- 7.1.1.7. Lady Frere (Origin), Welkom (Destination) ecbrcchd062(3100BC7100MF10046040)From authorized Lady Frere Rank, along R396 to Elliot, along R58 via Barkley East to Aliwal North, along N6 to Bloemfontein, along R30 via Theunissen to authorized Welkom Rank and return.
- 7.1.1.8. Lady Frere (Origin), Cape Town CBD (City of Cape Town) (Destination) ecbrcchd061(3100BC4209SS10046039)From authorized Lady Frere Rank, along R396 to Queenstown, along R61 via Cradock, join N9 to Aberdeen, along R61 to Beaufort West, along N1 via Laingsburg and Paarl to authorized Cape Town Rank and return.
- 7.1.1.9. Lady Frere (Origin), Cape Town CBD (City of Cape Town) (Destination) ecbrcchd060(3100BC4209SS10046038)From authorized Lady Frere Rank, along R396 to Queenstown, along N6 via Stutterheim, join R346 to King Williams Town, along N2 via Port Elizabeth, Mosselbay and Somerset West to authorized Cape Town Rank and return.
- 7.1.1.1 Lady Frere (Origin), Paarl (Destination) ecbrcchd059(3100BC4100GH10046037)From authorized Lady Frere Rank, along R396 to Queenstown, along R61 via Cradock, join N9 to Aberdeen, along R61 to Beaufort West, along N1 via Laingsburg to authorized Paarl Rank and return.
- 7.1.1.1 Lady Frere (Origin), Mosselbay (Destination) ecbrcchd058(3100BC4100EE10046036)From authorized Lady Frere Rank, along R396 to Queenstown, along N6 via Stutterheim, join R346 to King Williams Town, along N2 via Port Elizabeth and George to authorized Mosselbay Rank and return.
- 7.1.1.1 Lady Frere (Origin), George (Destination) ecbrcchd057(3100BC41006410046035)From authorized Lady Frere Rank, along R396 to Queenstown, along N6 via Stutterheim, join R346 to King Williams Town, along N2 via Grahamstown, Port Elizabeth and Knysna to authorized George Rank and return.
- 7.1.1.1 Lady Frere (Origin), Port Elizabeth (Destination) ecbrcchd056(3100BC3100NP10046034)From authorized Lady Frere Rank, along R396 to Queenstown, along N6 via Stutterheim, join R346 to King Williams Town, along N2 via

Grahamstown to authorized Port Elizabeth Rank and return.

- 7.1.1.1 Lady Frere (Origin), Sterkspruit (Destination) ecbrcchd055(3100BC3100K110046033)From authorized Lady Frere Rank, along R396 to Elliot, along R58 via Barkly East, join R392 to authorized Sterkspruit Rank and return.
- 7.1.1.1 Lady Frere (Origin), Umtata (Destination) ecbrcchd054(3100BC3100LI10046032)From authorized Lady Frere Rank, along R396, join unmarked gravel road to R61 via Cofimvaba to authorized Umtata Rank and return.
- 7.1.1.1 Lady Frere (Origin), Cala (Destination) ecbrcchd053(3100BC31002G10046031)From authorized Lady Frere Rank, along R396 to Cala Rank and return.
- 7.1.1.1 Lady Frere (Origin), East London (Destination) ecbrcchd052(3100BC31004U10046030)From authorized Lady Frere Rank, along R396 to Queenstown, along N6, join Northeast Expressway to authorized East London Rank and return.
- 7.1.1.1 Lady Frere (Origin), King Williams Town (Destination) ecbrcchd051(3100BC31009P10046029)From authorized Lady Frere Rank, along R396 to Queenstown, along N6 to Stutterheim, along R346 to authorized King Williams Town Rank and return.
- 7.1.1.1 Lady Frere (Origin), Queenstown (Destination) ecbrcchd050(3100BC3100HT10046028)From authorized Lady Frere Rank, along R396 to authorized Queenstown Rank and return.
- 7.1.1.2 Lady Frere (Origin), Cofimvaba (Destination) ecbrcchd049(3100BC31003910046027)From authorized Lady Frere Rank, along R396, join unmarked gravel road, join R61 to Cofimvaba Rank and return.
- 7.1.1.2 Lady Frere (Origin), Indwe (Destination) ecbrcchd048(3100BC31008I00046026)From authorized Lady Frere Rank, along R396, join secondary road to Indwe Rank and return.
- 7.1.1.2 Lady Frere (Origin), Bolotwa (Destination) ecbrcchd047(3100BC3100NY10046025)From authorized Lady Frere Rank, along R396, join unmarked gravel road to Bolotwa and return.
- 7.1.1.2 Lady Frere (Origin), Askeaton (Emalahleni Rural) (Destination) ecbrcchd046(3100BC320AGP00046024)From authorized Lady Frere Rank, along R396 to Mkapusi, Driver's Drift and Askeaton and return.

1) AOECCHLB11042 2) HM Mvumbi 5804205779085

2

4) not available New OL

6)

3) P.O. Box 926, Cala, Cala, 5455 Xalanga Taxi Association

5) 1 x 15 (Seating)

- 7.1.) Proposed List of Routes
- 7.1.1.) Minibus taxi-type service
- 7.1.1.1. Cala (Origin), Elliot (Destination) ecbrcchd226(31002G31005400046249)From Cala Rank, along R396 to Elliot Rank and return.
- 7.1.1.2. Cala (Origin), Cala (Destination) ecbrcchd227(31002G31002G00046250)From Cala Rank to Askeaton, Indwana, Seplana, Zuphaphasi, Manzimahle, Langanci, Mthingwevu, Taleni, Nbenge, Nyalasa, Sifondile, Mceula, Zikhonwane, Lafuta, Tsengiwe, Ncora, Mbewula, Manzimdaka, Mnxe, Mgwalana, Rabers and Endwana.
- 7.1.1.3. Cala (Origin), Cofimvaba (Destination) ecbrcchd228(31002G31003910046251)From Cala Rank, along R396, join unmarked gravel road, along R61 to Cofimvaba Rank and return.
- 7.1.1.4. Cala (Origin), Tsomo (Destination) ecbrcchd229(31002G3100L210046252)From Cala Rank, along unmarked road, join R61 to Tsomo and return.
- 7.1.1.5. Cala (Origin), Engcobo (Destination) ecbrcchd230(31002G31005D10046259)From Cala Rank, along R396, join unmarked road via Cala Pass to Engcobo and return.
- 7.1.1.6. Cala (Origin), Lady Frere (Destination) ecbrcchd231(31002G3100BC10046260)From Cala Rank, along R396 to Lady Frere Rank and return.
- 7.1.1.7. Cala (Origin), Indwe (Destination) ecbrcchd232(31002G31008I10046261)From Cala Rank, along R396, join secondary road to Indwe Rank and return.
- 7.1.1.8. Cala (Origin), Dordrecht (Destination) ecbrcchd233(31002G31004H10046262)From Cala Rank, along R396, join secondary road to Indwe, along R56 to Dordrecht Rank and return.
- 7.1.1.9. Cala (Origin), Cape Town CBD (City of Cape Town) (Destination) ecbrcchd234(31002G4209SS10046263)From Cala

- Rank, along R396 to Queenstown, along N6 via Stutterheim, join R346 to King Williams Town, along N2 via Port Elizabeth, Mosselbay and Somerset West to authorized Cape Town Rank and return.
- 7.1.1.1 Cala (Origin), Cape Town CBD (City of Cape Town) (Destination) ecbrcchd235(31002G4209SS10046264)From Cala Rank, along R396 to Queenstown, along R61 via Cradock, join N9 to Aberdeen, along R61 to Beaufort West, along N1 via Laingsburg and Paarl to authorized Cape Town Rank and return.
- 7.1.1.1 Cala (Origin), Johannesburg Other (Johannesburg South) (Destination) ecbrcchd236(31002G12059J10046265)From Cala Rank, along R396 to Elliot, along R58 via Barkley East to Aliwal North, along N6, join N1 bypassing Bloemfontein via Kroonstad and Vanderbijlpark to authorized Johannesburg Rank and return.
- 7.1.1.1 Cala (Origin), Johannesburg Other (Johannesburg South) (Destination) ecbrcchd237(31002G12059J10046266)From Cala Rank, along R396 to Elliot, along R58 via Barkley East to Aliwal North, along N6 to Bloemfontein, along R30 via Theunissen and Orkney to Klerksdorp, along N12 via Potchefstroom to authorized Johannesburg Rank and return.
- 7.1.1.1 Cala Taxi Rank (Origin), MESSINA TAXI RANK (Destination) ecbrcchd0238(3001DW5001CQ10201441)From Cala Taxi Rank along R396 via Elliot, via Barkley East, Aliwal North, or via Indwe, Dordrecht, Jamestown, Rouxville, Smithfield, Redersburg, Bloemfontein, or join N8 via Kimberley, join N1 via Ventersburg, Kroonstad, or join R392 via Herschel, Sterkspruit, or join R26 via Zastron, Wepener, join R07 via Senekal, Petrustein, Helbrow, Vereeniging, Meyerton, Alberton, Germiston, Boksburg, Benoni, Brakpan, Springs, Kemptonpark, Tembisa, Sandton, Randburg, Krugersdorp, Randfontein, Johannesburg, Soweto, Westonaria, Carletonville, Rustenburg or join R30 via Virginia, Welkom, Odendaalsrus, Bothaville, Orkney, Stilfontein, Klerksdorp, Potchefstroom, Sasolburg, Sebokeng, Vanderbeilpark, Lichtenburg, Swartruggens, Pretoria or join R26 via Lady Brand, Ficksburg, Fouriesburg, Bethlehem, Harrismith, Vrede, Standerton, Ermelo, join N17 via Bethal, Secunda, Middleburg, join N4 via Komartipoort, or join R392 via Ugie, Maclear, Mount Fletcher, Matatiele, Kokstad, or join R61 via Cofimvaba, Engcobo, Umtata or join R409 via Tsomo, join N2 via Butterworth, Idutywa, Tsolo, Qumbu or join R56 towards Umzimkulu, Harding, Portshepston, Richmond, Durban, Richardsbay, Howick, Escourt, Ladysmith, or via Marikana, Brits, Garankuwa, Mabopane, Themba, Wambath, Modimolle, Polokwane to Musina and return either way.
- 7.1.1.1 Cala Taxi Rank (Origin), Cape Town Taxi Rank(Cape Town) (Destination) ecbkrcchd0239(3001DW4000WB10201444)From Cala Taxi Rank via Lady Frere join R396 via Queenstown, take R61 via Tarkastad, Cradock, join N9 via Graaff-Reinet, Aberdeen or join N6 via Cathcart, Stutterheim, King William's Town, East London, Port Alfred, Alexandria or take R67 via Whittlesea, Fortbeaufort, Grahamstown, join N2 via Port Elizabeth, Humansdorp, Plettenberg bay, Knysna, Wilderness, George, Mosselbay, Riversdale, Heideberg, Swellendam, Montagu or join R72 via Durbanville, Bellville, Milnerton, Kraaifontein, Kuilsriver, Stellenbosch or join R318 via Molteno, Burgersdorp, Bethuli, join R56 via Steynsburg, Middleburg, De Aar, Britstown, Upington, Springbok, Malmasberry, Houtbay, Simonstown, or join N9 via Aberdeen, Willmore, Uniondale, join N12 via Oudtshoorn, join R62 via Ladysmith or via Ceres, Wellington, Boland Areas, Khayelitsha, Nyanga, Phillipi, Langa to Cape Town and return either way.

1) AOECCHLB11043 2) M. DUMEZWENI 6212246207083 9

4) not available New OL

6)

3) P.O. BOX 4, ENGCOBO, ENGCOBO, 5050 United Engcobo Taxi Association

5) 1 x 9 (Seating)

- 7.1.) Proposed List of Routes
- 7.1.1.) Minibus taxi-type service
- 7.1.1.1. Engcobo (Origin), Kokstad (Destination) ecbrcchd238(31005D21009Z10047010)Passengers and their personal effects from Ngcobo join R61 to Umthatha join N2 to Tsolo, Qumbu, Mt'Frere, Mt' Ayliff, Kokstad, Mgababa and return
- 7.1.1.2. Engcobo (Origin), Paarl (Destination) ecbrcchd239(31005D4100GH10047011)From Ngcobo taxi rank join R61 to Tsomo, Cofimvaba, Queenstown, Tarkatad, Cradock, Graafreinet, Arbedeen, Beaufort West, Lynsburg, Toiseriver, Wocester, Paarl and return
- 7.1.1.3. Engcobo (Origin), Cape Town CBD (City of Cape Town) (Destination) ecbrcchd240(31005D4209SS10047012)From Ngcobo taxi rank join R61 to Umthatha via Mqanduli, join N2 to Idutywa, Butterworth, East London, King Williams'town, Grahamstown, Port Elizabeth, Cape Town and return.
- 7.1.1.4. Engcobo (Origin), Bizana (Destination) ecbrcchd241(31005D31001F10047013)From Ngcobo taxi rank join R61 to Umthatha Lebode, Ngqeleni, Port St Johns, Flagstaff, Bizana and return
- 7.1.1.5. Engcobo (Origin), Pretoria (Destination) ecbrcchd242(31005D1100HM10047014)From Ngcobo taxi rank join N1 to Bloemfontein, Germiston, Johannesburg, Pretoria and return.
- 7.1.1.6. Engcobo (Origin), Pietermaritzburg (PMB/Msunduzi) (Destination) ecbrcchd243(31005D22068T10047015)From Ngcobo taxi rank join R61 to Umthatha join N2 to Umzimkhulu join R56 to Matatiele, Mt'Fletcher, Ixhopo, Richmond, Pietermaritzburg and return

- 7.1.1.7. Engcobo (Origin), Welkom (Via Point 1), Rustenburg (Via Point 2), Klerksdorp (Destination) ecbrcchd244(31005D61009S10047016)From Ngcobo taxi rank join R30 to Welkom, Rusternburg, Klerksdorp and return on the same route
- 7.1.1.8. Engcobo (Origin), Durban Taxi Rank (Destination) ecbrcchd2440(31005D20018410200557)From Engcobo Taxi Rang towards Mqanduli via Idutywa, Port St Johns, Lusikisiki, Flagstaff, Bizana, Port Edward or via Bulwa, Underberg, Bethlehem, Villiers, Standerton or towards Umtata via Tsolo Qumbu, Mount Frere, Mount Ayliff, Kokstad, Umzimkulu, Ixopo, Pietermaritzburg or via Portshepston to Durban and return either way.
- 7.1.1.9. Engcobo (Origin), Cape Town Taxi Rank(Cape Town) (Destination) ecbrcchd2441(31005D4000WB10200558)From Engcobo Taxi Rank via Tsomo, Cofimvaba, Queenstown, take R61 via Tarkastad, Cradock join Graaff-Reinet, Aberdeen, Bloemfontein, Leeu-Gamka, Laingsburg, Toiseriver, Worcester, Paarl take N6 via Cathcart, Stutterheim, King William's Town, East London, Port Alfred, Alexandria, or join R67 via Whittlesea, Fort Beaufort, Grahamstown, join N2 via Port Elizabeth, Humansdorp, Plettenberg bay, Knysna, Wilderness, George, Mosselbay, Riversdale, Heideberg, Swellendam via Montagu or join R72 via Durbanville, Bellville, Milnerton, Kraaifontein, Kuilsriver, Stellenbosch join N2 via Caledon, Campsbay, Grabouw, Somerset west, Strand or join R397 via Molteno, Burgersdorp, Bethuli, Steynsberg, Middleburg or join N9 via Willowmore, Uniondale join N12 via Oudtshoorn, join R62 via Ladysmith, via Ceres, Wellington, Boland area, Khayelitsha, Nyanga, Phillipi, Langa to Cape Town and return either way.
- 7.1.1.1 Engcobo (Origin), JOHANNESBURG PARK CITY MAIN TAXI RANK (Destination) ecbrcchd2442(31005D1001S010200559)From Engcobo via Elliot, Barkly East, Lady Grey, Sterkspruit, Zastron, Wepener, Hobhouse, Tweespruit, Verkeerdevlei, join N1 via Lady Brand, Clocolan, Wellington, Senekal, Heilbron, Sasolburg, Vereeniging, Natalspruit, Germiston, Voslorus, Daveyton, Witbank or via Indwe, Dordrecht, Jamestown, Aliwal North, Rouxville, Smithfield, Redersburg, Bloemfontein, join N1 via Wynburg, Ventersburg, Kroonstad, Pretoria, Polokwane, or via Brandfort, Theunissen, Welkom, Virginia, Orkney, Klerksdorp, Ventersdorp, Rustenburg, Northern, Thabazimbi, Liphalele, or via Parys, Fochville Carletonville to Johannesburg and return either way

1) AOECCHLB11044 2) X. MZOLISA 8502166092087

3) P.O. BOX 506, COFIMVABA, COFIMVABA, 5380 COFIMVABA TAXI ASSOCIATION

4) not available New OL

5) 1 x 14 (Seating)

6)

Gazette Number: CHRIS HANI (20 Oct 2015)

- 7.1.) Proposed List of Routes
- 7.1.1.) Minibus taxi-type service
- 7.1.1.1. Cofimvaba (Origin), Cape Town CBD (City of Cape Town) (Destination) ecbrcud116(3100394209SS10047001)Taxi passengers and their personal effects from Cofimvaba taxi rank join R61 and N6 to Queenstown, Tarkastad, Cradock, Graafreinet join N9 to Arbdeen, Beaufort West, Langeen, Lainsburg, Tourism, Deperence, Worcester, Paarl, Khayelitsha, Langa, Gugulethu, Nyanga, Capetown and return the same route
- 7.1.1.2. Cofimvaba (Origin), Durban Metro (Destination) ecbrcud117(31003921004R10047002)From Cofimvaba taxi rank join R61 to Ngcobo, Umthatha, join N2 via Tsolo to Qumbu, Mt Frere, Mt'Ayliff, Kokstad, Umzimkhulu join R56 to Durban.
- 7.1.1.3. Cofimvaba (Origin), Pretoria (Destination) ecbrcud118(3100391100HM10047005)From Cofimvaba taxi rank join R61 and N6 to Queenstown, Jamestown Aliwal North, Rouxville, Smithfield, Reedersburg, Bloemfontein, Welkom, Orkney, Klerksdorp, Rustenburg, join N1 to Johannesburg, Kroonstad, Parys, Vereeniging, Sasol, Pretoria and retun.
- 7.1.1.4. Cofimvaba (Origin), East London (Destination) ecbrcud119(31003931004U10047006)From Cofimvaba taxi rank join R61 and T36 to Tsomo, Ngqamakwe, Ndabakazi, join N2 to Kei River to East London and return.
- 7.1.1.5. Cofimvaba (Origin), Butterworth (Destination) ecbrcud120(31003931002F10047007)From Cofimvaba taxi rank join R61 and T36 to Tsomo, NNdabakazi to Butterworth and return.
- 7.1.1.6. Cofimvaba (Origin), King Williams Town (Destination) ecbrcud121(31003931009P10047008)From Cofimvaba taxi rank join R61 and N6 to Cathcart, Stutterheim to King William's town and return
- 7.1.1.7. Cofimvaba (Origin), Port Elizabeth (Destination) ecbrcud122(3100393100NP10047009)From Cofimvaba taxi rank join T61 and N6 to Cathcart, Seymour, Fort Beafort, Grahamstown join N2 to Port Elizabeth and return on the same route with passengers.

1) AOECCHLB11048 2) S.R. Mphekwana 7104165433080 0

3) BARKLEY EAST STREET, ELLIOT, ELLIOT, 5460 Elliot Taxi Association

4) not available New OL

5) 1 x 13 (Seating)

6)

- 7.1.) Proposed List of Routes
- 7.1.1.) Minibus taxi-type service
- 7.1.1.1. Elliot (Origin), Cape Town CBD (City of Cape Town) (Destination) ecbrcchd009(3100544209SS10045987)From authorized Elliot Rank, along R56 via Molteno to Middelburg, along N9 to N10 turn-off to Hanover, then along N1 via Beaufort West and Laingsburg to authorized Cape Town Rank and return.
- 7.1.1.2. Elliot (Origin), Barkly East (Destination) ecbrcchd008(31005431000U10045986)From authorized Elliot Rank, along R58 to Barkly East Rank and return. (May be operated in reverse direction)
- 7.1.1.3. Elliot (Origin), Cape Town CBD (City of Cape Town) (Destination) ecbrcchd247(3100544209SS10048013)From Elliot to Queenstown, Tarkastad, Cradock, Graaff Reinet, Aberdeen, Beaufort West, Cape Town and return.
- 7.1.1.4. Elliot (Origin), Pietermaritzburg (PMB/Msunduzi) (Destination) ecbrcchd245(31005422068T10048012)From Elliot taxi rank to Ugie, Maclear, Tsolo, Ioin N2 to Durban, Pietermaritzburg and return.
- 7.1.1.5. Elliot (Origin), Port Elizabeth (Destination) ecbrcchd248(3100543100NP10048011)From Elliot taxi rank to Queenstown, Fort Beaufort, Grahamstown, Port Elizabeth and return.
- 7.1.1.6. Elliot (Origin), Cape Town CBD (City of Cape Town) (Destination) ecbrcchd246(3100544209SS10048010)From Elliot Taxi rank to Engcobo, join R61 to Tsomo, Ngqamakwe, join N2 to East London, King William's Town, Grahamstown, Port Elizabeth, Cape Town and return.
- 7.1.1.7. Elliot (Origin), Rustenburg (Destination) ecbrcchd249(3100546100IN10048009)From Elliot Taxi rank to Barkley East, Aliwal North, Bloemfontein, Welkom, Klerksdorp, Ventersdorp, Rustenburg and return.
- 7.1.1.8. Elliot (Origin), Johannesburg Other (Johannesburg South) (Destination) ecbrcchd010(31005412059J10045988)From authorized Elliot Rank, along R58 via Aliwal North then along N6 through Smithfield, join the N1 and bypass Bloemfontein, along N1 to Kroonstad, along R76 via Orkney to Klerksdorp, along N12 via Potchefstroom to authorized Johannesburg Rank and return.
- 7.1.1.9. Elliot (Origin), Indwe (Destination) ecbrcchd007(31005431008I10045985)From authorized Elliot Rank, along R56 to Indwe Rank and return.
- 7.1.1.1 Elliot (Origin), Engcobo (Destination) ecbrcchd006(31005431005D10045984)From authorized Elliot Rank, unmarked road via Cala Pass to Engcobo and return.
- 7.1.1.1 Elliot (Origin), Ugie (Destination) ecbrcchd005(3100543100L810045983)From authorized Elliot Rank, along R56 to Ugie Rank and return.
- 7.1.1.1 Elliot (Origin), Cala (Destination) - ecbrcchd004(31005431002G00045982)From authorized Elliot Rank, along R396 to Cala Rank and return.

1) AOECCHLB11048 2) MW Mbam 6210315765080

4) not available

New OL

3) P.O.Box 132, Lady Frere, Lady Frere, 5435 Vaalbank Taxi Association

5) 1 x 15 (Seating)

Gazette Number: CHRIS HANI (20 Oct 2015)

- 7.1.) Proposed List of Routes
- 7.1.1.) Minibus taxi-type service
- 7.1.1.1. Lady Frere Taxi Rank (Origin), Cape Town Taxi Rank(Cape Town) (Destination) ecbrcchd2120(30014K4000WB10200424)From Vaalbank Taxi Rank via Lady Frere join R396 via Queenstown, take R61 via Tarkastad, Cradock, join N9 via Graaff-Reinet, Aberdeen, or join N6 via Cathcart, Stutterheim, King William's Town, East London, Port Alfred, Alexandria, or join R67 via Whittlesea, Fort Beaufort, Grahamstown, join N2 via Port Elizabeth, Humansdorp, Plettenberg Bay, Knysna, Wilderness, George, Mosselbay, Riversdale, Heideberg, Swellendam, via Montagu, or join R72 via Durbanville, Bellville, Milnerton, Kraaifontein, Kuilsriver, Stellenbosch, or join R318 via Ashton, Villersdorp, join N2 via Caledon, Cansbaai, Grabouw, Somerset West, Strand or join R397 via Molteno, Burgersdorp, Bethuli, join R56 via Steynsburg, Middleburg, De Aar, Britstown, Upington, Springbok, Malmasberry, Houtbay, Simonstown or join N9 via Arbedeen, Willmore, Uniondale, join N12 via Oudtshoorn, join R62 via Ladysmith, or via Ceres, Wellington, Boland Areas, Khayelitsha, Nyanga, Phillipi, Langa to Cape Town and return either way.
- 7.1.1.2. Lady Frere Taxi Rank (Origin), MESSINA TAXI RANK (Destination) ecbrcchd2121(30014K5001CQ10200436)From Vaalbank Taxi Rank via Lady Frere join R396 via Queenstown via Jamestown, Aliwal North, Rouxville, Smithfield, Redderburg, Bloemfontein, or join N8 via Kimberley, join N1 via Ventersburg, Kroonstad, or join R26 via Zastron, Wepener, join R702 via Dewetsdorp or join R26 via Hobhouse, Tweespruit, join R707 via Senekal, Petrustein, Helbrow, Vereeniging, Meyerton, Alberton, Germiston, Boksburg, Benoni, Brakpan, Springs, Kemptonpark, Tembisa, Sandton, Randburg, Krugersdorp, Randfontein, Johannesburg, Soweto, Westonaria, Carletonville, Rustenburg, or join R30 via

17

Virginia, Welkom, Odendaalsrus, Bothaville, Orkney, Stilfontein, Klerksdorp, Potchefstroom, Sasolburg, Sebokeng, Vanderbeilpark, Lichtenburg, Swartruggens, Pretoria, or join R26 via Hobhouse, Lady Brand, Ficksburg, Fouriesburg, Bethlehem, Harrismith, Vrede, Standerton, Ermelo, join N17 via Bethal, Secunda, Middleburg, join N4 via Komatipoort, or join R392 via Dordrecht, Indwe, Cala, join R56 via Elliot, Ugie, Maclear, Mount Fletcher, Matatiele, Kokstad, or join R61 via Cofimvaba, Engcobo, or join R409 via Tsomo, join N2 via Butterworth, Idutywa, Umtata, Tsolo, Qumbu, or join R56 towards Umzimkulu, Harding, Portshepston, Richmond, Durban, Richardsbay, Howick, Escourt, Ladysmith, or via Marikana, Britz, Garankuwa, Mabopane, Themba, Wambath, Modimolle, Polokwane to Musina and return either way.

- 7.1.1.3. Lady Frere AA (Lady Frere) (Origin), Lady Frere Taxi Rank (Destination) ecbrcchd2122(3201IO30014K00200439)From Jojweni, Zigquthu, Zwartwater, Qoqodala, Tsembeyi, Buffeldorrens, Mgqukhwebe, Bankies, Mhlanga, Macubeni, Guba, Maqubela, Greyspan, Cumakala, Ngqanda, Zingcaceni, Manyosi, Bhoqo, Ngonyama, Dubeni, Matyhantya, Makhapusi, Percy, Trust, Hala No. 1, Hala No. 2, or join second road towards Indwe, or unmarked gravel road via Maqashu, Ezingqolweni, Lower Ndonga, Soplan, Lubisi, Askenton, or via Ngcuka, Ngqoko, Bengu, Lanti, Mbinzana, Luqololo, Rwantsana, Tshatshu, Nkolonga, Sikhwanqeni, Nqiningana, Bolotwa, Mpotulo, Xonxa, Kundulu, Gqebenya, Cacadu, Mount Authur to Vaalbank Taxi Rank and return either way.
- 7.1.1.4. Queenstown (Origin), Cofimvaba (Destination) ecbrcchd112(3100HT31003910046123)From authorized Queenstown Rank, along N6, join R61 to Cofimvaba Rank and return.
- 7.1.1.5. Queenstown (Origin), Butterworth (Destination) ecbrcchd113(3100HT31002F10046124)From authorized Queenstown Rank, along N6, along R61, join Tsomo Raod via Nqamakwe to Ndabakazi junction, join N2 to authorized Butterworth Rank and return.
- 7.1.1.6. Queenstown (Origin), Tarkastad (Destination) ecbrcchd114(3100HT3100KJ10046125)From authorized Queenstown Rank, along R61 to Tarkastad and return.
- 7.1.1.7. Queenstown (Origin), King Williams Town (Destination) ecbrcchd116(3100HT31009P10046127)From authorized Queenstown Rank, along N6 to Stutterheim, join R346 to authorized King Williams Town Rank and return.
- 7.1.1.8. Queenstown (Origin), East London (Destination) ecbrcchd118(3100HT31004U10046129)From authorized Queenstown Rank, along N6 via Stutterheim, join Northeast Expressway, along Fitzpatrick Road to authorized East London Rank and return
- 7.1.1.9. Queenstown (Origin), Lady Frere (Destination) ecbrcchd119(3100HT3100BC10046130)From authorized Queenstown Rank, along N6, join R396 to authorized Lady Frere Rank and return.
- 7.1.1.1 Queenstown (Origin), Sterkstroom (Destination) ecbrcchd121(3100HT3100K210046132)From authorized Queenstown Rank, along N6, join R56 to authorized Sterkstroom Rank and return.
- 7.1.1.1 Queenstown (Origin), Steynsburg (Destination) ecbrcchd122(3100HT3100K310046133)From authorized Queenstown Rank, along N6, join R56 via Molteno to authorized Steynsburg Rank and return.
- 7.1.1.1 Queenstown (Origin), Burgersdorp (Destination) ecbrcchd123(3100HT31002C10046134)From authorized Queenstown Rank, along N6, join R56 to Molteno, along R397 to authorized Burgersdorp Rank and return.
- 7.1.1.1 Queenstown (Origin), Port Elizabeth (Destination) ecbrcchd124(3100HT3100NP10046135)From authorized Queenstown Rank, along N6 to R61, along R61 to R67, along R67 via Whittlesea, join N2 via Grahamstown to authorized Port Elizabeth Rank and return.
- 7.1.1.1 Queenstown (Origin), George (Destination) ecbrcchd125(3100HT41006410046136)From authorized Queenstown Rank, along N6 to R61, along R61 to R67, along R67 via Whittlesea, join N2 via Grahamstown, Port Elizabeth and Knysna to authorized George Rank and return.
- 7.1.1.1 Queenstown (Origin), George (Destination) ecbrcchd126(3100HT41006410046137)From authorized Queenstown Rank, along N6, along R61 via Cradock, join N9, along N9 via Graaff Reinet and Uniondale, join N12, along N12 to authorized George Rank and return.
- 7.1.1.1 Queenstown (Origin), Mosselbay (Destination) ecbrcchd127(3100HT4100EE10046139)From authorized Queenstown Rank, along N6 to R61, along R61 to R67, along R67 via Whittlesea, join N2 via Grahamstown, Port Elizabeth and George to authorized Mosselbay Rank and return.
- 7.1.1.1 Queenstown (Origin), Mosselbay (Destination) ecbrcchd128(3100HT4100EE10046140)From authorized Queenstown Rank, along N6, along R61 via Cradock, join N9, along N9 via Graaff Reinet and Uniondale, join N12, along N12 to George, along N2 to authorized Mosselbay Rank and return.
- 7.1.1.1 Queenstown (Origin), Cape Town CBD (City of Cape Town) (Destination) ecbrcchd129(3100HT4209SS10046141)From authorized Queenstown Rank, along N6, join R61, join R67 via Whittlesea, join N2 via Grahamstown and Somerset West to authorized Cape Town Rank and return.

- 7.1.1.1 Queenstown (Origin), Cape Town CBD (City of Cape Town) (Destination) ecbrcchd130(3100HT4209SS10046142)From authorized Queenstown Rank, along N6, join R61 via Cradock, join N9 via Graaff-Reinet and Uniondale, join N12 to Geoge, along N2 via Mossel Bay and Somerset West to authorized Cape Town Rank and return.
- 7.1.1.2 Queenstown (Origin), Cape Town CBD (City of Cape Town) (Destination) ecbrcchd131(3100HT4209SS10046143)From authorized Queenstown Rank, along N6, join R61 via Cradock, join N9 to Aberdeen, along R61 to Beaufort West, along N1 via Laingsburg and Paarl to authorized Cape Town Rank and return.
- 7.1.1.2 Queenstown (Origin), Sterkspruit (Destination) ecbrcchd132(3100HT3100K110046144)From authorized Queenstown Rank, along N6 via Jamestown to Aliwal North, along R58, along R392 via Herschel to authorized Sterkspruit Rank and return.
- 7.1.1.2 Queenstown (Origin), Welkom (Destination) ecbrcchd133(3100HT7100MF10046145)From authorized Queenstown Rank, along N6 via Aliwal North to Bloemfontein, along R30 via Theunissen to authorized Welkom Rank and return.
- 7.1.1.2 Queenstown (Origin), Johannesburg Other (Johannesburg South) (Destination) ecbrcchd134(3100HT12059J10046147)From authorized Queenstown Rank, along N6 via Aliwal North and Smithfield, join the N1 and bypass Bloemfontein, along N1 via Kroonstad and the Kroonval Toll Gate to authorized Johannesburg Rank and return.
- 7.1.1.2 Queenstown (Origin), Johannesburg Other (Johannesburg South) (Destination) ecbrcchd135(3100HT12059J10046148)From authorized Queenstown Rank, along N6 via Aliwal North to Bloemfontein, along R30 via Theunissen and Orkney to Klerksdorp, along N12 via Potchefstroom to authorized Johannesburg Rank and return.
- 7.1.1.2 Queenstown (Origin), Umtata (Destination) ecbrcchd136(3100HT3100LI10046149)From authorized Queenstown Rank, along N6, along R61, join Tsomo Raod via Nqamakwe to Ndabakazi junction, join N2, join Tsomo Raod via Nqamakwe to Ndabakazi junction, join N2 via Butterworth to authorized Umtata Rank and return.
- 7.1.1.2 Queenstown (Origin), Umtata (Destination) ecbrcchd137(3100HT3100LI10046150)From authorized Queenstown Rank, along N6, along R61 via Cofimvaba and Engcobo to authorized Umtata Rank and return.
- 7.1.1.2 Queenstown (Origin), Durban CBD (Durban Metro) (Destination) ecbrcchd138(3100HT2206LS10046151)From authorized Queenstown Rank, along N6, along R61 via Cofimvaba to Umtata, along N2 via Qumbu and Mount Frere, bypassing Kokstad, along R56 via Umzimkulu and Pietermaritzburg, along N3 to authorized Durban Rank and return.
- 7.1.1.2 Queenstown (Origin), Ezibeleni AA (Queenstown) (Destination) ecbrcchd211(3100HT32041500046233)From authorized Queenstown rank, along N6 to Lessyton and Ezibeleni and return.
- 7.1.1.2 Queenstown (Origin), Molteno (Destination) ecbrcchd213(3100HT3100E510046235)From authorized Queenstown Rank, along N6, join R56 to Molteno and return.
- 7.1.1.3 Queenstown (Origin), Johannesburg Other (Johannesburg South) (Destination) ecbrcchd214(3100HT12059J10046236)From authorized Queenstown Rank, along N6 via Aliwal North to Rouxville, along R26 via Wepener, Bethlehem, Frankfort, Vanderbijlpark and Vereeniging to authorized Johannesburg Rank and return.
- 7.1.1.3 Queenstown (Origin), Vaalbank (Queenstown) (Destination) ecbrcchd212(3100HT320AGR00047758)From authorized Queenstown Rank, along N6 to Vaalbank and return (May operate in reverse direction).

1) AOECCHLB11048 2) B WOWO 8906275532083

6

4) not available New OL

3) P.O BOX 506, COFIMVABA, COFIMVABA, 5380 COFIMVABA TAXI ASSOCIATION

5) 1 x 14 (Seating)

- 7.1.) Proposed List of Routes
- 7.1.1.) Minibus taxi-type service
- 7.1.1.1. Cofimvaba (Origin), Port Elizabeth (Destination) ecbrcud122(3100393100NP10047009)From Cofimvaba taxi rank join T61 and N6 to Cathcart, Seymour, Fort Beafort, Grahamstown join N2 to Port Elizabeth and return on the same route with passengers.
- 7.1.1.2. Cofimvaba (Origin), King Williams Town (Destination) ecbrcud121(31003931009P10047008)From Cofimvaba taxi rank join R61 and N6 to Cathcart, Stutterheim to King William's town and return
- 7.1.1.3. Cofimvaba (Origin), Butterworth (Destination) ecbrcud120(31003931002F10047007)From Cofimvaba taxi rank join R61 and T36 to Tsomo, NNdabakazi to Butterworth and return.

- 7.1.1.4. Cofimvaba (Origin), East London (Destination) ecbrcud119(31003931004U10047006)From Cofimvaba taxi rank join R61 and T36 to Tsomo, Nggamakwe, Ndabakazi, join N2 to Kei River to East London and return.
- 7.1.1.5. Cofimvaba (Origin), Pretoria (Destination) ecbrcud118(3100391100HM10047005)From Cofimvaba taxi rank join R61 and N6 to Queenstown, Jamestown Aliwal North, Rouxville, Smithfield, Reedersburg, Bloemfontein, Welkom, Orkney, Klerksdorp, Rustenburg, join N1 to Johannesburg, Kroonstad, Parys, Vereeniging, Sasol, Pretoria and retun.
- 7.1.1.6. Cofimvaba (Origin), Durban Metro (Destination) ecbrcud117(31003921004R10047002)From Cofimvaba taxi rank join R61 to Ngcobo, Umthatha, join N2 via Tsolo to Qumbu, Mt Frere, Mt'Ayliff, Kokstad, Umzimkhulu join R56 to Durban.
- 7.1.1.7. Cofimvaba (Origin), Cape Town CBD (City of Cape Town) (Destination) ecbrcud116(3100394209SS10047001)Taxi passengers and their personal effects from Cofimvaba taxi rank join R61 and N6 to Queenstown, Tarkastad, Cradock, Graafreinet join N9 to Arbdeen, Beaufort West, Langeen, Lainsburg, Tourism, Deperence, Worcester, Paarl, Khayelitsha, Langa, Gugulethu, Nyanga, Capetown and return the same route

1) AOECCHLB11048 2) B WOWO 8906275532083 8 New OL

3) P.O BOX 506, COFIMVABA, COFIMVABA, 5380 COFIMVABA TAXI ASSOCIATION

4) not available

5) 1 x 13 (Seating)

6)

Gazette Number: CHRIS HANI (20 Oct 2015)

- 7.1.) Proposed List of Routes
- 7.1.1.) Minibus taxi-type service
- 7.1.1.1. Cofimvaba (Origin), Durban Metro (Destination) ecbrcud117(31003921004R10047002)From Cofimvaba taxi rank join R61 to Ngcobo, Umthatha, join N2 via Tsolo to Qumbu, Mt Frere, Mt'Ayliff, Kokstad, Umzimkhulu join R56 to Durban.
- 7.1.1.2. Cofimvaba (Origin), Pretoria (Destination) ecbrcud118(3100391100HM10047005)From Cofimvaba taxi rank join R61 and N6 to Queenstown, Jamestown Aliwal North, Rouxville, Smithfield, Reedersburg, Bloemfontein, Welkom, Orkney, Klerksdorp, Rustenburg, join N1 to Johannesburg, Kroonstad, Parys, Vereeniging, Sasol, Pretoria and retun.
- 7.1.1.3. Cofimvaba (Origin), East London (Destination) ecbrcud119(31003931004U10047006)From Cofimvaba taxi rank join R61 and T36 to Tsomo, Ngqamakwe, Ndabakazi, join N2 to Kei River to East London and return.
- 7.1.1.4. Cofimvaba (Origin), Butterworth (Destination) ecbrcud120(31003931002F10047007)From Cofimvaba taxi rank join R61 and T36 to Tsomo, NNdabakazi to Butterworth and return.
- 7.1.1.5. Cofimvaba (Origin), Cape Town CBD (City of Cape Town) (Destination) ecbrcud116(3100394209SS10047001)Taxi passengers and their personal effects from Cofimvaba taxi rank join R61 and N6 to Queenstown, Tarkastad, Cradock, Graafreinet join N9 to Arbdeen, Beaufort West, Langeen, Lainsburg, Tourism, Deperence, Worcester, Paarl, Khayelitsha, Langa, Gugulethu, Nyanga, Capetown and return the same route
- 7.1.1.6. Cofimvaba (Origin), King Williams Town (Destination) ecbrcud121(31003931009P10047008)From Cofimvaba taxi rank join R61 and N6 to Cathcart, Stutterheim to King William's town and return
- Cofimvaba (Origin), Port Elizabeth (Destination) ecbrcud122(3100393100NP10047009)From Cofimvaba taxi rank join T61 and N6 to Cathcart, Seymour, Fort Beafort, Grahamstown join N2 to Port Elizabeth and return on the same route with passengers.

1) AOECCHLB11059 2) Sithonga S Mabaso 5302065472081

3) 1916 Newvale, Ekuphumleni T/Ship, Whittlesea, 5360 **HEWU TAXI ASSOCIATION**

4) not available New OI 5) 1 x 15 (Seating)

Gazette Number: CHRIS HANI (20 Oct 2015) 6)

- 7.1.) Proposed List of Routes
- 7.1.1.) Minibus taxi-type service
- 7.1.1.1. Whittlesea/Sada (Origin), Cape Town CBD (City of Cape Town) (Destination) ecbrcchd018(3100MO4209SS10045996)From authorized Whittlesea Rank, along R67 via Fort Beaufort, join N2 via Grahamstown, Port Elizabeth, Mosselbay and Somerset West to authorized Cape Town Rank and return.
- 7.1.1.2. Whittlesea/Sada (Origin), Cape Town CBD (City of Cape Town) (Destination) ecbrcchd019(3100MO4209SS10045997)From authorized Whittlesea Rank, along R67, join R61, along R61 via Cradock, join N9 to Aberdeen, along R61 to Beaufort West, along N1 via Laingsburg and Paarl to authorized Cape Town Rank and
- 7.1.1.3. Whittlesea/Sada (Origin), Mosselbay (Destination) ecbrcchd017(3100MO4100EE10045995)From authorized Whittlesea

20

- Rank, along R67 via Fort Beaufort, join N2 via Grahamstown, Port Elizabeth and George to authorized Mosselbay Rank and return.
- 7.1.1.4. Whittlesea/Sada (Origin), King Williams Town (Destination) ecbrcchd014(3100MO31009P10045992)From authorized Whittlesea Rank, along R67 to Fort Beaufort, along R63 via Alice to authorized King Williams Town Rank and return.
- 7.1.1.5. Whittlesea/Sada (Origin), Port Elizabeth (Destination) ecbrcchd016(3100MO3100NP10045994)From authorized Whittlesea Rank, along R67 via Fort Beaufort, join N2 via Grahamstown to authorized Port Elizabeth Rank and return.
- 7.1.1.6. Whittlesea/Sada (Origin), Johannesburg Other (Johannesburg South) (Destination) ecbrcchd015(3100MO12059J10045993)From authorized Whittlesea Rank, along R67, join R61 to Queenstown, along N6 via Aliwal North and Smithfield, join the N1 and bypass Bloemfontein, along N1 via Kroonstad and the Kroonval Toll Gate to authorized Johannesburg Rank and return.
- 7.1.1.7. Whittlesea/Sada (Origin), King Williams Town (Destination) ecbrcchd013(3100MO31009P10045991)From authorized Whittlesea Rank, along R67, join R345 to Cathcart, along N6 to Stutterheim, along R346 to authorized King Williams Town Rank and return.
- 7.1.1.8. Whittlesea (Hewu) (Origin), Cape Town Taxi Rank(Cape Town) (Destination) ecbrcchd0023(3001DS4000WB10201392)From Whittlesea Taxi Rank via Queenstown join R61 via Tarkastad, Cradock, join N9 via Graaff-Reinet, Aberdeen, turn right and join R61 via Beaufort West, join N1 via Laingsburg, Worcester, Wellington, Paarl, Durbanville, Milnerton, Kraaifontein, Kuilsriver, Stellenbosch, or via Fort Beaufort, Grahamstown, join N2 via Port Elizabeth, Humansdorp, Plettenbergbay, Knysna, Wilderness, George, Mosselbay, Riversdale, Heidelberg, Swellendam, join R318 via Montagu, Robertson, Ashton, Villersdorp, Caledon, join N2 via Cansbaai, Hermanus, Grabouw, Somerset West, Strand, Ceres, Wellington, Boland Areas, Khayelitsha, Nyanga, Phillipi, Langa, or join R397 via Molteno, Burgersdorp, Bethuli, join N1 via Richmond, Middleburg, join N10 via Hannover, join N1 via Richmond, De Aar, Beaufort West to Cape Town and return either way on the same route.
- 7.1.1.9. Whittlesea/Sada (Origin), Queenstown (Destination) ecbrcchd012(3100MO3100HT00045990)From authorized Whittlesea Rank, along R67, join R61 to authorized Queenstown Rank and return.
- 7.1.1.1 Whittlesea/Sada (Origin), Whittlesea/Sada (Destination) ecbrcchd011(3100MO3100MO00045989)From authorized Whittlesea Rank, along R67 to Lambo, McBride, Mkula, Kamastone, Didimana, Gonshini, Sada, Dyamala, Engojimi, Enbekweni, Qxton, Yonda, Zweledinga, Hakney, Muswa, Echibini and Eardley and return.
- 7.1.1.1 Whittlesea (Hewu) (Origin), Durban Taxi Rank (Destination) ecbrcchd0021(3001DS20018410201389)From Whittlesea Taxi Rank join R66 via Queenstown, join R392 via Dordrecht, Maclear, Tsolo, join R61 via Cofimvaba, Engcobo, Umtata, Tsomo, Ngqamakwe, Ndabakazi, join N2 via Butterworth, Idutywa, Tsolo, Qumbu, Mount Frere, Mount Ayliff, Kokstad, join R56 via Umzimkhulu, Harding, Port Shepstone, Umzinto, Ixopo, Amanzimtoti, Isipingo, Umlazi, via Richmnond, Pietermaritzburg to Durban and return either way on the same route.
- 7.1.1.1 Whittlesea (Hewu) (Origin), MESSINA TAXI RANK (Destination) ecbrcchd0022(3001DS5001CQ10201391)From Whittlesea Taxi Rank join R67 via Queenstown, join N6 via Jamestown, Aliwal North, Rouxville, Smithfield, Reddersburg, Bloemfontein, join N1 via Ventersburg, Kroonstad, or join R26 via Zastron, Wepener, join R702 via Dewetsdorp, or via Bramfort, Theunissen, join R30 via Virginia, Welkom, Odendaalsrus, Bothaville, Orkney, Stifontein, Klerksdorp, Ventersdorp, Rustenburg, or via Potchefstroom, Sasolburg, Sebokeng, Vanderbylpark, Lichtenburg, Swartruggens, or take R26 via Hobhouse, Ladybrand, Fickburg, Foriesburg, Bethlehem, Harrismith, Vrede, Standerton, Ermelo, take N17 via Batplas, Barberton, Bethal, Secunda, join R35 via Middelburg, Nelspruit, or join R26 via Hobhouse, Tweespruit, join R707 via Senekal, Petrustein, Helbron, Vereeniging, Meyerton, Alberton, Germiston, Boksburg, Benoni, Brakpan, Springs, Kempton Park, Tembisa, Sandton, Randburg, Krugersdorp, Roodepoort, Randfontein, Johannesburg, Soweto, Westonaria, Carletonville, Rustenburg, Marikana, Britz, Garankuwa, Mabopane, Themba, Wambath, Modimolle, Polokwane, to Musina and return either way on the same route.
- 7.1.1.1 Whittlesea (Hewu) (Origin), Cape Town Taxi Rank(Cape Town) (Destination) ecbrcchd0012(3001DS4000WB10190052)From Whittlesea to Cape Town along R67 via Queenstown, Sterkstroom, Molteno, Burgesdorp, Venterstad, Colesburg, Middleburg Cape, or along R61 via Tarkastad, Cradock, Graaf-Reinet, Aberdeen, Willowmore, George, Oudtshoorn, Uniondale, Mosselbay, Riversdale, Stellenbosch, Strand or Beaufort West, Wocerster, Robertson, Paarl, Belville, Khayelitsha, Phillipi, Nyanga, Langa to Cape Town and return either way on the same routes
- 7.1.1.1 Whittlesea (Hewu) (Origin), Rustenburg Taxi Rank(Rustenburg) (Destination) ecbrcchd0011(3001DS6000YJ10190050)From Whittlesea taxi rank to Rustenburg taking R67 towards Queenstown, via
 Queenstion along N6 towards Jamestown, via Jamestown, Alwal North, Rouxville, along R28 towards Wepenaar, via
 Wepenaar, Houbhouse, Ladybrandt, Ficksburg, Clocolan, Bethelehem, Waden, Frede, Standerton, Bethalie, Emerlo,
 Caroline, Nelspruit, Middleberg, Secunda, Witbank, Polokwana or along N6 via Smithfield, Reddersburg, Bloemfontein,
 join N1 towards Kroonstad via Brandford, Theunesson, Virginia, Welkom, Bothaville, Oddendaalsrust, Klerksdorp,
 Johannesburg, Pretoria, Orkney, Ventersdorp, Debby to Rustenburg and return either way on the same routes

- 1) AOECCHLB11073 2) SM MABECE 5801165878089 2
- 4) not available New OL

6)

- 3) P O BOX 476, WHITTLESEA, WHITTLESEA, 5360 WHITTLESEA UNCEDO SERVICE TAXI ASSOCIATION
- 5) 1 x 13 (Seating)

- 7.1.) Proposed List of Routes
- 7.1.1.) Minibus taxi-type service
- 7.1.1.1. Whittlesea (Hewu) (Origin), Cape Town Taxi Rank(Cape Town) (Destination) ecbrccd503(3001DS4000WB10201388)From Whittlesea Taxi Rank via Queenstown join R61 via Tarkastad, Cradock, join N9 via Graaff-Reinet, Aberdeen, turn right and join R61 via Beaufort West, join N1 via Laingsburg, Worcester, Wellington, Paarl, Durbanville, Milnerton, Kraaifontein, Kuilsriver, Stellenbosch, or via Fort Beaufort, Grahamstown join N2 via Port Elizabeth, Humansdorp, Plettenbergbay, Knysna, Wilderness, George, Mosselbay, Riversdale, Heidelberg, Swellendam, join R318 via Montagu, Robertson, Ashton, Villersdorp, Caledon, join N2 via Cansbaai, Hermanus, Grabouw, Somerset West, Strand, Ceres, Wellington, Boland Areas, Khayelitsha, Nyanga, Phillipi, Langa or join R397 via Molteno, Burgersdorp, Bethuli, join N1 via Richmond, Middleburg join N10 via Hannover, join N1 via Richmond, De Aar, Beaufort West to Cape Town and return either way on the same route.
- 7.1.1.2. Whittlesea (Hewu) (Origin), MESSINA TAXI RANK (Destination) ecbrccd502(3001DS5001CQ10201387)From Whittlesea Taxi Rank join R67 via Queenstown, join N6 via Jamestown, Aliwal North, Rouxville, Smithfield, Reddersburg, Bloemfontein, join N1 via Ventersburg, Kroonstad or join R26 via Zastron, Wepener, join R702 via Dewetsdorp, or via Branford, Theunissen, join R30 via Virginia, Welkom, Odendaalsrus, Bothaville, Orkney, Stilfontein, Klerksdorp, Ventersdorp, Rustenburg or via Potchefstroom, Sasolburg, Sebokeng, Vandebylpark, Lichtenburg, Swartruggens, or take R26 via Hobhouse, Ladybrand, Ficksburg, Fouriesburg, Bethlehem, Harrismith, Vrede, Standerton, Ermelo, take N17 via Batplas, Barberton, Bethal, Secunda, join R35 via Middelburg, Nelspruit, or join R26 via Hobhouse, Tweespruit, join R707 via Senekal, Petrustein, Helbron, Vereeniging, Meyerton, Alberton, Germiston, Boksburg, Benoni, Brakpan, Springs, Kempton Park, Tembisa, Sandton, Randburg, Krugersdorp, Roodepoort, Randfontein, Johannesburg, Soweto, Westonaria, Carletonville, Rustenburg, Marikana, Britz, Garankuwa, Mabopane, Themba, Wambath, Modimolle, Polokwane to Musina and return either way on the same route.
- 7.1.1.3. Whittlesea (Hewu) (Origin), Durban Taxi Rank (Destination) ecbrccd501(3001DS20018410201386)From Whittlesea Taxi Rank join R66 via Queenstown, join R392 via Dordrecht, Maclear, Tsolo, join N2, join R61 via Cofimvaba, Engcobo, Umtata, Tsomo, Ngqamakwe, Ndabakazi, join N2 via Butterworth, Idutywa, Tsolo, Qumbu, Mount Frere, Mount Ayliff, Kokstad, join R56 via UMzimkhulu, Harding, Port Shepstone, Umzinto, Ixopo, Amanzimtoti, Isipingo, Umlazi, via Richmond, Pietermaritzburg to Durban and return either way on the same routes.
- 7.1.1.4. Whittlesea/Sada (Origin), Whittlesea/Sada (Destination) ecbrcchd215(3100MO3100MO00046238)From authorized Whittlesea Rank, along R67 to Sada and Ekuphumleni and return.
- 7.1.1.5. Whittlesea/Sada (Origin), Lady Frere (Destination) ecbrcchd216(3100MO3100BC10046239)From authorized Whittlesea Rank, along R67, join R61 to Queenstown, along R396 to authorized Lady Frere Rank and return.
- 7.1.1.6. Whittlesea/Sada (Origin), Butterworth (Destination) ecbrcchd217(3100MO31002F10046240)From authorized Whittlesea Rank, along R67, join R345 to Cathcart, along R351, join R61 via Tsomo and Nqamakwe, join N2 to authorized Butterworth Rank and return.
- 7.1.1.7. Whittlesea/Sada (Origin), East London (Destination) ecbrcchd218(3100MO31004U10046241)From authorized Whittlesea Rank, along R67, join R345 to Cathcart, along N6, join Northeast Expressway to authorized East London Rank and return.
- 7.1.1.8. Whittlesea/Sada (Origin), Fort Beaufort (Destination) ecbrcchd219(3100MO31005Q10046242)From authorized Whittlesea Rank, along R67 to authorized Fort Beaufort Rank and return.
- 7.1.1.9. Whittlesea/Sada (Origin), Grahamstown (Destination) ecbrcchd220(3100MO31006E10046243)From authorized Whittlesea Rank, along R67 via Fort Beaufort, join N2 to authorized Grahamstown Rank and return.
- 7.1.1.1 Whittlesea/Sada (Origin), George (Destination) ecbrcchd222(3100MO41006410046244)From authorized Whittlesea Rank, along R67, join R61 via Cradock, join N9, along N9 via Graaff Reinet and Uniondale, join N12, along N12 to authorized George Rank and return.
- 7.1.1.1 Whittlesea/Sada (Origin), George (Destination) ecbrcchd221(3100MO41006410046245)From authorized Whittlesea Rank, along R67 via Fort Beaufort, join N2 via Grahamstown, Port Elizabeth and Knysna to authorized George Rank and return.
- 7.1.1.1 Whittlesea/Sada (Origin), Cape Town CBD (City of Cape Town) (Destination) ecbrcchd223(3100MO4209SS10046246)From authorized Whittlesea Rank, along R67, join R61 via Cradock, join N9,
 along N9 via Graaff Reinet and Uniondale, join N12 towards George, join N2 towards Mosselbay, Somerset West to
 authorized Cape Town Rank ONLY off-loading on demarcated taxi stops WITHOUT loading and return the same route

backwards.

- 7.1.1.1 Whittlesea/Sada (Origin), Umtata (Destination) ecbrcchd224(3100MO3100LI10046247)From authorized Whittlesea Rank, along R67, join R345 to Cathcart, join R351, along R61, join Tsomo Raod via Nqamakwe to Ndabakazi junction, join N2, join Tsomo Raod via Nqamakwe to Ndabakazi junction, join N2 via Butterworth to authorized Umtata Rank and return.
- 7.1.1.1 Whittlesea/Sada (Origin), Umtata (Destination) ecbrcchd225(3100MO3100LI10046248)From authorized Whittlesea Rank, along R67, join R345 to Cathcart, along R351, join R61 via Engcobo to authorized Umtata Rank and return.
- 7.1.1.1 Whittlesea/Sada (Origin), PARK CITY MAIN TAXI RANK (Johannesburg) (Destination) ecbrcch510(3100MO1000Z710138491)From authorized whittlesea rank along R67 join R61 towards Queenstown and
 join N6 towards James town, Alwal North, Rouxville,Smithfield, Reddersburg, bypass Bloemfontein join N1 towards
 Kroonstad to authorized rank in Johannesburg ONL off-loading WITHOUT loadind enroute and return the same rooute
 backwards
- 7.1.1.1 Whittlesea (Uncedo) (Origin), Queenstown Taxi Rank (Destination) ecbrccd511(30012K3100M000138503)From authorized Whittlesea rank joining R61 to authorized Queenstown rank off-loading and loading passengers on designated taxi stops enroute to the destination and return the same route backwards WITHOUT Loading enroute.
- 7.1.1.1 Whittlesea (Uncedo) (Origin), King Williams Town (Destination) ecbrccd512(3001DU31009P10138505)From authorized Whittlesea rank, along R67 join R345 towards Carthcart turn right and join N6 towards Stutterheim turn right and join R346 to authorized King William's Town rank ONLY off-loading passengers on demarcated taxi stops WITHOUT loading enroute to the destination and return the same route backwards
- 1) AOECCHLB11073 2) Paulus Zakhele Siyoyo 5706205743088 3) Mcewula admin. area, Cala, Cala, 5455 INDWE TAXI 9 ASSOCIATION
- 4) not available New OL 5) 1 x 15 (Seating)

- 7.1.) Proposed List of Routes
- 7.1.1.) Minibus taxi-type service
- 7.1.1.1. Indwe (Origin), Lady Frere (Destination) ecbrcchd039(31008I3100BC00046017)From Indwe Rank, along R56, dropping off and picking up passengers at Villages, join R396 to Villages, continue along R396 to Lady Frere Rank and return.
- 7.1.1.2. Indwe (Origin), Dordrecht (Destination) ecbrcchd038(31008I31004H00046016)From Indwe Rank, along R56, dropping off and picking up passengers at Farms, continue along R56 to Dordrecht Rank and return.
- 7.1.1.3. Indwe Taxi Rank (Origin), Indwe (Indwe) (Destination) ecbrcchd0049(30013C3202NR00201407)From Indwe Taxi Rank via Vukani Village, Guba Farms, Guba Hoek, Platkop, Machibeni, Mhlanga, Mgwalana, Lupapasi, Mceula, Hala No. 1 Hala No. 2, Ida Farms, and all surrounding farms and return back to Indwe Taxi Rank either way.
- 7.1.1.4. Indwe Taxi Rank (Origin), Durban Taxi Rank (Destination) ecbrcchd0048(30013C20018410201403)From Indwe Taxi Rank join R56 via Elliot, Ugie, Maclear, Mount Fletcher, Matatiele, Kokstad or towards Tsolo join N2 via Engcobo, Umtata, Qumbu, Mount Ayliff or towards UMzimkhulu, Harding, Port Shepstone, Richmond, Pietmaritzburg, join N3 to Durban Taxi Rank and return either way on the same route.
- 7.1.1.5. Indwe Taxi Rank (Origin), MESSINA TAXI RANK (Destination) ecbrcchd0047(30013C5001CQ10201400)From Indwe Taxi Rank join R56 via Dordrecht join N6 via Jamestown, Aliwal North, Rouxville, Smithfield, Redersburg, Bloemfontein join N1 via Ventersburg, Kroonstad, Johannesburg or join R56 via Elliot, Barkley East, turn right via Sterkspruit, Zastron, Wepener, Lady Brand, Dewetsdorp, Hobhouse, Tweespruit, Senekal, Petrustein, Helbron, Sasolburg, Vereeniging, Germiston, Meyerton, Alberton, Boksburg, Benoni, Brakpan, Springs, Kempton Park, Tembisa, Sandton, Randburg, Krugersdorp, Roodepoort, Randfontein, Soweto, Westonaria, Carletonville, Rustenburg, Marikana, Brits, Garankuwa, Mabopane, Themba, Modimolle or join R30 via Virginia, Welkom, Odendaalsrus, Bothaville, Orkney, Stilfontein, Klerksdorp, Potchefstroom, Sebokeng, Vanderbeilpark, Lichtenburg, Parys, Foschville, Evaton, Nigel, Springs or join R26 via Lady brand, Ficksburg, Fouriesburg, Bethlehem, Harrismith, Vrede, Standerton, Ermelo join N17 via Bethel, Secunda join R35 via Middleburg join N4 towards via Komatipoort to Musina and return either way on the same route.
- 7.1.1.6. Indwe Taxi Rank (Origin), Cape Town Taxi Rank(Cape Town) (Destination) ecbrcchd0046(30013C4000WB10201398)From Indwe Taxi Rank join R56 towards Dordrecht, Molteno, Steynsburg, Middleburg, join N10 via Hannover, join N1 via Richmond, Three Sisters, Beaufort West, Laingsburg, Worcester, Paarl or join N9 via Graaff-Reinet, Arbedeen or join R392 via Queenstown or join R61 via Tarkastad, Cradock or join R67 via Whittlesea, Fortbeaufort, Grahamstown, join N2 towards Port Elizabeth, Humansdorp, Plettenberg bay, Knysna, Wilderness, George, Mosselbay, Riversdale, Heidelberg, Swellendam, join R318 via Montagu, Robertson, Ashton, Villersdorp, Caledon, Cansbaai, Harmanus, Grabouw, Somerset West, Strand, Ceres, Boland Areas, Khayelitsha, Nyanga, Phillipi, Langa, Mfuleni, Mitchelsplain or join R56 via De Aar, Britstown, Prieska, Upington or join N7 via Malmasberry, Houtbay, Simonstown or join N9 via Willowmore, Uniondale or join N12 via Oudtshoorn, Ladysmith to Cape

Town Taxi Rank and return either way on the same route.

- 7.1.1.7. Indwe (Origin), Elliot (Destination) ecbrcchd040(31008I31005410046018)From Indwe Rank, along R56, dropping off and picking up passengers at Ida, continue along R56 to Elliot Rank and return.
- 7.1.1.8. Indwe (Origin), Cala (Destination) ecbrcchd041(31008I31002G10046019)From Indwe Rank, along R56, dropping off and picking up passengers at Villages, join R396 to Villages, continue along R396 to Cala Rank and return.
- 7.1.1.9. Indwe (Origin), Queenstown (Destination) ecbrcchd042(31008I3100HT10046020)From Indwe Rank, along R56, join R392, join R396 to authorized Queenstown Rank and return.
- 7.1.1.1 Indwe (Origin), Cape Town CBD (City of Cape Town) (Destination) ecbrcchd043(31008l4209SS10046021)From authorized indwe Rank, along R56 via Molteno to Middelburg, along R398 to N1, along N1 via Beaufort West and Laingsburg to authorized Cape Town Rank and return.
- 7.1.1.1 Indwe (Origin), Johannesburg Other (Johannesburg South) (Destination) ecbrcchd044(31008l12059J10046022)From authorized Indwe Rank, along R56, join N6 via Aliwal North and Smithfield, join the N1 and bypass Bloemfontein, along N1 via Kroonstad to authorized Johannesburg Rank and return.
- 7.1.1.1 Indwe (Origin), Durban Metro (Destination) ecbrcchd045(31008I21004R10046023)From authorized Indwe Rank, along R56 via Elliot, along R396 via Maclear and Tsolo, join N2 via Port Shepstone to authorized Durban Rank and return.

1) AOECCHLB11074 2) M A Kilani 6201017430081

U

4) not available New OL

6)

3) P O BOX 1161, LADY FRERE, LADY FRERE, 5410 Lady Frere Taxi Association

5) 1 x 13 (Seating)

- 7.1.) Proposed List of Routes
- 7.1.1.) Minibus taxi-type service
- 7.1.1.1. Lady Frere (Origin), Askeaton (Emalahleni Rural) (Destination) ecbrcchd046(3100BC320AGP00046024)From authorized Lady Frere Rank, along R396 to Mkapusi, Driver's Drift and Askeaton and return.
- 7.1.1.2. Lady Frere (Origin), Musina Rural (Destination) ecbrcchd0650(3100BC5100EP10199027)From Lady Frere Taxi Rank join R396 via Queenstown, join N6 via Jamestown, Aliwal North, Rouxville, Smithfield, Reddersburg, Bloemfontein, or join N8 via Kimberley, join N1 via Ventersburg, Kroonstad, or join R26 via Zastron, Wepener, join R702 vis Dewetsdorp, or join R26 via Hobhouse, Tweespruit, join R707 via Senekal, Petrustein, Helbron, Vereeniging, Meyerton, Alberton, Germiston, Boksburg, Benoni, Brakpan, Springs, Kempton Park, Tembisa, Sandton, Randburg, Krugersdorp, Randfontein, Johannesburg, Soweto, Westonaria, Carletonville, Rustenburg, or join R30 via Virginia, Welkom, Odendaalrus, Bothaville, Orkney, Stilfontein, Kleksdorp, Potchestroom, Sasolburg, Sebokeng, Vandebilpark, Lichtenburg, Swartruggens, Pretoria, or join R26 via Hobhouse, Lady Brand, Ficksburg, Fourisburg, Bethlehem, Harrismith, Vrede, Standerton, Ermelo, join N17 via Bethal, Secunda, Middelburg, join N4 via Komatipoort, or join R392 via Dordrecht, Indwe, Cala, join R56 via Elliot, Ugie, Maclear, Mount Fletcher, Matatiele, Kokstad, or join R61 via Cofimvaba, Engcobo, or join R409 via Tsomo, join N2 via Butterworth, Idutywa, Umtata, Tsolo, Qumbu, Kokstad, join R56 via Umzimkulu, Harding, Port Shepstone, Richmond, Durban, Richards Bay, Howick, Escourt, Ladysmith, or via Marikana, Britz, Garankuwa, Mabopane, Themba, Warmbath, Madimolle, Polokwane, Mokopane to Musina and return either way
- 7.1.1.3. Lady Frere Taxi Rank (Origin), Cape Town Taxi Rank(Cape Town) (Destination) ecbrcchd0651(30014K4000WB10199034)From Lady Frere Taxi Rank join R396 via Queenstown, join R61 via Tarkastad, Cradock, join N9 via GraafF-Reinet, Aberdeen, or join N6 via Cartcath, Stuttereim, King William's Town, Bisho, East London, join R72 via Port Alfred, Alexandria, or join R61 via Beafort West, join N1 via Lainsburg, Worcester, Wellington, Paarl, Durbanville, Bellville, Milnerton, Kraaifontein, Kuilsriver, Stellenbosch, or join R67 via Whittlesea, Fort Beaufort, Grahamstown, join N2 via Port Elizabeth, Humansdorp, Plettenberg Bay, Knysna, Wilderness, George, Mosselbay, Riversdale, Heidelberg, Swellendam, join R60 via Montagu, or join R318 via Ashton, Villiersdorp, join N2 via Caledon, Cansbaai, Hermanus, Grabouw, Somerset West, Strand, or join R397 via Molteno, Burgersdorp, Bethulie, join R56 via Stynsburg, Middelburg, Hanover, De Aar, Britstown, Upington, Springbok, Malmersbury, Houtbay, Simonstown, or join N9 via Arbedeen, Willowmore, Uniondale, join N12 via Oudshoorn, join R62 via Ladysmith or via Ceres, Wellington, Boland Areas, Khayelitsha, Nyanga, Phillipi, Langa to Cape Town and return either way.
- 7.1.1.4. Lady Frere AA (Lady Frere) (Origin), Lady Frere Taxi Rank (Destination) ecbrcchd0652(3201IO30014K00199035)From Percy, Trust, Hala No. 1 Hala No. 2 or join Secondary Road towards Indwe or unmarked gravel road via Maqashu, Ezingqolweni, Lower Ndonga, Seplan, Lubisi, Askeaton, or from Ngcuka, Ngqoko, Bengu, Lanti, Mbinzana, Luqolo, Rwantsana, Tshatshu, Nkolonga, Sikhwanqeni, Nqiningana, Bolotwa, Mpotulo, Xonxa, Kundulu, Gqebenya, Matyantya, Macibini, Mckaysnek, Dubeni, Mtsheko, or from Cacadu, Mount Arthur, Makapusi, Jojweni, Vaalbank, Zingquthu, Swartwater, Qoqodala, Tsembeyi, Buffeldorrens, Mgqukhwebe, Bankies, Mhlanga, Macubeni, Guba, Maqubela, Greyspan, Cumakala, Ngqanda to Lady Frere and return either way.
- 7.1.1.5. Lady Frere (Origin), Bolotwa (Destination) ecbrcchd047(3100BC3100NY10046025)From authorized Lady Frere Rank,

- along R396, join unmarked gravel road to Bolotwa and return.
- 7.1.1.6. Lady Frere (Origin), Indwe (Destination) ecbrcchd048(3100BC31008I00046026)From authorized Lady Frere Rank, along R396, join secondary road to Indwe Rank and return.
- 7.1.1.7. Lady Frere (Origin), Cofimvaba (Destination) ecbrcchd049(3100BC31003910046027)From authorized Lady Frere Rank, along R396, join unmarked gravel road, join R61 to Cofimvaba Rank and return.
- 7.1.1.8. Lady Frere (Origin), Queenstown (Destination) ecbrcchd050(3100BC3100HT10046028)From authorized Lady Frere Rank, along R396 to authorized Queenstown Rank and return.
- 7.1.1.9. Lady Frere (Origin), King Williams Town (Destination) ecbrcchd051(3100BC31009P10046029)From authorized Lady Frere Rank, along R396 to Queenstown, along N6 to Stutterheim, along R346 to authorized King Williams Town Rank and return.
- 7.1.1.1 Lady Frere (Origin), East London (Destination) ecbrcchd052(3100BC31004U10046030)From authorized Lady Frere Rank, along R396 to Queenstown, along N6, join Northeast Expressway to authorized East London Rank and return.
- 7.1.1.1 Lady Frere (Origin), Cala (Destination) ecbrcchd053(3100BC31002G10046031)From authorized Lady Frere Rank, along R396 to Cala Rank and return.
- 7.1.1.1 Lady Frere (Origin), Umtata (Destination) ecbrcchd054(3100BC3100LI10046032)From authorized Lady Frere Rank, along R396, join unmarked gravel road to R61 via Cofimvaba to authorized Umtata Rank and return.
- 7.1.1.1 Lady Frere (Origin), Sterkspruit (Destination) ecbrcchd055(3100BC3100K110046033)From authorized Lady Frere Rank, along R396 to Elliot, along R58 via Barkly East, join R392 to authorized Sterkspruit Rank and return.
- 7.1.1.1 Lady Frere (Origin), Port Elizabeth (Destination) ecbrcchd056(3100BC3100NP10046034)From authorized Lady Frere Rank, along R396 to Queenstown, along N6 via Stutterheim, join R346 to King Williams Town, along N2 via Grahamstown to authorized Port Elizabeth Rank and return.
- 7.1.1.1 Lady Frere (Origin), George (Destination) ecbrcchd057(3100BC41006410046035)From authorized Lady Frere Rank, along R396 to Queenstown, along N6 via Stutterheim, join R346 to King Williams Town, along N2 via Grahamstown, Port Elizabeth and Knysna to authorized George Rank and return.
- 7.1.1.1 Lady Frere (Origin), Mosselbay (Destination) ecbrcchd058(3100BC4100EE10046036)From authorized Lady Frere Rank, along R396 to Queenstown, along N6 via Stutterheim, join R346 to King Williams Town, along N2 via Port Elizabeth and George to authorized Mosselbay Rank and return.
- 7.1.1.1 Lady Frere (Origin), Paarl (Destination) ecbrcchd059(3100BC4100GH10046037)From authorized Lady Frere Rank, along R396 to Queenstown, along R61 via Cradock, join N9 to Aberdeen, along R61 to Beaufort West, along N1 via Laingsburg to authorized Paarl Rank and return.
- 7.1.1.1 Lady Frere (Origin), Cape Town CBD (City of Cape Town) (Destination) ecbrcchd060(3100BC4209SS10046038)From authorized Lady Frere Rank, along R396 to Queenstown, along N6 via Stutterheim, join R346 to King Williams Town, along N2 via Port Elizabeth, Mosselbay and Somerset West to authorized Cape Town Rank and return.
- 7.1.1.1 Lady Frere (Origin), Cape Town CBD (City of Cape Town) (Destination) ecbrcchd061(3100BC4209SS10046039)From authorized Lady Frere Rank, along R396 to Queenstown, along R61 via Cradock, join N9 to Aberdeen, along R61 to Beaufort West, along N1 via Laingsburg and Paarl to authorized Cape Town Rank and return.
- 7.1.1.2 Lady Frere (Origin), Welkom (Destination) ecbrcchd062(3100BC7100MF10046040)From authorized Lady Frere Rank, along R396 to Elliot, along R58 via Barkley East to Aliwal North, along N6 to Bloemfontein, along R30 via Theunissen to authorized Welkom Rank and return.
- 7.1.1.2 Lady Frere (Origin), Johannesburg Other (Johannesburg South) (Destination) ecbrcchd063(3100BC12059J10046041)From authorized Lady Frere Rank, along R396 to Elliot, along R58 via Barkley East to Aliwal North, along N6, join N1 bypassing Bloemfontein via Kroonstad and Vanderbijlpark to authorized Johannesburg Rank and return.
- 7.1.1.2 Lady Frere (Origin), Johannesburg Other (Johannesburg South) (Destination) ecbrcchd064(3100BC12059J10046042)From authorized Lady Frere Rank, along R396 to Elliot, along R58 via Barkley East to Aliwal North, along N6 to Bloemfontein, along R30 via Theunissen and Orkney to Klerksdorp, along N12 via Potchefstroom to authorized Johannesburg Rank and return.
- 7.1.1.2 Lady Frere (Origin), Durban Metro (Destination) ecbrcchd065(3100BC21004R10046043)From authorized Lady Frere Rank, along unmarked gravel road, along R61 via Cofimvaba to Umtata, along N2 via Port Shepstone to authorized Durban Rank and return.

- 1) AOECCHLB11074 2) NOLIZWE MPOTULO 7208090918089 3) P.O. BOX 1680, QUEENSTOWN, QUEENSTOWN, 4 5320 QUEENSTOWN UNCEDO TAXI ASSOCIATION
- 4) not available New OL 5) 1 x 15 (Seating)
- Gazette Number: CHRIS HANI (20 Oct 2015)
- 7.1.) Proposed List of Routes
- 7.1.1.) Minibus taxi-type service
- 7.1.1.1. Queenstown (Origin), Queenstown (Destination) ecbrcchd108(3100HT3100HT00046119)From authorized Queenstown Rank, along Victoria Road to Mlungisi and return.
- 7.1.1.2. Queenstown (Origin), Ilinge (Queenstown) (Destination) ecbrcchd109(3100HT320AGM00046120)From authorized Queenstown rank, along N6 to Lessyton, Ezibeleni and Ilinge and return.
- 7.1.1.3. Queenstown (Origin), Thornhill (Tsolwana Rural) (Destination) ecbrcchd110(3100HT3200IJ10046121)From authorized Queenstown Rank, along R61 to Thornhill Rank and return.
- 7.1.1.4. Queenstown (Origin), Whittlesea/Sada (Destination) ecbrcchd111(3100HT3100MO00046122)From authorized Queenstown Rank, along N6, join R67 to authorized Whittlesea Rank and return.
- 7.1.1.5. Queenstown (Origin), Cofimvaba (Destination) ecbrcchd112(3100HT31003910046123)From authorized Queenstown Rank, along N6, join R61 to Cofimvaba Rank and return.
- 7.1.1.6. Queenstown (Origin), Butterworth (Destination) ecbrcchd113(3100HT31002F10046124)From authorized Queenstown Rank, along N6, along R61, join Tsomo Raod via Nqamakwe to Ndabakazi junction, join N2 to authorized Butterworth Rank and return.
- 7.1.1.7. Queenstown (Origin), Tarkastad (Destination) ecbrcchd114(3100HT3100KJ10046125)From authorized Queenstown Rank, along R61 to Tarkastad and return.
- 7.1.1.8. Queenstown (Origin), Cradock (Destination) ecbrcchd115(3100HT31003H10046126)From authorized Queenstown Rank, along R61 via Tarkastad to Cradock and return.
- 7.1.1.9. Queenstown (Origin), King Williams Town (Destination) ecbrcchd116(3100HT31009P10046127)From authorized Queenstown Rank, along N6 to Stutterheim, join R346 to authorized King Williams Town Rank and return.
- 7.1.1.1 Queenstown (Origin), Mdantsane (East London) (Destination) ecbrcchd117(3100HT3204IW10046128)From authorized Queenstown Rank, along N6 to Stutterheim, join R346 to King Williams Town, along N2 to authorized Mdantsane Rank and return.
- 7.1.1.1 Queenstown (Origin), East London (Destination) ecbrcchd118(3100HT31004U10046129)From authorized Queenstown Rank, along N6 via Stutterheim, join Northeast Expressway, along Fitzpatrick Road to authorized East London Rank and return
- 7.1.1.1 Queenstown (Origin), Lady Frere (Destination) ecbrcchd119(3100HT3100BC10046130)From authorized Queenstown Rank, along N6, join R396 to authorized Lady Frere Rank and return.
- 7.1.1.1 Queenstown (Origin), Dordrecht (Destination) ecbrcchd120(3100HT31004H10046131)From authorized Queenstown Rank, along R392 to authorized Dordrecht Rank and return.
- 7.1.1.1 Queenstown (Origin), Sterkstroom (Destination) ecbrcchd121(3100HT3100K210046132)From authorized Queenstown Rank, along N6, join R56 to authorized Sterkstroom Rank and return.
- 7.1.1.1 Queenstown (Origin), Steynsburg (Destination) ecbrcchd122(3100HT3100K310046133)From authorized Queenstown Rank, along N6, join R56 via Molteno to authorized Steynsburg Rank and return.
- 7.1.1.1 Queenstown (Origin), Burgersdorp (Destination) ecbrcchd123(3100HT31002C10046134)From authorized Queenstown Rank, along N6, join R56 to Molteno, along R397 to authorized Burgersdorp Rank and return.
- 7.1.1.1 Queenstown (Origin), Port Elizabeth (Destination) ecbrcchd124(3100HT3100NP10046135)From authorized Queenstown Rank, along N6 to R61, along R61 to R67, along R67 via Whittlesea, join N2 via Grahamstown to authorized Port Elizabeth Rank and return.
- 7.1.1.1 Queenstown (Origin), George (Destination) ecbrcchd125(3100HT41006410046136)From authorized Queenstown Rank, along N6 to R61, along R61 to R67, along R67 via Whittlesea, join N2 via Grahamstown, Port Elizabeth and Knysna to authorized George Rank and return.
- 7.1.1.1 Queenstown (Origin), George (Destination) ecbrcchd126(3100HT41006410046137)From authorized Queenstown Rank,

- along N6, along R61 via Cradock, join N9, along N9 via Graaff Reinet and Uniondale, join N12, along N12 to authorized George Rank and return.
- 7.1.1.2 Queenstown (Origin), Mosselbay (Destination) ecbrcchd127(3100HT4100EE10046139)From authorized Queenstown Rank, along N6 to R61, along R61 to R67, along R67 via Whittlesea, join N2 via Grahamstown, Port Elizabeth and George to authorized Mosselbay Rank and return.
- 7.1.1.2 Queenstown (Origin), Mosselbay (Destination) ecbrcchd128(3100HT4100EE10046140)From authorized Queenstown Rank, along N6, along R61 via Cradock, join N9, along N9 via Graaff Reinet and Uniondale, join N12, along N12 to George, along N2 to authorized Mosselbay Rank and return.
- 7.1.1.2 Queenstown (Origin), Cape Town CBD (City of Cape Town) (Destination) ecbrcchd129(3100HT4209SS10046141)From authorized Queenstown Rank, along N6, join R61, join R67 via Whittlesea, join N2 via Grahamstown and Somerset West to authorized Cape Town Rank and return.
- 7.1.1.2 Queenstown (Origin), Cape Town CBD (City of Cape Town) (Destination) ecbrcchd130(3100HT4209SS10046142)From authorized Queenstown Rank, along N6, join R61 via Cradock, join N9 via Graaff-Reinet and Uniondale, join N12 to Geoge, along N2 via Mossel Bay and Somerset West to authorized Cape Town Rank and return.
- 7.1.1.2 Queenstown (Origin), Cape Town CBD (City of Cape Town) (Destination) ecbrcchd131(3100HT4209SS10046143)From authorized Queenstown Rank, along N6, join R61 via Cradock, join N9 to Aberdeen, along R61 to Beaufort West, along N1 via Laingsburg and Paarl to authorized Cape Town Rank and return.
- 7.1.1.2 Queenstown (Origin), Sterkspruit (Destination) ecbrcchd132(3100HT3100K110046144)From authorized Queenstown Rank, along N6 via Jamestown to Aliwal North, along R58, along R392 via Herschel to authorized Sterkspruit Rank and
- 7.1.1.2 Queenstown (Origin), Welkom (Destination) ecbrcchd133(3100HT7100MF10046145)From authorized Queenstown Rank, along N6 via Aliwal North to Bloemfontein, along R30 via Theunissen to authorized Welkom Rank and return.
- 7.1.1.2 Queenstown (Origin), Johannesburg Other (Johannesburg South) (Destination) ecbrcchd134(3100HT12059J10046147)From authorized Queenstown Rank, along N6 via Aliwal North and Smithfield, join the N1 and bypass Bloemfontein, along N1 via Kroonstad and the Kroonval Toll Gate to authorized Johannesburg Rank and return.
- 7.1.1.2 Queenstown (Origin), Johannesburg Other (Johannesburg South) (Destination) ecbrcchd135(3100HT12059J10046148)From authorized Queenstown Rank, along N6 via Aliwal North to Bloemfontein, along R30 via Theunissen and Orkney to Klerksdorp, along N12 via Potchefstroom to authorized Johannesburg Rank and return.
- 7.1.1.2 Queenstown (Origin), Umtata (Destination) ecbrcchd136(3100HT3100LI10046149)From authorized Queenstown Rank, along N6, along R61, join Tsomo Raod via Nqamakwe to Ndabakazi junction, join N2, join Tsomo Raod via Nqamakwe to Ndabakazi junction, join N2 via Butterworth to authorized Umtata Rank and return.
- 7.1.1.3 Queenstown (Origin), Umtata (Destination) ecbrcchd137(3100HT3100LI10046150)From authorized Queenstown Rank, along N6, along R61 via Cofimvaba and Engcobo to authorized Umtata Rank and return.
- Queenstown (Origin), Durban CBD (Durban Metro) (Destination) ecbrcchd138(3100HT2206LS10046151)From authorized Queenstown Rank, along N6, along R61 via Cofimvaba to Umtata, along N2 via Qumbu and Mount Frere, bypassing Kokstad, along R56 via Umzimkulu and Pietermaritzburg, along N3 to authorized Durban Rank and return.

1) AOECCHLB11074 2) M F MARWANQANA 6806205815081 3) P.O. BOX 803, QUEENSTOWN, QUEENSTOWN, 5320 5

QUEENSTOWN UNCEDO TAXI ASSOCIATION

4) not available New OL

6)

5) 1 x 15 (Seating)

- 7.1.) Proposed List of Routes
- 7.1.1.) Minibus taxi-type service
- 7.1.1.1. Queenstown (Origin), Queenstown (Destination) ecbrcchd108(3100HT3100HT00046119)From authorized Queenstown Rank, along Victoria Road to Mlungisi and return.
- 7.1.1.2. Queenstown (Origin), Ilinge (Queenstown) (Destination) ecbrcchd109(3100HT320AGM00046120)From authorized Queenstown rank, along N6 to Lessyton, Ezibeleni and Ilinge and return.
- 7.1.1.3. Queenstown (Origin), Thornhill (Tsolwana Rural) (Destination) ecbrcchd110(3100HT3200IJ10046121)From authorized Queenstown Rank, along R61 to Thornhill Rank and return.

- 7.1.1.4. Queenstown (Origin), Whittlesea/Sada (Destination) ecbrcchd111(3100HT3100MO00046122)From authorized Queenstown Rank, along N6, join R67 to authorized Whittlesea Rank and return.
- 7.1.1.5. Queenstown (Origin), Cofimvaba (Destination) ecbrcchd112(3100HT31003910046123)From authorized Queenstown Rank, along N6, join R61 to Cofimvaba Rank and return.
- 7.1.1.6. Queenstown (Origin), Butterworth (Destination) ecbrcchd113(3100HT31002F10046124)From authorized Queenstown Rank, along N6, along R61, join Tsomo Raod via Nqamakwe to Ndabakazi junction, join N2 to authorized Butterworth Rank and return
- 7.1.1.7. Queenstown (Origin), Tarkastad (Destination) ecbrcchd114(3100HT3100KJ10046125)From authorized Queenstown Rank, along R61 to Tarkastad and return.
- 7.1.1.8. Queenstown (Origin), Cradock (Destination) ecbrcchd115(3100HT31003H10046126)From authorized Queenstown Rank, along R61 via Tarkastad to Cradock and return.
- 7.1.1.9. Queenstown (Origin), King Williams Town (Destination) ecbrcchd116(3100HT31009P10046127)From authorized Queenstown Rank, along N6 to Stutterheim, join R346 to authorized King Williams Town Rank and return.
- 7.1.1.1 Queenstown (Origin), Mdantsane (East London) (Destination) ecbrcchd117(3100HT3204IW10046128)From authorized Queenstown Rank, along N6 to Stutterheim, join R346 to King Williams Town, along N2 to authorized Mdantsane Rank and return
- 7.1.1.1 Queenstown (Origin), East London (Destination) ecbrcchd118(3100HT31004U10046129)From authorized Queenstown Rank, along N6 via Stutterheim, join Northeast Expressway, along Fitzpatrick Road to authorized East London Rank and return
- 7.1.1.1 Queenstown (Origin), Lady Frere (Destination) ecbrcchd119(3100HT3100BC10046130)From authorized Queenstown Rank, along N6, join R396 to authorized Lady Frere Rank and return.
- 7.1.1.1 Queenstown (Origin), Dordrecht (Destination) ecbrcchd120(3100HT31004H10046131)From authorized Queenstown Rank, along R392 to authorized Dordrecht Rank and return.
- 7.1.1.1 Queenstown (Origin), Sterkstroom (Destination) ecbrcchd121(3100HT3100K210046132)From authorized Queenstown Rank, along N6, join R56 to authorized Sterkstroom Rank and return.
- 7.1.1.1 Queenstown (Origin), Steynsburg (Destination) ecbrcchd122(3100HT3100K310046133)From authorized Queenstown Rank, along N6, join R56 via Molteno to authorized Steynsburg Rank and return.
- 7.1.1.1 Queenstown (Origin), Burgersdorp (Destination) ecbrcchd123(3100HT31002C10046134)From authorized Queenstown Rank, along N6, join R56 to Molteno, along R397 to authorized Burgersdorp Rank and return.
- 7.1.1.1 Queenstown (Origin), Port Elizabeth (Destination) ecbrcchd124(3100HT3100NP10046135)From authorized Queenstown Rank, along N6 to R61, along R61 to R67, along R67 via Whittlesea, join N2 via Grahamstown to authorized Port Elizabeth Rank and return.
- 7.1.1.1 Queenstown (Origin), George (Destination) ecbrcchd125(3100HT41006410046136)From authorized Queenstown Rank, along N6 to R61, along R61 to R67, along R67 via Whittlesea, join N2 via Grahamstown, Port Elizabeth and Knysna to authorized George Rank and return.
- 7.1.1.1 Queenstown (Origin), George (Destination) ecbrcchd126(3100HT41006410046137)From authorized Queenstown Rank, along N6, along R61 via Cradock, join N9, along N9 via Graaff Reinet and Uniondale, join N12, along N12 to authorized George Rank and return.
- 7.1.1.2 Queenstown (Origin), Mosselbay (Destination) ecbrcchd127(3100HT4100EE10046139)From authorized Queenstown Rank, along N6 to R61, along R61 to R67, along R67 via Whittlesea, join N2 via Grahamstown, Port Elizabeth and George to authorized Mosselbay Rank and return.
- 7.1.1.2 Queenstown (Origin), Mosselbay (Destination) ecbrcchd128(3100HT4100EE10046140)From authorized Queenstown Rank, along N6, along R61 via Cradock, join N9, along N9 via Graaff Reinet and Uniondale, join N12, along N12 to George, along N2 to authorized Mosselbay Rank and return.
- 7.1.1.2 Queenstown (Origin), Cape Town CBD (City of Cape Town) (Destination) ecbrcchd129(3100HT4209SS10046141)From authorized Queenstown Rank, along N6, join R61, join R67 via Whittlesea, join N2 via Grahamstown and Somerset West to authorized Cape Town Rank and return.
- 7.1.1.2 Queenstown (Origin), Cape Town CBD (City of Cape Town) (Destination) ecbrcchd130(3100HT4209SS10046142)From authorized Queenstown Rank, along N6, join R61 via Cradock, join N9 via Graaff-Reinet and Uniondale, join N12 to Geoge, along N2 via Mossel Bay and Somerset West to authorized Cape Town Rank and return.

- 7.1.1.2 Queenstown (Origin), Cape Town CBD (City of Cape Town) (Destination) ecbrcchd131(3100HT4209SS10046143)From authorized Queenstown Rank, along N6, join R61 via Cradock, join N9 to Aberdeen, along R61 to Beaufort West, along N1 via Laingsburg and Paarl to authorized Cape Town Rank and return.
- 7.1.1.2 Queenstown (Origin), Sterkspruit (Destination) ecbrcchd132(3100HT3100K110046144)From authorized Queenstown Rank, along N6 via Jamestown to Aliwal North, along R58, along R392 via Herschel to authorized Sterkspruit Rank and return.
- 7.1.1.2 Queenstown (Origin), Welkom (Destination) ecbrcchd133(3100HT7100MF10046145)From authorized Queenstown Rank, along N6 via Aliwal North to Bloemfontein, along R30 via Theunissen to authorized Welkom Rank and return.
- 7.1.1.2 Queenstown (Origin), Johannesburg Other (Johannesburg South) (Destination) ecbrcchd134(3100HT12059J10046147)From authorized Queenstown Rank, along N6 via Aliwal North and Smithfield, join the N1 and bypass Bloemfontein, along N1 via Kroonstad and the Kroonval Toll Gate to authorized Johannesburg Rank and return.
- 7.1.1.2 Queenstown (Origin), Johannesburg Other (Johannesburg South) (Destination) ecbrcchd135(3100HT12059J10046148)From authorized Queenstown Rank, along N6 via Aliwal North to Bloemfontein, along R30 via Theunissen and Orkney to Klerksdorp, along N12 via Potchefstroom to authorized Johannesburg Rank and return
- 7.1.1.2 Queenstown (Origin), Umtata (Destination) ecbrcchd136(3100HT3100LI10046149)From authorized Queenstown Rank, along N6, along R61, join Tsomo Raod via Nqamakwe to Ndabakazi junction, join N2, join Tsomo Raod via Nqamakwe to Ndabakazi junction, join N2 via Butterworth to authorized Umtata Rank and return.
- 7.1.1.3 Queenstown (Origin), Umtata (Destination) ecbrcchd137(3100HT3100LI10046150)From authorized Queenstown Rank, along N6, along R61 via Cofimvaba and Engcobo to authorized Umtata Rank and return.
- 7.1.1.3 Queenstown (Origin), Durban CBD (Durban Metro) (Destination) ecbrcchd138(3100HT2206LS10046151)From authorized Queenstown Rank, along N6, along R61 via Cofimvaba to Umtata, along N2 via Qumbu and Mount Frere, bypassing Kokstad, along R56 via Umzimkulu and Pietermaritzburg, along N3 to authorized Durban Rank and return.

1) AOECCHLB11075 2) M M Stafa 5303165772081

3) P O BOX 4, ENGCOBO, ENGCOBO, 5050 United Engcobo Taxi Association

4) not available New OL

5) 1 x 13 (Seating)

6)

- 7.1.) Proposed List of Routes
- 7.1.1.) Minibus taxi-type service
- 7.1.1.1. Engcobo (Origin), Bizana (Destination) ecbrcchd241(31005D31001F10047013)From Ngcobo taxi rank join R61 to Umthatha Lebode, Ngqeleni, Port St Johns, Flagstaff, Bizana and return
- 7.1.1.2. Engcobo (Origin), Pretoria (Destination) ecbrcchd242(31005D1100HM10047014)From Ngcobo taxi rank join N1 to Bloemfontein, Germiston, Johannesburg, Pretoria and return.
- 7.1.1.3. Engcobo (Origin), Pietermaritzburg (PMB/Msunduzi) (Destination) ecbrcchd243(31005D22068T10047015)From Ngcobo taxi rank join R61 to Umthatha join N2 to Umzimkhulu join R56 to Matatiele, Mt'Fletcher, Ixhopo, Richmond, Pietermaritzburg and return
- 7.1.1.4. Engcobo (Origin), Welkom (Via Point 1), Rustenburg (Via Point 2), Klerksdorp (Destination) ecbrcchd244(31005D61009S10047016)From Ngcobo taxi rank join R30 to Welkom, Rusternburg, Klerksdorp and return on the same route
- 7.1.1.5. Engcobo (Origin), Kokstad (Destination) ecbrcchd238(31005D21009Z10047010)Passengers and their personal effects from Ngcobo join R61 to Umthatha join N2 to Tsolo, Qumbu, Mt'Frere, Mt' Ayliff, Kokstad, Mgababa and return
- 7.1.1.6. Engcobo (Origin), Paarl (Destination) ecbrcchd239(31005D4100GH10047011)From Ngcobo taxi rank join R61 to Tsomo, Cofimvaba, Queenstown, Tarkatad, Cradock, Graafreinet, Arbedeen, Beaufort West, Lynsburg, Toiseriver, Wocester, Paarl and return
- 7.1.1.7. Engcobo (Origin), Cape Town CBD (City of Cape Town) (Destination) ecbrcchd240(31005D4209SS10047012)From Ngcobo taxi rank join R61 to Umthatha via Mqanduli, join N2 to Idutywa, Butterworth, East London, King Williams'town, Grahamstown, Port Elizabeth, Cape Town and return.
- 7.1.1.8. Engcobo (Origin), Cape Town Taxi Rank(Cape Town) (Destination) ecbrcchd2441(31005D4000WB10200558)From Engcobo Taxi Rank via Tsomo, Cofimvaba, Queenstown, take R61 via Tarkastad, Cradock join Graaff-Reinet, Aberdeen,

CONTINUES ON PAGE 642 - PART 6



Government Gazette Staatskoerant

REPUBLIC OF SOUTH AFRICA REPUBLIEK VAN SUID AFRIKA

Vol. 605

November November 2015

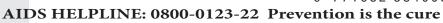
No. 39389

Part 6 of 6

N.B. The Government Printing Works will not be held responsible for the quality of "Hard Copies" or "Electronic Files" submitted for publication purposes ISSN 1682-5843







Bloemfontein, Leeu-Gamka, Laingsburg, Toiseriver, Worcester, Paarl take N6 via Cathcart, Stutterheim, King William's Town, East London, Port Alfred, Alexandria, or join R67 via Whittlesea, Fort Beaufort, Grahamstown, join N2 via Port Elizabeth, Humansdorp, Plettenberg bay, Knysna, Wilderness, George, Mosselbay, Riversdale, Heideberg, Swellendam via Montagu or join R72 via Durbanville, Bellville, Milnerton, Kraaifontein, Kuilsriver, Stellenbosch join N2 via Caledon, Campsbay, Grabouw, Somerset west, Strand or join R397 via Molteno, Burgersdorp, Bethuli, Steynsberg, Middleburg or join N9 via Willowmore, Uniondale join N12 via Oudtshoorn, join R62 via Ladysmith, via Ceres, Wellington, Boland area, Khayelitsha, Nyanga, Phillipi, Langa to Cape Town and return either way.

- 7.1.1.9. Engcobo (Origin), JOHANNESBURG PARK CITY MAIN TAXI RANK (Destination) ecbrcchd2442(31005D1001S010200559)From Engcobo via Elliot, Barkly East, Lady Grey, Sterkspruit, Zastron, Wepener, Hobhouse, Tweespruit, Verkeerdevlei, join N1 via Lady Brand, Clocolan, Wellington, Senekal, Heilbron, Sasolburg, Vereeniging, Natalspruit, Germiston, Voslorus, Daveyton, Witbank or via Indwe, Dordrecht, Jamestown, Aliwal North, Rouxville, Smithfield, Redersburg, Bloemfontein, join N1 via Wynburg, Ventersburg, Kroonstad, Pretoria, Polokwane, or via Brandfort, Theunissen, Welkom, Virginia, Orkney, Klerksdorp, Ventersdorp, Rustenburg, Northern, Thabazimbi, Liphalele, or via Parys, Fochville Carletonville to Johannesburg and return either way
- 7.1.1.1 Engcobo (Origin), Durban Taxi Rank (Destination) ecbrcchd2440(31005D20018410200557)From Engcobo Taxi Rang towards Mqanduli via Idutywa, Port St Johns, Lusikisiki, Flagstaff, Bizana, Port Edward or via Bulwa, Underberg, Bethlehem, Villiers, Standerton or towards Umtata via Tsolo Qumbu, Mount Frere, Mount Ayliff, Kokstad, Umzimkulu, Ixopo, Pietermaritzburg or via Portshepston to Durban and return either way.
- 1) AOECCHLB11075 2) Elvis Vuyani Nomala 6302016094082

3) Box 541, Whittlesea, Whittlesea, 5360 HEWU TAXI

ASSOCIATION

4) not available New OL

5) 1 x 9 (Seating)

6)

- 7.1.) Proposed List of Routes
- 7.1.1.) Minibus taxi-type service
- 7.1.1.1. Whittlesea (Hewu) (Origin), Cape Town Taxi Rank(Cape Town) (Destination) ecbrcchd0012(3001DS4000WB10190052)From Whittlesea to Cape Town along R67 via Queenstown, Sterkstroom, Molteno, Burgesdorp, Venterstad, Colesburg, Middleburg Cape, or along R61 via Tarkastad, Cradock, Graaf-Reinet, Aberdeen, Willowmore, George, Oudtshoorn, Uniondale, Mosselbay, Riversdale, Stellenbosch, Strand or Beaufort West, Wocerster, Robertson, Paarl, Belville, Khayelitsha, Phillipi, Nyanga, Langa to Cape Town and return either way on the same routes
- 7.1.1.2. Whittlesea (Hewu) (Origin), MESSINA TAXI RANK (Destination) ecbrcchd0022(3001DS5001CQ10201391)From Whittlesea Taxi Rank join R67 via Queenstown, join N6 via Jamestown, Aliwal North, Rouxville, Smithfield, Reddersburg, Bloemfontein, join N1 via Ventersburg, Kroonstad, or join R26 via Zastron, Wepener, join R702 via Dewetsdorp, or via Bramfort, Theunissen, join R30 via Virginia, Welkom, Odendaalsrus, Bothaville, Orkney, Stifontein, Klerksdorp, Ventersdorp, Rustenburg, or via Potchefstroom, Sasolburg, Sebokeng, Vanderbylpark, Lichtenburg, Swartruggens, or take R26 via Hobhouse, Ladybrand, Fickburg, Foriesburg, Bethlehem, Harrismith, Vrede, Standerton, Ermelo, take N17 via Batplas, Barberton, Bethal, Secunda, join R35 via Middelburg, Nelspruit, or join R26 via Hobhouse, Tweespruit, join R707 via Senekal, Petrustein, Helbron, Vereeniging, Meyerton, Alberton, Germiston, Boksburg, Benoni, Brakpan, Springs, Kempton Park, Tembisa, Sandton, Randburg, Krugersdorp, Roodepoort, Randfontein, Johannesburg, Soweto, Westonaria, Carletonville, Rustenburg, Marikana, Britz, Garankuwa, Mabopane, Themba, Wambath, Modimolle, Polokwane, to Musina and return either way on the same route.
- 7.1.1.3. Whittlesea (Hewu) (Origin), Cape Town Taxi Rank(Cape Town) (Destination) ecbrcchd0023(3001DS4000WB10201392)From Whittlesea Taxi Rank via Queenstown join R61 via Tarkastad, Cradock, join N9 via Graaff-Reinet, Aberdeen, turn right and join R61 via Beaufort West, join N1 via Laingsburg, Worcester, Wellington, Paarl, Durbanville, Milnerton, Kraaifontein, Kuilsriver, Stellenbosch, or via Fort Beaufort, Grahamstown, join N2 via Port Elizabeth, Humansdorp, Plettenbergbay, Knysna, Wilderness, George, Mosselbay, Riversdale, Heidelberg, Swellendam, join R318 via Montagu, Robertson, Ashton, Villersdorp, Caledon, join N2 via Cansbaai, Hermanus, Grabouw, Somerset West, Strand, Ceres, Wellington, Boland Areas, Khayelitsha, Nyanga, Phillipi, Langa, or join R397 via Molteno, Burgersdorp, Bethuli, join N1 via Richmond, Middleburg, join N10 via Hannover, join N1 via Richmond, De Aar, Beaufort West to Cape Town and return either way on the same route.
- 7.1.1.4. Whittlesea (Hewu) (Origin), Durban Taxi Rank (Destination) ecbrcchd0021(3001DS20018410201389)From Whittlesea Taxi Rank join R66 via Queenstown, join R392 via Dordrecht, Maclear, Tsolo, join R61 via Cofimvaba, Engcobo, Umtata, Tsomo, Ngqamakwe, Ndabakazi, join N2 via Butterworth, Idutywa, Tsolo, Qumbu, Mount Frere, Mount Ayliff, Kokstad, join R56 via Umzimkhulu, Harding, Port Shepstone, Umzinto, Ixopo, Amanzimtoti, Isipingo, Umlazi, via Richmnond, Pietermaritzburg to Durban and return either way on the same route.
- 7.1.1.5. Whittlesea (Hewu) (Origin), Rustenburg Taxi Rank(Rustenburg) (Destination) ecbrcchd0011(3001DS6000YJ10190050)From Whittlesea taxi rank to Rustenburg taking R67 towards Queenstown, via
 Queenstion along N6 towards Jamestown, via Jamestown, Alwal North, Rouxville, along R28 towards Wepenaar, via
 Wepenaar, Houbhouse, Ladybrandt, Ficksburg, Clocolan, Bethelehem, Waden, Frede, Standerton, Bethalie, Emerlo,

- Caroline, Nelspruit, Middleberg, Secunda, Witbank, Polokwana or along N6 via Smithfield, Reddersburg, Bloemfontein, join N1 towards Kroonstad via Brandford, Theunesson, Virginia, Welkom, Bothaville, Oddendaalsrust, Klerksdorp, Johannesburg, Pretoria, Orkney, Ventersdorp, Debby to Rustenburg and return either way on the same routes
- 7.1.1.6. Whittlesea/Sada (Origin), Whittlesea/Sada (Destination) ecbrcchd011(3100MO3100MO00045989)From authorized Whittlesea Rank, along R67 to Lambo, McBride, Mkula, Kamastone, Didimana, Gonshini, Sada, Dyamala, Engojimi, Enbekweni, Qxton, Yonda, Zweledinga, Hakney, Muswa, Echibini and Eardley and return.
- 7.1.1.7. Whittlesea/Sada (Origin), Queenstown (Destination) ecbrcchd012(3100MO3100HT00045990)From authorized Whittlesea Rank, along R67, join R61 to authorized Queenstown Rank and return.
- 7.1.1.8. Whittlesea/Sada (Origin), King Williams Town (Destination) ecbrcchd013(3100MO31009P10045991)From authorized Whittlesea Rank, along R67, join R345 to Cathcart, along N6 to Stutterheim, along R346 to authorized King Williams Town Rank and return.
- 7.1.1.9. Whittlesea/Sada (Origin), King Williams Town (Destination) ecbrcchd014(3100MO31009P10045992)From authorized Whittlesea Rank, along R67 to Fort Beaufort, along R63 via Alice to authorized King Williams Town Rank and return.
- 7.1.1.1 Whittlesea/Sada (Origin), Johannesburg Other (Johannesburg South) (Destination) ecbrcchd015(3100MO12059J10045993)From authorized Whittlesea Rank, along R67, join R61 to Queenstown, along N6 via Aliwal North and Smithfield, join the N1 and bypass Bloemfontein, along N1 via Kroonstad and the Kroonval Toll Gate to authorized Johannesburg Rank and return.
- 7.1.1.1 Whittlesea/Sada (Origin), Port Elizabeth (Destination) ecbrcchd016(3100MO3100NP10045994)From authorized Whittlesea Rank, along R67 via Fort Beaufort, join N2 via Grahamstown to authorized Port Elizabeth Rank and return.
- 7.1.1.1 Whittlesea/Sada (Origin), Mosselbay (Destination) ecbrcchd017(3100MO4100EE10045995)From authorized Whittlesea Rank, along R67 via Fort Beaufort, join N2 via Grahamstown, Port Elizabeth and George to authorized Mosselbay Rank and return.
- 7.1.1.1 Whittlesea/Sada (Origin), Cape Town CBD (City of Cape Town) (Destination) ecbrcchd018(3100MO4209SS10045996)From authorized Whittlesea Rank, along R67 via Fort Beaufort, join N2 via Grahamstown, Port Elizabeth, Mosselbay and Somerset West to authorized Cape Town Rank and return.
- 7.1.1.1 Whittlesea/Sada (Origin), Cape Town CBD (City of Cape Town) (Destination) ecbrcchd019(3100MO4209SS10045997)From authorized Whittlesea Rank, along R67, join R61, along R61 via Cradock, join N9 to Aberdeen, along R61 to Beaufort West, along N1 via Laingsburg and Paarl to authorized Cape Town Rank and return.

1) AOECCHLB11079 2) TQ Cokile 7408310445083 6

ASSOCIATION

4) not available New OL

5) 1 x 9 (Seating)

6)

Gazette Number: CHRIS HANI (20 Oct 2015)

3) P.O.Box 292, Whittlesea, Wittlesea, 5360 HEWU TAXI

- 7.1.) Proposed List of Routes
- 7.1.1.) Minibus taxi-type service
- 7.1.1.1. Whittlesea/Sada (Origin), Port Elizabeth (Destination) ecbrcchd016(3100MO3100NP10045994)From authorized Whittlesea Rank, along R67 via Fort Beaufort, join N2 via Grahamstown to authorized Port Elizabeth Rank and return.
- 7.1.1.2. Whittlesea/Sada (Origin), Mosselbay (Destination) ecbrcchd017(3100MO4100EE10045995)From authorized Whittlesea Rank, along R67 via Fort Beaufort, join N2 via Grahamstown, Port Elizabeth and George to authorized Mosselbay Rank and return.
- 7.1.1.3. Whittlesea/Sada (Origin), King Williams Town (Destination) ecbrcchd014(3100MO31009P10045992)From authorized Whittlesea Rank, along R67 to Fort Beaufort, along R63 via Alice to authorized King Williams Town Rank and return.
- 7.1.1.4. Whittlesea/Sada (Origin), Johannesburg Other (Johannesburg South) (Destination) ecbrcchd015(3100MO12059J10045993)From authorized Whittlesea Rank, along R67, join R61 to Queenstown, along N6 via Aliwal North and Smithfield, join the N1 and bypass Bloemfontein, along N1 via Kroonstad and the Kroonval Toll Gate to authorized Johannesburg Rank and return.
- 7.1.1.5. Whittlesea/Sada (Origin), Queenstown (Destination) ecbrcchd012(3100MO3100HT00045990)From authorized Whittlesea Rank, along R67, join R61 to authorized Queenstown Rank and return.
- 7.1.1.6. Whittlesea/Sada (Origin), King Williams Town (Destination) ecbrcchd013(3100MO31009P10045991)From authorized Whittlesea Rank, along R67, join R345 to Cathcart, along N6 to Stutterheim, along R346 to authorized King Williams

Town Rank and return.

- 7.1.1.7. Whittlesea (Hewu) (Origin), Cape Town Taxi Rank(Cape Town) (Destination) ecbrcchd0023(3001DS4000WB10201392)From Whittlesea Taxi Rank via Queenstown join R61 via Tarkastad, Cradock, join N9 via Graaff-Reinet, Aberdeen, turn right and join R61 via Beaufort West, join N1 via Laingsburg, Worcester, Wellington, Paarl, Durbanville, Milnerton, Kraaifontein, Kuilsriver, Stellenbosch, or via Fort Beaufort, Grahamstown, join N2 via Port Elizabeth, Humansdorp, Plettenbergbay, Knysna, Wilderness, George, Mosselbay, Riversdale, Heidelberg, Swellendam, join R318 via Montagu, Robertson, Ashton, Villersdorp, Caledon, join N2 via Cansbaai, Hermanus, Grabouw, Somerset West, Strand, Ceres, Wellington, Boland Areas, Khayelitsha, Nyanga, Phillipi, Langa, or join R397 via Molteno, Burgersdorp, Bethuli, join N1 via Richmond, Middleburg, join N10 via Hannover, join N1 via Richmond, De Aar, Beaufort West to Cape Town and return either way on the same route.
- 7.1.1.8. Whittlesea (Hewu) (Origin), Durban Taxi Rank (Destination) ecbrcchd0021(3001DS20018410201389)From Whittlesea Taxi Rank join R66 via Queenstown, join R392 via Dordrecht, Maclear, Tsolo, join R61 via Cofimvaba, Engcobo, Umtata, Tsomo, Nggamakwe, Ndabakazi, join N2 via Butterworth, Idutywa, Tsolo, Qumbu, Mount Frere, Mount Ayliff, Kokstad, join R56 via Umzimkhulu, Harding, Port Shepstone, Umzinto, Ixopo, Amanzimtoti, Isipingo, Umlazi, via Richmnond, Pietermaritzburg to Durban and return either way on the same route.
- 7.1.1.9. Whittlesea/Sada (Origin), Whittlesea/Sada (Destination) ecbrcchd011(3100MO3100MO00045989)From authorized Whittlesea Rank, along R67 to Lambo, McBride, Mkula, Kamastone, Didimana, Gonshini, Sada, Dyamala, Engojimi, Enbekweni, Qxton, Yonda, Zweledinga, Hakney, Muswa, Echibini and Eardley and return.
- 7.1.1.1 Whittlesea (Hewu) (Origin), MESSINA TAXI RANK (Destination) ecbrcchd0022(3001DS5001CQ10201391)From Whittlesea Taxi Rank join R67 via Queenstown, join N6 via Jamestown, Aliwal North, Rouxville, Smithfield, Reddersburg, Bloemfontein, join N1 via Ventersburg, Kroonstad, or join R26 via Zastron, Wepener, join R702 via Dewetsdorp, or via Bramfort, Theunissen, join R30 via Virginia, Welkom, Odendaalsrus, Bothaville, Orkney, Stifontein, Klerksdorp, Ventersdorp, Rustenburg, or via Potchefstroom, Sasolburg, Sebokeng, Vanderbylpark, Lichtenburg, Swartruggens, or take R26 via Hobhouse, Ladybrand, Fickburg, Foriesburg, Bethlehem, Harrismith, Vrede, Standerton, Ermelo, take N17 via Batplas, Barberton, Bethal, Secunda, join R35 via Middelburg, Nelspruit, or join R26 via Hobhouse, Tweespruit, join R707 via Senekal, Petrustein, Helbron, Vereeniging, Meyerton, Alberton, Germiston, Boksburg, Benoni, Brakpan, Springs, Kempton Park, Tembisa, Sandton, Randburg, Krugersdorp, Roodepoort, Randfontein, Johannesburg, Soweto, Westonaria, Carletonville, Rustenburg, Marikana, Britz, Garankuwa, Mabopane, Themba, Wambath, Modimolle, Polokwane, to Musina and return either way on the same route.
- 7.1.1.1 Whittlesea (Hewu) (Origin), Rustenburg Taxi Rank(Rustenburg) (Destination) ecbrcchd0011(3001DS6000YJ10190050)From Whittlesea taxi rank to Rustenburg taking R67 towards Queenstown, via Queenstion along N6 towards Jamestown, via Jamestown, Alwal North, Rouxville, along R28 towards Wepenaar, via Wepenaar, Houbhouse, Ladybrandt, Ficksburg, Clocolan, Bethelehem, Waden, Frede, Standerton, Bethalie, Emerlo, Caroline, Nelspruit, Middleberg, Secunda, Witbank, Polokwana or along N6 via Smithfield, Reddersburg, Bloemfontein, join N1 towards Kroonstad via Brandford, Theunesson, Virginia, Welkom, Bothaville, Oddendaalsrust, Klerksdorp, Johannesburg, Pretoria, Orkney, Ventersdorp, Debby to Rustenburg and return either way on the same routes
- 7.1.1.1 Whittlesea (Hewu) (Origin), Cape Town Taxi Rank(Cape Town) (Destination) ecbrcchd0012(3001DS4000WB10190052)From Whittlesea to Cape Town along R67 via Queenstown, Sterkstroom, Molteno, Burgesdorp, Venterstad, Colesburg, Middleburg Cape, or along R61 via Tarkastad, Cradock, Graaf-Reinet, Aberdeen, Willowmore, George, Oudtshoorn, Uniondale, Mosselbay, Riversdale, Stellenbosch, Strand or Beaufort West, Wocerster, Robertson, Paarl, Belville, Khayelitsha, Phillipi, Nyanga, Langa to Cape Town and return either way on the same routes
- 7.1.1.1 Whittlesea/Sada (Origin), Cape Town CBD (City of Cape Town) (Destination) ecbrcchd018(3100MO4209SS10045996)From authorized Whittlesea Rank, along R67 via Fort Beaufort, join N2 via Grahamstown, Port Elizabeth, Mosselbay and Somerset West to authorized Cape Town Rank and return.
- Whittlesea/Sada (Origin), Cape Town CBD (City of Cape Town) (Destination) ecbrcchd019(3100MO4209SS10045997)From authorized Whittlesea Rank, along R67, join R61, along R61 via Cradock, join N9 to Aberdeen, along R61 to Beaufort West, along N1 via Laingsburg and Paarl to authorized Cape Town Rank and return.

1) AOECCHLB11079 2) MAKOSANDILE CAIPHUS NDLAZULWANA 5203035942080

3) NOBOKWE A/A, COFIMVABA, COFIMVABA, 5380 **COFIMVABA TAXI ASSOCIATION**

4) not available New OL 5) 1 x 15 (Seating) Gazette Number: CHRIS HANI (20 Oct 2015)

7.1.) Proposed List of Routes

6)

- 7.1.1.) Minibus taxi-type service
- 7.1.1.1. Cofimvaba (Origin), Cape Town CBD (City of Cape Town) (Destination) ecbrcud116(3100394209SS10047001)Taxi passengers and their personal effects from Cofimvaba taxi rank join R61 and N6 to Queenstown, Tarkastad, Cradock,

- Graafreinet join N9 to Arbdeen, Beaufort West, Langeen, Lainsburg, Tourism, Deperence, Worcester, Paarl, Khayelitsha, Langa, Gugulethu, Nyanga, Capetown and return the same route
- 7.1.1.2. Cofimvaba (Origin), Durban Metro (Destination) ecbrcud117(31003921004R10047002)From Cofimvaba taxi rank join R61 to Ngcobo, Umthatha, join N2 via Tsolo to Qumbu, Mt Frere, Mt'Ayliff, Kokstad, Umzimkhulu join R56 to Durban.
- 7.1.1.3. Cofimvaba (Origin), Pretoria (Destination) ecbrcud118(3100391100HM10047005)From Cofimvaba taxi rank join R61 and N6 to Queenstown, Jamestown Aliwal North, Rouxville, Smithfield, Reedersburg, Bloemfontein, Welkom, Orkney, Klerksdorp, Rustenburg, join N1 to Johannesburg, Kroonstad, Parys, Vereeniging, Sasol, Pretoria and retun.
- 7.1.1.4. Cofimvaba (Origin), East London (Destination) ecbrcud119(31003931004U10047006)From Cofimvaba taxi rank join R61 and T36 to Tsomo, Ngqamakwe, Ndabakazi, join N2 to Kei River to East London and return.
- 7.1.1.5. Cofimvaba (Origin), Butterworth (Destination) ecbrcud120(31003931002F10047007)From Cofimvaba taxi rank join R61 and T36 to Tsomo. NNdabakazi to Butterworth and return.
- 7.1.1.6. Cofimvaba (Origin), King Williams Town (Destination) ecbrcud121(31003931009P10047008)From Cofimvaba taxi rank join R61 and N6 to Cathcart, Stutterheim to King William's town and return
- 7.1.1.7. Cofimvaba (Origin), Port Elizabeth (Destination) ecbrcud122(3100393100NP10047009)From Cofimvaba taxi rank join T61 and N6 to Cathcart, Seymour, Fort Beafort, Grahamstown join N2 to Port Elizabeth and return on the same route with passengers.
- 1) AOECCHLB11083 2) L. KWINANA 7905035799082

9

4) not available New OL

6)

- 3) P.O. BOX. 105, NTABETHEMBA, NTABETHEMBA, 5365 Ntabethemba Taxi Association
- 5) 1 x 15 (Seating)

- 7.1.) Proposed List of Routes
- 7.1.1.) Minibus taxi-type service
- 7.1.1.1. Thornhill (Tsolwana Rural) (Origin), Thornhill (Tsolwana Rural) (Destination) ecbrcchd098(3200IJ3200IJ00046087)From the 11-interlinked villages within Ntabathemba, along unmarked gravel roads to Thornhill Rank and return.
- 7.1.1.2. Ntabethemba (Origin), Durban Taxi Rank (Destination) ecbrcchd1013(3001DV20018410207971)From Thornhill taxi rank along R61 to Queenstown, Engcobo, Umtata, join N2 to Qumbu, Kokstad, Portshepstone, to Durban or Queenstown join R396 or join R3923 via Ladyfrere to Maclear, join R56 to Matatiele, Kokstad join N2 to Durban and return on the same route.
- 7.1.1.3. Ntabethemba (Origin), East London Taxi Rank (Destination) ecbrcchcd1011(3001DV30012M10207967)From Thornhill taxi rank along R61 to Queenstown join N6 to Cathcart, Stutterheim to East London or Join R346 to Kingwilliamstown, to EastLondon and return on the same route
- 7.1.1.4. Ntabethemba (Origin), Kimberley Taxi Rank (Destination) ecbrcchd1012(3001DV90011V10207970)From Thornhill taxi rank along R61 to Queenstown join R6 to Aliwal North, Bloemfontein join r64 to Boshof, Kimberly and return on the same route.
- 7.1.1.5. Ntabethemba (Origin), Bloemfontein (Destination) ecbrcchd1015(3001DV71001G10207974)From Thornhill taxi rank join R61 to Queenstown along N6 to Jamestown ,Aliwal North, Smithfield,Redderburg to Bloemfontein and return on the same route.
- 7.1.1.6. Ntabethemba (Origin), MESSINA TAXI RANK (Destination) ecbrcchd1016(3001DV5001CQ10207975)From Thornhill taxi rank along R61 to Queenstown along N6 to Aliwal North, join N1 bypass Bloemfontein join R30 to Klerksdorp. Join N12 to Carltonville, join N1 to Johannesburg to Pretoria, Pietersburg to Messina or join R103 to Warden, join R546 to Standerton, join R547 to Witbank, join N4 to Pretoria join N1 to Messina and return on the same route.
- 7.1.1.7. Thornhill (Tsolwana Rural) (Origin), Johannesburg Other (Johannesburg South) (Destination) ecbrcchd107(3200IJ12059J10046118)From authorized Thornhill Rank, along R61 to Queenstown, along N6 via Aliwal North to Rouxville, along R26 via Wepener, Bethlehem, Frankfort, Vanderbijlpark and Vereeniging to authorized Johannesburg Rank and return.
- 7.1.1.8. Ntabethemba (Origin), Thabazimbi (Destination) ecbrcchd1010(3001DV5100KO10207962)From Thornhill taxi rank along R61 to Queenstown along N6 to Aliwal North, join N1 to Bloemfontein join R30 to Welkom, Klerksdorp, Rustenberg, join R570 to Thabazimbi and return on the same route.
- 7.1.1.9. Ntabethemba (Origin), Port Alfred (Destination) ecbrcchd1014(3001DV3100HC10207973)From Thornhill taxi rank along R61 tp Queenstown join N6 to Stutterhem, East London join R75 to Port Alfred, and return on the same route.

- 7.1.1.1 Thornhill (Tsolwana Rural) (Origin), Germiston (Destination) ecbrcchd105(3200IJ11006610046116)From authorized Thornhill Rank, along R61 to Queenstown, along N6 via Aliwal North to Rouxville, along R26 via Wepener, Bethlehem, Frankfort, Vanderbijlpark, Vereeniging and Alberton to authorized Germiston Rank and return.
- 7.1.1.1 Thornhill (Tsolwana Rural) (Origin), Johannesburg Other (Johannesburg South) (Destination) ecbrcchd106(3200IJ12059J10046117)From authorized Thornhill Rank, along R61 to Queenstown, along N6 via Aliwal North, join N1 bypassing Bloemfontein via Kroonstad and Vanderbijlpark to authorized Johannesburg Rank and return.
- 7.1.1.1 Thornhill (Tsolwana Rural) (Origin), Cape Town CBD (City of Cape Town) (Destination) ecbrcchd103(3200IJ4209SS10046113)From authorized Thornhill Rank, along R61 via Cradock, join N9 to Aberdeen, along R61 to Beaufort West, along N1 via Laingsburg and Paarl, join R300, join N2 to authorized Cape Town Rank and return.
- 7.1.1.1 Thornhill (Tsolwana Rural) (Origin), Sterkspruit AA (Senqu Rural) (Destination) ecbrcchd104(3200IJ3202M910046114)From authorized Thornhill Rank, along R61 to Queenstown, along N6 via Jamestown to Aliwal North, along R58, along R392 via Herschel to authorized Sterkspruit Rank and return.
- 7.1.1.1 Thornhill (Tsolwana Rural) (Origin), Port Elizabeth (Destination) ecbrcchd101(3200IJ3100NP10046110)From authorized Thornhill Rank, along R61 to R67, along R67 via Whittlesea and Fort Beaufort, join N2 via Grahamstown to authorized Port Elizabeth Rank and return.
- 7.1.1.1 Thornhill (Tsolwana Rural) (Origin), Ceres (Destination) ecbrcchd102(3200IJ41003010046112)From authorized Thornhill Rank, along R61 via Cradock, join N9 to Aberdeen, along R61 to Beaufort West, along N1 via Laingsburg and Touwsriver, join R46 to authorized Ceres Rank and return.
- 7.1.1.1 Thornhill (Tsolwana Rural) (Origin), Queenstown (Destination) ecbrcchd099(3200IJ3100HT10046108)From the 11-interlinked villages within Ntabathemba to Thornhill Rank, along R61 to authorized Queenstown Rank and return.
- 7.1.1.1 Thornhill (Tsolwana Rural) (Origin), Queenstown (Destination) ecbrcchd100(3200IJ3100HT10046109)From Thornhill Rank, along R61 to authorized Queenstown Rank and return.

1) AOECCHLB11084 2) SABELO SYDNEY RONOTI 7 7309096253081

3) P.O BOX 2127, KOMANI, EASTERN CAPE, 5322 Vaalbank Taxi Association

4) not available New OL

5) 1 x 21 (Seating)

1) Hot available New C

- 7.1.) Proposed List of Routes
- 7.1.1.) Minibus taxi-type service
- 7.1.1.1. Queenstown (Origin), Port Elizabeth (Destination) ecbrcchd124(3100HT3100NP10046135)From authorized Queenstown Rank, along N6 to R61, along R61 to R67, along R67 via Whittlesea, join N2 via Grahamstown to authorized Port Elizabeth Rank and return.
- 7.1.1.2. Queenstown (Origin), George (Destination) ecbrcchd125(3100HT41006410046136)From authorized Queenstown Rank, along N6 to R61, along R61 to R67, along R67 via Whittlesea, join N2 via Grahamstown, Port Elizabeth and Knysna to authorized George Rank and return.
- 7.1.1.3. Queenstown (Origin), George (Destination) ecbrcchd126(3100HT41006410046137)From authorized Queenstown Rank, along N6, along R61 via Cradock, join N9, along N9 via Graaff Reinet and Uniondale, join N12, along N12 to authorized George Rank and return.
- 7.1.1.4. Queenstown (Origin), Mosselbay (Destination) ecbrcchd127(3100HT4100EE10046139)From authorized Queenstown Rank, along N6 to R61, along R61 to R67, along R67 via Whittlesea, join N2 via Grahamstown, Port Elizabeth and George to authorized Mosselbay Rank and return.
- 7.1.1.5. Queenstown (Origin), Mosselbay (Destination) ecbrcchd128(3100HT4100EE10046140)From authorized Queenstown Rank, along N6, along R61 via Cradock, join N9, along N9 via Graaff Reinet and Uniondale, join N12, along N12 to George, along N2 to authorized Mosselbay Rank and return.
- 7.1.1.6. Queenstown (Origin), Cape Town CBD (City of Cape Town) (Destination) ecbrcchd129(3100HT4209SS10046141)From authorized Queenstown Rank, along N6, join R61, join R67 via Whittlesea, join N2 via Grahamstown and Somerset West to authorized Cape Town Rank and return.
- 7.1.1.7. Queenstown (Origin), Cape Town CBD (City of Cape Town) (Destination) ecbrcchd130(3100HT4209SS10046142)From authorized Queenstown Rank, along N6, join R61 via Cradock, join N9 via Graaff-Reinet and Uniondale, join N12 to Geoge, along N2 via Mossel Bay and Somerset West to authorized Cape Town Rank and return.

- 7.1.1.8. Queenstown (Origin), Cape Town CBD (City of Cape Town) (Destination) ecbrcchd131(3100HT4209SS10046143)From authorized Queenstown Rank, along N6, join R61 via Cradock, join N9 to Aberdeen, along R61 to Beaufort West, along N1 via Laingsburg and Paarl to authorized Cape Town Rank and return.
- 7.1.1.9. Queenstown (Origin), Sterkspruit (Destination) ecbrcchd132(3100HT3100K110046144)From authorized Queenstown Rank, along N6 via Jamestown to Aliwal North, along R58, along R392 via Herschel to authorized Sterkspruit Rank and return.
- 7.1.1.1 Queenstown (Origin), Welkom (Destination) ecbrcchd133(3100HT7100MF10046145)From authorized Queenstown Rank, along N6 via Aliwal North to Bloemfontein, along R30 via Theunissen to authorized Welkom Rank and return.
- 7.1.1.1 Queenstown (Origin), Johannesburg Other (Johannesburg South) (Destination) ecbrcchd134(3100HT12059J10046147)From authorized Queenstown Rank, along N6 via Aliwal North and Smithfield, join the N1 and bypass Bloemfontein, along N1 via Kroonstad and the Kroonval Toll Gate to authorized Johannesburg Rank and return.
- 7.1.1.1 Queenstown (Origin), Johannesburg Other (Johannesburg South) (Destination) ecbrcchd135(3100HT12059J10046148)From authorized Queenstown Rank, along N6 via Aliwal North to Bloemfontein, along R30 via Theunissen and Orkney to Klerksdorp, along N12 via Potchefstroom to authorized Johannesburg Rank and return.
- 7.1.1.1 Queenstown (Origin), Umtata (Destination) ecbrcchd136(3100HT3100LI10046149)From authorized Queenstown Rank, along N6, along R61, join Tsomo Raod via Nqamakwe to Ndabakazi junction, join N2, join Tsomo Raod via Nqamakwe to Ndabakazi junction, join N2 via Butterworth to authorized Umtata Rank and return.
- 7.1.1.1 Queenstown (Origin), Umtata (Destination) ecbrcchd137(3100HT3100LI10046150)From authorized Queenstown Rank, along N6, along R61 via Cofimvaba and Engcobo to authorized Umtata Rank and return.
- 7.1.1.1 Queenstown (Origin), Durban CBD (Durban Metro) (Destination) ecbrcchd138(3100HT2206LS10046151)From authorized Queenstown Rank, along N6, along R61 via Cofimvaba to Umtata, along N2 via Qumbu and Mount Frere, bypassing Kokstad, along R56 via Umzimkulu and Pietermaritzburg, along N3 to authorized Durban Rank and return.
- 7.1.1.1 Queenstown (Origin), Ezibeleni AA (Queenstown) (Destination) ecbrcchd211(3100HT32041500046233)From authorized Queenstown rank, along N6 to Lessyton and Ezibeleni and return.
- 7.1.1.1 Queenstown (Origin), Molteno (Destination) ecbrcchd213(3100HT3100E510046235)From authorized Queenstown Rank, along N6, join R56 to Molteno and return.
- 7.1.1.1 Queenstown (Origin), Johannesburg Other (Johannesburg South) (Destination) ecbrcchd214(3100HT12059J10046236)From authorized Queenstown Rank, along N6 via Aliwal North to Rouxville, along R26 via Wepener, Bethlehem, Frankfort, Vanderbijlpark and Vereeniging to authorized Johannesburg Rank and return.
- 7.1.1.1 Queenstown (Origin), Cofimvaba (Destination) ecbrcchd112(3100HT31003910046123)From authorized Queenstown Rank, along N6, join R61 to Cofimvaba Rank and return.
- 7.1.1.2 Queenstown (Origin), Butterworth (Destination) ecbrcchd113(3100HT31002F10046124)From authorized Queenstown Rank, along N6, along R61, join Tsomo Raod via Nqamakwe to Ndabakazi junction, join N2 to authorized Butterworth Rank and return.
- 7.1.1.2 Queenstown (Origin), Tarkastad (Destination) ecbrcchd114(3100HT3100KJ10046125)From authorized Queenstown Rank, along R61 to Tarkastad and return.
- 7.1.1.2 Queenstown (Origin), King Williams Town (Destination) ecbrcchd116(3100HT31009P10046127)From authorized Queenstown Rank, along N6 to Stutterheim, join R346 to authorized King Williams Town Rank and return.
- 7.1.1.2 Queenstown (Origin), East London (Destination) ecbrcchd118(3100HT31004U10046129)From authorized Queenstown Rank, along N6 via Stutterheim, join Northeast Expressway, along Fitzpatrick Road to authorized East London Rank and return.
- 7.1.1.2 Queenstown (Origin), Lady Frere (Destination) ecbrcchd119(3100HT3100BC10046130)From authorized Queenstown Rank, along N6, join R396 to authorized Lady Frere Rank and return.
- 7.1.1.2 Queenstown (Origin), Sterkstroom (Destination) ecbrcchd121(3100HT3100K210046132)From authorized Queenstown Rank, along N6, join R56 to authorized Sterkstroom Rank and return.
- 7.1.1.2 Queenstown (Origin), Steynsburg (Destination) ecbrcchd122(3100HT3100K310046133)From authorized Queenstown Rank, along N6, join R56 via Molteno to authorized Steynsburg Rank and return.
- 7.1.1.2 Queenstown (Origin), Burgersdorp (Destination) ecbrcchd123(3100HT31002C10046134)From authorized Queenstown

Rank, along N6, join R56 to Molteno, along R397 to authorized Burgersdorp Rank and return.

- 7.1.1.2 Queenstown (Origin), Vaalbank (Queenstown) (Destination) ecbrcchd212(3100HT320AGR00047758)From authorized Queenstown Rank, along N6 to Vaalbank and return (May operate in reverse direction).
- 7.1.1.2 Lady Frere Taxi Rank (Origin), Cape Town Taxi Rank (Cape Town) (Destination) ecbrcchd2120(30014K4000WB10200424)From Vaalbank Taxi Rank via Lady Frere join R396 via Queenstown, take R61 via Tarkastad, Cradock, join N9 via Graaff-Reinet, Aberdeen, or join N6 via Cathcart, Stutterheim, King William's Town, East London, Port Alfred, Alexandria, or join R67 via Whittlesea, Fort Beaufort, Grahamstown, join N2 via Port Elizabeth, Humansdorp, Plettenberg Bay, Knysna, Wilderness, George, Mosselbay, Riversdale, Heideberg, Swellendam, via Montagu, or join R72 via Durbanville, Bellville, Milnerton, Kraaifontein, Kuilsriver, Stellenbosch, or join R318 via Ashton, Villersdorp, join N2 via Caledon, Cansbaai, Grabouw, Somerset West, Strand or join R397 via Molteno, Burgersdorp, Bethuli, join R56 via Steynsburg, Middleburg, De Aar, Britstown, Upington, Springbok, Malmasberry, Houtbay, Simonstown or join N9 via Arbedeen, Willmore, Uniondale, join N12 via Oudtshoorn, join R62 via Ladysmith, or via Ceres, Wellington, Boland Areas, Khayelitsha, Nyanga, Phillipi, Langa to Cape Town and return either way.
- 7.1.1.3 Lady Frere Taxi Rank (Origin), MESSINA TAXI RANK (Destination) ecbrcchd2121(30014K5001CQ10200436)From Vaalbank Taxi Rank via Lady Frere join R396 via Queenstown via Jamestown, Aliwal North, Rouxville, Smithfield, Redderburg, Bloemfontein, or join N8 via Kimberley, join N1 via Ventersburg, Kroonstad, or join R26 via Zastron, Wepener, join R702 via Dewetsdorp or join R26 via Hobhouse, Tweespruit, join R707 via Senekal, Petrustein, Helbrow, Vereeniging, Meyerton, Alberton, Germiston, Boksburg, Benoni, Brakpan, Springs, Kemptonpark, Tembisa, Sandton, Randburg, Krugersdorp, Randfontein, Johannesburg, Soweto, Westonaria, Carletonville, Rustenburg, or join R30 via Virginia, Welkom, Odendaalsrus, Bothaville, Orkney, Stilfontein, Klerksdorp, Potchefstroom, Sasolburg, Sebokeng, Vanderbeilpark, Lichtenburg, Swartruggens, Pretoria, or join R26 via Hobhouse, Lady Brand, Ficksburg, Fouriesburg, Bethlehem, Harrismith, Vrede, Standerton, Ermelo, join N17 via Bethal, Secunda, Middleburg, join N4 via Komatipoort, or join R392 via Dordrecht, Indwe, Cala, join R56 via Elliot, Ugie, Maclear, Mount Fletcher, Matatiele, Kokstad, or join R61 via Cofimvaba, Engcobo, or join R409 via Tsomo, join N2 via Butterworth, Idutywa, Umtata, Tsolo, Qumbu, or join R56 towards Umzimkulu, Harding, Portshepston, Richmond, Durban, Richardsbay, Howick, Escourt, Ladysmith, or via Marikana, Britz, Garankuwa, Mabopane, Themba, Wambath, Modimolle, Polokwane to Musina and return either way.
- 7.1.1.3 Lady Frere AA (Lady Frere) (Origin), Lady Frere Taxi Rank (Destination) ecbrcchd2122(3201IO30014K00200439)From Jojweni, Zigquthu, Zwartwater, Qoqodala, Tsembeyi, Buffeldorrens, Mgqukhwebe, Bankies, Mhlanga, Macubeni, Guba, Maqubela, Greyspan, Cumakala, Ngqanda, Zingcaceni, Manyosi, Bhoqo, Ngonyama, Dubeni, Matyhantya, Makhapusi, Percy, Trust, Hala No. 1, Hala No. 2, or join second road towards Indwe, or unmarked gravel road via Maqashu, Ezingqolweni, Lower Ndonga, Soplan, Lubisi, Askenton, or via Ngcuka, Ngqoko, Bengu, Lanti, Mbinzana, Luqololo, Rwantsana, Tshatshu, Nkolonga, Sikhwangeni, Nginingana, Bolotwa, Mpotulo, Xonxa, Kundulu, Ggebenya, Cacadu, Mount Authur to Vaalbank Taxi Rank and return either way.

1) AOECCHLB11087 2) LIZO. A. THAMBA 3801045184080

3) P.O. BOX 2662, QUEENSTOWN, QUEENSTOWN, 5322 QUEENSTOWN UNCEDO TAXI ASSOCIATION

4) not available New OL 5) 1 x 15 (Seating)

6)

- 7.1.) Proposed List of Routes
- 7.1.1.) Minibus taxi-type service
- 7.1.1.1. Queenstown (Origin), Queenstown (Destination) ecbrcchd108(3100HT3100HT00046119)From authorized Queenstown Rank, along Victoria Road to Mlungisi and return.
- 7.1.1.2. Queenstown (Origin), Ilinge (Queenstown) (Destination) ecbrcchd109(3100HT320AGM00046120)From authorized Queenstown rank, along N6 to Lessyton, Ezibeleni and Ilinge and return.
- 7.1.1.3. Queenstown (Origin), Thornhill (Tsolwana Rural) (Destination) ecbrcchd110(3100HT3200IJ10046121)From authorized Queenstown Rank, along R61 to Thornhill Rank and return.
- 7.1.1.4. Queenstown (Origin), Whittlesea/Sada (Destination) ecbrcchd111(3100HT3100MO00046122)From authorized Queenstown Rank, along N6, join R67 to authorized Whittlesea Rank and return.
- 7.1.1.5. Queenstown (Origin), Cofimvaba (Destination) ecbrcchd112(3100HT31003910046123)From authorized Queenstown Rank, along N6, join R61 to Cofimvaba Rank and return.
- 7.1.1.6. Queenstown (Origin), Butterworth (Destination) ecbrcchd113(3100HT31002F10046124)From authorized Queenstown Rank, along N6, along R61, join Tsomo Raod via Nqamakwe to Ndabakazi junction, join N2 to authorized Butterworth Rank and return.
- 7.1.1.7. Queenstown (Origin), Tarkastad (Destination) ecbrcchd114(3100HT3100KJ10046125)From authorized Queenstown Rank, along R61 to Tarkastad and return.

- 7.1.1.8. Queenstown (Origin), Cradock (Destination) ecbrcchd115(3100HT31003H10046126)From authorized Queenstown Rank, along R61 via Tarkastad to Cradock and return.
- 7.1.1.9. Queenstown (Origin), King Williams Town (Destination) ecbrcchd116(3100HT31009P10046127)From authorized Queenstown Rank, along N6 to Stutterheim, join R346 to authorized King Williams Town Rank and return.
- 7.1.1.1 Queenstown (Origin), Mdantsane (East London) (Destination) ecbrcchd117(3100HT3204IW10046128)From authorized Queenstown Rank, along N6 to Stutterheim, join R346 to King Williams Town, along N2 to authorized Mdantsane Rank and return.
- 7.1.1.1 Queenstown (Origin), East London (Destination) ecbrcchd118(3100HT31004U10046129)From authorized Queenstown Rank, along N6 via Stutterheim, join Northeast Expressway, along Fitzpatrick Road to authorized East London Rank and return.
- 7.1.1.1 Queenstown (Origin), Lady Frere (Destination) ecbrcchd119(3100HT3100BC10046130)From authorized Queenstown Rank, along N6, join R396 to authorized Lady Frere Rank and return.
- 7.1.1.1 Queenstown (Origin), Dordrecht (Destination) ecbrcchd120(3100HT31004H10046131)From authorized Queenstown Rank, along R392 to authorized Dordrecht Rank and return.
- 7.1.1.1 Queenstown (Origin), Sterkstroom (Destination) ecbrcchd121(3100HT3100K210046132)From authorized Queenstown Rank, along N6, join R56 to authorized Sterkstroom Rank and return.
- 7.1.1.1 Queenstown (Origin), Steynsburg (Destination) ecbrcchd122(3100HT3100K310046133)From authorized Queenstown Rank, along N6, join R56 via Molteno to authorized Steynsburg Rank and return.
- 7.1.1.1 Queenstown (Origin), Burgersdorp (Destination) ecbrcchd123(3100HT31002C10046134)From authorized Queenstown Rank, along N6, join R56 to Molteno, along R397 to authorized Burgersdorp Rank and return.
- 7.1.1.1 Queenstown (Origin), Port Elizabeth (Destination) ecbrcchd124(3100HT3100NP10046135)From authorized Queenstown Rank, along N6 to R61, along R61 to R67, along R67 via Whittlesea, join N2 via Grahamstown to authorized Port Elizabeth Rank and return.
- 7.1.1.1 Queenstown (Origin), George (Destination) ecbrcchd125(3100HT41006410046136)From authorized Queenstown Rank, along N6 to R61, along R61 to R67, along R67 via Whittlesea, join N2 via Grahamstown, Port Elizabeth and Knysna to authorized George Rank and return.
- 7.1.1.1 Queenstown (Origin), George (Destination) ecbrcchd126(3100HT41006410046137)From authorized Queenstown Rank, along N6, along R61 via Cradock, join N9, along N9 via Graaff Reinet and Uniondale, join N12, along N12 to authorized George Rank and return.
- 7.1.1.2 Queenstown (Origin), Mosselbay (Destination) ecbrcchd127(3100HT4100EE10046139)From authorized Queenstown Rank, along N6 to R61, along R61 to R67, along R67 via Whittlesea, join N2 via Grahamstown, Port Elizabeth and George to authorized Mosselbay Rank and return.
- 7.1.1.2 Queenstown (Origin), Mosselbay (Destination) ecbrcchd128(3100HT4100EE10046140)From authorized Queenstown Rank, along N6, along R61 via Cradock, join N9, along N9 via Graaff Reinet and Uniondale, join N12, along N12 to George, along N2 to authorized Mosselbay Rank and return.
- 7.1.1.2 Queenstown (Origin), Cape Town CBD (City of Cape Town) (Destination) ecbrcchd129(3100HT4209SS10046141)From authorized Queenstown Rank, along N6, join R61, join R67 via Whittlesea, join N2 via Grahamstown and Somerset West to authorized Cape Town Rank and return.
- 7.1.1.2 Queenstown (Origin), Cape Town CBD (City of Cape Town) (Destination) ecbrcchd130(3100HT4209SS10046142)From authorized Queenstown Rank, along N6, join R61 via Cradock, join N9 via Graaff-Reinet and Uniondale, join N12 to Geoge, along N2 via Mossel Bay and Somerset West to authorized Cape Town Rank and return.
- 7.1.1.2 Queenstown (Origin), Cape Town CBD (City of Cape Town) (Destination) ecbrcchd131(3100HT4209SS10046143)From authorized Queenstown Rank, along N6, join R61 via Cradock, join N9 to Aberdeen, along R61 to Beaufort West, along N1 via Laingsburg and Paarl to authorized Cape Town Rank and return.
- 7.1.1.2 Queenstown (Origin), Sterkspruit (Destination) ecbrcchd132(3100HT3100K110046144)From authorized Queenstown Rank, along N6 via Jamestown to Aliwal North, along R58, along R392 via Herschel to authorized Sterkspruit Rank and return.
- 7.1.1.2 Queenstown (Origin), Welkom (Destination) ecbrcchd133(3100HT7100MF10046145)From authorized Queenstown Rank, along N6 via Aliwal North to Bloemfontein, along R30 via Theunissen to authorized Welkom Rank and return.
- 7.1.1.2 Queenstown (Origin), Johannesburg Other (Johannesburg South) (Destination) -

ecbrcchd134(3100HT12059J10046147)From authorized Queenstown Rank, along N6 via Aliwal North and Smithfield, join the N1 and bypass Bloemfontein, along N1 via Kroonstad and the Kroonval Toll Gate to authorized Johannesburg Rank and return.

- 7.1.1.2 Queenstown (Origin), Johannesburg Other (Johannesburg South) (Destination) ecbrcchd135(3100HT12059J10046148)From authorized Queenstown Rank, along N6 via Aliwal North to Bloemfontein, along R30 via Theunissen and Orkney to Klerksdorp, along N12 via Potchefstroom to authorized Johannesburg Rank and return.
- 7.1.1.2 Queenstown (Origin), Umtata (Destination) ecbrcchd136(3100HT3100LI10046149)From authorized Queenstown Rank, along N6, along R61, join Tsomo Raod via Nqamakwe to Ndabakazi junction, join N2, join Tsomo Raod via Nqamakwe to Ndabakazi junction, join N2 via Butterworth to authorized Umtata Rank and return.
- 7.1.1.3 Queenstown (Origin), Umtata (Destination) ecbrcchd137(3100HT3100LI10046150)From authorized Queenstown Rank, along N6, along R61 via Cofimvaba and Engcobo to authorized Umtata Rank and return.
- 7.1.1.3 Queenstown (Origin), Durban CBD (Durban Metro) (Destination) ecbrcchd138(3100HT2206LS10046151)From authorized Queenstown Rank, along N6, along R61 via Cofimvaba to Umtata, along N2 via Qumbu and Mount Frere, bypassing Kokstad, along R56 via Umzimkulu and Pietermaritzburg, along N3 to authorized Durban Rank and return.
- 1) AOECCHLB11112 2) Vatiswa Victoria Sisusa 58071407700853) P.O BOX 219, CALA, CALA, 5455 Xalanga Taxi

9 Association
4) not available New OL 5) 1 x 15 (Seating)

- 7.1.) Proposed List of Routes
- 7.1.1.) Minibus taxi-type service
- 7.1.1.1. Cala (Origin), Elliot (Destination) ecbrcchd226(31002G31005400046249)From Cala Rank, along R396 to Elliot Rank and return.
- 7.1.1.2. Cala (Origin), Cala (Destination) ecbrcchd227(31002G31002G00046250)From Cala Rank to Askeaton, Indwana, Seplana, Zuphaphasi, Manzimahle, Langanci, Mthingwevu, Taleni, Nbenge, Nyalasa, Sifondile, Mceula, Zikhonwane, Lafuta, Tsengiwe, Ncora, Mbewula, Manzimdaka, Mnxe, Mgwalana, Rabers and Endwana.
- 7.1.1.3. Cala (Origin), Cofimvaba (Destination) ecbrcchd228(31002G31003910046251)From Cala Rank, along R396, join unmarked gravel road, along R61 to Cofimvaba Rank and return.
- 7.1.1.4. Cala (Origin), Tsomo (Destination) ecbrcchd229(31002G3100L210046252)From Cala Rank, along unmarked road, join R61 to Tsomo and return.
- 7.1.1.5. Cala (Origin), Engcobo (Destination) ecbrcchd230(31002G31005D10046259)From Cala Rank, along R396, join unmarked road via Cala Pass to Engcobo and return.
- 7.1.1.6. Cala Taxi Rank (Origin), MESSINA TAXI RANK (Destination) ecbrcchd0238(3001DW5001CQ10201441)From Cala Taxi Rank along R396 via Elliot, via Barkley East, Aliwal North, or via Indwe, Dordrecht, Jamestown, Rouxville, Smithfield, Redersburg, Bloemfontein, or join N8 via Kimberley, join N1 via Ventersburg, Kroonstad, or join R392 via Herschel, Sterkspruit, or join R26 via Zastron, Wepener, join R07 via Senekal, Petrustein, Helbrow, Vereeniging, Meyerton, Alberton, Germiston, Boksburg, Benoni, Brakpan, Springs, Kemptonpark, Tembisa, Sandton, Randburg, Krugersdorp, Randfontein, Johannesburg, Soweto, Westonaria, Carletonville, Rustenburg or join R30 via Virginia, Welkom, Odendaalsrus, Bothaville, Orkney, Stilfontein, Klerksdorp, Potchefstroom, Sasolburg, Sebokeng, Vanderbeilpark, Lichtenburg, Swartruggens, Pretoria or join R26 via Lady Brand, Ficksburg, Fouriesburg, Bethlehem, Harrismith, Vrede, Standerton, Ermelo, join N17 via Bethal, Secunda, Middleburg, join N4 via Komartipoort, or join R392 via Ugie, Maclear, Mount Fletcher, Matatiele, Kokstad, or join R61 via Cofimvaba, Engcobo, Umtata or join R409 via Tsomo, join N2 via Butterworth, Idutywa, Tsolo, Qumbu or join R56 towards Umzimkulu, Harding, Portshepston, Richmond, Durban, Richardsbay, Howick, Escourt, Ladysmith, or via Marikana, Brits, Garankuwa, Mabopane, Themba, Wambath, Modimolle, Polokwane to Musina and return either way.
- 7.1.1.7. Cala Taxi Rank (Origin), Cape Town Taxi Rank(Cape Town) (Destination) ecbkrcchd0239(3001DW4000WB10201444)From Cala Taxi Rank via Lady Frere join R396 via Queenstown, take R61 via Tarkastad, Cradock, join N9 via Graaff-Reinet, Aberdeen or join N6 via Cathcart, Stutterheim, King William's Town, East London, Port Alfred, Alexandria or take R67 via Whittlesea, Fortbeaufort, Grahamstown, join N2 via Port Elizabeth, Humansdorp, Plettenberg bay, Knysna, Wilderness, George, Mosselbay, Riversdale, Heideberg, Swellendam, Montagu or join R72 via Durbanville, Bellville, Milnerton, Kraaifontein, Kuilsriver, Stellenbosch or join R318 via Molteno, Burgersdorp, Bethuli, join R56 via Steynsburg, Middleburg, De Aar, Britstown, Upington, Springbok, Malmasberry, Houtbay, Simonstown, or join N9 via Aberdeen, Willmore, Uniondale, join N12 via Oudtshoorn, join R62 via Ladysmith or via Ceres, Wellington, Boland Areas, Khayelitsha, Nyanga, Phillipi, Langa to Cape Town and return either way.

- 7.1.1.8. Cala (Origin), Lady Frere (Destination) ecbrcchd231(31002G3100BC10046260)From Cala Rank, along R396 to Lady Frere Rank and return.
- 7.1.1.9. Cala (Origin), Indwe (Destination) ecbrcchd232(31002G31008I10046261)From Cala Rank, along R396, join secondary road to Indwe Rank and return.
- 7.1.1.1 Cala (Origin), Dordrecht (Destination) ecbrcchd233(31002G31004H10046262)From Cala Rank, along R396, join secondary road to Indwe, along R56 to Dordrecht Rank and return.
- 7.1.1.1 Cala (Origin), Cape Town CBD (City of Cape Town) (Destination) ecbrcchd234(31002G4209SS10046263)From Cala Rank, along R396 to Queenstown, along N6 via Stutterheim, join R346 to King Williams Town, along N2 via Port Elizabeth, Mosselbay and Somerset West to authorized Cape Town Rank and return.
- 7.1.1.1 Cala (Origin), Cape Town CBD (City of Cape Town) (Destination) ecbrcchd235(31002G4209SS10046264)From Cala Rank, along R396 to Queenstown, along R61 via Cradock, join N9 to Aberdeen, along R61 to Beaufort West, along N1 via Laingsburg and Paarl to authorized Cape Town Rank and return.
- 7.1.1.1 Cala (Origin), Johannesburg Other (Johannesburg South) (Destination) ecbrcchd236(31002G12059J10046265)From Cala Rank, along R396 to Elliot, along R58 via Barkley East to Aliwal North, along N6, join N1 bypassing Bloemfontein via Kroonstad and Vanderbijlpark to authorized Johannesburg Rank and return.
- 7.1.1.1 Cala (Origin), Johannesburg Other (Johannesburg South) (Destination) ecbrcchd237(31002G12059J10046266)From Cala Rank, along R396 to Elliot, along R58 via Barkley East to Aliwal North, along N6 to Bloemfontein, along R30 via Theunissen and Orkney to Klerksdorp, along N12 via Potchefstroom to authorized Johannesburg Rank and return.

1) AOECCHLB11113 2) MJ Hewu 5206125844082

 Nomalungelo Store, Ntahingeni, Cofimvaba, 5380 COFIMVABA TAXI ASSOCIATION

4) not available New OL

5) 1 x 15 (Seating)

6)

Gazette Number: CHRIS HANI (20 Oct 2015)

- 7.1.) Proposed List of Routes
- 7.1.1.) Minibus taxi-type service
- 7.1.1.1. Cofimvaba (Origin), Cape Town CBD (City of Cape Town) (Destination) ecbrcud116(3100394209SS10047001)Taxi passengers and their personal effects from Cofimvaba taxi rank join R61 and N6 to Queenstown, Tarkastad, Cradock, Graafreinet join N9 to Arbdeen, Beaufort West, Langeen, Lainsburg, Tourism, Deperence, Worcester, Paarl, Khayelitsha, Langa, Gugulethu, Nyanga, Capetown and return the same route
- 7.1.1.2. Cofimvaba (Origin), Durban Metro (Destination) ecbrcud117(31003921004R10047002)From Cofimvaba taxi rank join R61 to Ngcobo, Umthatha, join N2 via Tsolo to Qumbu, Mt Frere, Mt'Ayliff, Kokstad, Umzimkhulu join R56 to Durban.
- 7.1.1.3. Cofimvaba (Origin), Pretoria (Destination) ecbrcud118(3100391100HM10047005)From Cofimvaba taxi rank join R61 and N6 to Queenstown, Jamestown Aliwal North, Rouxville, Smithfield, Reedersburg, Bloemfontein, Welkom, Orkney, Klerksdorp, Rustenburg, join N1 to Johannesburg, Kroonstad, Parys, Vereeniging, Sasol, Pretoria and retun.
- 7.1.1.4. Cofimvaba (Origin), East London (Destination) ecbrcud119(31003931004U10047006)From Cofimvaba taxi rank join R61 and T36 to Tsomo, Ngqamakwe, Ndabakazi, join N2 to Kei River to East London and return.
- 7.1.1.5. Cofimvaba (Origin), Butterworth (Destination) ecbrcud120(31003931002F10047007)From Cofimvaba taxi rank join R61 and T36 to Tsomo, NNdabakazi to Butterworth and return.
- 7.1.1.6. Cofimvaba (Origin), King Williams Town (Destination) ecbrcud121(31003931009P10047008)From Cofimvaba taxi rank join R61 and N6 to Cathcart, Stutterheim to King William's town and return
- 7.1.1.7. Cofimvaba (Origin), Port Elizabeth (Destination) ecbrcud122(3100393100NP10047009)From Cofimvaba taxi rank join T61 and N6 to Cathcart, Seymour, Fort Beafort, Grahamstown join N2 to Port Elizabeth and return on the same route with passengers.

1) AOECCHLB111142) ABSON DESEMELE 4602055548084 3) P.O. BOX 9405, QUEENSTOWN, QUEENSTOWN,

New OL

5

4) not available

6)

5320 Vaalbank Taxi Association
5) 1 x 13 (Seating)

Gazette Number: CHRIS HANI (20 Oct 2015)

7.1.) Proposed List of Routes

7.1.1.) Minibus taxi-type service

39

- 7.1.1.1. Lady Frere Taxi Rank (Origin), Cape Town Taxi Rank(Cape Town) (Destination) ecbrcchd2120(30014K4000WB10200424)From Vaalbank Taxi Rank via Lady Frere join R396 via Queenstown, take R61 via Tarkastad, Cradock, join N9 via Graaff-Reinet, Aberdeen, or join N6 via Cathcart, Stutterheim, King William's Town, East London, Port Alfred, Alexandria, or join R67 via Whittlesea, Fort Beaufort, Grahamstown, join N2 via Port Elizabeth, Humansdorp, Plettenberg Bay, Knysna, Wilderness, George, Mosselbay, Riversdale, Heideberg, Swellendam, via Montagu, or join R72 via Durbanville, Bellville, Milnerton, Kraaifontein, Kuilsriver, Stellenbosch, or join R318 via Ashton, Villersdorp, join N2 via Caledon, Cansbaai, Grabouw, Somerset West, Strand or join R397 via Molteno, Burgersdorp, Bethuli, join R56 via Steynsburg, Middleburg, De Aar, Britstown, Upington, Springbok, Malmasberry, Houtbay, Simonstown or join N9 via Arbedeen, Willmore, Uniondale, join N12 via Oudtshoorn, join R62 via Ladysmith, or via Ceres, Wellington, Boland Areas, Khayelitsha, Nyanga, Phillipi, Langa to Cape Town and return either way.
- 7.1.1.2. Lady Frere Taxi Rank (Origin), MESSINA TAXI RANK (Destination) ecbrcchd2121(30014K5001CQ10200436)From Vaalbank Taxi Rank via Lady Frere join R396 via Queenstown via Jamestown, Aliwal North, Rouxville, Smithfield, Redderburg, Bloemfontein, or join N8 via Kimberley, join N1 via Ventersburg, Kroonstad, or join R26 via Zastron, Wepener, join R702 via Dewetsdorp or join R26 via Hobhouse, Tweespruit, join R707 via Senekal, Petrustein, Helbrow, Vereeniging, Meyerton, Alberton, Germiston, Boksburg, Benoni, Brakpan, Springs, Kemptonpark, Tembisa, Sandton, Randburg, Krugersdorp, Randfontein, Johannesburg, Soweto, Westonaria, Carletonville, Rustenburg, or join R30 via Virginia, Welkom, Odendaalsrus, Bothaville, Orkney, Stilfontein, Klerksdorp, Potchefstroom, Sasolburg, Sebokeng, Vanderbeilpark, Lichtenburg, Swartruggens, Pretoria, or join R26 via Hobhouse, Lady Brand, Ficksburg, Fouriesburg, Bethlehem, Harrismith, Vrede, Standerton, Ermelo, join N17 via Bethal, Secunda, Middleburg, join N4 via Komatipoort, or join R392 via Dordrecht, Indwe, Cala, join R56 via Elliot, Ugie, Maclear, Mount Fletcher, Matatiele, Kokstad, or join R61 via Cofimvaba, Engcobo, or join R409 via Tsomo, join N2 via Butterworth, Idutywa, Umtata, Tsolo, Qumbu, or join R56 towards Umzimkulu, Harding, Portshepston, Richmond, Durban, Richardsbay, Howick, Escourt, Ladysmith, or via Marikana, Britz, Garankuwa, Mabopane, Themba, Wambath, Modimolle, Polokwane to Musina and return either way.
- 7.1.1.3. Lady Frere AA (Lady Frere) (Origin), Lady Frere Taxi Rank (Destination) ecbrcchd2122(3201IO30014K00200439)From Jojweni, Zigquthu, Zwartwater, Qoqodala, Tsembeyi, Buffeldorrens, Mgqukhwebe, Bankies, Mhlanga, Macubeni, Guba, Maqubela, Greyspan, Cumakala, Ngqanda, Zingcaceni, Manyosi, Bhoqo, Ngonyama, Dubeni, Matyhantya, Makhapusi, Percy, Trust, Hala No. 1, Hala No. 2, or join second road towards Indwe, or unmarked gravel road via Maqashu, Ezingqolweni, Lower Ndonga, Soplan, Lubisi, Askenton, or via Ngcuka, Ngqoko, Bengu, Lanti, Mbinzana, Luqololo, Rwantsana, Tshatshu, Nkolonga, Sikhwanqeni, Nqiningana, Bolotwa, Mpotulo, Xonxa, Kundulu, Gqebenya, Cacadu, Mount Authur to Vaalbank Taxi Rank and return either way.
- 7.1.1.4. Queenstown (Origin), Cofimvaba (Destination) ecbrcchd112(3100HT31003910046123)From authorized Queenstown Rank, along N6, join R61 to Cofimvaba Rank and return.
- 7.1.1.5. Queenstown (Origin), Butterworth (Destination) ecbrcchd113(3100HT31002F10046124)From authorized Queenstown Rank, along N6, along R61, join Tsomo Raod via Nqamakwe to Ndabakazi junction, join N2 to authorized Butterworth Rank and return.
- 7.1.1.6. Queenstown (Origin), Tarkastad (Destination) ecbrcchd114(3100HT3100KJ10046125)From authorized Queenstown Rank, along R61 to Tarkastad and return.
- 7.1.1.7. Queenstown (Origin), King Williams Town (Destination) ecbrcchd116(3100HT31009P10046127)From authorized Queenstown Rank, along N6 to Stutterheim, join R346 to authorized King Williams Town Rank and return.
- 7.1.1.8. Queenstown (Origin), East London (Destination) ecbrcchd118(3100HT31004U10046129)From authorized Queenstown Rank, along N6 via Stutterheim, join Northeast Expressway, along Fitzpatrick Road to authorized East London Rank and return.
- 7.1.1.9. Queenstown (Origin), Lady Frere (Destination) ecbrcchd119(3100HT3100BC10046130)From authorized Queenstown Rank, along N6, join R396 to authorized Lady Frere Rank and return.
- 7.1.1.1 Queenstown (Origin), Sterkstroom (Destination) ecbrcchd121(3100HT3100K210046132)From authorized Queenstown Rank, along N6, join R56 to authorized Sterkstroom Rank and return.
- 7.1.1.1 Queenstown (Origin), Steynsburg (Destination) ecbrcchd122(3100HT3100K310046133)From authorized Queenstown Rank, along N6, join R56 via Molteno to authorized Steynsburg Rank and return.
- 7.1.1.1 Queenstown (Origin), Burgersdorp (Destination) ecbrcchd123(3100HT31002C10046134)From authorized Queenstown Rank, along N6, join R56 to Molteno, along R397 to authorized Burgersdorp Rank and return.
- 7.1.1.1 Queenstown (Origin), Port Elizabeth (Destination) ecbrcchd124(3100HT3100NP10046135)From authorized Queenstown Rank, along N6 to R61, along R61 to R67, along R67 via Whittlesea, join N2 via Grahamstown to authorized Port Elizabeth Rank and return.
- 7.1.1.1 Queenstown (Origin), George (Destination) ecbrcchd125(3100HT41006410046136)From authorized Queenstown Rank, along N6 to R61, along R61 to R67, along R67 via Whittlesea, join N2 via Grahamstown, Port Elizabeth and Knysna to authorized George Rank and return.

- 7.1.1.1 Queenstown (Origin), George (Destination) ecbrcchd126(3100HT41006410046137)From authorized Queenstown Rank, along N6, along R61 via Cradock, join N9, along N9 via Graaff Reinet and Uniondale, join N12, along N12 to authorized George Rank and return.
- 7.1.1.1 Queenstown (Origin), Mosselbay (Destination) ecbrcchd127(3100HT4100EE10046139)From authorized Queenstown Rank, along N6 to R61, along R61 to R67, along R67 via Whittlesea, join N2 via Grahamstown, Port Elizabeth and George to authorized Mosselbay Rank and return.
- 7.1.1.1 Queenstown (Origin), Mosselbay (Destination) ecbrcchd128(3100HT4100EE10046140)From authorized Queenstown Rank, along N6, along R61 via Cradock, join N9, along N9 via Graaff Reinet and Uniondale, join N12, along N12 to George, along N2 to authorized Mosselbay Rank and return.
- 7.1.1.1 Queenstown (Origin), Cape Town CBD (City of Cape Town) (Destination) ecbrcchd129(3100HT4209SS10046141)From authorized Queenstown Rank, along N6, join R61, join R67 via Whittlesea, join N2 via Grahamstown and Somerset West to authorized Cape Town Rank and return.
- 7.1.1.1 Queenstown (Origin), Cape Town CBD (City of Cape Town) (Destination) ecbrcchd130(3100HT4209SS10046142)From authorized Queenstown Rank, along N6, join R61 via Cradock, join N9 via Graaff-Reinet and Uniondale, join N12 to Geoge, along N2 via Mossel Bay and Somerset West to authorized Cape Town Rank and return.
- 7.1.1.2 Queenstown (Origin), Cape Town CBD (City of Cape Town) (Destination) ecbrcchd131(3100HT4209SS10046143)From authorized Queenstown Rank, along N6, join R61 via Cradock, join N9 to Aberdeen, along R61 to Beaufort West, along N1 via Laingsburg and Paarl to authorized Cape Town Rank and return.
- 7.1.1.2 Queenstown (Origin), Sterkspruit (Destination) ecbrcchd132(3100HT3100K110046144)From authorized Queenstown Rank, along N6 via Jamestown to Aliwal North, along R58, along R392 via Herschel to authorized Sterkspruit Rank and return.
- 7.1.1.2 Queenstown (Origin), Welkom (Destination) ecbrcchd133(3100HT7100MF10046145)From authorized Queenstown Rank, along N6 via Aliwal North to Bloemfontein, along R30 via Theunissen to authorized Welkom Rank and return.
- 7.1.1.2 Queenstown (Origin), Johannesburg Other (Johannesburg South) (Destination) ecbrcchd134(3100HT12059J10046147)From authorized Queenstown Rank, along N6 via Aliwal North and Smithfield, join the N1 and bypass Bloemfontein, along N1 via Kroonstad and the Kroonval Toll Gate to authorized Johannesburg Rank and return.
- 7.1.1.2 Queenstown (Origin), Johannesburg Other (Johannesburg South) (Destination) ecbrcchd135(3100HT12059J10046148)From authorized Queenstown Rank, along N6 via Aliwal North to Bloemfontein, along R30 via Theunissen and Orkney to Klerksdorp, along N12 via Potchefstroom to authorized Johannesburg Rank and return.
- 7.1.1.2 Queenstown (Origin), Umtata (Destination) ecbrcchd136(3100HT3100LI10046149)From authorized Queenstown Rank, along N6, along R61, join Tsomo Raod via Nqamakwe to Ndabakazi junction, join N2, join Tsomo Raod via Nqamakwe to Ndabakazi junction, join N2 via Butterworth to authorized Umtata Rank and return.
- 7.1.1.2 Queenstown (Origin), Umtata (Destination) ecbrcchd137(3100HT3100LI10046150)From authorized Queenstown Rank, along N6, along R61 via Cofimvaba and Engcobo to authorized Umtata Rank and return.
- 7.1.1.2 Queenstown (Origin), Durban CBD (Durban Metro) (Destination) ecbrcchd138(3100HT2206LS10046151)From authorized Queenstown Rank, along N6, along R61 via Cofimvaba to Umtata, along N2 via Qumbu and Mount Frere, bypassing Kokstad, along R56 via Umzimkulu and Pietermaritzburg, along N3 to authorized Durban Rank and return.
- 7.1.1.2 Queenstown (Origin), Ezibeleni AA (Queenstown) (Destination) ecbrcchd211(3100HT32041500046233)From authorized Queenstown rank, along N6 to Lessyton and Ezibeleni and return.
- 7.1.1.2 Queenstown (Origin), Molteno (Destination) ecbrcchd213(3100HT3100E510046235)From authorized Queenstown Rank, along N6, join R56 to Molteno and return.
- 7.1.1.3 Queenstown (Origin), Johannesburg Other (Johannesburg South) (Destination) ecbrcchd214(3100HT12059J10046236)From authorized Queenstown Rank, along N6 via Aliwal North to Rouxville, along R26 via Wepener, Bethlehem, Frankfort, Vanderbijlpark and Vereeniging to authorized Johannesburg Rank and return.
- 7.1.1.3 Queenstown (Origin), Vaalbank (Queenstown) (Destination) ecbrcchd212(3100HT320AGR00047758)From authorized Queenstown Rank, along N6 to Vaalbank and return (May operate in reverse direction).

1) AOECCHLB10992 2) MANDLA FRANS TYHULU 8 7707275646084

4) not available New OL

6)

3) P.O. BOX 803, QUEENSTOWN, QUEENSTOWN, 5320 QUEENSTOWN UNCEDO TAXI ASSOCIATION

5) 1 x 14 (Seating)

- 7.1.) Proposed List of Routes
- 7.1.1.) Minibus taxi-type service
- 7.1.1.1. Queenstown (Origin), Queenstown (Destination) ecbrcchd108(3100HT3100HT00046119)From authorized Queenstown Rank, along Victoria Road to Mlungisi and return.
- 7.1.1.2. Queenstown (Origin), Ilinge (Queenstown) (Destination) ecbrcchd109(3100HT320AGM00046120)From authorized Queenstown rank, along N6 to Lessyton, Ezibeleni and Ilinge and return.
- 7.1.1.3. Queenstown (Origin), Thornhill (Tsolwana Rural) (Destination) ecbrcchd110(3100HT3200IJ10046121)From authorized Queenstown Rank, along R61 to Thornhill Rank and return.
- 7.1.1.4. Queenstown (Origin), Whittlesea/Sada (Destination) ecbrcchd111(3100HT3100MO00046122)From authorized Queenstown Rank, along N6, join R67 to authorized Whittlesea Rank and return.
- 7.1.1.5. Queenstown (Origin), Cofimvaba (Destination) ecbrcchd112(3100HT31003910046123)From authorized Queenstown Rank, along N6, join R61 to Cofimvaba Rank and return.
- 7.1.1.6. Queenstown (Origin), Butterworth (Destination) ecbrcchd113(3100HT31002F10046124)From authorized Queenstown Rank, along N6, along R61, join Tsomo Raod via Nqamakwe to Ndabakazi junction, join N2 to authorized Butterworth Rank and return.
- 7.1.1.7. Queenstown (Origin), Tarkastad (Destination) ecbrcchd114(3100HT3100KJ10046125)From authorized Queenstown Rank, along R61 to Tarkastad and return.
- 7.1.1.8. Queenstown (Origin), Cradock (Destination) ecbrcchd115(3100HT31003H10046126)From authorized Queenstown Rank, along R61 via Tarkastad to Cradock and return.
- 7.1.1.9. Queenstown (Origin), King Williams Town (Destination) ecbrcchd116(3100HT31009P10046127)From authorized Queenstown Rank, along N6 to Stutterheim, join R346 to authorized King Williams Town Rank and return.
- 7.1.1.1 Queenstown (Origin), Mdantsane (East London) (Destination) ecbrcchd117(3100HT3204IW10046128)From authorized Queenstown Rank, along N6 to Stutterheim, join R346 to King Williams Town, along N2 to authorized Mdantsane Rank and return.
- 7.1.1.1 Queenstown (Origin), East London (Destination) ecbrcchd118(3100HT31004U10046129)From authorized Queenstown Rank, along N6 via Stutterheim, join Northeast Expressway, along Fitzpatrick Road to authorized East London Rank and return.
- 7.1.1.1 Queenstown (Origin), Lady Frere (Destination) ecbrcchd119(3100HT3100BC10046130)From authorized Queenstown Rank, along N6, join R396 to authorized Lady Frere Rank and return.
- 7.1.1.1 Queenstown (Origin), Dordrecht (Destination) ecbrcchd120(3100HT31004H10046131)From authorized Queenstown Rank, along R392 to authorized Dordrecht Rank and return.
- 7.1.1.1 Queenstown (Origin), Sterkstroom (Destination) ecbrcchd121(3100HT3100K210046132)From authorized Queenstown Rank, along N6, join R56 to authorized Sterkstroom Rank and return.
- 7.1.1.1 Queenstown (Origin), Steynsburg (Destination) ecbrcchd122(3100HT3100K310046133)From authorized Queenstown Rank, along N6, join R56 via Molteno to authorized Steynsburg Rank and return.
- 7.1.1.1 Queenstown (Origin), Burgersdorp (Destination) ecbrcchd123(3100HT31002C10046134)From authorized Queenstown Rank, along N6, join R56 to Molteno, along R397 to authorized Burgersdorp Rank and return.
- 7.1.1.1 Queenstown (Origin), Port Elizabeth (Destination) ecbrcchd124(3100HT3100NP10046135)From authorized Queenstown Rank, along N6 to R61, along R61 to R67, along R67 via Whittlesea, join N2 via Grahamstown to authorized Port Elizabeth Rank and return.
- 7.1.1.1 Queenstown (Origin), George (Destination) ecbrcchd125(3100HT41006410046136)From authorized Queenstown Rank, along N6 to R61, along R61 to R67, along R67 via Whittlesea, join N2 via Grahamstown, Port Elizabeth and Knysna to authorized George Rank and return.
- 7.1.1.1 Queenstown (Origin), George (Destination) ecbrcchd126(3100HT41006410046137)From authorized Queenstown Rank, along N6, along R61 via Cradock, join N9, along N9 via Graaff Reinet and Uniondale, join N12, along N12 to authorized

George Rank and return.

- 7.1.1.2 Queenstown (Origin), Mosselbay (Destination) ecbrcchd127(3100HT4100EE10046139)From authorized Queenstown Rank, along N6 to R61, along R61 to R67, along R67 via Whittlesea, join N2 via Grahamstown, Port Elizabeth and George to authorized Mosselbay Rank and return.
- 7.1.1.2 Queenstown (Origin), Mosselbay (Destination) ecbrcchd128(3100HT4100EE10046140)From authorized Queenstown Rank, along N6, along R61 via Cradock, join N9, along N9 via Graaff Reinet and Uniondale, join N12, along N12 to George, along N2 to authorized Mosselbay Rank and return.
- 7.1.1.2 Queenstown (Origin), Cape Town CBD (City of Cape Town) (Destination) ecbrcchd129(3100HT4209SS10046141)From authorized Queenstown Rank, along N6, join R61, join R67 via Whittlesea, join N2 via Grahamstown and Somerset West to authorized Cape Town Rank and return.
- 7.1.1.2 Queenstown (Origin), Cape Town CBD (City of Cape Town) (Destination) ecbrcchd130(3100HT4209SS10046142)From authorized Queenstown Rank, along N6, join R61 via Cradock, join N9 via Graaff-Reinet and Uniondale, join N12 to Geoge, along N2 via Mossel Bay and Somerset West to authorized Cape Town Rank and return.
- 7.1.1.2 Queenstown (Origin), Cape Town CBD (City of Cape Town) (Destination) ecbrcchd131(3100HT4209SS10046143)From authorized Queenstown Rank, along N6, join R61 via Cradock, join N9 to Aberdeen, along R61 to Beaufort West, along N1 via Laingsburg and Paarl to authorized Cape Town Rank and return.
- 7.1.1.2 Queenstown (Origin), Sterkspruit (Destination) ecbrcchd132(3100HT3100K110046144)From authorized Queenstown Rank, along N6 via Jamestown to Aliwal North, along R58, along R392 via Herschel to authorized Sterkspruit Rank and return.
- 7.1.1.2 Queenstown (Origin), Welkom (Destination) ecbrcchd133(3100HT7100MF10046145)From authorized Queenstown Rank, along N6 via Aliwal North to Bloemfontein, along R30 via Theunissen to authorized Welkom Rank and return.
- 7.1.1.2 Queenstown (Origin), Johannesburg Other (Johannesburg South) (Destination) ecbrcchd134(3100HT12059J10046147)From authorized Queenstown Rank, along N6 via Aliwal North and Smithfield, join the N1 and bypass Bloemfontein, along N1 via Kroonstad and the Kroonval Toll Gate to authorized Johannesburg Rank and return.
- 7.1.1.2 Queenstown (Origin), Johannesburg Other (Johannesburg South) (Destination) ecbrcchd135(3100HT12059J10046148)From authorized Queenstown Rank, along N6 via Aliwal North to Bloemfontein, along R30 via Theunissen and Orkney to Klerksdorp, along N12 via Potchefstroom to authorized Johannesburg Rank and return.
- 7.1.1.2 Queenstown (Origin), Umtata (Destination) ecbrcchd136(3100HT3100LI10046149)From authorized Queenstown Rank, along N6, along R61, join Tsomo Raod via Nqamakwe to Ndabakazi junction, join N2, join Tsomo Raod via Nqamakwe to Ndabakazi junction, join N2 via Butterworth to authorized Umtata Rank and return.
- 7.1.1.3 Queenstown (Origin), Umtata (Destination) ecbrcchd137(3100HT3100LI10046150)From authorized Queenstown Rank, along N6, along R61 via Cofimvaba and Engcobo to authorized Umtata Rank and return.
- 7.1.1.3 Queenstown (Origin), Durban CBD (Durban Metro) (Destination) ecbrcchd138(3100HT2206LS10046151)From authorized Queenstown Rank, along N6, along R61 via Cofimvaba to Umtata, along N2 via Qumbu and Mount Frere, bypassing Kokstad, along R56 via Umzimkulu and Pietermaritzburg, along N3 to authorized Durban Rank and return.

1) AOECCHLB11009 2) M R Makasi 5603125383089

1

4) not available New OL

6)

3) 1929 ZONE 2, EZIBELENI, QUEENSTOWN, 5320 QUEENSTOWN UNCEDO TAXI ASSOCIATION

5) 1 x 15 (Seating)

- 7.1.) Proposed List of Routes
- 7.1.1.) Minibus taxi-type service
- 7.1.1.1. Queenstown (Origin), Queenstown (Destination) ecbrcchd108(3100HT3100HT00046119)From authorized Queenstown Rank, along Victoria Road to Mlungisi and return.
- 7.1.1.2. Queenstown (Origin), Ilinge (Queenstown) (Destination) ecbrcchd109(3100HT320AGM00046120)From authorized Queenstown rank, along N6 to Lessyton, Ezibeleni and Ilinge and return.
- 7.1.1.3. Queenstown (Origin), Thornhill (Tsolwana Rural) (Destination) ecbrcchd110(3100HT3200IJ10046121)From authorized Queenstown Rank, along R61 to Thornhill Rank and return.

- 7.1.1.4. Queenstown (Origin), Whittlesea/Sada (Destination) ecbrcchd111(3100HT3100MO00046122)From authorized Queenstown Rank, along N6, join R67 to authorized Whittlesea Rank and return.
- 7.1.1.5. Queenstown (Origin), Cofimvaba (Destination) ecbrcchd112(3100HT31003910046123)From authorized Queenstown Rank, along N6, join R61 to Cofimvaba Rank and return.
- 7.1.1.6. Queenstown (Origin), Butterworth (Destination) ecbrcchd113(3100HT31002F10046124)From authorized Queenstown Rank, along N6, along R61, join Tsomo Raod via Nqamakwe to Ndabakazi junction, join N2 to authorized Butterworth Rank and return.
- 7.1.1.7. Queenstown (Origin), Tarkastad (Destination) ecbrcchd114(3100HT3100KJ10046125)From authorized Queenstown Rank, along R61 to Tarkastad and return.
- 7.1.1.8. Queenstown (Origin), Cradock (Destination) ecbrcchd115(3100HT31003H10046126)From authorized Queenstown Rank, along R61 via Tarkastad to Cradock and return.
- 7.1.1.9. Queenstown (Origin), King Williams Town (Destination) ecbrcchd116(3100HT31009P10046127)From authorized Queenstown Rank, along N6 to Stutterheim, join R346 to authorized King Williams Town Rank and return.
- 7.1.1.1 Queenstown (Origin), Mdantsane (East London) (Destination) ecbrcchd117(3100HT3204IW10046128)From authorized Queenstown Rank, along N6 to Stutterheim, join R346 to King Williams Town, along N2 to authorized Mdantsane Rank and return.
- 7.1.1.1 Queenstown (Origin), East London (Destination) ecbrcchd118(3100HT31004U10046129)From authorized Queenstown Rank, along N6 via Stutterheim, join Northeast Expressway, along Fitzpatrick Road to authorized East London Rank and return
- 7.1.1.1 Queenstown (Origin), Lady Frere (Destination) ecbrcchd119(3100HT3100BC10046130)From authorized Queenstown Rank, along N6, join R396 to authorized Lady Frere Rank and return.
- 7.1.1.1 Queenstown (Origin), Dordrecht (Destination) ecbrcchd120(3100HT31004H10046131)From authorized Queenstown Rank, along R392 to authorized Dordrecht Rank and return.
- 7.1.1.1 Queenstown (Origin), Sterkstroom (Destination) ecbrcchd121(3100HT3100K210046132)From authorized Queenstown Rank, along N6, join R56 to authorized Sterkstroom Rank and return.
- 7.1.1.1 Queenstown (Origin), Steynsburg (Destination) ecbrcchd122(3100HT3100K310046133)From authorized Queenstown Rank, along N6, join R56 via Molteno to authorized Steynsburg Rank and return.
- 7.1.1.1 Queenstown (Origin), Burgersdorp (Destination) ecbrcchd123(3100HT31002C10046134)From authorized Queenstown Rank, along N6, join R56 to Molteno, along R397 to authorized Burgersdorp Rank and return.
- 7.1.1.1 Queenstown (Origin), Port Elizabeth (Destination) ecbrcchd124(3100HT3100NP10046135)From authorized Queenstown Rank, along N6 to R61, along R61 to R67, along R67 via Whittlesea, join N2 via Grahamstown to authorized Port Elizabeth Rank and return.
- 7.1.1.1 Queenstown (Origin), George (Destination) ecbrcchd125(3100HT41006410046136)From authorized Queenstown Rank, along N6 to R61, along R61 to R67, along R67 via Whittlesea, join N2 via Grahamstown, Port Elizabeth and Knysna to authorized George Rank and return.
- 7.1.1.1 Queenstown (Origin), George (Destination) ecbrcchd126(3100HT41006410046137)From authorized Queenstown Rank, along N6, along R61 via Cradock, join N9, along N9 via Graaff Reinet and Uniondale, join N12, along N12 to authorized George Rank and return.
- 7.1.1.2 Queenstown (Origin), Mosselbay (Destination) ecbrcchd127(3100HT4100EE10046139)From authorized Queenstown Rank, along N6 to R61, along R61 to R67, along R67 via Whittlesea, join N2 via Grahamstown, Port Elizabeth and George to authorized Mosselbay Rank and return.
- 7.1.1.2 Queenstown (Origin), Mosselbay (Destination) ecbrcchd128(3100HT4100EE10046140)From authorized Queenstown Rank, along N6, along R61 via Cradock, join N9, along N9 via Graaff Reinet and Uniondale, join N12, along N12 to George, along N2 to authorized Mosselbay Rank and return.
- 7.1.1.2 Queenstown (Origin), Cape Town CBD (City of Cape Town) (Destination) ecbrcchd129(3100HT4209SS10046141)From authorized Queenstown Rank, along N6, join R61, join R67 via Whittlesea, join N2 via Grahamstown and Somerset West to authorized Cape Town Rank and return.
- 7.1.1.2 Queenstown (Origin), Cape Town CBD (City of Cape Town) (Destination) ecbrcchd130(3100HT4209SS10046142)From authorized Queenstown Rank, along N6, join R61 via Cradock, join N9 via Graaff-Reinet and Uniondale, join N12 to Geoge, along N2 via Mossel Bay and Somerset West to authorized Cape Town Rank and return.

- 7.1.1.2 Queenstown (Origin), Cape Town CBD (City of Cape Town) (Destination) ecbrcchd131(3100HT4209SS10046143)From authorized Queenstown Rank, along N6, join R61 via Cradock, join N9 to Aberdeen, along R61 to Beaufort West, along N1 via Laingsburg and Paarl to authorized Cape Town Rank and return.
- 7.1.1.2 Queenstown (Origin), Sterkspruit (Destination) ecbrcchd132(3100HT3100K110046144)From authorized Queenstown Rank, along N6 via Jamestown to Aliwal North, along R58, along R392 via Herschel to authorized Sterkspruit Rank and return.
- 7.1.1.2 Queenstown (Origin), Welkom (Destination) ecbrcchd133(3100HT7100MF10046145)From authorized Queenstown Rank, along N6 via Aliwal North to Bloemfontein, along R30 via Theunissen to authorized Welkom Rank and return.
- 7.1.1.2 Queenstown (Origin), Johannesburg Other (Johannesburg South) (Destination) ecbrcchd134(3100HT12059J10046147)From authorized Queenstown Rank, along N6 via Aliwal North and Smithfield, join the N1 and bypass Bloemfontein, along N1 via Kroonstad and the Kroonval Toll Gate to authorized Johannesburg Rank and return.
- 7.1.1.2 Queenstown (Origin), Johannesburg Other (Johannesburg South) (Destination) ecbrcchd135(3100HT12059J10046148)From authorized Queenstown Rank, along N6 via Aliwal North to Bloemfontein, along R30 via Theunissen and Orkney to Klerksdorp, along N12 via Potchefstroom to authorized Johannesburg Rank and return.
- 7.1.1.2 Queenstown (Origin), Umtata (Destination) ecbrcchd136(3100HT3100LI10046149)From authorized Queenstown Rank, along N6, along R61, join Tsomo Raod via Nqamakwe to Ndabakazi junction, join N2, join Tsomo Raod via Nqamakwe to Ndabakazi junction, join N2 via Butterworth to authorized Umtata Rank and return.
- 7.1.1.3 Queenstown (Origin), Umtata (Destination) ecbrcchd137(3100HT3100LI10046150)From authorized Queenstown Rank, along N6, along R61 via Cofimvaba and Engcobo to authorized Umtata Rank and return.
- 7.1.1.3 Queenstown (Origin), Durban CBD (Durban Metro) (Destination) ecbrcchd138(3100HT2206LS10046151)From authorized Queenstown Rank, along N6, along R61 via Cofimvaba to Umtata, along N2 via Qumbu and Mount Frere, bypassing Kokstad, along R56 via Umzimkulu and Pietermaritzburg, along N3 to authorized Durban Rank and return.

1) AOECCHLB11055 2) SP MFENGU 6202275857080

3) P.O BOX 506, COFIMVABA, COFIMVABA, 5380 COFIMVABA TAXI ASSOCIATION

4) not available New OL

5) 1 x 15 (Seating)

1) Hot available

- 7.1.) Proposed List of Routes
- 7.1.1.) Minibus taxi-type service
- 7.1.1.1. Cofimvaba (Origin), Cape Town CBD (City of Cape Town) (Destination) ecbrcud116(3100394209SS10047001)Taxi passengers and their personal effects from Cofimvaba taxi rank join R61 and N6 to Queenstown, Tarkastad, Cradock, Graafreinet join N9 to Arbdeen, Beaufort West, Langeen, Lainsburg, Tourism, Deperence, Worcester, Paarl, Khayelitsha, Langa, Gugulethu, Nyanga, Capetown and return the same route
- 7.1.1.2. Cofimvaba (Origin), Durban Metro (Destination) ecbrcud117(31003921004R10047002)From Cofimvaba taxi rank join R61 to Ngcobo, Umthatha, join N2 via Tsolo to Qumbu, Mt Frere, Mt'Ayliff, Kokstad, Umzimkhulu join R56 to Durban.
- 7.1.1.3. Cofimvaba (Origin), Pretoria (Destination) ecbrcud118(3100391100HM10047005)From Cofimvaba taxi rank join R61 and N6 to Queenstown, Jamestown Aliwal North, Rouxville, Smithfield, Reedersburg, Bloemfontein, Welkom, Orkney, Klerksdorp, Rustenburg, join N1 to Johannesburg, Kroonstad, Parys, Vereeniging, Sasol, Pretoria and retun.
- 7.1.1.4. Cofimvaba (Origin), East London (Destination) ecbrcud119(31003931004U10047006)From Cofimvaba taxi rank join R61 and T36 to Tsomo, Ngqamakwe, Ndabakazi, join N2 to Kei River to East London and return.
- 7.1.1.5. Cofimvaba (Origin), Butterworth (Destination) ecbrcud120(31003931002F10047007)From Cofimvaba taxi rank join R61 and T36 to Tsomo, NNdabakazi to Butterworth and return.
- 7.1.1.6. Cofimvaba (Origin), King Williams Town (Destination) ecbrcud121(31003931009P10047008)From Cofimvaba taxi rank join R61 and N6 to Cathcart, Stutterheim to King William's town and return
- 7.1.1.7. Cofimvaba (Origin), Port Elizabeth (Destination) ecbrcud122(3100393100NP10047009)From Cofimvaba taxi rank join T61 and N6 to Cathcart, Seymour, Fort Beafort, Grahamstown join N2 to Port Elizabeth and return on the same route with passengers.

- 1) AOECCHLB11055 2) L.T. MDINGI 5910110146086
- 4) not available New OL

6)

- 3) P.O. BOX 4, ENGCOBO, ENGCOBO, 5050 United Engcobo Taxi Association
- 5) 1 x 15 (Seating)

Gazette Number: CHRIS HANI (20 Oct 2015)

- 7.1.) Proposed List of Routes
- 7.1.1.) Minibus taxi-type service
- 7.1.1.1. Engcobo (Origin), Kokstad (Destination) ecbrcchd238(31005D21009Z10047010)Passengers and their personal effects from Ngcobo join R61 to Umthatha join N2 to Tsolo, Qumbu, Mt'Frere, Mt' Ayliff, Kokstad, Mgababa and return
- 7.1.1.2. Engcobo (Origin), Paarl (Destination) ecbrcchd239(31005D4100GH10047011)From Ngcobo taxi rank join R61 to Tsomo, Cofimvaba, Queenstown, Tarkatad, Cradock, Graafreinet, Arbedeen, Beaufort West, Lynsburg, Toiseriver, Wocester, Paarl and return
- 7.1.1.3. Engcobo (Origin), Cape Town CBD (City of Cape Town) (Destination) ecbrcchd240(31005D4209SS10047012)From Ngcobo taxi rank join R61 to Umthatha via Mqanduli, join N2 to Idutywa, Butterworth, East London, King Williams'town, Grahamstown, Port Elizabeth, Cape Town and return.
- 7.1.1.4. Engcobo (Origin), Bizana (Destination) ecbrcchd241(31005D31001F10047013)From Ngcobo taxi rank join R61 to Umthatha Lebode, Nggeleni, Port St Johns, Flagstaff, Bizana and return
- 7.1.1.5. Engcobo (Origin), Pretoria (Destination) ecbrcchd242(31005D1100HM10047014)From Ngcobo taxi rank join N1 to Bloemfontein, Germiston, Johannesburg, Pretoria and return.
- 7.1.1.6. Engcobo (Origin), Pietermaritzburg (PMB/Msunduzi) (Destination) ecbrcchd243(31005D22068T10047015)From Ngcobo taxi rank join R61 to Umthatha join N2 to Umzimkhulu join R56 to Matatiele, Mt'Fletcher, Ixhopo, Richmond, Pietermaritzburg and return
- 7.1.1.7. Engcobo (Origin), Welkom (Via Point 1), Rustenburg (Via Point 2), Klerksdorp (Destination) ecbrcchd244(31005D61009S10047016)From Ngcobo taxi rank join R30 to Welkom, Rusternburg, Klerksdorp and return on the same route
- 7.1.1.8. Engcobo (Origin), Durban Taxi Rank (Destination) ecbrcchd2440(31005D20018410200557)From Engcobo Taxi Rang towards Mganduli via Idutywa, Port St Johns, Lusikisiki, Flagstaff, Bizana, Port Edward or via Bulwa, Underberg, Bethlehem, Villiers, Standerton or towards Umtata via Tsolo Qumbu, Mount Frere, Mount Ayliff, Kokstad, Umzimkulu, Ixopo, Pietermaritzburg or via Portshepston to Durban and return either way.
- 7.1.1.9. Engcobo (Origin), Cape Town Taxi Rank(Cape Town) (Destination) ecbrcchd2441(31005D4000WB10200558)From Engcobo Taxi Rank via Tsomo, Cofimvaba, Queenstown, take R61 via Tarkastad, Cradock join Graaff-Reinet, Aberdeen, Bloemfontein, Leeu-Gamka, Laingsburg, Toiseriver, Worcester, Paarl take N6 via Cathcart, Stutterheim, King William's Town, East London, Port Alfred, Alexandria, or join R67 via Whittlesea, Fort Beaufort, Grahamstown, join N2 via Port Elizabeth, Humansdorp, Plettenberg bay, Knysna, Wilderness, George, Mosselbay, Riversdale, Heideberg, Swellendam via Montagu or join R72 via Durbanville, Bellville, Milnerton, Kraaifontein, Kuilsriver, Stellenbosch join N2 via Caledon, Campsbay, Grabouw, Somerset west, Strand or join R397 via Molteno, Burgersdorp, Bethuli, Steynsberg, Middleburg or join N9 via Willowmore, Uniondale join N12 via Oudtshoorn, join R62 via Ladysmith, via Ceres, Wellington, Boland area, Khayelitsha, Nyanga, Phillipi, Langa to Cape Town and return either way.
- 7.1.1.1 Engcobo (Origin), JOHANNESBURG PARK CITY MAIN TAXI RANK (Destination) ecbrcchd2442(31005D1001S010200559)From Engcobo via Elliot, Barkly East, Lady Grey, Sterkspruit, Zastron, Wepener, Hobhouse, Tweespruit, Verkeerdevlei, join N1 via Lady Brand, Clocolan, Wellington, Senekal, Heilbron, Sasolburg, Vereeniging, Natalspruit, Germiston, Voslorus, Daveyton, Witbank or via Indwe, Dordrecht, Jamestown, Aliwal North, Rouxville, Smithfield, Redersburg, Bloemfontein, join N1 via Wynburg, Ventersburg, Kroonstad, Pretoria, Polokwane, or via Brandfort, Theunissen, Welkom, Virginia, Orkney, Klerksdorp, Ventersdorp, Rustenburg, Northern, Thabazimbi, Liphalele, or via Parys, Fochville Carletonville to Johannesburg and return either way

1) AOECCHLB110592) S MRWEBI 8306085263088

4) not available

6)

New OL

3) P.O. BOX 125, LADY FRERE, LADY FRERE, 5410 Lady Frere Taxi Association

5) 1 x 15 (Seating)

- 7.1.) Proposed List of Routes
- 7.1.1.) Minibus taxi-type service
- 7.1.1.1. Lady Frere AA (Lady Frere) (Origin), Lady Frere Taxi Rank (Destination) ecbrcchd0652(3201IO30014K00199035)From Percy, Trust, Hala No. 1 Hala No. 2 or join Secondary Road towards Indwe or unmarked gravel road via Maqashu, Ezingqolweni, Lower Ndonga, Seplan, Lubisi, Askeaton, or from Ngcuka, Ngqoko, Bengu, Lanti, Mbinzana, Luqolo,

Rwantsana, Tshatshu, Nkolonga, Sikhwanqeni, Nqiningana, Bolotwa, Mpotulo, Xonxa, Kundulu, Gqebenya, Matyantya, Macibini, Mckaysnek, Dubeni, Mtsheko, or from Cacadu, Mount Arthur, Makapusi, Jojweni, Vaalbank, Zingquthu, Swartwater, Qoqodala, Tsembeyi, Buffeldorrens, Mgqukhwebe, Bankies, Mhlanga, Macubeni, Guba, Maqubela, Greyspan, Cumakala, Ngqanda to Lady Frere and return either way.

- 7.1.1.2. Lady Frere Taxi Rank (Origin), Cape Town Taxi Rank(Cape Town) (Destination) ecbrcchd0651(30014K4000WB10199034)From Lady Frere Taxi Rank join R396 via Queenstown, join R61 via Tarkastad, Cradock, join N9 via GraafF-Reinet, Aberdeen, or join N6 via Cartcath, Stuttereim, King William's Town, Bisho, East London, join R72 via Port Alfred, Alexandria, or join R61 via Beafort West, join N1 via Lainsburg, Worcester, Wellington, Paarl, Durbanville, Bellville, Milnerton, Kraaifontein, Kuilsriver, Stellenbosch, or join R67 via Whittlesea, Fort Beaufort, Grahamstown, join N2 via Port Elizabeth, Humansdorp, Plettenberg Bay, Knysna, Wilderness, George, Mosselbay, Riversdale, Heidelberg, Swellendam, join R60 via Montagu, or join R318 via Ashton, Villiersdorp, join N2 via Caledon, Cansbaai, Hermanus, Grabouw, Somerset West, Strand, or join R397 via Molteno, Burgersdorp, Bethulie, join R56 via Stynsburg, Middelburg, Hanover, De Aar, Britstown, Upington, Springbok, Malmersbury, Houtbay, Simonstown, or join N9 via Arbedeen, Willowmore, Uniondale, join N12 via Oudshoorn, join R62 via Ladysmith or via Ceres, Wellington, Boland Areas, Khayelitsha, Nyanga, Phillipi, Langa to Cape Town and return either way.
- 7.1.1.3. Lady Frere (Origin), Musina Rural (Destination) ecbrcchd0650(3100BC5100EP10199027)From Lady Frere Taxi Rank join R396 via Queenstown, join N6 via Jamestown, Aliwal North, Rouxville, Smithfield, Reddersburg, Bloemfontein, or join N8 via Kimberley, join N1 via Ventersburg, Kroonstad, or join R26 via Zastron, Wepener, join R702 vis Dewetsdorp, or join R26 via Hobhouse, Tweespruit, join R707 via Senekal, Petrustein, Helbron, Vereeniging, Meyerton, Alberton, Germiston, Boksburg, Benoni, Brakpan, Springs, Kempton Park, Tembisa, Sandton, Randburg, Krugersdorp, Randfontein, Johannesburg, Soweto, Westonaria, Carletonville, Rustenburg, or join R30 via Virginia, Welkom, Odendaalrus, Bothaville, Orkney, Stilfontein, Kleksdorp, Potchestroom, Sasolburg, Sebokeng, Vandebilpark, Lichtenburg, Swartruggens, Pretoria, or join R26 via Hobhouse, Lady Brand, Ficksburg, Fourisburg, Bethlehem, Harrismith, Vrede, Standerton, Ermelo, join N17 via Bethal, Secunda, Middelburg, join N4 via Komatipoort, or join R392 via Dordrecht, Indwe, Cala, join R56 via Elliot, Ugie, Maclear, Mount Fletcher, Matatiele, Kokstad, or join R61 via Cofimvaba, Engcobo, or join R409 via Tsomo, join N2 via Butterworth, Idutywa, Umtata, Tsolo, Qumbu, Kokstad, join R56 via Umzimkulu, Harding, Port Shepstone, Richmond, Durban, Richards Bay, Howick, Escourt, Ladysmith, or via Marikana, Britz, Garankuwa, Mabopane, Themba, Warmbath, Madimolle, Polokwane, Mokopane to Musina and return either way
- 7.1.1.4. Lady Frere (Origin), Durban Metro (Destination) ecbrcchd065(3100BC21004R10046043)From authorized Lady Frere Rank, along unmarked gravel road, along R61 via Cofimvaba to Umtata, along N2 via Port Shepstone to authorized Durban Rank and return.
- 7.1.1.5. Lady Frere (Origin), Johannesburg Other (Johannesburg South) (Destination) ecbrcchd064(3100BC12059J10046042)From authorized Lady Frere Rank, along R396 to Elliot, along R58 via Barkley East to Aliwal North, along N6 to Bloemfontein, along R30 via Theunissen and Orkney to Klerksdorp, along N12 via Potchefstroom to authorized Johannesburg Rank and return.
- 7.1.1.6. Lady Frere (Origin), Johannesburg Other (Johannesburg South) (Destination) ecbrcchd063(3100BC12059J10046041)From authorized Lady Frere Rank, along R396 to Elliot, along R58 via Barkley East to Aliwal North, along N6, join N1 bypassing Bloemfontein via Kroonstad and Vanderbijlpark to authorized Johannesburg Rank and return.
- 7.1.1.7. Lady Frere (Origin), Welkom (Destination) ecbrcchd062(3100BC7100MF10046040)From authorized Lady Frere Rank, along R396 to Elliot, along R58 via Barkley East to Aliwal North, along N6 to Bloemfontein, along R30 via Theunissen to authorized Welkom Rank and return.
- 7.1.1.8. Lady Frere (Origin), Cape Town CBD (City of Cape Town) (Destination) ecbrcchd061(3100BC4209SS10046039)From authorized Lady Frere Rank, along R396 to Queenstown, along R61 via Cradock, join N9 to Aberdeen, along R61 to Beaufort West, along N1 via Laingsburg and Paarl to authorized Cape Town Rank and return.
- 7.1.1.9. Lady Frere (Origin), Cape Town CBD (City of Cape Town) (Destination) ecbrcchd060(3100BC4209SS10046038)From authorized Lady Frere Rank, along R396 to Queenstown, along N6 via Stutterheim, join R346 to King Williams Town, along N2 via Port Elizabeth, Mosselbay and Somerset West to authorized Cape Town Rank and return.
- 7.1.1.1 Lady Frere (Origin), Paarl (Destination) ecbrcchd059(3100BC4100GH10046037)From authorized Lady Frere Rank, along R396 to Queenstown, along R61 via Cradock, join N9 to Aberdeen, along R61 to Beaufort West, along N1 via Laingsburg to authorized Paarl Rank and return.
- 7.1.1.1 Lady Frere (Origin), Mosselbay (Destination) ecbrcchd058(3100BC4100EE10046036)From authorized Lady Frere Rank, along R396 to Queenstown, along N6 via Stutterheim, join R346 to King Williams Town, along N2 via Port Elizabeth and George to authorized Mosselbay Rank and return.
- 7.1.1.1 Lady Frere (Origin), George (Destination) ecbrcchd057(3100BC41006410046035)From authorized Lady Frere Rank, along R396 to Queenstown, along N6 via Stutterheim, join R346 to King Williams Town, along N2 via Grahamstown, Port Elizabeth and Knysna to authorized George Rank and return.

- 7.1.1.1 Lady Frere (Origin), Port Elizabeth (Destination) ecbrcchd056(3100BC3100NP10046034)From authorized Lady Frere Rank, along R396 to Queenstown, along N6 via Stutterheim, join R346 to King Williams Town, along N2 via Grahamstown to authorized Port Elizabeth Rank and return.
- 7.1.1.1 Lady Frere (Origin), Sterkspruit (Destination) ecbrcchd055(3100BC3100K110046033)From authorized Lady Frere Rank, along R396 to Elliot, along R58 via Barkly East, join R392 to authorized Sterkspruit Rank and return.
- 7.1.1.1 Lady Frere (Origin), Umtata (Destination) ecbrcchd054(3100BC3100LI10046032)From authorized Lady Frere Rank, along R396, join unmarked gravel road to R61 via Cofimvaba to authorized Umtata Rank and return.
- 7.1.1.1 Lady Frere (Origin), Cala (Destination) ecbrcchd053(3100BC31002G10046031)From authorized Lady Frere Rank, along R396 to Cala Rank and return.
- 7.1.1.1 Lady Frere (Origin), East London (Destination) ecbrcchd052(3100BC31004U10046030)From authorized Lady Frere Rank, along R396 to Queenstown, along N6, join Northeast Expressway to authorized East London Rank and return.
- 7.1.1.1 Lady Frere (Origin), King Williams Town (Destination) ecbrcchd051(3100BC31009P10046029)From authorized Lady Frere Rank, along R396 to Queenstown, along N6 to Stutterheim, along R346 to authorized King Williams Town Rank and return.
- 7.1.1.1 Lady Frere (Origin), Queenstown (Destination) ecbrcchd050(3100BC3100HT10046028)From authorized Lady Frere Rank, along R396 to authorized Queenstown Rank and return.
- 7.1.1.2 Lady Frere (Origin), Cofimvaba (Destination) ecbrcchd049(3100BC31003910046027)From authorized Lady Frere Rank, along R396, join unmarked gravel road, join R61 to Cofimvaba Rank and return.
- 7.1.1.2 Lady Frere (Origin), Indwe (Destination) ecbrcchd048(3100BC31008I00046026)From authorized Lady Frere Rank, along R396, join secondary road to Indwe Rank and return.
- 7.1.1.2 Lady Frere (Origin), Bolotwa (Destination) ecbrcchd047(3100BC3100NY10046025)From authorized Lady Frere Rank, along R396, join unmarked gravel road to Bolotwa and return.
- 7.1.1.2 Lady Frere (Origin), Askeaton (Emalahleni Rural) (Destination) ecbrcchd046(3100BC320AGP00046024)From authorized Lady Frere Rank, along R396 to Mkapusi, Driver's Drift and Askeaton and return.

1) AOECCHLB11075 2) V Zicina 6609220953089

U

4) not available New OL

6)

3) P.O Box 506, Cofimvaba, Cofimvaba, 5380 COFIMVABA TAXI ASSOCIATION

5) 1 x 15 (Seating)

- 7.1.) Proposed List of Routes
- 7.1.1.) Minibus taxi-type service
- 7.1.1.1. Cofimvaba (Origin), Cape Town CBD (City of Cape Town) (Destination) ecbrcud116(3100394209SS10047001)Taxi passengers and their personal effects from Cofimvaba taxi rank join R61 and N6 to Queenstown, Tarkastad, Cradock, Graafreinet join N9 to Arbdeen, Beaufort West, Langeen, Lainsburg, Tourism, Deperence, Worcester, Paarl, Khayelitsha, Langa, Gugulethu, Nyanga, Capetown and return the same route
- 7.1.1.2. Cofimvaba (Origin), Durban Metro (Destination) ecbrcud117(31003921004R10047002)From Cofimvaba taxi rank join R61 to Ngcobo, Umthatha, join N2 via Tsolo to Qumbu, Mt Frere, Mt'Ayliff, Kokstad, Umzimkhulu join R56 to Durban.
- 7.1.1.3. Cofimvaba (Origin), Pretoria (Destination) ecbrcud118(3100391100HM10047005)From Cofimvaba taxi rank join R61 and N6 to Queenstown, Jamestown Aliwal North, Rouxville, Smithfield, Reedersburg, Bloemfontein, Welkom, Orkney, Klerksdorp, Rustenburg, join N1 to Johannesburg, Kroonstad, Parys, Vereeniging, Sasol, Pretoria and retun.
- 7.1.1.4. Cofimvaba (Origin), East London (Destination) ecbrcud119(31003931004U10047006)From Cofimvaba taxi rank join R61 and T36 to Tsomo, Ngqamakwe, Ndabakazi, join N2 to Kei River to East London and return.
- 7.1.1.5. Cofimvaba (Origin), Butterworth (Destination) ecbrcud120(31003931002F10047007)From Cofimvaba taxi rank join R61 and T36 to Tsomo, NNdabakazi to Butterworth and return.
- 7.1.1.6. Cofimvaba (Origin), King Williams Town (Destination) ecbrcud121(31003931009P10047008)From Cofimvaba taxi rank join R61 and N6 to Cathcart, Stutterheim to King William's town and return
- 7.1.1.7. Cofimvaba (Origin), Port Elizabeth (Destination) ecbrcud122(3100393100NP10047009)From Cofimvaba taxi rank join T61 and N6 to Cathcart, Seymour, Fort Beafort, Grahamstown join N2 to Port Elizabeth and return on the same route with passengers.

- 1) AOECCHLB11079 2) FEZEKA, VIRGINIA SIBOZO 4 5012050837087
- 4) not available New OL

- 3) BOX 98 KWATSHATSHU A/A, LADY FRERE, LADY FRERE, 5410 Lady Frere Taxi Association
- 5) 1 x 21 (Seating)

Gazette Number: CHRIS HANI (20 Oct 2015)

7.1.) Proposed List of Routes

6)

- 7.1.1.) Minibus taxi-type service
- 7.1.1.1. Lady Frere (Origin), Cala (Destination) ecbrcchd053(3100BC31002G10046031)From authorized Lady Frere Rank, along R396 to Cala Rank and return.
- 7.1.1.2. Lady Frere (Origin), Umtata (Destination) ecbrcchd054(3100BC3100LI10046032)From authorized Lady Frere Rank, along R396, join unmarked gravel road to R61 via Cofimvaba to authorized Umtata Rank and return.
- 7.1.1.3. Lady Frere (Origin), Sterkspruit (Destination) ecbrcchd055(3100BC3100K110046033)From authorized Lady Frere Rank, along R396 to Elliot, along R58 via Barkly East, join R392 to authorized Sterkspruit Rank and return.
- 7.1.1.4. Lady Frere (Origin), Port Elizabeth (Destination) ecbrcchd056(3100BC3100NP10046034)From authorized Lady Frere Rank, along R396 to Queenstown, along N6 via Stutterheim, join R346 to King Williams Town, along N2 via Grahamstown to authorized Port Elizabeth Rank and return.
- 7.1.1.5. Lady Frere (Origin), George (Destination) ecbrcchd057(3100BC41006410046035)From authorized Lady Frere Rank, along R396 to Queenstown, along N6 via Stutterheim, join R346 to King Williams Town, along N2 via Grahamstown, Port Elizabeth and Knysna to authorized George Rank and return.
- 7.1.1.6. Lady Frere (Origin), Mosselbay (Destination) ecbrcchd058(3100BC4100EE10046036)From authorized Lady Frere Rank, along R396 to Queenstown, along N6 via Stutterheim, join R346 to King Williams Town, along N2 via Port Elizabeth and George to authorized Mosselbay Rank and return.
- 7.1.1.7. Lady Frere (Origin), Paarl (Destination) ecbrcchd059(3100BC4100GH10046037)From authorized Lady Frere Rank, along R396 to Queenstown, along N6, along R61 via Cradock, join N9 to Aberdeen, along R61 to Beaufort West, along N1 via Laingsburg to authorized Paarl Rank and return.
- 7.1.1.8. Lady Frere (Origin), Cape Town CBD (City of Cape Town) (Destination) ecbrcchd060(3100BC4209SS10046038)From authorized Lady Frere Rank, along R396 to Queenstown, along N6 via Stutterheim, join R346 to King Williams Town, along N2 via Port Elizabeth, Mosselbay and Somerset West to authorized Cape Town Rank and return.
- 7.1.1.9. Lady Frere (Origin), Cape Town CBD (City of Cape Town) (Destination) ecbrcchd061(3100BC4209SS10046039)From authorized Lady Frere Rank, along R396 to Queenstown, along R61 via Cradock, join N9 to Aberdeen, along R61 to Beaufort West, along N1 via Laingsburg and Paarl to authorized Cape Town Rank and return.
- 7.1.1.1 Lady Frere (Origin), Welkom (Destination) ecbrcchd062(3100BC7100MF10046040)From authorized Lady Frere Rank, along R396 to Elliot, along R58 via Barkley East to Aliwal North, along N6 to Bloemfontein, along R30 via Theunissen to authorized Welkom Rank and return.
- 7.1.1.1 Lady Frere (Origin), Johannesburg Other (Johannesburg South) (Destination) ecbrcchd063(3100BC12059J10046041)From authorized Lady Frere Rank, along R396 to Elliot, along R58 via Barkley East to Aliwal North, along N6, join N1 bypassing Bloemfontein via Kroonstad and Vanderbijlpark to authorized Johannesburg Rank and return.
- 7.1.1.1 Lady Frere (Origin), Johannesburg Other (Johannesburg South) (Destination) ecbrcchd064(3100BC12059J10046042)From authorized Lady Frere Rank, along R396 to Elliot, along R58 via Barkley East to Aliwal North, along N6 to Bloemfontein, along R30 via Theunissen and Orkney to Klerksdorp, along N12 via Potchefstroom to authorized Johannesburg Rank and return.
- 7.1.1.1 Lady Frere (Origin), Durban Metro (Destination) ecbrcchd065(3100BC21004R10046043)From authorized Lady Frere Rank, along unmarked gravel road, along R61 via Cofimvaba to Umtata, along N2 via Port Shepstone to authorized Durban Rank and return.
- 7.1.1.1 Lady Frere (Origin), East London (Destination) ecbrcchd052(3100BC31004U10046030)From authorized Lady Frere Rank, along R396 to Queenstown, along N6, join Northeast Expressway to authorized East London Rank and return.
- 7.1.1.1 Lady Frere (Origin), King Williams Town (Destination) ecbrcchd051(3100BC31009P10046029)From authorized Lady Frere Rank, along R396 to Queenstown, along N6 to Stutterheim, along R346 to authorized King Williams Town Rank and return.
- 7.1.1.1 Lady Frere (Origin), Queenstown (Destination) ecbrcchd050(3100BC3100HT10046028)From authorized Lady Frere

Rank, along R396 to authorized Queenstown Rank and return.

- 7.1.1.1 Lady Frere (Origin), Cofimvaba (Destination) ecbrcchd049(3100BC31003910046027)From authorized Lady Frere Rank, along R396, join unmarked gravel road, join R61 to Cofimvaba Rank and return.
- 7.1.1.1 Lady Frere (Origin), Indwe (Destination) ecbrcchd048(3100BC31008I00046026)From authorized Lady Frere Rank, along R396, join secondary road to Indwe Rank and return.
- 7.1.1.1 Lady Frere (Origin), Bolotwa (Destination) ecbrcchd047(3100BC3100NY10046025)From authorized Lady Frere Rank. along R396, join unmarked gravel road to Bolotwa and return.
- 7.1.1.2 Lady Frere (Origin), Askeaton (Emalahleni Rural) (Destination) ecbrcchd046(3100BC320AGP00046024)From authorized Lady Frere Rank, along R396 to Mkapusi, Driver's Drift and Askeaton and return.
- 7.1.1.2 Lady Frere AA (Lady Frere) (Origin), Lady Frere Taxi Rank (Destination) ecbrcchd0652(3201IO30014K00199035)From Percy, Trust, Hala No. 1 Hala No. 2 or join Secondary Road towards Indwe or unmarked gravel road via Maqashu, Ezingqolweni, Lower Ndonga, Seplan, Lubisi, Askeaton, or from Ngcuka, Ngqoko, Bengu, Lanti, Mbinzana, Luqolo, Rwantsana, Tshatshu, Nkolonga, Sikhwanqeni, Nqiningana, Bolotwa, Mpotulo, Xonxa, Kundulu, Gqebenya, Matyantya, Macibini, Mckaysnek, Dubeni, Mtsheko, or from Cacadu, Mount Arthur, Makapusi, Jojweni, Vaalbank, Zingquthu, Swartwater, Qoqodala, Tsembeyi, Buffeldorrens, Mgqukhwebe, Bankies, Mhlanga, Macubeni, Guba, Maqubela, Greyspan, Cumakala, Ngganda to Lady Frere and return either way.
- 7.1.1.2 Lady Frere Taxi Rank (Origin), Cape Town Taxi Rank (Cape Town) (Destination) ecbrcchd0651(30014K4000WB10199034)From Lady Frere Taxi Rank join R396 via Queenstown, join R61 via Tarkastad, Cradock, join N9 via GraafF-Reinet, Aberdeen, or join N6 via Cartcath, Stuttereim, King William's Town, Bisho, East London, join R72 via Port Alfred, Alexandria, or join R61 via Beafort West, join N1 via Lainsburg, Worcester, Wellington, Paarl, Durbanville, Bellville, Milnerton, Kraaifontein, Kuilsriver, Stellenbosch, or join R67 via Whittlesea, Fort Beaufort, Grahamstown, join N2 via Port Elizabeth, Humansdorp, Plettenberg Bay, Knysna, Wilderness, George, Mosselbay, Riversdale, Heidelberg, Swellendam, join R60 via Montagu, or join R318 via Ashton, Villiersdorp, join N2 via Caledon, Cansbaai, Hermanus, Grabouw, Somerset West, Strand, or join R397 via Molteno, Burgersdorp, Bethulie, join R56 via Stynsburg, Middelburg, Hanover, De Aar, Britstown, Upington, Springbok, Malmersbury, Houtbay, Simonstown, or join N9 via Arbedeen, Willowmore, Uniondale, join N12 via Oudshoorn, join R62 via Ladysmith or via Ceres, Wellington, Boland Areas, Khayelitsha, Nyanga, Phillipi, Langa to Cape Town and return either way.
- 7.1.1.2 Lady Frere (Origin), Musina Rural (Destination) ecbrcchd0650(3100BC5100EP10199027)From Lady Frere Taxi Rank join R396 via Queenstown, join N6 via Jamestown, Aliwal North, Rouxville, Smithfield, Reddersburg, Bloemfontein, or join N8 via Kimberley, join N1 via Ventersburg, Kroonstad, or join R26 via Zastron, Wepener, join R702 vis Dewetsdorp, or join R26 via Hobhouse, Tweespruit, join R707 via Senekal, Petrustein, Helbron, Vereeniging, Meyerton, Alberton, Germiston, Boksburg, Benoni, Brakpan, Springs, Kempton Park, Tembisa, Sandton, Randburg, Krugersdorp, Randfontein, Johannesburg, Soweto, Westonaria, Carletonville, Rustenburg, or join R30 via Virginia, Welkom, Odendaalrus, Bothaville, Orkney, Stilfontein, Kleksdorp, Potchestroom, Sasolburg, Sebokeng, Vandebilpark, Lichtenburg, Swartruggens, Pretoria, or join R26 via Hobhouse, Lady Brand, Ficksburg, Fourisburg, Bethlehem, Harrismith, Vrede, Standerton, Ermelo, join N17 via Bethal, Secunda, Middelburg, join N4 via Komatipoort, or join R392 via Dordrecht, Indwe, Cala, join R56 via Elliot, Ugie, Maclear, Mount Fletcher, Matatiele, Kokstad, or join R61 via Cofimvaba, Engcobo, or join R409 via Tsomo, join N2 via Butterworth, Idutywa, Umtata, Tsolo, Qumbu, Kokstad, join R56 via Umzimkulu, Harding, Port Shepstone, Richmond, Durban, Richards Bay, Howick, Escourt, Ladysmith, or via Marikana, Britz, Garankuwa, Mabopane, Themba, Warmbath, Madimolle, Polokwane, Mokopane to Musina and return either way

1) AOECCHLB11079 2) M MPEFU 5205025159088

4) not available New OL

3) PO BOX 506, COFIMVABA, COFIMVABA, 5380 COFIMVABA TAXI ASSOCIATION

5) 1 x 15 (Seating)

- 7.1.) Proposed List of Routes
- 7.1.1.) Minibus taxi-type service
- 7.1.1.1. Cofimvaba (Origin), Cape Town CBD (City of Cape Town) (Destination) ecbrcud116(3100394209SS10047001)Taxi passengers and their personal effects from Cofimvaba taxi rank join R61 and N6 to Queenstown, Tarkastad, Cradock, Graafreinet join N9 to Arbdeen, Beaufort West, Langeen, Lainsburg, Tourism, Deperence, Worcester, Paarl, Khayelitsha, Langa, Gugulethu, Nyanga, Capetown and return the same route
- 7.1.1.2. Cofimvaba (Origin), Durban Metro (Destination) ecbrcud117(31003921004R10047002)From Cofimvaba taxi rank join R61 to Ngcobo, Umthatha, join N2 via Tsolo to Qumbu, Mt Frère, Mt'Ayliff, Kokstad, Umzimkhulu join R56 to Durban.
- 7.1.1.3. Cofimvaba (Origin), Pretoria (Destination) ecbrcud118(3100391100HM10047005)From Cofimvaba taxi rank join R61 and N6 to Queenstown, Jamestown Aliwal North, Rouxville, Smithfield, Reedersburg, Bloemfontein, Welkom, Orkney, Klerksdorp, Rustenburg, join N1 to Johannesburg, Kroonstad, Parys, Vereeniging, Sasol, Pretoria and retun.

- 7.1.1.4. Cofimvaba (Origin), East London (Destination) ecbrcud119(31003931004U10047006)From Cofimvaba taxi rank join R61 and T36 to Tsomo, Ngqamakwe, Ndabakazi, join N2 to Kei River to East London and return.
- 7.1.1.5. Cofimvaba (Origin), Butterworth (Destination) ecbrcud120(31003931002F10047007)From Cofimvaba taxi rank join R61 and T36 to Tsomo, NNdabakazi to Butterworth and return.
- 7.1.1.6. Cofimvaba (Origin), King Williams Town (Destination) ecbrcud121(31003931009P10047008)From Cofimvaba taxi rank join R61 and N6 to Cathcart, Stutterheim to King William's town and return
- 7.1.1.7. Cofimvaba (Origin), Port Elizabeth (Destination) ecbrcud122(3100393100NP10047009)From Cofimvaba taxi rank join T61 and N6 to Cathcart, Seymour, Fort Beafort, Grahamstown join N2 to Port Elizabeth and return on the same route with passengers.
- 1) AOECCHLB11079 2) NOGOLIDE MOSHANI 7212180902086 3) 1128 TAMBO VILLAGE, WHITTLESEA, WHITTLESEA, 9 5360 HEWU TAXI ASSOCIATION

4) not available New OL

Gazette Number: CHRIS HANI (20 Oct 2015)

5) 1 x 13 (Seating)

- 7.1.) Proposed List of Routes
- 7.1.1.) Minibus taxi-type service
- 7.1.1.1. Whittlesea/Sada (Origin), Whittlesea/Sada (Destination) ecbrcchd011(3100MO3100MO00045989)From authorized Whittlesea Rank, along R67 to Lambo, McBride, Mkula, Kamastone, Didimana, Gonshini, Sada, Dyamala, Engojimi, Enbekweni, Qxton, Yonda, Zweledinga, Hakney, Muswa, Echibini and Eardley and return.
- 7.1.1.2. Whittlesea/Sada (Origin), Queenstown (Destination) ecbrcchd012(3100MO3100HT00045990)From authorized Whittlesea Rank, along R67, join R61 to authorized Queenstown Rank and return.
- 7.1.1.3. Whittlesea/Sada (Origin), King Williams Town (Destination) ecbrcchd013(3100MO31009P10045991)From authorized Whittlesea Rank, along R67, join R345 to Cathcart, along N6 to Stutterheim, along R346 to authorized King Williams Town Rank and return.
- 7.1.1.4. Whittlesea/Sada (Origin), King Williams Town (Destination) ecbrcchd014(3100MO31009P10045992)From authorized Whittlesea Rank, along R67 to Fort Beaufort, along R63 via Alice to authorized King Williams Town Rank and return.
- 7.1.1.5. Whittlesea/Sada (Origin), Johannesburg Other (Johannesburg South) (Destination) ecbrcchd015(3100MO12059J10045993)From authorized Whittlesea Rank, along R67, join R61 to Queenstown, along N6 via Aliwal North and Smithfield, join the N1 and bypass Bloemfontein, along N1 via Kroonstad and the Kroonval Toll Gate to authorized Johannesburg Rank and return.
- 7.1.1.6. Whittlesea/Sada (Origin), Port Elizabeth (Destination) ecbrcchd016(3100MO3100NP10045994)From authorized Whittlesea Rank, along R67 via Fort Beaufort, join N2 via Grahamstown to authorized Port Elizabeth Rank and return.
- 7.1.1.7. Whittlesea/Sada (Origin), Mosselbay (Destination) ecbrcchd017(3100MO4100EE10045995)From authorized Whittlesea Rank, along R67 via Fort Beaufort, join N2 via Grahamstown, Port Elizabeth and George to authorized Mosselbay Rank and return.
- 7.1.1.8. Whittlesea/Sada (Origin), Cape Town CBD (City of Cape Town) (Destination) ecbrcchd018(3100MO4209SS10045996)From authorized Whittlesea Rank, along R67 via Fort Beaufort, join N2 via Grahamstown, Port Elizabeth, Mosselbay and Somerset West to authorized Cape Town Rank and return.
- 7.1.1.9. Whittlesea/Sada (Origin), Cape Town CBD (City of Cape Town) (Destination) ecbrcchd019(3100MO4209SS10045997)From authorized Whittlesea Rank, along R67, join R61, along R61 via Cradock, join N9 to Aberdeen, along R61 to Beaufort West, along N1 via Laingsburg and Paarl to authorized Cape Town Rank and return
- 7.1.1.1 Whittlesea (Hewu) (Origin), Rustenburg Taxi Rank(Rustenburg) (Destination) ecbrcchd0011(3001DS6000YJ10190050)From Whittlesea taxi rank to Rustenburg taking R67 towards Queenstown, via Queenstion along N6 towards Jamestown, via Jamestown, Alwal North, Rouxville, along R28 towards Wepenaar, via Wepenaar, Houbhouse, Ladybrandt, Ficksburg, Clocolan, Bethelehem, Waden, Frede, Standerton, Bethalie, Emerlo, Caroline, Nelspruit, Middleberg, Secunda, Witbank, Polokwana or along N6 via Smithfield, Reddersburg, Bloemfontein, join N1 towards Kroonstad via Brandford, Theunesson, Virginia, Welkom, Bothaville, Oddendaalsrust, Klerksdorp, Johannesburg, Pretoria, Orkney, Ventersdorp, Debby to Rustenburg and return either way on the same routes
- 7.1.1.1 Whittlesea (Hewu) (Origin), Cape Town Taxi Rank(Cape Town) (Destination) ecbrcchd0012(3001DS4000WB10190052)From Whittlesea to Cape Town along R67 via Queenstown, Sterkstroom, Molteno, Burgesdorp, Venterstad, Colesburg, Middleburg Cape, or along R61 via Tarkastad, Cradock, Graaf-Reinet,

Aberdeen, Willowmore, George, Oudtshoorn, Uniondale, Mosselbay, Riversdale, Stellenbosch, Strand or Beaufort West, Wocerster, Robertson, Paarl, Belville, Khayelitsha, Phillipi, Nyanga, Langa to Cape Town and return either way on the same routes

- 7.1.1.1 Whittlesea (Hewu) (Origin), Durban Taxi Rank (Destination) ecbrcchd0021(3001DS20018410201389)From Whittlesea Taxi Rank join R66 via Queenstown, join R392 via Dordrecht, Maclear, Tsolo, join R61 via Cofimvaba, Engcobo, Umtata, Tsomo, Ngqamakwe, Ndabakazi, join N2 via Butterworth, Idutywa, Tsolo, Qumbu, Mount Frere, Mount Ayliff, Kokstad, join R56 via Umzimkhulu, Harding, Port Shepstone, Umzinto, Ixopo, Amanzimtoti, Isipingo, Umlazi, via Richmnond, Pietermaritzburg to Durban and return either way on the same route.
- 7.1.1.1 Whittlesea (Hewu) (Origin), MESSINA TAXI RANK (Destination) ecbrcchd0022(3001DS5001CQ10201391)From Whittlesea Taxi Rank join R67 via Queenstown, join N6 via Jamestown, Aliwal North, Rouxville, Smithfield, Reddersburg, Bloemfontein, join N1 via Ventersburg, Kroonstad, or join R26 via Zastron, Wepener, join R702 via Dewetsdorp, or via Bramfort, Theunissen, join R30 via Virginia, Welkom, Odendaalsrus, Bothaville, Orkney, Stifontein, Klerksdorp, Ventersdorp, Rustenburg, or via Potchefstroom, Sasolburg, Sebokeng, Vanderbylpark, Lichtenburg, Swartruggens, or take R26 via Hobhouse, Ladybrand, Fickburg, Foriesburg, Bethlehem, Harrismith, Vrede, Standerton, Ermelo, take N17 via Batplas, Barberton, Bethal, Secunda, join R35 via Middelburg, Nelspruit, or join R26 via Hobhouse, Tweespruit, join R707 via Senekal, Petrustein, Helbron, Vereeniging, Meyerton, Alberton, Germiston, Boksburg, Benoni, Brakpan, Springs, Kempton Park, Tembisa, Sandton, Randburg, Krugersdorp, Roodepoort, Randfontein, Johannesburg, Soweto, Westonaria, Carletonville, Rustenburg, Marikana, Britz, Garankuwa, Mabopane, Themba, Wambath, Modimolle, Polokwane, to Musina and return either way on the same route.
- 7.1.1.1 Whittlesea (Hewu) (Origin), Cape Town Taxi Rank(Cape Town) (Destination) ecbrcchd0023(3001DS4000WB10201392)From Whittlesea Taxi Rank via Queenstown join R61 via Tarkastad, Cradock, join N9 via Graaff-Reinet, Aberdeen, turn right and join R61 via Beaufort West, join N1 via Laingsburg, Worcester, Wellington, Paarl, Durbanville, Milnerton, Kraaifontein, Kuilsriver, Stellenbosch, or via Fort Beaufort, Grahamstown, join N2 via Port Elizabeth, Humansdorp, Plettenbergbay, Knysna, Wilderness, George, Mosselbay, Riversdale, Heidelberg, Swellendam, join R318 via Montagu, Robertson, Ashton, Villersdorp, Caledon, join N2 via Cansbaai, Hermanus, Grabouw, Somerset West, Strand, Ceres, Wellington, Boland Areas, Khayelitsha, Nyanga, Phillipi, Langa, or join R397 via Molteno, Burgersdorp, Bethuli, join N1 via Richmond, Middleburg, join N10 via Hannover, join N1 via Richmond, De Aar, Beaufort West to Cape Town and return either way on the same route.

1) AOECCHLB11083 2) KOLEKA Phambuka 4112020117080 3) P.O. BOX 42, Cofimvaba, Chris Hani, 5380

4) not available New OL

5) 1 x 21 (Seating)

7 4) not 6)

Gazette Number: CHRIS HANI (20 Oct 2015)

- 7.1.) Proposed List of Routes
- 7.1.1.) Charter service
- 7.1.1.1. Cofimvaba (Origin), Cofimvaba (Destination) ecbrcchdchar013(31003931003900135998)The conveyence of persons and their personal effects on pre-arranged trips from Cofimvaba to points within RSA and return back. No passengers to be picked up on the route

1) AOECCHLB11084 2) L. KWINANA 7905035799082

0

4) not available New OL

6)

3) P.O. BOX. 105, NTABETHEMBA, NTABETHEMBA, 5365 Ntabethemba Taxi Association

5) 1 x 15 (Seating)

Gazette Number: CHRIS HANI (20 Oct 2015)

- 7.1.) Proposed List of Routes
- 7.1.1.) Minibus taxi-type service
- 7.1.1.1. Thornhill (Tsolwana Rural) (Origin), Thornhill (Tsolwana Rural) (Destination) ecbrcchd098(3200IJ3200IJ00046087)From the 11-interlinked villages within Ntabathemba, along unmarked gravel roads to Thornhill Rank and return.
- 7.1.1.2. Thornhill (Tsolwana Rural) (Origin), Queenstown (Destination) ecbrcchd099(3200IJ3100HT10046108)From the 11-interlinked villages within Ntabathemba to Thornhill Rank, along R61 to authorized Queenstown Rank and return.
- 7.1.1.3. Thornhill (Tsolwana Rural) (Origin), Queenstown (Destination) ecbrcchd100(3200IJ3100HT10046109)From Thornhill Rank, along R61 to authorized Queenstown Rank and return.
- 7.1.1.4. Thornhill (Tsolwana Rural) (Origin), Port Elizabeth (Destination) ecbrcchd101(3200IJ3100NP10046110)From authorized Thornhill Rank, along R61 to R67, along R67 via Whittlesea and Fort Beaufort, join N2 via Grahamstown to authorized Port Elizabeth Rank and return.
- 7.1.1.5. Thornhill (Tsolwana Rural) (Origin), Ceres (Destination) ecbrcchd102(3200IJ41003010046112)From authorized

11

- 7.1.1.6. Thornhill (Tsolwana Rural) (Origin), Cape Town CBD (City of Cape Town) (Destination) ecbrcchd103(3200IJ4209SS10046113)From authorized Thornhill Rank, along R61 via Cradock, join N9 to Aberdeen, along R61 to Beaufort West, along N1 via Laingsburg and Paarl, join R300, join N2 to authorized Cape Town Rank and return.
- 7.1.1.7. Thornhill (Tsolwana Rural) (Origin), Sterkspruit AA (Senqu Rural) (Destination) ecbrcchd104(3200IJ3202M910046114)From authorized Thornhill Rank, along R61 to Queenstown, along N6 via Jamestown to Aliwal North, along R58, along R392 via Herschel to authorized Sterkspruit Rank and return.
- 7.1.1.8. Thornhill (Tsolwana Rural) (Origin), Germiston (Destination) ecbrcchd105(3200IJ11006610046116)From authorized Thornhill Rank, along R61 to Queenstown, along N6 via Aliwal North to Rouxville, along R26 via Wepener, Bethlehem, Frankfort, Vanderbijlpark, Vereeniging and Alberton to authorized Germiston Rank and return.
- 7.1.1.9. Thornhill (Tsolwana Rural) (Origin), Johannesburg Other (Johannesburg South) (Destination) ecbrcchd106(3200IJ12059J10046117)From authorized Thornhill Rank, along R61 to Queenstown, along N6 via Aliwal North, join N1 bypassing Bloemfontein via Kroonstad and Vanderbijlpark to authorized Johannesburg Rank and return.
- 7.1.1.1 Thornhill (Tsolwana Rural) (Origin), Johannesburg Other (Johannesburg South) (Destination) ecbrcchd107(3200IJ12059J10046118)From authorized Thornhill Rank, along R61 to Queenstown, along N6 via Aliwal North to Rouxville, along R26 via Wepener, Bethlehem, Frankfort, Vanderbijlpark and Vereeniging to authorized Johannesburg Rank and return.
- 7.1.1.1 Ntabethemba (Origin), Thabazimbi (Destination) ecbrcchd1010(3001DV5100KO10207962)From Thornhill taxi rank along R61 to Queenstown along N6 to Aliwal North, join N1 to Bloemfontein join R30 to Welkom, Klerksdorp, Rustenberg, join R570 to Thabazimbi and return on the same route.
- 7.1.1.1 Ntabethemba (Origin), East London Taxi Rank (Destination) ecbrcchcd1011(3001DV30012M10207967)From Thornhill taxi rank along R61 to Queenstown join N6 to Cathcart,Stutterheim to East London or Join R346 to Kingwilliamstown, to EastLondon and return on the same route
- 7.1.1.1 Ntabethemba (Origin), Kimberley Taxi Rank (Destination) ecbrcchd1012(3001DV90011V10207970)From Thornhill taxi rank along R61 to Queenstown join R6 to Aliwal North, Bloemfontein join r64 to Boshof, Kimberly and return on the same route
- 7.1.1.1 Ntabethemba (Origin), Durban Taxi Rank (Destination) ecbrcchd1013(3001DV20018410207971)From Thornhill taxi rank along R61 to Queenstown,Engcobo,Umtata, join N2 to Qumbu, Kokstad,Portshepstone, to Durban or Queenstown join R396 or join R3923 via Ladyfrere to Maclear, join R56 to Matatiele, Kokstad join N2 to Durban and return on the same route
- 7.1.1.1 Ntabethemba (Origin), Port Alfred (Destination) ecbrcchd1014(3001DV3100HC10207973)From Thornhill taxi rank along R61 tp Queenstown join N6 to Stutterhem, East London join R75 to Port Alfred, and return on the same route.
- 7.1.1.1 Ntabethemba (Origin), Bloemfontein (Destination) ecbrcchd1015(3001DV71001G10207974)From Thornhill taxi rank join R61 to Queenstown along N6 to Jamestown ,Aliwal North, Smithfield,Redderburg to Bloemfontein and return on the same route.
- 7.1.1.1 Ntabethemba (Origin), MESSINA TAXI RANK (Destination) ecbrcchd1016(3001DV5001CQ10207975)From Thornhill taxi rank along R61 to Queenstown along N6 to Aliwal North, join N1 bypass Bloemfontein join R30 to Klerksdorp. Join N12 to Carltonville, join N1 to Johannesburg to Pretoria, Pietersburg to Messina or join R103 to Warden, join R546 to Standerton, join R547 to Witbank, join N4 to Pretoria join N1 to Messina and return on the same route.

1) AOECCHLB11084 2) MW Mbam 6210315765080

4) not available New OL

3) P.O.Box 132, Lady Frere, Lady Frere, 5435 Vaalbank Taxi Association

5) 1 x 9 (Seating)

Gazette Number: CHRIS HANI (20 Oct 2015)

7.1.) Proposed List of Routes

7.1.1.) Minibus taxi-type service

- 7.1.1.1. Queenstown (Origin), Mosselbay (Destination) ecbrcchd127(3100HT4100EE10046139)From authorized Queenstown Rank, along N6 to R61, along R61 to R67, along R67 via Whittlesea, join N2 via Grahamstown, Port Elizabeth and George to authorized Mosselbay Rank and return.
- 7.1.1.2. Queenstown (Origin), George (Destination) ecbrcchd126(3100HT41006410046137)From authorized Queenstown Rank,

- along N6, along R61 via Cradock, join N9, along N9 via Graaff Reinet and Uniondale, join N12, along N12 to authorized George Rank and return.
- 7.1.1.3. Queenstown (Origin), George (Destination) ecbrcchd125(3100HT41006410046136)From authorized Queenstown Rank, along N6 to R61, along R61 to R67, along R67 via Whittlesea, join N2 via Grahamstown, Port Elizabeth and Knysna to authorized George Rank and return.
- 7.1.1.4. Queenstown (Origin), Port Elizabeth (Destination) ecbrcchd124(3100HT3100NP10046135)From authorized Queenstown Rank, along N6 to R61, along R61 to R67, along R67 via Whittlesea, join N2 via Grahamstown to authorized Port Elizabeth Rank and return.
- 7.1.1.5. Queenstown (Origin), Burgersdorp (Destination) ecbrcchd123(3100HT31002C10046134)From authorized Queenstown Rank, along N6, join R56 to Molteno, along R397 to authorized Burgersdorp Rank and return.
- 7.1.1.6. Queenstown (Origin), Steynsburg (Destination) ecbrcchd122(3100HT3100K310046133)From authorized Queenstown Rank, along N6, join R56 via Molteno to authorized Steynsburg Rank and return.
- 7.1.1.7. Queenstown (Origin), Sterkstroom (Destination) ecbrcchd121(3100HT3100K210046132)From authorized Queenstown Rank, along N6, join R56 to authorized Sterkstroom Rank and return.
- 7.1.1.8. Queenstown (Origin), Lady Frere (Destination) ecbrcchd119(3100HT3100BC10046130)From authorized Queenstown Rank, along N6, join R396 to authorized Lady Frere Rank and return.
- 7.1.1.9. Queenstown (Origin), East London (Destination) ecbrcchd118(3100HT31004U10046129)From authorized Queenstown Rank, along N6 via Stutterheim, join Northeast Expressway, along Fitzpatrick Road to authorized East London Rank and return.
- 7.1.1.1 Queenstown (Origin), King Williams Town (Destination) ecbrcchd116(3100HT31009P10046127)From authorized Queenstown Rank, along N6 to Stutterheim, join R346 to authorized King Williams Town Rank and return.
- 7.1.1.1 Queenstown (Origin), Tarkastad (Destination) ecbrcchd114(3100HT3100KJ10046125)From authorized Queenstown Rank, along R61 to Tarkastad and return.
- 7.1.1.1 Queenstown (Origin), Mosselbay (Destination) ecbrcchd128(3100HT4100EE10046140)From authorized Queenstown Rank, along N6, along R61 via Cradock, join N9, along N9 via Graaff Reinet and Uniondale, join N12, along N12 to George, along N2 to authorized Mosselbay Rank and return.
- 7.1.1.1 Queenstown (Origin), Sterkspruit (Destination) ecbrcchd132(3100HT3100K110046144)From authorized Queenstown Rank, along N6 via Jamestown to Aliwal North, along R58, along R392 via Herschel to authorized Sterkspruit Rank and return.
- 7.1.1.1 Queenstown (Origin), Welkom (Destination) ecbrcchd133(3100HT7100MF10046145)From authorized Queenstown Rank, along N6 via Aliwal North to Bloemfontein, along R30 via Theunissen to authorized Welkom Rank and return.
- 7.1.1.1 Queenstown (Origin), Johannesburg Other (Johannesburg South) (Destination) ecbrcchd134(3100HT12059J10046147)From authorized Queenstown Rank, along N6 via Aliwal North and Smithfield, join the N1 and bypass Bloemfontein, along N1 via Kroonstad and the Kroonval Toll Gate to authorized Johannesburg Rank and return.
- 7.1.1.1 Queenstown (Origin), Johannesburg Other (Johannesburg South) (Destination) ecbrcchd135(3100HT12059J10046148)From authorized Queenstown Rank, along N6 via Aliwal North to Bloemfontein, along R30 via Theunissen and Orkney to Klerksdorp, along N12 via Potchefstroom to authorized Johannesburg Rank and return.
- 7.1.1.1 Queenstown (Origin), Umtata (Destination) ecbrcchd136(3100HT3100LI10046149)From authorized Queenstown Rank, along N6, along R61, join Tsomo Raod via Nqamakwe to Ndabakazi junction, join N2, join Tsomo Raod via Nqamakwe to Ndabakazi junction, join N2 via Butterworth to authorized Umtata Rank and return.
- 7.1.1.1 Queenstown (Origin), Umtata (Destination) ecbrcchd137(3100HT3100LI10046150)From authorized Queenstown Rank, along N6, along R61 via Cofimvaba and Engcobo to authorized Umtata Rank and return.
- 7.1.1.1 Queenstown (Origin), Vaalbank (Queenstown) (Destination) ecbrcchd212(3100HT320AGR00047758)From authorized Queenstown Rank, along N6 to Vaalbank and return (May operate in reverse direction).
- 7.1.1.2 Lady Frere Taxi Rank (Origin), Cape Town Taxi Rank(Cape Town) (Destination) ecbrcchd2120(30014K4000WB10200424)From Vaalbank Taxi Rank via Lady Frere join R396 via Queenstown, take R61
 via Tarkastad, Cradock, join N9 via Graaff-Reinet, Aberdeen, or join N6 via Cathcart, Stutterheim, King William's Town,
 East London, Port Alfred, Alexandria, or join R67 via Whittlesea, Fort Beaufort, Grahamstown, join N2 via Port Elizabeth,
 Humansdorp, Plettenberg Bay, Knysna, Wilderness, George, Mosselbay, Riversdale, Heideberg, Swellendam, via

Montagu, or join R72 via Durbanville, Bellville, Milnerton, Kraaifontein, Kuilsriver, Stellenbosch, or join R318 via Ashton, Villersdorp, join N2 via Caledon, Cansbaai, Grabouw, Somerset West, Strand or join R397 via Molteno, Burgersdorp, Bethuli, join R56 via Steynsburg, Middleburg, De Aar, Britstown, Upington, Springbok, Malmasberry, Houtbay, Simonstown or join N9 via Arbedeen, Willmore, Uniondale, join N12 via Oudtshoorn, join R62 via Ladysmith, or via Ceres, Wellington, Boland Areas, Khayelitsha, Nyanga, Phillipi, Langa to Cape Town and return either way.

- 7.1.1.2 Lady Frere Taxi Rank (Origin), MESSINA TAXI RANK (Destination) ecbrcchd2121(30014K5001CQ10200436)From Vaalbank Taxi Rank via Lady Frere join R396 via Queenstown via Jamestown, Aliwal North, Rouxville, Smithfield, Redderburg, Bloemfontein, or join N8 via Kimberley, join N1 via Ventersburg, Kroonstad, or join R26 via Zastron, Wepener, join R702 via Dewetsdorp or join R26 via Hobhouse, Tweespruit, join R707 via Senekal, Petrustein, Helbrow, Vereeniging, Meyerton, Alberton, Germiston, Boksburg, Benoni, Brakpan, Springs, Kemptonpark, Tembisa, Sandton, Randburg, Krugersdorp, Randfontein, Johannesburg, Soweto, Westonaria, Carletonville, Rustenburg, or join R30 via Virginia, Welkom, Odendaalsrus, Bothaville, Orkney, Stilfontein, Klerksdorp, Potchefstroom, Sasolburg, Sebokeng, Vanderbeilpark, Lichtenburg, Swartruggens, Pretoria, or join R26 via Hobhouse, Lady Brand, Ficksburg, Fouriesburg, Bethlehem, Harrismith, Vrede, Standerton, Ermelo, join N17 via Bethal, Secunda, Middleburg, join N4 via Komatipoort, or join R392 via Dordrecht, Indwe, Cala, join R56 via Elliot, Ugie, Maclear, Mount Fletcher, Matatiele, Kokstad, or join R61 via Cofimvaba, Engcobo, or join R409 via Tsomo, join N2 via Butterworth, Idutywa, Umtata, Tsolo, Qumbu, or join R56 towards Umzimkulu, Harding, Portshepston, Richmond, Durban, Richardsbay, Howick, Escourt, Ladysmith, or via Marikana, Britz, Garankuwa, Mabopane, Themba, Wambath, Modimolle, Polokwane to Musina and return either way.
- 7.1.1.2 Lady Frere AA (Lady Frere) (Origin), Lady Frere Taxi Rank (Destination) ecbrcchd2122(3201IO30014K00200439)From Jojweni, Zigquthu, Zwartwater, Qoqodala, Tsembeyi, Buffeldorrens, Mgqukhwebe, Bankies, Mhlanga, Macubeni, Guba, Maqubela, Greyspan, Cumakala, Ngqanda, Zingcaceni, Manyosi, Bhoqo, Ngonyama, Dubeni, Matyhantya, Makhapusi, Percy, Trust, Hala No. 1, Hala No. 2, or join second road towards Indwe, or unmarked gravel road via Maqashu, Ezingqolweni, Lower Ndonga, Soplan, Lubisi, Askenton, or via Ngcuka, Ngqoko, Bengu, Lanti, Mbinzana, Luqololo, Rwantsana, Tshatshu, Nkolonga, Sikhwanqeni, Nqiningana, Bolotwa, Mpotulo, Xonxa, Kundulu, Gqebenya, Cacadu, Mount Authur to Vaalbank Taxi Rank and return either way.
- 7.1.1.2 Queenstown (Origin), Butterworth (Destination) ecbrcchd113(3100HT31002F10046124)From authorized Queenstown Rank, along N6, along R61, join Tsomo Raod via Nqamakwe to Ndabakazi junction, join N2 to authorized Butterworth Rank and return.
- 7.1.1.2 Queenstown (Origin), Cofimvaba (Destination) ecbrcchd112(3100HT31003910046123)From authorized Queenstown Rank, along N6, join R61 to Cofimvaba Rank and return.
- 7.1.1.2 Queenstown (Origin), Cape Town CBD (City of Cape Town) (Destination) ecbrcchd129(3100HT4209SS10046141)From authorized Queenstown Rank, along N6, join R61, join R67 via Whittlesea, join N2 via Grahamstown and Somerset West to authorized Cape Town Rank and return.
- 7.1.1.2 Queenstown (Origin), Cape Town CBD (City of Cape Town) (Destination) ecbrcchd130(3100HT4209SS10046142)From authorized Queenstown Rank, along N6, join R61 via Cradock, join N9 via Graaff-Reinet and Uniondale, join N12 to Geoge, along N2 via Mossel Bay and Somerset West to authorized Cape Town Rank and return.
- 7.1.1.2 Queenstown (Origin), Cape Town CBD (City of Cape Town) (Destination) ecbrcchd131(3100HT4209SS10046143)From authorized Queenstown Rank, along N6, join R61 via Cradock, join N9 to Aberdeen, along R61 to Beaufort West, along N1 via Laingsburg and Paarl to authorized Cape Town Rank and return.
- 7.1.1.2 Queenstown (Origin), Durban CBD (Durban Metro) (Destination) ecbrcchd138(3100HT2206LS10046151)From authorized Queenstown Rank, along N6, along R61 via Cofimvaba to Umtata, along N2 via Qumbu and Mount Frere, bypassing Kokstad, along R56 via Umzimkulu and Pietermaritzburg, along N3 to authorized Durban Rank and return.
- 7.1.1.2 Queenstown (Origin), Ezibeleni AA (Queenstown) (Destination) ecbrcchd211(3100HT32041500046233)From authorized Queenstown rank, along N6 to Lessyton and Ezibeleni and return.
- 7.1.1.3 Queenstown (Origin), Molteno (Destination) ecbrcchd213(3100HT3100E510046235)From authorized Queenstown Rank, along N6, join R56 to Molteno and return.
- 7.1.1.3 Queenstown (Origin), Johannesburg Other (Johannesburg South) (Destination) ecbrcchd214(3100HT12059J10046236)From authorized Queenstown Rank, along N6 via Aliwal North to Rouxville, along R26 via Wepener, Bethlehem, Frankfort, Vanderbijlpark and Vereeniging to authorized Johannesburg Rank and return.

1) AOECCHLB11087 2) MICHAEL NDODOMZI NGWANE 0 7401195513083

195513083 COFIMVABA TAXI ASSOCIATION 5) 1 x 21 (Seating)

4) not available New OL

Gazette Number: CHRIS HANI (20 Oct 2015)

3) P.O. BOX 506, COFIMVABA, COFIMVABA, 5380

7.1.) Proposed List of Routes

14

- 7.1.1.) Minibus taxi-type service
- 7.1.1.1. Cofimvaba (Origin), Port Elizabeth (Destination) ecbrcud122(3100393100NP10047009)From Cofimvaba taxi rank join T61 and N6 to Cathcart, Seymour, Fort Beafort, Grahamstown join N2 to Port Elizabeth and return on the same route with passengers.
- 7.1.1.2. Cofimvaba (Origin), King Williams Town (Destination) ecbrcud121(31003931009P10047008)From Cofimvaba taxi rank join R61 and N6 to Cathcart, Stutterheim to King William's town and return
- 7.1.1.3. Cofimvaba (Origin), Butterworth (Destination) ecbrcud120(31003931002F10047007)From Cofimvaba taxi rank join R61 and T36 to Tsomo, NNdabakazi to Butterworth and return.
- 7.1.1.4. Cofimvaba (Origin), East London (Destination) ecbrcud119(31003931004U10047006)From Cofimvaba taxi rank join R61 and T36 to Tsomo, Ngqamakwe, Ndabakazi, join N2 to Kei River to East London and return.
- 7.1.1.5. Cofimvaba (Origin), Pretoria (Destination) ecbrcud118(3100391100HM10047005)From Cofimvaba taxi rank join R61 and N6 to Queenstown, Jamestown Aliwal North, Rouxville, Smithfield, Reedersburg, Bloemfontein, Welkom, Orkney, Klerksdorp, Rustenburg, join N1 to Johannesburg, Kroonstad, Parys, Vereeniging, Sasol, Pretoria and retun.
- 7.1.1.6. Cofimvaba (Origin), Durban Metro (Destination) ecbrcud117(31003921004R10047002)From Cofimvaba taxi rank join R61 to Ngcobo, Umthatha, join N2 via Tsolo to Qumbu, Mt Frere, Mt'Ayliff, Kokstad, Umzimkhulu join R56 to Durban.
- 7.1.1.7. Cofimvaba (Origin), Cape Town CBD (City of Cape Town) (Destination) ecbrcud116(3100394209SS10047001)Taxi passengers and their personal effects from Cofimvaba taxi rank join R61 and N6 to Queenstown, Tarkastad, Cradock, Graafreinet join N9 to Arbdeen, Beaufort West, Langeen, Lainsburg, Tourism, Deperence, Worcester, Paarl, Khayelitsha, Langa, Gugulethu, Nyanga, Capetown and return the same route
- 1) AOECCHLB11118 2) LIZO. A. THAMBA 5909130758086

3) P.O. BOX 2662, QUEENSTOWN, QUEENSTOWN, 5322 Xalanga Taxi Association

4) not available New OL

5) 1 x 15 (Seating)

6)

- 7.1.) Proposed List of Routes
- 7.1.1.) Minibus taxi-type service
- 7.1.1.1. Cala (Origin), Elliot (Destination) ecbrcchd226(31002G31005400046249)From Cala Rank, along R396 to Elliot Rank and return.
- 7.1.1.2. Cala (Origin), Cala (Destination) ecbrcchd227(31002G31002G00046250)From Cala Rank to Askeaton, Indwana, Seplana, Zuphaphasi, Manzimahle, Langanci, Mthingwevu, Taleni, Nbenge, Nyalasa, Sifondile, Mceula, Zikhonwane, Lafuta, Tsengiwe, Ncora, Mbewula, Manzimdaka, Mnxe, Mgwalana, Rabers and Endwana.
- 7.1.1.3. Cala (Origin), Cofimvaba (Destination) ecbrcchd228(31002G31003910046251)From Cala Rank, along R396, join unmarked gravel road, along R61 to Cofimvaba Rank and return.
- 7.1.1.4. Cala (Origin), Tsomo (Destination) ecbrcchd229(31002G3100L210046252)From Cala Rank, along unmarked road, join R61 to Tsomo and return.
- 7.1.1.5. Cala (Origin), Engcobo (Destination) ecbrcchd230(31002G31005D10046259)From Cala Rank, along R396, join unmarked road via Cala Pass to Engcobo and return.
- 7.1.1.6. Cala (Origin), Lady Frere (Destination) ecbrcchd231(31002G3100BC10046260)From Cala Rank, along R396 to Lady Frere Rank and return.
- 7.1.1.7. Cala (Origin), Indwe (Destination) ecbrcchd232(31002G31008I10046261)From Cala Rank, along R396, join secondary road to Indwe Rank and return.
- 7.1.1.8. Cala (Origin), Dordrecht (Destination) ecbrcchd233(31002G31004H10046262)From Cala Rank, along R396, join secondary road to Indwe, along R56 to Dordrecht Rank and return.
- 7.1.1.9. Cala (Origin), Cape Town CBD (City of Cape Town) (Destination) ecbrcchd234(31002G4209SS10046263)From Cala Rank, along R396 to Queenstown, along N6 via Stutterheim, join R346 to King Williams Town, along N2 via Port Elizabeth, Mosselbay and Somerset West to authorized Cape Town Rank and return.
- 7.1.1.1 Cala (Origin), Cape Town CBD (City of Cape Town) (Destination) ecbrcchd235(31002G4209SS10046264)From Cala Rank, along R396 to Queenstown, along R61 via Cradock, join N9 to Aberdeen, along R61 to Beaufort West, along N1 via Laingsburg and Paarl to authorized Cape Town Rank and return.

- 7.1.1.1 Cala (Origin), Johannesburg Other (Johannesburg South) (Destination) ecbrcchd236(31002G12059J10046265)From Cala Rank, along R396 to Elliot, along R58 via Barkley East to Aliwal North, along N6, join N1 bypassing Bloemfontein via Kroonstad and Vanderbijlpark to authorized Johannesburg Rank and return.
- 7.1.1.1 Cala (Origin), Johannesburg Other (Johannesburg South) (Destination) ecbrcchd237(31002G12059J10046266)From Cala Rank, along R396 to Elliot, along R58 via Barkley East to Aliwal North, along N6 to Bloemfontein, along R30 via Theunissen and Orkney to Klerksdorp, along N12 via Potchefstroom to authorized Johannesburg Rank and return.
- 7.1.1.1 Cala Taxi Rank (Origin), MESSINA TAXI RANK (Destination) ecbrcchd0238(3001DW5001CQ10201441)From Cala Taxi Rank along R396 via Elliot, via Barkley East, Aliwal North, or via Indwe, Dordrecht, Jamestown, Rouxville, Smithfield, Redersburg, Bloemfontein, or join N8 via Kimberley, join N1 via Ventersburg, Kroonstad, or join R392 via Herschel, Sterkspruit, or join R26 via Zastron, Wepener, join R07 via Senekal, Petrustein, Helbrow, Vereeniging, Meyerton, Alberton, Germiston, Boksburg, Benoni, Brakpan, Springs, Kemptonpark, Tembisa, Sandton, Randburg, Krugersdorp, Randfontein, Johannesburg, Soweto, Westonaria, Carletonville, Rustenburg or join R30 via Virginia, Welkom, Odendaalsrus, Bothaville, Orkney, Stilfontein, Klerksdorp, Potchefstroom, Sasolburg, Sebokeng, Vanderbeilpark, Lichtenburg, Swartruggens, Pretoria or join R26 via Lady Brand, Ficksburg, Fouriesburg, Bethlehem, Harrismith, Vrede, Standerton, Ermelo, join N17 via Bethal, Secunda, Middleburg, join N4 via Komartipoort, or join R392 via Ugie, Maclear, Mount Fletcher, Matatiele, Kokstad, or join R61 via Cofimvaba, Engcobo, Umtata or join R409 via Tsomo, join N2 via Butterworth, Idutywa, Tsolo, Qumbu or join R56 towards Umzimkulu, Harding, Portshepston, Richmond, Durban, Richardsbay, Howick, Escourt, Ladysmith, or via Marikana, Brits, Garankuwa, Mabopane, Themba, Wambath, Modimolle, Polokwane to Musina and return either way.
- 7.1.1.1 Cala Taxi Rank (Origin), Cape Town Taxi Rank(Cape Town) (Destination) ecbkrcchd0239(3001DW4000WB10201444)From Cala Taxi Rank via Lady Frere join R396 via Queenstown, take R61 via Tarkastad, Cradock, join N9 via Graaff-Reinet, Aberdeen or join N6 via Cathcart, Stutterheim, King William's Town, East London, Port Alfred, Alexandria or take R67 via Whittlesea, Fortbeaufort, Grahamstown, join N2 via Port Elizabeth, Humansdorp, Plettenberg bay, Knysna, Wilderness, George, Mosselbay, Riversdale, Heideberg, Swellendam, Montagu or join R72 via Durbanville, Bellville, Milnerton, Kraaifontein, Kuilsriver, Stellenbosch or join R318 via Molteno, Burgersdorp, Bethuli, join R56 via Steynsburg, Middleburg, De Aar, Britstown, Upington, Springbok, Malmasberry, Houtbay, Simonstown, or join N9 via Aberdeen, Willmore, Uniondale, join N12 via Oudtshoorn, join R62 via Ladysmith or via Ceres, Wellington, Boland Areas, Khayelitsha, Nyanga, Phillipi, Langa to Cape Town and return either way.
- 1) AOECCHLB11123 2) NANDI MALUMBAZO 8412120936082 3) 506 ZONE 2, EKUPHUMLENI, WHITTLESEA, 5360 7 HEWU TAXI ASSOCIATION
- 4) not available New OL 5) 1 x 15 (Seating)
- 6) Gazette Number: CHRIS HANI (20 Oct 2015)
- 7.1.) Proposed List of Routes
- 7.1.1.) Minibus taxi-type service
- 7.1.1.1. Whittlesea/Sada (Origin), Whittlesea/Sada (Destination) ecbrcchd011(3100MO3100MO00045989)From authorized Whittlesea Rank, along R67 to Lambo, McBride, Mkula, Kamastone, Didimana, Gonshini, Sada, Dyamala, Engojimi, Enbekweni, Qxton, Yonda, Zweledinga, Hakney, Muswa, Echibini and Eardley and return.
- 7.1.1.2. Whittlesea/Sada (Origin), Queenstown (Destination) ecbrcchd012(3100MO3100HT00045990)From authorized Whittlesea Rank, along R67, join R61 to authorized Queenstown Rank and return.
- 7.1.1.3. Whittlesea/Sada (Origin), King Williams Town (Destination) ecbrcchd013(3100MO31009P10045991)From authorized Whittlesea Rank, along R67, join R345 to Cathcart, along N6 to Stutterheim, along R346 to authorized King Williams Town Rank and return.
- 7.1.1.4. Whittlesea/Sada (Origin), King Williams Town (Destination) ecbrcchd014(3100MO31009P10045992)From authorized Whittlesea Rank, along R67 to Fort Beaufort, along R63 via Alice to authorized King Williams Town Rank and return.
- 7.1.1.5. Whittlesea/Sada (Origin), Johannesburg Other (Johannesburg South) (Destination) ecbrcchd015(3100MO12059J10045993)From authorized Whittlesea Rank, along R67, join R61 to Queenstown, along N6 via Aliwal North and Smithfield, join the N1 and bypass Bloemfontein, along N1 via Kroonstad and the Kroonval Toll Gate to authorized Johannesburg Rank and return.
- 7.1.1.6. Whittlesea/Sada (Origin), Port Elizabeth (Destination) ecbrcchd016(3100MO3100NP10045994)From authorized Whittlesea Rank, along R67 via Fort Beaufort, join N2 via Grahamstown to authorized Port Elizabeth Rank and return.
- 7.1.1.7. Whittlesea/Sada (Origin), Mosselbay (Destination) ecbrcchd017(3100MO4100EE10045995)From authorized Whittlesea Rank, along R67 via Fort Beaufort, join N2 via Grahamstown, Port Elizabeth and George to authorized Mosselbay Rank and return.
- 7.1.1.8. Whittlesea/Sada (Origin), Cape Town CBD (City of Cape Town) (Destination) ecbrcchd018(3100MO4209SS10045996)From authorized Whittlesea Rank, along R67 via Fort Beaufort, join N2 via

Grahamstown, Port Elizabeth, Mosselbay and Somerset West to authorized Cape Town Rank and return.

- 7.1.1.9. Whittlesea/Sada (Origin), Cape Town CBD (City of Cape Town) (Destination) ecbrcchd019(3100MO4209SS10045997)From authorized Whittlesea Rank, along R67, join R61, along R61 via Cradock, join N9 to Aberdeen, along R61 to Beaufort West, along N1 via Laingsburg and Paarl to authorized Cape Town Rank and return
- 7.1.1.1 Whittlesea (Hewu) (Origin), Rustenburg Taxi Rank(Rustenburg) (Destination) ecbrcchd0011(3001DS6000YJ10190050)From Whittlesea taxi rank to Rustenburg taking R67 towards Queenstown, via
 Queenstion along N6 towards Jamestown, via Jamestown, Alwal North, Rouxville, along R28 towards Wepenaar, via
 Wepenaar, Houbhouse, Ladybrandt, Ficksburg, Clocolan, Bethelehem, Waden, Frede, Standerton, Bethalie, Emerlo,
 Caroline, Nelspruit, Middleberg, Secunda, Witbank, Polokwana or along N6 via Smithfield, Reddersburg, Bloemfontein,
 join N1 towards Kroonstad via Brandford, Theunesson, Virginia, Welkom, Bothaville, Oddendaalsrust, Klerksdorp,
 Johannesburg, Pretoria, Orkney, Ventersdorp, Debby to Rustenburg and return either way on the same routes
- 7.1.1.1 Whittlesea (Hewu) (Origin), Cape Town Taxi Rank(Cape Town) (Destination) ecbrcchd0012(3001DS4000WB10190052)From Whittlesea to Cape Town along R67 via Queenstown, Sterkstroom,
 Molteno, Burgesdorp, Venterstad, Colesburg, Middleburg Cape, or along R61 via Tarkastad, Cradock, Graaf-Reinet,
 Aberdeen, Willowmore, George, Oudtshoorn, Uniondale, Mosselbay, Riversdale, Stellenbosch, Strand or Beaufort West,
 Wocerster, Robertson, Paarl, Belville, Khayelitsha, Phillipi, Nyanga, Langa to Cape Town and return either way on the
 same routes
- 7.1.1.1 Whittlesea (Hewu) (Origin), Durban Taxi Rank (Destination) ecbrcchd0021(3001DS20018410201389)From Whittlesea Taxi Rank join R66 via Queenstown, join R392 via Dordrecht, Maclear, Tsolo, join R61 via Cofimvaba, Engcobo, Umtata, Tsomo, Ngqamakwe, Ndabakazi, join N2 via Butterworth, Idutywa, Tsolo, Qumbu, Mount Frere, Mount Ayliff, Kokstad, join R56 via Umzimkhulu, Harding, Port Shepstone, Umzinto, Ixopo, Amanzimtoti, Isipingo, Umlazi, via Richmnond, Pietermaritzburg to Durban and return either way on the same route.
- 7.1.1.1 Whittlesea (Hewu) (Origin), MESSINA TAXI RANK (Destination) ecbrcchd0022(3001DS5001CQ10201391)From Whittlesea Taxi Rank join R67 via Queenstown, join N6 via Jamestown, Aliwal North, Rouxville, Smithfield, Reddersburg, Bloemfontein, join N1 via Ventersburg, Kroonstad, or join R26 via Zastron, Wepener, join R702 via Dewetsdorp, or via Bramfort, Theunissen, join R30 via Virginia, Welkom, Odendaalsrus, Bothaville, Orkney, Stifontein, Klerksdorp, Ventersdorp, Rustenburg, or via Potchefstroom, Sasolburg, Sebokeng, Vanderbylpark, Lichtenburg, Swartruggens, or take R26 via Hobhouse, Ladybrand, Fickburg, Foriesburg, Bethlehem, Harrismith, Vrede, Standerton, Ermelo, take N17 via Batplas, Barberton, Bethal, Secunda, join R35 via Middelburg, Nelspruit, or join R26 via Hobhouse, Tweespruit, join R707 via Senekal, Petrustein, Helbron, Vereeniging, Meyerton, Alberton, Germiston, Boksburg, Benoni, Brakpan, Springs, Kempton Park, Tembisa, Sandton, Randburg, Krugersdorp, Roodepoort, Randfontein, Johannesburg, Soweto, Westonaria, Carletonville, Rustenburg, Marikana, Britz, Garankuwa, Mabopane, Themba, Wambath, Modimolle, Polokwane, to Musina and return either way on the same route.
- 7.1.1.1 Whittlesea (Hewu) (Origin), Cape Town Taxi Rank(Cape Town) (Destination) ecbrcchd0023(3001DS4000WB10201392)From Whittlesea Taxi Rank via Queenstown join R61 via Tarkastad, Cradock, join N9 via Graaff-Reinet, Aberdeen, turn right and join R61 via Beaufort West, join N1 via Laingsburg, Worcester, Wellington, Paarl, Durbanville, Milnerton, Kraaifontein, Kuilsriver, Stellenbosch, or via Fort Beaufort, Grahamstown, join N2 via Port Elizabeth, Humansdorp, Plettenbergbay, Knysna, Wilderness, George, Mosselbay, Riversdale, Heidelberg, Swellendam, join R318 via Montagu, Robertson, Ashton, Villersdorp, Caledon, join N2 via Cansbaai, Hermanus, Grabouw, Somerset West, Strand, Ceres, Wellington, Boland Areas, Khayelitsha, Nyanga, Phillipi, Langa, or join R397 via Molteno, Burgersdorp, Bethuli, join N1 via Richmond, Middleburg, join N10 via Hannover, join N1 via Richmond, De Aar, Beaufort West to Cape Town and return either way on the same route.

1) AOECCHLB11131 2) SW NETE 5803295829081

3) 30 ROSS STREET, WHITTLESEA, WHITTLESEA, 5360 WHITTLESEA UNCEDO SERVICE TAXI ASSOCIATION

4) not available New OL 5) 1 x 13 (Seating)

Gazette Number: CHRIS HANI (20 Oct 2015)

7.1.) Proposed List of Routes

6)

- 7.1.1.) Minibus taxi-type service
- 7.1.1.1. Whittlesea/Sada (Origin), Whittlesea/Sada (Destination) ecbrcchd215(3100MO3100MO00046238)From authorized Whittlesea Rank, along R67 to Sada and Ekuphumleni and return.
- 7.1.1.2. Whittlesea/Sada (Origin), Lady Frere (Destination) ecbrcchd216(3100MO3100BC10046239)From authorized Whittlesea Rank, along R67, join R61 to Queenstown, along R396 to authorized Lady Frere Rank and return.
- 7.1.1.3. Whittlesea/Sada (Origin), Butterworth (Destination) ecbrcchd217(3100MO31002F10046240)From authorized Whittlesea Rank, along R67, join R345 to Cathcart, along R351, join R61 via Tsomo and Nqamakwe, join N2 to authorized Butterworth Rank and return.

- 7.1.1.4. Whittlesea/Sada (Origin), East London (Destination) ecbrcchd218(3100MO31004U10046241)From authorized Whittlesea Rank, along R67, join R345 to Cathcart, along N6, join Northeast Expressway to authorized East London Rank and return.
- 7.1.1.5. Whittlesea/Sada (Origin), Fort Beaufort (Destination) ecbrcchd219(3100MO31005Q10046242)From authorized Whittlesea Rank, along R67 to authorized Fort Beaufort Rank and return.
- 7.1.1.6. Whittlesea/Sada (Origin), Grahamstown (Destination) ecbrcchd220(3100MO31006E10046243)From authorized Whittlesea Rank, along R67 via Fort Beaufort, join N2 to authorized Grahamstown Rank and return.
- 7.1.1.7. Whittlesea/Sada (Origin), George (Destination) ecbrcchd222(3100MO41006410046244)From authorized Whittlesea Rank, along R67, join R61 via Cradock, join N9, along N9 via Graaff Reinet and Uniondale, join N12, along N12 to authorized George Rank and return.
- 7.1.1.8. Whittlesea/Sada (Origin), George (Destination) ecbrcchd221(3100MO41006410046245)From authorized Whittlesea Rank, along R67 via Fort Beaufort, join N2 via Grahamstown, Port Elizabeth and Knysna to authorized George Rank and return
- 7.1.1.9. Whittlesea/Sada (Origin), Cape Town CBD (City of Cape Town) (Destination) ecbrcchd223(3100MO4209SS10046246)From authorized Whittlesea Rank, along R67, join R61 via Cradock, join N9, along N9 via Graaff Reinet and Uniondale, join N12 towards George, join N2 towards Mosselbay, Somerset West to authorized Cape Town Rank ONLY off-loading on demarcated taxi stops WITHOUT loading and return the same route backwards.
- 7.1.1.1 Whittlesea/Sada (Origin), Umtata (Destination) ecbrcchd224(3100MO3100LI10046247)From authorized Whittlesea Rank, along R67, join R345 to Cathcart, join R351, along R61, join Tsomo Raod via Nqamakwe to Ndabakazi junction, join N2, join Tsomo Raod via Nqamakwe to Ndabakazi junction, join N2 via Butterworth to authorized Umtata Rank and return.
- 7.1.1.1 Whittlesea/Sada (Origin), Umtata (Destination) ecbrcchd225(3100MO3100LI10046248)From authorized Whittlesea Rank, along R67, join R345 to Cathcart, along R351, join R61 via Engcobo to authorized Umtata Rank and return.
- 7.1.1.1 Whittlesea/Sada (Origin), PARK CITY MAIN TAXI RANK (Johannesburg) (Destination) ecbrcch510(3100MO1000Z710138491)From authorized whittlesea rank along R67 join R61 towards Queenstown and join N6 towards James town, Alwal North, Rouxville,Smithfield, Reddersburg, bypass Bloemfontein join N1 towards Kroonstad to authorized rank in Johannesburg ONL off-loading WITHOUT loadind enroute and return the same rooute backwards
- 7.1.1.1 Whittlesea (Uncedo) (Origin), Queenstown Taxi Rank (Destination) ecbrccd511(30012K3100MO00138503)From authorized Whittlesea rank joining R61 to authorized Queenstown rank off-loading and loading passengers on designated taxi stops enroute to the destination and return the same route backwards WITHOUT Loading enroute.
- 7.1.1.1 Whittlesea (Uncedo) (Origin), King Williams Town (Destination) ecbrccd512(3001DU31009P10138505)From authorized Whittlesea rank, along R67 join R345 towards Carthcart turn right and join N6 towards Stutterheim turn right and join R346 to authorized King William's Town rank ONLY off-loading passengers on demarcated taxi stops WITHOUT loading enroute to the destination and return the same route backwards
- 7.1.1.1 Whittlesea (Hewu) (Origin), Durban Taxi Rank (Destination) ecbrccd501(3001DS20018410201386)From Whittlesea Taxi Rank join R66 via Queenstown, join R392 via Dordrecht, Maclear, Tsolo, join N2, join R61 via Cofimvaba, Engcobo, Umtata, Tsomo, Ngqamakwe, Ndabakazi, join N2 via Butterworth, Idutywa, Tsolo, Qumbu, Mount Frere, Mount Ayliff, Kokstad, join R56 via UMzimkhulu, Harding, Port Shepstone, Umzinto, Ixopo, Amanzimtoti, Isipingo, Umlazi, via Richmond, Pietermaritzburg to Durban and return either way on the same routes.
- 7.1.1.1 Whittlesea (Hewu) (Origin), MESSINA TAXI RANK (Destination) ecbrccd502(3001DS5001CQ10201387)From Whittlesea Taxi Rank join R67 via Queenstown, join N6 via Jamestown, Aliwal North, Rouxville, Smithfield, Reddersburg, Bloemfontein, join N1 via Ventersburg, Kroonstad or join R26 via Zastron, Wepener, join R702 via Dewetsdorp, or via Branford, Theunissen, join R30 via Virginia, Welkom, Odendaalsrus, Bothaville, Orkney, Stilfontein, Klerksdorp, Ventersdorp, Rustenburg or via Potchefstroom, Sasolburg, Sebokeng, Vandebylpark, Lichtenburg, Swartruggens, or take R26 via Hobhouse, Ladybrand, Ficksburg, Fouriesburg, Bethlehem, Harrismith, Vrede, Standerton, Ermelo, take N17 via Batplas, Barberton, Bethal, Secunda, join R35 via Middelburg, Nelspruit, or join R26 via Hobhouse, Tweespruit, join R707 via Senekal, Petrustein, Helbron, Vereeniging, Meyerton, Alberton, Germiston, Boksburg, Benoni, Brakpan, Springs, Kempton Park, Tembisa, Sandton, Randburg, Krugersdorp, Roodepoort, Randfontein, Johannesburg, Soweto, Westonaria, Carletonville, Rustenburg, Marikana, Britz, Garankuwa, Mabopane, Themba, Wambath, Modimolle, Polokwane to Musina and return either way on the same route.
- 7.1.1.1 Whittlesea (Hewu) (Origin), Cape Town Taxi Rank(Cape Town) (Destination) ecbrccd503(3001DS4000WB10201388)From Whittlesea Taxi Rank via Queenstown join R61 via Tarkastad, Cradock, join N9 via Graaff-Reinet, Aberdeen, turn right and join R61 via Beaufort West, join N1 via Laingsburg, Worcester,

Wellington, Paarl, Durbanville, Milnerton, Kraaifontein, Kuilsriver, Stellenbosch, or via Fort Beaufort, Grahamstown join N2 via Port Elizabeth, Humansdorp, Plettenbergbay, Knysna, Wilderness, George, Mosselbay, Riversdale, Heidelberg, Swellendam, join R318 via Montagu, Robertson, Ashton, Villersdorp, Caledon, join N2 via Cansbaai, Hermanus, Grabouw, Somerset West, Strand, Ceres, Wellington, Boland Areas, Khayelitsha, Nyanga, Phillipi, Langa or join R397 via Molteno, Burgersdorp, Bethuli, join N1 via Richmond, Middleburg join N10 via Hannover, join N1 via Richmond, De Aar, Beaufort West to Cape Town and return either way on the same route.

1) AOECCHLB11134 2) SIVUYILE JAXA 8001016040081

3) P.O. BOX 1680, QUEENSTOWN, QUEENSTOWN, 5320 QUEENSTOWN UNCEDO TAXI ASSOCIATION

not available

New OL

5) 1 x 15 (Seating)

6)

- 7.1.) Proposed List of Routes
- 7.1.1.) Minibus taxi-type service
- 7.1.1.1. Queenstown (Origin), Queenstown (Destination) ecbrcchd108(3100HT3100HT00046119)From authorized Queenstown Rank, along Victoria Road to Mlungisi and return.
- 7.1.1.2. Queenstown (Origin), Ilinge (Queenstown) (Destination) ecbrcchd109(3100HT320AGM00046120)From authorized Queenstown rank, along N6 to Lessyton, Ezibeleni and Ilinge and return.
- 7.1.1.3. Queenstown (Origin), Thornhill (Tsolwana Rural) (Destination) ecbrcchd110(3100HT3200IJ10046121)From authorized Queenstown Rank, along R61 to Thornhill Rank and return.
- 7.1.1.4. Queenstown (Origin), Whittlesea/Sada (Destination) ecbrcchd111(3100HT3100MO00046122)From authorized Queenstown Rank, along N6, join R67 to authorized Whittlesea Rank and return.
- 7.1.1.5. Queenstown (Origin), Cofimvaba (Destination) ecbrcchd112(3100HT31003910046123)From authorized Queenstown Rank, along N6, join R61 to Cofimvaba Rank and return.
- 7.1.1.6. Queenstown (Origin), Butterworth (Destination) ecbrcchd113(3100HT31002F10046124)From authorized Queenstown Rank, along N6, along R61, join Tsomo Raod via Nqamakwe to Ndabakazi junction, join N2 to authorized Butterworth Rank and return.
- 7.1.1.7. Queenstown (Origin), Tarkastad (Destination) ecbrcchd114(3100HT3100KJ10046125)From authorized Queenstown Rank, along R61 to Tarkastad and return.
- 7.1.1.8. Queenstown (Origin), Cradock (Destination) ecbrcchd115(3100HT31003H10046126)From authorized Queenstown Rank, along R61 via Tarkastad to Cradock and return.
- 7.1.1.9. Queenstown (Origin), King Williams Town (Destination) ecbrcchd116(3100HT31009P10046127)From authorized Queenstown Rank, along N6 to Stutterheim, join R346 to authorized King Williams Town Rank and return.
- 7.1.1.1 Queenstown (Origin), Mdantsane (East London) (Destination) ecbrcchd117(3100HT3204IW10046128)From authorized Queenstown Rank, along N6 to Stutterheim, join R346 to King Williams Town, along N2 to authorized Mdantsane Rank and return.
- 7.1.1.1 Queenstown (Origin), East London (Destination) ecbrcchd118(3100HT31004U10046129)From authorized Queenstown Rank, along N6 via Stutterheim, join Northeast Expressway, along Fitzpatrick Road to authorized East London Rank and return.
- 7.1.1.1 Queenstown (Origin), Lady Frere (Destination) ecbrcchd119(3100HT3100BC10046130)From authorized Queenstown Rank, along N6, join R396 to authorized Lady Frere Rank and return.
- 7.1.1.1 Queenstown (Origin), Dordrecht (Destination) ecbrcchd120(3100HT31004H10046131)From authorized Queenstown Rank, along R392 to authorized Dordrecht Rank and return.
- 7.1.1.1 Queenstown (Origin), Sterkstroom (Destination) ecbrcchd121(3100HT3100K210046132)From authorized Queenstown Rank, along N6, join R56 to authorized Sterkstroom Rank and return.
- 7.1.1.1 Queenstown (Origin), Steynsburg (Destination) ecbrcchd122(3100HT3100K310046133)From authorized Queenstown Rank, along N6, join R56 via Molteno to authorized Steynsburg Rank and return.
- 7.1.1.1 Queenstown (Origin), Burgersdorp (Destination) ecbrcchd123(3100HT31002C10046134)From authorized Queenstown Rank, along N6, join R56 to Molteno, along R397 to authorized Burgersdorp Rank and return.
- 7.1.1.1 Queenstown (Origin), Port Elizabeth (Destination) ecbrcchd124(3100HT3100NP10046135)From authorized

- Queenstown Rank, along N6 to R61, along R61 to R67, along R67 via Whittlesea, join N2 via Grahamstown to authorized Port Elizabeth Rank and return.
- Queenstown (Origin), George (Destination) ecbrcchd125(3100HT41006410046136)From authorized Queenstown Rank, along N6 to R61, along R61 to R67, along R67 via Whittlesea, join N2 via Grahamstown, Port Elizabeth and Knysna to authorized George Rank and return.
- 7.1.1.1 Queenstown (Origin), George (Destination) ecbrcchd126(3100HT41006410046137)From authorized Queenstown Rank, along N6, along R61 via Cradock, join N9, along N9 via Graaff Reinet and Uniondale, join N12, along N12 to authorized George Rank and return.
- 7.1.1.2 Queenstown (Origin), Mosselbay (Destination) ecbrcchd127(3100HT4100EE10046139)From authorized Queenstown Rank, along N6 to R61, along R61 to R67, along R67 via Whittlesea, join N2 via Grahamstown, Port Elizabeth and George to authorized Mosselbay Rank and return.
- 7.1.1.2 Queenstown (Origin), Mosselbay (Destination) ecbrcchd128(3100HT4100EE10046140)From authorized Queenstown Rank, along N6, along R61 via Cradock, join N9, along N9 via Graaff Reinet and Uniondale, join N12, along N12 to George, along N2 to authorized Mosselbay Rank and return.
- 7.1.1.2 Queenstown (Origin), Cape Town CBD (City of Cape Town) (Destination) ecbrcchd129(3100HT4209SS10046141)From authorized Queenstown Rank, along N6, join R61, join R67 via Whittlesea, join N2 via Grahamstown and Somerset West to authorized Cape Town Rank and return.
- 7.1.1.2 Queenstown (Origin), Cape Town CBD (City of Cape Town) (Destination) ecbrcchd130(3100HT4209SS10046142)From authorized Queenstown Rank, along N6, join R61 via Cradock, join N9 via Graaff-Reinet and Uniondale, join N12 to Geoge, along N2 via Mossel Bay and Somerset West to authorized Cape Town Rank and return.
- 7.1.1.2 Queenstown (Origin), Cape Town CBD (City of Cape Town) (Destination) ecbrcchd131(3100HT4209SS10046143)From authorized Queenstown Rank, along N6, join R61 via Cradock, join N9 to Aberdeen, along R61 to Beaufort West, along N1 via Laingsburg and Paarl to authorized Cape Town Rank and return.
- Queenstown (Origin), Sterkspruit (Destination) ecbrcchd132(3100HT3100K110046144)From authorized Queenstown 7.1.1.2 Rank, along N6 via Jamestown to Aliwal North, along R58, along R392 via Herschel to authorized Sterkspruit Rank and
- 7.1.1.2 Queenstown (Origin), Welkom (Destination) ecbrcchd133(3100HT7100MF10046145)From authorized Queenstown Rank, along N6 via Aliwal North to Bloemfontein, along R30 via Theunissen to authorized Welkom Rank and return.
- 7.1.1.2 Queenstown (Origin), Johannesburg Other (Johannesburg South) (Destination) ecbrcchd134(3100HT12059J10046147)From authorized Queenstown Rank, along N6 via Aliwal North and Smithfield, join the N1 and bypass Bloemfontein, along N1 via Kroonstad and the Kroonval Toll Gate to authorized Johannesburg Rank and return.
- 7.1.1.2 Queenstown (Origin), Johannesburg Other (Johannesburg South) (Destination) ecbrcchd135(3100HT12059J10046148)From authorized Queenstown Rank, along N6 via Aliwal North to Bloemfontein, along R30 via Theunissen and Orkney to Klerksdorp, along N12 via Potchefstroom to authorized Johannesburg Rank and return.
- 7.1.1.2 Queenstown (Origin), Umtata (Destination) ecbrcchd136(3100HT3100LI10046149)From authorized Queenstown Rank, along N6, along R61, join Tsomo Raod via Nqamakwe to Ndabakazi junction, join N2, join Tsomo Raod via Nqamakwe to Ndabakazi junction, join N2 via Butterworth to authorized Umtata Rank and return.
- 7.1.1.3 Queenstown (Origin), Umtata (Destination) ecbrcchd137(3100HT3100LI10046150)From authorized Queenstown Rank, along N6, along R61 via Cofimvaba and Engcobo to authorized Umtata Rank and return.
- 7.1.1.3 Queenstown (Origin), Durban CBD (Durban Metro) (Destination) ecbrcchd138(3100HT2206LS10046151)From authorized Queenstown Rank, along N6, along R61 via Cofimvaba to Umtata, along N2 via Qumbu and Mount Frere, bypassing Kokstad, along R56 via Umzimkulu and Pietermaritzburg, along N3 to authorized Durban Rank and return.

1) AOECCHLB11134 2) W L Buyeye 5306115463081

4) not available

6)

New OL

7.1.) Proposed List of Routes 7.1.1.) Minibus taxi-type service 3) 95 Straat Noortrekker, Dordrecht, Dordrecht, 5435 **Dordrecht Taxi Association**

5) 1 x 30 (Seating)

- 7.1.1.1. Dordrecht (Origin), Langa (Ndabeni) (Destination) ecbrcchd265(31004H1000Z310056060)From Dordrecht Taxi Rank,right into Grey Street, along R392, along R396 to Queenstown, then along R61 to Cradock, along N10 to Addo Road, along N2 through Port Elizabeth, Mossel Bay, Somerset West to Cape Town, Langa Taxi Rank and return.
- 7.1.1.2. Dordrecht (Origin), Johannesburg Taxi Rank (Destination) ecbrcchd264(31004H1000Z310056059)From Dordrecht Taxi Rank, left into Grey Street to 3-way stop, left into R56 to Gimbar Bridge, join N6 through Jamestown and Reddersburg to Bloemfontein, join the N1, then the R30 through Virginia, Welkom, Bothaville, Orkney and Klerksdorp, then along the N12 hrough Potchefstroom to Johannesburg Taxi Rank as per agreement. Option to return to Dordrecht or to continue via the N1 to Pretoria Taxi Rank as per agreement and return to Dordrecht.
- 7.1.1.3. Dordrecht (Origin), Langa (Ndabeni) (Destination) ecbrcchd263(31004H1000Z310056051)From Dordrecht Taxi Rank, left into Grey Street to 3-way stop, left into R56 through Molteno to Middleburg, along R398 to N1 turn-off, along N1 through Richmond, Three Sisters, Worcester and Paarl to Cape Town, Langa Taxi Rank and Return
- 7.1.1.4. Dordrecht (Origin), Dordrecht (Destination) ecbrcchd262(31004H31004H00056048)From Dordrecht Taxi Rank along Grey Street, right into Church Street to Sinako Location and return
- 7.1.1.5. Dordrecht (Origin), Dordrecht (Destination) ecbrcchd261(31004H31004H00056047)From Dordrecht Taxi Rank, along Grey Street, which bacomes R392, left into R64 to the farms and return
- 7.1.1.6. Dordrecht (Origin), Dordrecht (Destination) ecbrcchd260(31004H31004H00056045)Return from Mhlanga to R392, right along R392, right into the R64 to Rossouw demarcated stops and return to Dordrecht
- 7.1.1.7. Dordrecht (Origin), Dordrecht (Destination) ecbrcchd259(31004H31004H00056044)From Dordrecht Taxi Rank, left into Grey Street, which becomes R392 to Mhlanga turn-off, right along unmarked gravel road for about 5KM to Mhlanga demarcated stops. Option to pick up passengers and return to Dordrecht or to only set down passengers and then continue to Rossouw as per Rossouw route

1) AOECCHLB11135 2) NOMPENDULO LUSAWANA 0 6206230838085

 P.O. BOX 58, NGCOBO, NGCOBO, 5050 United Engcobo Taxi Association

4) not available New OL

5) 1 x 15 (Seating)

6)

- 7.1.) Proposed List of Routes
- 7.1.1.) Minibus taxi-type service
- 7.1.1.1. Engcobo (Origin), Kokstad (Destination) ecbrcchd238(31005D21009Z10047010)Passengers and their personal effects from Ngcobo join R61 to Umthatha join N2 to Tsolo, Qumbu, Mt'Frere, Mt' Ayliff, Kokstad, Mgababa and return
- 7.1.1.2. Engcobo (Origin), Paarl (Destination) ecbrcchd239(31005D4100GH10047011)From Ngcobo taxi rank join R61 to Tsomo, Cofimvaba, Queenstown, Tarkatad, Cradock, Graafreinet, Arbedeen, Beaufort West, Lynsburg, Toiseriver, Wocester, Paarl and return
- 7.1.1.3. Engcobo (Origin), Cape Town CBD (City of Cape Town) (Destination) ecbrcchd240(31005D4209SS10047012)From Ngcobo taxi rank join R61 to Umthatha via Mqanduli, join N2 to Idutywa, Butterworth, East London, King Williams'town, Grahamstown, Port Elizabeth, Cape Town and return.
- 7.1.1.4. Engcobo (Origin), Bizana (Destination) ecbrcchd241(31005D31001F10047013)From Ngcobo taxi rank join R61 to Umthatha Lebode, Ngqeleni, Port St Johns, Flagstaff, Bizana and return
- 7.1.1.5. Engcobo (Origin), Pretoria (Destination) ecbrcchd242(31005D1100HM10047014)From Ngcobo taxi rank join N1 to Bloemfontein, Germiston, Johannesburg, Pretoria and return.
- 7.1.1.6. Engcobo (Origin), JOHANNESBURG PARK CITY MAIN TAXI RANK (Destination) ecbrcchd2442(31005D1001S010200559)From Engcobo via Elliot, Barkly East, Lady Grey, Sterkspruit, Zastron, Wepener, Hobhouse, Tweespruit, Verkeerdevlei, join N1 via Lady Brand, Clocolan, Wellington, Senekal, Heilbron, Sasolburg, Vereeniging, Natalspruit, Germiston, Voslorus, Daveyton, Witbank or via Indwe, Dordrecht, Jamestown, Aliwal North, Rouxville, Smithfield, Redersburg, Bloemfontein, join N1 via Wynburg, Ventersburg, Kroonstad, Pretoria, Polokwane, or via Brandfort, Theunissen, Welkom, Virginia, Orkney, Klerksdorp, Ventersdorp, Rustenburg, Northern, Thabazimbi, Liphalele, or via Parys, Fochville Carletonville to Johannesburg and return either way
- 7.1.1.7. Engcobo (Origin), Cape Town Taxi Rank(Cape Town) (Destination) ecbrcchd2441(31005D4000WB10200558)From Engcobo Taxi Rank via Tsomo, Cofimvaba, Queenstown, take R61 via Tarkastad, Cradock join Graaff-Reinet, Aberdeen, Bloemfontein, Leeu-Gamka, Laingsburg, Toiseriver, Worcester, Paarl take N6 via Cathcart, Stutterheim, King William's Town, East London, Port Alfred, Alexandria, or join R67 via Whittlesea, Fort Beaufort, Grahamstown, join N2 via Port Elizabeth, Humansdorp, Plettenberg bay, Knysna, Wilderness, George, Mosselbay, Riversdale, Heideberg, Swellendam via Montagu or join R72 via Durbanville, Bellville, Milnerton, Kraaifontein, Kuilsriver, Stellenbosch join N2 via Caledon,

- Campsbay, Grabouw, Somerset west, Strand or join R397 via Molteno, Burgersdorp, Bethuli, Steynsberg, Middleburg or join N9 via Willowmore, Uniondale join N12 via Oudtshoorn, join R62 via Ladysmith, via Ceres, Wellington, Boland area, Khayelitsha, Nyanga, Phillipi, Langa to Cape Town and return either way.
- 7.1.1.8. Engcobo (Origin), Durban Taxi Rank (Destination) ecbrcchd2440(31005D20018410200557)From Engcobo Taxi Rang towards Mqanduli via Idutywa, Port St Johns, Lusikisiki, Flagstaff, Bizana, Port Edward or via Bulwa, Underberg, Bethlehem, Villiers, Standerton or towards Umtata via Tsolo Qumbu, Mount Frere, Mount Ayliff, Kokstad, Umzimkulu, Ixopo, Pietermaritzburg or via Portshepston to Durban and return either way.
- 7.1.1.9. Engcobo (Origin), Welkom (Via Point 1), Rustenburg (Via Point 2), Klerksdorp (Destination) ecbrcchd244(31005D61009S10047016)From Ngcobo taxi rank join R30 to Welkom, Rusternburg, Klerksdorp and return on the same route
- 7.1.1.1 Engcobo (Origin), Pietermaritzburg (PMB/Msunduzi) (Destination) ecbrcchd243(31005D22068T10047015)From Ngcobo taxi rank join R61 to Umthatha join N2 to Umzimkhulu join R56 to Matatiele, Mt'Fletcher, Ixhopo, Richmond, Pietermaritzburg and return

1) AOECCHLB11140 2) LUNGA NDABULA 8909295863082

3) P.O. BOX 1123, CALA, CALA, 5455 Xalanga Taxi Association

4) not available New OL

5) 1 x 15 (Seating)

6)

- 7.1.) Proposed List of Routes
- 7.1.1.) Minibus taxi-type service
- 7.1.1.1. Cala (Origin), Elliot (Destination) ecbrcchd226(31002G31005400046249)From Cala Rank, along R396 to Elliot Rank and return.
- 7.1.1.2. Cala (Origin), Cala (Destination) ecbrcchd227(31002G31002G00046250)From Cala Rank to Askeaton, Indwana, Seplana, Zuphaphasi, Manzimahle, Langanci, Mthingwevu, Taleni, Nbenge, Nyalasa, Sifondile, Mceula, Zikhonwane, Lafuta, Tsengiwe, Ncora, Mbewula, Manzimdaka, Mnxe, Mgwalana, Rabers and Endwana.
- 7.1.1.3. Cala (Origin), Cofimvaba (Destination) ecbrcchd228(31002G31003910046251)From Cala Rank, along R396, join unmarked gravel road, along R61 to Cofimvaba Rank and return.
- 7.1.1.4. Cala (Origin), Tsomo (Destination) ecbrcchd229(31002G3100L210046252)From Cala Rank, along unmarked road, join R61 to Tsomo and return.
- 7.1.1.5. Cala (Origin), Engcobo (Destination) ecbrcchd230(31002G31005D10046259)From Cala Rank, along R396, join unmarked road via Cala Pass to Engcobo and return.
- 7.1.1.6. Cala (Origin), Lady Frere (Destination) ecbrcchd231(31002G3100BC10046260)From Cala Rank, along R396 to Lady Frere Rank and return.
- 7.1.1.7. Cala (Origin), Indwe (Destination) ecbrcchd232(31002G31008I10046261)From Cala Rank, along R396, join secondary road to Indwe Rank and return.
- 7.1.1.8. Cala (Origin), Dordrecht (Destination) ecbrcchd233(31002G31004H10046262)From Cala Rank, along R396, join secondary road to Indwe, along R56 to Dordrecht Rank and return.
- 7.1.1.9. Cala (Origin), Cape Town CBD (City of Cape Town) (Destination) ecbrcchd234(31002G4209SS10046263)From Cala Rank, along R396 to Queenstown, along N6 via Stutterheim, join R346 to King Williams Town, along N2 via Port Elizabeth, Mosselbay and Somerset West to authorized Cape Town Rank and return.
- 7.1.1.1 Cala (Origin), Cape Town CBD (City of Cape Town) (Destination) ecbrcchd235(31002G4209SS10046264)From Cala Rank, along R396 to Queenstown, along R61 via Cradock, join N9 to Aberdeen, along R61 to Beaufort West, along N1 via Laingsburg and Paarl to authorized Cape Town Rank and return.
- 7.1.1.1 Cala (Origin), Johannesburg Other (Johannesburg South) (Destination) ecbrcchd236(31002G12059J10046265)From Cala Rank, along R396 to Elliot, along R58 via Barkley East to Aliwal North, along N6, join N1 bypassing Bloemfontein via Kroonstad and Vanderbijlpark to authorized Johannesburg Rank and return.
- 7.1.1.1 Cala (Origin), Johannesburg Other (Johannesburg South) (Destination) ecbrcchd237(31002G12059J10046266)From Cala Rank, along R396 to Elliot, along R58 via Barkley East to Aliwal North, along N6 to Bloemfontein, along R30 via Theunissen and Orkney to Klerksdorp, along N12 via Potchefstroom to authorized Johannesburg Rank and return.
- 7.1.1.1 Cala Taxi Rank (Origin), MESSINA TAXI RANK (Destination) ecbrcchd0238(3001DW5001CQ10201441)From Cala Taxi

Rank along R396 via Elliot, via Barkley East, Aliwal North, or via Indwe, Dordrecht, Jamestown, Rouxville, Smithfield, Redersburg, Bloemfontein, or join N8 via Kimberley, join N1 via Ventersburg, Kroonstad, or join R392 via Herschel, Sterkspruit, or join R26 via Zastron, Wepener, join R07 via Senekal, Petrustein, Helbrow, Vereeniging, Meyerton, Alberton, Germiston, Boksburg, Benoni, Brakpan, Springs, Kemptonpark, Tembisa, Sandton, Randburg, Krugersdorp, Randfontein, Johannesburg, Soweto, Westonaria, Carletonville, Rustenburg or join R30 via Virginia, Welkom, Odendaalsrus, Bothaville, Orkney, Stilfontein, Klerksdorp, Potchefstroom, Sasolburg, Sebokeng, Vanderbeilpark, Lichtenburg, Swartruggens, Pretoria or join R26 via Lady Brand, Ficksburg, Fouriesburg, Bethlehem, Harrismith, Vrede, Standerton, Ermelo, join N17 via Bethal, Secunda, Middleburg, join N4 via Komartipoort, or join R392 via Ugie, Maclear, Mount Fletcher, Matatiele, Kokstad, or join R61 via Cofimvaba, Engcobo, Umtata or join R409 via Tsomo, join N2 via Butterworth, Idutywa, Tsolo, Qumbu or join R56 towards Umzimkulu, Harding, Portshepston, Richmond, Durban, Richardsbay, Howick, Escourt, Ladysmith, or via Marikana, Brits, Garankuwa, Mabopane, Themba, Wambath, Modimolle, Polokwane to Musina and return either way.

7.1.1.1 Cala Taxi Rank (Origin), Cape Town Taxi Rank(Cape Town) (Destination) ecbkrcchd0239(3001DW4000WB10201444)From Cala Taxi Rank via Lady Frere join R396 via Queenstown, take R61 via Tarkastad, Cradock, join N9 via Graaff-Reinet, Aberdeen or join N6 via Cathcart, Stutterheim, King William's Town, East London, Port Alfred, Alexandria or take R67 via Whittlesea, Fortbeaufort, Grahamstown, join N2 via Port Elizabeth, Humansdorp, Plettenberg bay, Knysna, Wilderness, George, Mosselbay, Riversdale, Heideberg, Swellendam, Montagu or join R72 via Durbanville, Bellville, Milnerton, Kraaifontein, Kuilsriver, Stellenbosch or join R318 via Molteno, Burgersdorp, Bethuli, join R56 via Steynsburg, Middleburg, De Aar, Britstown, Upington, Springbok, Malmasberry, Houtbay, Simonstown, or join N9 via Aberdeen, Willmore, Uniondale, join N12 via Oudtshoorn, join R62 via Ladysmith or via Ceres, Wellington, Boland Areas, Khayelitsha, Nyanga, Phillipi, Langa to Cape Town and return either way.

1) AOECCHLB11142 2) BEJE ANELE ELLIOT 8501265464080 3) P.O.BOX1140, NTABETHEMBA VILLAGE,

QUEENSTOWN, 5320

4) not available New OL 5) 1 x 15 (Seating) 6) Gazette Number: CHRIS HANI (20 Oct 2015)

7.1.) Proposed List of Routes

7.1.1.) Charter service

7.1.1.1. Lukanji Rural (Origin), Lukanji Rural (Destination) - ecbrcchdchar026(3100C83100C800146524)The conveyence of persons and their personal effects on pre-arranged trips from Ntabethemba (Lukhanji Municipality) to places within RSA to and return with the same

1) AOECCHLB11316 2) L S CENGE 9201015602084 8

4) not available New OL

6)

3) 1293 ILINGE, P.O. BOX ILINGE TOWNSHIP, ILINGE. 5320 MACHIBINI-ILINGE TAXI ORGANISATION

5) 1 x 15 (Seating)

- 7.1.) Proposed List of Routes
- 7.1.1.) Minibus taxi-type service
- 7.1.1.1. Machibini (Origin), Messina (Destination) ecbrochd0722(3001DR5100DI10209172)From Machibini taking DR08571 and join N6/R61 via Queenstown, Jamestown, Aliwal North, Rouxville, Smithfield, Reddersberg, via Mangaung, Bloemfontein, join N1 via Kroonstad, Viljoenskroon, Vanderbijlpark, Vereeniging, Sharpville, Sebokeng, Evaton, Helderberg, Nigel, Devos, Alberton, Carletonville, Germiston, Springs, Benoni, Delmas, Johannesburg, join M1 via Soweto, Roodeport, Randfontein, Randburg, Krufersdorp, Britz, Mahikeng, Marikana, Rustenburg, Notham, or join R41 via Lady Frere, Cala join R56 via Elliot, turn left near Spar and join R58 via Barkley East, Lady Grey, Aliwal North, or join R41 and turn right and join R56 towards Dordrecht, Indwe, Elliot, or from R58 turn rigth towards Herschel, via Sterkspruit, Zastron, or join R30 cia Ventersdorp, Coligny, Koster, Lichtenburg, Bakerville, Mafikeng, Notham, Gambly, Marikana, via Rustenburg, Makgolwaneng, Thabazimbi, Modintle, or join R21 via Kempton Park, Tembisa, Pretoria, Ga-Rankuwa, Mabopane, Soshanguve, Marokolng, Temba, Bela-Bela, Morgophong, Mokopane, Seshego, Tzaneen, Duivelskloof, Soekmekaar, or via Brandfort, Theunissen, Virginia, Welkom, Oendalsrus, Alanridge, Vredfort, Parys, Vierfontein, Orkney, Klerksdorp, Stilfontein, Potchefstroom, Delmas, Ogies, Westonoria, Orange Farm, Johannesburg, join N1 via Polokwana, Makhado, Thohoyandou or join Road towards Thaba Nchu, via Botshabelo, or join join R26 via Zastron, Wepenaar, join R701 via Hobhouse, Ladybrandt, Chlokolan, Ficksburg, Fourisburg, Clarens, Kestel, Bethelehem, Waden, Reitz, Cornelia, Villiers, Standerton, Morgenza, Emerlo, Bethal, Hendriena, Stoffberg, Globlersdal, Malherble's Halt, Roedlan, Zebediela, Tzaneen, Duivelskloof, Soekmekaar, Makhado, Thohoyandou to Messina, drop off and pick up and return either way on the same route.
- 7.1.1.2. Machibini (Origin), Cape Town Taxi Rank(Cape Town) (Destination) ecbrochd0723(3001DR4000WB10209173)From Machibini taking DR08571 join N6/R61 via Queenstown, via King William's Town, Peddie, Grahamstown, Port Elizabeth, Jeffrey's Bay, Humansdorp, Storms River, Plettenberg Bay, Knysna, Wilderness, George, Mossel Bay, Riversdale, Herdelberg, Swellendam, via Montagu, Robertson, Ashton, Villiersdorp, Gransbaai, Macassar, via Khayelitsha, Phillipi, (Joe Gqabi Rank), via Nyanga Rank, drop off, Gugulethu, Langa Rank drop off or from R61 join R67 towards Whittlesea

via Fort Beaufort, Adelaide, Bedford, Cookhouse, Somerset East, join N9 via Abardeen, Graaff-Reinet, Beaufort West, Laingsburg, Worcester, Paarl, Belville, Kuilsrivier, Mfuleni, Delft, Khayelitsha, Phillipi, Nyanga, Gufulethu, Langa or join R61 via Queenstown, Tarkastad, Cradock, join N1 via Graaff-Reinet or join N6 towards Jamestown, turn left and join R397 via Sterkstroom, Molteno, Burgersdorp, Bethulie, join R56 via Steynsburg, Middleburg, join N10 via Hanover, De Aar, Britstown, Priska, Upington, join N14 via Springbok, join N7 via Malmesbury, Danoon, Tygerburg, Milnerton, Houtbay, Simonstown to Cape Town Taxi Rank, drop off and pick up and return either way on the same route.

- 7.1.1.3. Machibini (Origin), Durban Taxi Rank (Destination) ecbrochd0724(3001DR20018410209174)From Machibini taking DR08571 join R61 via Cofimvaba, Ngcobo or via Tsomo, Ngqamakhwe, via Butterworth, Idutywa, Mthatha, Tsolo, Qumbu, Mount Frere, Mount Ayliff, Kokstad, Harding, Portshepstone, Scotburough, Umgababa, Manzimtoti, Cleremont, Umlazi or join R61 Mthatha, via Port St Johns, Lusikisiki, Flagstaff, Bizana, Margate, Port Shepstone or join R54 from Kokstad via Mzimkhulu, Ixopo, Richmond, Pietermaritzburg, join N3 via Pinetown or join R41 via Lady Frere, Cala join R56 via Elliot, Ugie, Maclear, Mount Fletcher, Matatiele, Kokstad, Harding, Port Shepstone, Scotburough, Umgababa, Manzimtoti, Cleremont, Umlazi to Durban Taxi Rank, drop off and pick up and return either way on the same route.
- 7.1.1.4. Machibini (Origin), Queenstown (Destination) ecbrcochd0725(3001DR3100HT00209175)From Machibini, Mamfeneni, Mampondweni, Kopisi, Strongyard, Fransbury, Mtebele, Tyutyutyu taking DR08571, via Ilinge, join R61 to Queenstown drop off and pick up and return on the same route.
- 7.1.1.5. Machibini (Origin), Lady Frere (Destination) ecbrochd0726(3001DR3100BC10209176)From Machibini, Mamfeneni, Mampondweni, Kopisi, Strongyard, Fransbury, Mtebele, Tyutyutyu, taking DR08571 join R41 to Lady Frere, drop off and pick up and return on the same route.
- 1) AOECCHLB11318 2) MASIBULELE QOTYIWE 73010179260859 P.O. BOX 15, NGCOBO, NGCOBO, 5050 United

Engcobo Taxi Association

4) not available New OL 5) 1 x 15 (Seating)

6) Gazette Number: CHRIS HANI (20 Oct 2015)

- 7.1.) Proposed List of Routes
- 7.1.1.) Minibus taxi-type service
- 7.1.1.1. Engcobo (Origin), Kokstad (Destination) ecbrcchd238(31005D21009Z10047010)Passengers and their personal effects from Ngcobo join R61 to Umthatha join N2 to Tsolo, Qumbu, Mt'Frere, Mt' Ayliff, Kokstad, Mgababa and return
- 7.1.1.2. Engcobo (Origin), Paarl (Destination) ecbrcchd239(31005D4100GH10047011)From Ngcobo taxi rank join R61 to Tsomo, Cofimvaba, Queenstown, Tarkatad, Cradock, Graafreinet, Arbedeen, Beaufort West, Lynsburg, Toiseriver, Wocester, Paarl and return
- 7.1.1.3. Engcobo (Origin), Cape Town CBD (City of Cape Town) (Destination) ecbrcchd240(31005D4209SS10047012)From Ngcobo taxi rank join R61 to Umthatha via Mqanduli, join N2 to Idutywa, Butterworth, East London, King Williams'town, Grahamstown, Port Elizabeth, Cape Town and return.
- 7.1.1.4. Engcobo (Origin), Bizana (Destination) ecbrcchd241(31005D31001F10047013)From Ngcobo taxi rank join R61 to Umthatha Lebode, Ngqeleni, Port St Johns, Flagstaff, Bizana and return
- 7.1.1.5. Engcobo (Origin), Pretoria (Destination) ecbrcchd242(31005D1100HM10047014)From Ngcobo taxi rank join N1 to Bloemfontein, Germiston, Johannesburg, Pretoria and return.
- 7.1.1.6. Engcobo (Origin), Pietermaritzburg (PMB/Msunduzi) (Destination) ecbrcchd243(31005D22068T10047015)From Ngcobo taxi rank join R61 to Umthatha join N2 to Umzimkhulu join R56 to Matatiele, Mt'Fletcher, Ixhopo, Richmond, Pietermaritzburg and return
- 7.1.1.7. Engcobo (Origin), Welkom (Via Point 1), Rustenburg (Via Point 2), Klerksdorp (Destination) ecbrcchd244(31005D61009S10047016)From Ngcobo taxi rank join R30 to Welkom, Rusternburg, Klerksdorp and return on the same route
- 7.1.1.8. Engcobo (Origin), JOHANNESBURG PARK CITY MAIN TAXI RANK (Destination) ecbrcchd2442(31005D1001S010200559)From Engcobo via Elliot, Barkly East, Lady Grey, Sterkspruit, Zastron, Wepener, Hobhouse, Tweespruit, Verkeerdevlei, join N1 via Lady Brand, Clocolan, Wellington, Senekal, Heilbron, Sasolburg, Vereeniging, Natalspruit, Germiston, Voslorus, Daveyton, Witbank or via Indwe, Dordrecht, Jamestown, Aliwal North, Rouxville, Smithfield, Redersburg, Bloemfontein, join N1 via Wynburg, Ventersburg, Kroonstad, Pretoria, Polokwane, or via Brandfort, Theunissen, Welkom, Virginia, Orkney, Klerksdorp, Ventersdorp, Rustenburg, Northern, Thabazimbi, Liphalele, or via Parys, Fochville Carletonville to Johannesburg and return either way
- 7.1.1.9. Engcobo (Origin), Cape Town Taxi Rank(Cape Town) (Destination) ecbrcchd2441(31005D4000WB10200558)From Engcobo Taxi Rank via Tsomo, Cofimvaba, Queenstown, take R61 via Tarkastad, Cradock join Graaff-Reinet, Aberdeen, Bloemfontein, Leeu-Gamka, Laingsburg, Toiseriver, Worcester, Paarl take N6 via Cathcart, Stutterheim, King William's Town, East London, Port Alfred, Alexandria, or join R67 via Whittlesea, Fort Beaufort, Grahamstown, join N2 via Port

24

Elizabeth, Humansdorp, Plettenberg bay, Knysna, Wilderness, George, Mosselbay, Riversdale, Heideberg, Swellendam via Montagu or join R72 via Durbanville, Bellville, Milnerton, Kraaifontein, Kuilsriver, Stellenbosch join N2 via Caledon, Campsbay, Grabouw, Somerset west, Strand or join R397 via Molteno, Burgersdorp, Bethuli, Steynsberg, Middleburg or join N9 via Willowmore, Uniondale join N12 via Oudtshoorn, join R62 via Ladysmith, via Ceres, Wellington, Boland area, Khayelitsha, Nyanga, Phillipi, Langa to Cape Town and return either way.

7.1.1.1 Engcobo (Origin), Durban Taxi Rank (Destination) - ecbrcchd2440(31005D20018410200557)From Engcobo Taxi Rang towards Mqanduli via Idutywa, Port St Johns, Lusikisiki, Flagstaff, Bizana, Port Edward or via Bulwa, Underberg, Bethlehem, Villiers, Standerton or towards Umtata via Tsolo Qumbu, Mount Frere, Mount Ayliff, Kokstad, Umzimkulu, Ixopo, Pietermaritzburg or via Portshepston to Durban and return either way.

1) AOECCHLB11318 2) V Ntame 5501055916086

3) P.O. Box 286, Cala, Cala, 5455 Xalanga Taxi Association

4) not available New OL

5) 1 x 15 (Seating)

6)

- 7.1.) Proposed List of Routes
- 7.1.1.) Minibus taxi-type service
- 7.1.1.1. Cala (Origin), Dordrecht (Destination) ecbrcchd233(31002G31004H10046262)From Cala Rank, along R396, join secondary road to Indwe, along R56 to Dordrecht Rank and return.
- 7.1.1.2. Cala (Origin), Indwe (Destination) ecbrcchd232(31002G31008I10046261)From Cala Rank, along R396, join secondary road to Indwe Rank and return.
- 7.1.1.3. Cala (Origin), Lady Frere (Destination) ecbrcchd231(31002G3100BC10046260)From Cala Rank, along R396 to Lady Frere Rank and return.
- 7.1.1.4. Cala (Origin), Engcobo (Destination) ecbrcchd230(31002G31005D10046259)From Cala Rank, along R396, join unmarked road via Cala Pass to Engcobo and return.
- 7.1.1.5. Cala Taxi Rank (Origin), Cape Town Taxi Rank(Cape Town) (Destination) ecbkrcchd0239(3001DW4000WB10201444)From Cala Taxi Rank via Lady Frere join R396 via Queenstown, take R61 via Tarkastad, Cradock, join N9 via Graaff-Reinet, Aberdeen or join N6 via Cathcart, Stutterheim, King William's Town, East London, Port Alfred, Alexandria or take R67 via Whittlesea, Fortbeaufort, Grahamstown, join N2 via Port Elizabeth, Humansdorp, Plettenberg bay, Knysna, Wilderness, George, Mosselbay, Riversdale, Heideberg, Swellendam, Montagu or join R72 via Durbanville, Bellville, Milnerton, Kraaifontein, Kuilsriver, Stellenbosch or join R318 via Molteno, Burgersdorp, Bethuli, join R56 via Steynsburg, Middleburg, De Aar, Britstown, Upington, Springbok, Malmasberry, Houtbay, Simonstown, or join N9 via Aberdeen, Willmore, Uniondale, join N12 via Oudtshoorn, join R62 via Ladysmith or via Ceres, Wellington, Boland Areas, Khayelitsha, Nyanga, Phillipi, Langa to Cape Town and return either way.
- 7.1.1.6. Cala Taxi Rank (Origin), MESSINA TAXI RANK (Destination) ecbrcchd0238(3001DW5001CQ10201441)From Cala Taxi Rank along R396 via Elliot, via Barkley East, Aliwal North, or via Indwe, Dordrecht, Jamestown, Rouxville, Smithfield, Redersburg, Bloemfontein, or join N8 via Kimberley, join N1 via Ventersburg, Kroonstad, or join R392 via Herschel, Sterkspruit, or join R26 via Zastron, Wepener, join R07 via Senekal, Petrustein, Helbrow, Vereeniging, Meyerton, Alberton, Germiston, Boksburg, Benoni, Brakpan, Springs, Kemptonpark, Tembisa, Sandton, Randburg, Krugersdorp, Randfontein, Johannesburg, Soweto, Westonaria, Carletonville, Rustenburg or join R30 via Virginia, Welkom, Odendaalsrus, Bothaville, Orkney, Stilfontein, Klerksdorp, Potchefstroom, Sasolburg, Sebokeng, Vanderbeilpark, Lichtenburg, Swartruggens, Pretoria or join R26 via Lady Brand, Ficksburg, Fouriesburg, Bethlehem, Harrismith, Vrede, Standerton, Ermelo, join N17 via Bethal, Secunda, Middleburg, join N4 via Komartipoort, or join R392 via Ugie, Maclear, Mount Fletcher, Matatiele, Kokstad, or join R61 via Cofimvaba, Engcobo, Umtata or join R409 via Tsomo, join N2 via Butterworth, Idutywa, Tsolo, Qumbu or join R56 towards Umzimkulu, Harding, Portshepston, Richmond, Durban, Richardsbay, Howick, Escourt, Ladysmith, or via Marikana, Brits, Garankuwa, Mabopane, Themba, Wambath, Modimolle, Polokwane to Musina and return either way.
- 7.1.1.7. Cala (Origin), Johannesburg Other (Johannesburg South) (Destination) ecbrcchd237(31002G12059J10046266)From Cala Rank, along R396 to Elliot, along R58 via Barkley East to Aliwal North, along N6 to Bloemfontein, along R30 via Theunissen and Orkney to Klerksdorp, along N12 via Potchefstroom to authorized Johannesburg Rank and return.
- 7.1.1.8. Cala (Origin), Johannesburg Other (Johannesburg South) (Destination) ecbrcchd236(31002G12059J10046265)From Cala Rank, along R396 to Elliot, along R58 via Barkley East to Aliwal North, along N6, join N1 bypassing Bloemfontein via Kroonstad and Vanderbijlpark to authorized Johannesburg Rank and return.
- 7.1.1.9. Cala (Origin), Cape Town CBD (City of Cape Town) (Destination) ecbrcchd235(31002G4209SS10046264)From Cala Rank, along R396 to Queenstown, along N6, along R61 via Cradock, join N9 to Aberdeen, along R61 to Beaufort West, along N1 via Laingsburg and Paarl to authorized Cape Town Rank and return.
- 7.1.1.1 Cala (Origin), Cape Town CBD (City of Cape Town) (Destination) ecbrcchd234(31002G4209SS10046263)From Cala

- Rank, along R396 to Queenstown, along N6 via Stutterheim, join R346 to King Williams Town, along N2 via Port Elizabeth, Mosselbay and Somerset West to authorized Cape Town Rank and return.
- 7.1.1.1 Cala (Origin), Tsomo (Destination) ecbrcchd229(31002G3100L210046252)From Cala Rank, along unmarked road, join R61 to Tsomo and return.
- 7.1.1.1 Cala (Origin), Cofimvaba (Destination) ecbrcchd228(31002G31003910046251)From Cala Rank, along R396, join unmarked gravel road, along R61 to Cofimvaba Rank and return.
- 7.1.1.1 Cala (Origin), Cala (Destination) ecbrcchd227(31002G31002G00046250)From Cala Rank to Askeaton, Indwana, Seplana, Zuphaphasi, Manzimahle, Langanci, Mthingwevu, Taleni, Nbenge, Nyalasa, Sifondile, Mceula, Zikhonwane, Lafuta, Tsengiwe, Ncora, Mbewula, Manzimdaka, Mnxe, Mgwalana, Rabers and Endwana.
- 7.1.1.1 Cala (Origin), Elliot (Destination) ecbrcchd226(31002G31005400046249)From Cala Rank, along R396 to Elliot Rank and return.
- 1) AOECCHLB11318 2) M.L Godola 4803155096087
- 3) P.O Box 169, Englobo, Englobo, 5050 United Engcobo Taxi Association
- 4) LECCHLB23591 Amendment of Route
- 5) 1 x 15 (Seating)

6)

Gazette Number: CHRIS HANI (20 Oct 2015)

,

- 7.1.) Proposed List of Routes7.1.1.) Minibus taxi-type service
- 7.1.1.1. Engcobo (Origin), Welkom (Via Point 1), Rustenburg (Via Point 2), Klerksdorp (Destination) ecbrcchd244(31005D61009S10047016)From Ngcobo taxi rank join R30 to Welkom, Rusternburg, Klerksdorp and return on the same route
- 7.1.1.2. Engcobo (Origin), Durban Taxi Rank (Destination) ecbrcchd2440(31005D20018410200557)From Engcobo Taxi Rang towards Mqanduli via Idutywa, Port St Johns, Lusikisiki, Flagstaff, Bizana, Port Edward or via Bulwa, Underberg, Bethlehem, Villiers, Standerton or towards Umtata via Tsolo Qumbu, Mount Frere, Mount Ayliff, Kokstad, Umzimkulu, Ixopo, Pietermaritzburg or via Portshepston to Durban and return either way.
- 7.1.1.3. Engcobo (Origin), Cape Town Taxi Rank(Cape Town) (Destination) ecbrcchd2441(31005D4000WB10200558)From Engcobo Taxi Rank via Tsomo, Cofimvaba, Queenstown, take R61 via Tarkastad, Cradock join Graaff-Reinet, Aberdeen, Bloemfontein, Leeu-Gamka, Laingsburg, Toiseriver, Worcester, Paarl take N6 via Cathcart, Stutterheim, King William's Town, East London, Port Alfred, Alexandria, or join R67 via Whittlesea, Fort Beaufort, Grahamstown, join N2 via Port Elizabeth, Humansdorp, Plettenberg bay, Knysna, Wilderness, George, Mosselbay, Riversdale, Heideberg, Swellendam via Montagu or join R72 via Durbanville, Bellville, Milnerton, Kraaifontein, Kuilsriver, Stellenbosch join N2 via Caledon, Campsbay, Grabouw, Somerset west, Strand or join R397 via Molteno, Burgersdorp, Bethuli, Steynsberg, Middleburg or join N9 via Willowmore, Uniondale join N12 via Oudtshoorn, join R62 via Ladysmith, via Ceres, Wellington, Boland area, Khayelitsha, Nyanga, Phillipi, Langa to Cape Town and return either way.
- 7.1.1.4. Engcobo (Origin), JOHANNESBURG PARK CITY MAIN TAXI RANK (Destination) ecbrcchd2442(31005D1001S010200559)From Engcobo via Elliot, Barkly East, Lady Grey, Sterkspruit, Zastron, Wepener, Hobhouse, Tweespruit, Verkeerdevlei, join N1 via Lady Brand, Clocolan, Wellington, Senekal, Heilbron, Sasolburg, Vereeniging, Natalspruit, Germiston, Voslorus, Daveyton, Witbank or via Indwe, Dordrecht, Jamestown, Aliwal North, Rouxville, Smithfield, Redersburg, Bloemfontein, join N1 via Wynburg, Ventersburg, Kroonstad, Pretoria, Polokwane, or via Brandfort, Theunissen, Welkom, Virginia, Orkney, Klerksdorp, Ventersdorp, Rustenburg, Northern, Thabazimbi, Liphalele, or via Parys, Fochville Carletonville to Johannesburg and return either way
- 7.1.1.5. Engcobo (Origin), Kokstad (Destination) ecbrcchd238(31005D21009Z10047010)Passengers and their personal effects from Ngcobo join R61 to Umthatha join N2 to Tsolo, Qumbu, Mt'Frere, Mt' Ayliff, Kokstad, Mgababa and return
- 7.1.1.6. Engcobo (Origin), Paarl (Destination) ecbrcchd239(31005D4100GH10047011)From Ngcobo taxi rank join R61 to Tsomo, Cofimvaba, Queenstown, Tarkatad, Cradock, Graafreinet, Arbedeen, Beaufort West, Lynsburg, Toiseriver, Wocester, Paarl and return
- 7.1.1.7. Engcobo (Origin), Cape Town CBD (City of Cape Town) (Destination) ecbrcchd240(31005D4209SS10047012)From Ngcobo taxi rank join R61 to Umthatha via Mqanduli, join N2 to Idutywa, Butterworth, East London, King Williams'town, Grahamstown, Port Elizabeth, Cape Town and return.
- 7.1.1.8. Engcobo (Origin), Bizana (Destination) ecbrcchd241(31005D31001F10047013)From Ngcobo taxi rank join R61 to Umthatha Lebode, Ngqeleni, Port St Johns, Flagstaff, Bizana and return
- 7.1.1.9. Engcobo (Origin), Pretoria (Destination) ecbrcchd242(31005D1100HM10047014)From Ngcobo taxi rank join N1 to Bloemfontein, Germiston, Johannesburg, Pretoria and return.

- 7.1.1.1 Engcobo (Origin), Pietermaritzburg (PMB/Msunduzi) (Destination) ecbrcchd243(31005D22068T10047015)From Ngcobo taxi rank join R61 to Umthatha join N2 to Umzimkhulu join R56 to Matatiele, Mt'Fletcher, Ixhopo, Richmond, Pietermaritzburg and return
- 7.2.) Current List of Routes
- 7.2.1.) Minibus taxi-type service
- 7.2.1.1. Engcobo (Origin), Kokstad (Destination) ecbrcchd238(31005D21009Z10047010)Passengers and their personal effects from Ngcobo join R61 to Umthatha join N2 to Tsolo, Qumbu, Mt'Frere, Mt' Ayliff, Kokstad, Mgababa and return
- 7.2.1.2. Engcobo (Origin), Paarl (Destination) ecbrcchd239(31005D4100GH10047011)From Ngcobo taxi rank join R61 to Tsomo, Cofimvaba, Queenstown, Tarkatad, Cradock, Graafreinet, Arbedeen, Beaufort West, Lynsburg, Toiseriver, Wocester, Paarl and return
- 7.2.1.3. Engcobo (Origin), Cape Town CBD (City of Cape Town) (Destination) ecbrcchd240(31005D4209SS10047012)From Ngcobo taxi rank join R61 to Umthatha via Mqanduli, join N2 to Idutywa, Butterworth, East London, King Williams'town, Grahamstown, Port Elizabeth, Cape Town and return.
- 7.2.1.4. Engcobo (Origin), Bizana (Destination) ecbrcchd241(31005D31001F10047013)From Ngcobo taxi rank join R61 to Umthatha Lebode, Ngqeleni, Port St Johns, Flagstaff, Bizana and return
- 7.2.1.5. Engcobo (Origin), Pretoria (Destination) ecbrcchd242(31005D1100HM10047014)From Ngcobo taxi rank join N1 to Bloemfontein, Germiston, Johannesburg, Pretoria and return.
- 7.2.1.6. Engcobo (Origin), Pietermaritzburg (PMB/Msunduzi) (Destination) ecbrcchd243(31005D22068T10047015)From Ngcobo taxi rank join R61 to Umthatha join N2 to Umzimkhulu join R56 to Matatiele, Mt'Fletcher, Ixhopo, Richmond, Pietermaritzburg and return
- 7.2.1.7. Engcobo (Origin), Welkom (Via Point 1), Rustenburg (Via Point 2), Klerksdorp (Destination) ecbrcchd244(31005D61009S10047016)From Ngcobo taxi rank join R30 to Welkom, Rusternburg, Klerksdorp and return on the same route



WARNING!!!

To all suppliers and potential suppliers of goods to the Government Printing Works

The Government Printing Works would like to warn members of the public against an organised syndicate(s) scamming unsuspecting members of the public and claiming to act on behalf of the Government Printing Works.

One of the ways in which the syndicate operates is by requesting quotations for various goods and services on a quotation form with the logo of the Government Printing Works. Once the official order is placed the syndicate requesting upfront payment before delivery will take place. Once the upfront payment is done the syndicate do not deliver the goods and service provider then expect payment from Government Printing Works.

Government Printing Works condemns such illegal activities and encourages service providers to confirm the legitimacy of purchase orders with GPW SCM, prior to processing and delivery of goods.

To confirm the legitimacy of purchase orders, please contact:

Renny Chetty (012) 748-6375 (Renny.Chetty@gpw.gov.za),

Anna-Marie du Toit (012) 748-6292 (Anna-Marie.DuToit@gpw.gov.za) and

Siraj Rizvi (012) 748-6380 (Siraj.Rizvi@gpw.gov.za)

IMPORTANT

Information

from Government Printing Works

Dear Valued Customers,

Government Printing Works has implemented rules for completing and submitting the electronic Adobe Forms when you, the customer, submits your notice request.

Please take note of these guidelines when completing your form.

GPW Business Rules

- 1. No hand written notices will be accepted for processing, this includes Adobe forms which have been completed by hand.
- 2. Notices can only be submitted in Adobe electronic form format to the email submission address submit.egazette@gpw.gov.za. This means that any notice submissions not on an Adobe electronic form that are submitted to this mailbox will be rejected. National or Provincial gazette notices, where the Z95 or Z95Prov must be an Adobe form but the notice content (body) will be an attachment.
- 3. Notices brought into GPW by "walk-in" customers on electronic media can only be submitted in Adobe electronic form format. This means that any notice submissions not on an Adobe electronic form that are submitted by the customer on electronic media will be <u>rejected</u>. National or Provincial gazette notices, where the Z95 or Z95Prov must be an Adobe form but the notice content (body) will be an attachment.
- 4. All customers who walk in to GPW that wish to submit a notice that is not on an electronic Adobe form will be routed to the Contact Centre where the customer will be taken through the completion of the form by a GPW representative. Where a customer walks into GPW with a stack of hard copy notices delivered by a messenger on behalf of a newspaper the messenger must be referred back to the sender as the submission does not adhere to the submission rules.
- 5. All notice submissions that do not comply with point 2 will be charged full price for the notice submission.
- 6. The current cut-off of all Gazette's remains unchanged for all channels. (Refer to the GPW website for submission deadlines <u>www.gpwonline.co.za</u>)
- 7. Incorrectly completed forms and notices submitted in the wrong format will be rejected to the customer to be corrected and resubmitted. Assistance will be available through the Contact Centre should help be required when completing the forms. (012-748 6200 or email info.egazette@gpw.gov.za)
- 8. All re-submissions by customers will be subject to the above cut-off times.
- 9. All submissions and re-submissions that miss the cut-off will be rejected to the customer to be submitted with a new publication date.
- 10. Information on forms will be taken as the primary source of the notice to be published. Any instructions that are on the email body or covering letter that contradicts the notice form content will be ignored.

You are therefore advised that effective from **Monday**, **18 May 2015** should you not comply with our new rules of engagement, all notice requests will be rejected by our new system.

Furthermore, the fax number **012-748 6030** will also be <u>discontinued</u> from this date and customers will only be able to submit notice requests through the email address <u>submit.egazette@gpw.gov.za</u>.







Printed by and obtainable from the Government Printer, Bosman Street, Private Bag X85, Pretoria, 0001 Contact Centre Tel: 012-748 6200. eMail: info.egazette@gpw.gov.za