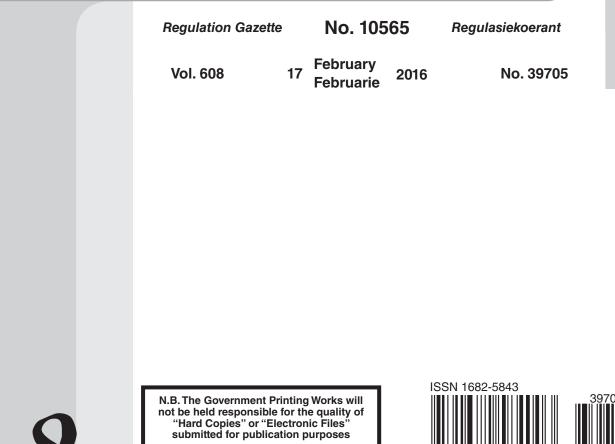


Government Gazette Staatskoerant REPUBLIC OF SOUTH AFRICA REPUBLIEK VAN SUID AFRIKA



AIDS HELPLINE: 0800-0123-22 Prevention is the cure

Government Printing Works Notice submission deadlines

Government Printing Works has over the last few months implemented rules for completing and submitting the electronic Adobe Forms when you, the customer, submit your notice request.

In line with these business rules, GPW has revised the notice submission deadlines for all gazettes. Please refer to the GPW website <u>www.gpwonline.co.za</u> to familiarise yourself with the new deadlines.

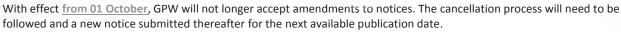
CANCELLATIONS

Cancellation of notice submissions are accepted by GPW according to the deadlines stated in the table above. Non-compliance to these deadlines will result in your request being failed. Please pay special attention to the different deadlines for each gazette.

Please note that any notices cancelled after the cancellation deadline will be published and charged at full cost.

Requests for cancellation must be sent by the original sender of the notice and must accompanied by the relevant notice reference number (N-) in the email body.

AMENOMENTS TO NOTICES note



CUSTOMER INQUIRIES

Many of our customers request immediate feedback/confirmation of notice placement in the gazette from our Contact Centre once they have submitted their notice – While GPW deems it one of their highest priorities and responsibilities to provide customers with this requested feedback and the best service at all times, we are only able to do so once we have started processing your notice submission.

GPW has a **<u>2-working day turnaround time for processing notices</u> received according to the business rules and deadline submissions.**

Please keep this in mind when making inquiries about your notice submission at the Contact Centre.

PROOF OF PAYMENTS REMINDER

GPW reminds you that all notice submissions **MUST** be submitted with an accompanying proof of payment (PoP) or purchase order (PO). If any PoP's or PO's are received without a notice submission, it will be failed and your notice will not be processed.

When submitting your notice request to <u>submit.egazette@gpw.gov.za</u>, please ensure that a purchase order (GPW Account customer) or proof of payment (non-GPW Account customer) is included with your notice submission. All documentation relating to the notice submission must be in a single email.

A reminder that documents must be attached separately in your email to GPW. (In other words, your email should have an Adobe Form plus proof of payment/purchase order – 2 separate attachments – where notice content is applicable, it should also be a 3rd separate attachment).

REMINDER OF THE GPW BUSINESS RULES

- □ Single notice, single email with proof of payment or purchase order.
- All documents must be attached separately in your email to GPW.
- 1 notice = 1 form, i.e. each notice must be on a separate form
- Please submit your notice ONLY ONCE.
- Requests for information, quotations and inquiries must be sent to the Contact Centre ONLY.
- The notice information that you send us on the form is what we publish. Please do not put any instructions in the email body.
 government



Dep Gov

rinting	
oartment: vernment Printing Works PUBLIC OF SOUTH AFRICA	





This gazette is also available free online at www.gpwonline.co.za

DISCLAIMER:

Government Printing Works reserves the right to apply the 25% discount to all Legal and Liquor notices that comply with the business rules for notice submissions for publication in gazettes.

National, Provincial, Road Carrier Permits and Tender notices will pay the price as published in the Government Gazettes.

For any information, please contact the eGazette Contact Centre on 012-748 6200 or email *info.egazette@gpw.gov.za*

Contents

	Gazette Page
No.	No. No.
GOVERNMENT NOTICES • GOEWERMENTSKENNISGEWIN	IGS

Environmental Affairs, Department of/ Omgewingsake, Departement van

 R. 186
 National Environmental Management: Protected Areas Act (57/2003): Draft Regulations for the Management of the

 Childs Bank Marine Protected Area
 39705

 4

NO. R. 186

GOVERNMENT NOTICES • GOEWERMENTSKENNISGEWINGS

DEPARTMENT OF ENVIRONMENTAL AFFAIRS

17 FEBRUARY 2016

NATIONAL ENVIRONMENTAL MANAGEMENT: PROTECTED AREAS ACT, 2003 (ACT NO. 57 OF 2003)

DRAFT REGULATIONS FOR THE MANAGEMENT OF THE CHILDS BANK MARINE PROTECTED AREA

I, Bomo Edith Edna Molewa, Minister of Environmental Affairs, hereby publish for public comment, the draft Regulations for the Management of the Childs Bank Marine Protected Area in terms of sections 48A(2) and 86(1)(a), (b), (c) and (d) of the National Environmental Management: Protected Areas Act, 2003 (Act No. 57 of 2003), as set out in the Schedule hereto.

Any person who wishes to submit representations or comments in connection with the draft regulations are invited to do so within 90 days from the date of publication in the *Government Gazette* and by no later than 16h00 on the last day. Comments received after this time may not be considered. All representations and comments must be submitted in writing to the Deputy Director-General of the Department of Environmental Affairs, Branch Oceans and Coasts:

By post to:

The Deputy Director-General Environmental Affairs Oceans and Coasts Attention: Xola Mkefe P.O Box 52126 V and A Waterfront, Cape Town 8002 East Pier Building 2, East Pier Road, V&A Waterfront, Cape Town MPARegs@environment.gov.za Xola Mkefe 021 819 2466

By hand:

By e-mail to: Enquiries:

BOMO EDITH EDNA MOLEWA MINISTER OF ENVIRONMENTAL AFFAIRS

Schedule

1. Definitions

In these Regulations, unless the context indicates otherwise, a word or expression that is defined in the Act bears the same meaning in these Regulations, and in addition-

"**Act**" means the National Environmental Management: Protected Areas Act, 2003 (Act No. 57 of 2003);

"**certificate of competence**" means a certificate of competence as defined in the National Small Vessel Safety Regulations, 2007;

"certificate of fitness" means a certificate of fitness as defined in the National Small Vessel Safety Regulations, 2007;

"**Controlled Zone**" means an area within a marine protected area where fishing or any other activity in terms of section 48A(1) of the Act may take place if authorised in terms of these regulations as contemplated in terms of section 48A(2) of the Act;

"environment" has the meaning assigned to it in section 1 of the National Environmental Management Act;

"**fish**" means any aquatic plant or animal whether piscine or not, and any mollusc, crustacean, coral, sponge, holothurian or other echinoderm, reptile and includes their eggs, larvae and all juvenile stages, but does not include sea birds, seals or any marine mammal;

"fishing" or to "fish" means—

- (a) searching for, catching, taking or harvesting fish or an attempt to any such activity;
- (b) engaging in any other activity which can reasonably be expected to result in the locating, catching, taking or harvesting of fish;
- (c) placing, searching for or recovering any fish aggregating device or associated gear, including radio beacons;
- (*d*) any operation in support or in preparation of any activity described in this definition; or
- (e) the use of an aircraft in relation to any activity described in this definition;

"**hovercraft**" means a craft that floats on a cushion of air and is capable of traversing water;

"Integrated Coastal Management Act" means the National Environmental Management: Integrated Coastal Management Act, 2008 (Act No. 24 of 2008);

"Marine Living Resources Act" means the Marine Living Resources Act, 1998 (Act No. 18 of 1998);

"Marine Protected Area" means the Childs Bank Marine Protected Area as declared by the Minister in terms of section 22A of the Act;

"National Small Vessel Safety Regulations" means the Merchant Shipping (National Small Vessel Safety) Regulations, 2007, published in terms of section 356 of the Merchant Shipping Act, 1951 (Act No. 57 of 1951) and promulgated in Government Notice No. R. 705 of 8 August 2007;

"operate" in respect of a vessel, includes mooring in the water, drifting in the water and ascending or descending from its mooring, the shore, launch site, a buoy or a jetty;

"personal watercraft" means a vessel that uses an inboard motor powering a water jet pump as its primary source of propulsion, and is designed to be operated by a person or persons sitting, standing, or kneeling on rather than within the confines of a hull;

"vessel" means a waterborne craft of any kind whether a surface craft or submarine, and whether self-propelled or not, and includes any moored floating structure that can be used as a means of transport by water and includes a personal watercraft and hovercraft; and

"WGS 84" means the World Geodetic System of 1984 (G730), which is a geographic co-ordinate system.

2. Zonation within the Marine Protected Area

The entire Childs Bank Marine Protected Area is zoned as a single Controlled Zone which is determined by using WGS 84 as detailed in Annexure 1 hereto.

3. Scientific research permit

(1) No person may undertake any scientific research within the Marine Protected Area, except on the authority of a scientific research permit issued by the Minister.

(2) Application for a scientific research permit in terms of subregulation (1); must be made to the Minister in accordance with the provisions of section 83 of the Marine Living Resources Act or any regulations published under the Integrated Coastal Management Act.

4. General restrictions within the Marine Protected Area

- (1) The owner, skipper or operator of a vessel shall not enter or operate a vessel in the Marine Protected Area without a valid certificate of competence and a certificate of fitness issued in respect of such vessel, and such original certificates must be available for inspection at all times.
- (2) A vessel shall not enter the Marine Protected Area unless the marking approved for that vessel in accordance with the provisions of the Merchant Shipping Act, 1951 (Act No. 57 of 1951), is displayed on the vessel at all times while the vessel is inside the Marine Protected Area.
- (3) The owner, skipper or operator of a vessel shall not enter or operate a vessel in the Marine Protected Area unless such vessel and any other equipment or contents of such vessel, comply with the safety and other requirements specified in the Merchant Shipping Act, 1951 (Act No. 57 of 1951) for such vessel.

5. Use of vessels

- (1) No person may moor or anchor any vessel in the Marine Protected Area except—
 - (a) under conditions of *force majeur;* or
 - (b) for the use of a vessel by an employee of the Department or any other organ of state acting in the course and scope of their employment or mandate.
- (2) Despite sub-regulation (1), the Minister may on application and on such conditions as he or she may deem appropriate, authorise the anchoring or mooring of a vessel in the following circumstances:
 - (a) in an emergency; or

- (b) where the Minister may deem it to be necessary in order to ensure the proper management of the Marine Protected Area.
- (3) The Minister may verbally authorise a vessel to moor or anchor within the Marine Protected Area as contemplated in sub-regulation (2), which verbal authorisation must be confirmed in writing within 3 working days.

6. **Restriction of activities**

No person may undertake any activity listed in section 48A(1) of the Act, in the Marine Protected Area, unless authorised to do so in terms of these regulations.

7. Control of activities in Marine Protected Area

- (1) No person shall fish, or attempt to fish, from a vessel in the Marine Protected Area unless:
 - (a) they are in possession of a valid fishing permit in the large pelagic or small pelagic commercial fishing sectors issued in terms of the Marine Living Resources Act and such permit authorises fishing within the Marine Protected Area; or
 - (b) they are in possession of a valid recreational fishing permit issued in terms of the Marine Living Resources Act.
- (2) No person shall undertake recreational fishing in the Marine Protected Area in the period between 17h00 in the evening and 06h00 of the following day.
- (3) Fishing gear onboard a vessel or in possession of any person that enters or is present in the Marine Protected Area and who is not authorised to fish in terms of sub-regulation (1) must be stowed in the following manner -
 - (a) In the case of line fishing from a vessel, all hooks, lures, and weights are disconnected from the line, all the line is reeled onto the reel or rolled up, and that rolled up line, hooks, lures, bait and weights on the vessel are placed away in the cabin, wheel house or console of the vessel;

- (b) in the case of purse-seine fishing, the boom shall be lowered as far as possible so that the vessel cannot be used for fishing but so that the skiff is accessible for use in emergency situations;
- (c) in the case of a trawl fishing, all nets, trawl boards and weights shall be disconnected from their towing or hauling wires, ropes or rigid frames and either stowed below deck or securely lashed to some part of the superstructure of the fishing vessel;
- in the case of rock lobster fishing, all traps shall be on board and tied down; and all dinghies shall be on board and securely lashed to some part of the superstructure of the fishing vessel;
- (e) in the case of fishing with traps other than rock lobster traps, all traps shall be on board and tied down; and
- (f) in the case of longline fishing, all gear shall be covered and the cover secured.

8. Suspension, amendment and cancellation of permits

- (1) Subject to sub-regulations (2) and (3), a permit issued under these regulations may be suspended, cancelled or amended at any time.
- (2) A permit issued in terms of these regulations may be suspended, cancelled or amended, if—
 - (a) the Minister is satisfied on the basis of information that was not considered when the permit was issued, that it is necessary or desirable to suspend, cancel or amend the permit to prevent deterioration or further deterioration of the environment within the Marine Protected Area;
 - (b) other similar permits held by other persons have also been reviewed and the suspension, cancellation or amendment does not unfairly discriminate against the holder in relation to other holders of similar permits;
 - (c) the permit holder is in breach of a condition contained in the permit;
 - (d) the permit holder provided incorrect or false information in the application for the permit;

- (e) the holder of a permit has been convicted of an offence in terms of the Act, the National Environmental Management Act or a specific environmental management act or any regulations issued thereunder; or
- (f) the reason for the issuing of the permit no longer exists.
- (3) A permit issued in terms of these regulations may be amended—
 - (a) if an error needs to be corrected or rectified;
 - (b) at the request of the applicant;
 - (c) for the proper management and implementation of these regulations; or
 - (d) where the conditions or circumstances have changed since the original permit was issued.

9. Offences and penalties

In addition to any offence in terms of section 89 of the Act, any person who contravenes or fails to comply with—

- (a) regulations 3(1), 4, 5(1), 6 or 7;
- (b) a condition mentioned in a permit issued in terms of these regulations; or
- (c) a prohibition, instruction, rule or order imposed, given or issued under these regulations;

is guilty of an offence and liable in the case of a first conviction to a fine not exceeding R5 million or to imprisonment for a period not exceeding five years and in the case of a second or subsequent conviction to a fine not exceeding R10 million or imprisonment for a period not exceeding 10 years or in both instances to both a fine and such imprisonment.

10. Short title and commencement

These regulations are called the Child's Bank Marine Protected Area Regulations and commence upon date of publication in the *Gazette*.

Annexure 1

(Zonation of Childs Bank Marine Protected Area)

The Childs Bank Marine Protected Area is zoned as a single Controlled Zone. The Childs Bank Marine Protected Area is bounded by a series of straight lines sequentially joining the following five coordinates (A) 40° 30' S, 15° 36'E; (B) 40° 30' S, 16° 0' E; (C) 31° 0' S 16° 0' E; (D) 31° 0' S, 15° 45'E and (E) 31° 54' S, 15° 36'E. The area includes the sea bed, water column and subsoil within these boundaries.

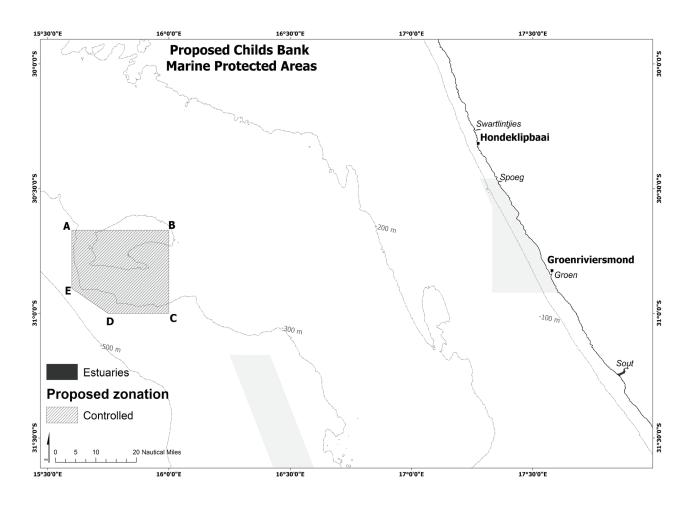


Fig. 1. The proposed zonation for the Childs Bank Marine Protected Area

Printed by and obtainable from the Government Printer, Bosman Street, Private Bag X85, Pretoria, 0001 Contact Centre Tel: 012-748 6200. eMail: info.egazette@gpw.gov.za Publications: Tel: (012) 748 6053, 748 6061, 748 6065